

IMPORTANT NOTICE:

THE GOVERNMENT PRINTING WORKS WILL NOT BE HELD RESPONSIBLE FOR ANY ERRORS THAT MIGHT OCCUR DUE TO THE SUBMISSION OF INCOMPLETE / INCORRECT / ILLEGIBLE COPY.

NO FUTURE QUERIES WILL BE HANDLED IN CONNECTION WITH THE ABOVE.

Contents

)
).

CROSS-BORDER ROAD TRANSPORT AGENCY

APPLICATIONS FOR PERMITS

Particulars in respect of applications for permits as submitted to the Cross-Border Road Transport Agency, indicating, firstly, the reference number, and then-

- (i) the name of the applicant and the name of the applicant's representative, if applicable;
- (ii) the country of departure, destination and, where applicable, transit;
- (iii) the applicant's postal address or, in the case of a representative applying on behalf of the applicant, the representative's postal address;
- (iv) the number and type of vehicles, including the carrying capacity of each vehicle; and
- (v) a full route description

Particulars concerning any existing authorization of the applicant must be available for scrutiny at the offices of the Agency.

In terms of the regulation 3 of the Cross-Border Road Transport Regulations, 1998, if any interested party wants to object to an application being granted, he or she has to do so by putting the reasons therefor in writing and handing over five copies thereof personally, or by posting them by registered post, to the Regulatory Committee, and so handing over or posting one copy thereof to the applicant or his or her representative, within 21 days of the publication in the Gazette.

MENLYN

Address to which representations must be submitted:

The Chief Executive Officer, PO Box 560, Menlyn, 0063 and the respective applicant.

Full particulars in respect of each applicant are open to inspection at the Regulatory Committee, Glen Manor Office Block, Building No 3, Frikkie de Beer Street, Menlyn, Pretoria, 0063.

O.P. 874366(2) MUBAI J A I.N. 7206136102189(3) Regions: Republic of South Africa/Mozambique (4) C/O SIZWE INTERNATIONAL TRANSPORT ASSOCIATION P O BOX 3440 BRITS 0250(5) **New Permit**(6) 1 x 16 passenger Micro bus(7)Taxi passengers and their personal effects from Wonderkop Taxi Rank, onto the Bakwena Platinum highway pass Pretoria, onto the N1 pass Bronkhorstspruit, onto the N4 pass Witbank, Middleburg, Waterval Boven, Ngodwana, Nelspruit, Kaapmuiden, Malelane, Hectorspruit and Komatipoort to the RSA/Mozambique Border at Lebombo/ Ressano Garcia Border Post, onto the EN4 pass Moamba Tollgate, Matola Tollgate and Maputo, onto the EN1 pass Macia, Xai-Xai, Inharrime, and Maxixe to Vilankulo Taxi Rank in Massinga. Return via the same route in reverse. Subject to the condition that on the forward journey passengers will be picked up from Wonderkop Taxi Rank and set down at Vilankulo Taxi Rank in Massinga and that on the return journey passengers may be picked up from Vilankulo Taxi Rank in Massinga and set down at Wonderkop Taxi Rank. No intermediate passengers may be conveyed on the route.

O.P. 874380(2) MURUNGUANE FJ I.N. 5001235024083(3) Regions: Republic of South Africa/Mozambique (4) C/O SIZWE INTERNATIONAL TRANSPORT ASSOCIATION P O BOX 3440 BRITS 0250(5) New Permit(6) 1 x 16 passenger Micro bus(7)Taxi passengers and their personal effects from Wonderkop Taxi Rank, Onto the Bakwena Platinum highway pass Pretoria, onto the N1 pass Bronkhorstspruit, onto the N4 pass Witbank, Middleburg, Waterval Boven, Ngodwana, Nelspruit, Kaapmuiden, Malelane, Hectorspruit and Komatipoort to the RSA/Mozambique Border at Lebombo/ Ressano Garcia Border Post, onto the EN4 pass Moamba Tollgate, Matola Tollgate and Maputo, onto the EN1 pass Macia, Xai-Xai, Inharrime, and Maxixe to Vilankulo Taxi Rank in Massinga. Return via the same route in reverse. Subject to the condition that on the forward journey passengers will be picked up from Wonderkop Taxi Rank and set down at Vilankulo Taxi Rank in Massinga and that on the return journey passengers may be picked up from Vilankulo Taxi Rank in Massinga and set down at Wonderkop Taxi Rank. No intermediate passengers may be conveyed on the route.

O.P. 874820(2) HOUANE MM I.N. 40242FR2T0003(3) Regions: Republic of South Africa/Mozambique (4) C/O VAAL MAPUTO TAXI ASSOCIATION P O BOX 357 ZONE 11 SEBOKENG 1982(5) **New Permit**(6) 1 x 14 passenger Micro bus(7)Taxi Passengers and their personal effects from Sebokeng Taxi Rank, into Moshoeshoe Road, into Vereeniging Road, onto the Golden Highway, pass Evaton, Palm Springs, Orange Farm, Fine Town, Ennerdale, Lenasia, Zachariah Park and Kliprivier Bridge, onto the N12 East pass Germiston, Boksburg, Benoni onto the N4 pass Witbank, Middleburg, Belfast, Machadodorp, Nelspruit, Kaapmuiden, Malelane, Hectorspruit and Komatipoort to the RSA/Mozambique Border through at Lebombo/Ressano Garcia Border Post, onto the EN4 pass Moamba Tollgate, Matola Tollgate and Maputo, onto EN1 pass Macia, Xai-Xai, Inharrime, and Maxixe to Massinga Taxi Rank. Return via the same route in reverse. Subject to the condition that on the forward journey passengers will be picked up from Massinga Taxi Rank and set down at Sebokeng Taxi Rank. No intermediate passengers may be conveyed on the route.

O.P. 875075(2) THWALA ZS I.N. 6704285426087(3) Regions: Republic of South Africa/Swaziland (4) C/O KANGWANE SWAZI TAXI ASSOCIATION PO BOX 1696 JOHANNESBURG 2000(5) **New Permit**(6) 1 × 16 passenger Micro bus(7) **ROUTE 1:** PARK STATION TO MANZINI Taxi passengers and their personal effects from Park Station Taxi Rank in Johannesburg, into Wanderers Street, into De Villiers Street, into Rissik Street, into Smith Street, into Saratoga Street, into Bertrams Street, into Bezuidenhout Street, into Kitchener Avenue, into Broadway Street into Allum Extension, onto the N12 pass Boksburg, Benoni and Springs, onto the N4 pass Witbank, onto the R33 pass Carolina, onto the N17 pass Warburton, Lochiel and Hartbeeskop to the RSA/Swaziland Border at Oshoek/Ngwenya Border Post, onto the MR3 highway, directly to Manzini Taxi Rank in Manzini Swaziland. Return via the same route in reverse. ROUTE 2: PARK STATION TO MANZINI Taxi passengers and their personal effects from Park Station Taxi Rank in Johannesburg, into Wolmarans Street, into Saratoga Avenue, into Bertrams Road, into Bezuidenhout Street, into Kitchener Avenue, into Broadway Street, into Allum Extension, onto the N12, onto the R50, onto the R545 pass Bethal, onto the N17 pass Ermelo, onto the N12 pass Panbult and Piet Retief, onto the R543 to the RSA/Swaziland Border at Mahamba Border Post, onto the MR9 highway, to Nhlangano pass Hlatikhulu, onto the MR26, onto the MR9 to Manzini Taxi Rank. Return via the same route in reverse. Subject to the condition that on the forward journey passengers will be picked up from Park Station Taxi Rank in Johannesburg and set down at Manzini Taxi Rank in Swaziland and on the return journey passengers will be picked up from Manzini Taxi Rank in Swaziland and set down at Park Station Taxi Rank in Johannesburg. No intermediate passengers may be picked up.

O.P. 875122(2) SANI PASS TOURS CC I.N. 200310846323(3) Regions: Republic Of South Africa -Tourism (4) PO BOX 548 UNDERBERG KZN 3257(5) **New Permit**(6) 1 x 7 passenger Motorcar(7) Tourists and their personal effects from: **SOUTH AFRICA-LESOTHO** Tourists and their personal effects from points within South Africa to points within Lesotho through the RSA/Lesotho border at (see border post list below); and/or tourists and their personal effects from points within Lesotho to points within South Africa through the Lesotho/RSA border at (see border post list below): South Africa/Lesotho: Caledonspoort/Caledonspoort Ficksburg Bridge/Maputsoe Makhaleen Bridge/Makhaleen Bridge Maseru Bridge/Maseru Bridge Monantsa's Pass/Monantsa's Pass Ongeluksnek/Ongeluksnek Peka Bridge/Peka Bridge Qacha's Nek/Qacha's Nek Ramatseliso's Gate/Ramatseliso's Gate Sani Pass Sepapu's Gate/Sepapu's Gate Bushman's Nek/Nkonkoana Tele Bridge/Tele Bridge Van Rooyen's Gate/Mafeteng General Conditions: Any tour conducted in terms of this permit and route description must start and/or end within the Republic of South Africa.

O.P. 875126(2) T N DYANTJI TRANSPORT I.N. 200509081623(3) Regions: Republic of South Africa/Zimbabwe(4) 2883 MALANDELA STREET TSAKANE 1550(5) New Permit(6) 2 x 71 passenger BUS-SEMI-LUXURY(Above 30 Passengers)(7) Passengers on a particular bus route and their personal effects from Fleet Africa Cross Border Bus Rank, Newtown in Johannesburg, into Albertina Sisulu Road, into Rissik Street, into Wolmarans Street, onto the M1 North pass Midrand, Pretoria, Bela Bela, Mookgophong, Mokopane, Polokwane, Makhado and Musina to the RSA/Zimbabwe border at Beitbridge border post, onto the A4 pass Masvingo, Mvuma, Chivu, Chitungwiza to Harare and stop at Roadport Cross Border Bus Rank. Return via the same route in reverse. Subject to the condition that on the forward journey passengers will be picked up from Fleet Africa Cross Border Bus Rank in Newtown Johannesburg and set down at Roadport Bus Rank and set down at Fleet Africa Cross Border Bus Rank, Newtown in Johannesburg. No intermediate passengers may be conveyed on the route.

Forward Time Table Det Category Time			<u> </u>	,		
D	16:00	0	Johannesburg	Fleet Africa Cross Border Bus Rank Loading		
A	23:00	542	Beit Bridge	Border Post RSA		
D	01:00	0	Beit Bridge	Border Post RSA		
A	01:10	543	Beit Bridge	Border Post ZIMBABWE		
D	06:00	0	Beit Bridge	Border Post ZIMBABWE		
A	14:30	1120	Harare	Road Port Off - Loading		
Return Time Table Details Daily (656) Category Time Dist (km) Place Description						
D	16:00	0	Harare	Road Port Loading		
A	00:30	583	Beit Bridge	Border Post ZIMBABWE		

D	02:30	0	Beit Bridge	Border Post ZIMBABWE
A	02:40	585	Beit Bridge	Border Post RSA
D	07:40	0	Beit Bridge	Border Post RSA

A 14:30 1120 Johannesburg Fleet Africa Cross Border Bus Rank Off-Loading

O.P. 875168(2) NOMAD ADVENTURE TOURS AND HOLIDAYS CC I.N. 200711121223(3) Regions: Republic Of South Africa - Tourism (4) PO BOX 2600 SOMERSET WEST 7129(5) New Permit(6) 1 x 27 passenger M3 Midi-bus (24-34 Passengers)(7) SOUTH AFRICA-SWAZILAND: Tourists and their personal effects from points within South Africa to points within Swaziland through the RSA/Swaziland border at (see list below); and/or tourists from points within Swaziland to points within South Africa through the Swaziland/RSA border at (see border post list below): South Africa/Swaziland: Mananga Border Gate; Jeppe's Reef/Matsamo; Josefsdal/Bulembu;Oshoek/Ngwenya; Waverley/Lunatsi; Nerston/Sandlane; Houtkop; Bothashoop/Gege; Onverwacht/Salitje; Mahamba; Emahlathini/Sicunusa; Golela/Lavumisa. SWAZILAND - MOZAMBIQUE: Tourists and their personal effects from points within Swaziland to points within Mozambique through the Swaziland/Mozambique border at border post (see list below); and/or tourists and their personal effects from points within Mozambique to points within Swaziland through the Mozambique/Swaziland border at (see border post list below): Swaziland/Mozambique: Lomahasha/Namaacha; Mhlumeni/Goba Fronteira. **MOZAMBIQUE-MALAWI**: Tourists and their personal effects from points within Mozambique to points within Malawi through the Mozambique/Malawi border at (see border post list below); and/or tourists and their personal effects from points within Malawi to points within Mozambique through the Malawi/Mozambique border at (see border post list below): Mozambique/Malawi: Ulongwe/Dedza; Zobue/Mwanza; Milange/Mulanje; Mandimba/Chiponde. MOZAMBIQUE-ZIMBABWE: Tourists and their personal effects from points within Mozambique to points within Zimbabwe through the Mozambique/Zimbabwe border at (see border post list below); and/or tourists and their personal effects from points within Zimbabwe to points within Mozambique through the Mozambique/Zimbabwe border at: (see border post list

below): Mozambique/Zimbabwe: Chicualacuala/Sango; Espungabera/Mount Selinda; Machipanda/Forbes-Mutare; Rotanda/Cashel; Cochemane/Nyamapanda; Mukumbura/Mukumbura; Zomba/Kanyemba. SOUTH AFRICA-MOZAMBIQUE: Tourists and their personal effects from points within South Africa to points within Mozambique through the RSA/Mozambique border at (see border post list below); and/or tourists and their personal effects from points within Mozambique to points within South Africa through the Mozambique/RSA border at (see border post list below): South Africa/Mozambique: Lebombo/Ressano Garcia; Kosi Bay (Tourist use only); Giriyondo (Tourist use only); Pafuri (Tourist use only). SOUTH AFRICA-ZIMBABWE: Tourists and their personal effects from points within South Africa to points within Zimbabwe through the RSA/Zimbabwe border at (see border post list below); and/or tourists and their personal effects from points within Zimbabwe to points within South Africa through the Zimbabwe/RSA border at (see border post list below): South Africa/Zimbabwe: Beit Bridge/Beit Bridge. **ZIMBABWE-ZAMBIA**: Tourists and their personal effects from points within Zimbabwe to points within Zambia through the Zimbabwe/Zambia border at (see border post list below); and/or tourists and their personal effects from points within Zambia to points within Zimbabwe through the Zambia/Zimbabwe border at (see border post list below): Zimbabwe/Zambia: Victoria Falls/Livingstone; Kariba; Chirundu. ZAMBIA-MALAWI: Tourists and their personal effects from points within Zambia to points within Malawi through the Zambia/Malawi border at (see border post list below); and/or tourists and their personal effects from points within Malawi to points within Zambia through the Malawi/Zambia border at (see border post list below): Zambia/Malawi: Chipata/Mchinji: Chitipa/Nyika Plateau. ZIMBABWE-BOTSWANA: Tourists and their personal effects from points within Zimbabwe to points within Botswana through the Zimbabwe/Botswana border at (see border post list below); and/or tourists and their personal effects from points within Botswana to points within Zimbabwe through the Botswana/Zimbabwe border at (see border post list below): Zimbabwe/Botswana: Kazungula/Kazungula Road; Pandamatenga; Plumtree/Ramokawebana. SOUTH AFRICA-BOTSWANA: Tourists and their personal effects from points within South Africa to points within Botswana through the RSA/Botswana border at (see border post list below); and/or tourists and their personal effects from points within Botswana to points within South Africa through the Botswana/RSA border at (see border post list below): South Africa/Botswana: Boshoek; Bray; Derdepoort/Sikwane; Gemsbok; Groblersbrug/Martin's Drift; Kopfontein/Tlokweng; Makgobistad; McCarthysrust; Middelputs; Makopong; Platjan/Baine's Drift; Pontdrift/Mashatu; Ramatlabama; Skilpadshek/Pioneer Gate; Stockpoort/Parr's Halt; Swartkoppiesfontein/Ramotswa; Zanzibar. BOTSWANA-ZAMBIA: Tourists and their personal effects from points within Botswana to points within Zambia through the Botswana/Zambia border at (see border post list below); and/or tourists and their personal effects from points within Zambia to points within Botswana through the Zambia/Botswana border at (see border post list below): Botswana/ Zambia: Kazungula Ferry/Kazungula Ferry; Ferry/Kazungula Ferry. BOTSWANA-NAMIBIA: Tourists and their personal effects from points within Botswana to points within Namibia through the Botswana/Namibia border at (see border post list below); and/or tourists and their personal effects from points within Namibia to points within Botswana through the Namibia/Botswana border at (see border post list below): Botswana/Namibia: Ngoma Bridge/Ngoma; Shakawe/Muhembo; Buitepos/Mamuno. **NAMIBIA-ZAMBIA**: Tourists and their personal effects from points within Namibia to points within Zambia through the Namibia/Zambia border at (see border post list below); and/or tourists and their personal effects from points within Zambia to points within Namibia through the Zambia/Namibia border at (see border post list below): Namibia/Zambia: Katima Mulilo/Sesheke. SOUTH AFRICA-NAMIBIA: Tourists and their personal effects from points within South Africa to points within Namibia through the RSA/Namibia border at: (see border post list below); and/or tourists and their personal effects from points within Namibia to points within South Africa through the Namibia/RSA border at (see border post list below): South Africa/Namibia: Klein Menasse/Rietfontein; Nakop/Ariamsvlei; Noenieput; Onseepkans/Velloorsdrift; Vioolsdrift/Noordoewer; Mata-Mata (Tourist use only); Welverdiend; Sendelingsdrif (Tourist use only). SOUTH AFRICA-LESOTHO: Tourists and their personal effects from points within South Africa to points within Lesotho through the RSA/Lesotho border at: (see border post list below); and/or tourists and their personal effects from points within Lesotho to points within South Africa through the Lesotho/RSA border at (see border post list below): South Africa/Lesotho: Caledonspoort; Ficksburg Bridge/Maputsoe; Makhaleen Bridge; Maseru Bridge; Monantsa's Pass; Ongeluksnek; Peka Bridge; Qacha's Nek; Ramatseliso's Gate; Sani Pass; Sepapu's Gate; Bushman's Nek/Nkonkoana; Tele Bridge; Van Rooyen's Gate/Mafeteng. General Condition: Any tour conducted in terms of this permit and route description must start and/or end within the Republic of South Africa.

O.P. 875465(2) CULLINAN HOLDINGS LTD I.N. 190200180806(3) Regions: Republic Of South Africa -Tourism (4) P O BOX 340 HAZYVIEW 1242(5) **New Permit**(6) 1 x 14 passenger Micro bus(7) **SOUTH AFRICA-SWAZILAND**: Tourists and their personal effects from points within South Africa to points within Swaziland through the RSA/Swaziland border at (see list below); and/or tourists from points within Swaziland to points within South Africa through the Swaziland/RSA border at (see border post list below): South Africa/Swaziland: Mananga Border Gate; Jeppe's Reef/Matsamo; Josefsdal/Bulembu;Oshoek/Ngwenya; Waverley/Lunatsi; Nerston/Sandlane; Houtkop; Bothashoop/Gege; Onverwacht/Salitje; Mahamba; Emahlathini/Sicunusa; Golela/Lavumisa. **SWAZILAND - MOZAMBIQUE**: Tourists and their personal effects from points within Swaziland to points within Mozambique through the Swaziland/Mozambique border at border post (see list below); and/or tourists and their personal effects from points within Sozambique to points within Swaziland through the Mozambique/Swaziland border at (see border post list below): Swaziland/Mozambique:

Lomahasha/Namaacha; Mhlumeni/Goba Fronteira. **MOZAMBIQUE-MALAWI:** Tourists and their personal effects from points within Mozambique to points within Malawi through the Mozambique/Malawi border at (see border post list below); and/or tourists and their personal effects from points within Malawi to points within Mozambique through the Malawi/Mozambique border at (see border Mozambique/Malawi: Ulongwe/Dedza; Zobue/Mwanza; Milange/Mulanje; post list below): Mandimba/Chiponde. MOZAMBIQUE-ZIMBABWE: Tourists and their personal effects from points within Mozambique to points within Zimbabwe through the Mozambique/Zimbabwe border at (see border post list below); and/or tourists and their personal effects from points within Zimbabwe to points within Mozambique through the Mozambique/Zimbabwe border at: (see border post list below): Mozambique/Zimbabwe: Chicualacuala/Sango; Espungabera/Mount Selinda; Machipanda/Forbes-Mutare; Rotanda/Cashel; Cochemane/Nyamapanda; Mukumbura/Mukumbura; Zomba/Kanyemba. SOUTH AFRICA-MOZAMBIQUE: Tourists and their personal effects from points within South Africa to points within Mozambique through the RSA/Mozambique border at (see border post list below); and/or tourists and their personal effects from points within Mozambique to points within South Africa through the Mozambique/RSA border at (see border post list below): South Africa/Mozambique: Lebombo/Ressano Garcia; Kosi Bay (Tourist use only); Giriyondo (Tourist use only); Pafuri (Tourist use only). SOUTH AFRICA-ZIMBABWE: Tourists and their personal effects from points within South Africa to points within Zimbabwe through the RSA/Zimbabwe border at (see border post list below); and/or tourists and their personal effects from points within Zimbabwe to points within South Africa through the Zimbabwe/RSA border at (see border post list below): South Africa/Zimbabwe: Beit Bridge/Beit Bridge. ZIMBABWE-ZAMBIA: Tourists and their personal effects from points within Zimbabwe to points within Zambia through the Zimbabwe/Zambia border at (see border post list below); and/or tourists and their personal effects from points within Zambia to points within Zimbabwe through the Zambia/Zimbabwe border at (see border post list below): Zimbabwe/Zambia: Victoria Falls/Livingstone; Kariba; Chirundu. ZAMBIA-MALAWI: Tourists and their personal effects from points within Zambia to points within Malawi through the Zambia/Malawi border at (see border post list below); and/or tourists and their personal effects from points within Malawi to points within Zambia through the Malawi/Zambia border at (see border post list below): Zambia/Malawi: Chipata/Mchinji: Chitipa/Nyika Plateau. ZIMBABWE-BOTSWANA: Tourists and their personal effects from points within Zimbabwe to points within Botswana through the Zimbabwe/Botswana border at (see border post list below); and/or tourists and their personal effects from points within Botswana to points within Zimbabwe through the Botswana/Zimbabwe border at (see border post list below): Zimbabwe/Botswana: Kazungula/Kazungula Road; Pandamatenga; Plumtree/Ramokawebana. SOUTH AFRICA-BOTSWANA: Tourists and their personal effects from points within South Africa to points within Botswana through the RSA/Botswana border at (see border post list below); and/or tourists and their personal effects from points within Botswana to points within South Africa through the Botswana/RSA border at (see border post list below): South Africa/Botswana: Boshoek; Bray; Derdepoort/Sikwane; Gemsbok; Groblersbrug/Martin's Drift; Kopfontein/Tlokweng; Makgobistad; McCarthysrust; Middelputs; Makopong; Platjan/Baine's Drift; Pontdrift/Mashatu; Ramatlabama; Skilpadshek/Pioneer Gate; Stockpoort/Parr's Halt; Swartkoppiesfontein/Ramotswa; Zanzibar. BOTSWANA-ZAMBIA: Tourists and their personal effects from points within Botswana to points within Zambia through the Botswana/Zambia border at (see border post list below); and/or tourists and their personal effects from points within Zambia to points within Botswana through the Zambia/Botswana border at (see border post list below): Botswana/ Zambia: Kazungula Ferry/Kazungula Ferry; Ferry/Kazungula Ferry. **BOTSWANA-NAMIBIA**: Tourists and their personal effects from points within Botswana to points within Namibia through the Botswana/Namibia border at (see border post list below); and/or tourists and their personal effects from points within Namibia to points within Botswana through the Namibia/Botswana border at (see border post list below): Botswana/Namibia: Ngoma Bridge/Ngoma; Shakawe/Muhembo; Buitepos/Mamuno. NAMIBIA-ZAMBIA: Tourists and their personal effects from points within Namibia to points within Zambia through the Namibia/Zambia border at (see border post list below); and/or tourists and their personal effects from points within Zambia to points within Namibia through the Zambia/Namibia border at (see border post list below): Namibia/Zambia: Katima Mulilo/Sesheke. SOUTH AFRICA-NAMIBIA: Tourists and their personal effects from points within South Africa to points within Namibia through the RSA/Namibia border at: (see border post list below); and/or tourists and their personal effects from points within Namibia to points within South Africa through the Namibia/RSA border at (see border post list below): South Africa/Namibia: Klein Menasse/Rietfontein; Nakop/Ariamsvlei; Noenieput; Onseepkans/Velloorsdrift; Vioolsdrift/Noordoewer; Mata-Mata (Tourist use only); Welverdiend; Sendelingsdrif (Tourist use only). SOUTH AFRICA-LESOTHO: Tourists and their personal effects from points within South Africa to points within Lesotho through the RSA/Lesotho border at: (see border post list below); and/or tourists and their personal effects from points within Lesotho to points within South Africa through the Lesotho/RSA border at (see border post list below): South Africa/Lesotho: Caledonspoort; Ficksburg Bridge/Maputsoe; Makhaleen Bridge; Maseru Bridge; Monantsa's Pass; Ongeluksnek; Peka Bridge; Qacha's Nek; Ramatseliso's Gate; Sani Pass; Sepapu's Gate; Bushman's Nek/Nkonkoana; Tele Bridge; Van Rooyen's Gate/Mafeteng. General Condition: Any tour conducted in terms of this permit and route description must start and/or end within the Republic of South Africa.

O.P. 875467(2) CULLINAN HOLDINGS LTD I.N. 190200180806(3) Regions: Republic Of South Africa - Tourism (4) P O BOX 340 HAZYVIEW 1242(5) **New Permit**(6) 1 x 11 passenger Micro bus(7) **SOUTH** AFRICA-SWAZILAND: Tourists and their personal effects from points within South Africa to points within Swaziland through the RSA/Swaziland border at (see list below); and/or tourists from points within Swaziland to points within South Africa through the Swaziland/RSA border at (see border post list below): South Africa/Swaziland: Mananga Border Gate; Jeppe's Reef/Matsamo; Josefsdal/Bulembu;Oshoek/Ngwenya; Waverley/Lunatsi; Nerston/Sandlane; Houtkop; Bothashoop/Gege; Onverwacht/Salitje; Mahamba; Emahlathini/Sicunusa; Golela/Lavumisa. SWAZILAND - MOZAMBIQUE: Tourists and their personal effects from points within Swaziland to points within Mozambique through the Swaziland/Mozambique border at border post (see list below); and/or tourists and their personal effects from points within Mozambique to points within Swaziland through the Mozambique/Swaziland border at (see border post list below): Swaziland/Mozambique: Lomahasha/Namaacha; Mhlumeni/Goba Fronteira. **MOZAMBIQUE-MALAWI**: Tourists and their personal effects from points within Mozambique to points within Malawi through the Mozambique/Malawi border at (see border post list below); and/or tourists and their personal effects from points within Malawi to points within Mozambique through the Malawi/Mozambique border at (see border below): Mozambique/Malawi: Ulongwe/Dedza; Zobue/Mwanza; post list Milange/Mulanje; Mandimba/Chiponde. MOZAMBIQUE-ZIMBABWE: Tourists and their personal effects from points within Mozambique to points within Zimbabwe through the Mozambique/Zimbabwe border at (see border post list below); and/or tourists and their personal effects from points within Zimbabwe to points within Mozambique through the Mozambique/Zimbabwe border at: (see border post list below): Mozambique/Zimbabwe: Chicualacuala/Sango; Espungabera/Mount Selinda; Machipanda/Forbes-Mutare; Rotanda/Cashel; Cochemane/Nyamapanda; Mukumbura/Mukumbura; Zomba/Kanyemba. SOUTH AFRICA-MOZAMBIQUE: Tourists and their personal effects from points within South Africa to points within Mozambique through the RSA/Mozambique border at (see border post list below); and/or tourists and their personal effects from points within Mozambique to points within South Africa through the Mozambique/RSA border at (see border post list below): South Africa/Mozambique: Lebombo/Ressano Garcia; Kosi Bay (Tourist use only); Giriyondo (Tourist use only); Pafuri (Tourist use only). SOUTH AFRICA-ZIMBABWE: Tourists and their personal effects from points within South Africa to points within Zimbabwe through the RSA/Zimbabwe border at (see border post list below); and/or tourists and their personal effects from points within Zimbabwe to points within South Africa through the Zimbabwe/RSA border at (see border post list below): South Africa/Zimbabwe: Beit Bridge/Beit Bridge. **ZIMBABWE-ZAMBIA:** Tourists and their personal effects from points within Zimbabwe to points within Zambia through the Zimbabwe/Zambia border at (see border post list below); and/or tourists and their personal effects from points within Zambia to points within Zimbabwe through the Zambia/Zimbabwe border at (see border post list below): Zimbabwe/Zambia: Victoria Falls/Livingstone; Kariba; Chirundu. ZAMBIA-MALAWI: Tourists and their personal effects from points within Zambia to points within Malawi through the Zambia/Malawi border at (see border post list below); and/or tourists and their personal effects from points within Malawi to points within Zambia through the Malawi/Zambia border at (see border post list below): Zambia/Malawi: Chipata/Mchinji: Chitipa/Nyika Plateau. ZIMBABWE-BOTSWANA: Tourists and their personal effects from points within Zimbabwe to points within Botswana through the Zimbabwe/Botswana border at (see border post list below); and/or tourists and their personal effects from points within Botswana to points within Zimbabwe through the Botswana/Zimbabwe border at (see border post list below): Zimbabwe/Botswana: Kazungula/Kazungula Road; Pandamatenga; Plumtree/Ramokawebana. SOUTH AFRICA-BOTSWANA: Tourists and their personal effects from points within South Africa to points within Botswana through the RSA/Botswana border at (see border post list below); and/or tourists and their personal effects from points within Botswana to points within South Africa through the Botswana/RSA border at (see border post list below): South Africa/Botswana: Boshoek; Bray; Derdepoort/Sikwane; Gemsbok; Groblersbrug/Martin's Drift; Kopfontein/Tlokweng; Makgobistad; McCarthysrust; Middelputs; Makopong; Platjan/Baine's Drift; Pontdrift/Mashatu; Ramatlabama; Skilpadshek/Pioneer Gate; Stockpoort/Parr's Halt; Swartkoppiesfontein/Ramotswa; Zanzibar. BOTSWANA-ZAMBIA: Tourists and their personal effects from points within Botswana to points within Zambia through the Botswana/Zambia border at (see border post list below); and/or tourists and their personal effects from points within Zambia to points within Botswana through the Zambia/Botswana border at (see border post list below): Botswana/ Zambia: Kazungula Ferry/Kazungula Ferry. **BOTSWANA-NAMIBIA**: Tourists and their personal effects from points within Botswana to points within Namibia through the Botswana/Namibia border at (see border post list below); and/or tourists and their personal effects from points within Namibia to points within Botswana through the Namibia/Botswana border at (see border post list below): Botswana/Namibia: Ngoma Bridge/Ngoma; Shakawe/Muhembo; Buitepos/Mamuno. **NAMIBIA-ZAMBIA**: Tourists and their personal effects from points within Namibia to points within Zambia through the Namibia/Zambia border at (see border post list below); and/or tourists and their personal effects from points within Zambia to points within Namibia through the Zambia/Namibia border at (see border post list below): Namibia/Zambia: Katima Mulilo/Sesheke. SOUTH AFRICA-NAMIBIA: Tourists and their personal effects from points within South Africa to points within Namibia through the RSA/Namibia border at: (see border post list below); and/or tourists and their personal effects from points within Namibia to points within South Africa through the Namibia/RSA border at (see border post list below): South Africa/Namibia: Klein Menasse/Rietfontein; Nakop/Ariamsvlei; Noenieput; Onseepkans/Velloorsdrift; Vioolsdrift/Noordoewer; Mata-Mata (Tourist use only); Welverdiend; Sendelingsdrif (Tourist use only). SOUTH AFRICA-LESOTHO: Tourists and

their personal effects from points within South Africa to points within Lesotho through the RSA/Lesotho border at: (see border post list below); and/or tourists and their personal effects from points within Lesotho to points within South Africa through the Lesotho/RSA border at (see border post list below): South Africa/Lesotho: Caledonspoort; Ficksburg Bridge/Maputsoe; Makhaleen Bridge; Maseru Bridge; Monantsa's Pass; Ongeluksnek; Peka Bridge; Qacha's Nek; Ramatseliso's Gate; Sani Pass; Sepapu's Gate; Bushman's Nek/Nkonkoana; Tele Bridge; Van Rooyen's Gate/Mafeteng. General Condition: Any tour conducted in terms of this permit and route description must start and/or end within the Republic of South Africa.

O.P. 875470(2) CULLINAN HOLDINGS LTD I.N. 190200180806(3) Regions: Republic OF South Africa -Tourism (4) P O BOX 340 HAZYVIEW 1242(5) New Permit(6) 1 x 7 passenger Other (truck)(7) SOUTH AFRICA-SWAZILAND: Tourists and their personal effects from points within South Africa to points within Swaziland through the RSA/Swaziland border at (see list below); and/or tourists from points within Swaziland to points within South Africa through the Swaziland/RSA border at (see border post list below): South Africa/Swaziland: Mananga Border Gate; Jeppe's Reef/Matsamo; Josefsdal/Bulembu;Oshoek/Ngwenya; Waverley/Lunatsi; Nerston/Sandlane; Houtkop; Bothashoop/Gege; Onverwacht/Salitje; Mahamba; Emahlathini/Sicunusa; Golela/Lavumisa. SWAZILAND - MOZAMBIQUE: Tourists and their personal effects from points within Swaziland to points within Mozambique through the Swaziland/Mozambique border at border post (see list below); and/or tourists and their personal effects from points within Mozambique to points within Swaziland through the Mozambique/Swaziland border at (see border post list below): Swaziland/Mozambique: Lomahasha/Namaacha; Mhlumeni/Goba Fronteira. **MOZAMBIQUE-MALAWI**: Tourists and their personal effects from points within Mozambique to points within Malawi through the Mozambique/Malawi border at (see border post list below); and/or tourists and their personal effects from points within Malawi to points within Mozambique through the Malawi/Mozambique border at (see border list below): Mozambique/Malawi: Ulongwe/Dedza; Zobue/Mwanza; Milange/Mulanje; post. Mandimba/Chiponde. MOZAMBIQUE-ZIMBABWE: Tourists and their personal effects from points within Mozambique to points within Zimbabwe through the Mozambique/Zimbabwe border at (see border post list below); and/or tourists and their personal effects from points within Zimbabwe to points within Mozambique through the Mozambique/Zimbabwe border at: (see border post list below): Mozambique/Zimbabwe: Chicualacuala/Sango; Espungabera/Mount Selinda; Machipanda/Forbes-Mutare; Rotanda/Cashel; Cochemane/Nyamapanda; Mukumbura/Mukumbura; Zomba/Kanvemba. SOUTH AFRICA-MOZAMBIQUE: Tourists and their personal effects from points within South Africa to points within Mozambique through the RSA/Mozambique border at (see border post list below); and/or tourists and their personal effects from points within Mozambique to points within South Africa through the Mozambique/RSA border at (see border post list below): South Africa/Mozambique: Lebombo/Ressano Garcia; Kosi Bay (Tourist use only); Giriyondo (Tourist use only); Pafuri (Tourist use only). SOUTH AFRICA-ZIMBABWE: Tourists and their personal effects from points within South Africa to points within Zimbabwe through the RSA/Zimbabwe border at (see border post list below); and/or tourists and their personal effects from points within Zimbabwe to points within South Africa through the Zimbabwe/RSA border at (see border post list below): South Africa/Zimbabwe: Beit Bridge/Beit Bridge. **ZIMBABWE-ZAMBIA:** Tourists and their personal effects from points within Zimbabwe to points within Zambia through the Zimbabwe/Zambia border at (see border post list below); and/or tourists and their personal effects from points within Zambia to points within Zimbabwe through the Zambia/Zimbabwe border at (see border post list below): Zimbabwe/Zambia: Victoria Falls/Livingstone; Kariba; Chirundu. ZAMBIA-MALAWI: Tourists and their personal effects from points within Zambia to points within Malawi through the Zambia/Malawi border at (see border post list below); and/or tourists and their personal effects from points within Malawi to points within Zambia through the Malawi/Zambia border at (see border post list below): Zambia/Malawi: Chipata/Mchinji: Chitipa/Nyika Plateau. ZIMBABWE-BOTSWANA: Tourists and their personal effects from points within Zimbabwe to points within Botswana through the Zimbabwe/Botswana border at (see border post list below); and/or tourists and their personal effects from points within Botswana to points within Zimbabwe through the Botswana/Zimbabwe border at (see border post list below): Zimbabwe/Botswana: Kazungula/Kazungula Road; Pandamatenga; Plumtree/Ramokawebana. SOUTH AFRICA-BOTSWANA: Tourists and their personal effects from points within South Africa to points within Botswana through the RSA/Botswana border at (see border post list below); and/or tourists and their personal effects from points within Botswana to points within South Africa through the Botswana/RSA border at (see border post list below): South Africa/Botswana: Boshoek; Bray; Derdepoort/Sikwane; Gemsbok; Groblersbrug/Martin's Drift; Kopfontein/Tlokweng; Makgobistad; McCarthysrust; Middelputs; Makopong; Platjan/Baine's Drift; Pontdrift/Mashatu; Ramatlabama; Skilpadshek/Pioneer Gate; Stockpoort/Parr's Halt; Swartkoppiesfontein/Ramotswa; Zanzibar. BOTSWANA-ZAMBIA: Tourists and their personal effects from points within Botswana to points within Zambia through the Botswana/Zambia border at (see border post list below); and/or tourists and their personal effects from points within Zambia to points within Botswana through the Zambia/Botswana border at (see border post list below): Botswana/ Zambia: Kazungula Ferry/Kazungula Ferry. BOTSWANA-NAMIBIA: Tourists and their personal effects from points within Botswana to points within Namibia through the Botswana/Namibia border at (see border post list below); and/or tourists and their personal effects from points within Namibia to points within Botswana through the Namibia/Botswana border at (see border post list below): Botswana/Namibia: Ngoma Bridge/Ngoma; Shakawe/Muhembo; Buitepos/Mamuno. NAMIBIA-ZAMBIA: Tourists and their personal effects from points within Namibia to points within Zambia through

the Namibia/Zambia border at (see border post list below); and/or tourists and their personal effects from points within Zambia to points within Namibia through the Zambia/Namibia border at (see border post list below): Namibia/Zambia: Katima Mulilo/Sesheke. SOUTH AFRICA-NAMIBIA: Tourists and their personal effects from points within South Africa to points within Namibia through the RSA/Namibia border at: (see border post list below); and/or tourists and their personal effects from points within Namibia to points within South Africa through the Namibia/RSA border at (see border post list below): South Africa/Namibia: Klein Menasse/Rietfontein; Nakop/Ariamsvlei; Noenieput; Onseepkans/Velloorsdrift; Vioolsdrift/Noordoewer; Mata-Mata (Tourist use only); Welverdiend; Sendelingsdrif (Tourist use only). SOUTH AFRICA-LESOTHO: Tourists and their personal effects from points within South Africa to points within Lesotho through the RSA/Lesotho border at: (see border post list below); and/or tourists and their personal effects from points within South Africa to points within Lesotho through the RSA/Lesotho border at: (see border post list below); and/or tourists and their personal effects from points within South Africa through the Lesotho/RSA border at (see border post list below); and/or tourists and their personal effects from points within South Africa through the Lesotho/RSA border at (see border post list below); and/or tourists and their personal effects from points within South Africa through the Lesotho/RSA border at (see border post list below); and/or tourists and their personal effects; below): South Africa/Lesotho: Caledonspoort; Ficksburg Bridge/Maputsoe; Makhaleen Bridge; Maseru Bridge; Monantsa's Pas; Ongeluksnek; Peka Bridge; Qacha's Nek; Ramatseliso's Gate; Sani Pass; Sepapu's Gate; Bushman's Nek/Nkonkoana; Tele Bridge; Van Rooyen's Gate/Mafeteng. General Condition: Any tour conducted in terms of this permit and route description must start and/or end within the Republic of South Africa.

O.P. 875479(2) CULLINAN HOLDINGS LTD I.N. 190200180806(3) Regions: Republic Of South Africa -Tourism (4) P O BOX 340 HAZYVIEW 1242(5) New Permit(6) 1 x 7 passenger Other (truck)(7) SOUTH AFRICA-SWAZILAND: Tourists and their personal effects from points within South Africa to points within Swaziland through the RSA/Swaziland border at (see list below); and/or tourists from points within Swaziland to points within South Africa through the Swaziland/RSA border at (see border post list below): South Africa/Swaziland: Mananga Border Gate; Jeppe's Reef/Matsamo; Josefsdal/Bulembu;Oshoek/Ngwenya; Waverley/Lunatsi; Nerston/Sandlane; Houtkop; Bothashoop/Gege; Onverwacht/Salitje; Mahamba; Emahlathini/Sicunusa; Golela/Lavumisa. SWAZILAND - MOZAMBIQUE: Tourists and their personal effects from points within Swaziland to points within Mozambique through the Swaziland/Mozambique border at border post (see list below); and/or tourists and their personal effects from points within Mozambique to points within Swaziland through the Mozambique/Swaziland border at (see border post list below): Swaziland/Mozambique: Lomahasha/Namaacha; Mhlumeni/Goba Fronteira. **MOZAMBIQUE-MALAWI**: Tourists and their personal effects from points within Mozambique to points within Malawi through the Mozambique/Malawi border at (see border post list below); and/or tourists and their personal effects from points within Malawi to points within Mozambique through the Malawi/Mozambique border at (see border post list below): Mozambique/Malawi: Ulongwe/Dedza; Zobue/Mwanza; Milange/Mulanje; Mandimba/Chiponde. MOZAMBIQUE-ZIMBABWE: Tourists and their personal effects from points within Mozambique to points within Zimbabwe through the Mozambique/Zimbabwe border at (see border post list below); and/or tourists and their personal effects from points within Zimbabwe to points within Mozambique through the Mozambique/Zimbabwe border at: (see border post list below): Mozambique/Zimbabwe: Chicualacuala/Sango; Espungabera/Mount Selinda; Machipanda/Forbes-Mutare; Rotanda/Cashel; Cochemane/Nyamapanda; Mukumbura/Mukumbura; Zomba/Kanyemba. SOUTH AFRICA-MOZAMBIQUE: Tourists and their personal effects from points within South Africa to points within Mozambique through the RSA/Mozambique border at (see border post list below); and/or tourists and their personal effects from points within Mozambique to points within South Africa through the Mozambique/RSA border at (see border post list below): South Africa/Mozambique: Lebombo/Ressano Garcia; Kosi Bay (Tourist use only); Giriyondo (Tourist use only); Pafuri (Tourist use only). SOUTH AFRICA-ZIMBABWE: Tourists and their personal effects from points within South Africa points within Zimbabwe through the RSA/Zimbabwe border at (see border post list below); and/or tourists and their personal effects from points within Zimbabwe to points within South Africa through the Zimbabwe/RSA border at (see border post list below): South Africa/Zimbabwe: Beit Bridge/Beit Bridge. **ZIMBABWE-ZAMBIA**: Tourists and their personal effects from points within Zimbabwe to points within Zambia through the Zimbabwe/Zambia border at (see border post list below); and/or tourists and their personal effects from points within Zambia to points within Zimbabwe through the Zambia/Zimbabwe border at (see border post list below): Zimbabwe/Zambia: Victoria Falls/Livingstone; Kariba; Chirundu. ZAMBIA-MALAWI: Tourists and their personal effects from points within Zambia to points within Malawi through the Zambia/Malawi border at (see border post list below); and/or tourists and their personal effects from points within Malawi to points within Zambia through the Malawi/Zambia border at (see border post list below): Zambia/Malawi: Chipata/Mchinji: Chitipa/Nyika Plateau. ZIMBABWE-BOTSWANA: Tourists and their personal effects from points within Zimbabwe to points within Botswana through the Zimbabwe/Botswana border at (see border post list below); and/or tourists and their personal effects from points within Botswana to points within Zimbabwe through the Botswana/Zimbabwe border at (see border post list below): Zimbabwe/Botswana: Kazungula/Kazungula Road; Pandamatenga; Plumtree/Ramokawebana. SOUTH AFRICA-BOTSWANA: Tourists and their personal effects from points within South Africa to points within Botswana through the RSA/Botswana border at (see border post list below); and/or tourists and their personal effects from points within Botswana to points within South Africa through the Botswana/RSA border at (see border post list below): South Africa/Botswana: Boshoek; Bray; Derdepoort/Sikwane; Gemsbok; Groblersbrug/Martin's Drift; Kopfontein/Tlokweng; Makgobistad; McCarthysrust; Middelputs; Makopong; Platjan/Baine's Drift; Pontdrift/Mashatu; Ramatlabama; Skilpadshek/Pioneer Gate; Stockpoort/Parr's Halt; Swartkoppiesfontein/Ramotswa; Zanzibar. BOTSWANA-ZAMBIA: Tourists and their personal effects from points within Botswana to points within

Zambia through the Botswana/Zambia border at (see border post list below); and/or tourists and their personal effects from points within Zambia to points within Botswana through the Zambia/Botswana border at (see border post list below): Botswana/ Zambia: Kazungula Ferry/Kazungula Ferry; Ferry/Kazungula Ferry. **BOTSWANA-NAMIBIA**: Tourists and their personal effects from points within Botswana to points within Namibia through the Botswana/Namibia border at (see border post list below); and/or tourists and their personal effects from points within Namibia to points within Botswana through the Namibia/Botswana border at (see border post list below): Botswana/Namibia: Ngoma Bridge/Ngoma; Shakawe/Muhembo; Buitepos/Mamuno. NAMIBIA-ZAMBIA: Tourists and their personal effects from points within Namibia to points within Zambia through the Namibia/Zambia border at (see border post list below); and/or tourists and their personal effects from points within Zambia to points within Namibia through the Zambia/Namibia border at (see border post list below): Namibia/Zambia: Katima Mulilo/Sesheke. SOUTH AFRICA-NAMIBIA: Tourists and their personal effects from points within South Africa to points within Namibia through the RSA/Namibia border at: (see border post list below); and/or tourists and their personal effects from points within Namibia to points within South Africa through the Namibia/RSA border at (see border post list below): South Africa/Namibia: Klein Menasse/Rietfontein; Nakop/Ariamsvlei; Noenieput; Onseepkans/Velloorsdrift; Vioolsdrift/Noordoewer; Mata-Mata (Tourist use only); Welverdiend; Sendelingsdrif (Tourist use only). SOUTH AFRICA-LESOTHO: Tourists and their personal effects from points within South Africa to points within Lesotho through the RSA/Lesotho border at: (see border post list below); and/or tourists and their personal effects from points within Lesotho to points within South Africa through the Lesotho/RSA border at (see border post list below): South Africa/Lesotho: Caledonspoort; Ficksburg Bridge/Maputsoe; Makhaleen Bridge; Maseru Bridge; Monantsa's Pass; Ongeluksnek; Peka Bridge; Qacha's Nek; Ramatseliso's Gate; Sani Pass; Sepapu's Gate; Bushman's Nek/Nkonkoana; Tele Bridge; Van Rooyen's Gate/Mafeteng. General Condition: Any tour conducted in terms of this permit and route description must start and/or end within the Republic of South Africa.

O.P. 875482(2) CULLINAN HOLDINGS LTD I.N. 190200180806(3) Regions: Republic Of South Africa -Tourism (4) P O BOX 340 HAZYVIEW 1242(5) New Permit(6) 1 x 14 passenger Micro bus(7) SOUTH AFRICA-SWAZILAND: Tourists and their personal effects from points within South Africa to points within Swaziland through the RSA/Swaziland border at (see list below); and/or tourists from points within Swaziland to points within South Africa through the Swaziland/RSA border at (see border post list below): South Africa/Swaziland: Mananga Border Gate; Jeppe's Reef/Matsamo; Josefsdal/Bulembu;Oshoek/Ngwenya; Waverley/Lunatsi; Nerston/Sandlane; Houtkop; Bothashoop/Gege; Onverwacht/Salitje; Mahamba; Emahlathini/Sicunusa; Golela/Lavumisa. SWAZILAND - MOZAMBIQUE: Tourists and their personal effects from points within Swaziland to points within Mozambique through the Swaziland/Mozambique border at border post (see list below); and/or tourists and their personal effects from points within Mozambique to points within Swaziland through the Mozambique/Swaziland border at (see border post list below): Swaziland/Mozambique: Lomahasha/Namaacha; Mhlumeni/Goba Fronteira. **MOZAMBIQUE-MALAWI**: Tourists and their personal effects from points within Mozambique to points within Malawi through the Mozambique/Malawi border at (see border post list below); and/or tourists and their personal effects from points within Malawi to points within Mozambique through the Malawi/Mozambique border at (see border post list below): Mozambique/Malawi: Ulongwe/Dedza; Zobue/Mwanza; Milange/Mulanje; Mandimba/Chiponde. MOZAMBIQUE-ZIMBABWE: Tourists and their personal effects from points within Mozambique to points within Zimbabwe through the Mozambique/Zimbabwe border at (see border post list below); and/or tourists and their personal effects from points within Zimbabwe to points within Mozambique through the Mozambique/Zimbabwe border at: (see border post list below): Mozambique/Zimbabwe: Chicualacuala/Sango; Espungabera/Mount Selinda; Machipanda/Forbes-Mutare; Rotanda/Cashel; Cochemane/Nyamapanda; Mukumbura/Mukumbura; Zomba/Kanyemba. SOUTH AFRICA-MOZAMBIQUE: Tourists and their personal effects from points within South Africa to points within Mozambique through the RSA/Mozambique border at (see border post list below); and/or tourists and their personal effects from points within Mozambique to points within South Africa through the Mozambique/RSA border at (see border post list below): South Africa/Mozambique: Lebombo/Ressano Garcia; Kosi Bay (Tourist use only); Giriyondo (Tourist use only); Pafuri (Tourist use only). SOUTH AFRICA-ZIMBABWE: Tourists and their personal effects from points within South Africa to points within Zimbabwe through the RSA/Zimbabwe border at (see border post list below); and/or tourists and their personal effects from points within Zimbabwe to points within South Africa through the Zimbabwe/RSA border at (see border post list below): South Africa/Zimbabwe: Beit Bridge/Beit Bridge. ZIMBABWE-ZAMBIA: Tourists and their personal effects from points within Zimbabwe to points within Zambia through the Zimbabwe/Zambia border at (see border post list below); and/or tourists and their personal effects from points within Zambia to points within Zimbabwe through the Zambia/Zimbabwe border at (see border post list below): Zimbabwe/Zambia: Victoria Falls/Livingstone; Kariba; Chirundu. ZAMBIA-MALAWI: Tourists and their personal effects from points within Zambia to points within Malawi through the Zambia/Malawi border at (see border post list below); and/or tourists and their personal effects from points within Malawi to points within Zambia through the Malawi/Zambia border at (see border post list below): Zambia/Malawi: Chipata/Mchinji: Chitipa/Nyika Plateau. ZIMBABWE-BOTSWANA: Tourists and their personal effects from points within Zimbabwe to points within Botswana through the Zimbabwe/Botswana border at (see border post list below); and/or tourists and their personal effects from points within Botswana to points within Zimbabwe through the Botswana/Zimbabwe border at (see border post list

below): Zimbabwe/Botswana: Kazungula/Kazungula Road; Pandamatenga; Plumtree/Ramokawebana. SOUTH AFRICA-BOTSWANA: Tourists and their personal effects from points within South Africa to points within Botswana through the RSA/Botswana border at (see border post list below); and/or tourists and their personal effects from points within Botswana to points within South Africa through the Botswana/RSA border at (see border post list below): South Africa/Botswana: Boshoek; Bray; Derdepoort/Sikwane; Gemsbok; Groblersbrug/Martin's Drift; Kopfontein/Tlokweng; Makgobistad; McCarthysrust; Middelputs; Makopong; Platjan/Baine's Drift; Pontdrift/Mashatu; Ramatlabama; Skilpadshek/Pioneer Gate; Stockpoort/Parr's Halt; Swartkoppiesfontein/Ramotswa; Zanzibar. BOTSWANA-ZAMBIA: Tourists and their personal effects from points within Botswana to points within Zambia through the Botswana/Zambia border at (see border post list below); and/or tourists and their personal effects from points within Zambia to points within Botswana through the Zambia/Botswana border at (see border post list below): Botswana/ Zambia: Kazungula Ferry/Kazungula Ferry. **BOTSWANA-NAMIBIA:** Tourists and their personal effects from points within Botswana to points within Namibia through the Botswana/Namibia border at (see border post list below); and/or tourists and their personal effects from points within Namibia to points within Botswana through the Namibia/Botswana border at (see border post list below): Botswana/Namibia: Ngoma Bridge/Ngoma; Shakawe/Muhembo; Buitepos/Mamuno. **NAMIBIA-ZAMBIA**: Tourists and their personal effects from points within Namibia to points within Zambia through the Namibia/Zambia border at (see border post list below); and/or tourists and their personal effects from points within Zambia to points within Namibia through the Zambia/Namibia border at (see border post list below): Namibia/Zambia: Katima Mulilo/Sesheke. SOUTH AFRICA-NAMIBIA: Tourists and their personal effects from points within South Africa to points within Namibia through the RSA/Namibia border at: (see border post list below); and/or tourists and their personal effects from points within Namibia to points within South Africa through the Namibia/RSA border at (see border post list below): South Africa/Namibia: Klein Menasse/Rietfontein; Nakop/Ariamsvlei; Noenieput; Onseepkans/Velloorsdrift; Vioolsdrift/Noordoewer; Mata-Mata (Tourist use only); Welverdiend; Sendelingsdrif (Tourist use only). SOUTH AFRICA-LESOTHO: Tourists and their personal effects from points within South Africa to points within Lesotho through the RSA/Lesotho border at: (see border post list below); and/or tourists and their personal effects from points within Lesotho to points within South Africa through the Lesotho/RSA border at (see border post list below): South Africa/Lesotho: Caledonspoort; Ficksburg Bridge/Maputsoe; Makhaleen Bridge; Maseru Bridge; Monantsa's Pass; Ongeluksnek; Peka Bridge; Qacha's Nek; Ramatseliso's Gate; Sani Pass; Sepapu's Gate; Bushman's Nek/Nkonkoana; Tele Bridge; Van Rooyen's Gate/Mafeteng. General Condition: Any tour conducted in terms of this permit and route description must start and/or end within the Republic of South Africa.

O.P. 875504(2) E COACHES & TOURS CC T/A E COACHES I.N. 199605735023 (3) Regions: Republic Of South Africa - Tourism (4) PO BOX 957 WHITE RIVER 1240(5) New Permit(6) 1 x 21 passenger Midi-Bus(7) SOUTH AFRICA-SWAZILAND: Tourists and their personal effects from points within South Africa to points within Swaziland through the RSA/Swaziland border at (see list below); and/or tourists from points within Swaziland to points within South Africa through the Swaziland/RSA border at (see border post list below): South Africa/Swaziland: Mananga Border Gate; Jeppe's Reef/Matsamo; Josefsdal/Bulembu;Oshoek/Ngwenya; Waverley/Lunatsi; Nerston/Sandlane; Houtkop; Bothashoop/Gege; Onverwacht/Salitje; Mahamba; Emahlathini/Sicunusa; Golela/Lavumisa. SWAZILAND -MOZAMBIQUE: Tourists and their personal effects from points within Swaziland to points within Mozambique through the Swaziland/Mozambique border at border post (see list below); and/or tourists and their personal effects from points within Mozambique to points within Swaziland through the Mozambique/Swaziland border at (see border post list below): Swaziland/Mozambique: Lomahasha/Namaacha; Mhlumeni/Goba Fronteira. **MOZAMBIQUE-MALAWI:** Tourists and their personal effects from points within Mozambique to points within Malawi through the Mozambique/Malawi border at (see border post list below); and/or tourists and their personal effects from points within Malawi to points within Mozambique through the Malawi/Mozambique border at (see border Mozambique/Malawi: Ulongwe/Dedza; Zobue/Mwanza; list below): Milange/Mulanje; post Mandimba/Chiponde. MOZAMBIQUE-ZIMBABWE: Tourists and their personal effects from points within Mozambique to points within Zimbabwe through the Mozambique/Zimbabwe border at (see border post list below); and/or tourists and their personal effects from points within Zimbabwe to points within Mozambique through the Mozambique/Zimbabwe border at: (see border post list below): Mozambique/Zimbabwe: Chicualacuala/Sango; Espungabera/Mount Selinda; Machipanda/Forbes-Mutare; Rotanda/Cashel; Cochemane/Nyamapanda; Mukumbura/Mukumbura; Zomba/Kanyemba. **SOUTH AFRICA-**MOZAMBIQUE: Tourists and their personal effects from points within South Africa to points within Mozambique through the RSA/Mozambique border at (see border post list below); and/or tourists and their personal effects from points within Mozambique to points within South Africa through the Mozambique/RSA border at (see border post list below): South Africa/Mozambique: Lebombo/Ressano Garcia; Kosi Bay (Tourist use only); Giriyondo (Tourist use only); Pafuri (Tourist use only). SOUTH AFRICA-ZIMBABWE: Tourists and their personal effects from points within South Africa to points within Zimbabwe through the RSA/Zimbabwe border at (see border post list below); and/or tourists and their personal effects from points within Zimbabwe to points within South Africa through the Zimbabwe/RSA border at (see border post list below): South Africa/Zimbabwe: Beit Bridge/Beit Bridge. ZIMBABWE-ZAMBIA: Tourists and their personal effects from points within Zimbabwe to points within Zambia through the Zimbabwe/Zambia border at (see border post list below); and/or tourists and their personal effects from points within Zambia to points within Zimbabwe through the Zambia/Zimbabwe border at (see border post list below): Zimbabwe/Zambia: Victoria Falls/Livingstone; Kariba; Chirundu. ZAMBIA-MALAWI: Tourists and their personal effects from points within Zambia to points within Malawi through the Zambia/Malawi border at (see border list below); and/or tourists and their personal effects from points within Malawi to points post within Zambia through the Malawi/Zambia border at (see border post list below): Zambia/Malawi: Chipata/Mchinji: Chitipa/Nyika Plateau. ZIMBABWE-BOTSWANA: Tourists and their personal effects from points within Zimbabwe to points within Botswana through the Zimbabwe/Botswana border at (see border post list below); and/or tourists and their personal effects from points within Botswana to points within Zimbabwe through the Botswana/Zimbabwe border at (see border post list below): Zimbabwe/Botswana: Kazungula/Kazungula Road; Pandamatenga; Plumtree/Ramokawebana. SOUTH AFRICA-BOTSWANA: Tourists and their personal effects from points within South Africa to points within Botswana through the RSA/Botswana border at (see border post list below); and/or tourists and their personal effects from points within Botswana to points within South Africa through the Botswana/RSA border at (see border post list below): South Africa/Botswana: Boshoek; Bray; Derdepoort/Sikwane; Gemsbok; Groblersbrug/Martin's Drift; Kopfontein/Tlokweng; Makgobistad; McCarthysrust; Middelputs; Makopong; Platjan/Baine's Drift; Pontdrift/Mashatu; Ramatlabama; Skilpadshek/Pioneer Gate; Stockpoort/Parr's Halt; Swartkoppiesfontein/Ramotswa; Zanzibar. BOTSWANA-ZAMBIA: Tourists and their personal effects from points within Botswana to points within Zambia through the Botswana/Zambia border at (see border post list below); and/or tourists and their personal effects from points within Zambia to points within Botswana through the Zambia/Botswana border at (see border post list below): Botswana/ Zambia: Kazungula Zambia/Botswana border at (see border post list below): Botswana/ Zambia: Kazungula Ferry/Kazungula Ferry; Ferry/Kazungula Ferry. **BOTSWANA-NAMIBIA**: Tourists and their personal effects from points within Botswana to points within Namibia through the Botswana/Namibia border at (see border post list below); and/or tourists and their personal effects from points within Namibia to points within Botswana through the Namibia/Botswana border at (see border post list below): Botswana/Namibia: Ngoma Bridge/Ngoma; Shakawe/Muhembo; Buitepos/Mamuno. **NAMIBIA-ZAMBIA**: Tourists and their personal effects from points within Namibia to points within Zambia through the Namibia/Zambia border at (see border post list below); and/or tourists and their personal effects from points within Zambia to points within Namibia through the Zambia/Namibia border at (see border post list below): Namibia/Zambia: Katima Mulilo/Sesheke. SOUTH AFRICA-NAMIBIA: Tourists and their personal effects from points within South Africa to points within Namibia through the RSA/Namibia border at: (see border post list below); and/or tourists and their personal effects from points within Namibia to points within South Africa through the Namibia/RSA border at (see border post list below): South Africa/Namibia: Klein Menasse/Rietfontein; Nakop/Ariamsvlei; Noenieput; Onseepkans/Velloorsdrift; Vioolsdrift/Noordoewer; Mata-Mata (Tourist use only); Welverdiend; Sendelingsdrif (Tourist use only). SOUTH AFRICA-LESOTHO: Tourists and their personal effects from points within South Africa to points within Lesotho through the RSA/Lesotho border at: (see border post list below); and/or tourists and their personal effects from points within Lesotho to points within South Africa through the Lesotho/RSA border at (see border post list below): South Africa/Lesotho: Caledonspoort; Ficksburg Bridge/Maputsoe; Makhaleen Bridge; Maseru Bridge; Monantsa's Pass; Ongeluksnek; Peka Bridge; Qacha's Nek; Ramatseliso's Gate; Sani Pass; Sepapu's Gate; Bushman's Nek/Nkonkoana; Tele Bridge; Van Rooyen's Gate/Mafeteng. General Condition: Any tour conducted in terms of this permit and route description must start and/or end within the Republic of South Africa.

O.P. 875557(2) HLANGWANE T A I.N. 6208045563080(3) Regions: Republic of South Africa/Zimbabwe (4) C/O VAAL MAPUTO TAXI ASSOCIATION P O BOX 357 ZONE 11 SEBOKENG 1982(5) **New Permit**(6) 1 x 23 passenger Midi-Bus(7) Taxi Passengers and their personal effects from Sebokeng Taxi Rank, into Moshoeshoe Road, onto Potchefstroom road, onto the Golden highway, onto the N12 pass Johannesburg, onto the M1 North pass Polokwane, Midrand, Centurion and Pretoria, onto the N12 pass Bela-Bela, Mokopane, Polokwane, Makhado and Musina to the RSA/Zimbabwe Border at Beit Bridge Border Post, onto the A6, proceed and pass West Nicholson, Gwanda, Esigodini to Bulawayo, turn right into A5, to Gweru Bus Taxi Rank. Return via the same route in reverse. Subject to the condition that on the forward journey passengers will be picked up from Sebokeng Taxi Rank and set down at Gweru Bus Taxi Rank and that on the return journey passengers will be picked up from Gweru Bus Taxi Rank and set down at Sebokeng Taxi Rank. No intermediate passengers may be conveyed on the route.

O.P. 875573(2) MAHLANGU GN I.N. 8104041881089(3) Regions: Republic of South Africa/Zimbabwe (4) C/O VAAL MAPUTO TAXI ASSOCIATION P O BOX 357 ZONE 11 SEBOKENG 1982(5) **New Permit**(6) 1 x 16 passenger Micro bus(7) Taxi Passengers and their personal effects from Sebokeng Taxi Rank, into Moshoeshoe Road, onto Potchefstroom road, onto the Golden highway, onto the N12 pass Johannesburg, onto the M1 North pass Polokwane, Midrand, Centurion and Pretoria, onto the N1 pass Bela-Bela, Mokopane, Polokwane, Makhado and Musina to the RSA/Zimbabwe Border at Beit Bridge Border Post, onto the A6, proceed and pass West Nicholson, Gwanda, Esigodini to Bulawayo, turn right into A5, to Gweru Bus Taxi Rank. Return via the same route in reverse. Subject to the condition that on the forward journey passengers will be picked up from Sebokeng Taxi Rank and set down at Gweru Bus Taxi Rank and that on the return journey passengers will be picked up from Gweru Bus Taxi Rank and set down at Sebokeng Taxi Rank. No intermediate passengers may be conveyed on the route. **O.P. 875707**(2) MATLOKO J T/A MATLOKO TAXI I.N. 7301245682088 (3) Regions: Republic of South Africa/Zimbabwe (4) C/O JBZ TAXI ASSOCIATION PO BOX 763 BRAMLEY 2018(5) **New Permit**(6) 1 x 17 passenger Midi-Bus(7) Taxi Passengers and their personal effects from Alexandra Pan Africa Taxi Rank, into 3rd Street, into Old Pretoria Main Road, into Marlboro Drive, onto the M1 North pass Naboomspruit and Potgietersrus, onto the R35 pass Mahwereleng, Lebowa and Stellopbrug to the RSA/Botswana Border at Martinsdrift/Groblers Bridge Border Post transit Botswana via Francistown to the Botswana/Zimbabwe Border at Plumtree Border Post to Plumtree Taxi Rank. Subject to the condition that on the forward journey passengers will be picked up from Alexandra Pan Africa Taxi Rank and set down at Plumtree Taxi Rank in Zimbabwe and set down at Alexandra Pan Africa Taxi Rank. No intermediate passengers may be conveyed on the route.

O.P. 875850(2) EL VEA COACHES (PTY) LTD I.N. 201522259607(3) Regions: Republic Of South Africa - Tourism (4) P O BOX 34077 NORTHDENE DURBAN 4064(5) **New Permit**(6) 1 x 36 passenger BUS LUXURY (Above 30 Passengers)(7) SOUTH AFRICA-SWAZILAND: Tourists and their personal effects from points within South Africa to points within Swaziland through the RSA/Swaziland border at (see list below); and/or tourists from points within Swaziland to points within South Africa through the Swaziland/RSA border at (see border post list below): South Africa/Swaziland: Mananga Border Gate; Jeppe's Reef/Matsamo; Josefsdal/Bulembu;Oshoek/Ngwenya; Waverley/Lunatsi; Nerston/Sandlane; Houtkop; Bothashoop/Gege; Onverwacht/Salitje; Mahamba; Emahlathini/Sicunusa; Golela/Lavumisa. SWAZILAND - MOZAMBIQUE: Tourists and their personal effects from points within Swaziland to points within Mozambique through the Swaziland/Mozambique border at border post (see list below); and/or tourists and their personal effects from points within Mozambique to points within Swaziland through the Mozambique/Swaziland border at (see border post list below): Swaziland/Mozambique: Lomahasha/Namaacha; Mhlumeni/Goba Fronteira. **MOZAMBIQUE-MALAWI**: Tourists and their personal effects from points within Mozambique to points within Malawi through the Mozambique/Malawi border at (see border post list below); and/or tourists and their personal effects from points within Malawi to points within Mozambique through the Malawi/Mozambique border at (see border post list below): Mozambique/Malawi: Ulongwe/Dedza; Zobue/Mwanza; Milange/Mulanje; Mandimba/Chiponde. MOZAMBIQUE-ZIMBABWE: Tourists and their personal effects from points within Mozambique to points within Zimbabwe through the Mozambique/Zimbabwe border at (see border post list below); and/or tourists and their personal effects from points within Zimbabwe to points within Mozambique through the Mozambique/Zimbabwe border at: (see border post list below): Mozambique/Zimbabwe: Chicualacuala/Sango; Espungabera/Mount Selinda; Machipanda/Forbes-Rotanda/Cashel; Cochemane/Nyamapanda; Mukumbura/Mukumbura; Zomba/Kanyemba. SOUTH AFRICA-Mutare: MOZAMBIQUE: Tourists and their personal effects from points within South Africa to points within Mozambique through the RSA/Mozambique border at (see border post list below); and/or tourists and their personal effects from points within Mozambique to points within South Africa through the Mozambique/RSA border at (see border post list below): South Africa/Mozambique: Lebombo/Ressano Garcia; Kosi Bay (Tourist use only); Giriyondo (Tourist use only); Pafuri (Tourist use only). SOUTH AFRICA-ZIMBABWE: Tourists and their personal effects from points within South Africa to points within Zimbabwe through the RSA/Zimbabwe border at (see border post list below); and/or tourists and their personal effects from points within Zimbabwe to points within South Africa through the Zimbabwe/RSA border at (see border post list below): South Africa/Zimbabwe: Beit Bridge/Beit Bridge. **ZIMBABWE-ZAMBIA:** Tourists and their personal effects from points within Zimbabwe to points within Zambia through the Zimbabwe/Zambia border at (see border post list below); and/or tourists and their personal effects from points within Zambia to points within Zimbabwe through the Zambia/Zimbabwe border at (see border post list below): Zimbabwe/Zambia: Victoria Falls/Livingstone; Kariba; Chirundu. ZAMBIA-MALAWI: Tourists and their personal effects from points within Zambia to points within Malawi through the Zambia/Malawi border at (see border post list below); and/or tourists and their personal effects from points within Malawi to points within Zambia through the Malawi/Zambia border at (see border post list below): Zambia/Malawi: Chipata/Mchinji: Chitipa/Nyika Plateau. ZIMBABWE-BOTSWANA: Tourists and their personal effects from points within Zimbabwe to points within Botswana through the Zimbabwe/Botswana border at (see border post list below); and/or tourists and their personal effects from points within Botswana to points within Zimbabwe through the Botswana/Zimbabwe border at (see border post list below): Zimbabwe/Botswana: Kazungula/Kazungula Road; Pandamatenga; Plumtree/Ramokawebana. SOUTH AFRICA-BOTSWANA: Tourists and their personal effects from points within South Africa to points within Botswana through the RSA/Botswana border at (see border post list below); and/or tourists and their personal effects from points within Botswana to points within South Africa through the Botswana/RSA border at (see border post list below): South Africa/Botswana: Boshoek; Bray; Derdepoort/Sikwane; Gemsbok; Groblersbrug/Martin's Drift; Kopfontein/Tlokweng; Makgobistad; McCarthysrust; Middelputs; Makopong; Platjan/Baine's Drift; Pontdrift/Mashatu; Ramatlabama; Skilpadshek/Pioneer Gate; Stockpoort/Parr's Halt; Swartkoppiesfontein/Ramotswa; Zanzibar. BOTSWANA-ZAMBIA: Tourists and their personal effects from points within Botswana to points within Zambia through the Botswana/Zambia border at (see border post list below); and/or tourists and their personal effects from points within Zambia to points within Botswana through the Zambia/Botswana border at (see border post list below): Botswana/ Zambia: Kazungula Ferry/Kazungula Ferry. BOTSWANA-NAMIBIA: Tourists and their personal effects from points within Botswana to points within Namibia through the Botswana/Namibia border

at (see border post list below); and/or tourists and their personal effects from points within Namibia to points within Botswana through the Namibia/Botswana border at (see border post list below): Botswana/Namibia: Ngoma Bridge/Ngoma; Shakawe/Muhembo; Buitepos/Mamuno. NAMIBIA-ZAMBIA: Tourists and their personal effects from points within Namibia to points within Zambia through the Namibia/Zambia border at (see border post list below); and/or tourists and their personal effects from points within Zambia to points within Namibia through the Zambia/Namibia border at (see border post list below): Namibia/Zambia: Katima Mulilo/Sesheke. SOUTH AFRICA-NAMIBIA: Tourists and their personal effects from points within South Africa to points within Namibia through the RSA/Namibia border at: (see border post list below); and/or tourists and their personal effects from points within Namibia to points within South Africa through the Namibia/RSA border at (see border post list below): South Africa/Namibia: Klein Menasse/Rietfontein; Nakop/Ariamsvlei; Noenieput; Onseepkans/Velloorsdrift; Vioolsdrift/Noordoewer; Mata-Mata (Tourist use only); Welverdiend; Sendelingsdrif (Tourist use only). SOUTH AFRICA-LESOTHO: Tourists and their personal effects from points within South Africa to points within Lesotho through the RSA/Lesotho border at: (see border post list below); and/or tourists and their personal effects from points within Lesotho to points within South Africa through the Lesotho/RSA border at (see border post list below): South Africa/Lesotho: Caledonspoort; Ficksburg Bridge/Maputsoe; Makhaleen Bridge; Maseru Bridge; Monantsa's Pass; Ongeluksnek; Peka Bridge; Qacha's Nek; Ramatseliso's Gate; Sani Pass; Sepapu's Gate; Bushman's Nek/Nkonkoana; Tele Bridge; Van Rooyen's Gate/Mafeteng. General Condition: Any tour conducted in terms of this permit and route description must start and/or end within the Republic of South Africa.

O.P. 875912(2) GOVENE CA I.N. 7504056612181(3) Regions: Republic of South Africa/Mozambique (4) C/O BOKSBURG CROSS BORDER TAXI ASSOCIATION KIMAX BUILDING 69 MARKET STREET 1ST FLOOR 2 BOKSBURG 1460(5) **New Permit**(6) 1 x 14 passenger Micro bus(7) Taxi Passengers and their personal effects from Market Street Taxi Rank in Boksburg, onto the R21, onto the N4 pass Benoni, Springs Delmas, and Ogies, onto the N4 pass Witbank, Middelburg, Hectorspruit and Komatipoort to the RSA/Mozambique Border at Lebombo/ Ressano Garcia Border Post, onto the EN4 pass Moamba Tollgate, Matola Tollgate and Maputo, onto the EN1 pass Macia to Xai-Xai Taxi Rank. Return via the same route in reverse. Subject to the condition that on the forward journey passengers will be picked up from Market Street Taxi Rank in Boksburg and set down at Xai-Xai Taxi Rank and that on the return journey passengers will be picked up from Xai-Xai Taxi Rank and set down at Market Street Taxi Rank Street Taxi Rank in Boksburg and set conveyed on the route.

O.P. 876429(2) MATSIMBI E P I.N. 7809166082187(3) Regions: Republic of South Africa/Mozambique (4) C/O BOKSBURG CROSS BORDER TAXI ASSOCIATION KIMAX BUILDING 69 MARKET STREET 1ST FLOOR 2 BOKSBURG 1460(5) **New Permit**(6) 1 x 16 passenger Micro bus(7) Taxi Passengers and their personal effects from Market Street Taxi Rank in Boksburg, onto the R21, onto the N4 pass Benoni, Springs Delmas, Ogies, Witbank, Middelburg, Hectorspruit and Komatipoort through to the RSA/Mozambique Border at Lebombo/ Ressano Garcia Border Post, onto the EN4 pass Moamba Tollgate, Matola Tollgate and Maputo onto EN1 pass Macia, Xai-Xai, Inharrime, and Maxixe to Mabote Taxi Rank in Massinga. Return via the same route in reverse. Subject to the condition that on the forward journey passengers will be picked up from Market Street Taxi Rank in Boksburg and set down at Mabote Taxi Rank in Massinga and set down at Market Street Taxi Rank in Boksburg. No intermediate passengers may be conveyed on the route.

O.P. 876433(2) ANDRE V A I.N. 15AH31476(3) Regions: Republic of South Africa/Mozambique (4) C/O BOKSBURG CROSS BORDER TAXI ASSOCIATION KIMAX BUILDING 69 MARKET STREET 1ST FLOOR 2 BOKSBURG 1460(5) **New Permit**(6) 1 x 20 passenger Midi-Bus(7) Taxi passengers and their personal effects from Market Street Taxi Rank in Boksburg, onto the R21, onto the N12 pass Benoni, Springs, Delmas, Ogies, onto the N4 pass Witbank, Middelburg, Belfast, Machadodorp, Waterval-Boven, Ngodwana, Nelspruit, Kaapmuiden, Hectorspruit, Malelane, Hectorspruit and Komatipoort to the RSA/Mozambique border at Lebombo/Ressano Garcia border post, onto the EN4 pass Moamba Tollgate, Matola Tollgate and Maputo, onto the EN1 pass Marracuene and Bobole to Manhica Taxi Rank. Return via the same route in reverse. Subject to the condition that on the forward journey passengers will be picked up from Market Street Taxi Rank in Boksburg and set down at Manhica Taxi Rank and that on the return journey passengers will be picked up from Manhica Taxi Rank and set down at Market Street Taxi Rank in Boksburg. No intermediate passengers may be conveyed on the route.

APPLICATIONS CONCERNING OPERATING LICENCES

Particulars in respect of applications concerning operating licences and permits (as submitted to the respective Provincial Regulatory Entities/Operating Licensing Boards or the National Public Transport Regulator) indicating, firstly, the reference number, and then—

- (a) the name of the applicant;
- (b) the place where the applicant conducts his/her/its business or wishes to conduct such business, as well as his/her/its postal address;
- (c) the nature of the application, that is whether it is an application for-
 - (i) the granting of an operating licence;
 - (ii) the granting of additional authority;
 - (iii) the amendment of a route;
 - (iv) the amendment of a time-table;
 - (v) the amendment of tariffs;
 - (vi) the transfer of an operating licence or permit;
 - (vii) the change of the name of the undertaking concerned;
 - (viii) an additional vehicle with existing authorisation; or,
 - (ix) the conversion of a permit to an operating licence (conversion from radius/area based permit to route specific operating licence in case of a minibus taxi-type or scheduled service);

as well as, in the case of an application contemplated in (ii) to (ix)-

- (x) the number of the operating licence or permit concerned.
- (d) the number and type of the vehicle or vehicles, including the passenger carrying capacity of the vehicle or vehicles involved in the application;
- (e) the nature of the public transport or proposed public transport; and
- (f) the points between or the route or routes along or the area or areas within which the public transport is conducted or the proposed public transport is to be conducted,

where any of (a) to (f) above are applicable, are published below in terms of section 59 of the National Land Transport Act, 2009 (Act No. 5 of 2009).

In terms of regulation 17 (4) of the National Land Transport Regulations, 2009, written representations supporting or opposing these applications must be lodged by hand with, or sent by registered post, electronic mail (e-mail) or fax to, the Provincial Regulatory Entity/Operating Licensing Board concerned/Public Transport Regulatory Entity, in quadruplicate and lodged by hand with, or sent by registered post, e-mail or fax to, the applicant at his/her/its advertised address [see (b) above], in single copy, within 21 (twenty-one) days from the date of this publication.

AANSOEKE AANGAANDE BEDRYFSLISENSIES

Besonderhede ten opsigte van aansoeke om bedryfslisensies en permitte (soos by die onderskeie Provinsiale Reguleringsentiteite/Bedryfslisensierade of die Nasionale Openbare Vervoerreguleerder), met aanduiding van, eerstens die verwysingsnommer, en dan-

- (a) die naam van die aansoeker;
- (b) die plek waar die aansoeker sy/haar besigheid dryf of wil dryf, asook sy/haar posadres;
- (c) die aard van die aansoek, dit wil sê of dit 'n aansoek is om-
 - (i) die toestaan van 'n bedryfslisensie;
 - (ii) die toestaan van bykomende magtiging;
 - (iii) die wysiging van 'n roete;

- (iv) die wysiging van 'n tydtafel;
- (v) die wysiging van tariewe;
- (vi) die oordrag van 'n bedryfslisensie of permit;
- (vii) die verandering van die naam van die betrokke onderneming;
- (viii) 'n bykomende voertuig met bestaande magtiging; of
- (ix) die omskakeling van 'n permit in 'n bedryfslisensie (omskakeling van radius/gebiedgebaseerde permit na roetespesifieke bedryfslisensie in die geval van 'n minibus taxitipe of geskeduleerde diens);

asook in die geval van 'n aansoek in (ii) tot (ix) bedoel-

- (x) die nommer van die betrokke bedryfslisensie of permit;
- (d) die getal en tipe voertuig of voertuie, met inbegrip van die passasierdravermoë van die voertuig of voertuie wat by die aansoek betrokke is;
- (e) die aard van die openbare vervoer of voorgenome openbare vervoer; en,
- (f) die punte waartussen, die roete of roetes waaroor, of die gebied of geiede waarbinne die openbare vervoer of voorgestelde openbare vervoer onderneem word of staan te word,

waar enige van (a) tot (f) hierbo van toepassing is, word ingevolge artikel 59 van die Wet op Nasionale Landvervoer, 2009 (Wet No. 5 van 2009), hieronder gepubliseer.

Ingevolge regulasie 17 (4) van die Nasionale Landvervoerregulasies, 2009, moet skriftelike vertoë ter ondersteuning of bestryding van hierdie aansoeke, binne 21 (een-en-twintig) dae vanaf die datum van hierdie publikasie, in viervoud, óf per hand ingedien word by, óf per geregistreerde pos gestuur word aan, die betrokke Provinsiale Reguleringsentiteit/Bedryfslisensieraad of die Nasionale Openbare Vervoerreguleerder en in enkelvoud óf per hand ingedien word óf per geregistreerde pos gestuur word aan die aansoeker by sy gepubliseerde adres [kyk (b) hierbo].

GOODWOOD

Address to which representations must be submitted: The Secretary, Local Road Transportation Board, Private Bag X8, Goodwood, 7460, and the respective applicant.

Adres waarheen vertoë gerig moet word: Die Sekretaris, Plaaslike Padvervoerraad, Privaat Sak X8, Goodwood, 7460, en die betrokke applikant.

Full particulars in respect of each application are open to inspection at the Local Road Transportation Board's Office, 5 Magnolia, Valencia Park, 1201.

Volle besonderhede ten opsigte van elke aansoek lê ter insae by die Plaaslike Padvervoerraad se Kantoor, Magnolia 5, Valencia Park, 1201.

FROM/VAN: 2017/05/26 FROM/VAN: 2017/05/26 TO/TOT: 2017/05/26 TO/TOT: 2017/05/26 OP.8366306. (2) VUSANI NCAMILE PATRICK NP ID NO 7012015931080. (3) DISTRICT: GEORGE. POSTAL ADDRESS: KHAYALETHU SOUTH, P O BOX 3743, KNYSNA, 6570. (4) NEW APPLICATION. (5) 1 X 15 PASSENGERS. (6) THE CONVEYANCE OF TAXI PASSENGERS. (7) AUTHORITY: 996 KNYSNA - HORNLEE

FROM TAXI RANK AT NELSON STREET KNYSNA RIGHT INTO GEORGE STREET LEFT INTO MARKET STREET RIGHT INTO MAIN STREET PROCEED TO INTERSECTION WITH N2 RIGHT WITH TURN OFF TO HORNLEE LEFT INTO SUNRIDGE STREET LEFT INTO DAVIDSON STREET HORNLEE AND RETURN ALONG THE SAME ROUTE 997 KNYSNA - NEKKIES

FROM TAXI RANK AT NELSON STREET KNYSNA RIGHT INTO GEORGE STREET LEFT INTO MARKET STREET RIGHT INTO MAIN STREET TO INTERSECTION WITH N2 ALONG THE N2 LEFT WITH TURN OFF TO NEKKIES LEFT INTO UNION ROAD TILL DROP OFF POINT INTO NEKKIES AND RETURN ALONG THE SAME ROUTE. 998 KNYSNA - CONCORDIA (KNYSNA)

FROM TAXI RANK AT NELSON STREET KNYSNA RIGHT INTO GEORGE STREET RIGHT INTO GREY STREET STRAIGHT PASS WHITE INFORMAL SETTLEMENT TO CONCARDIA (KNYSNA) AND RETURN ALONG THE SAME ROUTE. 999 - KNYSNA - KEURHOEK

FROM TAXI RANK AT NELSON STREET KNYSNA RIGHT INTO GEORGE STREET RIGHT INTO GREY STREET LEFT INTO INTERSECTION WITH N2 ALONG N2 FOR 8KM TILL TURN OFF TO KEURHOEK SUBURB AND RETURN ALONG THE SAME ROUTE. P86 SANLAM TAXI RANK TO PORT ELIZABETH

FROM SANLAM TAXI RANK IN KNYSNA TURN LEFT TO N2 VIA PLETTENBERG BAY VIA HUMANSDORP VIA JEFFREYS BAY PROCEED TO PORT ELIZABETH TURN LEFT TO STRUANDALE ROAD TO DAKU ROAD TO NJOLI SQUARE TAXI RANK DROP OFF. P84 SANLAM TAXI RANK TO LUSIKISIKI

FROM SANLAM TAXI RANK IN KNYSNA TURN LEFT TO JOIN N2 VIA PLETTENBERG BAY VIA HUMANSDORP VIA JEFFREYS BAY VIA PORT ELIZABETH VIA GRAHAMSTOWN VIA PEDDIE VIA KING WILLIAMS TOWN VIA KOMGA VIA BUTTERWORTH VIA IDUTYWA VIA UMTATA VIA LIBODE VIA PORT ST. JOHNS PROCEED TO LUSIKISIKI TAXI RANK DROP OFF.

2. CHARTER SERVICE

FROM KNYSNA TO POINTS WITHIN THE R.S.A AND RETURN.

OP.8366307. (2) VUSANI NCAMILE PATRICK NP ID NO 7012015931080. (3) DISTRICT: GEORGE. POSTAL ADDRESS: KHAYALETHU SOUTH, P O BOX 3743, KNYSNA, 6570. (4) NEW APPLICATION. (5) 1 X 22 PASSENGERS. (6) THE CONVEYANCE OF TAXI PASSENGERS. (7) AUTHORITY: LONG DOSTANCE SERVICES: -

P86 KNYSNA SANLAM TAXI RANK - PORT ELIZABETH

FROM SANLAM TAXI RANK IN KNYSNA TURN LEFT TO N2 VIA PLETTENBERG BAY VIA HUMANSDORP VIA JEFFREYS BAY PROCEED TO PORT ELIZABETH TURN LEFT TO STRUANDALE ROAD TO DAKU ROAD TO NJOLI SQUARE TAXI RANK DROP OFF. P83 KNYSNA SANLAM TAXI RANK - QUEENSTOWN

FROM SANLAM TAXI RANK IN KNYSNA JOIN N2 PASS PLETTENBERG BAY PASS HUMANSDORP PASS JEFFREYS BAY PASS PORT ELIZABETH PASS GRAHAMSTOWN PASS PORT BEAUFORT PASS SEYMOUR PASS WHITTLESEA PROCEED TO QUEENSTOWN TAXI RANK DROP OFF AND RETURN.

P85 KNYSNA SANLAM TAXI RANK - UMTATA

FROM SANLAM TAXI RANK IN KNYSNA TURN LEFT TO JOIN N2 VIA PLETTENBERG BAY PASS HUMANSDORP PASS JEFFREYS BAY PASS PORT ELIZABETH PASS GRAHAMSTOWN PASS FORT BEAUFORT PASS CATH CART PASS COFIMVABA PASS ENGCOBO PROCEED TO UMTATA TAXI RANK DROP OFF AND RETURN.

P82 KNYSNA SANLAM TAXI RANK - KEISKAMAHOEK

FROM SANLAM TAXI RANK IN KNYSNA TURN LEFT TO JOIN N2 VIA PLETTENBERG BAY

PASS HUMANSDORP PASS JEFFREYS BAY PASS PORT ELIZABETH PASS GRAHAMSTOWN PASS FORT BEAUFORT PASS ALICE PASS MIDDLEDRIFT PASS DEBENEK TURN LEFT PASS NTABAKANDODA AND PROCEED TO KEISKAMAHOEK TAXI RANK DROP OFF AND RETURN. P84 KNYSNA SANLAM TAXI RANK - LUSIKISIKI

FROM SANLAM TAXI RANK IN KNYSNA TURN LEFT TO JOIN N2 VIA PLETTENBERG BAY VIA HUMANSDORP VIA JEFFREYS BAY VIA PORT ELIZABETH VIA GRAHAMSTOWN VIA PEDDIE VIA KING WILLIAMS TOWN VIA KOMGA VIA BUTTERWORTH VIA IDUTYWA VIA UMTATA VIA LIBODE VIA PORT ST. JOHNS PROCEED TO LUSIKISIKI TAXI RANK DROP OFF AND RETURN.

P81 SANLAM TAXI RANK TO EAST LONDON

FROM SANLAM TAXI RANK IN KNYSNA JOIN THE N2 VIA PLETTENBERG BAY VIA HUMANSDORP VIA JEFFREYS BAY VIA PORT ELIZABETH VIA PORT ALFRED PROCEED TO EAST LONDON TAXI RANK DROP OFF AND RETURN. T88 KNYSNA SANLAM TAXI RANK - KHAYELITSHA, SITE B

FROM SANLAM TAXI RANK IN KNYSNA TURN LEFT JOIN N2 VIA SEDGEFIELD VIA WILDERNESS VIA GEORGE VIA MOSSELBAY VIA ALBERTINIA VIA RIVERSDALE VIA SWELLENDAM VIA RIVIERSONDEREND VIA SOMERSET WEST AND PROCEED TO KHAYALITSHA TAXI RANK, SITE B, DROP OFF AND RETURN. CHARTER SERVICE

FROM KNYSNA TO POINTS WITHIN THE BOUNDARIES OF THE REPUBLIC OF SOUTH AFRICA AND RETURN.

OP.8366308. (2) VUSANI NCAMILE PATRICK NP ID NO 7012015931080. (3) DISTRICT: GEORGE. POSTAL ADDRESS: KHAYALETHU SOUTH, P O BOX 3743, KNYSNA, 6570. (4) NEW APPLICATION. (5) 1 X 15 PASSENGERS. (6) THE CONVEYANCE OF TAXI PASSENGERS. (7) AUTHORITY: 996 KNYSNA - HORNLEE

FROM TAXI RANK AT NELSON STREET KNYSNA RIGHT INTO GEORGE STREET LEFT INTO MARKET STREET RIGHT INTO MAIN STREET PROCEED TO INTERSECTION WITH N2 RIGHT WITH TURN OFF TO HORNLEE LEFT INTO SUNRIDGE STREET LEFT INTO DAVIDSON STREET HORNLEE AND RETURN ALONG THE SAME ROUTE. 997 KNYSNA - NEKKIES

FROM TAXI RANK AT NELSON STREET KNYSNA RIGHT INTO GEORGE STREET LEFT INTO MARKET STREET RIGHT INTO MAIN STREET TO INTERSECTION WITH N2 ALONG THE N2 LEFT WITH TURN OFF TO NEKKIES LEFT INTO UNION ROAD TILL DROP OFF POINT INTO NEKKIES AND RETURN ALONG THE SAME ROUTE. 998 KNYSNA - CONCORDIA (KNYSNA)

FROM TAXI RANK AT NELSON STREET KNYSNA RIGHT INTO GEORGE STREET RIGHT INTO GREY STREET STRAIGHT PASS WHITE INFORMAL SETTLEMENT TO CONCARDIA (KNYSNA) AND RETURN ALONG THE SAME ROUTE. 999 KNYSNA - KEURHOEK

FROM TAXI RANK AT NELSON STREET KNYSNA RIGHT INTO GEORGE STREET RIGHT INTO GREY STREET LEFT INTO INTERSECTION WITH N2 ALONG N2 FOR 8KM TILL TURN OFF TO KEURHOEK SUBURB AND RETURN ALONG THE SAME ROUTE. DEFINITION

THE NATIONAL LAND TRANSPORT ACT (ACT NO.5 OF 2009) CONTAINS THE FOLLOWING DEFINITION OF A "MINIBUS-TAXI TYPE SERVICE" MEANS AN UNSCHEDULED PUBLIC TRANSPORT SERVICE OPERATED ON A SPECIFIC ROUTE OR ROUTES, OR WHERE APPLICABLE, WITHIN A PARTICULAR AREA, BY MEANS OF A MOTOR CAR, MINIBUS OR MIDIBUS.

P86 KNYSNA SANLAM TAXI RANK - PORT ELIZABETH

FROM SANLAM TAXI RANK IN KNYSNA TURN LEFT TO N2 VIA PLETTENBERG BAY VIA HUMANSDORP VIA JEFFREYS BAY PROCEED TO PORT ELIZABETH TURN LEFT TO STRUANDALE ROAD TO DAKU ROAD TO NJOLI SQUARE TAXI RANK DROP OFF AND RETURN. P83 KNYSNA SANLAM TAXI RANK - QUEENSTOWN

FROM SANLAM TAXI RANK IN KNYSNA JOIN N2 PASS PLETTENBERG BAY PASS HUMANSDORP PASS JEFFEREYS BAY PASS PORT ELIZABETH PASS GRAHAMSTOWN PASS FORT BEAUFORT PASS SEYMOUR PASS WHITTLESEA PROCEEED TO QUEENSTOWN TAXI RANK DROPP OFF AND RETURN.

P85 KNYSNA SANLAM TAXI RANK - UMTATA

FROM SANLAM TAXI RANK IN KNYSNA TURN LEFT JOIN N2 PASS PLETTENBERG BAY PASS HUMANSDORP PASS JEFFREYS BAY PASS PORT ELIZABETH PASS GRAHAMSTOWN PASS FORT BEAUFORT PASS CATH CART PASS COFIMVABA PASS ENGCOBO PROCEED TO UMTATA TAXI RANK DROPP OFF AND RETURN.

P84 KNYSNA SANLAM TAXI RANK - LUSIKISIKI

FROM SANLAM TAXI RANK IN KNYSNA TURN LEFT TO JOIN N2 VIA PLETTENBERG BAY VIA HUMANSDORP VIA JEFFREYS BAY VIA PORT ELIZABETH VIA GRAHAMSTOWN VIA PEDDIE VIA KING WILLIAMS TOWN VIA KOMGA VIA BUTTERWORTH VIA IDUTYWA VIA UMTATA VIA LIBODE VIA PORT ST. JOHNS PROCEED TO LUSIKISIKI TAXI RANK DROP OFF AND RETURN.

P81 KNYSAN SANLAM TAXI RANK - EAST LONDON

FROM SANLAM TAXI RANK IN KNYSNA JOIN N2 VIA PLETTENBERG BAY VIA HUMNASDORP VIA JEFFREYS BAY VIA PORT ELIZABETH VIA PORT ALFRED TO EAST LONDON TAXI RANK DROPP OFF AND RETURN. P82 KNYSNA SANLAM TAXI RANK - KEISKAMAHOEK

FROM SANLAM TAXI RANK IN KNYSNA TURN LEFT JOIN N2 PASS PLETTENBERG BAY PASS HUMANSDORP PASS JEFFREYS BAY PASS PORT ELIZABETH PASS GRAHAMSTOWN PASS FORT BEAUFORT PASS ALICE PASS MIDDLEDRIFT PASS DEBENEK TURN LEFT PASS NTABAKANDODA PROCEED TO KEISKAMAHOEK TAXI RANK DROPP OFF AND RETURN. T88 KNYSNA SANLAM TAXI RANK - KHAYELITSHA, SITE B

FROM SANLAM TAXI RANK IN KNYSNA TURN LEFT JOIN N2 VIA SEDGEFIELD VIA WILDERNESS VIA GEORGE VIA MOSSELBAY VIA ALBERTINIA VIA RIVERSDALE VIA SWELLENDAM VIA RIVIERSONDEREND VIA SOMERSET WEST AND PROCEED TO KHAYALITSHA TAXI RANK, SITE B, DROP OFF AND RETURN. N14 KNYSNA - KING WILLIAMSTOWN

FROM THE RANK TO NELSON STREET, TURN RIGHT AT THE ROBOT, TURN RIGHT AGAIN OUT OF TOWN, ON N2, VIA PLETTENBERG BAY, HUMANSDORP, PORT ELIZABETH, GRAHAMSTOWN, PEDDIE AND KING WILLIAMSTOWN, DROP OFF AT THE RANK IN KING WILLIAMSTOWN, COME BACK TO PORT ELIZABETH, LOAD AT THE RANK AND RETURN TO KNYSNA.

P24 KNYSNA - PLETTENBERG BAY

FROM TAXI RANK IN NELSON STREET, KNYSNA SLONG THE N2 TO PLETTENBERG BAY, TURN OFF FOR KWANOKUTHULA, RIGHT TO SHUBA STREET DROP OFF IN KWANOKUTHULA TAXI RANK AND RETURN TO KNYSNA WITH THE SAME ROUTE, NO PASSENGERS TO BE PICKED UP, ONLY DROP OFF AND RETURN ALONG THE SAME ROUTE. V64 KNYSNA - JOHANNESBURG

FROM SANLAM TAXI RANK IN KNYSNA VIA SEDGEFIELD VIA GEORGE VIA OUDTSHOORN VIA DE RUST VIA BEAUFORT WEST VIA COLESBURG VIA BLOEMFONTEIN VIA WELKOM VIA KROONSTAD TO JOHANNESBURG PARK STATION TAXI DROP OFF AND PICK UP AND RETURN ALONG THE SAME ROUTE. W42 KNYSNA - SEDGEFIELD

FROM KNYSNA TAXI RANK IN NELSON STREET ONTO N2 TO SEDGEFIELD TAXI RANK IN VINK STREET AND RETURN. CHARTER SERVICE

FROM KNYSNA TO POINTS WITHIN THE REPUBLIC OF SOUTH AFRICA AND RETURN.

OP.8368791. (2) NGUBENI RONIEH NOTHEMBA RN ID NO 6911220335089. (3) DISTRICT: KNYSNA. POSTAL ADDRESS: P O BOX 1070, KNYSNA, KNYSNA, 6570. (4) NEW APPLICATION. (5) 1 X 15 PASSENGERS. (6) THE CONVEYANCE OF TAXI PASSENGERS. (7) AUTHORITY: MINIBUS TAXI SERVICE

867 KNYSNA - KNYSNA

FROM TAXI RANK AT KNYSNA TO POINTS WITHIN THE MUNICIPAL AREA OF KNYSNA AND

RETURN. 996 KNYSNA - HORNLEE

FROM TAXI RANK AT NELSON STREET KNYSNA RIGHT INTO GEORGE STREET LEFT INTO MARKET STREET RIGHT INTO MAIN STREET PROCEED TO INTERSECTION WITH N2 RIGHT WITH TURN OFF TO HORNLEE LEFT INTO SUNRIDGE STREET LEFT INTO DAVIDSON STREET HORNLEE AND RETURN ALONG THE SAME ROUTE 997 KNYSNA - NEKKIES

FROM TAXI RANK AT NELSON STREET KNYSNA RIGHT INTO GEORGE STREET LEFT INTO MARKET STREET RIGHT INTO MAIN STREET TO INTERSECTION WITH N2 ALONG THE N2 LEFT WITH TURN OFF TO NEKKIES LEFT INTO UNION ROAD TILL DROP OFF POINT INTO NEKKIES AND RETURN ALONG THE SAME ROUTE. 998 KNYSNA - CONCORDIA (KNYSNA)

FROM TAXI RANK AT NELSON STREET KNYSNA RIGHT INTO GEORGE STREET RIGHT INTO GREY STREET STRAIGHT PASS WHITE INFORMAL SETTLEMENT TO CONCARDIA (KNYSNA) AND RETURN ALONG THE SAME ROUTE. 999 KNYSNA - KEURHOEK

FROM TAXI RANK AT NELSON STREET KNYSNA RIGHT INTO GEORGE STREET RIGHT INTO GREY STREET LEFT INTO INTERSECTION WITH N2 ALONG N2 FOR 8KM TILL TURN OFF TO KEURHOEK SUBURB AND RETURN ALONG THE SAME ROUTE.

OP.8370076. (2) GOUWS NOMANGESI EUNICE NE ID NO 7001200480086. (3) DISTRICT: MOSSELBAAI. POSTAL ADDRESS: 89 JANUARY STREET, KWANONQABA, MOSSEL-BAY, 6500. (4) NEW APPLICATION. (5) 1 X 22 PASSENGERS. (6) THE CONVEYANCE OF OTHER. (7) AUTHORITY: CHARTER SERVICE

FROM PICK UP POINTS WITHIN A RADIUS OF 35 KILOMETRES TO POINTS SITUATED WITHIN MOSSELBAY TO POINTS WITHIN THE REPUBLIC OF SOUTH AFRICA AND RETURN ALONG THE SAME ROUTE. SCHOLAR SERVICE

THE CONVEYANCE OF LEARNERS FROM THEIR RESIDENCES WHICH IS SITUATED IN MOSSELBAY TO THEIR RESPECTIVE SCHOOLS NAMELY ISALATHISO PRIMARY SCHOOL, INDWE SECONDARY SCHOOL AND SIYANIDATHA DISABLED CHILD CARE AND RETURN ALONG THE SAME ROUTE. TIME TABLE

MORNINGS 06H00 - 08H00 AFTERNOONS 12H30 - 17H00

OP.8371229. (2) JAFFA SHAHEED S S ID NO 7510035204081. (3) DISTRICT: HANOVER PARK. POSTAL ADDRESS: 119 SURRAN ROAD, HANOVER PARK, 7764. (4) NEW APPLICATION. (5) 1 X 9 PASSENGERS. (6) THE CONVEYANCE OF OTHER. (7) AUTHORITY: SCHOLAR SERVICE

THE CONVEYANCE OF LEARNERS FROM THEIR RESIDENCES WHICH IS SITUATED AT HANOVER PARK, HEIDEVELD, SALTRIVER, GOODWOOD, KENSINGTON, ATHLONE TO THEIR RESPECTIVE SCHOOL NAMELY MOUNT VIEW HIGH SCHOOL AND RETURN ALONG THE SSAME ROUTE. TIME TABLE

------MORNING 06H00 - 8H00 AFTERNOON 14H30 - 16H00 CHARTER SERVICE

FROM PICK UP POINTS WITHIN A RADIUS OF 35 KILOMETRES FROM PLACE OF BUSINESS WHICH IS SITUATED AT 119 SURRAN ROAD HANOVER PARK TO POINTS WITHIN THE REPUBLIC OF SOUTH AFRICA AND RETURN ALONG THE SAME ROUTE.

OP.8371232. (2) MCEKI JAMES J ID NO 7703245760089. (3) DISTRICT: WYNBERG. POSTAL ADDRESS: 16985 CEGCUWANE STREET, BROWNS FARM, PHILLIPI, 7785 C/O CATA WYNBERG/CLAREMONT BRANCH NYANGA TERMINUS, 06 SITHANDATHU AVENUE, NYANGA EAST, 7755. (4) NEW APPLICATION. (5) 1 X 15 PASSENGERS. (6) THE CONVEYANCE OF TAXI PASSENGERS. (7) AUTHORITY: 5 GUGULETU - CLAREMONT FROM TAXI RANK AT NY 1 AND KLIPFONTEIN ROAD GUGULETU, RIGHT INTO NY 1, LEFT INTO NY 75, RIGHT INTO NY 72, RIGHT INTO LANSDOWNE ROAD, RIGHT INTO JAN SMUTS DRIVE, LEFT INTO TURFHALL ROAD, RIGHT INTO PRINCE ARTHUR ROAD, LEFT INTO LANSDOWNE ROAD, ALONG LANSDOWNE ROAD WHICH BECOMES STANHOPE ROAD, RIGHT INTO STATION ROAD TO TAXI RANK AT RAILWAY STATION CLAREMONT AND RETURN ALONG THE SAME ROUTE. 12 NYANGA - WYNBERG

FROM TAXI RANK AT NYANGA, ALONG EMMS DRIVE, RIGHT INTO LANSDOWNE ROAD TO WETTON CIRCLE, ALONG WETTON ROAD, LEFT INTO MORON ROAD TO TAXI RANK AT WYNBERG AND RETURN AS FOLLOWS: RIGHT INTO CHURCH STREET, RIGHT INTO EGHAM STREET, RIGHT INTO WETTON ROAD, ALONG WETTON ROAD TO WETTON CIRCLE, INTO LANSDOWNE ROAD, INTO EMMS DRIVE TO NYANGA TAXI RANK NYANGA. 13 NYANGA - CLAREMONT

FROM TAXI RANK AT NYANGA, ALONG EMMS DRIVE, RIGHT INTO LANSDOWNE ROAD, RIGHT INTO JAN SMUTS DRIVE, LEFT INTO TURFHALL ROAD, RIGHT INTO PRINCE ARTHUR ROAD, LEFT INTO LANSDOWNE ROAD WHICH BECOMES STANHOPE ROAD, RIGHT INTO STATION ROAD TO TAXI RANK AT CLAREMONT RAILWAY STATION AND RETURN ALONG THE SAME ROUTE.

160 CROSS ROADS - WYNBERG

FROM TAXI TERMINUS AT CROSS ROADS INTO STOCK ROAD, INTO LANSDOWNE ROAD TO WETTON CIRCLE, INTO WETTON ROAD, LEFT INTO MOROM ROAD TO TAXI FACILITY AT WYNBERG AND RETURN AS FOLLOWS: INTO CHURCH ROAD, INTO EGHAM ROAD, RIGHT INTO WETTON ROAD, REST OF ROUTE IS THEN THE SAME AS THE FORWARD JOURNEY. 397 GUGULETU - WYNBERG

FROM TAXI RANK IN GUGULETU INTO NY 1, ALONG NY 1 TO LANSDOWNE ROAD, AROUND WETTON CIRCLE, INTO WETTON ROAD, ALONG WETTON ROAD, OVER ROSMEAD AVE, LEFT INTO MORON ROAD TO TAXI RANK IN WYNBERG AND RETURN AS FOLLOWS: INTO CHURCH STREET, RIGHT INTO EGHAM ROAD, RIGHT INTO WETTON ROAD, AROUND WETTON CIRCLE, INTO LANSDOWNE ROAD, INTO NY 1. 429 CROSS ROADS - CLAREMONT

FROM TAXI RANK IN CROSS ROADS, INTO LANSDOWNE ROAD, RIGHT INTO JAN SMUTS DRIVE, LEFT INTO TURFHALL ROAD, RIGHT INTO PRINCE ARTHUR STREET, LEFT INTO LANSDOWNE ROAD, ALONG LANSDOWNE ROAD, LEFT INTO STANHOPE ROAD, RIGHT INTO STATION ROAD TO TAXI RANK IN STATION ROAD CLAREMONT AND RETURN ALONG THE SAME ROUTE.

C12 PHILIPPI - CLAREMONT

FROM PHILLIPI STATION, INTO NGULUBE ROAD, LEFT INTO LANSDOWNE ROAD, RIGHT INTO JAN SMUTS DRIVE, LEFT INTO TURFHALL ROAD, RIGHT INTO PRINCE ARTHUR ROAD, LEFT INTO LANSDOWNE ROAD, INTO STANHOPE ROAD, RIGHT INTO STATION ROAD TO TAXI RANK AT CLAREMONT RAILWAY STATION CLAREMONT AND RETURN ALONG THE SAME ROUTE.

160 NYANGA - GUGULETU

FROM NYANGA INTO EMMS DRIVE, LEFT INTO TERMINUS ROAD, RIGHT INTO NY78, LEFT INTO NY5, RIGHT INTO NY6, LEFT INTO NY108, LEFT INTO NY1, LEFT INTO NY3 WHICH BECOMES TERMINUS ROAD, RIGHT INTO TERMINUS ROAD TO NYANGA TAXI RANK. I61 NYANGA - PHILIPPI - LOWER CROSS ROADS

FROM NYANGA TAXI RANK, LEFT INTO EMMS DRIVE, WHICH BECOMES NQWEBEBE ROAD, RIGHT INTO INGULUBE ROAD, RIGHT INTO SHELVIT ROAD, LEFT INTO GUNFLOWER ROAD TO THE TEMPORAL TAXI RANK NEXT TO THE POLICE STATION AND RETURN. I62 GUGULETU - NYANGA

FROM EYONA TAXI RANK, INTO NY1 LEFT INTO NY3, RIGHT INTO EMMS DRIVE TO THE NYANGA TAXI RANK AND RETURN. 163 GUGULETU - PHILIPPI - LOWER CROSS ROADS

FROM GUGULETU EYONA TAXI RANK, LEFT INTO NY1, LEFT INTO LANSDOWNE ROAD, RIGHT INTO MOWOOD ROAD, RIGHT INTO RUTH FIRST ROAD, RIGHT INTO NQWEBEBA, RIGHT INTO INGULUBE ROAD RIGHT INTO SHELVIT ROAD, LEFT INTO GUNFLOWER ROAD, TO THE TEMPORAL RANK NEXT TO THE POLICE STATION AND RETURN. 175 NYANGA - WYNBERG VIA LOWER CROSS ROAD VIA PHILIPPI

FROM NYANGA TAXI RANK, LEFT INTO EMMS DRIVE, LEFT INTO LANSDOWNE ROAD, RIGHT INTO STOCK ROAD, RIGHT INTO GUN FLOWER ROAD, LEFT INTO SHELVIT ROAD, LEFT INTO INGULUBE ROAD, RIGHT INTO NGWEBEBA ROAD, LEFT INTO RUTH FIRST, RIGHT INTO MOWOOD ROAD, LEFT INTO LANSDOWNE ROAD AROUND WETTON CIRCLE, INTO THOMAS ROAD TO THE WYNBERG TAXI RANK AND RETURN. I76 NYANGA - CLAREMONT VIA GUGULETU

FROM NYANGA TAXI RANK INTO EMMS DRIVE, LEFT INTO NY73, RIGHT INTO NY1, INTO EYONA TAXI RANK, INTO NY1, INTO KLIPFONTEIN ROAD IN GUGULETU, RIGHT INTO NY75, RIGHT INTO NY72, RIGHT INTO LANSDOWNE ROAD, RIGHT INTO JAN SMUTS DRIVE, LEFT INTO TURFHALL ROAD, RIGHT INTO PRINCE ARTHUR ROAD, LEFT INTO LANSDOWNE ROAD, ALONG LANSDOWNE ROAD WHICH BECOMES STANHOPE ROAD, RIGHT INTO STATION ROAD TO TAXI RANK AT RAILWAY STATION CLAREMONT AND RETURN ALONG THE SAME ROUTE.

177 NYANGA - CLAREMONT VIA GUGULETU

FROM NYANGA TAXI RANK, RIGHT INTO EMMS DRIVE, LEFT INTO TERMINUS ROAD, RIGHT INTO NY78, LEFT INTO NY5, RIGHT INTO NY6, LEFT INTO NY108 BECOMES KLIPFONTEIN ROAD, INTO TAXI RANK INTO KLIPFONTEIN ROAD, LEFT INTO DUINEFONTEIN ROAD, RIGHT INTO TURFHALL ROAD, RIGHT INTO PRINCE ARTHUR ROAD, LEFT INTO LANSDOWNE ROAD, ALONG LANSDOWNE ROAD WHICH BECOMES STANHOPE STREET, RIGHT INTO STATION ROAD, CLAREMONT AT RAILWAY STATION, CLAREMONT AND RETURN ALONG SAME ROUTE. I78 NYANGA - CLAREMONT VIA PHILLIPPI

FROM TAXI RANK IN NYANGA, LEFT INTO EMMS DRIVE, WHICH BECOMES INGULUBE ROAD, INTO PHILLIPPI TAXI RANK INTO INGULUBE ROAD, LEFT INTO LANSDOWNE ROAD, RIGHT INTO JAN SMUTS DRIVE, LEFT INTO TURFHALL ROAD, RIGHT INTO PRINCE ARTHUR ROAD, LEFT INTO LANSDOWNE ROAD, INTO STANHOPE ROAD, RIGHT INTO STATION ROAD, TO TAXI RANK AT CLAREMONT RIALWAY STATION CLAREMONT AND RETURN ALONG THE SAME ROUTE. I79 NYANGA - CLAREMONT VIA CROSS ROAD

FROM NYANGA TAXI RANK, LEFT INTO EMMS DRIVE, RIGHT INTO SITHANDATHU ROAD, INTO CROSS ROADS INFORMAL TAXI RANK INTO STOCK ROAD, RIGHT INTO LANSDOWNE ROAD, RIGHT INTO JAN SMUTS DRIVE, LEFT INTO TURFHALL ROAD, RIGHT INTO PRINCE ARTHUR STREET, LEFT INTO LANSDOWNE ROAD, ALONG LANSDOWNE ROAD, LEFT INTO STANHOPE ROAD, RIGHT INTO STATION ROAD TO TAXI RANK IN STATION ROAD, CLAREMONT AND RETURN ALONG THE SAME ROUTE. I80 NYANGA - WYNBERG VIA GUGULETU

FROM NYANGA TAXI RANK RIGHT INTO EMMS DRIVE, LEFT INTO TERMINUS ROAD, INTO NY3, RIGHT INTO NY1, RIGHT INTO EYONA RANK, LEFT INTO NY1, INTO LANSDOWNE ROAD, AROUND WETTON CIRCLE, ALONG WETTON ROAD, OVER ROSMEAD AVENUE, LEFT INTO MOROM ROAD TO TAXI RANK IN WYNBERG AND RETURN AS FOLLOWS: INTO CHURCH STREET, RIGHT INTO EGHAM STREET, RIGHT INTO WETTON ROAD, REST OF ROUTE IS THEN THE SAME AS THE FORWARD JOURNEY. I81 NYANGA - WYNBERG VIA PHILLIPPI

FROM NYANGA TAXI RANK, LEFT INTO EMMS DRIVE WHICH BECOMES INGULUBE ROAD, INTO PHILLIPPI TAXI RANK INTO INGULUBE ROAD, LEFT INTO LANSDOWNE ROAD, AROUND WETTON CIRCLE INTO WETTON ROAD, ALONG WETTON ROAD OVER ROSMEAD AVENUE, LEFT INTO MOROM ROAD, INTO TAXI RANK IN WYNBERG AND RETURN AS FOLLOWS: INTO CHURCH STREET, INTO EGHAM STREET, RIGHT INTO WETTON ROAD, REST OF ROUTE IS THE SAME AS THE FORWARD JOURNEY. I82 NYANGA - WYNBERG VIA CROSS ROADS

FROM NYANGA TAXI RANK, LEFT INTO EMMS DRIVE, RIGHT INTO SITHANDATHU ROAD, LEFT INTO CROSS ROAD INFORMAL TAXI RANK, INTO STOCKS ROAD, RIGHT INTO LANSDOWNE ROAD, TO WETTON CIRCLE, INTO WETTON ROAD, LEFT INTO MOROM ROAD TO TAXI RANK AT WYNBERG AND RETURN AS FOLLOWS: INTO CHURCH STREET INTO EGHAM STREET, RIGHT INTO WETTON ROAD, REST OF ROUTE IS THEN THE SAME AS THE FORWARD JOURNEY. 196 NYANGA - GAUTENG FROM NYANGA TAXI RANK, TURN RIGHT INTO EMM'S DRIVE, TURN RIGHT INTO TERMINUS ROAD, TURN LEFT INTO NTLANGANISO ROAD PROCEED STRAIGHT INTO M22, TURN RIGHT INTO R300, TURN RIGHT INTO N1 PAARL, INTO HUGUENOT TUNNEL INTO WORCESTER, INTO TOUWS RIVER, INTO N1 LAINGSBURG, INTO N1 BEAUFORT WEST, INTO N1 THREE SISTERS, TURN LEFT INTO N12 VICTORIA WEST, INTO N12 BRITS TOWN, INTO N12 HOPE TOWN, INTO N12 KIMBERLEY, INTO N12 WARRENTON, INTO CARLTONVILLE, TURN RIGHT INTO M1 PROCEED STRAIGHT INTO SMITH STREET, TURN RIGHT INTO WANDERES STREET TO TAXI RANK IN GAUTENG AND RETURN. 197 NYANGA - GAUTENG

FROM NYANGA TAXI RANK, TURN RIGHT INTO EMM'S DRIVE, TURN RIGHT INTO TERMINUS ROAD, TURN LEFT INTO NTLANGANISO ROAD, PROCEED STRAIGHT INTO M22, TURN RIGHT INTO R300, TURN RIGHT INTO N1 PAARL, INTO HUGUENOT TUNNEL, INTO WORCESTER INTO TOUWS RIVER INTO N1 LAINGSBURG, INTO N1 BEAUFORT WEST, INTO N1 THEE SISTERS, INTO N1 RICHMOND, INTO HANOVER INTO COLESBURG, TURN LEFT INTO N1 INTO BLOEMFONTEIN, TURN RIGHT INTO CHURCH STREET, PROCEED STRAIGHT INTO TAXI RANK IN BLOEMFONTEIN DROP-OFF BACK INTO CHURCH STREET, TURN RIGHT INTO N1 INTO N5 INTO WINBURG, TURN LEFT INTO N1 INTO VENTERSBURG, INTO KROONSTAD N1, INTO THE TOLLGATE INTO SMITH STREET AND RETURN RIGHT INTO WANDERES STREET TO TAXI RANK IN GAUTENG AND RETURN. J7 JOE-BURG (CROSS ROAD) - CLAREMONT

FROM JOE-BURG TAXI RANK LANSDOWNE ROAD, PROCEED DOWN LANSDOWNE ROAD, TURN RIGHT INTO JAN SMUTS DRIVE, THEN LEFT INTO TURFHALL ROAD, THEN RIGHT INTO PRINCE ARTHUR ROAD, THEN LEFT INTO LANSDOWNE ROAD, THEN RIGHT INTO FIR ROAD TO THE CLAREMONT TAXI RANK AND RETURN. J15 SAMORA MACHEL - CLAREMONT

FROM SAMORA MACHEL INTO OLIVER TAMBO DRIVE, RIGHT INTO VANGUARD DRIVE, LEFT INTO LANSDOWNE ROAD, RIGHT INTO JAN SMUTS DRIVE, LEFT INTO TURFHALL ROAD, RIGHT INTO PRINCE ARTHUR ROAD, LEFT INTO LANSDOWNE ROAD, RIGHT INTO FIR STREET TO TAXI RANK IN CLAREMONT AND RETURN. K33 JOBURG (CROSS ROADS) - WYNBERG

FROM JOE-BURG TAXI RANK INTO LANSDOWNE ROAD AROUND WETTON CIRCLE INTO WETTON ROAD, LEFT INTO MOROM ROAD, LEFT INTO THOMAS ROAD TO THE WYNBERG TAXI RANK AND RETURN.

L35 LOWER CROSSROADS - WYNBERG

FROM THE TAXI RANK IN QWANGI STREET, TURN RIGHT INTO STOCK ROAD, TURN LEFT INTO LANSDOWNE ROAD TO WETTON CIRCLE ALONG WETTON ROAD, TURN LEFT INTO MORON ROAD TO TAXI RANK AT WYNBERG AND RETURN AS FOLLOWS: RIGHT INTO CHURCH STREET INTO EGHAM STREET, INTO WETTON ROAD ALONG WETTON ROAD TO WETTON CIRCLE INTO LANSDOWNE ROAD, TURN RIGHT INTO EISLEBEN ROAD, TURN LEFT INTO SYMPHONY WAY, TURN RIGHT INTO SPORT ROAD, TURN LEFT INTO NONDLWANA ROAD, TURN RIGHT INTO THEKWANE ROAD, TURN LEFT INTO LANSDOWNE ROAD LEFT TO INDWE STREET, TURN LEFT INTO MYEZO DRIVE, TURN RIGHT INTO LUZUKO DRIVE, INTO NGQWANGI ROAD TO LOWER CROSS ROADS TAXI RANK. L36 PHILIPPI - WYNBERG

FROM PHILLIPI STATION, INTO NGULUBE ROAD, LEFT INTO LANSDOWNE ROAD TO WETTON CIRCLE ALONG WETTON ROAD, LEFT INTO MORON ROAD TO TAXI RANK AT WYNBERG AND RETURN AS FOLLOWS: RIGHT INTO CHURCH STREET, RIGHT INTO EGHAM, RIGHT INTO WETTON ROAD, ALONG WETTON ROAD TO WETTON CIRCLE INTO LANSDOWNE ROAD, RIGHT INTO MONWOOD ROAD, TURN RIGHT TO RUTHFIRST ROAD, TURN RIGHT TO NQWEBEBA STREET, LEFT TO NGULUBE ROAD, TURN LEFT TO NGQWANGI ROAD, TURN LEFT TO NTLOYIYA ROAD, TURN LEFT INTO SYMPHONY WAY, TURN LEFT INTO NGULUBE ROAD TO PHILLIPI TAXI RANK.

L41 SAMORA MACHEL - WYNBERG

FROM SAMORA MACHEL INFORMAL TAXI RANK INTO OLIVER TAMBO DRIVE RIGHT INTO VANGUARD DRIVE LEFT INTO LANSDOWNE ROAD AROUND THE CIRCLE INTO WETTON LEFT INTO MAROM ROAD LEFT INTO THOMAS ROAD TO THE WYNBERG TAXI RANK AND RETURN. A53 NYANGA - UMTATA

FROM THE TAXI RANK IN NYANGA, INTO SITHANDDATU DRIVE, LEFT INTO ZWELITSHA

DRIVE, LEFT INTO MILLER ROAD, RIGHT INTO OWEN ROAD, RIGHT INTO KLIPFONTEIN ROAD, LEFT INTO QUARRY ROAD, RIGHT INTO SETTLERS WAY (N2), LEFT ONTO R300, RIGHT ONTO N1, ALONG N1 TO BEAUFORT WEST, RIGHT ONTO R61, ALONG R61 TO ABERDEEN, LEFT ONTO R57 TO GRAAF-REINET, RIGHT ONTO R61 TO TAXI RANK IN UMTATA AND RETURN ALONG THE SAME ROUTE. A54 NYANGA - TELLE BRIDGE

FROM THE TAXI RANK IN NYANGA, INTO SITHANDDATU DRIVE, LEFT INTO ZWELITSHA DRIVE, LEFT INTO MILLER ROAD, RIGHT INTO OWEN ROAD, RIGHT INTO KLIPFONTEIN ROAD, LEFT INTO QUARRY ROAD, RIGHT INTO SETTLERS WAY (N2), LEFT ONTO R300, RIGHT ONTO N1, ALONG N1 TO COLESBERG, RIGHT ONTO R58 TO LADY GREY, RIGHT ONTO R393 TO STERKSPRUIT ONTO PALMIET AT TELLE BRIDGE AND RETURN ALONG THE SAME ROUTE.

A55 NYANGA - KING WILLIAMSTOWN

FROM THE TAXI RANK IN NYANGA, INTO SITHANDDATU DRIVE, LEFT INTO ZWELITSHA DRIVE, LEFT INTO MILLER ROAD, RIGHT INTO OWEN ROAD, RIGHT INTO KLIPFONTEIN ROAD, LEFT INTO QUARRY ROAD, RIGHT INTO SETTLERS WAY (N2), LEFT ONTO R300, RIGHT ONTO N1, ALONG N1 TO BEAUFORT WEST, RIGHT ONTO R61, ALONG R61 TO ABERDEEN, LEFT ONTO R57 TO GRAAF-REINET, RIGHT ONTO R63 TO KEISKAMMAHOEK, PROCEED ALONG R352 TO TANDALA, LEFT ONTO N2 TO KING WILLIAMS TOWN, RIGHT INTO WELLINGTON STREET TO TAXI RANK IN KING WILLIAMS TOWN AND RETURN ALONG THE SAME ROUTE.

A56 NYANGA - EAST LONDON

FROM THE TAXI RANK IN NYANGA, INTO SITHANDDATU DRIVE, LEFT INTO ZWELITSHA DRIVE, LEFT INTO MILLER ROAD, RIGHT INTO OWEN ROAD, RIGHT INTO KLIPFONTEIN ROAD, LEFT INTO QUARRY ROAD, RIGHT INTO SETTLERS WAY (N2), ALONG N2 TO EAST LONDON AND RETURN ALONG THE SAME ROUTE. C60 NYANGA - MATATIELE

FROM THE TAXI RANK IN NYANGA, INTO SITHANDDATU DRIVE, LEFT INTO ZWELITSHA DRIVE, LEFT INTO MILLER ROAD, RIGHT INTO OWEN ROAD, RIGHT INTO KLIPFONTEIN ROAD, LEFT INTO QUARRY ROAD, RIGHT INTO SETTLERS WAY (N2), LEFT ONTO R300, RIGHT ONTO N1, ALONG N1 TO HANOVER, LEFT ONTO N10 TO MIDDELBURG, LEFT ONTO R58 TO MATATIELE AND RETURN ALONG THE SAME ROUTE. H10 NYANGA - LADY FRERE

FROM TAXI RANK AT NYANGA, RIGHT INTO EMMS DRIVE, RIGHT INTO SITHANDATHU STREET, LEFT INTO NTLANGANO STREET, INTO BORCHARDS QUARRY ROAD, LEFT ONTO N2 ONTO R300 ONTO N1, ALONG N1 TO BEAUFORT WEST, IN DONKIN STREET, RIGHT INTO VOORTREKKER STREET, INTO R61, ALONG R61 TO ABERDEEN, LEFT ONTO R57 TO GRAAFF- REINET, INTO KOLLEGE STREET TO CHURCH STREET GRAAFF- REINET, RIGHT TO CALEDON STREET, ALONG R57 THEN ALONG THE R61 TO CRADOCK, INTO MORTIMER STREET, CRADOCK, ALONG R32 TO COOKHOUSE BACK ALONG R32 TO CRADOCK, THEN ALONG R61 TO QUEENSTOWN, RIGHT INTO ROBERTSON ROAD, RIGHT INTO CALDERWOOD STREET TO TAXI RANK IN CALDERWOOD STREET, QUEENSTOWN RIGHT INTO CATHCART ROAD, ALONG R61 TO TAXI RANK IN LADY FRERE AND RETURN ALONG THE SAME ROUTE.

OP.8371241. (2) MHAGA MBULELO M ID NO 6406075978083. (3) DISTRICT: BELLVILLE. POSTAL ADDRESS: 5814 CHRIS HANI, MALMESBURY, 7300 C/O H.M. MBEWU P.O. BOX 88, KHAYELITSHA, 7783. (4) AMENDMENT OF ROUTE, PERMIT NO. 1804945/1 FROM MHAGA MBULELO M (13 X PASSENGERS, DISTRICT: BELLVILLE). (5) 1 X 13 PASSENGERS. (6) THE CONVEYANCE OF OTHER. (7) AUTHORITY: Permit No. 1804945/1

CHARTER SERVICE

FROM POINTS WITHIN THE MAGISTERIAL DISTRICTS OF BELLVILLE, CAPE TOWN, GOODWOOD, SIMONS TOWN, WYNBERG AND KUILSRIVER TO POINTS WITHIN THE REPUBLIC OF SOUTH AFRICA AND RETURN. AMENDMENT OF ROUTE

CHARTER SERVICE

FROM PICK UP POINTS WITHIN A RADIUS OF 35 KILOMETRES FROM PLACE OF BUSINESS WHICH IS SITUATED AT 5814 CHRIS HANI STREET, ILINGELETHU MALMESBURY TO POINTS WITHIN THE REPUBLIC OF SOUTH AFRICA AND RETURN ALONG THE SAME ROUTE.

OP.8372291. (2) JAC CHARTER SERVICES ID NO 201707739307. (3) DISTRICT: GOODWOOD. POSTAL ADDRESS: 55 8TH STREET, KENSINGTON, CAPE TOWN, 7405. (4) NEW APPLICATION. (5) 1 X 14 PASSENGERS. (6) THE CONVEYANCE OF OTHER. (7) AUTHORITY: CHARTER SERVICE

FROM PICK UP POINTS SITUATED WITHIN A RADIUS OF 50 KILOMETRES FROM PLACE OF BUSINESS SITUATED AT 55 8TH STREET, KENSINGTON, CAPE TOWN TO POINTS WITHIN THE REPUBLIC OF SOUTH AFRICA AND RETURN. SCHOLAR SERVICE

THE CONVEYANCE OF LEARNERS FROM THEIR PLACES OF RESIDENCE SITUATED IN FACTRETON AND KENSINGTON TO THEIR RESPECTIVE SCHOOLS NAMLEY KENMERE PRIMARY SCHOOLS, KRONENBERG PRIMARY SCHOOL AND ST JOHN'S RC PRIMARY SCHOOL AND RETURN. TIME TABLE

------MORNING: 06H00 - 08H30

AFTERNOON: 13H00 - 16H00

OP.8373953. (2) MRIBA FIKILE WILTON F ID NO 4801155695080. (3) DISTRICT: WYNBERG. POSTAL ADDRESS: J184 SHAWBANE STREET, KHAYELITSHA, 7784. (4) NEW APPLICATION. (5) 1 X 15 PASSENGERS. (6) THE CONVEYANCE OF TAXI PASSENGERS. (7) AUTHORITY: MINIBUS TAXI-TYPE SERVICE

7 KHAYELITSHA - WYNBERG

FROM SITE C KHAYELITSHA VIA LANSDOWNE ROAD, INTO WETTON ROAD, LEFT INTO MORON ROAD TO TAXI RANK AT WYNBERG RAILWAY STATION AND RETURN AS FOLLOWS: INTO CHURCH STREET, RIGHT INTO EGHAM ROAD, RIGHT INTO WETTON ROAD, INTO LANSDOWNE ROAD TO SITE C KHAYELITSHA. 131 KHAYELITSHA - CLAREMONT

FROM TAXI RANK AT KHAYELITSHA, LEFT INTO LANSDOWNE ROAD, ALONG LANSDOWNE ROAD, RIGHT INTO JAN SMUTS DRIVE, LEFT INTO TURFHALL ROAD, RIGHT INTO PRINCE ARTHUR ROAD, LEFT INTO LANSDOWNE ROAD WHICH BECOMES STANHOPE ROAD, RIGHT INTO STATION ROAD TO TAXI RANK AT CLAREMONT RAILWAY STATION AND RETURN ALONG THE SAME ROUTE. J6 KHAYELITSHA - FISH HOEK

FROM SITE C TAXI RANK, TURN LEFT INTO LANSDOWNE ROAD, RIGHT INTO STEVE BIKO ROAD, LEFT TO SWARTKLIP ROAD, RIGHT TO BADEN POWELL DRIVE AROUND TRAFFIC CIRCLE AT PRINCE GEORGE DRIVE, INTO ROYAL ROAD, INTO BEACH ROAD INTO ATLANTIC ROAD MUIZENBERG, LEFT INTO MAIN ROAD TO FISH HOEK MAIN ROAD, LEFT INTO SURRAY, INTO BEACH ROAD, LEFT INTO TAXI RANK AT FISH HOEK STATION AND RETURN FROM TAXI RANK FISH HOEK STATION, RIGHT INTO STATION ROAD AND RIGHT INTO MAIN ROAD TO KHAYELITSHA TRANS VERSING THE SAME ROUTE ON THE RETURN JOURNEY SUBJECT TO THE FOLLOWING CONDITION: NO PICKING UP OF PASSENGERS AFTER LEAVING THE TAXI RANK ON THE FORWARD AND RETURN JOURNEY AND NO RANKING.

E79 KUWAIT - HARARE

FROM TAXI RANK IN SITE C KUWAIT, LEFT INTO SOLOMON TSHUKU STREET, LEFT INTO MAPHONGWANA AVENUE, RIGHT INTO LANSDOWNE ROAD, INTO LUZUKO AND DRIFTSAND, INTO OLD FAURE ROAD, BACK INTO LANSDOWNE ROAD, RIGHT INTO MEW WAY, LEFT INTO PAMA ROAD, RIGHT INTO KUSANA ROAD, RIGHT INTO MAKABENI ROAD, LEFT INTO SPINE ROAD, LEFT INTO NTLAZANE ROAD, RIGHT INTO STEVE BIKO ROAD, LEFT INTO BUKWAYO ROAD, RIGHT INTO NCUMO ROAD, RIGHT INTO FUNZA STREET, INTO KUYASA, INTO WALTER SISULU ROAD, INTO MAKAYA OSCAR MPETHA, INTO TAMBO ROAD, INTO BATANDWA NDONDO ROAD TO HARARE AND RETURN ALONG THE SAME ROUTE. E80 KUWAIT - MAKAZA

FROM TAXI RANK IN SITE C KUWAIT, LEFT INTO SOLOMON TSHUKU STREET, LEFT INTO MAPHONGWANA AVENUE, RIGHT INTO LANSDOWNE ROAD, INTO LUZUKO AND DRIFTSAND, INTO OLD FAURE ROAD, BACK INTO LANSDOWNE ROAD, RIGHT INTO MEW WAY, LEFT INTO PAMA ROAD, RIGHT INTO KUSANA ROAD, RIGHT INTO MAKABENI ROAD, LEFT INTO SPINE ROAD, INTO LWANDLE DRIVE, INTO ALBERTINA SISULU, INTO MONGEZI ROAD, INTO LAWULO, RIGHT INTO LANSDOWNE ROAD, INTO TUTU AVENUE, RIGHT INTO LINDELA ROAD TO MAKAZA AND RETURN ALONG THE SAME ROUTE. E81 KUWAIT - MACASSAR

FROM TAXI RANK IN SITE C KUWAIT, RIGHT INTO SOLOMON TSHUKU STREET, LEFT INTO LANSDOWNE ROAD, RIGHT INTO MEW WAY, LEFT INTO PAMA ROAD, LEFT INTO BONGA DRIVE (M45), INTO SULANI DRIVE, INTO NYATHI AVENUE, INTO LANSDOWNE ROAD, RIGHT INTO FUKUTHA ROAD, INTO CEKECHA ROAD TO MACASSAR AND RETURN ALONG THE SAME ROUTE. OP.8374141. (2) LUZIPHO MZWAMADODA ASHNGTON MA MA ID NO 6407265845082. (3) DISTRICT: STELLENBOSCH. POSTAL ADDRESS: 1264 RETREAT STREET, KAYAMANDI, STELLENBOSCH, 7600. (4) NEW APPLICATION. (5) 1 X 15 PASSENGERS. (6) THE CONVEYANCE OF TAXI PASSENGERS. (7) AUTHORITY:

MINIBUS TAXI-TYPE SERVICE

V99 STELLENBOSCH - EAST LONDON

FROM STELLENBOSCH KAYAMANDI TAXI RANK LEFT ONTO N2, SOMERSET WEST, HEIDELBERG, GRABOUW, CALEDON, SWELLENDAM, RIVIERSONDEREND, MOSSEL BAY, GEORGE, KNYSNA, PORT ELIZABETH, PORT ALFRED, GRAHAMSTOWN, PHEDI TO EAST LONDON AND RETURN ALONG THE SAME ROUTE. W1 STELLENBOSCH - EAST LONDON

FROM STELLENBOSCH KAYAMANDI TAXI RANK TURN RIGHT ONTO N1, PAARL, WORCESTER, ASHTON, SWELLENDAM, HEIDELBERG, GEORGE, KNYSNA, PLETTENBERG BAY, PORT ELIZABETH, PORT ALFRED TO EAST LONDON AND RETURN ALONG THE SAME ROUTE. W2 STELLENBOSCH - MATATIELE

FROM STELLENBOSCH KAYAMANDI TAXI RANK TURN RIGHT ONTO N1, WORCESTER, LAINGSBURG, BEAUFORT WEST, ABERDEEN, GRAAFF REINET, MIDDELBURG, STEYNSBERG, MOLTENO, DORDRECHT, INDWE, ELLIOT, UGIE, MACLEAR, MOUNT FLETCHER TO MATATIELE AND RETURN ALONG THE SAME ROUTE. W21 STELLENBOSCH - MATATIELE

FROM STELLENBOSCH KAYAMANDI TAXI RANK TURN RIGHT ONTO N1, PAARL, WORCESTER, LAINGSBURG, BEAUFORT WEST, ABERDEEN, GRAAFF REINET, CRADOCK, TARKASTAD, QUEENSTOWN, LADY FRERE, CALA, ELLIOT, UGIE, MACLEAR, MOUNT FLETCHER TO MATATIELE AND RETURN ALONG THE SAME ROUTE. W3 STELLENBOSCH - KEISKAMAHOEK

FROM STELLENBOSCH KAYAMANDI TAXI RANK TURN RIGHT ONTO N1, PAARL, WORCESTER, LAINGSBURG, BEAUFORT WEST, ABERDEEN, GRAAFF REINET, PEARSTON, COOKHOUSE, FORT BEAUFORT, ALICE, PEDDIE TO KEISKAMAHOEK AND RETURN ALONG THE SAME ROUTE. W4 STELLENBOSCH - CALA

W4 STELLENBOSCH - (

FROM STELLENBOSCH KAYAMANDI TAXI RANK TURN RIGHT ONTO N1, PAARL, WORCESTER, LAINGSBURG, BEAUFORT WEST, ABERDEEN, GRAAFF REINET, CRADOCK, TARKASTAD, QUEENSTOWN, LADY FRERE TO CALA AND RETURN THE SAME ROUTE. W5 STELLENBOSCH - UMTATA

FROM STELLENBOSCH KAYAMANDI TAXI RANK TURN RIGHT ONTO N1, PAARL, WORCESTER, LAINGSBURG, BEAUFORT WEST, ABERDEEN, GRAAFF REINET, CRADOCK, TARKASTAD, QUEENSTOWN, COFIMVABA, TSOMO, GQAMAKHWE, BUTTERWORTH, CENTANE, IDUTYWA, ELLIOTDALE, MQANDULI TO UMTATA AND RETURN ALONG THE SAME ROUTE. W6 STELLENBOSCH - WILLOWVALE

FROM STELLENBOSCH KAYAMANDI TAXI RANK TURN RIGHT ONTO N1, PAARL, WORCESTER, LAINGSBURG, BEAUFORT WEST, ABERDEEN, GRAAFF REINET, CRADOCK, TARKASTAD, QUEENSTOWN, COFIMVABA, TSOMO, NGQAMAKHWE, BUTTERWORTH, CENTANE TO WILLOWVALE AND RETURN ALONG THE SAME ROUTE. W7 STELLENBOSCH - PORT ELIZABETH

FROM STELLENBOSCH KAYAMANDI TAXI RANK TURN RIGHT ONTO N1, KLEINMOND, HERMANUS, GANSBAAI, RIVIERSONDEREND, SWELLENDAM, HEIDELBERG, RIVERSDALE, GEORGE, KNYSNA, PLETTENBERG BAY, HUMANSDORP TO PORT ELIZABETH AND RETURN ALONG THE SAME ROUTE. W9 STELLENBOSCH - UMTATA

No. 40855 29

FROM STELLENBOSCH KAYAMANDI TAXI RANK TURN RIGHT ONTO N1, PAARL, WORCESTER, LAINGSBURG, BEAUFORT WEST, ABERDEEN, GRAAFF REINET, MIDDELBURG, STEYNSBURG, THREE SISTERS, HANOVER, COLESBURG, BURGERDORP, ALIWAL NORTH, STERKSPRUIT, CRADOCK, SADA, QUEENSTOWN, LADY FRERE, COFIMVABA, TSOMO, ENGCOBO, DORDRECHT, INDWE, UGIE, MACLEAR, TSOLO, QUMBU, MOUNT FRERE, MOUNT FLETCHER, MATATIELE, KOKSTAD, PEARSTON, ADELAIDE, FORT BEAUFORT, ALICE, PEDDIE, KING WILLIAMS TOWN, EAST LONDON, BUTTERWORTH, CENTANE, IDUTYWA, WILLOWVALE TO UMTATA AND RETURN ALONG THE SAME ROUTE. W11 STELLENBOSCH - PORT ELIZABETH FROM STELLENBOSCH KAYAMANDI TAXI RANK TURN RIGHT ONTO N1, PAARL, WORCESTER, ASHTON, ROBERTSON, GRABOUW, HERMANUS, RIVIERSONDEREND, SWELLENDAM, HEIDELBERG, RIVERSDALE, GEORGE, KNYSNA, PLETTENBERG BAY TO PORT ELIZABETH AND RETURN ALONG THE SAME ROUTE. W18 STELLENBOSCH - GEORGE FROM STELLENBOSCH KAYAMANDI TAXI RANK TURN RIGHT ONTO N1, PAARL, WORCESTER AND ROBERTSON TO ASHTON, SWELLENDAM, HEIDELBERG, RIVERSDALE AND MOSSEL BAY TO GEORGE ALONG THE SAME ROUTE. W20 STELLENBOSCH - BIZZANA FROM STELLENBOSCH KAYAMANDI TAXI RANK TURN RIGHT ONTO N1, PAARL, WORCESTER, LAINGSBURG, BEAUFORT WEST, TURN RIGHT ONTO R61, GRAAFF REINET, CRADOCK, TARKASTAD, QUEENSTOWN, COFIMVABA, ENGCOBO, UMTATA, QUMBU, MOUNT FRERE, MOUNT FLETCHER, MOUNT AYLIFF TO BIZZANA AND RETURN SAME ROUTE. OP.8374144. (2) MOLWANA MANTOMBI MARGARET MM ID NO 5506070396081. (3) DISTRICT: BELLVILLE. POSTAL ADDRESS: 793 WIMPY HOMES, OLD CROSS ROADS, NYANGA, 7750. (4) ADDITIONAL AUTHORITY, PERMIT NO. 1860763/1 FROM MOLWANA MANTOMBI MARGARET MM (15 X PASSENGERS, DISTRICT: BELLVILLE). (5) 1 X 15 PASSENGERS. (6) THE CONVEYANCE OF TAXI PASSENGERS. (7) AUTHORITY: Permit No. 1860763/1 THIS OPERATING LICENCE HAS ALREADY BEEN USED FOR SCRAPPING/RECAPITALISATION AND A SECOND APPLICATION FOR SCRAPPING MAY NOT BE MADE WITH THIS OPERATING LICENCE. ADDITIONAL AUTHORITY MINIBUUS TAXI-TYPE SERVICE

2 BELLVILLE - NYANGA

FROM TAXI RANK AT BELLVILLE, RIGHT INTO CHARL MALAN STREET, RIGHT INTO BELLRAIL ROAD, RIGHT INTO MODDERDAM ROAD, LEFT INTO BORCHARDS QUARRY ROAD, RIGHT INTO NY 108, LEFT INTO OWEN ROAD, LEFT INTO MILLERS ROAD, RIGHT INTO ZWELITSHA DRIVE, RIGHT INTO SITHANDATHU ROAD TO NYANGA TAXI RANK AND RETURN ALONG THE SAME ROUTE. 4 BELLVILLE - MOWBRAY

FROM THE TAXI RANK AT BELLVILLE, RIGHT INTO CHARL MALAN STREET, RIGHT INTO BELLRAIL ROAD, RIGHT INTO MODDERDAM ROAD WHICH BECOMES DUINEFONTEIN ROAD, RIGHT INTO KLIPFONTEIN ROAD, ALONG KLIPFONTEIN ROAD WHICH BECOMES DURBAN ROAD TO TAXI RANK AT MOWBRAY RAILWAY STATION AND RETURN ALONG THE SAME ROUTE.

40 BELLVILLE - WALLACEDENE

FROM TAXI RANK AT BELLVILLE RAILWAY STATION, RIGHT INTO CHARL MALAN STREET, RIGHT INTO VOORTREKKER ROAD, LEFT INTO OLD PAARL ROAD PAST BRACKENFELL, NORTHPINE, SCOTTSDENE TO WALLACEDENE TURN-OFF TO TAXI RANK WALLACEDENE AND RETURN ALONG THE SAME ROUTE. 175 BELLVILLE - EVERSDAL

FROM TAXI RANK IN BELLVILLE, INTO CHARL MALAN STREET, RIGHT INTO VOORTREKKER ROAD, LEFT WITH OLD PAARL ROAD, LEFT INTO BILL BEZUDENHOUT AVENUE, RIGHT INTO SUIKERBOSSIE STREET, LEFT INTO OLD OAK ROAD, RIGHT INTO PANORAMA ROAD, LEFT INTO MOUNTAINVIEW, RIGHT INTO EDELWEIS STREET, RIGHT INTO KENDAL ROAD, RIGHT INTO SONDAL CROSS EVERSDAL ROAD INTO MOPANIE STREET, LEFT INTO BETHANIE STREET, RIGHT INTO VYEBOOM STREET, EVERSDAL AND RETURN AS FOLLOW: RIGHT INTO HEBRON STREET CROSS EVERSDAL ROAD, INTO CHANTELEUR CROSS MOUNTANVIEW INTO PANORAM ROAD CROSS OLD PAARL ROAD, INTO SONNEBLOM STREET, LEFT INTO BILL BEZUIDENHOUT, RIGHT INTO OLD PAARL ROAD, RIGHT INTO VOORTREKKER ROAD, LEFT INTO CHARL MALAN STREET TO TAXI RANK IN BELLVILLE RAILWAY STATION. 601 BELLVILLE - WELGEMOED

FROM TAXI RANK AT BELLVILLE, INTO STATION ROAD, RIGHT INTO DURBAN ROAD, LEFT INTO AJ WEST ROAD, LEFT INTO MARKET STREET, RIGHT INTO LANDROS STREET, LEFT INTO VOORTREKKER ROAD, RIGHT INTO LINCOLN AVENUE, LEFT INTO FRANS CONRADIE DRIVE, RIGHT INTO MIKE PIENAAR DRIVE, LEFT AT KARL BREMER TO DROP-OFF AND PICK-UP, LEFT INTO MIKE PIENAAR, INTO JIP DE JAGER DRIVE, RIGHT INTO VAN RIEBEECKHOF ROAD TO WELGEDACHT, WELGEMOED TO DROP-OFF AND PICK-UP ONLY AND RETURN ALONG THE SAME ROUTE. 602 BELLVILLE - WELGEMOED

FROM TAXI RANK AT BELLVILLE, INTO STATION ROAD, RIGHT INTO DURBAN ROAD, LEFT INTO AJ WEST ROAD, LEFT INTO MARKET STREET, RIGHT INTO LANDROS STREET, LEFT INTO VOORTREKKER ROAD, RIGHT INTO LINCOLN AVENUE, LEFT INTO HENDRIK VERVOED ROAD, RIGHT INTO JIP DE JAGER DRIVE, RIGHT INTO VAN RIEBEECKHOF ROAD TO WELGEDACHT, WELGEMOED TO DROP-OFF AND PICK-UP ONLY AND RETURN ALONG THE SAME ROUTE. F77 BELLVILLE - MITCHELLS PLAIN

FROM TAXI RANK IN BELLVILLE, INTO CHARL MALAN STREET, RIGHT INTO VOORTREKKER ROAD, RIGHT INTO R300, ALONG R300, LEFT INTO AZ BERMAN ROAD, RIGHT INTO IMPERIAL ROAD, RIGHT INTO FIRST AVENUE TO MITCHELLS PLAIN TAXI RANK MITCHELLS PLAIN AND RETURN ALONG THE SAME ROUTE. M42 BELLVILLE - EAST LONDON

FROM BELLVILLE VIA PAARL, WORCESTER, TOUWSRIVER, LAINGSBURG, LEEU GAMKA, BEAUFORT WEST, ABERDEEN, PEARSTON, SOMERSET EAST, COOKHOUSE, ADELAIDE, FORT BEAUFORT, ALICE, MIDDELDRIFT, KEISKAMMAHOEK, KING WILLIAM'S TOWN, BISHO TO EAST LONDON AND RETURN ALONG THE SAME ROUTE. 405 BELLVILLE - BLOEKOMBOS

FROM BELLVILLE TAXI RANK BELLVILLE, INTO CHARL MALAN STREET, RIGHT INTO VOORTREKKER ROAD, LEFT INTO OLD PAARL ROAD, RIGHT INTO BOTFONTEIN ROAD, LEFT INTO BOESAK STREET, RIGHT INTO FIRST GATE AT WALLACEDENE, INTO SECOND GATE AT BLOEKOMBOS AND RETURN ALONG THE SAME ROUTE. G30 BELLVILLE - UMTATA

FROM TAXI RANK AT BELLVILLE IN CHARL MALAN STREET RIGHT INTO VOORTREKKER STREET LEFT ONTO R300 RIGHT ONTO N1 ALONG N1 PROCEED UNTIL BEAUFORT WEST RIGHT ONTO R61 ALONG R61 AND PROCEED UNTIL ABERDEEN LEFT ONTO R57 AND PROCEED UNTIL GRAAF-REINET RIGHT ONTO R62 ALONG R61 UNTIL TAXI RANK AT UMTATA AND RETURN ALONG THE SAME ROUTE. J23 BELLVILLE - EAST LONDON

FROM BELLVILLE TAXI RANK INTO CHARL MALAN, RIGHT VOORTREKKER ROAD, RIGHT R300, LEFT N2, PROCEED ON N2 PAST SOMERST WEST, GRABOUW, CALEDON, RIVIERSONDEREND, RIVERSDAL, MOSSEL BAY, GEORGE, KNYSNA, PLETTENBERG BAY, HUMANSDORP, PORT ELIZABETH, GRAHAMSTOWN ONTO R72, ALONG R72 TO TAXI RANK IN EAST LONDON AND RETURN ALONG THE SAME ROUTE. U59 BELLVILLE - MOORREESBURG

FROM BELLVILLE STATION TRANSPORT, LEFT INTO BELLRAIL ROAD, RIGHT CHARL MALAN, LEFT INTO VOORTREKKER ROAD, RIGHT INTO DURBAN ROAD, LEFT ONTO N1 OFF - RAMP ONTO N1 PROCEED STRAIGHT ALONG THE N1, RIGHT ONTO N7 OFF - RAMP ONTO THE N7 PROCEED STRAIGHT ALONG THE N7 TO MALMESBURY TO MOORREESBURG AND RETURN ALONG THE SAME ROUTE. K92 BELLVILLE - STELLENBOSCH

FROM BELLVILLE INTERCHANGE LEFT INTO MODDERDAM ROAD, RIGHT INTO VOORTREKKER ROAD, THAT BECOMES STRAND STREET, LEFT INTO LABELLA ROAD, RIGHT INTO BOTTELARY ROAD, RIGHT ONTO R304, JOINS BIRD ROAD, TO TAXI RANK AND RETURN ALONG THE SAME ROUTE. P73 BELLVILLE - GUGULETHU

FROM BELLVILLE INTERCHANGE, RIGHT INTO BELLRAIL ROAD, MODDERDAM ROAD, LEFT BORCHARDS QUARRY, RIGHT NY 5, NY 6, LEFT NY 108, LEFT NY 1 TO GUGULETHU TAXI RANK AND RETURN ALONG THE SAME ROUTE. P51 BELLVILLE - LANGA

FROM BELLVILLE TAXI RANK, CHARL MALAN STREET, LEFT VOORTREKKER ROAD, LEFT VANGUARD DRIVE, RIGHT TO LANGA TAXI RANK AND RETURN ALONG THE SAME ROUTE. K57 BELLVILLE - LOWER CROSS ROADS

FROM TAXI RANK AT BELLVILLE RIGHT INTO CHARL MALAN STREET RIGHT INTO BELLRAIL ROAD RIGHT INTO MODDERDAM ROAD LEFT INTO BORCHARDS QUARRY ROAD RIGHT INTO NY108 LEFT INTO OWEN ROAD LEFT ONTO M5 DRIVE PROCEED TO PHILLIPI NGULUBE ROAD LEFT SYMPHONY ROAD PROCEED RIGHT STOCK ROAD LEFT NGWEBEBA ROAD AND RETURN THE SAME ROUTE. Q56 BELLVILLE - LOWER CROSS ROADS

FROM BELLVILLE INTERCHANGE MODDERDAM ROAD LEFT STELLENBOSCH ROAD RIGHT TO M171 TO SYMPHONY WAY TURN LEFT NONDLWANA ROAD NTLOYIYA ROAD RIGHT QAQNZI STREET LEFT TO LOWER CROSS ROADS TAXI RANK. P72 BELLVILLE - SAMORA

FROM BELLVILLE INTERCHANGE RIGHT INTO BELLRAIL ROAD, ROBERT SOBUKWE ROAD, LEFT INTO BORCHARDS QUARRY, RIGHT MILLER N5, RIGHT NY 6, LEFT NY 108, LEFT NY 1, RIGHT LANSDOWNE LEFT IN DUINEFONTEIN EXTENSION, LEFT INTO VANGUARD DRIVE, LEFT INTO OLIVER TAMBO DRIVE TO RANK AND RETURN ALONG THE SAME ROUTE.

P54 BELLVILLE - CAPE GATE MALL

FROM BELLVILLE PUBLIC TRANSPORT INTERCHANGE, RIGHT INTO CHARL MALAN LEFT VOORTREKKER RIGHT INTO DURBAN ROAD, RIGHT INTO N1, LEFT INTO OKAVANGO ROAD, RIGHT INTO CAPE GATE CENTRE AND RETURN ALONG THE SAME ROUTE. P55 BELLVILLE - TYGER VALLEY MALL VIA TYGER WATERFRONT

FROM BELLVILLE PUBLIC TRANSPORT INTERCHANGE, LEFT INTO BELLRAIL ROAD, RIGHT INTO CHARL MALAN, LEFT VOORTREKKER ROAD, RIGHT INTO DURBAN ROAD, LEFT INTO BILL BEZUIDENHOUT, RIGHT INTO FRANS CONRADIE, (DROP OFF ONLY AT WOODBRIDGE SHOPPING CENTRE AND TYGER WATERFRONT AREA, RIGHT INTO TYGER VALLEY MALL AND RETURN ALONG THE SAME ROUTE. P56 BELLVILLE - VREDEKLOOF

FROM BELLVILLE PUBLIC TRANSPORT INTERCHANGE, BELLRAIL ROAD, LEFT MODDERDAM ROAD, RIGHT VOORTREKKER ROAD, LEFT INTO OLD PAARL, LEFT INTO BILL BEZUIDENHOUT, RIGHT INTO SUIKERBOSSIE ROAD, LEFT INTO OLD OAK, RIGHT INTO EVERSDAL/STELLENRYK, RIGHT INTO DE BRON, RIGHT INTO VREDEKLOOF, LEFT INTO BOULEVARD ROAD, RIGHT INTO DE BRON ROAD AND RETURN ALONG THE SAME ROUTE. J33 BELLVILLE - CENTURY CITY VIA N1

FROM BELLVILLE TAXI RANK INTO SOUTH STREET, RIGHT INTO DURBAN ROAD, LEFT ONTO N1 FREEWAY, LEFT INTO SABLE ROAD, RIGHT INTO RATANGA ROAD AND RIGHT INTO CENTURY CITY TAXI RANK AND RETURN ALONG THE SAME ROUTE. F43 BELLVILLE - ATLANTIS

FROM TAXI RANK AT BELLVILLE RAILWAY STATION BELLVILLE, INTO SOUTH ROAD, RIGHT INTO DURBAN ROAD, ALONG DURBAN ROAD WHICH BECOMES WILLIE VAN SCHOOR ROAD, ALONG WILLIE VAN SCHOOR ROAD WHICH BECOMES DURBANVILLE ROAD, ALONG DURBANVILLE ROAD, AT CIRCLE IN DURBANVILLE INTO KOEBERG ROAD, INTO ADDERLEY STREET, INTO R304, ALONG R304 TO ATLANTIS, LEFT INTO REYGERSDAL ROAD, RIGHT INTO WESFLEUR CIRCLE, LEFT INTO TAXI RANK AT WESFLEUR ATLANTIS AND RETURN ALONG THE SAME ROUTE. Q74 BELLVILLE - CERES

FROM BELLVILLE TAXI RANK CHARL MALAN ROAD, VOORTREKKER ROAD, R300, N1, KLAPMUTS ROAD TO WELLINGTON ROAD, R303 PAST HERMON, TULBAGH, WOLSELY TO

CERES AND RETURN ALONG THE SAME ROUTE. DROP OFF ONLY. N73 BELLVILLE - DU NOON

FROM BELLVILLE TAXI RANK INTO CHARL MALAN LEFT INTO VOORTREKKER RIGHT INTO DURBAN ROAD INTO FRANS CONRADIE INTO MCINTYRE, INTO PLATTEKLOOF ROAD INTO POTSDAM INTO DU NOON TAXI RANK AND RETURN ALONG THE SAME ROUTE. R94 BELLVILLE - ROBERTSON

FROM BELLVILLE STATION TRANSPORT INTERCHANGE OFF BELLRAIL ROAD, LEFT INTO BELLRAIL ROAD, RIGHT INTO CHARL MALAN STREET, LEFT INTO VOORTREKKER ROAD, RIGHT INTO DURBAN ROAD (NO PICK UP & DROP OFFS) RIGHT ONTO N1 OFF-RAMP ONTO THE N1 VIA HOOG STREET, LEFT INTO HOOG STREET VIA WORCESTER VIA R60 RIGHT INTO ROBERTSON TAXI RANK AND RETURN ALONG THE SAME ROUTE. H56 BELLVILLE - HERMANUS

FROM TAXI RANK AT BELLVILLE CHARL MALAN STREET RIGHT INTO VOORTREKKER STREET RIGHT INTO R300 LEFT INTO N2 ALONG N2 TO SOMERSET WEST, GRABOUW, BOTRIVER LEFT INTO HAWSTON, ZWELIHLENA HERMANUS TAXI RANK AND RETURN ALONG THE SAME ROUTE.

H57 BELLVILLE - WORCESTER

FROM TAXI RANK AT BELLVILLE LEFT INTO CHARL MALAN STREET RIGHT INTO VOORTREKKER STREET LEFT INTO R300 KUILSRIVER NATIONAL ROAD RIGHT N1 PASS PAARL TILL FIRST ROBOT TILL WORCESTER TURN RIGHT INTO BRANDWEG ROAD ALONG RABIE AVENUE LEFT INTO TULBACH STREET TILL TAXI RANK AT THE CORNER OF BARING AND TULBACH STREET AT WORCESTER AND RETURN ALONG THE SAME ROUTE. K91 BELLVILLE - GEORGE

FROM BELLVILLE INTERCHANGE, RIGHT INTO VOORTREKKER ROAD, R300, N2, SOMERSET WEST, GRABOUW, CALEDON, HEIDELBERG, MOSSEL BAY TO GEORGE TAXI RANK AND RETURN ALONG THE SAME ROUTE. T7 BELLVILE - STERKSPRUIT

FROM BELLVILLE STATION TRANSPORT INTERCHANGE OFF BELLRAIL ROAD, LEFT INTO BELLRAIL ROAD, RIGHT INTO CHARL MALAN STREET, LEFT INTO VOORTREKKER ROAD, RIGHT INTO DURBAN ROAD (NO PICK UP AND DROP OFFS) RIGHT ONTO N1 OFF-RAMP ONTO THE N1, VIA PAARL, WORCESTER, LAINGSBURG, BEAUFORT WEST, THREE SISTERS, RICHMOND, HANOVER, VENTERSTAD, BURGERSDORP, ALIWAL NORTH TO STERKSPRUIT AND RETURN ALONG THE SAME ROUTE. T11 BELLVILLE - MATATIELE

FROM BELLVILLE STATION TRANSPORT INTERCHANGE OFF BELLRAIL ROAD, LEFT INTO BELLRAIL ROAD, RIGHT INTO CHARL MALAN STREET, LEFT INTO VOORTREKKER ROAD, RIGHT INTO DURBAN ROAD, (NO PICK UP AND DROP OFFS) RIGHT ONTO N1 OFF-RAMP ONTO N1, VIA PAARL, WORCESTER, LAINGSBURG, BEAUFORT WEST, THREE SISTERS, RICHMOND, HANOVER, MIDDELBURG, STEYNSBURG, MOLTENO, DORDRECHT, ELLIOT, UGIE, MACLEAR, MOUNT FLETCHER TO MATATIELE AND RETURN ALONG THE SAME ROUTE. T12 BELLVILLE - CALA

FROM BELLVILLE STATION TRANSPORT INTERCHANGE OFF BELLRAIL ROAD, LEFT INTO BELLRAIL ROAD, RIGHT INTO CHARL MALAN STREET, LEFT INTO VOORTREKKER ROAD, RIGHT INTO DURBAN ROAD, (NO PICK UP AND DROP OFFS) RIGHT ONTO N1 OFF-RAMP ONTO THE N1, VIA PAARL, WORCESTER, LAINGSBURG, BEAUFORT WEST, ABERDEEN, GRAAFF REINET, CRADOCK, TARKASTAD, QUEENSTOWN, LADY FRERE TO CALA AND RETURN ALONG THE SAME ROUTE. T13 BELLVILLE - WILLOWVALE

FROM BELLVILLE STATIONTRANSPORT INTERCHANGE OFF BELLRAIL ROAD, LEFT INTO BELLRAIL ROAD, RIGHT INTO CHARL MALAN STREET, LEFT INTO VOORTREKKER ROAD, RIGHT INTO DURBAN ROAD, (NO PICK UP AND DROP OFFS) RIGHT ONTO N1 OFF-RAMP ONTO THE N1, VIA PAARL, WORCESTER, LAINGSBURG, BEAUFORT WEST, ABERDEEN, GRAAFF REINET, CRADOCK, TARKASTAD, QUEENSTOWN, COFIMVABA, TSOMO, NGQAMKWE, CENTANE TO WILLOWVALE AND RETURN ALONG THE SAME ROUTE. T3 BELLVILLE - MATATIELE

FROM BELLVILLE STATION TRANSPORT INTERCHANGE OFF BELLRAIL ROAD, LEFT INTO BELLRAIL ROAD, RIGHT INTO CHARL MALAN STREET, LEFT INTO VOORTREKKER ROAD,

RIGHT INTO DURBAN ROAD, (NO PICK UP AND DROP OFFS) RIGHT ONTO N1 OFF-RAMP ONTO THE N1 VIA PAARL, WORCESTER, LAINGSBURG, BEAUFORT WEST, ABERDEEN, GRAAFF REINET, MIDDELBURG, STEYNSBURG, MOLTENO,DORDRECHT, INDWE, ELLIOT, UGIE, MACLEAR, MOUNT FLETCHER TO MATATIELE AND RETURN ALONG THE SAME ROUTE. T4 BELLVILLE - MATATIELE

FROM BELLVILLE STATION TRANSPORT INTERCHANGE OFF BELLRAIL ROAD, LEFT INTO BELLRAIL ROAD, RIGHT INTO CHARL MALAN STREET, LEFT INTO VOORTREKKER ROAD, RIGHT INTO DURBAN ROAD, (NO PICK UP AND DROP OFFS) RIGHT ONTO N1 OFF-RAMP ONTO THE N1, VIA PAARL, WORCESTER, LAINGSBURG, BEAUFORT WEST, ABERDEEN, GRAAFF REINET, CRADOCK, TARKASTAD, QUEENSTOWN, LADY FRERE, CALA, ELLIOT, UGIE, MACLEAR, MOUNT FLETCHER TO MATATIELE AND RETURN ALONG THE SAME ROUTE. T5 BELLVILLE - UMTATA

FROM BELLVILLE STATION TRANSPORT INTERCHANGE OFF BELLRAIL ROAD, LEFT INTO BELLRAIL ROAD, RIGHT INTO CHARL MALAN STREET, LEFT INTO VOORTREKKER ROAD, RIGHT INTO DURBAN ROAD, (NO PICK UP AND DROP OFFS) RIGHT ONTO N1 OFF-RAMP ONTO THE N1, VIA PAARL, WORCESTER, LAINGSBURG, BEAUFORT WEST, ABERDEEN, GRAAFF REINET, MIDDELBURG, STEYNSBURG, CRADOCK, SADA, QUEENSTOWN, LADY FRERE, COFIMVABA, TSOMO, ENGCOBO, DORDRECHT, INDWE, UGIE, MACLEAR, TSOLO, QUMBU, MOUNT FRERE, MOUNT FLETCHER, MATATIELE, KOKSTAD, PEARSTON, ADELAIDE, FORT BEAUFORT, ALICE, PEDDIE, KING WILLIAMSTOWN, EAST LONDON, BUTTERWORTH, CENTANE, IDUTYWA, WILLOWVALE TO UMTATA AND RETURN ALONG THE SAME ROUTE. T6 BELLVILLE - KING WILLIAMS TOWN

FROM BELLVILLE STATION TRANSPORT INTERCHANGE OFF BELLRAIL ROAD, LEFT INTO BELLRAIL ROAD, RIGHT INTO CHARL MALAN STREET, LEFT INTO VOORTREKKER ROAD, RIGHT INTO DURBAN ROAD, (NO PICK UP AND DROP OFFS) RIGHT ONTO N1 OFF-RAMP ONTO THE N1, VIA PAARL, WORCESTER, LAINGSBURG, BEAUFORT WEST, ABERDEEN, GRAAFF REINET, CRADOCK, TARKASTAD, QUEENSTOWN, CATHACART, STUTTERHEIM TO KING WILLIAMS TOWN AND RETURN ALONG THE SAME ROUTE. K90 BELLVILLE - KING WILLIAM'S TOWN

BELLVILLE - CHARL MALAN RIGHT VOORTREKKER ROAD LEFT R300 - RIGHT N1 PROCEED OVER N1 PAST PAARL, WORCESTER, DE DOORNS, TOUWSRIVER, LAINGSBURG, BEAUFORT WEST, RIGHT ONTO R61 PAST ABERDEEN, GRAAFF REINET, PROCEED PAST BEDFORD, ADELAIDE, FORT BEAUFORT, PROCEED OVER R63 TURN - LEFT HIGH STREET TO ALICE TAXI RANK. LEFT R63 TO KEISKAMMAHOEK TAXI RANK OPPOSITE POST OFFICE, PROCEED WITH R352 TO TANDALA, LEFT N2. PROCEED ALONG N2 RIGHT TO WELLINGTON STREET TO KING WILLIAM'S TOWN TAXI RANK AND RETURN ALONG THE SAME ROUTE. T8 BELLVILLE - LADY FRERE

FROM BELLVILLE SATION TRANSPORT INTERCHANGE OFF BELLRAIL ROAD, LEFT INTO BELLRAIL ROAD, RIGHT INTO CHARL MALAN STREET, LEFT INTO VOORTREKKER ROAD, RIGHT INTO DURBAN ROAD, (NO PICK UP AND DROP OFFS) RIGHT ONTO N1 OFF-RAMP ONTO THE N1, VIA PAARL, WORCESTER, LAINGSBURG, BEAUFORT WEST, ABERDEEN, GRAAFF REINET, CRADOCK, TARKASTAD, QUEENSTOWN TO LADY FRERE AND RETURN ALONG THE SAME ROUTE. T10 BELLVILLE - IDUTYWA

110 BELLVILLE - IDUTYWA

FROM BELLVILLE STATION TRANSPORT INTERCHANGE OFF BELLRAIL ROAD, LEFT INTO BELLRAIL ROAD, RIGHT INTO CHARL MALAN STREET, LEFT INTO VOORTREKKER ROAD, RIGHT INTO DURBAN ROAD, (NO PICK UP AND DROP OFFS) RIGHT ONTO N1 OFF-RAMP ONTO THE N1, VIA PAARL, WORCESTER, LAINGSBURG, BEAUFORT WEST, ABERDEEN, GRAAFF REINET, CRADOCK, TARKASTAD, QUEENSTOWN, COFIMVABA, TSOMO, NGQAMAKWE, BUTTERWORTH TO IDUTYWA AND RETURN ALONG THE SAME ROUTE. V89 BELLVILLE - VREDENDAL

FROM BELLVILLE STATION TRANSPORT INTERCHANGE OFF BELLRAIL ROAD, LEFT INTO BELLRAIL ROAD, RIGHT INTO CHARL MALAN STREET, LEFT INTO VOORTREKKER ROAD, RIGHT INTO DURBAN ROAD, (NO PICK UP & DROP OFFS) LEFT ONTO N1 OFF- RAMP ONTO THE N1, PROCEED ALONG THE N1 RIGHT ONTO N7 OFF-RAMP ONTO N7 PROCEED STRAIGHT ALONG THE N7 TOWARDS MALMESBURY, MOORREESBURG, PIKETBERG, CITRUSDAL, CLANWILLIAMS TOWN, KLAWER TO VREDENDAL AND RETURN ALONG THE SAME ROUTE.

U61 BELLVILLE - BONNIEVALE

FROM BELLVILLE STATION TRANSPORT, LEFT INTO BELLRAIL ROAD, RIGHT CHARL MALAN, LEFT INTO VOORTREKKER ROAD, RIGHT INTO DURBAN ROAD, RIGHT ONTO N1 OFF - RAMP ONTO N1 PROCEED STRAIGHT ALONG THE N1 TO PAARL, WORCESTER, ROBERTSON PAST ASHTON TURN RIGHT TO BONNIEVALE AND RETURN ALONG THE SAME ROUTE.

U64 BELLVILLE - DURBAN

FROM BELLVILLE STATION TRANSPORT, LEFT INTO BELLRAIL ROAD, RIGHT CHARL MALAN, LEFT INTO VOORTREKKER ROAD, RIGHT INTO DURBAN ROAD, RIGHT ONTO N1 OFF - RAMP ONTO N1 PROCEED STRAIGHT ALONG THE N1 TO PAARL, WORCESTER, LAINGSBURG, BEAUFORT WEST, RICHMOND, HANOVER, MIDDELBURG, STEYNSBURG, MOLTENO, DODRECHT, INDWE, ELLIOT, UGIE, MACLEAR, MOUNT FLETCHER, MATATIELE, KOKSTAD TO DURBAN AND RETURN ALONG THE SAME ROUTE T16 BELLVILLE - PORT ELIZABETH

FROM BELLVILLE STATION TRANSPORT INTERCHANGE OFF BELLRAIL ROAD, LEFT INTO BELLRAIL ROAD, RIGHT INTO CHARL MALAN STREET, LEFT INTO VOORTREKKER ROAD, RIGHT INTO DURBAN ROAD, (NO PICK UP AND DROP OFFS) RIGHT ONTO N1 OFF-RAMP ONTO THE N1, VIA PAARL, WORCESTER, ASHTON, SWELLENDAM, HEIDELBERG, GEORGE, KNYSNA, PLETTENBERG BAY TO PORT ELIZABETH AND RETURN ALONG THE SAME ROUTE. T14 BELLVILLE - UMTATA

FROM BELLVILLE STATION TRANSPORT INTERCHANG OFF BELLRAIL ROAD, LEFT INTO BELLRAIL ROAD, RIGHT INTO CHARL MALAN STREET, LEFT INTO VOORTREKKER ROAD, RIGHT INTO DURBAN ROAD, (NO PICK UP AND DROP OFFS) RIGHT ONTO N1 OFF-RAMP ONTO THE N1, VIA PAARL, WORCESTER, LAINGSBURG, BEAUFORT WEST, ABERDEEN, GRAAFF REINET, CRADOCK, TARKASTAD, QUEENSTOWN, COFIMVABA, TSOMO, NGQAMAKWE, CENTANE, WILLOWVALE, IDUTYWA, ELLIOTDALE, MQANDULI TO UMTATA AND RETURN ALONG THE SAME ROUTE. U58 BELLVILLE - VILLIERSDORP

030 BELLVILLE - VILL

FROM BELLVILLE STATION TRANSPORT, RIGHT INTO BELLRAIL ROAD, LEFT INTO ROBERT SOBUKWE ROAD, RIGHT INTO VOORTREKKER ROAD WHICH BECOMES STRAND ROAD, WHICH BECOMES VAN RIEBEECK ROAD (R102) LEFT ONTO THE N2 PROCEED STRAIGHT ALONG THE N2 TO GRABOUW TO VILLIERSDORP AND RETURN ALONG THE SAME ROUTE. N88 BELLVILLE - WORCESTER VIA ASHTON

FROM BELLVILLE INTERCHANGE, VOORTREKKER, RIGHT DURBAN ROAD VIA N1, PAARL, WORCESTER, ROBERTSON, MONTAGUE TO ASHTON TAXI RANK AND RETURN ALONG THE SAME ROUTE.

W96 BELLVILLE - NOMZAMO VIA N2 (R102)

FROM BELLVILLE PUBLIC TRANSPORT INTERCHANGE, RIGHT BELRAIL ROAD, PROCEED STRAIGHT ALONG BELRAIL ROAD, LEFT INTO DE LA HAYE AVENUE, RIGHT INTO STRAND ROAD (R102), WHICH BECOMES VAN RIEBEECK ROAD (R102), PROCEED STRAIGHT ALONG VAN RIEBEECK (R102), WHICH BECOMES OLD MAIN ROAD(102), LEFT ONTO THE N2, PROCEED STRAIGHT ALONG THE N2, TURN RIGHT INTO HLATHI DRIVE, LEFT INTO MICHAEL STREET, PROCEED STRAIGHT ALONG MICHAEL STREET TO NOMZAMO PUBLIC TRANSPORT INTERCHANGE SITUATED C/O MICHAEL AND MANENGELE ROAD, INTERCHANGE AND RETURN ALONG THE SAME ROUTE, WITH CONDITION THAT NO PASSENGERS BE PICKED UP ALONG THE ROUTE.

W97 BELLVILLE - NOMZAMO VIA N2, (R300)

FROM BELLVILLE PUBLIC TRANSPORT INTERCHANGE, RIGHT CHARL MALAN STREET, RIGHT INTO VOORTREKKER ROAD (R102), WHICH BECOME STRAND ROAD (R102), TURN RIGHT ONTO R300) OFF-RAMP ONTO KUILSRIVER ROAD (R300), PROCEED STRAIGHT ALONG KUILS RIVER ROAD (R300), LEFT ONTO THE N2, PROCEED STRAIGHT ALONG THE N2, TURN RIGHT INTO HLATHI DRIVE, LEFT INTO SOLOMON STREET. WHICH BECOMES MICHAEL STREET, PROCEED STRAIGHT ALONG MICHAEL STREET TO NOMZAMO PUBLIC TRANSPORT INTERCHANGE SITUATED C/O MICHAEL AND MANENGELE ROAD, INTERCHANGE AND RETURN ALONG THE SAME ROUTE. 124 BELLVILLE - CAPE TOWN

FROM TAXI RANK IN SUID STREET BELLVILLE, RIGHT INTO CHARL MALAN STREET, LEFT INTO VOORTREKKER ROAD, ALONG VOORTREKKER ROAD THROUGH PAROW, GOODWOOD, MAITLAND AND SALT RIVER, INTO RUSSEL STREET, RIGHT INTO SIR LOWRY ROAD, RIGHT INTO OSWALD PIROW STREET TO TOP DECK CAPE TOWN RAILWAY STATION CAPE TOWN AND RETURN ALONG THE SAME ROUTE. (DROP-OFF ONLY) 397 GUGULETU - WYNBERG

FROM TAXI RANK IN GUGULETU ONTO NY 1, ALONG NY 1 TO LANSDOWNE ROAD, AROUND WETTON CIRCLE, INTO WETTON ROAD, ALONG WETTON ROAD, OVER ROSMEAD AVENUE, LEFT INTO MORON ROAD TO TAXI RANK IN WYNBERG AND RETURN AS FOLLOWS: INTO CHURCH STREET, RIGHT INTO EGHAM ROAD, RIGHT INTO WETTON ROAD, AROUND WETTON CIRCLE, INTO LANSDOWNE ROAD, ONTO NY 1.

OP.8374153. (2) DLAMBULO MZIWETHU M ID NO 8411116227084. (3) DISTRICT: WYNBERG. POSTAL ADDRESS: 44504 NCWADI CRESCENT, MAKHAZA, KHAYELITSHA, 7784. (4) ADDITIONAL AUTHORITY, PERMIT NO. 1875477/0 FROM DLAMBULO MZIWETHU M (15 X PASSENGERS, DISTRICT: WYNBERG). (5) 1 X 15 PASSENGERS. (6) THE CONVEYANCE OF TAXI PASSENGERS. (7) AUTHORITY: Permit No. 1875477/0

ADDITIONAL AUTHORITY

E9 KHAYELITSHA - EAST LONDON

FROM TAXI RANK AT THE TREK GARAGE IN KHAYELITSHA, INTO LANSDOWNE ROAD, LEFT INTO MEW WAY, RIGHT ONTO N2, ALONG N2 TO KING WILLIAMS TOWN, ALONG N2 TO THE AMALINDA OFF-RAMP IN EAST LONDON, PROCEED ALONG THE OFF-RAMP TO THE STOP STREET, TURN RIGHT INTO VOORTREKKER ROAD AND PROCEED ALONG VOORTREKKER ROAD WHICH BECOMES AMALINDA MAIN ROAD TO THE FRERE HOSPITAL, TURN RIGHT INTO LENNOX ROAD AND PROCEED TO THE 4 WAY STOP AT THE ORIENTAL PLAZA, PROCEED ALONG MILNER ROAD TO THE STOP STREET, TURN RIGHT INTO ST. JOHN'S ROAD TO THE ROBOT, THEN TURN LEFT INTO NORTH WEST EXPRESS WAY, PROCEED ALONG NORTH WEST EXPRESS WAY WHICH BECOMES BUFFALO STREET, TURN INTO EAST LONDON TAXI CITY RANK AND RETURN. E8 KHAYELITSHA - EAST LONDON

E8 KHAYELIISHA - EAST LONDON

FROM TAXI RANK AT THE TREK GARAGE IN KHAYELITSHA, INTO LANSDOWNE ROAD, LEFT INTO MEW WAY, RIGHT ONTO N2, ALONG N2 TO PORT ELIZABETH, INTO R72, ALONG R72 TO TAXI RANK IN EAST LONDON AND RETURN ALONG THE SAME ROUTE. M39 KHAYELITSHA - EAST LONDON

FROM KHAYELITSHA VIA SOMERSET WEST, SWELLENDAM, RIVERSDALE, GEORGE, KNYSNA, HUMANSDORP, PORT ELIZABETH, GRAHAMSTOWN, PEDDIE, KING WILLIAM'S TOWN TO EAST LONDON AND RETURN SUBJECT TO THE CONDITION THAT NO PERSONS MAY BE PICKED UP ON THE FORWARD JOURNEY AFTER LEAVING KHAYELITSHA AND ON THE RETURN JOURNEY NO PERSONS TO BE PICKED UP AFTER LEAVING EAST LONDON AND NOT SET DOWN BEFORE REACHING KHAYELITSHA. 064 KHAYELITSHA - EAST LONDON

FROM KHAYELITSHA, LEFT INTO MEW WAY, RIGHT ONTO N2, PAST SOMERSET WEST, GRABOUW, CALEDON, SWELLENDAM, RIVERSDALE, GEORGE, KNYSNA, HUMANSDORP, PORT ELIZABETH, GRAHAMSTOWN, FORT BEAUFORT, ALICE, KING WILLIAMS TOWN, MDANTSANE TO EAST LONDON AND RETURN THE SAME ROUTE. M41 KHAYELITSHA - EAST LONDON

FROM KHAYELITSHA VIA PAARL, WORCESTER, TOUWSRIVER, LAINGSBURG, LEEU GAMKA, BEAUFORT WEST, ABERDEEN, PEARSTON, SOMERSET EAST, COOKHOUSE, ADELAIDE, FORT BEAUFORT TO MDALA AND FROM TANDALA TO EAST LONDON VIA KING WILLIAM'S TOWN AND RETURN SUBJECT TO THE CONDITION THAT NO PERSONS MAY BE PICKED UP ON THE FORWARD JOURNEY AFTER LEAVING KHAYELITSHA AND ON THE RETURN JOURNEY NO PERSONS MAY BE SET DOWN BEFORE REACHING KHAYELITSHA. 536 KHAYELITSHA - UMTATA

FROM THE TREK GARAGE IN LANSDOWNE ROAD KHAYELITSHA, LEFT INTO MEW WAY, LEFT ONTO N2, LEFT ONTO R300, ONTO N1, ALONG N1 UNTIL BEAUFORT WEST, RIGHT INTO R61, ALONG R61 UNTIL UMTATA, R61 BECOMES MAIN ROAD UMTATA TO TAXI RANK IN MAIN ROAD UMTATA AND RETURN ALONG THE SAME ROUTE. 537 KHAYELITSHA - EAST LONDON

FROM THE TREK GARAGE IN LANSDOWNE ROAD KHAYELITSHA, LEFT INTO MEW WAY, LEFT ONTO N2, LEFT ONTO R300, ONTO N1, ALONG N1 UNTIL BEAUFORT WEST, RIGHT INTO R61, ALONG R61 TOWARDS GRAAFF REINETTE, TURN RIGHT TO PORT ELIZABETH, THROUGH JANSENVILLE, SOMERSET EAST, ADELAIDE, FORT BEAUFORT, MADALA, ALICE, KING WILLIAMS TOWN TO EAST LONDON AND RETURN ALONG THE SAME ROUTE. F55 KHAYELITSHA - KING WILLIAMSTOWN

FROM TAXI RANK AT THE TREK GARAGE IN KHAYELITSHA, INTO LANSDOWNE ROAD, LEFT INTO MEW WAY, RIGHT ONTO N2, ALONG N2 TO KING WILLIAMSTOWN AND RETURN ALONG THE SAME ROUTE. L79 KHAYELITSHA - LADY FRERE

FROM TAXI RANK AT THE TREK GARAGE IN LANSDOWNE ROAD KHAYELITSHA. LEFT INTO MEW WAY, LEFT ONTO R300, ONTO N1 ALONG N1 TO BEAUFORT WEST INTO DONKIN STREET, RIGHT INTO VOORTREKKER STREET, INTO R61, ALONG R61 TO ABERDEEN, LEFT ONTO R57 TO GRAAF REINET, THEN ALONG THE R61 TO QUEENSTOWN, STRAIGHT TO LADY FRERE AND RETURN THE SAME ROUTE. L80 KHAYELITSHA - WILLOWVALE

FROM TAXI RANK AT THE TREK GARAGE IN LANSDOWNE ROAD KHAYELITSHA, LEFT INTO MEW WAY, LEFT ONTO R300, ONTO N1 ALONG N1 TO BEAUFORT WEST, INTO DONKIN STREET, RIGHT INTO VOORTREKKER STREET, INTO R61, ALONG R61 TO ABERDEEN, LEFT ONTO R57 TO GRAAFF REINET, THEN ALONG THE R61 TO QUEENSTOWN, COFIMVABA, TSOMO, NGQAMAKHWE, BUTTERWORTH, IDUTYWA STRAIGHT TO WILLOWVALE AND RETURN.

M51 KHAYELITSHA - MATATIELE

FROM TAXI RANK AT THE TREK GARAGE IN LANSDOWNE ROAD KHAYELITSHA, LEFT INTO MEW-WAY, LEFT ONTO R300, ONTO N1 ALONG N1 TO BEAUFORT WEST, INTO DONKIN STREET, RIGHT INTO VOORTREKKER STREET, INTO R61 TO ABERDEEN, LEFT ONTO R57 TO GRAAF REINET, LEFT ONTO N10 TO MIDDELBURG, LEFT ONTO R58 TO STEYNSBURG. MOLTENO, DORDRECHT, ELLIOT, INDWE, MACLAER, MOUNT FLETCHER STRAIGHT TO MATATIELE AND RETURN THE SAME ROUTE. M44 KHAYELITSHA - MATATIELE

FROM THE TAXI RANK AT THE TREK GARAGE IN LANSDOWNE ROAD KHAYELITSHA, LEFT INTO MEW WAY, LEFT ONTO R300, ONTO N1 ALONG N1 TO BEAUFORT WEST, INTO DONKIN STREET, RIGHT INTO VOORTREKKER STREET, ONTO R61 TO ABERDEEN, LEFT ONTO R57 TO GRAAF REINETT, LEFT ONTO N10 TO MIDDELBURG, LEFT ONTO R58 TO STEYNSBURG, MOLTENO, DORDRECHT, ELLIOT, INDWE, MACLEAR, MOUNT FLETCHER STRAIGHT TO MATATIELE AND RETURN THE SAME ROUTE. E98 KHAYELITSHA - UMTATA

FROM THE TAXI RANK AT THE TREK GARAGE IN LANSDOWNE ROAD KHAYELITSHA, LEFT INTO MEW WAY, LEFT ONTO R300, ONTO N1, ALONG N1 TO BEAUFORT WEST, INTO DONKIN STREET, RIGHT INTO VOORTREKKER STREET, INTO R61, ALONG R61 TO ABERDEEN, LEFT ONTO R57 TO GRAAFF REINET, THEN ALONG THE R61 TO QUEENSTOWN, RIGHT INTO ROBERTSON ROAD, RIGHT INTO CALDERWOOD STREET TO TAXI RANK IN CALDERWOOD STREET QUEENSTOWN, INTO R61 TO TAXI RANK IN UMTATA AND RETURN ALONG THE SAME ROUTE.

E99 KHAYELITSHA - MDANTSANE

FROM THE TREK GARAGE IN LANSDOWNE ROAD KHAYELITSHA, LEFT INTO MEW WAY, LEFT ONTO N2, LEFT ONTO R300, ONTO N1, ALONG N1 TO BEAUFORT WEST, RIGHT INTO R61. ALONG R61 TOWARDS GRAAFF REINETTE, TURN RIGHT TO PORT ELIZABETH, THROUGH JANSENVILLE, SOMERSET EAST, ADELAIDE, FORT BEAUFORT, MADALA, ALICE, KING WILLIAMS TOWN TO MDANTSANE AND RETURN ALONG THE SAME ROUTE SUBJECT TO THE CONDITION THAT ON THE FORWARD JOURNEY NO PASSENGERS ARE PICKED -UP AFTER LEAVING KHAYELITSHA AND ON THE RETURN JOURNEY NO PASSENGERS ARE DROPPED-OFF BEFORE REACHING KHAYELITSHA. **O60 KHAYELITSHA - MDANTSANE**

FROM KHAYELITSHA LEFT INTO MEW WAY, LEFT ONTO R300, RIGHT ONTO N1 ALONG N1 TO BEAUFORT WEST RIGHT ONTO R61 TO ABERDEEN, RIGHT ONTO R63 TO KEISKAMMAHOEK, PROCEED ALONG R352 TO TANDALA, LEFT ONTO N2 TO KING WILLIAMS TOWN, RIGHT INTO WELLINGTON STREET TO TAXI RANK IN KING WILLIAMS TOWN, MDANTSANE AND RETURN THE SAME ROUTE. **O61 KHAYELITSHA - MDANTSANE**

FROM KHAYELITSHA LEFT INTO MEW WAY, RIGHT ONTO N2, PAST SOMERSET WEST, GRABOUW, CALEDON, SWELLENDAM, RIVERSDALE, GEORGE, KNYSNA, HUMANSDORP, PORT ELIZABETH, GRAHAMSTOWN TO FISH RIVER NEAR PEDDIE AND RAY TO KING WILLIAMS TOWN MDANTSANE AND RETURN THE SAME ROUTE. 062 KHAYELITSHA - UMTATA

FROM KHAYELITSHA ,LEFT ONTO R300 ,ONTO N1 ALONG N1 TO BEAUFORT WEST ,RIGHT INTO R61 TOWARDS GRAAF REINET ,PEARSTON ,THROUGH JANSENVILLE,SOMERSET EAST, ADELAIDE ,FORT BEAUFORT ,MADALA ,ALICE ,KING WILLIAMS TOWN ,BISHO ,KOMGA ,BUTTERWORTH ,IDUTYWA ,UMTATA AND RETURN THE SAME ROUTE. O63 KHAYELITSHA - QUEENSTOWN

FROM KHAYELITSHA ,LEFT ONTO R300 ONTO N1 ,ALONG N1 TO BEAUFORT WEST ,RIGHT INTO R61 TOWARDS GRAAF REINET ,PEARSTON ,THROUGH JANSENVILLE ,SOMERSET EAST ,ADELAIDE ,FORT BEAUFORT ,TURN LEFT SEYMOUR ,SADA ,WHITTLESEA ,CATHCART ,QUEENSTOWN AND RETURN THE SAME ROUTE. C38 KHAYELITSHA - QUEENSTOWN

FROM THE TAXI RANK AT THE TREK GARAGE IN LANSDOWNE ROAD KHAYELITSHA, LEFT INTO MEW WAY, LEFT ONTO R300, ONTO N1, ALONG N1 TO BEAUFORT WEST, INTO DONKIN STREET, RIGHT INTO VOORTREKKER STREET, INTO R61, ALONG R61 TO ABERDEEN, LEFT ONTO R57 TO GRAAFF REINET, THEN ALONG THE R61 TO QUEENSTOWN, RIGHT INTO ROBERTSON ROAD, RIGHT INTO CALDERWOOD STREET TO TAXI RANK IN CALDERWOOD STREET QUEENSTOWN AND RETURN ALONG THE SAME ROUTE. F44 KHAYELITSHA - IDUTYWA

FROM TAXI RANK AT TREK GARAGE IN LANSDOWNE ROAD KHAYELITSHA, LEFT INTO MEW WAY, LEFT ONTO N2, ALONG N2 TO R300, ONTO R300 TO N1, ONTO N1 TO WORCESTER, RIGHT ONTO R60 THROUGH ROBERTSON AND ASHTON, RIGHT TO SWELLENDAM, LEFT ONTO N2, ALONG N2 TO COLCHESTER, RIGHT INTO R72 TO EAST LONDON, LEFT ONTO N2 TO IDUTYWA AND RETURN ALONG THE SAME ROUTE. L80 KHAYELITSHA - WILLOWVALE

FROM TAXI RANK AT THE TREK GARAGE IN LANSDOWNE ROAD KHAYELITSHA, LEFT INTO MEW WAY, LEFT ONTO R300, ONTO N1 ALONG N1 TO BEAUFORT WEST, INTO DONKIN STREET, RIGHT INTO VOORTREKKER STREET, INTO R61, ALONG R61 TO ABERDEEN, LEFT ONTO R57 TO GRAAFF REINET, THEN ALONG THE R61 TO QUEENSTOWN, COFIMVABA, TSOMO, NGQAMAKHWE, BUTTERWORTH, IDUTYWA STRAIGHT TO WILLOWVALE AND RETURN.

E97 KHAYELITSHA - MDANTSANE

FROM TAXI RANK AT THE TREK GARAGE IN KHAYELITSHA, INTO LANSDOWNE ROAD, LEFT INTO MEW WAY, RIGHT ONTO N2, ALONG N2 TO PORT ELIZABETH, INTO R72, ALONG R72 TO TAXI RANK IN MDANTSANE AND RETURN ALONG THE SAME ROUTE SUBJECT TO THE CONDITION THAT ON THE FORWARD JOURNEY NO PASSENGERS ARE PICKED -UP AFTER LEAVING KHAYELITSHA AND ON THE RETURN JOURNEY NO PASSENGERS ARE DROPPED-OFF BEFORE REACHING KHAYELITSHA. F61 KHAYELITSHA - TELLE BRIDGE

FROM TAXI RANK AT TREK GARAGE IN LANSDOWNE ROAD KHAYELITSHA, LEFT INTO MEW WAY, LEFT ONTO N2, ALONG N2 TO R300, ONTO R300 TO N1, ONTO N1 TO COLESBERG, RIGHT ONTO R58 TO LADY GREY, RIGHT ONTO R393 TO STERKSPRUIT ONTO PALMIET AT TELLE BRIDGE AND RETURN ALONG THE SAME ROUTE. E20 KHAYELITSHA - TSOLO

FROM TAXI RANK AT THE TREK GARAGE KHAYELITSHA, INTO LANSDOWNE ROAD, LEFT INTO MEW WAY, LEFT ONTO N2, ALONG N2, LEFT ONTO R300 TOWARDS N1, ONTO N1, ALONG N1 TO RICHMOND, RIGHT ONTO R398, ALONG R398 TO MIDDELBURG, ONTO R56, ALONG R56 TO INDWE, RIGHT ONTO R396, ALONG R396 TO TAXI RANK AT TSOLO AND RETURN ALONG THE SAME ROUTE. S52 KHAYELITSHA - EAST LONDON

FROM KHAYELITSHA, LEFT INTO LANSDOWNE ROAD, LEFT INTO MEW WAY, LEFT ONTO N2 OFF-RAMP TO THE R300, ONTO THE N1 PROCERED ALONG THE N1 TO BEAYFORT WEST, RIGHT INTO R61 TOWARDS GRAAF REINET, PEARSTON THROUGH JANSENVILLE, SOMERSET EAST, ADELAIDE, ALICE, FORT BEAUFORT, MADALA, KING WILLIAMS TOWN, BISHO, MDANTSANE, EAST LONDON AND RETURN ALONG THE SAME ROUTE. S37 KHAYELITSHA - EAST LONDON

FROM KHAYELITSHA, LEFT INTO LANSDOWNE ROAD, LEFT INTO MEW WAY, LEFT ONTO N2 OFF-RAMP TO THE R300, ONTO THE N1 PROCEED ALONG THE N1 TO BEAUFORT WEST, RIGHT INTO R61 TOWARDS GRAAF REINET, PEARSTON THROUGH JANSENVILLE, SOMERSET EAST, ADELAIDE, ALICE, FORT BEAUFORT, MADALA, KING WILLIAMS TOWN, BISHO, MDANTSANE, EAST LONDON AND RETURN ALONG THE SAME ROUTE. S74 KHAYELITSHA - TELLE BRIDGE

FROM KHAYELITSHA, LEFT INTO LANSDOWNE ROAD, LEFT INTO MEW WAY, LEFT ONTO N2 OFF-RAMP TO THE R300, ONTO THE N1 PROCEED ALONG THE N1 TO BEAUFORT WEST, THREE SISTERS, RICHMOND, HANOVER, COLESBURG, VENTERSTAD, BURGERSDORP, ALIWAL NORTH, LADY GREY, RIGHT ONTO R393 TO STERKSPRUIT, PALMIET AT TELLE BRIDGE AND RETURN.

W25 KHAYELITSHA - UMTATA

FROM KHAYELITSHA SITE C LONG DISTANCE MINIBUS TAXI RANK, SITUATED OFF SOLOMON TSHUKU AVENUE, LEFT INTO SOLOMON TSHUKU, LEFT INTO JEPHTA K MASEMOLA ROAD, LEFT ONTO MEW WAY, LEFT ONTO N2 OFF-RAMP ONTO THE N2, PROCEED STRAIGHT ALONG THE N2, RIGHT ONTO R300 OFF-RAMP STRAIGHT ONTO THE R300, RIGHT ONTO N1 OFFRAMP, PROCEED STRAIGHT ONTO THE N1 TOWARDS BEAUFORT WEST, ABERDEEN, GRAAFF-REINET, CRADOCK, SADA, QUEENSTOWN, COFIMVABA, TSOMO, BUTTERWORTH, IDUTYWA, CENTANE, WILLOWVALE TO UMTATA AND RETURN ALONG THE SAME ROUTE.

W24 KHAYELITSHA - UMTATA

FROM KHAYELITSHA SITE C LONG DISTANCE MINIBUS TAXI RANK, SITUATED OFF SOLOMON TSHUKU AVENUE, LEFT INTO SOLOMON TSHUKU, LEFT INTO JEPHTA K MOSEMELA ROAD, LEFT ONTO MEW WAY, LEFT ONTO N2 OFF-RAMP ONTO THE N2, PROCEED STRAIGHT ALONG THE N2, RIGHT ONTO R300 OFF-RAMP STRAIGHT ONTO THE R300, RIGHT ONTO N1 OFFRAMP, PROCEED STRAIGHT ONTO THE N1 0FF-RAMP, PROCEED STRAIGHT ONTO THE N1 TOWARDS BEAUFORT WEST, ABERDEEN, GRAAFF-REINET, CRADOCK, SADA, QUEENSTOWN, COFIMVABA, ENGCOBO TO UMTATA AND RETURN ALONG THE SAME ROUTE. R30 KHAYELITSHA - UMTATA

FROM KHAYELITSHA LEFT INTO LANSDOWNE ROAD, LEFT INTO MEW WAY, LEFT ONTO N2 OFF - RAMP TO THE R300 ONTO N1 TO BEAUFORT WEST RIGHT INTO R61 TOWARDS GRAAF REINET, PEARSTON THROUGH JANSENVILLE, SOMERSET EAST, ADELAIDE, ALICE, FORT BEAUFORT, MADALA, KING WILLIAMS TOWN, BISHO, MDANTSANE, EAST LONDON AND RETURN ALONG THE SAME ROUTE. R28 KHAYELITSHA - TSOLO

FROM KHAYELITSHA LEFT INTO LANSDOWNE ROAD LEFT INTO MEW WAY LEFT ONTO N2 OFF RAMP TO THE R300 ONTO N1 TO BEAUFORT WEST INTO DONKIN STREET RIGHT INTO VOORTREKKER ROAD INTO R61 TO ABERDEEN LEFT ONTO R57 TO GRAAF REINET LEFT ONTO N10 TO MIDDELBURG LEFT ONTO R58 TO STEYNBURG, MOLTENO, DORDRECHT, ELLIOT, MACLEAR, TSOLO AND RETURN ALONG THE SAME ROUTE. S75 KHAYELITSHA - UMTATA

FROM KHAYELITSHA, LEFT INTO LANSDOWNE ROAD, LEFT INTO MEW WAY, LEFT ONTO N2 OFF-RAMP TO THE R300, ONTO N1 TO BEAUFORT WEST INTO DONKIN STREET, RIGHT INTO VOORTREKKER ROAD INTO R61 ALONG R61 TO ABERDEEN, LEFT ONTO R57 TO GRAAFF REINET THEN ALONG THE R61 TO QUEENSTOWN, COFIMVABA, ENGCOBO STRAIGHT TO UMTATA AND RETURN.

S37 KHAYELITSHA - EAST LONDON

FROM KHAYELITSHA, LEFT INTO LANSDOWNE ROAD, LEFT INTO MEW WAY, LEFT ONTO N2 OFF-RAMP TO THE R300, ONTO THE N1 PROCEED ALONG THE N1 TO BEAUFORT WEST, RIGHT INTO R61 TOWARDS GRAAF REINET, PEARSTON THROUGH JANSENVILLE, SOMERSET EAST, ADELAIDE, ALICE, FORT BEAUFORT, MADALA, KING WILLIAMS TOWN, BISHO, MDANTSANE, EAST LONDON AND RETURN ALONG THE SAME ROUTE. S39 KHAYELITSHA - UMTATA

FROM KHAYELITSHA, LEFT INTO LANSDOWNE ROAD, LEFT INTO MEW WAY, LEFT ONTO N2 OFFRAMP TO THE R300, ONTO N1 TO BEAUFORT WEST INTO DONKIN STREET, RIGHT INTO VOORTREKKER ROAD INTO R61 ALONG R61 TO ABERDEEN, LEFT ONTO R57 TO GRAAF REINET THEN ALONG THE R61 TO QUEENSTOWN, COFIMVABA, ENGCOBO STRAIGHT TO UMTATA AND RETURN. OP.8374155. (2) DANIELS RIJN MITCHELL RM ID NO 8211035217087. (3) DISTRICT: KUILSRIVIER. POSTAL ADDRESS: 67 LONDON WAY, MALIBU VILLAGE, BLUE DOWNS, 7100. (4) ADDITIONAL AUTHORITY, PERMIT NO. 1583532/11 FROM DANIELS RIJN MITCHELL RM (14 X PASSENGERS, DISTRICT: KUILSRIVIER). (5) 1 X 14 PASSENGERS. (6) THE CONVEYANCE OF TAXI PASSENGERS. (7) AUTHORITY:

Permit No. 1583532/11 ADDITIONAL AUTHORITY

70 MELTON ROSE - BELLVILLE

FROM TAXI RANK AT MELTON ROSE RAILWAY STATION INTO ALBERT PHILANDER STREET, RIGHT INTO ROGER ROAD, LEFT INTO FREDERICKS DRIVE, RIGHT INTO BUTTSKOP DRIVE, LEFT INTO STRAND ROAD, LEFT TO BLACKHEATH RAILWAY STATION, BACK INTO STRAND ROAD, STRAIGHT INTO VAN RIEBEECK DRIVE, LEFT INTO BELLRAIL ROAD UNTIL THE BELLVILLE RAILWAY STATION BELLVILLE AND RETURN ALONG THE SAME ROUTE.

OP.8374172. (2) MAGOBOLO SABELO S ID NO 7609265396086. (3) DISTRICT: PAARL. POSTAL ADDRESS: 33875 SIYAHLALA 1, FAIRYLAND, PAARL, 7646. (4) ADDITIONAL AUTHORITY, PERMIT NO. 1876885/0 FROM MAGOBOLO SABELO S (15 X PASSENGERS, DISTRICT: PAARL). (5) 1 X 15 PASSENGERS. (6) THE CONVEYANCE OF OTHER. (7) AUTHORITY:

Permit No. 1876885/0 ADDITIONAL AUTHORITY

SCHOLAR SERVICE

THE CONVEYANCE OF LEARNERS FROM THEIR PLACE OF RESIDENCE SITUATED IN PAARL TO THEIR RESPECTIVE SCHOOLS NAMELY IHLUMELO SENIOR SECONDARY SCHOOL, MARY HELP OF CHRISTIANS PRIMARY, CHARLESTON HILL, NOORDER-PAARL HIGH SCHOOL, WELTEVREDE SECONDARY SCHOOL SCHOOL AND RETURN. TIME TABLE

MORNINGS - 06H00-08H00 AFTERNOONS - 12H00-16H00 STAFF SERVICE

THE CONVEYANCE OF EMPLOYEES FROM THEIR RESIDENCES SITUATED IN FAIRYLAND, MOUNTVIEW, RIVERSIDE, MAGNOLIA FLATS, WEST COAST, CHICAGO, GROENHEUWEL, SMARTIE TOWN, LANGABUYA, MBEKWENI, NEWTON, WELLINGTON INDUSTRIAL, DROMMEDARIS, MILKY TOWN, PAARL TO THEIR PLACE OF EMPLOYMENT CA MUTLER FABRICATION, MASS DISCOUNTERS AND RETURN. TIME TABLE

AFTERNOONS - 17H00-21H00

OP.8374173. (2) MAGOBOLO SABELO S ID NO 7609265396086. (3) DISTRICT: PAARL. POSTAL ADDRESS: 33875 SIYAHLALA 1, FAIRYLAND, PAARL, 7646. (4) ADDITIONAL AUTHORITY, PERMIT NO. 1876877/0 FROM MAGOBOLO SABELO S (15 X PASSENGERS, DISTRICT: PAARL). (5) 1 X 15 PASSENGERS. (6) THE CONVEYANCE OF OTHER. (7) AUTHORITY:

Permit No. 1876877/0 ADDITIONAL AUTHORITY

SCHOLAR SERVICE

THE CONVEYANCE OF LEARNERS FROM THEIR PLACE OF RESIDENCE SITUATED IN PAARL TO THEIR RESPECTIVE SCHOOLS NAMELY IHLUMELO SENIOR SECONDARY SCHOOL, MARY HELP OF CHRISTIANS PRIMARY, CHARLESTON HILL, NOORDER-PAARL HIGH SCHOOL, WELTEVREDE SECONDARY SCHOOL SCHOOL AND RETURN. TIME TABLE

MORNINGS - 06H00-08H00 AFTERNOONS - 12H00-16H00 STAFF SERVICE THE CONVEYANCE OF EMPLOYEES FROM THEIR RESIDENCES SITUATED IN FAIRYLAND, MOUNTVIEW, RIVERSIDE, MAGNOLIA FLATS, WEST COAST, CHICAGO, GROENHEUWEL, SMARTIE TOWN, LANGABUYA, MBEKWENI, NEWTON, WELLINGTON INDUSTRIAL, DROMMEDARIS, MILKY TOWN, PAARL TO THEIR PLACE OF EMPLOYMENT CA MUTLER FABRICATION, MASS DISCOUNTERS AND RETURN. TIME TABLE

AFTERNOONS - 17H00-21H00

OP.8374178. (2) VAN ROOYEN MELVIN BRIAN MR ID NO 5804165098088. (3) DISTRICT: BELLVILLE. POSTAL ADDRESS: 30 CELLO STREET, BELHAR, 7493. (4) NEW APPLICATION. (5) 1 X 10 PASSENGERS. (6) THE CONVEYANCE OF OTHER. (7) AUTHORITY: SCHOLAR SERVICE

THE CONVEYANCE OF LEARNERS FROM THEIR RESIDENCES WHICH IS SITUATED IN DELFT TO THEIR RESPECTIVE SCHOOLS NAMELY ST. AUGUSTINE PRIMARY SCHOOL AND BELHAR PRIMARY SCHOOL AND RETURN ALONG THE SAME ROUTE. TIME TABLE

MORNING 06H00 - 08H00 AFTERNOON 12H00 - 16H00

OP.8374179. (2) VAN ROOYEN MELVIN BRIAN MR ID NO 5804165098088. (3) DISTRICT: BELLVILLE. POSTAL ADDRESS: 30 CELLO STREET, BELHAR, 7493. (4) NEW APPLICATION. (5) 1 X 10 PASSENGERS. (6) THE CONVEYANCE OF OTHER. (7) AUTHORITY: SCHOLAR SERVICE

THE CONVEYANCE OF LEARNERS FROM THEIR RESIDENCES WHICH IS SITUATED IN DELFT TO THEIR RESPECTIVE SCHOOLS NAMELY ST. AUGUSTINE PRIMARY SCHOOL AND BELHAR PRIMARY SCHOOL AND RETURN ALONG THE SAME ROUTE. TIME TABLE

MORNING 06H00 - 08H00 AFTERNOON 12H00 - 16H00

OP.8374197. (2) NTAKANA MVUZO M ID NO 8102095679086. (3) DISTRICT: KUILSRIVIER. POSTAL ADDRESS: 98 MUCHINGA STREET, DELFT, CAPE TOWN, 7100 C/O XOLISWA LAMANI NO 53 GREAT DUTCH STR, NYANGA, 7755. (4) NEW APPLICATION. (5) 1 X 16 PASSENGERS. (6) THE CONVEYANCE OF OTHER. (7) AUTHORITY:

CHARTER SERVICE

FROM PICK UP POINTS WITHIN A RADIUS OF 50 KILOMETRES FROM PLACE OF BUSINESS WHICH IS SITUATED AT 98 MUCHINGA STREET DELFT TO POINTS WITHIN THE REPUBLIC OF SOUTH AFRICA AND RETURN ALONG THE SAME ROUTE.

OP.8374220. (2) MIRAAJ SHUTTLE AND TOURS(PTY)LTD ID NO 201306080507. (3) DISTRICT: GANYESA. POSTAL ADDRESS: 8,24TH AVENUE, ELSIES RIVER, WESTERN CAPE, 7490 C/O S AKOOJEE 15 BEVAN ROAD, GREENHAVEN, ATHLONE, 7764. (4) NEW APPLICATION. (5) 1 X 27 PASSENGERS. (6) THE CONVEYANCE OF OTHER. (7) AUTHORITY: CHARTER SERVICE

FROM PICK UP POINTS WITHIN A RADIUS OF 400 KILOMETRES FROM PLACE OF BUSINESS WHICH IS SITUATED AT 82 4TH AVENUE ELSIES RIVER TO POINTS WITHIN THE REPUBLIC OF SOUTH AFRICA AND RETURN ALONG THE SAME ROUTE. STAFF SERVICE

THE CONVEYANCE OF STAFF FROM THEIR RESIDENCES WHICH IS SITUATED IN TAFELSIG, LOST CITY, WOODLANDS, LENTEGEUR, COLORADO, WESTRIDGE, NEW WOODLANDS, PORTLANDS, KHAYELITSHA, EERSTE RIVER, KRAAIFONTEIN, STIKLAND, KUILSRIVER, BLACKHEATH, ELSIES RIVER, RAVENSMEAD, BELLVILLE, PAROW, DELFT, BELHAR, GOODWOOD, BOTHASIG, EDGEMEAD, MAITLAND, TABLEVIEW, PARKLANDS, KENSINGTON, MANNENBERG, HANOVER PARK, SAMORA MACHEL, RONDEVLEI TO THEIR PLACE OF EMPLOYMENT NAMELY DESLEE MATTEX AND RETURN. TIME TABLE

PICK UP AT RESIDENCE DROP OFF AT WORK 03H00 05H45

06H00	7 - 8AM
11H30	13H45
14H00	16H00
19H30	21H45
22H00	00H00
STAFF SERVICE	

THE CONVEYANCE OF STAFF FROM THEIR RESIDENCES WHICH IS SITUATED IN TAFELSIG, LOST CITY, WOODLANDS, LENTEGEUR, COLORADO, WESTRIDGE, NEW WOODLANDS, PORTLANDS, KHAYELITSHA, EERSTE RIVER, KRAAIFONTEIN, STIKLAND, KUILSRIVER, BLACKHEATH, ELSIES RIVER, RAVENSMEAD, BELLVILLE, PAROW, DELFT, BELHAR, GOODWOOD, BOTHASIG, EDGEMEAD, MAITLAND, TABLEVIEW, PARKLANDS, KENSINGTON, MANNENBERG, HANOVER PARK, SAMORA MACHEL, RONDEVLEI TO THEIR PLACE OF EMPLOYMENT NAMELY BRITO'S MEAT (PTY) LTD IN STIKLAND AND RETURN. TIME TABLE

	DROP OFF AT WORK
05H45	
7 - 8AM	
13H45	
16H00	
21H45	
00H00	
	7 - 8AM 13H45 16H00 21H45

OP.8374261. (2) Z.M.CHAUFFEURS & TOURS SERVICES ID NO 201416399807. (3) DISTRICT: WYNBERG. POSTAL ADDRESS: 18 BAAKENS ROAD, PRIMROSE PARK, ATHLONE, 7764 C/O S AKOOJEE 15 BEVAN ROAD, GREENHAVEN, ATHLONE, 7764. (4) NEW APPLICATION. (5) 1 X 15 PASSENGERS. (6) THE CONVEYANCE OF OTHER. (7) AUTHORITY: CHARTER SERVICE

FROM PICK UP POINTS WITHIN A RADIUS OF 400 KILOMETRES FROM PLACE OS BUSINESS WHICH SI SITUATED AT 18 BAAKENS ROAD PRIMROSE PARK TO POINTS WITHIN THE REPUBLIC OF SOUTH AFRICA AND RETURN ALONG THE SAME ROUTE.

OP.8374263. (2) Z.M.CHAUFFEURS & TOURS SERVICES ID NO 201416399807. (3) DISTRICT: WYNBERG. POSTAL ADDRESS: 18 BAAKENS ROAD, PRIMROSE PARK, ATHLONE, 7764 C/O S AKOOJEE 15 BEVAN ROAD, GREENHAVEN, ATHLONE, 7764. (4) NEW APPLICATION. (5) 1 X 5 PASSENGERS. (6) THE CONVEYANCE OF OTHER. (7) AUTHORITY: CHARTER SERVICE

FROM PICK UP POINTS WITHIN A RADIUS OF 400 KILOMETRES FROM PLACE OS BUSINESS WHICH SI SITUATED AT 18 BAAKENS ROAD PRIMROSE PARK TO POINTS WITHIN THE REPUBLIC OF SOUTH AFRICA AND RETURN ALONG THE SAME ROUTE.

OP.8374264. (2) Z.M.CHAUFFEURS & TOURS SERVICES ID NO 201416399807. (3) DISTRICT: WYNBERG. POSTAL ADDRESS: 18 BAAKENS ROAD, PRIMROSE PARK, ATHLONE, 7764 C/O S AKOOJEE 15 BEVAN ROAD, GREENHAVEN, ATHLONE, 7764. (4) NEW APPLICATION. (5) 1 X 5 PASSENGERS. (6) THE CONVEYANCE OF OTHER. (7) AUTHORITY: CHARTER SERVICE

FROM PICK UP POINTS WITHIN A RADIUS OF 400 KILOMETRES FROM PLACE OS BUSINESS WHICH SI SITUATED AT 18 BAAKENS ROAD PRIMROSE PARK TO POINTS WITHIN THE REPUBLIC OF SOUTH AFRICA AND RETURN ALONG THE SAME ROUTE.

OP.8374273. (2) JULY ZAMUMZI ALFRED ZA ID NO 6809115979088. (3) DISTRICT: KUILSRIVIER. POSTAL ADDRESS: E87B NTLO STREET, SITE C, KHAYELITSHA, 7784. (4) ADDITIONAL AUTHORITY, PERMIT NO. 1869491/0 FROM JULY ZAMUMZI ALFRED ZA (13 X PASSENGERS, DISTRICT: KUILSRIVIER). (5) 1 X 13 PASSENGERS. (6) THE CONVEYANCE OF TAXI PASSENGERS. (7) AUTHORITY: Permit No. 1869491/0

ADDITIONAL AUTHORITY

E9 KHAYELITSHA - EAST LONDON

FROM TAXI RANK AT THE TREK GARAGE IN KHAYELITSHA, INTO LANSDOWNE ROAD, LEFT INTO MEW WAY, RIGHT ONTO N2, ALONG N2 TO KING WILLIAMS TOWN, ALONG N2 TO THE AMALINDA OFF-RAMP IN EAST LONDON, PROCEED ALONG THE OFF-RAMP TO THE STOP STREET, TURN RIGHT INTO VOORTREKKER ROAD AND PROCEED ALONG VOORTREKKER ROAD WHICH BECOMES AMALINDA MAIN ROAD TO THE FRERE HOSPITAL, TURN RIGHT INTO LENNOX ROAD AND PROCEED TO THE 4 WAY STOP AT THE ORIENTAL PLAZA, PROCEED ALONG MILNER ROAD TO THE STOP STREET, TURN RIGHT INTO ST. JOHN'S ROAD TO THE ROBOT, THEN TURN LEFT INTO NORTH WEST EXPRESS WAY, PROCEED ALONG NORTH WEST EXPRESS WAY WHICH BECOMES BUFFALO STREET, TURN INTO EAST EAST LONDON TAXI CITY RANK AND RETURN. E8 KHAYELITSHA - EAST LONDON

FROM TAXI RANK AT THE TREK GARAGE IN KHAYELITSHA, INTO LANSDOWNE ROAD, LEFT INTO MEW WAY, RIGHT ONTO N2, ALONG N2 TO PORT ELIZABETH, INTO R72, ALONG R72 TO TAXI RANK IN EAST LONDON AND RETURN ALONG THE SAME ROUTE. M39 KHAYELITSHA - EAST LONDON

FROM KHAYELITSHA VIA SOMERSET WEST, SWELLENDAM, RIVERSDALE, GEORGE, KNYSNA, HUMANSDORP, PORT ELIZABETH, GRAHAMSTOWN, PEDDIE, KING WILLIAM'S TOWN TO EAST LONDON AND RETURN SUBJECT TO THE CONDITION THAT NO PERSONS MAY BE PICKED UP ON THE FORWARD JOURNEY AFTER LEAVING KHAYELITSHA AND ON THE RETURN JOURNEY NO PERSONS TO BE PICKED UP AFTER LEAVING EAST LONDON AND NOT SET DOWN BEFORE REACHING KHAYELITSHA. 064 KHAYELITSHA - EAST LONDON

FROM KHAYELITSHA, LEFT INTO MEW WAY, RIGHT ONTO N2, PAST SOMERSET WEST, GRABOUW, CALEDON, SWELLENDAM, RIVERSDALE, GEORGE, KNYSNA, HUMANSDORP, PORT ELIZABETH, GRAHAMSTOWN, FORT BEAUFORT, ALICE, KING WILLIAMS TOWN, MDANTSANE TO EAST LONDON AND RETURN THE SAME ROUTE. M41 KHAYELITSHA - EAST LONDON

FROM KHAYELITSHA VIA PAARL, WORCESTER, TOUWSRIVER, LAINGSBURG, LEEU GAMKA, BEAUFORT WEST, ABERDEEN, PEARSTON, SOMERSET EAST, COOKHOUSE, ADELAIDE, FORT BEAUFORT TO MDALA AND FROM TANDALA TO EAST LONDON VIA KING WILLIAM'S TOWN AND RETURN SUBJECT TO THE CONDITION THAT NO PERSONS MAY BE PICKED UP ON THE FORWARD JOURNEY AFTER LEAVING KHAYELITSHA AND ON THE RETURN JOURNEY NO PERSONS MAY BE SET DOWN BEFORE REACHING KHAYELITSHA. 536 KHAYELITSHA - UMTATA

FROM THE TREK GARAGE IN LANSDOWNE ROAD KHAYELITSHA, LEFT INTO MEW WAY, LEFT ONTO N2, LEFT ONTO R300, ONTO N1, ALONG N1 UNTIL BEAUFORT WEST, RIGHT INTO R61, ALONG R61 UNTIL UMTATA, R61 BECOMES MAIN ROAD UMTATA TO TAXI RANK IN MAIN ROAD UMTATA AND RETURN ALONG THE SAME ROUTE. 537 KHAYELITSHA - EAST LONDON

FROM THE TREK GARAGE IN LANSDOWNE ROAD KHAYELITSHA, LEFT INTO MEW WAY, LEFT ONTO N2, LEFT ONTO R300, ONTO N1, ALONG N1 UNTIL BEAUFORT WEST, RIGHT INTO R61, ALONG R61 TOWARDS GRAAFF REINETTE, TURN RIGHT TO PORT ELIZABETH, THROUGH JANSENVILLE, SOMERSET EAST, ADELAIDE, FORT BEAUFORT, MADALA, ALICE, KING WILLIAMS TOWN TO EAST LONDON AND RETURN ALONG THE SAME ROUTE. F55 KHAYELITSHA - KING WILLIAMS TOWN

FROM TAXI RANK AT THE TREK GARAGE IN KHAYELITSHA, INTO LANSDOWNE ROAD, LEFT INTO MEW WAY, RIGHT ONTO N2, ALONG N2 TO KING WILLIAMSTOWN AND RETURN ALONG THE SAME ROUTE.

L79 KHAYELITSHA - LADY FRERE

FROM TAXI RANK AT THE TREK GARAGE IN LANSDOWNE ROAD KHAYELITSHA, LEFT INTO MEW WAY, LEFT ONTO R300, ONTO N1 ALONG N1 TO BEAUFORT WEST INTO DONKIN STREET, RIGHT INTO VOORTREKKER STREET, INTO R61, ALONG R61 TO ABERDEEN, LEFT ONTO R57 TO GRAAF REINET, THEN ALONG THE R61 TO QUEENSTOWN, STRAIGHT TO LADY FRERE AND RETURN THE SAME ROUTE. L80 KHAYELITSHA - WILLOWVALE

FROM TAXI RANK AT THE TREK GARAGE IN LANSDOWNE ROAD KHAYELITSHA, LEFT INTO MEW WAY, LEFT ONTO R300, ONTO N1 ALONG N1 TO BEAUFORT WEST, INTO DONKIN STREET, RIGHT INTO VOORTREKKER STREET, INTO R61, ALONG R61 TO ABERDEEN, LEFT ONTO R57 TO GRAAFF REINET, THEN ALONG THE R61 TO QUEENSTOWN, COFIMVABA, TSOMO, NGQAMAKHWE, BUTTERWORTH, IDUTYWA STRAIGHT TO WILLOWVALE AND RETURN.

M51 KHAYELITSHA - MATATIELE

FROM TAXI RANK AT THE TREK GARAGE IN LANSDOWNE ROAD KHAYELITSHA, LEFT INTO MEW-WAY, LEFT ONTO R300, ONTO N1 ALONG N1 TO BEAUFORT WEST, INTO DONKIN STREET, RIGHT INTO VOORTREKKER STREET, INTO R61 TO ABERDEEN, LEFT ONTO R57 TO GRAAF REINET, LEFT ONTO N10 TO MIDDELBURG, LEFT ONTO R58 TO STEYNSBURG, MOLTENO, DORDRECHT, ELLIOT, INDWE, MACLEAR, MOUNT FLETCHER STRAIGHT TO MATATIELE AND RETURN THE SAME ROUTE. M44 KHAYELITSHA - MATATIELE

FROM THE TAXI RANK AT THE TREK GARAGE IN LANSDOWNE ROAD KHAYELITSHA, LEFT INTO MEW WAY, LEFT ONTO R300, ONTO N1 ALONG N1 TO BEAUFORT WEST, INTO DONKIN STREET, RIGHT INTO VOORTREKKER STREET, ONTO R61 TO ABERDEEN, LEFT ONTO R57 TO GRAAF REINETT, LEFT ONTO N10 TO MIDDELBURG, LEFT ONTO R58 TO STEYNSBURG, MOLTENO, DORDRECHT, ELLIOT, INDWE, MACLEAR, MOUNT FLETCHER STRAIGHT TO MATATIELE AND RETURN THE SAME ROUTE. E98 KHAYELITSHA - UMTATA

FROM THE TAXI RANK AT THE TREK GARAGE IN LANSDOWNE ROAD KHAYELITSHA, LEFT INTO MEW WAY, LEFT ONTO R300, ONTO N1, ALONG N1 TO BEAUFORT WEST, INTO DONKIN STREET, RIGHT INTO VOORTREKKER STREET, INTO R61, ALONG R61 TO ABERDEEN, LEFT ONTO R57 TO GRAAFF REINET, THEN ALONG THE R61 TO QUEENSTOWN, RIGHT INTO ROBERTSON ROAD, RIGHT INTO CALDERWOOD STREET TO TAXI RANK IN CALDERWOOD STREET QUEENSTOWN, INTO R61 TO TAXI RANK IN UMTATA AND RETURN ALONG THE SAME ROUTE. E99 KHAYELITSHA - MDANTSANE

FROM THE TREK GARAGE IN LANSDOWNE ROAD KHAYELITSHA, LEFT INTO MEW WAY, LEFT ONTO N2, LEFT ONTO R300, ONTO N1, ALONG N1 TO BEAUFORT WEST, RIGHT INTO R61, ALONG R61 TOWARDS GRAAFF REINETTE, TURN RIGHT TO PORT ELIZABETH, THROUGH JANSENVILLE, SOMERSET EAST, ADELAIDE, FORT BEAUFORT, MADALA, ALICE, KING WILLIAMS TOWN TO MDANTSANE AND RETURN ALONG THE SAME ROUTE SUBJECT TO THE CONDITION THAT ON THE FORWARD JOURNEY NO PASSENGERS ARE PICKED -UP AFTER LEAVING KHAYELITSHA AND ON THE RETURN JOURNEY NO PASSENGERS ARE DROPPED-OFF BEFORE REACHING KHAYELITSHA. 060 KHAYELITSHA - MDANTSANE

FROM KHAYELITSHA LEFT INTO MEW WAY, LEFT ONTO R300, RIGHT ONTO N1 ALONG N1 TO BEAUFORT WEST RIGHT ONTO R61 TO ABERDEEN, RIGHT ONTO R63 TO KEISKAMMAHOEK, PROCEED ALONG R352 TO TANDALA, LEFT ONTO N2 TO KING WILLIAMS TOWN, RIGHT INTO WELLINGTON STREET TO TAXI RANK IN KING WILLIAMS TOWN, MDANTSANE AND RETURN THE SAME ROUTE. O61 KHAYELITSHA - MDANTSANE

FROM KHAYELITSHA LEFT INTO MEW WAY, RIGHT ONTO N2, PAST SOMERSET WEST, GRABOUW, CALEDON, SWELLENDAM, RIVERSDALE, GEORGE, KNYSNA, HUMANSDORP, PORT ELIZABETH, GRAHAMSTOWN TO FISH RIVER NEAR PEDDIE AND RAY TO KING WILLIAMS TOWN MDANTSANE AND RETURN THE SAME ROUTE. 062 KHAYELITSHA - UMTATA

FROM KHAYELITSHA, LEFT ONTO R300, ONTO N1 ALONG N1 TO BEAUFORT WEST, RIGHT ONTO R61 TOWARDS GRAAF REINET, PEARSTON, THROUGH JANSENVILLE, SOMERSET EAST, ADELAIDE, FORT BEAUFORT, MADALA, ALICE, KING WILLIAMS TOWN, BISHO, KOMGA, BUTTERWORTH, IDUTYWA, UMTATA AND RETURN THE SAME ROUTE. 063 KHAYELITSHA - QUEENSTOWN

FROM KHAYELITSHA, LEFT ONTO R300 ONTO N1, ALONG N1 TO BEAUFORT WEST, RIGHT INTO R61 TOWARDS GRAAF REINET, PEARSTON THROUGH JANSENVILLE, SOMERSET EAST, ADELAIDE, FORT BEAUFORT, TURN LEFT SEYMOUR, SADA, WHITTLESEA, CATHCART, QUEENSTOWN AND RETURN THE SAME ROUTE. C38 KHAYELITSHA - QUEENSTOWN

FROM THE TAXI RANK AT THE TREK GARAGE IN LANSDOWNE ROAD KHAYELITSHA, LEFT INTO MEW WAY, LEFT ONTO R300, ONTO N1, ALONG N1 TO BEAUFORT WEST, INTO DONKIN STREET, RIGHT INTO VOORTREKKER STREET, INTO R61, ALONG R61 TO ABERDEEN, LEFT ONTO R57 TO GRAAFF REINET, THEN ALONG THE R61 TO QUEENSTOWN, RIGHT INTO ROBERTSON ROAD, RIGHT INTO CALDERWOOD STREET TO TAXI RANK IN CALDERWOOD STREET QUEENSTOWN AND RETURN ALONG THE SAME ROUTE. F44 KHAYELITSHA - IDUTYWA

FROM TAXI RANK AT TREK GARAGE IN LANSDOWNE ROAD KHAYELITSHA, LEFT INTO MEW WAY, LEFT ONTO N2, ALONG N2 TO R300, ONTO R300 TO N1, ONTO N1 TO WORCESTER, RIGHT ONTO R60 THROUGH ROBERTSON AND ASHTON, RIGHT TO SWELLENDAM, LEFT ONTO N2, ALONG N2 TO COLCHESTER, RIGHT INTO R72 TO EAST LONDON, LEFT ONTO N2 TO IDUTYWA AND RETURN ALONG THE SAME ROUTE. E97 KHAYELITSHA - MDANTSANE

FROM TAXI RANK AT THE TREK GARAGE IN KHAYELITSHA, INTO LANSDOWNE ROAD, LEFT INTO MEW WAY, RIGHT ONTO N2, ALONG N2 TO PORT ELIZABETH, INTO R72, ALONG R72 TO TAXI RANK IN MDANTSANE AND RETURN ALONG THE SAME ROUTE SUBJECT TO THE CONDITION THAT ON THE FORWARD JOURNEY NO PASSENGERS ARE PICKED -UP AFTER LEAVING KHAYELITSHA AND ON THE RETURN JOURNEY NO PASSENGERS ARE DROPPED-OFF BEFORE REACHING KHAYELITSHA. F61 KHAYELITSHA - TELLE BRIDGE

FROM TAXI RANK AT TREK GARAGE IN LANSDOWNE ROAD KHAYELITSHA, LEFT INTO MEW WAY, LEFT ONTO N2, ALONG N2 TO R300, ONTO R300 TO N1, ONTO N1 TO COLESBERG, RIGHT ONTO R58 TO LADY GREY, RIGHT ONTO R393 TO STERKSPRUIT ONTO PALMIET AT TELLE BRIDGE AND RETURN ALONG THE SAME ROUTE. E20 KHAYELITSHA - TSOLO

FROM TAXI RANK AT THE TREK GARAGE KHAYELITSHA, INTO LANSDOWNE ROAD, LEFT INTO MEW WAY, LEFT ONTO N2, ALONG N2, LEFT ONTO R300 TOWARDS N1, ONTO N1, ALONG N1 TO RICHMOND, RIGHT ONTO R398, ALONG R398 TO MIDDELBURG, ONTO R56, ALONG R56 TO INDWE, RIGHT ONTO R396, ALONG R396 TO TAXI RANK AT TSOLO AND RETURN ALONG THE SAME ROUTE. S52 KHAYELITSHA - EAST LONDON

FROM KHAYELITSHA, LEFT INTO LANSDOWNE ROAD, LEFT INTO MEW WAY, LEFT ONTO N2 OFF-RAMP TO THE R300, ONTO THE N1 PROCERED ALONG THE N1 TO BEAYFORT WEST, RIGHT INTO R61 TOWARDS GRAAF REINET, PEARSTON THROUGH JANSENVILLE, SOMERSET EAST, ADELAIDE, ALICE, FORT BEAUFORT, MADALA, KING WILLIAMS TOWN, BISHO, MDANTSANE, EAST LONDON AND RETURN ALONG THE SAME ROUTE. S37 KHAYELITSHA - EAST LONDON

FROM KHAYELITSHA, LEFT INTO LANSDOWNE ROAD, LEFT INTO MEW WAY, LEFT ONTO N2 OFF-RAMP TO THE R300, ONTO THE N1 PROCEED ALONG THE N1 TO BEAUFORT WEST, RIGHT INTO R61 TOWARDS GRAAF REINET, PEARSON THROUGH JANSENVILLE, SOMERSET EAST, ADELAIDE, ALICE, FORT BEAUFORT, MADALA, KING WILLIAMS TOWN, BISHO, MDANTSANE, EAST LONDON AND RETURN ALONG THE SAME ROUTE. S74 KHAYELITSHA - TELLE BRIDGE

FROM KHAYELITSHA, LEFT INTO LANSDOWNE ROAD, LEFT INTO MEW WAY, LEFT ONTO N2 OFF-RAMP TO THE R300, ONTO THE N1 PROCEED ALONG THE N1 TO BEAUFORT WEST, THREE SISTERS, RICHMOND, HANOVER, COLESBURG, VENTERSTAD, BURGERSDORP, ALIWAL NORTH, LADY GREY, RIGHT ONTO R393 TO STERKSPRUIT, PALMIET AT TELLE BRIDGE AND RETURN.

W25 KHAYELITSHA - UMTATA

FROM KHAYELITSHA SITE C LONG DISTANCE MINIBUS TAXI RANK, SITUATED OFF SOLOMON TSHUKU AVENUE, LEFT INTO SOLOMON TSHUKU, LEFT INTO JEPHTA K MASEMOLA ROAD, LEFT ONTO MEW WAY, LEFT ONTO N2 OFF-RAMP ONTO THE N2, PROCEED STRAIGHT ALONG THE N2, RIGHT ONTO R300 OFF-RAMP STRAIGHT ONTO THE R300, RIGHT ONTO N1 OFF-RAMP, PROCEED STRAIGHT ONTO THE N1 TOWARDS BEAUFORT WEST, ABERDEEN, GRAAFF-REINET, CRADOCK, SADA, QUEENSTOWN, COFIMVABA, TSOMO, BUTTERWORTH, IDUTYWA, CENTANE, WILLOWVALE TO UMTATA AND RETURN ALONG THE SAME ROUTE.

W24 KHAYELITSHA - UMTATA

FROM KHAYELITSHA SITE C LONG DISTANCE MINIBUS TAXI RANK, SITUATED OFF SOLOMON TSHUKU AVENUE, LEFT INTO SOLOMON TSHUKU, LEFT INTO JEPHTA K MOSEMELA ROAD, LEFT ONTO MEW WAY, LEFT ONTO N2 OFF-RAMP ONTO THE N2, PROCEED STRAIGHT ALONG THE N2, RIGHT ONTO R300 OFF-RAMP STRAIGHT ONTO THE R300, RIGHT ONTO N1 OFF-RAMP, PROCEED STRAIGHT ONTO THE N1 0FF-RAMP, PROCEED STRAIGHT ONTO THE N1 TOWARDS BEAUFORT WEST, ABERDEEN, GRAAFF-REINET, CRADOCK, SADA, QUEENSTOWN, COFIMVABA, ENGCOBO TO UMTATA AND RETURN ALONG THE SAME ROUTE. R30 KHAYELITSHA - UMTATA

FROM KHAYELITSHA LEFT INTO LANSDOWNE ROAD, LEFT INTO MEW WAY, LEFT ONTO N2 OFF - RAMP TO THE R300 ONTO N1 TO BEAUFORT WEST RIGHT ONTO R61 TOWARDS GRAAF REINET, PEARSTON THROUGH JANSENSVILLE, SOMERSET EAST, SDELAIDE, SLICE, FORT BEAUFORT, MADALA, KING WILLIAMS TOWN, BISHO, MDANTSANE, EAST LONDON AND RETURN ALONG THE SAME ROUTE. R28 KHAYELITSHA - TSOLO

FROM KHAYELITSHA, LEFT INTO LANSDOWNE ROAD, LEFT INTO MEW WAY, LEFT ONTO N2 OFF - RAMP TO THE R300, ONTO N1 TO BEAUFORT WEST INTO DONKIN STREET, RIGHT INTO VOORTREKKER ROAD INTO R61 TO ABERDEEN, LEFT ONTO R57 TO GRAAF REINET LEFT ONTO N10 TO MIDDELBURG, LEFT ONTO R58 TO STEYNBURG, MOLTENO, DORDRECHT, ELLIOT, MACLEAR, TSOLO AND RETURN ALONG THE SAME ROUTE. S75 KHAYELITSHA - UMTATA

FROM KHAYELITSHA, LEFT INTO LANSDOWNE ROAD, LEFT INTO MEW WAY, LEFT ONTO N2 OFF-RAMP TO THE R300, ONTO N1 TO BEAUFORT WEST INTO DONKIN STREET, RIGHT INTO VOORTREKKER ROAD INTO R61 ALONG R61 TO ABERDEEN, LEFT ONTO R57 TO GRAAFF REINET THEN ALONG THE R61 TO QUEENSTOWN, COFIMVABA, ENGCOBO STRAIGHT TO UMTATA AND RETURN. S39 KHAYELITSHA - UMTATA

FROM KHAYELITSHA, LEFT INTO LANSDOWNE ROAD, LEFT INTO MEW WAY, LEFT ONTO N2 OFF-RAMP TO THE R300, ONTO N1 TO BEAUFORT WEST INTO DONKIN STREET, RIGHT INTO VOORTREKKER ROAD INTO R61 ALONG R61 TO ABERDEEN, LEFT ONTO R57 TO GRAAF REINET THEN ALONG THE R61 TO QUEENSTOWN, COFIMVABA, ENGCOBO STRAIGHT TO UMTATA AND RETURN.

OP.8374282. (2) JANINE SILVER J ID NO 8012190074085. (3) DISTRIK: MOORREESBURG. POSADRES: 14 CONSTANTIA STREET, MOORREESBURG, MOORREESBURG, 7310. (4) NUWE AANSOEK. (5) 1 X 16 PASSASIERS. (6) DIE VERVOER VAN ANDER. (7) MAGTIGING: SCHOLAR SERVICES

PICK UP OF LEARNERS FROM THEIR PLACES OF RESIDENCE IN MOORREESBURG TO THEIR RESPECTIVE SCHOOLS NAMELY DIRKIE UYS PRIMARY, LAURIE HUGO PRIMARY AND ACVV KLEUTERLAND AND RETURN TIMETABLE

MORNING: 06H00 - 07H30 AFTERNOON: 13H00 - 14H30

OP.8374284. (2) MAPUMA GCOBANI GAGRAM GG ID NO 6309205678088. (3) DISTRICT: KUILSRIVIER. POSTAL ADDRESS: X 531 LALI STREET, SITE B, KHAYELITSHA, 7748. (4) ADDITIONAL AUTHORITY, PERMIT NO. 1870306/1 FROM MAPUMA GCOBANI GAGRAM GG (10 X PASSENGERS, DISTRICT: KUILSRIVIER). (5) 1 X 10 PASSENGERS. (6) THE CONVEYANCE OF TAXI PASSENGERS. (7) AUTHORITY:

Permit No. 1870306/1 ADDITIONAL AUTHORITY

E9 KHAYELITSHA - EAST LONDON

FROM TAXI RANK AT THE TREK GARAGE IN KHAYELITSHA, INTO LANSDOWNE ROAD, LEFT INTO MEW WAY, RIGHT ONTO N2, ALONG N2 TO KING WILLIAMS TOWN, ALONG N2 TO THE AMALINDA OFF-RAMP IN EAST LONDON, PROCEED ALONG THE OFF-RAMP TO THE STOP STREET, TURN RIGHT INTO VOORTREKKER ROAD AND PROCEED ALONG VOORTREKKER ROAD WHICH BECOMES AMALINDA MAIN ROAD TO THE FRERE HOSPITAL, TURN RIGHT INTO LENNOX ROAD AND PROCEED TO THE 4 WAY STOP AT THE ORIENTAL PLAZA, PROCEED ALONG MILNER ROAD TO THE STOP STREET, TURN RIGHT INTO ST. JOHN'S ROAD TO THE ROBOT, THEN TURN LEFT INTO NORTH WEST EXPRESS WAY, PROCEED ALONG NORTH WEST EXPRESS WAY WHICH BECOMES BUFFALO STREET, TURN INTO EAST EAST LONDON TAXI CITY RANK AND RETURN. E8 KHAYELITSHA - EAST LONDON

FROM TAXI RANK AT THE TREK GARAGE IN KHAYELITSHA, INTO LANSDOWNE ROAD, LEFT

INTO MEW WAY, RIGHT ONTO N2, ALONG N2 TO PORT ELIZABETH, INTO R72, ALONG R72 TO TAXI RANK IN EAST LONDON AND RETURN ALONG THE SAME ROUTE. M39 KHAYELITSHA - EAST LONDON

FROM KHAYELITSHA VIA SOMERSET WEST, SWELLENDAM, RIVERSDALE, GEORGE, KNYSNA, HUMANSDORP, PORT ELIZABETH, GRAHAMSTOWN, PEDDIE, KING WILLIAM'S TOWN TO EAST LONDON AND RETURN SUBJECT TO THE CONDITION THAT NO PERSONS MAY BE PICKED UP ON THE FORWARD JOURNEY AFTER LEAVING KHAYELITSHA AND ON THE RETURN JOURNEY NO PERSONS TO BE PICKED UP AFTER LEAVING EAST LONDON AND NOT SET DOWN BEFORE REACHING KHAYELITSHA.

O64 KHAYELITSHA - EAST LONDON

FROM KHAYELITSHA, LEFT INTO MEW WAY, RIGHT ONTO N2, PAST SOMERSET WEST, GRABOUW, CALEDON, SWELLENDAM, RIVERSDALE, GEORGE, KNYSNA, HUMANSDORP, PORT ELIZABETH, GRAHAMSTOWN, FORT BEAUFORT, ALICE, KING WILLIAMS TOWN, MDANTSANE TO EAST LONDON AND RETURN THE SAME ROUTE. M41 KHAYELITSHA - EAST LONDON

FROM KHAYELITSHA VIA PAARL, WORCESTER, TOUWSRIVER, LAINGSBURG, LEEU GAMKA, BEAUFORT WEST, ABERDEEN, PEARSTON, SOMERSET EAST, COOKHOUSE, ADELAIDE, FORT BEAUFORT TO MDALA AND FROM TANDALA TO EAST LONDON VIA KING WILLIAM'S TOWN AND RETURN SUBJECT TO THE CONDITION THAT NO PERSONS MAY BE PICKED UP ON THE FORWARD JOURNEY AFTER LEAVING KHAYELITSHA AND ON THE RETURN JOURNEY NO PERSONS MAY BE SET DOWN BEFORE REACHING KHAYELITSHA. 536 KHAYELITSHA - UMTATA

FROM THE TREK GARAGE IN LANSDOWNE ROAD KHAYELITSHA, LEFT INTO MEW WAY, LEFT ONTO N2, LEFT ONTO R300, ONTO N1, ALONG N1 UNTIL BEAUFORT WEST, RIGHT INTO R61, ALONG R61 UNTIL UMTATA, R61 BECOMES MAIN ROAD UMTATA TO TAXI RANK IN MAIN ROAD UMTATA AND RETURN ALONG THE SAME ROUTE. 537 KHAYELITSHA - EAST LONDON

FROM THE TREK GARAGE IN LANSDOWNE ROAD KHAYELITSHA, LEFT INTO MEW WAY, LEFT ONTO N2, LEFT ONTO R300, ONTO N1, ALONG N1 UNTIL BEAUFORT WEST, RIGHT INTO R61, ALONG R61 TOWARDS GRAAFF REINETTE, TURN RIGHT TO PORT ELIZABETH, THROUGH JANSENVILLE, SOMERSET EAST, ADELAIDE, FORT BEAUFORT, MADALA, ALICE, KING WILLIAMS TOWN TO EAST LONDON AND RETURN ALONG THE SAME ROUTE. F55 KHAYELITSHA - KING WILLIAMS TOWN

FROM TAXI RANK AT THE TREK GARAGE IN KHAYELITSHA, INTO LANSDOWNE ROAD, LEFT INTO MEW WAY, RIGHT ONTO N2, ALONG N2 TO KING WILLIAMSTOWN AND RETURN ALONG THE SAME ROUTE.

L79 KHAYELITSHA - LADY FRERE

FROM TAXI RANK AT THE TREK GARAGE IN LANSDOWNE ROAD KHAYELITSHA, LEFT INTO MEW WAY, LEFT ONTO R300, ONTO N1 ALONG N1 TO BEAUFORT WEST INTO DONKIN STREET, RIGHT INTO VOORTREKKER STREET, INTO R61, ALONG R61 TO ABERDEEN, LEFT ONTO R57 TO GRAAF REINET, THEN ALONG THE R61 TO QUEENSTOWN, STRAIGHT TO LADY FRERE AND RETURN THE SAME ROUTE. L80 KHAYELITSHA - WILLOWVALE

FROM TAXI RANK AT THE TREK GARAGE IN LANSDOWNE ROAD KHAYELITSHA, LEFT INTO MEW WAY, LEFT ONTO R300, ONTO N1 ALONG N1 TO BEAUFORT WEST, INTO DONKIN STREET, RIGHT INTO VOORTREKKER STREET, INTO R61, ALONG R61 TO ABERDEEN, LEFT ONTO R57 TO GRAAFF REINET, THEN ALONG THE R61 TO QUEENSTOWN, COFIMVABA, TSOMO, NGQAMAKHWE, BUTTERWORTH, IDUTYWA STRAIGHT TO WILLOWVALE AND RETURN.

M51 KHAYELITSHA - MATATIELE

FROM TAXI RANK AT THE TREK GARAGE IN LANSDOWNE ROAD KHAYELITSHA, LEFT INTO MEW-WAY, LEFT ONTO R300, ONTO N1 ALONG N1 TO BEAUFORT WEST, INTO DONKIN STREET, RIGHT INTO VOORTREKKER STREET, INTO R61 TO ABERDEEN, LEFT ONTO R57 TO GRAAF REINET, LEFT ONTO N10 TO MIDDELBURG, LEFT ONTO R58 TO STEYNSBURG, MOLTENO, DORDRECHT, ELLIOT, INDWE, MACLEAR, MOUNT FLETCHER STRAIGHT TO MATATIELE AND RETURN THE SAME ROUTE. M44 KHAYELITSHA - MATATIELE

This gazette is also available free online at www.gpwonline.co.za

FROM THE TAXI RANK AT THE TREK GARAGE IN LANSDOWNE ROAD KHAYELITSHA, LEFT INTO MEW WAY, LEFT ONTO R300, ONTO N1 ALONG N1 TO BEAUFORT WEST, INTO DONKIN STREET, RIGHT INTO VOORTREKKER STREET, ONTO R61 TO ABERDEEN, LEFT ONTO R57 TO GRAAF REINETT, LEFT ONTO N10 TO MIDDELBURG, LEFT ONTO R58 TO STEYNSBURG, MOLTENO, DORDRECHT, ELLIOT, INDWE, MACLEAR, MOUNT FLETCHER STRAIGHT TO MATATIELE AND RETURN THE SAME ROUTE. E98 KHAYELITSHA - UMTATA

FROM THE TAXI RANK AT THE TREK GARAGE IN LANSDOWNE ROAD KHAYELITSHA, LEFT INTO MEW WAY, LEFT ONTO R300, ONTO N1, ALONG N1 TO BEAUFORT WEST, INTO DONKIN STREET, RIGHT INTO VOORTREKKER STREET, INTO R61, ALONG R61 TO ABERDEEN, LEFT ONTO R57 TO GRAAFF REINET, THEN ALONG THE R61 TO QUEENSTOWN, RIGHT INTO ROBERTSON ROAD, RIGHT INTO CALDERWOOD STREET TO TAXI RANK IN CALDERWOOD STREET QUEENSTOWN, INTO R61 TO TAXI RANK IN UMTATA AND RETURN ALONG THE SAME ROUTE.

E99 KHAYELITSHA - MDANTSANE

FROM THE TREK GARAGE IN LANSDOWNE ROAD KHAYELITSHA, LEFT INTO MEW WAY, LEFT ONTO N2, LEFT ONTO R300, ONTO N1, ALONG N1 TO BEAUFORT WEST, RIGHT INTO R61, ALONG R61 TOWARDS GRAAFF REINETTE, TURN RIGHT TO PORT ELIZABETH, THROUGH JANSENVILLE, SOMERSET EAST, ADELAIDE, FORT BEAUFORT, MADALA, ALICE, KING WILLIAMS TOWN TO MDANTSANE AND RETURN ALONG THE SAME ROUTE SUBJECT TO THE CONDITION THAT ON THE FORWARD JOURNEY NO PASSENGERS ARE PICKED -UP AFTER LEAVING KHAYELITSHA AND ON THE RETURN JOURNEY NO PASSENGERS ARE DROPPED-OFF BEFORE REACHING KHAYELITSHA. 060 KHAYELITSHA - MDANTSANE

FROM KHAYELITSHA LEFT INTO MEW WAY, LEFT ONTO R300, RIGHT ONTO N1 ALONG N1 TO BEAUFORT WEST RIGHT ONTO R61 TO ABERDEEN, RIGHT ONTO R63 TO KEISKAMMAHOEK, PROCEED ALONG R352 TO TANDALA, LEFT ONTO N2 TO KING WILLIAMS TOWN, RIGHT INTO WELLINGTON STREET TO TAXI RANK IN KING WILLIAMS TOWN, MDANTSANE AND RETURN THE SAME ROUTE. O61 KHAYELITSHA - MDANTSANE

FROM KHAYELITSHA LEFT INTO MEW WAY, RIGHT ONTO N2, PAST SOMERSET WEST, GRABOUW, CALEDON, SWELLENDAM, RIVERSDALE, GEORGE, KNYSNA, HUMANSDORP, PORT ELIZABETH, GRAHAMSTOWN TO FISH RIVER NEAR PEDDIE AND RAY TO KING WILLIAMS TOWN MDANTSANE AND RETURN THE SAME ROUTE. 062 KHAYELITSHA - UMTATA

FROM KHAYELITSHA, LEFT ONTO R300, ONTO N1 ALONG N1 TO BEAUFORT WEST, RIGHT ONTO R61 TOWARDS GRAAF REINET, PEARSTON, THROUGH JANSENVILLE, SOMERSET EAST, ADELAIDE, FORT BEAUFORT, MADALA, ALICE, KING WILLIAMS TOWN, BISHO, KOMGA, BUTTERWORTH, IDUTYWA, UMTATA AND RETURN THE SAME ROUTE. 063 KHAYELITSHA - QUEENSTOWN

FROM KHAYELITSHA, LEFT ONTO R300 ONTO N1, ALONG N1 TO BEAUFORT WEST, RIGHT INTO R61 TOWARDS GRAAF REINET, PEARSTON THROUGH JANSENVILLE, SOMERSET EAST, ADELAIDE, FORT BEAUFORT, TURN LEFT SEYMOUR, SADA, WHITTLESEA, CATHCART, QUEENSTOWN AND RETURN THE SAME ROUTE. C38 KHAYELITSHA - QUEENSTOWN

FROM THE TAXI RANK AT THE TREK GARAGE IN LANSDOWNE ROAD KHAYELITSHA, LEFT INTO MEW WAY, LEFT ONTO R300, ONTO N1, ALONG N1 TO BEAUFORT WEST, INTO DONKIN STREET, RIGHT INTO VOORTREKKER STREET, INTO R61, ALONG R61 TO ABERDEEN, LEFT ONTO R57 TO GRAAFF REINET, THEN ALONG THE R61 TO QUEENSTOWN, RIGHT INTO ROBERTSON ROAD, RIGHT INTO CALDERWOOD STREET TO TAXI RANK IN CALDERWOOD STREET QUEENSTOWN AND RETURN ALONG THE SAME ROUTE. F44 KHAYELITSHA - IDUTYWA

FROM TAXI RANK AT TREK GARAGE IN LANSDOWNE ROAD KHAYELITSHA, LEFT INTO MEW WAY, LEFT ONTO N2, ALONG N2 TO R300, ONTO R300 TO N1, ONTO N1 TO WORCESTER, RIGHT ONTO R60 THROUGH ROBERTSON AND ASHTON, RIGHT TO SWELLENDAM, LEFT ONTO N2, ALONG N2 TO COLCHESTER, RIGHT INTO R72 TO EAST LONDON, LEFT ONTO N2 TO IDUTYWA AND RETURN ALONG THE SAME ROUTE. E97 KHAYELITSHA - MDANTSANE FROM TAXI RANK AT THE TREK GARAGE IN KHAYELITSHA, INTO LANSDOWNE ROAD, LEFT INTO MEW WAY, RIGHT ONTO N2, ALONG N2 TO PORT ELIZABETH, INTO R72, ALONG R72 TO TAXI RANK IN MDANTSANE AND RETURN ALONG THE SAME ROUTE SUBJECT TO THE CONDITION THAT ON THE FORWARD JOURNEY NO PASSENGERS ARE PICKED -UP AFTER LEAVING KHAYELITSHA AND ON THE RETURN JOURNEY NO PASSENGERS ARE DROPPED-OFF BEFORE REACHING KHAYELITSHA. F61 KHAYELITSHA - TELLE BRIDGE

FROM TAXI RANK AT TREK GARAGE IN LANSDOWNE ROAD KHAYELITSHA, LEFT INTO MEW WAY, LEFT ONTO N2, ALONG N2 TO R300, ONTO R300 TO N1, ONTO N1 TO COLESBERG, RIGHT ONTO R58 TO LADY GREY, RIGHT ONTO R393 TO STERKSPRUIT ONTO PALMIET AT TELLE BRIDGE AND RETURN ALONG THE SAME ROUTE. E20 KHAYELITSHA - TSOLO

FROM TAXI RANK AT THE TREK GARAGE KHAYELITSHA, INTO LANSDOWNE ROAD, LEFT INTO MEW WAY, LEFT ONTO N2, ALONG N2, LEFT ONTO R300 TOWARDS N1, ONTO N1, ALONG N1 TO RICHMOND, RIGHT ONTO R398, ALONG R398 TO MIDDELBURG, ONTO R56, ALONG R56 TO INDWE, RIGHT ONTO R396, ALONG R396 TO TAXI RANK AT TSOLO AND RETURN ALONG THE SAME ROUTE. S52 KHAYELITSHA - EAST LONDON

FROM KHAYELITSHA, LEFT INTO LANSDOWNE ROAD, LEFT INTO MEW WAY, LEFT ONTO N2 OFF-RAMP TO THE R300, ONTO THE N1 PROCERED ALONG THE N1 TO BEAYFORT WEST, RIGHT INTO R61 TOWARDS GRAAF REINET, PEARSTON THROUGH JANSENVILLE, SOMERSET EAST, ADELAIDE, ALICE, FORT BEAUFORT, MADALA, KING WILLIAMS TOWN, BISHO, MDANTSANE, EAST LONDON AND RETURN ALONG THE SAME ROUTE. S37 KHAYELITSHA - EAST LONDON

FROM KHAYELITSHA, LEFT INTO LANSDOWNE ROAD, LEFT INTO MEW WAY, LEFT ONTO N2 OFF-RAMP TO THE R300, ONTO THE N1 PROCEED ALONG THE N1 TO BEAUFORT WEST, RIGHT INTO R61 TOWARDS GRAAF REINET, PEARSON THROUGH JANSENVILLE, SOMERSET EAST, ADELAIDE, ALICE, FORT BEAUFORT, MADALA, KING WILLIAMS TOWN, BISHO, MDANTSANE, EAST LONDON AND RETURN ALONG THE SAME ROUTE. S74 KHAYELITSHA - TELLE BRIDGE

FROM KHAYELITSHA, LEFT INTO LANSDOWNE ROAD, LEFT INTO MEW WAY, LEFT ONTO N2 OFF-RAMP TO THE R300, ONTO THE N1 PROCEED ALONG THE N1 TO BEAUFORT WEST, THREE SISTERS, RICHMOND, HANOVER, COLESBURG, VENTERSTAD, BURGERSDORP, ALIWAL NORTH, LADY GREY, RIGHT ONTO R393 TO STERKSPRUIT, PALMIET AT TELLE BRIDGE AND RETURN. W25 KHAYELITSHA - UMTATA

W20 KHATEEHOHA - C

FROM KHAYELITSHA SITE C LONG DISTANCE MINIBUS TAXI RANK, SITUATED OFF SOLOMON TSHUKU AVENUE, LEFT INTO SOLOMON TSHUKU, LEFT INTO JEPHTA K MASEMOLA ROAD, LEFT ONTO MEW WAY, LEFT ONTO N2 OFF-RAMP ONTO THE N2, PROCEED STRAIGHT ALONG THE N2, RIGHT ONTO R300 OFF-RAMP STRAIGHT ONTO THE R300, RIGHT ONTO N1 OFF-RAMP, PROCEED STRAIGHT ONTO THE N1 TOWARDS BEAUFORT WEST, ABERDEEN, GRAAFF-REINET, CRADOCK, SADA, QUEENSTOWN, COFIMVABA, TSOMO, BUTTERWORTH, IDUTYWA, CENTANE, WILLOWVALE TO UMTATA AND RETURN ALONG THE SAME ROUTE.

W24 KHAYELITSHA - UMTATA

FROM KHAYELITSHA SITE C LONG DISTANCE MINIBUS TAXI RANK, SITUATED OFF SOLOMON TSHUKU AVENUE, LEFT INTO SOLOMON TSHUKU, LEFT INTO JEPHTA K MOSEMELA ROAD, LEFT ONTO MEW WAY, LEFT ONTO N2 OFF-RAMP ONTO THE N2, PROCEED STRAIGHT ALONG THE N2, RIGHT ONTO R300 OFF-RAMP STRAIGHT ONTO THE R300, RIGHT ONTO N1 OFF-RAMP, PROCEED STRAIGHT ONTO THE N1 0FF-RAMP, PROCEED STRAIGHT ONTO THE N1 TOWARDS BEAUFORT WEST, ABERDEEN, GRAAFF-REINET, CRADOCK, SADA, QUEENSTOWN, COFIMVABA, ENGCOBO TO UMTATA AND RETURN ALONG THE SAME ROUTE. R30 KHAYELITSHA - UMTATA

FROM KHAYELITSHA LEFT INTO LANSDOWNE ROAD, LEFT INTO MEW WAY, LEFT ONTO N2 OFF - RAMP TO THE R300 ONTO N1 TO BEAUFORT WEST RIGHT ONTO R61 TOWARDS GRAAF REINET, PEARSTON THROUGH JANSENSVILLE, SOMERSET EAST, SDELAIDE, SLICE, FORT BEAUFORT, MADALA, KING WILLIAMS TOWN, BISHO, MDANTSANE, EAST LONDON AND RETURN ALONG THE SAME ROUTE. **R28 KHAYELITSHA - TSOLO**

FROM KHAYELITSHA, LEFT INTO LANSDOWNE ROAD, LEFT INTO MEW WAY, LEFT ONTO N2 OFF - RAMP TO THE R300, ONTO N1 TO BEAUFORT WEST INTO DONKIN STREET, RIGHT INTO VOORTREKKER ROAD INTO R61 TO ABERDEEN, LEFT ONTO R57 TO GRAAF REINET LEFT ONTO N10 TO MIDDELBURG, LEFT ONTO R58 TO STEYNBURG, MOLTENO, DORDRECHT, ELLIOT, MACLEAR, TSOLO AND RETURN ALONG THE SAME ROUTE. S75 KHAYELITSHA - UMTATA

FROM KHAYELITSHA, LEFT INTO LANSDOWNE ROAD, LEFT INTO MEW WAY, LEFT ONTO N2 OFF-RAMP TO THE R300, ONTO N1 TO BEAUFORT WEST INTO DONKIN STREET, RIGHT INTO VOORTREKKER ROAD INTO R61 ALONG R61 TO ABERDEEN, LEFT ONTO R57 TO GRAAFF REINET THEN ALONG THE R61 TO QUEENSTOWN, COFIMVABA, ENGCOBO STRAIGHT TO UMTATA AND RETURN. S39 KHAYELITSHA - UMTATA

FROM KHAYELITSHA, LEFT INTO LANSDOWNE ROAD, LEFT INTO MEW WAY, LEFT ONTO N2 OFF-RAMP TO THE R300, ONTO N1 TO BEAUFORT WEST INTO DONKIN STREET, RIGHT INTO VOORTREKKER ROAD INTO R61 ALONG R61 TO ABERDEEN, LEFT ONTO R57 TO GRAAF REINET THEN ALONG THE R61 TO QUEENSTOWN, COFIMVABA, ENGCOBO STRAIGHT TO UMTATA AND RETURN.

OP.8374289. (2) KOTZEE HENRIETTA JARENE THEADORA HJT ID NO 7405270246089. (3) DISTRICT: BELLVILLE. POSTAL ADDRESS: 118 MAGDA STREET, KALKFONTEIN, KUILS RIVER, 7580. (4) NEW APPLICATION. (5) 1 X 9 PASSENGERS. (6) THE CONVEYANCE OF OTHER. (7) AUTHORITY: SCHOLARS SERVICE

CONVEYANCE OF LEARNERS OF BOSTON PRIMARY SCHOOL, EXCELSIOR PRIMARY SCHOOL, LABIANCE PRIMARY SCHOOL AND BELLVILLE TECHNICAL HIGH SCHOOL FROM THEIR RESIDENCE TO THEIR RESPECTIVE SCHOOLS AND RETURN. TIME TABLE

MORNING: 06H15 - 08H00 AFTERNOON: 13H00 - 15H00

OP.8374292. (2) DEBBIE'S DAY CARE ID NO 201401128807. (3) DISTRICT: STRAND. POSTAL ADDRESS: 25 SOMERSET ROAD, GORDONS BAY, 7140. (4) NEW APPLICATION. (5) 1 X 15 PASSENGERS. (6) THE CONVEYANCE OF OTHER. (7) AUTHORITY: CHARTER SERVICE

FROM PICKUP POINTS WITHIN THE RADIUS OF 50 KILOMETRES FROM PLACE OF BUSINESS SITUATED IN SOMERSET ROAD, GORDONS BAY TO POINTS WITHIN THE WESTERN CAPE AND RETURN.

OP.8374294. (2) DAMBA TOKOZILE GLORIA TG ID NO 7402080310080. (3) DISTRICT: WYNBERG. POSTAL ADDRESS: 5198 HECTOR PETERSEN STREET, SAMORA MACHEL, PHILLIPI, 7785. (4) NEW APPLICATION. (5) 1 X 7 PASSENGERS. (6) THE CONVEYANCE OF OTHER. (7) AUTHORITY: CHARTER SERVICE

FROM PICK UP POINTS SITUATED WITHIN A RADIUS OF 50 KILOMETRES FROM PLACE OF BUSINESS SITUATED AT 5198 SAMORA MARCHELL, PHILLIPI TO POINTS WITHIN THE REPUBLIC OF SOUTH AFRICA AND RETURN. STAFF SERVICE

THE CONVEYANCE OF STAFF FROM THEIR PLACE OF RESIDENCE SITUATED IN MFULENI, GUGULETHU, KHAYLELITSHA, NYANGA AND PHILLIPI TO THEIR PLACE OF EMPLOYMENT NAMELY STEERS WEST COAST SHOPPING CENTRE AND RETURN. TIME TABLE

MORNING: 05H00 - 15H00 AFTERNOON: 12H00 - 17H00 EVENING: 21H00 - 23H00

OP.8374297. (2) MPALALA THOBILE HEADMAN TH ID NO 6012105608086. (3) DISTRICT: WYNBERG. POSTAL ADDRESS: 118 NJWELE STREET, NYANGA EAST, 7750. (4) ADDITIONAL AUTHORITY, PERMIT NO. 1870038/0 FROM MPALALA THOBILE HEADMAN TH (14 X PASSENGERS, DISTRICT: WYNBERG). (5) 1 X 14 PASSENGERS. (6) THE CONVEYANCE OF TAXI PASSENGERS. (7) AUTHORITY:

Permit No. 1870038/0 ADDITIONAL AUTHORITY

14 NYANGA - KILLARNEY

FROM TAXI RANK AT NYANGA, RIGHT INTO EMMS DRIVE, RIGHT INTO SITHANDATU STREET, LEFT INTO NTLANGANO STREET, INTO BORCHARDS QUARRY ROAD, LEFT ONTO N2, RIGHT INTO VANQUARD DRIVE, LEFT AT OFF-RAMP TO BOSMANSDAM ROAD, PROCEED ALONG BOSMANSDAM ROAD, RIGHT INTO MONTAGU DRIVE, RIGHT AT KOEBERG ROAD, LEFT INTO BLAAUWBERG ROAD, RIGHT INTO MARINE DRIVE TO BLUE PETER HOTEL BLAAUWBERG, PROCEED ALONG MARINE DRIVE TO MELKBOSSTRAND, PROCEED OVER THE R27, WEST COAST ROAD TO N7, RIGHT ONTO N7, ALONG N7 TO POTSDAM ROAD, RIGHT ONTO POTSDAM ROAD, ALONG POTSDAM ROAD TO TAXI RANK AT KILLARNEY AND RETURN ALONG THE SAME ROUTE.

T28 NYANGA - LUSIKISIKI

FROM THE TAXI RANK IN NYANGA, INTO SITHANDATHU AVENUE, LEFT INTO NTLANGANO CRESCENT, INTO BORCHERDS QUARRY ROAD, RIGHT INTO SETTLERS WAY, LEFT ONTO N2, LEFT ONTO R300, RIGHT ONTO N1 ALONG N1 TO BEAUFORT WEST, RIGHT ONTO R61, LEFT ONTO N9 TO GRAAFF - REINET, RIGHT ONTO N10 TO CRADOCK, FROM N10 RIGHT ONTO R61 TO TARKASTAD RIGHT ONTO N6 TO QUEENSTOWN INTO CATHCART RIGHT INTO COFIMVABE INTO ENGCOBO INTO UMTATA, LEFT INTO N2 TO QUMBU, INTO MOUNT FLETCHER, INTO FLAGSTAFF TO LUSISKISIKI AND RETURN ALONG THE SAME ROUTE. T29 NYANGA - PORT ST. JOHNS

FROM THE TAXI RANK IN NYANGA, INTO SITHANDATHU AVENUE, LEFT INTO NTLANGANO CRESCENT, INTO BORCHERDS QUARRY ROAD, RIGHT INTO SETTLERS WAY, LEFT INTO R300, RIGHT ONTO N1 ALONG N1 TO BEAUFORT WEST, RIGHT INTO R61, LEFT ONTO N9 TO GRAAF - REINET, RIGHT INTO N10 TO CRADOCK, FROM N10 RIGHT INTO R61 TO TARKASTAD RIGHT ONTO N6 TO QUEENSTOWN INTO CATHCART ROAD, RIGHT INTO R61 TO COFIMVABA INTO ENGCOBO INTO UMTATA INTO BANDINGVILLE INTO LIBODE VIA NTLAZA TO PORT ST.JOHNS AND RETURN ALONG THE SAME ROUTE. T30 NYANGA - COFFI BAY

FROM THE TAXI RANK IN NYANGA, INTO SITHANDU AVENUE, LEFT INTO NTLANGANO CRESCENT, INTO BORCHERDS QUARRY ROAD, RIGHT INTO SETTLERS WAY, LEFT ONTO N2, LEFT ONTO R300, RIGHT ONTO N1 ALONG N1 TO BEAUFORT WEST, RIGHT INTO R61 LEFT ONTO N9 TO GRAAFF - REINET, RIGHT ONTO N10 TO CRADOCK, FROM N10 RIGHT INTO R61 TO TARKASTAD RIGHT ONTO N6 TO QUEENSTOWN INTO CATHCART ROAD, RIGHT INTO COFIMVABA, INTO ENGCOBO INTO UMTATA LEFT INTO N2 LEFT INTO VIEDGERSVILLE ROAD TO MQUANDULI TO COFFI BAY AND RETURN ALONG THE SAME ROUTE.

T31 NYANGA - BHIZANA

FROM THE TAXI RANK IN NYANGA, INTO SITHANDATHU AVENUE, LEFT INTO NTLANGANO CRESCENT, INTO BORCHERDS QUARRY ROAD, RIGHT INTO SETTLERS WAY, LEFT ONTO N2, LEFT ONTO R300, RIGHT ONTO N1 ALONG N1 TO BEAUFORT WEST, RIGHT ONTO R61, LEFT ONTO N9 GRAAFF - REINET, RIGHT ONTO N10 TO CRADOCK, FROM N10 RIGHT ONTO R61 TO UMTATA, LEFT ONTO N2 TO MOUNT AYLIFF RIGHT ONTO R61 TO BHIZANA AND RETURN ALONG THE SAME ROUTE. T32 NYANGA - ELLIOTDALE (XHORHA)

FROM THE TAXI RANK IN NYANGA, INTO SITHANDATHU AVENUE, LEFT INTO NTLANGANO CRESCENT, INTO BORCHERDS QUARRY ROAD, RIGHT INTO SETTLERS WAY, LEFT ONTO N2, LEFT ONTO R300, RIGHT ONTO N1 ALONG N1 TO BEAUFORT WEST, RIGHT ONTO R61, LEFT ONTO N9 TO GRAAFF - REINET, RIGHT ONTO N10 TO CRADOCK, FROM N10 RIGHT ONTO R61 TO TARKASTAD RIGHT ONTO N6 TO QUEENSTOWN INTO CATHCART ROAD, RIGHT INTO R61 TO COFIMVABA RIGHT TO TSOMO INTO NGQAMAKHWE TO NDABAKAZI LEFT ONTO N2 TO B UTTERWORTH INTO IDUTYWA ALONG N2 RIGHT INTO VIEDGESVILLE INTO MQUANDULI TO ELLIOTDALE AND RETURN ALONG THE SAME ROUTE V51 NYANGA - PORT ELIZABETH

FROM NYANGA CENTRAL MINIBUS TAXI TERMINUS SITUATED AT THE CORNER OF EMMS DRIVE, RIGHT INTO EMMS DRIVE, LEFT INTO TERMINUS ROAD, LEFT INTO GREAT DUTCH STREET, WHICH BECOMES NTLANGANO CRESCENT STRAIGHT INTO BORCHERDS QUARRY ROAD, RIGHT ONTO THE N2 PROCEED STRAIGHT ALONG THE N2 TO RIVIERSONDEREND, SWELLENDAM, HEIDELBERG, RIVERSDALE, GEORGE, KNYSNA, PLETTENBERG BAY TO PORT ELIZABETH AND RETURN ALONG THE SAME ROUTE. V52 NYANGA - HERMANUS

FROM NYANGA CENTRAL MINIBUS TAXI TERMINUS SITUATED AT THE CORNER OF EMMS DRIVE, RIGHT INTO EMMS DRIVE, LEFT INTO TERMINUS ROAD, LEFT INTO GREAT DUTCH STREET, WHICH BECOMES NTLANGANO CRESCENT STRAIGHT INTO BORCHERDS QUARRY ROAD, RIGHT ONTO THE N2 PROCEED STRAIGHT ALONG THE N2 TO HERMANUS AND RETURN ALONG THE SAME ROUTE. V53 NYANGA - DURBAN

FROM NYANGA CENTRAL MINIBUS TAXI TERMINUS SITUATED AT THE CORNER OF EMMS DRIVE, RIGHT INTO EMMS DRIVE, LEFT INTO TERMINUS ROAD, LEFT INTO GREAT DUTCH STREET, WHICH BECOMES NTLANGANO CRESCENT STRAIGHT INTO BORCHERDS QUARRY ROAD, RIGHT ONTO THE N2 PROCEED STRAIGHT ALONG THE N2 LEFT ONTO R300 OFF-RAMP ONTO R300 RIGHT ONTO N1 PROCEED STRAIGHT ALONG THE N1 TO PAARL, WORCESTER, LAINGSBURG, BEAUFORT WEST, ABERDEEN, GRAAFF-REINET, CRADOCK,TARKASTAD, QUEENSTOWN, COFIMVABA, ENGCOBO, UMTATA, QUMBU, MOUNT FRERE, MOUNT AYLIFF, BROOKS NEK, HARDING, PORT SHEPSTONE TO DURBAN AND RETURN ALONG THE SAME ROUTE.

V54 NYANGA - BUTTERWORTH

FROM THE TAXI RANK IN NYANGA INTO SITHANDATHU AVENUE, LEFT INTO NTLANGANO CRESCENT INTO BORCHERDS QUARRY ROAD, RIGHT INTO SETTLERS WAY LEFT ONTO N2, LEFT ONTO R300 RIGHT ONTO N1 ALONG N1 TO PAARL, WORCESTER, LAINGSBURG, PRINCE ALBERT, LEEU GAMKA, BEAUFORT WEST, ABERDEEN, GRAAFF-REINET, SOMERSET EAST, FORT BEAUFORT, ALICE, KING WILLIAMS TOWN, BISHO TO BUTTERWORTH AND RETURN ALONG THE SAME ROUTE. V78 NYANGA - EAST LONDON

FROM NYANGA CENTRAL MINIBUS TAXI TERMINUS SITUATED AT THE CORNER OF EMMS DRIVE, RIGHT INTO EMMS DRIVE, LEFT INTO TERMINUS ROAD, LEFT INTO GREAT DUTCH STREET, WHICH BECOMES NTLANGANO CRESCENT STRAIGHT INTO BORCHERDS QUARRY ROAD, RIGHT ONTO THE N2 PROCEED STRAIGHT ALONG THE N2 TO GRABOUW, CALEDON, SWELLENDAM, RIVIERSONDEREND, MOSSEL BAY, GEORGE, KNYSNA, PORT ELIZABETH, PORT ALFRED, GRAHAMSTOWN, PEDDIE TO EAST LONDON AND RETURN ALONG THE SAME ROUTE.

V79 NYANGA - EAST LONDON

FROM NYANGA CENTRAL MINIBUS TAXI TERMINUS SITUATED AT THE CORNER OF EMMS DRIVE, RIGHT INTO EMMS DRIVE, LEFT INTO TERMINUS ROAD, LEFT INTO GREAT DUTCH STREET, WHICH BECOMES NTLANGANO CRESCENT STRAIGHT INTO BORCHERDS QUARRY ROAD, RIGHT ONTO THE N2 TURN LEFT INTO R300 PROCEED STRAIGHT ALONG THE R300, RIGHT ONTO N1 OFF-RAMP ONTO THE N1 TOWARDS PAARL, WORCESTER, ASHTON, SWELLENDAM, HEIDELBERG, GEORGE, KNYSNA, PLETTENBERG BAY,PORT ELIZABETH, PORT ALFRED TO EAST LONDON AND RETURN ALONG THE SAME ROUTE. V80 NYANGA - MATATIELE

FROM NYANGA CENTRAL MINIBUS TAXI TERMINUS SITUATED AT THE CORNER OF EMMS DRIVE, RIGHT INTO EMMS DRIVE, LEFT INTO TERMINUS ROAD, LEFT INTO GREAT DUTCH STREET, WHICH BECOMES NTLANGANO CRESCENT STRAIGHT INTO BORCHERDS QUARRY ROAD, RIGHT ONTO THE N2 TURN LEFT INTO R300 PROCEED STRAIGHT ALONG THE R300, RIGHT ONTO N1 OFF-RAMP ONTO THE N1 TOWARDS PAARL, WORCESTER, LAINGSBURG, BEAUFORT WEST, ABERDEEN, GRAAFF-REINET, MIDDLEBURG, STEYNSBERG, MOLTENO, DORDRECHT, INDWE, ELLIOT, UGIE, MACLEAR, MOUNT FLETCHER TO MATATIELE AND RETURN ALONG THE SAME ROUTE. V81 NYANGA - MATATIELE

FROM NYANGA CENTRAL MINIBUS TAXI TERMINUS SITUATED AT THE CORNER OF EMMS DRIVE, RIGHT INTO EMMS DRIVE, LEFT INTO TERMINUS ROAD, LEFT INTO GREAT DUTCH STREET, WHICH BECOMES NTLANGANO CRESCENT STRAIGHT INTO BORCHERDS QUARRY ROAD, RIGHT ONTO THE N2 TURN LEFT INTO R300 PROCEED STRAIGHT ALONG THE R300, RIGHT ONTO N1 OFF-RAMP ONTO THE N1 TOWARDS PAARL, WORCESTER, LAINGSBURG, BEAUFORT WEST, ABERDEEN, GRAAFF-REINET, CRADOCK, TARKASTAD, QUEENSTOWN, LADY FRERE, CALLA, ELLIOT, UGIE, MACLEAR, MOUNT FLETCHER TO MATATIELE AND RETURN ALONG THE SAME ROUTE. V82 NYANGA - KEISKAMMAHOEK

FROM NYANGA CENTRAL MINIBUS TAXI TERMINUS SITUATED AT THE CORNER OF EMMS DRIVE, RIGHT INTO EMMS DRIVE, LEFT INTO TERMINUS ROAD, LEFT INTO GREAT DUTCH STREET, WHICH BECOMES NTLANGANO CRESCENT STRAIGHT INTO BORCHERDS QUARRY ROAD, RIGHT ONTO THE N2 TURN LEFT INTO R300 PROCEED STRAIGHT ALONG THE R300, RIGHT ONTO N1 OFF-RAMP ONTO THE N1 TOWARDS PAARL, WORCESTER, LAINGSBURG, BEAUFORT WEST, ABERDEEN, GRAAFF-REINET, PEARSTON, COOKHOUSE, FORT BEAUFORT, ALICE, PEDDIE TO KEISKAMMAHOEK AND RETURN ALONG THE SAME ROUTE.

V87 NYANGA - TELLE BRIDGE

FROM NYANGA CENTRAL MINIBUS TAXI TERMINUS SITUATED AT THE CORNER OF EMMS DRIVE, RIGHT INTO EMMS DRIVE, LEFT INTO TERMINUS ROAD, LEFT INTO GREAT DUTCH STREET, WHICH BECOMES NTLANGANO CRESCENT STRAIGHT INTO BORCHERDS QUARRY ROAD, RIGHT ONTO THE N2 TURN LEFT INTO R300 PROCEED STRAIGHT ALONG THE R300, RIGHT ONTO N1 OFF-RAMP ONTO THE N1 TOWARDS PAARL, WORCESTER, LAINGSBURG, BEAUFORT WEST, THREE SISTERS, RICHMOND, HANOVER, COLESBURG, VENTERSTAD, BURGERSDORP, ALIWAL NORTH, STERKSPRUIT TO TELLE BRIDGE AND RETURN ALONG THE SAME ROUTE. V88 NYANGA - BHIZANA

FROM NYANGA CENTRAL MINIBUS TAXI TERMINUS SITUATED AT THE CORNER OF EMMS DRIVE, RIGHT INTO EMMS DRIVE, LEFT INTO TERMINUS ROAD, LEFT INTO GREAT DUTCH STREET, WHICH BECOMES NTLANGANO CRESCENT STRAIGHT INTO BORCHERDS QUARRY ROAD, RIGHT ONTO THE N2 TURN LEFT INTO R300 PROCEED STRAIGHT ALONG THE R300, RIGHT ONTO N1 OFF-RAMP ONTO THE N1 TOWARDS PAARL, WORCESTER, LAINGSBURG, BEAUFORT WEST, ABERDEEN, GRAAFF-REINET, CRADOCK, TARKASTAD QUEENSTOWN, COFIMVABA, ENGCOBO, UMTATA, QUMBU, MOUNT FRERE, MOUNT FLETCHER, MOUNT AYLIFF TO BHIZANA AND RETURN ALONG THE SAME ROUTE. T33 NYANGA - PORT ELIZABETH

FROM THE TAXI RANK IN NYANGA, INTO SITHANDATHU AVENUE, LEFT INTO NTLANGANO CRESCENT, INTO BORCHERDS QUARRY ROAD, RIGHT INTO SETTLERS WAY (N2) VIA GRABOUW VIA CALEDON ALONG N2 INTO RIVIERSENDEREND INTO SWELLENDAM INTO RIVERSDALE VIA MOSSEL BAY BACK TO N2 VIA GEORGE BACK TO N2 INTO UITENHAGE TO PORT ELIZABETH AND RETURN ALONG THE SAME ROUTE T34 NYANGA - EAST LONDON

FROM THE TAXI RANK IN NYANGA, INTO SITHANDATHU AVENUE, LEFT INTO NLANGANO CRESCENT, INTO BORCHERDS QUARRY ROAD, RIGHT INTO SETTLERS WAY (N2) ALONG N2 TO PORT ELIZABETH INTO GRAHAMSTOWN, SETTLERS WAY, BACK TO N2 ALONG N2 INTO PEDDIE IN KING WILLIAMS TOWN INTO MDANTSANE INTO EAST LONDON AND RETURN ALONG THE SAME ROUTE. T27 - NYANGA - TSOLO

FROM THE TAXI RANK NYANGA, INTO SITHANDATHU AVENUE, LEFT INTO NTLANGANO CRESCENT, INTO BORCHERDS QUARRY ROAD, RIGHT INTO SETTLERS WAY, LEFT ONTO N2, LEFT ONTO R300, RIGHT ONTO N1 ALONG N1 TO BEAUFORT WEST, RIGHT INTO R61, LEFT ONTO N9 TO GRAAFF - REINET ALONG N9 ONTO R56 TO STEYNSBURG INTO MOLTENO, INTO DODRECHT, INTO INDWE, INTO UGIE INTO MCLEAR TO TSOLO AND RETURN ALONG THE SAME ROUTE. V50 NYANGA - GEORGE

FROM NYANGA CENTRAL MINIBUS TAXI TERMINUS SITUATED AT THE CORNER OF EMMS DRIVE, RIGHT INTO EMMS DRIVE, LEFT INTO TERMINUS ROAD, LEFT INTO GREAT DUTCH STREET, WHICH BECOMES NTLANGANO CRESCENT STRAIGHT INTO BORCHERDS QUARRY ROAD, RIGHT ONTO THE N2 PROCEED STRAIGHT ALONG THE N2 TO SWELLENDAM, HEIDELBERG, RIVERSDALE AND MOSSEL BAY TOWARDS GEORGE AND RETURN ALONG THE SAME ROUTE.

OP.8374303. (2) BOOYSEN BASIL MARKUS BM ID NO 8212165165088. (3) DISTRICT: BEAUFORT WEST. POSTAL ADDRESS: 76 SALLIDON LAAN, RUSTDENE, BEAUFORT WEST, 6970. (4) NEW APPLICATION. (5) 1 X 16 PASSENGERS. (6) THE CONVEYANCE OF OTHER. (7) AUTHORITY: CHARTER SERVICE

FROM PICKUP POINTS WITHIN THE RADIUS OF 30 KILOMETRES FROM PLACE OF BUSINESS SITUATED IN SALLIDON LAAN 76 RUSDENE, BEAUFORT WEST TO POINTS WITHIN THE REPUBLIC OF SOUTH AFRICA AND RETURN.

OP.8374315. (2) MZILENI MONGEZI HENDERSON MH ID NO 5202065646082. (3) DISTRICT: WYNBERG. POSTAL ADDRESS: 20970 MBEKI STREET, MANDELA PARK, KHAYELITSHA, 7784. (4) ADDITIONAL AUTHORITY, PERMIT NO. 603873/6 FROM MZILENI MONGEZI HENDERSON MH (15 X PASSENGERS, DISTRICT: WYNBERG). (5) 1 X 15 PASSENGERS. (6) THE CONVEYANCE OF TAXI PASSENGERS. (7) AUTHORITY:

Permit No. 603873/6 ADDITIONAL AUTHORITY

E9 KHAYELITSHA - EAST LONDON

FROM TAXI RANK AT THE TREK GARAGE IN KHAYELITSHA, INTO LANSDOWNE ROAD, LEFT INTO MEW WAY, RIGHT ONTO N2, ALONG N2 TO KING WILLIAMS TOWN, ALONG N2 TO THE AMALINDA OFF-RAMP IN EAST LONDON, PROCEED ALONG THE OFF-RAMP TO THE STOP STREET, TURN RIGHT INTO VOORTREKKER ROAD AND PROCEED ALONG VOORTREKKER ROAD WHICH BECOMES AMALINDA MAIN ROAD TO THE FRERE HOSPITAL, TURN RIGHT INTO LENNOX ROAD AND PROCEED TO THE 4 WAY STOP AT THE ORIENTAL PLAZA, PROCEED ALONG MILNER ROAD TO THE STOP STREET, TURN RIGHT INTO ST. JOHN'S ROAD TO THE ROBOT, THEN TURN LEFT INTO NORTH WEST EXPRESS WAY, PROCEED ALONG NORTH WEST EXPRESS WAY WHICH BECOMES BUFFALO STREET, TURN INTO EAST LONDON TAXI CITY RANK AND RETURN. E8 KHAYELITSHA - EAST LONDON

FROM TAXI RANK AT THE TREK GARAGE IN KHAYELITSHA, INTO LANSDOWNE ROAD, LEFT INTO MEW WAY, RIGHT ONTO N2, ALONG N2 TO PORT ELIZABETH, INTO R72, ALONG R72 TO TAXI RANK IN EAST LONDON AND RETURN ALONG THE SAME ROUTE. M39 KHAYELITSHA - EAST LONDON

FROM KHAYELITSHA VIA SOMERSET WEST, SWELLENDAM, RIVERSDALE, GEORGE, KNYSNA, HUMANSDORP, PORT ELIZABETH, GRAHAMSTOWN, PEDDIE, KING WILLIAM'S TOWN TO EAST LONDON AND RETURN SUBJECT TO THE CONDITION THAT NO PERSONS MAY BE PICKED UP ON THE FORWARD JOURNEY AFTER LEAVING KHAYELITSHA AND ON THE RETURN JOURNEY NO PERSONS TO BE PICKED UP AFTER LEAVING EAST LONDON AND NOT SET DOWN BEFORE REACHING KHAYELITSHA. 064 KHAYELITSHA - EAST LONDON

FROM KHAYELITSHA, LEFT INTO MEW WAY, RIGHT ONTO N2, PAST SOMERSET WEST, GRABOUW, CALEDON, SWELLENDAM, RIVERSDALE, GEORGE, KNYSNA, HUMANSDORP, PORT ELIZABETH, GRAHAMSTOWN, FORT BEAUFORT, ALICE, KING WILLIAMS TOWN, MDANTSANE TO EAST LONDON AND RETURN THE SAME ROUTE. M41 KHAYELITSHA - EAST LONDON

FROM KHAYELITSHA VIA PAARL, WORCESTER, TOUWSRIVER, LAINGSBURG, LEEU GAMKA, BEAUFORT WEST, ABERDEEN, PEARSTON, SOMERSET EAST, COOKHOUSE, ADELAIDE, FORT BEAUFORT TO MDALA AND FROM TANDALA TO EAST LONDON VIA KING WILLIAM'S TOWN AND RETURN SUBJECT TO THE CONDITION THAT NO PERSONS MAY BE PICKED UP ON THE FORWARD JOURNEY AFTER LEAVING KHAYELITSHA AND ON THE RETURN JOURNEY NO PERSONS MAY BE SET DOWN BEFORE REACHING KHAYELITSHA. 536 KHAYELITSHA - UMTATA

FROM THE TREK GARAGE IN LANSDOWNE ROAD KHAYELITSHA, LEFT INTO MEW WAY, LEFT ONTO N2, LEFT ONTO R300, ONTO N1, ALONG N1 UNTIL BEAUFORT WEST, RIGHT INTO R61, ALONG R61 UNTIL UMTATA, R61 BECOMES MAIN ROAD UMTATA TO TAXI RANK IN MAIN ROAD UMTATA AND RETURN ALONG THE SAME ROUTE. 537 KHAYELITSHA - EAST LONDON

FROM THE TREK GARAGE IN LANSDOWNE ROAD KHAYELITSHA, LEFT INTO MEW WAY, LEFT ONTO N2, LEFT ONTO R300, ONTO N1, ALONG N1 UNTIL BEAUFORT WEST, RIGHT INTO R61, ALONG R61 TOWARDS GRAAFF REINETTE, TURN RIGHT TO PORT ELIZABETH, THROUGH JANSENVILLE, SOMERSET EAST, ADELAIDE, FORT BEAUFORT, MADALA, ALICE, KING WILLIAMS TOWN TO EAST LONDON AND RETURN ALONG THE SAME ROUTE. F55 KHAYELITSHA - KING WILLIAMSTOWN

FROM TAXI RANK AT THE TREK GARAGE IN KHAYELITSHA, INTO LANSDOWNE ROAD, LEFT INTO MEW WAY, RIGHT ONTO N2, ALONG N2 TO KING WILLIAMSTOWN AND RETURN ALONG THE SAME ROUTE. L79 KHAYELITSHA - LADY FRERE

This gazette is also available free online at www.gpwonline.co.za

FROM TAXI RANK AT THE TREK GARAGE IN LANSDOWNE ROAD KHAYELITSHA, LEFT INTO MEW WAY, LEFT ONTO R300, ONTO N1 ALONG N1 TO BEAUFORT WEST INTO DONKIN STREET, RIGHT INTO VOORTREKKER STREET, INTO R61, ALONG R61 TO ABERDEEN, LEFT ONTO R57 TO GRAAF REINET, THEN ALONG THE R61 TO QUEENSTOWN, STRAIGHT TO LADY FRERE AND RETURN THE SAME ROUTE. L80 KHAYELITSHA - WILLOWVALE

FROM TAXI RANK AT THE TREK GARAGE IN LANSDOWNE ROAD KHAYELITSHA, LEFT INTO MEW WAY, LEFT ONTO R300, ONTO N1 ALONG N1 TO BEAUFORT WEST, INTO DONKIN STREET, RIGHT INTO VOORTREKKER STREET, INTO R61, ALONG R61 TO ABERDEEN, LEFT ONTO R57 TO GRAAFF REINET, THEN ALONG THE R61 TO QUEENSTOWN, COFIMVABA, TSOMO, NGQAMAKHWE, BUTTERWORTH, IDUTYWA STRAIGHT TO WILLOWVALE AND RETURN.

M51 KHAYELITSHA - MATATIELE

FROM TAXI RANK AT THE TREK GARAGE IN LANSDOWNE ROAD KHAYELITSHA, LEFT INTO MEW-WAY, LEFT ONTO R300, ONTO N1 ALONG N1 TO BEAUFORT WEST, INTO DONKIN STREET, RIGHT INTO VOORTREKKER STREET, INTO R61 TO ABERDEEN, LEFT ONTO R57 TO GRAAF REINET, LEFT ONTO N10 TO MIDDELBURG, LEFT ONTO R58 TO STEYNSBURG, MOLTENO, DORDRECHT, ELLIOT, INDWE, MACLAER, MOUNT FLETCHER STRAIGHT TO MATATIELE AND RETURN THE SAME ROUTE. M44 KHAYELITSHA - MATATIELE

FROM THE TAXI RANK AT THE TREK GARAGE IN LANSDOWNE ROAD KHAYELITSHA, LEFT INTO MEW WAY, LEFT ONTO R300, ONTO N1 ALONG N1 TO BEAUFORT WEST, INTO DONKIN STREET, RIGHT INTO VOORTREKKER STREET, ONTO R61 TO ABERDEEN, LEFT ONTO R57 TO GRAAF REINETT, LEFT ONTO N10 TO MIDDELBURG, LEFT ONTO R58 TO STEYNSBURG, MOLTENO, DORDRECHT, ELLIOT, INDWE, MACLEAR, MOUNT FLETCHER STRAIGHT TO MATATIELE AND RETURN THE SAME ROUTE. E98 KHAYELITSHA - UMTATA

FROM THE TAXI RANK AT THE TREK GARAGE IN LANSDOWNE ROAD KHAYELITSHA, LEFT INTO MEW WAY, LEFT ONTO R300, ONTO N1, ALONG N1 TO BEAUFORT WEST, INTO DONKIN STREET, RIGHT INTO VOORTREKKER STREET, INTO R61, ALONG R61 TO ABERDEEN, LEFT ONTO R57 TO GRAAFF REINET, THEN ALONG THE R61 TO QUEENSTOWN, RIGHT INTO ROBERTSON ROAD, RIGHT INTO CALDERWOOD STREET TO TAXI RANK IN CALDERWOOD STREET QUEENSTOWN, INTO R61 TO TAXI RANK IN UMTATA AND RETURN ALONG THE SAME ROUTE.

E99 KHAYELITSHA - MDANTSANE

FROM THE TREK GARAGE IN LANSDOWNE ROAD KHAYELITSHA, LEFT INTO MEW WAY, LEFT ONTO N2, LEFT ONTO R300, ONTO N1, ALONG N1 TO BEAUFORT WEST, RIGHT INTO R61, ALONG R61 TOWARDS GRAAFF REINETTE, TURN RIGHT TO PORT ELIZABETH, THROUGH JANSENVILLE, SOMERSET EAST, ADELAIDE, FORT BEAUFORT, MADALA, ALICE, KING WILLIAMS TOWN TO MDANTSANE AND RETURN ALONG THE SAME ROUTE SUBJECT TO THE CONDITION THAT ON THE FORWARD JOURNEY NO PASSENGERS ARE PICKED -UP AFTER LEAVING KHAYELITSHA AND ON THE RETURN JOURNEY NO PASSENGERS ARE DROPPED-OFF BEFORE REACHING KHAYELITSHA. 060 KHAYELITSHA - MDANTSANE

FROM KHAYELITSHA LEFT INTO MEW WAY, LEFT ONTO R300, RIGHT ONTO N1 ALONG N1 TO BEAUFORT WEST RIGHT ONTO R61 TO ABERDEEN, RIGHT ONTO R63 TO KEISKAMMAHOEK, PROCEED ALONG R352 TO TANDALA, LEFT ONTO N2 TO KING WILLIAMS TOWN, RIGHT INTO WELLINGTON STREET TO TAXI RANK IN KING WILLIAMS TOWN, MDANTSANE AND RETURN THE SAME ROUTE. O61 KHAYELITSHA - MDANTSANE

FROM KHAYELITSHA LEFT INTO MEW WAY, RIGHT ONTO N2, PAST SOMERSET WEST, GRABOUW, CALEDON, SWELLENDAM, RIVERSDALE, GEORGE, KNYSNA, HUMANSDORP, PORT ELIZABETH, GRAHAMSTOWN TO FISH RIVER NEAR PEDDIE AND RAY TO KING WILLIAMS TOWN MDANTSANE AND RETURN THE SAME ROUTE. 062 KHAYELITSHA - UMTATA

FROM KHAYELITSHA ,LEFT ONTO R300 ,ONTO N1 ALONG N1 TO BEAUFORT WEST ,RIGHT INTO R61 TOWARDS GRAAF REINET ,PEARSTON ,THROUGH JANSENVILLE,SOMERSET EAST, ADELAIDE ,FORT BEAUFORT ,MADALA ,ALICE ,KING WILLIAMS TOWN ,BISHO ,KOMGA ,BUTTERWORTH ,IDUTYWA ,UMTATA AND RETURN THE SAME ROUTE. 063 KHAYELITSHA - QUEENSTOWN

FROM KHAYELITSHA ,LEFT ONTO R300 ONTO N1 ,ALONG N1 TO BEAUFORT WEST ,RIGHT INTO R61 TOWARDS GRAAF REINET ,PEARSTON ,THROUGH JANSENVILLE ,SOMERSET EAST ,ADELAIDE ,FORT BEAUFORT ,TURN LEFT SEYMOUR ,SADA ,WHITTLESEA ,CATHCART ,QUEENSTOWN AND RETURN THE SAME ROUTE. C38 KHAYELITSHA - QUEENSTOWN

FROM THE TAXI RANK AT THE TREK GARAGE IN LANSDOWNE ROAD KHAYELITSHA, LEFT INTO MEW WAY, LEFT ONTO R300, ONTO N1, ALONG N1 TO BEAUFORT WEST, INTO DONKIN STREET, RIGHT INTO VOORTREKKER STREET, INTO R61, ALONG R61 TO ABERDEEN, LEFT ONTO R57 TO GRAAFF REINET, THEN ALONG THE R61 TO QUEENSTOWN, RIGHT INTO ROBERTSON ROAD, RIGHT INTO CALDERWOOD STREET TO TAXI RANK IN CALDERWOOD STREET QUEENSTOWN AND RETURN ALONG THE SAME ROUTE. F44 KHAYELITSHA - IDUTYWA

FROM TAXI RANK AT TREK GARAGE IN LANSDOWNE ROAD KHAYELITSHA, LEFT INTO MEW WAY, LEFT ONTO N2, ALONG N2 TO R300, ONTO R300 TO N1, ONTO N1 TO WORCESTER, RIGHT ONTO R60 THROUGH ROBERTSON AND ASHTON, RIGHT TO SWELLENDAM, LEFT ONTO N2, ALONG N2 TO COLCHESTER, RIGHT INTO R72 TO EAST LONDON, LEFT ONTO N2 TO IDUTYWA AND RETURN ALONG THE SAME ROUTE. E97 KHAYELITSHA - MDANTSANE

FROM TAXI RANK AT THE TREK GARAGE IN KHAYELITSHA, INTO LANSDOWNE ROAD, LEFT INTO MEW WAY, RIGHT ONTO N2, ALONG N2 TO PORT ELIZABETH, INTO R72, ALONG R72 TO TAXI RANK IN MDANTSANE AND RETURN ALONG THE SAME ROUTE SUBJECT TO THE CONDITION THAT ON THE FORWARD JOURNEY NO PASSENGERS ARE PICKED -UP AFTER LEAVING KHAYELITSHA AND ON THE RETURN JOURNEY NO PASSENGERS ARE DROPPED-OFF BEFORE REACHING KHAYELITSHA. F61 KHAYELITSHA - TELLE BRIDGE

FROM TAXI RANK AT TREK GARAGE IN LANSDOWNE ROAD KHAYELITSHA, LEFT INTO MEW WAY, LEFT ONTO N2, ALONG N2 TO R300, ONTO R300 TO N1, ONTO N1 TO COLESBERG, RIGHT ONTO R58 TO LADY GREY, RIGHT ONTO R393 TO STERKSPRUIT ONTO PALMIET AT TELLE BRIDGE AND RETURN ALONG THE SAME ROUTE.

E20 KHAYELITSHA - TSOLO

FROM TAXI RANK AT THE TREK GARAGE KHAYELITSHA, INTO LANSDOWNE ROAD, LEFT INTO MEW WAY, LEFT ONTO N2, ALONG N2, LEFT ONTO R300 TOWARDS N1, ONTO N1, ALONG N1 TO RICHMOND, RIGHT ONTO R398, ALONG R398 TO MIDDELBURG, ONTO R56, ALONG R56 TO INDWE, RIGHT ONTO R396, ALONG R396 TO TAXI RANK AT TSOLO AND RETURN ALONG THE SAME ROUTE. S52 KHAYELITSHA - EAST LONDON

FROM KHAYELITSHA, LEFT INTO LANSDOWNE ROAD, LEFT INTO MEW WAY, LEFT ONTO N2 OFF-RAMP TO THE R300, ONTO THE N1 PROCERED ALONG THE N1 TO BEAYFORT WEST, RIGHT INTO R61 TOWARDS GRAAF REINET, PEARSTON THROUGH JANSENVILLE, SOMERSET EAST, ADELAIDE, ALICE, FORT BEAUFORT, MADALA, KING WILLIAMS TOWN, BISHO, MDANTSANE, EAST LONDON AND RETURN ALONG THE SAME ROUTE. S37 KHAYELITSHA - EAST LONDON

FROM KHAYELITSHA, LEFT INTO LANSDOWNE ROAD, LEFT INTO MEW WAY, LEFT ONTO N2 OFF-RAMP TO THE R300, ONTO THE N1 PROCEED ALONG THE N1 TO BEAUFORT WEST, RIGHT INTO R61 TOWARDS GRAAF REINET, PEARSTON THROUGH JANSENVILLE, SOMERSET EAST, ADELAIDE, ALICE, FORT BEAUFORT, MADALA, KING WILLIAMS TOWN, BISHO, MDANTSANE, EAST LONDON AND RETURN ALONG THE SAME ROUTE. S74 KHAYELITSHA - TELLE BRIDGE

FROM KHAYELITSHA, LEFT INTO LANSDOWNE ROAD, LEFT INTO MEW WAY, LEFT ONTO N2 OFF-RAMP TO THE R300, ONTO THE N1 PROCEED ALONG THE N1 TO BEAUFORT WEST, THREE SISTERS, RICHMOND, HANOVER, COLESBURG, VENTERSTAD, BURGERSDORP, ALIWAL NORTH, LADY GREY, RIGHT ONTO R393 TO STERKSPRUIT, PALMIET AT TELLE BRIDGE AND RETURN.

W25 KHAYELITSHA - UMTATA

FROM KHAYELITSHA SITE C LONG DISTANCE MINIBUS TAXI RANK, SITUATED OFF

SOLOMON TSHUKU AVENUE, LEFT INTO SOLOMON TSHUKU, LEFT INTO JEPHTA K MASEMOLA ROAD, LEFT ONTO MEW WAY, LEFT ONTO N2 OFF-RAMP ONTO THE N2, PROCEED STRAIGHT ALONG THE N2, RIGHT ONTO R300 OFF-RAMP STRAIGHT ONTO THE R300, RIGHT ONTO N1 OFFRAMP, PROCEED STRAIGHT ONTO THE N1 TOWARDS BEAUFORT WEST, ABERDEEN, GRAAFF-REINET, CRADOCK, SADA, QUEENSTOWN, COFIMVABA, TSOMO, BUTTERWORTH, IDUTYWA, CENTANE, WILLOWVALE TO UMTATA AND RETURN ALONG THE SAME ROUTE.

W24 KHAYELITSHA - UMTATA

FROM KHAYELITSHA SITE C LONG DISTANCE MINIBUS TAXI RANK, SITUATED OFF SOLOMON TSHUKU AVENUE, LEFT INTO SOLOMON TSHUKU, LEFT INTO JEPHTA K MOSEMELA ROAD, LEFT ONTO MEW WAY, LEFT ONTO N2 OFF-RAMP ONTO THE N2, PROCEED STRAIGHT ALONG THE N2, RIGHT ONTO R300 OFF-RAMP STRAIGHT ONTO THE R300, RIGHT ONTO N1 OFFRAMP, PROCEED STRAIGHT ONTO THE N1 0FF-RAMP, PROCEED STRAIGHT ONTO THE N1 TOWARDS BEAUFORT WEST, ABERDEEN, GRAAFF-REINET, CRADOCK, SADA, QUEENSTOWN, COFIMVABA, ENGCOBO TO UMTATA AND RETURN ALONG THE SAME ROUTE. R30 KHAYELITSHA - UMTATA

FROM KHAYELITHSA LEFT INTO LANSDOWNE ROAD LEFT INTO MEW WAY LEFT ONTO N2 OFF RAMP TO THE R300 ONTO N1 TO BEAUFORT WEST RIGHT ONTO R61 TOWARDS GRAAF REINET, PEARSTON THROUGH JANSENVILLE, SOMERSET EAST, ADELAIDE, ALICE, FORT BEAUFORT, MADALA, KING WILLIAMS TOWN, BISHO, MDANTSANE, EAST LONDON AND RETURN ALONG THE SAME ROUTE. R28 KHAYELITSHA - TSOLO

FROM KHAYELITSHA LEFT INTO LANSDOWNE ROAD LEFT INTO MEW WAY LEFT ONTO N2 OFF RAMP TO THE R300 ONTO N1 TO BEAUFORT WEST INTO DONKIN STREET RIGHT INTO VOORTREKKER ROAD INTO R61 TO ABERDEEN LEFT ONTO R57 TO GRAAF REINET LEFT ONTO N10 TO MIDDELBURG LEFT ONTO R58 TO STEYNBURG, MOLTENO, DORDRECHT, ELLIOT, MACLEAR, TSOLO AND RETURN ALONG THE SAME ROUTE. S75 KHAYELITSHA - UMTATA

FROM KHAYELITSHA, LEFT INTO LANSDOWNE ROAD, LEFT INTO MEW WAY, LEFT ONTO N2 OFF-RAMP TO THE R300, ONTO N1 TO BEAUFORT WEST INTO DONKIN STREET, RIGHT INTO VOORTREKKER ROAD INTO R61 ALONG R61 TO ABERDEEN, LEFT ONTO R57 TO GRAAFF REINET THEN ALONG THE R61 TO QUEENSTOWN, COFIMVABA, ENGCOBO STRAIGHT TO UMTATA AND RETURN. S39 KHAYELITSHA - UMTATA

FROM KHAYELITSHA, LEFT INTO LANSDOWNE ROAD, LEFT INTO MEW WAY, LEFT ONTO N2 OFFRAMP TO THE R300, ONTO N1 TO BEAUFORT WEST INTO DONKIN STREET, RIGHT INTO VOORTREKKER ROAD INTO R61 ALONG R61 TO ABERDEEN, LEFT ONTO R57 TO GRAAF REINET THEN ALONG THE R61 TO QUEENSTOWN, COFIMVABA, ENGCOBO STRAIGHT TO UMTATA AND RETURN.

OP.8374323. (2) NTONTELA ODWA O ID NO 8102026401089. (3) DISTRICT: WYNBERG. POSTAL ADDRESS: PRIVATEBAG X19, MILNERTON, MILNERTON, 7441 C/O YTA CAPE TOWN LOCAL & LONG DISTANCE P.O. BOX 1076, MILNERTON, 7441. (4) NEW APPLICATION. (5) 1 X 16 PASSENGERS. (6) THE CONVEYANCE OF OTHER. (7) AUTHORITY: CHARTER SERVICE

FROM PICK UP POINTS SITUATED WITHIN A RADIUS OF 40 KILOMETRES FROM PLACEOF BUSINESS SITUATED AT R437 SITE B, KHAYELITSHA TO POINTS WITHIN THE REPUBLIC OF SOUTH AFRICA AND RETURN.

OP.8374324. (2) NTONTELA ODWA O ID NO 8102026401089. (3) DISTRICT: WYNBERG. POSTAL ADDRESS: PRIVATEBAG X19, MILNERTON, MILNERTON, 7441 C/O YTA CAPE TOWN LOCAL & LONG DISTANCE P.O. BOX 1076, MILNERTON, 7441. (4) NEW APPLICATION. (5) 1 X 16 PASSENGERS. (6) THE CONVEYANCE OF OTHER. (7) AUTHORITY: CHARTER SERVICE

CHARTER SERVICE

FROM PICK UP POINTS SITUATED WITHIN A RADIUS OF 40 KILOMETRES FROM PLACE OF BUSINESS SITUATED AT R437 SITE B, KHAYELITHSA TO POINTS WITHIN THE REPUBLIC OF SOUTH AFRICA AND RETURN. OP.8374335. (2) NKO TIANG T ID NO 7702286502087. (3) DISTRICT: WORCESTER. POSTAL ADDRESS: NO: 6 HANI STREET, DE DOORNS, 6875. (4) NEW APPLICATION. (5) 1 X 15 PASSENGERS. (6) THE CONVEYANCE OF TAXI PASSENGERS. (7) AUTHORITY: MINIBUS TAXI-TYPE SERVICE

834 TOUWSRIVIER - WORCESTER

FROM TAXI RANK AT SPAR ON THE CORNER OF JANE AND LONGAN STREET TOUWSRIVER TO N1 LEFT INTO N1 TURN LEFT AT FIRST TRAFFIC LIGHT AT WORCESTER INTO HOOG STREET ALONG HOOG STREET CROSS ROBERTSON ROAD CROSS RIEBEECK STREET CROSS FAIRBURN STREET CROSS STOCKENSTROOM STREET CROSS BARING STREET LEFT INTO ADDERLEY STREET TO HOLD AREA AT GREY STREET WORCESTER AND RETURN ALONG THE SAME ROUTE.

835 TOUWSRIVIER - TOUWSRIVIER

FROM TAXI RANK AT SPAR ON THE CORNER OF JANE AND LONGAN STREET TOUWSRIVER TO POINTS WITHIN THE MUNICIPALITY OF TOUWSRIVER AND RETURN ALONG THE SAME ROUTE.

764 DE DOORNS - WORCESTER

FROM RETIEF STREET DE DOORNS RIGHT INTO VOORTREKKER ROAD LEFT INTO MALHERBE STREET TILL NON PEREIL TILL SECTIONS ROAD 1435 RIGHT INTO SECTION ROAD 1438 TILL N1 ALONG N1 TILL HOOG STREET WORCESTER TURN OFF RIGHT INTO HOOG STREET TILL ROBERTSON ROAD CROSS RIEBEECK STREET CROSS FABRIEK STREET CROSS STOCKENSTROOM STREET LEFT INTO ADDERLEY STREET ALONG ADDERLEY STREET TILL AT KEEP AREA IN GREY STREET WORCESTER AND RETURN ALONG THE SAME ROUTE. H77 DE DOORNS N1 - WORCESTER

FROM STATION ROAD DE DOORNS LEFT INTO RETIEF STREET, RIGHT IN VOORTREKKER ROAD, LEFT IN MALHERBE ROAD ON R1435 RIGHT IN R1438 TO N1, RIGHT IN N1 TO WORCESTER LEFT HIGH STREET, LEFT IN ADDERLEY STREET TO THE BACK OF POST OFFICE RANK WORCESTER AND RETURN. H78 DE DOORNS - WORCESTER

FROM RETIEF STREET IN DE DOORNS, RIGHT INTO VOORTREKKER ROAD, LEFT INTO MALHERBE STREET, LEFT INTO SECTION ROAD 1435, PASS GLEN OAK, EMAWENI, MORESON AND ON TO THE ORCHARD, RIGHT INTO SECTION ROAD 1438, PASS HEXRIVER, SANDHILLS TO N1, RIGHT ONTO N1, PASS KANETVLEI, DE WET, TO WORCESTOR, LEFT INTO HOOG STREET, LEFT INTO ROBERTSON ROAD, RIGHT INTO DURBAN STREET, LEFT INTO ADERLEY STREET UNTIL HOLDING AREA IN WORCESTOR AND RETURN. J39 DE DOORNS - MOUNTAIN LODGE

FROM TAXI RANK AT ONE PRICE STORE, DE DOORNS, TURN RIGHT INTO STATION ROAD, RIGHT INTO VOORTREKKER ROAD, INTO MR0030 TO FARMS SITUATED ALONG MR0030 TO MOUNTAIN LODGE AND RETURN. J40 DE DOORNS - KLEINBERG

FROM TAXI RANK AT ONE PRICE STORE, DE DOORNS, TURN RIGHT INTO STATION ROAD, RIGHT INTO VOORTREKKER ROAD, LEFT INTO MALHERBE STREET WHICH BECOMES DRO1438, TO ORCHARD AND RIGHT INTO DR1435, TURN RIGHT INTO FARM ROAD TO KLEINBERG AND RETURN. J45 DE DOORNS - BO-VALLEI

FROM TAXI RANK AT ONE PRICE STORE IN RETIEF STREET, DE DOORNS, RIGHT INTO STASIE ROAD RIGHT INTO VOORTREKKER STREET WHICH BECOMES MR0030 PROCEED TO FARMS SITUATED ALONG THE MR0030 PROCEED TO BO-VALLEI AND RETURN ALONG THE SAME ROUTE TO TAXI RANK. J46 DE DOORNS - DE DOORNS

FROM TAXI RANK AT ONE PRICE STORE IN RETIEF STREET, DE DOORNS, RIGHT INTO STASIE ROAD RIGHT INTO VOORTREKKER STREET, LEFT INTO MALHERBE STREET WHICH BECOMES THE DRO1438 TO ORCHARD, RIGHT INTO DR1435 ORCHARD/SANDHILLS TO FARMS SITUATED ALONG THESE TWO ROADS AND RETURN TO DE DOORNS TAXI RANK. N33 DE DOORNS - WORCESTER

FROM RETIEF STREET, DE DOORNS, RIGHT INTO VOORTRKKER ROAD, LEFT INTO MALHERBES STREET TO NON PAREIL TO SECTION ROAD 1435, RIGHT INTO SECTION ROAD 1435 TO N1, LEFT ONTO N1 TO MAIN ROAD WORCESTER TURN OFF, LEFT INTO MAIN ROAD TO ROBERTSON ROAD, TURN RIGHT INTO DURBAN ROAD, ALONG DURBAN ROAD, OVER RIEBEECK STREET, OVER FAIRBAIN STREET, OVER STOCKENSTROOM STREET, OVER BARING STREET, LEFT INTO GREY STREET, TO HOU-AREA INTO GREY STREET WORCESTER AND RETURN ALONG THE SAME ROUTE SUBJECT TO THE FOLLOWING CONDITIONS: A) THAT NO PASSENGERS BE PICKED UP AT ANY OTHER TAXI RANK STAND. B) THE VEHICLE MUST BE REGISTERED IN THE NAME OF THE APPLICANT. C) THE HOLDER OF THIS LICENCE IS PROHIBITED FROM ENTERING INTO ANY AGREEMENT WHEREBY ANOTHER PARTY IS PERMITTED TO UNDERTAKE ROAD TRANSPORTATION FOR OWN GAIN UNDER AUTHORITY OF THIS LICENCE. D) THE FULL ROUTE MUST BE OPERATED ON AND NOT THE PARTIAL ROUTE. N50 DE DOORNS - STERKSPRUIT

FROM DE DOORNS VIA N1, TOUWSRIVER, LAINGSBURG, BEAUFORT WEST, THREE SISTERS, RICHMOND, COLESBERG, BURGERSDORP, ALIWAL NORTH, LADY GREY TO STERKSPRUIT TAXI RANK AND RETURN VIA THE SAME ROUTE. N51 DE DOORNS - VAALBANK

FROM DE DOORNS VIA N1, TOUWSRIVIER, LAINGSBURG, BEAUFORT WEST, RIGHT IN R61, ABERDEEN, LEFT IN N9, GRAAFF REINET, RIGHT R61 CRADOCK, TARKASTAD, QUEENSTOWN TO R592 NGONYAMA TO VAALBANK AND RETURN VIA THE SAME ROUTE. T56 DE DOORNS - TOUWS RIVER

FROM STATION ROAD IN DE DOORNS, RIGHT VOORTREKKER STREET THROUGH THE FARMS TO BO-VALLEI, LEFT IN N1 TO HEX VALLEY PASS, MATROOSBERG, TO TOUWS RIVER, RIGHT IN MAIN STREET TAXI RANK NEXT TO THE POST OFFICE, RIGHT TO LOCATION STREET AND BACK THE SAME ROUTE. T57 DE DOORNS - KING WILLIAMS TOWN

FROM STATION ROAD IN DE DOORNS, LEFT VOORTREKKER STREET, LEFT IN N1 HEX VALLEY PASS, MATROOSBERG, TOUWS RIVER, LAINGSBURG, PRINCE ALBERT, LEEUW GANKA, BEAUFORT WEST, RIGHT IN R61 ABERDEEN, LEFT IN N10 GRAAF REINET, RIGHT IN R63 PEARSTON, SOMERSET-EAST, COOK HOUSE RIGHT EAST PORT, BEDFORD, ADELAIDE, FORT BEAUFORT, ALICE, MIDDLEDRIFT, DIMBAZA, KING WILLIAMS TOWN.

OP.8374347. (2) ZWELINJANI WILLIAM W ID NO 5903075947085. (3) DISTRICT: BELLVILLE. POSTAL ADDRESS: 19533 NTSEDE STREET, BLOEKOMBOS, KRAAIFONTEIN, 7570. (4) NEW APPLICATION. (5) 1 X 16 PASSENGERS. (6) THE CONVEYANCE OF TAXI PASSENGERS. (7) AUTHORITY: MINIBUS TAXI SERVICE

172 BLOEKOMBOS - WALLACEDENE - BELLVILLE

FROM TAXI RANK IN BLOEKOMBOS IN OLD PAARL ROAD, RIGHT INTO VOORTREKKER ROAD, RIGHT INTO STATION STREET, LEFT INTO 12TH AVENUE TILL THE STATION, LEFT INTO MARK STREET TILL 9TH AVENUE, LEFT INTO KERK STREET, RIGHT INTO VOORTREKKER ROAD, LEFT INTO BOTFONTEIN ROAD, LEFT INTO BOESAK STREET, RIGHT INTO LABOHEME ROAD, RIGHT INTO BOTFONTEIN ROAD, INTO VAN RIEBEECK ROAD, BRIGHTON ROAD, LANGBERG ROAD TILLDURBANVILLE, LEFT INTO WELLINGTON TILL NUWE STREET, DURBANVILLE RETURN WITH WELLINGTON, RIGHT WITH LANGEBERG ROAD, BRIGHTON ROAD, VAN RIEBEECK ROAD, RIGHT INTO VAN DER MERWE STREET, LEFT INTO PETUNIA STREET, RIGHT WITH AANBLOM STREET, LEFT INTO VAN DER MERWE LEFT INTO BUITEN CIRCLE, RIGHT WITH PARK AVENUE, LEFT INTO VAN DER MERWE LEFT INTO BUITEN CIRCLE, RIGHT WITH PARK AVENUE, LEFT INT D GAMA STREET, LEFT INT VOORTREKKER ROAD, INTO OLD PAARL ROAD, INTO WIILLIAM DAB STREET, BRACKENFELL TILL RACKEFELL RAILWAY STATION.

STREET, RIGHT INTO REMBRANDT STREET, LEFT INTO MILTON ROAD, RIGHT INTO MILNER STREET, RIGHT INTO GRAAF STREET, RIGHT INTO VAN DER MERWE STRAIGHT INTO FRANS CONRADIE AVENUE, LEFT INTO OKAVANGO, RIGHT WITH OLD PAARL ROAD, BELLVILLE, RIGHT VOORTREKKER ROAD, LEFT INTO MODDERDAM ROAD, RIGHT INTO BELRAIL ROAD TILL TAXI RANK IN BELLVILLE RAILWAY STATION AND RETURN ALONG THE SAME ROUTE.

G13 BLOEKOMBOS - KRAAIFONTEIN STATION KRAAIFONTEIN

FROM TAXI RANK IN OLD PAARL ROAD BLOEKOMBOS, INTO OLD PAARL ROAD, INTO VOORTREKKER ROAD, RIGHT INTO STATION ROAD KRAAIFONTEIN , ALONG STATION ROAD TO KRAAIFONTEIN RAILWAY STATION KRAAIFONTEIN AND RETURN ALONG THE SAME ROUTE.

N87 BLOEKOMBOS - CAPE GATE

FROM BLOEKOMBOS PUBLIC TRANSPORT INTERCHANGE, LEFT INTO OLD PAARL, TURN RIGHT AT THE CIRCLE (M167), LEFT INTO N1, TURN OFF AT THE OKAVANGO ROAD, RIGHT INTO CAPE GATE CENTRE AND RETURN ALONG THE SAME ROUTE, INTO SAM NTOKOZELA ALONG THIS ROAD TO TAXI RANK. F15 BLOEKOMBOS - BELLVILLE

FROM TAXI RANK IN OLD PAARL ROAD BLOEKOMBOS, ALONG OLD PAARL ROAD, RIGHT INTO VOORTREKKER ROAD, LEFT INTO MODDERDAM ROAD, RIGHT INTO BELLRAIL STREET TO TAXI TERMINUS BELLVILLE AND RETURN AS FOLLOWS: INTO BELLRAIL STREET, RIGHT INTO VOORTREKKER ROAD, LEFT INTO OLD PAARL ROAD, ALONG OLD PAARL ROAD TO TAXI RANK IN BLOEKOMBOS. G14 BLOEKOMBOS - DURBANVILLE

FROM TAXI RANK IN OLD PAARL ROAD BLOEKOMBOS, INTO OLD PAARL ROAD, ALONG OLD PAARL ROAD, RIGHT INTO VAN RIEBEECK ROAD, RIGHT ONTO N1, ALONG N1, LEFT AT JOOSTENBERG VLAKTE TURN-OFF, INTO KLIPHEUWEL ROAD, INTO FISANTEKRAAL FARM, LEFT INTO LICHTENBERG ROAD, LEFT INTO KLIPHEUWEL ROAD, ALONG KLIPHEUWEL ROAD WHICH BECOMES WELLINGTON ROAD, RIGHT INTO NEW STREET DURBANVILLE TO TAXI RANK AT DURBANVILLE AND RETURN ALONG THE SAME ROUTE.

OP.8374351. (2) PETERSEN GERALD CLARESE GC ID NO 8411275177088. (3) DISTRICT: CAPE TOWN. POSTAL ADDRESS: 21 ANTRIM ROAD GREEN POINT, T HEIDI COURT, GREEN POINT, 8005. (4) NEW APPLICATION. (5) 1 X 4 PASSENGERS. (6) THE CONVEYANCE OF OTHER. (7) AUTHORITY: CHARTER SERVICE

FROM PICK UP POINTS SITUATED WITHIN A RADIUS OF 15 KILOMETRES FROM PLACE OF BUSINESS SITUATED AT 21 ANTRIM ROAD, HEIDI COURT, GREEN POINTS TO POINTS WITHIN THE REPUBLIC OF SOUTH AFRICA AND RETURN.

OP.8374360. (2) EESI TRANSPORT (PTY)LTD ID NO 201524112007. (3) DISTRICT: CAPE TOWN. POSTAL ADDRESS: 11 PINE CRESCENT, PINE PLACE KLEINVLEI, EERSTE RIVER, 7100. (4) NEW APPLICATION. (5) 1 X 4 PASSENGERS. (6) THE CONVEYANCE OF OTHER. (7) AUTHORITY: METERED TAXI SERVICE

FROM TOP RANK ADDERLEY STREET BETWEEN CHURCH AND SHORTMARKET STREET TO POINTS WITHIN A RADIUS OF 35 KILOMETRES AND RETURN. NOTE THAT PASSENGERS MAY BE PICKED UP OR SET DOWN ANYWHERE IN THE SPECIFIED RADIUS. TARIFF INFORMATION:

FLAG FALL : R2.00 RATE PER KILOMETRE : R10.00 WAITING TIME PER HOUR : R48.00

OP.8374362. (2) PREMIUM RENOVATIONS ID NO 201109105623. (3) DISTRICT: CAPE TOWN. POSTAL ADDRESS: 29 ST ANDREWS, GREEN WAYS, STRAND, 7140. (4) NEW APPLICATION. (5) 1 X 6 PASSENGERS. (6) THE CONVEYANCE OF OTHER. (7) AUTHORITY: METERED TAXI SERVICE

FROM HOLDERS PLACE OF BUSINESS SITUATED TA 3 INDUSTRY STREET, PAARDEN EILAND TO PLACES WITHIN A 35 KILOMETRES RADIUS AND RETURN.

OP.8374371. (2) PREMIUM RENOVATIONS ID NO 201109105623. (3) DISTRICT: GOODWOOD. POSTAL ADDRESS: 29 ST ANDREWS, GREEN WAYS, STRAND, 7140. (4) NEW APPLICATION. (5) 1 X 6 PASSENGERS. (6) THE CONVEYANCE OF OTHER. (7) AUTHORITY: METER TAXI SERVICE

FROM PICK UP RADIUS OF 10 KILOMETRES FROM 7 SPITFIRE STREET, KENSINGTON TO POINTS WITHIN A RADIUS OF 25 KILOMETRES AND RETURN. START (FLAG FALL) - R2.00 RATE PER KILOMETRE - R10.00 WAITING RATE PER HOUR - R48.00 (ONLY TO BE CHARGED WHERE THE PASSENGER REQUESTS THE DRIVER/OPERATOR TO WAIT) LUGGAGE - NO CHARGE FOR THE FIRST 25 KILOGRAMS. THEREAFTER 30 CENTS EVERY ADDITIONAL 25 KILOGRAMS OR PART THEREOF.

OP.8374372. (2) PREMIUM RENOVATIONS ID NO 201109105623. (3) DISTRICT: GOODWOOD. POSTAL ADDRESS: 29 ST ANDREWS, GREEN WAYS, STRAND, 7140. (4) NEW APPLICATION. (5) 1 X 6 PASSENGERS. (6) THE CONVEYANCE OF OTHER. (7) AUTHORITY: METER TAXI SERVICE

FROM PICK UP RADIUS OF 10 KILOMETRES FROM 7 SPITFIRE STREET, KENSINGTON TO POINTS WITHIN A RADIUS OF 25 KILOMETERS AND RETURN. TARIFF:

START (FLAG FALL)R2,00 FOR EACH KILOMETERR10,00 WAITING TIME: FOR EVERY HOUR WAITING TIMER48,00 (ONLY TO BE CHARGED WHEN THE HIRER REQUEST THE TAXI TO WAIT) LUGGAGE: FOR THE FIRST 25 KILOGRAMSNO CHARGE EVERY EXTRA 25 KILOGRAMS OR PART THEREOF.......R1,00

OP.8374378. (2) ELVISO TRADING STORES ID NO 7410286002187. (3) DISTRICT: WYNBERG. POSTAL ADDRESS: 5 ON THERESA COURT, MYNDRED STREET, PLUMSTEAD, 7801. (4) NEW APPLICATION. (5) 1 X 4 PASSENGERS. (6) THE CONVEYANCE OF OTHER. (7) AUTHORITY: CHARTER SERVICE

FROM PICK UP POINTS SITUATED WITHIN A RADIUS OF 35 KILOMETRES FROM PLACE OF BUSINESS SITUATED AT 5 THERESA COURT, MYDRED STREET, PLUMSTEAD TO POINTS WITHIN THE REPUBLIC OF SOUTH AFRICA AND RETURN.

OP.8374379. (2) PREMIUM CABS (PTY) LTD ID NO 201321937707. (3) DISTRICT: CAPE TOWN. POSTAL ADDRESS: 29 ST ANDREWS, GREEN WAYS, STRAND, 7140. (4) NEW APPLICATION. (5) 1 X 6 PASSENGERS. (6) THE CONVEYANCE OF OTHER. (7) AUTHORITY: METER TAXI SERVICE

WITH PICK UP POINTS WITHIN A RADIUS OF 10 KILOMETERS FROM PLACE OF BUSINESS SITUATED AT 8 ECLIPSE ROAD, SANDDRIFT, MILNERTON TO POINTS WITHIN A RADIUS OF 35 KILOMETERS AND RETURN. TARIFFS

START(FLAG FALL)......R2,00 FOR EACH KILOMETRE......R10,00 WAITING TIME:FOR EVERY HOUR WAITING TIME......R48,00 (ONLY TO BE CHARGED WHEN THE HIRER REQUEST THE TAXI TO WAIT) LUGGAGE:FOR THE FIRST 25 KILOGRAMS......NO CHARGE EVERY EXTRA 25 KILOGRAMS OR PART THEREOF......30C

OP.8374383. (2) CLOETE STEPHEN WAYNE SW ID NO 7407205057086. (3) DISTRICT: VREDENDAL. POSTAL ADDRESS: 10 WESTLEY STREET, VREDENDAL NOORD, VREDENDAL, 8160. (4) NEW APPLICATION. (5) 1 X 23 PASSENGERS. (6) THE CONVEYANCE OF OTHER. (7) AUTHORITY: CHARTER SERVICE

FROM PICK UP POINTS WITHIN MATZIKAMA MUNICIPALITY, CEDEBERG MUNICIPALITY, HANTAM MUNICIPALITY AND NORTHERN CAPE TO POINTS WITHIN THE REPUBLIC OF SOUTH AFRICA AND RETURN ALONG THE SAME ROUTE.

OP.8374388. (2) ELFADL SULIMAN MOHAMED EL SM ID NO 6302045643180. (3) DISTRICT: CAPE TOWN. POSTAL ADDRESS: 59 RAVENSCRAIG ROAD, WALMER ESTATE, CAPE TOWN, 7925. (4) NEW APPLICATION. (5) 1 X 7 PASSENGERS. (6) THE CONVEYANCE OF OTHER. (7) AUTHORITY: CHARTER SERVICE

FROM PICK UP POINTS SITUATED WITHIN A RADIUS OF 40 KILOMETRES FROM PLACE OF BUSINESS SITUATED AT 59 RAVENSCRAIG ROAD, WALMER ESTATE TO POINTS WITHIN THE REPUBLIC OF SOUTH AFRICA AND RETURN.

OP.8374390. (2) ODENDAAL LEON CONRAD LC ID NO 7205045128087. (3) DISTRICT: HERMANUS. POSTAL ADDRESS: POSBUS 1132, GANSBAAI, 7220. (4) NEW APPLICATION. (5) 1 X 16 PASSENGERS. (6) THE CONVEYANCE OF OTHER. (7) AUTHORITY: CHARTER SERVICE FROM PICK UP POINTS SITUATED WITHIN A RADIUS OF 100 KILOMETRES FROMPLACE OF BUSINESS SITUATED AT 20 BOUNDARY ROAD. GANSBAAI TO POINTS WITHIN THE WESTERN CAPE AND RETURN. STAFF SERVICE THE CONVEYANCE OF STAFF FROM THEIR PLACES OF RESIDENCE SITUATED IN BUFFELSJAGBAI, GANSBAAI TO THEIR PLACE OF EMPLOYMENT NAMELY HIK ABALONE FARM AND RETURN. TIME TABLE MORNING: 06H00 - 07H20 AFTERNOON: 17H05 SCHOLAR SERVICE THE CONVEYANCE OF LEARNERS FROM THEIR PLACES OF RESIDENCE SITUATED IN BUFFELSJAGBAAI, GANSBAAI TO THEIR RESPECTIVE SCHOOLS NAMELY GANSBAAI PRIMARY SCHOOL, GANSBAAI ACADEMIA AND LAERSKOOL GANSBAAI AND RETURN. TIME TABLE MORNING: 07H00 - 07H30 AFTERNOON: 14H00 - 14H30 OP.8374391. (2) ODENDAAL LEON CONRAD LC ID NO 7205045128087. (3) DISTRICT: HERMANUS. POSTAL ADDRESS: POSBUS 1132, GANSBAAI, 7220. (4) NEW APPLICATION. (5) 1 X 15 PASSENGERS. (6) THE CONVEYANCE OF OTHER. (7) AUTHORITY: CHARTER SERVICE FROM PICK UP POINTS SITUATED WITHIN A RADIUS OF 100 KILOMETRES FROMPLACE OF BUSINESS SITUATED AT 20 BOUNDARY ROAD, GANSBAAI TO POINTS WITHIN THE WESTERN CAPE AND RETURN. STAFF SERVICE THE CONVEYANCE OF STAFF FROM THEIR PLACES OF RESIDENCE SITUATED IN BUFFELSJAGBAI, GANSBAAI TO THEIR PLACE OF EMPLOYMENT NAMELY HIK ABALONE FARM AND RETURN. TIME TABLE MORNING: 06H00 - 07H20 AFTERNOON: 17H05 SCHOLAR SERVICE THE CONVEYANCE OF LEARNERS FROM THEIR PLACES OF RESIDENCE SITUATED IN BUFFELSJAGBAAI, GANSBAAI TO THEIR RESPECTIVE SCHOOLS NAMELY GANSBAAI PRIMARY SCHOOL, GANSBAAI ACADEMIA AND LAERSKOOL GANSBAAI AND RETURN. TIME TABLE MORNING: 07H00 - 07H30 AFTERNOON: 14H00 - 14H30 OP.8374392. (2) ODENDAAL LEON CONRAD LC ID NO 7205045128087. (3) DISTRICT: HERMANUS. POSTAL ADDRESS: POSBUS 1132, GANSBAAI, 7220. (4) NEW APPLICATION. (5) 1 X 15 PASSENGERS. (6) THE CONVEYANCE OF OTHER. (7) AUTHORITY: CHARTER SERVICE FROM PICK UP POINTS SITUATED WITHIN A RADIUS OF 100 KILOMETRES FROMPLACE OF BUSINESS SITUATED AT 20 BOUNDARY ROAD, GANSBAAI TO POINTS WITHIN THE WESTERN CAPE AND RETURN. STAFF SERVICE THE CONVEYANCE OF STAFF FROM THEIR PLACES OF RESIDENCE SITUATED IN BUFFELSJAGBAI, GANSBAAI TO THEIR PLACE OF EMPLOYMENT NAMELY HIK ABALONE

FARM AND RETURN.

TIME TABLE

MORNING: 06H00 - 07H20 AFTERNOON: 17H05 SCHOLAR SERVICE

THE CONVEYANCE OF LEARNERS FROM THEIR PLACES OF RESIDENCE SITUATED IN BUFFELSJAGBAAI, GANSBAAI TO THEIR RESPECTIVE SCHOOLS NAMELY GANSBAAI PRIMARY SCHOOL, GANSBAAI ACADEMIA AND LAERSKOOL GANSBAAI AND RETURN. TIME TABLE

MORNING: 07H00 - 07H30 AFTERNOON: 14H00 - 14H30

OP.8374412. (2) OAKHILL SCHOOL ID NO PBO930004661. (3) DISTRICT: KNYSNA. POSTAL ADDRESS: PRIVATE BAG X 018, KNYSNA, 6570. (4) NEW APPLICATION. (5) 1 X 14 PASSENGERS. (6) THE CONVEYANCE OF OTHER. (7) AUTHORITY: CHARTER SERVICE

FROM PICK UP POINTS SITUATED WITHIN A RADIUS OF 45 KILOMETRES FROM PLACE OF BUSINESS SITUATED AT UITSIG STREET, HUWELKRUIN, KNYSNA TO POINTS WITHIN THE REPUBLIC OF SOUTH AFRICA AND RETURN. SCHOLAR SERVICE

THE CONVEYANCE OF LEARNERS FROM THEIR PLACE OF RESIDENCE SITUATED PIESANG VALLEY, PLETTENBERG BAY TO THEIR RESPECTIVE SCHOOLS NAMELY OAKHILL SCHOOL IN KNYSNA AND RETURN. TIME TABLE

06H00 - 18H00 DAILY

OP.8374415. (2) STANDER CAROL GAYE CG ID NO 4906240159180. (3) DISTRICT: CAPE TOWN. POSTAL ADDRESS: PO BOX 27605, SEA POINT, CAPE TOWN, 8050. (4) AMENDMENT OF ROUTE (INC OF TAR, PERMIT NO. 1800751/3 FROM STANDER CAROL GAYE CG (4 X PASSENGERS, DISTRICT: CAPE TOWN). (5) 1 X 4 PASSENGERS. (6) THE CONVEYANCE OF OTHER. (7) AUTHORITY:

Permit No. 1800751/3 METER SEDAN SERVICES

WITHIN AN AREA WITH A RADIUS OF 35 KILOMETRES OF CENTRAL AREA, CAPE TOWN. TARIFFS

METERED TAXI SERVICE

WITHIN A AREA WITH A RADIUS OF 35 KILOMETRES OF CENTRAL AREA, CAPE TOWN. TARIFFS

START (FLAG FALL)R20.00 FOR EACH 25 KILOEMTRES OF PART THEROF R13.00 WAITING TIME FOR EVERY MINUTE WAITING TIMER60.00 (ONLY TO BE CHARGE WHEN THE HIRER REQUESTED THE TAXI TO WAIT LUGGAGE FOR THE FIRST 25 KILOGRAMS.....NO CHARGE FOR EVERY EXTRA 25 KILOGRAMS OR PART THEREOF....30C

OP.8374416. (2) STANDER CAROL GAYE CG ID NO 4906240159180. (3) DISTRICT: CAPE TOWN. POSTAL ADDRESS: PO BOX 27605, SEA POINT, CAPE TOWN, 8050. (4) INCREASE IN TARIFFS, PERMIT NO.

1877797/0 FROM STANDER CAROL GAYE CG (4 X PASSENGERS, DISTRICT: CAPE TOWN). (5) 1 X 4 PASSENGERS. (6) THE CONVEYANCE OF OTHER. (7) AUTHORITY: Permit No. 1877797/0 THE PROVISION OF RANK-BASED METERED TAXI SERVICES WITHIN AN AREA WITH A RADIUS OF 35KM OF TAXI RANK AT CAPE TOWN. TARIFF INFORMATION: FLAG FALL : R2.00 RATE FOR EACH 25 METRES OR PART THEREOF : 20 CENTS WAITING TIME PER MINUTE : 8 CENTS AMENDMENT OF TARIFFS METERED TAXI SERVICE WITHIN AN AREA WITH A RADIUS OF 35 KILOMETRES OF TAXI RANK AT CAPE TOWN. TARIFF INFORMATION FLAG FALL :R2.00 RATE FOR EACH 25 METRES OR PART THEREOF:20 CENTS WAITING TIME PER MINUTE :8 CENTS AMENDMENT OF TARIFFS METERED TAXI SERVICE WITHIN AN AREA WITH A RADIUS OF 35 KILOMETRES TAXI RANK AT CAPE TOWN. TARIFFS INFORMATION FLAG FALL R20.00 RATE FOR EACH 25 METRES OR PART THEREOF R13.00 WAITING TIME PER MINUTE R60.00 OP.8374418. (2) STANDER CAROL GAYE CG ID NO 4906240159180. (3) DISTRICT: CAPE TOWN. POSTAL ADDRESS: PO BOX 27605, SEA POINT, CAPE TOWN, 8050. (4) INCREASE IN TARIFFS, PERMIT NO. 1824535/3 FROM STANDER CAROL GAYE CG (4 X PASSENGERS, DISTRICT: CAPE TOWN). (5) 1 X 4 PASSENGERS. (6) THE CONVEYANCE OF OTHER. (7) AUTHORITY: Permit No. 1824535/3 METERED TAXI WITHIN AN AREA WITH A RADIUS OF 35KM OF CAPE TOWN CENTRAL AREA TAXI RANK. START (FLAG FALL) -R2.00 FOR EACH 25 METERS OR PART THEREOF -20CENTS -8 CENTS (ONLY TO BE CHARGED WHEN THE FOR EVERY MINUTE WAITING TIME HIRER REQUEST THE TAXI TO WAIT) LUGGAGE: FOR THE FIRST 25KG - NO CHARGE. FOR EVERY EXTRA 25KG OR PART THEREOF -30 CENTS **INCREASE OF TARIFF** FLAG FALL.....R20.00 DISTANCE RATE.....R13.00 WAITING RATE.....R60.00 OP.8374420. (2) OAKHILL SCHOOL ID NO PBO930004661. (3) DISTRICT: KNYSNA. POSTAL ADDRESS: PRIVATE BAG X 018, KNYSNA, 6570. (4) NEW APPLICATION. (5) 1 X 14 PASSENGERS. (6) THE CONVEYANCE OF OTHER. (7) AUTHORITY: CHARTER SERVICE FROM PICK UP POINTS SITUATED WITHIN A RADIUS OF 45 KILOMETRES FROM PLACE OF BUSINESS SITUATED AT UITSIG STREET, HUWELKRUIN, KNYSNA TO POINTS WITHIN THE REPUBLIC OF SOUTH AFRICA AND RETURN. SCHOLAR SERVICE THE CONVEYANCE OF LEARNERS FROM THEIR PLACE OF RESIDENCE SITUATED PIESANG VALLEY, PLETTENBERG BAY TO THEIR RESPECTIVE SCHOOLS NAMELY OAKHILL SCHOOL IN KNYSNA AND RETURN.

TIME TABLE

06H00 - 18H00 DAILY

OP.8374424. (2) DYASON ACHMAT A ID NO 6701125228087. (3) DISTRICT: HANOVER PARK. POSTAL ADDRESS: 3 STAFF STREET, RONDEBOSCH EAST, 7800. (4) NEW APPLICATION. (5) 1 X 16 PASSENGERS. (6) THE CONVEYANCE OF TAXI PASSENGERS. (7) AUTHORITY: MINIBUS TAXI SERVICE

84 HANOVER PARK - CAPE TOWN VIA MOWBRAY

FROM TAXI RANK IN SURRAN ROAD HANOVER PARK, INTO SURRAN ROAD, RIGHT INTO HANOVER PARK AVENUE, LEFT INTO TURFHALL ROAD, RIGHT INTO BELGRAVIA ROAD, LEFT INTO KLIPFONTEIN ROAD, ALONG KLIPFONTEIN ROAD WHICH BECOMES DURBAN ROAD MOWBRAY, RIGHT INTO MAIN ROAD, ALONG MAIN ROAD WHICH BECOMES VICTORIA ROAD, WHICH BECOMES SIR LOWRY ROAD, RIGHT INTO OSWALD PIROW ROAD, LEFT INTO TOP DECK CAPE TOWN RAILWAY STATION CAPE TOWN AND RETURN ALONG THE SAME ROUTE.

62 HANOVER PARK - CAPE TOWN VIA KROMBOOM PARKWAY

FROM TAXI RANK AT SURRAN ROAD HANOVER PARK, RIGHT INTO SURRAN ROAD, RIGHT INTO HANOVER PARK AVENUE, LEFT INTO TURFHALL ROAD, RIGHT INTO RACE COURSE ROAD, INTO DONCASTER ROAD, RIGHT INTO KROMBOOM PARK WAY (M5), LEFT INTO SETTLERS WAY, INTO EASTERN BOULEVARD, LEFT INTO OSWALD PIROW ROAD, RIGHT INTO TOP DECK CAPE TOWN RAILWAY STATION AND RETURN ALONG THE SAME ROUTE. 85 HANOVER PARK - CAPE TOWN VIA FREEWAY

FROM TAXI RANK IN SURRAN ROAD HANOVER PARK, INTO SURRAN ROAD, RIGHT INTO STONELANDS ROAD, LEFT INTO LANSDOWNE ROAD, LEFT INTO VANGUARD DRIVE, INTO VANGUARD FREEWAY, LEFT INTO KLIPFONTEIN ROAD, RIGHT INTO JAN SMUTS DRIVE, LEFT INTO SETTLERS WAY, EASTERN BOULEVARD, LEFT INTO OSWALD PIROW ROAD, RIGHT INTO TOP DECK CAPE TOWN RAILWAY STATION CAPE TOWN AND RETURN ALONG THE SAME ROUTE.

293 HANOVER PARK - CAPE TOWN

FROM TAXI RANK AT SURRAN ROAD HANOVER PARK, LEFT INTO SURRAN ROAD, RIGHT INTO STONELANDS ROAD, LEFT INTO LANSDOWNE ROAD, LEFT INTO OTTERY ROAD, INTO VANGUARD DRIVE, LEFT INTO SETTLERS WAY, INTO EASTERN BOULEVARD, LEFT INTO OSWALD PIROW ROAD, RIGHT INTO TOP DECK CAPE TOWN RAILWAY STATION CAPE TOWN AND RETURN ALONG THE SAME ROUTE.

OP.8374425. (2) LAERSKOOL LANGEBAANWEG ID NO 1154000040009. (3) DISTRICT: HOPEFIELD. POSTAL ADDRESS: P O BOX 89, LANGEBAANWEG, 7375. (4) NEW APPLICATION. (5) 1 X 15 PASSENGERS. (6) THE CONVEYANCE OF OTHER. (7) AUTHORITY: SCHOLAR SERVICE

THE CONVEYANCE OF LEARNERS FROM THEIR PLACE OF RESIDENCE SITUATED IN LANGEBAAN AND VREDENBERG TO THEIR RESPECTIVE SCHOOLS NAMELY LANGEBAANWEG SCHOOL AND RETURN. TIME TABLE

MORNINGS - 06H030-07H50 AFTERNOONS - 13H30-16H00 CHARTER SERVICE

FROM PICKUP POINTS WITHIN THE RADIUS OF 35 KILOMETRES FROM PLACE OF BUSINESS SITUATED AT V/H 2DE LAAN / 16DE STRAAT LUGMAGBAAN TO POINTS WITHIN THE REPUBLIC OF SOUTH AFRICA AND RETURN.

OP.8374426. (2) IAN JEREMY RENECLE JR JR ID NO 6610105039085. (3) DISTRICT: BOCHUM. POSTAL ADDRESS: 86 CORAL ROAD, BLOUBERGRANT, 7744. (4) NEW APPLICATION. (5) 1 X 7 PASSENGERS. (6) THE CONVEYANCE OF OTHER. (7) AUTHORITY: CHARTER SERVICE

FROM PICKUP POINTS WITHIN THE RADIUS OF 35 KILOMETRES FROM PLACE OF BUSINESS SITUATED AT 86 CORAL ROAD, BLOUBERGRANT TO POINTS WITHIN THE REPUBLIC OF SOUTH AFRICA AND RETURN.

OP.8374438. (2) VELJKOVIC DANIJEL D D ID NO 009438251. (3) DISTRICT: CAPE TOWN. POSTAL ADDRESS: G4 NORMANHURST 239, HIGH LEVEL ROAD, SEA POINT, 8001. (4) NEW APPLICATION. (5) 1 X 6 PASSENGERS. (6) THE CONVEYANCE OF OTHER. (7) AUTHORITY: METERED SEDAN TAXI SERVICE THE PROVISION OF BASE METERES TAXI SERVICES BY MEANS O HAILING WHILE ROAMING, BY TELEPHONE (CALL CENTRE) OR OTHERWISE: FROM RANK AT VICTORIA WHARF AT WATERFRONT TO POINTS WITHIN A RADIUS OF 35 KILOMETRES AND RETURN. TARIFF START (FLAG FALL).....R2.00 FOR EACH KILOMETRE.....R12.00 WAITING TIME FOR EVERY HOUR WAITING TIME......R48.00 (ONLY TO BE CHARGED WHEN THE HIRER REQUEST THE TAXI TO WAIT) LUGGAGE FOR THE FIRST 25 KILOGRAMS.....NO CHARGE OP.8374441. (2) MARTIN JIM CARL JC ID NO 5011295087086. (3) DISTRICT: WYNBERG. POSTAL ADDRESS: C/O CENTAUR STREET, BAYVIEW, BAYVIEW, 7798. (4) NEW APPLICATION. (5) 1 X 7 PASSENGERS. (6) THE CONVEYANCE OF OTHER. (7) AUTHORITY: SCHOLAR SERVICE THE CONVEYANCE OF LEARNERS FROM THEIR PLACE OF RESIDENCE SITUATED IN MITCHELL'S PLAIN, BAYVIEW SAN REMO, THE BAY, STRANDFONTEIN VILLAGE, PELICON HEIGHTS, GRASSY PARK, SOUTH FIELD, PLUMSTEAD AND WYNBERG TO THEIR RESPECTIVE SCHOOLS NAMELY S.T AUGUSTINE R.C PRIMARY SCHOOL AND RETURN. TIME TABLE MORNINGS - 06H00-08H00 AFTERNOONS - 12H00-16H00 OP.8374480. (2) A.M.F TRADING(PTY) LTD ID NO 201110662807. (3) DISTRICT: KUILSRIVIER. POSTAL ADDRESS: 43 MC JANE DRIVE, BAYSVILLE, EAST LONDON, 5200. (4) NEW APPLICATION. (5) 1 X 4 PASSENGERS. (6) THE CONVEYANCE OF OTHER. (7) AUTHORITY: CHARTER SERVICE FROM PICKUP POINTS WITHIN THE RADIUS OF 50 KILOMETRES FROM PLACE OF BUSINESS SITUATED AT UNIT 130, HAZENDAL.C/O RANELLE AND JACARANDA ROAD, BRACKENFELL, 7560 TO POINTS WITHIN THE REPUBLIC OF SOUTH AFRICA AND RETURN. OP.8374503. (2) XZOTIC SHUTTLE SERVICES ID NO 201651763007. (3) DISTRICT: SIMONSTAD. POSTAL ADDRESS: 40 PUMA CLOSE, OCEAN VIEW, OCEAN VIEW, 7975. (4) NEW APPLICATION. (5) 1 X 5 PASSENGERS. (6) THE CONVEYANCE OF OTHER. (7) AUTHORITY: CHARTER SERVICE FROM PICK UP POINTS WITHIN A RADIUS OF 50 KILOMETRES FROM PLACE OF BUSINESS WHICH IS SITUATED AT 40 PUMA CLOSE OCEAN VIEW TO POINTS WITHIN THE REPUBLIC OF SOUTH AFRICA AND RETURN ALONG THE SAME ROUTE. OP.8374507. (2) MOSES ANDRE LESTER AL ID NO 5911035032088. (3) DISTRICT: STELLENBOSCH. POSTAL ADDRESS: NO 5 PARKHAM STREET, LINDIDA, STELLENBOSCH, 7600 C/O MR G J SPEELMAN P O BOX 328, ELSIES RIVER, 7490. (4) NEW APPLICATION. (5) 1 X 15 PASSENGERS. (6) THE CONVEYANCE OF OTHER. (7) AUTHORITY: CHARTER SERVICE FROM PICK UP POINTS WITHIN A RADIUS OF 30 KILOMETRES FROM PLACE OF BUSINESS SITUATED AT 5 PACKHAM STREET, LINDIDA, STELLENBOSCH TO POINTS WITHIN THE WESTERN CAPE AND RETURN. STAFF SERVICE THE CONVEYANCE OF STAFF OF DELHEIM WINES (PTY) LTD -DELVERA FROM THEIR RESIDENCES TO THEIR PLACE OF EMPLOYMENT AT DELHEIM AND DELVERA AND RETURN.

TIMETABLE

MORNINGS TO DELHIEM (MONDAY TO FRIDAY)

COLLECT AT 07H00 AT DU TOIT STATION TO DELHEIM COLLECT AT 07H30 FROM CLOETESVILLE LANG STREET TO DELHEIM COLLECT AT 08H30 FROM PICK'N PAY AND SEVEN ELEVEN TO DELHEIM AFTERNOON FROM DELHEIM (MONDAY - THURSDAY)

COLLECT AT 16H30 FROM DELHEIM TO STELLENBOSCH COLLECT AT 17H00 FROM DELHEIM TO CLOETESVILL, DU TOIT STATION AND PICK'N PAY IN STELLENBOSCH AFTERNOONS FROM DELHEIM (FRIDAY)

IN THE EVENT OF FUNCTIONS STAFF IS TRANSPORTED AT NIGHT TO STELLENBISCH AND EERSTERRIVER. IN THE EVENT OF CRECH OUTINGS AND OTHER SATFF OUTINGS. STAFF SERVICE

THE CONVEYANCE OF PERSONNEL TO AND FROM MARIANNE WINE ESTATE DELHI. TIMETABLE

MORNINGS TO MARIANNE (SATURDAY/SUNDAY) COLLECT AT 7H40AM AT JOMALINS STELLENBOSCH AND KLAPMUTS (CHINA SHOP) PUBILC HOLIDAYS

COLLECT AT 7H40AM AT JOMALINS STELLENBOSCH AND KLAPMUTS CHINA SHOP AFTERNOONS JOMALINS STELLENBOSCH AND KLAPMUTS CHINA SHOP COLLECT AT 5PM FROM MARIANNE STAFF SERVICE

THE CONVEYANCE OF PERSONNEL TO AND FROM WARWICK WINE ESTATE. TIMETABLE

MORNINGS TO WARWICK (MONDAY TO SUNDAY)

PICK UP STARTS FROM 7H30 TO THE FOLLOWING ROUTES:

- 1. KAYAMANDI
- 2. KANONKOP

3. KLAPMUTS TRAFFIC LIGHT

4. DU TOIT STATION

DROP OFF IS FROM 8H30 AT WARWICK WINE ESTATE AFTERNOON FROM WARWICK (MONDAY TO SUNDAY)

COLLECT FROM 17H30 AT WARWICK WINE ESTATE TO THE FOLLOWING ROUTES: 1. DU TOIT STATION 2. KLAPMUTS TRAFFIC LIGHT 3. KANONKOP

4. KAYAMANDI

OTHER EVENTS NOT ON REGULAR BASIS

IN THE EVENT OF FUNCTIONS, STAFF IS TRANSPORTED AT NIGHT TO THEIR HOMES. AS BUSINESS REQUIRES, STAFF MIGHT BE DROPPED OFF ONE TO TWO HOURS LATER THAN NORMAL TIMES SPECIFIED ABOVE. OP.8374510. (2) DANIELS RICARDO WAYNE RW ID NO 7904125184081. (3) DISTRICT: KUILSRIVIER. POSTAL ADDRESS: 6 HOLLYWOOD STREET, MALIBU VILLAGE, BLUE DOWNS, 7100. (4) NEW APPLICATION. (5) 1 X 23 PASSENGERS. (6) THE CONVEYANCE OF OTHER. (7) AUTHORITY: CHARTER SERVICE

FROM PICKUP POINTS WITHIN THE RADIUS OF 50 KILOMETRES FROM PLACE OF BUSINESS SITUATED AT 6 HOLLYWOOD CRECENT, BLUEDOWNS TO POINTS WITHIN THE REPUBLIC OF SOUTH AFRICA AND RETURN.

OP.8374515. (2) ADAMS ANDRE AA ID NO 7309125192086. (3) DISTRICT: GANYESA. POSTAL ADDRESS: 43 PONTAC WAY, BELHAR, CAPE TOWN, 7493. (4) NEW APPLICATION. (5) 1 X 23 PASSENGERS. (6) THE CONVEYANCE OF OTHER. (7) AUTHORITY: CHARTER SERVICE

FROM PICKUP POINTS WITHIN THE RADIUS OF 50 KILOMETRES FROM PLACE OF BUSINESS SITUATED AT 3 METEOR CLOSE SALBARAN, ELSIES RIVER TO POINTS WITHIN THE REPUBLIC OF SOUTH AFRICA AND RETURN. SCHOLAR SERVICE

THE CONVEYANCE OF LEARNERS FROM THEIR PLACE OF RESIDENCE SITUATED IN EERSTE RIVIER, MALIBU, BLUE DOWNS, DENNEMERE, AUSTINVILLE AND BLACKHEATH TO THEIR RESPECTIVE SCHOOLS NAMELY DE KUILEN PRIMARY AND DE KUILEN SCHOOL AND RETURN.

TIME TABLE

MORNINGS - 065H30-08H30 AFTERNOONS - 13H30-16H30

OP.8374533. (2) QWASHU MALIBONGWE MOSES MM ID NO 7501285730081. (3) DISTRICT: KUILSRIVIER. POSTAL ADDRESS: 17 WITKAREE STREET, SPRINGBOK PARK, BRAKENFELL, 7570. (4) NEW APPLICATION. (5) 1 X 9 PASSENGERS. (6) THE CONVEYANCE OF OTHER. (7) AUTHORITY: CHARTER SERVICE

FROM PICK UP POINTS SITUATED WITHIN A RADIUS OF 50 KILOMETRES FROM PLACE OF BUSINESS SITUATED AT 7 WITKAREE STREET, SPRINGBOK PARK, BRACKENFELL TO POINTS WITHIN THE REPUBLIC OF SOUTH AFRICA AND RETURN.

OP.8374539. (2) SOJADA MTETELELI M ID NO 6603155998086. (3) DISTRICT: KUILSRIVIER. POSTAL ADDRESS: 33712, HARARE, KHAYELITSHA, 7784. (4) NEW APPLICATION. (5) 1 X 16 PASSENGERS. (6) THE CONVEYANCE OF OTHER. (7) AUTHORITY: CHARTER SERVICE

FROM PICK UP POINTS SITUATED WITHIN A RADIUS OF 35 KILOMETRES FROM PLACE OF BUSINESS SITUATED AT EXTENTION 6, NO 15, MFULENI TO POINTS WITHIN THE REPUBLIC OF SOUTH AFRICA AND RETURN.

OP.8374541. (2) HERBIG WOLFGANG CARL VICTOR WCV ID NO 6004155046085. (3) DISTRICT: CAPE TOWN. POSTAL ADDRESS: 10 ISLAND VIEW, PALMA BLVD, BIG BAY, 7441 C/O S AKOOJEE 15 BEVAN ROAD, GREENHAVEN, ATHLONE, 7764. (4) NEW APPLICATION. (5) 1 X 9 PASSENGERS. (6) THE CONVEYANCE OF OTHER. (7) AUTHORITY: CHARTER SERVICE

FROM PICK UP POINTS WITHIN A RADIUS OF 400 KILOMETRES RADIUS FROM PLACE OF BUSINESS WHICH IS SITUATED AT 10 ISLAND VIEW LA PALOVIA BOULEVARD BIG BAY TO POINTS WITHIN THE REPUBLIC OF SOUTH AFRICA AND RETURN ALONG THE SAME ROUTE.

OP.8374542. (2) KLAAS ATHENKOSI PATRICK AP ID NO 8910045799089. (3) DISTRICT: WYNBERG. POSTAL ADDRESS: 4497 DESMOND TUTU STREET, PHILLIPI, OTTERY, 7750. (4) NEW APPLICATION. (5) 1 X 16 PASSENGERS. (6) THE CONVEYANCE OF TAXI PASSENGERS. (7) AUTHORITY: 20 WYNBERG MAIN ROAD - CAPE TOWN

FROM TAXI RANK AT WYNBERG RAILWAY STATION, INTO MAYNARD ROAD, RIGHT INTO MAIN ROAD, ALONG MAIN ROAD THROUGH KENILWORTH, CLAREMONT, NEWLANDS, RONDEBOSCH, ROSEBANK, MOWBRAY, OBSERVATORY, SALT RIVER, ALONG VICTORIA ROAD WOODSTOCK, SIR LOWRY ROAD, RIGHT INTO OSWALD PIROW ROAD, LEFT INTO TOP DECK CAPE TOWN RAILWAY STATION DROP OFF ONLY AND RETURN. OP.8374545. (2) LWANYANA LULEKA L ID NO 8005300456085. (3) DISTRICT: CAPE TOWN. POSTAL ADDRESS: 22277 THOBEKA STREET, BARDALE, MFULENI, 7100. (4) NEW APPLICATION. (5) 1 X 16 PASSENGERS. (6) THE CONVEYANCE OF OTHER. (7) AUTHORITY: CHARTER SERVICE

FROM PICK UP POINTS WITHIN A RADIUS OF 35 KILOMETRES FROM PLACE OF BUSINESS WHICH IS SITUATED AT 22277 THOBEKA STREET, BARDALE MFULENI TO POINTS WITHIN THE REPUBLIC OF SOUTH AFRICA AND RETURN ALONG THE SAME ROUTE.

OP.8374583. (2) DIEDERICKS JAN SAMUEL JS ID NO 5312055030088. (3) DISTRICT: ROBERTSON. POSTAL ADDRESS: TULPSTRAAT 8, PANORAMA, ROBERTSON, 6705. (4) NEW APPLICATION. (5) 1 X 16 PASSENGERS. (6) THE CONVEYANCE OF OTHER. (7) AUTHORITY: 686 ROBERTSON - ROBERTSON

WITHIN THE MUNICIPAL AREA OF ROBERTSON. 687 ROBERTSON - R60 ROBERTSON

FROM TAXI RANK AT HOOP STREET ROBERTSON LEFT INTO PAUL KRUGER STREET RIGHT INTO VOORTREKKER ROAD INTO R60 OR RIGHT INTO REITZ STREET RIGHT INTO VOORTREKKET STREET INTO R60 TO FARMS ON THE R60 NAMELY VINKRIVIER, GOREE, LA COLLINE, EILANDIA, MADEBA AND WILEMNELSRIVIER ROBERTSON AND RETURN ALONG THE SAME ROUTE.

688 ROBERTSON - ROAD 1342 ROBERTSON

FROM TAXI RANK AT HOOP STREET ROBERTSON LEFT INTO PAUL KRUGER STREET LEFT INTO VOORTREKKER STREET OR RIGHT INTO REITZ STREET LEFT INTO VOORTREKKER STREET RIGHT INTO 1342 ROAD TO FARMS ON THE DE LE CHASSEUR ROAD NAMELY RETREAT, WANSBEK, AGTERKLIPHOOGTE, DE ALCEMAY, WONDERFONTEIN AND PROEF FARM AT ROBERTSON AND RETURN ALONG THE SAME ROUTE. 689 ROBERTSON - MAIN ROAD 290 ROBERTSON

FROM TAXI RANK AT HOOP STREET ROBERTSON LEFT INTO PAUL KRUGER STREET LEFT INTO VOORTREKKER STREET OR RIGHT INTO REITZ STREET LEFT INTO VOORTREKKER STREET RIGHT INTO MAIN ROAD 290 TO FARMS ON THE MCGREGOR ROAD NAMELY ZEVENBERGEN, UITNOOD, BUITHOF, SILVER OAKS, KEISERHOF, KONINGSRIVIER, MORSEAU AND ELMOND GROVE ROBERTSON AND RETURN ALONG THE SAME ROUTE. 690 ROBERTSON - MAIN ROAD 287 ROBERTSON

FROM TAXI RANK AT HOOP STREET ROBERTSON RIGHT INTO REITZ STREET LEFT INTO VOORTREKKER STREET RIGHT INTO MAIN ROAD 287 OR RIGHT INTO REITZ STREET LEFT INTO ADDERLEY STREET LEFT INTO VOORTREKKER STREET RIGHT INTO MAIN ROAD 287 TO FARMS ON THE BONNIEVALE ROAD NAMELY KLIPDRIFT, DE VLAKTE, REVETIN, OUNOOI, SONSKYN, BON COURAGE, MON DON, SEKOENDA, BRYTENBACH, WAKKERSTROOM, SARATOGA STUD, VAN LOVEREN, ROSEDALE, VILJOENSDRIFT, MORESON, KLAASVOOGDS OOS, KLAASVOOGD WES AND SPES BONA ROBERTSON AND RETURN ALONG THE SAME ROUTE.

691 ROBERTSON - ROAD 1372 ROBERTSON

FROM TAXI RANK AT LE ROUX STREET ROBERTSON LEFT INTO PIET RETIEF STREET RIGHT INTO POLLACK STREET LEFT INTO PAUL KRUGER STREET RIGHT INTO WATERKANT STREET LEFT INTO OUDSTHOORN STREET RIGHT INTO JOHAN DE JONG DRIVE LEFT INTO SECTION ROAD 1372 TO FARMS ON THE DE HOOP ROAD OR LEFT INTO PAUL KRUGER STREET RIGHT INTO VAN ZYL STREET LEFT INTO JOHAN DE JONG DRIVE RIGHT INTO SECTION ROAD 1372 TO FARMS ON THE DE HOOP ROAD NAMELY ROODEHOOGTE, UITSIG, ESEBEAN, LE FONTEIN AND BERG FARM AT ROBERTSON AND RETURN ALONG THE SAME ROUTE.

692 ROBERTSON - DIE LAAITJIE ROBERTSON

FROM TAXI RANK AT LE ROUX AND BARRY STREET ROBERTSON LEFT INTO VAN ZYL STREET RIGHT INTO WESLEYS STREET LEFT INTO PADDY STREET TO KEURKLOOF DASSIESHOEK AND DIE LAAITJIE ROBERTSON AND RETURN ALONG THE SAME ROUTE. CHARTER SERVICE

WITH A PICK UP AREA IN ROBERTSON MUNICIPALITY TO POINTS WITHIN WESTERN CAPE, EASTERN CAPE AND NORTHERN CAPE AND RETURN. SCHOLAR SERVICE

CONVEYANCE OF LEARNERS OF VERGESIG PRIMARY, NKQUBELA PRIMARY, LANGEBERG SECONDARY SCHOOL, DE VILLIERS PRIMARY AND VROKLIKE VINKIES EDUCARE CENTRE, FROM THERE RESIDENCES TO THEIR RESPECTIVE SCHOOLS AND RETURN. TIMETABLE MORNING PICK UP 06H30 - DROP OFF 08H30 AFTERNOON PICK UP 12H00 - DROP OFF 14H30 STAFF SERVICE CONYENCE OF STAFF IN THE EMPLOYMENT OF LANGEBERG & ASHTON FOODS (PTY) LTD FROM THEIR RESIDENCES IN ROBERTSON TO THEIR PLACE OF EMPLOYMENT AT LANGEBERG & ASTHON FOOD (PTY) LTD AND RETURN. TIMETABLE MORNING SHIFT 06:00 - 14:00 AFTERNOON SHIFT 14:00 - 22:00 EVENING SHIFT 22:00 - 06:00 WINTER TIMES DAY SHIFT 06:00 - 16:00 EVENING SHIFT 17:00 - 03:00 OP.8374585. (2) EZ SHUTTLE (PTY) LTD ID NO 200703440207. (3) DISTRICT: CAPE TOWN. POSTAL ADDRESS: PRPARK UNIT 5, MONTREAL DRIVE, AIRPORT INDUSTRIA, 7490. (4) NEW APPLICATION. (5) 1 X 5 PASSENGERS. (6) THE CONVEYANCE OF OTHER. (7) AUTHORITY: CHARTER SERVICE FROM PICK UP POINTS WITHIN A RADIUS OF 50 KILOMETRES FROM PLACE OF BUSINESS WHICH IS SITUATED AT PROPARK UNIT 5 MONTREAL DRIVE, AIRPORT INDUSTRIA CAPE TOWN TO POINTS WITHIN THE REPUBLIC OF SOUTH AFRICA AND RETURN ALONG THE SAME ROUTE. OP.8374595. (2) TASTE BUD TRADING ID NO 200005957723. (3) DISTRICT: VREDENDAL. POSTAL ADDRESS: 19 GRANACHE CRESCENT, LUTZILLE, LUTZILLE, 8165. (4) ADDITIONAL AUTHORITY, PERMIT NO. 1868285/0 FROM TASTE BUD TRADING (15 X PASSENGERS, DISTRICT: VREDENDAL). (5) 1 X 15 PASSENGERS. (6) THE CONVEYANCE OF TAXI PASSENGERS. (7) AUTHORITY: Permit No. 1868285/0 ADDITIONAL AUTHORITY CHARTER SERVICE FROM PICK UP POINTS WITHIN A RADIUS OF 35 KILOMETRES FROM PLACE OF BUSINESS SITUATED AT 19 GRENACHE CRESCENT, LUTZVILLE TO POINTS WITHIN THE REPUBLIC OF SOUTH AFRICA AND RETURN. STAFF SERVICE THE CONVEYANCE OF STAFF FROM THEIR PLACES OF RESIDENCES IN LUTZVILLE AREA TO THEIR PLACE OF EMPLOYMENT CLAWA ENTERPRISES IN VREDENDAL AND RETURN. TIMETABLE MORNING: 05H00 - 07H00 AFTERNOON: 13H00 - 15H00 : 17H00 - 18H00 OP.8374599. (2) TASTE BUD TRADING ID NO 200005957723. (3) DISTRICT: DZANANI. POSTAL ADDRESS: 19 GRANACHE CRESCENT, LUTZILLE, LUTZILLE, 8165. (4) NEW APPLICATIONS. (5) 1 X 15 PASSENGERS. (6) THE CONVEYANCE OF OTHER. (7) AUTHORITY: CHARTER SERVICE FROM PICK UP POINTS WITHIN A RADIUS OF 35 KILOMETRES FROM PLACE OF BUSINESS SITUATED AT 19 GRENACHE CRESCENT, LUTZVILLE TO POINTS WITHIN THE REPUBLIC OF SOUTH AFRICA AND RETURN. STAFF SERVICE THE CONVEYANCE OF STAFF FROM THEIR PLACE OF RESIDENCES IN LUTZVILLE TO THEIR PLACE OF EMPLOYMENT CLAWA ENTERPRISES IN VREDENDAL AND RETURN. TIMETABLE

MORNING: 05H00 - 07H00 AFTERNOON: 13H00 - 15H00 : 17H00 - 18H00

OP.8374611. (2) ISMAIL SHAMEEL S ID NO 8309195216087. (3) DISTRICT: WYNBERG. POSTAL ADDRESS: 42 LASCELLS STREET, RONDEBOSCH EAST, RONDEBOSCH EAST, 7764. (4) NEW APPLICATION. (5) 1 X 5 PASSENGERS. (6) THE CONVEYANCE OF OTHER. (7) AUTHORITY: METERED TAXI SERVICE

FROM HOLDER'S PLACE OF BUSINESS SITUATED AT 42 LASCELLES STREET, RONDEBOSCH, CAPE TOWN TO POINTS WITHIN A RADIUS OF 35 KILOMETRES AND RETURN. TARIFFS

FLAGFALLR15.00 RATE PER KILOMETRER13.00 WAITING TIME PER HOURR60.00

OP.8374612. (2) ISMAIL SHAMEEL S ID NO 8309195216087. (3) DISTRICT: WYNBERG. POSTAL ADDRESS: 42 LASCELLS STREET, RONDEBOSCH EAST, RONDEBOSCH EAST, 7764. (4) NEW APPLICATION. (5) 1 X 5 PASSENGERS. (6) THE CONVEYANCE OF OTHER. (7) AUTHORITY: METERED TAXI SERVICE

FROM HOLDER'S PLACE OF BUSINESS SITUATED AT 42 LASCELLES STREET, RONDEBOSCH, CAPE TOWN TO POINTS WITHIN A RADIUS OF 35 KILOMETRES AND RETURN. TARIFFS

FLAGFALLR15.00 RATE PER KILOMETRER13.00 WAITING TIME PER HOURR60.00

OP.8374619. (2) EZ SHUTTLE (PTY) LTD ID NO 200703440207. (3) DISTRICT: CAPE TOWN. POSTAL ADDRESS: PRPARK UNIT 5, MONTREAL DRIVE, AIRPORT INDUSTRIA, 7490. (4) NEW APPLICATION. (5) 1 X 5 PASSENGERS. (6) THE CONVEYANCE OF OTHER. (7) AUTHORITY: CHARTER SERVICE

FROM PICK UP POINTS WITHIN A RADIUS OF 150 KILOMETRES FROM PLACE OF BUSINESS WHICH IS SITUATED AT PROPARK UNIT 5, MONTREAL DRIVE AIRPORT INDUSTRIA CAPE TOWN TO POINTS WITHIN THE REPUBLIC OF SOUTH AFRICA AND RETURN ALONG THE SAME ROUTE.

OP.8374620. (2) EZ SHUTTLE (PTY) LTD ID NO 200703440207. (3) DISTRICT: CAPE TOWN. POSTAL ADDRESS: PRPARK UNIT 5, MONTREAL DRIVE, AIRPORT INDUSTRIA, 7490. (4) NEW APPLICATION. (5) 1 X 13 PASSENGERS. (6) THE CONVEYANCE OF OTHER. (7) AUTHORITY: CHARTER SERVICE

FROM PICK UP POINTS WITHIN A RADIUS OF 150 KILOMETRES FROM PLACE OF BUSINESS WHICH IS SITUATED AT PROPARK UNIT 5, MONTREAL DRIVE, AIRPORT INDUSTRIA CAPE TOWN TO POINTS WITHIN THE REPUBLIC OF SOUTH AFRICA AND RETURN ALONG THE SAME ROUTE.

OP.8374621. (2) EZ SHUTTLE (PTY) LTD ID NO 200703440207. (3) DISTRICT: CAPE TOWN. POSTAL ADDRESS: PRPARK UNIT 5, MONTREAL DRIVE, AIRPORT INDUSTRIA, 7490. (4) NEW APPLICATION. (5) 1 X 22 PASSENGERS. (6) THE CONVEYANCE OF OTHER. (7) AUTHORITY: CHARTER SERVICE

FROM PICK UP POINTS WITHIN A RADIUS OF 150 KILOMETRES FROM PLACE OF BUSINESS WHICH IS SITUATED AT PROPARK UNIT 5, MONTREAL DRIVE AIRPORT INDUSTRIA TO POINTS WITHIN THE REPUBLIC OF SOUTH AFRICA AND RETURN ALONG THE SAME ROUTE.

OP.8374622. (2) GLADILE MAKABONGWE M ID NO 7812035099085. (3) DISTRICT: STRAND. POSTAL ADDRESS: 25728 VANQA STREET, ASANDA VILLAGE, STRAND, 7140. (4) NEW APPLICATION. (5) 1 X 7 PASSENGERS. (6) THE CONVEYANCE OF OTHER. (7) AUTHORITY: SCHOLAR SERVICE

THE CONVEYANCE OF LEARNERS FROM THEIR PLACE OF RESIDENCE SITUATED IN NOMZAMO, STRAND, ASANDA VILLAGE, LWANDLE HOSTEL TO THEIR RESPECTIVE SCHOOLS NAMELY RUSTHOF PRIMARY AND LORETO PRIMARY SCHOOL AND RETURN. TIME TABLE MORNINGS - 06H00-08H00 AFTERNOONS - 12H00-16H00 OP.8374633. (2) JEAN NIGEL PAUL NP ID NO 6708135441089. (3) DISTRICT: WYNBERG. POSTAL ADDRESS: 42 BAMBOK BERG ROAD, HEILDEVELD, CAPE TOWN, 7764. (4) NEW APPLICATION. (5) 1 X 15 PASSENGERS. (6) THE CONVEYANCE OF OTHER. (7) AUTHORITY: CHARTER SERVICE FROM PICK UP POINTS WITHIN A RADIUS OF 50 KILOMETRES FROM PLACE OF BUSINES SITUATED AT 42 BAMBOEBERG ROAD, HEIDEVELD TO POINTS WITHIN THE REPUBLIC OF SOUTH AFRICA AND RETURN. SCHOLAR SERVICE THE CONVEYANCE OF LEARNERS FROM THEIR PLACE OF RESIDENCES IN HEIDEVELD, BONTEHEUWEL, BELHAR, MANENBERG, WOODSTOCK AND ATHLONE TO THEIR SCHOOL NAMELY RONDEBOSCH EAST PRIMARY SCHOOL AND RETURN. TIMETABI E MORNING: 06H00 - 08H00 AFTERNOON: 12H00 - 16H00 OP.8374655. (2) FOKAZI BONGANI MULTITUDE BM ID NO 7904015929082. (3) DISTRICT: KUILSRIVIER. POSTAL ADDRESS: 45 SEKEL BOS STREET, DELFT SOUTH, DELFT, 7100 C/O KHAYA KENQA CATA LANGA MOMBRAY, 34 JUNGLE WALK, LANGA, 7455. (4) NEW APPLICATION. (5) 1 X 16 PASSENGERS. (6) THE CONVEYANCE OF OTHER. (7) AUTHORITY: CHARTER SERVICE FROM PICK UP POINTS WITHIN A RADIUS OF 50 KILOMETRES FROM PLACE OF BUSINESS SITUATED AT 45 SEKELBOS STREET, DELFT TO POINTS WITHIN THE REPUBLIC OF SOUTH AFRICA AND RETURN. OP.8374656. (2) VUYOKAZI SIKHOTHA V ID NO 7201012209083. (3) DISTRICT: WYNBERG. POSTAL ADDRESS: ZONE 24, ROOM 20, LANGA, 7459 C/O KHAYA KENQA CATA LANGA MOMBRAY, 34 JUNGLE WALK, LANGA, 7455. (4) NEW APPLICATION. (5) 1 X 14 PASSENGERS. (6) THE CONVEYANCE OF OTHER. (7) AUTHORITY: CHARTER SERVICE FROM PICK UP POINTS WITHIN A RADIUS OF 20 KILOMETRES FROM PLACE OF BUSINESS SITUATED AT 20 ZONE 24, LANGA TO POINTS WITHIN THE REPUBLIC OF SOUTH AFRICA AND RETURN. STAFF SERVICE THE CONVEYANCE OF STAFF FROM THEIR PLACE OF RESIDENCES IN LANGA, GUGULETHU, DELFT, NYANGA AND KHAYELITSHA TO THEIR PLACE OF EMPLOYMENT POLLSMOOR PRISON IN TOKAI AND RTURN. TIMETABLE MORNING: 04H30 - 06H30 AFTERNOON: 15H30 - 18H30 OP.8374657. (2) VUYOKAZI SIKHOTHA V ID NO 7201012209083. (3) DISTRICT: WYNBERG. POSTAL ADDRESS: ZONE 24, ROOM 20, LANGA, 7459 C/O KHAYA KENQA CATA LANGA MOMBRAY, 34 JUNGLE WALK, LANGA, 7455. (4) NEW APPLICATION. (5) 1 X 23 PASSENGERS. (6) THE CONVEYANCE OF OTHER. (7) AUTHORITY: CHARTER SERVICE FROM PICK UP POINTS WITHIN A RADIUS OF 50 KILOMETRES FROM PLACE OF BUSINESS SITUATED AT 20 ZONE ROOM 24, LANGA TO POINTS WITHIN THE REPUBLIC OF SOUTH AFRICA AND RETURN. STAFF SERVICE

THE CONVEYANCE OF STAFF FROM THEIR PLACE OF RESIDENCES IN LANGA, NYANGA, KHAYELITSHA AND GUGULETHU TO THEIR PLACE OF EMPLOYMENT POLLSMOOR CORRECTIONAL SERVICES AND RETURN. TIMETABLE MORNING: 04H30 - 06H30 AFTERNOON: 15H30 - 17H30 OP.8374684. (2) SWARTZ JACOBUS J ID NO 5106105094080. (3) DISTRICT: CAPE TOWN, POSTAL ADDRESS: POSBUS 2197, DENNESIG, STELLENBOSCH, 7601. (4) CHANGE OF PARTICULARS, PERMIT NO. 1878994/0 FROM SWARTZ JACOBUS J (60 X PASSENGERS, DISTRICT: CAPE TOWN). (5) 1 X 60 PASSENGERS. (6) THE CONVEYANCE OF OTHER. (7) AUTHORITY: Permit No. 1878994/0 SCHOLAR SERVICE CONTRACT NO B/WCED 1717/10 - ROUTE NO 234: TRANSPORTATION OF 539 LEARNERS OVER A RETURN DISTANCE OF 56.80 KM FROM LIBERTAS. BRANDWACHT. SONDRAAI. STELLENKLOOF, BONTERIVIER, ADACIA, GROENRIVIER/BLYHOEK, ROSENVIEW, EIKENDAL.AVONTUUR. SOMERBOSCH AND BONTEVLEI TO GEDENK PRIMARY SCHOOL AND STELLENZICHT SECONDARY SCHOOL AND RETURN. ADDITIONAL AUTHORITY CHARTER SERVICE FROM PICKUP POINTS WITHIN THE RADIUS OF 50 KILOMETRES FROM PLACE OF BUSINESS SITUATED AT STELLENBOSCH TO POINTS WITHIN THE REPUBLIC OF SOUTH AFRICA AND RETURN. OP.8374685. (2) SWARTZ JACOBUS J ID NO 5106105094080. (3) DISTRICT: CAPE TOWN. POSTAL ADDRESS: POSBUS 2197, DENNESIG, STELLENBOSCH, 7601. (4) ADDITIONAL AUTHORITY, PERMIT NO. 1878993/0 FROM SWARTZ JACOBUS J (60 X PASSENGERS, DISTRICT: CAPE TOWN). (5) 1 X 60 PASSENGERS. (6) THE CONVEYANCE OF OTHER. (7) AUTHORITY: Permit No. 1878993/0 ADDITIONAL AUTHORITY CHARTER SERVICE FROM PICKUP POINTS WITHIN THE RADIUS OF 50 KILOMETRES FROM PLACE OF BUSINESS SITUATED AT STELLENBOSCH TO POINTS WITHIN THE REPUBLIC OF SOUTH AFRICA AND RETURN. OP.8374686. (2) SWARTZ JACOBUS J ID NO 5106105094080. (3) DISTRICT: CAPE TOWN. POSTAL ADDRESS: POSBUS 2197, DENNESIG, STELLENBOSCH, 7601. (4) ADDITIONAL AUTHORITY, PERMIT NO. 1879696/0 FROM SWARTZ JACOBUS J (60 X PASSENGERS, DISTRICT: CAPE TOWN). (5) 1 X 60 PASSENGERS. (6) THE CONVEYANCE OF OTHER. (7) AUTHORITY: Permit No. 1879696/0 ADDITIONAL AUTHORITY CHARTER SERVICE FROM PICKUP POINTS WITHIN THE RADIUS OF 50 KILOMETRES FROM PLACE OF BUSINESS SITUATED AT STELLENBOSCH TO POINTS WITHIN THE REPUBLIC OF SOUTH AFRICA AND RETURN. OP.8374687. (2) SWARTZ JACOBUS J ID NO 5106105094080. (3) DISTRICT: CAPE TOWN. POSTAL ADDRESS: POSBUS 2197, DENNESIG, STELLENBOSCH, 7601. (4) ADDITIONAL AUTHORITY, PERMIT NO. 1879215/0 FROM SWARTZ JACOBUS J (31 X PASSENGERS, DISTRICT: CAPE TOWN). (5) 1 X 31 PASSENGERS. (6) THE CONVEYANCE OF OTHER. (7) AUTHORITY: Permit No. 1879215/0 ADDITIONAL AUTHORITY CHARTER SERVICE FROM PICKUP POINTS WITHIN THE RADIUS OF 50 KILOMETRES FROM PLACE OF BUSINESS SITUATED AT STELLENBOSCH TO POINTS WITHIN THE REPUBLIC OF SOUTH AFRICA AND RETURN.

OP.8374688. (2) SWARTZ JACOBUS J ID NO 5106105094080. (3) DISTRICT: CAPE TOWN. POSTAL ADDRESS: POSBUS 2197, DENNESIG, STELLENBOSCH, 7601. (4) ADDITIONAL AUTHORITY, PERMIT NO. 1793106/1 FROM SWARTZ JACOBUS J (65 X PASSENGERS, DISTRICT: CAPE TOWN). (5) 1 X 65 PASSENGERS. (6) THE CONVEYANCE OF OTHER. (7) AUTHORITY: Permit No. 1793106/1

ADDITIONAL AUTHORITY

CHARTER SERVICE

FROM PICKUP POINTS WITHIN THE RADIUS OF 50 KILOMETRES FROM PLACE OF BUSINESS SITUATED AT STELLENBOSCH TO POINTS WITHIN THE REPUBLIC OF SOUTH AFRICA AND RETURN.

OP.8374690. (2) SWARTZ JACOBUS J ID NO 5106105094080. (3) DISTRICT: CAPE TOWN. POSTAL ADDRESS: POSBUS 2197, DENNESIG, STELLENBOSCH, 7601. (4) ADDITIONAL AUTHORITY, PERMIT NO. 1866980/0 FROM SWARTZ JACOBUS J (76 X PASSENGERS, DISTRICT: CAPE TOWN). (5) 1 X 76 PASSENGERS. (6) THE CONVEYANCE OF OTHER. (7) AUTHORITY:

Permit No. 1866980/0 ADDITIONAL AUTHORITY

CHARTER SERVICE

FROM PICKUP POINTS WITHIN THE RADIUS OF 50 KILOMETRES FROM PLACE OF BUSINESS SITUATED AT STELLENBOSCH TO POINTS WITHIN THE REPUBLIC OF SOUTH AFRICA AND RETURN.

OP.8374697. (2) EKSTEEN TRUTER T ID NO 6201205098088. (3) DISTRICT: MALMESBURY. POSTAL ADDRESS: P O BOX 1602, DASSENBERG, ATLANTIS, 7350. (4) ADDITIONAL AUTHORITY, PERMIT NO. 1875943/0 FROM EKSTEEN TRUTER T (22 X PASSENGERS, DISTRICT: MALMESBURY). (5) 1 X 22 PASSENGERS. (6) THE CONVEYANCE OF OTHER. (7) AUTHORITY:

Permit No. 1875943/0 ADDITIONAL AUTHORITY

SCHOLARS SERVICE

THE CONVEYANCE OF LEARNERS FROM THEIR PLACE OF RESIDENCES IN ATLANTIS, DARLING AND MAMRE TO THEIR SCHOOL NAMELY MALMESBURY WEST COAST COLLEGE AND RETURN. TIMETABLE

MORNING: 06H15 - 08H00 AFTERNOON: 15H15 - 18H00

OP.8374700. (2) SAM MZUKISI RICHARD MR ID NO 6902036090083. (3) DISTRICT: BELLVILLE. POSTAL ADDRESS: 13269 PEDRO STREET, WALLACEDENE, KRAAIFONTEIN, 7570. (4) ADDITIONAL AUTHORITY, PERMIT NO. 1836958/2 FROM SAM MZUKISI RICHARD MR (15 X PASSENGERS, DISTRICT: BELLVILLE). (5) 1 X 15 PASSENGERS. (6) THE CONVEYANCE OF TAXI PASSENGERS. (7) AUTHORITY:

Permit No. 1836958/2 ADDITIONAL AUTHORITY

K92 BELLVILLE - STELLENBOSCH

FROM BELLVILLE INTERCHANGE LEFT INTO MODDERDAM ROAD, RIGHT INTO VOORTREKKER ROAD, THAT BECOMES STRAND STREET, LEFT INTO LABELLA ROAD, RIGHT INTO BOTTELARY ROAD, RIGHT INTO R304, JOINS BIRD ROAD, TO TAXI RANK AND RETURN ALONG THE SAME ROUTE. T5 BELLVILLE - UMTATA

FROM BELLVILLE STATION TRANSPORT INTERCHANGE OFF BELLRAIL ROAD, LEFT INTO BELLRAIL ROAD, RIGHT INTO CHARL MALAN STREET, LEFT INTO VOORTREKKER ROAD, RIGHT INTO DURBAN ROAD, (NO PICK UP AND DROP OFFS) RIGHT ONTO N1 OFF-RAMP ONTO THE N1, VIA PAARL, WORCESTER, LAINGSBURG, BEAUFORT WEST, ABERDEEN, GRAAFF REINET, MIDDELBURG, STEYNSBURG, CRADOCK, SADA, QUEENSTOWN, LADY FRERE, COFIMVABA, TSOMO, ENGCOBO, DORDRECHT, INDWE, UGIE, MACLEAR, TSOLO, QUMBU, MOUNT FRERE, MOUNT FLETCHER, MATATIELE, KOKSTAD, PEARSTON, ADELAIDE, FORT BEAUFORT, ALICE, PEDDIE, KING WILLIAMSTOWN, EAST LONDON, BUTTERWORTH, CENTANE, IDUTYWA, WILLOWVALE TO UMTATA AND RETURN ALONG THE SAME ROUTE. T14 BELLVILLE - UMTATA

FROM BELLVILLE STATION TRANSPORT INTERCHANG OFF BELLRAIL ROAD, LEFT INTO BELLRAIL ROAD, RIGHT INTO CHARL MALAN STREET, LEFT INTO VOORTREKKER ROAD, RIGHT INTO DURBAN ROAD, (NO PICK UP AND DROP OFFS) RIGHT ONTO N1 OFF-RAMP ONTO THE N1, VIA PAARL, WORCESTER, LAINGSBURG, BEAUFORT WEST, ABERDEEN, GRAAFF REINET, CRADOCK, TARKASTAD, QUEENSTOWN, COFIMVABA, TSOMO, NGQAMAKWE, CENTANE, WILLOWVALE, IDUTYWA, ELLIOTDALE, MQANDULI TO UMTATA AND RETURN ALONG THE SAME ROUTE. T8 BELLVILLE - LADY FRERE

FROM BELLVILLE SATION TRANSPORT INTERCHANGE OFF BELLRAIL ROAD, LEFT INTO BELLRAIL ROAD, RIGHT INTO CHARL MALAN STREET, LEFT INTO VOORTREKKER ROAD, RIGHT INTO DURBAN ROAD, (NO PICK UP AND DROP OFFS) RIGHT ONTO N1 OFF-RAMP ONTO THE N1, VIA PAARL, WORCESTER, LAINGSBURG, BEAUFORT WEST, ABERDEEN, GRAAFF REINET, CRADOCK, TARKASTAD, QUEENSTOWN TO LADY FRERE AND RETURN ALONG THE SAME ROUTE. T10 BELLVILLE - IDUTYWA

FROM BELLVILLE STATION TRANSPORT INTERCHANGE OFF BELLRAIL ROAD, LEFT INTO BELLRAIL ROAD, RIGHT INTO CHARL MALAN STREET, LEFT INTO VOORTREKKER ROAD, RIGHT INTO DURBAN ROAD, (NO PICK UP AND DROP OFFS) RIGHT ONTO N1 OFF-RAMP ONTO THE N1, VIA PAARL, WORCESTER, LAINGSBURG, BEAUFORT WEST, ABERDEEN, GRAAFF REINET, CRADOCK, TARKASTAD, QUEENSTOWN, COFIMVABA, TSOMO, NGQAMAKWE, BUTTERWORTH TO IDUTYWA AND RETURN ALONG THE SAME ROUTE. T12 BELLVILLE - CALA

FROM BELLVILLE STATION TRANSPORT INTERCHANGE OFF BELLRAIL ROAD, LEFT INTO BELLRAIL ROAD, RIGHT INTO CHARL MALAN STREET, LEFT INTO VOORTREKKER ROAD, RIGHT INTO DURBAN ROAD, (NO PICK UP AND DROP OFFS) RIGHT ONTO N1 OFF-RAMP ONTO THE N1, VIA PAARL, WORCESTER, LAINGSBURG, BEAUFORT WEST, ABERDEEN, GRAAFF REINET, CRADOCK, TARKASTAD, QUEENSTOWN, LADY FRERE TO CALA AND RETURN ALONG THE SAME ROUTE. G30 BELLVILLE - UMTATA

FROM TAXI RANK AT BELLVILLE IN CHARL MALAN STREET RIGHT INTO VOORTREKKER STREET LEFT ONTO R300 RIGHT ONTO N1 ALONG N1 PROCEED UNTIL BEAUFORT WEST RIGHT ONTO R61 ALONG R61 AND PROCEED UNTIL ABERDEEN LEFT ONTO R57 AND PROCEED UNTIL GRAAF-REINET RIGHT ONTO R62 ALONG R61 UNTIL TAXI RANK AT UMTATA AND RETURN ALONG THE SAME ROUTE. T7 BELLVILE - STERKSPRUIT

FROM BELLVILLE STATION TRANSPORT INTERCHANGE OFF BELLRAIL ROAD, LEFT INTO BELLRAIL ROAD, RIGHT INTO CHARL MALAN STREET, LEFT INTO VOORTREKKER ROAD, RIGHT INTO DURBAN ROAD (NO PICK UP AND DROP OFFS) RIGHT ONTO N1 OFF-RAMP ONTO THE N1, VIA PAARL, WORCESTER, LAINGSBURG, BEAUFORT WEST, THREE SISTERS, RICHMOND, HANOVER, VENTERSTAD, BURGERSDORP, ALIWAL NORTH TO STERKSPRUIT AND RETURN ALONG THE SAME ROUTE. T6 BELLVILLE - KING WILLIAMS TOWN

FROM BELLVILLE STATION TRANSPORT INTERCHANGE OFF BELLRAIL ROAD, LEFT INTO BELLRAIL ROAD, RIGHT INTO CHARL MALAN STREET, LEFT INTO VOORTREKKER ROAD, RIGHT INTO DURBAN ROAD, (NO PICK UP AND DROP OFFS) RIGHT ONTO N1 OFF-RAMP ONTO THE N1, VIA PAARL, WORCESTER, LAINGSBURG, BEAUFORT WEST, ABERDEEN, GRAAFF REINET, CRADOCK, TARKASTAD, QUEENSTOWN, CATHACART, STUTTERHEIM TO KING WILLIAMS TOWN AND RETURN ALONG THE SAME ROUTE. T16 BELLVILLE - PORT ELIZABETH

FROM BELLVILLE STATION TRANSPORT INTERCHANGE OFF BELLRAIL ROAD, LEFT INTO BELLRAIL ROAD, RIGHT INTO CHARL MALAN STREET, LEFT INTO VOORTREKKER ROAD, RIGHT INTO DURBAN ROAD, (NO PICK UP AND DROP OFFS) RIGHT ONTO N1 OFF-RAMP ONTO THE N1, VIA PAARL, WORCESTER, ASHTON, SWELLENDAM, HEIDELBERG, GEORGE, KNYSNA, PLETTENBERG BAY TO PORT ELIZABETH AND RETURN ALONG THE SAME ROUTE. K90 BELLVILLE - KING WILLIAM'S TOWN

BELLVILLE - CHARL MALAN (RT) VOORTREKKER ROAD (LT) R300 - (RT) N1 PROCEED

OVER N1 PAST PAARL, WORCESTER, DE DOORNS, TOUWSRIVER, LAINGSBURG, BEAUFORT WEST, (RT) INTO R61 PAST ABERDEEN, GRAAFF REINET, PROCEED PAST BEDFORD, ADELAIDE, FORT BEAUFORT, PROCEED OVER R63 TURN - (LT) HIGH STREET TO ALICE TAXI RANK. (LT) R63 TO KEISKAMMAHOEK TAXI RANK OPPOSITE POST OFFICE, PROCEED WITH R352 TO TANDALA - (LT) N2. PROCEED ALONG N2 (RT) TO WELLINGTON STREET TO KING WILLIAM'S TOWN TAXI RANK AND RETURN ALONG THE SAME ROUTE. U64 BELLVILLE - DURBAN

FROM BELLVILLE STATION TRANSPORT, LEFT INTO BELLRAIL ROAD, RIGHT CHARL MALAN, LEFT INTO VOORTREKKER ROAD, RIGHT INTO DURBAN ROAD, RIGHT ONTO N1 OFF - RAMP ONTO N1 PROCEED STRAIGHT ALONG THE N1 TO PAARL, WORCESTER, LAINGSBURG, BEAUFORT WEST, RICHMOND, HANOVER, MIDDELBURG, STEYNSBURG, MOLTENO, DODRECHT, INDWE, ELLIOT, UGIE, MACLEAR, MOUNT FLETCHER, MATATIELE, KOKSTAD TO DURBAN AND RETURN ALONG THE SAME ROUTE. U63 BELLVILLE - POLOKWANE

FROM BELLVILLE STATION TRANSPORT, LEFT INTO BELLRAIL ROAD, RIGHT CHARL MALAN, LEFT INTO VOORTREKKER ROAD, RIGHT INTO DURBAN ROAD, RIGHT ONTO N1 OFF - RAMP ONTO N1 PROCEED STRAIGHT ALONG THE N1 TO PAARL, WORCESTER, LAINGSBURG, BEAUFORT WEST, THREE SISTERS, RICHMOND, HANOVER, COLESBURG, BLOEMFONTEIN, KROONSTAD, JOHANNESBURG, PRETORIA TO POLOKWANE AND RETURN ALONG THE SAME ROUTE. V89 BELLVILLE - VREDENDAL

V09 DELLVILLE - VREDE

FROM BELLVILLE STATION TRANSPORT INTERCHANGE OFF BELLRAIL ROAD, LEFT INTO BELLRAIL ROAD, RIGHT INTO CHARL MALAN STREET, LEFT INTO VOORTREKKER ROAD, RIGHT INTO DURBAN ROAD, (NO PICK UP & DROP OFFS) LEFT ONTO N1 OFF- RAMP ONTO THE N1, PROCEED ALONG THE N1 RIGHT ONTO N7 OFF-RAMP ONTO N7 PROCEED STRAIGHT ALONG THE N7 TOWARDS MALMESBURY, MOORREESBURG, PIKETBERG, CITRUSDAL, CLANWILLIAMS TOWN, KLAWER TO VREDENDAL AND RETURN ALONG THE SAME ROUTE.

U58 BELLVILLE - VILLIERSDORP

FROM BELLVILLE STATION TRANSPORT, RIGHT INTO BELLRAIL ROAD, LEFT INTO ROBERT SOBUKWE ROAD, RIGHT INTO VOORTREKKER ROAD WHICH BECOMES STRAND ROAD, WHICH BECOMES VAN RIEBEECK ROAD (R102) LEFT ONTO THE N2 PROCEED STRAIGHT ALONG THE N2 TO GRABOUW TO VILLIERSDORP AND RETURN ALONG THE SAME ROUTE. T11 BELLVILLE - MATATIELE

FROM BELLVILLE STATION TRANSPORT INTERCHANGE OFF BELLRAIL ROAD, LEFT INTO BELLRAIL ROAD, RIGHT INTO CHARL MALAN STREET, LEFT INTO VOORTREKKER ROAD, RIGHT INTO DURBAN ROAD, (NO PICK UP AND DROP OFFS) RIGHT ONTO N1 OFF-RAMP ONTO N1, VIA PAARL, WORCESTER, LAINGSBURG, BEAUFORT WEST, THREE SISTERS, RICHMOND, HANOVER, MIDDELBURG, STEYNSBURG, MOLTENO, DORDRECHT, ELLIOT, UGIE, MACLEAR, MOUNT FLETCHER TO MATATIELE AND RETURN ALONG THE SAME ROUTE. T3 BELLVILLE - MATATIELE

FROM BELLVILLE STATION TRANSPORT INTERCHANGE OFF BELLRAIL ROAD, LEFT INTO BELLRAIL ROAD, RIGHT INTO CHARL MALAN STREET, LEFT INTO VOORTREKKER ROAD, RIGHT INTO DURBAN ROAD, (NO PICK UP AND DROP OFFS) RIGHT ONTO N1 OFF-RAMP ONTO THE N1 VIA PAARL, WORCESTER, LAINGSBURG, BEAUFORT WEST, ABERDEEN, GRAAFF REINET, MIDDELBURG, STEYNSBURG, MOLTENO,DORDRECHT, INDWE, ELLIOT, UGIE, MACLEAR, MOUNT FLETCHER TO MATATIELE AND RETURN ALONG THE SAME ROUTE. T4 BELLVILLE - MATATIELE

FROM BELLVILLE STATION TRANSPORT INTERCHANGE OFF BELLRAIL ROAD, LEFT INTO BELLRAIL ROAD, RIGHT INTO CHARL MALAN STREET, LEFT INTO VOORTREKKER ROAD, RIGHT INTO DURBAN ROAD, (NO PICK UP AND DROP OFFS) RIGHT ONTO N1 OFF-RAMP ONTO THE N1, VIA PAARL, WORCESTER, LAINGSBURG, BEAUFORT WEST, ABERDEEN, GRAAFF REINET, CRADOCK, TARKASTAD, QUEENSTOWN, LADY FRERE, CALA, ELLIOT, UGIE, MACLEAR, MOUNT FLETCHER TO MATATIELE AND RETURN ALONG THE SAME ROUTE. T13 BELLVILLE - WILLOWVALE

FROM BELLVILLE STATIONTRANSPORT INTERCHANGE OFF BELLRAIL ROAD, LEFT INTO BELLRAIL ROAD, RIGHT INTO CHARL MALAN STREET, LEFT INTO VOORTREKKER ROAD, RIGHT INTO DURBAN ROAD, (NO PICK UP AND DROP OFFS) RIGHT ONTO N1 OFF-RAMP ONTO THE N1, VIA PAARL, WORCESTER, LAINGSBURG, BEAUFORT WEST, ABERDEEN, GRAAFF REINET, CRADOCK, TARKASTAD, QUEENSTOWN, COFIMVABA, TSOMO, NGQAMKWE, CENTANE TO WILLOWVALE AND RETURN ALONG THE SAME ROUTE. N73 BELLVILLE - DU NOON

FROM BELLVILLE TAXI RANK INTO CHARL MALAN LEFT INTO VOORTREKKER RIGHT INTO DURBAN ROAD INTO FRANS CONRADIE INTO MCINTYRE, INTO PLATTEKLOOF ROAD INTO POTSDAM INTO DU NOON TAXI RANK AND RETURN ALONG THE SAME ROUTE. F43 BELLVILLE - ATLANTIS

FROM TAXI RANK AT BELLVILLE RAILWAY STATION BELLVILLE, INTO SOUTH ROAD, RIGHT INTO DURBAN ROAD, ALONG DURBAN ROAD WHICH BECOMES WILLIE VAN SCHOOR ROAD, ALONG WILLIE VAN SCHOOR ROAD WHICH BECOMES DURBANVILLE ROAD, ALONG DURBANVILLE ROAD, AT CIRCLE IN DURBANVILLE INTO KOEBERG ROAD, INTO ADDERLEY STREET, INTO R304, ALONG R304 TO ATLANTIS, LEFT INTO REYGERSDAL ROAD, RIGHT INTO WESFLEUR CIRCLE, LEFT INTO TAXI RANK AT WESFLEUR ATLANTIS AND RETURN ALONG THE SAME ROUTE. Q74 BELLVILLE - CERES

FROM BELLVILLE TAXI RANK CHARL MALAN ROAD, VOORTREKKER ROAD, R300, N1, KLAPMUTS ROAD TO WELLINGTON ROAD, R303 PAST HERMON, TULBAGH, WOLSELY TO CERES AND RETURN ALONG THE SAME ROUTE. DROP OFF ONLY. K91 BELLVILLE - GEORGE

FROM BELLVILLE INTERCHANGE, RIGHT INTO VOORTREKKER ROAD, R300, N2, SOMERSET WEST, GRABOUW, CALEDON, HEIDELBERG, MOSSEL BAY TO GEORGE TAXI RANK AND RETURN ALONG THE SAME ROUTE. H56 BELLVILLE - HERMANUS

FROM TAXI RANK AT BELLVILLE CHARL MALAN STREET RIGHT INTO VOORTREKKER STREET RIGHT INTO R300 LEFT INTO N2 ALONG N2 TO SOMERSET WEST, GRABOUW, BOTRIVER LEFT INTO HAWSTON, ZWELIHLENA HERMANUS TAXI RANK AND RETURN ALONG THE SAME ROUTE. R94 BELLVILLE - ROBERTSON

FROM BELLVILLE STATION TRANSPORT INTERCHANGE OFF BELLRAIL ROAD, LEFT INTO BELLRAIL ROAD, RIGHT INTO CHARL MALAN STREET, LEFT INTO VOORTREKKER ROAD, RIGHT INTO DURBAN ROAD (NO PICK UP & DROP OFFS) RIGHT ONTO N1 OFF-RAMP ONTO THE N1 VIA HOOG STREET, LEFT INTO HOOG STREET VIA WORCESTER VIA R60 RIGHT INTO ROBERTSON TAXI RANK AND RETURN ALONG THE SAME ROUTE. N88 BELLVILLE - WORCESTER

FROM BELLVILLE INTERCHANGE, VOORTREKKER, RIGHT DURBAN ROAD VIA N1, PAARL, WORCESTER, ROBERTSON, MONTAGUE TO ASHTON TAXI RANK AND RETURN ALONG THE SAME ROUTE.

H57 BELLVILLE - WORCESTER

FROM TAXI RANK AT BELLVILLE LEFT INTO CHARL MALAN STREET RIGHT INTO VOORTREKKER STREET LEFT INTO R300 KUILSRIVER NATIONAL ROAD RIGHT N1 PASS PAARL TILL FIRST ROBOT TILL WORCESTER TURN RIGHT INTO BRANDWEG ROAD ALONG RABIE AVENUE LEFT INTO TULBACH STREET TILL TAXI RANK AT THE CORNER OF BARING AND TULBACH STREET AT WORCESTER AND RETURN ALONG THE SAME ROUTE. U61 BELLVILLE - BONNIEVALE

FROM BELLVILLE STATION TRANSPORT, LEFT INTO BELLRAIL ROAD, RIGHT CHARL MALAN, LEFT INTO VOORTREKKER ROAD, RIGHT INTO DURBAN ROAD, RIGHT ONTO N1 OFF - RAMP ONTO N1 PROCEED STRAIGHT ALONG THE N1 TO PAARL, WORCESTER, ROBERTSON PAST ASHTON TURN RIGHT TO BONNIEVALE AND RETURN ALONG THE SAME ROUTE.

OP.8374712. (2) TAXI TIME T/A SHUTTLE UP ID NO 200916644823. (3) DISTRICT: KUILSRIVIER. POSTAL ADDRESS: PO BOX 12899, DIE BOORD, STELLENBOSCH, 7613. (4) NEW APPLICATION. (5) 1 X 23 PASSENGERS. (6) THE CONVEYANCE OF OTHER. (7) AUTHORITY: CHARTER SERVICE

FROM PICKUP POINTS WITHIN THE RADIUS OF 35 KILOMETRES FROM PLACE OF BUSINESS SITUATED AT UNIT 3 BUKETRAUBE CRESCENT, BLACKHEATH TO POINTS WITHIN THE REPUBLIC OF SOUTH AFRICA AND RETURN. OP.8374740. (2) TAXI TIME T/A SHUTTLE UP ID NO 200916644823. (3) DISTRICT: KUILSRIVIER. POSTAL ADDRESS: PO BOX 12899, DIE BOORD, STELLENBOSCH, 7613. (4) NEW APPLICATION. (5) 1 X 8 PASSENGERS. (6) THE CONVEYANCE OF OTHER. (7) AUTHORITY: CHARTER SERVICE

FROM PICKUP POINTS WITHIN THE RADIUS OF 35 KILOMETRES FROM PLACE OF BUSINESS SITUATED AT UNIT 3 BUKETRAUBE CRESCENT, BLACKHEATH TO POINTS WITHIN THE REPUBLIC OF SOUTH AFRICA AND RETURN.

OP.8374741. (2) ROSSEAU DERICK ANDREW DA ID NO 7304185059085. (3) DISTRICT: HEIDELBERG (CAPE). POSTAL ADDRESS: POSBUS 47, WITSAND, 6666. (4) NEW APPLICATION. (5) 1 X 20 PASSENGERS. (6) THE CONVEYANCE OF OTHER. (7) AUTHORITY: CHARTER SERVICE

FROM PICKUP POINTS WITHIN THE RADIUS OF 50 KILOMETRES FROM PLACE OF BUSINESS SITUATED AT WITSAND AND SLANGRIVIER TO POINTS WITHIN THE REPUBLIC OF SOUTH AFRICA AND RETURN.

OP.8374748. (2) MAHOBE MONWABISI M ID NO 6606135899084. (3) DISTRICT: KUILSRIVIER. POSTAL ADDRESS: B81 B NTLANGANISO STREET, SITE C, KHAYELITSHA, 7784. (4) NEW APPLICATION. (5) 1 X 16 PASSENGERS. (6) THE CONVEYANCE OF TAXI PASSENGERS. (7) AUTHORITY: MINIBUS TAXI-TYPE SERVICE

K65 HAPPYVALLEY BLACKHEATH - BELLVILLE

FROM TAXI RANK IN ALLEN BOESAK ROAD HAPPY VALLEY BLACKHEATH, TURN LEFT INTO WIMBELDON ROAD, TURN LEFT INTO RANGE ROAD, TURN LEFT INTO STELLENBOSCH ARTERIAL, TURN RIGHT INTO R300, TURN LEFT INTO STRAND ROAD WHICH BECOMES VOORTREKKER ROAD, TURN LEFT INTO BELLRAIL ROAD IN STIKLAND, ALONG BELLRAIL ROAD OVER MODDERDAM ROAD INTO BELLVILLE TAXI RANK AND RETURN ALONG THE SAME ROUTE.

D45 HAPPY VALLEY BLACKHEATH - KUILSRIVER

FROM TAXI RANK IN HAPPY VALLEY BLACKHEATH, LEFT INTO WIMBLEDON ROAD, RIGHT INTO SCHOOL STREET, LEFT INTO RANGE ROAD, RIGHT INTO STELLENBOSCH ARTERIAL, LEFT INTO VAN RIEBEECK ROAD, LEFT INTO CARINUS STREET TO TAXI RANK IN KUILSRIVER AND RETURN ALONG THE SAME ROUTE.

OP.8374751. (2) MASETI MTHUNZI M ID NO 6910065854089. (3) DISTRICT: KUILSRIVIER. POSTAL ADDRESS: 10200 URHANISI STREET, BARDALE, MFULENI, 7100. (4) NEW APPLICATION. (5) 1 X 16 PASSENGERS. (6) THE CONVEYANCE OF TAXI PASSENGERS. (7) AUTHORITY: MINIBUS TAXI-TYPE SERVICE

K65 HAPPYVALLEY BLACKHEATH - BELLVILLE

FROM TAXI RANK IN ALLEN BOESAK ROAD HAPPY VALLEY BLACKHEATH, TURN LEFT INTO WIMBELDON ROAD, TURN LEFT INTO RANGE ROAD, TURN LEFT INTO STELLENBOSCH ARTERIAL, TURN RIGHT INTO R300, TURN LEFT INTO STRAND ROAD WHICH BECOMES VOORTREKKER ROAD, TURN LEFT INTO BELLRAIL ROAD IN STIKLAND, ALONG BELLRAIL ROAD OVER MODDERDAM ROAD INTO BELLVILLE TAXI RANK AND RETURN ALONG THE SAME ROUTE.

D45 HAPPY VALLEY BLACKHEATH - KUILSRIVER

FROM TAXI RANK IN HAPPY VALLEY BLACKHEATH, LEFT INTO WIMBLEDON ROAD, RIGHT INTO SCHOOL STREET, LEFT INTO RANGE ROAD, RIGHT INTO STELLENBOSCH ARTERIAL, LEFT INTO VAN RIEBEECK ROAD, LEFT INTO CARINUS STREET TO TAXI RANK IN KUILSRIVER AND RETURN ALONG THE SAME ROUTE.

OP.8374753. (2) GXEKESIYA SIPHAMANDLA S ID NO 8508045284084. (3) DISTRICT: KUILSRIVIER. POSTAL ADDRESS: 88 MFELANE STREET, EXTENSION 4, MFULENI, 7100. (4) NEW APPLICATION. (5) 1 X 16 PASSENGERS. (6) THE CONVEYANCE OF TAXI PASSENGERS. (7) AUTHORITY: MINIBUS TAXI-TYPE SERVICE

K65 HAPPYVALLEY BLACKHEATH - BELLVILLE

FROM TAXI RANK IN ALLEN BOESAK ROAD HAPPY VALLEY BLACKHEATH, TURN LEFT INTO

WIMBELDON ROAD, TURN LEFT INTO RANGE ROAD, TURN LEFT INTO STELLENBOSCH ARTERIAL, TURN RIGHT INTO R300, TURN LEFT INTO STRAND ROAD WHICH BECOMES VOORTREKKER ROAD, TURN LEFT INTO BELLRAIL ROAD IN STIKLAND, ALONG BELLRAIL ROAD OVER MODDERDAM ROAD INTO BELLVILLE TAXI RANK AND RETURN ALONG THE SAME ROUTE

D45 HAPPY VALLEY BLACKHEATH - KUILSRIVER

FROM TAXI RANK IN HAPPY VALLEY BLACKHEATH, LEFT INTO WIMBLEDON ROAD, RIGHT INTO SCHOOL STREET, LEFT INTO RANGE ROAD, RIGHT INTO STELLENBOSCH ARTERIAL. LEFT INTO VAN RIEBEECK ROAD, LEFT INTO CARINUS STREET TO TAXI RANK IN KUILSRIVER AND RETURN ALONG THE SAME ROUTE.

OP.8374757. (2) LEWIS WINSTON EARL ID NO 7406105123089. (3) DISTRICT: KUILSRIVIER. POSTAL ADDRESS: P O BOX 681, KUILSRIVER, 7580. (4) ADDITIONAL AUTHORITY, PERMIT NO. 1789628/3 FROM LEWIS WINSTON EARL (13 X PASSENGERS, DISTRICT: KUILSRIVIER). (5) 1 X 13 PASSENGERS. (6) THE CONVEYANCE OF TAXI PASSENGERS. (7) AUTHORITY: Permit No. 1789628/3

THIS OPERATING LICENCE HAS ALREADY BEEN USED FOR SCRAPPING/RECAPITALISATION AND A SECOND APPLICATION FOR SCRAPPING MAY NOT BE MADE WITH THIS OPERATING LICENCE.

ADDITIONAL AUTHORITY

CHARTER SERVICE

FROM PICK UP POINTS WITHIN A RADIUS OF 35 KILOMETRES FROM PLACE OF BUSINESS SITUATED AT 76 SUNBIRD NORTH, KUILS RIVER TO POINTS WITHIN THE REPUBLIC OF SOUTH AFRICA AND RETURN.

OP.8374758. (2) LEWIS WINSTON EARL ID NO 7406105123089. (3) DISTRICT: BELLVILLE. POSTAL ADDRESS: P O BOX 681, KUILSRIVER, 7580. (4) ADDITIONAL AUTHORITY, PERMIT NO. 1534013/6 FROM LEWIS WINSTON EARL (15 X PASSENGERS, DISTRICT: BELLVILLE). (5) 1 X 15 PASSENGERS. (6) THE CONVEYANCE OF TAXI PASSENGERS. (7) AUTHORITY:

Permit No. 1534013/6

THIS OPERATING LICENCE OLB1534013/5 HAS ALREADY BEEN USED FOR SCRAPPING/RECAPITALISATION AND A SECOND APPLICATION FOR SCRAPPING MAY NOT BE MADE WITH THIS OPERATING LICENCE.

ADDITIONAL AUTHORITY

CHARTER SERVICE

FROM PICK UP POINTS WITHIN A RADIUS OF 35 KILOMETRES FROM PLACE OF BUSINESS SITUATED AT 76 SUNBIRD NORTH, KUILS RIVER TO POINTS WITHIN THE REPUBLIC OF SOUTH AFRICA AND RETURN.

OP.8374759. (2) LEWIS WINSTON EARL ID NO 7406105123089. (3) DISTRICT: KUILSRIVIER. POSTAL ADDRESS: P O BOX 681, KUILSRIVER, 7580. (4) ADDITIONAL AUTHORITY, PERMIT NO. 1561201/9 FROM LEWIS WINSTON EARL (14 X PASSENGERS, DISTRICT: KUILSRIVIER). (5) 1 X 14 PASSENGERS. (6) THE CONVEYANCE OF TAXI PASSENGERS. (7) AUTHORITY: Permit No. 1561201/9

ADDITIONAL AUTHORITY

CHARTER SERVICE

FROM PICK UP POINTS WITHIN A RADIUS OF 35 KILOMETRES FROM PLACE OF BUSINESS SITUATED AT 76 SUNBIRD NORTH, WINBIRD PARK, KUILS RIVER TO POINTS WITHIN THE REPUBLIC OF SOUTH AFRICA AND RETURN. MINIBUS SERVICE

E9 KHAYELITSHA - EAST LONDON

FROM TAXI RANK AT THE TREK GARAGE IN KHAYELITSHA, INTO LANSDOWNE ROAD, LEFT INTO MEW WAY, RIGHT ONTO N2, ALONG N2 TO KING WILLIAMS TOWN, ALONG N2 TO THE AMALINDA OFF-RAMP IN EAST LONDON, PROCEED ALONG THE OFF-RAMP TO THE

STOP STREET, TURN RIGHT INTO VOORTREKKER ROAD AND PROCEED ALONG VOORTREKKER ROAD WHICH BECOMES AMALINDA MAIN ROAD TO THE FRERE HOSPITAL, TURN RIGHT INTO LENNOX ROAD AND PROCEED TO THE 4 WAY STOP AT THE ORIENTAL PLAZA, PROCEED ALONG MILNER ROAD TO THE STOP STREET, TURN RIGHT INTO ST. JOHN'S ROAD TO THE ROBOT, THEN TURN LEFT INTO NORTH WEST EXPRESS WAY, PROCEED ALONG NORTH WEST EXPRESS WAY WHICH BECOMES BUFFALO STREET, TURN INTO EAST LONDON TAXI CITY RANK AND RETURN. 064 KHAYELITSHA - EAST LONDON

FROM KHAYELITSHA, LEFT INTO MEW WAY, RIGHT ONTO N2, PAST SOMERSET WEST, GRABOUW, CALEDON, SWELLENDAM, RIVERSDALE, GEORGE, KNYSNA, HUMANSDORP, PORT ELIZABETH, GRAHAMSTOWN, FORT BEAUFORT, ALICE, KING WILLIAMS TOWN, MDANTSANE TO EAST LONDON AND RETURN THE SAME ROUTE. 537 KHAYELITSHA - EAST LONDON

FROM THE TREK GARAGE IN LANSDOWNE ROAD KHAYELITSHA, LEFT INTO MEW WAY, LEFT ONTO N2, LEFT ONTO R300, ONTO N1, ALONG N1 UNTIL BEAUFORT WEST, RIGHT INTO R61, ALONG R61 TOWARDS GRAAFF REINETTE, TURN RIGHT TO PORT ELIZABETH, THROUGH JANSENVILLE, SOMERSET EAST, ADELAIDE, FORT BEAUFORT, MADALA, ALICE, KING WILLIAMS TOWN TO EAST LONDON AND RETURN ALONG THE SAME ROUTE. L80 KHAYELITSHA - WILLOWVALE

FROM TAXI RANK AT THE TREK GARAGE IN LANSDOWNE ROAD KHAYELITSHA, LEFT INTO MEW WAY, LEFT ONTO R300, ONTO N1 ALONG N1 TO BEAUFORT WEST, INTO DONKIN STREET, RIGHT INTO VOORTREKKER STREET, INTO R61, ALONG R61 TO ABERDEEN, LEFT ONTO R57 TO GRAAFF REINET, THEN ALONG THE R61 TO QUEENSTOWN, COFIMVABA, TSOMO, NGQAMAKHWE, BUTTERWORTH, IDUTYWA STRAIGHT TO WILLOWVALE AND RETURN.

E98 KHAYELITSHA - UMTATA

FROM THE TAXI RANK AT THE TREK GARAGE IN LANSDOWNE ROAD KHAYELITSHA, LEFT INTO MEW WAY, LEFT ONTO R300, ONTO N1, ALONG N1 TO BEAUFORT WEST, INTO DONKIN STREET, RIGHT INTO VOORTREKKER STREET, INTO R61, ALONG R61 TO ABERDEEN, LEFT ONTO R57 TO GRAAFF REINET, THEN ALONG THE R61 TO QUEENSTOWN, RIGHT INTO ROBERTSON ROAD, RIGHT INTO CALDERWOOD STREET TO TAXI RANK IN CALDERWOOD STREET QUEENSTOWN, INTO R61 TO TAXI RANK IN UMTATA AND RETURN ALONG THE SAME ROUTE.

O61 KHAYELITSHA - MDANTSANE

FROM KHAYELITSHA LEFT INTO MEW WAY, RIGHT ONTO N2, PAST SOMERSET WEST, GRABOUW, CALEDON, SWELLENDAM, RIVERSDALE, GEORGE, KNYSNA, HUMANSDORP, PORT ELIZABETH, GRAHAMSTOWN TO FISH RIVER NEAR PEDDIE AND RAY TO KING WILLIAMS TOWN MDANTSANE AND RETURN THE SAME ROUTE. C38 KHAYELITSHA - QUEENSTOWN

FROM THE TAXI RANK AT THE TREK GARAGE IN LANSDOWNE ROAD KHAYELITSHA, LEFT INTO MEW WAY, LEFT ONTO R300, ONTO N1, ALONG N1 TO BEAUFORT WEST, INTO DONKIN STREET, RIGHT INTO VOORTREKKER STREET, INTO R61, ALONG R61 TO ABERDEEN, LEFT ONTO R57 TO GRAAFF REINET, THEN ALONG THE R61 TO QUEENSTOWN, RIGHT INTO ROBERTSON ROAD, RIGHT INTO CALDERWOOD STREET TO TAXI RANK IN CALDERWOOD STREET QUEENSTOWN AND RETURN ALONG THE SAME ROUTE. E97 KHAYELITSHA - MDANTSANE

FROM TAXI RANK AT THE TREK GARAGE IN KHAYELITSHA, INTO LANSDOWNE ROAD, LEFT INTO MEW WAY, RIGHT ONTO N2, ALONG N2 TO PORT ELIZABETH, INTO R72, ALONG R72 TO TAXI RANK IN MDANTSANE AND RETURN ALONG THE SAME ROUTE SUBJECT TO THE CONDITION THAT ON THE FORWARD JOURNEY NO PASSENGERS ARE PICKED -UP AFTER LEAVING KHAYELITSHA AND ON THE RETURN JOURNEY NO PASSENGERS ARE DROPPED-OFF BEFORE REACHING KHAYELITSHA. S52 KHAYELITSHA - EAST LONDON

FROM KHAYELITSHA, LEFT INTO LANSDOWNE ROAD, LEFT INTO MEW WAY, LEFT ONTO N2 OFF-RAMP TO THE R300, ONTO THE N1 PROCERED ALONG THE N1 TO BEAYFORT WEST, RIGHT INTO R61 TOWARDS GRAAF REINET, PEARSTON THROUGH JANSENVILLE, SOMERSET EAST, ADELAIDE, ALICE, FORT BEAUFORT, MADALA, KING WILLIAMS TOWN, BISHO, MDANTSANE, EAST LONDON AND RETURN ALONG THE SAME ROUTE. W25 KHAYELITSHA - UMTATA FROM KHAYELITSHA SITE C LONG DISTANCE MINIBUS TAXI RANK, SITUATED OFF SOLOMON TSHUKU AVENUE, LEFT INTO SOLOMON TSHUKU, LEFT INTO JEPHTA K MASEMOLA ROAD, LEFT ONTO MEW WAY, LEFT ONTO N2 OFF-RAMP ONTO THE N2, PROCEED STRAIGHT ALONG THE N2, RIGHT ONTO R300 OFF-RAMP STRAIGHT ONTO THE R300, RIGHT ONTO N1 OFFRAMP, PROCEED STRAIGHT ONTO THE N1 TOWARDS BEAUFORT WEST, ABERDEEN, GRAAFF-REINET, CRADOCK, SADA, QUEENSTOWN, COFIMVABA, TSOMO, BUTTERWORTH, IDUTYWA, CENTANE, WILLOWVALE TO UMTATA AND RETURN ALONG THE SAME ROUTE. S75 KHAYELITSHA - UMTATA

FROM KHAYELITSHA, LEFT INTO LANSDOWNE ROAD, LEFT INTO MEW WAY, LEFT ONTO N2 OFF-RAMP TO THE R300, ONTO N1 TO BEAUFORT WEST INTO DONKIN STREET, RIGHT INTO VOORTREKKER ROAD INTO R61 ALONG R61 TO ABERDEEN, LEFT ONTO R57 TO GRAAF REINET THEN ALONG THE R61 TO QUEENSTOWN, COFIMVABA, ENGCOBO STRAIGHT TO UMTATA AND RETURN.

OP.8374761. (2) CHESLYN MARSELINO JACOBS MJ ID NO 8411165088080. (3) DISTRIK: CLANWILLIAM. POSADRES: 15 MILNER STREET, CLANWILLIAM, CLANWILLIAM, 8135. (4) NUWE AANSOEK. (5) 1 X 60 PASSASIERS. (6) DIE VERVOER VAN ANDER. (7) MAGTIGING: CHARTER SERVICE

FROM PICK UP POINTS WITHIN A RADIUS OF 35KM FROM PLACE OF BUSINESS SITUATED AT 15 MILNER STREET, CLANWILLIAM TO POINTS WITHIN THE REPUBLIC OF SOUTH AFRICA AND RETURN.

OP.8374762. (2) CHESLYN MARSELINO JACOBS MJ ID NO 8411165088080. POSADRES: 15 MILNER STREET, CLANWILLIAM, CLANWILLIAM, 8135 (4) HERNUWING VAN PERMIT, PERMIT NO. 1844317/0 VAN CHESLYN MARSELINO JACOBS MJ (28 X PASSASIERS, DISTRIK: CLANWILLIAM). (7) MAGTIGING SOOS IN LAASGENOEMDE PERMIT(TE).

OP.8374763. (2) BRANDT DONOVAN REGARDO DR ID NO 7608145112085. (3) DISTRICT: CAPE TOWN. POSTAL ADDRESS: 18 VISAGIESTREET, PAROW VALLEY, PAROW, 7500. (4) INCREASE OF TARRIFFS, PERMIT NO. 1871280/0 FROM BRANDT DONOVAN REGARDO DR (4 X PASSENGERS, DISTRICT: CAPE TOWN). (5) 1 X 4 PASSENGERS. (6) THE CONVEYANCE OF OTHER. (7) AUTHORITY: Permit No. 1871280/0

THE PROVISION OF RANK-BASED METERED TAXI SERVICES

FROM CAPE TOWN INTERNATIONAL AIRPORT TO POINTS WITHIN A RADIUS OF 35 KILOMETRE FROM CAPE TOWN INTERNATIONAL AIRPORT AND RETURN. TARIFF INFORMATION:

FLAG FALL : R2.00 RATE PER KILOMETRE : R10.00 WAITING TIME PER HOUR : R48.00 AMENDMENT OF TARIFFS

FLAGFALLR20.00 RATE PER KILOMETRE R13.00 WAITING TIME PER HOURR60.00

OP.8374764. (2) DEV'S CLEANING AND TRADING ID NO 200910919123. (3) DISTRICT: BELLVILLE. POSTAL ADDRESS: 18 VISAGIE STREET, PAROW VALLEY, PAROW, 7500. (4) NEW APPLICATION. (5) 1 X 4 PASSENGERS. (6) THE CONVEYANCE OF OTHER. (7) AUTHORITY: CHARTER SERVICE

FROM PICK UP POINTS WITHIN A RADIUS OF 50 KILOMETRES FROM PLACE OF BUSINESS SITUATED AT 18 VISAGIE STREET, PAROW VALLEY TO POINTS WITHIN THE WESTERN CAPE AND RETURN.

OP.8374766. (2) GO CAPE TOURISM SERVICES ID NO 200300844723. (3) DISTRICT: STELLENBOSCH. POSTAL ADDRESS: P.O. BOX 927, STELLENBOSCH, 7599. (4) NEW APPLICATION. (5) 1 X 4 PASSENGERS. (6) THE CONVEYANCE OF OTHER. (7) AUTHORITY: CHARTER SERVICE

FROM PICK UP POINTS WITHIN A RADIUS OF 100 KILOMETRES FROM PLACE OF

BUSINESS SITUATED AT 24 TARENTAAL ROAD, STELLENBOSCH TO POINTS WITHIN THE WESTERN CAPE AND RETURN.

OP.8374767. (2) GO CAPE TOURISM SERVICES ID NO 200300844723. (3) DISTRICT: STELLENBOSCH. POSTAL ADDRESS: P.O. BOX 927, STELLENBOSCH, 7599. (4) NEW APPLICATION. (5) 1 X 4 PASSENGERS. (6) THE CONVEYANCE OF OTHER. (7) AUTHORITY: CHARTER SERVICE

FROM PTHE POINTS OF BUSINESS SITUATED AT 24 TARENTAAL ROAD, STELLENBOSCH TO POINTS WITHIN THE WESTERN CAPE AND RETURN.

OP.8374776. (2) ASHLEY ADAMS A ID NO 7609215558082. (3) DISTRIK: VREDENBURG. POSADRES: 16 KLEINHANS STRAAT, DAIZVILLE, SALDANHA, 7395. (4) NUWE AANSOEK. (5) 1 X 8 PASSASIERS. (6) DIE VERVOER VAN ANDER. (7) MAGTIGING: SCHOLAR SERVICE

THE CONVEYANCE OF LEARNERS FROM THEIR RESDIDENCES IN SALDANHA TO ST. ANDREW'S PRIMARY SCHOOL IN SALDANHA AND RETURN.

OP.8374778. (2) VAN KERWEL FREDERICK FRANCOIS FF ID NO 7203145225085. (3) DISTRICT: STELLENBOSCH. POSTAL ADDRESS: BOTMANSKOPWEG 66B, IDASVALLEI, STELLENBOSCH, 7600. (4) NEW APPLICATION. (5) 1 X 15 PASSENGERS. (6) THE CONVEYANCE OF OTHER. (7) AUTHORITY: STAFF SERVICE

THE CONVEYANCE OF STAFF FROM THEIR PLACE OF RESIDENCES IN STELLENBOSCH, PAARL, KRAAIFONTEIN, EERSTE RIVER, KUILS RIVER, PNIEL, JAMESTON AND OTTERY TO THEIR PLACE OF EMPLOYMENT WORKFORCE AND RETURN. TIMETABLE

MORNING: 04H00 - 05H45 EVENING: 19H00 - 00H30

OP.8374780. (2) MASELEBA TSILISO DANIEL TD ID NO 6510305721088. (3) DISTRICT: WYNBERG. POSTAL ADDRESS: X 440, SITE B, KHAYELITSHA, 7784. (4) NEW APPLICATION. (5) 1 X 6 PASSENGERS. (6) THE CONVEYANCE OF OTHER. (7) AUTHORITY: CHARTER

FROM PICK UP POINTS WITHIN A RADIUS OF 35 KILOMETRES FROM PLACE OF BUSINESS SITUATED AT NO X449 SITE B, KHAYELITSHA TO POINTS WITHIN THE REPUBLIC OF SOUTH AFRICA AND RETURN.

OP.8374781. (2) VAN WYK CHARLES WILLIAM CW ID NO 8009095107085. (3) DISTRICT: KUILSRIVIER. POSTAL ADDRESS: 17 TUBA CLOSE, MUSICALS, BELHAR, 7493. (4) NEW APPLICATION. (5) 1 X 16 PASSENGERS. (6) THE CONVEYANCE OF TAXI PASSENGERS. (7) AUTHORITY: L18 LEIDEN/DELFT - BELLVILLE

FROM THE TAXI-RANK IN LEIDEN-C/O LEIDEN AVENUE & BARKA STREET VIA LEIDEN AVENUE, LEFT INTO DELFT MAIN ROAD, LEFT AT STELLENBOSCH ARTERIAL ROAD, RIGHT INTO SYMPHONY WAY, VIA MODDERDAM ROAD, LEFT AT BELLRAIL ROAD, LEFT INTO TRAFFIC CIRCLE INTO TAXI INTERCHANGE BELLVILLE AND BACK VIA THE SAME ROUTE IN THE OPPOSITE DIRECTION.

OP.8374782. (2) ZUKELO NTANDAZO N ID NO 7506175845089. (3) DISTRICT: CAPE TOWN. POSTAL ADDRESS: 3122 WAXBERRY STREET, DUNOON, TABLEVIEW, 7441. (4) NEW APPLICATION. (5) 1 X 16 PASSENGERS. (6) THE CONVEYANCE OF OTHER. (7) AUTHORITY: CHARTER

FROM PICK UP POINTS WITHIN A RADIUS OF 30 KILOMETRES FROM PLACE OF BUSINESS SITUATED AT NO 31122 WAXBERY STREET, DU NOON, TABLEVIEW TO POINTS WITHIN THE REPUBLIC OF SOUTH AFRICA AND RETURN.

OP.8374785. (2) RAMAOLA XOLILE ANDRIUS XA ID NO 8402136019080. (3) DISTRICT: PAARL. POSTAL ADDRESS: 15949 JIKIZINTO STREET, BLOEKOMBOS, 7570. (4) NEW APPLICATION. (5) 1 X 16 PASSENGERS. (6) THE CONVEYANCE OF TAXI PASSENGERS. (7) AUTHORITY: MINIBUS TAXI-TYPE SERVICE

803 MBEKWENI - PAARL

FROM TAXI RANK AT MBEKWENI INTO MPHAKALASI STREET INTO PHOKENG STREET RIGHT AND AGAIN RIGHT INTO R303 INTO JAN VAN RIEBEECK ROAD TILL SPILO ROBOT RIGHT INTO OOSBOSCH STREET LEFT INTO BERGRIVIER BOULEVARD RIGHT INTO LADY GREY STREET LEFT INTO WATERKANT STREET TILL PICK-UP POINT AT SHOPRITE INTO NUWE STREET RIGHT INTO BREDA STREET LEFT INTO LADY GREY STREET RIGHT INTO BRUG STREET LEFT INTO BERGRIVIER BOULEVARD LEFT INTO VAN DER LINGEN STREET RIGHT TO SHOPRITE PICK-UP POINT PAARL AND RETURN AS FOLLOW LEFT INTO VAN DER LINGEN STREET LEFT INTO BERGRIVIER BOULEVARD RIGHT WITH LADY GREY STREET LEFT INTO HUGUENOT VERBY ROAD LEFT INTO KLEIN DRAKENSTEIN ROAD TILL HUGUENOT RAILWAY STATION LEFT INTO KLEIN DRAKENSTEIN ROAD LEFT WITH HUGUENOT VERBY ROAD LEFT WITH JAN VAN RIEBEECK ROAD TILL MAX GARAGE TO MBEKWENI.

B98 MBEKWENI - SHOPRITE PAARL

FROM TAXI RANK AT MBEKWENI, LEFT INTO MPHAKALASI STREET, LEFT INTO NTSHAMBA STREET, LEFT INTO DROMMEDARIS STREET, RIGHT INTO OOSBOSCH STREET, LEFT INTO BERGRIVER BOULEVARD, RIGHT INTO LADY GREY STREET, LEFT INTO WATERKANT STREET TO PICK-UP POINT AT SHOPRITE PAARL AND RETURN ALONG THE SAME ROUTE. B99 MBEKWENI - SHOPRITE PAARL

FROM TAXI RANK AT MBEKWENI, LEFT INTO MOHAJANE STREET, LEFT INTO MADIKANE STREET, RIGHT INTO SAND STREET, RIGHT INTO JAN VAN RIEBEECK ROAD, RIGHT INTO OOSBOSCH STREET, LEFT INTO BERGRIVER BOULEVARD, RIGHT INTO LADY GREY STREET, LEFT INTO WATERKANT STREET TO PICK-UP POINT AT SHOPRITE PAARL AND RETURN ALONG THE SAME ROUTE.

OP.8374787. (2) PETERSEN CALVYN EDWARD REGINALD CER ID NO 8102255270080. (3) DISTRICT: PAARL. POSTAL ADDRESS: PO BOX 867, EIKENFONTEIN, KRAAIFONTEIN, 7570 C/O MR G J SPEELMAN P O BOX 328, ELSIES RIVER, 7490. (4) NEW APPLICATION. (5) 1 X 15 PASSENGERS. (6) THE CONVEYANCE OF OTHER. (7) AUTHORITY: SCHOLAR

THE CONVEYANCE OF LEARNERS FROM THEIR RESIDENCES SITUATED IN PAARL, WELLINGTON, MBEKWENI, FISANTEKRAAL AND KRAAIFONTEIN TO THEIR RESPECTIVE SCHOOL NAMELY WEST COAST COLLEGE AND RETURN. TIME TABLE

PICK UP 05H30 - 15H00 DROP OFF 07H50 - 17H00

OP.8374797. (2) TEMELE SANGO PETROS SP ID NO 6306145951187. (3) DISTRICT: BELLVILLE. POSTAL ADDRESS: 33 MADAKA STREET, HAZELDENE, GUGULETHU, 7750 C/O CATA WYNBERG/CLAREMONT BRANCH NYANGA TERMINUS, 06 SITHANDATHU AVENUE, NYANGA EAST, 7755. (4) CHANGE OF PARTICULARS, PERMIT NO. 1823449/3 FROM TEMELE SANGO PETROS SP (15 X PASSENGERS, DISTRICT: BELLVILLE). (5) 1 X 15 PASSENGERS. (6) THE CONVEYANCE OF TAXI PASSENGERS. (7) AUTHORITY:

Permit No. 1823449/3 2 BELLVILLE - NYANGA

FROM TAXI RANK AT BELLVILLE, RIGHT INTO CHARL MALAN STREET, RIGHT INTO BELRAIL ROAD, RIGHT INTO MODDERDAM ROAD, LEFT INTO BORCHARDS QUARRY ROAD, RIGHT INTO NY 108, LEFT INTO OWEN ROAD, LEFT INTO MILLERS ROAD, RIGHT INTO ZWELITSHA DRIVE, RIGHT INTO SITHANDATHU ROAD TO NYANGA TAXI RANK AND RETURN ALONG THE SAME ROUTE. K57 BELLVILLE - LOWER CROSS ROADS

FROM TAXI RANK AT BELLVILLE RIGHT INTO CHARL MALAN STREET RIGHT INTO BELRAIL ROAD RIGHT INTO MODDERDAM ROAD LEFT INTO BORCHARDS QUARRY ROAD RIGHT INTO NY108 LEFT INTO OWEN ROAD LEFT INTO M5 DRIVE PROCEED TO PHILLIPI NGULUBE ROAD LEFT SYMPHONY ROAD PROCEED RIGHT STOCK ROAD LEFT NGWEBEBA ROAD AND RETURN THE SAME ROUTE. 602 BELLVILLE - WELGEMOED

FROM TAXI RANK AT BELLVILLE, INTO STATION ROAD, RIGHT INTO DURBAN ROAD, LEFT INTO AJ WEST ROAD, LEFT INTO MARKET STREET, RIGHT INTO LANDROS STREET, LEFT INTO VOORTREKKER ROAD, RIGHT INTO LINCOLN AVE, LEFT INTO HENDRIK VERVOED ROAD, RIGHT INTO JIP DE JAGER DRIVE, RIGHT INTO VAN RIEBEECKHOF ROAD TO WELGEDACHT, WELGEMOED TO DROP-OFF AND PICK-UP ONLY AND RETURN ALONG THE SAME ROUTE. N88 BELLVILLE - WORCESTER

FROM BELLVILLE INTERCHANGE, VOORTREKKER, RIGHT DURBAN ROAD VIA N1, PAARL, WORCESTER, ROBERTSON, MONTAGUE TO ASHTON TAXI RANK AND RETURN ALONG THE SAME ROUTE.

J23 BELLVILLE - EAST LONDON

FROM BELLVILLE TAXI RANK INTO CHARL MALAN, RIGHT VOORTREKKER ROAD, RIGHT R300, LEFT N2, PROCEED ON N2 PAST SOMERSET WEST, GRABOUW, CALEDON, RIVIERSONDEREND, RIVERSDAL, MOSSEL BAY, GEORGE, KNYSNA, PLETTENBERG BAY, HUMANSDORP, PORT ELIZABETH, GRAHAMSTOWN INTO R72, ALONG R72 TO TAXI RANK IN EAST LONDON AND RETURN ALONG THE SAME ROUTE. M42 BELLVILLE - EAST LONDON

FROM BELLVILLE VIA PAARL, WORCESTER, TOUWSRIVER, LAINGSBURG, LEEU GAMKA, BEAUFORT WEST, ABERDEEN, PEARSTON, SOMERSET EAST, COOKHOUSE, ADELAIDE, FORT BEAUFORT, ALICE, MIDDELDRIFT, KEISKAMMAHOEK, KING WILLIAM'S TOWN, BISHO TO EAST LONDON AND RETURN ALONG THE SAME ROUTE. G30 BELLVILLE - UMTATA

FROM TAXI RANK AT BELLVILLE, IN CHARL MALAN STREET, RIGHT INTO VOORTREKKER STREET, LEFT INTO R300, RIGHT IN N1, ALONG N1 TO BEAUFORT WEST, RIGHT IN R61, ALONG R61 TO ABERDEEN, LEFT IN R57 TO GRAAFF-REINET, RIGHT IN R62, IN R61 TO TAXI RANK IN UMTATA AND BACK ON THE SAME ROUTE

THIS OPERATING LICENCE HAS ALREADY BEEN USED FOR SCRAPPING/RECAPITALISATION AND A SECOND APPLICATION FOR SCRAPPING MAY NOT BE MADE WITH THIS OPERATING LICENCE.

MINIBUS TAXI-TYPE SERVICE

P73 BELLVILLE - GUGULETHU

FROM BELLVILLE INTERCHANGE, RIGHT INTO BELLRAIL ROAD, MODDERDAM ROAD, LEFT BORCHARDS QUARRY, RIGHT NY 5, NY 6, LEFT NY 108, LEFT NY 1 TO GUGULETHU TAXI RANK AND RETURN ALONG THE SAME ROUTE. 2 BELLVILLE - NYANGA

FROM TAXI RANK AT BELLVILLE, RIGHT INTO CHARL MALAN STREET, RIGHT INTO BELLRAIL ROAD, RIGHT INTO MODDERDAM ROAD, LEFT INTO BORCHARDS QUARRY ROAD, RIGHT INTO NY 108, LEFT INTO OWEN ROAD, LEFT INTO MILLERS ROAD, RIGHT INTO ZWELITSHA DRIVE, RIGHT INTO SITHANDATHU ROAD TO NYANGA TAXI RANK AND RETURN ALONG THE SAME ROUTE. 4 BELLVILLE - MOWBRAY

FROM THE TAXI RANK AT BELLVILLE, RIGHT INTO CHARL MALAN STREET, RIGHT INTO BELLRAIL ROAD, RIGHT INTO MODDERDAM ROAD WHICH BECOMES DUINEFONTEIN ROAD, RIGHT INTO KLIPFONTEIN ROAD, ALONG KLIPFONTEIN ROAD WHICH BECOMES DURBAN ROAD TO TAXI RANK AT MOWBRAY RAILWAY STATION AND RETURN ALONG THE SAME ROUTE.

40 BELLVILLE - WALLACEDENE

FROM TAXI RANK AT BELLVILLE RAILWAY STATION, RIGHT INTO CHARL MALAN STREET, RIGHT INTO VOORTREKKER ROAD, LEFT INTO OLD PAARL ROAD PAST BRACKENFELL, NORTHPINE, SCOTTSDENE TO WALLACEDENE TURN-OFF TO TAXI RANK WALLACEDENE AND RETURN ALONG THE SAME ROUTE. 175 BELLVILLE - EVERSDAL

FROM TAXI RANK IN BELLVILLE, INTO CHARL MALAN STREET, RIGHT INTO VOORTREKKER ROAD, LEFT WITH OLD PAARL ROAD, LEFT INTO BILL BEZUDENHOUT AVENUE, RIGHT INTO SUIKERBOSSIE STREET, LEFT INTO OLD OAK ROAD, RIGHT INTO PANORAMA ROAD, LEFT INTO MOUNTAINVIEW, RIGHT INTO EDELWEIS STREET, RIGHT INTO KENDAL ROAD, RIGHT INTO SONDAL CROSS EVERSDAL ROAD INTO MOPANIE STREET, LEFT INTO BETHANIE STREET, RIGHT INTO VYEBOOM STREET, EVERSDAL AND RETURN AS FOLLOW: RIGHT INTO HEBRON STREET CROSS EVERSDAL ROAD, INTO CHANTELEUR CROSS MOUNTANVIEW INTO PANORAM ROAD CROSS OLD PAARL ROAD, INTO SONNEBLOM STREET, LEFT INTO BILL BEZUIDENHOUT, RIGHT INTO OLD PAARL ROAD, RIGHT INTO VOORTREKKER ROAD, LEFT INTO CHARL MALAN STREET TO TAXI RANK IN BELLVILLE RAILWAY STATION. 601 BELLVILLE - WELGEMOED

FROM TAXI RANK AT BELLVILLE, INTO STATION ROAD, RIGHT INTO DURBAN ROAD, LEFT INTO AJ WEST ROAD, LEFT INTO MARKET STREET, RIGHT INTO LANDROS STREET, LEFT INTO VOORTREKKER ROAD, RIGHT INTO LINCOLN AVENUE, LEFT INTO FRANS CONRADIE DRIVE, RIGHT INTO MIKE PIENAAR DRIVE, LEFT AT KARL BREMER TO DROP-OFF AND PICK-UP, LEFT INTO MIKE PIENAAR, INTO JIP DE JAGER DRIVE, RIGHT INTO VAN RIEBEECKHOF ROAD TO WELGEDACHT, WELGEMOED TO DROP-OFF AND PICK-UP ONLY AND RETURN ALONG THE SAME ROUTE. F77 BELLVILLE - MITCHELLS PLAIN

FROM TAXI RANK IN BELLVILLE, INTO CHARL MALAN STREET, RIGHT INTO VOORTREKKER ROAD, RIGHT INTO R300, ALONG R300, LEFT INTO AZ BERMAN ROAD, RIGHT INTO IMPERIAL ROAD, RIGHT INTO FIRST AVENUE TO MITCHELLS PLAIN TAXI RANK MITCHELLS PLAIN AND RETURN ALONG THE SAME ROUTE. 405 BELLVILLE - BLOEKOMBOS

FROM BELLVILLE TAXI RANK BELLVILLE, INTO CHARL MALAN STREET, RIGHT INTO VOORTREKKER ROAD, LEFT INTO OLD PAARL ROAD, RIGHT INTO BOTFONTEIN ROAD, LEFT INTO BOESAK STREET, RIGHT INTO FIRST GATE AT WALLACEDENE, INTO SECOND GATE AT BLOEKOMBOS AND RETURN ALONG THE SAME ROUTE. N7 GEORGE - WILDERNESS

FROM TAXI RANK THEMBALETHU INTO SANDKRAAL ROAD, RIGHT INTO N2 VIA N2 TO HOLIDAY INN GARAGE WILDERNESS AND RETURN ALONG THE SAME ROUTE. K92 BELLVILLE - STELLENBOSCH

FROM BELLVILLE INTERCHANGE LEFT INTO MODDERDAM ROAD, RIGHT INTO VOORTREKKER ROAD, THAT BECOMES STRAND STREET, LEFT INTO LABELLA ROAD, RIGHT INTO BOTTELARY ROAD, RIGHT ONTO R304, JOINS BIRD ROAD, TO TAXI RANK AND RETURN ALONG THE SAME ROUTE. P51 BELLVILLE - LANGA

F51 BELLVILLE - LANGA

FROM BELLVILLE TAXI RANK, CHARL MALAN STREET, LEFT VOORTREKKER ROAD, LEFT VANGUARD DRIVE, RIGHT TO LANGA TAXI RANK AND RETURN ALONG THE SAME ROUTE. Q56 BELLVILLE - LOWER CROSS ROADS

FROM BELLVILLE INTERCHANGE MODDERDAM ROAD LEFT STELLENBOSCH ROAD RIGHT TO M171 TO SYMPHONY WAY TURN LEFT NONDLWANA ROAD NTLOYIYA ROAD RIGHT QAQNZI STREET LEFT TO LOWER CROSS ROADS TAXI RANK. P72 BELLVILLE - SAMORA

FROM BELLVILLE INTERCHANGE RIGHT INTO BELLRAIL ROAD, ROBERT SOBUKWE ROAD, LEFT INTO BORCHARDS QUARRY, RIGHT MILLER N5, RIGHT NY 6, LEFT NY 108, LEFT NY 1, RIGHT LANSDOWNE LEFT IN DUINEFONTEIN EXTENSION, LEFT INTO VANGUARD DRIVE, LEFT INTO OLIVER TAMBO DRIVE TO RANK AND RETURN ALONG THE SAME ROUTE.

P54 BELLVILLE - CAPE GATE MALL

FROM BELLVILLE PUBLIC TRANSPORT INTERCHANGE, RIGHT INTO CHARL MALAN LEFT VOORTREKKER RIGHT INTO DURBAN ROAD, RIGHT INTO N1, LEFT INTO OKAVANGO ROAD, RIGHT INTO CAPE GATE CENTRE AND RETURN ALONG THE SAME ROUTE. P55 BELLVILLE - TYGER VALLEY MALL VIA TYGER WATERFRONT

FROM BELLVILLE PUBLIC TRANSPORT INTERCHANGE, LEFT INTO BELLRAIL ROAD, RIGHT INTO CHARL MALAN, LEFT VOORTREKKER ROAD, RIGHT INTO DURBAN ROAD, LEFT INTO BILL BEZUIDENHOUT, RIGHT INTO FRANS CONRADIE, (DROP OFF ONLY AT WOODBRIDGE SHOPPING CENTRE AND TYGER WATERFRONT AREA, RIGHT INTO TYGER VALLEY MALL AND RETURN ALONG THE SAME ROUTE. P56 BELLVILLE - VREDEKLOOF

FROM BELLVILLE PUBLIC TRANSPORT INTERCHANGE, BELLRAIL ROAD, LEFT MODDERDAM ROAD, RIGHT VOORTREKKER ROAD, LEFT INTO OLD PAARL, LEFT INTO BILL

BEZUIDENHOUT, RIGHT INTO SUIKERBOSSIE ROAD, LEFT INTO OLD OAK, RIGHT INTO EVERSDAL/STELLENRYK, RIGHT INTO DE BRON, RIGHT INTO VREDEKLOOF, LEFT INTO BOULEVARD ROAD, RIGHT INTO DE BRON ROAD AND RETURN ALONG THE SAME ROUTE. J33 BELLVILLE - CENTURY CITY VIA N1

FROM BELLVILLE TAXI RANK INTO SOUTH STREET, RIGHT INTO DURBAN ROAD, LEFT ONTO N1 FREEWAY, LEFT INTO SABLE ROAD, RIGHT INTO RATANGA ROAD AND RIGHT INTO CENTURY CITY TAXI RANK AND RETURN ALONG THE SAME ROUTE. F43 BELLVILLE - ATLANTIS

FROM TAXI RANK AT BELLVILLE RAILWAY STATION BELLVILLE, INTO SOUTH ROAD, RIGHT INTO DURBAN ROAD, ALONG DURBAN ROAD WHICH BECOMES WILLIE VAN SCHOOR ROAD, ALONG WILLIE VAN SCHOOR ROAD WHICH BECOMES DURBANVILLE ROAD, ALONG DURBANVILLE ROAD, AT CIRCLE IN DURBANVILLE INTO KOEBERG ROAD, INTO ADDERLEY STREET, INTO R304, ALONG R304 TO ATLANTIS, LEFT INTO REYGERSDAL ROAD, RIGHT INTO WESFLEUR CIRCLE, LEFT INTO TAXI RANK AT WESFLEUR ATLANTIS AND RETURN ALONG THE SAME ROUTE. Q74 BELLVILLE - CERES

FROM BELLVILLE TAXI RANK CHARL MALAN ROAD, VOORTREKKER ROAD, R300, N1, KLAPMUTS ROAD TO WELLINGTON ROAD, R303 PAST HERMON, TULBAGH, WOLSELY TO CERES AND RETURN ALONG THE SAME ROUTE. DROP OFF ONLY. N73 BELLVILLE - DU NOON

FROM BELLVILLE TAXI RANK INTO CHARL MALAN LEFT INTO VOORTREKKER RIGHT INTO DURBAN ROAD INTO FRANS CONRADIE INTO MCINTYRE, INTO PLATTEKLOOF ROAD INTO POTSDAM INTO DU NOON TAXI RANK AND RETURN ALONG THE SAME ROUTE. R94 BELLVILLE - ROBERTSON

FROM BELLVILLE STATION TRANSPORT INTERCHANGE OFF BELLRAIL ROAD, LEFT INTO BELLRAIL ROAD, RIGHT INTO CHARL MALAN STREET, LEFT INTO VOORTREKKER ROAD, RIGHT INTO DURBAN ROAD (NO PICK UP & DROP OFFS) RIGHT ONTO N1 OFF-RAMP ONTO THE N1 VIA HOOG STREET, LEFT INTO HOOG STREET VIA WORCESTER VIA R60 RIGHT INTO ROBERTSON TAXI RANK AND RETURN ALONG THE SAME ROUTE. H56 BELLVILLE - HERMANUS

FROM TAXI RANK AT BELLVILLE CHARL MALAN STREET RIGHT INTO VOORTREKKER STREET RIGHT INTO R300 LEFT INTO N2 ALONG N2 TO SOMERSET WEST, GRABOUW, BOTRIVER LEFT INTO HAWSTON, ZWELIHLENA HERMANUS TAXI RANK AND RETURN ALONG THE SAME ROUTE. H57 BELLVILLE - WORCESTER

H57 BELLVILLE - WORGESTI

FROM TAXI RANK AT BELLVILLE LEFT INTO CHARL MALAN STREET RIGHT INTO VOORTREKKER STREET LEFT INTO R300 KUILSRIVER NATIONAL ROAD RIGHT N1 PASS PAARL TILL FIRST ROBOT TILL WORCESTER TURN RIGHT INTO BRANDWEG ROAD ALONG RABIE AVENUE LEFT INTO TULBACH STREET TILL TAXI RANK AT THE CORNER OF BARING AND TULBACH STREET AT WORCESTER AND RETURN ALONG THE SAME ROUTE. K91 BELLVILLE - GEORGE

FROM BELLVILLE INTERCHANGE, RIGHT INTO VOORTREKKER ROAD, R300, N2, SOMERSET WEST, GRABOUW, CALEDON, HEIDELBERG, MOSSEL BAY TO GEORGE TAXI RANK AND RETURN ALONG THE SAME ROUTE. T7 BELLVILE - STERKSPRUIT

FROM BELLVILLE STATION TRANSPORT INTERCHANGE OFF BELLRAIL ROAD, LEFT INTO BELLRAIL ROAD, RIGHT INTO CHARL MALAN STREET, LEFT INTO VOORTREKKER ROAD, RIGHT INTO DURBAN ROAD (NO PICK UP AND DROP OFFS) RIGHT ONTO N1 OFF-RAMP ONTO THE N1, VIA PAARL, WORCESTER, LAINGSBURG, BEAUFORT WEST, THREE SISTERS, RICHMOND, HANOVER, VENTERSTAD, BURGERSDORP, ALIWAL NORTH TO STERKSPRUIT AND RETURN ALONG THE SAME ROUTE. T11 BELLVILLE - MATATIELE

FROM BELLVILLE STATION TRANSPORT INTERCHANGE OFF BELLRAIL ROAD, LEFT INTO BELLRAIL ROAD, RIGHT INTO CHARL MALAN STREET, LEFT INTO VOORTREKKER ROAD, RIGHT INTO DURBAN ROAD, (NO PICK UP AND DROP OFFS) RIGHT ONTO N1 OFF-RAMP ONTO N1, VIA PAARL, WORCESTER, LAINGSBURG, BEAUFORT WEST, THREE SISTERS, RICHMOND, HANOVER, MIDDELBURG, STEYNSBURG, MOLTENO, DORDRECHT, ELLIOT, UGIE, MACLEAR, MOUNT FLETCHER TO MATATIELE AND RETURN ALONG THE SAME ROUTE. T12 BELLVILLE - CALA

FROM BELLVILLE STATION TRANSPORT INTERCHANGE OFF BELLRAIL ROAD, LEFT INTO BELLRAIL ROAD, RIGHT INTO CHARL MALAN STREET, LEFT INTO VOORTREKKER ROAD, RIGHT INTO DURBAN ROAD, (NO PICK UP AND DROP OFFS) RIGHT ONTO N1 OFF-RAMP ONTO THE N1, VIA PAARL, WORCESTER, LAINGSBURG, BEAUFORT WEST, ABERDEEN, GRAAFF REINET, CRADOCK, TARKASTAD, QUEENSTOWN, LADY FRERE TO CALA AND RETURN ALONG THE SAME ROUTE. T13 BELLVILLE - WILLOWVALE

FROM BELLVILLE STATIONTRANSPORT INTERCHANGE OFF BELLRAIL ROAD, LEFT INTO BELLRAIL ROAD, RIGHT INTO CHARL MALAN STREET, LEFT INTO VOORTREKKER ROAD, RIGHT INTO DURBAN ROAD, (NO PICK UP AND DROP OFFS) RIGHT ONTO N1 OFF-RAMP ONTO THE N1, VIA PAARL, WORCESTER, LAINGSBURG, BEAUFORT WEST, ABERDEEN, GRAAFF REINET, CRADOCK, TARKASTAD, QUEENSTOWN, COFIMVABA, TSOMO, NGQAMKWE, CENTANE TO WILLOWVALE AND RETURN ALONG THE SAME ROUTE. T3 BELLVILLE - MATATIELE

FROM BELLVILLE STATION TRANSPORT INTERCHANGE OFF BELLRAIL ROAD, LEFT INTO BELLRAIL ROAD, RIGHT INTO CHARL MALAN STREET, LEFT INTO VOORTREKKER ROAD, RIGHT INTO DURBAN ROAD, (NO PICK UP AND DROP OFFS) RIGHT ONTO N1 OFF-RAMP ONTO THE N1 VIA PAARL, WORCESTER, LAINGSBURG, BEAUFORT WEST, ABERDEEN, GRAAFF REINET, MIDDELBURG, STEYNSBURG, MOLTENO,DORDRECHT, INDWE, ELLIOT, UGIE, MACLEAR, MOUNT FLETCHER TO MATATIELE AND RETURN ALONG THE SAME ROUTE. T4 BELLVILLE - MATATIELE

FROM BELLVILLE STATION TRANSPORT INTERCHANGE OFF BELLRAIL ROAD, LEFT INTO BELLRAIL ROAD, RIGHT INTO CHARL MALAN STREET, LEFT INTO VOORTREKKER ROAD, RIGHT INTO DURBAN ROAD, (NO PICK UP AND DROP OFFS) RIGHT ONTO N1 OFF-RAMP ONTO THE N1, VIA PAARL, WORCESTER, LAINGSBURG, BEAUFORT WEST, ABERDEEN, GRAAFF REINET, CRADOCK, TARKASTAD, QUEENSTOWN, LADY FRERE, CALA, ELLIOT, UGIE, MACLEAR, MOUNT FLETCHER TO MATATIELE AND RETURN ALONG THE SAME ROUTE. T5 BELLVILLE - UMTATA

FROM BELLVILLE STATION TRANSPORT INTERCHANGE OFF BELLRAIL ROAD, LEFT INTO BELLRAIL ROAD, RIGHT INTO CHARL MALAN STREET, LEFT INTO VOORTREKKER ROAD, RIGHT INTO DURBAN ROAD, (NO PICK UP AND DROP OFFS) RIGHT ONTO N1 OFF-RAMP ONTO THE N1, VIA PAARL, WORCESTER, LAINGSBURG, BEAUFORT WEST, ABERDEEN, GRAAFF REINET, MIDDELBURG, STEYNSBURG, CRADOCK, SADA, QUEENSTOWN, LADY FRERE, COFIMVABA, TSOMO, ENGCOBO, DORDRECHT, INDWE, UGIE, MACLEAR, TSOLO, QUMBU, MOUNT FRERE, MOUNT FLETCHER, MATATIELE, KOKSTAD, PEARSTON, ADELAIDE, FORT BEAUFORT, ALICE, PEDDIE, KING WILLIAMSTOWN, EAST LONDON, BUTTERWORTH, CENTANE, IDUTYWA, WILLOWVALE TO UMTATA AND RETURN ALONG THE SAME ROUTE. T6 BELLVILLE - KING WILLIAMS TOWN

FROM BELLVILLE STATION TRANSPORT INTERCHANGE OFF BELLRAIL ROAD, LEFT INTO BELLRAIL ROAD, RIGHT INTO CHARL MALAN STREET, LEFT INTO VOORTREKKER ROAD, RIGHT INTO DURBAN ROAD, (NO PICK UP AND DROP OFFS) RIGHT ONTO N1 OFF-RAMP ONTO THE N1, VIA PAARL, WORCESTER, LAINGSBURG, BEAUFORT WEST, ABERDEEN, GRAAFF REINET, CRADOCK, TARKASTAD, QUEENSTOWN, CATHACART, STUTTERHEIM TO KING WILLIAMS TOWN AND RETURN ALONG THE SAME ROUTE. K90 BELLVILLE - KING WILLIAM'S TOWN

BELLVILLE - CHARL MALAN RIGHT VOORTREKKER ROAD LEFT R300 - RIGHT N1 PROCEED OVER N1 PAST PAARL, WORCESTER, DE DOORNS, TOUWSRIVER, LAINGSBURG, BEAUFORT WEST, RIGHT ONTO R61 PAST ABERDEEN, GRAAFF REINET, PROCEED PAST BEDFORD, ADELAIDE, FORT BEAUFORT, PROCEED OVER R63 TURN - LEFT HIGH STREET TO ALICE TAXI RANK. LEFT R63 TO KEISKAMMAHOEK TAXI RANK OPPOSITE POST OFFICE, PROCEED WITH R352 TO TANDALA, LEFT N2. PROCEED ALONG N2 RIGHT TO WELLINGTON STREET TO KING WILLIAM'S TOWN TAXI RANK AND RETURN ALONG THE SAME ROUTE. T8 BELLVILLE - LADY FRERE

FROM BELLVILLE SATION TRANSPORT INTERCHANGE OFF BELLRAIL ROAD, LEFT INTO BELLRAIL ROAD, RIGHT INTO CHARL MALAN STREET, LEFT INTO VOORTREKKER ROAD, RIGHT INTO DURBAN ROAD, (NO PICK UP AND DROP OFFS) RIGHT ONTO N1 OFF-RAMP ONTO THE N1, VIA PAARL, WORCESTER, LAINGSBURG, BEAUFORT WEST, ABERDEEN, GRAAFF REINET, CRADOCK, TARKASTAD, QUEENSTOWN TO LADY FRERE AND RETURN ALONG THE SAME ROUTE. T10 BELLVILLE - IDUTYWA

FROM BELLVILLE STATION TRANSPORT INTERCHANGE OFF BELLRAIL ROAD, LEFT INTO BELLRAIL ROAD, RIGHT INTO CHARL MALAN STREET, LEFT INTO VOORTREKKER ROAD, RIGHT INTO DURBAN ROAD, (NO PICK UP AND DROP OFFS) RIGHT ONTO N1 OFF-RAMP ONTO THE N1, VIA PAARL, WORCESTER, LAINGSBURG, BEAUFORT WEST, ABERDEEN, GRAAFF REINET, CRADOCK, TARKASTAD, QUEENSTOWN, COFIMVABA, TSOMO, NGQAMAKWE, BUTTERWORTH TO IDUTYWA AND RETURN ALONG THE SAME ROUTE. V89 BELLVILLE - VREDENDAL

FROM BELLVILLE STATION TRANSPORT INTERCHANGE OFF BELLRAIL ROAD, LEFT INTO BELLRAIL ROAD, RIGHT INTO CHARL MALAN STREET, LEFT INTO VOORTREKKER ROAD, RIGHT INTO DURBAN ROAD, (NO PICK UP & DROP OFFS) LEFT ONTO N1 OFF- RAMP ONTO THE N1, PROCEED ALONG THE N1 RIGHT ONTO N7 OFF-RAMP ONTO N7 PROCEED STRAIGHT ALONG THE N7 TOWARDS MALMESBURY, MOORREESBURG, PIKETBERG, CITRUSDAL, CLANWILLIAMS TOWN, KLAWER TO VREDENDAL AND RETURN ALONG THE SAME ROUTE.

U61 BELLVILLE - BONNIEVALE

FROM BELLVILLE STATION TRANSPORT, LEFT INTO BELLRAIL ROAD, RIGHT CHARL MALAN, LEFT INTO VOORTREKKER ROAD, RIGHT INTO DURBAN ROAD, RIGHT ONTO N1 OFF - RAMP ONTO N1 PROCEED STRAIGHT ALONG THE N1 TO PAARL, WORCESTER, ROBERTSON PAST ASHTON TURN RIGHT TO BONNIEVALE AND RETURN ALONG THE SAME ROUTE.

U64 BELLVILLE - DURBAN

FROM BELLVILLE STATION TRANSPORT, LEFT INTO BELLRAIL ROAD, RIGHT CHARL MALAN, LEFT INTO VOORTREKKER ROAD, RIGHT INTO DURBAN ROAD, RIGHT ONTO N1 OFF - RAMP ONTO N1 PROCEED STRAIGHT ALONG THE N1 TO PAARL, WORCESTER, LAINGSBURG, BEAUFORT WEST, RICHMOND, HANOVER, MIDDELBURG, STEYNSBURG, MOLTENO, DODRECHT, INDWE, ELLIOT, UGIE, MACLEAR, MOUNT FLETCHER, MATATIELE, KOKSTAD TO DURBAN AND RETURN ALONG THE SAME ROUTE. T16 BELLVILLE - PORT ELIZABETH

FROM BELLVILLE STATION TRANSPORT INTERCHANGE OFF BELLRAIL ROAD, LEFT INTO BELLRAIL ROAD, RIGHT INTO CHARL MALAN STREET, LEFT INTO VOORTREKKER ROAD, RIGHT INTO DURBAN ROAD, (NO PICK UP AND DROP OFFS) RIGHT ONTO N1 OFF-RAMP ONTO THE N1, VIA PAARL, WORCESTER, ASHTON, SWELLENDAM, HEIDELBERG, GEORGE, KNYSNA, PLETTENBERG BAY TO PORT ELIZABETH AND RETURN ALONG THE SAME ROUTE. T14 BELLVILLE - UMTATA

FROM BELLVILLE STATION TRANSPORT INTERCHANG OFF BELLRAIL ROAD, LEFT INTO BELLRAIL ROAD, RIGHT INTO CHARL MALAN STREET, LEFT INTO VOORTREKKER ROAD, RIGHT INTO DURBAN ROAD, (NO PICK UP AND DROP OFFS) RIGHT ONTO N1 OFF-RAMP ONTO THE N1, VIA PAARL, WORCESTER, LAINGSBURG, BEAUFORT WEST, ABERDEEN, GRAAFF REINET, CRADOCK, TARKASTAD, QUEENSTOWN, COFIMVABA, TSOMO, NGQAMAKWE, CENTANE, WILLOWVALE, IDUTYWA, ELLIOTDALE, MQANDULI TO UMTATA AND RETURN ALONG THE SAME ROUTE.

U58 BELLVILLE - VILLIERSDORP

FROM BELLVILLE STATION TRANSPORT, RIGHT INTO BELLRAIL ROAD, LEFT INTO ROBERT SOBUKWE ROAD, RIGHT INTO VOORTREKKER ROAD WHICH BECOMES STRAND ROAD, WHICH BECOMES VAN RIEBEECK ROAD (R102) LEFT ONTO THE N2 PROCEED STRAIGHT ALONG THE N2 TO GRABOUW TO VILLIERSDORP AND RETURN ALONG THE SAME ROUTE. W97 BELLVILLE - NOMZAMO VIA N2, (R300)

FROM BELLVILLE PUBLIC TRANSPORT INTERCHANGE, RIGHT CHARL MALAN STREET, RIGHT INTO VOORTREKKER ROAD (R102), WHICH BECOME STRAND ROAD (R102), TURN RIGHT ONTO R300) OFF-RAMP ONTO KUILSRIVER ROAD (R300), PROCEED STRAIGHT ALONG KUILS RIVER ROAD (R300), LEFT ONTO THE N2, PROCEED STRAIGHT ALONG THE N2, TURN RIGHT INTO HLATHI DRIVE, LEFT INTO SOLOMON STREET. WHICH BECOMES MICHAEL STREET, PROCEED STRAIGHT ALONG MICHAEL STREET TO NOMZAMO PUBLIC TRANSPORT INTERCHANGE SITUATED C/O MICHAEL AND MANENGELE ROAD, INTERCHANGE AND RETURN ALONG THE SAME ROUTE. 397 GUGULETU - WYNBERG FROM TAXI RANK IN GUGULETU ONTO NY 1, ALONG NY 1 TO LANSDOWNE ROAD, AROUND WETTON CIRCLE, INTO WETTON ROAD, ALONG WETTON ROAD, OVER ROSMEAD AVENUE, LEFT INTO MORON ROAD TO TAXI RANK IN WYNBERG AND RETURN AS FOLLOWS: INTO CHURCH STREET, RIGHT INTO EGHAM ROAD, RIGHT INTO WETTON ROAD, AROUND WETTON CIRCLE, INTO LANSDOWNE ROAD, ONTO NY 1.

OP.8374798. (2) TEMELE SANGO PETROS SP ID NO 6306145951187. (3) DISTRICT: BELLVILLE. POSTAL ADDRESS: 33 MADAKA STREET, HAZELDENE, GUGULETHU, 7750 C/O CATA WYNBERG/CLAREMONT BRANCH NYANGA TERMINUS, 06 SITHANDATHU AVENUE, NYANGA EAST, 7755. (4) ADDITIONAL AUTHORITY, PERMIT NO. 1785289/2 FROM TEMELE SANGO PETROS SP (15 X PASSENGERS, DISTRICT: BELLVILLE). (5) 1 X 15 PASSENGERS. (6) THE CONVEYANCE OF TAXI PASSENGERS. (7) AUTHORITY: Permit No. 1785289/2

ADDITIONAL AUTHORITY

P73 BELLVILLE - GUGULETHU

FROM BELLVILLE INTERCHANGE, RIGHT INTO BELLRAIL ROAD, MODDERDAM ROAD, LEFT BORCHARDS QUARRY, RIGHT NY 5, NY 6, LEFT NY 108, LEFT NY 1 TO GUGULETHU TAXI RANK AND RETURN ALONG THE SAME ROUTE. 1 BELLVILLE - DURBANVILLE

FROM TAXI RANK AT BELLVILLE, LEFT INTO STATION ROAD, RIGHT INTO DURBAN ROAD WHICH BECOMES WILLIE VAN SCHOOR ROAD, LEFT INTO BILL BEZUIDENHOUT ROAD, RIGHT INTO TYGER VALLEY CENTRE, RIGHT INTO OLD OAK ROAD, LEFT INTO DURBANVILLE ROAD, RIGHT INTO WELLINGTON ROAD, LEFT INTO NEW STREET, RIGHT INTO DURBANVILLE TAXI RANK AND RETURN ALONG THE SAME ROUTE. 601 BELLVILLE - WELGEMOED

FROM TAXI RANK AT BELLVILLE, INTO STATION ROAD, RIGHT INTO DURBAN ROAD, LEFT INTO AJ WEST ROAD, LEFT INTO MARKET STREET, RIGHT INTO LANDROS STREET, LEFT INTO VOORTREKKER ROAD, RIGHT INTO LINCOLN AVENUE, LEFT INTO FRANS CONRADIE DRIVE, RIGHT INTO MIKE PIENAAR DRIVE, LEFT AT KARL BREMER TO DROP-OFF AND PICK-UP, LEFT INTO MIKE PIENAAR, INTO JIP DE JAGER DRIVE, RIGHT INTO VAN RIEBEECKHOF ROAD TO WELGEDACHT, WELGEMOED TO DROP-OFF AND PICK-UP ONLY AND RETURN ALONG THE SAME ROUTE. M42 BELLVILLE - EAST LONDON

FROM BELLVILLE VIA PAARL, WORCESTER, TOUWSRIVER, LAINGSBURG, LEEU GAMKA, BEAUFORT WEST, ABERDEEN, PEARSTON, SOMERSET EAST, COOKHOUSE, ADELAIDE, FORT BEAUFORT, ALICE, MIDDELDRIFT, KEISKAMMAHOEK, KING WILLIAM'S TOWN, BISHO TO EAST LONDON AND RETURN ALONG THE SAME ROUTE. G30 BELLVILLE - UMTATA

FROM TAXI RANK AT BELLVILLE IN CHARL MALAN STREET RIGHT INTO VOORTREKKER STREET LEFT ONTO R300 RIGHT ONTO N1 ALONG N1 PROCEED UNTIL BEAUFORT WEST RIGHT ONTO R61 ALONG R61 AND PROCEED UNTIL ABERDEEN LEFT ONTO R57 AND PROCEED UNTIL GRAAF-REINET RIGHT ONTO R62 ALONG R61 UNTIL TAXI RANK AT UMTATA AND RETURN ALONG THE SAME ROUTE. J23 BELLVILLE - EAST LONDON

FROM BELLVILLE TAXI RANK INTO CHARL MALAN, RIGHT VOORTREKKER ROAD, RIGHT R300, LEFT N2, PROCEED ON N2 PAST SOMERST WEST, GRABOUW, CALEDON, RIVIERSONDEREND, RIVERSDAL, MOSSEL BAY, GEORGE, KNYSNA, PLETTENBERG BAY, HUMANSDORP, PORT ELIZABETH, GRAHAMSTOWN ONTO R72, ALONG R72 TO TAXI RANK IN EAST LONDON AND RETURN ALONG THE SAME ROUTE. N7 GEORGE - WILDERNESS

FROM TAXI RANK THEMBALETHU INTO SANDKRAAL ROAD, RIGHT INTO N2 VIA N2 TO HOLIDAY INN GARAGE WILDERNESS AND RETURN ALONG THE SAME ROUTE. K92 BELLVILLE - STELLENBOSCH

FROM BELLVILLE INTERCHANGE LEFT INTO MODDERDAM ROAD, RIGHT INTO VOORTREKKER ROAD, THAT BECOMES STRAND STREET, LEFT INTO LABELLA ROAD, RIGHT INTO BOTTELARY ROAD, RIGHT ONTO R304, JOINS BIRD ROAD, TO TAXI RANK AND RETURN ALONG THE SAME ROUTE. P51 BELLVILLE - LANGA FROM BELLVILLE TAXI RANK, CHARL MALAN STREET, LEFT VOORTREKKER ROAD, LEFT VANGUARD DRIVE, RIGHT TO LANGA TAXI RANK AND RETURN ALONG THE SAME ROUTE. K57 BELLVILLE - LOWER CROSS ROADS

FROM TAXI RANK AT BELLVILLE RIGHT INTO CHARL MALAN STREET RIGHT INTO BELLRAIL ROAD RIGHT INTO MODDERDAM ROAD LEFT INTO BORCHARDS QUARRY ROAD RIGHT INTO NY108 LEFT INTO OWEN ROAD LEFT ONTO M5 DRIVE PROCEED TO PHILLIPI NGULUBE ROAD LEFT SYMPHONY ROAD PROCEED RIGHT STOCK ROAD LEFT NGWEBEBA ROAD AND RETURN THE SAME ROUTE. Q56 BELLVILLE - LOWER CROSS ROADS

FROM BELLVILLE INTERCHANGE MODDERDAM ROAD LEFT STELLENBOSCH ROAD RIGHT TO M171 TO SYMPHONY WAY TURN LEFT NONDLWANA ROAD NTLOYIYA ROAD RIGHT QAQNZI STREET LEFT TO LOWER CROSS ROADS TAXI RANK. P54 BELLVILLE - CAPE GATE MALL

FROM BELLVILLE PUBLIC TRANSPORT INTERCHANGE, RIGHT INTO CHARL MALAN LEFT VOORTREKKER RIGHT INTO DURBAN ROAD. RIGHT INTO N1. LEFT INTO OKAVANGO ROAD. RIGHT INTO CAPE GATE CENTRE AND RETURN ALONG THE SAME ROUTE. P55 BELLVILLE - TYGER VALLEY MALL VIA TYGER WATERFRONT

FROM BELLVILLE PUBLIC TRANSPORT INTERCHANGE, LEFT INTO BELLRAIL ROAD, RIGHT INTO CHARL MALAN, LEFT VOORTREKKER ROAD, RIGHT INTO DURBAN ROAD, LEFT INTO BILL BEZUIDENHOUT, RIGHT INTO FRANS CONRADIE, (DROP OFF ONLY AT WOODBRIDGE SHOPPING CENTRE AND TYGER WATERFRONT AREA, RIGHT INTO TYGER VALLEY MALL AND RETURN ALONG THE SAME ROUTE. P56 BELLVILLE - VREDEKLOOF

FROM BELLVILLE PUBLIC TRANSPORT INTERCHANGE, BELLRAIL ROAD, LEFT MODDERDAM ROAD, RIGHT VOORTREKKER ROAD, LEFT INTO OLD PAARL, LEFT INTO BILL BEZUIDENHOUT, RIGHT INTO SUIKERBOSSIE ROAD, LEFT INTO OLD OAK, RIGHT INTO EVERSDAL/STELLENRYK, RIGHT INTO DE BRON, RIGHT INTO VREDEKLOOF, LEFT INTO BOULEVARD ROAD, RIGHT INTO DE BRON ROAD AND RETURN ALONG THE SAME ROUTE. J33 BELLVILLE - CENTURY CITY VIA N1

FROM BELLVILLE TAXI RANK INTO SOUTH STREET. RIGHT INTO DURBAN ROAD. LEFT ONTO N1 FREEWAY, LEFT INTO SABLE ROAD, RIGHT INTO RATANGA ROAD AND RIGHT INTO CENTURY CITY TAXI RANK AND RETURN ALONG THE SAME ROUTE. F43 BELLVILLE - ATLANTIS

FROM TAXI RANK AT BELLVILLE RAILWAY STATION BELLVILLE, INTO SOUTH ROAD, RIGHT INTO DURBAN ROAD, ALONG DURBAN ROAD WHICH BECOMES WILLIE VAN SCHOOR ROAD, ALONG WILLIE VAN SCHOOR ROAD WHICH BECOMES DURBANVILLE ROAD, ALONG DURBANVILLE ROAD, AT CIRCLE IN DURBANVILLE INTO KOEBERG ROAD, INTO ADDERLEY STREET, INTO R304, ALONG R304 TO ATLANTIS, LEFT INTO REYGERSDAL ROAD, RIGHT INTO WESFLEUR CIRCLE, LEFT INTO TAXI RANK AT WESFLEUR ATLANTIS AND RETURN ALONG THE SAME ROUTE. **Q74 BELLVILLE - CERES**

FROM BELLVILLE TAXI RANK CHARL MALAN ROAD, VOORTREKKER ROAD, R300, N1, KLAPMUTS ROAD TO WELLINGTON ROAD, R303 PAST HERMON, TULBAGH, WOLSELY TO CERES AND RETURN ALONG THE SAME ROUTE. DROP OFF ONLY. N73 BELLVILLE - DU NOON

FROM BELLVILLE TAXI RANK INTO CHARL MALAN LEFT INTO VOORTREKKER RIGHT INTO DURBAN ROAD INTO FRANS CONRADIE INTO MCINTYRE, INTO PLATTEKLOOF ROAD INTO POTSDAM INTO DU NOON TAXI RANK AND RETURN ALONG THE SAME ROUTE. **R94 BELLVILLE - ROBERTSON**

FROM BELLVILLE STATION TRANSPORT INTERCHANGE OFF BELLRAIL ROAD, LEFT INTO BELLRAIL ROAD, RIGHT INTO CHARL MALAN STREET, LEFT INTO VOORTREKKER ROAD, RIGHT INTO DURBAN ROAD (NO PICK UP & DROP OFFS) RIGHT ONTO N1 OFF-RAMP ONTO THE N1 VIA HOOG STREET, LEFT INTO HOOG STREET VIA WORCESTER VIA R60 RIGHT INTO ROBERTSON TAXI RANK AND RETURN ALONG THE SAME ROUTE. H56 BELLVILLE - HERMANUS

FROM TAXI RANK AT BELLVILLE CHARL MALAN STREET RIGHT INTO VOORTREKKER STREET RIGHT INTO R300 LEFT INTO N2 ALONG N2 TO SOMERSET WEST, GRABOUW, BOTRIVER LEFT INTO HAWSTON, ZWELIHLENA HERMANUS TAXI RANK AND RETURN ALONG THE SAME ROUTE. H57 BELLVILLE - WORCESTER

FROM TAXI RANK AT BELLVILLE LEFT INTO CHARL MALAN STREET RIGHT INTO VOORTREKKER STREET LEFT INTO R300 KUILSRIVER NATIONAL ROAD RIGHT N1 PASS PAARL TILL FIRST ROBOT TILL WORCESTER TURN RIGHT INTO BRANDWEG ROAD ALONG RABIE AVENUE LEFT INTO TULBACH STREET TILL TAXI RANK AT THE CORNER OF BARING AND TULBACH STREET AT WORCESTER AND RETURN ALONG THE SAME ROUTE. K91 BELLVILLE - GEORGE

FROM BELLVILLE INTERCHANGE, RIGHT INTO VOORTREKKER ROAD, R300, N2, SOMERSET WEST, GRABOUW, CALEDON, HEIDELBERG, MOSSEL BAY TO GEORGE TAXI RANK AND RETURN ALONG THE SAME ROUTE. T7 BELLVILE - STERKSPRUIT

FROM BELLVILLE STATION TRANSPORT INTERCHANGE OFF BELLRAIL ROAD, LEFT INTO BELLRAIL ROAD, RIGHT INTO CHARL MALAN STREET, LEFT INTO VOORTREKKER ROAD, RIGHT INTO DURBAN ROAD (NO PICK UP AND DROP OFFS) RIGHT ONTO N1 OFF-RAMP ONTO THE N1, VIA PAARL, WORCESTER, LAINGSBURG, BEAUFORT WEST, THREE SISTERS, RICHMOND, HANOVER, VENTERSTAD, BURGERSDORP, ALIWAL NORTH TO STERKSPRUIT AND RETURN ALONG THE SAME ROUTE. T11 BELLVILLE - MATATIELE

FROM BELLVILLE STATION TRANSPORT INTERCHANGE OFF BELLRAIL ROAD, LEFT INTO BELLRAIL ROAD, RIGHT INTO CHARL MALAN STREET, LEFT INTO VOORTREKKER ROAD, RIGHT INTO DURBAN ROAD, (NO PICK UP AND DROP OFFS) RIGHT ONTO N1 OFF-RAMP ONTO N1, VIA PAARL, WORCESTER, LAINGSBURG, BEAUFORT WEST, THREE SISTERS, RICHMOND, HANOVER, MIDDELBURG, STEYNSBURG, MOLTENO, DORDRECHT, ELLIOT, UGIE, MACLEAR, MOUNT FLETCHER TO MATATIELE AND RETURN ALONG THE SAME ROUTE. T12 BELLVILLE - CALA

FROM BELLVILLE STATION TRANSPORT INTERCHANGE OFF BELLRAIL ROAD, LEFT INTO BELLRAIL ROAD, RIGHT INTO CHARL MALAN STREET, LEFT INTO VOORTREKKER ROAD, RIGHT INTO DURBAN ROAD, (NO PICK UP AND DROP OFFS) RIGHT ONTO N1 OFF-RAMP ONTO THE N1, VIA PAARL, WORCESTER, LAINGSBURG, BEAUFORT WEST, ABERDEEN, GRAAFF REINET, CRADOCK, TARKASTAD, QUEENSTOWN, LADY FRERE TO CALA AND RETURN ALONG THE SAME ROUTE. T13 BELLVILLE - WILLOWVALE

FROM BELLVILLE STATIONTRANSPORT INTERCHANGE OFF BELLRAIL ROAD, LEFT INTO BELLRAIL ROAD, RIGHT INTO CHARL MALAN STREET, LEFT INTO VOORTREKKER ROAD, RIGHT INTO DURBAN ROAD, (NO PICK UP AND DROP OFFS) RIGHT ONTO N1 OFF-RAMP ONTO THE N1, VIA PAARL, WORCESTER, LAINGSBURG, BEAUFORT WEST, ABERDEEN, GRAAFF REINET, CRADOCK, TARKASTAD, QUEENSTOWN, COFIMVABA, TSOMO, NGQAMKWE, CENTANE TO WILLOWVALE AND RETURN ALONG THE SAME ROUTE. T3 BELLVILLE - MATATIELE

FROM BELLVILLE STATION TRANSPORT INTERCHANGE OFF BELLRAIL ROAD, LEFT INTO BELLRAIL ROAD, RIGHT INTO CHARL MALAN STREET, LEFT INTO VOORTREKKER ROAD, RIGHT INTO DURBAN ROAD, (NO PICK UP AND DROP OFFS) RIGHT ONTO N1 OFF-RAMP ONTO THE N1 VIA PAARL, WORCESTER, LAINGSBURG, BEAUFORT WEST, ABERDEEN, GRAAFF REINET, MIDDELBURG, STEYNSBURG, MOLTENO,DORDRECHT, INDWE, ELLIOT, UGIE, MACLEAR, MOUNT FLETCHER TO MATATIELE AND RETURN ALONG THE SAME ROUTE. T4 BELLVILLE - MATATIELE

FROM BELLVILLE STATION TRANSPORT INTERCHANGE OFF BELLRAIL ROAD, LEFT INTO BELLRAIL ROAD, RIGHT INTO CHARL MALAN STREET, LEFT INTO VOORTREKKER ROAD, RIGHT INTO DURBAN ROAD, (NO PICK UP AND DROP OFFS) RIGHT ONTO N1 OFF-RAMP ONTO THE N1, VIA PAARL, WORCESTER, LAINGSBURG, BEAUFORT WEST, ABERDEEN, GRAAFF REINET, CRADOCK, TARKASTAD, QUEENSTOWN, LADY FRERE, CALA, ELLIOT, UGIE, MACLEAR, MOUNT FLETCHER TO MATATIELE AND RETURN ALONG THE SAME ROUTE. T5 BELLVILLE - UMTATA

FROM BELLVILLE STATION TRANSPORT INTERCHANGE OFF BELLRAIL ROAD, LEFT INTO

BELLRAIL ROAD, RIGHT INTO CHARL MALAN STREET, LEFT INTO VOORTREKKER ROAD, RIGHT INTO DURBAN ROAD, (NO PICK UP AND DROP OFFS) RIGHT ONTO N1 OFF-RAMP ONTO THE N1, VIA PAARL, WORCESTER, LAINGSBURG, BEAUFORT WEST, ABERDEEN, GRAAFF REINET, MIDDELBURG, STEYNSBURG, CRADOCK, SADA, QUEENSTOWN, LADY FRERE, COFIMVABA, TSOMO, ENGCOBO, DORDRECHT, INDWE, UGIE, MACLEAR, TSOLO, QUMBU, MOUNT FRERE, MOUNT FLETCHER, MATATIELE, KOKSTAD, PEARSTON, ADELAIDE, FORT BEAUFORT, ALICE, PEDDIE, KING WILLIAMSTOWN, EAST LONDON, BUTTERWORTH, CENTANE, IDUTYWA, WILLOWVALE TO UMTATA AND RETURN ALONG THE SAME ROUTE. T6 BELLVILLE - KING WILLIAMS TOWN

FROM BELLVILLE STATION TRANSPORT INTERCHANGE OFF BELLRAIL ROAD, LEFT INTO BELLRAIL ROAD, RIGHT INTO CHARL MALAN STREET, LEFT INTO VOORTREKKER ROAD, RIGHT INTO DURBAN ROAD, (NO PICK UP AND DROP OFFS) RIGHT ONTO N1 OFF-RAMP ONTO THE N1, VIA PAARL, WORCESTER, LAINGSBURG, BEAUFORT WEST, ABERDEEN, GRAAFF REINET, CRADOCK, TARKASTAD, QUEENSTOWN, CATHACART, STUTTERHEIM TO KING WILLIAMS TOWN AND RETURN ALONG THE SAME ROUTE. K90 BELLVILLE - KING WILLIAM'S TOWN

BELLVILLE - CHARL MALAN RIGHT VOORTREKKER ROAD LEFT R300 - RIGHT N1 PROCEED OVER N1 PAST PAARL, WORCESTER, DE DOORNS, TOUWSRIVER, LAINGSBURG, BEAUFORT WEST, RIGHT ONTO R61 PAST ABERDEEN, GRAAFF REINET, PROCEED PAST BEDFORD, ADELAIDE, FORT BEAUFORT, PROCEED OVER R63 TURN - LEFT HIGH STREET TO ALICE TAXI RANK. LEFT R63 TO KEISKAMMAHOEK TAXI RANK OPPOSITE POST OFFICE, PROCEED WITH R352 TO TANDALA, LEFT N2. PROCEED ALONG N2 RIGHT TO WELLINGTON STREET TO KING WILLIAM'S TOWN TAXI RANK AND RETURN ALONG THE SAME ROUTE. T8 BELLVILLE - LADY FRERE

FROM BELLVILLE SATION TRANSPORT INTERCHANGE OFF BELLRAIL ROAD, LEFT INTO BELLRAIL ROAD, RIGHT INTO CHARL MALAN STREET, LEFT INTO VOORTREKKER ROAD, RIGHT INTO DURBAN ROAD, (NO PICK UP AND DROP OFFS) RIGHT ONTO N1 OFF-RAMP ONTO THE N1, VIA PAARL, WORCESTER, LAINGSBURG, BEAUFORT WEST, ABERDEEN, GRAAFF REINET, CRADOCK, TARKASTAD, QUEENSTOWN TO LADY FRERE AND RETURN ALONG THE SAME ROUTE. T10 BELLVILLE - IDUTYWA

FROM BELLVILLE STATION TRANSPORT INTERCHANGE OFF BELLRAIL ROAD, LEFT INTO BELLRAIL ROAD, RIGHT INTO CHARL MALAN STREET, LEFT INTO VOORTREKKER ROAD, RIGHT INTO DURBAN ROAD, (NO PICK UP AND DROP OFFS) RIGHT ONTO N1 OFF-RAMP ONTO THE N1, VIA PAARL, WORCESTER, LAINGSBURG, BEAUFORT WEST, ABERDEEN, GRAAFF REINET, CRADOCK, TARKASTAD, QUEENSTOWN, COFIMVABA, TSOMO, NGQAMAKWE, BUTTERWORTH TO IDUTYWA AND RETURN ALONG THE SAME ROUTE. V89 BELLVILLE - VREDENDAL

FROM BELLVILLE STATION TRANSPORT INTERCHANGE OFF BELLRAIL ROAD, LEFT INTO BELLRAIL ROAD, RIGHT INTO CHARL MALAN STREET, LEFT INTO VOORTREKKER ROAD, RIGHT INTO DURBAN ROAD, (NO PICK UP & DROP OFFS) LEFT ONTO N1 OFF- RAMP ONTO THE N1, PROCEED ALONG THE N1 RIGHT ONTO N7 OFF-RAMP ONTO N7 PROCEED STRAIGHT ALONG THE N7 TOWARDS MALMESBURY, MOORREESBURG, PIKETBERG, CITRUSDAL, CLANWILLIAMS TOWN, KLAWER TO VREDENDAL AND RETURN ALONG THE SAME ROUTE.

U61 BELLVILLE - BONNIEVALE

FROM BELLVILLE STATION TRANSPORT, LEFT INTO BELLRAIL ROAD, RIGHT CHARL MALAN, LEFT INTO VOORTREKKER ROAD, RIGHT INTO DURBAN ROAD, RIGHT ONTO N1 OFF - RAMP ONTO N1 PROCEED STRAIGHT ALONG THE N1 TO PAARL, WORCESTER, ROBERTSON PAST ASHTON TURN RIGHT TO BONNIEVALE AND RETURN ALONG THE SAME ROUTE.

U64 BELLVILLE - DURBAN

FROM BELLVILLE STATION TRANSPORT, LEFT INTO BELLRAIL ROAD, RIGHT CHARL MALAN, LEFT INTO VOORTREKKER ROAD, RIGHT INTO DURBAN ROAD, RIGHT ONTO N1 OFF - RAMP ONTO N1 PROCEED STRAIGHT ALONG THE N1 TO PAARL, WORCESTER, LAINGSBURG, BEAUFORT WEST, RICHMOND, HANOVER, MIDDELBURG, STEYNSBURG, MOLTENO, DODRECHT, INDWE, ELLIOT, UGIE, MACLEAR, MOUNT FLETCHER, MATATIELE, KOKSTAD TO DURBAN AND RETURN ALONG THE SAME ROUTE. T16 BELLVILLE - PORT ELIZABETH FROM BELLVILLE STATION TRANSPORT INTERCHANGE OFF BELLRAIL ROAD, LEFT INTO BELLRAIL ROAD, RIGHT INTO CHARL MALAN STREET, LEFT INTO VOORTREKKER ROAD, RIGHT INTO DURBAN ROAD, (NO PICK UP AND DROP OFFS) RIGHT ONTO N1 OFF-RAMP ONTO THE N1, VIA PAARL, WORCESTER, ASHTON, SWELLENDAM, HEIDELBERG, GEORGE, KNYSNA, PLETTENBERG BAY TO PORT ELIZABETH AND RETURN ALONG THE SAME ROUTE. T14 BELLVILLE - UMTATA

FROM BELLVILLE STATION TRANSPORT INTERCHANG OFF BELLRAIL ROAD, LEFT INTO BELLRAIL ROAD, RIGHT INTO CHARL MALAN STREET, LEFT INTO VOORTREKKER ROAD, RIGHT INTO DURBAN ROAD, (NO PICK UP AND DROP OFFS) RIGHT ONTO N1 OFF-RAMP ONTO THE N1, VIA PAARL, WORCESTER, LAINGSBURG, BEAUFORT WEST, ABERDEEN, GRAAFF REINET, CRADOCK, TARKASTAD, QUEENSTOWN, COFIMVABA, TSOMO, NGQAMAKWE, CENTANE, WILLOWVALE, IDUTYWA, ELLIOTDALE, MQANDULI TO UMTATA AND RETURN ALONG THE SAME ROUTE. U58 BELLVILLE - VILLIERSDORP

FROM BELLVILLE STATION TRANSPORT, RIGHT INTO BELLRAIL ROAD, LEFT INTO ROBERT SOBUKWE ROAD, RIGHT INTO VOORTREKKER ROAD WHICH BECOMES STRAND ROAD, WHICH BECOMES VAN RIEBEECK ROAD (R102) LEFT ONTO THE N2 PROCEED STRAIGHT ALONG THE N2 TO GRABOUW TO VILLIERSDORP AND RETURN ALONG THE SAME ROUTE. N88 BELLVILLE - WORCESTER VIA ASHTON

FROM BELLVILLE INTERCHANGE, VOORTREKKER, RIGHT DURBAN ROAD VIA N1, PAARL, WORCESTER, ROBERTSON, MONTAGUE TO ASHTON TAXI RANK AND RETURN ALONG THE SAME ROUTE.

W97 BELLVILLE - NOMZAMO VIA N2, (R300)

FROM BELLVILLE PUBLIC TRANSPORT INTERCHANGE, RIGHT CHARL MALAN STREET, RIGHT INTO VOORTREKKER ROAD (R102), WHICH BECOME STRAND ROAD (R102), TURN RIGHT ONTO R300) OFF-RAMP ONTO KUILSRIVER ROAD (R300), PROCEED STRAIGHT ALONG KUILS RIVER ROAD (R300), LEFT ONTO THE N2, PROCEED STRAIGHT ALONG THE N2, TURN RIGHT INTO HLATHI DRIVE, LEFT INTO SOLOMON STREET. WHICH BECOMES MICHAEL STREET, PROCEED STRAIGHT ALONG MICHAEL STREET TO NOMZAMO PUBLIC TRANSPORT INTERCHANGE SITUATED C/O MICHAEL AND MANENGELE ROAD, INTERCHANGE AND RETURN ALONG THE SAME ROUTE. 397 GUGULETU - WYNBERG

FROM TAXI RANK IN GUGULETU ONTO NY 1, ALONG NY 1 TO LANSDOWNE ROAD, AROUND WETTON CIRCLE, INTO WETTON ROAD, ALONG WETTON ROAD, OVER ROSMEAD AVENUE, LEFT INTO MORON ROAD TO TAXI RANK IN WYNBERG AND RETURN AS FOLLOWS: INTO CHURCH STREET, RIGHT INTO EGHAM ROAD, RIGHT INTO WETTON ROAD, AROUND WETTON CIRCLE, INTO LANSDOWNE ROAD, ONTO NY 1.

OP.8374815. (2) MONEYLINE 1275 ID NO 199801455823. (3) DISTRICT: CAPE TOWN. POSTAL ADDRESS: P O BOX 7751, ROGGEBAAI, CAPE TOWN, 8012. (4) NEW APPLICATION. (5) 1 X 7 PASSENGERS. (6) THE CONVEYANCE OF OTHER. (7) AUTHORITY: CHARTER

FROM PICK UP POINTS WITHIN A RADIUS OF 35 KILOMETRES FROM PLACE OF BUSINESS SITUATED AT NO 26 PAARDEN EILAND ROAD, PAARDEN EILAND TO POINTS WITHIN THE REPUBLIC OF SOUTH AFRICA AND RETURN.

OP.8374816. (2) MONEYLINE 1275 ID NO 199801455823. (3) DISTRICT: CAPE TOWN. POSTAL ADDRESS: P O BOX 7751, ROGGEBAAI, CAPE TOWN, 8012. (4) NEW APPLICATION. (5) 1 X 7 PASSENGERS. (6) THE CONVEYANCE OF OTHER. (7) AUTHORITY: CHARTER

FROM PICK UP POINTS WITHIN A RADIUS OF 35 KILOMETRES FROM PLACE OF BUSINESS SITUATED AT NO 26 PAARDEN EILAND ROAD, PAARDEN EILAND TO POINTS WITHIN THE REPUBLIC OF SOUTH AFRICA AND RETURN.

OP.8374817. (2) MONEYLINE 1275 ID NO 199801455823. (3) DISTRICT: CAPE TOWN. POSTAL ADDRESS: P O BOX 7751, ROGGEBAAI, CAPE TOWN, 8012. (4) NEW APPLICATION. (5) 1 X 5 PASSENGERS. (6) THE CONVEYANCE OF OTHER. (7) AUTHORITY: CHARTER

FROM PICK UP POINTS WITHIN A RADIUS OF 35 KILOMETRES FROM PLACE OF BUSINESS

SITUATED AT NO 26 PAARDEN EILAND ROAD, PAARDEN EILAND TO POINTS WITHIN THE REPUBLIC OF SOUTH AFRICA AND RETURN.

OP.8374822. (2) JOHNSON GEORGE G ID NO 4912135423087. (3) DISTRICT: SWELLENDAM. POSTAL ADDRESS: P O BOX 226, BONNIEVALE, 6730. (4) NEW APPLICATION. (5) 1 X 16 PASSENGERS. (6) THE CONVEYANCE OF OTHER. (7) AUTHORITY: CHARTER

FROM PICK UP POINTS WITHIN A RADIUS OF 50 KILOMETRES FROM PLACE OF BUSINESS SITUATED AT PANORAMA, LOUISIANA, BONNIEVALE TO POINTS WITHIN THE REPUBLIC OF SOUTH AFRICA AND RETURN.

OP.8374824. (2) NKHAHLE MANTOA MARIA MM ID NO 6110280211088. (3) DISTRICT: BELLVILLE. POSTAL ADDRESS: 59 8TH AVENUE, BELMONT, KRAAIFONTEIN, 7570. (4) ADDITIONAL AUTHORITY, PERMIT NO. 1586892/4 FROM NKHAHLE MANTOA MARIA MM (13 X PASSENGERS, DISTRICT: BELLVILLE). (5) 1 X 13 PASSENGERS. (6) THE CONVEYANCE OF TAXI PASSENGERS. (7) AUTHORITY:

Permit No. 1586892/4 ADDITIONAL AUTHORITY

K92 BELLVILLE - STELLENBOSCH

FROM BELLVILLE INTERCHANGE LEFT INTO MODDERDAM ROAD, RIGHT INTO VOORTREKKER ROAD, THAT BECOMES STRAND STREET, LEFT INTO LABELLA ROAD, RIGHT INTO BOTTELARY ROAD, RIGHT INTO R304, JOINS BIRD ROAD, TO TAXI RANK AND RETURN ALONG THE SAME ROUTE. T5 BELLVILLE - UMTATA

FROM BELLVILLE STATION TRANSPORT INTERCHANGE OFF BELLRAIL ROAD, LEFT INTO BELLRAIL ROAD, RIGHT INTO CHARL MALAN STREET, LEFT INTO VOORTREKKER ROAD, RIGHT INTO DURBAN ROAD, (NO PICK UP AND DROP OFFS) RIGHT ONTO N1 OFF-RAMP ONTO THE N1, VIA PAARL, WORCESTER, LAINGSBURG, BEAUFORT WEST, ABERDEEN, GRAAFF REINET, MIDDELBURG, STEYNSBURG, CRADOCK, SADA, QUEENSTOWN, LADY FRERE, COFIMVABA, TSOMO, ENGCOBO, DORDRECHT, INDWE, UGIE, MACLEAR, TSOLO, QUMBU, MOUNT FRERE, MOUNT FLETCHER, MATATIELE, KOKSTAD, PEARSTON, ADELAIDE, FORT BEAUFORT, ALICE, PEDDIE, KING WILLIAMSTOWN, EAST LONDON, BUTTERWORTH, CENTANE, IDUTYWA, WILLOWVALE TO UMTATA AND RETURN ALONG THE SAME ROUTE. T14 BELLVILEE - UMTATA

FROM BELLVILLE STATION TRANSPORT INTERCHANG OFF BELLRAIL ROAD, LEFT INTO BELLRAIL ROAD, RIGHT INTO CHARL MALAN STREET, LEFT INTO VOORTREKKER ROAD, RIGHT INTO DURBAN ROAD, (NO PICK UP AND DROP OFFS) RIGHT ONTO N1 OFF-RAMP ONTO THE N1, VIA PAARL, WORCESTER, LAINGSBURG, BEAUFORT WEST, ABERDEEN, GRAAFF REINET, CRADOCK, TARKASTAD, QUEENSTOWN, COFIMVABA, TSOMO, NGQAMAKWE, CENTANE, WILLOWVALE, IDUTYWA, ELLIOTDALE, MQANDULI TO UMTATA AND RETURN ALONG THE SAME ROUTE. T8 BELLVILLE - LADY FRERE

FROM BELLVILLE STATION TRANSPORT INTERCHANGE OFF BELLRAIL ROAD, LEFT INTO BELLRAIL ROAD, RIGHT INTO CHARL MALAN STREET, LEFT INTO VOORTREKKER ROAD, RIGHT INTO DURBAN ROAD, (NO PICK UP AND DROP OFFS) RIGHT ONTO N1 OFF-RAMP ONTO THE N1, VIA PAARL, WORCESTER, LAINGSBURG, BEAUFORT WEST, ABERDEEN, GRAAFF REINET, CRADOCK, TARKASTAD, QUEENSTOWN TO LADY FRERE AND RETURN ALONG THE SAME ROUTE. T12 BELLVILLE - CALA

112 BELLVILLE - CAL

FROM BELLVILLE STATION TRANSPORT INTERCHANGE OFF BELLRAIL ROAD, LEFT INTO BELLRAIL ROAD, RIGHT INTO CHARL MALAN STREET, LEFT INTO VOORTREKKER ROAD, RIGHT INTO DURBAN ROAD, (NO PICK UP AND DROP OFFS) RIGHT ONTO N1 OFF-RAMP ONTO THE N1, VIA PAARL, WORCESTER, LAINGSBURG, BEAUFORT WEST, ABERDEEN, GRAAF REINET, CRADOCK, TARKASTAD, QUEENSTOWN, LADY FRERE TO CALA AND RETURN ALONG THE SAME ROUTE. T10 BELLVILLE - IDUTYWA

FROM BELLVILLE STATION TRANSPORT INTERCHANGE OFF BELLRAIL ROAD, LEFT INTO BELLRAIL ROAD, RIGHT INTO CHARL MALAN STREET, LEFT INTO VOORTREKKER ROAD, RIGHT INTO DURBAN ROAD, (NO PICK UP AND DROP OFFS) RIGHT ONTO N1 OFF-RAMP ONTO THE N1, VIA PAARL, WORCESTER, LAINGSBURG, BEAUFORT WEST, ABERDEEN, GRAAFF REINET, CRADOCK, TARKASTAD, QUEENSTOWN, COFIMVABA, TSOMO, NGQAMAKWE, BUTTERWORTH TO IDUTYWA AND RETURN ALONG THE SAME ROUTE. G30 BELLVILLE - UMTATA

FROM TAXI RANK AT BELLVILLE, IN CHARL MALAN STREET, RIGHT INTO VOORTREKKER STREET, LEFT INTO R300, RIGHT IN N1, ALONG N1 TO BEAUFORT WEST, RIGHT IN R61, ALONG R61 TO ABERDEEN, LEFT IN R57 TO GRAAFF-REINET, RIGHT IN R62, IN R61 TO TAXI RANK IN UMTATA AND BACK ON THE SAME ROUTE. T7 BELLVILLE - STERKSPRUIT

FROM BELLVILLE STATION TRANSPORT INTERCHANGE OFF BELLRAIL ROAD, LEFT INTO BELLRAIL ROAD, RIGHT INTO CHARL MALAN STREET, LEFT INTO VOORTREKKER ROAD, RIGHT INTO DURBAN ROAD, (NO PICK UP AND DROP OFFS) RIGHT ONTO N1 OFF-RAMP ONTO THE N1, VIA PAARL, WORCESTER, LAINGSBURG, BEAUFORT WEST, THREE SISTERS, RICHMOND, HANOVER, VENTERSTAD, BURGERSDORP, ALIWAL NORTH TO STERKSPRUIT AND RETURN ALONG THE SAME ROUTE. T16 BELLVILLE - PORT ELIZABETH

FROM BELLVILLE STATION TRANSPORT INTERCHANGE OFF BELLRAIL ROAD, LEFT INTO BELLRAIL ROAD, RIGHT INTO CHARL MALAN STREET, LEFT INTO VOORTREKKER ROAD, RIGHT INTO DURBAN ROAD, (NO PICK UP AND DROP OFFS) RIGHT ONTO N1 OFF-RAMP ONTO THE N1, VIA PAARL, WORCESTER, ASHTON, SWELLENDAM, HEIDELBERG, GEORGE, KNYSNA, PLETTENBERG BAY TO PORT ELIZABETH AND RETURN ALONG THE SAME ROUTE. T6 BELLVILLE - KING WILLIAMS TOWN

FROM BELLVILLE STATION TRANSPORT INTERCHANGE OFF BELLRAIL ROAD, LEFT INTO BELLRAIL ROAD, RIGHT INTO CHARL MALAN STREET, LEFT INTO VOORTREKKER ROAD, RIGHT INTO DURBAN ROAD, (NO PICK UP AND DROP OFFS) RIGHT ONTO N1 OFF-RAMP ONTO THE N1, VIA PAARL, WORCESTER, LAINGSBURG, BEAUFORT WEST, ABERDEEN, GRAAFF REINET, CRADOCK, TARKASTAD, QUEENSTOWN, CATHACART, STUTTERHEIM TO KING WILLIAMS TOWN AND RETURN ALONG THE SAME ROUTE. K90 BELLVILLE - KING WILLIAM'S TOWN

FROM BELLVILLE - INTERCHANGE INTO CHARL MALAN (RT) VOORTREKKER ROAD (LT) R300 - (RT) N1 PROCEED OVER N1 PAST PAARL, WORCESTER, DE DOORNS, TOUWSRIVER, LAINGSBURG, BEAUFORT WEST, (RT) INTO R61 PAST ABERDEEN, GRAAFF REINET, PROCEED PAST BEDFORD, ADELAIDE, FORT BEAUFORT, PROCEED OVER R63 TURN - (LT) HIGH STREET TO ALICE TAXI RANK. (LT) R63 TO KEISKAMMAHOEK TAXI RANK OPPOSITE POST OFFICE, PROCEED WITH R352 TO TANDALA - (LT) N2. PROCEED ALONG N2 (RT) TO WELLINGTON STREET TO KING WILLIAM'S TOWN TAXI RANK AND RETURN ALONG THE SAME ROUTE. U64 BELLVILLE - DURBAN

FROM BELLVILLE STATION TRANSPORT, LEFT INTO BELLRAIL ROAD, RIGHT CHARL MALAN, LEFT INTO VOORTREKKER ROAD, RIGHT INTO DURBAN ROAD, RIGHT ONTO N1 OFF - RAMP ONTO N1 PROCEED STRAIGHT ALONG THE N1 TO PAARL, WORCESTER, LAINCSPURG, REALEORT WEST, RICHMOND, HANOVER, MIDDEL RUBC, STEXNSPURG

OFF - RAMP ONTO N1 PROCEED STRAIGHT ALONG THE N1 TO PAARL, WORCESTER, LAINGSBURG, BEAUFORT WEST, RICHMOND, HANOVER, MIDDELBURG, STEYNSBURG, MOLTENO, DODRECHT, INDWE, ELLIOT, UGIE, MACLEAR, MOUNT FLETCHER, MATATIELE, KOKSTAD TO DURBAN AND RETURN ALONG THE SAME ROUTE. U63 BELLVILLE - POLOKWANE

FROM BELLVILLE STATION TRANSPORT, LEFT INTO BELLRAIL ROAD, RIGHT CHARL MALAN, LEFT INTO VOORTREKKER ROAD, RIGHT INTO DURBAN ROAD, RIGHT ONTO N1 OFF - RAMP ONTO N1 PROCEED STRAIGHT ALONG THE N1 TO PAARL, WORCESTER, LAINGSBURG, BEAUFORT WEST, THREE SISTERS, RICHMOND, HANOVER, COLESBURG, BLOEMFONTEIN, KROONSTAD, JOHANNESBURG, PRETORIA TO POLOKWANE AND RETURN ALONG THE SAME ROUTE. V89 BELLVILLE - VREDENDAL

FROM BELLVILLE STATION TRANSPORT INTERCHANGE OFF BELLRAIL ROAD, LEFT INTO BELLRAIL ROAD, RIGHT INTO CHARL MALAN STREET, LEFT INTO VOORTREKKER ROAD, RIGHT INTO DURBAN ROAD, (NO PICK UP & DROP OFFS) LEFT ONTO N1 OFF- RAMP ONTO THE N1, PROCEED ALONG THE N1 RIGHT ONTO N7 OFF-RAMP ONTO N7 PROCEED STRAIGHT ALONG THE N7 TOWARDS MALMESBURY, MOORREESBURG, PIKETBERG, CITRUSDAL, CLANWILLIAMS TOWN, KLAWER TO VREDENDAL AND RETURN ALONG THE SAME ROUTE.

U58 BELLVILLE - VILLIERSDORP

FROM BELLVILLE STATION TRANSPORT, RIGHT INTO BELLRAIL ROAD, LEFT INTO ROBERT SOBUKWE ROAD, RIGHT INTO VOORTREKKER ROAD WHICH BECOMES STRAND ROAD, WHICH BECOMES VAN RIEBEECK ROAD (R102) LEFT ONTO THE N2 PROCEED STRAIGHT ALONG THE N2 TO GRABOUW TO VILLIERSDORP AND RETURN ALONG THE SAME ROUTE. T11 BELLVILLE - MATATIELE

FROM BELLVILLE STATION TRANSPORT INTERCHANGE OFF BELLRAIL ROAD, LEFT INTO BELLRAIL ROAD, RIGHT INTO CHARL MALAN STREET, LEFT INTO VOORTREKKER ROAD, RIGHT INTO DURBAN ROAD, (NO PICK UP AND DROP OFFS) RIGHT ONTO N1 OFF-RAMP ONTO THE N1, VIA PAARL, WORCESTER, LAINGSBURG, BEAUFORT WEST, THREE SISTERS, RICHMOND, HANOVER, MIDDELBURG, STEYNSBURG, MOLTENO, DORDRECHT, ELLIOT, UGIE, MACLEAR, MOUNT FLETCHER TO MATATIELE AND RETURN ALONG THE SAME ROUTE.

T3 BELLVILLE - MATATIELE

FROM BELLVILLE STATION TRANSPORT INTERCHANGE OFF BELLRAIL ROAD, LEFT INTO BELLRAIL ROAD, RIGHT INTO CHARL MALAN STREET, LEFT INTO VOORTREKKER ROAD, RIGHT INTO DURBAN ROAD, (NO PICK UP AND DROP OFFS) RIGHT ONTO N1 OFF-RAMP ONTO THE N1 VIA PAARL, WORCESTER, LAINGSBURG, BEAUFORT WEST, ABERDEEN, GRAAFF REINET, MIDDELBURG, STEYNSBURG, MOLTENO, DORDRECHT, INDWE, ELLIOT, UGIE, MACLEAR, MOUNT FLETCHER TO MATATIELE AND RETURN ALONG THE SAME ROUTE. T4 BELLVILLE - MATATIELE

FROM BELLVILLE STATION TRANSPORT INTERCHANGE OFF BELLRAIL ROAD, LEFT INTO BELLRAIL ROAD, RIGHT INTO CHARL MALAN STREET, LEFT INTO VOORTREKKER ROAD, RIGHT INTO DURBAN ROAD, (NO PICK UP AND DROP OFFS) RIGHT ONTO N1 OFF-RAMP ONTO THE N1, VIA PAARL, WORCESTER, LAINGSBURG, BEAUFORT WEST, ABERDEEN, GRAAFF REINET, CRADOCK, TARKASTAD, QUEENSTOWN, LADY FRERE, CALA, ELLIOT, UGIE, MACLEAR, MOUNT FLETCHER TO MATATIELE AND RETURN ALONG THE SAME ROUTE. T5 BELLVILLE - UMTATA

FROM BELLVILLE STATION TRANSPORT INTERCHANGE OFF BELLRAIL ROAD, LEFT INTO BELLRAIL ROAD, RIGHT INTO CHARL MALAN STREET, LEFT INTO VOORTREKKER ROAD, RIGHT INTO DURBAN ROAD, (NO PICK UP AND DROP OFFS) RIGHT ONTO N1 OFF-RAMP ONTO THE N1, VIA PAARL, WORCESTER, LAINGSBURG, BEAUFORT WEST, ABERDEEN, GRAAFF REINET, MIDDELBURG, STEYNSBURG, CRADOCK, SADA, QUEENSTOWN, LADY FRERE, COFIMVABA, TSOMO, ENGCOBO, DORDRECHT, INDWE, UGIE, MACLEAR, TSOLO, QUMBU, MOUNT FRERE, MOUNT FLETCHER, MATATIELE, KOKSTAD, PEARSTON, ADELAIDE, FORT BEAUFORT, ALICE, PEDDIE, KING WILLIAMSTOWN, EAST LONDON, BUTTERWORTH, CENTANE, IDUTYWA, WILLOWVALE TO UMTATA AND RETURN ALONG THE SAME ROUTE. T13 BELLVILLE - WILLOWVALE

FROM BELLVILLE STATION TRANSPORT INTERCHANGE OFF BELLRAIL ROAD, LEFT INTO BELLRAIL ROAD, RIGHT INTO CHARL MALAN STREET, LEFT INTO VOORTREKKER ROAD, RIGHT INTO DURBAN ROAD, (NO PICK UP AND DROP OFFS) RIGHT ONTO N1 OFF-RAMP ONTO THE N1, VIA PAARL, WORCESTER, LAINGSBURG, BEAUFORT WEST, ABERDEEN, GRAAF REINET, CRADOCK, TARKASTAD, QUEENSTOWN, COFIMVABA, TSOMO, NGQAMAKWE, CENTANE TO WILLOWVALE AND RETURN ALONG THE SAME ROUTE. N73 BELLVILLE - DU NOON

FROM BELLVILLE TAXI RANK INTO CHARL MALAN LEFT INTO VOORTREKKER RIGHT INTO DURBAN ROAD INTO FRANS CONRADIE INTO MCINTYRE, INTO PLATTEKLOOF ROAD INTO POTSDAM INTO DU NOON TAXI RANK AND RETURN ALONG THE SAME ROUTE. F43 BELLVILLE - ATLANTIS

FROM TAXI RANK AT BELLVILLE RAILWAY STATION BELLVILLE, INTO SOUTH ROAD, RIGHT INTO DURBAN ROAD, ALONG DURBAN ROAD WHICH BECOMES WILLIE VAN SCHOOR ROAD, ALONG WILLIE VAN SCHOOR ROAD WHICH BECOMES DURBANVILLE ROAD, ALONG DURBANVILLE ROAD, AT CIRCLE IN DURBANVILLE INTO KOEBERG ROAD, INTO ADDERLEY STREET, INTO R304, ALONG R304 TO ATLANTIS, LEFT INTO REYGERSDAL ROAD, RIGHT INTO WESFLEUR CIRCLE, LEFT INTO TAXI RANK AT WESFLEUR ATLANTIS AND RETURN ALONG THE SAME ROUTE. Q74 BELLVILLE - CERES

FROM BELLVILLE TAXI RANK CHARL MALAN ROAD, VOORTREKKER ROAD, R300, N1, KLAPMUTS ROAD TO WELLINGTON ROAD, R303 PAST HERMON, TULBAGH, WOLSELY TO

CERES AND RETURN ALONG THE SAME ROUTE. DROP OFF ONLY. K91 BELLVILLE - GEORGE

FROM BELLVILLE INTERCHANGE, RIGHT INTO VOORTREKKER ROAD, R300, N2, SOMERSET WEST, GRABOUW, CALEDON, HEIDELBERG, MOSSEL BAY TO GEORGE TAXI RANK AND RETURN ALONG THE SAME ROUTE. H56 BELLVILLE - HERMANUS

FROM TAXI RANK AT BELLVILLE CHARL MALAN STREET RIGHT INTO VOORTREKKER STREET RIGHT INTO R300 LEFT INTO N2 ALONG N2 TO SOMERSET WEST, GRABOUW, BOTRIVER LEFT INTO HAWSTON, ZWELIHLENA HERMANUS TAXI RANK AND RETURN ALONG THE SAME ROUTE. H57 BELLVILLE - WORCESTER

FROM TAXI RANK AT BELLVILLE LEFT INTO CHARL MALAN STREET RIGHT INTO VOORTREKKER STREET LEFT INTO R300 KUILSRIVER NATIONAL ROAD RIGHT N1 PASS PAARL TILL FIRST ROBOT TILL WORCESTER TURN RIGHT INTO BRANDWEG ROAD ALONG RABIE AVENUE LEFT INTO TULBACH STREET TILL TAXI RANK AT THE CORNER OF BARING AND TULBACH STREET AT WORCESTER AND RETURN ALONG THE SAME ROUTE. N88 BELLVILLE - ROBERTSON VIA ASHTON

FROM BELLVILLE INTERCHANGE, VOORTREKKER, RIGHT DURBAN ROAD VIA N1, PAARL, WORCESTER, ROBERTSON, MONTAGUE TO ASHTON TAXI RANK AND RETURN ALONG THE SAME ROUTE. R94 BELLVILLE - ROBERTSON

FROM BELLVILLE STATION TRANSPORT INTERCHANGE OFF BELLRAIL ROAD, LEFT INTO BELLRAIL ROAD, RIGHT INTO CHARL MALAN STREET, LEFT INTO VOORTREKKER ROAD, RIGHT INTO DURBAN ROAD (NO PICK UP & DROP OFFS) RIGHT ONTO N1 OFF-RAMP ONTO THE N1 VIA HOOG STREET, LEFT INTO HOOG STREET VIA WORCESTER VIA R60 RIGHT INTO ROBERTSON TAXI RANK AND RETURN ALONG THE SAME ROUTE. U61 BELLVILLE - BONNIEVALE

FROM BELLVILLE STATION TRANSPORT, LEFT INTO BELLRAIL ROAD, RIGHT CHARL MALAN, LEFT INTO VOORTREKKER ROAD, RIGHT INTO DURBAN ROAD, RIGHT ONTO N1 OFF - RAMP ONTO N1 PROCEED STRAIGHT ALONG THE N1 TO PAARL, WORCESTER, ROBERTSON PAST ASHTON TURN RIGHT TO BONNIEVALE AND RETURN ALONG THE SAME ROUTE.

OP.8374825. (2) JACOBS DENVER D ID NO 8301135146086. (3) DISTRICT: WYNBERG. POSTAL ADDRESS: 3 OAKWOOD STREET, BONTEHEUWEL, BONTEHEUWEL, 7764. (4) NEW APPLICATION. (5) 1 X 16 PASSENGERS. (6) THE CONVEYANCE OF OTHER. (7) AUTHORITY: STAFF

THE CONVEYANCE OF STAFF FROM THEIR RESIDENCES SITUATED IN MITCHELLS PLAIN, KHAYELISHA, STRAND, PHILLIPI, MANENBERG, GUGULETU AND LOSTCITY TO TELLY PERFORMANCE CENTRE, MIRAGE HOTEL AND AMAZING VOUCHERS AND RETURN. TIME TABLE

PICK UP 04H30 - 17H00 DROP OFF 07H45 - 19H00

OP.8374826. (2) RUSTIN GEORGE R ID NO 8305065179082. (3) DISTRICT: WYNBERG. POSTAL ADDRESS: 14 LE MUR STREET, EASTRIDGE, MITCHELL'S PLAIN, 7785. (4) NEW APPLICATION. (5) 1 X 15 PASSENGERS. (6) THE CONVEYANCE OF OTHER. (7) AUTHORITY: SCHOLAR

THE CONVEYANCE OF LEARNERS FROM THEIR RESIDENCES SITUATED IN MITCHELLS PLAIN TO THEIR RESPECTIVE SCHOOL NAMELY A.Z.BERMAN PRIMARY AND RETURN. TIMETABLE:

MORNING: 06:30 - 09:00 AFTERNOON: 12:00 - 17:00 STAFF

THE CONVEYANCE OF STAFF FROM THEIR RESIDENCES SITUATED IN LANGA, GUGULETHU, PHILLIPI, SAMORA AND KHAYELITSHA TO THEIR PLACE OF EMPLOYMENT NAMELY OCEAN

BASKET AND RETURN. TIMETABLE: MORNING: 06H00 UNTIL 14H00 AFTERNOON: 14H00 UNTIL 22H00 NIGHT : 22H00 UNTIL 06H00 CHARTER FROM PICK UP POINTS WITHIN A RADIUS OF 50 KILOMETRES FROM PLACE OF BUSINESS SITUATED AT NO 14 LEMUR STREET, EASTRIDGE, MITCHELLS PLAIN TO POINTS WITHIN THE REPUBLIC OF SOUTH AFRICA AND RETURN. OP.8374828. (2) RUSTIN GEORGE R ID NO 8305065179082. (3) DISTRICT: WYNBERG. POSTAL ADDRESS: 14 LE MUR STREET, EASTRIDGE, MITCHELL'S PLAIN, 7785. (4) NEW APPLICATION. (5) 1 X 15 PASSENGERS. (6) THE CONVEYANCE OF OTHER. (7) AUTHORITY: SCHOLAR THE CONVEYANCE OF LEARNERS FROM THEIR RESIDENCES SITUATED IN MITCHELLS PLAIN TO THEIR RESPECTIVE SCHOOL NAMELY A.Z.BERMAN PRIMARY AND RETURN. TIMETABLE: MORNING: 06:30 - 09:00 AFTERNOON: 12:00 - 17:00 STAFF THE CONVEYANCE OF STAFF FROM THEIR RESIDENCES SITUATED IN LANGA, GUGULETHU, PHILLIPI, SAMORA AND KHAYELITSHA TO THEIR PLACE OF EMPLOYMENT NAMELY OCEAN BASKET AND RETURN. TIMETABLE: 06H00 UNTIL 14H00 MORNING: AFTERNOON: 14H00 UNTIL 22H00 NIGHT : 22H00 UNTIL 06H00 CHARTER FROM PICK UP POINTS WITHIN A RADIUS OF 50 KILOMETRES FROM PLACE OF BUSINESS SITUATED AT NO 14 LEMUR STREET, EASTRIDGE, MITCHELLS PLAIN TO POINTS WITHIN THE REPUBLIC OF SOUTH AFRICA AND RETURN. OP.8374829. (2) HENDRICKS INSHAAF HI ID NO 8511050029089. (3) DISTRICT: WYNBERG. POSTAL ADDRESS: 109 AGAPANTHUS STREET, LENTERGEUR, MITCHELS PLAIN, 7785 C/O KHAYA KENQA CATA LANGA MOMBRAY, 34 JUNGLE WALK, LANGA, 7455. (4) NEW APPLICATION. (5) 1 X 16 PASSENGERS. (6) THE CONVEYANCE OF OTHER. (7) AUTHORITY: CHARTER FROM PICK UP POINTS WITHIN A RADIUS OF 50 KILOMETRES FROM PLACE OF BUSINESS SITUATED AT NO 109 AGAPANTHUS STREET, LENTEGEUR, MITCHELLS PLAIN TO POINTS WITHIN THE REPUBLIC OF SOUTH AFRICA AND RETURN. OP.8374830. (2) GXONO NCIMUSA FELICIA GNF ID NO 6702220325083. (3) DISTRICT: WYNBERG. POSTAL ADDRESS: 21 SETH STREET, HAZELDINE, PHILLIPI, 7750 C/O KHAYA KENQA CATA LANGA MOMBRAY, 34 JUNGLE WALK, LANGA, 7455. (4) NEW APPLICATION. (5) 1 X 16 PASSENGERS. (6) THE CONVEYANCE OF OTHER. (7) AUTHORITY: CHARTER FROM PICK UP POINTS WITHIN A RADIUS OF 50 KILOMETRES FROM PLACE OF BUSINESS SITUATED AT NO 21 SETH STREET, HEZELDINE, PHILLIPI TO POINTS WITHIN THE REPUBLIC OF SOUTH AFRICA AND RETURN. OP.8374831. (2) KHOBO SHEDI S ID NO 4808045242080. (3) DISTRICT: KUILSRIVIER. POSTAL ADDRESS: P O BOX 3680, GÉORGE INDUSTRIA, GEORGE, 6530 C/O KHAYA KENQA CATA LANGA MOMBRAY, 34 JUNGLE WALK, LANGA, 7455. (4) NEW APPLICATION. (5) 1 X 23 PASSENGERS. (6) THE CONVEYANCE OF OTHER. (7) AUTHORITY: CHARTER FROM PICK UP POINTS WITHIN A RADIUS OF 50 KILOMETRES FROM PLACE OF BUSINESS SITUATED AT NO 75 AFRAM, DELFT TO POINTS WITHIN THE REPUBLIC OF SOUTH

OP.8374832. (2) VUYANI NJWAYI VN ID NO 7601215493089. (3) DISTRICT: WYNBERG. POSTAL ADDRESS: 19519 NDABAMBI ROAD, BROWNS FARM, PHILLIPI, 7785 C/O KHAYA KENQA CATA LANGA MOMBRAY, 34

AFRICA AND RETURN.

JUNGLE WALK, LANGA, 7455. (4) NEW APPLICATION. (5) 1 X 16 PASSENGERS. (6) THE CONVEYANCE OF OTHER. (7) AUTHORITY: CHARTER SERVICE FROM PICK UP POINTS WITHIN A RADIUS OF 40 KILOMETRES FROM PLACE OF BUSINESS WHICH IS SITUATED AT NO 19579 NDABAMBI ROAD BROWN FARM PHILLIPI TO POINTS WITHIN THE REPUBLIC OF SOUTH AFRICA AND RETURN ALONG THE SAME ROUTE. OP.8374840. (2) JOHNSON GEORGE G ID NO 4912135423087. (3) DISTRICT: SWELLENDAM. POSTAL ADDRESS: P O BOX 226, BONNIEVALE, 6730. (4) NEW APPLICATION. (5) 1 X 16 PASSENGERS. (6) THE CONVEYANCE OF OTHER. (7) AUTHORITY: 832 BONNIEVALE - BONNIEVALE FROM TAXI RANK AT MAIN STREET BONNIEVALE TO POINTS WITHIN THE MUNICIPALITY OF BONNIEVALE AND RETURN ALONG THE SAME ROUTE. F2 BONNIEVALE PLASE R317 - BONNIEVALE VANAF TAXI STAANPLEK TE MILNERSTRAAT BONNIEVALE, IN R317 NA PLASE KAPTEINSDRIF, ANGORA, DRIENESRIVIER, LANGVERWACHT, MARAISDAL, KALKOENGAT, MOOIUITSIG, PARMALAT GELEË BINNE DIE DISTRIK VAN BONNIEVALE EN TERUG OOR DIESELFDE ROETE. F3 BONNIEVALE - PLASE GELUKSHOOPPAD BONNIEVALE VANAF TAXI STAANPLEK TE MILNERSTRAAT BONNIEVALE. IN GELUKSHOOP PAD NA PLASE GELUKSHOOP, DOORNBOS EN OES GELEË BINNE DIE DISTRIK VAN BONNIEVALE EN TERUG OOR DIESELFDE ROETE. CHARTER SERVICE FROM PICK UP POINTS WITHIN A RADIUS OF 5 KILOMETRES FROM PLACE OF BUSINESS WHICH IS SITUATED IN BONNIEVALE TO POINTS WITHIN THE REPUBLIC OF SOUTH AFRICA AND RETURN ALONG THE SAME ROUTE. OP.8374841. (2) JOHNSON NELSON N ID NO 6204015229018. (3) DISTRICT: SWELLENDAM. POSTAL ADDRESS: POSBUS 226, BONNIEVALE, 6730. (4) NEW APPLICATION. (5) 1 X 16 PASSENGERS. (6) THE CONVEYANCE OF OTHER. (7) AUTHORITY: CHARTER SERVICE FROM PICK UP POINTS WITHIN A RADIUS OF 50 KILOMETRES FROM PLACE OF BUSINESS WHICH IS SITUATED AT LOMBAARD STREET, BONNIEVALE TO POINTS WITHIN THE REPUBLIC OF SOUTH AFRICA AND RETURN ALONG THE SAME ROUTE. 832 BONNIEVALE - BONNIEVALE FROM TAXI RANK AT MAIN STREET BONNIEVALE TO POINTS WITHIN THE MUNICIPALITY OF BONNIEVALE AND RETURN ALONG THE SAME ROUTE. F2 BONNIEVALE PLASE R317 - BONNIEVALE VANAF TAXI STAANPLEK TE MILNERSTRAAT BONNIEVALE, IN R317 NA PLASE KAPTEINSDRIF, ANGORA, DRIENESRIVIER, LANGVERWACHT, MARAISDAL, KALKOENGAT, MOOIUITSIG, PARMALAT GELEË BINNE DIE DISTRIK VAN BONNIEVALE EN TERUG OOR DIESELFDE ROETE. F3 BONNIEVALE - PLASE GELUKSHOOPPAD BONNIEVALE VANAF TAXI STAANPLEK TE MILNERSTRAAT BONNIEVALE, IN GELUKSHOOP PAD NA PLASE GELUKSHOOP, DOORNBOS EN OES GELEË BINNE DIE DISTRIK VAN BONNIEVALE EN TERUG OOR DIESELFDE ROETE. OP.8374892. (2) MARUPULA SELLO SOLLY SS ID NO 4209275494089. (3) DISTRICT: WYNBERG. POSTAL ADDRESS: U49, GREEN VILLAGE, NYANGA, 7785. (4) NEW APPLICATION. (5) 1 X 13 PASSENGERS. (6) THE CONVEYANCE OF OTHER. (7) AUTHORITY: CHARTER SERVICES

FROM PLACE OF BUSINESS SITUATED AT NY1 NO 223 GUGULETHU WITHIN A RADIUS OF 35 KILOMETRES WITHIN THE REPUBLIC OF SOUTH AFRICA AND RETURN ALONG THE SAME ROUTE.

CONVEYANCE OF SCHOLAR TRANSPORT

CONVEYANCE OF LEARNERS OF THE FOLLOWING PLACES GUGULETHU, LADEN DELFT SOUTH LUZUKO, PHILLIPI SOUTH AND EAST NEW CROSS ROADS, NYANGA AND KTC FROM THEIR RESIDENCES TO THE FOLLOWING SCHOOLS: SYPRISE PRIMARY, HILDEDAY PRIMARY,SUNNSIDE PRIMARY AND RETURN TIMETABLE

MORNING 06H00 - 07H00 AFTERNOON 14H00 - 15H00

OP.8374917. (2) DUMSE AND SONS TRANSPORT (PTY) LTD ID NO 201309064907. (3) DISTRICT: HERMANUS. POSTAL ADDRESS: 25 SEEBERG STREET, WESTCLIFF, HERMANUS, 7200. (4) NEW APPLICATION. (5) 1 X 65 PASSENGERS. (6) THE CONVEYANCE OF OTHER. (7) AUTHORITY: CHARTER SERVICE

FROM PICKUP POINTS WITHIN THE RADIUS OF 50 KILOMETRES FROM PLACE OF BUSINESS SITUATED AT 25 SEERBERG STREET, WESTCLIFF, HERMANUS TO POINTS WITHIN THE REPUBLIC OF SOUTH AFRICA AND RETURN.

OP.8374918. (2) DUMSE AND SONS TRANSPORT (PTY) LTD ID NO 201309064907. (3) DISTRICT: HERMANUS. POSTAL ADDRESS: 25 SEEBERG STREET, WESTCLIFF, HERMANUS, 7200. (4) NEW APPLICATION. (5) 1 X 65 PASSENGERS. (6) THE CONVEYANCE OF OTHER. (7) AUTHORITY: CHARTER SERVICE

FROM PICKUP POINTS WITHIN THE RADIUS OF 50 KILOMETRES FROM PLACE OF BUSINESS SITUATED AT 25 SEERBERG STREET, WEST CLIFF, HERMANUS TO POINTS WITHIN THE REPUBLIC OF SOUTH AFRICA AND RETURN.

OP.8374947. (2) SITYWAMBELE MNCEKELELI SIMON MS ID NO 6511225729086. (3) DISTRICT: KUILSRIVIER. POSTAL ADDRESS: 36 NJALA BOOM STREET, DELFT SOUTH, 7100 C/O CATA EYONA CORNER NY1 AND NY 135, GUGULETHU, 7785. (4) ADDITIONAL AUTHORITY, PERMIT NO. 1844273/0 FROM SITYWAMBELE MNCEKELELI SIMON MS (15 X PASSENGERS, DISTRICT: KUILSRIVIER). (5) 1 X 15 PASSENGERS. (6) THE CONVEYANCE OF TAXI PASSENGERS. (7) AUTHORITY: Permit No. 1844273/0

WARNING ADDEDD 20 OCTOBER 2015:-

FAILURE TO ADHERE TO THE AUTHORITY AND CONDITIOBNS ON THE OPERATING LICENSE, MAY RESULT IN THE WITHDRAWAL OF THE OPERATING LICENSE. ADDITIONAL AUTHORITY

U74 GUGULETHU - UMTATA

FROM GUGULETHU EYONA PUBLIC INTERCHANGE, RIGHT INTO STEVE BIKO STREET, LEFT INTO KLIPFONTEIN ROAD, RIGHT INTO DUINEFONTEIN ROAD, RIGHT INTO N2 ALONG N2 TO TAXI RANK UMTATA AND RETURN ALONG THE SAME ROUTE. U75 GUGULETHU - QUEENSTOWN

FROM GUGULETHU EYONA PUBLIC INTERCHANGE, RIGHT INTO STEVE BIKO STREET, LEFT INTO KLIPFONTEIN ROAD, RIGHT INTO DUINEFONTEIN ROAD, RIGHT INTO N2 ALONG N2, LEFT ONTO R300 PROCEED STRAIGHT ALONG THE R300, RIGHT INTO N1, ALONG N1 TO BEAUFORT WEST, RIGHT INTO R61 ALONG R61 TO ABERDEEN, LEFT ONTO R57 TO GRAAFF - REINET RIGHT TO QUEENSTOWN, RIGHT ONTO R61 TO QUEENSTOWN RIGHT INTO ROBINSON STREET, RIGHT INTO CALDEWOOD STREET TO TAXI RANK IN CALDERWOOD STREET, QUEENSTOWN AND RETURN ALONG THE SAME ROUTE. U76 GUGULETHU - TSOLO

FROM GUGULETHU EYONA PUBLIC INTERCHANGE, RIGHT INTO STEVE BIKO STREET, LEFT INTO KLIPFONTEIN ROAD, RIGHT INTO DUINEFONTEIN ROAD, RIGHT INTO N2 ALONG N2 LEFT ONTO R300 PROCEED STRAIGHT ALONG THE R300 RIGHT INTO N1 ALONG N1 TO BEAUFORT WEST RIGHT INTO R61, LEFT ONTO N9 TO GRAAFF - REINET ALONG N9 TO MIDDELBURG RIGHT AT R56 TO STEYNSBURG ALONG R56 TO INDWE VIA MACLEAR ALONG R56 TO TSOLO AND RETURN ALONG THE SAME ROUTE. U77 GUGULETHU - TSOLO FROM GUGULETHU EYONA PUBLIC INTERCHANGE, RIGHT INTO STEVE BIKO STREET, LEFT INTO KLIPFONTEIN ROAD, RIGHT INTO DUINEFONTEIN ROAD, RIGHT INTO N2 ALONG N2 LEFT ONTO R300 PROCEED STRAIGHT ALONG THE R300 RIGHT INTO N1 ALONG N1 TO BEAUFORT WEST RIGHT INTO R61, LEFT ONTO N9 TO GRAAFF - REINET ALONG N9 TO MIDDELBURG LEFT INTO R56 TO STEYNBURG INTO MOLTENO, INTO DODRECHT INTO INDWE INTO UGIE INTO MACLEAR TO TSOLO AND RETURN ALONG THE SAME ROUTE. U78 GUGULETHU - MOUNT FLETCHER

FROM GUGULETHU EYONA PUBLIC INTERCHANGE, RIGHT INTO STEVE BIKO STREET, LEFT INTO KLIPFONTEIN ROAD, RIGHT INTO DUINEFONTEIN ROAD, RIGHT INTO N2 ALONG N2 LEFT ONTO R300 PROCEED STRAIGHT ALONG THE R300 RIGHT INTO N1 ALONG N1 TO BEAUFORT WEST RIGHT INTO R61, LEFT ONTO N9 TO GRAAFF - REINET, RIGHT INTO N10 TO CRADOCK, LEFT INTO R61 TO TARKASTAD, RIGHT INTO N6 TO QUEENSTOWN, RIGHT INTO ROBINSON STREET, RIGHT INTO CALDERWOOD STREET, INTO LADY FRERE INTO CALA RIGHT INTO R56 TO ELLIOT INTO MACLEAR, LEFT TO MOUNT FLETCHER AND RETURN ALONG THE SAME ROUTE.

U79 GUGULETHU - KING WILLIAMS TOWN

FROM GUGULETHU EYONA PUBLIC INTERCHANGE, RIGHT INTO STEVE BIKO STREET, LEFT INTO KLIPFONTEIN ROAD, RIGHT INTO DUINEFONTEIN ROAD, RIGHT INTO N2 ALONG N2 TO KING WILLIAMS TOWN AND RETURN ALONG THE SAME ROUTE. U80 GUGULETHU - LUSIKISIKI

FROM GUGULETHU EYONA PUBLIC INTERCHANGE, RIGHT INTO STEVE BIKO STREET, LEFT INTO KLIPFONTEIN ROAD, RIGHT INTO DUINEFONTEIN ROAD, RIGHT INTO N2 ALONG N2 LEFT ONTO R300 PROCEED STRAIGHT ALONG THE R300 RIGHT INTO N1 ALONG N1 TO BEAUFORT WEST, RIGHT INTO R61, LEFT ONTO N9 TO GRAAF-REINET, RIGHT INTO N10 TO CRADOCK, LEFT INTO R61 TO TARKASTAD, RIGHT INTO N6 TO QUEENSTWON INTO CATHCART RIGHT INTO COFIMVABA INTO ENGCOBO INTO UMTATA LEFT INTO N2 TO QUMBU INTO MOUNT AYLIFF, MOUNT FLETCHER INTO FLAGSTAFF TO LUSIKISIKI AND RETURN ALONG THE SAME ROUTE. U81 GUGULETHU - PORT ST JOHNS

FROM GUGULETHU EYONA PUBLIC INTERCHANGE, RIGHT INTO STEVE BIKO STREET, LEFT INTO KLIPFONTEIN ROAD, RIGHT INTO DUINEFONTEIN ROAD, RIGHT INTO N2 ALONG N2 LEFT ONTO R300 PROCEED STRAIGHT ALONG THE R300 RIGHT INTO N1 ALONG N1 TO BEAUFORT WEST RIGHT INTO R61, LEFT ONTO N9 TO GRAAFF - REINET RIGHT INTO N10 TO CRADOCK FROM N10 RIGHT INTO R61 TO TARKASTAD RIGHT INTO N6 TO QUEENSTOWN INTO CATHCART RIGHT INTO COFIMVABA INTO ENGCOBO INTO UMTATA RIGHT INTO BANDINGVILLE INTO LIBODE VIA NTLAZA TO PORT ST.JOHN AND RETURN ALONG THE SAME ROUTE. U82 GUGULETHU - COFFI BAY

FROM GUGULETHU EYONA PUBLIC INTERCHANGE, RIGHT INTO STEVE BIKO STREET, LEFT INTO KLIPFONTEIN ROAD, RIGHT INTO DUINEFONTEIN ROAD, RIGHT INTO N2 ALONG N2 LEFT ONTO R300 PROCEED STRAIGHT ALONG THE R300 RIGHT INTO N1 ALONG N1 TO BEAUFORT WEST RIGHT INTO R61, LEFT ONTO N9 TO GRAAFF - REINET, RIGHT INTO N10 TO CRADOCK FROM N10 RIGHT INTO R61 TO TARKASTAD, RIGHT INTO N6 TO QUEENSTOWN INTO CATHCART RIGHT INTO COFIMVABA INTO ENGCOBO INTO UMTATA RIGHT INTO N2 LEFT INTO VIEDGERSVILLE ROAD TO COFFI BAY AND RETURN ALONG THE SAME ROUTE.

U83 GUGULETHU - LADY FRERE

FROM GUGULETHU EYONA PUBLIC INTERCHANGE, RIGHT INTO STEVE BIKO STREET, LEFT INTO KLIPFONTEIN ROAD, RIGHT INTO DUINEFONTEIN ROAD, RIGHT INTO N2 ALONG N2 LEFT ONTO R300 PROCEED STRAIGHT ALONG THE R300 RIGHT INTO N1 ALONG N1 TO BEAUFORT WEST RIGHT INTO R61 TO ABERDEEN, LEFT ONTO R57 TO GRAAF REINET RIGHT ONTO R61 TO QUEENSTOWN INTO CALDERWOOD STREET TO TAXI RANK IN CALDERWOOD STREET, QUEENSTOWN RIGHT INTO CATHCART STREET ALONG R61 TO TAXI RANK IN LADY FRERE AND RETURN ALONG THE SAME ROUTE. U84 GUGULETHU - BHIZANA

FROM GUGULETHU EYONA PUBLIC INTERCHANGE, RIGHT INTO STEVE BIKO STREET, LEFT INTO KLIPFONTEIN ROAD, RIGHT INTO DUINEFONTEIN ROAD, RIGHT INTO N2 ALONG N2 LEFT ONTO R300 PROCEED STRAIGHT ALONG THE R300 RIGHT INTO N1 ALONG N1 TO BEAUFORT WEST RIGHT INTO R61, LEFT ONTO N9 TO GRAAFF - REINET RIGHT INTO N10 TO CRADOCK FROM N10 RIGHT INTO R61 TO TARKASTAD RIGHT INTO N6 TO QUEENSTOWN INTO CATHCART RIGHT INTO COFIMVABA INTO ENGCOBO INTO UMTATA LEFT INTO N2 TO MOUNT AYLIFF RIGHT INTO R61 TO BHIZANA AND RETURN ALONG THE SAME ROUTE.

U85 GUGULETHU - ELLIOTDALE (XHORHA)

FROM GUGULETHU EYONA PUBLIC INTERCHANGE, RIGHT INTO STEVE BIKO STREET, LEFT INTO KLIPFONTEIN ROAD, RIGHT INTO DUINEFONTEIN ROAD, RIGHT INTO N2 ALONG N2 LEFT ONTO R300 PROCEED STRAIGHT ALONG THE R300 RIGHT INTO N1 ALONG N1 TO BEAUFORT WEST RIGHT INTO R61, LEFT ONTO N9 TO GRAAFF - REINET RIGHT INTO N10 TO CRADOCK FROM N10 RIGHT INTO R61 TO TARKASTAD RIGHT INTO N6 TO QUEENSTOWN INTO CATHCART RIGHT INTO R61 TO COFIMVABA RIGHT TO TSOMO INTO NGQAMAKHWE TO NDABAKAZI LEFT INTO N2 TO BUTTERWORTH INTO IDUTYWA ALONG N2 RIGHT INTO VIEDGERSVILLE INTO MQANDULI TO ELLIOTDALE AND RETURN ALONG THE SAME ROUTE.

U86 GUGULETHU - MDANTSANE

FROM GUGULETHU EYONA PUBLIC INTERCHANGE, RIGHT INTO STEVE BIKO STREET, LEFT INTO KLIPFONTEIN ROAD, RIGHT INTO DUINEFONTEIN ROAD, RIGHT INTO N2 ALONG N2 LTO MDANTSANE AND RETURN ALONG THE SAME ROUTE. U87 GUGULETHU - MDANTSANE

FROM GUGULETHU EYONA PUBLIC INTERCHANGE, RIGHT INTO STEVE BIKO STREET, LEFT INTO KLIPFONTEIN ROAD, RIGHT INTO DUINEFONTEIN ROAD, RIGHT INTO N2 ALONG N2 LEFT ONTO R300 PROCEED STRAIGHT ALONG THE R300 RIGHT INTO N1 ALONG N1 TO BEAUFORT WEST RIGHT INTO R61, RIGHT INTO R61 TO ABERDEEN RIGHT ONTO R63 TO KEISKAMMAHOEK PROCEED ALONG R352 TO TANDALA LEFT INTO N2 TO KING WILLIAMS TOWN, MDANTSANE AND RETURN ALONG THE SAME ROUTE. U88 GUGULETHU - MATATIELE

FROM GUGULETHU EYONA PUBLIC INTERCHANGE, RIGHT INTO STEVE BIKO STREET, LEFT INTO KLIPFONTEIN ROAD, RIGHT INTO DUINEFONTEIN ROAD, RIGHT INTO N2 ALONG N2 LEFT ONTO R300 PROCEED STRAIGHT ALONG THE R300 RIGHT INTO N1 ALONG N1 TO BEAUFORT WEST RIGHT INTO R61, LEFT ONTO N9 TO GRAAFF - REINET ALONG N9 TO MIDDELBURG LEFT INTO R56 TO STEYNBURG INTO MOLTENO INTO DODRECHT INTO INDWE INTO UGIE INTO MACLEAR LEFT INTO R410 TO MOUNT FLETCHER TO MATATIELE AND RETURN ALONG THE SAME ROUTE.

U89 GUGULETHU - TELLE BRIDGE

FROM GUGULETHU EYONA PUBLIC INTERCHANGE, RIGHT INTO STEVE BIKO STREET, LEFT INTO KLIPFONTEIN ROAD, RIGHT INTO DUINEFONTEIN ROAD, RIGHT INTO N2 ALONG N2 LEFT ONTO R300 PROCEED STRAIGHT ALONG THE R300 RIGHT INTO N1 ALONG N1 TO BEAUFORT WEST, THREE SISTERS, RICHMOND, COLESBERG, VENTERSTAD, BURGERSDORP, ALIWAL NORTH, LADY GREY RIGHT ONTO R393 TO STERKSPRUIT, PALMIET TO TELLE BRIDGE AND RETURN ALONG THE SAME ROUTE. U90 GUGULETHU - JOHANNESBURG

FROM GUGULETHU EYONA PUBLIC INTERCHANGE, RIGHT INTO STEVE BIKO STREET, LEFT INTO KLIPFONTEIN ROAD, RIGHT INTO DUINEFONTEIN ROAD, RIGHT INTO N2 ALONG N2 LEFT ONTO R300 PROCEED STRAIGHT ALONG THE R300 RIGHT INTO N1 ALONG N1 TO BEAUFORT WEST, THREE SISTERS LEFT N12 VICTORIA WEST, BRITSTOWN, HOPE TOWN, KIMBERLEY, WARENTON, BLOEMHOF, VENTERSDORP, POTCHEFSTROOM, JOHANNESBURG STRAIGHT TO PRETORIA AND RETURN ALONG THE SAME ROUTE. U91 GUGULETHU - DURBAN

FROM GUGULETHU EYONA PUBLIC INTERCHANGE, RIGHT INTO STEVE BIKO STREET, LEFT INTO KLIPFONTEIN ROAD, RIGHT INTO DUINEFONTEIN ROAD, RIGHT INTO N2 ALONG N2 LEFT ONTO R300 PROCEED STRAIGHT ALONG THE R300 RIGHT INTO N1 ALONG N1 TO BEAUFORT WEST INTO COLESBURG TO BLOEMFONTEIN INTO KOPIES INTO PARYS INTO VILLIERS INTO SPRINGS INTO N3 INTO HARRISMITH ALONG N3 TO PIETERMARITZBURG INTO N3 VIA ETHEKWINI TO DURBAN AND RETURN ALONG THE SAME ROUTE. U92 GUGULETHU - DURBAN

FROM GUGULETHU EYONA PUBLIC INTERCHANGE, RIGHT INTO STEVE BIKO STREET, LEFT INTO KLIPFONTEIN ROAD, RIGHT INTO DUINEFONTEIN ROAD, RIGHT INTO N2 ALONG N2 LEFT ONTO R300 PROCEED STRAIGHT ALONG THE R300 RIGHT INTO N1 ALONG N1 TO BEAUFORT WEST RIGHT INTO R61 ALONG R61 TO UMTATA LEFT INTO N2 TO KOKSTAD INTO PORT SHEPSTONE ALONG N2 VIA XOPO INTO PIETERMARITZBURG TO DURBAN AND RETURN ALONG THE SAME ROUTE.

OP.8374950. (2) JADEZWENI NKOSINATHI N ID NO 7706165659082. (3) DISTRICT: WYNBERG. POSTAL ADDRESS: NO.4703 REGGIE HADEBE STREET, SAMORA MACHEL, MITCHELL'S PLAIN, 7785 C/O CATA EYONA CORNER NY1 AND NY 135, GUGULETHU, 7785. (4) ADDITIONAL AUTHORITY, PERMIT NO. 1807538/1 FROM JADEZWENI NKOSINATHI N (9 X PASSENGERS, DISTRICT: WYNBERG). (5) 1 X 9 PASSENGERS. (6) THE CONVEYANCE OF TAXI PASSENGERS. (7) AUTHORITY: Permit No. 1807538/1

ADDITIONAL AUTHORITY

P65 GUGULETU - ATHLONE

FROM GUGULETU EYONA TAXI RANK, RIGHT INTO NY1, LEFT INTO NY108, WHICH BECOMES KLIPFONTEIN ROAD, TURN RIGHT INTO DOBSON STREET, INTO ATHLONE AND RETURN THE SAME ROUTE. M74 GUGULETU - MOWBRAY

FROM TAXI RANK AT EYONA, RIGHT INTO NY1, LEFT INTO KLIPFONTEIN ROAD, ALONG KLIPFONTEIN ROAD WHICH BECOMES DURBAN ROAD INTO PETERS ROAD AT THE EASTERN SIDE OF MOWBRAY AND RETURN.

J80 GUGULETU - KILLARNEY VIA MELKBOSSTRAND

FROM EYONA RANK GUGULETU, RIGHT INTO NY1, LEFT INTO NY108, RIGHT INTO DUINEFONTEIN, LEFT INTO N2, RIGHT INTO VANGUARD DRIVE, LEFT INTO BOSMANSDAM ROAD, RIGHT INTO MONTAGUE DRIVE, RIGHT INTO KOEBERG ROAD, LEFT INTO BLAAUWBERG ROAD, RIGHT INTO MARINE DRIVE TO BLUE PETER HOTEL, BLAAUWBERG PROCEED ALONG MARINE DRIVE WHICH BECOMES OTTO DU PLESSIS DRIVE TO MELKBOSSTRAND, PROCEED OVER THE R27 WEST COAST ROAD TO N7, TURN RIGHT AT N7 ALONG N7 TO POTSDAM ROAD, RIGHT INTO POTSDAM ROAD TO TAXI RANK AT KILLARNEY AND RETURN ALONG THE SAME ROUTE. K36 GUGULETU - KILLARNEY

FROM EYONA TAXI RANK, RIGHT INTO NY1, LEFT INTO KLIPFONTEIN ROAD, RIGHT INTO DUINEFONTEIN ROAD, LEFT INTO N2, RIGHT INTO VANGUARD DRIVE, RIGHT INTO VIKING WAY, LEFT INTO SHOWGROUND AVENUE AND DROP-OFF, BACK TO SHOWGROUND AVENUE, RIGHT INTO VIKING WAY, RIGHT INTO VANGUARD DRIVE, JOIN AND CONTINUE WITH N7, LEFT BOSMANSDAMWEG, LEFT INTO CENTURY AVENUE AND DROP-OFF AT RATANGA JUNCTION, RETURN BACK TO CENTURY AVENUE JOIN AND PROCEED WITH MONTAGUE DRIVE, RIGHT AT KOEBERG ROAD, LEFT INTO BLAAUWBERG, PROCEED ALONG MARINE DRIVE TO MELKBOSSTRAND, PROCEED OVER THE R27, WEST COAST ROAD TO N7, RIGHT INTO N7, ALONG N7 TO POTSDAM ROAD, RIGHT INTO POTSDAM ROAD, ALONG POTSDAM ROAD TO TAXI RANK AT KILLARNEY AND RETURN FROM KILLARNEY RIGHT KOEBEROAD, LEFT PLATTEKLOOF ROAD, RIGHT N7 CONTINUE AND JOIN VANGUARD DRIVE, LEFT N2, LEFT DUINEFONTEIN, RIGHT NY1, LEFT NY108, RIGHT NY6, LEFT NY5, RIGHT NY78, RIGHT INTO NY3A, RIGHT INTO NY1, RIGHT INTO EYONA RANK.

OP.8374953. (2) KUMKATI MBULELO M ID NO 6506235694080. (3) DISTRICT: WYNBERG. POSTAL ADDRESS: BLOCK 57 ROOM 4, ZWELITSHA DRIVE, NYANGA EAST, 7755 C/O CATA EYONA CORNER NY1 AND NY 135, GUGULETHU, 7785. (4) NEW APPLICATION. (5) 1 X 15 PASSENGERS. (6) THE CONVEYANCE OF TAXI PASSENGERS. (7) AUTHORITY: C16 GUGULETU - CAPE TOWN

FROM EYONA TAXI RANK AT GUGULETU, RIGHT INTO NY1, LEFT INTO KLIPFONTEIN ROAD, RIGHT INTO DUINEFONTEIN ROAD, LEFT INTO N2 WHICH BECOMES SETTLERS WAY, ALONG EASTERN BOULEVARD, LEFT INTO OSWALD PIROW ROAD, RIGHT TO TOP

DECK CAPE TOWN RAILWAY STATION AND RETURN ALONG THE SAME ROUTE. K36 GUGULETU - KILLARNEY

FROM EYONA TAXI RANK, RIGHT INTO NY1, LEFT INTO KLIPFONTEIN ROAD, RIGHT INTO DUINEFONTEIN ROAD, LEFT INTO N2, RIGHT INTO VANGUARD DRIVE, RIGHT INTO VIKING WAY, LEFT INTO SHOWGROUND AVENUE AND DROP-OFF, BACK TO SHOWGROUND AVENUE, RIGHT INTO VIKING WAY, RIGHT INTO VANGUARD DRIVE, JOIN AND CONTINUE WITH N7, LEFT BOSMANSDAMWEG, LEFT INTO CENTURY AVENUE AND DROP-OFF AT RATANGA JUNCTION, RETURN BACK TO CENTURY AVENUE JOIN AND PROCEED WITH MONTAGUE DRIVE, RIGHT AT KOEBERG ROAD, LEFT INTO BLAAUWBERG, PROCEED ALONG MARINE DRIVE TO MELKBOSSTRAND, PROCEED OVER THE R27, WEST COAST ROAD TO N7, RIGHT INTO N7, ALONG N7 TO POTSDAM ROAD, RIGHT INTO POTSDAM ROAD, ALONG POTSDAM ROAD TO TAXI RANK AT KILLARNEY AND RETURN FROM KILLARNEY RIGHT KOEBEROAD, LEFT PLATTEKLOOF ROAD, RIGHT N7 CONTINUE AND JOIN VANGUARD DRIVE, LEFT N2, LEFT DUINEFONTEIN, RIGHT NY1, LEFT NY108, RIGHT NY6, LEFT NY5, RIGHT NY78, RIGHT INTO NY3A, RIGHT INTO NY1, RIGHT INTO EYONA RANK.

OP.8374982. (2) SANDA LUYANDA L ID NO 8312060714087. POSTAL ADDRESS: 73574 BHUNGANE STREET, ZWELITHA, KHAYELITSHA, 7784 (4) REPLACE AND INCREASE OF PASS., PERMIT NO. 1869402/0 FROM SANDA LUYANDA L (15 X PASSENGERS, DISTRICT: WYNBERG). Permit No. 1869402/0

SCHOLAR SERVICE

THE CONVEYANCE OF LEARNERS FROM THEIR PLACES OF RESIDENCE SITUATED IN KHAYELITSHA TO THEIR RESPECTIVE SCHOOL NAMELY CARADALE PRIMARY SCHOOL AND RETURN AS PER TIMETABLE. TIMETABLE

MORNING 06H00 - 08H00 AFTERNOON 12H00 - 16H00

OP.8374983. (2) MARTIN RIYAAD R ID NO 8209215167080. (3) DISTRICT: WYNBERG. POSTAL ADDRESS: 45 SHAANTI CRESCENT, RYLANDS, GATESVILLE, 7764. (4) NEW APPLICATION. (5) 1 X 8 PASSENGERS. (6) THE CONVEYANCE OF OTHER. (7) AUTHORITY: CHARTER

FROM PICK UP POINTS WITHIN A RADIUS OF 50 KILOMETRES FROM PLACE OF BUSINESS SITUATED AT NO 67, 3RD AVENUE, BELGRAVIA, ATHLONE TO POINTS WITHIN THE REPUBLIC OF SOUTH AFRICA AND RETURN.

OP.8375016. (2) DAVIS PETRUS GUSTAVE PG ID NO 5909205071084. (3) DISTRICT: BELLVILLE. POSTAL ADDRESS: 4 CHARLES GRADER STREET, RAVENSMEAD, 7493. (4) NEW APPLICATION. (5) 1 X 15 PASSENGERS. (6) THE CONVEYANCE OF OTHER. (7) AUTHORITY: SCHOLAR SERVICE

THE CONVEYANCE OF LEARNERS FROM THEIR PLACE OF RESIDENCE SITUATED IN RAVENSMEAD TO THEIR RESPECTIVE SCHOOLS NAMELY PAROW VALLEY PRIMARY SCHOOL AND RETURN. TIME TABLE

MORNINGS - 06H20-07H45 AFTERNOONS - 13H00-16H00 CHARTER SERVICE

FROM PICKUP POINTS WITHIN THE RADIUS OF 35 KILOMETRES FROM PLACE OF BUSINESS SITUATED AT 4 CHARLES GRADER STREET, RAVENSMEAD TO POINTS WITHIN THE REPUBLIC OF SOUTH AFRICA AND RETURN.

OP.8375019. (2) SAUL ANTHONY PETER AP ID NO 7904175056080. (3) DISTRICT: GANYESA. POSTAL ADDRESS: PO BOX 179, EDGEMEAD, CAPE TOWN, 7407. (4) NEW APPLICATION. (5) 1 X 9 PASSENGERS. (6) THE CONVEYANCE OF OTHER. (7) AUTHORITY: CHARTER SERVICE

FROM PICK UP POINTS WITHIN A RADIUS OF 50 KILOMETRES FROM PLACE OF BUSINESS SITUATED AT 5 BLYDE CRESCENT, EDGEMEAD TO POINTS WITHIN THE WESTERN CAPE AND RETURN. STAFF SERVICE

THE CONVEYANCE OF STAFF FROM THEIR PLACE OF RESIDENCES IN MITCHELLS PLAIN,. SALT RIVER, ATHLONE, GRASSY PARK, WOODSTOCK AND KENSINGTON TO THEIR PLACE OF EMPLOYMENT BARRIE CLINE AND RETURN. TIMETABLE

MORNING: 05H30 - 07H30 AFTERNOON: 16H30 - 19H15 OP.8375022. (2) SHOLOGU LUNGA L ID NO 8606095943086. (3) DISTRICT: KUILSRIVIER. POSTAL ADDRESS: 21141 MILTON STREET, NOMZAMO, STRAND, 7140. (4) NEW APPLICATION. (5) 1 X 16 PASSENGERS. (6) THE CONVEYANCE OF TAXI PASSENGERS. (7) AUTHORITY: MINIBUS TAXI-TYPE SERVICE

Y15 KUILSRIVER CBD - NYANGA

FROM KUILSRIVER CBD TAXI RANK OFF CARINUS STREET, LEFT INTO NOOIENSFONTEIN, PROCEED ALONG NEW NOOIENSFONTEIN DRIVE, RIGHT INTO STELLENBOSCH ARTERIAL, LEFT INTO KUILSRIVER FREEWAY (R300), LEFT ONTI N2, LEFT INTO NTLANGANO & N2 OFF RAMP, PROCEED ALONG NTLANGANO CRESCENT, LEFT INTO GREAT DUTCH STREET, INTO TAXI RANK OFF SITHANDATU AVENUE AND RETURN ALONG THE SAME ROUTE.

OP.8375025. (2) ACON PLANT HIRE ID NO 200713548423. (3) DISTRICT: GANYESA. POSTAL ADDRESS: PO BOX 39502, CAPRICORN SQUARE, CAPRICORN SQUARE, 7945. (4) NEW APPLICATION. (5) 1 X 12 PASSENGERS. (6) THE CONVEYANCE OF OTHER. (7) AUTHORITY: CHARTER SERVICE

FROM HOTEL OR HOSPITAL WITHIN A 500 KILOMETRES RADIUS FROM UNIT 5 NOURSE AVENUE, EPPING, WESTERN CAPE TO A POINT WITHIN THE REPUBLIC OF SOUTH AFRICA AND RETURN. STAFF SERVICE

THE CONVEYANCE OF EMPLOYEES FROM THEIR RESIDENCES SITUATED IN WESTERN CAPE TO THEIR PLACE OF EMPLOYMENT ACON PLANT HIRE AND RETURN. TIME TABLE

MORNINGS - 06H00-08H00 AFTERNOONS - 12H00-17H00

OP.8375026. (2) CAPE COMMUTE(PTY)LTD CC ID NO 201707764707. (3) DISTRICT: CAPE TOWN. POSTAL ADDRESS: 102 FIRDALIA HEIGHTS, FIRDALE AVENUE, GARDENS, 8001. (4) NEW APPLICATION. (5) 1 X 14 PASSENGERS. (6) THE CONVEYANCE OF OTHER. (7) AUTHORITY: CHARTER SERVICE

FROM PICKUP POINTS WITHIN THE RADIUS OF 35 KILOMETRES FROM PLACE OF BUSINESS SITUATED AT 102 FIRDALIA HEIGHTS, FIRDALE AVENUE, GARDENS TO POINTS WITHIN THE REPUBLIC OF SOUTH AFRICA AND RETURN.

OP.8375027. (2) ALLIE REHANA R ID NO 6503270004085. (3) DISTRICT: WYNBERG. POSTAL ADDRESS: 87 ROOIKRANS AVENUE, GRASSY PARK, CAPE TOWN, 7941. (4) NEW APPLICATION. (5) 1 X 12 PASSENGERS. (6) THE CONVEYANCE OF OTHER. (7) AUTHORITY: CHARTER SERVICE

FROM PICKUP POINTS WITHIN THE RADIUS OF 35 KILOMETRES FROM PLACE OF BUSINESS SITUATED AT 81 ROOI KRANS, GRASSY PARK TO POINTS WITHIN THE REPUBLIC OF SOUTH AFRICA AND RETURN.

OP.8375030. (2) WINKWORTH NIZAAM N N ID NO 8702095202084. (3) DISTRICT: WYNBERG. POSTAL ADDRESS: 26 DURANT ROAD, SILVER TOWN, ATHLONE, 7764. (4) NEW APPLICATION. (5) 1 X 7 PASSENGERS. (6) THE CONVEYANCE OF OTHER. (7) AUTHORITY: CHARTER SERVICE

FROM PICKUP POINTS WITHIN THE RADIUS OF 50 KILOMETRES FROM PLACE OF BUSINESS SITUATED AT 26 DURANT ROAD, SILVER TOWN, ATHLONE TO POINTS WITHIN THE REPUBLIC OF SOUTH AFRICA AND RETURN.

OP.8375031. (2) WINKWORTH NIZAAM N N ID NO 8702095202084. (3) DISTRICT: WYNBERG. POSTAL ADDRESS: 26 DURANT ROAD, SILVER TOWN, ATHLONE, 7764. (4) NEW APPLICATION. (5) 1 X 4 PASSENGERS. (6) THE CONVEYANCE OF OTHER. (7) AUTHORITY: CHARTER SERVICE

FROM PICKUP POINTS WITHIN THE RADIUS OF 50 KILOMETRES FROM PLACE OF BUSINESS SITUATED AT 26 DURANT ROAD, SILVER TOWN, ATHLONE TO POINTS WITHIN THE REPUBLIC OF SOUTH AFRICA AND RETURN. OP.8375032. (2) WINKWORTH NIZAAM N N ID NO 8702095202084. (3) DISTRICT: WYNBERG. POSTAL ADDRESS: 26 DURANT ROAD, SILVER TOWN, ATHLONE, 7764. (4) NEW APPLICATION. (5) 1 X 4 PASSENGERS. (6) THE CONVEYANCE OF OTHER. (7) AUTHORITY: CHARTER SERVICE

FROM PICKUP POINTS WITHIN THE RADIUS OF 50 KILOMETRES FROM PLACE OF BUSINESS SITUATED AT 26 DURANT ROAD, SILVER TOWN, ATHLONE TO POINTS WITHIN THE REPUBLIC OF SOUTH AFRICA AND RETURN.

OP.8375048. (2) JANSEN AMANDA SHARON JAS ID NO 7004270167088. (3) DISTRICT: BELLVILLE. POSTAL ADDRESS: 32-15TH AVENUE, BOSTON, BELLVILLE, 7530 C/O MR G J SPEELMAN P O BOX 328, ELSIES RIVER, 7490. (4) NEW APPLICATION. (5) 1 X 4 PASSENGERS. (6) THE CONVEYANCE OF OTHER. (7) AUTHORITY: CHARTER

CHARTE

FROM PICK UP POINTS WITHIN A RADIUS OF 20 KILOMETRES FROM PLACE OF BUSINESS SITUATED AT NO 32-15TH AVENUE, BOSTON, BELLVILLE TO POINTS WITHIN THE WESTERN CAPE AND RETURN.

OP.8375055. (2) DAVIDS MARTIN VICTOR MV ID NO 5805075082088. (3) DISTRICT: WYNBERG. POSTAL ADDRESS: 43 FIDELIO CRESCENT, EASTRIDGE, MITCHELL'S PLAIN, 7785. (4) NEW APPLICATION. (5) 1 X 14 PASSENGERS. (6) THE CONVEYANCE OF OTHER. (7) AUTHORITY: STAFF

THE CONVEYANCE OF STAFF FROM THEIR RESIDENCES SITUATED IN MITCHELLS PLAIN, KHAYELITSHA, EESTERIVER, ATHLONE, STRANDFONTEIN, ELSIESRIVER, WOODSTOCK AND BELLVILLE TO THEIR PLACES OF EMPLOYMENT NAMELY NAPO PACKAGING AND PURPLE LINE PLASTICS AND RETURN. TIME TABLE

MORNING 06H00 - 08H00 AFTERNOON 13H00 - 16H00 EVENING 22H00 - 24H00

OP.8375058. (2) GONIWE GERMAN G ID NO 4101195308087. (3) DISTRICT: WORCESTER. POSTAL ADDRESS: P.O. BOX 6, HEX RIVER, 6875. (4) NEW APPLICATION. (5) 1 X 14 PASSENGERS. (6) THE CONVEYANCE OF TAXI PASSENGERS. (7) AUTHORITY: MINIBUS SERVICE

834 TOUWSRIVIER - WORCESTER

VANAF TAXI STAANPLEK TE SPAR OP DIE HOEK VAN JANE - EN LOGANSTRAAT TOUWSRIVIER, NA N1, LINKS IN N1, DRAAI LINKS BY EERSTE VERKEERSLIG TE WORCESTER, IN HOOGSTRAAT, LANGS HOOGSTRAAT OOR ROBERTSON PAD, OOR RIEBEECKSTRAAT, OOR FAIRBURNSTRAAT, OOR STOCKENSTROOMSTRAAT, OOR BARINGSTRAAT, LINKS IN ADDERLEYSTRAAT NA HOU AREA TE GREYSTRAAT WORCESTER EN TERUG OOR DIESELFDE ROETE. 835 TOUWSRIVIER - TOUWSRIVIER

VANAF TAXI STAANPLEK TE SPAR OP DIE HOEK VAN JANE - EN LOGANSTRAAT TOUWSRIVIER NA PUNTE GELEE BINNE DIE MUNISIPALE GEBIED VAN TOUWSRIVIER EN TERUG OOR DIESELFDE ROETE. 764 DE DOORNS - WORCESTER

VANAF RETIEFSTRAAT DE DOORNS, REGS IN VOORTREKKERWEG, LINKS IN MALHERBESTRAAT TOT BY NON PAREIL TOT BY AFDELINGSPAD 1435, REGS IN AFDELINGSPAD 1438 TOT BY N1, LANGS N1 TOT BY HOOGSTRAAT WORCESTER AFDRAAI, REGS IN HOOGSTRAAT TOT BY ROBERTSON PAD, OOR RIEBEECKSTRAAT, OOR FABRIEKSTRAAT, OOR STOCKENSTROOMSTRAAT, LINKS IN ADDERLEYSTRAAT, LANGS ADDERLEYSTRAAT TOT BY HOU-AREA IN GREYSTRAAT WORCESTER EN TERUG OOR DIESELFDE ROETE. H77 DE DOORNS N1 - WORCESTER

FROM STATION ROAD DE DOORNS LEFT INTO RETIEF STREET, RIGHT IN VOORTREKKER ROAD, LEFT IN MALHERBE ROAD ON R1435 RIGHT IN R1438 TO N1, RIGHT IN N1 TO WORCESTER LEFT HIGH STREET, LEFT IN ADDERLEY STREET TO THE BACK OF POST OFFICE RANK WORCESTER AND RETURN.

H78 DE DOORNS - WORCESTER

VANAF RETIEFSTRAAT DE DOORNS, REGS IN VOORTREKKERWEG, LINKS IN MALHERBESTRAAT, LINKS IN AFDELINGSPAD 1435 VERBY GLEN OAK, EMAWENI, MORESON TOT BY ORCHARD, REGS IN AFDELINGSPAD 1438, VERBY HEXRIVIER, SANDHILLS TOT BY N1, REGS IN N1 VERBY KANETVLEI, DE WET TOT BY WORCESTER, LINKS IN HOOGSTRAAT . LINKS IN ROBERTSON PAD. REGS IN DURBANSTRAAT. LINKS IN ADERLEYSTRAAT TOT BY HOU AREA WORCESTER EN TERUG. J39 DE DOORNS - MOUNTAIN LODGE FROM TAXI RANK AT ONE PRICE STORE, DE DOORNS, TURN RIGHT INTO STATION ROAD, RIGHT INTO VOORTREKKER ROAD, INTO MR0030 TO FARMS SITUATED ALONG MR0030 TO MOUNTAIN LODGE AND RETURN. J40 DE DOORNS - KLEINBERG FROM TAXI RANK AT ONE PRICE STORE, DE DOORNS, TURN RIGHT INTO STATION ROAD, RIGHT INTO VOORTREKKER ROAD. LEFT INTO MALHERBE STREET WHICH BECOMES DRO1438, TO ORCHARD AND RIGHT INTO DR1435, TURN RIGHT INTO FARM ROAD TO KLEINBERG AND RETURN. J45 DE DOORNS - BO-VALLEI VANAF TAXI STAANPLEK BY ONE PRICE STORE IN RETIEFSTRAAT, DE DOORNS, REGS IN STASIEWEG, REGS IN VOORTREKKERSTRAAT WAT MR0030 WORD, NA PLASE GELEË LANGS MR0030 TOT IN DIE BO-VALLEI EN TERUG MET DIESELFDE ROETE TOT BY STAANPLEK. J46 DE DOORNS - DE DOORNS VANAF TAXI STAANPLEK BY ONE PRICE STORE IN RETIEFSTRAAT. DE DOORNS. DRAAI REGS IN STASIEWEG, DRAAI REGS IN VOORTREKKERSTRAAT, LINKS IN MALHERBESTRAAT WAT LATER DIE DRO1438 WORD NA ORCHARD EN REGS MET DR1435 ORCHARD/SANDHILLS NA PLASE NABY GELEË AAN DAARDIE TWEE PAAIE EN TERUG TOT BY STAANPLEK BY ONE PRINCE STORE, DE DOORNS. N33 DE DOORNS - WORCESTER VANAF RETIEFSTRAAT DE DOORNS, REGS IN VOORTREKKERWEG, LINKS IN MALHERBESTRAAT TOT BY NON PAREIL TOT BY AFDELINGSPAD 1435. REGS IN AFDELINGSPAD 1438 TOT BY N1, LANGS N1 TOT BY HOOGSTRAAT WORCESTER AFDRAAI, LINKS IN HOOGSTRAAT TOT BY ROBERTSON PAD, DRAAI REGS IN DURBANSTRAAT LANGS DURBANSTRAAT, OOR RIEBEECKSTRAAT, OOR FAIRBAINSTRAAT, OOR STOCKENSTROOMSTRAAT, OOR BARINGSTRAAT, LINKS IN GREYSTRAAT, TOT BY HOU-AREA IN GREYSTRAAT WORCESTER EN TERUG ONDERWORPE AAN DIE VOLGENDE VOORWAARDES: (A) DAT GEEN PASSASIERS BY ENIGE ANDER HUURMOTORSTAANPLEK OPGETEL MAG WORD NIE. (B) DIE VOERTUIG MOET IN DIE NAAM VAN DIE APPLIKANT GEREGISTREER WEES. (C) DIE HOUER VAN HIERDIE PERMIT WORD BELET OM 'N OOREENKOMS AAN TE GAAN WAARKRAGTENS ENIGE ANDER PARTY GEMAGTIG WORD OM VIR EIE GEWIN PADVERVOER TE ONDERNEEM KRAGTENS MAGTIGING VERLEEN DEUR SLEGS 'N GEDEELTE VAN DIE ROETE NIE. HIERDIE PERMIT. (D) DIE VOLLEDIGE ROETE MOET BEDRYF WORD EN NIE N50 DE DOORNS - STERKSPRUIT FROM DE DOORNS VIA N1, TOUWSRIVER, LAINGSBURG, BEAUFORT WEST, THREE SISTERS, RICHMOND, COLESBERG, BURGERSDORP, ALIWAL NORTH, LADY GREY TO STERKSPRUIT TAXI RANK AND RETURN VIA THE SAME ROUTE. N51 DE DOORNS - VAALBANK FROM DE DOORNS VIA N1, TOUWSRIVIER, LAINGSBURG, BEAUFORT WEST, RIGHT IN R61, ABERDEEN, LEFT IN N9, GRAAFF REINET, RIGHT R61 CRADOCK, TARKASTAD, QUEENSTOWN TO R592 NGONYAMA TO VAALBANK AND RETURN VIA THE SAME ROUTE. **T56 DE DOORNS - TOUWS RIVER** FROM STATION ROAD IN DE DOORNS, RIGHT VOORTREKKER STREET THROUGH THE FARMS TO BO-VALLEI, LEFT IN N1 TO HEX VALLEY PASS, MATROOSBERG, TO TOUWS RIVER, RIGHT IN MAIN STREET TAXI RANK NEXT TO THE POST OFFICE, RIGHT TO LOCATION STREET AND BACK THE SAME ROUTE. **T57 DE DOORNS - KING WILLIAMS TOWN**

FROM STATION ROAD IN DE DOORNS, LEFT VOORTREKKER STREET, LEFT IN N1 HEX VALLEY PASS, MATROOSBERG, TOUWS RIVER, LAINGSBURG, PRINCE ALBERT, LEEUW

GANKA, BEAUFORT WEST, RIGHT IN R61 ABERDEEN, LEFT IN N10 GRAAF REINET, RIGHT IN R63 PEARSTON, SOMERSET-EAST, COOK HOUSE RIGHT EAST PORT, BEDFORD, ADELAIDE, FORT BEAUFORT, ALICE, MIDDLEDRIFT, DIMBAZA, KING WILLIAMS TOWN.

OP.8375060. (2) MOETI GABRIEL G ID NO 6205255274085. (3) DISTRICT: WORCESTER. POSTAL ADDRESS: 3RD AVENUE 319, STOFLAND, DE DOORNS, 6875. (4) NEW APPLICATION. (5) 1 X 13 PASSENGERS. (6) THE CONVEYANCE OF TAXI PASSENGERS. (7) AUTHORITY: MINIBUS SERVICE

834 TOUWSRIVIER - WORCESTER

VANAF TAXI STAANPLEK TE SPAR OP DIE HOEK VAN JANE - EN LOGANSTRAAT TOUWSRIVIER, NA N1, LINKS IN N1, DRAAI LINKS BY EERSTE VERKEERSLIG TE WORCESTER, IN HOOGSTRAAT, LANGS HOOGSTRAAT OOR ROBERTSON PAD, OOR RIEBEECKSTRAAT, OOR FAIRBURNSTRAAT, OOR STOCKENSTROOMSTRAAT, OOR BARINGSTRAAT, LINKS IN ADDERLEYSTRAAT NA HOU AREA TE GREYSTRAAT WORCESTER EN TERUG OOR DIESELFDE ROETE. 835 TOUWSRIVIER - TOUWSRIVIER

VANAF TAXI STAANPLEK TE SPAR OP DIE HOEK VAN JANE - EN LOGANSTRAAT TOUWSRIVIER NA PUNTE GELEE BINNE DIE MUNISIPALE GEBIED VAN TOUWSRIVIER EN TERUG OOR DIESELFDE ROETE. 764 DE DOORNS - WORCESTER

VANAF RETIEFSTRAAT DE DOORNS, REGS IN VOORTREKKERWEG, LINKS IN MALHERBESTRAAT TOT BY NON PAREIL TOT BY AFDELINGSPAD 1435, REGS IN AFDELINGSPAD 1438 TOT BY N1, LANGS N1 TOT BY HOOGSTRAAT WORCESTER AFDRAAI, REGS IN HOOGSTRAAT TOT BY ROBERTSON PAD, OOR RIEBEECKSTRAAT, OOR FABRIEKSTRAAT, OOR STOCKENSTROOMSTRAAT, LINKS IN ADDERLEYSTRAAT, LANGS ADDERLEYSTRAAT TOT BY HOU-AREA IN GREYSTRAAT WORCESTER EN TERUG OOR DIESELFDE ROETE.

H77 DE DOORNS N1 - WORCESTER

FROM STATION ROAD DE DOORNS LEFT INTO RETIEF STREET, RIGHT IN VOORTREKKER ROAD, LEFT IN MALHERBE ROAD ON R1435 RIGHT IN R1438 TO N1, RIGHT IN N1 TO WORCESTER LEFT HIGH STREET, LEFT IN ADDERLEY STREET TO THE BACK OF POST OFFICE RANK WORCESTER AND RETURN. H78 DE DOORNS - WORCESTER

VANAF RETIEFSTRAAT DE DOORNS, REGS IN VOORTREKKERWEG, LINKS IN MALHERBESTRAAT, LINKS IN AFDELINGSPAD 1435 VERBY GLEN OAK, EMAWENI, MORESON TOT BY ORCHARD, REGS IN AFDELINGSPAD 1438, VERBY HEXRIVIER, SANDHILLS TOT BY N1, REGS IN N1 VERBY KANETVLEI, DE WET TOT BY WORCESTER, LINKS IN HOOGSTRAAT, LINKS IN ROBERTSON PAD, REGS IN DURBANSTRAAT, LINKS IN ADERLEYSTRAAT TOT BY HOU AREA WORCESTER EN TERUG. J39 DE DOORNS - MOUNTAIN LODGE

FROM TAXI RANK AT ONE PRICE STORE, DE DOORNS, TURN RIGHT INTO STATION ROAD, RIGHT INTO VOORTREKKER ROAD, INTO MR0030 TO FARMS SITUATED ALONG MR0030 TO MOUNTAIN LODGE AND RETURN. J40 DE DOORNS - KLEINBERG

FROM TAXI RANK AT ONE PRICE STORE, DE DOORNS, TURN RIGHT INTO STATION ROAD, RIGHT INTO VOORTREKKER ROAD, LEFT INTO MALHERBE STREET WHICH BECOMES DRO1438, TO ORCHARD AND RIGHT INTO DR1435, TURN RIGHT INTO FARM ROAD TO KLEINBERG AND RETURN. J45 DE DOORNS - BO-VALLEI

VANAF TAXI STAANPLEK BY ONE PRICE STORE IN RETIEFSTRAAT, DE DOORNS, REGS IN STASIEWEG, REGS IN VOORTREKKERSTRAAT WAT MR0030 WORD, NA PLASE GELEË LANGS MR0030 TOT IN DIE BO-VALLEI EN TERUG MET DIESELFDE ROETE TOT BY STAANPLEK. J46 DE DOORNS - DE DOORNS

VANAF TAXI STAANPLEK BY ONE PRICE STORE IN RETIEFSTRAAT, DE DOORNS, DRAAI REGS IN STASIEWEG, DRAAI REGS IN VOORTREKKERSTRAAT, LINKS IN MALHERBESTRAAT WAT LATER DIE DRO1438 WORD NA ORCHARD EN REGS MET DR1435 ORCHARD/SANDHILLS NA PLASE NABY GELEË AAN DAARDIE TWEE PAAIE EN TERUG TOT BY STAANPLEK BY ONE PRINCE STORE, DE DOORNS. N33 DE DOORNS - WORCESTER

VANAF RETIEFSTRAAT DE DOORNS, REGS IN VOORTREKKERWEG, LINKS IN MALHERBESTRAAT TOT BY NON PAREIL TOT BY AFDELINGSPAD 1435, REGS IN AFDELINGSPAD 1438 TOT BY N1, LANGS N1 TOT BY HOOGSTRAAT WORCESTER AFDRAAI, LINKS IN HOOGSTRAAT TOT BY ROBERTSON PAD, DRAAI REGS IN DURBANSTRAAT LANGS DURBANSTRAAT, OOR RIEBEECKSTRAAT, OOR FAIRBAINSTRAAT, OOR STOCKENSTROOMSTRAAT. OOR BARINGSTRAAT. LINKS IN GREYSTRAAT. TOT BY HOU-AREA IN GREYSTRAAT WORCESTER EN TERUG ONDERWORPE AAN DIE VOLGENDE VOORWAARDES: (A) DAT GEEN PASSASIERS BY ENIGE ANDER HUURMOTORSTAANPLEK OPGETEL MAG WORD NIE. (B) DIE VOERTUIG MOET IN DIE NAAM VAN DIE APPLIKANT GEREGISTREER WEES. (C) DIE HOUER VAN HIERDIE PERMIT WORD BELET OM 'N OOREENKOMS AAN TE GAAN WAARKRAGTENS ENIGE ANDER PARTY GEMAGTIG WORD OM VIR EIE GEWIN PADVERVOER TE ONDERNEEM KRAGTENS MAGTIGING VERLEEN DEUR SLEGS 'N GEDEELTE VAN DIE ROETE NIE. HIERDIE PERMIT. (D) DIE VOLLEDIGE ROETE MOET BEDRYF WORD EN NIE N50 DE DOORNS - STERKSPRUIT FROM DE DOORNS VIA N1, TOUWSRIVER, LAINGSBURG, BEAUFORT WEST, THREE SISTERS, RICHMOND, COLESBERG, BURGERSDORP, ALIWAL NORTH, LADY GREY TO STERKSPRUIT TAXI RANK AND RETURN VIA THE SAME ROUTE. N51 DE DOORNS - VAALBANK FROM DE DOORNS VIA N1, TOUWSRIVIER, LAINGSBURG, BEAUFORT WEST, RIGHT IN R61, ABERDEEN, LEFT IN N9, GRAAFF REINET, RIGHT R61 CRADOCK, TARKASTAD, QUEENSTOWN TO R592 NGONYAMA TO VAALBANK AND RETURN VIA THE SAME ROUTE. **T56 DE DOORNS - TOUWS RIVER** FROM STATION ROAD IN DE DOORNS, RIGHT VOORTREKKER STREET THROUGH THE FARMS TO BO-VALLEI, LEFT IN N1 TO HEX VALLEY PASS, MATROOSBERG, TO TOUWS RIVER, RIGHT IN MAIN STREET TAXI RANK NEXT TO THE POST OFFICE, RIGHT TO LOCATION STREET AND BACK THE SAME ROUTE. **T57 DE DOORNS - KING WILLIAMS TOWN** FROM STATION ROAD IN DE DOORNS, LEFT VOORTREKKER STREET, LEFT IN N1 HEX VALLEY PASS, MATROOSBERG, TOUWS RIVER, LAINGSBURG, PRINCE ALBERT, LEEUW GANKA, BEAUFORT WEST, RIGHT IN R61 ABERDEEN, LEFT IN N10 GRAAF REINET, RIGHT IN R63 PEARSTON, SOMERSET-EAST, COOK HOUSE RIGHT EAST PORT, BEDFORD, ADELAIDE, FORT BEAUFORT, ALICE, MIDDLEDRIFT, DIMBAZA, KING WILLIAMS TOWN.

OP.8375068. (2) MIENIES WILLEM W ID NO 6901155164083. (3) DISTRICT: WORCESTER. POSTAL ADDRESS: 10 BERG STREET, TOUWSRIVIER, 6880. (4) NEW APPLICATION. (5) 1 X 23 PASSENGERS. (6) THE CONVEYANCE OF OTHER. (7) AUTHORITY: CHARTER SERVICE

FROM PICK UP POINTS WITHIN A RADIUS OF 160 KILOMETRES FROM PLACE OF BUSINESS SITUATED AT 10 BERG STREET, TOUWSRIVER TO POINTS WITHIN THE REPUBLIC OF SOUTH AFRICA AND RETURN. SCHOLAR SERVICE

THE CONVEYANCE OF LEARNERS FROM THEIR PLACE OF RESIDENCES IN MATROOSBERG AND TOUWS RIVER TO THEIR SCHOOLS NAMELY STEINTHAL SECONDARY SCHOOL IN TULBAGH, HEX VALLEY HIGH SCHOOL IN DE DOORNS AND STEENVLIET PRIMARY SCHOOL IN TOUWS RIVER AND RETURN. TIMETABLE

MORNING: 06H15 - 08H00 AFTERNOON: 13H00 - 15H30 MINIBUS SERVICE

834 TOUWSRIVIER - WORCESTER

VANAF TAXI STAANPLEK TE SPAR OP DIE HOEK VAN JANE - EN LOGANSTRAAT TOUWSRIVIER, NA N1, LINKS IN N1, DRAAI LINKS BY EERSTE VERKEERSLIG TE WORCESTER, IN HOOGSTRAAT, LANGS HOOGSTRAAT OOR ROBERTSON PAD, OOR RIEBEECKSTRAAT, OOR FAIRBURNSTRAAT, OOR STOCKENSTROOMSTRAAT, OOR BARINGSTRAAT, LINKS IN ADDERLEYSTRAAT NA HOU AREA TE GREYSTRAAT WORCESTER EN TERUG OOR DIESELFDE ROETE. 835 TOUWSRIVIER - TOUWSRIVIER

VANAF TAXI STAANPLEK TE SPAR OP DIE HOEK VAN JANE - EN LOGANSTRAAT TOUWSRIVIER NA PUNTE GELEE BINNE DIE MUNISIPALE GEBIED VAN TOUWSRIVIER EN TERUG OOR DIESELFDE ROETE. 764 DE DOORNS - WORCESTER

VANAF RETIEFSTRAAT DE DOORNS, REGS IN VOORTREKKERWEG, LINKS IN MALHERBESTRAAT TOT BY NON PAREIL TOT BY AFDELINGSPAD 1435, REGS IN AFDELINGSPAD 1438 TOT BY N1, LANGS N1 TOT BY HOOGSTRAAT WORCESTER AFDRAAI, REGS IN HOOGSTRAAT TOT BY ROBERTSON PAD, OOR RIEBEECKSTRAAT, OOR FABRIEKSTRAAT, OOR STOCKENSTROOMSTRAAT, LINKS IN ADDERLEYSTRAAT, LANGS ADDERLEYSTRAAT TOT BY HOU-AREA IN GREYSTRAAT WORCESTER EN TERUG OOR DIESELFDE ROETE.

H77 DE DOORNS N1 - WORCESTER

FROM STATION ROAD DE DOORNS LEFT INTO RETIEF STREET, RIGHT IN VOORTREKKER ROAD, LEFT IN MALHERBE ROAD ON R1435 RIGHT IN R1438 TO N1, RIGHT IN N1 TO WORCESTER LEFT HIGH STREET, LEFT IN ADDERLEY STREET TO THE BACK OF POST OFFICE RANK WORCESTER AND RETURN. H78 DE DOORNS - WORCESTER

VANAF RETIEFSTRAAT DE DOORNS, REGS IN VOORTREKKERWEG, LINKS IN MALHERBESTRAAT, LINKS IN AFDELINGSPAD 1435 VERBY GLEN OAK, EMAWENI, MORESON TOT BY ORCHARD, REGS IN AFDELINGSPAD 1438, VERBY HEXRIVIER, SANDHILLS TOT BY N1, REGS IN N1 VERBY KANETVLEI, DE WET TOT BY WORCESTER, LINKS IN HOOGSTRAAT, LINKS IN ROBERTSON PAD, REGS IN DURBANSTRAAT, LINKS IN ADERLEYSTRAAT TOT BY HOU AREA WORCESTER EN TERUG. J39 DE DOORNS - MOUNTAIN LODGE

FROM TAXI RANK AT ONE PRICE STORE, DE DOORNS, TURN RIGHT INTO STATION ROAD, RIGHT INTO VOORTREKKER ROAD, INTO MR0030 TO FARMS SITUATED ALONG MR0030 TO MOUNTAIN LODGE AND RETURN. J40 DE DOORNS - KLEINBERG

FROM TAXI RANK AT ONE PRICE STORE, DE DOORNS, TURN RIGHT INTO STATION ROAD, RIGHT INTO VOORTREKKER ROAD, LEFT INTO MALHERBE STREET WHICH BECOMES DRO1438, TO ORCHARD AND RIGHT INTO DR1435, TURN RIGHT INTO FARM ROAD TO KLEINBERG AND RETURN. J45 DE DOORNS - BO-VALLEI

VANAF TAXI STAANPLEK BY ONE PRICE STORE IN RETIEFSTRAAT, DE DOORNS, REGS IN STASIEWEG, REGS IN VOORTREKKERSTRAAT WAT MR0030 WORD, NA PLASE GELEË LANGS MR0030 TOT IN DIE BO-VALLEI EN TERUG MET DIESELFDE ROETE TOT BY STAANPLEK. J46 DE DOORNS - DE DOORNS

VANAF TAXI STAANPLEK BY ONE PRICE STORE IN RETIEFSTRAAT, DE DOORNS, DRAAI REGS IN STASIEWEG, DRAAI REGS IN VOORTREKKERSTRAAT, LINKS IN MALHERBESTRAAT WAT LATER DIE DRO1438 WORD NA ORCHARD EN REGS MET DR1435 ORCHARD/SANDHILLS NA PLASE NABY GELEË AAN DAARDIE TWEE PAAIE EN TERUG TOT BY STAANPLEK BY ONE PRINCE STORE, DE DOORNS. N33 DE DOORNS - WORCESTER

VANAF RETIEFSTRAAT DE DOORNS, REGS IN VOORTREKKERWEG, LINKS IN MALHERBESTRAAT TOT BY NON PAREIL TOT BY AFDELINGSPAD 1435, REGS IN AFDELINGSPAD 1438 TOT BY N1, LANGS N1 TOT BY HOOGSTRAAT WORCESTER AFDRAAI, LINKS IN HOOGSTRAAT TOT BY ROBERTSON PAD, DRAAI REGS IN DURBANSTRAAT LANGS DURBANSTRAAT, OOR RIEBEECKSTRAAT, OOR FAIRBAINSTRAAT, OOR STOCKENSTROOMSTRAAT, OOR BARINGSTRAAT, LINKS IN GREYSTRAAT, TOT BY HOU-AREA IN GREYSTRAAT WORCESTER EN TERUG ONDERWORPE AAN DIE VOLGENDE VOORWAARDES: (A) DAT GEEN PASSASIERS BY ENIGE ANDER HUURMOTORSTAANPLEK OPGETEL MAG WORD NIE. (B) DIE VOERTUIG MOET IN DIE NAAM VAN DIE APPLIKANT GEREGISTREER WEES. (C) DIE HOUER VAN HIERDIE PERMIT WORD BELET OM 'N OOREENKOMS AAN TE GAAN WAARKRAGTENS ENIGE ANDER PARTY

GEMAGTIG WORD OM VIR EIE GEWIN PADVERVOER TE ONDERNEEM KRAGTENS MAGTIGING

VERLEEN DEUR SLEGS 'N GEDEELTE VAN DIE ROETE NIE. HIERDIE PERMIT. (D) DIE VOLLEDIGE ROETE MOET BEDRYF WORD EN NIE N50 DE DOORNS - STERKSPRUIT

FROM DE DOORNS VIA N1, TOUWSRIVER, LAINGSBURG, BEAUFORT WEST, THREE SISTERS, RICHMOND, COLESBERG, BURGERSDORP, ALIWAL NORTH, LADY GREY TO STERKSPRUIT TAXI RANK AND RETURN VIA THE SAME ROUTE. N51 DE DOORNS - VAALBANK

FROM DE DOORNS VIA N1, TOUWSRIVIER, LAINGSBURG, BEAUFORT WEST, RIGHT IN R61, ABERDEEN, LEFT IN N9, GRAAFF REINET, RIGHT R61 CRADOCK, TARKASTAD, QUEENSTOWN TO R592 NGONYAMA TO VAALBANK AND RETURN VIA THE SAME ROUTE. T56 DE DOORNS - TOUWS RIVER

FROM STATION ROAD IN DE DOORNS, RIGHT VOORTREKKER STREET THROUGH THE FARMS TO BO-VALLEI, LEFT IN N1 TO HEX VALLEY PASS, MATROOSBERG, TO TOUWS RIVER, RIGHT IN MAIN STREET TAXI RANK NEXT TO THE POST OFFICE, RIGHT TO LOCATION STREET AND BACK THE SAME ROUTE. T57 DE DOORNS - KING WILLIAMS TOWN

FROM STATION ROAD IN DE DOORNS, LEFT VOORTREKKER STREET, LEFT IN N1 HEX VALLEY PASS, MATROOSBERG, TOUWS RIVER, LAINGSBURG, PRINCE ALBERT, LEEUW GANKA, BEAUFORT WEST, RIGHT IN R61 ABERDEEN, LEFT IN N10 GRAAF REINET, RIGHT IN R63 PEARSTON, SOMERSET-EAST, COOK HOUSE RIGHT EAST PORT, BEDFORD, ADELAIDE, FORT BEAUFORT, ALICE, MIDDLEDRIFT, DIMBAZA, KING WILLIAMS TOWN.

OP.8375069. (2) MIENIES WILLEM W ID NO 6901155164083. (3) DISTRICT: WORCESTER. POSTAL ADDRESS: 10 BERG STREET, TOUWSRIVIER, 6880. (4) NEW APPLICATION. (5) 1 X 20 PASSENGERS. (6) THE CONVEYANCE OF OTHER. (7) AUTHORITY: CHARTER SERVICE

FROM PICK UP POINTS WITHIN A RADIUS OF 160 KILOMETRES FROM PLACE OF BUSINESS SITUATED AT 10 BERG STREET, TOUWSRIVER TO POINTS WITHIN THE REPUBLIC OF SOUTH AFRICA AND RETURN. SCHOLAR SERVICE

THE CONVEYANCE OF LEARNERS FROM THEIR PLACE OF RESIDENCES IN MATROOSBERG AND TOUWS RIVER TO THEIR SCHOOLS NAMELY STEINTHAL SECONDARY SCHOOL IN TULBAGH, HEX VALLEY HIGH SCHOOL IN DE DOORNS AND STEENVLIET PRIMARY SCHOOL IN TOUWS RIVER AND RETURN. TIMETABLE

MORNING: 06H15 - 08H00 AFTERNOON: 13H00 - 15H30 MINIBUS SERVICE

834 TOUWSRIVIER - WORCESTER

VANAF TAXI STAANPLEK TE SPAR OP DIE HOEK VAN JANE - EN LOGANSTRAAT TOUWSRIVIER, NA N1, LINKS IN N1, DRAAI LINKS BY EERSTE VERKEERSLIG TE WORCESTER, IN HOOGSTRAAT, LANGS HOOGSTRAAT OOR ROBERTSON PAD, OOR RIEBEECKSTRAAT, OOR FAIRBURNSTRAAT, OOR STOCKENSTROOMSTRAAT, OOR BARINGSTRAAT, LINKS IN ADDERLEYSTRAAT NA HOU AREA TE GREYSTRAAT WORCESTER EN TERUG OOR DIESELFDE ROETE. 835 TOUWSRIVIER - TOUWSRIVIER

VANAF TAXI STAANPLEK TE SPAR OP DIE HOEK VAN JANE - EN LOGANSTRAAT TOUWSRIVIER NA PUNTE GELEE BINNE DIE MUNISIPALE GEBIED VAN TOUWSRIVIER EN TERUG OOR DIESELFDE ROETE. 764 DE DOORNS - WORCESTER

VANAF RETIEFSTRAAT DE DOORNS, REGS IN VOORTREKKERWEG, LINKS IN MALHERBESTRAAT TOT BY NON PAREIL TOT BY AFDELINGSPAD 1435, REGS IN AFDELINGSPAD 1438 TOT BY N1, LANGS N1 TOT BY HOOGSTRAAT WORCESTER AFDRAAI, REGS IN HOOGSTRAAT TOT BY ROBERTSON PAD, OOR RIEBEECKSTRAAT, OOR FABRIEKSTRAAT, OOR STOCKENSTROOMSTRAAT, LINKS IN ADDERLEYSTRAAT, LANGS ADDERLEYSTRAAT TOT BY HOU-AREA IN GREYSTRAAT WORCESTER EN TERUG OOR DIESELFDE ROETE. H77 DE DOORNS N1 - WORCESTER

FROM STATION ROAD DE DOORNS LEFT INTO RETIEF STREET, RIGHT IN VOORTREKKER ROAD, LEFT IN MALHERBE ROAD ON R1435 RIGHT IN R1438 TO N1, RIGHT IN N1 TO WORCESTER LEFT HIGH STREET, LEFT IN ADDERLEY STREET TO THE BACK OF POST OFFICE RANK WORCESTER AND RETURN. H78 DE DOORNS - WORCESTER

VANAF RETIEFSTRAAT DE DOORNS, REGS IN VOORTREKKERWEG, LINKS IN MALHERBESTRAAT, LINKS IN AFDELINGSPAD 1435 VERBY GLEN OAK, EMAWENI, MORESON TOT BY ORCHARD, REGS IN AFDELINGSPAD 1438, VERBY HEXRIVIER, SANDHILLS TOT BY N1, REGS IN N1 VERBY KANETVLEI, DE WET TOT BY WORCESTER, LINKS IN HOOGSTRAAT, LINKS IN ROBERTSON PAD, REGS IN DURBANSTRAAT, LINKS IN ADERLEYSTRAAT TOT BY HOU AREA WORCESTER EN TERUG. J39 DE DOORNS - MOUNTAIN LODGE

FROM TAXI RANK AT ONE PRICE STORE, DE DOORNS, TURN RIGHT INTO STATION ROAD, RIGHT INTO VOORTREKKER ROAD, INTO MR0030 TO FARMS SITUATED ALONG MR0030 TO MOUNTAIN LODGE AND RETURN. J40 DE DOORNS - KLEINBERG

FROM TAXI RANK AT ONE PRICE STORE, DE DOORNS, TURN RIGHT INTO STATION ROAD, RIGHT INTO VOORTREKKER ROAD, LEFT INTO MALHERBE STREET WHICH BECOMES DRO1438, TO ORCHARD AND RIGHT INTO DR1435, TURN RIGHT INTO FARM ROAD TO KLEINBERG AND RETURN. J45 DE DOORNS - BO-VALLEI

VANAF TAXI STAANPLEK BY ONE PRICE STORE IN RETIEFSTRAAT, DE DOORNS, REGS IN STASIEWEG, REGS IN VOORTREKKERSTRAAT WAT MR0030 WORD, NA PLASE GELEË LANGS MR0030 TOT IN DIE BO-VALLEI EN TERUG MET DIESELFDE ROETE TOT BY STAANPLEK. J46 DE DOORNS - DE DOORNS

VANAF TAXI STAANPLEK BY ONE PRICE STORE IN RETIEFSTRAAT, DE DOORNS, DRAAI REGS IN STASIEWEG, DRAAI REGS IN VOORTREKKERSTRAAT, LINKS IN MALHERBESTRAAT WAT LATER DIE DRO1438 WORD NA ORCHARD EN REGS MET DR1435 ORCHARD/SANDHILLS NA PLASE NABY GELEË AAN DAARDIE TWEE PAAIE EN TERUG TOT BY STAANPLEK BY ONE PRINCE STORE, DE DOORNS. N33 DE DOORNS - WORCESTER

VANAF RETIEFSTRAAT DE DOORNS, REGS IN VOORTREKKERWEG, LINKS IN MALHERBESTRAAT TOT BY NON PAREIL TOT BY AFDELINGSPAD 1435, REGS IN AFDELINGSPAD 1438 TOT BY N1, LANGS N1 TOT BY HOOGSTRAAT WORCESTER AFDRAAI, LINKS IN HOOGSTRAAT TOT BY ROBERTSON PAD, DRAAI REGS IN DURBANSTRAAT LANGS DURBANSTRAAT, OOR RIEBEECKSTRAAT, OOR FAIRBAINSTRAAT, OOR STOCKENSTROOMSTRAAT, OOR BARINGSTRAAT, LINKS IN GREYSTRAAT, TOT BY HOU-AREA IN GREYSTRAAT WORCESTER EN TERUG ONDERWORPE AAN DIE VOLGENDE VOORWAARDES: (A) DAT GEEN PASSASIERS BY ENIGE ANDER HUURMOTORSTAANPLEK OPGETEL MAG WORD NIE. (B) DIE VOERTUIG MOET IN DIE NAAM VAN DIE APPLIKANT GEREGISTREER WEES. (C) DIE HOUER VAN HIERDIE PERMIT WORD BELET OM 'N OOREENKOMS AAN TE GAAN WAARKRAGTENS ENIGE ANDER PARTY GEMAGTIG WORD OM VIR EIE GEWIN PADVERVOER TE ONDERNEEM KRAGTENS MAGTIGING

VERLEEN DEUR SLEGS 'N GEDEELTE VAN DIE ROETE NIE. HIERDIE PERMIT. (D) DIE VOLLEDIGE ROETE MOET BEDRYF WORD EN NIE N50 DE DOORNS - STERKSPRUIT

FROM DE DOORNS VIA N1, TOUWSRIVER, LAINGSBURG, BEAUFORT WEST, THREE SISTERS, RICHMOND, COLESBERG, BURGERSDORP, ALIWAL NORTH, LADY GREY TO STERKSPRUIT TAXI RANK AND RETURN VIA THE SAME ROUTE. N51 DE DOORNS - VAALBANK

FROM DE DOORNS VIA N1, TOUWSRIVIER, LAINGSBURG, BEAUFORT WEST, RIGHT IN R61, ABERDEEN, LEFT IN N9, GRAAFF REINET, RIGHT R61 CRADOCK, TARKASTAD, QUEENSTOWN TO R592 NGONYAMA TO VAALBANK AND RETURN VIA THE SAME ROUTE. T56 DE DOORNS - TOUWS RIVER

FROM STATION ROAD IN DE DOORNS, RIGHT VOORTREKKER STREET THROUGH THE FARMS

TO BO-VALLEI, LEFT IN N1 TO HEX VALLEY PASS, MATROOSBERG, TO TOUWS RIVER, RIGHT IN MAIN STREET TAXI RANK NEXT TO THE POST OFFICE, RIGHT TO LOCATION STREET AND BACK THE SAME ROUTE. T57 DE DOORNS - KING WILLIAMS TOWN

FROM STATION ROAD IN DE DOORNS, LEFT VOORTREKKER STREET, LEFT IN N1 HEX VALLEY PASS, MATROOSBERG, TOUWS RIVER, LAINGSBURG, PRINCE ALBERT, LEEUW GANKA, BEAUFORT WEST, RIGHT IN R61 ABERDEEN, LEFT IN N10 GRAAF REINET, RIGHT IN R63 PEARSTON, SOMERSET-EAST, COOK HOUSE RIGHT EAST PORT, BEDFORD, ADELAIDE, FORT BEAUFORT, ALICE, MIDDLEDRIFT, DIMBAZA, KING WILLIAMS TOWN.

OP.8375070. (2) MIENIES WILLEM W ID NO 6901155164083. (3) DISTRICT: WORCESTER. POSTAL ADDRESS: 10 BERG STREET, TOUWSRIVIER, 6880. (4) NEW APPLICATION. (5) 1 X 15 PASSENGERS. (6) THE CONVEYANCE OF OTHER. (7) AUTHORITY: CHARTER SERVICE

FROM PICK UP POINTS WITHIN A RADIUS OF 160 KILOMETRES FROM PLACE OF BUSINESS SITUATED AT 10 BERG STREET, TOUWSRIVER TO POINTS WITHIN THE REPUBLIC OF SOUTH AFRICA AND RETURN. SCHOLAR SERVICE

THE CONVEYANCE OF LEARNERS FROM THEIR PLACE OF RESIDENCES IN MATROOSBERG AND TOUWS RIVER TO THEIR SCHOOLS NAMELY STEINTHAL SECONDARY SCHOOL IN TULBAGH, HEX VALLEY HIGH SCHOOL IN DE DOORNS AND STEENVLIET PRIMARY SCHOOL IN TOUWS RIVER AND RETURN. TIMETABLE

MORNING: 06H15 - 08H00 AFTERNOON: 13H00 - 15H30 MINIBUS SERVICE

834 TOUWSRIVIER - WORCESTER

VANAF TAXI STAANPLEK TE SPAR OP DIE HOEK VAN JANE - EN LOGANSTRAAT TOUWSRIVIER, NA N1, LINKS IN N1, DRAAI LINKS BY EERSTE VERKEERSLIG TE WORCESTER, IN HOOGSTRAAT, LANGS HOOGSTRAAT OOR ROBERTSON PAD, OOR RIEBEECKSTRAAT, OOR FAIRBURNSTRAAT, OOR STOCKENSTROOMSTRAAT, OOR BARINGSTRAAT, LINKS IN ADDERLEYSTRAAT NA HOU AREA TE GREYSTRAAT WORCESTER EN TERUG OOR DIESELFDE ROETE. 835 TOUWSRIVIER - TOUWSRIVIER

VANAF TAXI STAANPLEK TE SPAR OP DIE HOEK VAN JANE - EN LOGANSTRAAT TOUWSRIVIER NA PUNTE GELEE BINNE DIE MUNISIPALE GEBIED VAN TOUWSRIVIER EN TERUG OOR DIESELFDE ROETE. 764 DE DOORNS - WORCESTER

VANAF RETIEFSTRAAT DE DOORNS, REGS IN VOORTREKKERWEG, LINKS IN MALHERBESTRAAT TOT BY NON PAREIL TOT BY AFDELINGSPAD 1435, REGS IN AFDELINGSPAD 1438 TOT BY N1, LANGS N1 TOT BY HOOGSTRAAT WORCESTER AFDRAAI, REGS IN HOOGSTRAAT TOT BY ROBERTSON PAD, OOR RIEBEECKSTRAAT, OOR FABRIEKSTRAAT, OOR STOCKENSTROOMSTRAAT, LINKS IN ADDERLEYSTRAAT, LANGS ADDERLEYSTRAAT TOT BY HOU-AREA IN GREYSTRAAT WORCESTER EN TERUG OOR DIESELFDE ROETE.

H77 DE DOORNS N1 - WORCESTER

FROM STATION ROAD DE DOORNS LEFT INTO RETIEF STREET, RIGHT IN VOORTREKKER ROAD, LEFT IN MALHERBE ROAD ON R1435 RIGHT IN R1438 TO N1, RIGHT IN N1 TO WORCESTER LEFT HIGH STREET, LEFT IN ADDERLEY STREET TO THE BACK OF POST OFFICE RANK WORCESTER AND RETURN. H78 DE DOORNS - WORCESTER

VANAF RETIEFSTRAAT DE DOORNS, REGS IN VOORTREKKERWEG, LINKS IN MALHERBESTRAAT, LINKS IN AFDELINGSPAD 1435 VERBY GLEN OAK, EMAWENI, MORESON TOT BY ORCHARD, REGS IN AFDELINGSPAD 1438, VERBY HEXRIVIER, SANDHILLS TOT BY N1, REGS IN N1 VERBY KANETVLEI, DE WET TOT BY WORCESTER, LINKS IN HOOGSTRAAT, LINKS IN ROBERTSON PAD, REGS IN DURBANSTRAAT, LINKS IN ADERLEYSTRAAT TOT BY HOU AREA WORCESTER EN TERUG.

J39 DE DOORNS - MOUNTAIN LODGE

FROM TAXI RANK AT ONE PRICE STORE, DE DOORNS, TURN RIGHT INTO STATION ROAD, RIGHT INTO VOORTREKKER ROAD, INTO MR0030 TO FARMS SITUATED ALONG MR0030 TO MOUNTAIN LODGE AND RETURN. J40 DE DOORNS - KLEINBERG

FROM TAXI RANK AT ONE PRICE STORE, DE DOORNS, TURN RIGHT INTO STATION ROAD, RIGHT INTO VOORTREKKER ROAD, LEFT INTO MALHERBE STREET WHICH BECOMES DRO1438, TO ORCHARD AND RIGHT INTO DR1435, TURN RIGHT INTO FARM ROAD TO KLEINBERG AND RETURN. J45 DE DOORNS - BO-VALLEI

- - - - -

VANAF TAXI STAANPLEK BY ONE PRICE STORE IN RETIEFSTRAAT, DE DOORNS, REGS IN STASIEWEG, REGS IN VOORTREKKERSTRAAT WAT MR0030 WORD, NA PLASE GELEË LANGS MR0030 TOT IN DIE BO-VALLEI EN TERUG MET DIESELFDE ROETE TOT BY STAANPLEK. J46 DE DOORNS - DE DOORNS

VANAF TAXI STAANPLEK BY ONE PRICE STORE IN RETIEFSTRAAT, DE DOORNS, DRAAI REGS IN STASIEWEG, DRAAI REGS IN VOORTREKKERSTRAAT, LINKS IN MALHERBESTRAAT WAT LATER DIE DRO1438 WORD NA ORCHARD EN REGS MET DR1435 ORCHARD/SANDHILLS NA PLASE NABY GELEË AAN DAARDIE TWEE PAAIE EN TERUG TOT BY STAANPLEK BY ONE PRINCE STORE, DE DOORNS. N33 DE DOORNS - WORCESTER

VANAF RETIEFSTRAAT DE DOORNS, REGS IN VOORTREKKERWEG, LINKS IN MALHERBESTRAAT TOT BY NON PAREIL TOT BY AFDELINGSPAD 1435, REGS IN AFDELINGSPAD 1438 TOT BY N1, LANGS N1 TOT BY HOOGSTRAAT WORCESTER AFDRAAI, LINKS IN HOOGSTRAAT TOT BY ROBERTSON PAD, DRAAI REGS IN DURBANSTRAAT LANGS DURBANSTRAAT, OOR RIEBEECKSTRAAT, OOR FAIRBAINSTRAAT, OOR STOCKENSTROOMSTRAAT, OOR BARINGSTRAAT, LINKS IN GREYSTRAAT, TOT BY HOU-AREA IN GREYSTRAAT WORCESTER EN TERUG ONDERWORPE AAN DIE VOLGENDE VOORWAARDES: (A) DAT GEEN PASSASIERS BY ENIGE ANDER HUURMOTORSTAANPLEK OPGETEL MAG WORD NIE. (B) DIE VOERTUIG MOET IN DIE NAAM VAN DIE APPLIKANT GEREGISTREER WEES. (C) DIE HOUER VAN HIERDIE PERMIT WORD BELET OM 'N OOREENKOMS AAN TE GAAN WAARKRAGTENS ENIGE ANDER PARTY

GEMAGTIG WORD OM VIR EIE GEWIN PADVERVOER TE ONDERNEEM KRAGTENS MAGTIGING VERLEEN DEUR SLEGS 'N GEDEELTE VAN DIE ROETE NIE. HIERDIE PERMIT. (D) DIE VOLLEDIGE ROETE MOET BEDRYF WORD EN NIE N50 DE DOORNS - STERKSPRUIT

FROM DE DOORNS VIA N1, TOUWSRIVER, LAINGSBURG, BEAUFORT WEST, THREE SISTERS, RICHMOND, COLESBERG, BURGERSDORP, ALIWAL NORTH, LADY GREY TO STERKSPRUIT TAXI RANK AND RETURN VIA THE SAME ROUTE. N51 DE DOORNS - VAALBANK

FROM DE DOORNS VIA N1, TOUWSRIVIER, LAINGSBURG, BEAUFORT WEST, RIGHT IN R61, ABERDEEN, LEFT IN N9, GRAAFF REINET, RIGHT R61 CRADOCK, TARKASTAD, QUEENSTOWN TO R592 NGONYAMA TO VAALBANK AND RETURN VIA THE SAME ROUTE. T56 DE DOORNS - TOUWS RIVER

FROM STATION ROAD IN DE DOORNS, RIGHT VOORTREKKER STREET THROUGH THE FARMS TO BO-VALLEI, LEFT IN N1 TO HEX VALLEY PASS, MATROOSBERG, TO TOUWS RIVER, RIGHT IN MAIN STREET TAXI RANK NEXT TO THE POST OFFICE, RIGHT TO LOCATION STREET AND BACK THE SAME ROUTE. T57 DE DOORNS - KING WILLIAMS TOWN

FROM STATION ROAD IN DE DOORNS, LEFT VOORTREKKER STREET, LEFT IN N1 HEX VALLEY PASS, MATROOSBERG, TOUWS RIVER, LAINGSBURG, PRINCE ALBERT, LEEUW GANKA, BEAUFORT WEST, RIGHT IN R61 ABERDEEN, LEFT IN N10 GRAAF REINET, RIGHT IN R63 PEARSTON, SOMERSET-EAST, COOK HOUSE RIGHT EAST PORT, BEDFORD, ADELAIDE, FORT BEAUFORT, ALICE, MIDDLEDRIFT, DIMBAZA, KING WILLIAMS TOWN.

OP.8375071. (2) MIENIES WILLEM W ID NO 6901155164083. (3) DISTRICT: WORCESTER. POSTAL ADDRESS: 10 BERG STREET, TOUWSRIVIER, 6880. (4) NEW APPLICATION. (5) 1 X 13 PASSENGERS. (6) THE CONVEYANCE OF OTHER. (7) AUTHORITY: CHARTER SERVICE

FROM PICK UP POINTS WITHIN A RADIUS OF 160 KILOMETRES FROM PLACE OF BUSINESS SITUATED AT 10 BERG STREET, TOUWSRIVER TO POINTS WITHIN THE REPUBLIC OF SOUTH AFRICA AND RETURN. SCHOLAR SERVICE

THE CONVEYANCE OF LEARNERS FROM THEIR PLACE OF RESIDENCES IN MATROOSBERG AND TOUWS RIVER TO THEIR SCHOOLS NAMELY STEINTHAL SECONDARY SCHOOL IN TULBAGH, HEX VALLEY HIGH SCHOOL IN DE DOORNS AND STEENVLIET PRIMARY SCHOOL IN TOUWS RIVER AND RETURN. TIMETABLE

MORNING: 06H15 - 08H00 AFTERNOON: 13H00 - 15H30 MINIBUS SERVICE

834 TOUWSRIVIER - WORCESTER

VANAF TAXI STAANPLEK TE SPAR OP DIE HOEK VAN JANE - EN LOGANSTRAAT TOUWSRIVIER, NA N1, LINKS IN N1, DRAAI LINKS BY EERSTE VERKEERSLIG TE WORCESTER, IN HOOGSTRAAT, LANGS HOOGSTRAAT OOR ROBERTSON PAD, OOR RIEBEECKSTRAAT, OOR FAIRBURNSTRAAT, OOR STOCKENSTROOMSTRAAT, OOR BARINGSTRAAT, LINKS IN ADDERLEYSTRAAT NA HOU AREA TE GREYSTRAAT WORCESTER EN TERUG OOR DIESELFDE ROETE. 835 TOUWSRIVIER - TOUWSRIVIER

VANAF TAXI STAANPLEK TE SPAR OP DIE HOEK VAN JANE - EN LOGANSTRAAT TOUWSRIVIER NA PUNTE GELEE BINNE DIE MUNISIPALE GEBIED VAN TOUWSRIVIER EN TERUG OOR DIESELFDE ROETE. 764 DE DOORNS - WORCESTER

VANAF RETIEFSTRAAT DE DOORNS, REGS IN VOORTREKKERWEG, LINKS IN MALHERBESTRAAT TOT BY NON PAREIL TOT BY AFDELINGSPAD 1435, REGS IN AFDELINGSPAD 1438 TOT BY N1, LANGS N1 TOT BY HOOGSTRAAT WORCESTER AFDRAAI, REGS IN HOOGSTRAAT TOT BY ROBERTSON PAD, OOR RIEBEECKSTRAAT, OOR FABRIEKSTRAAT, OOR STOCKENSTROOMSTRAAT, LINKS IN ADDERLEYSTRAAT, LANGS ADDERLEYSTRAAT TOT BY HOU-AREA IN GREYSTRAAT WORCESTER EN TERUG OOR DIESELFDE ROETE.

H77 DE DOORNS N1 - WORCESTER

FROM STATION ROAD DE DOORNS LEFT INTO RETIEF STREET, RIGHT IN VOORTREKKER ROAD, LEFT IN MALHERBE ROAD ON R1435 RIGHT IN R1438 TO N1, RIGHT IN N1 TO WORCESTER LEFT HIGH STREET, LEFT IN ADDERLEY STREET TO THE BACK OF POST OFFICE RANK WORCESTER AND RETURN. H78 DE DOORNS - WORCESTER

VANAF RETIEFSTRAAT DE DOORNS, REGS IN VOORTREKKERWEG, LINKS IN MALHERBESTRAAT, LINKS IN AFDELINGSPAD 1435 VERBY GLEN OAK, EMAWENI, MORESON TOT BY ORCHARD, REGS IN AFDELINGSPAD 1438, VERBY HEXRIVIER, SANDHILLS TOT BY N1, REGS IN N1 VERBY KANETVLEI, DE WET TOT BY WORCESTER, LINKS IN HOOGSTRAAT, LINKS IN ROBERTSON PAD, REGS IN DURBANSTRAAT, LINKS IN ADERLEYSTRAAT TOT BY HOU AREA WORCESTER EN TERUG. J39 DE DOORNS - MOUNTAIN LODGE

FROM TAXI RANK AT ONE PRICE STORE, DE DOORNS, TURN RIGHT INTO STATION ROAD, RIGHT INTO VOORTREKKER ROAD, INTO MR0030 TO FARMS SITUATED ALONG MR0030 TO MOUNTAIN LODGE AND RETURN. J40 DE DOORNS - KLEINBERG

FROM TAXI RANK AT ONE PRICE STORE, DE DOORNS, TURN RIGHT INTO STATION ROAD, RIGHT INTO VOORTREKKER ROAD, LEFT INTO MALHERBE STREET WHICH BECOMES DR01438, TO ORCHARD AND RIGHT INTO DR1435, TURN RIGHT INTO FARM ROAD TO KLEINBERG AND RETURN. J45 DE DOORNS - BO-VALLEI

VANAF TAXI STAANPLEK BY ONE PRICE STORE IN RETIEFSTRAAT, DE DOORNS, REGS IN STASIEWEG, REGS IN VOORTREKKERSTRAAT WAT MR0030 WORD, NA PLASE GELEË LANGS

MR0030 TOT IN DIE BO-VALLEI EN TERUG MET DIESELFDE ROETE TOT BY STAANPLEK. J46 DE DOORNS - DE DOORNS

VANAF TAXI STAANPLEK BY ONE PRICE STORE IN RETIEFSTRAAT, DE DOORNS, DRAAI REGS IN STASIEWEG, DRAAI REGS IN VOORTREKKERSTRAAT, LINKS IN MALHERBESTRAAT WAT LATER DIE DRO1438 WORD NA ORCHARD EN REGS MET DR1435 ORCHARD/SANDHILLS NA PLASE NABY GELEË AAN DAARDIE TWEE PAAIE EN TERUG TOT BY STAANPLEK BY ONE PRINCE STORE, DE DOORNS. N33 DE DOORNS - WORCESTER

VANAF RETIEFSTRAAT DE DOORNS, REGS IN VOORTREKKERWEG, LINKS IN MALHERBESTRAAT TOT BY NON PAREIL TOT BY AFDELINGSPAD 1435, REGS IN AFDELINGSPAD 1438 TOT BY N1, LANGS N1 TOT BY HOOGSTRAAT WORCESTER AFDRAAI, LINKS IN HOOGSTRAAT TOT BY ROBERTSON PAD, DRAAI REGS IN DURBANSTRAAT LANGS DURBANSTRAAT, OOR RIEBEECKSTRAAT, OOR FAIRBAINSTRAAT, OOR STOCKENSTROOMSTRAAT, OOR BARINGSTRAAT, LINKS IN GREYSTRAAT, TOT BY HOU-AREA IN GREYSTRAAT WORCESTER EN TERUG ONDERWORPE AAN DIE VOLGENDE VOORWAARDES: (A) DAT GEEN PASSASIERS BY ENIGE ANDER HUURMOTORSTAANPLEK OPGETEL MAG WORD NIE. (B) DIE VOERTUIG MOET IN DIE NAAM VAN DIE APPLIKANT GEREGISTREER WEES. (C) DIE HOUER VAN HIERDIE PERMIT WORD BELET OM 'N OOREENKOMS AAN TE GAAN WAARKRAGTENS ENIGE ANDER PARTY GEMAGTIG WORD OM VIR EIE GEWIN PADVERVOER TE ONDERNEEM KRAGTENS MAGTIGING VERLEEN DEUR SLEGS 'N GEDEELTE VAN DIE ROETE NIE. HIERDIE PERMIT. (D) DIE VOLLEDIGE ROETE MOET BEDRYF WORD EN NIE

N51 DE DOORNS - VAALBANK

FROM DE DOORNS VIA N1, TOUWSRIVIER, LAINGSBURG, BEAUFORT WEST, RIGHT IN R61, ABERDEEN, LEFT IN N9, GRAAFF REINET, RIGHT R61 CRADOCK, TARKASTAD, QUEENSTOWN TO R592 NGONYAMA TO VAALBANK AND RETURN VIA THE SAME ROUTE. T56 DE DOORNS - TOUWS RIVER

FROM STATION ROAD IN DE DOORNS, RIGHT VOORTREKKER STREET THROUGH THE FARMS TO BO-VALLEI, LEFT IN N1 TO HEX VALLEY PASS, MATROOSBERG, TO TOUWS RIVER, RIGHT IN MAIN STREET TAXI RANK NEXT TO THE POST OFFICE, RIGHT TO LOCATION STREET AND BACK THE SAME ROUTE. T57 DE DOORNS - KING WILLIAMS TOWN

FROM STATION ROAD IN DE DOORNS, LEFT VOORTREKKER STREET, LEFT IN N1 HEX VALLEY PASS, MATROOSBERG, TOUWS RIVER, LAINGSBURG, PRINCE ALBERT, LEEUW GANKA, BEAUFORT WEST, RIGHT IN R61 ABERDEEN, LEFT IN N10 GRAAF REINET, RIGHT IN R63 PEARSTON, SOMERSET-EAST, COOK HOUSE RIGHT EAST PORT, BEDFORD, ADELAIDE, FORT BEAUFORT, ALICE, MIDDLEDRIFT, DIMBAZA, KING WILLIAMS TOWN.

OP.8375072. (2) MIENIES WILLEM W ID NO 6901155164083. (3) DISTRICT: WORCESTER. POSTAL ADDRESS: 10 BERG STREET, TOUWSRIVIER, 6880. (4) NEW APPLICATION. (5) 1 X 36 PASSENGERS. (6) THE CONVEYANCE OF OTHER. (7) AUTHORITY: CHARTER SERVICE

FROM PICK UP POINTS WITHIN A RADIUS OF 160 KILOMETRES FROM PLACE OF BUSINESS SITUATED AT 10 BERG STREET, TOUWSRIVER TO POINTS WITHIN THE REPUBLIC OF SOUTH AFRICA AND RETURN. SCHOLAR SERVICE

THE CONVEYANCE OF LEARNERS FROM THEIR PLACE OF RESIDENCES IN MATROOSBERG AND TOUWS RIVER TO THEIR SCHOOLS NAMELY STEINTHAL SECONDARY SCHOOL IN TULBAGH, HEX VALLEY HIGH SCHOOL IN DE DOORNS AND STEENVLIET PRIMARY SCHOOL IN TOUWS RIVER AND RETURN. TIMETABLE

MORNING: 06H15 - 08H00 AFTERNOON: 13H00 - 15H30 MINIBUS SERVICE 834 TOUWSRIVIER - WORCESTER

VANAF TAXI STAANPLEK TE SPAR OP DIE HOEK VAN JANE - EN LOGANSTRAAT TOUWSRIVIER, NA N1, LINKS IN N1, DRAAI LINKS BY EERSTE VERKEERSLIG TE WORCESTER, IN HOOGSTRAAT, LANGS HOOGSTRAAT OOR ROBERTSON PAD, OOR RIEBEECKSTRAAT, OOR FAIRBURNSTRAAT, OOR STOCKENSTROOMSTRAAT, OOR BARINGSTRAAT, LINKS IN ADDERLEYSTRAAT NA HOU AREA TE GREYSTRAAT WORCESTER EN TERUG OOR DIESELFDE ROETE. 835 TOUWSRIVIER - TOUWSRIVIER

VANAF TAXI STAANPLEK TE SPAR OP DIE HOEK VAN JANE - EN LOGANSTRAAT TOUWSRIVIER NA PUNTE GELEE BINNE DIE MUNISIPALE GEBIED VAN TOUWSRIVIER EN TERUG OOR DIESELFDE ROETE. 764 DE DOORNS - WORCESTER

VANAF RETIEFSTRAAT DE DOORNS, REGS IN VOORTREKKERWEG, LINKS IN MALHERBESTRAAT TOT BY NON PAREIL TOT BY AFDELINGSPAD 1435, REGS IN AFDELINGSPAD 1438 TOT BY N1, LANGS N1 TOT BY HOOGSTRAAT WORCESTER AFDRAAI, REGS IN HOOGSTRAAT TOT BY ROBERTSON PAD, OOR RIEBEECKSTRAAT, OOR FABRIEKSTRAAT, OOR STOCKENSTROOMSTRAAT, LINKS IN ADDERLEYSTRAAT, LANGS ADDERLEYSTRAAT TOT BY HOU-AREA IN GREYSTRAAT WORCESTER EN TERUG OOR DIESELFDE ROETE.

H77 DE DOORNS N1 - WORCESTER

FROM STATION ROAD DE DOORNS LEFT INTO RETIEF STREET, RIGHT IN VOORTREKKER ROAD, LEFT IN MALHERBE ROAD ON R1435 RIGHT IN R1438 TO N1, RIGHT IN N1 TO WORCESTER LEFT HIGH STREET, LEFT IN ADDERLEY STREET TO THE BACK OF POST OFFICE RANK WORCESTER AND RETURN. H78 DE DOORNS - WORCESTER

VANAF RETIEFSTRAAT DE DOORNS, REGS IN VOORTREKKERWEG, LINKS IN MALHERBESTRAAT, LINKS IN AFDELINGSPAD 1435 VERBY GLEN OAK, EMAWENI, MORESON TOT BY ORCHARD, REGS IN AFDELINGSPAD 1438, VERBY HEXRIVIER, SANDHILLS TOT BY N1, REGS IN N1 VERBY KANETVLEI, DE WET TOT BY WORCESTER, LINKS IN HOOGSTRAAT, LINKS IN ROBERTSON PAD, REGS IN DURBANSTRAAT, LINKS IN ADERLEYSTRAAT TOT BY HOU AREA WORCESTER EN TERUG. J39 DE DOORNS - MOUNTAIN LODGE

FROM TAXI RANK AT ONE PRICE STORE, DE DOORNS, TURN RIGHT INTO STATION ROAD, RIGHT INTO VOORTREKKER ROAD, INTO MR0030 TO FARMS SITUATED ALONG MR0030 TO MOUNTAIN LODGE AND RETURN. J40 DE DOORNS - KLEINBERG

FROM TAXI RANK AT ONE PRICE STORE, DE DOORNS, TURN RIGHT INTO STATION ROAD, RIGHT INTO VOORTREKKER ROAD, LEFT INTO MALHERBE STREET WHICH BECOMES DRO1438, TO ORCHARD AND RIGHT INTO DR1435, TURN RIGHT INTO FARM ROAD TO KLEINBERG AND RETURN. J45 DE DOORNS - BO-VALLEI

VANAF TAXI STAANPLEK BY ONE PRICE STORE IN RETIEFSTRAAT, DE DOORNS, REGS IN STASIEWEG, REGS IN VOORTREKKERSTRAAT WAT MR0030 WORD, NA PLASE GELEË LANGS MR0030 TOT IN DIE BO-VALLEI EN TERUG MET DIESELFDE ROETE TOT BY STAANPLEK. J46 DE DOORNS - DE DOORNS

VANAF TAXI STAANPLEK BY ONE PRICE STORE IN RETIEFSTRAAT, DE DOORNS, DRAAI REGS IN STASIEWEG, DRAAI REGS IN VOORTREKKERSTRAAT, LINKS IN MALHERBESTRAAT WAT LATER DIE DRO1438 WORD NA ORCHARD EN REGS MET DR1435 ORCHARD/SANDHILLS NA PLASE NABY GELEË AAN DAARDIE TWEE PAAIE EN TERUG TOT BY STAANPLEK BY ONE PRINCE STORE, DE DOORNS. N33 DE DOORNS - WORCESTER

VANAF RETIEFSTRAAT DE DOORNS, REGS IN VOORTREKKERWEG, LINKS IN MALHERBESTRAAT TOT BY NON PAREIL TOT BY AFDELINGSPAD 1435, REGS IN AFDELINGSPAD 1438 TOT BY N1, LANGS N1 TOT BY HOOGSTRAAT WORCESTER AFDRAAI, LINKS IN HOOGSTRAAT TOT BY ROBERTSON PAD, DRAAI REGS IN DURBANSTRAAT LANGS DURBANSTRAAT, OOR RIEBEECKSTRAAT, OOR FAIRBAINSTRAAT, OOR STOCKENSTROOMSTRAAT, OOR BARINGSTRAAT, LINKS IN GREYSTRAAT, TOT BY HOU-AREA IN GREYSTRAAT WORCESTER EN TERUG ONDERWORPE AAN DIE VOLGENDE VOORWAARDES: (A) DAT GEEN PASSASIERS BY ENIGE ANDER HUURMOTORSTAANPLEK OPGETEL MAG WORD NIE. (B) DIE VOERTUIG MOET IN DIE NAAM VAN DIE APPLIKANT GEREGISTREER WEES. (C) DIE HOUER VAN HIERDIE PERMIT WORD BELET OM 'N OOREENKOMS AAN TE GAAN WAARKRAGTENS ENIGE ANDER PARTY

GEMAGTIG WORD OM VIR EIE GEWIN PADVERVOER TE ONDERNEEM KRAGTENS MAGTIGING VERLEEN DEUR SLEGS 'N GEDEELTE VAN DIE ROETE NIE. HIERDIE PERMIT. (D) DIE VOLLEDIGE ROETE MOET BEDRYF WORD EN NIE N50 DE DOORNS - STERKSPRUIT

FROM DE DOORNS VIA N1, TOUWSRIVER, LAINGSBURG, BEAUFORT WEST, THREE SISTERS, RICHMOND, COLESBERG, BURGERSDORP, ALIWAL NORTH, LADY GREY TO STERKSPRUIT TAXI RANK AND RETURN VIA THE SAME ROUTE. N51 DE DOORNS - VAALBANK

FROM DE DOORNS VIA N1, TOUWSRIVIER, LAINGSBURG, BEAUFORT WEST, RIGHT IN R61, ABERDEEN, LEFT IN N9, GRAAFF REINET, RIGHT R61 CRADOCK, TARKASTAD, QUEENSTOWN TO R592 NGONYAMA TO VAALBANK AND RETURN VIA THE SAME ROUTE. T56 DE DOORNS - TOUWS RIVER

FROM STATION ROAD IN DE DOORNS, RIGHT VOORTREKKER STREET THROUGH THE FARMS TO BO-VALLEI, LEFT IN N1 TO HEX VALLEY PASS, MATROOSBERG, TO TOUWS RIVER, RIGHT IN MAIN STREET TAXI RANK NEXT TO THE POST OFFICE, RIGHT TO LOCATION STREET AND BACK THE SAME ROUTE. T57 DE DOORNS - KING WILLIAMS TOWN

FROM STATION ROAD IN DE DOORNS, LEFT VOORTREKKER STREET, LEFT IN N1 HEX VALLEY PASS, MATROOSBERG, TOUWS RIVER, LAINGSBURG, PRINCE ALBERT, LEEUW GANKA, BEAUFORT WEST, RIGHT IN R61 ABERDEEN, LEFT IN N10 GRAAF REINET, RIGHT IN R63 PEARSTON, SOMERSET-EAST, COOK HOUSE RIGHT EAST PORT, BEDFORD, ADELAIDE, FORT BEAUFORT, ALICE, MIDDLEDRIFT, DIMBAZA, KING WILLIAMS TOWN.

OP.8375089. (2) PIETERSEN SUAIB S S ID NO 5703185080086. (3) DISTRICT: WYNBERG. POSTAL ADDRESS: 51 DERBY ROAD, LANSDOWNE, CAPE TOWN, 7780. (4) NEW APPLICATION. (5) 1 X 8 PASSENGERS. (6) THE CONVEYANCE OF OTHER. (7) AUTHORITY: METERED TAXI SERVICE

WITH PICK UP RADIUS OF 35 KILOMETRES FROM PLACE OF BUSINESS SITUATED AT 51 DERBY ROAD, LANSDOWNE TO POINTS WITHIN A 50 KILOMETRES RADIUS AND RETURN. TARIFES

START (FLAG FALL)......R2, 00 FOR EACH KILOMETRE.....R10, 00 WAITING TIME: FOR EVERY HOUR WAITING TIME.....R48, 00 (ONLY TO BE CHARGED WHEN THE HIRER REQUESTED THE TAXI TO WAIT) LUGGAGE: FOR THE FIRST 25 KILOGRAMNO CHARGE FOR EVERY EXTRA 25 KILOGRAM OR PART THEREOF ... R1, 00

OP.8375090. (2) PIETERSEN SUAIB S S ID NO 5703185080086. (3) DISTRICT: WYNBERG. POSTAL ADDRESS: 51 DERBY ROAD, LANSDOWNE, CAPE TOWN, 7780. (4) NEW APPLICATION. (5) 1 X 8 PASSENGERS. (6) THE CONVEYANCE OF OTHER. (7) AUTHORITY: METERED TAXI SERVICE

WITH PICK UP RADIUS OF 35 KILOMETRES FROM PLACE OF BUSINESS SITUATED AT 51 DERBY ROAD, LANSDOWNE TO POINTS WITHIN A 50 KILOMETRES RADIUS AND RETURN. TARIFFS

START (FLAG FALL).....R2, 00 FOR EACH KILOMETRE.....R10, 00 WAITING TIME: FOR EVERY HOUR WAITING TIME.....R48, 00 (ONLY TO BE CHARGED WHEN THE HIRER REQUESTED THE TAXI TO WAIT) LUGGAGE: FOR THE FIRST 25 KILOGRAMNO CHARGE FOR EVERY EXTRA 25 KILOGRAM OR PART THEREOF ... R1, 00 OP.8375095. (2) TOM MAWETHU M ID NO 8006135624087. (3) DISTRICT: KUILSRIVIER. POSTAL ADDRESS: 1 GWAAI WAY, DELFT, 7100. (4) NEW APPLICATION. (5) 1 X 16 PASSENGERS. (6) THE CONVEYANCE OF TAXI PASSENGERS. (7) AUTHORITY: K28 MFULENI - ATHLONE

FROM MFULENI TAXI RANK, RIGHT INTO MAIN ROAD, RIGHT INTO LUYOLO STREET, LEFT INTO SCHOOL STREET, RIGHT RIGHT INTO INCINIBA STREET, LEFT INTO INQILO STREET, RIGHT INTO OLD FAURE ROAD, LEFT INTO MEW WAY, RIGHT INTO N2, LEFT INTO VANGUARD DRIVE, RIGHT INTO KLIPFONTEIN ROAD, LEFTINTO OLD KLIPFONTEIN ROAD, RIGHTI NTO DOBSON STREET TO TAXI RANK ATHLONE AND RETURN ALONG THE SAME ROUTE. K29 MFULENI - MOWBRAY

MFULENI TAXI RANK, RIGHT INTO MAIN ROAD, RIGHT INTO LUYOLO STREET, LEFT INTO SCHOOL STREET, RIGHT INTO INCINIBA DRIVE, RIGHT INTO OLD FAURE ROAD, DELFT INTO MEW WAY, RIGHT ONTO N2, PROCEED ALONG N2, LEFT INTO RAPENBERG/FOREST DRIVE, RIGHT INTO KLIPFONTEIN ROAD WHICH BECOMES DURBAN ROAD, ALONG DURBAN ROAD INTO TAXI RANK AT MOWBRAY AND RETURN ALONG THE SAME ROUTE.

K31 MFULENI - VIA WYNBERG/CLAREMONT

FROM MFULENI TAXI RANK, RIGHT INTO MAIN ROAD, RIGHT INTO LUYOLO STREET, LEFT INTO SCHOOL STREET, RIGHT INTO INCINIBA DRIVE, LEFT INTO INQILO STREET, RIGHT INTO OLD FAURE ROAD, RIGHT INTO LANSDOWNE ROAD INTO WETTON ROAD, LEF TINTO MOROM ROAD TO TAXI RANK AT WYNBERG RAILWAY STATION. FROM TAXI RANK IN MOROM ROAD WYNBERG, RIGHT INTO CHURCH STREET, RIGHT INTO EGHAM ROAD, LEFT INTO WETTON ROAD, RIGHT INTO MAIN ROAD ALONG MAIN ROAD RIGHT INTO RALPH STREET CLAREMONT, LEFT INTO FIR STREET TO TAXI RANK IN CLAREMONT SUBJECT TO THE CONDITION THAT NO PASSENGERS ARE PICKED UP IN MAIN ROAD BETWEEN WYNBERG AND CLAREMONT AND FURTHER THAT PASSENGERS ARE ONLY DROPPED OFF IN WYNBERG AND NOT PICKED-UP. K32 MFULENI - WYNBERG

FROM MFULENI TAXI RANK, RIGHT INTO MAIN ROAD, RIGHT INTO LUYOLO STREET, LEFT INTO SCHOOL STREET, RIGHT INTO INCINIBA DRIVE, LEFT INTO INQILO STREET, RIGHT INTO OLD FAURE ROAD, RIGHT INTO LANSDOWNE ROAD INTO WETTON ROAD, LEFT INTO MORON ROAD TO TAXI AT WYNBERG RAILWAY STATION AND RETURN AS FOLLOWS: INTO CHURCH STREET, RIGHT INTO EGHAM ROAD, RIGHT INTO WETTON ROAD, INTO LANSDOWNE ROAD, LEFT INTO OLD FAURE/SWARTKLIP ROAD, LEFT INTO INQILO STREET, RIGHT INTO INCINIBA DRIVE, LEFT INTO SCHOOL STREET, RIGHT INTO LUYOLO STREET, LEFT INTO MAIN ROAD INTO MFULENI TAXI RANK. E57 MFULENI - PORT ELIZABETH

FROM TAXI RANK IN MFULENI, INTO MAIN ROAD, RIGHT INTO EERSTE RIVER WAY, LEFT ONTO N2, ALONG N2 TO PORT ELIZABETH, LEFT INTO IBHAYI, OVER UITENHAGE ROAD, INTO NTSHEKISA ROAD, LEFT INTO NORBONGO ROAD TO TAXI RANK AT NJOLI SQUARE PORT ELIZABETH AND RETURN ALONG THE SAME ROUTE. E56 MFULENI - MACLEAR

FROM TAXI RANK IN MFULENI, INTO MAIN ROAD, LEFT INTO EERSTE RIVER WAY, LEFT INTO ROTTERDAM ROAD, LEFT INTO HINDLE ROAD, RIGHT ONTO R300, ONTO N1, ALONG N1 TO HANOVER, RIGHT INTO R56, ALONG R56 TO TAXI RANK IN MACLEAR AND RETURN ALONG THE SAME ROUTE. E55 MFULENI - UMTATA

FROM TAXI RANK IN MFULENI, INTO MAIN ROAD, LEFT INTO EERSTE RIVER WAY, LEFT INTO ROTTERDAM ROAD, LEFT INTO HINDLE ROAD, RIGHT ONTO R300, ONTO N1, ALONG N1 TO BEAUFORT WEST, RIGHT INTO R61, ALONG R61 TO UMTATA WHICH BECOMES MAIN ROAD UMTATA, TO TAXI RANK IN MAIN ROAD UMTATA AND RETURN ALONG THE SAME ROUTE.

M56 MFULENI - TSOLO

FROM MFULENI VIA PAARL, WORCESTER, TOUWSRIVER, LAINGSBURG, LEEU-GAMKA, BEAUFORT-WEST, THREE SISTERS, RICHMOND, MIDDLEBURG, STEYNSBURG, MOLTENO, DORDRECHT, INDWE, ELLIOT, MACLEAR TO RSA/TRANSKEI BORDER AT TSOLO AND RETURN SUBJECT TO THE CONDITION THAT NO PERSONS MAY BE PICKED UP ON THE FORWARD JOURNEY AFTER LEAVING MFULENI AND ON THE RETURN JOURNEY NO PERSONS MAY BE SET DOWN BEFORE REACHING MFULENI. P95 MFULENI - GATYANA

FROM MFULENI TAXI RANK IN EERSTE RIVER THEN LEFT INTO HINDLE ROAD RIGHT ONTO R300 ONTO N1 ALONG GRAAFF REINET, CRADOCK, TARKASTAD, QUEENSTOWN PASS THROUGH TURN LEFT OVER THE BRIDGE INTO COFIMVABA RIGHT INTO TSOMO ALONG NGQAMAKHWE, NDABKAZI, GCUMA, IDUTYWA UNTIL GATYANA AND RETURN TO THE SAME PLACE.

Q78 MFULENI - IDUTYWA

FROM MFULENI TAXI RANK IN MAIN ROAD LEFT INTO EERSTERIVER WAY LEFT INTO ROTTERDAM ROAD LEFT INTO MIDDLE ROAD RIGHT INTO R300 ONTO N1 ALONG INTO BEAUFORT WEST RIGHT INTO R61, COFIMVABA TURN RIGHT TO TSOMO, MGQAMAKWE, BUTTERWORTH, IDUTYWA AND RETURN ALONG THE SAME ROUTE. T83 MFULENI - EAST LONDON

FROM MFULENI PUBLIC TRANSPORT INTERCHANGE, SITUATED C/O MFULENI MAIN ROAD AND NQUBELANI ROAD, RIGHT INTO MFULENI MAIN ROAD, LEFT INTO EERSTE RIVER WAY, LEFT INTO FAURE - KLIPFONTEIN ROAD, LEFT INTO HINDLE ROAD, RIGHT ONTO THE R300, ONTO THE N1 PROCEED ALONG THE N1 TO BEAUFORT WEST, RIGHT INTO R61 TOWARDS GRAAFF - REINET, TURN RIGHT INTO PORT ELIZABETH, THROUGH JANSENVILLE, SOMERSET EAST, ADELAIDE, ALICE, FORT BEAUFORT, MADALA, KING WILLIAMS TOWN, BISHO, MDANTSHANE, EAST LONDON AND RETURN ALONG THE SAME ROUTE.

T84 MFULENI - WILLOWVALE

FROM MFULENI PUBLIC TRANSPORT INTERCHANGE, SITUATED C/O MFULENI MAIN ROAD AND NQUBELANI ROAD, RIGHT INTO MFULENI MAIN ROAD, LEFT INTO EERSTE RIVER WAY, LEFT INTO FAURE - KLIPFONTEIN ROAD,LEFT INTO HINDLE ROAD, RIGHT ONTO THE R300, ONTO THE N1 PROCEED ALONG THE N1 TO BEAUFORT WEST, RIGHT INTO R61 COFIMVABA, TURN RIGHT INTO TSOMO, NGQAMAKWE, BUTTERWORTH, IDUTYWA, TURN RIGHT R410 GATYANE, SHUNSHINE RAND WILLOWVALE AND RETURN.

JOHANNESBURG

Address to which representations must be submitted: The Secretary, Local Road Transportation Board, Private Bag X12, Johannesburg, 2000, and the respective applicant.

Adres waarheen vertoë gerig moet word: Die Sekretaris, Plaaslike Padvervoerraad, Privaat Sak X12, Johannesburg, 2000, en die betrokke applikant.

Full particulars in respect of each application are open to inspection at the Local Road Transportation Board's office.

Volle besonderhede ten opsigte van elke aansoek lê ter insae by die Plaaslike Padvervoerraad se kantoor.

GPGWR261

ASSOCIATION

5) 1 x 15 (Seating)

Gazette Number:

3) 1201MOLOHLEGE STR, RANDFONTEIN,

RANDFONTEIN, 1759 RANDFONTEIN TAXI OWNERS

(09 Dec 2016)

GPGWR261(NEW APPLICATIONS)

- 1) AOGPGP0120847 2) BJ MQWEBA 5811025851085
- 4) not available New OL
- 6)
- 7.1.) Proposed List of Routes
- 7.1.1.) Minibus taxi-type service
- 7.1.1.1. RANDFONTEIN STATION MAIN TAXI RANK (Origin), FINSBURY TEMPORARY ALLOCATED TAXI RANK (Destination) - GPWRDMRATOA1612(1001G11001G700050253)FROM RANDFONTEIN STATION MAIN TAXI RANK, LOAD, TURN RIGHT INTO STATION STREET, PROCEED AND TURN LEFT INTO 2ND STREET, PROCEED AND TURN RIGHT INTO FEDLER STREET, PROCEED AND TURN RIGHT INTO MERCEDES ROAD, PROCEED AND TURN RIGHT INTO R559, PROCEED UNTIL FOURWAY-STOP, TURN RIGHT KOPER STREET, TURN LEFT INTO AMATOLA STREET, DROP OFF AND LOAD, PROCEED AND TURN RIGHT INTO BLOUBERG STREET, DROP OFF AND LOAD, PROCEED AND TURN LEFT INTO HEXRIVIER, DROP OFF AND LOAD, PROCEED AND TURN RIGHT INTO DRAKENSBURG STREET, DROP OFF AND LOAD, PROCEED TO MARK STREET PASS FINSBURY TAXI RANK, DROP OFF AND LOAD, PROCEED AND TURN RIGHT INTO PEACEHEAVEN TAXI RANK, DROP OFF AND LOAD, TURN RIGHT AND JOIN MARK STREET, PROCEED AND TURN RIGHT INTO STATION STREET, DROP OFF AND LOAD, PROCEED AND TURN LEFT INTO R559, PROCEED PASS HIGHWAY SPAR, DROP OFF AND LOAD, PROCEED TO VLEIKOP, DROP OFF AND LOAD, PROCEED UNTILL MARTINS FUNERAL PARLOUR. RETURN BACK THE SAME ROUTE, THROUGH FINSBURY TEMPORARY ALLOCATED TAXI RANK AND BACK TO RANDFONTEIN STATION MAIN TAXI RANK.
- 7.1.1.2. RANDFONTEIN STATION MAIN TAXI RANK (Origin), WESTONARIA MAIN TAXI RANK (DAVIES STREET) (Destination) - GPWRDMRATOA1618(1001G11000VO10050255)FROM RANDFONTEIN STATION MAIN TAXI RANK, LOAD, TURN RIGHT INTO STATION STREET, PROCEED AND TURN LEFT INTO SUTHERLAND STREET, PROCEED AND TURN RIGHT INTO MAIN REEF ROAD PROCEED EXITING RANDFONTEIN TOWN, PROCEED PASS MOHLAKENG, PROCEED PASS DONALDSON DAM, PROCEED PASS BEKKERSDAL ROAD, PROCEED AND TURN RIGHT INTO EDWARD STREET, DROP OFF, PROCEED TO FOURWAY STOP, DROP OFF, PROCEED PASS FOURWAY STOP, PROCEED INTO EDWARD STREET AND ENTER WESTONARIA MAIN TAXI RANK, DROP OFF AND LOAD.

RETURN ROUTE:

TURN RIGHT INTO FORBES STREET, TURN LEFT INTO BOTHA STREET, TURN RIGHT INTO EDWARDS, AND PROCEED ON SAME ROUTE AS ON FORWARD TRIP FROM HERE ONWARDS.

- 7.1.1.3. RANDFONTEIN MAIN TAXI RANK (Origin), LENASIA MAIN TAXI RANK (JOHANNESBURG) (Destination) -GPWRDMRATOA1606(1001G51001FY10050256)FROM RANDFONTEIN STATION MAIN TAXI RANK, LOAD, TURN RIGHT INTO STATION STREET, TURN LEFT INTO SUTHERLAND STREET, PROCEED AND TURN RIGHT INTO R28, PROCEED AND TURN LEFT INTO R559, PROCEED AND TURN RIGHT INTO R558, PROCEED AND TURN LEFT INTO LENASIA ROAD, PROCEED AND CROSS RAILWAY LINE, PROCEED AND TURN RIGHT INTO LENASIA DRIVE, DROP OFF, PROCEED AND TURN LEFT INTO ROSE AVENUE, DROP OFF, TURN LEFT INTO LENASIA MAIN TAXI RANK. DROP OFF AND LOAD.RETURN SAME ROUTE
- 7.1.1.4. RANDFONTEIN STATION MAIN TAXI RANK (Origin), VEREENIGING MAIN TAXI RANK (Destination) -GPWRDMRATOA1611(1001G11001GD10050257)FROM RANDFONTEIN STATION MAIN TAXI RANK, LOAD, TURN RIGHT INTO STATION STREET, TURN LEFT INTO SUTHERLAND STREET, PROCEED AND TURN RIGHT INTO R28, PROCEED PASS MOHLAKENG TOWNSHIP, PROCEED PASS WESTONARIA, PROCEED PASS POORTJIE, PROCEED UNTIL T-JUNCTION, TURN RIGHT INTO GOLDEN HIGHWAY, TURN LEFT INTO MOSHOESHOE STREET IMMEDIATELY TURN RIGHT INTO ADAM ROAD, DROP OFF AND LOAD, PROCEED STRAIGHT TO SEBOKENG ZONE 14, DROP OFF AND LOAD, PROCEED TO VEREENIGING MAIN TAXI RANK ON BASE 24, DROP OFF AND LOAD.RETURN BACK WITH SAME ROUTE.
- 7.1.1.5. RANDFONTEIN STATION MAIN TAXI RANK (Origin), BRANDVLEI MINI TEMPORARY ALLOCATED TAXI RANK (Destination) GPWRDMRATOA1609(1001G11001G600050258)FROM RANDFONTEIN STATION MAIN TAXI RANK, LOAD, TURN RIGHT INTO STATION STREET, TURN LEFT INTO SUTHERLAND STREET, PROCEED TURN LEFT INTO POLLOCK STREET, PROCEED INTO 6TH STREET, PROCEED, TURN RIGHT INTO UNIE STREET IN RANDGATE, DROP OFF AND LOAD, PROCEED TURN LEFT INTO STEGMAN, PROCEED TURN RIGHT INTO BOTHA, PROCEED JOIN R41 PAST MASTER SHOPPING COMPLEX, DROP OFF AND LOAD, PROCEED PAST SUNGATE, DROP OFF AND LOAD, PROCEED UP TO FOURWAY STOP, PROCEED PASS BRADVLEI TEMPORARY ALLOCATED TAXI RANK AND TURN LEFT INTO N14, DROP OFF AND LOAD, AT SUNRISE SUPERMARKERT, PROCEED WITH N14 PAST DENNY'S MUSHROOM, DROP OFF AND LOAD, RETURN TO BRANVLEI TEMPORARY ALLOCATED TAXI RANK, DROP OFF AND LOAD, AND BACK SAME ROUTE TO RANDFONTEIN STATION MAIN

TAXI RANK

- 7.1.1.6. RANDFONTEIN STATION MAIN TAXI RANK (Origin), CARLETONVILLE MAIN TAXI RANK (Destination) -GPWRDMRATOA1613(1001G110000M10050259)FROM RANDFONTEIN STATION MAIN TAXI RANK, LOAD, TURN RIGHT INTO STATION STREET, TURN LEFT INTO SUTHERLAND STREET, TURN RIGHT INTO FEDLER, PROCEED AND TURN RIGHT INTO MERCEDES ROAD, PROCEED AND TURN RIGHT INTO R559, PROCEED PASS FINSBURY, PROCEED PASS HIGHWAY SPAR, PROCEED PASS VLEIKOP, PROCEED AND TURN RIGHT INTO R501, PROCEED PASS BLYBANK, PROCEED AND JOIN RAILWAY STREET, PROCEED AND TURN LEFT INTO ANNAN ROAD, PROCEED AND TURN RIGHT AT FOURWAY STOP INTO ONYX DRIVE, TURN LEFT INTO CARLTONVILLE MAIN TAXI RANK, DROP OFF AND LOAD.RETURN USING SAME ROUTE
- 7.1.1.7. RANDFONTEIN STATION MAIN TAXI RANK (Origin), BARAGWANATH MAIN TAXI RANK (JOHANNESBURG) (Destination) - GPWRDMRATOA1620(1001G11001GE10050260)FROM RANDFONTEIN STATION MAIN TAXI RANK, LOAD, TURN RIGHT INTO STATION STREET, TURN LEFT INTO SUTHERLAND, PROCEED AND TURN RIGHT INTO R28, PROCEED AND TURN LEFT INTO R559, PROCEED AND TURN LEFT INTO ROODEPOORT ROAD, PROCEED UNTIL T-JUNCTION, TURN RIGHT INTO R558, PROCEED TO PROTEA GLEN, DROP OFF, PROCEED AND TURN LEFT INTO REDCURREN STREET, DROP OFF, PROCEED INTO NDABA ROAD, PROCEED TO T-JUNCTION, DROP OFF, TURN LEFT INTO OLD POSCHEFSTROOM ROAD, PROCEED AND TURN LEFT INTO BARAGWANATH MAIN TAXI RANK, DROP OFF AND LOAD.

RETURN BACK USING SAME ROUTE.

- 7.1.1.8. RANDFONTEIN STATION MAIN TAXI RANK (Origin), WESTGATE SHOPPING MALL MAIN TAXI RANK (Destination) -GPWRDMRATOA1602(1001G11001GC10050251)FROM RANDFONTEIN STATION MAIN TAXI RANK, LOAD, TURN LEFT INTO RAILWAY STREET, TURN LEFT INTO MAIN REEF ROAD R28 AND PROCEED UNTIL ROBOTS, PROCEED AND JOIN WINDSOR ROAD, PROCEED AND TURN RIGHT INTO MAIN REEF ROAD TO ROODEPOORT, TURN LEFT INTO WILGESPRUIT ROAD, TURN RIGHT INTO WESTGATE SHOPPING COMPLEX AND TURN RIGHT AGAIN INTO THE WESTGATE MALL MAIN TAXI RANK, DROP OFF AND LOAD.RETURN USING SAME ROUTE
- 7.1.1.9. RANDFONTEIN STATION MAIN TAXI RANK (Origin), KRUGERSDORP STATION MAIN TAXI RANK (Destination) -GPWRDMRATOA1619(1001G11001GA10050250)FROM RANDFONTEIN STATION MAIN TAXI RANK, LOAD, TURN LEFT INTO RAILWAY STREET, PROCEED TO DELMAS 3-WAY STOP, TURN LEFT INTO R28 PASS UNCLE HARRY'S ROADHOUSE, DROP OFF AND LOAD, PROCEED TO ROBENSON STATION, DROP OFF AND LOAD, PROCEED TO MILLSIDE, DROP OFF AND LOAD, PROCEED TO WESTRAND MINE, DROP OFF AND LOAD, PROCEED AND TURN LEFT INTO MONUMENT STREET, PROCEED AND TURN RIGHT INTO STATION STREET, PROCEED TO KRUGERSDORP STATION RANK, PROCEED AND TURN LEFT INTO MARKET STREET, DROP OFF, PROCEED AND TURN LEFT INTO COMMISSIONER, PROCEED TO ACKERMANS STORE, DROP OFF, PROCEED AND TURN LEFT INTO MONUMENT STREET, PROCEED TO ACKERMANS STORE, DROP OFF, PROCEED AND TURN LEFT INTO MONUMENT STREET, PROCEED TO ACKERMANS STORE, DROP OFF, PROCEED AND TURN LEFT INTO MONUMENT STREET, PROCEED AND ENTER THE KRUGERSDORP STATION MAIN TAXI RANK, DROP OFF AND LOAD. BACK THE SAME ROUTE
- 7.1.1.1 MOHLAKENG MINI TAXI RANK (Origin), LERATONG HOSPITAL MAIN TAXI RANK (Destination) -GPWRDMRATOA1603(1001G31001FB10050249)FROM MOHLAKENG MINI RANK AT RALERATA STREET, LOAD, PROCEED TO RALERATA STREET, TURN LEFT INTO R559 AND AT 4-WAY STOP TURN RIGHT INTO R28, PROCEED TO MAIN REEF ROAD, TURN RIGHT INTO LISTER STREET, DROP OFF AND LOAD AT SIR ALBERT HOSPITAL, PROCEED TO BHONGWENI VILLAGE, DROP OFF AND LOAD, PROCEED AND TURN RIGHT INTO OLD MAIN REEF ROAD, PROCEED TO AZAADVILLE, DROP OFF AND LOAD, PROCEED PASS POWER STATION, DROP OFF AND LOAD AT KAGISO MALL, PROCEED, PROCEED UNTILL T-JUNCTION, TURN RIGHT INTO GEBA ROAD, PROCEED TO THE ROBOTS, DROP OFF AND LOAD, TURN LEFT INTO MAIN REEF ROAD. PROCEED AND TURN LEFT INTO ADCOCK ROAD, PROCEED AND TURN LEFT INTO LERATONG HOSPITAL MAIN TAXI RANK, DROP OFF AND LOAD.

AND BACK THE SAME ROUTE

ALTERNATIVELY FROM MAIN REEF ROAD, PROCEED PASS LISTER STREET, PROCEED AND TURN RIGHT INTO OLD MAIN REEF ROAD AT UNCLE HARRY'S, PROCEED TO AZAADVILLE, DROP OFF AND LOAD, PROCEED PASS POWER STATION, DROP OFF AND LOAD AT KAGISO MALL, PROCEED, PROCEED UNTILL T-JUNCTION, TURN RIGHT INTO GEBA ROAD, PROCEED TO THE ROBOTS, DROP OFF AND LOAD, TURN LEFT INTO MAIN REEF ROAD. PROCEED AND TURN LEFT INTO ADCOCK ROAD, PROCEED AND TURN LEFT INTO LERATONG HOSPITAL MAIN TAXI RANK, DROP OFF AND LOAD. AND BACK THE SAME ROUTE

AFTER 8:30 AM: DEPARTURE COMMENSES FROM RANDFONTEIN STATION MAIN TAXI RANK AS FOLLOWS: TURN LEFT INTO RAILWAY STREET, PROCEED AND TURN LEFT INTO MAIN REEF ROAD. PROCEED AND TURN RIGHT INTO OLD MAIN REEF, PROCEED TO AZAADVILLE, DROP OFF AND LOAD, PROCEED PASS POWER STATION, DROP OFF AND LOAD AT KAGISO MALL, PROCEED, PROCEED UNTILL T-JUNCTION, TURN RIGHT

INTO GEBA ROAD, PROCEED TO THE ROBOTS, DROP OFF AND LOAD, TURN LEFT INTO MAIN REEF ROAD. PROCEED AND TURN LEFT INTO ADCOCK ROAD, PROCEED AND TURN LEFT INTO LERATONG HOSPITAL MAIN TAXI RANK, DROP OFF AND LOAD AND BACK THE SAME ROUTE

- 7.1.1.1 MOHLAKENG MAIN TAXI RANK (@ Four Square shopping complex) (Origin), COOKE 1,2 & 3 MINE MINI TAXI RANK (Destination) GPWRDMRATOA1622(1001FZ1001G800050248)FROM MOHLAKENG MAIN TAXI RANK AT FOURSQUARE SHOPPING MALL, LOAD, TURN RIGHT INTO RALERATA STREET, PROCEED PASS MUNICIPALITY OFFICES, PROCEED EXITING MOHLAKENG TOWNSHIP, TURN RIGHT INTO ZUURBEKOM ROAD, PROCEED PASS TOEKOMSRUS, PROCEED PASS MOHLAKENG EXTENSION SEVEN, PROCEED TURN RIGHT INTO COOKE 1 MINI TAXI RANK, DROP OFF AND LOAD, AND TURN BACK TO ZUURBEKOM ROAD, TURN RIGHT INTO ZUURBEKOM ROAD, PROCEED TURN RIGHT INTO COOKE 2 MINI TAXI RANK, DROP OFF AND LOAD, PROCEED TO COOKE 3 MINI TAXI RANK AT AND LOAD.BACK SAME ROUTE.
- 7.1.1.1 MOHLAKENG MAIN TAXI RANK (@ Four Square shopping complex) (Origin), RANDFONTEIN STATION MAIN TAXI RANK (VIA AUREUS INDUSTRIAL AREA) (Destination) - GPWRDMRATOA1623(1001FZ1001GB00050245)FROM MOHLAKENG MAIN TAXI RANK AT FOUR SQUARE SHOPPING MALL, LOAD, TURN LEFT INTO RALERATA STREET, PROCEED PAST MUNICIPALITY OFFICES, PROCEED EXITING MOHLAKENG LOCATION, TURN LEFT INTO R559, PROCEED AND CROSS R28 FOURWAY-STOP, PROCEED TURN LEFT INTO DODGE STREET, PROCEED TURN LEFT INTO STEYER STREET, PROCEED TO AUREUS, PROCEED TO PANELBEATERS, DROP OFF AND LOAD, PROCEED INTO FEDLER STREET, DROP OFF AND LOAD, PROCEED TURN LEFT INTO THE RANDFONTEIN STATION MAIN TAXI RANK, DROP OFF AND LOAD

ALTERNATIVELY: FROM R559; PROCEED WITH R559 PASS DODGE STREET AND TURN RIGHT INTO BUSSING STREET DROP OFF AND LOAD, PROCEED TO AUREUS, PROCEED AND TURN RIGHT INTO MERCEDES STREET, PROCEED TURN LEFT INTO FEDLER, PROCEED AND TURN LEFT INTO RANDFONTEIN MAIN TAXI RANK, DROP OFF AND LOAD.BACK THE SAME ROUTE

- 7.1.1.1 MOHLAKENG MAIN TAXI RANK (@ Four Square shopping complex) (Origin), GREENHILLS/ RANDGATE MAIN TAXI RANK (Destination) GPWRDMRATOA1624(1001FZ1001G900050244)FROM MOHLAKENG MAIN TAXI RANK AT FOURSQUARE SHOPPING MALL, LOAD, TURN LEFT INTO RALERATA STREET, PROCEED AND EXIT MOHLAKENG TOWNSHIP, TURN LEFT INTO R559, PROCEED AND TURN LEFT INTO R28 PROCEED AND JOIN MAIN REEF ROAD, PROCEED AND PASS RANDFONTEIN TOWN, PROCEED TO CENTRAL SHOPPING COMPLEX, DROP OFF AND LOAD, PROCEED AND TURN RIGHT INTO NOORD STREET, PROCEED OVER THE BRIDGE, PASS HOMESTEAD AVENUE, PROCEED AND TURN LEFT INTO GREENHILL AVENUE, DROP OFF AND LOAD, PROCEED AND TURN LEFT INTO GREENHILL AVENUE, DROP OFF AND LOAD, PROCEED AND TURN LEFT INTO GREENHILL AVENUE, DROP OFF AND LOAD, PROCEED TO GREENHILS MAIN TAXI RANK, DROP OFF AND LOAD, PROCEED AND TURN RIGHT INTO STEGMAN STREET, DROP OFF AND LOAD, PROCEED AND TURN LEFT INTO LAZAR STREET, PROCEED INTO 6TH STREET, TURN RIGHT INTO TUBBS STREET, PROCEED AND TURN LEFT INTO LAZAR STREET, PROCEED INTO 6TH STREET, TURN RIGHT INTO TUBBS STREET, TURN LEFT INTO RANDFONTEIN STATION MAIN TAXI RANK. RETURN BACK USING SAME ROUTE
- 7.1.1.1 MOHLAKENG MAIN TAXI RANK (@ Four Square shopping complex) (Origin), KRUGERSDORP STATION MAIN TAXI RANK (Destination) GPWRDMRATOA1627(1001FZ1001GA10050242)FROM MOHLAKENG FOUR SQUARE MAIN TAXI RANK, LOAD, TURN LEFT INTO RALERATA STREET, PROCEED AND TURN LEFT INTO R559, PROCEED TO FOURWAY STOP, TURN RIGHT INTO R28, PROCEED AND TURN LEFT INTO FIRST STREET, PROCEED TO T-JUNCTION, TURN RIGHT INTO FEDLER STREET, PROCEED INTO RAILWAY STREET, PROCEED TO DELMAS 3-WAY STOP, TURN LEFT INTO R28, PROCEED PASS UNCLE HARRY'S ROADHOUSE, PROCEED PASS ROBENSON STATION, PROCEED MILLSIDE STATION, DROP OFF AND LOAD, PROCEED TO WESTRAND MINE, DROP OFF AND LOAD, TURN LEFT INTO MONUMENT STREET, PROCEED AND TURN RIGHT INTO STATION STREET, DROP OFF AND LOAD, PROCEED AND TURN LEFT INTO KRUGERSDORP STATION MAIN TAXI RANK, PROCEED AND TURN LEFT INTO MARKET STREET, PROCEED AND TURN LEFT INTO COMMISSIONER STREET, PROCEED TO ACKERMANS STORE DROP OFF, PROCEED AND TURN LEFT INTO MONUMENT STREET, PROCEED TO ACKERMANS STORE DROP OFF, PROCEED AND TURN LEFT INTO MONUMENT STREET, PROCEED TO KRUGERSDORP STATION MAIN TAXI RANK, DROP OFF AND LOAD.

RETURN ON SAME ROUTE

7.1.1.1 MOHLAKENG MAIN TAXI RANK (@ Four Square shopping complex) (Origin), RANDFONTEIN STATION MAIN TAXI RANK (and Village Street Taxi Rank) (Destination) - GPWRDMRATOA1601(1001FZ1001G000050240)FROM MOHLAKENG FOUR SQUARE MAIN TAXI RANK, LOAD, TURN LEFT INTO RALERATA STREET AND PROCEED THROUGH RALERATA STREET AND TURN LEFT INTO R559, AT 4-WAY STOP TURN RIGHT INTO R28, TURN RIGHT INTO FIRST STREET, PROCEED AND TURN LEFT INTO FEDLER STREET, TURN LEFT INTO RANDFONTEIN STATION MAIN TAXI RANK, DROP OFF AND LOAD. RETURN SAME ROUTE ALTERNATIVELY AFTER R28, PROCEED AND TURN LEFT INTO SECOND STREET, TURN RIGHT INTO VILLAGE STREET, DROP OFF AND LOAD AT VILLAGE TAXI RANK, PROCEED AND TURN LEFT INTO SUTHERLAND STREET, PROCEED AND TURN RIGHT INTO FEDLER STREET AND TURN LEFT INTO THE RANDFONTEIN STATION MAIN TAXI RANK, DROP OFF AND LOAD.

AND RETURN BACK ON THE SAME ROUTE.

7.1.1.1 RANDFONTEIN STATION MAIN TAXI RANK (Origin), PARK CITY MAIN TAXI RANK (Johannesburg) (Destination) -GPWRDMRATOA1604(1001G11000Z710050239)DEPARTURE FROM RANDFONTEIN STATION MAIN TAXI RANK, LOAD, TURN LEFT INTO RAILWAY STREET, PROCEED AND TURN RIGHT INTO NINETH STREET PROCEED AND TURN LEFT INTO R28 (MAIN REEF ROAD) UP TO THE ROBOTS, TURN RIGHT INTO R41, PROCEED AND PASS RIETVALLEI, PROCEED PASS LERATONG FOUR-WAY STOP, PROCEED PASS WITPOORTJIE, PROCEED PASS ROODEPOORT, PROCEED PASS ROBERTVILLE DROP OFF, PROCEED HIGHGATE DROP OFF, PROCEED PASS CRISIS STATION DROP OFF, PROCEED PASS LANGLAAGTE STATION, PROCEED PASS FORDSBURG, DROP OFF, PROCEED INTO MARKET STREET, PROCEED PASS WEST STREET DROP OFF, PROCEED PASS SOUR STREET, PROCEED PASS TO LOVEDAY STREET DROP OFF, PROCEED TO RISSIK STREET, DROP OFF, PROCEED TO KERK STREET DROP OFF, PROCEED AND TURN RIGHT INTO DE VILILERS, TURN LEFT INTO WANDERERS MAIN TAXI RANK, DROP OFF AND LOAD.

RETURN FROM PARK CITY TAXI RANK, TURN LEFT INTO WANDERERS STREET LEFT INTO WOLMARANS, PROCEED AND JOIN SMITH STREET, PROCEED AND JOIN M2 WEST, PROCEED TO MAIN REEF ROAD IN ROODEPOORT, PROCEED TO R41 UP TO RANDFONTEIN MAIN REEF ROAD, TURN LEFT INTO R28, TURN RIGHT INTO 8TH STREET TURN LEFT INTO RAILWAY STREET, TURN RIGHT INTO RANDFONTEIN MAIN TAXI RANK.

7.1.1.1 RANDFONTEIN STATION MAIN TAXI RANK (Origin), RIETVLEI EXT 1 & 2 TAXI RANK (Destination) -GPWRDMRATOA1605(1001G11001G400050237)REITVLEI 1 FROM RANDFONTEIN STATION MAIN TAXI RANK, LOAD, TURN LEFT INTO RAILWAY STREET, TURN RIGHT INTO

9TH STREET, TURN LEFT INTO MAIN REF ROAD, TURN RIGHT INTO RAILWAT STREET, TURN RIGHT INTO 9TH STREET, TURN LEFT INTO MAIN REEF ROAD, TURN RIGHT INTO R41 ROAD, PROCEED PASS REITVALLEI EXT 2&3, TURN RIGHT INTO SAN PIPER, PROCEED AND TURN LEFT INTO SWANNEVILL MAIN TAXI RANK, DROP OFF AND LOAD.

RETURN USING THE SAME ROUTE.

REITVLEI 2

FROM RANDFONTEIN STATION MAIN TAXI RANK, LOAD TURN LEFT INTO RAILWAY STREET, TURN RIGHT INTO 9TH STREET, TURN LEFT INTO MAIN REEF ROAD, TURN RIGHT INTO R41 ROAD, PROCEED AND TURN RIGHT INTO BASHAAD AVENUE, DROP OFF, TURN RIGHT INTO THIRD AVENUE, DROP OFF, PROCEED AND TURN LEFT INTO REITVALEI MAIN TAXI RANK, DROP OFF AND LOAD BACK THE SAME ROUTE.

1) AOGPGP0120888 2) TL MOTANYANE 66010350390 0	 3) 4 PIEGEON STREET, CARLTONVILLE, CARLONVILLE, 2499 WEDELA TAXI ASSOCIATION
4) not available New OL	5) 1 x 15 (Seating)
6)	Gazette Number: GPGWR261(NEW APPLICATIONS) (09 Dec 2016)

7.1.) Proposed List of Routes

7.1.1.) Minibus taxi-type service

- 7.1.1.1. WEDELA MAIN TAXI RANK (Origin), CARLETONVILLE MAIN TAXI RANK (Destination) -GPWRDMWETA1902(10000B10000M00050432)FROM WEDELA MAIN TAXI RANK, LOAD PROCEED TO ELANDSRAND, TURN RIGHT INTO BLYVOOR ROAD, DROP OFF AND LOAD, PROCEED PASS BLYVOOR MINES, TURN RIGHT INTO R501 TURN LEFT INTO DOLOMITE STREET, TURN RIGHT INTO KAOLIN STREET, TURN LEFT AT OLD OK STORE, TURN RIGHT INTO ONYX DRIVE, TURN RIGHT INTO CARLTONVILLE MAIN TAXI RANK, DROP OFF AND LOAD AND BACK THE SAME ROUTE
- 7.1.1.2. WEDELA MAIN TAXI RANK (Origin), FOCHVILLE MAIN TAXI RANK (Destination) -GPWRDMWETA1912(10000B1001HD00050433)FROM WEDELA MAIN TAXI RANK, LOAD, PROCEED PASS EXT-3, PROCEED AND TURN LEFT INTO BLYVOOR ROAD, TURN LEFT INTO N12, PROCEED AND TURN RIGHT INTO ELANDSFONTEIN, FOCHVILLE ROAD, PROCEED AND TURN RIGHT INTO KOKOSI TOWNSHIP, TURN LEFT INTO BEN SHIBURU STREET AND PROCEED TO KOKOSI TAXI RANK, DROP OFF, TURN BACK INTO ELANDSFONTEIN AND FOCHVILLE ROAD, PROCEED TO ZENEX GARAGE, DROP OFF AND LOAD, TURN RIGHT INTO STEYN STREET, TURN LEFT INTO SKOOL STREET, PROCEED INTO FOCHVILLE MAIN TAXI RANK, DROP OFF AND LOAD.RETURN THE SAME ROUTE.
- 7.1.1.3. WEDELA MAIN TAXI RANK (Origin), CARLETONVILLE MAIN TAXI RANK (Destination) -

GPWRDMWETA1914(10000B10000M00050434)FROM WEDELA MAIN TAXI RANK, LOAD, PROCEED TO SAVUKA MINE, PASS EKHAYELIHLE RESIDENCE, PROCEED AND TURN LEFT INTO R500, DROP OFF AT LESLEY WILLIAMS HOSPITAL, PROCEED INTO ANNAN ROAD, DROP OFF AT 007 SHOPPING COMPLEX, PROCEED TO CARLETON JONES HIGH SCHOOL, PROCEED AND TURN LEFT INTO ONYX DRIVE, TURN LEFT INTO CARLTONVILLE MAIN TAXI RANK, DROP OFF AND LOAD AND BACK THE SAME ROUTE ALSO ALTERNATIVE TO ROUTE: GPWRDMWETA1902

- 7.1.1.4. WEDELA MAIN TAXI RANK (Origin), WESTERN DEEP LEVEL MINE TAXI RANK (Destination) -GPWRDMWETA1904(10000B1001HE00050435)FROM WEDELA MAIN TAXI RANK, LOAD, PROCEED TO WESTERN DEEP LEVELS; MPONENG MINE AND SAVUKA MINE, DROP OFF AND LOAD, PROCEED TO EKHAYELIHLE SETTLEMENT, DROP OFF AND LOAD, PROCEED TO TAUTONA MINE DROP OFF AND LOAD.RETURN THE SAME ROUTE.
- 7.1.1.5. ELANDSRAND GOLD MINE TAXI RANK (Origin), CARLETONVILLE MAIN TAXI RANK (Destination) -GPWRDMWETA1903(1001HC10000M00050431)FROM ELANDSRAND TAXI RANK, LOAD, PROCEED AND TURN RIGHT INTO BLYVOOR ROAD, DROP OFF AND LOAD AT BLYVOOR SPAR, PROCEED TO NEW VILLAGE, DROP OFF AND LOAD, PROCEED AND PASS BLYVOOR LAERSKOOL AND POST OFFICE, TURN RIGHT INTO R501 TURN LEFT INTO DOLOMITE STREET, TURN RIGHT INTO KAOLIN STREET, TURN LEFT AT OLD OK STORE, TURN RIGHT INTO ONYX DRIVE, PROCEED AND TURN RIGHT INTO CARLTONVILLE MAIN TAXI RANK, DROP OFF AND LOAD AND BACK THE SAME ROUTE.
- 7.1.1.6. ELANDSRAND GOLD MINE TAXI RANK (Origin), KHUTSONG EXTENSION 3 MAIN TAXI RANK (NXUMALO STREET) (Destination) - GPWRDMWETA1919(1001HC10000E00050430)FROM ELANDSRAND GOLD MINE MAIN TAXI RANK, LOAD, PROCEED AND TURN LEFT INTO BLYVOOR ROAD, AND TURN RIGHT INTO DEELKRAAL /WELDVERDIEND ROAD, PROCEEED AND TURN LEFT INTO DEELKRAAL MAIN ROAD, DROP - OFF AT DEELKRAAL VILLAGE, PROCEED TO DEELKRAAL MAIN TAXI RANK, DROP OFF AND LOAD, AND RETURN BACK ONTO DEELKRAL/WELVERDIEND ROAD, PROCEED AND TURN RIGHT INTO WELVERDIEND/CARLETONVILLE ROAD AND TURN LEFT INTO SEVENTEENTH AVENUE, TURN RIGHT INTO 15TH AVENUE, TURN LEFT INTO SOMPANNE DRIVE, TURN LEFT INTO NZWANZWA DRIVE, AND PROCEED UP TO EXT 3 TAXI RANK, DROP OFF, PROCEED TO CARLTONVILLE MAIN TAXI RANK, DROP OFF AND LOAD.

RETURN ROUTE, FROM CARLTONVILLE MAIN TAXI RANK, TURN RIGHT INTO OSMIUM STREET, TURN RIGHT INTO KAOLINE STREET, PROCEED AND TURN LEFT INTO DOLLOMITE STREET, TURN RIGHT INTO R501, TURN LEFT INTO BLYVOOR ROAD, PROCEED TO NEW VILLAGE, DROP OFF AND LOAD, PROCEED TO BLYVOOR SPAR DROP OFF AND LOAD, PROCEDD TO ELLANDSRAND MINE, DROP OFF AND LOAD AT MAIN TAXI RANK, PROCEED TO WEDELA ON WEDELA/ELANDSRAND MINE ROAD. ENTER WEDELA AT SECOND AVENUE, TURN RIGHT INTO THIRD AVENUE, TURN LEFT INTO FIRST AVENUE, ENTER THE WEDELA MAIN TAXI RANK

7.1.1.7. ELANDSRAND GOLD MINE TAXI RANK (Origin), FOCHVILLE MAIN TAXI RANK (Destination) -GPWRDMWETA1913(1001HC1001HD00050429)FROM ELANDSRAND D MINE TAXI RANK, PROCEED AND TURN LEFT INTO BLYVOOR ROAD, PROCEED AND TURN LEFT INTO N12, TURN RIGHT INTO ELANDSFONTEIN/FOCHVILLE ROAD, PROCEED AND TURN RIGHT INTO KOKOSI TOWNSHIP, TURN LEFT INTO BEN SHIBURU STREET, PROCEED INTO KOKOSI TAXI RANK, DROP OFF AND LOAD, RETURN BACK INTO ELANDSFONTEIN/FOCHVILLE ROAD, PROCEED TO ZENEX GARAGE DROP OFF AND LOAD, TURN RIGHT INTO STEYN STREET, TURN LEFT INTO SKOOL STREET, PROCEED INTO FOCHVILLE MAIN TAXI RANK, DROP OFF AND LOAD AND BACK THE SAME ROUTE.

1) AOGPGP0120892 2) NA MOSALAKAE 4606255154080 4	3) 3171SOPHO DRIVE, KAGISO EXTENSION2, KRUGERSDORP, 1754 GREATER KRUGERSDORP TAXI ASSOCIATION
4) not available New OL6)	5) 1 x 14 (Seating) Gazette Number: GPGWR261(NEW APPLICATIONS)
	(09 Dec 2016)

- 7.1.) Proposed List of Routes
- 7.1.1.) Minibus taxi-type service
- 7.1.1.1. KAGISO EXT 8 TEMPORARY ALLOCATED TAXI RANK (OTLEGA STREET) (Origin), Leratong Hospital Main Taxi Rank (Destination) - GPWRDMGKTA0422(1001FG1000CO00050149)FROM KAGISO EXT 8 TEMPORARY ALLOCATED TAXI RANK, LOAD, PROCEED INTO OTLEGA STREET, TURN LEFT INTO GEBA STREET, TURN RIGHT INTO JACOB STREET, TURN RIGHT INTO ADCOCK STREET, TURN RIGHT INTO LERATONG HOSPITAL MAIN TAXI RANK, DROP OFF AND LOAD.RETURN USING THE SAME ROUTE
- 7.1.1.2. Kagiso Main Taxi Rank (Kagiso) (Origin), Vlakfontein Temporary Allocated Taxi Rank (Destination) -GPWRDMGKTA0401(1000CB1001F310050148)FROM KAGISO MAIN TAXI RANK, LOAD, TURN RIGHT INTO SEBENZISA DRIVE, TURN LEFT INTO GEBA STREET, PROCEED AND TURN RIGHT INTO JACOB STREET, TURN RIGHT INTO ADCOCK STREET, PROCEED INTO IMPALA ROAD, PROCEED TO VLAKFONTEIN TEMPORARY

ALLOCATED TAXI RANK, DROP OFF AND LOAD AND RETURN USING SAME ROUTE

- 7.1.1.3. Kagiso Main Taxi Rank (Kagiso) (Origin), Witpoortjie Shopping Center Temporary allocated Taxi Rank (Destination) -GPWRDMGKTA0402(1000CB1001F500050147)FROM KAGISO MAIN TAXI RANK, LOAD, TURN RIGHT INTO SEBENZISA DRIVE, TURN LEFT INTO GEBA STREET, TURN RIGHT INTO ADCOCK STREET, TURN RIGHT INTO SHANON STREET, TURN LEFT INTO BELL STREET, PROCEED AND TURN RIGHT INTO DUBLIN STREET, PROCEED AND TURN RIGHT INTO OLIVER STREET, TURN RIGHT INTO WITPOORTJIE SHOPPING CENTER TEMPORARY ALLOCATED TAXI RANK. DROP OFF AND LOAD AND RETURN BACK USING SAME ROUTE.
- 7.1.1.4. KAGISO MAIN TAXI RANK (SONOP GARAGE) (Origin), Kagiso Ext 12 Main Taxi Rank (Destination) -GPWRDMGKTA0411(1001F91001FC00050146)FROM KAGISO SONOP MAIN RANK, LOAD TURN RIGHT INTO SEBENZISA STREET, TURN RIGHT TO GEBA STREET, PROCEED PASS MAIN REEF ROAD UNTIL KAGISO EXT 12 MAIN TAXI RANK, DROP OFF AND PICK UP, TURN LEFT INTO SANPIPER STREET, PROCEED TO SWANNEVILLE AND DROP OFF ALONG THE ROUTE. RETURN TO KAGISO SONOP ON THE SAME ROUTE
- 7.1.1.5. KAGISO MAIN TAXI RANK (SONOP GARAGE) (Origin), Westgate Main Taxi Rank (Roodepoort) (Destination) -GPWRDMGKTA0406(1001F91001F810050145)FROM KAGISO SONOP MAIN TAXI RANK, LOAD, TURN RIGHT INTO KAGISO AVENUE, PROCEED INTO TUDOR ROAD, PROCEED AND TURN LEFT INTO STATION STREET, TURN LEFT INTO WINDSOR ROAD, AND TURN LEFT INTO LUIPAARD ROAD, PROCEED AND TURN RIGHT INTO BARRAT ROAD, TURN RIGHT INTO ONTDEKKERS ROAD, PROCEED AND TURN RIGHT INTO BOONEY-DOONE STREET, TURN RIGHT INTO WEST GATE SHOPPING CENTRE MAIN TAXI RANK. DROP OFF AND LOAD.RETURN BACK USING SAME ROUTE DROP OFF AND LOAD AT WILRO GATE AND PRINCESS CROSSING ON FORWARD AND RETURN TRIPS.
- 7.1.1.6. KAGISO MAIN TAXI RANK (SONOP GARAGE) (Origin), Monument Shopping Center Taxi Rank (Krugersdorp) (Destination) - GPWRDMGKTA0405(1001F91000CW00050144)FROM KAGISO SONOP MAIN TAXI RANK, LOAD, TURN RIGHT INTO KAGISO AVENUE, PROCEED TO KAGISO 1, TURN RIGHT INTO DASTILE STREET, PROCEED AND TURN LEFT INTO AINSLIE AVE, PROCEED AND TURN LEFT INTO MACLEAN STREET, PROCEED AND TURN RIGHT INTO TUDOR ROAD, PROCEED AND TURN LEFT INTO STATION ROAD, PROCEED AND TURN RIGHT INTO WINSOR ROAD, PROCEED AND TURN LEFT MAIN REEF ROAD, PROCEED AND TURN RIGHT INTO BARRAT ROAD, TURN LEFT RESNICK STREET, PROCEED AND TURN LEFT INTO VOORTREKKER ROAD, PROCEED AND TURN RIGHT INTO ATHOS CENTER TEMPORARY ALLOCATED TAXI RANK DROP OFF AND LOAD AND RETURN BACK USING SAME ROUTE.
- 7.1.1.7. KAGISO MAIN TAXI RANK (SONOP GARAGE) (Origin), LUIPAARDSVLEI STATION MAIN TAXI RANK (Destination) -GPWRDMGKTA0408(1001F91000CV00050143)FROM KAGISO SONOP MAIN TAXI RANK, LOAD, TURN RIGHT INTO KAGISO AVENUE, PROCEED TO KAGISO 1, TURN RIGHT INTO DASTILE STREET, PROCEED AND TURN LEFT INTO AINSLIE AVENUE, PROCEED AND TURN LEFT INTO MACLEAN STREET, PROCEED AND TURN RIGHT INTO TUDOR ROAD, PROCEED AND TURN LEFT INTO STATION ROAD, PROCEED AND TURN RIGHT INTO WINSOR ROAD, PROCEED AND TURN LEFT MAIN REEF ROAD, PROCEED AND TURN RIGHT INTO BARRAT ROAD, PROCEED AND TURN RIGHT INTO THE LUIPAARDSVLEI STATION MAIN TAXI RANK, DROP OFF AND LOAD. RETURN THE SAME ROUTE DROP OFF AND PICK UP ALONG THE ROUTE.
- 7.1.1.8. KAGISO MAIN TAXI RANK (SONOP GARAGE) (Origin), KRUGERSDORP MAIN TAXI RANK (Pretoria Street) (Destination) - GPWRDMGKTA0409(1001F91000CD00050142)FROM KAGISO SONOP MAIN TAXI RANK, LOAD, TURN RIGHT INTO KAGISO AVENUE, PROCEED TO KAGISO 1, TURN RIGHT INTO DASTILE STREET, PROCEED AND TURN LEFT INTO AINSLIE AVENUE, PROCEED AND TURN LEFT INTO MACLEAN STREET, PROCEED AND TURN RIGHT INTO TUDOR ROAD, PROCEED AND TURN LEFT INTO STATION ROAD, PROCEED AND TURN LEFT INTO WINSOR ROAD, PROCEED AND TURN RIGHT INTO R28 PAARDEKRAAL ROAD, TURN LEFT INTO COMMISSIONER STREET, TURN RIGHT INTO FOUNTAIN STREET, PROCEED AND TURN RIGHT INTO PRETORIA STREET, PROCEED AND ENTER THE KRUGERSDORP PRETORIA STREET MAIN TAXI RANK, DROP OF AND LOAD.

ALTERNATIVE ROUTE:

FROM CNR SEBENZISA AND KAGISO DRIVE MINI RANK, TURN LEFT INTO SEBENZISA DRIVE, PROCEED AND PASS KAGISO AVENUE, PROCEED AND TURN LEFT INTO MOOROSI STREET, PROCEED AND TURN LEFT INTO THEMBA DRIVE, PROCEED AND TURN LEFT INTO KAGISO AVENUE, PROCEED AND TURN LEFT INTO OTLEGA DRIVE, PROCEED AND TURN RIGHT INTO K13, PROCEED INTO PAARDEKRAAL DRIVE R28, PROCEED AND TURN LEFT INTO LUIPAARD STREET, PROCEED AND TURN RIGHT INTO MARKET STREET, PROCEED AND TURN LEFT INTO COMMISSIONER STREET, PROCEED AND TURN RIGHT INTO FOUNTAIN STREET, PROCEED AND TURN RIGHT INTO PRETORIA STREET, PROCEED AND ENTER THE KRUGERSDORP PRETORIA STREET MAIN TAXI RANK.

RETURN USING SAME ROUTES

7.1.1.9. KAGISO MAIN TAXI RANK (SONOP GARAGE) (Origin), PRETORIA STATION MAIN TAXI RANK (BOSMAN STREET) (Destination) - GPWRDMGKTA0407(1001F91001FJ10050141)FROM KAGISO SONOP MAIN TAXI RANK, LOAD,

TURN RIGHT INTO KAGISO AVENUE, TURN LEFT INTO STATION ROAD, TURN LEFT INTO WINDSOR STREET, TURN RIGHT INTO PARDEKRAAL ROAD, TURN LEFT INTO LUIPAARD STREET, TURN RIGHT INTO MARKET, PROCEED INTO R28, PROCEED AND JOIN N14, PROCEED UNTIL YOU ENTER BEN SCHOEMAN ROAD, PROCEED AND ENTER PRETORIA AT C-MAXIMUM PRISON ON POTGIETER STREET, TURN RIGHT INTO JACOB MAREE STREET, PROCEED AND ENTER BOSMAN STREET MAIN TAXI RANK, DROP OFF AND LOAD,


ALTENATIVELY,

FROM POTGIETER STREET, TURN LEFT INTO PROES STREET, TURN LEFT INTO JERUSALEM STREET AND PROCEED TO MARABASTAD TAXI RANK, OFFLOAD ONLY AND RETURN BACK TO BOSMAN STATION MAIN TAXI RANK.RETURN BACK THE SAME ROUTE TO KAGISO SONOP MAIN TAXI RANK

- 7.1.1.1 KAGISO MAIN TAXI RANK (SONOP GARAGE) (Origin), LERATONG HOSPITAL MAIN TAXI RANK (Destination) -GPWRDMGKTA0410(1001F91001FB00050140)FROM KAGISO SONOP MAIN TAXI RANK, LOAD, TURN RIGHT INTO SEBENZISA STREET, TURN LEFT INTO MOOROSI, TURN LEFT INTO THEMBA STREET, AND TURN LEFT INTO KAGISO AVENUE, AND TURN RIGHT INTO SEBENZISA STREET, AND TURN LEFT INTO GEBA STREET, AND TURN RIGHT INTO JACOB STREET, AND TURN RIGHT INTO ADCOCK STREET, AND ENTER THE LERATONG HOSPITAL MAIN TAXI RANK, DROP OFF AND LOAD AND RETURN USING SAME ROUTE.
- 7.1.1.1 Leratong Hospital Main Taxi Rank (Origin), CHAMDOR DROP OFF AND PICK UP POINT AT FRANSEN STREET (Destination) - GPWRDMGKTA0412(1000CO1001FD00050139)FROM LERATONG HOSPITAL MAIN TAXI RANK, LOAD, TURN LEFT INTO ADCOCK STREET, TURN LEFT INTO MCLEAN STREET, PROCEED AND TURN LEFT INTO FRANSEN STREET, TURN LEFT INTO JACOB STREET AND TURN RIGHT INTO ADCOCK AVENUE, PROCEED AND TURN RIGHT INTO LERATONG HOSPITAL MAIN TAXI RANK.DROP OFF AND PICK UP ALONG THE ROUTE
- 7.1.1.1 Leratong Hospital Main Taxi Rank (Origin), WITPOORTJIE SHOPPING CENTER MAIN TAXI RANK (Destination) -GPWRDMGKTA0420(1000CO1001FI00050138)FROM LERATONG HOSPITAL MAIN TAXI RANK, LOAD, TURN LEFT INTO ADCOCK STREET, TURN RIGHT INTO SHANNON STREET, TURN LEFT INTO BELL STREET, TURN RIGHT INTO DUBLIN STREET AND TURN RIGHT INTO OLIVER STREET, PROCEED UNTIL PICK N' PAY SHOPPING CENTRE, DROP OFF AND LOAD. RETURN BACK USING SAME ROUTE
- 7.1.1.1 Kagiso Main Taxi Rank (Kagiso) (Origin), Chamdor Industrial area (* Round route back to origin) (Destination) -GPWRDMGKTA0403(1000CB1001F600050137)FROM KAGISO MAIN TAXI RANK, LOAD, TURN RIGHT INTO KAGISO AVENUE, TURN RIGHT INTO JACOB STREET, PROCEED AND TURN LEFT INTO FRANSEN STREET, PROCEED AND TURN RIGHT INTO MACLEAN STREET, TURN RIGHT INTO ADCOCK STREET IN CHAMDOR, DROP OFF AND LOAD, TURN BACK AND RETURN BACK USING SAME ROUTE TO KAGISO MAIN TAXI RANK.
- 7.1.1.1 KAGISO MAIN TAXI RANK (SONOP GARAGE) (Origin), Johannesburg Temporary allocated Taxi Rank (C/o Plein and King George Street) (Destination) GPWRDMGKTA0404(1001F91001F710050136)FROM KAGISO MAIN TAXI RANK, LOAD, TURN RIGHT INTO KAGISO AVENUE, PROCEED AND JOIN TUDOR ROAD. TURN LEFT INTO STATION STREET AND TURN RIGHT INTO WINDSOR ROAD, PROCEED AND TURN LEFT INTO LUIPAARD STREET, TURN RIGHT INTO BARRAT ROAD, PROCEED INTO ONTDEKKERS ROAD, PROCEED INTO SMITH STREET, TURN RIGHT INTO KING GEORGE STREET, TURN RIGHT INTO NOORD STREET, DROP OFF AND LOAD.
- 7.1.1.1 Kagiso Main Taxi Rank (Kagiso) (Origin), Leratong Hospital Main Taxi Rank (Destination) -GPWRDMGKTA0423(1000CB1000CO00050135)FROM KAGISO MAIN TAXI RANK, LOAD, TURN LEFT INTO KAGISO AVENUE, PROCEED TO KAGISO MALL, DROP OFF, TURN LEFT INTO MAIN REEF AND TURN LEFT NTO ADCOCK STREET, PROCEED AND TURN LEFT INTO LERATONG HOSPITAL MAIN TAXI RANK, DROP OFF AND LOAD. RETURN USING SAME ROUTE.
- 7.1.1.1 Kagiso Ext 12 Main Taxi Rank (Origin), LUIPAARDSVLEI STATION MAIN TAXI RANK (Destination) -GPWRDMGKTA0416(1001FC1000CV00050134)FROM KAGISO EXT.12 MAIN TAXI RANK, LOAD, TURN RIGHT INTO GEBA STREET, PROCEED AND TURN LEFT INTO JACOB STREET, PROCEED AND TURN RIGHT INTO FRANSEN STREET, PROCEED AND TURN RIGHT INTO MACLEAN STREET, PROCEED AND TURN LEFT INTO ADCOCK STREET, PROCEED PASS MAIN REEF ROAD, TURN LEFT INTO BARRAT ROAD, TURN LEFT INTO THE LUIPAARDSVLEI STATION MAIN TAXI RANK, DROP OFF AND LOAD. RETURN USING THE SAME ROUTE BACK TO KAGISO MAIN TAXI RANK
- 7.1.1.1 KAGISO EXT 6 TEMPORARY ALLOCATED TAXI RANK (BOMENO STREET) (Origin), LERATONG HOSPITAL MAIN TAXI RANK (Destination) - GPWRDMGKTA0421(1001FH1001FB00050133)FROM KAGISO EXT 6 TEMPORARY ALLOCATED TAXI RANK, LOAD, PROCEED INTO BOMENO STREET, TURN LEFT INTO UTHWANONG STREET, PROCEED AND TURN RIGHT INTO GEBA STREET, TURN LEFT INTO MAIN REEF ROAD, TURN LEFT INTO ADCOCK STREET, PROCEED AND TURN LEFT INTO LERATONG HOSPITAL MAIN TAXI RANK, DROP OFF AND LOAD.RETURN USING SAME ROUTE.
- 7.1.1.1 KAGISO EXT 12, 13, 14 MAIN TAXI RANK AT GEBA STREET (Origin), Monument Shopping Center Taxi Rank (Krugersdorp) (Destination) - GPWRDMGKTA0417(1001FF1000CW00050132)FROM KAGISO EXT 12, 13, 14 MAIN TAXI RANK AT GEBA STREET, LOAD, TURN RIGHT INTO GEBA STREET, TURN LEFT INTO JACOB STREET, AND TURN RIGHT FRASEN STREET, TURN RIGHT INTO MCLEAN, TURN LEFT INTO ADCOCK STREET, PROCEED

CONTINUES ON PAGE 130 - PART 2

This gazette is also available free online at www.gpwonline.co.za



PASS MAIN STREET, TURN RIGHT INTO BARRAT STREET, TURN LEFT INTO VOORTREKKER ROAD, PROCEED AND TURN RIGHT INTO MONUMENT SHOPPING COMPLEX MAIN TAXI RANK, DROP OFF AND LOAD, RETURN USING THE SAME ROUTE BACK TO KAGISO EXT 12, 13 AND 14 TAXI RANK AT GEBA STREET.

- 7.1.1.1 Kagiso Ext 12 Main Taxi Rank (Origin), CHAMDOR PILLANS STREET DROP OFF AND PICK UP POINT (Destination) -GPWRDMGKTA0419(1001FC1001FE00050131)FROM KAGISO EXT 12 MAIN TAXI RANK, LOAD, TURN RIGHT INTO GEBA STREET, TURN LEFT INTO JACOB STREET, PROCEED AND TURN RIGHT INTO FRANSEN STREET, TURN LEFT INTO MCLEAN STREET AND TURN LEFT INTO PILLANS STREET, DROP OFF AND LOAD, PROCEED AND TURN LEFT INTO JACOB STREET, TURN RIGHT INTO GEBA AND PROCEED TO KAGISO EXT 12 MAIN TAXI RANK.
- 7.1.1.2 Kagiso Ext 12 Main Taxi Rank (Origin), Leratong Hospital Main Taxi Rank (Destination) -GPWRDMGKTA0418(1001FC1000CO00050130)FROM KAGISO EXT 12 MAIN TAXI RANK, LOAD, TURN RIGHT INTO GEBA STREET, PROCEED AND TURN RIGHT INTO MAIN REEF ROAD, PROCEED AND TURN LEFT INTO ADCOCK STREET, TURN LEFT INTO THE LERATONG HOSPITAL MAIN TAXI RANK, DROP OFF AND LOAD.RETURN BACK USING SAME ROUTE

1) AOGPGP012089 3	9 2) Zacheos Mhlongo 6710165544089	, , ,	Fochville, Fochville, 2515 GREATER RANSPORT SERVICES
4) not available	New OL	5) 1 x 14 (Seating))
6)		Gazette Number:	GPGWR261(NEW APPLICATIONS) (09 Dec 2016)

- 7.1.) Proposed List of Routes
- 7.1.1.) Minibus taxi-type service
- 7.1.1.1. FOCHVILLE MAIN TAXI RANK (Origin), Mafikeng Taxi Rank (Destination) -GPWRDM(GFTS)0706(1001HD6000YX10208333)DEPARTURE FROM GREATER FOCHVILLE TAXI RANK TO DESTINATION MAHIKENG FROM FOCHVILLE TAXI RANK INTO LOSBERG STREET PROCEED TURN LEFT INTO SKOOL STREET PROCEED TURN RIGHT INTO COIN STREET PROCEED TURN LEFT INTO CHURCH STREET PROCEED LEFT INTO N12 PROCEED TRUN RIGHT INTO BLYVOOR MINE PROCEED TURN LEFT TO WELVERDIND PROCEED WELVERDIEND STRAIGHT TO KLERKSKRAAL PROCEED LEFT TO VENTERSDORP PROCEED STRAIGHT TO COLIGNY PROCEED STRAIGHT TO LICHTENBERG PROCEED STRAIGHT TO ITSOSENG PROCEED STRAIGHT TO MAHIKENG MAIN TAXI RANK AND RETURN.
- 7.1.1.2. MPONENG MINE TAXI RANK (Western Deep levels South) (Origin), Ladybrand (Ladybrand) (Destination) -GPWRDM(GFTS)0709(1001EZ72012T10208339)DEPARTURE FROM MPONENG-MINE TO DESTINATION MASERU – BORDER

FROM MPONENG MINE TAXI RANK TURN LEFT INTO N12, PROCEED ON ROUTE TURN RIGHT INTO R500 PROCEED ENTER PARYS TOWN PROCEED ON BREE STREET THROUGH VREDEFORD PROCEED ON R72 TO KROONSTAD JOIN N1 HIGHWAY PROCEED ON R76 PROCEED ON R720 VIA STEYNSRUS PROCEED ON R70 VIA SENEGAL PROCEED ON R707 VIA MARGUAD PROCEED ON R708 VIA CLOCOLAN PROCEED ON R26 VIA PREHISTORIC ROCK PRINTINGS VIA LADYBRAND STRAIGHT TO MASERU BORDER IN THE REPUBLIC OF SOUTH AFRICA AND RETURN.

- 7.1.1.3. FOCHVILLE MAIN TAXI RANK (Origin), Potchefstroom Taxi Rank (Destination) -GPWRDM(GFTS)0708(1001HD60011A10208338)DEPARTURE FROM GREATER FOCHVILLE TAXI RANK TO DESTINATION POTCHEFSROOM FROM FOCHVILLE TAXI RANK INTO TO LOSBERG STREET PROCEED TURN LEFT INTO SKOOL STREET PROCEED TURN RIGHT INTO COIN STREET PROCEED TURN LEFT INTO CHURCH STREET PROCEED TURN LEFT INTO N12 PROCEED STRAIGHT INTO POTCHEFSTROOM TOWN TURN RIGHT INTO POTGIETER STREET PROCEED INTO GOUW STRAIGHT INTO MAIN TAXI RANK AND RETURN.
- 7.1.1.4. FOCHVILLE MAIN TAXI RANK (Origin), JOHANNESBURG WANDERES MAIN RANK (Destination) -GPWRDM(KTA)0701(1001FX1001M410187311)FROM FOCHVILLE LOSBERG TAXI RANK PROCEED STRAIGHT WITH LOSBERG STREET TO R500 INTO N12 EAST AND, JOIN M1 NORTH DRIVE UNTIL M2 EAST TO RISSIK STREET OFF RAMP PROCEED STRAIGHT AND TURN RIGHT INTO BREE STR.AND THEN LEFT INTO WANDERERS TAXI RANK.OFF LOAD AND LOAD GO BACK THROUGH WOLMARANS STR. ONTO M2 WEST TILL N12 AND STREIGHT BACK TO FOCHVILLE THE SAME WAY.
- 7.1.1.5. FOCHVILLE MAIN TAXI RANK (Origin), CARLETONVILLE MAIN TAXI RANK (Destination) -GPWRDM(KTA)0703(1001FX10000M10187310)FROM FOCHVILLE LOSBERG TAXI RANK TO LOSBERG STREET ,INTO R500,PROCEED UNTILL N12 FOURWAY STOP,DRIVE STRAIGHT PAST UP TO CARLTONVILLE AND TURN LEFT INTO CARLTONVILLE TAXI RANK,OFF LOAD AND LOAD AND DRIVE BACK THE SAME ROUTE.

- 7.1.1.6. Kokosi EXT 1 (Mogale Street) (Origin), FOCHVILLE MAIN TAXI RANK (Destination) -GPWRDM(KTA)0704(10000S1001FX00187308)FROM KOKOSI TAXI RANK (BEN SHIBURI STREET) INTO CHURCH STREET AND TURN RIGHT INTO DU PREEZ STREET,TURN LEFT INTO SKOOL STREET,TURN RIGHT INTO LOSBERG STREET AND TURN LEFT INTO FOCHVILLE TAXI RANK AND GO BACK THE SAME WAY AFTER OFF LOADING AND LOADING.
- 7.1.1.7. FOCHVILLE MAIN TAXI RANK (Origin), VEREENIGING TAXIDO JUCTION TAXI RANK (Destination) -GPWRDM(KTA)0705(1001FX1001I310187307)FROM FOCHVILLE LOSBERG TAXI RANK TO LOOPSPRUIT STREET, INTO R500 TO R54 INTO R553 AND TURN RIGHT UNTIL TO VEREENIGING TAXI RANK.OFF LOAD AND LOAD AND GO BACK THE SAME WAY.

1) AOGPGP01209 6	00 2) Johannes Magakwe 4811285619082	, , ,	Fochville, Fochville, 2515 GREATER RANSPORT SERVICES
4) not available	New OL	5) 1 x 15 (Seating)	
6)		Gazette Number:	GPGWR261(NEW APPLICATIONS) (09 Dec 2016)

7.1.) Proposed List of Routes

7.1.1.) Minibus taxi-type service

- 7.1.1.1. FOCHVILLE MAIN TAXI RANK (Origin), VEREENIGING TAXIDO JUCTION TAXI RANK (Destination) -GPWRDM(KTA)0705(1001FX1001I310187307)FROM FOCHVILLE LOSBERG TAXI RANK TO LOOPSPRUIT STREET, INTO R500 TO R54 INTO R553 AND TURN RIGHT UNTIL TO VEREENIGING TAXI RANK.OFF LOAD AND LOAD AND GO BACK THE SAME WAY.
- 7.1.1.2. Kokosi EXT 1 (Mogale Street) (Origin), FOCHVILLE MAIN TAXI RANK (Destination) -GPWRDM(KTA)0704(10000S1001FX00187308)FROM KOKOSI TAXI RANK (BEN SHIBURI STREET) INTO CHURCH STREET AND TURN RIGHT INTO DU PREEZ STREET,TURN LEFT INTO SKOOL STREET ,TURN RIGHT INTO LOSBERG STREET AND TURN LEFT INTO FOCHVILLE TAXI RANK AND GO BACK THE SAME WAY AFTER OFF LOADING AND LOADING.
- 7.1.1.3. FOCHVILLE MAIN TAXI RANK (Origin), CARLETONVILLE MAIN TAXI RANK (Destination) -GPWRDM(KTA)0703(1001FX10000M10187310)FROM FOCHVILLE LOSBERG TAXI RANK TO LOSBERG STREET ,INTO R500,PROCEED UNTILL N12 FOURWAY STOP,DRIVE STRAIGHT PAST UP TO CARLTONVILLE AND TURN LEFT INTO CARLTONVILLE TAXI RANK,OFF LOAD AND LOAD AND DRIVE BACK THE SAME ROUTE.
- 7.1.1.4. FOCHVILLE MAIN TAXI RANK (Origin), JOHANNESBURG WANDERES MAIN RANK (Destination) -GPWRDM(KTA)0701(1001FX1001M410187311)FROM FOCHVILLE LOSBERG TAXI RANK PROCEED STRAIGHT WITH LOSBERG STREET TO R500 INTO N12 EAST AND, JOIN M1 NORTH DRIVE UNTIL M2 EAST TO RISSIK STREET OFF RAMP PROCEED STRAIGHT AND TURN RIGHT INTO BREE STR.AND THEN LEFT INTO WANDERERS TAXI RANK.OFF LOAD AND LOAD GO BACK THROUGH WOLMARANS STR. ONTO M2 WEST TILL N12 AND STREIGHT BACK TO FOCHVILLE THE SAME WAY.
- 7.1.1.5. MPONENG MINE TAXI RANK (Western Deep levels South) (Origin), Ladybrand (Ladybrand) (Destination) -GPWRDM(GFTS)0709(1001EZ72012T10208339)DEPARTURE FROM MPONENG-MINE TO DESTINATION MASERU – BORDER

FROM MPONENG MINE TAXI RANK TURN LEFT INTO N12, PROCEED ON ROUTE TURN RIGHT INTO R500 PROCEED ENTER PARYS TOWN PROCEED ON BREE STREET THROUGH VREDEFORD PROCEED ON R72 TO KROONSTAD JOIN N1 HIGHWAY PROCEED ON R76 PROCEED ON R720 VIA STEYNSRUS PROCEED ON R70 VIA SENEGAL PROCEED ON R707 VIA MARGUAD PROCEED ON R708 VIA CLOCOLAN PROCEED ON R26 VIA PREHISTORIC ROCK PRINTINGS VIA LADYBRAND STRAIGHT TO MASERU BORDER IN THE REPUBLIC OF SOUTH AFRICA AND RETURN.

- 7.1.1.6. FOCHVILLE MAIN TAXI RANK (Origin), Potchefstroom Taxi Rank (Destination) -GPWRDM(GFTS)0708(1001HD60011A10208338)DEPARTURE FROM GREATER FOCHVILLE TAXI RANK TO DESTINATION POTCHEFSROOM FROM FOCHVILLE TAXI RANK INTO TO LOSBERG STREET PROCEED TURN LEFT INTO SKOOL STREET PROCEED TURN RIGHT INTO COIN STREET PROCEED TURN LEFT INTO CHURCH STREET PROCEED TURN LEFT INTO N12 PROCEED STRAIGHT INTO POTCHEFSTROOM TOWN TURN RIGHT INTO POTGIETER STREET PROCEED INTO GOUW STRAIGHT INTO MAIN TAXI RANK AND RETURN.
- 7.1.1.7. FOCHVILLE MAIN TAXI RANK (Origin), Mafikeng Taxi Rank (Destination) -

GPWRDM(GFTS)0706(1001HD6000YX10208333)DEPARTURE FROM GREATER FOCHVILLE TAXI RANK TO DESTINATION MAHIKENG

FROM FOCHVILLE TAXI RANK INTO LOSBERG STREET PROCEED TURN LEFT INTO SKOOL STREET PROCEED TURN RIGHT INTO COIN STREET PROCEED TURN LEFT INTO CHURCH STREET PROCEED LEFT INTO N12 PROCEED TRUN RIGHT INTO BLYVOOR MINE PROCEED TURN LEFT TO WELVERDIND PROCEED WELVERDIEND STRAIGHT TO KLERKSKRAAL PROCEED LEFT TO VENTERSDORP PROCEED STRAIGHT TO COLIGNY PROCEED STRAIGHT TO LICHTENBERG PROCEED STRAIGHT TO ITSOSENG PROCEED STRAIGHT TO MAHIKENG MAIN TAXI RANK AND RETURN.

1) AOGPGP012090 8	0 2) Johannes Magakwe 4811285619082	, ,	ochville, Fochville, 2515 GREATER
4) not available	New OL	5) 1 x 15 (Seating)	
6)		Gazette Number:	GPGWR261(NEW APPLICATIONS) (09 Dec 2016)

7.1.) Proposed List of Routes

7.1.1.) Minibus taxi-type service

- 7.1.1.1. FOCHVILLE MAIN TAXI RANK (Origin), VEREENIGING TAXIDO JUCTION TAXI RANK (Destination) -GPWRDM(KTA)0705(1001FX1001I310187307)FROM FOCHVILLE LOSBERG TAXI RANK TO LOOPSPRUIT STREET, INTO R500 TO R54 INTO R553 AND TURN RIGHT UNTIL TO VEREENIGING TAXI RANK.OFF LOAD AND LOAD AND GO BACK THE SAME WAY.
- 7.1.1.2. Kokosi EXT 1 (Mogale Street) (Origin), FOCHVILLE MAIN TAXI RANK (Destination) -GPWRDM(KTA)0704(10000S1001FX00187308)FROM KOKOSI TAXI RANK (BEN SHIBURI STREET) INTO CHURCH STREET AND TURN RIGHT INTO DU PREEZ STREET,TURN LEFT INTO SKOOL STREET,TURN RIGHT INTO LOSBERG STREET AND TURN LEFT INTO FOCHVILLE TAXI RANK AND GO BACK THE SAME WAY AFTER OFF LOADING AND LOADING.
- 7.1.1.3. FOCHVILLE MAIN TAXI RANK (Origin), CARLETONVILLE MAIN TAXI RANK (Destination) -GPWRDM(KTA)0703(1001FX10000M10187310)FROM FOCHVILLE LOSBERG TAXI RANK TO LOSBERG STREET ,INTO R500,PROCEED UNTILL N12 FOURWAY STOP,DRIVE STRAIGHT PAST UP TO CARLTONVILLE AND TURN LEFT INTO CARLTONVILLE TAXI RANK,OFF LOAD AND LOAD AND DRIVE BACK THE SAME ROUTE.
- 7.1.1.4. FOCHVILLE MAIN TAXI RANK (Origin), JOHANNESBURG WANDERES MAIN RANK (Destination) -GPWRDM(KTA)0701(1001FX1001M410187311)FROM FOCHVILLE LOSBERG TAXI RANK PROCEED STRAIGHT WITH LOSBERG STREET TO R500 INTO N12 EAST AND, JOIN M1 NORTH DRIVE UNTIL M2 EAST TO RISSIK STREET OFF RAMP PROCEED STRAIGHT AND TURN RIGHT INTO BREE STR.AND THEN LEFT INTO WANDERERS TAXI RANK.OFF LOAD AND LOAD GO BACK THROUGH WOLMARANS STR. ONTO M2 WEST TILL N12 AND STREIGHT BACK TO FOCHVILLE THE SAME WAY.
- 7.1.1.5. FOCHVILLE MAIN TAXI RANK (Origin), Mafikeng Taxi Rank (Destination) -GPWRDM(GFTS)0706(1001HD6000YX10208333)DEPARTURE FROM GREATER FOCHVILLE TAXI RANK TO DESTINATION MAHIKENG FROM FOCHVILLE TAXI RANK INTO LOSBERG STREET PROCEED TURN LEFT INTO SKOOL STREET PROCEED TURN RIGHT INTO COIN STREET PROCEED TURN LEFT INTO CHURCH STREET PROCEED LEFT INTO N12 PROCEED TRUN RIGHT INTO BLYVOOR MINE PROCEED TURN LEFT TO WELVERDIND PROCEED WELVERDIEND STRAIGHT TO KLERKSKRAAL PROCEED LEFT TO VENTERSDORP PROCEED STRAIGHT TO COLIGNY PROCEED STRAIGHT TO LICHTENBERG PROCEED STRAIGHT TO ITSOSENG PROCEED STRAIGHT TO MAHIKENG MAIN TAXI RANK AND RETURN.
- 7.1.1.6. FOCHVILLE MAIN TAXI RANK (Origin), Potchefstroom Taxi Rank (Destination) -GPWRDM(GFTS)0708(1001HD60011A10208338)DEPARTURE FROM GREATER FOCHVILLE TAXI RANK TO DESTINATION POTCHEFSROOM FROM FOCHVILLE TAXI RANK INTO TO LOSBERG STREET PROCEED TURN LEFT INTO SKOOL STREET PROCEED TURN RIGHT INTO COIN STREET PROCEED TURN LEFT INTO CHURCH STREET PROCEED TURN LEFT INTO N12 PROCEED STRAIGHT INTO POTCHEFSTROOM TOWN TURN RIGHT INTO POTGIETER STREET PROCEED INTO GOUW STRAIGHT INTO MAIN TAXI RANK AND RETURN.
- 7.1.1.7. MPONENG MINE TAXI RANK (Western Deep levels South) (Origin), Ladybrand (Ladybrand) (Destination) -GPWRDM(GFTS)0709(1001EZ72012T10208339)DEPARTURE FROM MPONENG-MINE TO DESTINATION MASERU – BORDER

FROM MPONENG MINE TAXI RANK TURN LEFT INTO N12, PROCEED ON ROUTE TURN RIGHT INTO R500 PROCEED ENTER PARYS TOWN PROCEED ON BREE STREET THROUGH VREDEFORD PROCEED ON R72 TO

KROONSTAD JOIN N1 HIGHWAY PROCEED ON R76 PROCEED ON R720 VIA STEYNSRUS PROCEED ON R70 VIA SENEGAL PROCEED ON R707 VIA MARGUAD PROCEED ON R708 VIA CLOCOLAN PROCEED ON R26 VIA PREHISTORIC ROCK PRINTINGS VIA LADYBRAND STRAIGHT TO MASERU BORDER IN THE REPUBLIC OF SOUTH AFRICA AND RETURN.

1) AOGPGP0120903 2) HG MATJEKE 6301195572082 3	3) 5177 RAMASIA STREET, MOHLAKENG, RANDFONTEIN, 1759 KAGISO JHB BARA TRANSPORT SERVICES
4) not available New OL6)	5) 1 x 13 (Seating) Gazette Number: GPGWR261(NEW APPLICATIONS)
	(09 Dec 2016)

7.1.) Proposed List of Routes

7.1.1.) Minibus taxi-type service

- 7.1.1.1. LERATONG HOSPITAL MAIN TAXI RANK (Origin), LENASIA STATION MAIN TAXI RANK (Destination) -GPWRDMKJBTS0607(1001FB1001HJ10053953)DEPART FROM LERATONG MAIN TAXI RANK, TURN RIGHT INTO ADCOCK ROAD, ENTER INTO IMPALA ROAD,PROCEED INTO R558, PASS GREEN VILLAGE AND PROTEA GLEN T-JUCTION, TURN LEFT INTO R559, CROSS POTCH ROAD. TURN LEFT INTO R558 TO LENZ/SYFERFONTEIN. PROCEED ON R558 LENS ROAD, CROSS OVER RAIL LINE AND TURN RIGHT INTO LENASIA DRIVE - INTO THE LENASIA STATION MAIN RANK ON THE LEFT. VARIOUS PICK-UPS AND DROP-OFFS ALONG THE ROAD TO AND FROM
- 7.1.1.2. SWANEVILLE (LUSAKA) TEMPORARY ALLOCATED TAXI RANK AT THE BEGINNING OF SAN PIPER STREET (Origin), BARAGWANATH MAIN TAXI RANK (JOHANNESBURG) (Destination) -GPWRDMKJBTS0606(1001HF1001GE10053952)DEPART FROM SWANNEVILLE (LUSAKA) TEMPORARY ALLOCATED TAXI RANK AT THE BEGINNING OF SAN PIPER STREET, PROCEED AND TURN RIGHT INTO MAIN REEF ROAD, PRCEED AND TURN LEFT INTO IMPALA ROAD RIGHT THROUGH UP TO PROTEA GLEN, TURN LEFT INTO BOULEVARD ROAD, PROCEED TO MDLALOSE ROAD, TURN RIGHT INTO INDABA DRIVE, TURN LEFT INTO M68, PROCEED RIGHT THROUGH UP TO BARAGWANATH HOSPTAL MAIN TAXI RANK. RETURN USING SAME ROUTE DURING THE TRIPS TO BARAGWANATH HOSPITAL MAIN TAXI RANK THERE IS ONLY OFFLOADING AND PICK-UPS ON RETURN TRIPS ONLY.
- 7.1.1.3. LERATONG HOSPITAL MAIN TAXI RANK (Origin), BARAGWANATH MAIN TAXI RANK (JOHANNESBURG) (Destination) - GPWRDMKJBTS0605(1001FB1001GE10053951)DEPART FROM LERATONG HOSPITAL MAIN TAXI RANK, TURN RIGHT INTO ADCOCK ROAD, PROCEED INTO IMPALA ROAD RIGHT THROUGH UP TO PROTEA GLEN, TURN LEFT BOULEVARD ROAD, PROCEED TO MDLALOSE ROAD, TURN RIGHT INTO NDABA STREET, TURN LEFT INTO M68, PROCEED RIGHT THROUGH UP TO BARAGWANATH HOSPTAL MAIN TAXI RANK. RETURN USING SAME ROUTE DURING THE TRIPS TO BARAGWANATH HOSPITAL MAIN TAXI RANK THERE IS ONLY OFFLOADING AND PICK-UPS ON RETURN TRIPS ONLY.
- 7.1.1.4. SWANEVILLE (LUSAKA) TEMPORARY ALLOCATED TAXI RANK AT THE BEGINNING OF SAN PIPER STREET (Origin), JOHANNESBURG PARK CITY MAIN TAXI RANK (Destination) -GPWRDMKJBTS0604(1001HF1001KS10053950)DEPART FROM SWANEVILLE(LUSAKA) TEMPORARY ALLOCATED TAXI RANK AT THE BEGINNING OF SAN PIPER STREET,PROCEED AND TURN RIGHT INTO GEBA STREET, PROCEED AND TURN RIGHT INTO MAIN REEF ROAD RIGHT THROUGH TO JHB, PROCEED INTO MARKET STREET AND TURN LEFT INTO SAUER STREET, TURN RIGHT INTO BREE STREET AND TURN LEFT INTO RISSIK, TURN RIGHT INTO DE VILLIERS AND LEFT INTO WANDERES, TURN LEFT INTO THE PARK CITY MAIN TAXI RANK

RETURN TRIP :

FROM JHB PARK CITY MAIN TAXI RANK, TURN RIGHT INTO WANDERERS STREET, TURN RIGHT INTO DE VILIERS, TURN RIGHT INTO RISSIK STREET, PROCEED AND TURN LEFT INTO WOLMARANS STREET, PROCEED AND TURN RIGHT INTO M1 SOUTH, PROCEED AND TURN RIGHT INTO M2 WEST, PROCEED AND TURN LEFT INTO MAIN REEF ROAD STRAIGHT RIGHT THROUGH UNTILL YOU TURN LEFT INTO GEBA STREET, TURN LEFT INTO SAN PIPER STREET,PROCEED TO SWANEVILLE (LUSAKA) TEMPORARY ALLOCATED TAXI RANK AT THE BEGINNING OF SAN PIPER STREET.

DURING THE TRIPS, BOTH TO AND FROM THERE ARE DROP OFFS AND PICK-UPS, UP-TO HIGHGATE AND AFTER HIGHGATE ON RETURN TRIPS.

7.1.1.5. SWANNEVILLE (LUSAKA) EXT 2&3 MAIN TAXI RANK (Origin), JOHANNESBURG PARK CITY MAIN TAXI RANK (Destination) - GPWRDMKJBTS0603(1001HF1001KS10053949)DEPART FROM SWANNEVILLE (LUSAKA) EXT 2 AND 3, TURN RIGHT INTO THIRD AVENUE, PROCEED AND TURN LEFT INTO FIRST AVENUE, PROCEED AND TURN RIGHT INTO MAIN REEF ROAD RIGHT THROUGH TO JHB, PROCEED INTO MARKET STREET AND TURN LEFT INTO SOUR STREET, TURN RIGHT INTO BREE STREET AND TURN LEFT INTO RISSIK AND LEFT INTO WANDERES, TURN LEFT INTO THE PARK CITY MAIN TAXI RANK

RETURN TRIP:

FROM JHB PARK CITY MAIN TAXI RANK, TURN RIGHT INTO WANDERERS STREET, TURN RIGHT INTO DE VILIERS, TURN RIGHT INTO RISSIK STREET, PROCEED AND TURN LEFT INTO WOLMARANS STREET, PROCEED AND TURN RIGHT INTO M1 SOUTH, PROCEED AND TURN RIGHT INTO M2 WEST, PROCEED AND TURN LEFT INTO MAIN REEF ROAD STRAIGHT RIGHT THROUGH UNTILL YOU TURN LEFT INTO FIRST AVENUE, TURN RIGHT INTO THIRD AVENUE, TURN LEFT INTO THE SWANNEVILLE (LUSAKA) MAIN TAXI RANK EXT 2 AND 3

DURING THE TRIPS, BOTH TO AND FROM THERE ARE DROP OFFS AND PICK-UPS, UP-TO AND AFTER HIGH GATE SHOPPNG CENTER.

7.1.1.6. KRUGERSDORP STATION MAIN TAXI RANK (Origin), JOHANNESBURG PARK CENTRAL TAXI RANK/JACK MINCER (Destination) - GPWRDMKJBTS0602(1000CE1001KS10053948)DEPART FROM KRUGERSDORP STATION MAIN TAXI RANK,TURN RIGHT INTO MARKET STREET, PROCEED AND TURN RIGHT INTO LUIPARD STREET, PROCEED INTO MAIN ROAD, PROCEED AND PASS LUIPARDSVLEI STATION, PROCEED AND TURN RIGHT INTO ONDERKKERS ROAD, PROCEED RIGHT UP TO BRAAMFONTEIN, PROCEED INTO SMITH STREET, TURN RIGHT INTO HARRISON, TURN LEFT INTO DEVILLIERS, TURN LEFT INTO WONDERES AND LEFT INTO JHB PARK CITY MAIN TAXI RANK. BACK THE SAME ROUTE

DURING THE TRIPS, BOTH TO AND FROM THERE ARE DROP OFFS AND PICK-UPS, UP-TO AND AFTER HENDRIEK POTGIETER.

7.1.1.7. LERATONG HOSPITAL MAIN TAXI RANK (Origin), JOHANNESBURG PARK CITY MAIN TAXI RANK (Destination) -GPWRDMKJBTS0601(1001H91001KS10053947)DEPART FROM LERATONG HOSPITAL MAIN TAXI RANK, TURN RIGHT INTO ADCOCK STREET, PROCEED TO THE INTERCECTION AND TURN LEFT INTO MAIN REEF ROAD, PROCEED PASS ROODEPOORT, PASS ROBERTSVILLE, PASS STORMHILL, PASS HIGH GATE SHOPPING CENTER, PROCEED WITH R41 PASS CRISIS, PAS FORDSBURG, PROCEDD PASS JHB CENTRAL POLICE STATION INTO MARKET STREET, TURN LEFT INTO SOUR STREET, PROCEED AND TURN RIGHT INTO BREE STREE, PROCEED AND TURN LEFT INTO RISSIK STREET, TURN RIGHT INTO DE VILLIERS STREET, TURN LEFT INTO WANDERES STREET, PROCEED INTO JHB PARK CITY MAIN TAXI RANK.

RETURN TRIP: TURN RIGHT INTO WONDERES STREET, TURN RIGHT INTO DE VILLIERS, TURN RIGHT INTO RISSKIK, PROCEED AND TURN LEFT INTO WOLMARANS STREET, PROCEED AND TURN RIGHT INTO MI SOUTH, TURN RIGHT INTO M2 WEST ROODEPORT, PROCEED INTO MAIN REEF ROAD AND TURN RIGHT INTO ADCOCK STREET AND TURN LEFT INTO LERATONG HOSPITAL MAIN TAXI RANK DURING THE TRIPS, BOTH TO AND FROM THERE ARE DROP OFFS AND LOADS.

7.1.1.8. SWANEVILLE (LUSAKA) TEMPORARY ALLOCATED TAXI RANK AT THE BEGINNING OF SAN PIPER STREET (Origin), RANDFONTEIN MAIN TAXI RANK (Destination) - GPWRDMKJBTS0608(1001HF1001G510053954)FROM SWANEVILLE MAIN TAXI RANK ROAD PASS EXT 12, ENTER GEBA STREET INTO KAGISO AVENUE, TURN LEFT INTO MAIN REEF ROAD, R41, PROCEED AND TURN RIGHT INTO M13, ALTERNATIVELY STRAIGHT THROUGHT R41 UNTIL YOU ENTER OLD MAIN REEF ROAD, ENTER AZAADVILLE, TURN LEFT INTO TAJ MAHAL, TURN RIGHT INTO AZAADVILE AVE, TURN RIGHT INTO OLD MAIN REEF ROAD, PASS PONGWENI, TURN LEFT INTO MAIN REEF R28, TURN INTO CEMETRY RD, LEFT INTO RAILWAY STREET, TURN RIGHT INTO SUTHERLAND, TURN RIGHT INTO THE STATION MAIN TAXI RANK. RETURN BACK THE SAME ROUTE.

DROP OFF IN AZAADVILLE ON FORWARD TRIP AND PICK UP ON RETURN TRIP.

7.1.1.9. SWANNEVILLE (LUSAKA) EXT 2&3 MAIN TAXI RANK (Origin), RANDFONTEIN STATION MAIN TAXI RANK (Destination) - GPWRDMKJBTS0609(1001HF1001G110053955)FORM SWANNEVILLE (LUSAKA) EXT2 & 3 MAIN TAXI RANK, TURN RIGHT INTO THIRD AVE, TURN LEFT INTO FIRST AVE, TURN LEFT INTO MAIN FEEF RD R41, PROCEED AND TURN LEFT INTO MALGHUM RD, PASS RANDFONTEIN POLICE STATION INTO SUTHERLAND AVE, TURN RIGHT INTO STATION RD INTO MAIN RANK

RETURN ROUTE: FROM THE STATION MAIN RANK TURN LEFT INTPO STATION MAIN RD, ENTER RAILWAY STREET, TURN RIGHT INTO 9TH STREET TURN LEFT INTO MAIN REEF RD R28, TURN RIGHT INTO MAIN REEF

RD R41, TURN RIGHT INTO FIRST AVE, TURN RIGHT INTO THIRD AVE AND ENTER THE MAIN RANK

FROM MALGHUM RD DROP OFF ONLY ALONG THE RD ON THE FOWARD TRI, BACK TRIPS PICK-UPS ONLY AS FROM R41

7.1.1.1 SWANNEVILLE (LUSAKA) EXT 2&3 MAIN TAXI RANK (Origin), KRUGERSDORP PRETORIA STREET MAIN TAXI RANK (Destination) - GPWRDMKJBTS0610(1001HF1001GA00053956)FROM SWANNEVILLE (LUSAKA) MAIN TAXI RANK EXT 2 & 3, TURN RIGHT INTO FIRST AVENUE, PROCEED TO THE T-JUNCTION AND TURN RIGHT INTO R41, TURN LEFT INTO M13, PROCEED TO R28 AND TURN LEFT, TURN RIGHT INTO MONUMENT STREET, TURN RIGHT INTO KRUGER STREET, TURN LEFT INTO COMMISSIONER STREET, TURN RIGHT INTO FOUNTAIN STREET AND ENTER THE KRUGERSDORP PRETORIA STREET MAIN TAXI RANK.

RETURN TRIP

FROM KRUGERSDORP PRETORIA STREET MAIN TAXI RANK, TURN LEFT INTO PRETOIA STREET, TURN RIGHT INTO PARDEKRAAL AVENUE, PROCEED TO M13, TURN RIGHT INTO MAIN REEF RD R41, TURN LEFT INTO FIRST AVE, TURN RIGHT INTO THIRD AVE LEADING TO THE SWANNEVILLE (LUSAKA) MAIN TAXI RANK EXT 2 AND 3

FORWAD PICK UP ALONG THE ROUTE TO KRUGERSDORP, ON RETURN TRIP START PICK UP FROM M13.

7.1.1.1 SWANEVILLE (LUSAKA) TEMPORARY ALLOCATED TAXI RANK AT THE BEGINNING OF SAN PIPER STREET (Origin), LERATONG HOSPITAL MAIN TAXI RANK (Destination) -GPWRDMKJBTS0611(1001HF1001FB00053957)FROM SWANEVILLE (LUSAKA) TEMPORARY ALLOCATED TAXI RANKB AT THE BEGINNING OF SAN PIPER STREET , ENTER SAN PIPER, PASS EXT 12, TURN RIGHT GEBA STREET, TURN RIGHT INTO MAIN REEF RD R41, TURN LEFT INTO ADCOCK, TURN LEFT INTO THE LERATONG HOSPITAL MAIN TAXI RANK

FROM, TURN RIGHT INTO ADCOCK, TURN RIGHT INTO MAIN REEF RD R41, TURN LEFT INTO GEBA TREET, TURN LEFT INTO SAN PIPER AND ENTER THE SWANNEVILLVE (LUSAKA) TEMPORARY ALLOCATED MAIN TAXI RANK AT THE BEGINING LEFT ONTO SWANEVILLE ROAD VIA EXTENSION 12, TURN RIGHT INTO MAIN REEF ROAD R41,TURN LEFT INTO IMPALA ROAD RANK ON THE LEFT SIDE SAME IN RETURN.

PICK UP ON FORWARD TRIP AND RETURN TRIP ALONG THE ROUTE

 7.1.1.1 SWANNEVILLE (LUSAKA) EXT 2&3 MAIN TAXI RANK (Origin), LERATONG HOSPITAL MAIN TAXI RANK (Destination)
 - GPWRDMKJBTS0612(1001HF1001FB00053958)FROM SWANNEVILLE (LUSAKA) MAIN TAXI RANK EXT 2 & 3 , TURN RIGHT INTO 3RD, TURN LEFT INTO 1ST AVE, TURN RIGHT INTO R41 MAIN REEF RD, PASS EXT12, PROCEED TO LERATONG HOSPITAL, TURN LEFT INTO ADCOCK, TURN LEFT INTO LERATONG HOSPITAL MAIN TAXI RANK

RETURN ROUTE,

FROM THE LERATON HOSPITAL MAIN TAXI RANK, TURN RIGHT INTO ADCOCK, TURN RIGHT INTO MAIN REEF R41, PROCEED ALONG R41, TURN LEFT INTO 1ST, TURN RIGHT INTO 3RD AVE AND ENTER ENTER SWANNEVILLE (LUSAKA) MAIN TAXI RANK EXT 2 & 3

FORWARD AND RETURN TRIPS DROP OFFS AND PICK UPS ALONG THE ROUTE

7.1.1.1 SWANEVILLE (LUSAKA) TEMPORARY ALLOCATED TAXI RANK AT THE BEGINNING OF SAN PIPER STREET (Origin), ROODEPOORT AT LAPIES TEMPORARY TAXI RANK IN VAN WYK STREET (Destination) -GPWRDMKJBTS0613(1001HF1001HI10053959)FROM SWANNEVILLE TEMPORARY ALLOCATED TAXI RANK AT THE BEGINNING OF SAN PIPER STREET, PROCEED AND TURN RIGHT INTO GEBA STREET, PASS EXT 12 TURN RIGHT INTO MAIN REEF RD R41, PASS WITPOORTJIE INTO ROODEPOORT, TURN LEFT INTO DURBAN DEEP CROSSING INTO GUSTAV RD, TURN LEFT INTO GOUD, JOIN HADEL STREET, TURN RIGHT INTO PRESIDENT SQUARE STREET, JOIN VAN WYK, ENTER TEMPORARY RANK AT CONER VAN WYK AND GOVERNMENT STREETS,

RETURN,

FROM ROODEPOORT AT LAPIES TEMPORARY TAXI RAXI RANK IN VAN WYK STREET TURN RIGHT INTO GOV STREET, TURN RIGHT INTO MARE STREET, TURN LEFT INTO GUSTAV, TURN RIGHT INTO MAIN REEF RD R41, PROCEED ALONG R41, TURN LEFT INTO GEBA STREET, TURN LEFT INTO SAN PIPER AND ENTER SWANNEVILLE TEMPORARY ALLOCATED TAXI RANK AT THE BEGINNING OF SAN PIPER STREET

PICK UPS AND DROP OFFS ON BOTH FORWARD AND RETURN TRIPS ALONG THE ROUTE

7.1.1.1 SWANNEVILLE (LUSAKA) EXT 2&3 MAIN TAXI RANK (Origin), KRUGERSDORP (PRETORIUS STREET) TAXI RANK (Destination) - GPWRDMKJBTS0614(1001HF1000CE00053960)FROM RIETVLEI EXT 1 VIA EXT 2 & 3, TURN RIGHT INTO MAIN REEF ROAD, LEFT INTO K13 TO KRUGERSDORP, PRETORIUS STREET TAXI RANK. SAME IN RETURN

CANCELLED REFER TO ROUTE WRDM0152

7.1.1.1 TSEPISONG LOCATION EXT 1 MAIN TAXI RANK (Origin), BARAGWANATH MAIN TAXI RANK (JOHANNESBURG) (Destination) - GPWRDMKJBTS0615(1001HI1001GE00053962)FROM TSEPISONG LOCATION EXT 1 MAIN TAXI RANK, PROCEED TO EXT 2 MAIN RANK PICK UP POINT, PROCEED INTO IMPALA ROAD RIGHT THROUGH UP TO PROTEA GLEN, TURN LEFT INTO BOULEVARD ROAD, PROCEED TO MDLALOSE ROAD, TURN RIGHT INTO NDABA STREET, TURN LEFT INTO M68, PROCEED RIGHT THROUGH UP TO BARAGWANATH HOSPTAL MAIN TAXI RANK. RETURN USING SAME ROUTE DURING THE TRIPS TO BARAGWANATH HOSPITAL MAIN TAXI RANK THERE IS ONLY OFFLOADING AND PICK-UPS ON RETURN TRIPS ONLY.

7.1.1.1 TSEPISONG LOCATION EXT 1 MAIN TAXI RANK (Origin), JOHANNESBURG (FRAZER STREET) TEMPORARY ALLOCATED STREET (Destination) - GPWRDMKJBTS0616(1001HI1001RY00053963)FROM TSIPISONG LOCATION EXT 1 MAIN TAXI RANK, PROCEED TO EXT 2 MAIN RANK PICK UP POINT, PROCEED AND TURN LEFT INTO TO IMPALA RD, TURN RIGHT INTO MAIN REEF RD, PROCEED PASS ROODEPOORT, PASS ROBERTSVILLE, PASS STORMHILL, PASS HIGH GATE SHOPPING CENTER, PROCEED WITH R41 PASS CRISIS, PAS FORDSBURG, PROCEDD PASS JHB CENTRAL POLICE STATION INTO MARKET STREET, TURN LEFT INTO SOUR STREET, PROCEED AND TURN RIGHT INTO BREE STREET, TURN RIGHT INTO FRAZER STREET, ENTER TEMPORARY ALLOCATED TAXI RANK.

RETURN TRIP, TURN RIGHT INTO JEPPE, TURN RIGHT INTO SAUER STREET, STRAIGHT ALONG QUEEN ELIZABERTH BRIDGE, PROCEED AND TURN LEFT INTO WOLMARANS STREET, PROCEED AND TURN RIGHT INTO MI SOUTH, TURN RIGHT INTO M2 WEST ROODEPORT, PROCEED INTO MAIN REEF ROAD. TURN LEFT INTO IMPALA AND RIGHT INTO TSEPISONG LOCATION EXT 2 PICK UP POINT AND PROCEED TO EXT 1 MAIN TAXI RANK.

ON BACKWARD TRIP PICK UP FROM HIGHGATE, FORWARD TRIP ONLY OFFLOAD FROM HIGHGATE TO JHB

7.1.1.1 TSEPISONG LOCATION EXT 1 MAIN TAXI RANK (Origin), LENASIA MAIN TAXI RANK (Destination) -GPWRDMKJBTS0617(1001HI1001HJ00053964)FROM TSEPISONG LOCATION EXT 1 MAIN TAXI RANK, PROCEED TO EXT 2 MAIN RANK PICK UP POINT, ENTER INTO IMPALA ROAD,PROCEED INTO R558, PASS GREEN VILLAGE AND PROTEA GLEN T-JUCTION, TURN LEFT INTO R559, CROSS POTCH ROAD. TURN LEFT INTO R558 TO LENZ/SYFERFONTEIN. PROCEED ON R558 LENS ROAD, CROSS OVER RAIL LINE AND TURN RIGHT INTO LENASIA DRIVE - INTO THE LENASIA STATION MAIN RANK ON THE LEFT. RETURN BACK THE SAME ROUTE

VARIOUS PICK-UPS AND DROP-OFFS ALONG THE ROAD TO AND FROM

1) AOGPGP0120903 2) HG MATJEKE 6301195572082 4	3) 5177 RAMASIA STREET, MOHLAKENG, RANDFONTEIN, 1759 KAGISO JHB BARA TRANSPORT SERVICES
4) not available New OL6)	5) 1 x 15 (Seating) Gazette Number: GPGWR261(NEW APPLICATIONS) (09 Dec 2016)

- 7.1.) Proposed List of Routes
- 7.1.1.) Minibus taxi-type service

7.1.1.1. TSEPISONG LOCATION EXT 1 MAIN TAXI RANK (Origin), BARAGWANATH MAIN TAXI RANK (JOHANNESBURG) (Destination) - GPWRDMKJBTS0615(1001HI1001GE00053962)FROM TSEPISONG LOCATION EXT 1 MAIN TAXI RANK, PROCEED TO EXT 2 MAIN RANK PICK UP POINT, PROCEED INTO IMPALA ROAD RIGHT THROUGH UP TO PROTEA GLEN, TURN LEFT INTO BOULEVARD ROAD, PROCEED TO MDLALOSE ROAD, TURN RIGHT INTO NDABA STREET, TURN LEFT INTO M68, PROCEED RIGHT

THROUGH UP TO BARAGWANATH HOSPTAL MAIN TAXI RANK. RETURN USING SAME ROUTE

DURING THE TRIPS TO BARAGWANATH HOSPITAL MAIN TAXI RANK THERE IS ONLY OFFLOADING AND PICK-UPS ON RETURN TRIPS ONLY.

7.1.1.2. TSEPISONG LOCATION EXT 1 MAIN TAXI RANK (Origin), JOHANNESBURG (FRAZER STREET) TEMPORARY ALLOCATED STREET (Destination) - GPWRDMKJBTS0616(1001HI1001RY00053963)FROM TSIPISONG LOCATION EXT 1 MAIN TAXI RANK, PROCEED TO EXT 2 MAIN RANK PICK UP POINT, PROCEED AND TURN LEFT INTO TO IMPALA RD, TURN RIGHT INTO MAIN REEF RD, PROCEED PASS ROODEPOORT, PASS ROBERTSVILLE, PASS STORMHILL, PASS HIGH GATE SHOPPING CENTER, PROCEED WITH R41 PASS CRISIS, PAS FORDSBURG, PROCEDD PASS JHB CENTRAL POLICE STATION INTO MARKET STREET, TURN LEFT INTO SOUR STREET, PROCEED AND TURN RIGHT INTO BREE STREET, TURN RIGHT INTO FRAZER STREET, ENTER TEMPORARY ALLOCATED TAXI RANK.

RETURN TRIP, TURN RIGHT INTO JEPPE, TURN RIGHT INTO SAUER STREET, STRAIGHT ALONG QUEEN ELIZABERTH BRIDGE, PROCEED AND TURN LEFT INTO WOLMARANS STREET, PROCEED AND TURN RIGHT INTO MI SOUTH, TURN RIGHT INTO M2 WEST ROODEPORT, PROCEED INTO MAIN REEF ROAD. TURN LEFT INTO IMPALA AND RIGHT INTO TSEPISONG LOCATION EXT 2 PICK UP POINT AND PROCEED TO EXT 1 MAIN TAXI RANK.

ON BACKWARD TRIP PICK UP FROM HIGHGATE, FORWARD TRIP ONLY OFFLOAD FROM HIGHGATE TO JHB

7.1.1.3. TSEPISONG LOCATION EXT 1 MAIN TAXI RANK (Origin), LENASIA MAIN TAXI RANK (Destination) -GPWRDMKJBTS0617(1001HI1001HJ00053964)FROM TSEPISONG LOCATION EXT 1 MAIN TAXI RANK, PROCEED TO EXT 2 MAIN RANK PICK UP POINT, ENTER INTO IMPALA ROAD,PROCEED INTO R558, PASS GREEN VILLAGE AND PROTEA GLEN T-JUCTION, TURN LEFT INTO R559, CROSS POTCH ROAD. TURN LEFT INTO R558 TO LENZ/SYFERFONTEIN. PROCEED ON R558 LENS ROAD, CROSS OVER RAIL LINE AND TURN RIGHT INTO LENASIA DRIVE - INTO THE LENASIA STATION MAIN RANK ON THE LEFT. RETURN BACK THE SAME ROUTE

VARIOUS PICK-UPS AND DROP-OFFS ALONG THE ROAD TO AND FROM

7.1.1.4. LERATONG HOSPITAL MAIN TAXI RANK (Origin), JOHANNESBURG PARK CITY MAIN TAXI RANK (Destination) -GPWRDMKJBTS0601(1001H91001KS10053947)DEPART FROM LERATONG HOSPITAL MAIN TAXI RANK, TURN RIGHT INTO ADCOCK STREET, PROCEED TO THE INTERCECTION AND TURN LEFT INTO MAIN REEF ROAD, PROCEED PASS ROODEPOORT, PASS ROBERTSVILLE, PASS STORMHILL, PASS HIGH GATE SHOPPING CENTER, PROCEED WITH R41 PASS CRISIS, PAS FORDSBURG, PROCEDD PASS JHB CENTRAL POLICE STATION INTO MARKET STREET, TURN LEFT INTO SOUR STREET, PROCEED AND TURN RIGHT INTO BREE STREE, PROCEED AND TURN LEFT INTO RISSIK STREET, TURN RIGHT INTO DE VILLIERS STREET, TURN LEFT INTO WANDERES STREET, PROCEED INTO JHB PARK CITY MAIN TAXI RANK.

RETURN TRIP: TURN RIGHT INTO WONDERES STREET, TURN RIGHT INTO DE VILLIERS, TURN RIGHT INTO RISSKIK, PROCEED AND TURN LEFT INTO WOLMARANS STREET, PROCEED AND TURN RIGHT INTO MI SOUTH, TURN RIGHT INTO M2 WEST ROODEPORT, PROCEED INTO MAIN REEF ROAD AND TURN RIGHT INTO ADCOCK STREET AND TURN LEFT INTO LERATONG HOSPITAL MAIN TAXI RANK DURING THE TRIPS, BOTH TO AND FROM THERE ARE DROP OFFS AND LOADS.

7.1.1.5. KRUGERSDORP STATION MAIN TAXI RANK (Origin), JOHANNESBURG PARK CENTRAL TAXI RANK/JACK MINCER (Destination) - GPWRDMKJBTS0602(1000CE1001KS10053948)DEPART FROM KRUGERSDORP STATION MAIN TAXI RANK,TURN RIGHT INTO MARKET STREET, PROCEED AND TURN RIGHT INTO LUIPARD STREET, PROCEED INTO MAIN ROAD, PROCEED AND PASS LUIPARDSVLEI STATION, PROCEED AND TURN RIGHT INTO ONDERKKERS ROAD, PROCEED RIGHT UP TO BRAAMFONTEIN, PROCEED INTO SMITH STREET, TURN RIGHT INTO HARRISON, TURN LEFT INTO DEVILLIERS, TURN LEFT INTO WONDERES AND LEFT INTO JHB PARK CITY MAIN TAXI RANK. BACK THE SAME ROUTE

DURING THE TRIPS, BOTH TO AND FROM THERE ARE DROP OFFS AND PICK-UPS, UP-TO AND AFTER HENDRIEK POTGIETER.

7.1.1.6. SWANNEVILLE (LUSAKA) EXT 2&3 MAIN TAXI RANK (Origin), JOHANNESBURG PARK CITY MAIN TAXI RANK (Destination) - GPWRDMKJBTS0603(1001HF1001KS10053949)DEPART FROM SWANNEVILLE (LUSAKA) EXT 2 AND 3, TURN RIGHT INTO THIRD AVENUE, PROCEED AND TURN LEFT INTO FIRST AVENUE, PROCEED AND TURN RIGHT INTO MAIN REEF ROAD RIGHT THROUGH TO JHB, PROCEED INTO MARKET STREET AND TURN LEFT INTO SOUR STREET, TURN RIGHT INTO BREE STREET AND TURN LEFT INTO RISSIK AND LEFT INTO WANDERES, TURN LEFT INTO THE PARK CITY MAIN TAXI RANK

RETURN TRIP :

FROM JHB PARK CITY MAIN TAXI RANK, TURN RIGHT INTO WANDERERS STREET, TURN RIGHT INTO DE VILIERS, TURN RIGHT INTO RISSIK STREET, PROCEED AND TURN LEFT INTO WOLMARANS STREET, PROCEED AND TURN RIGHT INTO M1 SOUTH, PROCEED AND TURN RIGHT INTO M2 WEST, PROCEED AND TURN LEFT INTO MAIN REEF ROAD STRAIGHT RIGHT THROUGH UNTILL YOU TURN LEFT INTO FIRST AVENUE,

3

TURN RIGHT INTO THIRD AVENUE, TURN LEFT INTO THE SWANNEVILLE (LUSAKA) MAIN TAXI RANK EXT 2 AND

DURING THE TRIPS, BOTH TO AND FROM THERE ARE DROP OFFS AND PICK-UPS, UP-TO AND AFTER HIGH GATE SHOPPNG CENTER.

7.1.1.7. SWANEVILLE (LUSAKA) TEMPORARY ALLOCATED TAXI RANK AT THE BEGINNING OF SAN PIPER STREET (Origin), JOHANNESBURG PARK CITY MAIN TAXI RANK (Destination) -GPWRDMKJBTS0604(1001HF1001KS10053950)DEPART FROM SWANEVILLE(LUSAKA) TEMPORARY ALLOCATED TAXI RANK AT THE BEGINNING OF SAN PIPER STREET,PROCEED AND TURN RIGHT INTO GEBA STREET, PROCEED AND TURN RIGHT INTO MAIN REEF ROAD RIGHT THROUGH TO JHB, PROCEED INTO MARKET STREET AND TURN LEFT INTO SAUER STREET, TURN RIGHT INTO BREE STREET AND TURN LEFT INTO RISSIK, TURN RIGHT INTO DE VILLIERS AND LEFT INTO WANDERES, TURN LEFT INTO THE PARK CITY MAIN TAXI RANK

RETURN TRIP :

FROM JHB PARK CITY MAIN TAXI RANK, TURN RIGHT INTO WANDERERS STREET, TURN RIGHT INTO DE VILIERS, TURN RIGHT INTO RISSIK STREET, PROCEED AND TURN LEFT INTO WOLMARANS STREET, PROCEED AND TURN RIGHT INTO M1 SOUTH, PROCEED AND TURN RIGHT INTO M2 WEST, PROCEED AND TURN LEFT INTO MAIN REEF ROAD STRAIGHT RIGHT THROUGH UNTILL YOU TURN LEFT INTO GEBA STREET, TURN LEFT INTO SAN PIPER STREET,PROCEED TO SWANEVILLE (LUSAKA) TEMPORARY ALLOCATED TAXI RANK AT THE BEGINNING OF SAN PIPER STREET.

DURING THE TRIPS, BOTH TO AND FROM THERE ARE DROP OFFS AND PICK-UPS, UP-TO HIGHGATE AND AFTER HIGHGATE ON RETURN TRIPS.

7.1.1.8. LERATONG HOSPITAL MAIN TAXI RANK (Origin), BARAGWANATH MAIN TAXI RANK (JOHANNESBURG) (Destination) - GPWRDMKJBTS0605(1001FB1001GE10053951)DEPART FROM LERATONG HOSPITAL MAIN TAXI RANK, TURN RIGHT INTO ADCOCK ROAD, PROCEED INTO IMPALA ROAD RIGHT THROUGH UP TO PROTEA GLEN, TURN LEFT BOULEVARD ROAD, PROCEED TO MDLALOSE ROAD, TURN RIGHT INTO NDABA STREET, TURN LEFT INTO M68, PROCEED RIGHT THROUGH UP TO BARAGWANATH HOSPTAL MAIN TAXI RANK. RETURN USING SAME ROUTE DURING THE TRIPS TO BARAGWANATH HOSPITAL MAIN TAXI RANK THERE IS ONLY OFFLOADING AND

DURING THE TRIPS TO BARAGWANATH HOSPITAL MAIN TAXI RANK THERE IS ONLY OFFLOADING AND PICK-UPS ON RETURN TRIPS ONLY.

7.1.1.9. SWANEVILLE (LUSAKA) TEMPORARY ALLOCATED TAXI RANK AT THE BEGINNING OF SAN PIPER STREET (Origin), BARAGWANATH MAIN TAXI RANK (JOHANNESBURG) (Destination) -GPWRDMKJBTS0606(1001HF1001GE10053952)DEPART FROM SWANNEVILLE (LUSAKA) TEMPORARY ALLOCATED TAXI RANK AT THE BEGINNING OF SAN PIPER STREET, PROCEED AND TURN RIGHT INTO MAIN REEF ROAD, PRCEED AND TURN LEFT INTO IMPALA ROAD RIGHT THROUGH UP TO PROTEA GLEN, TURN LEFT INTO BOULEVARD ROAD, PROCEED TO MDLALOSE ROAD, TURN RIGHT INTO INDABA DRIVE, TURN LEFT INTO M68, PROCEED RIGHT THROUGH UP TO BARAGWANATH HOSPTAL MAIN TAXI RANK. RETURN USING SAME ROUTE DURING THE TRIPS TO BARAGWANATH HOSPITAL MAIN TAXI RANK THERE IS ONLY OFFLOADING AND PICK-UPS ON RETURN TRIPS ONLY.

- 7.1.1.1 LERATONG HOSPITAL MAIN TAXI RANK (Origin), LENASIA STATION MAIN TAXI RANK (Destination) -GPWRDMKJBTS0607(1001FB1001HJ10053953)DEPART FROM LERATONG MAIN TAXI RANK, TURN RIGHT INTO ADCOCK ROAD, ENTER INTO IMPALA ROAD,PROCEED INTO R558, PASS GREEN VILLAGE AND PROTEA GLEN T-JUCTION, TURN LEFT INTO R559, CROSS POTCH ROAD. TURN LEFT INTO R558 TO LENZ/SYFERFONTEIN. PROCEED ON R558 LENS ROAD, CROSS OVER RAIL LINE AND TURN RIGHT INTO LENASIA DRIVE - INTO THE LENASIA STATION MAIN RANK ON THE LEFT. VARIOUS PICK-UPS AND DROP-OFFS ALONG THE ROAD TO AND FROM
- 7.1.1.1 SWANEVILLE (LUSAKA) TEMPORARY ALLOCATED TAXI RANK AT THE BEGINNING OF SAN PIPER STREET (Origin), RANDFONTEIN MAIN TAXI RANK (Destination) - GPWRDMKJBTS0608(1001HF1001G510053954)FROM SWANEVILLE MAIN TAXI RANK ROAD PASS EXT 12, ENTER GEBA STREET INTO KAGISO AVENUE, TURN LEFT INTO MAIN REEF ROAD, R41, PROCEED AND TURN RIGHT INTO M13, ALTERNATIVELY STRAIGHT THROUGHT R41 UNTIL YOU ENTER OLD MAIN REEF ROAD, ENTER AZAADVILLE, TURN LEFT INTO TAJ MAHAL, TURN RIGHT INTO AZAADVILE AVE, TURN RIGHT INTO OLD MAIN REEF ROAD, PASS PONGWENI, TURN LEFT INTO MAIN REEF R28, TURN INTO CEMETRY RD, LEFT INTO RAILWAY STREET, TURN RIGHT INTO SUTHERLAND, TURN RIGHT INTO THE STATION MAIN TAXI RANK. RETURN BACK THE SAME ROUTE.

DROP OFF IN AZAADVILLE ON FORWARD TRIP AND PICK UP ON RETURN TRIP.

7.1.1.1 SWANNEVILLE (LUSAKA) EXT 2&3 MAIN TAXI RANK (Origin), RANDFONTEIN STATION MAIN TAXI RANK (Destination) - GPWRDMKJBTS0609(1001HF1001G110053955)FORM SWANNEVILLE (LUSAKA) EXT2 & 3 MAIN TAXI RANK, TURN RIGHT INTO THIRD AVE, TURN LEFT INTO FIRST AVE, TURN LEFT INTO MAIN FEEF RD R41, PROCEED AND TURN LEFT INTO MALGHUM RD, PASS RANDFONTEIN POLICE STATION INTO SUTHERLAND AVE, TURN RIGHT INTO STATION RD INTO MAIN RANK

RETURN ROUTE: FROM THE STATION MAIN RANK TURN LEFT INTPO STATION MAIN RD, ENTER RAILWAY STREET, TURN RIGHT INTO 9TH STREET TURN LEFT INTO MAIN REEF RD R28, TURN RIGHT INTO MAIN REEF RD R41, TURN RIGHT INTO FIRST AVE, TURN RIGHT INTO THIRD AVE AND ENTER THE MAIN RANK

FROM MALGHUM RD DROP OFF ONLY ALONG THE RD ON THE FOWARD TRI, BACK TRIPS PICK-UPS ONLY AS FROM R41

7.1.1.1 SWANNEVILLE (LUSAKA) EXT 2&3 MAIN TAXI RANK (Origin), KRUGERSDORP PRETORIA STREET MAIN TAXI RANK (Destination) - GPWRDMKJBTS0610(1001HF1001GA00053956)FROM SWANNEVILLE (LUSAKA) MAIN TAXI RANK EXT 2 & 3, TURN RIGHT INTO FIRST AVENUE, PROCEED TO THE T-JUNCTION AND TURN RIGHT INTO R41, TURN LEFT INTO M13, PROCEED TO R28 AND TURN LEFT, TURN RIGHT INTO MONUMENT STREET, TURN RIGHT INTO KRUGER STREET, TURN LEFT INTO COMMISSIONER STREET, TURN RIGHT INTO FOUNTAIN STREET AND ENTER THE KRUGERSDORP PRETORIA STREET MAIN TAXI RANK.

RETURN TRIP

FROM KRUGERSDORP PRETORIA STREET MAIN TAXI RANK, TURN LEFT INTO PRETOIA STREET, TURN RIGHT INTO PARDEKRAAL AVENUE, PROCEED TO M13, TURN RIGHT INTO MAIN REEF RD R41, TURN LEFT INTO FIRST AVE, TURN RIGHT INTO THIRD AVE LEADING TO THE SWANNEVILLE (LUSAKA) MAIN TAXI RANK EXT 2 AND 3

FORWAD PICK UP ALONG THE ROUTE TO KRUGERSDORP, ON RETURN TRIP START PICK UP FROM M13.

7.1.1.1 SWANEVILLE (LUSAKA) TEMPORARY ALLOCATED TAXI RANK AT THE BEGINNING OF SAN PIPER STREET (Origin), LERATONG HOSPITAL MAIN TAXI RANK (Destination) -GPWRDMKJBTS0611(1001HF1001FB00053957)FROM SWANEVILLE (LUSAKA) TEMPORARY ALLOCATED TAXI RANKB AT THE BEGINNING OF SAN PIPER STREET , ENTER SAN PIPER, PASS EXT 12, TURN RIGHT GEBA STREET, TURN RIGHT INTO MAIN REEF RD R41, TURN LEFT INTO ADCOCK, TURN LEFT INTO THE LERATONG HOSPITAL MAIN TAXI RANK

FROM, TURN RIGHT INTO ADCOCK, TURN RIGHT INTO MAIN REEF RD R41, TURN LEFT INTO GEBA TREET, TURN LEFT INTO SAN PIPER AND ENTER THE SWANNEVILLVE (LUSAKA) TEMPORARY ALLOCATED MAIN TAXI RANK AT THE BEGINING

LEFT ONTO SWANEVILLE ROAD VIA EXTENSION 12, TURN RIGHT INTO MAIN REEF ROAD R41, TURN LEFT INTO IMPALA ROAD RANK ON THE LEFT SIDE SAME IN RETURN.

PICK UP ON FORWARD TRIP AND RETURN TRIP ALONG THE ROUTE

7.1.1.1 SWANNEVILLE (LUSAKA) EXT 2&3 MAIN TAXI RANK (Origin), LERATONG HOSPITAL MAIN TAXI RANK (Destination) - GPWRDMKJBTS0612(1001HF1001FB00053958)FROM SWANNEVILLE (LUSAKA) MAIN TAXI RANK EXT 2 & 3 , TURN RIGHT INTO 3RD, TURN LEFT INTO 1ST AVE, TURN RIGHT INTO R41 MAIN REEF RD, PASS EXT12, PROCEED TO LERATONG HOSPITAL, TURN LEFT INTO ADCOCK, TURN LEFT INTO LERATONG HOSPITAL MAIN TAXI RANK

RETURN ROUTE, FROM THE LERATON HOSPITAL MAIN TAXI RANK, TURN RIGHT INTO ADCOCK, TURN RIGHT INTO MAIN REEF R41, PROCEED ALONG R41, TURN LEFT INTO 1ST, TURN RIGHT INTO 3RD AVE AND ENTER ENTER SWANNEVILLE (LUSAKA) MAIN TAXI RANK EXT 2 & 3

FORWARD AND RETURN TRIPS DROP OFFS AND PICK UPS ALONG THE ROUTE

7.1.1.1 SWANEVILLE (LUSAKA) TEMPORARY ALLOCATED TAXI RANK AT THE BEGINNING OF SAN PIPER STREET (Origin), ROODEPOORT AT LAPIES TEMPORARY TAXI RANK IN VAN WYK STREET (Destination) -GPWRDMKJBTS0613(1001HF1001HI10053959)FROM SWANNEVILLE TEMPORARY ALLOCATED TAXI RANK AT THE BEGINNING OF SAN PIPER STREET, PROCEED AND TURN RIGHT INTO GEBA STREET, PASS EXT 12 TURN RIGHT INTO MAIN REEF RD R41, PASS WITPOORTJIE INTO ROODEPOORT, TURN LEFT INTO DURBAN DEEP CROSSING INTO GUSTAV RD, TURN LEFT INTO GOUD, JOIN HADEL STREET, TURN RIGHT INTO PRESIDENT SQUARE STREET, JOIN VAN WYK, ENTER TEMPORARY RANK AT CONER VAN WYK AND

GOVERNMENT STREETS,

RETURN,

FROM ROODEPOORT AT LAPIES TEMPORARY TAXI RAXI RANK IN VAN WYK STREET TURN RIGHT INTO GOV STREET, TURN RIGHT INTO MARE STREET, TURN LEFT INTO GUSTAV, TURN RIGHT INTO MAIN REEF RD R41, PROCEED ALONG R41, TURN LEFT INTO GEBA STREET, TURN LEFT INTO SAN PIPER AND ENTER SWANNEVILLE TEMPORARY ALLOCATED TAXI RANK AT THE BEGINNING OF SAN PIPER STREET

PICK UPS AND DROP OFFS ON BOTH FORWARD AND RETURN TRIPS ALONG THE ROUTE

7.1.1.1 SWANNEVILLE (LUSAKA) EXT 2&3 MAIN TAXI RANK (Origin), KRUGERSDORP (PRETORIUS STREET) TAXI RANK (Destination) - GPWRDMKJBTS0614(1001HF1000CE00053960)FROM RIETVLEI EXT 1 VIA EXT 2 & 3, TURN RIGHT INTO MAIN REEF ROAD, LEFT INTO K13 TO KRUGERSDORP, PRETORIUS STREET TAXI RANK. SAME IN RETURN

CANCELLED REFER TO ROUTE WRDM0152

1) AOGPGP0120903 2) HG MATJEKE 6301195572082 8	3) 5177 RAMASIA STREET, MOHLAKENG, RANDFONTEIN, 1759 KAGISO JHB BARA TRANSPORT SERVICES
4) not available New OL6)	5) 1 x 15 (Seating) Gazette Number: GPGWR261(NEW APPLICATIONS) (09 Dec 2016)

7.1.) Proposed List of Routes

7.1.1.) Minibus taxi-type service

7.1.1.1. TSEPISONG LOCATION EXT 1 MAIN TAXI RANK (Origin), BARAGWANATH MAIN TAXI RANK (JOHANNESBURG) (Destination) - GPWRDMKJBTS0615(1001HI1001GE00053962)FROM TSEPISONG LOCATION EXT 1 MAIN TAXI RANK, PROCEED TO EXT 2 MAIN RANK PICK UP POINT, PROCEED INTO IMPALA ROAD RIGHT THROUGH UP TO PROTEA GLEN, TURN LEFT INTO BOULEVARD ROAD, PROCEED TO MDLALOSE ROAD, TURN RIGHT INTO NDABA STREET, TURN LEFT INTO M68, PROCEED RIGHT THROUGH UP TO BARAGWANATH HOSPTAL MAIN TAXI RANK. RETURN USING SAME ROUTE DURING THE TRIPS TO BARAGWANATH HOSPITAL MAIN TAXI RANK THERE IS ONLY OFFLOADING AND PICK-UPS ON RETURN TRIPS ONLY.

7.1.1.2. TSEPISONG LOCATION EXT 1 MAIN TAXI RANK (Origin), JOHANNESBURG (FRAZER STREET) TEMPORARY ALLOCATED STREET (Destination) - GPWRDMKJBTS0616(1001HI1001RY00053963)FROM TSIPISONG LOCATION EXT 1 MAIN TAXI RANK, PROCEED TO EXT 2 MAIN RANK PICK UP POINT, PROCEED AND TURN LEFT INTO TO IMPALA RD, TURN RIGHT INTO MAIN REEF RD, PROCEED PASS ROODEPOORT, PASS ROBERTSVILLE, PASS STORMHILL, PASS HIGH GATE SHOPPING CENTER, PROCEED WITH R41 PASS CRISIS, PAS FORDSBURG, PROCEDD PASS JHB CENTRAL POLICE STATION INTO MARKET STREET, TURN LEFT INTO SOUR STREET, PROCEED AND TURN RIGHT INTO BREE STREET, TURN RIGHT INTO FRAZER STREET, ENTER TEMPORARY ALLOCATED TAXI RANK.

RETURN TRIP, TURN RIGHT INTO JEPPE, TURN RIGHT INTO SAUER STREET, STRAIGHT ALONG QUEEN ELIZABERTH BRIDGE, PROCEED AND TURN LEFT INTO WOLMARANS STREET, PROCEED AND TURN RIGHT INTO MI SOUTH, TURN RIGHT INTO M2 WEST ROODEPORT, PROCEED INTO MAIN REEF ROAD. TURN LEFT INTO IMPALA AND RIGHT INTO TSEPISONG LOCATION EXT 2 PICK UP POINT AND PROCEED TO EXT 1 MAIN TAXI RANK.

ON BACKWARD TRIP PICK UP FROM HIGHGATE, FORWARD TRIP ONLY OFFLOAD FROM HIGHGATE TO JHB

7.1.1.3. TSEPISONG LOCATION EXT 1 MAIN TAXI RANK (Origin), LENASIA MAIN TAXI RANK (Destination) -GPWRDMKJBTS0617(1001HI1001HJ00053964)FROM TSEPISONG LOCATION EXT 1 MAIN TAXI RANK, PROCEED TO EXT 2 MAIN RANK PICK UP POINT, ENTER INTO IMPALA ROAD,PROCEED INTO R558, PASS GREEN VILLAGE AND PROTEA GLEN T-JUCTION, TURN LEFT INTO R559, CROSS POTCH ROAD. TURN LEFT INTO R558 TO LENZ/SYFERFONTEIN. PROCEED ON R558 LENS ROAD, CROSS OVER RAIL LINE AND TURN RIGHT INTO LENASIA DRIVE - INTO THE LENASIA STATION MAIN RANK ON THE LEFT. RETURN BACK THE SAME ROUTE

VARIOUS PICK-UPS AND DROP-OFFS ALONG THE ROAD TO AND FROM

7.1.1.4. LERATONG HOSPITAL MAIN TAXI RANK (Origin), JOHANNESBURG PARK CITY MAIN TAXI RANK (Destination) -GPWRDMKJBTS0601(1001H91001KS10053947)DEPART FROM LERATONG HOSPITAL MAIN TAXI RANK, TURN RIGHT INTO ADCOCK STREET, PROCEED TO THE INTERCECTION AND TURN LEFT INTO MAIN REEF ROAD, PROCEED PASS ROODEPOORT, PASS ROBERTSVILLE, PASS STORMHILL, PASS HIGH GATE SHOPPING CENTER, PROCEED WITH R41 PASS CRISIS, PAS FORDSBURG, PROCEDD PASS JHB CENTRAL POLICE STATION INTO MARKET STREET, TURN LEFT INTO SOUR STREET, PROCEED AND TURN RIGHT INTO BREE STREE, PROCEED AND TURN LEFT INTO RISSIK STREET, TURN RIGHT INTO DE VILLIERS STREET, TURN LEFT INTO WANDERES STREET, PROCEED INTO JHB PARK CITY MAIN TAXI RANK.

RETURN TRIP: TURN RIGHT INTO WONDERES STREET, TURN RIGHT INTO DE VILLIERS, TURN RIGHT INTO RISSKIK, PROCEED AND TURN LEFT INTO WOLMARANS STREET, PROCEED AND TURN RIGHT INTO MI SOUTH, TURN RIGHT INTO M2 WEST ROODEPORT, PROCEED INTO MAIN REEF ROAD AND TURN RIGHT INTO ADCOCK STREET AND TURN LEFT INTO LERATONG HOSPITAL MAIN TAXI RANK DURING THE TRIPS, BOTH TO AND FROM THERE ARE DROP OFFS AND LOADS.

7.1.1.5. KRUGERSDORP STATION MAIN TAXI RANK (Origin), JOHANNESBURG PARK CENTRAL TAXI RANK/JACK MINCER (Destination) - GPWRDMKJBTS0602(1000CE1001KS10053948)DEPART FROM KRUGERSDORP STATION MAIN TAXI RANK,TURN RIGHT INTO MARKET STREET, PROCEED AND TURN RIGHT INTO LUIPARD STREET, PROCEED INTO MAIN ROAD, PROCEED AND PASS LUIPARDSVLEI STATION, PROCEED AND TURN RIGHT INTO ONDERKKERS ROAD, PROCEED RIGHT UP TO BRAAMFONTEIN, PROCEED INTO SMITH STREET, TURN RIGHT INTO HARRISON, TURN LEFT INTO DEVILLIERS, TURN LEFT INTO WONDERES AND LEFT INTO JHB PARK CITY MAIN TAXI RANK. BACK THE SAME ROUTE

DURING THE TRIPS, BOTH TO AND FROM THERE ARE DROP OFFS AND PICK-UPS, UP-TO AND AFTER HENDRIEK POTGIETER.

7.1.1.6. SWANNEVILLE (LUSAKA) EXT 2&3 MAIN TAXI RANK (Origin), JOHANNESBURG PARK CITY MAIN TAXI RANK (Destination) - GPWRDMKJBTS0603(1001HF1001KS10053949)DEPART FROM SWANNEVILLE (LUSAKA) EXT 2 AND 3, TURN RIGHT INTO THIRD AVENUE, PROCEED AND TURN LEFT INTO FIRST AVENUE, PROCEED AND TURN RIGHT INTO MAIN REEF ROAD RIGHT THROUGH TO JHB, PROCEED INTO MARKET STREET AND TURN LEFT INTO SOUR STREET, TURN RIGHT INTO BREE STREET AND TURN LEFT INTO RISSIK AND LEFT INTO WANDERES, TURN LEFT INTO THE PARK CITY MAIN TAXI RANK

RETURN TRIP :

FROM JHB PARK CITY MAIN TAXI RANK, TURN RIGHT INTO WANDERERS STREET, TURN RIGHT INTO DE VILIERS, TURN RIGHT INTO RISSIK STREET, PROCEED AND TURN LEFT INTO WOLMARANS STREET, PROCEED AND TURN RIGHT INTO M1 SOUTH, PROCEED AND TURN RIGHT INTO M2 WEST, PROCEED AND TURN LEFT INTO MAIN REEF ROAD STRAIGHT RIGHT THROUGH UNTILL YOU TURN LEFT INTO FIRST AVENUE, TURN RIGHT INTO THIRD AVENUE, TURN LEFT INTO THE SWANNEVILLE (LUSAKA) MAIN TAXI RANK EXT 2 AND 3

DURING THE TRIPS, BOTH TO AND FROM THERE ARE DROP OFFS AND PICK-UPS, UP-TO AND AFTER HIGH GATE SHOPPNG CENTER.

7.1.1.7. SWANEVILLE (LUSAKA) TEMPORARY ALLOCATED TAXI RANK AT THE BEGINNING OF SAN PIPER STREET (Origin), JOHANNESBURG PARK CITY MAIN TAXI RANK (Destination) -GPWRDMKJBTS0604(1001HF1001KS10053950)DEPART FROM SWANEVILLE(LUSAKA) TEMPORARY ALLOCATED TAXI RANK AT THE BEGINNING OF SAN PIPER STREET,PROCEED AND TURN RIGHT INTO GEBA STREET, PROCEED AND TURN RIGHT INTO MAIN REEF ROAD RIGHT THROUGH TO JHB, PROCEED INTO MARKET STREET AND TURN LEFT INTO SAUER STREET, TURN RIGHT INTO BREE STREET AND TURN LEFT INTO RISSIK, TURN RIGHT INTO DE VILLIERS AND LEFT INTO WANDERES, TURN LEFT INTO THE PARK CITY MAIN TAXI RANK

RETURN TRIP :

FROM JHB PARK CITY MAIN TAXI RANK, TURN RIGHT INTO WANDERERS STREET, TURN RIGHT INTO DE VILIERS, TURN RIGHT INTO RISSIK STREET, PROCEED AND TURN LEFT INTO WOLMARANS STREET, PROCEED AND TURN RIGHT INTO M1 SOUTH, PROCEED AND TURN RIGHT INTO M2 WEST, PROCEED AND TURN LEFT INTO MAIN REEF ROAD STRAIGHT RIGHT THROUGH UNTILL YOU TURN LEFT INTO GEBA STREET, TURN LEFT INTO SAN PIPER STREET,PROCEED TO SWANEVILLE (LUSAKA) TEMPORARY ALLOCATED TAXI RANK AT THE BEGINNING OF SAN PIPER STREET.

DURING THE TRIPS, BOTH TO AND FROM THERE ARE DROP OFFS AND PICK-UPS, UP-TO HIGHGATE AND AFTER HIGHGATE ON RETURN TRIPS.

- 7.1.1.8. LERATONG HOSPITAL MAIN TAXI RANK (Origin), BARAGWANATH MAIN TAXI RANK (JOHANNESBURG) (Destination) - GPWRDMKJBTS0605(1001FB1001GE10053951)DEPART FROM LERATONG HOSPITAL MAIN TAXI RANK, TURN RIGHT INTO ADCOCK ROAD, PROCEED INTO IMPALA ROAD RIGHT THROUGH UP TO PROTEA GLEN, TURN LEFT BOULEVARD ROAD, PROCEED TO MDLALOSE ROAD, TURN RIGHT INTO NDABA STREET, TURN LEFT INTO M68, PROCEED RIGHT THROUGH UP TO BARAGWANATH HOSPTAL MAIN TAXI RANK. RETURN USING SAME ROUTE DURING THE TRIPS TO BARAGWANATH HOSPITAL MAIN TAXI RANK THERE IS ONLY OFFLOADING AND PICK-UPS ON RETURN TRIPS ONLY.
- 7.1.1.9. SWANEVILLE (LUSAKA) TEMPORARY ALLOCATED TAXI RANK AT THE BEGINNING OF SAN PIPER STREET (Origin), BARAGWANATH MAIN TAXI RANK (JOHANNESBURG) (Destination) -GPWRDMKJBTS0606(1001HF1001GE10053952)DEPART FROM SWANNEVILLE (LUSAKA) TEMPORARY ALLOCATED TAXI RANK AT THE BEGINNING OF SAN PIPER STREET, PROCEED AND TURN RIGHT INTO MAIN REEF ROAD, PRCEED AND TURN LEFT INTO IMPALA ROAD RIGHT THROUGH UP TO PROTEA GLEN, TURN LEFT INTO BOULEVARD ROAD, PROCEED TO MDLALOSE ROAD, TURN RIGHT INTO INDABA DRIVE, TURN LEFT INTO M68, PROCEED RIGHT THROUGH UP TO BARAGWANATH HOSPTAL MAIN TAXI RANK. RETURN USING SAME ROUTE DURING THE TRIPS TO BARAGWANATH HOSPITAL MAIN TAXI RANK THERE IS ONLY OFFLOADING AND PICK-UPS ON RETURN TRIPS ONLY.
- 7.1.1.1 LERATONG HOSPITAL MAIN TAXI RANK (Origin), LENASIA STATION MAIN TAXI RANK (Destination) -GPWRDMKJBTS0607(1001FB1001HJ10053953)DEPART FROM LERATONG MAIN TAXI RANK, TURN RIGHT INTO ADCOCK ROAD, ENTER INTO IMPALA ROAD,PROCEED INTO R558, PASS GREEN VILLAGE AND PROTEA GLEN T-JUCTION, TURN LEFT INTO R559, CROSS POTCH ROAD. TURN LEFT INTO R558 TO LENZ/SYFERFONTEIN. PROCEED ON R558 LENS ROAD, CROSS OVER RAIL LINE AND TURN RIGHT INTO LENASIA DRIVE - INTO THE LENASIA STATION MAIN RANK ON THE LEFT. VARIOUS PICK-UPS AND DROP-OFFS ALONG THE ROAD TO AND FROM
- 7.1.1.1 SWANEVILLE (LUSAKA) TEMPORARY ALLOCATED TAXI RANK AT THE BEGINNING OF SAN PIPER STREET (Origin), RANDFONTEIN MAIN TAXI RANK (Destination) - GPWRDMKJBTS0608(1001HF1001G510053954)FROM SWANEVILLE MAIN TAXI RANK ROAD PASS EXT 12, ENTER GEBA STREET INTO KAGISO AVENUE, TURN LEFT INTO MAIN REEF ROAD, R41, PROCEED AND TURN RIGHT INTO M13, ALTERNATIVELY STRAIGHT THROUGHT R41 UNTIL YOU ENTER OLD MAIN REEF ROAD, ENTER AZAADVILLE, TURN LEFT INTO TAJ MAHAL, TURN RIGHT INTO AZAADVILE AVE, TURN RIGHT INTO OLD MAIN REEF ROAD, PASS PONGWENI, TURN LEFT INTO MAIN REEF R28, TURN INTO CEMETRY RD, LEFT INTO RAILWAY STREET, TURN RIGHT INTO SUTHERLAND, TURN RIGHT INTO THE STATION MAIN TAXI RANK. RETURN BACK THE SAME ROUTE.

DROP OFF IN AZAADVILLE ON FORWARD TRIP AND PICK UP ON RETURN TRIP.

7.1.1.1 SWANNEVILLE (LUSAKA) EXT 2&3 MAIN TAXI RANK (Origin), RANDFONTEIN STATION MAIN TAXI RANK (Destination) - GPWRDMKJBTS0609(1001HF1001G110053955)FORM SWANNEVILLE (LUSAKA) EXT2 & 3 MAIN TAXI RANK, TURN RIGHT INTO THIRD AVE, TURN LEFT INTO FIRST AVE, TURN LEFT INTO MAIN FEEF RD R41, PROCEED AND TURN LEFT INTO MALGHUM RD, PASS RANDFONTEIN POLICE STATION INTO SUTHERLAND AVE, TURN RIGHT INTO STATION RD INTO MAIN RANK

RETURN ROUTE: FROM THE STATION MAIN RANK TURN LEFT INTPO STATION MAIN RD, ENTER RAILWAY STREET, TURN RIGHT INTO 9TH STREET TURN LEFT INTO MAIN REEF RD R28, TURN RIGHT INTO MAIN REEF RD R41, TURN RIGHT INTO FIRST AVE, TURN RIGHT INTO THIRD AVE AND ENTER THE MAIN RANK

FROM MALGHUM RD DROP OFF ONLY ALONG THE RD ON THE FOWARD TRI, BACK TRIPS PICK-UPS ONLY AS FROM R41

7.1.1.1 SWANNEVILLE (LUSAKA) EXT 2&3 MAIN TAXI RANK (Origin), KRUGERSDORP PRETORIA STREET MAIN TAXI RANK (Destination) - GPWRDMKJBTS0610(1001HF1001GA00053956)FROM SWANNEVILLE (LUSAKA) MAIN TAXI RANK EXT 2 & 3, TURN RIGHT INTO FIRST AVENUE, PROCEED TO THE T-JUNCTION AND TURN RIGHT INTO R41, TURN LEFT INTO M13, PROCEED TO R28 AND TURN LEFT, TURN RIGHT INTO MONUMENT STREET, TURN RIGHT INTO KRUGER STREET, TURN LEFT INTO COMMISSIONER STREET, TURN RIGHT INTO FOUNTAIN STREET AND ENTER THE KRUGERSDORP PRETORIA STREET MAIN TAXI RANK.

RETURN TRIP

FROM KRUGERSDORP PRETORIA STREET MAIN TAXI RANK, TURN LEFT INTO PRETOIA STREET, TURN RIGHT INTO PARDEKRAAL AVENUE, PROCEED TO M13, TURN RIGHT INTO MAIN REEF RD R41, TURN LEFT INTO FIRST AVE, TURN RIGHT INTO THIRD AVE LEADING TO THE SWANNEVILLE (LUSAKA) MAIN TAXI RANK EXT 2 AND 3

FORWAD PICK UP ALONG THE ROUTE TO KRUGERSDORP, ON RETURN TRIP START PICK UP FROM M13.

IMPALA ROAD RANK ON THE LEFT SIDE SAME IN RETURN.

7.1.1.1 SWANEVILLE (LUSAKA) TEMPORARY ALLOCATED TAXI RANK AT THE BEGINNING OF SAN PIPER STREET (Origin), LERATONG HOSPITAL MAIN TAXI RANK (Destination) -GPWRDMKJBTS0611(1001HF1001FB00053957)FROM SWANEVILLE (LUSAKA) TEMPORARY ALLOCATED TAXI RANKB AT THE BEGINNING OF SAN PIPER STREET , ENTER SAN PIPER, PASS EXT 12, TURN RIGHT GEBA STREET, TURN RIGHT INTO MAIN REEF RD R41, TURN LEFT INTO ADCOCK, TURN LEFT INTO THE LERATONG HOSPITAL MAIN TAXI RANK

FROM, TURN RIGHT INTO ADCOCK, TURN RIGHT INTO MAIN REEF RD R41, TURN LEFT INTO GEBA TREET, TURN LEFT INTO SAN PIPER AND ENTER THE SWANNEVILLVE (LUSAKA) TEMPORARY ALLOCATED MAIN TAXI RANK AT THE BEGINING LEFT ONTO SWANEVILLE ROAD VIA EXTENSION 12, TURN RIGHT INTO MAIN REEF ROAD R41, TURN LEFT INTO

PICK UP ON FORWARD TRIP AND RETURN TRIP ALONG THE ROUTE

7.1.1.1 SWANNEVILLE (LUSAKA) EXT 2&3 MAIN TAXI RANK (Origin), LERATONG HOSPITAL MAIN TAXI RANK (Destination) - GPWRDMKJBTS0612(1001HF1001FB00053958)FROM SWANNEVILLE (LUSAKA) MAIN TAXI RANK EXT 2 & 3 , TURN RIGHT INTO 3RD, TURN LEFT INTO 1ST AVE, TURN RIGHT INTO R41 MAIN REEF RD, PASS EXT12, PROCEED TO LERATONG HOSPITAL, TURN LEFT INTO ADCOCK, TURN LEFT INTO LERATONG HOSPITAL MAIN TAXI RANK

RETURN ROUTE,

FROM THE LERATON HOSPITAL MAIN TAXI RANK, TURN RIGHT INTO ADCOCK, TURN RIGHT INTO MAIN REEF R41, PROCEED ALONG R41, TURN LEFT INTO 1ST, TURN RIGHT INTO 3RD AVE AND ENTER ENTER SWANNEVILLE (LUSAKA) MAIN TAXI RANK EXT 2 & 3

FORWARD AND RETURN TRIPS DROP OFFS AND PICK UPS ALONG THE ROUTE

7.1.1.1 SWANEVILLE (LUSAKA) TEMPORARY ALLOCATED TAXI RANK AT THE BEGINNING OF SAN PIPER STREET (Origin), ROODEPOORT AT LAPIES TEMPORARY TAXI RANK IN VAN WYK STREET (Destination) -GPWRDMKJBTS0613(1001HF1001HI10053959)FROM SWANNEVILLE TEMPORARY ALLOCATED TAXI RANK AT THE BEGINNING OF SAN PIPER STREET, PROCEED AND TURN RIGHT INTO GEBA STREET, PASS EXT 12 TURN RIGHT INTO MAIN REEF RD R41, PASS WITPOORTJIE INTO ROODEPOORT, TURN LEFT INTO DURBAN DEEP CROSSING INTO GUSTAV RD, TURN LEFT INTO GOUD, JOIN HADEL STREET, TURN RIGHT INTO PRESIDENT SQUARE STREET, JOIN VAN WYK, ENTER TEMPORARY RANK AT CONER VAN WYK AND GOVERNMENT STREETS,

RETURN,

7.1.) Proposed List of Routes

FROM ROODEPOORT AT LAPIES TEMPORARY TAXI RAXI RANK IN VAN WYK STREET TURN RIGHT INTO GOV STREET, TURN RIGHT INTO MARE STREET, TURN LEFT INTO GUSTAV, TURN RIGHT INTO MAIN REEF RD R41, PROCEED ALONG R41, TURN LEFT INTO GEBA STREET, TURN LEFT INTO SAN PIPER AND ENTER SWANNEVILLE TEMPORARY ALLOCATED TAXI RANK AT THE BEGINNING OF SAN PIPER STREET

PICK UPS AND DROP OFFS ON BOTH FORWARD AND RETURN TRIPS ALONG THE ROUTE

7.1.1.1 SWANNEVILLE (LUSAKA) EXT 2&3 MAIN TAXI RANK (Origin), KRUGERSDORP (PRETORIUS STREET) TAXI RANK (Destination) - GPWRDMKJBTS0614(1001HF1000CE00053960)FROM RIETVLEI EXT 1 VIA EXT 2 & 3, TURN RIGHT INTO MAIN REEF ROAD, LEFT INTO K13 TO KRUGERSDORP, PRETORIUS STREET TAXI RANK. SAME IN RETURN

CANCELLED REFER TO ROUTE WRDM0152

1) AOGPGP012091 6	0 2) HG MATJEKE 6301195572082	/	NSTREET, MOHLAKENG, N, 1759 KAGISO JHB BARA SERVICES
 4) not available 6) 	New OL	5) 1 x 12 (Seating) Gazette Number:	·

7.1.1.) Minibus taxi-type service

7.1.1.1. LERATONG HOSPITAL MAIN TAXI RANK (Origin), JOHANNESBURG PARK CITY MAIN TAXI RANK (Destination) -GPWRDMKJBTS0601(1001H91001KS10053947)DEPART FROM LERATONG HOSPITAL MAIN TAXI RANK, TURN RIGHT INTO ADCOCK STREET, PROCEED TO THE INTERCECTION AND TURN LEFT INTO MAIN REEF ROAD, PROCEED PASS ROODEPOORT, PASS ROBERTSVILLE, PASS STORMHILL, PASS HIGH GATE SHOPPING CENTER, PROCEED WITH R41 PASS CRISIS, PAS FORDSBURG, PROCEDD PASS JHB CENTRAL POLICE STATION INTO MARKET STREET, TURN LEFT INTO SOUR STREET, PROCEED AND TURN RIGHT INTO BREE STREE, PROCEED AND TURN LEFT INTO RISSIK STREET, TURN RIGHT INTO DE VILLIERS STREET, TURN LEFT INTO WANDERES STREET, PROCEED INTO JHB PARK CITY MAIN TAXI RANK.

RETURN TRIP: TURN RIGHT INTO WONDERES STREET, TURN RIGHT INTO DE VILLIERS, TURN RIGHT INTO RISSKIK, PROCEED AND TURN LEFT INTO WOLMARANS STREET, PROCEED AND TURN RIGHT INTO MI SOUTH, TURN RIGHT INTO M2 WEST ROODEPORT, PROCEED INTO MAIN REEF ROAD AND TURN RIGHT INTO ADCOCK STREET AND TURN LEFT INTO LERATONG HOSPITAL MAIN TAXI RANK DURING THE TRIPS, BOTH TO AND FROM THERE ARE DROP OFFS AND LOADS.

7.1.1.2. KRUGERSDORP STATION MAIN TAXI RANK (Origin), JOHANNESBURG PARK CENTRAL TAXI RANK/JACK MINCER (Destination) - GPWRDMKJBTS0602(1000CE1001KS10053948)DEPART FROM KRUGERSDORP STATION MAIN TAXI RANK,TURN RIGHT INTO MARKET STREET, PROCEED AND TURN RIGHT INTO LUIPARD STREET, PROCEED INTO MAIN ROAD, PROCEED AND PASS LUIPARDSVLEI STATION, PROCEED AND TURN RIGHT INTO ONDERKKERS ROAD, PROCEED RIGHT UP TO BRAAMFONTEIN, PROCEED INTO SMITH STREET, TURN RIGHT INTO HARRISON, TURN LEFT INTO DEVILLIERS, TURN LEFT INTO WONDERES AND LEFT INTO JHB PARK CITY MAIN TAXI RANK. BACK THE SAME ROUTE

DURING THE TRIPS, BOTH TO AND FROM THERE ARE DROP OFFS AND PICK-UPS, UP-TO AND AFTER HENDRIEK POTGIETER.

- 7.1.1.3. LERATONG HOSPITAL MAIN TAXI RANK (Origin), BARAGWANATH MAIN TAXI RANK (JOHANNESBURG) (Destination) - GPWRDMKJBTS0605(1001FB1001GE10053951)DEPART FROM LERATONG HOSPITAL MAIN TAXI RANK, TURN RIGHT INTO ADCOCK ROAD, PROCEED INTO IMPALA ROAD RIGHT THROUGH UP TO PROTEA GLEN, TURN LEFT BOULEVARD ROAD, PROCEED TO MDLALOSE ROAD, TURN RIGHT INTO NDABA STREET, TURN LEFT INTO M68, PROCEED RIGHT THROUGH UP TO BARAGWANATH HOSPTAL MAIN TAXI RANK. RETURN USING SAME ROUTE DURING THE TRIPS TO BARAGWANATH HOSPITAL MAIN TAXI RANK THERE IS ONLY OFFLOADING AND PICK-UPS ON RETURN TRIPS ONLY.
- 7.1.1.4. SWANEVILLE (LUSAKA) TEMPORARY ALLOCATED TAXI RANK AT THE BEGINNING OF SAN PIPER STREET (Origin), BARAGWANATH MAIN TAXI RANK (JOHANNESBURG) (Destination) -GPWRDMKJBTS0606(1001HF1001GE10053952)DEPART FROM SWANNEVILLE (LUSAKA) TEMPORARY ALLOCATED TAXI RANK AT THE BEGINNING OF SAN PIPER STREET, PROCEED AND TURN RIGHT INTO MAIN REEF ROAD, PRCEED AND TURN LEFT INTO IMPALA ROAD RIGHT THROUGH UP TO PROTEA GLEN, TURN LEFT INTO BOULEVARD ROAD, PROCEED TO MDLALOSE ROAD, TURN RIGHT INTO INDABA DRIVE, TURN LEFT INTO M68, PROCEED RIGHT THROUGH UP TO BARAGWANATH HOSPTAL MAIN TAXI RANK. RETURN USING SAME ROUTE DURING THE TRIPS TO BARAGWANATH HOSPITAL MAIN TAXI RANK THERE IS ONLY OFFLOADING AND PICK-UPS ON RETURN TRIPS ONLY.
- 7.1.1.5. LERATONG HOSPITAL MAIN TAXI RANK (Origin), LENASIA STATION MAIN TAXI RANK (Destination) -GPWRDMKJBTS0607(1001FB1001HJ10053953)DEPART FROM LERATONG MAIN TAXI RANK, TURN RIGHT INTO ADCOCK ROAD, ENTER INTO IMPALA ROAD,PROCEED INTO R558, PASS GREEN VILLAGE AND PROTEA GLEN T-JUCTION, TURN LEFT INTO R559, CROSS POTCH ROAD. TURN LEFT INTO R558 TO LENZ/SYFERFONTEIN. PROCEED ON R558 LENS ROAD, CROSS OVER RAIL LINE AND TURN RIGHT INTO LENASIA DRIVE - INTO THE LENASIA STATION MAIN RANK ON THE LEFT. VARIOUS PICK-UPS AND DROP-OFFS ALONG THE ROAD TO AND FROM
- 7.1.1.6. SWANEVILLE (LUSAKA) TEMPORARY ALLOCATED TAXI RANK AT THE BEGINNING OF SAN PIPER STREET (Origin), RANDFONTEIN MAIN TAXI RANK (Destination) - GPWRDMKJBTS0608(1001HF1001G510053954)FROM SWANEVILLE MAIN TAXI RANK ROAD PASS EXT 12, ENTER GEBA STREET INTO KAGISO AVENUE, TURN LEFT INTO MAIN REEF ROAD, R41, PROCEED AND TURN RIGHT INTO M13, ALTERNATIVELY STRAIGHT THROUGHT
 - INTO MAIN REEF ROAD, R41, PROCEED AND TURN RIGHT INTO M13, ALTERNATIVELY STRAIGHT THROUGHT R41 UNTIL YOU ENTER OLD MAIN REEF ROAD, ENTER AZAADVILLE, TURN LEFT INTO TAJ MAHAL, TURN RIGHT INTO AZAADVILE AVE, TURN RIGHT INTO OLD MAIN REEF ROAD, PASS PONGWENI, TURN LEFT INTO MAIN REEF R28, TURN INTO CEMETRY RD, LEFT INTO RAILWAY STREET, TURN RIGHT INTO SUTHERLAND, TURN RIGHT INTO THE STATION MAIN TAXI RANK.

RETURN BACK THE SAME ROUTE.

DROP OFF IN AZAADVILLE ON FORWARD TRIP AND PICK UP ON RETURN TRIP.

7.1.1.7. SWANNEVILLE (LUSAKA) EXT 2&3 MAIN TAXI RANK (Origin), RANDFONTEIN STATION MAIN TAXI RANK (Destination) - GPWRDMKJBTS0609(1001HF1001G110053955)FORM SWANNEVILLE (LUSAKA) EXT2 & 3 MAIN TAXI RANK, TURN RIGHT INTO THIRD AVE, TURN LEFT INTO FIRST AVE, TURN LEFT INTO MAIN FEEF RD R41, PROCEED AND TURN LEFT INTO MALGHUM RD, PASS RANDFONTEIN POLICE STATION INTO SUTHERLAND AVE, TURN RIGHT INTO STATION RD INTO MAIN RANK

RETURN ROUTE: FROM THE STATION MAIN RANK TURN LEFT INTPO STATION MAIN RD, ENTER RAILWAY STREET, TURN RIGHT INTO 9TH STREET TURN LEFT INTO MAIN REEF RD R28, TURN RIGHT INTO MAIN REEF RD R41, TURN RIGHT INTO FIRST AVE, TURN RIGHT INTO THIRD AVE AND ENTER THE MAIN RANK

FROM MALGHUM RD DROP OFF ONLY ALONG THE RD ON THE FOWARD TRI, BACK TRIPS PICK-UPS ONLY AS FROM R41

7.1.1.8. SWANNEVILLE (LUSAKA) EXT 2&3 MAIN TAXI RANK (Origin), KRUGERSDORP PRETORIA STREET MAIN TAXI RANK (Destination) - GPWRDMKJBTS0610(1001HF1001GA00053956)FROM SWANNEVILLE (LUSAKA) MAIN TAXI RANK EXT 2 & 3, TURN RIGHT INTO FIRST AVENUE, PROCEED TO THE T-JUNCTION AND TURN RIGHT INTO R41, TURN LEFT INTO M13, PROCEED TO R28 AND TURN LEFT, TURN RIGHT INTO MONUMENT STREET, TURN RIGHT INTO KRUGER STREET, TURN LEFT INTO COMMISSIONER STREET, TURN RIGHT INTO FOUNTAIN STREET AND ENTER THE KRUGERSDORP PRETORIA STREET MAIN TAXI RANK.

RETURN TRIP

FROM KRUGERSDORP PRETORIA STREET MAIN TAXI RANK, TURN LEFT INTO PRETOIA STREET, TURN RIGHT INTO PARDEKRAAL AVENUE, PROCEED TO M13, TURN RIGHT INTO MAIN REEF RD R41, TURN LEFT INTO FIRST AVE, TURN RIGHT INTO THIRD AVE LEADING TO THE SWANNEVILLE (LUSAKA) MAIN TAXI RANK EXT 2 AND 3

FORWAD PICK UP ALONG THE ROUTE TO KRUGERSDORP, ON RETURN TRIP START PICK UP FROM M13.

7.1.1.9. SWANEVILLE (LUSAKA) TEMPORARY ALLOCATED TAXI RANK AT THE BEGINNING OF SAN PIPER STREET (Origin), LERATONG HOSPITAL MAIN TAXI RANK (Destination) -GPWRDMKJBTS0611(1001HF1001FB00053957)FROM SWANEVILLE (LUSAKA) TEMPORARY ALLOCATED TAXI RANKB AT THE BEGINNING OF SAN PIPER STREET , ENTER SAN PIPER, PASS EXT 12, TURN RIGHT GEBA STREET, TURN RIGHT INTO MAIN REEF RD R41, TURN LEFT INTO ADCOCK, TURN LEFT INTO THE LERATONG HOSPITAL MAIN TAXI RANK

FROM, TURN RIGHT INTO ADCOCK, TURN RIGHT INTO MAIN REEF RD R41, TURN LEFT INTO GEBA TREET, TURN LEFT INTO SAN PIPER AND ENTER THE SWANNEVILLVE (LUSAKA) TEMPORARY ALLOCATED MAIN TAXI RANK AT THE BEGINING LEFT ONTO SWANEVILLE ROAD VIA EXTENSION 12, TURN RIGHT INTO MAIN REEF ROAD R41, TURN LEFT INTO IMPALA ROAD RANK ON THE LEFT SIDE SAME IN RETURN.

PICK UP ON FORWARD TRIP AND RETURN TRIP ALONG THE ROUTE

7.1.1.1 SWANNEVILLE (LUSAKA) EXT 2&3 MAIN TAXI RANK (Origin), LERATONG HOSPITAL MAIN TAXI RANK (Destination) - GPWRDMKJBTS0612(1001HF1001FB00053958)FROM SWANNEVILLE (LUSAKA) MAIN TAXI RANK EXT 2 & 3 , TURN RIGHT INTO 3RD, TURN LEFT INTO 1ST AVE, TURN RIGHT INTO R41 MAIN REEF RD, PASS EXT12, PROCEED TO LERATONG HOSPITAL, TURN LEFT INTO ADCOCK, TURN LEFT INTO LERATONG HOSPITAL MAIN TAXI RANK

RETURN ROUTE,

FROM THE LERATON HOSPITAL MAIN TAXI RANK, TURN RIGHT INTO ADCOCK, TURN RIGHT INTO MAIN REEF R41, PROCEED ALONG R41, TURN LEFT INTO 1ST, TURN RIGHT INTO 3RD AVE AND ENTER ENTER SWANNEVILLE (LUSAKA) MAIN TAXI RANK EXT 2 & 3

FORWARD AND RETURN TRIPS DROP OFFS AND PICK UPS ALONG THE ROUTE

7.1.1.1 SWANNEVILLE (LUSAKA) EXT 2&3 MAIN TAXI RANK (Origin), KRUGERSDORP (PRETORIUS STREET) TAXI RANK (Destination) - GPWRDMKJBTS0614(1001HF1000CE00053960)FROM RIETVLEI EXT 1 VIA EXT 2 & 3, TURN RIGHT INTO MAIN REEF ROAD, LEFT INTO K13 TO KRUGERSDORP, PRETORIUS STREET TAXI RANK. SAME IN RETURN

CANCELLED REFER TO ROUTE WRDM0152

1) AOGPGP0120910 2) HG MATJEKE 6301195572082 8	3) 5177 RAMASIA STREET, MOHLAKENG, RANDFONTEIN, 1759 KAGISO JHB BARA TRANSPORT SERVICES
4) not available New OL6)	5) 1 x 15 (Seating) Gazette Number: GPGWR261(NEW APPLICATIONS) (09 Dec 2016)

- 7.1.) Proposed List of Routes
- 7.1.1.) Minibus taxi-type service
- 7.1.1.1. SWANNEVILLE (LUSAKA) EXT 2&3 MAIN TAXI RANK (Origin), KRUGERSDORP (PRETORIUS STREET) TAXI RANK (Destination) - GPWRDMKJBTS0614(1001HF1000CE00053960)FROM RIETVLEI EXT 1 VIA EXT 2 & 3, TURN RIGHT INTO MAIN REEF ROAD, LEFT INTO K13 TO KRUGERSDORP, PRETORIUS STREET TAXI RANK. SAME IN RETURN

CANCELLED REFER TO ROUTE WRDM0152

7.1.1.2. SWANEVILLE (LUSAKA) TEMPORARY ALLOCATED TAXI RANK AT THE BEGINNING OF SAN PIPER STREET (Origin), ROODEPOORT AT LAPIES TEMPORARY TAXI RANK IN VAN WYK STREET (Destination) -GPWRDMKJBTS0613(1001HF1001HI10053959)FROM SWANNEVILLE TEMPORARY ALLOCATED TAXI RANK AT THE BEGINNING OF SAN PIPER STREET, PROCEED AND TURN RIGHT INTO GEBA STREET, PASS EXT 12 TURN RIGHT INTO MAIN REEF RD R41, PASS WITPOORTJIE INTO ROODEPOORT, TURN LEFT INTO DURBAN DEEP CROSSING INTO GUSTAV RD, TURN LEFT INTO GOUD, JOIN HADEL STREET, TURN RIGHT INTO PRESIDENT SQUARE STREET, JOIN VAN WYK, ENTER TEMPORARY RANK AT CONER VAN WYK AND GOVERNMENT STREETS,

RETURN,

FROM ROODEPOORT AT LAPIES TEMPORARY TAXI RAXI RANK IN VAN WYK STREET TURN RIGHT INTO GOV STREET, TURN RIGHT INTO MARE STREET, TURN LEFT INTO GUSTAV, TURN RIGHT INTO MAIN REEF RD R41, PROCEED ALONG R41, TURN LEFT INTO GEBA STREET, TURN LEFT INTO SAN PIPER AND ENTER SWANNEVILLE TEMPORARY ALLOCATED TAXI RANK AT THE BEGINNING OF SAN PIPER STREET

PICK UPS AND DROP OFFS ON BOTH FORWARD AND RETURN TRIPS ALONG THE ROUTE

 7.1.1.3. SWANNEVILLE (LUSAKA) EXT 2&3 MAIN TAXI RANK (Origin), LERATONG HOSPITAL MAIN TAXI RANK (Destination)

 GPWRDMKJBTS0612(1001HF1001FB00053958)FROM SWANNEVILLE (LUSAKA) MAIN TAXI RANK EXT 2 & 3 , TURN RIGHT INTO 3RD, TURN LEFT INTO 1ST AVE, TURN RIGHT INTO R41 MAIN REEF RD, PASS EXT12, PROCEED TO LERATONG HOSPITAL, TURN LEFT INTO ADCOCK, TURN LEFT INTO LERATONG HOSPITAL MAIN TAXI RANK

RETURN ROUTE,

FROM THE LERATON HOSPITAL MAIN TAXI RANK, TURN RIGHT INTO ADCOCK, TURN RIGHT INTO MAIN REEF R41, PROCEED ALONG R41, TURN LEFT INTO 1ST, TURN RIGHT INTO 3RD AVE AND ENTER ENTER SWANNEVILLE (LUSAKA) MAIN TAXI RANK EXT 2 & 3

FORWARD AND RETURN TRIPS DROP OFFS AND PICK UPS ALONG THE ROUTE

7.1.1.4. SWANEVILLE (LUSAKA) TEMPORARY ALLOCATED TAXI RANK AT THE BEGINNING OF SAN PIPER STREET (Origin), LERATONG HOSPITAL MAIN TAXI RANK (Destination) -GPWRDMKJBTS0611(1001HF1001FB00053957)FROM SWANEVILLE (LUSAKA) TEMPORARY ALLOCATED TAXI RANKB AT THE BEGINNING OF SAN PIPER STREET, ENTER SAN PIPER, PASS EXT 12, TURN RIGHT GEBA STREET, TURN RIGHT INTO MAIN REEF RD R41, TURN LEFT INTO ADCOCK, TURN LEFT INTO THE LERATONG HOSPITAL MAIN TAXI RANK

FROM, TURN RIGHT INTO ADCOCK, TURN RIGHT INTO MAIN REEF RD R41, TURN LEFT INTO GEBA TREET, TURN LEFT INTO SAN PIPER AND ENTER THE SWANNEVILLVE (LUSAKA) TEMPORARY ALLOCATED MAIN TAXI RANK AT THE BEGINING LEFT ONTO SWANEVILLE ROAD VIA EXTENSION 12, TURN RIGHT INTO MAIN REEF ROAD R41, TURN LEFT INTO

LEFT ONTO SWANEVILLE ROAD VIA EXTENSION 12, TURN RIGHT INTO MAIN REEF ROAD R41, TURN LEFT INTO IMPALA ROAD RANK ON THE LEFT SIDE SAME IN RETURN.

PICK UP ON FORWARD TRIP AND RETURN TRIP ALONG THE ROUTE

7.1.1.5. SWANNEVILLE (LUSAKA) EXT 2&3 MAIN TAXI RANK (Origin), KRUGERSDORP PRETORIA STREET MAIN TAXI

RANK (Destination) - GPWRDMKJBTS0610(1001HF1001GA00053956)FROM SWANNEVILLE (LUSAKA) MAIN TAXI RANK EXT 2 & 3, TURN RIGHT INTO FIRST AVENUE, PROCEED TO THE T-JUNCTION AND TURN RIGHT INTO R41, TURN LEFT INTO M13, PROCEED TO R28 AND TURN LEFT, TURN RIGHT INTO MONUMENT STREET, TURN RIGHT INTO KRUGER STREET, TURN LEFT INTO COMMISSIONER STREET, TURN RIGHT INTO FOUNTAIN STREET AND ENTER THE KRUGERSDORP PRETORIA STREET MAIN TAXI RANK.

RETURN TRIP

FROM KRUGERSDORP PRETORIA STREET MAIN TAXI RANK, TURN LEFT INTO PRETOIA STREET, TURN RIGHT INTO PARDEKRAAL AVENUE, PROCEED TO M13, TURN RIGHT INTO MAIN REEF RD R41, TURN LEFT INTO FIRST AVE, TURN RIGHT INTO THIRD AVE LEADING TO THE SWANNEVILLE (LUSAKA) MAIN TAXI RANK EXT 2 AND 3

FORWAD PICK UP ALONG THE ROUTE TO KRUGERSDORP, ON RETURN TRIP START PICK UP FROM M13.

7.1.1.6. SWANNEVILLE (LUSAKA) EXT 2&3 MAIN TAXI RANK (Origin), RANDFONTEIN STATION MAIN TAXI RANK (Destination) - GPWRDMKJBTS0609(1001HF1001G110053955)FORM SWANNEVILLE (LUSAKA) EXT2 & 3 MAIN TAXI RANK, TURN RIGHT INTO THIRD AVE, TURN LEFT INTO FIRST AVE, TURN LEFT INTO MAIN FEEF RD R41, PROCEED AND TURN LEFT INTO MALGHUM RD, PASS RANDFONTEIN POLICE STATION INTO SUTHERLAND AVE, TURN RIGHT INTO STATION RD INTO MAIN RANK

RETURN ROUTE: FROM THE STATION MAIN RANK TURN LEFT INTPO STATION MAIN RD, ENTER RAILWAY STREET, TURN RIGHT INTO 9TH STREET TURN LEFT INTO MAIN REEF RD R28, TURN RIGHT INTO MAIN REEF RD R41, TURN RIGHT INTO FIRST AVE, TURN RIGHT INTO THIRD AVE AND ENTER THE MAIN RANK

FROM MALGHUM RD DROP OFF ONLY ALONG THE RD ON THE FOWARD TRI, BACK TRIPS PICK-UPS ONLY AS FROM R41

7.1.1.7. SWANEVILLE (LUSAKA) TEMPORARY ALLOCATED TAXI RANK AT THE BEGINNING OF SAN PIPER STREET (Origin), RANDFONTEIN MAIN TAXI RANK (Destination) - GPWRDMKJBTS0608(1001HF1001G510053954)FROM SWANEVILLE MAIN TAXI RANK ROAD PASS EXT 12, ENTER GEBA STREET INTO KAGISO AVENUE, TURN LEFT INTO MAIN REEF ROAD, R41, PROCEED AND TURN RIGHT INTO M13, ALTERNATIVELY STRAIGHT THROUGHT R41 UNTIL YOU ENTER OLD MAIN REEF ROAD, ENTER AZAADVILLE, TURN LEFT INTO TAJ MAHAL, TURN RIGHT INTO AZAADVILE AVE, TURN RIGHT INTO OLD MAIN REEF ROAD, PASS PONGWENI, TURN LEFT INTO MAIN REEF R28, TURN INTO CEMETRY RD, LEFT INTO RAILWAY STREET, TURN RIGHT INTO SUTHERLAND, TURN RIGHT INTO THE STATION MAIN TAXI RANK. RETURN BACK THE SAME ROUTE.

DROP OFF IN AZAADVILLE ON FORWARD TRIP AND PICK UP ON RETURN TRIP.

7.1.1.8. LERATONG HOSPITAL MAIN TAXI RANK (Origin), LENASIA STATION MAIN TAXI RANK (Destination) -GPWRDMKJBTS0607(1001FB1001HJ10053953)DEPART FROM LERATONG MAIN TAXI RANK, TURN RIGHT INTO ADCOCK ROAD, ENTER INTO IMPALA ROAD,PROCEED INTO R558, PASS GREEN VILLAGE AND PROTEA GLEN T-JUCTION, TURN LEFT INTO R559, CROSS POTCH ROAD. TURN LEFT INTO R558 TO LENZ/SYFERFONTEIN. PROCEED ON R558 LENS ROAD, CROSS OVER RAIL LINE AND TURN RIGHT INTO LENASIA DRIVE - INTO THE LENASIA STATION MAIN RANK ON THE LEFT. VARIOUS PICK-UPS AND DROP-OFFS ALONG THE ROAD TO AND FROM

7.1.1.9. SWANEVILLE (LUSAKA) TEMPORARY ALLOCATED TAXI RANK AT THE BEGINNING OF SAN PIPER STREET (Origin), BARAGWANATH MAIN TAXI RANK (JOHANNESBURG) (Destination) -GPWRDMKJBTS0606(1001HF1001GE10053952)DEPART FROM SWANNEVILLE (LUSAKA) TEMPORARY ALLOCATED TAXI RANK AT THE BEGINNING OF SAN PIPER STREET, PROCEED AND TURN RIGHT INTO MAIN REEF ROAD, PRCEED AND TURN LEFT INTO IMPALA ROAD RIGHT THROUGH UP TO PROTEA GLEN, TURN LEFT INTO BOULEVARD ROAD, PROCEED TO MDLALOSE ROAD, TURN RIGHT INTO INDABA DRIVE, TURN LEFT INTO M68, PROCEED RIGHT THROUGH UP TO BARAGWANATH HOSPTAL MAIN TAXI RANK. RETURN USING SAME ROUTE DURING THE TRIPS TO BARAGWANATH HOSPITAL MAIN TAXI RANK THERE IS ONLY OFFLOADING AND PICK-UPS ON RETURN TRIPS ONLY.

7.1.1.1 LERATONG HOSPITAL MAIN TAXI RANK (Origin), BARAGWANATH MAIN TAXI RANK (JOHANNESBURG) (Destination) - GPWRDMKJBTS0605(1001FB1001GE10053951)DEPART FROM LERATONG HOSPITAL MAIN TAXI RANK, TURN RIGHT INTO ADCOCK ROAD, PROCEED INTO IMPALA ROAD RIGHT THROUGH UP TO PROTEA GLEN, TURN LEFT BOULEVARD ROAD, PROCEED TO MDLALOSE ROAD, TURN RIGHT INTO NDABA STREET, TURN LEFT INTO M68, PROCEED RIGHT THROUGH UP TO BARAGWANATH HOSPTAL MAIN TAXI RANK.

RETURN USING SAME ROUTE

DURING THE TRIPS TO BARAGWANATH HOSPITAL MAIN TAXI RANK THERE IS ONLY OFFLOADING AND PICK-UPS ON RETURN TRIPS ONLY.

7.1.1.1 SWANEVILLE (LUSAKA) TEMPORARY ALLOCATED TAXI RANK AT THE BEGINNING OF SAN PIPER STREET (Origin), JOHANNESBURG PARK CITY MAIN TAXI RANK (Destination) -GPWRDMKJBTS0604(1001HF1001KS10053950)DEPART FROM SWANEVILLE(LUSAKA) TEMPORARY ALLOCATED TAXI RANK AT THE BEGINNING OF SAN PIPER STREET,PROCEED AND TURN RIGHT INTO GEBA STREET, PROCEED AND TURN RIGHT INTO MAIN REEF ROAD RIGHT THROUGH TO JHB, PROCEED INTO MARKET STREET AND TURN LEFT INTO SAUER STREET, TURN RIGHT INTO BREE STREET AND TURN LEFT INTO RISSIK, TURN RIGHT INTO DE VILLIERS AND LEFT INTO WANDERES, TURN LEFT INTO THE PARK CITY MAIN TAXI RANK

RETURN TRIP :

FROM JHB PARK CITY MAIN TAXI RANK, TURN RIGHT INTO WANDERERS STREET, TURN RIGHT INTO DE VILIERS, TURN RIGHT INTO RISSIK STREET, PROCEED AND TURN LEFT INTO WOLMARANS STREET, PROCEED AND TURN RIGHT INTO M1 SOUTH, PROCEED AND TURN RIGHT INTO M2 WEST, PROCEED AND TURN LEFT INTO MAIN REEF ROAD STRAIGHT RIGHT THROUGH UNTILL YOU TURN LEFT INTO GEBA STREET, TURN LEFT INTO SAN PIPER STREET,PROCEED TO SWANEVILLE (LUSAKA) TEMPORARY ALLOCATED TAXI RANK AT THE BEGINNING OF SAN PIPER STREET.

DURING THE TRIPS, BOTH TO AND FROM THERE ARE DROP OFFS AND PICK-UPS, UP-TO HIGHGATE AND AFTER HIGHGATE ON RETURN TRIPS.

7.1.1.1 SWANNEVILLE (LUSAKA) EXT 2&3 MAIN TAXI RANK (Origin), JOHANNESBURG PARK CITY MAIN TAXI RANK (Destination) - GPWRDMKJBTS0603(1001HF1001KS10053949)DEPART FROM SWANNEVILLE (LUSAKA) EXT 2 AND 3, TURN RIGHT INTO THIRD AVENUE, PROCEED AND TURN LEFT INTO FIRST AVENUE, PROCEED AND TURN RIGHT INTO MAIN REEF ROAD RIGHT THROUGH TO JHB, PROCEED INTO MARKET STREET AND TURN LEFT INTO SOUR STREET, TURN RIGHT INTO BREE STREET AND TURN LEFT INTO RISSIK AND LEFT INTO WANDERES, TURN LEFT INTO THE PARK CITY MAIN TAXI RANK

RETURN TRIP :

FROM JHB PARK CITY MAIN TAXI RANK, TURN RIGHT INTO WANDERERS STREET, TURN RIGHT INTO DE VILIERS, TURN RIGHT INTO RISSIK STREET, PROCEED AND TURN LEFT INTO WOLMARANS STREET, PROCEED AND TURN RIGHT INTO M1 SOUTH, PROCEED AND TURN RIGHT INTO M2 WEST, PROCEED AND TURN LEFT INTO MAIN REEF ROAD STRAIGHT RIGHT THROUGH UNTILL YOU TURN LEFT INTO FIRST AVENUE, TURN RIGHT INTO THIRD AVENUE, TURN LEFT INTO THE SWANNEVILLE (LUSAKA) MAIN TAXI RANK EXT 2 AND 3

DURING THE TRIPS, BOTH TO AND FROM THERE ARE DROP OFFS AND PICK-UPS, UP-TO AND AFTER HIGH GATE SHOPPNG CENTER.

7.1.1.1 KRUGERSDORP STATION MAIN TAXI RANK (Origin), JOHANNESBURG PARK CENTRAL TAXI RANK/JACK MINCER (Destination) - GPWRDMKJBTS0602(1000CE1001KS10053948)DEPART FROM KRUGERSDORP STATION MAIN TAXI RANK,TURN RIGHT INTO MARKET STREET, PROCEED AND TURN RIGHT INTO LUIPARD STREET, PROCEED INTO MAIN ROAD, PROCEED AND PASS LUIPARDSVLEI STATION, PROCEED AND TURN RIGHT INTO ONDERKKERS ROAD, PROCEED RIGHT UP TO BRAAMFONTEIN, PROCEED INTO SMITH STREET, TURN RIGHT INTO HARRISON, TURN LEFT INTO DEVILLIERS, TURN LEFT INTO WONDERES AND LEFT INTO JHB PARK CITY MAIN TAXI RANK. BACK THE SAME ROUTE

DURING THE TRIPS, BOTH TO AND FROM THERE ARE DROP OFFS AND PICK-UPS, UP-TO AND AFTER HENDRIEK POTGIETER.

7.1.1.1 LERATONG HOSPITAL MAIN TAXI RANK (Origin), JOHANNESBURG PARK CITY MAIN TAXI RANK (Destination) -GPWRDMKJBTS0601(1001H91001KS10053947)DEPART FROM LERATONG HOSPITAL MAIN TAXI RANK, TURN RIGHT INTO ADCOCK STREET, PROCEED TO THE INTERCECTION AND TURN LEFT INTO MAIN REEF ROAD, PROCEED PASS ROODEPOORT, PASS ROBERTSVILLE, PASS STORMHILL, PASS HIGH GATE SHOPPING CENTER, PROCEED WITH R41 PASS CRISIS, PAS FORDSBURG, PROCEDD PASS JHB CENTRAL POLICE STATION INTO MARKET STREET, TURN LEFT INTO SOUR STREET, PROCEED AND TURN RIGHT INTO BREE STREE, PROCEED AND TURN LEFT INTO RISSIK STREET, TURN RIGHT INTO DE VILLIERS STREET, TURN LEFT INTO WANDERES STREET, PROCEED INTO JHB PARK CITY MAIN TAXI RANK.

RETURN TRIP: TURN RIGHT INTO WONDERES STREET, TURN RIGHT INTO DE VILLIERS, TURN RIGHT INTO RISSKIK, PROCEED AND TURN LEFT INTO WOLMARANS STREET, PROCEED AND TURN RIGHT INTO MI SOUTH, TURN RIGHT INTO M2 WEST ROODEPORT, PROCEED INTO MAIN REEF ROAD AND TURN RIGHT INTO ADCOCK STREET AND TURN LEFT INTO LERATONG HOSPITAL MAIN TAXI RANK DURING THE TRIPS, BOTH TO AND FROM THERE ARE DROP OFFS AND LOADS.

7.1.1.1 TSEPISONG LOCATION EXT 1 MAIN TAXI RANK (Origin), LENASIA MAIN TAXI RANK (Destination) -GPWRDMKJBTS0617(1001HI1001HJ00053964)FROM TSEPISONG LOCATION EXT 1 MAIN TAXI RANK, PROCEED TO EXT 2 MAIN RANK PICK UP POINT, ENTER INTO IMPALA ROAD,PROCEED INTO R558, PASS GREEN VILLAGE AND PROTEA GLEN T-JUCTION, TURN LEFT INTO R559, CROSS POTCH ROAD. TURN LEFT INTO R558 TO LENZ/SYFERFONTEIN. PROCEED ON R558 LENS ROAD, CROSS OVER RAIL LINE AND TURN RIGHT INTO LENASIA DRIVE - INTO THE LENASIA STATION MAIN RANK ON THE LEFT. RETURN BACK THE SAME ROUTE

VARIOUS PICK-UPS AND DROP-OFFS ALONG THE ROAD TO AND FROM

7.1.1.1 TSEPISONG LOCATION EXT 1 MAIN TAXI RANK (Origin), JOHANNESBURG (FRAZER STREET) TEMPORARY ALLOCATED STREET (Destination) - GPWRDMKJBTS0616(1001HI1001RY00053963)FROM TSIPISONG LOCATION EXT 1 MAIN TAXI RANK, PROCEED TO EXT 2 MAIN RANK PICK UP POINT, PROCEED AND TURN LEFT INTO TO IMPALA RD, TURN RIGHT INTO MAIN REEF RD, PROCEED PASS ROODEPOORT, PASS ROBERTSVILLE, PASS STORMHILL, PASS HIGH GATE SHOPPING CENTER, PROCEED WITH R41 PASS CRISIS, PAS FORDSBURG, PROCEDD PASS JHB CENTRAL POLICE STATION INTO MARKET STREET, TURN LEFT INTO SOUR STREET, PROCEED AND TURN RIGHT INTO BREE STREET, TURN RIGHT INTO FRAZER STREET, ENTER TEMPORARY ALLOCATED TAXI RANK.

RETURN TRIP, TURN RIGHT INTO JEPPE, TURN RIGHT INTO SAUER STREET, STRAIGHT ALONG QUEEN ELIZABERTH BRIDGE, PROCEED AND TURN LEFT INTO WOLMARANS STREET, PROCEED AND TURN RIGHT INTO MI SOUTH, TURN RIGHT INTO M2 WEST ROODEPORT, PROCEED INTO MAIN REEF ROAD. TURN LEFT INTO IMPALA AND RIGHT INTO TSEPISONG LOCATION EXT 2 PICK UP POINT AND PROCEED TO EXT 1 MAIN TAXI RANK.

ON BACKWARD TRIP PICK UP FROM HIGHGATE, FORWARD TRIP ONLY OFFLOAD FROM HIGHGATE TO JHB

7.1.1.1 TSEPISONG LOCATION EXT 1 MAIN TAXI RANK (Origin), BARAGWANATH MAIN TAXI RANK (JOHANNESBURG) (Destination) - GPWRDMKJBTS0615(1001HI1001GE00053962)FROM TSEPISONG LOCATION EXT 1 MAIN TAXI RANK, PROCEED TO EXT 2 MAIN RANK PICK UP POINT, PROCEED INTO IMPALA ROAD RIGHT THROUGH UP TO PROTEA GLEN, TURN LEFT INTO BOULEVARD ROAD, PROCEED TO MDLALOSE ROAD, TURN RIGHT INTO NDABA STREET, TURN LEFT INTO M68, PROCEED RIGHT THROUGH UP TO BARAGWANATH HOSPTAL MAIN TAXI RANK. RETURN USING SAME ROUTE DURING THE TRIPS TO BARAGWANATH HOSPITAL MAIN TAXI RANK THERE IS ONLY OFFLOADING AND PICK-UPS ON RETURN TRIPS ONLY.

1) AOGPGP012091 5	4 2) SP SITHEBE 7311015591088	,	CK I, KAGISO, WESTRAND, 1754 JGERSDORP TAXI ASSOCIATION
not available	New OL	5) 1 x 15 (Seating)	
6)		Gazette Number:	GPGWR261(NEW APPLICATIONS) (09 Dec 2016)

7.1.) Proposed List of Routes

7.1.1.) Minibus taxi-type service

- 7.1.1.1. Kagiso Ext 12 Main Taxi Rank (Origin), Leratong Hospital Main Taxi Rank (Destination) -GPWRDMGKTA0418(1001FC1000CO00050130)FROM KAGISO EXT 12 MAIN TAXI RANK, LOAD, TURN RIGHT INTO GEBA STREET, PROCEED AND TURN RIGHT INTO MAIN REEF ROAD, PROCEED AND TURN LEFT INTO ADCOCK STREET, TURN LEFT INTO THE LERATONG HOSPITAL MAIN TAXI RANK, DROP OFF AND LOAD.RETURN BACK USING SAME ROUTE
- 7.1.1.2. Leratong Hospital Main Taxi Rank (Origin), WITPOORTJIE SHOPPING CENTER MAIN TAXI RANK (Destination) -GPWRDMGKTA0420(1000CO1001FI00050138)FROM LERATONG HOSPITAL MAIN TAXI RANK, LOAD, TURN LEFT INTO ADCOCK STREET, TURN RIGHT INTO SHANNON STREET, TURN LEFT INTO BELL STREET, TURN RIGHT INTO DUBLIN STREET AND TURN RIGHT INTO OLIVER STREET, PROCEED UNTIL PICK N' PAY SHOPPING CENTRE, DROP OFF AND LOAD. RETURN BACK USING SAME ROUTE
- 7.1.1.3. Leratong Hospital Main Taxi Rank (Origin), CHAMDOR DROP OFF AND PICK UP POINT AT FRANSEN STREET (Destination) - GPWRDMGKTA0412(1000CO1001FD00050139)FROM LERATONG HOSPITAL MAIN TAXI RANK, LOAD, TURN LEFT INTO ADCOCK STREET, TURN LEFT INTO MCLEAN STREET, PROCEED AND TURN LEFT INTO FRANSEN STREET, TURN LEFT INTO JACOB STREET AND TURN RIGHT INTO ADCOCK AVENUE,

PROCEED AND TURN RIGHT INTO LERATONG HOSPITAL MAIN TAXI RANK.DROP OFF AND PICK UP ALONG THE ROUTE

- 7.1.1.4. KAGISO MAIN TAXI RANK (SONOP GARAGE) (Origin), LERATONG HOSPITAL MAIN TAXI RANK (Destination) -GPWRDMGKTA0410(1001F91001FB00050140)FROM KAGISO SONOP MAIN TAXI RANK, LOAD, TURN RIGHT INTO SEBENZISA STREET, TURN LEFT INTO MOOROSI, TURN LEFT INTO THEMBA STREET, AND TURN LEFT INTO KAGISO AVENUE, AND TURN RIGHT INTO SEBENZISA STREET, AND TURN LEFT INTO GEBA STREET, AND TURN RIGHT INTO JACOB STREET, AND TURN RIGHT INTO ADCOCK STREET, AND ENTER THE LERATONG HOSPITAL MAIN TAXI RANK, DROP OFF AND LOAD AND RETURN USING SAME ROUTE.
- 7.1.1.5. KAGISO MAIN TAXI RANK (SONOP GARAGE) (Origin), PRETORIA STATION MAIN TAXI RANK (BOSMAN STREET) (Destination) - GPWRDMGKTA0407(1001F91001FJ10050141)FROM KAGISO SONOP MAIN TAXI RANK, LOAD, TURN RIGHT INTO KAGISO AVENUE, TURN LEFT INTO STATION ROAD, TURN LEFT INTO WINDSOR STREET, TURN RIGHT INTO PARDEKRAAL ROAD, TURN LEFT INTO LUIPAARD STREET, TURN RIGHT INTO MARKET, PROCEED INTO R28, PROCEED AND JOIN N14, PROCEED UNTIL YOU ENTER BEN SCHOEMAN ROAD, PROCEED AND ENTER PRETORIA AT C-MAXIMUM PRISON ON POTGIETER STREET, TURN RIGHT INTO JACOB MAREE STREET, PROCEED AND ENTER BOSMAN STREET MAIN TAXI RANK, DROP OFF AND LOAD,

ALTENATIVELY,

FROM POTGIETER STREET, TURN LEFT INTO PROES STREET, TURN LEFT INTO JERUSALEM STREET AND PROCEED TO MARABASTAD TAXI RANK, OFFLOAD ONLY AND RETURN BACK TO BOSMAN STATION MAIN TAXI RANK.RETURN BACK THE SAME ROUTE TO KAGISO SONOP MAIN TAXI RANK

7.1.1.6. KAGISO MAIN TAXI RANK (SONOP GARAGE) (Origin), KRUGERSDORP MAIN TAXI RANK (Pretoria Street) (Destination) - GPWRDMGKTA0409(1001F91000CD00050142)FROM KAGISO SONOP MAIN TAXI RANK, LOAD, TURN RIGHT INTO KAGISO AVENUE, PROCEED TO KAGISO 1, TURN RIGHT INTO DASTILE STREET, PROCEED AND TURN LEFT INTO AINSLIE AVENUE, PROCEED AND TURN LEFT INTO MACLEAN STREET, PROCEED AND TURN RIGHT INTO TUDOR ROAD, PROCEED AND TURN LEFT INTO STATION ROAD, PROCEED AND TURN LEFT INTO WINSOR ROAD, PROCEED AND TURN RIGHT INTO R28 PAARDEKRAAL ROAD, TURN LEFT INTO COMMISSIONER STREET, TURN RIGHT INTO FOUNTAIN STREET, PROCEED AND TURN RIGHT INTO PRETORIA STREET, PROCEED AND ENTER THE KRUGERSDORP PRETORIA STREET MAIN TAXI RANK, DROP OF AND LOAD.

ALTERNATIVE ROUTE:

FROM CNR SEBENZISA AND KAGISO DRIVE MINI RANK, TURN LEFT INTO SEBENZISA DRIVE, PROCEED AND PASS KAGISO AVENUE, PROCEED AND TURN LEFT INTO MOOROSI STREET, PROCEED AND TURN LEFT INTO THEMBA DRIVE, PROCEED AND TURN LEFT INTO KAGISO AVENUE, PROCEED AND TURN LEFT INTO OTLEGA DRIVE, PROCEED AND TURN RIGHT INTO K13, PROCEED INTO PAARDEKRAAL DRIVE R28, PROCEED AND TURN LEFT INTO LUIPAARD STREET, PROCEED AND TURN RIGHT INTO MARKET STREET, PROCEED AND TURN LEFT INTO COMMISSIONER STREET, PROCEED AND TURN RIGHT INTO FOUNTAIN STREET, PROCEED AND TURN RIGHT INTO FOUNTAIN STREET, PROCEED AND TURN RIGHT INTO PRETORIA STREET, PROCEED AND ENTER THE KRUGERSDORP PRETORIA STREET MAIN TAXI RANK.

RETURN USING SAME ROUTES

- 7.1.1.7. KAGISO MAIN TAXI RANK (SONOP GARAGE) (Origin), LUIPAARDSVLEI STATION MAIN TAXI RANK (Destination) -GPWRDMGKTA0408(1001F91000CV00050143)FROM KAGISO SONOP MAIN TAXI RANK, LOAD, TURN RIGHT INTO KAGISO AVENUE, PROCEED TO KAGISO 1, TURN RIGHT INTO DASTILE STREET, PROCEED AND TURN RIGHT INTO INTO AINSLIE AVENUE, PROCEED AND TURN LEFT INTO MACLEAN STREET, PROCEED AND TURN RIGHT INTO TUDOR ROAD, PROCEED AND TURN LEFT INTO STATION ROAD, PROCEED AND TURN RIGHT INTO WINSOR ROAD, PROCEED AND TURN LEFT MAIN REEF ROAD, PROCEED AND TURN RIGHT INTO BARRAT ROAD, PROCEED AND TURN RIGHT INTO THE LUIPAARDSVLEI STATION MAIN TAXI RANK, DROP OFF AND LOAD. RETURN THE SAME ROUTE DROP OFF AND PICK UP ALONG THE ROUTE.
- 7.1.1.8. KAGISO MAIN TAXI RANK (SONOP GARAGE) (Origin), Monument Shopping Center Taxi Rank (Krugersdorp) (Destination) - GPWRDMGKTA0405(1001F91000CW00050144)FROM KAGISO SONOP MAIN TAXI RANK, LOAD, TURN RIGHT INTO KAGISO AVENUE, PROCEED TO KAGISO 1, TURN RIGHT INTO DASTILE STREET, PROCEED AND TURN LEFT INTO AINSLIE AVE, PROCEED AND TURN LEFT INTO MACLEAN STREET, PROCEED AND TURN RIGHT INTO TUDOR ROAD, PROCEED AND TURN LEFT INTO STATION ROAD, PROCEED AND TURN RIGHT INTO WINSOR ROAD, PROCEED AND TURN LEFT MAIN REEF ROAD, PROCEED AND TURN RIGHT INTO BARRAT ROAD, TURN LEFT RESNICK STREET, PROCEED AND TURN LEFT INTO VOORTREKKER ROAD, PROCEED AND TURN RIGHT INTO ATHOS CENTER TEMPORARY ALLOCATED TAXI RANK DROP OFF AND LOAD AND RETURN BACK USING SAME ROUTE.
- 7.1.1.9. KAGISO MAIN TAXI RANK (SONOP GARAGE) (Origin), Westgate Main Taxi Rank (Roodepoort) (Destination) -GPWRDMGKTA0406(1001F91001F810050145)FROM KAGISO SONOP MAIN TAXI RANK, LOAD, TURN RIGHT INTO KAGISO AVENUE, PROCEED INTO TUDOR ROAD, PROCEED AND TURN LEFT INTO STATION STREET, TURN LEFT INTO WINDSOR ROAD, AND TURN LEFT INTO LUIPAARD ROAD, PROCEED AND TURN RIGHT INTO

BARRAT ROAD, TURN RIGHT INTO ONTDEKKERS ROAD, PROCEED AND TURN RIGHT INTO BOONEY-DOONE STREET, TURN RIGHT INTO WEST GATE SHOPPING CENTRE MAIN TAXI RANK. DROP OFF AND LOAD.RETURN BACK USING SAME ROUTE DROP OFF AND LOAD AT WILRO GATE AND PRINCESS CROSSING ON FORWARD AND RETURN TRIPS.

- 7.1.1.1 KAGISO MAIN TAXI RANK (SONOP GARAGE) (Origin), Kagiso Ext 12 Main Taxi Rank (Destination) -GPWRDMGKTA0411(1001F91001FC00050146)FROM KAGISO SONOP MAIN RANK, LOAD TURN RIGHT INTO SEBENZISA STREET, TURN RIGHT TO GEBA STREET, PROCEED PASS MAIN REEF ROAD UNTIL KAGISO EXT 12 MAIN TAXI RANK, DROP OFF AND PICK UP, TURN LEFT INTO SANPIPER STREET, PROCEED TO SWANNEVILLE AND DROP OFF ALONG THE ROUTE. RETURN TO KAGISO SONOP ON THE SAME ROUTE
- 7.1.1.1 Kagiso Main Taxi Rank (Kagiso) (Origin), Witpoortjie Shopping Center Temporary allocated Taxi Rank (Destination) -GPWRDMGKTA0402(1000CB1001F500050147)FROM KAGISO MAIN TAXI RANK, LOAD, TURN RIGHT INTO SEBENZISA DRIVE, TURN LEFT INTO GEBA STREET, TURN RIGHT INTO ADCOCK STREET, TURN RIGHT INTO SHANON STREET, TURN LEFT INTO BELL STREET, PROCEED AND TURN RIGHT INTO DUBLIN STREET, PROCEED AND TURN RIGHT INTO OLIVER STREET, TURN RIGHT INTO WITPOORTJIE SHOPPING CENTER TEMPORARY ALLOCATED TAXI RANK. DROP OFF AND LOAD AND RETURN BACK USING SAME ROUTE.
- 7.1.1.1 Kagiso Main Taxi Rank (Kagiso) (Origin), Vlakfontein Temporary Allocated Taxi Rank (Destination) -GPWRDMGKTA0401(1000CB1001F310050148)FROM KAGISO MAIN TAXI RANK, LOAD, TURN RIGHT INTO SEBENZISA DRIVE, TURN LEFT INTO GEBA STREET, PROCEED AND TURN RIGHT INTO JACOB STREET, TURN RIGHT INTO ADCOCK STREET, PROCEED INTO IMPALA ROAD, PROCEED TO VLAKFONTEIN TEMPORARY ALLOCATED TAXI RANK, DROP OFF AND LOAD AND RETURN USING SAME ROUTE
- 7.1.1.1 KAGISO EXT 8 TEMPORARY ALLOCATED TAXI RANK (OTLEGA STREET) (Origin), Leratong Hospital Main Taxi Rank (Destination) - GPWRDMGKTA0422(1001FG1000CO00050149)FROM KAGISO EXT 8 TEMPORARY ALLOCATED TAXI RANK, LOAD, PROCEED INTO OTLEGA STREET, TURN LEFT INTO GEBA STREET, TURN RIGHT INTO JACOB STREET, TURN RIGHT INTO ADCOCK STREET, TURN RIGHT INTO LERATONG HOSPITAL MAIN TAXI RANK, DROP OFF AND LOAD.RETURN USING THE SAME ROUTE
- 7.1.1.1 Kagiso Ext 12 Main Taxi Rank (Origin), CHAMDOR PILLANS STREET DROP OFF AND PICK UP POINT (Destination) -GPWRDMGKTA0419(1001FC1001FE00050131)FROM KAGISO EXT 12 MAIN TAXI RANK, LOAD, TURN RIGHT INTO GEBA STREET, TURN LEFT INTO JACOB STREET, PROCEED AND TURN RIGHT INTO FRANSEN STREET, TURN LEFT INTO MCLEAN STREET AND TURN LEFT INTO PILLANS STREET, DROP OFF AND LOAD, PROCEED AND TURN LEFT INTO JACOB STREET, TURN RIGHT INTO GEBA AND PROCEED TO KAGISO EXT 12 MAIN TAXI RANK.
- 7.1.1.1 KAGISO EXT 12, 13, 14 MAIN TAXI RANK AT GEBA STREET (Origin), Monument Shopping Center Taxi Rank (Krugersdorp) (Destination) - GPWRDMGKTA0417(1001FF1000CW00050132)FROM KAGISO EXT 12, 13, 14 MAIN TAXI RANK AT GEBA STREET, LOAD, TURN RIGHT INTO GEBA STREET, TURN LEFT INTO JACOB STREET, AND TURN RIGHT FRASEN STREET, TURN RIGHT INTO MCLEAN, TURN LEFT INTO ADCOCK STREET, PROCEED PASS MAIN STREET, TURN RIGHT INTO BARRAT STREET, TURN LEFT INTO VOORTREKKER ROAD, PROCEED AND TURN RIGHT INTO MONUMENT SHOPPING COMPLEX MAIN TAXI RANK, DROP OFF AND LOAD, RETURN USING THE SAME ROUTE BACK TO KAGISO EXT 12, 13 AND 14 TAXI RANK AT GEBA STREET.
- 7.1.1.1 KAGISO EXT 6 TEMPORARY ALLOCATED TAXI RANK (BOMENO STREET) (Origin), LERATONG HOSPITAL MAIN TAXI RANK (Destination) - GPWRDMGKTA0421(1001FH1001FB00050133)FROM KAGISO EXT 6 TEMPORARY ALLOCATED TAXI RANK, LOAD, PROCEED INTO BOMENO STREET, TURN LEFT INTO UTHWANONG STREET, PROCEED AND TURN RIGHT INTO GEBA STREET, TURN LEFT INTO MAIN REEF ROAD, TURN LEFT INTO ADCOCK STREET, PROCEED AND TURN LEFT INTO LERATONG HOSPITAL MAIN TAXI RANK, DROP OFF AND LOAD.RETURN USING SAME ROUTE.
- 7.1.1.1 Kagiso Ext 12 Main Taxi Rank (Origin), LUIPAARDSVLEI STATION MAIN TAXI RANK (Destination) -GPWRDMGKTA0416(1001FC1000CV00050134)FROM KAGISO EXT.12 MAIN TAXI RANK, LOAD, TURN RIGHT INTO GEBA STREET, PROCEED AND TURN LEFT INTO JACOB STREET, PROCEED AND TURN RIGHT INTO FRANSEN STREET, PROCEED AND TURN RIGHT INTO MACLEAN STREET, PROCEED AND TURN LEFT INTO ADCOCK STREET, PROCEED PASS MAIN REEF ROAD, TURN LEFT INTO BARRAT ROAD, TURN LEFT INTO THE LUIPAARDSVLEI STATION MAIN TAXI RANK, DROP OFF AND LOAD. RETURN USING THE SAME ROUTE BACK TO KAGISO MAIN TAXI RANK
- 7.1.1.1 Kagiso Main Taxi Rank (Kagiso) (Origin), Leratong Hospital Main Taxi Rank (Destination) -GPWRDMGKTA0423(1000CB1000CO00050135)FROM KAGISO MAIN TAXI RANK, LOAD, TURN LEFT INTO KAGISO AVENUE, PROCEED TO KAGISO MALL, DROP OFF, TURN LEFT INTO MAIN REEF AND TURN LEFT NTO ADCOCK STREET, PROCEED AND TURN LEFT INTO LERATONG HOSPITAL MAIN TAXI RANK, DROP OFF AND LOAD. RETURN USING SAME ROUTE.
- 7.1.1.1 KAGISO MAIN TAXI RANK (SONOP GARAGE) (Origin), Johannesburg Temporary allocated Taxi Rank (C/o Plein and

King George Street) (Destination) - GPWRDMGKTA0404(1001F91001F710050136)FROM KAGISO MAIN TAXI RANK, LOAD, TURN RIGHT INTO KAGISO AVENUE, PROCEED AND JOIN TUDOR ROAD. TURN LEFT INTO STATION STREET AND TURN RIGHT INTO WINDSOR ROAD, PROCEED AND TURN LEFT INTO LUIPAARD STREET, TURN RIGHT INTO BARRAT ROAD, PROCEED INTO ONTDEKKERS ROAD, PROCEED INTO SMITH STREET, TURN RIGHT INTO KING GEORGE STREET, TURN RIGHT INTO NOORD STREET, DROP OFF AND LOAD.

7.1.1.2 Kagiso Main Taxi Rank (Kagiso) (Origin), Chamdor Industrial area (* Round route back to origin) (Destination) -GPWRDMGKTA0403(1000CB1001F600050137)FROM KAGISO MAIN TAXI RANK, LOAD, TURN RIGHT INTO KAGISO AVENUE, TURN RIGHT INTO JACOB STREET, PROCEED AND TURN LEFT INTO FRANSEN STREET, PROCEED AND TURN RIGHT INTO MACLEAN STREET, TURN RIGHT INTO ADCOCK STREET IN CHAMDOR, DROP OFF AND LOAD, TURN BACK AND RETURN BACK USING SAME ROUTE TO KAGISO MAIN TAXI RANK.

1) AOGPGP01209 ⁻ 8	14 2) PT Mame 4512075264085	3) 58 BLOCK 1, SWANNEVILLE, KRUGERSDORP, 1739 KAGISO JHB BARA TRANSPORT SERVICES
not available	New OL	5) 1 x 13 (Seating)
6)		Gazette Number: GPGWR261(NEW APPLICATIONS) (09 Dec 2016)

- 7.1.) Proposed List of Routes
- 7.1.1.) Minibus taxi-type service
- 7.1.1.1. LERATONG HOSPITAL MAIN TAXI RANK (Origin), JOHANNESBURG PARK CITY MAIN TAXI RANK (Destination) -GPWRDMKJBTS0601(1001H91001KS10053947)DEPART FROM LERATONG HOSPITAL MAIN TAXI RANK, TURN RIGHT INTO ADCOCK STREET, PROCEED TO THE INTERCECTION AND TURN LEFT INTO MAIN REEF ROAD, PROCEED PASS ROODEPOORT, PASS ROBERTSVILLE, PASS STORMHILL, PASS HIGH GATE SHOPPING CENTER, PROCEED WITH R41 PASS CRISIS, PAS FORDSBURG, PROCEDD PASS JHB CENTRAL POLICE STATION INTO MARKET STREET, TURN LEFT INTO SOUR STREET, PROCEED AND TURN RIGHT INTO BREE STREE, PROCEED AND TURN LEFT INTO RISSIK STREET, TURN RIGHT INTO DE VILLIERS STREET, TURN LEFT INTO WANDERES STREET, PROCEED INTO JHB PARK CITY MAIN TAXI RANK.

RETURN TRIP: TURN RIGHT INTO WONDERES STREET, TURN RIGHT INTO DE VILLIERS, TURN RIGHT INTO RISSKIK, PROCEED AND TURN LEFT INTO WOLMARANS STREET, PROCEED AND TURN RIGHT INTO MI SOUTH, TURN RIGHT INTO M2 WEST ROODEPORT, PROCEED INTO MAIN REEF ROAD AND TURN RIGHT INTO ADCOCK STREET AND TURN LEFT INTO LERATONG HOSPITAL MAIN TAXI RANK DURING THE TRIPS, BOTH TO AND FROM THERE ARE DROP OFFS AND LOADS.

7.1.1.2. KRUGERSDORP STATION MAIN TAXI RANK (Origin), JOHANNESBURG PARK CENTRAL TAXI RANK/JACK MINCER (Destination) - GPWRDMKJBTS0602(1000CE1001KS10053948)DEPART FROM KRUGERSDORP STATION MAIN TAXI RANK,TURN RIGHT INTO MARKET STREET, PROCEED AND TURN RIGHT INTO LUIPARD STREET, PROCEED INTO MAIN ROAD, PROCEED AND PASS LUIPARDSVLEI STATION, PROCEED AND TURN RIGHT INTO ONDERKKERS ROAD, PROCEED RIGHT UP TO BRAAMFONTEIN, PROCEED INTO SMITH STREET, TURN RIGHT INTO HARRISON, TURN LEFT INTO DEVILLIERS, TURN LEFT INTO WONDERES AND LEFT INTO JHB PARK CITY MAIN TAXI RANK. BACK THE SAME ROUTE

DURING THE TRIPS, BOTH TO AND FROM THERE ARE DROP OFFS AND PICK-UPS, UP-TO AND AFTER HENDRIEK POTGIETER.

7.1.1.3. SWANNEVILLE (LUSAKA) EXT 2&3 MAIN TAXI RANK (Origin), JOHANNESBURG PARK CITY MAIN TAXI RANK (Destination) - GPWRDMKJBTS0603(1001HF1001KS10053949)DEPART FROM SWANNEVILLE (LUSAKA) EXT 2 AND 3, TURN RIGHT INTO THIRD AVENUE, PROCEED AND TURN LEFT INTO FIRST AVENUE, PROCEED AND TURN RIGHT INTO MAIN REEF ROAD RIGHT THROUGH TO JHB, PROCEED INTO MARKET STREET AND TURN LEFT INTO SOUR STREET, TURN RIGHT INTO BREE STREET AND TURN LEFT INTO RISSIK AND LEFT INTO WANDERES, TURN LEFT INTO THE PARK CITY MAIN TAXI RANK

RETURN TRIP:

FROM JHB PARK CITY MAIN TAXI RANK, TURN RIGHT INTO WANDERERS STREET, TURN RIGHT INTO DE VILIERS, TURN RIGHT INTO RISSIK STREET, PROCEED AND TURN LEFT INTO WOLMARANS STREET, PROCEED AND TURN RIGHT INTO M1 SOUTH, PROCEED AND TURN RIGHT INTO M2 WEST, PROCEED AND TURN LEFT INTO MAIN REEF ROAD STRAIGHT RIGHT THROUGH UNTILL YOU TURN LEFT INTO FIRST AVENUE, TURN RIGHT INTO THIRD AVENUE, TURN LEFT INTO THE SWANNEVILLE (LUSAKA) MAIN TAXI RANK EXT 2 AND 3

DURING THE TRIPS, BOTH TO AND FROM THERE ARE DROP OFFS AND PICK-UPS, UP-TO AND AFTER HIGH GATE SHOPPNG CENTER.

7.1.1.4. SWANEVILLE (LUSAKA) TEMPORARY ALLOCATED TAXI RANK AT THE BEGINNING OF SAN PIPER STREET (Origin), JOHANNESBURG PARK CITY MAIN TAXI RANK (Destination) -GPWRDMKJBTS0604(1001HF1001KS10053950)DEPART FROM SWANEVILLE(LUSAKA) TEMPORARY ALLOCATED TAXI RANK AT THE BEGINNING OF SAN PIPER STREET,PROCEED AND TURN RIGHT INTO GEBA STREET, PROCEED AND TURN RIGHT INTO MAIN REEF ROAD RIGHT THROUGH TO JHB, PROCEED INTO MARKET STREET AND TURN LEFT INTO SAUER STREET, TURN RIGHT INTO BREE STREET AND TURN LEFT INTO RISSIK, TURN RIGHT INTO DE VILLIERS AND LEFT INTO WANDERES, TURN LEFT INTO THE PARK CITY MAIN TAXI RANK

RETURN TRIP :

FROM JHB PARK CITY MAIN TAXI RANK, TURN RIGHT INTO WANDERERS STREET, TURN RIGHT INTO DE VILIERS, TURN RIGHT INTO RISSIK STREET, PROCEED AND TURN LEFT INTO WOLMARANS STREET, PROCEED AND TURN RIGHT INTO M1 SOUTH, PROCEED AND TURN RIGHT INTO M2 WEST, PROCEED AND TURN LEFT INTO MAIN REEF ROAD STRAIGHT RIGHT THROUGH UNTILL YOU TURN LEFT INTO GEBA STREET, TURN LEFT INTO SAN PIPER STREET,PROCEED TO SWANEVILLE (LUSAKA) TEMPORARY ALLOCATED TAXI RANK AT THE BEGINNING OF SAN PIPER STREET.

DURING THE TRIPS, BOTH TO AND FROM THERE ARE DROP OFFS AND PICK-UPS, UP-TO HIGHGATE AND AFTER HIGHGATE ON RETURN TRIPS.

- 7.1.1.5. LERATONG HOSPITAL MAIN TAXI RANK (Origin), BARAGWANATH MAIN TAXI RANK (JOHANNESBURG) (Destination) - GPWRDMKJBTS0605(1001FB1001GE10053951)DEPART FROM LERATONG HOSPITAL MAIN TAXI RANK, TURN RIGHT INTO ADCOCK ROAD, PROCEED INTO IMPALA ROAD RIGHT THROUGH UP TO PROTEA GLEN, TURN LEFT BOULEVARD ROAD, PROCEED TO MDLALOSE ROAD, TURN RIGHT INTO NDABA STREET, TURN LEFT INTO M68, PROCEED RIGHT THROUGH UP TO BARAGWANATH HOSPTAL MAIN TAXI RANK. RETURN USING SAME ROUTE DURING THE TRIPS TO BARAGWANATH HOSPITAL MAIN TAXI RANK THERE IS ONLY OFFLOADING AND PICK-UPS ON RETURN TRIPS ONLY.
- 7.1.1.6. SWANEVILLE (LUSAKA) TEMPORARY ALLOCATED TAXI RANK AT THE BEGINNING OF SAN PIPER STREET (Origin), BARAGWANATH MAIN TAXI RANK (JOHANNESBURG) (Destination) -GPWRDMKJBTS0606(1001HF1001GE10053952)DEPART FROM SWANNEVILLE (LUSAKA) TEMPORARY ALLOCATED TAXI RANK AT THE BEGINNING OF SAN PIPER STREET, PROCEED AND TURN RIGHT INTO MAIN REEF ROAD, PRCEED AND TURN LEFT INTO IMPALA ROAD RIGHT THROUGH UP TO PROTEA GLEN, TURN LEFT INTO BOULEVARD ROAD, PROCEED TO MDLALOSE ROAD, TURN RIGHT INTO INDABA DRIVE, TURN LEFT INTO M68, PROCEED RIGHT THROUGH UP TO BARAGWANATH HOSPTAL MAIN TAXI RANK. RETURN USING SAME ROUTE DURING THE TRIPS TO BARAGWANATH HOSPITAL MAIN TAXI RANK THERE IS ONLY OFFLOADING AND PICK-UPS ON RETURN TRIPS ONLY.
- 7.1.1.7. LERATONG HOSPITAL MAIN TAXI RANK (Origin), LENASIA STATION MAIN TAXI RANK (Destination) -GPWRDMKJBTS0607(1001FB1001HJ10053953)DEPART FROM LERATONG MAIN TAXI RANK, TURN RIGHT INTO ADCOCK ROAD, ENTER INTO IMPALA ROAD,PROCEED INTO R558, PASS GREEN VILLAGE AND PROTEA GLEN T-JUCTION, TURN LEFT INTO R559, CROSS POTCH ROAD. TURN LEFT INTO R558 TO LENZ/SYFERFONTEIN. PROCEED ON R558 LENS ROAD, CROSS OVER RAIL LINE AND TURN RIGHT INTO LENASIA DRIVE - INTO THE LENASIA STATION MAIN RANK ON THE LEFT. VARIOUS PICK-UPS AND DROP-OFFS ALONG THE ROAD TO AND FROM
- 7.1.1.8. SWANEVILLE (LUSAKA) TEMPORARY ALLOCATED TAXI RANK AT THE BEGINNING OF SAN PIPER STREET (Origin), RANDFONTEIN MAIN TAXI RANK (Destination) - GPWRDMKJBTS0608(1001HF1001G510053954)FROM SWANEVILLE MAIN TAXI RANK ROAD PASS EXT 12, ENTER GEBA STREET INTO KAGISO AVENUE, TURN LEFT INTO MAIN REEF ROAD, R41, PROCEED AND TURN RIGHT INTO M13, ALTERNATIVELY STRAIGHT THROUGHT R41 UNTIL YOU ENTER OLD MAIN REEF ROAD, ENTER AZAADVILLE, TURN LEFT INTO TAJ MAHAL, TURN RIGHT INTO AZAADVILE AVE, TURN RIGHT INTO OLD MAIN REEF ROAD, PASS PONGWENI, TURN LEFT INTO MAIN REEF R28, TURN INTO CEMETRY RD, LEFT INTO RAILWAY STREET, TURN RIGHT INTO SUTHERLAND, TURN RIGHT INTO THE STATION MAIN TAXI RANK. RETURN BACK THE SAME ROUTE.

DROP OFF IN AZAADVILLE ON FORWARD TRIP AND PICK UP ON RETURN TRIP.

7.1.1.9. SWANNEVILLE (LUSAKA) EXT 2&3 MAIN TAXI RANK (Origin), RANDFONTEIN STATION MAIN TAXI RANK (Destination) - GPWRDMKJBTS0609(1001HF1001G110053955)FORM SWANNEVILLE (LUSAKA) EXT2 & 3 MAIN

TAXI RANK, TURN RIGHT INTO THIRD AVE, TURN LEFT INTO FIRST AVE, TURN LEFT INTO MAIN FEEF RD R41, PROCEED AND TURN LEFT INTO MALGHUM RD, PASS RANDFONTEIN POLICE STATION INTO SUTHERLAND AVE, TURN RIGHT INTO STATION RD INTO MAIN RANK

RETURN ROUTE: FROM THE STATION MAIN RANK TURN LEFT INTPO STATION MAIN RD, ENTER RAILWAY STREET, TURN RIGHT INTO 9TH STREET TURN LEFT INTO MAIN REEF RD R28, TURN RIGHT INTO MAIN REEF RD R41, TURN RIGHT INTO FIRST AVE, TURN RIGHT INTO THIRD AVE AND ENTER THE MAIN RANK

FROM MALGHUM RD DROP OFF ONLY ALONG THE RD ON THE FOWARD TRI, BACK TRIPS PICK-UPS ONLY AS FROM R41

7.1.1.1 SWANNEVILLE (LUSAKA) EXT 2&3 MAIN TAXI RANK (Origin), KRUGERSDORP PRETORIA STREET MAIN TAXI RANK (Destination) - GPWRDMKJBTS0610(1001HF1001GA00053956)FROM SWANNEVILLE (LUSAKA) MAIN TAXI RANK EXT 2 & 3, TURN RIGHT INTO FIRST AVENUE, PROCEED TO THE T-JUNCTION AND TURN RIGHT INTO R41, TURN LEFT INTO M13, PROCEED TO R28 AND TURN LEFT, TURN RIGHT INTO MONUMENT STREET, TURN RIGHT INTO KRUGER STREET, TURN LEFT INTO COMMISSIONER STREET, TURN RIGHT INTO FOUNTAIN STREET AND ENTER THE KRUGERSDORP PRETORIA STREET MAIN TAXI RANK.

RETURN TRIP

FROM KRUGERSDORP PRETORIA STREET MAIN TAXI RANK, TURN LEFT INTO PRETOIA STREET, TURN RIGHT INTO PARDEKRAAL AVENUE, PROCEED TO M13, TURN RIGHT INTO MAIN REEF RD R41, TURN LEFT INTO FIRST AVE, TURN RIGHT INTO THIRD AVE LEADING TO THE SWANNEVILLE (LUSAKA) MAIN TAXI RANK EXT 2 AND 3

FORWAD PICK UP ALONG THE ROUTE TO KRUGERSDORP, ON RETURN TRIP START PICK UP FROM M13.

7.1.1.1 SWANEVILLE (LUSAKA) TEMPORARY ALLOCATED TAXI RANK AT THE BEGINNING OF SAN PIPER STREET (Origin), LERATONG HOSPITAL MAIN TAXI RANK (Destination) -GPWRDMKJBTS0611(1001HF1001FB00053957)FROM SWANEVILLE (LUSAKA) TEMPORARY ALLOCATED TAXI RANKB AT THE BEGINNING OF SAN PIPER STREET , ENTER SAN PIPER, PASS EXT 12, TURN RIGHT GEBA STREET, TURN RIGHT INTO MAIN REEF RD R41, TURN LEFT INTO ADCOCK, TURN LEFT INTO THE LERATONG HOSPITAL MAIN TAXI RANK

FROM, TURN RIGHT INTO ADCOCK, TURN RIGHT INTO MAIN REEF RD R41, TURN LEFT INTO GEBA TREET, TURN LEFT INTO SAN PIPER AND ENTER THE SWANNEVILLVE (LUSAKA) TEMPORARY ALLOCATED MAIN TAXI RANK AT THE BEGINING LEFT ONTO SWANEVILLE ROAD VIA EXTENSION 12, TURN RIGHT INTO MAIN REEF ROAD R41, TURN LEFT INTO IMPALA ROAD RANK ON THE LEFT SIDE SAME IN RETURN.

PICK UP ON FORWARD TRIP AND RETURN TRIP ALONG THE ROUTE

 7.1.1.1 SWANNEVILLE (LUSAKA) EXT 2&3 MAIN TAXI RANK (Origin), LERATONG HOSPITAL MAIN TAXI RANK (Destination)
 - GPWRDMKJBTS0612(1001HF1001FB00053958)FROM SWANNEVILLE (LUSAKA) MAIN TAXI RANK EXT 2 & 3 , TURN RIGHT INTO 3RD, TURN LEFT INTO 1ST AVE, TURN RIGHT INTO R41 MAIN REEF RD, PASS EXT12, PROCEED TO LERATONG HOSPITAL, TURN LEFT INTO ADCOCK, TURN LEFT INTO LERATONG HOSPITAL MAIN TAXI RANK

RETURN ROUTE, FROM THE LERATON HOSPITAL MAIN TAXI RANK, TURN RIGHT INTO ADCOCK, TURN RIGHT INTO MAIN REEF R41, PROCEED ALONG R41, TURN LEFT INTO 1ST, TURN RIGHT INTO 3RD AVE AND ENTER ENTER SWANNEVILLE (LUSAKA) MAIN TAXI RANK EXT 2 & 3

FORWARD AND RETURN TRIPS DROP OFFS AND PICK UPS ALONG THE ROUTE

7.1.1.1 SWANEVILLE (LUSAKA) TEMPORARY ALLOCATED TAXI RANK AT THE BEGINNING OF SAN PIPER STREET (Origin), ROODEPOORT AT LAPIES TEMPORARY TAXI RANK IN VAN WYK STREET (Destination) -GPWRDMKJBTS0613(1001HF1001HI10053959)FROM SWANNEVILLE TEMPORARY ALLOCATED TAXI RANK AT THE BEGINNING OF SAN PIPER STREET, PROCEED AND TURN RIGHT INTO GEBA STREET, PASS EXT 12 TURN RIGHT INTO MAIN REEF RD R41, PASS WITPOORTJIE INTO ROODEPOORT, TURN LEFT INTO DURBAN DEEP CROSSING INTO GUSTAV RD, TURN LEFT INTO GOUD, JOIN HADEL STREET, TURN RIGHT INTO PRESIDENT SQUARE STREET, JOIN VAN WYK, ENTER TEMPORARY RANK AT CONER VAN WYK AND GOVERNMENT STREETS,

RETURN,

FROM ROODEPOORT AT LAPIES TEMPORARY TAXI RAXI RANK IN VAN WYK STREET TURN RIGHT INTO GOV STREET, TURN RIGHT INTO MARE STREET, TURN LEFT INTO GUSTAV, TURN RIGHT INTO MAIN REEF RD R41, PROCEED ALONG R41, TURN LEFT INTO GEBA STREET, TURN LEFT INTO SAN PIPER AND ENTER

SWANNEVILLE TEMPORARY ALLOCATED TAXI RANK AT THE BEGINNING OF SAN PIPER STREET

PICK UPS AND DROP OFFS ON BOTH FORWARD AND RETURN TRIPS ALONG THE ROUTE

7.1.1.1 SWANNEVILLE (LUSAKA) EXT 2&3 MAIN TAXI RANK (Origin), KRUGERSDORP (PRETORIUS STREET) TAXI RANK (Destination) - GPWRDMKJBTS0614(1001HF1000CE00053960)FROM RIETVLEI EXT 1 VIA EXT 2 & 3, TURN RIGHT INTO MAIN REEF ROAD, LEFT INTO K13 TO KRUGERSDORP, PRETORIUS STREET TAXI RANK. SAME IN RETURN

CANCELLED REFER TO ROUTE WRDM0152

7.1.1.1 TSEPISONG LOCATION EXT 1 MAIN TAXI RANK (Origin), JOHANNESBURG (FRAZER STREET) TEMPORARY ALLOCATED STREET (Destination) - GPWRDMKJBTS0616(1001HI1001RY00053963)FROM TSIPISONG LOCATION EXT 1 MAIN TAXI RANK, PROCEED TO EXT 2 MAIN RANK PICK UP POINT, PROCEED AND TURN LEFT INTO TO IMPALA RD, TURN RIGHT INTO MAIN REEF RD, PROCEED PASS ROODEPOORT, PASS ROBERTSVILLE, PASS STORMHILL, PASS HIGH GATE SHOPPING CENTER, PROCEED WITH R41 PASS CRISIS, PAS FORDSBURG, PROCEDD PASS JHB CENTRAL POLICE STATION INTO MARKET STREET, TURN LEFT INTO SOUR STREET, PROCEED AND TURN RIGHT INTO BREE STREET, TURN RIGHT INTO FRAZER STREET, ENTER TEMPORARY ALLOCATED TAXI RANK.

RETURN TRIP, TURN RIGHT INTO JEPPE, TURN RIGHT INTO SAUER STREET, STRAIGHT ALONG QUEEN ELIZABERTH BRIDGE, PROCEED AND TURN LEFT INTO WOLMARANS STREET, PROCEED AND TURN RIGHT INTO MI SOUTH, TURN RIGHT INTO M2 WEST ROODEPORT, PROCEED INTO MAIN REEF ROAD. TURN LEFT INTO IMPALA AND RIGHT INTO TSEPISONG LOCATION EXT 2 PICK UP POINT AND PROCEED TO EXT 1 MAIN TAXI RANK.

ON BACKWARD TRIP PICK UP FROM HIGHGATE, FORWARD TRIP ONLY OFFLOAD FROM HIGHGATE TO JHB

7.1.1.1 TSEPISONG LOCATION EXT 1 MAIN TAXI RANK (Origin), LENASIA MAIN TAXI RANK (Destination) -GPWRDMKJBTS0617(1001HI1001HJ00053964)FROM TSEPISONG LOCATION EXT 1 MAIN TAXI RANK, PROCEED TO EXT 2 MAIN RANK PICK UP POINT, ENTER INTO IMPALA ROAD,PROCEED INTO R558, PASS GREEN VILLAGE AND PROTEA GLEN T-JUCTION, TURN LEFT INTO R559, CROSS POTCH ROAD. TURN LEFT INTO R558 TO LENZ/SYFERFONTEIN. PROCEED ON R558 LENS ROAD, CROSS OVER RAIL LINE AND TURN RIGHT INTO LENASIA DRIVE - INTO THE LENASIA STATION MAIN RANK ON THE LEFT. RETURN BACK THE SAME ROUTE

VARIOUS PICK-UPS AND DROP-OFFS ALONG THE ROAD TO AND FROM

7.1.1.1 TSEPISONG LOCATION EXT 1 MAIN TAXI RANK (Origin), BARAGWANATH MAIN TAXI RANK (JOHANNESBURG) (Destination) - GPWRDMKJBTS0615(1001HI1001GE00053962)FROM TSEPISONG LOCATION EXT 1 MAIN TAXI RANK, PROCEED TO EXT 2 MAIN RANK PICK UP POINT, PROCEED INTO IMPALA ROAD RIGHT THROUGH UP TO PROTEA GLEN, TURN LEFT INTO BOULEVARD ROAD, PROCEED TO MDLALOSE ROAD, TURN RIGHT INTO NDABA STREET, TURN LEFT INTO M68, PROCEED RIGHT THROUGH UP TO BARAGWANATH HOSPTAL MAIN TAXI RANK. RETURN USING SAME ROUTE DURING THE TRIPS TO BARAGWANATH HOSPITAL MAIN TAXI RANK THERE IS ONLY OFFLOADING AND PICK-UPS ON RETURN TRIPS ONLY.

1)	AOGPGP0120622 2)	K NDLOVU	6606245108087
	1		

3) 102 DR SKOEMAN STREET, GA MOGALE LOCATION, MAGALIESBURG, 1791 Magaliesburg Rural Taxi Association

4) not available New OL

6)

5) 1 x 14 (Seating)

Gazette Number: GPGWR261(NEW APPLICATIONS) (09 Dec 2016)

7.1.) Proposed List of Routes

7.1.1.) Minibus taxi-type service

- 7.1.1.1. MAGALIESBURG MAIN TAXI RANK (Origin), Rustenburg Taxi Rank(Rustenburg) (Destination) -GPWRDM(MARUTA)1302(1001GK6000YJ10163962)FROM MAGALIESBURG TAXI RANK LOAD, TURN LEFT TO FIRST STREET, TURN LEFT INTO R509, TURN RIGHT INTO R24,PROCEED STRAIGHT INTO MANHARAAND DROP OFF AND LOAD,TURN LEFT INTO VAN STADEN IN RUSTENBURG,TURN RIGHT INTO THABO MBEKI STREET,TURN RIGHT INTO RUSTENBURG TAXI RANK DROP OFF AND LOAD. RETURN ROUTE:FROM THE RANK TURN LEFT INTO R560,DOORNSRUIT,PROCEED STRAIGHT TO HEKPOORT,PROCEED AND TURN RIGHT INTO R563,TURN RIGHT INTO WATERVAL BEKKERSKOOL, TURN LEFT INTO R24,TURN LEFT INTO R509,TURN RIGHT INTO FIRST STREET,INTO MAGALIESBURG TAXI RANK.
- 7.1.1.2. MAGALIESBURG MAIN TAXI RANK (Origin), Swartruggens (Swartruggens) (Destination) -GPWWRDM(MARUTA)1301(1001GK62014J10163960)FROM MAGALIESBURG TAXI RANK LOAD,TURN LEFT INTO FIRST STREET,TURN LEFT INTO R24,TURN LEFT R509,PROCEED STRAIGHT INTO BOONS DROP OFF AND LOAD,ALONG THE ROUTE,PROCEED STRAIGHT INTO DERBY,DROP OF AND LOAD,PROCED STRAIGHT INTO KOSTER,DROP OFF AND LOAD,TURN RIGHT INTO GERMISON STREET IN KOSTER,TURN LEFT INTO N4,PROCEED STRAIGHT INTO SWARTRUGGENS,TURN RIGHT INTO SWARTRUGGENS TAXI RANK DROP OFF AND LOAD AND RETURN BACK SAME ROUTE TO MAGALIESBURG MAIN TAXI RANK.
- 7.1.1.3. MAGALIESBURG MAIN TAXI RANK (Origin), KRUGERSDORP MAIN TAXI RANK (LUIPAARD STREET) (Destination) -GPWRDM(MARUTA)1304(1001GK1000CF00154505)FROM MAGALIESBURG TOWNSHIP FOURWAY STOP ON SCHOEMAN AND RELEBOGILE STREETS, LOAD, PROCEED STRAIGHT INTO SCHOEMAN STREET, TURN LEFT INTO R509, PROCEED TO MAGALIESBURG MAIN TAXI RANK DROP OFF AND LOAD, PROCEED BACK INTO R509, PROCEED TO R24, PROCEED TO ORIENT HILLS DROP OFF AND LOAD, PROCEED TO TARALTON DROP OFF ONLY, PROCEED TO WATERVAL DROP OFF ONLY, PROCEED AND TURN RIGHT INTO LUIPAARD STREET AND TURN RIGHT INTO KRUGERSDORP MAIN TAXI RANK ON LUIPAARD STREET, DROP OFF AND LOAD. RETURN BACK ON SAME ROUTE TO MAGALIESBURG FOURWAY STOP ON SCHOEMAN AND RELEBOGILE STREET
- 7.1.1.4. MAGALIES MAIN TAXI RANK (R24) (Origin), RANDFONTEIN STATION MAIN TAXI RANK (Destination) -GPWRDM(MARUTA)1303(1000C01001G110154503)FROM MAGALIESBURG MAIN TAXI RANK, LOAD, TURN LEFT INTO FIRST STREET, TURN RIGHT INTO R509, PROCEED INTO R24, TURN RIGHT INTO ORIENT RAIL ROAD, PROCEED STRAIGHT TO BRAANDVLEI, PROCEED STRAIGHT TO BOTHA STREET, TURN LEFT INTO LAZAR AVENUE, TURN RIGHT INTO STEP STREET, TURN RIGHT INTO SUTHERLAND STREET, TURN LEFT INTO STATION STREET INTO RANDFONTEIN STATION MAIN TAXI RANK, DROP OFF AND LOAD. RETURN BACK ON SAME ROUTE

1) AOGPGP012062 3	2 2) P.T TSHABEDI 6305015734087	 R24 ROAD, MOGALIESBURG, MOGALE CITY, 1791 Magaliesburg Rural Taxi Association 	
not available	New OL	5) 1 x 15 (Seating)	
6)		Gazette Number: GPGWR261(NEW APPLICATIONS) (09 Dec 2016)	

7.1.) Proposed List of Routes

7.1.1.) Minibus taxi-type service

- 7.1.1.1. MAGALIESBURG MAIN TAXI RANK (Origin), KRUGERSDORP MAIN TAXI RANK (LUIPAARD STREET) (Destination) -GPWRDM(MARUTA)1304(1001GK1000CF00154505)FROM MAGALIESBURG TOWNSHIP FOURWAY STOP ON SCHOEMAN AND RELEBOGILE STREETS, LOAD, PROCEED STRAIGHT INTO SCHOEMAN STREET, TURN LEFT INTO R509, PROCEED TO MAGALIESBURG MAIN TAXI RANK DROP OFF AND LOAD, PROCEED BACK INTO R509, PROCEED TO R24, PROCEED TO ORIENT HILLS DROP OFF AND LOAD, PROCEED TO TARALTON DROP OFF ONLY, PROCEED TO WATERVAL DROP OFF ONLY, PROCEED AND TURN RIGHT INTO LUIPAARD STREET AND TURN RIGHT INTO KRUGERSDORP MAIN TAXI RANK ON LUIPAARD STREET, DROP OFF AND LOAD. RETURN BACK ON SAME ROUTE TO MAGALIESBURG FOURWAY STOP ON SCHOEMAN AND RELEBOGILE STREET
- 7.1.1.2. MAGALIES MAIN TAXI RANK (R24) (Origin), RANDFONTEIN STATION MAIN TAXI RANK (Destination) -GPWRDM(MARUTA)1303(1000C01001G110154503)FROM MAGALIESBURG MAIN TAXI RANK, LOAD, TURN LEFT INTO FIRST STREET, TURN RIGHT INTO R509, PROCEED INTO R24, TURN RIGHT INTO ORIENT RAIL ROAD, PROCEED STRAIGHT TO BRAANDVLEI, PROCEED STRAIGHT TO BOTHA STREET, TURN LEFT INTO LAZAR AVENUE, TURN RIGHT INTO STEP STREET, TURN RIGHT INTO SUTHERLAND STREET, TURN LEFT INTO

STATION STREET INTO RANDFONTEIN STATION MAIN TAXI RANK, DROP OFF AND LOAD. RETURN BACK ON SAME ROUTE

- 7.1.1.3. MAGALIESBURG MAIN TAXI RANK (Origin), Rustenburg Taxi Rank(Rustenburg) (Destination) -GPWRDM(MARUTA)1302(1001GK6000YJ10163962)FROM MAGALIESBURG TAXI RANK LOAD, TURN LEFT TO FIRST STREET, TURN LEFT INTO R509, TURN RIGHT INTO R24,PROCEED STRAIGHT INTO MANHARAAND DROP OFF AND LOAD,TURN LEFT INTO VAN STADEN IN RUSTENBURG,TURN RIGHT INTO THABO MBEKI STREET,TURN RIGHT INTO RUSTENBURG TAXI RANK DROP OFF AND LOAD. RETURN ROUTE:FROM THE RANK TURN LEFT INTO R560,DOORNSRUIT,PROCEED STRAIGHT TO HEKPOORT,PROCEED AND TURN RIGHT INTO R563,TURN RIGHT INTO WATERVAL BEKKERSKOOL, TURN LEFT INTO R24,TURN LEFT INTO R509,TURN RIGHT INTO FIRST STREET,INTO MAGALIESBURG TAXI RANK.
- 7.1.1.4. MAGALIESBURG MAIN TAXI RANK (Origin), Swartruggens (Swartruggens) (Destination) -GPWWRDM(MARUTA)1301(1001GK62014J10163960)FROM MAGALIESBURG TAXI RANK LOAD, TURN LEFT INTO FIRST STREET, TURN LEFT INTO R24, TURN LEFT R509, PROCEED STRAIGHT INTO BOONS DROP OFF AND LOAD, ALONG THE ROUTE, PROCEED STRAIGHT INTO DERBY, DROP OF AND LOAD, PROCED STRAIGHT INTO KOSTER, DROP OFF AND LOAD, TURN RIGHT INTO GERMISON STREET IN KOSTER, TURN LEFT INTO N4, PROCEED STRAIGHT INTO SWARTRUGGENS, TURN RIGHT INTO SWARTRUGGENS TAXI RANK DROP OFF AND LOAD AND RETURN BACK SAME ROUTE TO MAGALIESBURG MAIN TAXI RANK.

1) AOGPGP0120638 8	2) TD MOFOKENG 5410075356085	,	RIVE, WEDELA, CARLTONVILLE, TAXI ASSOCIATION
 4) not available 6) 	New OL	5) 1 x 14 (Seating) Gazette Number:	GPGWR261(NEW APPLICATIONS) (09 Dec 2016)

7.1.) Proposed List of Routes

7.1.1.) Minibus taxi-type service

- 7.1.1.1. ELANDSRAND GOLD MINE TAXI RANK (Origin), FOCHVILLE MAIN TAXI RANK (Destination) -GPWRDMWETA1913(1001HC1001HD00050429)FROM ELANDSRAND D MINE TAXI RANK, PROCEED AND TURN LEFT INTO BLYVOOR ROAD, PROCEED AND TURN LEFT INTO N12, TURN RIGHT INTO ELANDSFONTEIN/FOCHVILLE ROAD, PROCEED AND TURN RIGHT INTO KOKOSI TOWNSHIP, TURN LEFT INTO BEN SHIBURU STREET, PROCEED INTO KOKOSI TAXI RANK, DROP OFF AND LOAD, RETURN BACK INTO ELANDSFONTEIN/FOCHVILLE ROAD, PROCEED TO ZENEX GARAGE DROP OFF AND LOAD, TURN RIGHT INTO STEYN STREET, TURN LEFT INTO SKOOL STREET, PROCEED INTO FOCHVILLE MAIN TAXI RANK, DROP OFF AND LOAD AND BACK THE SAME ROUTE.
- 7.1.1.2. ELANDSRAND GOLD MINE TAXI RANK (Origin), KHUTSONG EXTENSION 3 MAIN TAXI RANK (NXUMALO STREET) (Destination) - GPWRDMWETA1919(1001HC10000E00050430)FROM ELANDSRAND GOLD MINE MAIN TAXI RANK, LOAD, PROCEED AND TURN LEFT INTO BLYVOOR ROAD, AND TURN RIGHT INTO DEELKRAAL /WELDVERDIEND ROAD, PROCEEED AND TURN LEFT INTO DEELKRAAL MAIN ROAD, DROP - OFF AT DEELKRAAL VILLAGE, PROCEED TO DEELKRAAL MAIN TAXI RANK, DROP OFF AND LOAD, AND RETURN BACK ONTO DEELKRAL/WELVERDIEND ROAD, PROCEED AND TURN RIGHT INTO WELVERDIEND/CARLETONVILLE ROAD AND TURN LEFT INTO SEVENTEENTH AVENUE, TURN RIGHT INTO 15TH AVENUE, TURN LEFT INTO SOMPANNE DRIVE, TURN LEFT INTO NZWANZWA DRIVE, AND PROCEED UP TO EXT 3 TAXI RANK, DROP OFF, PROCEED TO CARLTONVILLE MAIN TAXI RANK, DROP OFF AND LOAD.

RETURN ROUTE, FROM CARLTONVILLE MAIN TAXI RANK, TURN RIGHT INTO OSMIUM STREET, TURN RIGHT INTO KAOLINE STREET, PROCEED AND TURN LEFT INTO DOLLOMITE STREET, TURN RIGHT INTO R501, TURN LEFT INTO BLYVOOR ROAD, PROCEED TO NEW VILLAGE, DROP OFF AND LOAD, PROCEED TO BLYVOOR SPAR DROP OFF AND LOAD, PROCEDD TO ELLANDSRAND MINE, DROP OFF AND LOAD AT MAIN TAXI RANK, PROCEED TO WEDELA ON WEDELA/ELANDSRAND MINE ROAD. ENTER WEDELA AT SECOND AVENUE, TURN RIGHT INTO THIRD AVENUE, TURN LEFT INTO FIRST AVENUE, ENTER THE WEDELA MAIN TAXI RANK

- 7.1.1.3. ELANDSRAND GOLD MINE TAXI RANK (Origin), CARLETONVILLE MAIN TAXI RANK (Destination) -GPWRDMWETA1903(1001HC10000M00050431)FROM ELANDSRAND TAXI RANK, LOAD, PROCEED AND TURN RIGHT INTO BLYVOOR ROAD, DROP OFF AND LOAD AT BLYVOOR SPAR, PROCEED TO NEW VILLAGE, DROP OFF AND LOAD, PROCEED AND PASS BLYVOOR LAERSKOOL AND POST OFFICE, TURN RIGHT INTO R501 TURN LEFT INTO DOLOMITE STREET, TURN RIGHT INTO KAOLIN STREET, TURN LEFT AT OLD OK STORE, TURN RIGHT INTO ONYX DRIVE, PROCEED AND TURN RIGHT INTO CARLTONVILLE MAIN TAXI RANK, DROP OFF AND LOAD AND BACK THE SAME ROUTE.
- 7.1.1.4. WEDELA MAIN TAXI RANK (Origin), CARLETONVILLE MAIN TAXI RANK (Destination) -GPWRDMWETA1902(10000B10000M00050432)FROM WEDELA MAIN TAXI RANK, LOAD PROCEED TO ELANDSRAND, TURN RIGHT INTO BLYVOOR ROAD, DROP OFF AND LOAD, PROCEED PASS BLYVOOR MINES, TURN RIGHT INTO R501 TURN LEFT INTO DOLOMITE STREET, TURN RIGHT INTO KAOLIN STREET, TURN LEFT AT OLD OK STORE, TURN RIGHT INTO ONYX DRIVE, TURN RIGHT INTO CARLTONVILLE MAIN TAXI RANK,

DROP OFF AND LOAD AND BACK THE SAME ROUTE

- 7.1.1.5. WEDELA MAIN TAXI RANK (Origin), FOCHVILLE MAIN TAXI RANK (Destination) -GPWRDMWETA1912(10000B1001HD00050433)FROM WEDELA MAIN TAXI RANK, LOAD, PROCEED PASS EXT-3, PROCEED AND TURN LEFT INTO BLYVOOR ROAD, TURN LEFT INTO N12, PROCEED AND TURN RIGHT INTO ELANDSFONTEIN, FOCHVILLE ROAD, PROCEED AND TURN RIGHT INTO KOKOSI TOWNSHIP, TURN LEFT INTO BEN SHIBURU STREET AND PROCEED TO KOKOSI TAXI RANK, DROP OFF, TURN BACK INTO ELANDSFONTEIN AND FOCHVILLE ROAD, PROCEED TO ZENEX GARAGE, DROP OFF AND LOAD, TURN RIGHT INTO STEYN STREET, TURN LEFT INTO SKOOL STREET, PROCEED INTO FOCHVILLE MAIN TAXI RANK, DROP OFF AND LOAD.RETURN THE SAME ROUTE.
- 7.1.1.6. WEDELA MAIN TAXI RANK (Origin), CARLETONVILLE MAIN TAXI RANK (Destination) -GPWRDMWETA1914(10000B10000M00050434)FROM WEDELA MAIN TAXI RANK, LOAD, PROCEED TO SAVUKA MINE, PASS EKHAYELIHLE RESIDENCE, PROCEED AND TURN LEFT INTO R500, DROP OFF AT LESLEY WILLIAMS HOSPITAL, PROCEED INTO ANNAN ROAD, DROP OFF AT 007 SHOPPING COMPLEX, PROCEED TO CARLETON JONES HIGH SCHOOL, PROCEED AND TURN LEFT INTO ONYX DRIVE, TURN LEFT INTO CARLTONVILLE MAIN TAXI RANK, DROP OFF AND LOAD AND BACK THE SAME ROUTE ALSO ALTERNATIVE TO ROUTE: GPWRDMWETA1902
- 7.1.1.7. WEDELA MAIN TAXI RANK (Origin), WESTERN DEEP LEVEL MINE TAXI RANK (Destination) -GPWRDMWETA1904(10000B1001HE00050435)FROM WEDELA MAIN TAXI RANK, LOAD, PROCEED TO WESTERN DEEP LEVELS; MPONENG MINE AND SAVUKA MINE, DROP OFF AND LOAD, PROCEED TO EKHAYELIHLE SETTLEMENT, DROP OFF AND LOAD, PROCEED TO TAUTONA MINE DROP OFF AND LOAD.RETURN THE SAME ROUTE.

1) AOGPGP012066 5	60 2) J Ndobela 6607155482082	 1184 Woodparker Street, Swaneville, Mogale City, 1739 Lusaka United Taxi Association 	
 4) not available 6) 	New OL	5) 1 x 13 (Seating) Gazette Number: GPGWR261(NEW APPLICATIONS)	
,		(09 Dec 2016)	

7.1.) Proposed List of Routes

- 7.1.1.) Minibus taxi-type service
- 7.1.1.1. SWANNEVILLE MAIN TAXI RANK (LUSAKA) (Origin), LUIPAARDSVLEI STATION MAIN TAXI RANK (Destination) -GPWRDMLUTA1205(1001HF1000CV00050486)FROM SWANNEVILLE (LUSAKA) MAIN TAXI RANK, LOAD, TURN RIGHT INTO SAN PIPER ROAD, PROCEED INTO KAGISO AVENUE, PROCEED AND PASS KAGISO EXTENSION 12, TURN RIGHT INTO GEBA STREET, PROCEED TO CHAMDOR AND TURN RIGHT INTO FRANSEN STREET, TURN RIGHT INTO MACLEAN STREET, TURN LEFT INTO ADCOCK ROAD, TURN LEFT INTO BARRAT ROAD, TURN LEFT AGAIN INTO LUIPARRDSVLEI STATION MAIN TAXI RANK, DROP OFF AND LOAD.RETURN ROUTE: SAME ROUTE BACK TO SWANNEVILLE (LUSAKA) MAIN TAXI RANK
- 7.1.1.2. SWANNEVILLE MAIN TAXI RANK (LUSAKA) (Origin), LERATONG HOSPITAL MAIN TAXI RANK (Destination) -GPWRDMLUTA1203(1001HF1001FB00050487)FROM SWANNEVILLE (LUSAKA) MAIN TAXI RANK, LOAD, TURN RIGHT INTO SAN PIPER STREET, PROCEED TO KAGISO EXT 12, DROP OFF, TURN RIGHT INTO GEBA STREET, PROCEED AND TURN RIGHT INTO MAIN REEF ROAD, TURN LEFT INTO ADCOCK ROAD AND TURN LEFT INTO LERATONG HOSPITAL MAIN TAXI RANK, DROP OFF AND LOAD AND BACK THE SAME ROUTE TO SWANNEVILLE (LUSAKA) MAIN TAXI RANK. ON RETURN TRIP THE DROP POINTS ARE PICK UP POINTS.
- 7.1.1.3. SWANNEVILLE MAIN TAXI RANK (LUSAKA) (Origin), CHAMDOR TEMPORARY ALLOCATED TAXI RANK (JACKOB STREET) (Destination) - GPWRDMLUTA1202(1001HF1001HG00050509)FROM SWANNEVILLE MAIN TAXI RANK, LOAD TURN RIGHT INTO SAN PIPER STREET, PROCEED TO KAGISO EXT 12, DROP OFF, TURN RIGHT INTO GEBA STREET, PROCEED TO KAGISO EXTENSION 6, DROP OFF, PROCEED TO KAGISO EAST PARK, DROP OFF, PROCEED TO KAGISO TSAKANI, DROP OFF, TURN LEFT INTO JACOB STREET, TURN RIGHT INTO CHAMDOR (TEMPORARY ALLOCATED TAXI RANK) AT JACOB STREET, DROP OFF AND LOAD.BACK THE SAME ROUTE TO SWANNEVILLE MAIN TAXI RANK
- 7.1.1.4. SWANNEVILLE MAIN TAXI RANK (LUSAKA) (Origin), KRUGERSDORP MAIN TAXI RANK (Pretoria Street) (Destination) GPWRDMLUTA1201(1001HF1000CD00050510)FROM SWANNEVILLE(LUSAKA) MAIN TAXI RANK, LOAD, TURN RIGHT INTO SAN PIPER ROAD, PROCEED INTO KAGISO AVENUE, PROCEED AND PASS KAGISO EXT12, EXT14, AND EXT 9, TURN LEFT INTO OLD RANDFONTEIN ROAD, PASS KAGISO EXTENSION 6, TURN RIGHT INTO K13, PASS KAGISO EXTENSION 8, PROCEED TO PERDEKRAAL ROAD, TURN LEFT INTO COMMISSIONER STREET, DROP OFF AT BUS STOP OPPOSITE FIRE STATION IN KRUGERDORP, PROCEED INTO COMMISSIONER STREET, DROP OFF AT ACKERMANS STORE DROP OFF POINT, PROCEED INTO COMMISSIONER STREET, TURN RIGHT INTO FOUNTAIN STREET, DROP OFF AT DROP OFF POINT NEXT TO

TRAFFIC DEPARTMENT, PROCEED INTO FOUNTAIN STREET, TURN RIGHT INTO PRETORIA STREET INTO KRUGERSDORP PRETORIA STREET MAIN TAXI RANK, DROP OFF; PROCEED INTO PRETORIA STREET, TURN LEFT INTO MARKET STREET, TURN LEFT INTO R28, TURN LEFT INTO KEYWEST SHOPPING MALL, DROP OFF.

RETURN TRIP TO THE KRUGERSDORP PRETORIA STREET MAIN TAXI RANK FROM KEY-WEST MALL TURN RIGHT INTO R28, TURN RIGHT INTO MARKET STREET, TURN RIGHT INTO PRETORIA STREET INTO KRUGERSDORP PRETORIA STREET MAIN TAXI RANK

RETURN TRIP TO SWANNEVILLE LUSAKA MAIN TAXI RANK: LOAD, TURN LEFT INTO PRETORIA STREET, PROCEED INTO FOUNTAIN STREET, TURN LEFT INTO COMMISSIONER STREET, TURN RIGHT INTO PERDEKRAAL STREET, PROCEED INTO K13, PASS KAGISO EXTENSION 8, TURN LEFT INTO OLD RANDFONTEIN ROAD, TURN RIGHT INTO KAGISO AVENUE, DROP OFF AT EXTENSION 9, 14, 12; PROCEED AND TURN LEFT INTO SAN PIPER STREET, TURN LEFT INTO SWANNEVILLE (LUSAKA) MAIN TAXI RANK.

7.1.1.5. SWANNEVILLE MAIN TAXI RANK (LUSAKA) (Origin), KAGISO MAIN TAXI RANK (SONOP GARAGE) (Destination) -GPWRDMLUTA1204(1001HF1001F900050511)FROM SWANNEVILLE(LUSAKA) MAIN TAXI RANK, LOAD, TURN RIGHT INTO SAN PIPER ROAD, PROCEED INTO KAGISO AVENUE, PROCEED AND PASS KAGISO EXTENSION 12, EXTENSION 14 AND EXTENSION 9, PROCEED INTO KAGISO AVENUE, PROCEED AND TURN AROUND AT NEW SHOP SUPERMARKET, PROCEED TO KAGISO AVENUE, TURN LEFT INTO KAGISO (SONOP GARAGE) MAIN TAXI RANK, DROP OFF AND LOAD.

RETURN ROUTE AS FOLLOWS:

TURN RIGHT INTO KAGISO AVENUE, PROCEED TO EXTENSION 9,14,12; PROCEED TO SAN PIPER STREET, TURN LEFT INTO SWANNEVILLE (LUSAKA) MAIN TAXI RANK

ON RETURN TRIPS THEY PICK UP PASSENGERS FROM KAGISO MALL AND BEYOND.

7.1.1.6. SWANNEVILLE MAIN TAXI RANK (LUSAKA) (Origin), WESTGATE COMPLEX MAIN TAXI RANK (Destination) -GPWRDMLUTA1206(1001HF1001HH00050513)FROM SWANNEVILLE (LUSAKA) MAIN TAXI RANK, LOAD, TURN RIGHT INTO SAN PIPER ROAD, PROCEED INTO KAGISO AVENUE, PROCEED AND PASS KAGISO EXTENSION 12, TURN RIGHT INTO GEBA STREET, TURN RIGHT TO MAIN REEF ROAD, TURN LEFT INTO ADCOCK STREET, PROCEED TO CHAMDOR, TURN RIGHT INTO MAIN ROAD, PROCEED TO WITPOORTJIE, OFFLOAD; PROCEED INTO MAIN ROAD TO HORIZON STATION, OFFLOAD; PROCEED ON MAIN ROAD, PROCEED TO WILGESPRUIT DRIVE, DROP OFF, PROCEED TO BONNE-DOONE DRIVE, DROP OFF AND PROCEED INTO WESTGATE SHOPPING COMPLEX MAIN TAXI RANK, DROP OFF AND LOAD RETURN ROUTE: SAME ROUTE BACK TO SWANNEVILLE (LUSAKA) MAIN TAXI RANK

- 1) AOGPGP0120664 2) CJ SKOSANA 6202215707080 5
- 3) 171313 MAGALIESBURG, KAGISO EXT 12, KRUGERSDORP, 1754 GREATER KRUGERSDORP TAXI ASSOCIATION

- 4) not available New OL
- 6)

5) 1 x 15 (Seating)

Gazette Number: GPGWR261(NEW APPLICATIONS) (09 Dec 2016)

7.1.) Proposed List of Routes

7.1.1.) Minibus taxi-type service

- 7.1.1.1. KAGISO MAIN TAXI RANK (SONOP GARAGE) (Origin), Monument Shopping Center Taxi Rank (Krugersdorp) (Destination) GPWRDMGKTA0405(1001F91000CW00050144)FROM KAGISO SONOP MAIN TAXI RANK, LOAD, TURN RIGHT INTO KAGISO AVENUE, PROCEED TO KAGISO 1, TURN RIGHT INTO DASTILE STREET, PROCEED AND TURN LEFT INTO MACLEAN STREET, PROCEED AND TURN LEFT INTO TUDOR ROAD, PROCEED AND TURN LEFT INTO MACLEAN STREET, PROCEED AND TURN RIGHT INTO TUDOR ROAD, PROCEED AND TURN LEFT INTO STATION ROAD, PROCEED AND TURN RIGHT INTO WINSOR ROAD, PROCEED AND TURN LEFT MAIN REEF ROAD, PROCEED AND TURN RIGHT INTO BARRAT ROAD, TURN LEFT RESNICK STREET, PROCEED AND TURN LEFT INTO VOORTREKKER ROAD, PROCEED AND TURN SCENTER TEMPORARY ALLOCATED TAXI RANK DROP OFF AND LOAD AND RETURN BACK USING SAME ROUTE.
- 7.1.1.2. KAGISO MAIN TAXI RANK (SONOP GARAGE) (Origin), Westgate Main Taxi Rank (Roodepoort) (Destination) -GPWRDMGKTA0406(1001F91001F810050145)FROM KAGISO SONOP MAIN TAXI RANK, LOAD, TURN RIGHT INTO KAGISO AVENUE, PROCEED INTO TUDOR ROAD, PROCEED AND TURN LEFT INTO STATION STREET, TURN LEFT INTO WINDSOR ROAD, AND TURN LEFT INTO LUIPAARD ROAD, PROCEED AND TURN RIGHT INTO BARRAT ROAD, TURN RIGHT INTO ONTDEKKERS ROAD, PROCEED AND TURN RIGHT INTO BOONEY-DOONE STREET, TURN RIGHT INTO WEST GATE SHOPPING CENTRE MAIN TAXI RANK. DROP OFF AND LOAD.RETURN BACK USING SAME ROUTE DROP OFF AND LOAD AT WILRO GATE AND PRINCESS CROSSING ON FORWARD AND RETURN TRIPS.
- 7.1.1.3. KAGISO MAIN TAXI RANK (SONOP GARAGE) (Origin), Kagiso Ext 12 Main Taxi Rank (Destination) -GPWRDMGKTA0411(1001F91001FC00050146)FROM KAGISO SONOP MAIN RANK, LOAD TURN RIGHT INTO SEBENZISA STREET, TURN RIGHT TO GEBA STREET, PROCEED PASS MAIN REEF ROAD UNTIL KAGISO EXT 12 MAIN TAXI RANK, DROP OFF AND PICK UP, TURN LEFT INTO SANPIPER STREET, PROCEED TO SWANNEVILLE AND DROP OFF ALONG THE ROUTE. RETURN TO KAGISO SONOP ON THE SAME ROUTE
- 7.1.1.4. Kagiso Main Taxi Rank (Kagiso) (Origin), Witpoortjie Shopping Center Temporary allocated Taxi Rank (Destination) -GPWRDMGKTA0402(1000CB1001F500050147)FROM KAGISO MAIN TAXI RANK, LOAD, TURN RIGHT INTO SEBENZISA DRIVE, TURN LEFT INTO GEBA STREET, TURN RIGHT INTO ADCOCK STREET, TURN RIGHT INTO SHANON STREET, TURN LEFT INTO BELL STREET, PROCEED AND TURN RIGHT INTO DUBLIN STREET, PROCEED AND TURN RIGHT INTO OLIVER STREET, TURN RIGHT INTO WITPOORTJIE SHOPPING CENTER TEMPORARY ALLOCATED TAXI RANK. DROP OFF AND LOAD AND RETURN BACK USING SAME ROUTE.
- 7.1.1.5. Kagiso Main Taxi Rank (Kagiso) (Origin), Vlakfontein Temporary Allocated Taxi Rank (Destination) -GPWRDMGKTA0401(1000CB1001F310050148)FROM KAGISO MAIN TAXI RANK, LOAD, TURN RIGHT INTO SEBENZISA DRIVE, TURN LEFT INTO GEBA STREET, PROCEED AND TURN RIGHT INTO JACOB STREET, TURN RIGHT INTO ADCOCK STREET, PROCEED INTO IMPALA ROAD, PROCEED TO VLAKFONTEIN TEMPORARY ALLOCATED TAXI RANK, DROP OFF AND LOAD AND RETURN USING SAME ROUTE
- 7.1.1.6. KAGISO EXT 8 TEMPORARY ALLOCATED TAXI RANK (OTLEGA STREET) (Origin), Leratong Hospital Main Taxi Rank (Destination) - GPWRDMGKTA0422(1001FG1000CO00050149)FROM KAGISO EXT 8 TEMPORARY ALLOCATED TAXI RANK, LOAD, PROCEED INTO OTLEGA STREET, TURN LEFT INTO GEBA STREET, TURN RIGHT INTO JACOB STREET, TURN RIGHT INTO ADCOCK STREET, TURN RIGHT INTO LERATONG HOSPITAL MAIN TAXI RANK, DROP OFF AND LOAD.RETURN USING THE SAME ROUTE
- 7.1.1.7. KAGISO MAIN TAXI RANK (SONOP GARAGE) (Origin), Johannesburg Temporary allocated Taxi Rank (C/o Plein and King George Street) (Destination) GPWRDMGKTA0404(1001F91001F710050136)FROM KAGISO MAIN TAXI RANK, LOAD, TURN RIGHT INTO KAGISO AVENUE, PROCEED AND JOIN TUDOR ROAD. TURN LEFT INTO STATION STREET AND TURN RIGHT INTO WINDSOR ROAD, PROCEED AND TURN LEFT INTO LUIPAARD STREET, TURN RIGHT INTO BARRAT ROAD, PROCEED INTO ONTDEKKERS ROAD, PROCEED INTO SMITH STREET, TURN RIGHT INTO KING GEORGE STREET, TURN RIGHT INTO KORD STREET, TURN RIGHT INTO KING GEORGE STREET, TURN RIGHT INTO NOORD STREET, DROP OFF AND LOAD.
- 7.1.1.8. Kagiso Main Taxi Rank (Kagiso) (Origin), Chamdor Industrial area (* Round route back to origin) (Destination) -GPWRDMGKTA0403(1000CB1001F600050137)FROM KAGISO MAIN TAXI RANK, LOAD, TURN RIGHT INTO KAGISO AVENUE, TURN RIGHT INTO JACOB STREET, PROCEED AND TURN LEFT INTO FRANSEN STREET, PROCEED AND TURN RIGHT INTO MACLEAN STREET, TURN RIGHT INTO ADCOCK STREET IN CHAMDOR, DROP OFF AND LOAD, TURN BACK AND RETURN BACK USING SAME ROUTE TO KAGISO MAIN TAXI RANK.

- 7.1.1.9. Leratong Hospital Main Taxi Rank (Origin), WITPOORTJIE SHOPPING CENTER MAIN TAXI RANK (Destination) -GPWRDMGKTA0420(1000CO1001FI00050138)FROM LERATONG HOSPITAL MAIN TAXI RANK, LOAD, TURN LEFT INTO ADCOCK STREET, TURN RIGHT INTO SHANNON STREET, TURN LEFT INTO BELL STREET, TURN RIGHT INTO DUBLIN STREET AND TURN RIGHT INTO OLIVER STREET, PROCEED UNTIL PICK N' PAY SHOPPING CENTRE, DROP OFF AND LOAD. RETURN BACK USING SAME ROUTE
- 7.1.1.1 Leratong Hospital Main Taxi Rank (Origin), CHAMDOR DROP OFF AND PICK UP POINT AT FRANSEN STREET (Destination) - GPWRDMGKTA0412(1000CO1001FD00050139)FROM LERATONG HOSPITAL MAIN TAXI RANK, LOAD, TURN LEFT INTO ADCOCK STREET, TURN LEFT INTO MCLEAN STREET, PROCEED AND TURN LEFT INTO FRANSEN STREET, TURN LEFT INTO JACOB STREET AND TURN RIGHT INTO ADCOCK AVENUE, PROCEED AND TURN RIGHT INTO LERATONG HOSPITAL MAIN TAXI RANK.DROP OFF AND PICK UP ALONG THE ROUTE
- 7.1.1.1 KAGISO MAIN TAXI RANK (SONOP GARAGE) (Origin), LERATONG HOSPITAL MAIN TAXI RANK (Destination) -GPWRDMGKTA0410(1001F91001FB00050140)FROM KAGISO SONOP MAIN TAXI RANK, LOAD, TURN RIGHT INTO SEBENZISA STREET, TURN LEFT INTO MOOROSI, TURN LEFT INTO THEMBA STREET, AND TURN LEFT INTO KAGISO AVENUE, AND TURN RIGHT INTO SEBENZISA STREET, AND TURN LEFT INTO GEBA STREET, AND TURN RIGHT INTO JACOB STREET, AND TURN RIGHT INTO ADCOCK STREET, AND ENTER THE LERATONG HOSPITAL MAIN TAXI RANK, DROP OFF AND LOAD AND RETURN USING SAME ROUTE.
- 7.1.1.1 KAGISO MAIN TAXI RANK (SONOP GARAGE) (Origin), PRETORIA STATION MAIN TAXI RANK (BOSMAN STREET) (Destination) - GPWRDMGKTA0407(1001F91001FJ10050141)FROM KAGISO SONOP MAIN TAXI RANK, LOAD, TURN RIGHT INTO KAGISO AVENUE, TURN LEFT INTO STATION ROAD, TURN LEFT INTO WINDSOR STREET, TURN RIGHT INTO PARDEKRAAL ROAD, TURN LEFT INTO LUIPAARD STREET, TURN RIGHT INTO MARKET, PROCEED INTO R28, PROCEED AND JOIN N14, PROCEED UNTIL YOU ENTER BEN SCHOEMAN ROAD, PROCEED AND ENTER PRETORIA AT C-MAXIMUM PRISON ON POTGIETER STREET, TURN RIGHT INTO JACOB MAREE STREET, PROCEED AND ENTER BOSMAN STREET MAIN TAXI RANK, DROP OFF AND LOAD,

ALTENATIVELY,

FROM POTGIETER STREET, TURN LEFT INTO PROES STREET, TURN LEFT INTO JERUSALEM STREET AND PROCEED TO MARABASTAD TAXI RANK, OFFLOAD ONLY AND RETURN BACK TO BOSMAN STATION MAIN TAXI RANK.RETURN BACK THE SAME ROUTE TO KAGISO SONOP MAIN TAXI RANK

7.1.1.1 KAGISO MAIN TAXI RANK (SONOP GARAGE) (Origin), KRUGERSDORP MAIN TAXI RANK (Pretoria Street) (Destination) - GPWRDMGKTA0409(1001F91000CD00050142)FROM KAGISO SONOP MAIN TAXI RANK, LOAD, TURN RIGHT INTO KAGISO AVENUE, PROCEED TO KAGISO 1, TURN RIGHT INTO DASTILE STREET, PROCEED AND TURN LEFT INTO AINSLIE AVENUE, PROCEED AND TURN LEFT INTO MACLEAN STREET, PROCEED AND TURN RIGHT INTO TUDOR ROAD, PROCEED AND TURN LEFT INTO STATION ROAD, PROCEED AND TURN LEFT INTO WINSOR ROAD, PROCEED AND TURN RIGHT INTO R28 PAARDEKRAAL ROAD, TURN LEFT INTO COMMISSIONER STREET, TURN RIGHT INTO FOUNTAIN STREET, PROCEED AND TURN RIGHT INTO PRETORIA STREET, PROCEED AND ENTER THE KRUGERSDORP PRETORIA STREET MAIN TAXI RANK, DROP OF AND LOAD.

ALTERNATIVE ROUTE:

FROM CNR SEBENZISA AND KAGISO DRIVE MINI RANK, TURN LEFT INTO SEBENZISA DRIVE, PROCEED AND PASS KAGISO AVENUE, PROCEED AND TURN LEFT INTO MOOROSI STREET, PROCEED AND TURN LEFT INTO THEMBA DRIVE, PROCEED AND TURN LEFT INTO KAGISO AVENUE, PROCEED AND TURN LEFT INTO OTLEGA DRIVE, PROCEED AND TURN RIGHT INTO K13, PROCEED INTO PAARDEKRAAL DRIVE R28, PROCEED AND TURN LEFT INTO LUIPAARD STREET, PROCEED AND TURN RIGHT INTO MARKET STREET, PROCEED AND TURN LEFT INTO COMMISSIONER STREET, PROCEED AND TURN RIGHT INTO FOUNTAIN STREET, PROCEED AND TURN RIGHT INTO PRETORIA STREET, PROCEED AND ENTER THE KRUGERSDORP PRETORIA STREET MAIN TAXI RANK.

RETURN USING SAME ROUTES

- 7.1.1.1 KAGISO MAIN TAXI RANK (SONOP GARAGE) (Origin), LUIPAARDSVLEI STATION MAIN TAXI RANK (Destination) -GPWRDMGKTA0408(1001F91000CV00050143)FROM KAGISO SONOP MAIN TAXI RANK, LOAD, TURN RIGHT INTO KAGISO AVENUE, PROCEED TO KAGISO 1, TURN RIGHT INTO DASTILE STREET, PROCEED AND TURN LEFT INTO AINSLIE AVENUE, PROCEED AND TURN LEFT INTO MACLEAN STREET, PROCEED AND TURN RIGHT INTO TUDOR ROAD, PROCEED AND TURN LEFT INTO STATION ROAD, PROCEED AND TURN RIGHT INTO WINSOR ROAD, PROCEED AND TURN LEFT MAIN REEF ROAD, PROCEED AND TURN RIGHT INTO BARRAT ROAD, PROCEED AND TURN RIGHT INTO THE LUIPAARDSVLEI STATION MAIN TAXI RANK, DROP OFF AND LOAD. RETURN THE SAME ROUTE DROP OFF AND PICK UP ALONG THE ROUTE.
- 7.1.1.1 Kagiso Ext 12 Main Taxi Rank (Origin), Leratong Hospital Main Taxi Rank (Destination) -GPWRDMGKTA0418(1001FC1000CO00050130)FROM KAGISO EXT 12 MAIN TAXI RANK, LOAD, TURN RIGHT INTO GEBA STREET, PROCEED AND TURN RIGHT INTO MAIN REEF ROAD, PROCEED AND TURN LEFT INTO ADCOCK STREET, TURN LEFT INTO THE LERATONG HOSPITAL MAIN TAXI RANK, DROP OFF AND LOAD.RETURN BACK USING SAME ROUTE

- 7.1.1.1 Kagiso Ext 12 Main Taxi Rank (Origin), CHAMDOR PILLANS STREET DROP OFF AND PICK UP POINT (Destination) -GPWRDMGKTA0419(1001FC1001FE00050131)FROM KAGISO EXT 12 MAIN TAXI RANK, LOAD, TURN RIGHT INTO GEBA STREET, TURN LEFT INTO JACOB STREET, PROCEED AND TURN RIGHT INTO FRANSEN STREET, TURN LEFT INTO MCLEAN STREET AND TURN LEFT INTO PILLANS STREET, DROP OFF AND LOAD, PROCEED AND TURN LEFT INTO JACOB STREET, TURN RIGHT INTO GEBA AND PROCEED TO KAGISO EXT 12 MAIN TAXI RANK.
- 7.1.1.1 KAGISO EXT 12, 13, 14 MAIN TAXI RANK AT GEBA STREET (Origin), Monument Shopping Center Taxi Rank (Krugersdorp) (Destination) - GPWRDMGKTA0417(1001FF1000CW00050132)FROM KAGISO EXT 12, 13, 14 MAIN TAXI RANK AT GEBA STREET, LOAD, TURN RIGHT INTO GEBA STREET, TURN LEFT INTO JACOB STREET, AND TURN RIGHT FRASEN STREET, TURN RIGHT INTO MCLEAN, TURN LEFT INTO ADCOCK STREET, PROCEED PASS MAIN STREET, TURN RIGHT INTO BARRAT STREET, TURN LEFT INTO VOORTREKKER ROAD, PROCEED AND TURN RIGHT INTO MONUMENT SHOPPING COMPLEX MAIN TAXI RANK, DROP OFF AND LOAD, RETURN USING THE SAME ROUTE BACK TO KAGISO EXT 12, 13 AND 14 TAXI RANK AT GEBA STREET.
- 7.1.1.1 KAGISO EXT 6 TEMPORARY ALLOCATED TAXI RANK (BOMENO STREET) (Origin), LERATONG HOSPITAL MAIN TAXI RANK (Destination) - GPWRDMGKTA0421(1001FH1001FB00050133)FROM KAGISO EXT 6 TEMPORARY ALLOCATED TAXI RANK, LOAD, PROCEED INTO BOMENO STREET, TURN LEFT INTO UTHWANONG STREET, PROCEED AND TURN RIGHT INTO GEBA STREET, TURN LEFT INTO MAIN REEF ROAD, TURN LEFT INTO ADCOCK STREET, PROCEED AND TURN LEFT INTO LERATONG HOSPITAL MAIN TAXI RANK, DROP OFF AND LOAD.RETURN USING SAME ROUTE.
- 7.1.1.1 Kagiso Ext 12 Main Taxi Rank (Origin), LUIPAARDSVLEI STATION MAIN TAXI RANK (Destination) -GPWRDMGKTA0416(1001FC1000CV00050134)FROM KAGISO EXT.12 MAIN TAXI RANK, LOAD, TURN RIGHT INTO GEBA STREET, PROCEED AND TURN LEFT INTO JACOB STREET, PROCEED AND TURN RIGHT INTO FRANSEN STREET, PROCEED AND TURN RIGHT INTO MACLEAN STREET, PROCEED AND TURN LEFT INTO ADCOCK STREET, PROCEED PASS MAIN REEF ROAD, TURN LEFT INTO BARRAT ROAD, TURN LEFT INTO THE LUIPAARDSVLEI STATION MAIN TAXI RANK, DROP OFF AND LOAD. RETURN USING THE SAME ROUTE BACK TO KAGISO MAIN TAXI RANK
- 7.1.1.2 Kagiso Main Taxi Rank (Kagiso) (Origin), Leratong Hospital Main Taxi Rank (Destination) -GPWRDMGKTA0423(1000CB1000CO00050135)FROM KAGISO MAIN TAXI RANK, LOAD, TURN LEFT INTO KAGISO AVENUE, PROCEED TO KAGISO MALL, DROP OFF, TURN LEFT INTO MAIN REEF AND TURN LEFT NTO ADCOCK STREET, PROCEED AND TURN LEFT INTO LERATONG HOSPITAL MAIN TAXI RANK, DROP OFF AND LOAD. RETURN USING SAME ROUTE.

1) AOGPGP0120736 2) TG MOTLOUNG 8210075593084

New OL

3) 1642 FIRST AVENUE, WEDELA, CARLETONVILLE, 2499 WEDELA TAXI ASSOCIATION

- 4) not available
- 6)

5) 1 x 15 (Seating)

Gazette Number: GPGWR261(NEW APPLICATIONS) (09 Dec 2016)

- 7.1.) Proposed List of Routes7.1.1.) Minibus taxi-type service
- 7.1.1.1. ELANDSRAND GOLD MINE TAXI RANK (Origin), FOCHVILLE MAIN TAXI RANK (Destination) -GPWRDMWETA1913(1001HC1001HD00050429)FROM ELANDSRAND D MINE TAXI RANK, PROCEED AND TURN LEFT INTO BLYVOOR ROAD, PROCEED AND TURN LEFT INTO N12, TURN RIGHT INTO ELANDSFONTEIN/FOCHVILLE ROAD, PROCEED AND TURN RIGHT INTO KOKOSI TOWNSHIP, TURN LEFT INTO BEN SHIBURU STREET, PROCEED INTO KOKOSI TAXI RANK, DROP OFF AND LOAD, RETURN BACK INTO ELANDSFONTEIN/FOCHVILLE ROAD, PROCEED TO ZENEX GARAGE DROP OFF AND LOAD, TURN RIGHT INTO STEYN STREET, TURN LEFT INTO SKOOL STREET, PROCEED INTO FOCHVILLE MAIN TAXI RANK, DROP OFF AND LOAD AND BACK THE SAME ROUTE.
- 7.1.1.2. ELANDSRAND GOLD MINE TAXI RANK (Origin), KHUTSONG EXTENSION 3 MAIN TAXI RANK (NXUMALO STREET) (Destination) GPWRDMWETA1919(1001HC10000E00050430)FROM ELANDSRAND GOLD MINE MAIN TAXI RANK, LOAD, PROCEED AND TURN LEFT INTO BLYVOOR ROAD, AND TURN RIGHT INTO DEELKRAAL /WELDVERDIEND ROAD, PROCEEED AND TURN LEFT INTO DEELKRAAL MAIN ROAD, DROP OFF AT DEELKRAAL VILLAGE, PROCEED TO DEELKRAAL MAIN TAXI RANK, DROP OFF AND LOAD, AND RETURN BACK ONTO DEELKRAL/WELVERDIEND ROAD, PROCEED AND TURN LEFT INTO MEVERDIEND/CARLETONVILLE ROAD AND TURN LEFT INTO SEVENTEENTH AVENUE, TURN RIGHT INTO 15TH AVENUE, TURN LEFT INTO SOMPANNE DRIVE, TURN LEFT INTO NZWANZWA DRIVE, AND PROCEED UP TO EXT 3 TAXI RANK, DROP OFF, PROCEED TO CARLTONVILLE MAIN TAXI RANK, DROP OFF AND LOAD.

RETURN ROUTE, FROM CARLTONVILLE MAIN TAXI RANK, TURN RIGHT INTO OSMIUM STREET, TURN RIGHT INTO KAOLINE STREET, PROCEED AND TURN LEFT INTO DOLLOMITE STREET, TURN RIGHT INTO R501, TURN LEFT INTO BLYVOOR ROAD, PROCEED TO NEW VILLAGE, DROP OFF AND LOAD, PROCEED TO BLYVOOR SPAR DROP OFF AND LOAD, PROCEDD TO ELLANDSRAND MINE, DROP OFF AND LOAD AT MAIN TAXI RANK, PROCEED TO WEDELA ON WEDELA/ELANDSRAND MINE ROAD. ENTER WEDELA AT SECOND AVENUE, TURN RIGHT INTO THIRD AVENUE, TURN LEFT INTO FIRST AVENUE, ENTER THE WEDELA MAIN TAXI RANK

- 7.1.1.3. ELANDSRAND GOLD MINE TAXI RANK (Origin), CARLETONVILLE MAIN TAXI RANK (Destination) -GPWRDMWETA1903(1001HC10000M00050431)FROM ELANDSRAND TAXI RANK, LOAD, PROCEED AND TURN RIGHT INTO BLYVOOR ROAD, DROP OFF AND LOAD AT BLYVOOR SPAR, PROCEED TO NEW VILLAGE, DROP OFF AND LOAD, PROCEED AND PASS BLYVOOR LAERSKOOL AND POST OFFICE, TURN RIGHT INTO R501 TURN LEFT INTO DOLOMITE STREET, TURN RIGHT INTO KAOLIN STREET, TURN LEFT AT OLD OK STORE, TURN RIGHT INTO ONYX DRIVE, PROCEED AND TURN RIGHT INTO CARLTONVILLE MAIN TAXI RANK, DROP OFF AND LOAD AND BACK THE SAME ROUTE.
- 7.1.1.4. WEDELA MAIN TAXI RANK (Origin), CARLETONVILLE MAIN TAXI RANK (Destination) -GPWRDMWETA1902(10000B10000M00050432)FROM WEDELA MAIN TAXI RANK, LOAD PROCEED TO ELANDSRAND, TURN RIGHT INTO BLYVOOR ROAD, DROP OFF AND LOAD, PROCEED PASS BLYVOOR MINES, TURN RIGHT INTO R501 TURN LEFT INTO DOLOMITE STREET, TURN RIGHT INTO KAOLIN STREET, TURN LEFT AT OLD OK STORE, TURN RIGHT INTO ONYX DRIVE, TURN RIGHT INTO CARLTONVILLE MAIN TAXI RANK, DROP OFF AND LOAD AND BACK THE SAME ROUTE
- 7.1.1.5. WEDELA MAIN TAXI RANK (Origin), FOCHVILLE MAIN TAXI RANK (Destination) -GPWRDMWETA1912(10000B1001HD00050433)FROM WEDELA MAIN TAXI RANK, LOAD, PROCEED PASS EXT-3, PROCEED AND TURN LEFT INTO BLYVOOR ROAD, TURN LEFT INTO N12, PROCEED AND TURN RIGHT INTO ELANDSFONTEIN, FOCHVILLE ROAD, PROCEED AND TURN RIGHT INTO KOKOSI TOWNSHIP, TURN LEFT INTO BEN SHIBURU STREET AND PROCEED TO KOKOSI TAXI RANK, DROP OFF, TURN BACK INTO ELANDSFONTEIN AND FOCHVILLE ROAD, PROCEED TO ZENEX GARAGE, DROP OFF AND LOAD, TURN RIGHT INTO STEYN STREET, TURN LEFT INTO SKOOL STREET, PROCEED INTO FOCHVILLE MAIN TAXI RANK, DROP OFF AND LOAD.RETURN THE SAME ROUTE.
- 7.1.1.6. WEDELA MAIN TAXI RANK (Origin), CARLETONVILLE MAIN TAXI RANK (Destination) -GPWRDMWETA1914(10000B10000M00050434)FROM WEDELA MAIN TAXI RANK, LOAD, PROCEED TO SAVUKA MINE, PASS EKHAYELIHLE RESIDENCE, PROCEED AND TURN LEFT INTO R500, DROP OFF AT LESLEY WILLIAMS HOSPITAL, PROCEED INTO ANNAN ROAD, DROP OFF AT 007 SHOPPING COMPLEX, PROCEED TO CARLETON JONES HIGH SCHOOL, PROCEED AND TURN LEFT INTO ONYX DRIVE, TURN LEFT INTO CARLTONVILLE MAIN TAXI RANK, DROP OFF AND LOAD AND BACK THE SAME ROUTE ALSO ALTERNATIVE TO ROUTE: GPWRDMWETA1902
- 7.1.1.7. WEDELA MAIN TAXI RANK (Origin), WESTERN DEEP LEVEL MINE TAXI RANK (Destination) -GPWRDMWETA1904(10000B1001HE00050435)FROM WEDELA MAIN TAXI RANK, LOAD, PROCEED TO WESTERN DEEP LEVELS; MPONENG MINE AND SAVUKA MINE, DROP OFF AND LOAD, PROCEED TO EKHAYELIHLE

SETTLEMENT, DROP OFF AND LOAD, PROCEED TO TAUTONA MINE DROP OFF AND LOAD.RETURN THE SAME ROUTE.

AOGPGP0120736 2) T.F. JANKIE 7601019083086
 6
 4) not available New OL

4) n

6)

3) 3491 DUKA STREET, WEDELA, RANDFONTEIN, 2499 WEDELA TAXI ASSOCIATION
5) 1 x 15 (Seating) Gazette Number: GPGWR261(NEW APPLICATIONS) (09 Dec 2016)

- 7.1.) Proposed List of Routes
- 7.1.1.) Minibus taxi-type service
- 7.1.1.1. ELANDSRAND GOLD MINE TAXI RANK (Origin), FOCHVILLE MAIN TAXI RANK (Destination) -GPWRDMWETA1913(1001HC1001HD00050429)FROM ELANDSRAND D MINE TAXI RANK, PROCEED AND TURN LEFT INTO BLYVOOR ROAD, PROCEED AND TURN LEFT INTO N12, TURN RIGHT INTO ELANDSFONTEIN/FOCHVILLE ROAD, PROCEED AND TURN RIGHT INTO KOKOSI TOWNSHIP, TURN LEFT INTO BEN SHIBURU STREET, PROCEED INTO KOKOSI TAXI RANK, DROP OFF AND LOAD, RETURN BACK INTO ELANDSFONTEIN/FOCHVILLE ROAD, PROCEED TO ZENEX GARAGE DROP OFF AND LOAD, TURN RIGHT INTO STEYN STREET, TURN LEFT INTO SKOOL STREET, PROCEED INTO FOCHVILLE MAIN TAXI RANK, DROP OFF AND LOAD AND BACK THE SAME ROUTE.
- 7.1.1.2. ELANDSRAND GOLD MINE TAXI RANK (Origin), KHUTSONG EXTENSION 3 MAIN TAXI RANK (NXUMALO STREET) (Destination) - GPWRDMWETA1919(1001HC10000E00050430)FROM ELANDSRAND GOLD MINE MAIN TAXI RANK, LOAD, PROCEED AND TURN LEFT INTO BLYVOOR ROAD, AND TURN RIGHT INTO DEELKRAAL /WELDVERDIEND ROAD, PROCEEED AND TURN LEFT INTO DEELKRAAL MAIN ROAD, DROP - OFF AT DEELKRAAL VILLAGE, PROCEED TO DEELKRAAL MAIN TAXI RANK, DROP OFF AND LOAD, AND RETURN BACK ONTO DEELKRAL/WELVERDIEND ROAD, PROCEED AND TURN RIGHT INTO WELVERDIEND/CARLETONVILLE ROAD AND TURN LEFT INTO SEVENTEENTH AVENUE, TURN RIGHT INTO 15TH AVENUE, TURN LEFT INTO SOMPANNE DRIVE, TURN LEFT INTO NZWANZWA DRIVE, AND PROCEED UP TO EXT 3 TAXI RANK, DROP OFF, PROCEED TO CARLTONVILLE MAIN TAXI RANK, DROP OFF AND LOAD.

RETURN ROUTE, FROM CARLTONVILLE MAIN TAXI RANK, TURN RIGHT INTO OSMIUM STREET, TURN RIGHT INTO KAOLINE STREET, PROCEED AND TURN LEFT INTO DOLLOMITE STREET, TURN RIGHT INTO R501, TURN LEFT INTO BLYVOOR ROAD, PROCEED TO NEW VILLAGE, DROP OFF AND LOAD, PROCEED TO BLYVOOR SPAR DROP OFF AND LOAD, PROCEDD TO ELLANDSRAND MINE, DROP OFF AND LOAD AT MAIN TAXI RANK, PROCEED TO WEDELA ON WEDELA/ELANDSRAND MINE ROAD. ENTER WEDELA AT SECOND AVENUE, TURN RIGHT INTO THIRD AVENUE, TURN LEFT INTO FIRST AVENUE, ENTER THE WEDELA MAIN TAXI RANK

- 7.1.1.3. ELANDSRAND GOLD MINE TAXI RANK (Origin), CARLETONVILLE MAIN TAXI RANK (Destination) -GPWRDMWETA1903(1001HC10000M00050431)FROM ELANDSRAND TAXI RANK, LOAD, PROCEED AND TURN RIGHT INTO BLYVOOR ROAD, DROP OFF AND LOAD AT BLYVOOR SPAR, PROCEED TO NEW VILLAGE, DROP OFF AND LOAD, PROCEED AND PASS BLYVOOR LAERSKOOL AND POST OFFICE, TURN RIGHT INTO R501 TURN LEFT INTO DOLOMITE STREET, TURN RIGHT INTO KAOLIN STREET, TURN LEFT AT OLD OK STORE, TURN RIGHT INTO ONYX DRIVE, PROCEED AND TURN RIGHT INTO CARLTONVILLE MAIN TAXI RANK, DROP OFF AND LOAD AND BACK THE SAME ROUTE.
- 7.1.1.4. WEDELA MAIN TAXI RANK (Origin), CARLETONVILLE MAIN TAXI RANK (Destination) -GPWRDMWETA1902(10000B10000M00050432)FROM WEDELA MAIN TAXI RANK, LOAD PROCEED TO ELANDSRAND, TURN RIGHT INTO BLYVOOR ROAD, DROP OFF AND LOAD, PROCEED PASS BLYVOOR MINES, TURN RIGHT INTO R501 TURN LEFT INTO DOLOMITE STREET, TURN RIGHT INTO KAOLIN STREET, TURN LEFT AT OLD OK STORE, TURN RIGHT INTO ONYX DRIVE, TURN RIGHT INTO CARLTONVILLE MAIN TAXI RANK, DROP OFF AND LOAD AND BACK THE SAME ROUTE
- 7.1.1.5. WEDELA MAIN TAXI RANK (Origin), FOCHVILLE MAIN TAXI RANK (Destination) -GPWRDMWETA1912(10000B1001HD00050433)FROM WEDELA MAIN TAXI RANK, LOAD, PROCEED PASS EXT-3, PROCEED AND TURN LEFT INTO BLYVOOR ROAD, TURN LEFT INTO N12, PROCEED AND TURN RIGHT INTO ELANDSFONTEIN, FOCHVILLE ROAD, PROCEED AND TURN RIGHT INTO KOKOSI TOWNSHIP, TURN LEFT INTO BEN SHIBURU STREET AND PROCEED TO KOKOSI TAXI RANK, DROP OFF, TURN BACK INTO ELANDSFONTEIN AND FOCHVILLE ROAD, PROCEED TO ZENEX GARAGE, DROP OFF AND LOAD, TURN RIGHT INTO STEYN STREET, TURN LEFT INTO SKOOL STREET, PROCEED INTO FOCHVILLE MAIN TAXI RANK, DROP OFF AND LOAD.RETURN THE SAME ROUTE.
- 7.1.1.6. WEDELA MAIN TAXI RANK (Origin), CARLETONVILLE MAIN TAXI RANK (Destination) -GPWRDMWETA1914(10000B10000M00050434)FROM WEDELA MAIN TAXI RANK, LOAD, PROCEED TO SAVUKA MINE, PASS EKHAYELIHLE RESIDENCE, PROCEED AND TURN LEFT INTO R500, DROP OFF AT LESLEY WILLIAMS HOSPITAL, PROCEED INTO ANNAN ROAD, DROP OFF AT 007 SHOPPING COMPLEX, PROCEED TO CARLETON JONES HIGH SCHOOL, PROCEED AND TURN LEFT INTO ONYX DRIVE, TURN LEFT INTO

CARLTONVILLE MAIN TAXI RANK, DROP OFF AND LOAD AND BACK THE SAME ROUTE ALSO ALTERNATIVE TO ROUTE: GPWRDMWETA1902

7.1.1.7. WEDELA MAIN TAXI RANK (Origin), WESTERN DEEP LEVEL MINE TAXI RANK (Destination) -GPWRDMWETA1904(10000B1001HE00050435)FROM WEDELA MAIN TAXI RANK, LOAD, PROCEED TO WESTERN DEEP LEVELS; MPONENG MINE AND SAVUKA MINE, DROP OFF AND LOAD, PROCEED TO EKHAYELIHLE SETTLEMENT, DROP OFF AND LOAD, PROCEED TO TAUTONA MINE DROP OFF AND LOAD.RETURN THE SAME ROUTE.

- 1) AOGPGP0120722 2) KP SEAUTLWENG 8801115348081
- 3) 11282 ORANGE STREET, KAGISO EXT 2, KAGISO, 1754 MUNSIEVILLE TAXI ASSOCIATION

- 4) not available New OL
- 6)

4

5) 1 x 15 (Seating) Gazette Number: GPGWR261(NEW APPLICATIONS) (09 Dec 2016)

- 7.1.) Proposed List of Routes
- 7.1.1.) Minibus taxi-type service
- 7.1.1.1. KRUGERSDORP STATION MAIN TAXI RANK (Origin), RANDFONTEIN STATION MAIN TAXI RANK (Destination) -GPWRDMMTA1402(1000CE1001G110050515)FROM KRUGERDORP STATION MAIN TAXI RANK, LOAD, TURN LEFT INTO GEORGE NORTON STREET, TURN RIGHT INTO MONUMENT STREET, TURN RIGHT INTO MAIN REEF ROAD, PROCEED AND TURN RIGHT INTO STATION STREET AT HOMELAKE STATION, PROCEED ALONG STATION STREET UNTIL YOU TURN RIGHT INTO SUTHERLAND STREET. PROCEED TO RANDFONTEIN STATION MAIN TAXI RANK, DROP OFF AND LOAD. RETURN THE SAME ROUTE FIRST PICK UP FROM EXCEL GARAGE ALONG THE R28 ON FORWARD TRIP, ON RETURN TRIP FIRST PICK FROM ROAD HOUSE ON MAIN REEF ROAD.
- 7.1.1.2. KRUGERSDORP STATION MAIN TAXI RANK (Origin), LENASIA STATION MAIN TAXI RANK (Destination) -GPWRDMMTA1406(1000CE1001HJ10050516)FROM KRUGERSDORP MAIN STATION TAXI RANK, LOAD, TURN RIGHT INTO MARKET STREET, PROCEED AND TURN RIGHT INTO LUIPARD STREET, TURN RIGHT INTO K14, TURN LEFT INTO M14, PROCEED AND TURN RIGHT INTO R558, PROCEED AND TURN RIGHT INTO IMPALA ROAD, PROCEED AND CROSS THE RAILWAY LINE, TURN RIGHT INTO LENASIA DRIVE, TURN LEFT INTO RAIWAY STREET, TURN LEFT INTO ROSE STREET AND ENTER LENASIA STATION MAIN TAXI RANK, DROP OFF AND LOAD.

RETURN THE SAME ROUTE. NO PICK-UPS AND DROP-OFFS

7.1.1.3. KRUGERSDORP STATION MAIN TAXI RANK (Origin), PARK CITY MAIN TAXI RANK (Johannesburg) (Destination) -GPWRDMMTA1404(1001GA1000Z710050517)FROM KRUGERSDORP STATION MAIN TAXI RANK, LOAD, TURN RIGHT INTO GEORGE NORTON STREET, TURN RIGHT INTO MARKET STREET, TURN RIGHT INTO LUIPAARD STREET, PROCEED TO COMMISSIONER STREET, TURN LEFT INTO BARRAT ROAD, TURN RIGHT INTO ONDEKKERS ROAD, PROCEED AND JOIN SMITH STREET IN BRAAMFONTEIN, TURN RIGHT INTO HARRISON STREET, TURN LEFT INTO DEVILLIERS STREET PROCEED AND TURN LEFT INTO WANDERERS STREET AND TURN LEFT AGAIN INTO JOHANNESBURG PARK CITY MAIN TAXI RANK, DROP OFF AND LOAD. RETURN:

FROM PARK CITY RANK TURN RIGHT INTO RISSIK, TURN LEFT INTO WOLMARANS, PROCEED AND JOIN ODERKKERS AND FROM THERE JOIN THE SAME ROUTE AS FOLLOWED TO JHB, BACK TO KRUGERSDORP MAIN STATION.

PICK UP ONLY AFTER CROSSING NORTON STREET IN ROODEPOORT. NO PICK-UPS ON FORWARD TRIP.

7.1.1.4. KRUGERSDORP STATION MAIN TAXI RANK (Origin), WESTGATE SHOPPING MALL MAIN TAXI RANK (Destination) - GPWRDMMTA1412(1000CE1001GC10050518)FROM KRUGERSDORP STATION MAIN TAXI RANK, LOAD, TURN RIGHT INTO GEORGE NORTON STREET, TURN RIGHT INTO MARKET STREET, TURN RIGHT INTO LUIPAARD STREET, PROCEED TO COMMISSIONER STREET, TURN LEFT INTO BARRAT ROAD, TURN RIGHT INTO ONDEKKERS ROAD, PROCEED AND TURN RIGHT INTO BONNY-DOONE STREET, PROCEED ALONG RAILWAY LINE, TURN LEFT INTO THE WESTGATE MALL MAIN TAXI RANK, DROP OFF AND LOAD.

RETURN USING SAME ROUTE BACK TO KRUGERSDORP.

7.1.1.5. KRUGERSDORP STATION MAIN TAXI RANK (Origin), BOSMONT STATION TAXI RANK IN PRETORIA (Destination) -GPWRDMMTS1401(1000CE1001HP00050519)FROM KRUGERSDORP STATION MAIN TAXI RANK, LOAD, TURN RIGHT AND ENTER MARKET STREET, PROCEED AND TURN LEFT INTO PARDEKRAAL ROAD, PROCEED INTO R28, PROCEED AND JOIN N14, PROCEED UNTIL YOU ENTER BEN SCHOEMAN STREET, ENTER PRETORIA AT C-MAXIMUM PRISON ON POTGIETER STREET, TURN RIGHT INTO JACOB MAREE STREET, ENTER BOSMAN STREET MAIN TAXI RANK, DROP OFF AND LOAD.

ALTENATIVELY, FROM POTGIETER STREET, TURN LEFT INTO PROES STREET, TURN LEFT INTO JERUSALEM STREET AND PROCEED TO MARABASTAD TAXI RANK, OFFLOAD ONLY AND RETURN BACK TO BOSMONT STATION MAIN TAXI RANK. LOAD

RETURN BACK THE SAME ROUTE TO KRUGERSDORP STATION MAIN TAXI RANK

7.1.1.6. MUNSIEVILLE POLICE STATION MAIN TAXI RANK (Origin), WITPOORTJIE STATION MAIN TAXI RANK (Destination) - GPWRDMMTA1408(1001HK1001HO00050520)FROM MUNSIEVILLE POLICE STATION MAIN TAXI RANK, LOAD TURN LEFT INTO MOGOPANE STREET, PROCEED AND TURN LEFT INTO ROBERTBROOM DRIVE, TURN LEFT INTO CECIL KNIGHT STREET, TURN LEFT AND JOIN VILJOEN STREET, PROCEED TO VOORTREKKER DRIVE, PASS SILVER FIELD SHOPPING CENTER, TURN LEFT INTO THE WITPOORTJIE STATION. DROP OFF AND LOAD.

RETURN USING THE SAME ROUTE BACK TO MUNSIEVILLE

- 7.1.1.7. MUNSIEVILLE POLICE STATION MAIN TAXI RANK (Origin), DELPORT TRAFFIC DEPARTMENT (Destination) -GPWRDMMTA1410(1001HK1001HN00050521)FROM MUNSIEVILLE POLICE STATION MAIN TAXI RANK, LOAD, TURN LEFT INTO MOKGATLE STREET, TURN LEFT INTO GOPANE STREET, TURN RIGHT INTO ROBERTBROOM DRIVE, TURN LEFT INTO MOORKROFT ROAD, TURN RIGHT INTO RUSTERNBURG ROAD, PROCEED AND TURN RIGHT INTO WHEELER STREET, TURN RIGHT TOWARDS DELPORT TRAFFIC DEPARTMENT, MAKE A U-TURN, DROP OFF AND PICK UP AND RETURN USING THE SAME ROUTE.
- 7.1.1.8. MUNSIEVILLE POLICE STATION MAIN TAXI RANK (Origin), MAGALIESBURG BP GARAGE TEMPORARY ALLOCATED TAXI RANK (Destination) - GPWRDMMTA1411(1001HK1001HL00050522)FROM MUNSIEVILLE POLICE STATION MAIN TAXI RANK, LOAD, TURN LEFT INTO MOKGATLE STREET, TURN LEFT INTO GOPANE STREET, TURN RIGHT INTO ROBERTBROOM DRIVE, PROCEED TO T-JUNCTION AND TURN RIGHT INTO RUSTERNBURG ROAD, PROCEED INTO MAGALIESBURG BP GARAGE TEMPORARY ALLOCATED TAXI RANK, DROP OFF AND LOAD. RETURN USING THE SAME ROUTE.
- 7.1.1.9. MUNSIEVILLE POLICE STATION MAIN TAXI RANK (Origin), LERATONG HOSPITAL MAIN TAXI RANK (Destination) -GPWRDMMTA1405(1001HK1001FB00050523)FROM MUNSIEVILLE POLICE STATION TAXI RANK, LOAD, TURN LEFT INTO MOKGATLE STREET, TURN LEFT INTO GOPANE STREET, TURN LEFT INTO ROBERTBROOM DRIVE, TURN RIGHT INTO STERKFONTEIN ROAD, TURN LEFT INTO PRESIDENT STREET, TURN RIGHT INTO KRUGER STREET, TURN LEFT INTO COMMISSIONER STREET, PROCEED STRAIGHT AND JOIN MAIN REEF ROAD, TURN RIGHT INTO LUISHAM STREET, PROCEED AND JOIN ADCOCK ROAD, PROCEED AND TURN RIGHT INTO LERATONG HOSPITAL MAIN TAXI RANK, DROP OFF AND LOAD.

RETURN THE SAME ROUTE. NO PICK UPS NO DROP OFFS.

7.1.1.1 MUNSIEVILLE POLICE STATION MAIN TAXI RANK (Origin), KRUGERSDORP STATION MAIN TAXI RANK (Destination) - GPWRDMMTA1409(1001HK1000CE00050524)FROM MUNSINVILLE POLICE STATION MAIN TAXI RANK, TURN LEFT INTO MOKGATLE STREET, TURN LEFT INTO GOPANE STREET, TURN LEFT INTO ROBERTBROOM DRIVE, TURN RIGHT INTO STERKFONTEIN ROAD, TURN LEFT INTO FOUNTEIN STREET, TURN LEFT INTO PRETORIA STREET MAIN RANK, DROP OFF, PROCEED AND TURN RIGHT INTO KRUGER STREET, PROCEED TO KRUGERSDORP STATION TAXI RANK, DROP OFF AND LOAD.

ALTENATIVELY: TURN RIGHT INTO VAN RIEBEEK STREET, TURN LEFT INTO COMMISSIONER STREET, TURN RIGHT INTO MUNSIE AVENUE, TURN LEFT INTO LUIPARD STREET, TURN RIGHT INTO KRUGER STREET AND PROCEED TO KRUGERSDORP STATION MAIN TAXI RANK, DROP OFF AND LOAD

RETURN ON THE SAME ROUTE PICK UP AND DROP OFF ALL THE WAY.

1) AOGPGP0120723 2) KP SEAUTLWENG 8801115348081 0	 11282 ORANGE STREET, KAGISO EXT 2, KAGISO, 1754 MUNSIEVILLE TAXI ASSOCIATION
4) not available New OL	5) 1 x 15 (Seating)
6)	Gazette Number: GPGWR261(NEW APPLICATIONS) (09 Dec 2016)

7.1.) Proposed List of Routes

7.1.1.) Minibus taxi-type service

7.1.1.1. KRUGERSDORP STATION MAIN TAXI RANK (Origin), RANDFONTEIN STATION MAIN TAXI RANK (Destination) -GPWRDMMTA1402(1000CE1001G110050515)FROM KRUGERDORP STATION MAIN TAXI RANK, LOAD, TURN LEFT INTO GEORGE NORTON STREET, TURN RIGHT INTO MONUMENT STREET, TURN RIGHT INTO MAIN REEF ROAD, PROCEED AND TURN RIGHT INTO STATION STREET AT HOMELAKE STATION, PROCEED ALONG STATION STREET UNTIL YOU TURN RIGHT INTO SUTHERLAND STREET. PROCEED TO RANDFONTEIN STATION MAIN TAXI RANK, DROP OFF AND LOAD. RETURN THE SAME ROUTE FIRST PICK UP FROM EXCEL GARAGE ALONG THE R28 ON FORWARD TRIP, ON RETURN TRIP FIRST PICK FROM ROAD HOUSE ON MAIN REEF ROAD.

7.1.1.2. KRUGERSDORP STATION MAIN TAXI RANK (Origin), LENASIA STATION MAIN TAXI RANK (Destination) -GPWRDMMTA1406(1000CE1001HJ10050516)FROM KRUGERSDORP MAIN STATION TAXI RANK, LOAD, TURN RIGHT INTO MARKET STREET, PROCEED AND TURN RIGHT INTO LUIPARD STREET, TURN RIGHT INTO K14, TURN LEFT INTO M14, PROCEED AND TURN RIGHT INTO R558, PROCEED AND TURN RIGHT INTO IMPALA ROAD, PROCEED AND CROSS THE RAILWAY LINE, TURN RIGHT INTO LENASIA DRIVE, TURN LEFT INTO RAIWAY STREET, TURN LEFT INTO ROSE STREET AND ENTER LENASIA STATION MAIN TAXI RANK, DROP OFF AND LOAD.

RETURN THE SAME ROUTE. NO PICK-UPS AND DROP-OFFS

7.1.1.3. KRUGERSDORP STATION MAIN TAXI RANK (Origin), PARK CITY MAIN TAXI RANK (Johannesburg) (Destination) -GPWRDMMTA1404(1001GA1000Z710050517)FROM KRUGERSDORP STATION MAIN TAXI RANK, LOAD, TURN RIGHT INTO GEORGE NORTON STREET, TURN RIGHT INTO MARKET STREET, TURN RIGHT INTO LUIPAARD STREET, PROCEED TO COMMISSIONER STREET, TURN LEFT INTO BARRAT ROAD, TURN RIGHT INTO ONDEKKERS ROAD, PROCEED AND JOIN SMITH STREET IN BRAAMFONTEIN, TURN RIGHT INTO HARRISON STREET, TURN LEFT INTO DEVILLIERS STREET PROCEED AND TURN LEFT INTO WANDERERS STREET AND TURN LEFT AGAIN INTO JOHANNESBURG PARK CITY MAIN TAXI RANK, DROP OFF AND LOAD. RETURN:

FROM PARK CITY RANK TURN RIGHT INTO RISSIK, TURN LEFT INTO WOLMARANS, PROCEED AND JOIN ODERKKERS AND FROM THERE JOIN THE SAME ROUTE AS FOLLOWED TO JHB, BACK TO KRUGERSDORP MAIN STATION.

PICK UP ONLY AFTER CROSSING NORTON STREET IN ROODEPOORT. NO PICK-UPS ON FORWARD TRIP.

7.1.1.4. KRUGERSDORP STATION MAIN TAXI RANK (Origin), WESTGATE SHOPPING MALL MAIN TAXI RANK (Destination) - GPWRDMMTA1412(1000CE1001GC10050518)FROM KRUGERSDORP STATION MAIN TAXI RANK, LOAD, TURN RIGHT INTO GEORGE NORTON STREET, TURN RIGHT INTO MARKET STREET, TURN RIGHT INTO LUIPAARD STREET, PROCEED TO COMMISSIONER STREET, TURN LEFT INTO BARRAT ROAD, TURN RIGHT INTO ONDEKKERS ROAD, PROCEED AND TURN RIGHT INTO BONNY-DOONE STREET, PROCEED ALONG RAILWAY LINE, TURN LEFT INTO THE WESTGATE MALL MAIN TAXI RANK, DROP OFF AND LOAD.

RETURN USING SAME ROUTE BACK TO KRUGERSDORP.

7.1.1.5. KRUGERSDORP STATION MAIN TAXI RANK (Origin), BOSMONT STATION TAXI RANK IN PRETORIA (Destination) -GPWRDMMTS1401(1000CE1001HP00050519)FROM KRUGERSDORP STATION MAIN TAXI RANK, LOAD, TURN RIGHT AND ENTER MARKET STREET, PROCEED AND TURN LEFT INTO PARDEKRAAL ROAD, PROCEED INTO R28, PROCEED AND JOIN N14, PROCEED UNTIL YOU ENTER BEN SCHOEMAN STREET, ENTER PRETORIA AT C-MAXIMUM PRISON ON POTGIETER STREET, TURN RIGHT INTO JACOB MAREE STREET, ENTER BOSMAN STREET MAIN TAXI RANK, DROP OFF AND LOAD.

ALTENATIVELY, FROM POTGIETER STREET, TURN LEFT INTO PROES STREET, TURN LEFT INTO JERUSALEM STREET AND PROCEED TO MARABASTAD TAXI RANK, OFFLOAD ONLY AND RETURN BACK TO BOSMONT STATION MAIN TAXI RANK. LOAD

RETURN BACK THE SAME ROUTE TO KRUGERSDORP STATION MAIN TAXI RANK

7.1.1.6. MUNSIEVILLE POLICE STATION MAIN TAXI RANK (Origin), WITPOORTJIE STATION MAIN TAXI RANK (Destination) - GPWRDMMTA1408(1001HK1001H000050520)FROM MUNSIEVILLE POLICE STATION MAIN TAXI RANK, LOAD TURN LEFT INTO MOGOPANE STREET, PROCEED AND TURN LEFT INTO ROBERTBROOM DRIVE, TURN LEFT INTO CECIL KNIGHT STREET, TURN LEFT AND JOIN VILJOEN STREET, PROCEED TO VOORTREKKER DRIVE, PASS SILVER FIELD SHOPPING CENTER, TURN LEFT INTO THE WITPOORTJIE STATION. DROP OFF AND LOAD.

RETURN USING THE SAME ROUTE BACK TO MUNSIEVILLE

7.1.1.7. MUNSIEVILLE POLICE STATION MAIN TAXI RANK (Origin), DELPORT TRAFFIC DEPARTMENT (Destination) -GPWRDMMTA1410(1001HK1001HN00050521)FROM MUNSIEVILLE POLICE STATION MAIN TAXI RANK, LOAD, TURN LEFT INTO MOKGATLE STREET, TURN LEFT INTO GOPANE STREET, TURN RIGHT INTO ROBERTBROOM DRIVE, TURN LEFT INTO MOORKROFT ROAD, TURN RIGHT INTO RUSTERNBURG ROAD, PROCEED AND TURN RIGHT INTO WHEELER STREET, TURN RIGHT TOWARDS DELPORT TRAFFIC DEPARTMENT, MAKE A U-TURN, DROP OFF AND PICK UP AND RETURN USING THE SAME ROUTE.

- 7.1.1.8. MUNSIEVILLE POLICE STATION MAIN TAXI RANK (Origin), MAGALIESBURG BP GARAGE TEMPORARY ALLOCATED TAXI RANK (Destination) - GPWRDMMTA1411(1001HK1001HL00050522)FROM MUNSIEVILLE POLICE STATION MAIN TAXI RANK, LOAD, TURN LEFT INTO MOKGATLE STREET, TURN LEFT INTO GOPANE STREET, TURN RIGHT INTO ROBERTBROOM DRIVE, PROCEED TO T-JUNCTION AND TURN RIGHT INTO RUSTERNBURG ROAD, PROCEED INTO MAGALIESBURG BP GARAGE TEMPORARY ALLOCATED TAXI RANK, DROP OFF AND LOAD. RETURN USING THE SAME ROUTE.
- 7.1.1.9. MUNSIEVILLE POLICE STATION MAIN TAXI RANK (Origin), LERATONG HOSPITAL MAIN TAXI RANK (Destination) -GPWRDMMTA1405(1001HK1001FB00050523)FROM MUNSIEVILLE POLICE STATION TAXI RANK, LOAD, TURN LEFT INTO MOKGATLE STREET, TURN LEFT INTO GOPANE STREET, TURN LEFT INTO ROBERTBROOM DRIVE, TURN RIGHT INTO STERKFONTEIN ROAD, TURN LEFT INTO PRESIDENT STREET, TURN RIGHT INTO KRUGER STREET, TURN LEFT INTO COMMISSIONER STREET, PROCEED STRAIGHT AND JOIN MAIN REEF ROAD, TURN RIGHT INTO LUISHAM STREET, PROCEED AND JOIN ADCOCK ROAD, PROCEED AND TURN RIGHT INTO LERATONG HOSPITAL MAIN TAXI RANK, DROP OFF AND LOAD.

RETURN THE SAME ROUTE. NO PICK UPS NO DROP OFFS.

7.1.1.1 MUNSIEVILLE POLICE STATION MAIN TAXI RANK (Origin), KRUGERSDORP STATION MAIN TAXI RANK (Destination) - GPWRDMMTA1409(1001HK1000CE00050524)FROM MUNSINVILLE POLICE STATION MAIN TAXI RANK, TURN LEFT INTO MOKGATLE STREET, TURN LEFT INTO GOPANE STREET, TURN LEFT INTO ROBERTBROOM DRIVE, TURN RIGHT INTO STERKFONTEIN ROAD, TURN LEFT INTO FOUNTEIN STREET, TURN LEFT INTO PRETORIA STREET MAIN RANK, DROP OFF, PROCEED AND TURN RIGHT INTO KRUGER STREET, PROCEED TO KRUGERSDORP STATION TAXI RANK, DROP OFF AND LOAD.

ALTENATIVELY: TURN RIGHT INTO VAN RIEBEEK STREET, TURN LEFT INTO COMMISSIONER STREET, TURN RIGHT INTO MUNSIE AVENUE, TURN LEFT INTO LUIPARD STREET, TURN RIGHT INTO KRUGER STREET AND PROCEED TO KRUGERSDORP STATION MAIN TAXI RANK, DROP OFF AND LOAD

RETURN ON THE SAME ROUTE PICK UP AND DROP OFF ALL THE WAY.

1) AOGPGP0120723 2) M S TSHITE 5102265562081 1	3) 418MONSIWA STREET, MUNSIEVILLE, KRUGERSDORP, 1739 MUNSIEVILLE TAXI ASSOCIATION
4) not available New OL 6)	5) 1 x 15 (Seating) Gazette Number: GPGWR261(NEW APPLICATIONS) (09 Dec 2016)

7.1.) Proposed List of Routes

7.1.1.) Minibus taxi-type service

- 7.1.1.1. KRUGERSDORP STATION MAIN TAXI RANK (Origin), RANDFONTEIN STATION MAIN TAXI RANK (Destination) -GPWRDMMTA1402(1000CE1001G110050515)FROM KRUGERDORP STATION MAIN TAXI RANK, LOAD, TURN LEFT INTO GEORGE NORTON STREET, TURN RIGHT INTO MONUMENT STREET, TURN RIGHT INTO MAIN REEF ROAD, PROCEED AND TURN RIGHT INTO STATION STREET AT HOMELAKE STATION, PROCEED ALONG STATION STREET UNTIL YOU TURN RIGHT INTO SUTHERLAND STREET. PROCEED TO RANDFONTEIN STATION MAIN TAXI RANK, DROP OFF AND LOAD. RETURN THE SAME ROUTE FIRST PICK UP FROM EXCEL GARAGE ALONG THE R28 ON FORWARD TRIP, ON RETURN TRIP FIRST PICK FROM ROAD HOUSE ON MAIN REEF ROAD.
- 7.1.1.2. KRUGERSDORP STATION MAIN TAXI RANK (Origin), LENASIA STATION MAIN TAXI RANK (Destination) -GPWRDMMTA1406(1000CE1001HJ10050516)FROM KRUGERSDORP MAIN STATION TAXI RANK, LOAD, TURN RIGHT INTO MARKET STREET, PROCEED AND TURN RIGHT INTO LUIPARD STREET, TURN RIGHT INTO K14, TURN LEFT INTO M14, PROCEED AND TURN RIGHT INTO R558, PROCEED AND TURN RIGHT INTO IMPALA ROAD, PROCEED AND CROSS THE RAILWAY LINE, TURN RIGHT INTO LENASIA DRIVE, TURN LEFT INTO RAIWAY STREET, TURN LEFT INTO ROSE STREET AND ENTER LENASIA STATION MAIN TAXI RANK, DROP OFF AND LOAD.

RETURN THE SAME ROUTE. NO PICK-UPS AND DROP-OFFS 7.1.1.3. KRUGERSDORP STATION MAIN TAXI RANK (Origin), PARK CITY MAIN TAXI RANK (Johannesburg) (Destination) -GPWRDMMTA1404(1001GA1000Z710050517)FROM KRUGERSDORP STATION MAIN TAXI RANK, LOAD, TURN RIGHT INTO GEORGE NORTON STREET, TURN RIGHT INTO MARKET STREET, TURN RIGHT INTO LUIPAARD STREET, PROCEED TO COMMISSIONER STREET, TURN LEFT INTO BARRAT ROAD, TURN RIGHT INTO ONDEKKERS ROAD, PROCEED AND JOIN SMITH STREET IN BRAAMFONTEIN, TURN RIGHT INTO HARRISON STREET, TURN LEFT INTO DEVILLIERS STREET PROCEED AND TURN LEFT INTO WANDERERS STREET AND TURN LEFT AGAIN INTO JOHANNESBURG PARK CITY MAIN TAXI RANK, DROP OFF AND LOAD. RETURN:

FROM PARK CITY RANK TURN RIGHT INTO RISSIK, TURN LEFT INTO WOLMARANS, PROCEED AND JOIN ODERKKERS AND FROM THERE JOIN THE SAME ROUTE AS FOLLOWED TO JHB, BACK TO KRUGERSDORP MAIN STATION.

PICK UP ONLY AFTER CROSSING NORTON STREET IN ROODEPOORT. NO PICK-UPS ON FORWARD TRIP.

7.1.1.4. KRUGERSDORP STATION MAIN TAXI RANK (Origin), WESTGATE SHOPPING MALL MAIN TAXI RANK (Destination) - GPWRDMMTA1412(1000CE1001GC10050518)FROM KRUGERSDORP STATION MAIN TAXI RANK, LOAD, TURN RIGHT INTO GEORGE NORTON STREET, TURN RIGHT INTO MARKET STREET, TURN RIGHT INTO LUIPAARD STREET, PROCEED TO COMMISSIONER STREET, TURN LEFT INTO BARRAT ROAD, TURN RIGHT INTO ONDEKKERS ROAD, PROCEED AND TURN RIGHT INTO BONNY-DOONE STREET, PROCEED ALONG RAILWAY LINE, TURN LEFT INTO THE WESTGATE MALL MAIN TAXI RANK, DROP OFF AND LOAD.

RETURN USING SAME ROUTE BACK TO KRUGERSDORP.

7.1.1.5. KRUGERSDORP STATION MAIN TAXI RANK (Origin), BOSMONT STATION TAXI RANK IN PRETORIA (Destination) -GPWRDMMTS1401(1000CE1001HP00050519)FROM KRUGERSDORP STATION MAIN TAXI RANK, LOAD, TURN RIGHT AND ENTER MARKET STREET, PROCEED AND TURN LEFT INTO PARDEKRAAL ROAD, PROCEED INTO R28, PROCEED AND JOIN N14, PROCEED UNTIL YOU ENTER BEN SCHOEMAN STREET, ENTER PRETORIA AT C-MAXIMUM PRISON ON POTGIETER STREET, TURN RIGHT INTO JACOB MAREE STREET, ENTER BOSMAN STREET MAIN TAXI RANK, DROP OFF AND LOAD.

ALTENATIVELY, FROM POTGIETER STREET, TURN LEFT INTO PROES STREET, TURN LEFT INTO JERUSALEM STREET AND PROCEED TO MARABASTAD TAXI RANK, OFFLOAD ONLY AND RETURN BACK TO BOSMONT STATION MAIN TAXI RANK. LOAD

RETURN BACK THE SAME ROUTE TO KRUGERSDORP STATION MAIN TAXI RANK

7.1.1.6. MUNSIEVILLE POLICE STATION MAIN TAXI RANK (Origin), WITPOORTJIE STATION MAIN TAXI RANK (Destination) - GPWRDMMTA1408(1001HK1001HO00050520)FROM MUNSIEVILLE POLICE STATION MAIN TAXI RANK, LOAD TURN LEFT INTO MOGOPANE STREET, PROCEED AND TURN LEFT INTO ROBERTBROOM DRIVE, TURN LEFT INTO CECIL KNIGHT STREET, TURN LEFT AND JOIN VILJOEN STREET, PROCEED TO VOORTREKKER DRIVE, PASS SILVER FIELD SHOPPING CENTER, TURN LEFT INTO THE WITPOORTJIE STATION. DROP OFF AND LOAD.

RETURN USING THE SAME ROUTE BACK TO MUNSIEVILLE

- 7.1.1.7. MUNSIEVILLE POLICE STATION MAIN TAXI RANK (Origin), DELPORT TRAFFIC DEPARTMENT (Destination) -GPWRDMMTA1410(1001HK1001HN00050521)FROM MUNSIEVILLE POLICE STATION MAIN TAXI RANK, LOAD, TURN LEFT INTO MOKGATLE STREET, TURN LEFT INTO GOPANE STREET, TURN RIGHT INTO ROBERTBROOM DRIVE, TURN LEFT INTO MOORKROFT ROAD, TURN RIGHT INTO RUSTERNBURG ROAD, PROCEED AND TURN RIGHT INTO WHEELER STREET, TURN RIGHT TOWARDS DELPORT TRAFFIC DEPARTMENT, MAKE A U-TURN, DROP OFF AND PICK UP AND RETURN USING THE SAME ROUTE.
- 7.1.1.8. MUNSIEVILLE POLICE STATION MAIN TAXI RANK (Origin), MAGALIESBURG BP GARAGE TEMPORARY ALLOCATED TAXI RANK (Destination) - GPWRDMMTA1411(1001HK1001HL00050522)FROM MUNSIEVILLE POLICE STATION MAIN TAXI RANK, LOAD, TURN LEFT INTO MOKGATLE STREET, TURN LEFT INTO GOPANE STREET, TURN RIGHT INTO ROBERTBROOM DRIVE, PROCEED TO T-JUNCTION AND TURN RIGHT INTO RUSTERNBURG ROAD, PROCEED INTO MAGALIESBURG BP GARAGE TEMPORARY ALLOCATED TAXI RANK, DROP OFF AND LOAD. RETURN USING THE SAME ROUTE.
- 7.1.1.9. MUNSIEVILLE POLICE STATION MAIN TAXI RANK (Origin), LERATONG HOSPITAL MAIN TAXI RANK (Destination) -GPWRDMMTA1405(1001HK1001FB00050523)FROM MUNSIEVILLE POLICE STATION TAXI RANK, LOAD, TURN LEFT INTO MOKGATLE STREET, TURN LEFT INTO GOPANE STREET, TURN LEFT INTO ROBERTBROOM DRIVE, TURN RIGHT INTO STERKFONTEIN ROAD, TURN LEFT INTO PRESIDENT STREET, TURN RIGHT INTO KRUGER STREET, TURN LEFT INTO COMMISSIONER STREET, PROCEED STRAIGHT AND JOIN MAIN REEF ROAD, TURN RIGHT INTO LUISHAM STREET, PROCEED AND JOIN ADCOCK ROAD, PROCEED AND TURN RIGHT INTO

LERATONG HOSPITAL MAIN TAXI RANK, DROP OFF AND LOAD.

RETURN THE SAME ROUTE. NO PICK UPS NO DROP OFFS.

7.1.1.1 MUNSIEVILLE POLICE STATION MAIN TAXI RANK (Origin), KRUGERSDORP STATION MAIN TAXI RANK (Destination) - GPWRDMMTA1409(1001HK1000CE00050524)FROM MUNSINVILLE POLICE STATION MAIN TAXI RANK, TURN LEFT INTO MOKGATLE STREET, TURN LEFT INTO GOPANE STREET, TURN LEFT INTO ROBERTBROOM DRIVE, TURN RIGHT INTO STERKFONTEIN ROAD, TURN LEFT INTO FOUNTEIN STREET, TURN LEFT INTO PRETORIA STREET MAIN RANK, DROP OFF, PROCEED AND TURN RIGHT INTO KRUGER STREET, PROCEED TO KRUGERSDORP STATION TAXI RANK, DROP OFF AND LOAD.

ALTENATIVELY: TURN RIGHT INTO VAN RIEBEEK STREET, TURN LEFT INTO COMMISSIONER STREET, TURN RIGHT INTO MUNSIE AVENUE, TURN LEFT INTO LUIPARD STREET, TURN RIGHT INTO KRUGER STREET AND PROCEED TO KRUGERSDORP STATION MAIN TAXI RANK, DROP OFF AND LOAD

RETURN ON THE SAME ROUTE PICK UP AND DROP OFF ALL THE WAY.

1) AOGPGP0120723 2) KP SEAUTLWENG 88	01115348081 3) 11282 ORANGE STREET, KAGISO EXT 2, KAGISO,
5	1754 MUNSIEVILLE TAXI ASSOCIATION
 4) not available New OL 6) 	5) 1 x 15 (Seating) Gazette Number: GPGWR261(NEW APPLICATIONS) (09 Dec 2016)

- 7.1.) Proposed List of Routes
- 7.1.1.) Minibus taxi-type service
- 7.1.1.1. KRUGERSDORP STATION MAIN TAXI RANK (Origin), RANDFONTEIN STATION MAIN TAXI RANK (Destination) -GPWRDMMTA1402(1000CE1001G110050515)FROM KRUGERDORP STATION MAIN TAXI RANK, LOAD, TURN LEFT INTO GEORGE NORTON STREET, TURN RIGHT INTO MONUMENT STREET, TURN RIGHT INTO MAIN REEF ROAD, PROCEED AND TURN RIGHT INTO STATION STREET AT HOMELAKE STATION, PROCEED ALONG STATION STREET UNTIL YOU TURN RIGHT INTO SUTHERLAND STREET. PROCEED TO RANDFONTEIN STATION MAIN TAXI RANK, DROP OFF AND LOAD. RETURN THE SAME ROUTE FIRST PICK UP FROM EXCEL GARAGE ALONG THE R28 ON FORWARD TRIP, ON RETURN TRIP FIRST PICK FROM ROAD HOUSE ON MAIN REEF ROAD.
- 7.1.1.2. KRUGERSDORP STATION MAIN TAXI RANK (Origin), LENASIA STATION MAIN TAXI RANK (Destination) -GPWRDMMTA1406(1000CE1001HJ10050516)FROM KRUGERSDORP MAIN STATION TAXI RANK, LOAD, TURN RIGHT INTO MARKET STREET, PROCEED AND TURN RIGHT INTO LUIPARD STREET, TURN RIGHT INTO K14, TURN LEFT INTO M14, PROCEED AND TURN RIGHT INTO R558, PROCEED AND TURN RIGHT INTO IMPALA ROAD, PROCEED AND CROSS THE RAILWAY LINE, TURN RIGHT INTO LENASIA DRIVE, TURN LEFT INTO RAIWAY STREET, TURN LEFT INTO ROSE STREET AND ENTER LENASIA STATION MAIN TAXI RANK, DROP OFF AND LOAD.

RETURN THE SAME ROUTE. NO PICK-UPS AND DROP-OFFS

7.1.1.3. KRUGERSDORP STATION MAIN TAXI RANK (Origin), PARK CITY MAIN TAXI RANK (Johannesburg) (Destination) -GPWRDMMTA1404(1001GA1000Z710050517)FROM KRUGERSDORP STATION MAIN TAXI RANK, LOAD, TURN RIGHT INTO GEORGE NORTON STREET, TURN RIGHT INTO MARKET STREET, TURN RIGHT INTO LUIPAARD STREET, PROCEED TO COMMISSIONER STREET, TURN LEFT INTO BARRAT ROAD, TURN RIGHT INTO ONDEKKERS ROAD, PROCEED AND JOIN SMITH STREET IN BRAAMFONTEIN, TURN RIGHT INTO HARRISON STREET, TURN LEFT INTO DEVILLIERS STREET PROCEED AND TURN LEFT INTO WANDERERS STREET AND TURN LEFT AGAIN INTO JOHANNESBURG PARK CITY MAIN TAXI RANK, DROP OFF AND LOAD. RETURN: FROM PARK CITY RANK TURN RIGHT INTO RISSIK, TURN LEFT INTO WOLMARANS, PROCEED AND JOIN

ODERKKERS AND FROM THERE JOIN THE SAME ROUTE AS FOLLOWED TO JHB, BACK TO KRUGERSDORP MAIN STATION.

PICK UP ONLY AFTER CROSSING NORTON STREET IN ROODEPOORT. NO PICK-UPS ON FORWARD TRIP.

7.1.1.4. KRUGERSDORP STATION MAIN TAXI RANK (Origin), WESTGATE SHOPPING MALL MAIN TAXI RANK (Destination) - GPWRDMMTA1412(1000CE1001GC10050518)FROM KRUGERSDORP STATION MAIN TAXI RANK, LOAD, TURN RIGHT INTO GEORGE NORTON STREET, TURN RIGHT INTO MARKET STREET, TURN RIGHT INTO LUIPAARD STREET, PROCEED TO COMMISSIONER STREET, TURN LEFT INTO BARRAT ROAD, TURN RIGHT INTO ONDEKKERS ROAD, PROCEED AND TURN RIGHT INTO BONNY-DOONE STREET, PROCEED ALONG RAILWAY LINE, TURN LEFT INTO THE WESTGATE MALL MAIN TAXI RANK, DROP OFF AND LOAD.

RETURN USING SAME ROUTE BACK TO KRUGERSDORP.

7.1.1.5. KRUGERSDORP STATION MAIN TAXI RANK (Origin), BOSMONT STATION TAXI RANK IN PRETORIA (Destination) -GPWRDMMTS1401(1000CE1001HP00050519)FROM KRUGERSDORP STATION MAIN TAXI RANK, LOAD, TURN RIGHT AND ENTER MARKET STREET, PROCEED AND TURN LEFT INTO PARDEKRAAL ROAD, PROCEED INTO R28, PROCEED AND JOIN N14, PROCEED UNTIL YOU ENTER BEN SCHOEMAN STREET, ENTER PRETORIA AT C-MAXIMUM PRISON ON POTGIETER STREET, TURN RIGHT INTO JACOB MAREE STREET, ENTER BOSMAN STREET MAIN TAXI RANK, DROP OFF AND LOAD.

ALTENATIVELY, FROM POTGIETER STREET, TURN LEFT INTO PROES STREET, TURN LEFT INTO JERUSALEM STREET AND PROCEED TO MARABASTAD TAXI RANK, OFFLOAD ONLY AND RETURN BACK TO BOSMONT STATION MAIN TAXI RANK. LOAD

RETURN BACK THE SAME ROUTE TO KRUGERSDORP STATION MAIN TAXI RANK

7.1.1.6. MUNSIEVILLE POLICE STATION MAIN TAXI RANK (Origin), WITPOORTJIE STATION MAIN TAXI RANK (Destination) - GPWRDMMTA1408(1001HK1001HO00050520)FROM MUNSIEVILLE POLICE STATION MAIN TAXI RANK, LOAD TURN LEFT INTO MOGOPANE STREET, PROCEED AND TURN LEFT INTO ROBERTBROOM DRIVE, TURN LEFT INTO CECIL KNIGHT STREET, TURN LEFT AND JOIN VILJOEN STREET, PROCEED TO VOORTREKKER DRIVE, PASS SILVER FIELD SHOPPING CENTER, TURN LEFT INTO THE WITPOORTJIE STATION. DROP OFF AND LOAD.

RETURN USING THE SAME ROUTE BACK TO MUNSIEVILLE

- 7.1.1.7. MUNSIEVILLE POLICE STATION MAIN TAXI RANK (Origin), DELPORT TRAFFIC DEPARTMENT (Destination) -GPWRDMMTA1410(1001HK1001HN00050521)FROM MUNSIEVILLE POLICE STATION MAIN TAXI RANK, LOAD, TURN LEFT INTO MOKGATLE STREET, TURN LEFT INTO GOPANE STREET, TURN RIGHT INTO ROBERTBROOM DRIVE, TURN LEFT INTO MOORKROFT ROAD, TURN RIGHT INTO RUSTERNBURG ROAD, PROCEED AND TURN RIGHT INTO WHEELER STREET, TURN RIGHT TOWARDS DELPORT TRAFFIC DEPARTMENT, MAKE A U-TURN, DROP OFF AND PICK UP AND RETURN USING THE SAME ROUTE.
- 7.1.1.8. MUNSIEVILLE POLICE STATION MAIN TAXI RANK (Origin), MAGALIESBURG BP GARAGE TEMPORARY ALLOCATED TAXI RANK (Destination) - GPWRDMMTA1411(1001HK1001HL00050522)FROM MUNSIEVILLE POLICE STATION MAIN TAXI RANK, LOAD, TURN LEFT INTO MOKGATLE STREET, TURN LEFT INTO GOPANE STREET, TURN RIGHT INTO ROBERTBROOM DRIVE, PROCEED TO T-JUNCTION AND TURN RIGHT INTO RUSTERNBURG ROAD, PROCEED INTO MAGALIESBURG BP GARAGE TEMPORARY ALLOCATED TAXI RANK, DROP OFF AND LOAD. RETURN USING THE SAME ROUTE.
- 7.1.1.9. MUNSIEVILLE POLICE STATION MAIN TAXI RANK (Origin), LERATONG HOSPITAL MAIN TAXI RANK (Destination) -GPWRDMMTA1405(1001HK1001FB00050523)FROM MUNSIEVILLE POLICE STATION TAXI RANK, LOAD, TURN LEFT INTO MOKGATLE STREET, TURN LEFT INTO GOPANE STREET, TURN LEFT INTO ROBERTBROOM DRIVE, TURN RIGHT INTO STERKFONTEIN ROAD, TURN LEFT INTO PRESIDENT STREET, TURN RIGHT INTO KRUGER STREET, TURN LEFT INTO COMMISSIONER STREET, PROCEED STRAIGHT AND JOIN MAIN REEF ROAD, TURN RIGHT INTO LUISHAM STREET, PROCEED AND JOIN ADCOCK ROAD, PROCEED AND TURN RIGHT INTO LERATONG HOSPITAL MAIN TAXI RANK, DROP OFF AND LOAD.

RETURN THE SAME ROUTE. NO PICK UPS NO DROP OFFS.

7.1.1.1 MUNSIEVILLE POLICE STATION MAIN TAXI RANK (Origin), KRUGERSDORP STATION MAIN TAXI RANK (Destination) - GPWRDMMTA1409(1001HK1000CE00050524)FROM MUNSINVILLE POLICE STATION MAIN TAXI RANK, TURN LEFT INTO MOKGATLE STREET, TURN LEFT INTO GOPANE STREET, TURN LEFT INTO ROBERTBROOM DRIVE, TURN RIGHT INTO STERKFONTEIN ROAD, TURN LEFT INTO FOUNTEIN STREET, TURN LEFT INTO PRETORIA STREET MAIN RANK, DROP OFF, PROCEED AND TURN RIGHT INTO KRUGER STREET, PROCEED TO KRUGERSDORP STATION TAXI RANK, DROP OFF AND LOAD.

ALTENATIVELY: TURN RIGHT INTO VAN RIEBEEK STREET, TURN LEFT INTO COMMISSIONER STREET, TURN RIGHT INTO MUNSIE AVENUE, TURN LEFT INTO LUIPARD STREET, TURN RIGHT INTO KRUGER STREET AND PROCEED TO KRUGERSDORP STATION MAIN TAXI RANK, DROP OFF AND LOAD

RETURN ON THE SAME ROUTE PICK UP AND DROP OFF ALL THE WAY.

1) AOGPGP0120723 2) P P MOLELEKI 4807135573081 8	3) 2070 JOSEPH KOLE STR, MUNSIEVILLE EXT2, KRUGERSDORP, 1739 MUNSIEVILLE TAXI ASSOCIATION
4) not available New OL	5) 1 x 15 (Seating)
6)	Gazette Number: GPGWR261(NEW APPLICATIONS) (09 Dec 2016)

7.1.) Proposed List of Routes

7.1.1.) Minibus taxi-type service

- 7.1.1.1. KRUGERSDORP STATION MAIN TAXI RANK (Origin), RANDFONTEIN STATION MAIN TAXI RANK (Destination) -GPWRDMMTA1402(1000CE1001G110050515)FROM KRUGERDORP STATION MAIN TAXI RANK, LOAD, TURN LEFT INTO GEORGE NORTON STREET, TURN RIGHT INTO MONUMENT STREET, TURN RIGHT INTO MAIN REEF ROAD, PROCEED AND TURN RIGHT INTO STATION STREET AT HOMELAKE STATION, PROCEED ALONG STATION STREET UNTIL YOU TURN RIGHT INTO SUTHERLAND STREET. PROCEED TO RANDFONTEIN STATION MAIN TAXI RANK, DROP OFF AND LOAD. RETURN THE SAME ROUTE FIRST PICK UP FROM EXCEL GARAGE ALONG THE R28 ON FORWARD TRIP, ON RETURN TRIP FIRST PICK FROM ROAD HOUSE ON MAIN REEF ROAD.
- 7.1.1.2. KRUGERSDORP STATION MAIN TAXI RANK (Origin), LENASIA STATION MAIN TAXI RANK (Destination) -GPWRDMMTA1406(1000CE1001HJ10050516)FROM KRUGERSDORP MAIN STATION TAXI RANK, LOAD, TURN RIGHT INTO MARKET STREET, PROCEED AND TURN RIGHT INTO LUIPARD STREET, TURN RIGHT INTO K14, TURN LEFT INTO M14, PROCEED AND TURN RIGHT INTO R558, PROCEED AND TURN RIGHT INTO IMPALA ROAD, PROCEED AND CROSS THE RAILWAY LINE, TURN RIGHT INTO LENASIA DRIVE, TURN LEFT INTO RAIWAY STREET, TURN LEFT INTO ROSE STREET AND ENTER LENASIA STATION MAIN TAXI RANK, DROP OFF AND LOAD.

RETURN THE SAME ROUTE. NO PICK-UPS AND DROP-OFFS

7.1.1.3. KRUGERSDORP STATION MAIN TAXI RANK (Origin), PARK CITY MAIN TAXI RANK (Johannesburg) (Destination) -GPWRDMMTA1404(1001GA1000Z710050517)FROM KRUGERSDORP STATION MAIN TAXI RANK, LOAD, TURN RIGHT INTO GEORGE NORTON STREET, TURN RIGHT INTO MARKET STREET, TURN RIGHT INTO LUIPAARD STREET, PROCEED TO COMMISSIONER STREET, TURN LEFT INTO BARRAT ROAD, TURN RIGHT INTO ONDEKKERS ROAD, PROCEED AND JOIN SMITH STREET IN BRAAMFONTEIN, TURN RIGHT INTO HARRISON STREET, TURN LEFT INTO DEVILLIERS STREET PROCEED AND TURN LEFT INTO WANDERERS STREET AND TURN LEFT AGAIN INTO JOHANNESBURG PARK CITY MAIN TAXI RANK, DROP OFF AND LOAD. RETURN: FROM PARK CITY RANK TURN RIGHT INTO RISSIK, TURN LEFT INTO WOLMARANS, PROCEED AND JOIN ODERKKERS AND FROM THERE JOIN THE SAME POLITE AS FOLLOWED TO JHB. BACK TO KRUGERSDORP

ODERKKERS AND FROM THERE JOIN THE SAME ROUTE AS FOLLOWED TO JHB, BACK TO KRUGERSDORP MAIN STATION.

PICK UP ONLY AFTER CROSSING NORTON STREET IN ROODEPOORT. NO PICK-UPS ON FORWARD TRIP.

7.1.1.4. KRUGERSDORP STATION MAIN TAXI RANK (Origin), WESTGATE SHOPPING MALL MAIN TAXI RANK (Destination) - GPWRDMMTA1412(1000CE1001GC10050518)FROM KRUGERSDORP STATION MAIN TAXI RANK, LOAD, TURN RIGHT INTO GEORGE NORTON STREET, TURN RIGHT INTO MARKET STREET, TURN RIGHT INTO LUIPAARD STREET, PROCEED TO COMMISSIONER STREET, TURN LEFT INTO BARRAT ROAD, TURN RIGHT INTO ONDEKKERS ROAD, PROCEED AND TURN RIGHT INTO BONNY-DOONE STREET, PROCEED ALONG RAILWAY LINE, TURN LEFT INTO THE WESTGATE MALL MAIN TAXI RANK, DROP OFF AND LOAD.

RETURN USING SAME ROUTE BACK TO KRUGERSDORP.

7.1.1.5. KRUGERSDORP STATION MAIN TAXI RANK (Origin), BOSMONT STATION TAXI RANK IN PRETORIA (Destination) -GPWRDMMTS1401(1000CE1001HP00050519)FROM KRUGERSDORP STATION MAIN TAXI RANK, LOAD, TURN RIGHT AND ENTER MARKET STREET, PROCEED AND TURN LEFT INTO PARDEKRAAL ROAD, PROCEED INTO R28, PROCEED AND JOIN N14, PROCEED UNTIL YOU ENTER BEN SCHOEMAN STREET, ENTER PRETORIA AT C-MAXIMUM PRISON ON POTGIETER STREET, TURN RIGHT INTO JACOB MAREE STREET, ENTER BOSMAN STREET MAIN TAXI RANK, DROP OFF AND LOAD.

ALTENATIVELY, FROM POTGIETER STREET, TURN LEFT INTO PROES STREET, TURN LEFT INTO JERUSALEM STREET AND PROCEED TO MARABASTAD TAXI RANK, OFFLOAD ONLY AND RETURN BACK TO BOSMONT STATION MAIN TAXI RANK. LOAD

RETURN BACK THE SAME ROUTE TO KRUGERSDORP STATION MAIN TAXI RANK

7.1.1.6. MUNSIEVILLE POLICE STATION MAIN TAXI RANK (Origin), WITPOORTJIE STATION MAIN TAXI RANK (Destination) - GPWRDMMTA1408(1001HK1001HO00050520)FROM MUNSIEVILLE POLICE STATION MAIN TAXI RANK, LOAD TURN LEFT INTO MOGOPANE STREET, PROCEED AND TURN LEFT INTO ROBERTBROOM DRIVE, TURN LEFT INTO CECIL KNIGHT STREET, TURN LEFT AND JOIN VILJOEN STREET, PROCEED TO VOORTREKKER DRIVE, PASS SILVER FIELD SHOPPING CENTER, TURN LEFT INTO THE WITPOORTJIE STATION. DROP OFF AND LOAD.

RETURN USING THE SAME ROUTE BACK TO MUNSIEVILLE

- 7.1.1.7. MUNSIEVILLE POLICE STATION MAIN TAXI RANK (Origin), DELPORT TRAFFIC DEPARTMENT (Destination) -GPWRDMMTA1410(1001HK1001HN00050521)FROM MUNSIEVILLE POLICE STATION MAIN TAXI RANK, LOAD, TURN LEFT INTO MOKGATLE STREET, TURN LEFT INTO GOPANE STREET, TURN RIGHT INTO ROBERTBROOM DRIVE, TURN LEFT INTO MOORKROFT ROAD, TURN RIGHT INTO RUSTERNBURG ROAD, PROCEED AND TURN RIGHT INTO WHEELER STREET, TURN RIGHT TOWARDS DELPORT TRAFFIC DEPARTMENT, MAKE A U-TURN, DROP OFF AND PICK UP AND RETURN USING THE SAME ROUTE.
- 7.1.1.8. MUNSIEVILLE POLICE STATION MAIN TAXI RANK (Origin), MAGALIESBURG BP GARAGE TEMPORARY ALLOCATED TAXI RANK (Destination) - GPWRDMMTA1411(1001HK1001HL00050522)FROM MUNSIEVILLE POLICE STATION MAIN TAXI RANK, LOAD, TURN LEFT INTO MOKGATLE STREET, TURN LEFT INTO GOPANE STREET, TURN RIGHT INTO ROBERTBROOM DRIVE, PROCEED TO T-JUNCTION AND TURN RIGHT INTO RUSTERNBURG ROAD, PROCEED INTO MAGALIESBURG BP GARAGE TEMPORARY ALLOCATED TAXI RANK, DROP OFF AND LOAD. RETURN USING THE SAME ROUTE.
- 7.1.1.9. MUNSIEVILLE POLICE STATION MAIN TAXI RANK (Origin), LERATONG HOSPITAL MAIN TAXI RANK (Destination) -GPWRDMMTA1405(1001HK1001FB00050523)FROM MUNSIEVILLE POLICE STATION TAXI RANK, LOAD, TURN LEFT INTO MOKGATLE STREET, TURN LEFT INTO GOPANE STREET, TURN LEFT INTO ROBERTBROOM DRIVE, TURN RIGHT INTO STERKFONTEIN ROAD, TURN LEFT INTO PRESIDENT STREET, TURN RIGHT INTO KRUGER STREET, TURN LEFT INTO COMMISSIONER STREET, PROCEED STRAIGHT AND JOIN MAIN REEF ROAD, TURN RIGHT INTO LUISHAM STREET, PROCEED AND JOIN ADCOCK ROAD, PROCEED AND TURN RIGHT INTO LERATONG HOSPITAL MAIN TAXI RANK, DROP OFF AND LOAD.

RETURN THE SAME ROUTE. NO PICK UPS NO DROP OFFS.

7.1.1.1 MUNSIEVILLE POLICE STATION MAIN TAXI RANK (Origin), KRUGERSDORP STATION MAIN TAXI RANK (Destination) - GPWRDMMTA1409(1001HK1000CE00050524)FROM MUNSINVILLE POLICE STATION MAIN TAXI RANK, TURN LEFT INTO MOKGATLE STREET, TURN LEFT INTO GOPANE STREET, TURN LEFT INTO ROBERTBROOM DRIVE, TURN RIGHT INTO STERKFONTEIN ROAD, TURN LEFT INTO FOUNTEIN STREET, TURN LEFT INTO PRETORIA STREET MAIN RANK, DROP OFF, PROCEED AND TURN RIGHT INTO KRUGER STREET, PROCEED TO KRUGERSDORP STATION TAXI RANK, DROP OFF AND LOAD.

ALTENATIVELY: TURN RIGHT INTO VAN RIEBEEK STREET, TURN LEFT INTO COMMISSIONER STREET, TURN RIGHT INTO MUNSIE AVENUE, TURN LEFT INTO LUIPARD STREET, TURN RIGHT INTO KRUGER STREET AND PROCEED TO KRUGERSDORP STATION MAIN TAXI RANK, DROP OFF AND LOAD

RETURN ON THE SAME ROUTE PICK UP AND DROP OFF ALL THE WAY.

1) AOGPGP0120724 2) B LETSHOLO 5412075774085 0

4) not available New OL6)

3) 130 BASHEESTREET, MOGALE, MUNSIEVILLE, 1739 MUNSIEVILLE TAXI ASSOCIATION
5) 1 x 15 (Seating) Gazette Number: GPGWR261(NEW APPLICATIONS) (09 Dec 2016)

7.1.) Proposed List of Routes

7.1.1.) Minibus taxi-type service

- 7.1.1.1. KRUGERSDORP STATION MAIN TAXI RANK (Origin), RANDFONTEIN STATION MAIN TAXI RANK (Destination) -GPWRDMMTA1402(1000CE1001G110050515)FROM KRUGERDORP STATION MAIN TAXI RANK, LOAD, TURN LEFT INTO GEORGE NORTON STREET, TURN RIGHT INTO MONUMENT STREET, TURN RIGHT INTO MAIN REEF ROAD, PROCEED AND TURN RIGHT INTO STATION STREET AT HOMELAKE STATION, PROCEED ALONG STATION STREET UNTIL YOU TURN RIGHT INTO SUTHERLAND STREET. PROCEED TO RANDFONTEIN STATION MAIN TAXI RANK, DROP OFF AND LOAD. RETURN THE SAME ROUTE FIRST PICK UP FROM EXCEL GARAGE ALONG THE R28 ON FORWARD TRIP, ON RETURN TRIP FIRST PICK FROM ROAD HOUSE ON MAIN REEF ROAD.
- 7.1.1.2. KRUGERSDORP STATION MAIN TAXI RANK (Origin), LENASIA STATION MAIN TAXI RANK (Destination) -GPWRDMMTA1406(1000CE1001HJ10050516)FROM KRUGERSDORP MAIN STATION TAXI RANK, LOAD, TURN RIGHT INTO MARKET STREET, PROCEED AND TURN RIGHT INTO LUIPARD STREET, TURN RIGHT INTO K14, TURN LEFT INTO M14, PROCEED AND TURN RIGHT INTO R558, PROCEED AND TURN RIGHT INTO IMPALA ROAD, PROCEED AND CROSS THE RAILWAY LINE, TURN RIGHT INTO LENASIA DRIVE, TURN LEFT INTO RAIWAY STREET, TURN LEFT INTO ROSE STREET AND ENTER LENASIA STATION MAIN TAXI RANK, DROP OFF AND LOAD.

RETURN THE SAME ROUTE. NO PICK-UPS AND DROP-OFFS

7.1.1.3. KRUGERSDORP STATION MAIN TAXI RANK (Origin), PARK CITY MAIN TAXI RANK (Johannesburg) (Destination) -GPWRDMMTA1404(1001GA1000Z710050517)FROM KRUGERSDORP STATION MAIN TAXI RANK, LOAD, TURN RIGHT INTO GEORGE NORTON STREET, TURN RIGHT INTO MARKET STREET, TURN RIGHT INTO LUIPAARD STREET, PROCEED TO COMMISSIONER STREET, TURN LEFT INTO BARRAT ROAD, TURN RIGHT INTO ONDEKKERS ROAD, PROCEED AND JOIN SMITH STREET IN BRAAMFONTEIN, TURN RIGHT INTO HARRISON STREET, TURN LEFT INTO DEVILLIERS STREET PROCEED AND TURN LEFT INTO WANDERERS STREET AND TURN LEFT AGAIN INTO JOHANNESBURG PARK CITY MAIN TAXI RANK, DROP OFF AND LOAD. RETURN:

FROM PARK CITY RANK TURN RIGHT INTO RISSIK, TURN LEFT INTO WOLMARANS, PROCEED AND JOIN ODERKKERS AND FROM THERE JOIN THE SAME ROUTE AS FOLLOWED TO JHB, BACK TO KRUGERSDORP MAIN STATION.

PICK UP ONLY AFTER CROSSING NORTON STREET IN ROODEPOORT. NO PICK-UPS ON FORWARD TRIP.

7.1.1.4. KRUGERSDORP STATION MAIN TAXI RANK (Origin), WESTGATE SHOPPING MALL MAIN TAXI RANK (Destination) - GPWRDMMTA1412(1000CE1001GC10050518)FROM KRUGERSDORP STATION MAIN TAXI RANK, LOAD, TURN RIGHT INTO GEORGE NORTON STREET, TURN RIGHT INTO MARKET STREET, TURN RIGHT INTO LUIPAARD STREET, PROCEED TO COMMISSIONER STREET, TURN LEFT INTO BARRAT ROAD, TURN RIGHT INTO ONDEKKERS ROAD, PROCEED AND TURN RIGHT INTO BONNY-DOONE STREET, PROCEED ALONG RAILWAY LINE, TURN LEFT INTO THE WESTGATE MALL MAIN TAXI RANK, DROP OFF AND LOAD.

RETURN USING SAME ROUTE BACK TO KRUGERSDORP.

7.1.1.5. KRUGERSDORP STATION MAIN TAXI RANK (Origin), BOSMONT STATION TAXI RANK IN PRETORIA (Destination) -GPWRDMMTS1401(1000CE1001HP00050519)FROM KRUGERSDORP STATION MAIN TAXI RANK, LOAD, TURN RIGHT AND ENTER MARKET STREET, PROCEED AND TURN LEFT INTO PARDEKRAAL ROAD, PROCEED INTO R28, PROCEED AND JOIN N14, PROCEED UNTIL YOU ENTER BEN SCHOEMAN STREET, ENTER PRETORIA AT C-MAXIMUM PRISON ON POTGIETER STREET, TURN RIGHT INTO JACOB MAREE STREET, ENTER BOSMAN STREET MAIN TAXI RANK, DROP OFF AND LOAD.

ALTENATIVELY, FROM POTGIETER STREET, TURN LEFT INTO PROES STREET, TURN LEFT INTO JERUSALEM STREET AND PROCEED TO MARABASTAD TAXI RANK, OFFLOAD ONLY AND RETURN BACK TO BOSMONT STATION MAIN TAXI RANK. LOAD

RETURN BACK THE SAME ROUTE TO KRUGERSDORP STATION MAIN TAXI RANK

7.1.1.6. MUNSIEVILLE POLICE STATION MAIN TAXI RANK (Origin), WITPOORTJIE STATION MAIN TAXI RANK (Destination) - GPWRDMMTA1408(1001HK1001HO00050520)FROM MUNSIEVILLE POLICE STATION MAIN TAXI RANK, LOAD TURN LEFT INTO MOGOPANE STREET, PROCEED AND TURN LEFT INTO ROBERTBROOM DRIVE, TURN LEFT INTO CECIL KNIGHT STREET, TURN LEFT AND JOIN VILJOEN STREET, PROCEED TO VOORTREKKER DRIVE, PASS SILVER FIELD SHOPPING CENTER, TURN LEFT INTO THE WITPOORTJIE STATION. DROP OFF AND LOAD.

RETURN USING THE SAME ROUTE BACK TO MUNSIEVILLE

- 7.1.1.7. MUNSIEVILLE POLICE STATION MAIN TAXI RANK (Origin), DELPORT TRAFFIC DEPARTMENT (Destination) -GPWRDMMTA1410(1001HK1001HN00050521)FROM MUNSIEVILLE POLICE STATION MAIN TAXI RANK, LOAD, TURN LEFT INTO MOKGATLE STREET, TURN LEFT INTO GOPANE STREET, TURN RIGHT INTO ROBERTBROOM DRIVE, TURN LEFT INTO MOORKROFT ROAD, TURN RIGHT INTO RUSTERNBURG ROAD, PROCEED AND TURN RIGHT INTO WHEELER STREET, TURN RIGHT TOWARDS DELPORT TRAFFIC DEPARTMENT, MAKE A U-TURN, DROP OFF AND PICK UP AND RETURN USING THE SAME ROUTE.
- 7.1.1.8. MUNSIEVILLE POLICE STATION MAIN TAXI RANK (Origin), MAGALIESBURG BP GARAGE TEMPORARY ALLOCATED TAXI RANK (Destination) - GPWRDMMTA1411(1001HK1001HL00050522)FROM MUNSIEVILLE POLICE STATION MAIN TAXI RANK, LOAD, TURN LEFT INTO MOKGATLE STREET, TURN LEFT INTO GOPANE STREET, TURN RIGHT INTO ROBERTBROOM DRIVE, PROCEED TO T-JUNCTION AND TURN RIGHT INTO RUSTERNBURG ROAD, PROCEED INTO MAGALIESBURG BP GARAGE TEMPORARY ALLOCATED TAXI RANK, DROP OFF AND LOAD. RETURN USING THE SAME ROUTE.
- 7.1.1.9. MUNSIEVILLE POLICE STATION MAIN TAXI RANK (Origin), LERATONG HOSPITAL MAIN TAXI RANK (Destination) -GPWRDMMTA1405(1001HK1001FB00050523)FROM MUNSIEVILLE POLICE STATION TAXI RANK, LOAD, TURN LEFT INTO MOKGATLE STREET, TURN LEFT INTO GOPANE STREET, TURN LEFT INTO ROBERTBROOM DRIVE, TURN RIGHT INTO STERKFONTEIN ROAD, TURN LEFT INTO PRESIDENT STREET, TURN RIGHT INTO KRUGER STREET, TURN LEFT INTO COMMISSIONER STREET, PROCEED STRAIGHT AND JOIN MAIN REEF ROAD, TURN RIGHT INTO LUISHAM STREET, PROCEED AND JOIN ADCOCK ROAD, PROCEED AND TURN RIGHT INTO LERATONG HOSPITAL MAIN TAXI RANK, DROP OFF AND LOAD.

RETURN THE SAME ROUTE. NO PICK UPS NO DROP OFFS.

7.1.1.1 MUNSIEVILLE POLICE STATION MAIN TAXI RANK (Origin), KRUGERSDORP STATION MAIN TAXI RANK (Destination) - GPWRDMMTA1409(1001HK1000CE00050524)FROM MUNSINVILLE POLICE STATION MAIN TAXI RANK, TURN LEFT INTO MOKGATLE STREET, TURN LEFT INTO GOPANE STREET, TURN LEFT INTO ROBERTBROOM DRIVE, TURN RIGHT INTO STERKFONTEIN ROAD, TURN LEFT INTO FOUNTEIN STREET, TURN LEFT INTO PRETORIA STREET MAIN RANK, DROP OFF, PROCEED AND TURN RIGHT INTO KRUGER STREET, PROCEED TO KRUGERSDORP STATION TAXI RANK, DROP OFF AND LOAD.

ALTENATIVELY: TURN RIGHT INTO VAN RIEBEEK STREET, TURN LEFT INTO COMMISSIONER STREET, TURN RIGHT INTO MUNSIE AVENUE, TURN LEFT INTO LUIPARD STREET, TURN RIGHT INTO KRUGER STREET AND PROCEED TO KRUGERSDORP STATION MAIN TAXI RANK, DROP OFF AND LOAD

RETURN ON THE SAME ROUTE PICK UP AND DROP OFF ALL THE WAY.

1) AOGPGP012072 3	24 2) MV MANDLA 7408125744084	3) 4102 MAYIBUYE MUNSIEVILLE, KRUGERSDORP, MOGALE CITY, 1886 MUNSIEVILLE TAXI ASSOCIATION
not available	New OL	5) 1 x 15 (Seating)
6)		Gazette Number: GPGWR261(NEW APPLICATIONS) (09 Dec 2016)

- 7.1.) Proposed List of Routes
- 7.1.1.) Minibus taxi-type service
- 7.1.1.1. KRUGERSDORP STATION MAIN TAXI RANK (Origin), RANDFONTEIN STATION MAIN TAXI RANK (Destination) -GPWRDMMTA1402(1000CE1001G110050515)FROM KRUGERDORP STATION MAIN TAXI RANK, LOAD, TURN LEFT INTO GEORGE NORTON STREET, TURN RIGHT INTO MONUMENT STREET, TURN RIGHT INTO MAIN REEF ROAD, PROCEED AND TURN RIGHT INTO STATION STREET AT HOMELAKE STATION, PROCEED ALONG STATION STREET UNTIL YOU TURN RIGHT INTO SUTHERLAND STREET. PROCEED TO RANDFONTEIN STATION MAIN TAXI RANK, DROP OFF AND LOAD. RETURN THE SAME ROUTE FIRST PICK UP FROM EXCEL GARAGE ALONG THE R28 ON FORWARD TRIP,
 - ON RETURN TRIP FIRST PICK FROM ROAD HOUSE ON MAIN REEF ROAD.
- 7.1.1.2. KRUGERSDORP STATION MAIN TAXI RANK (Origin), LENASIA STATION MAIN TAXI RANK (Destination) -GPWRDMMTA1406(1000CE1001HJ10050516)FROM KRUGERSDORP MAIN STATION TAXI RANK, LOAD, TURN RIGHT INTO MARKET STREET, PROCEED AND TURN RIGHT INTO LUIPARD STREET, TURN RIGHT INTO K14, TURN LEFT INTO M14, PROCEED AND TURN RIGHT INTO R558, PROCEED AND TURN RIGHT INTO IMPALA

ROAD, PROCEED AND CROSS THE RAILWAY LINE, TURN RIGHT INTO LENASIA DRIVE, TURN LEFT INTO RAIWAY STREET, TURN LEFT INTO ROSE STREET AND ENTER LENASIA STATION MAIN TAXI RANK, DROP OFF AND LOAD.

RETURN THE SAME ROUTE. NO PICK-UPS AND DROP-OFFS

MAIN STATION

7.1.1.3. KRUGERSDORP STATION MAIN TAXI RANK (Origin), PARK CITY MAIN TAXI RANK (Johannesburg) (Destination) -GPWRDMMTA1404(1001GA1000Z710050517)FROM KRUGERSDORP STATION MAIN TAXI RANK, LOAD, TURN RIGHT INTO GEORGE NORTON STREET, TURN RIGHT INTO MARKET STREET, TURN RIGHT INTO LUIPAARD STREET, PROCEED TO COMMISSIONER STREET, TURN LEFT INTO BARRAT ROAD, TURN RIGHT INTO ONDEKKERS ROAD, PROCEED AND JOIN SMITH STREET IN BRAAMFONTEIN, TURN RIGHT INTO HARRISON STREET, TURN LEFT INTO DEVILLIERS STREET PROCEED AND TURN LEFT INTO WANDERERS STREET AND TURN LEFT AGAIN INTO JOHANNESBURG PARK CITY MAIN TAXI RANK, DROP OFF AND LOAD. RETURN: FROM PARK CITY RANK TURN RIGHT INTO RISSIK, TURN LEFT INTO WOLMARANS, PROCEED AND JOIN ODERKKERS AND FROM THERE JOIN THE SAME ROUTE AS FOLLOWED TO JHB, BACK TO KRUGERSDORP

PICK UP ONLY AFTER CROSSING NORTON STREET IN ROODEPOORT. NO PICK-UPS ON FORWARD TRIP.

7.1.1.4. KRUGERSDORP STATION MAIN TAXI RANK (Origin), WESTGATE SHOPPING MALL MAIN TAXI RANK (Destination) - GPWRDMMTA1412(1000CE1001GC10050518)FROM KRUGERSDORP STATION MAIN TAXI RANK, LOAD, TURN RIGHT INTO GEORGE NORTON STREET, TURN RIGHT INTO MARKET STREET, TURN RIGHT INTO LUIPAARD STREET, PROCEED TO COMMISSIONER STREET, TURN LEFT INTO BARRAT ROAD, TURN RIGHT INTO ONDEKKERS ROAD, PROCEED AND TURN RIGHT INTO BONNY-DOONE STREET, PROCEED ALONG RAILWAY LINE, TURN LEFT INTO THE WESTGATE MALL MAIN TAXI RANK, DROP OFF AND LOAD.

RETURN USING SAME ROUTE BACK TO KRUGERSDORP.

7.1.1.5. KRUGERSDORP STATION MAIN TAXI RANK (Origin), BOSMONT STATION TAXI RANK IN PRETORIA (Destination) -GPWRDMMTS1401(1000CE1001HP00050519)FROM KRUGERSDORP STATION MAIN TAXI RANK, LOAD, TURN RIGHT AND ENTER MARKET STREET, PROCEED AND TURN LEFT INTO PARDEKRAAL ROAD, PROCEED INTO R28, PROCEED AND JOIN N14, PROCEED UNTIL YOU ENTER BEN SCHOEMAN STREET, ENTER PRETORIA AT C-MAXIMUM PRISON ON POTGIETER STREET, TURN RIGHT INTO JACOB MAREE STREET, ENTER BOSMAN STREET MAIN TAXI RANK, DROP OFF AND LOAD.

ALTENATIVELY, FROM POTGIETER STREET, TURN LEFT INTO PROES STREET, TURN LEFT INTO JERUSALEM STREET AND PROCEED TO MARABASTAD TAXI RANK, OFFLOAD ONLY AND RETURN BACK TO BOSMONT STATION MAIN TAXI RANK. LOAD

RETURN BACK THE SAME ROUTE TO KRUGERSDORP STATION MAIN TAXI RANK

7.1.1.6. MUNSIEVILLE POLICE STATION MAIN TAXI RANK (Origin), WITPOORTJIE STATION MAIN TAXI RANK (Destination) - GPWRDMMTA1408(1001HK1001HO00050520)FROM MUNSIEVILLE POLICE STATION MAIN TAXI RANK, LOAD TURN LEFT INTO MOGOPANE STREET, PROCEED AND TURN LEFT INTO ROBERTBROOM DRIVE, TURN LEFT INTO CECIL KNIGHT STREET, TURN LEFT AND JOIN VILJOEN STREET, PROCEED TO VOORTREKKER DRIVE, PASS SILVER FIELD SHOPPING CENTER, TURN LEFT INTO THE WITPOORTJIE STATION. DROP OFF AND LOAD.

RETURN USING THE SAME ROUTE BACK TO MUNSIEVILLE

- 7.1.1.7. MUNSIEVILLE POLICE STATION MAIN TAXI RANK (Origin), DELPORT TRAFFIC DEPARTMENT (Destination) -GPWRDMMTA1410(1001HK1001HN00050521)FROM MUNSIEVILLE POLICE STATION MAIN TAXI RANK, LOAD, TURN LEFT INTO MOKGATLE STREET, TURN LEFT INTO GOPANE STREET, TURN RIGHT INTO ROBERTBROOM DRIVE, TURN LEFT INTO MOORKROFT ROAD, TURN RIGHT INTO RUSTERNBURG ROAD, PROCEED AND TURN RIGHT INTO WHEELER STREET, TURN RIGHT TOWARDS DELPORT TRAFFIC DEPARTMENT, MAKE A U-TURN, DROP OFF AND PICK UP AND RETURN USING THE SAME ROUTE.
- 7.1.1.8. MUNSIEVILLE POLICE STATION MAIN TAXI RANK (Origin), MAGALIESBURG BP GARAGE TEMPORARY ALLOCATED TAXI RANK (Destination) - GPWRDMMTA1411(1001HK1001HL00050522)FROM MUNSIEVILLE POLICE STATION MAIN TAXI RANK, LOAD, TURN LEFT INTO MOKGATLE STREET, TURN LEFT INTO GOPANE STREET, TURN RIGHT INTO ROBERTBROOM DRIVE, PROCEED TO T-JUNCTION AND TURN RIGHT INTO RUSTERNBURG ROAD, PROCEED INTO MAGALIESBURG BP GARAGE TEMPORARY ALLOCATED TAXI RANK, DROP OFF AND LOAD. RETURN USING THE SAME ROUTE.

7.1.1.9. MUNSIEVILLE POLICE STATION MAIN TAXI RANK (Origin), LERATONG HOSPITAL MAIN TAXI RANK (Destination) -GPWRDMMTA1405(1001HK1001FB00050523)FROM MUNSIEVILLE POLICE STATION TAXI RANK, LOAD, TURN LEFT INTO MOKGATLE STREET, TURN LEFT INTO GOPANE STREET, TURN LEFT INTO ROBERTBROOM DRIVE, TURN RIGHT INTO STERKFONTEIN ROAD, TURN LEFT INTO PRESIDENT STREET, TURN RIGHT INTO KRUGER STREET, TURN LEFT INTO COMMISSIONER STREET, PROCEED STRAIGHT AND JOIN MAIN REEF ROAD, TURN RIGHT INTO LUISHAM STREET, PROCEED AND JOIN ADCOCK ROAD, PROCEED AND TURN RIGHT INTO LERATONG HOSPITAL MAIN TAXI RANK, DROP OFF AND LOAD.

RETURN THE SAME ROUTE. NO PICK UPS NO DROP OFFS.

7.1.1.1 MUNSIEVILLE POLICE STATION MAIN TAXI RANK (Origin), KRUGERSDORP STATION MAIN TAXI RANK (Destination) - GPWRDMMTA1409(1001HK1000CE00050524)FROM MUNSINVILLE POLICE STATION MAIN TAXI RANK, TURN LEFT INTO MOKGATLE STREET, TURN LEFT INTO GOPANE STREET, TURN LEFT INTO ROBERTBROOM DRIVE, TURN RIGHT INTO STERKFONTEIN ROAD, TURN LEFT INTO FOUNTEIN STREET, TURN LEFT INTO PRETORIA STREET MAIN RANK, DROP OFF, PROCEED AND TURN RIGHT INTO KRUGER STREET, PROCEED TO KRUGERSDORP STATION TAXI RANK, DROP OFF AND LOAD.

ALTENATIVELY: TURN RIGHT INTO VAN RIEBEEK STREET, TURN LEFT INTO COMMISSIONER STREET, TURN RIGHT INTO MUNSIE AVENUE, TURN LEFT INTO LUIPARD STREET, TURN RIGHT INTO KRUGER STREET AND PROCEED TO KRUGERSDORP STATION MAIN TAXI RANK, DROP OFF AND LOAD

RETURN ON THE SAME ROUTE PICK UP AND DROP OFF ALL THE WAY.

 AOGPGP0120724 2) M D RAMAKANYE 3710 4 not available New OL 	015227086 3) 8768 ELMOEKETSI DRIVE, KAGISO, KRUGERSDORP, 1754 MUNSIEVILLE TAXI ASSOCIATION 5) 1 x 15 (Seating)
6)	Gazette Number: GPGWR261(NEW APPLICATIONS) (09 Dec 2016)

7.1.) Proposed List of Routes

7.1.1.) Minibus taxi-type service

7.1.1.1. KRUGERSDORP STATION MAIN TAXI RANK (Origin), RANDFONTEIN STATION MAIN TAXI RANK (Destination) -GPWRDMMTA1402(1000CE1001G110050515)FROM KRUGERDORP STATION MAIN TAXI RANK, LOAD, TURN LEFT INTO GEORGE NORTON STREET, TURN RIGHT INTO MONUMENT STREET, TURN RIGHT INTO MAIN REEF ROAD, PROCEED AND TURN RIGHT INTO STATION STREET AT HOMELAKE STATION, PROCEED ALONG STATION STREET UNTIL YOU TURN RIGHT INTO SUTHERLAND STREET. PROCEED TO RANDFONTEIN STATION MAIN TAXI RANK, DROP OFF AND LOAD. RETURN THE SAME ROUTE FIRST PICK UP FROM EXCEL GARAGE ALONG THE R28 ON FORWARD TRIP, ON RETURN TRIP FIRST PICK FROM ROAD HOUSE ON MAIN REEF ROAD.

7.1.1.2. KRUGERSDORP STATION MAIN TAXI RANK (Origin), LENASIA STATION MAIN TAXI RANK (Destination) -GPWRDMMTA1406(1000CE1001HJ10050516)FROM KRUGERSDORP MAIN STATION TAXI RANK, LOAD, TURN RIGHT INTO MARKET STREET, PROCEED AND TURN RIGHT INTO LUIPARD STREET, TURN RIGHT INTO K14, TURN LEFT INTO M14, PROCEED AND TURN RIGHT INTO R558, PROCEED AND TURN RIGHT INTO IMPALA ROAD, PROCEED AND CROSS THE RAILWAY LINE, TURN RIGHT INTO LENASIA DRIVE, TURN LEFT INTO RAIWAY STREET, TURN LEFT INTO ROSE STREET AND ENTER LENASIA STATION MAIN TAXI RANK, DROP OFF AND LOAD.

RETURN THE SAME ROUTE. NO PICK-UPS AND DROP-OFFS

7.1.1.3. KRUGERSDORP STATION MAIN TAXI RANK (Origin), PARK CITY MAIN TAXI RANK (Johannesburg) (Destination) -GPWRDMMTA1404(1001GA1000Z710050517)FROM KRUGERSDORP STATION MAIN TAXI RANK, LOAD, TURN RIGHT INTO GEORGE NORTON STREET, TURN RIGHT INTO MARKET STREET, TURN RIGHT INTO LUIPAARD STREET, PROCEED TO COMMISSIONER STREET, TURN LEFT INTO BARRAT ROAD, TURN RIGHT INTO ONDEKKERS ROAD, PROCEED AND JOIN SMITH STREET IN BRAAMFONTEIN, TURN RIGHT INTO HARRISON STREET, TURN LEFT INTO DEVILLIERS STREET PROCEED AND TURN LEFT INTO WANDERERS STREET AND TURN LEFT AGAIN INTO JOHANNESBURG PARK CITY MAIN TAXI RANK, DROP OFF AND LOAD.

RETURN:

FROM PARK CITY RANK TURN RIGHT INTO RISSIK, TURN LEFT INTO WOLMARANS, PROCEED AND JOIN ODERKKERS AND FROM THERE JOIN THE SAME ROUTE AS FOLLOWED TO JHB, BACK TO KRUGERSDORP MAIN STATION.

PICK UP ONLY AFTER CROSSING NORTON STREET IN ROODEPOORT. NO PICK-UPS ON FORWARD TRIP.

7.1.1.4. KRUGERSDORP STATION MAIN TAXI RANK (Origin), WESTGATE SHOPPING MALL MAIN TAXI RANK (Destination) - GPWRDMMTA1412(1000CE1001GC10050518)FROM KRUGERSDORP STATION MAIN TAXI RANK, LOAD, TURN RIGHT INTO GEORGE NORTON STREET, TURN RIGHT INTO MARKET STREET, TURN RIGHT INTO LUIPAARD STREET, PROCEED TO COMMISSIONER STREET, TURN LEFT INTO BARRAT ROAD, TURN RIGHT INTO ONDEKKERS ROAD, PROCEED AND TURN RIGHT INTO BONNY-DOONE STREET, PROCEED ALONG RAILWAY LINE, TURN LEFT INTO THE WESTGATE MALL MAIN TAXI RANK, DROP OFF AND LOAD.

RETURN USING SAME ROUTE BACK TO KRUGERSDORP.

7.1.1.5. KRUGERSDORP STATION MAIN TAXI RANK (Origin), BOSMONT STATION TAXI RANK IN PRETORIA (Destination) -GPWRDMMTS1401(1000CE1001HP00050519)FROM KRUGERSDORP STATION MAIN TAXI RANK, LOAD, TURN RIGHT AND ENTER MARKET STREET, PROCEED AND TURN LEFT INTO PARDEKRAAL ROAD, PROCEED INTO R28, PROCEED AND JOIN N14, PROCEED UNTIL YOU ENTER BEN SCHOEMAN STREET, ENTER PRETORIA AT C-MAXIMUM PRISON ON POTGIETER STREET, TURN RIGHT INTO JACOB MAREE STREET, ENTER BOSMAN STREET MAIN TAXI RANK, DROP OFF AND LOAD.

ALTENATIVELY, FROM POTGIETER STREET, TURN LEFT INTO PROES STREET, TURN LEFT INTO JERUSALEM STREET AND PROCEED TO MARABASTAD TAXI RANK, OFFLOAD ONLY AND RETURN BACK TO BOSMONT STATION MAIN TAXI RANK. LOAD

RETURN BACK THE SAME ROUTE TO KRUGERSDORP STATION MAIN TAXI RANK

7.1.1.6. MUNSIEVILLE POLICE STATION MAIN TAXI RANK (Origin), WITPOORTJIE STATION MAIN TAXI RANK (Destination) - GPWRDMMTA1408(1001HK1001HO00050520)FROM MUNSIEVILLE POLICE STATION MAIN TAXI RANK, LOAD TURN LEFT INTO MOGOPANE STREET, PROCEED AND TURN LEFT INTO ROBERTBROOM DRIVE, TURN LEFT INTO CECIL KNIGHT STREET, TURN LEFT AND JOIN VILJOEN STREET, PROCEED TO VOORTREKKER DRIVE, PASS SILVER FIELD SHOPPING CENTER, TURN LEFT INTO THE WITPOORTJIE STATION. DROP OFF AND LOAD.

RETURN USING THE SAME ROUTE BACK TO MUNSIEVILLE

- 7.1.1.7. MUNSIEVILLE POLICE STATION MAIN TAXI RANK (Origin), DELPORT TRAFFIC DEPARTMENT (Destination) -GPWRDMMTA1410(1001HK1001HN00050521)FROM MUNSIEVILLE POLICE STATION MAIN TAXI RANK, LOAD, TURN LEFT INTO MOKGATLE STREET, TURN LEFT INTO GOPANE STREET, TURN RIGHT INTO ROBERTBROOM DRIVE, TURN LEFT INTO MOORKROFT ROAD, TURN RIGHT INTO RUSTERNBURG ROAD, PROCEED AND TURN RIGHT INTO WHEELER STREET, TURN RIGHT TOWARDS DELPORT TRAFFIC DEPARTMENT, MAKE A U-TURN, DROP OFF AND PICK UP AND RETURN USING THE SAME ROUTE.
- 7.1.1.8. MUNSIEVILLE POLICE STATION MAIN TAXI RANK (Origin), MAGALIESBURG BP GARAGE TEMPORARY ALLOCATED TAXI RANK (Destination) - GPWRDMMTA1411(1001HK1001HL00050522)FROM MUNSIEVILLE POLICE STATION MAIN TAXI RANK, LOAD, TURN LEFT INTO MOKGATLE STREET, TURN LEFT INTO GOPANE STREET, TURN RIGHT INTO ROBERTBROOM DRIVE, PROCEED TO T-JUNCTION AND TURN RIGHT INTO RUSTERNBURG ROAD, PROCEED INTO MAGALIESBURG BP GARAGE TEMPORARY ALLOCATED TAXI RANK, DROP OFF AND LOAD. RETURN USING THE SAME ROUTE.
- 7.1.1.9. MUNSIEVILLE POLICE STATION MAIN TAXI RANK (Origin), LERATONG HOSPITAL MAIN TAXI RANK (Destination) -GPWRDMMTA1405(1001HK1001FB00050523)FROM MUNSIEVILLE POLICE STATION TAXI RANK, LOAD, TURN LEFT INTO MOKGATLE STREET, TURN LEFT INTO GOPANE STREET, TURN LEFT INTO ROBERTBROOM DRIVE, TURN RIGHT INTO STERKFONTEIN ROAD, TURN LEFT INTO PRESIDENT STREET, TURN RIGHT INTO KRUGER STREET, TURN LEFT INTO COMMISSIONER STREET, PROCEED STRAIGHT AND JOIN MAIN REEF ROAD, TURN RIGHT INTO LUISHAM STREET, PROCEED AND JOIN ADCOCK ROAD, PROCEED AND TURN RIGHT INTO LERATONG HOSPITAL MAIN TAXI RANK, DROP OFF AND LOAD.

RETURN THE SAME ROUTE. NO PICK UPS NO DROP OFFS.

7.1.1.1 MUNSIEVILLE POLICE STATION MAIN TAXI RANK (Origin), KRUGERSDORP STATION MAIN TAXI RANK (Destination) - GPWRDMMTA1409(1001HK1000CE00050524)FROM MUNSINVILLE POLICE STATION MAIN TAXI

RANK, TURN LEFT INTO MOKGATLE STREET, TURN LEFT INTO GOPANE STREET, TURN LEFT INTO ROBERTBROOM DRIVE, TURN RIGHT INTO STERKFONTEIN ROAD, TURN LEFT INTO FOUNTEIN STREET, TURN LEFT INTO PRETORIA STREET MAIN RANK, DROP OFF, PROCEED AND TURN RIGHT INTO KRUGER STREET, PROCEED TO KRUGERSDORP STATION TAXI RANK, DROP OFF AND LOAD.

ALTENATIVELY: TURN RIGHT INTO VAN RIEBEEK STREET, TURN LEFT INTO COMMISSIONER STREET, TURN RIGHT INTO MUNSIE AVENUE, TURN LEFT INTO LUIPARD STREET, TURN RIGHT INTO KRUGER STREET AND PROCEED TO KRUGERSDORP STATION MAIN TAXI RANK, DROP OFF AND LOAD

RETURN ON THE SAME ROUTE PICK UP AND DROP OFF ALL THE WAY.

1) AOGPGP0120724 2) DM THAGE 3708050271084 6	3) 411 MONTSHIWA STREEET, MUNSIEVILLE, KRUGERSDORP, 1739 MUNSIEVILLE TAXI ASSOCIATION
4) not available New OL	5) 1 x 15 (Seating)
6)	Gazette Number: GPGWR261(NEW APPLICATIONS) (09 Dec 2016)

- 7.1.) Proposed List of Routes
- 7.1.1.) Minibus taxi-type service
- 7.1.1.1. KRUGERSDORP STATION MAIN TAXI RANK (Origin), RANDFONTEIN STATION MAIN TAXI RANK (Destination) -GPWRDMMTA1402(1000CE1001G110050515)FROM KRUGERDORP STATION MAIN TAXI RANK, LOAD, TURN LEFT INTO GEORGE NORTON STREET, TURN RIGHT INTO MONUMENT STREET, TURN RIGHT INTO MAIN REEF ROAD, PROCEED AND TURN RIGHT INTO STATION STREET AT HOMELAKE STATION, PROCEED ALONG STATION STREET UNTIL YOU TURN RIGHT INTO SUTHERLAND STREET. PROCEED TO RANDFONTEIN STATION MAIN TAXI RANK, DROP OFF AND LOAD. RETURN THE SAME ROUTE FIRST PICK UP FROM EXCEL GARAGE ALONG THE R28 ON FORWARD TRIP, ON RETURN TRIP FIRST PICK FROM ROAD HOUSE ON MAIN REEF ROAD.
- 7.1.1.2. KRUGERSDORP STATION MAIN TAXI RANK (Origin), LENASIA STATION MAIN TAXI RANK (Destination) -GPWRDMMTA1406(1000CE1001HJ10050516)FROM KRUGERSDORP MAIN STATION TAXI RANK, LOAD, TURN RIGHT INTO MARKET STREET, PROCEED AND TURN RIGHT INTO LUIPARD STREET, TURN RIGHT INTO K14, TURN LEFT INTO M14, PROCEED AND TURN RIGHT INTO R558, PROCEED AND TURN RIGHT INTO IMPALA ROAD, PROCEED AND CROSS THE RAILWAY LINE, TURN RIGHT INTO LENASIA DRIVE, TURN LEFT INTO RAIWAY STREET, TURN LEFT INTO ROSE STREET AND ENTER LENASIA STATION MAIN TAXI RANK, DROP OFF AND LOAD.

RETURN THE SAME ROUTE. NO PICK-UPS AND DROP-OFFS

7.1.1.3. KRUGERSDORP STATION MAIN TAXI RANK (Origin), PARK CITY MAIN TAXI RANK (Johannesburg) (Destination) -GPWRDMMTA1404(1001GA1000Z710050517)FROM KRUGERSDORP STATION MAIN TAXI RANK, LOAD, TURN RIGHT INTO GEORGE NORTON STREET, TURN RIGHT INTO MARKET STREET, TURN RIGHT INTO LUIPAARD STREET, PROCEED TO COMMISSIONER STREET, TURN LEFT INTO BARRAT ROAD, TURN RIGHT INTO ONDEKKERS ROAD, PROCEED AND JOIN SMITH STREET IN BRAAMFONTEIN, TURN RIGHT INTO HARRISON STREET, TURN LEFT INTO DEVILLIERS STREET PROCEED AND TURN LEFT INTO WANDERERS STREET AND TURN LEFT AGAIN INTO JOHANNESBURG PARK CITY MAIN TAXI RANK, DROP OFF AND LOAD. RETURN: FROM PARK CITY RANK TURN RIGHT INTO RISSIK, TURN LEFT INTO WOLMARANS, PROCEED AND JOIN ODERKKERS AND FROM THERE JOIN THE SAME ROUTE AS FOLLOWED TO JHB, BACK TO KRUGERSDORP MAIN STATION.

PICK UP ONLY AFTER CROSSING NORTON STREET IN ROODEPOORT. NO PICK-UPS ON FORWARD TRIP.

7.1.1.4. KRUGERSDORP STATION MAIN TAXI RANK (Origin), WESTGATE SHOPPING MALL MAIN TAXI RANK (Destination) - GPWRDMMTA1412(1000CE1001GC10050518)FROM KRUGERSDORP STATION MAIN TAXI RANK, LOAD, TURN RIGHT INTO GEORGE NORTON STREET, TURN RIGHT INTO MARKET STREET, TURN RIGHT INTO LUIPAARD STREET, PROCEED TO COMMISSIONER STREET, TURN LEFT INTO BARRAT ROAD, TURN RIGHT INTO ONDEKKERS ROAD, PROCEED AND TURN RIGHT INTO BONNY-DOONE STREET, PROCEED ALONG RAILWAY LINE, TURN LEFT INTO THE WESTGATE MALL MAIN TAXI RANK, DROP OFF AND LOAD. RETURN USING SAME ROUTE BACK TO KRUGERSDORP.

7.1.1.5. KRUGERSDORP STATION MAIN TAXI RANK (Origin), BOSMONT STATION TAXI RANK IN PRETORIA (Destination) -GPWRDMMTS1401(1000CE1001HP00050519)FROM KRUGERSDORP STATION MAIN TAXI RANK, LOAD, TURN RIGHT AND ENTER MARKET STREET, PROCEED AND TURN LEFT INTO PARDEKRAAL ROAD, PROCEED INTO R28, PROCEED AND JOIN N14, PROCEED UNTIL YOU ENTER BEN SCHOEMAN STREET, ENTER PRETORIA AT C-MAXIMUM PRISON ON POTGIETER STREET, TURN RIGHT INTO JACOB MAREE STREET, ENTER BOSMAN STREET MAIN TAXI RANK, DROP OFF AND LOAD.

ALTENATIVELY, FROM POTGIETER STREET, TURN LEFT INTO PROES STREET, TURN LEFT INTO JERUSALEM STREET AND PROCEED TO MARABASTAD TAXI RANK, OFFLOAD ONLY AND RETURN BACK TO BOSMONT STATION MAIN TAXI RANK. LOAD

RETURN BACK THE SAME ROUTE TO KRUGERSDORP STATION MAIN TAXI RANK

7.1.1.6. MUNSIEVILLE POLICE STATION MAIN TAXI RANK (Origin), WITPOORTJIE STATION MAIN TAXI RANK (Destination) - GPWRDMMTA1408(1001HK1001HO00050520)FROM MUNSIEVILLE POLICE STATION MAIN TAXI RANK, LOAD TURN LEFT INTO MOGOPANE STREET, PROCEED AND TURN LEFT INTO ROBERTBROOM DRIVE, TURN LEFT INTO CECIL KNIGHT STREET, TURN LEFT AND JOIN VILJOEN STREET, PROCEED TO VOORTREKKER DRIVE, PASS SILVER FIELD SHOPPING CENTER, TURN LEFT INTO THE WITPOORTJIE STATION. DROP OFF AND LOAD.

RETURN USING THE SAME ROUTE BACK TO MUNSIEVILLE

- 7.1.1.7. MUNSIEVILLE POLICE STATION MAIN TAXI RANK (Origin), DELPORT TRAFFIC DEPARTMENT (Destination) -GPWRDMMTA1410(1001HK1001HN00050521)FROM MUNSIEVILLE POLICE STATION MAIN TAXI RANK, LOAD, TURN LEFT INTO MOKGATLE STREET, TURN LEFT INTO GOPANE STREET, TURN RIGHT INTO ROBERTBROOM DRIVE, TURN LEFT INTO MOORKROFT ROAD, TURN RIGHT INTO RUSTERNBURG ROAD, PROCEED AND TURN RIGHT INTO WHEELER STREET, TURN RIGHT TOWARDS DELPORT TRAFFIC DEPARTMENT, MAKE A U-TURN, DROP OFF AND PICK UP AND RETURN USING THE SAME ROUTE.
- 7.1.1.8. MUNSIEVILLE POLICE STATION MAIN TAXI RANK (Origin), MAGALIESBURG BP GARAGE TEMPORARY ALLOCATED TAXI RANK (Destination) - GPWRDMMTA1411(1001HK1001HL00050522)FROM MUNSIEVILLE POLICE STATION MAIN TAXI RANK, LOAD, TURN LEFT INTO MOKGATLE STREET, TURN LEFT INTO GOPANE STREET, TURN RIGHT INTO ROBERTBROOM DRIVE, PROCEED TO T-JUNCTION AND TURN RIGHT INTO RUSTERNBURG ROAD, PROCEED INTO MAGALIESBURG BP GARAGE TEMPORARY ALLOCATED TAXI RANK, DROP OFF AND LOAD. RETURN USING THE SAME ROUTE.
- 7.1.1.9. MUNSIEVILLE POLICE STATION MAIN TAXI RANK (Origin), LERATONG HOSPITAL MAIN TAXI RANK (Destination) -GPWRDMMTA1405(1001HK1001FB00050523)FROM MUNSIEVILLE POLICE STATION TAXI RANK, LOAD, TURN LEFT INTO MOKGATLE STREET, TURN LEFT INTO GOPANE STREET, TURN LEFT INTO ROBERTBROOM DRIVE, TURN RIGHT INTO STERKFONTEIN ROAD, TURN LEFT INTO PRESIDENT STREET, TURN RIGHT INTO KRUGER STREET, TURN LEFT INTO COMMISSIONER STREET, PROCEED STRAIGHT AND JOIN MAIN REEF ROAD, TURN RIGHT INTO LUISHAM STREET, PROCEED AND JOIN ADCOCK ROAD, PROCEED AND TURN RIGHT INTO LERATONG HOSPITAL MAIN TAXI RANK, DROP OFF AND LOAD.

RETURN THE SAME ROUTE. NO PICK UPS NO DROP OFFS.

7.1.1.1 MUNSIEVILLE POLICE STATION MAIN TAXI RANK (Origin), KRUGERSDORP STATION MAIN TAXI RANK (Destination) - GPWRDMMTA1409(1001HK1000CE00050524)FROM MUNSINVILLE POLICE STATION MAIN TAXI RANK, TURN LEFT INTO MOKGATLE STREET, TURN LEFT INTO GOPANE STREET, TURN LEFT INTO ROBERTBROOM DRIVE, TURN RIGHT INTO STERKFONTEIN ROAD, TURN LEFT INTO FOUNTEIN STREET, TURN LEFT INTO PRETORIA STREET MAIN RANK, DROP OFF, PROCEED AND TURN RIGHT INTO KRUGER STREET, PROCEED TO KRUGERSDORP STATION TAXI RANK, DROP OFF AND LOAD.

ALTENATIVELY: TURN RIGHT INTO VAN RIEBEEK STREET, TURN LEFT INTO COMMISSIONER STREET, TURN RIGHT INTO MUNSIE AVENUE, TURN LEFT INTO LUIPARD STREET, TURN RIGHT INTO KRUGER STREET AND PROCEED TO KRUGERSDORP STATION MAIN TAXI RANK, DROP OFF AND LOAD

RETURN ON THE SAME ROUTE PICK UP AND DROP OFF ALL THE WAY. 6)

1) AOGPGP0120724 2) H MOANAKWENA 6603280346086 8

4) not available New OL

3) 921 MOGALE STREET, MUNSIEVILLE, KRUGERSDORP, 1739 MUNSIEVILLE TAXI

	100000000000000000000000000000000000000		
5)	1 x 15 (Seatin	a)	

Gazette Number: GPGWR261(NEW APPLICATIONS) (09 Dec 2016)

7.1.) Proposed List of Routes

7.1.1.) Minibus taxi-type service

- 7.1.1.1. KRUGERSDORP STATION MAIN TAXI RANK (Origin), RANDFONTEIN STATION MAIN TAXI RANK (Destination) -GPWRDMMTA1402(1000CE1001G110050515)FROM KRUGERDORP STATION MAIN TAXI RANK, LOAD, TURN LEFT INTO GEORGE NORTON STREET, TURN RIGHT INTO MONUMENT STREET, TURN RIGHT INTO MAIN REEF ROAD, PROCEED AND TURN RIGHT INTO STATION STREET AT HOMELAKE STATION, PROCEED ALONG STATION STREET UNTIL YOU TURN RIGHT INTO SUTHERLAND STREET. PROCEED TO RANDFONTEIN STATION MAIN TAXI RANK, DROP OFF AND LOAD. RETURN THE SAME ROUTE FIRST PICK UP FROM EXCEL GARAGE ALONG THE R28 ON FORWARD TRIP, ON RETURN TRIP FIRST PICK FROM ROAD HOUSE ON MAIN REEF ROAD.
- 7.1.1.2. KRUGERSDORP STATION MAIN TAXI RANK (Origin), LENASIA STATION MAIN TAXI RANK (Destination) -GPWRDMMTA1406(1000CE1001HJ10050516)FROM KRUGERSDORP MAIN STATION TAXI RANK, LOAD, TURN RIGHT INTO MARKET STREET, PROCEED AND TURN RIGHT INTO LUIPARD STREET, TURN RIGHT INTO K14, TURN LEFT INTO M14, PROCEED AND TURN RIGHT INTO R558, PROCEED AND TURN RIGHT INTO IMPALA ROAD, PROCEED AND CROSS THE RAILWAY LINE, TURN RIGHT INTO LENASIA DRIVE, TURN LEFT INTO RAIWAY STREET, TURN LEFT INTO ROSE STREET AND ENTER LENASIA STATION MAIN TAXI RANK, DROP OFF AND LOAD.

RETURN THE SAME ROUTE. NO PICK-UPS AND DROP-OFFS

7.1.1.3. KRUGERSDORP STATION MAIN TAXI RANK (Origin), PARK CITY MAIN TAXI RANK (Johannesburg) (Destination) -GPWRDMMTA1404(1001GA1000Z710050517)FROM KRUGERSDORP STATION MAIN TAXI RANK, LOAD, TURN RIGHT INTO GEORGE NORTON STREET, TURN RIGHT INTO MARKET STREET, TURN RIGHT INTO LUIPAARD STREET, PROCEED TO COMMISSIONER STREET, TURN LEFT INTO BARRAT ROAD, TURN RIGHT INTO ONDEKKERS ROAD, PROCEED AND JOIN SMITH STREET IN BRAAMFONTEIN, TURN RIGHT INTO HARRISON STREET, TURN LEFT INTO DEVILLIERS STREET PROCEED AND TURN LEFT INTO WANDERERS STREET AND TURN LEFT AGAIN INTO JOHANNESBURG PARK CITY MAIN TAXI RANK, DROP OFF AND LOAD. RETURN:

FROM PARK CITY RANK TURN RIGHT INTO RISSIK, TURN LEFT INTO WOLMARANS, PROCEED AND JOIN ODERKKERS AND FROM THERE JOIN THE SAME ROUTE AS FOLLOWED TO JHB, BACK TO KRUGERSDORP MAIN STATION.

PICK UP ONLY AFTER CROSSING NORTON STREET IN ROODEPOORT. NO PICK-UPS ON FORWARD TRIP.

7.1.1.4. KRUGERSDORP STATION MAIN TAXI RANK (Origin), WESTGATE SHOPPING MALL MAIN TAXI RANK (Destination) - GPWRDMMTA1412(1000CE1001GC10050518)FROM KRUGERSDORP STATION MAIN TAXI RANK, LOAD, TURN RIGHT INTO GEORGE NORTON STREET, TURN RIGHT INTO MARKET STREET, TURN RIGHT INTO LUIPAARD STREET, PROCEED TO COMMISSIONER STREET, TURN LEFT INTO BARRAT ROAD, TURN RIGHT INTO ONDEKKERS ROAD, PROCEED AND TURN RIGHT INTO BONNY-DOONE STREET, PROCEED ALONG RAILWAY LINE, TURN LEFT INTO THE WESTGATE MALL MAIN TAXI RANK, DROP OFF AND LOAD.

RETURN USING SAME ROUTE BACK TO KRUGERSDORP.

7.1.1.5. KRUGERSDORP STATION MAIN TAXI RANK (Origin), BOSMONT STATION TAXI RANK IN PRETORIA (Destination) -GPWRDMMTS1401(1000CE1001HP00050519)FROM KRUGERSDORP STATION MAIN TAXI RANK, LOAD, TURN RIGHT AND ENTER MARKET STREET, PROCEED AND TURN LEFT INTO PARDEKRAAL ROAD, PROCEED INTO R28, PROCEED AND JOIN N14, PROCEED UNTIL YOU ENTER BEN SCHOEMAN STREET, ENTER PRETORIA AT C-MAXIMUM PRISON ON POTGIETER STREET, TURN RIGHT INTO JACOB MAREE STREET, ENTER BOSMAN STREET MAIN TAXI RANK, DROP OFF AND LOAD.

ALTENATIVELY, FROM POTGIETER STREET, TURN LEFT INTO PROES STREET, TURN LEFT INTO JERUSALEM STREET AND PROCEED TO MARABASTAD TAXI RANK, OFFLOAD ONLY AND RETURN BACK TO BOSMONT STATION MAIN TAXI RANK. LOAD

RETURN BACK THE SAME ROUTE TO KRUGERSDORP STATION MAIN TAXI RANK

7.1.1.6. MUNSIEVILLE POLICE STATION MAIN TAXI RANK (Origin), WITPOORTJIE STATION MAIN TAXI RANK (Destination) - GPWRDMMTA1408(1001HK1001HO00050520)FROM MUNSIEVILLE POLICE STATION MAIN TAXI RANK, LOAD TURN LEFT INTO MOGOPANE STREET, PROCEED AND TURN LEFT INTO ROBERTBROOM DRIVE, TURN LEFT INTO CECIL KNIGHT STREET, TURN LEFT AND JOIN VILJOEN STREET, PROCEED TO VOORTREKKER DRIVE, PASS SILVER FIELD SHOPPING CENTER, TURN LEFT INTO THE WITPOORTJIE STATION. DROP OFF AND LOAD.

RETURN USING THE SAME ROUTE BACK TO MUNSIEVILLE

- 7.1.1.7. MUNSIEVILLE POLICE STATION MAIN TAXI RANK (Origin), DELPORT TRAFFIC DEPARTMENT (Destination) -GPWRDMMTA1410(1001HK1001HN00050521)FROM MUNSIEVILLE POLICE STATION MAIN TAXI RANK, LOAD, TURN LEFT INTO MOKGATLE STREET, TURN LEFT INTO GOPANE STREET, TURN RIGHT INTO ROBERTBROOM DRIVE, TURN LEFT INTO MOORKROFT ROAD, TURN RIGHT INTO RUSTERNBURG ROAD, PROCEED AND TURN RIGHT INTO WHEELER STREET, TURN RIGHT TOWARDS DELPORT TRAFFIC DEPARTMENT, MAKE A U-TURN, DROP OFF AND PICK UP AND RETURN USING THE SAME ROUTE.
- 7.1.1.8. MUNSIEVILLE POLICE STATION MAIN TAXI RANK (Origin), MAGALIESBURG BP GARAGE TEMPORARY ALLOCATED TAXI RANK (Destination) - GPWRDMMTA1411(1001HK1001HL00050522)FROM MUNSIEVILLE POLICE STATION MAIN TAXI RANK, LOAD, TURN LEFT INTO MOKGATLE STREET, TURN LEFT INTO GOPANE STREET, TURN RIGHT INTO ROBERTBROOM DRIVE, PROCEED TO T-JUNCTION AND TURN RIGHT INTO RUSTERNBURG ROAD, PROCEED INTO MAGALIESBURG BP GARAGE TEMPORARY ALLOCATED TAXI RANK, DROP OFF AND LOAD. RETURN USING THE SAME ROUTE.
- 7.1.1.9. MUNSIEVILLE POLICE STATION MAIN TAXI RANK (Origin), LERATONG HOSPITAL MAIN TAXI RANK (Destination) -GPWRDMMTA1405(1001HK1001FB00050523)FROM MUNSIEVILLE POLICE STATION TAXI RANK, LOAD, TURN LEFT INTO MOKGATLE STREET, TURN LEFT INTO GOPANE STREET, TURN LEFT INTO ROBERTBROOM DRIVE, TURN RIGHT INTO STERKFONTEIN ROAD, TURN LEFT INTO PRESIDENT STREET, TURN RIGHT INTO KRUGER STREET, TURN LEFT INTO COMMISSIONER STREET, PROCEED STRAIGHT AND JOIN MAIN REEF ROAD, TURN RIGHT INTO LUISHAM STREET, PROCEED AND JOIN ADCOCK ROAD, PROCEED AND TURN RIGHT INTO LERATONG HOSPITAL MAIN TAXI RANK, DROP OFF AND LOAD.

RETURN THE SAME ROUTE. NO PICK UPS NO DROP OFFS.

7.1.1.1 MUNSIEVILLE POLICE STATION MAIN TAXI RANK (Origin), KRUGERSDORP STATION MAIN TAXI RANK (Destination) - GPWRDMMTA1409(1001HK1000CE00050524)FROM MUNSINVILLE POLICE STATION MAIN TAXI RANK, TURN LEFT INTO MOKGATLE STREET, TURN LEFT INTO GOPANE STREET, TURN LEFT INTO ROBERTBROOM DRIVE, TURN RIGHT INTO STERKFONTEIN ROAD, TURN LEFT INTO FOUNTEIN STREET, TURN LEFT INTO PRETORIA STREET MAIN RANK, DROP OFF, PROCEED AND TURN RIGHT INTO KRUGER STREET, PROCEED TO KRUGERSDORP STATION TAXI RANK, DROP OFF AND LOAD.

ALTENATIVELY: TURN RIGHT INTO VAN RIEBEEK STREET, TURN LEFT INTO COMMISSIONER STREET, TURN RIGHT INTO MUNSIE AVENUE, TURN LEFT INTO LUIPARD STREET, TURN RIGHT INTO KRUGER STREET AND PROCEED TO KRUGERSDORP STATION MAIN TAXI RANK, DROP OFF AND LOAD

RETURN ON THE SAME ROUTE PICK UP AND DROP OFF ALL THE WAY.

1) AOGPGP0120725 2) M S TSHITE 5102265562081 0	3) 418MONSIWA STREET, MUNSIEVILLE, KRUGERSDORP, 1739 MUNSIEVILLE TAXI ASSOCIATION
4) not available New OL6)	5) 1 x 15 (Seating) Gazette Number: GPGWR261(NEW APPLICATIONS) (09 Dec 2016)

7.1.) Proposed List of Routes

7.1.1.) Minibus taxi-type service

7.1.1.1. KRUGERSDORP STATION MAIN TAXI RANK (Origin), RANDFONTEIN STATION MAIN TAXI RANK (Destination) -GPWRDMMTA1402(1000CE1001G110050515)FROM KRUGERDORP STATION MAIN TAXI RANK, LOAD, TURN LEFT INTO GEORGE NORTON STREET, TURN RIGHT INTO MONUMENT STREET, TURN RIGHT INTO MAIN REEF ROAD, PROCEED AND TURN RIGHT INTO STATION STREET AT HOMELAKE STATION, PROCEED ALONG STATION STREET UNTIL YOU TURN RIGHT INTO SUTHERLAND STREET. PROCEED TO RANDFONTEIN STATION MAIN TAXI RANK, DROP OFF AND LOAD.

RETURN THE SAME ROUTE

FIRST PICK UP FROM EXCEL GARAGE ALONG THE R28 ON FORWARD TRIP, ON RETURN TRIP FIRST PICK FROM ROAD HOUSE ON MAIN REEF ROAD.

7.1.1.2. KRUGERSDORP STATION MAIN TAXI RANK (Origin), LENASIA STATION MAIN TAXI RANK (Destination) -GPWRDMMTA1406(1000CE1001HJ10050516)FROM KRUGERSDORP MAIN STATION TAXI RANK, LOAD, TURN RIGHT INTO MARKET STREET, PROCEED AND TURN RIGHT INTO LUIPARD STREET, TURN RIGHT INTO K14, TURN LEFT INTO M14, PROCEED AND TURN RIGHT INTO R558, PROCEED AND TURN RIGHT INTO IMPALA ROAD, PROCEED AND CROSS THE RAILWAY LINE, TURN RIGHT INTO LENASIA DRIVE, TURN LEFT INTO RAIWAY STREET, TURN LEFT INTO ROSE STREET AND ENTER LENASIA STATION MAIN TAXI RANK, DROP OFF AND LOAD.

RETURN THE SAME ROUTE. NO PICK-UPS AND DROP-OFFS

7.1.1.3. KRUGERSDORP STATION MAIN TAXI RANK (Origin), PARK CITY MAIN TAXI RANK (Johannesburg) (Destination) -GPWRDMMTA1404(1001GA1000Z710050517)FROM KRUGERSDORP STATION MAIN TAXI RANK, LOAD, TURN RIGHT INTO GEORGE NORTON STREET, TURN RIGHT INTO MARKET STREET, TURN RIGHT INTO LUIPAARD STREET, PROCEED TO COMMISSIONER STREET, TURN LEFT INTO BARRAT ROAD, TURN RIGHT INTO ONDEKKERS ROAD, PROCEED AND JOIN SMITH STREET IN BRAAMFONTEIN, TURN RIGHT INTO HARRISON STREET, TURN LEFT INTO DEVILLIERS STREET PROCEED AND TURN LEFT INTO WANDERERS STREET AND TURN LEFT AGAIN INTO JOHANNESBURG PARK CITY MAIN TAXI RANK, DROP OFF AND LOAD. RETURN: FROM PARK CITY RANK TURN RIGHT INTO RISSIK, TURN LEFT INTO WOLMARANS, PROCEED AND JOIN ODERKKERS AND FROM THERE JOIN THE SAME ROUTE AS FOLLOWED TO JHB, BACK TO KRUGERSDORP MAIN STATION.

PICK UP ONLY AFTER CROSSING NORTON STREET IN ROODEPOORT. NO PICK-UPS ON FORWARD TRIP.

7.1.1.4. KRUGERSDORP STATION MAIN TAXI RANK (Origin), WESTGATE SHOPPING MALL MAIN TAXI RANK (Destination) - GPWRDMMTA1412(1000CE1001GC10050518)FROM KRUGERSDORP STATION MAIN TAXI RANK, LOAD, TURN RIGHT INTO GEORGE NORTON STREET, TURN RIGHT INTO MARKET STREET, TURN RIGHT INTO LUIPAARD STREET, PROCEED TO COMMISSIONER STREET, TURN LEFT INTO BARRAT ROAD, TURN RIGHT INTO ONDEKKERS ROAD, PROCEED AND TURN RIGHT INTO BONNY-DOONE STREET, PROCEED ALONG RAILWAY LINE, TURN LEFT INTO THE WESTGATE MALL MAIN TAXI RANK, DROP OFF AND LOAD.

RETURN USING SAME ROUTE BACK TO KRUGERSDORP.

7.1.1.5. KRUGERSDORP STATION MAIN TAXI RANK (Origin), BOSMONT STATION TAXI RANK IN PRETORIA (Destination) -GPWRDMMTS1401(1000CE1001HP00050519)FROM KRUGERSDORP STATION MAIN TAXI RANK, LOAD, TURN RIGHT AND ENTER MARKET STREET, PROCEED AND TURN LEFT INTO PARDEKRAAL ROAD, PROCEED INTO R28, PROCEED AND JOIN N14, PROCEED UNTIL YOU ENTER BEN SCHOEMAN STREET, ENTER PRETORIA AT C-MAXIMUM PRISON ON POTGIETER STREET, TURN RIGHT INTO JACOB MAREE STREET, ENTER BOSMAN STREET MAIN TAXI RANK, DROP OFF AND LOAD.

ALTENATIVELY, FROM POTGIETER STREET, TURN LEFT INTO PROES STREET, TURN LEFT INTO JERUSALEM STREET AND PROCEED TO MARABASTAD TAXI RANK, OFFLOAD ONLY AND RETURN BACK TO BOSMONT STATION MAIN TAXI RANK. LOAD

RETURN BACK THE SAME ROUTE TO KRUGERSDORP STATION MAIN TAXI RANK

7.1.1.6. MUNSIEVILLE POLICE STATION MAIN TAXI RANK (Origin), WITPOORTJIE STATION MAIN TAXI RANK (Destination) - GPWRDMMTA1408(1001HK1001HO00050520)FROM MUNSIEVILLE POLICE STATION MAIN TAXI RANK, LOAD TURN LEFT INTO MOGOPANE STREET, PROCEED AND TURN LEFT INTO ROBERTBROOM DRIVE, TURN LEFT INTO CECIL KNIGHT STREET, TURN LEFT AND JOIN VILJOEN STREET, PROCEED TO VOORTREKKER DRIVE, PASS SILVER FIELD SHOPPING CENTER, TURN LEFT INTO THE WITPOORTJIE STATION. DROP OFF AND LOAD.

RETURN USING THE SAME ROUTE BACK TO MUNSIEVILLE

7.1.1.7. MUNSIEVILLE POLICE STATION MAIN TAXI RANK (Origin), DELPORT TRAFFIC DEPARTMENT (Destination) -GPWRDMMTA1410(1001HK1001HN00050521)FROM MUNSIEVILLE POLICE STATION MAIN TAXI RANK, LOAD, TURN LEFT INTO MOKGATLE STREET, TURN LEFT INTO GOPANE STREET, TURN RIGHT INTO ROBERTBROOM DRIVE, TURN LEFT INTO MOORKROFT ROAD, TURN RIGHT INTO RUSTERNBURG ROAD, PROCEED AND TURN RIGHT INTO WHEELER STREET, TURN RIGHT TOWARDS DELPORT TRAFFIC DEPARTMENT, MAKE A U-TURN, DROP OFF AND PICK UP AND RETURN USING THE SAME ROUTE.

- 7.1.1.8. MUNSIEVILLE POLICE STATION MAIN TAXI RANK (Origin), MAGALIESBURG BP GARAGE TEMPORARY ALLOCATED TAXI RANK (Destination) - GPWRDMMTA1411(1001HK1001HL00050522)FROM MUNSIEVILLE POLICE STATION MAIN TAXI RANK, LOAD, TURN LEFT INTO MOKGATLE STREET, TURN LEFT INTO GOPANE STREET, TURN RIGHT INTO ROBERTBROOM DRIVE, PROCEED TO T-JUNCTION AND TURN RIGHT INTO RUSTERNBURG ROAD, PROCEED INTO MAGALIESBURG BP GARAGE TEMPORARY ALLOCATED TAXI RANK, DROP OFF AND LOAD. RETURN USING THE SAME ROUTE.
- 7.1.1.9. MUNSIEVILLE POLICE STATION MAIN TAXI RANK (Origin), LERATONG HOSPITAL MAIN TAXI RANK (Destination) -GPWRDMMTA1405(1001HK1001FB00050523)FROM MUNSIEVILLE POLICE STATION TAXI RANK, LOAD, TURN LEFT INTO MOKGATLE STREET, TURN LEFT INTO GOPANE STREET, TURN LEFT INTO ROBERTBROOM DRIVE, TURN RIGHT INTO STERKFONTEIN ROAD, TURN LEFT INTO PRESIDENT STREET, TURN RIGHT INTO KRUGER STREET, TURN LEFT INTO COMMISSIONER STREET, PROCEED STRAIGHT AND JOIN MAIN REEF ROAD, TURN RIGHT INTO LUISHAM STREET, PROCEED AND JOIN ADCOCK ROAD, PROCEED AND TURN RIGHT INTO LERATONG HOSPITAL MAIN TAXI RANK, DROP OFF AND LOAD.

RETURN THE SAME ROUTE. NO PICK UPS NO DROP OFFS.

7.1.1.1 MUNSIEVILLE POLICE STATION MAIN TAXI RANK (Origin), KRUGERSDORP STATION MAIN TAXI RANK (Destination) - GPWRDMMTA1409(1001HK1000CE00050524)FROM MUNSINVILLE POLICE STATION MAIN TAXI RANK, TURN LEFT INTO MOKGATLE STREET, TURN LEFT INTO GOPANE STREET, TURN LEFT INTO ROBERTBROOM DRIVE, TURN RIGHT INTO STERKFONTEIN ROAD, TURN LEFT INTO FOUNTEIN STREET, TURN LEFT INTO PRETORIA STREET MAIN RANK, DROP OFF, PROCEED AND TURN RIGHT INTO KRUGER STREET, PROCEED TO KRUGERSDORP STATION TAXI RANK, DROP OFF AND LOAD.

ALTENATIVELY: TURN RIGHT INTO VAN RIEBEEK STREET, TURN LEFT INTO COMMISSIONER STREET, TURN RIGHT INTO MUNSIE AVENUE, TURN LEFT INTO LUIPARD STREET, TURN RIGHT INTO KRUGER STREET AND PROCEED TO KRUGERSDORP STATION MAIN TAXI RANK, DROP OFF AND LOAD

RETURN ON THE SAME ROUTE PICK UP AND DROP OFF ALL THE WAY.

1) AOGPGP0120725 2) MV MANDLA 7408125744084 1	3) 4102 MAYIBUYE MUNSIEVILLE, KRUGERSDORP, MOGALE CITY, 1886 MUNSIEVILLE TAXI ASSOCIATION
4) not available New OL6)	5) 1 x 15 (Seating) Gazette Number: GPGWR261(NEW APPLICATIONS) (09 Dec 2016)

7.1.) Proposed List of Routes

7.1.1.) Minibus taxi-type service

- 7.1.1.1. KRUGERSDORP STATION MAIN TAXI RANK (Origin), RANDFONTEIN STATION MAIN TAXI RANK (Destination) -GPWRDMMTA1402(1000CE1001G110050515)FROM KRUGERDORP STATION MAIN TAXI RANK, LOAD, TURN LEFT INTO GEORGE NORTON STREET, TURN RIGHT INTO MONUMENT STREET, TURN RIGHT INTO MAIN REEF ROAD, PROCEED AND TURN RIGHT INTO STATION STREET AT HOMELAKE STATION, PROCEED ALONG STATION STREET UNTIL YOU TURN RIGHT INTO SUTHERLAND STREET. PROCEED TO RANDFONTEIN STATION MAIN TAXI RANK, DROP OFF AND LOAD. RETURN THE SAME ROUTE FIRST PICK UP FROM EXCEL GARAGE ALONG THE R28 ON FORWARD TRIP, ON RETURN TRIP FIRST PICK FROM ROAD HOUSE ON MAIN REEF ROAD.
- 7.1.1.2. KRUGERSDORP STATION MAIN TAXI RANK (Origin), LENASIA STATION MAIN TAXI RANK (Destination) -GPWRDMMTA1406(1000CE1001HJ10050516)FROM KRUGERSDORP MAIN STATION TAXI RANK, LOAD, TURN RIGHT INTO MARKET STREET, PROCEED AND TURN RIGHT INTO LUIPARD STREET, TURN RIGHT INTO K14, TURN LEFT INTO M14, PROCEED AND TURN RIGHT INTO R558, PROCEED AND TURN RIGHT INTO IMPALA ROAD, PROCEED AND CROSS THE RAILWAY LINE, TURN RIGHT INTO LENASIA DRIVE, TURN LEFT INTO RAIWAY STREET, TURN LEFT INTO ROSE STREET AND ENTER LENASIA STATION MAIN TAXI RANK, DROP OFF AND LOAD.

RETURN THE SAME ROUTE. NO PICK-UPS AND DROP-OFFS 7.1.1.3. KRUGERSDORP STATION MAIN TAXI RANK (Origin), PARK CITY MAIN TAXI RANK (Johannesburg) (Destination) -GPWRDMMTA1404(1001GA1000Z710050517)FROM KRUGERSDORP STATION MAIN TAXI RANK, LOAD, TURN RIGHT INTO GEORGE NORTON STREET, TURN RIGHT INTO MARKET STREET, TURN RIGHT INTO LUIPAARD STREET, PROCEED TO COMMISSIONER STREET, TURN LEFT INTO BARRAT ROAD, TURN RIGHT INTO ONDEKKERS ROAD, PROCEED AND JOIN SMITH STREET IN BRAAMFONTEIN, TURN RIGHT INTO HARRISON STREET, TURN LEFT INTO DEVILLIERS STREET PROCEED AND TURN LEFT INTO WANDERERS STREET AND TURN LEFT AGAIN INTO JOHANNESBURG PARK CITY MAIN TAXI RANK, DROP OFF AND LOAD. RETURN: FROM PARK CITY RANK TURN RIGHT INTO RISSIK, TURN LEFT INTO WOLMARANS, PROCEED AND JOIN

FROM PARK CITY RANK TURN RIGHT INTO RISSIK, TURN LEFT INTO WOLMARANS, PROCEED AND JOIN ODERKKERS AND FROM THERE JOIN THE SAME ROUTE AS FOLLOWED TO JHB, BACK TO KRUGERSDORP MAIN STATION.

PICK UP ONLY AFTER CROSSING NORTON STREET IN ROODEPOORT. NO PICK-UPS ON FORWARD TRIP.

7.1.1.4. KRUGERSDORP STATION MAIN TAXI RANK (Origin), WESTGATE SHOPPING MALL MAIN TAXI RANK (Destination) - GPWRDMMTA1412(1000CE1001GC10050518)FROM KRUGERSDORP STATION MAIN TAXI RANK, LOAD, TURN RIGHT INTO GEORGE NORTON STREET, TURN RIGHT INTO MARKET STREET, TURN RIGHT INTO LUIPAARD STREET, PROCEED TO COMMISSIONER STREET, TURN LEFT INTO BARRAT ROAD, TURN RIGHT INTO ONDEKKERS ROAD, PROCEED AND TURN RIGHT INTO BONNY-DOONE STREET, PROCEED ALONG RAILWAY LINE, TURN LEFT INTO THE WESTGATE MALL MAIN TAXI RANK, DROP OFF AND LOAD.

RETURN USING SAME ROUTE BACK TO KRUGERSDORP.

7.1.1.5. KRUGERSDORP STATION MAIN TAXI RANK (Origin), BOSMONT STATION TAXI RANK IN PRETORIA (Destination) -GPWRDMMTS1401(1000CE1001HP00050519)FROM KRUGERSDORP STATION MAIN TAXI RANK, LOAD, TURN RIGHT AND ENTER MARKET STREET, PROCEED AND TURN LEFT INTO PARDEKRAAL ROAD, PROCEED INTO R28, PROCEED AND JOIN N14, PROCEED UNTIL YOU ENTER BEN SCHOEMAN STREET, ENTER PRETORIA AT C-MAXIMUM PRISON ON POTGIETER STREET, TURN RIGHT INTO JACOB MAREE STREET, ENTER BOSMAN STREET MAIN TAXI RANK, DROP OFF AND LOAD.

ALTENATIVELY, FROM POTGIETER STREET, TURN LEFT INTO PROES STREET, TURN LEFT INTO JERUSALEM STREET AND PROCEED TO MARABASTAD TAXI RANK, OFFLOAD ONLY AND RETURN BACK TO BOSMONT STATION MAIN TAXI RANK. LOAD

RETURN BACK THE SAME ROUTE TO KRUGERSDORP STATION MAIN TAXI RANK

7.1.1.6. MUNSIEVILLE POLICE STATION MAIN TAXI RANK (Origin), WITPOORTJIE STATION MAIN TAXI RANK (Destination) - GPWRDMMTA1408(1001HK1001HO00050520)FROM MUNSIEVILLE POLICE STATION MAIN TAXI RANK, LOAD TURN LEFT INTO MOGOPANE STREET, PROCEED AND TURN LEFT INTO ROBERTBROOM DRIVE, TURN LEFT INTO CECIL KNIGHT STREET, TURN LEFT AND JOIN VILJOEN STREET, PROCEED TO VOORTREKKER DRIVE, PASS SILVER FIELD SHOPPING CENTER, TURN LEFT INTO THE WITPOORTJIE STATION. DROP OFF AND LOAD.

RETURN USING THE SAME ROUTE BACK TO MUNSIEVILLE

- 7.1.1.7. MUNSIEVILLE POLICE STATION MAIN TAXI RANK (Origin), DELPORT TRAFFIC DEPARTMENT (Destination) -GPWRDMMTA1410(1001HK1001HN00050521)FROM MUNSIEVILLE POLICE STATION MAIN TAXI RANK, LOAD, TURN LEFT INTO MOKGATLE STREET, TURN LEFT INTO GOPANE STREET, TURN RIGHT INTO ROBERTBROOM DRIVE, TURN LEFT INTO MOORKROFT ROAD, TURN RIGHT INTO RUSTERNBURG ROAD, PROCEED AND TURN RIGHT INTO WHEELER STREET, TURN RIGHT TOWARDS DELPORT TRAFFIC DEPARTMENT, MAKE A U-TURN, DROP OFF AND PICK UP AND RETURN USING THE SAME ROUTE.
- 7.1.1.8. MUNSIEVILLE POLICE STATION MAIN TAXI RANK (Origin), MAGALIESBURG BP GARAGE TEMPORARY ALLOCATED TAXI RANK (Destination) - GPWRDMMTA1411(1001HK1001HL00050522)FROM MUNSIEVILLE POLICE STATION MAIN TAXI RANK, LOAD, TURN LEFT INTO MOKGATLE STREET, TURN LEFT INTO GOPANE STREET, TURN RIGHT INTO ROBERTBROOM DRIVE, PROCEED TO T-JUNCTION AND TURN RIGHT INTO RUSTERNBURG ROAD, PROCEED INTO MAGALIESBURG BP GARAGE TEMPORARY ALLOCATED TAXI RANK, DROP OFF AND LOAD. RETURN USING THE SAME ROUTE.
- 7.1.1.9. MUNSIEVILLE POLICE STATION MAIN TAXI RANK (Origin), LERATONG HOSPITAL MAIN TAXI RANK (Destination) -GPWRDMMTA1405(1001HK1001FB00050523)FROM MUNSIEVILLE POLICE STATION TAXI RANK, LOAD, TURN LEFT INTO MOKGATLE STREET, TURN LEFT INTO GOPANE STREET, TURN LEFT INTO ROBERTBROOM DRIVE, TURN RIGHT INTO STERKFONTEIN ROAD, TURN LEFT INTO PRESIDENT STREET, TURN RIGHT INTO KRUGER STREET, TURN LEFT INTO COMMISSIONER STREET, PROCEED STRAIGHT AND JOIN MAIN REEF ROAD, TURN

RIGHT INTO LUISHAM STREET, PROCEED AND JOIN ADCOCK ROAD, PROCEED AND TURN RIGHT INTO LERATONG HOSPITAL MAIN TAXI RANK, DROP OFF AND LOAD.

RETURN THE SAME ROUTE. NO PICK UPS NO DROP OFFS.

7.1.1.1 MUNSIEVILLE POLICE STATION MAIN TAXI RANK (Origin), KRUGERSDORP STATION MAIN TAXI RANK (Destination) - GPWRDMMTA1409(1001HK1000CE00050524)FROM MUNSINVILLE POLICE STATION MAIN TAXI RANK, TURN LEFT INTO MOKGATLE STREET, TURN LEFT INTO GOPANE STREET, TURN LEFT INTO ROBERTBROOM DRIVE, TURN RIGHT INTO STERKFONTEIN ROAD, TURN LEFT INTO FOUNTEIN STREET, TURN LEFT INTO PRETORIA STREET MAIN RANK, DROP OFF, PROCEED AND TURN RIGHT INTO KRUGER STREET, PROCEED TO KRUGERSDORP STATION TAXI RANK, DROP OFF AND LOAD.

ALTENATIVELY: TURN RIGHT INTO VAN RIEBEEK STREET, TURN LEFT INTO COMMISSIONER STREET, TURN RIGHT INTO MUNSIE AVENUE, TURN LEFT INTO LUIPARD STREET, TURN RIGHT INTO KRUGER STREET AND PROCEED TO KRUGERSDORP STATION MAIN TAXI RANK, DROP OFF AND LOAD

RETURN ON THE SAME ROUTE PICK UP AND DROP OFF ALL THE WAY.

1) AOGPGP0120725 2) DM THAGE 3708050271084 2	3) 411 MONTSHIWA STREEET, MUNSIEVILLE, KRUGERSDORP, 1739 MUNSIEVILLE TAXI ASSOCIATION
4) not available New OL	5) 1 x 15 (Seating)
6)	Gazette Number: GPGWR261(NEW APPLICATIONS) (09 Dec 2016)

7.1.) Proposed List of Routes

7.1.1.) Minibus taxi-type service

- 7.1.1.1. KRUGERSDORP STATION MAIN TAXI RANK (Origin), RANDFONTEIN STATION MAIN TAXI RANK (Destination) -GPWRDMMTA1402(1000CE1001G110050515)FROM KRUGERDORP STATION MAIN TAXI RANK, LOAD, TURN LEFT INTO GEORGE NORTON STREET, TURN RIGHT INTO MONUMENT STREET, TURN RIGHT INTO MAIN REEF ROAD, PROCEED AND TURN RIGHT INTO STATION STREET AT HOMELAKE STATION, PROCEED ALONG STATION STREET UNTIL YOU TURN RIGHT INTO SUTHERLAND STREET. PROCEED TO RANDFONTEIN STATION MAIN TAXI RANK, DROP OFF AND LOAD. RETURN THE SAME ROUTE FIRST PICK UP FROM EXCEL GARAGE ALONG THE R28 ON FORWARD TRIP, ON RETURN TRIP FIRST PICK FROM ROAD HOUSE ON MAIN REEF ROAD.
- 7.1.1.2. KRUGERSDORP STATION MAIN TAXI RANK (Origin), LENASIA STATION MAIN TAXI RANK (Destination) -GPWRDMMTA1406(1000CE1001HJ10050516)FROM KRUGERSDORP MAIN STATION TAXI RANK, LOAD, TURN RIGHT INTO MARKET STREET, PROCEED AND TURN RIGHT INTO LUIPARD STREET, TURN RIGHT INTO K14, TURN LEFT INTO M14, PROCEED AND TURN RIGHT INTO R558, PROCEED AND TURN RIGHT INTO IMPALA ROAD, PROCEED AND CROSS THE RAILWAY LINE, TURN RIGHT INTO LENASIA DRIVE, TURN LEFT INTO RAIWAY STREET, TURN LEFT INTO ROSE STREET AND ENTER LENASIA STATION MAIN TAXI RANK, DROP OFF AND LOAD.

RETURN THE SAME ROUTE. NO PICK-UPS AND DROP-OFFS

7.1.1.3. KRUGERSDORP STATION MAIN TAXI RANK (Origin), PARK CITY MAIN TAXI RANK (Johannesburg) (Destination) -GPWRDMMTA1404(1001GA1000Z710050517)FROM KRUGERSDORP STATION MAIN TAXI RANK, LOAD, TURN RIGHT INTO GEORGE NORTON STREET, TURN RIGHT INTO MARKET STREET, TURN RIGHT INTO LUIPAARD STREET, PROCEED TO COMMISSIONER STREET, TURN LEFT INTO BARRAT ROAD, TURN RIGHT INTO ONDEKKERS ROAD, PROCEED AND JOIN SMITH STREET IN BRAAMFONTEIN, TURN RIGHT INTO HARRISON STREET, TURN LEFT INTO DEVILLIERS STREET PROCEED AND TURN LEFT INTO WANDERERS STREET AND TURN LEFT AGAIN INTO JOHANNESBURG PARK CITY MAIN TAXI RANK, DROP OFF AND LOAD. RETURN:

FROM PARK CITY RANK TURN RIGHT INTO RISSIK, TURN LEFT INTO WOLMARANS, PROCEED AND JOIN ODERKKERS AND FROM THERE JOIN THE SAME ROUTE AS FOLLOWED TO JHB, BACK TO KRUGERSDORP MAIN STATION.

PICK UP ONLY AFTER CROSSING NORTON STREET IN ROODEPOORT. NO PICK-UPS ON FORWARD TRIP.

7.1.1.4. KRUGERSDORP STATION MAIN TAXI RANK (Origin), WESTGATE SHOPPING MALL MAIN TAXI RANK (Destination) - GPWRDMMTA1412(1000CE1001GC10050518)FROM KRUGERSDORP STATION MAIN TAXI RANK, LOAD, TURN RIGHT INTO GEORGE NORTON STREET, TURN RIGHT INTO MARKET STREET, TURN RIGHT INTO LUIPAARD STREET, PROCEED TO COMMISSIONER STREET, TURN LEFT INTO BARRAT ROAD, TURN RIGHT INTO ONDEKKERS ROAD, PROCEED AND TURN RIGHT INTO BONNY-DOONE STREET, PROCEED ALONG RAILWAY LINE, TURN LEFT INTO THE WESTGATE MALL MAIN TAXI RANK, DROP OFF AND LOAD.

RETURN USING SAME ROUTE BACK TO KRUGERSDORP.

7.1.1.5. KRUGERSDORP STATION MAIN TAXI RANK (Origin), BOSMONT STATION TAXI RANK IN PRETORIA (Destination) -GPWRDMMTS1401(1000CE1001HP00050519)FROM KRUGERSDORP STATION MAIN TAXI RANK, LOAD, TURN RIGHT AND ENTER MARKET STREET, PROCEED AND TURN LEFT INTO PARDEKRAAL ROAD, PROCEED INTO R28, PROCEED AND JOIN N14, PROCEED UNTIL YOU ENTER BEN SCHOEMAN STREET, ENTER PRETORIA AT C-MAXIMUM PRISON ON POTGIETER STREET, TURN RIGHT INTO JACOB MAREE STREET, ENTER BOSMAN STREET MAIN TAXI RANK, DROP OFF AND LOAD.

ALTENATIVELY, FROM POTGIETER STREET, TURN LEFT INTO PROES STREET, TURN LEFT INTO JERUSALEM STREET AND PROCEED TO MARABASTAD TAXI RANK, OFFLOAD ONLY AND RETURN BACK TO BOSMONT STATION MAIN TAXI RANK. LOAD

RETURN BACK THE SAME ROUTE TO KRUGERSDORP STATION MAIN TAXI RANK

7.1.1.6. MUNSIEVILLE POLICE STATION MAIN TAXI RANK (Origin), WITPOORTJIE STATION MAIN TAXI RANK (Destination) - GPWRDMMTA1408(1001HK1001HO00050520)FROM MUNSIEVILLE POLICE STATION MAIN TAXI RANK, LOAD TURN LEFT INTO MOGOPANE STREET, PROCEED AND TURN LEFT INTO ROBERTBROOM DRIVE, TURN LEFT INTO CECIL KNIGHT STREET, TURN LEFT AND JOIN VILJOEN STREET, PROCEED TO VOORTREKKER DRIVE, PASS SILVER FIELD SHOPPING CENTER, TURN LEFT INTO THE WITPOORTJIE STATION. DROP OFF AND LOAD.

RETURN USING THE SAME ROUTE BACK TO MUNSIEVILLE

- 7.1.1.7. MUNSIEVILLE POLICE STATION MAIN TAXI RANK (Origin), DELPORT TRAFFIC DEPARTMENT (Destination) -GPWRDMMTA1410(1001HK1001HN00050521)FROM MUNSIEVILLE POLICE STATION MAIN TAXI RANK, LOAD, TURN LEFT INTO MOKGATLE STREET, TURN LEFT INTO GOPANE STREET, TURN RIGHT INTO ROBERTBROOM DRIVE, TURN LEFT INTO MOORKROFT ROAD, TURN RIGHT INTO RUSTERNBURG ROAD, PROCEED AND TURN RIGHT INTO WHEELER STREET, TURN RIGHT TOWARDS DELPORT TRAFFIC DEPARTMENT, MAKE A U-TURN, DROP OFF AND PICK UP AND RETURN USING THE SAME ROUTE.
- 7.1.1.8. MUNSIEVILLE POLICE STATION MAIN TAXI RANK (Origin), MAGALIESBURG BP GARAGE TEMPORARY ALLOCATED TAXI RANK (Destination) - GPWRDMMTA1411(1001HK1001HL00050522)FROM MUNSIEVILLE POLICE STATION MAIN TAXI RANK, LOAD, TURN LEFT INTO MOKGATLE STREET, TURN LEFT INTO GOPANE STREET, TURN RIGHT INTO ROBERTBROOM DRIVE, PROCEED TO T-JUNCTION AND TURN RIGHT INTO RUSTERNBURG ROAD, PROCEED INTO MAGALIESBURG BP GARAGE TEMPORARY ALLOCATED TAXI RANK, DROP OFF AND LOAD. RETURN USING THE SAME ROUTE.
- 7.1.1.9. MUNSIEVILLE POLICE STATION MAIN TAXI RANK (Origin), LERATONG HOSPITAL MAIN TAXI RANK (Destination) -GPWRDMMTA1405(1001HK1001FB00050523)FROM MUNSIEVILLE POLICE STATION TAXI RANK, LOAD, TURN LEFT INTO MOKGATLE STREET, TURN LEFT INTO GOPANE STREET, TURN LEFT INTO ROBERTBROOM DRIVE, TURN RIGHT INTO STERKFONTEIN ROAD, TURN LEFT INTO PRESIDENT STREET, TURN RIGHT INTO KRUGER STREET, TURN LEFT INTO COMMISSIONER STREET, PROCEED STRAIGHT AND JOIN MAIN REEF ROAD, TURN RIGHT INTO LUISHAM STREET, PROCEED AND JOIN ADCOCK ROAD, PROCEED AND TURN RIGHT INTO LERATONG HOSPITAL MAIN TAXI RANK, DROP OFF AND LOAD.

RETURN THE SAME ROUTE. NO PICK UPS NO DROP OFFS.

7.1.1.1 MUNSIEVILLE POLICE STATION MAIN TAXI RANK (Origin), KRUGERSDORP STATION MAIN TAXI RANK (Destination) - GPWRDMMTA1409(1001HK1000CE00050524)FROM MUNSINVILLE POLICE STATION MAIN TAXI RANK, TURN LEFT INTO MOKGATLE STREET, TURN LEFT INTO GOPANE STREET, TURN LEFT INTO ROBERTBROOM DRIVE, TURN RIGHT INTO STERKFONTEIN ROAD, TURN LEFT INTO FOUNTEIN STREET, TURN LEFT INTO PRETORIA STREET MAIN RANK, DROP OFF, PROCEED AND TURN RIGHT INTO KRUGER STREET, PROCEED TO KRUGERSDORP STATION TAXI RANK, DROP OFF AND LOAD.

ALTENATIVELY: TURN RIGHT INTO VAN RIEBEEK STREET, TURN LEFT INTO COMMISSIONER STREET, TURN 23

RIGHT INTO MUNSIE AVENUE, TURN LEFT INTO LUIPARD STREET, TURN RIGHT INTO KRUGER STREET AND PROCEED TO KRUGERSDORP STATION MAIN TAXI RANK, DROP OFF AND LOAD

RETURN ON THE SAME ROUTE PICK UP AND DROP OFF ALL THE WAY.

1) AOGPGP0120725 2) H MOANAKWENA 6603280346086 5	3) 921 MOGALE STREET, MUNSIEVILLE, KRUGERSDORP, 1739 MUNSIEVILLE TAXI ASSOCIATION
4) not available New OL6)	5) 1 x 15 (Seating) Gazette Number: GPGWR261(NEW APPLICATIONS) (09 Dec 2016)

7.1.) Proposed List of Routes

7.1.1.) Minibus taxi-type service

7.1.1.1. KRUGERSDORP STATION MAIN TAXI RANK (Origin), RANDFONTEIN STATION MAIN TAXI RANK (Destination) -GPWRDMMTA1402(1000CE1001G110050515)FROM KRUGERDORP STATION MAIN TAXI RANK, LOAD, TURN LEFT INTO GEORGE NORTON STREET, TURN RIGHT INTO MONUMENT STREET, TURN RIGHT INTO MAIN REEF ROAD, PROCEED AND TURN RIGHT INTO STATION STREET AT HOMELAKE STATION, PROCEED ALONG STATION STREET UNTIL YOU TURN RIGHT INTO SUTHERLAND STREET. PROCEED TO RANDFONTEIN STATION MAIN TAXI RANK, DROP OFF AND LOAD. RETURN THE SAME ROUTE FIRST PICK UP FROM EXCEL GARAGE ALONG THE R28 ON FORWARD TRIP, ON RETURN TRIP FIRST PICK FROM ROAD HOUSE ON MAIN REEF ROAD.

7.1.1.2. KRUGERSDORP STATION MAIN TAXI RANK (Origin), LENASIA STATION MAIN TAXI RANK (Destination) -GPWRDMMTA1406(1000CE1001HJ10050516)FROM KRUGERSDORP MAIN STATION TAXI RANK, LOAD, TURN RIGHT INTO MARKET STREET, PROCEED AND TURN RIGHT INTO LUIPARD STREET, TURN RIGHT INTO K14, TURN LEFT INTO M14, PROCEED AND TURN RIGHT INTO R558, PROCEED AND TURN RIGHT INTO IMPALA ROAD, PROCEED AND CROSS THE RAILWAY LINE, TURN RIGHT INTO LENASIA DRIVE, TURN LEFT INTO RAIWAY STREET, TURN LEFT INTO ROSE STREET AND ENTER LENASIA STATION MAIN TAXI RANK, DROP OFF AND LOAD.

RETURN THE SAME ROUTE. NO PICK-UPS AND DROP-OFFS

7.1.1.3. KRUGERSDORP STATION MAIN TAXI RANK (Origin), PARK CITY MAIN TAXI RANK (Johannesburg) (Destination) -GPWRDMMTA1404(1001GA1000Z710050517)FROM KRUGERSDORP STATION MAIN TAXI RANK, LOAD, TURN RIGHT INTO GEORGE NORTON STREET, TURN RIGHT INTO MARKET STREET, TURN RIGHT INTO LUIPAARD STREET, PROCEED TO COMMISSIONER STREET, TURN LEFT INTO BARRAT ROAD, TURN RIGHT INTO HARRISON ONDEKKERS ROAD, PROCEED AND JOIN SMITH STREET IN BRAAMFONTEIN, TURN RIGHT INTO HARRISON STREET, TURN LEFT INTO DEVILLIERS STREET PROCEED AND TURN LEFT INTO WANDERERS STREET AND TURN LEFT AGAIN INTO JOHANNESBURG PARK CITY MAIN TAXI RANK, DROP OFF AND LOAD. RETURN: FROM PARK CITY RANK TURN RIGHT INTO RISSIK, TURN LEFT INTO WOLMARANS, PROCEED AND JOIN ODERKKERS AND FROM THERE JOIN THE SAME ROUTE AS FOLLOWED TO JHB, BACK TO KRUGERSDORP MAIN STATION.

PICK UP ONLY AFTER CROSSING NORTON STREET IN ROODEPOORT. NO PICK-UPS ON FORWARD TRIP.

7.1.1.4. KRUGERSDORP STATION MAIN TAXI RANK (Origin), WESTGATE SHOPPING MALL MAIN TAXI RANK (Destination) - GPWRDMMTA1412(1000CE1001GC10050518)FROM KRUGERSDORP STATION MAIN TAXI RANK, LOAD, TURN RIGHT INTO GEORGE NORTON STREET, TURN RIGHT INTO MARKET STREET, TURN RIGHT INTO LUIPAARD STREET, PROCEED TO COMMISSIONER STREET, TURN LEFT INTO BARRAT ROAD, TURN RIGHT INTO ONDEKKERS ROAD, PROCEED AND TURN RIGHT INTO BONNY-DOONE STREET, PROCEED ALONG RAILWAY LINE, TURN LEFT INTO THE WESTGATE MALL MAIN TAXI RANK, DROP OFF AND LOAD.

RETURN USING SAME ROUTE BACK TO KRUGERSDORP.

7.1.1.5. KRUGERSDORP STATION MAIN TAXI RANK (Origin), BOSMONT STATION TAXI RANK IN PRETORIA (Destination) -GPWRDMMTS1401(1000CE1001HP00050519)FROM KRUGERSDORP STATION MAIN TAXI RANK, LOAD, TURN RIGHT AND ENTER MARKET STREET, PROCEED AND TURN LEFT INTO PARDEKRAAL ROAD, PROCEED INTO R28, PROCEED AND JOIN N14, PROCEED UNTIL YOU ENTER BEN SCHOEMAN STREET, ENTER PRETORIA AT C-MAXIMUM PRISON ON POTGIETER STREET, TURN RIGHT INTO JACOB MAREE STREET, ENTER BOSMAN STREET MAIN TAXI RANK, DROP OFF AND LOAD.

ALTENATIVELY, FROM POTGIETER STREET, TURN LEFT INTO PROES STREET, TURN LEFT INTO JERUSALEM STREET AND PROCEED TO MARABASTAD TAXI RANK, OFFLOAD ONLY AND RETURN BACK TO BOSMONT STATION MAIN TAXI RANK. LOAD

RETURN BACK THE SAME ROUTE TO KRUGERSDORP STATION MAIN TAXI RANK

7.1.1.6. MUNSIEVILLE POLICE STATION MAIN TAXI RANK (Origin), WITPOORTJIE STATION MAIN TAXI RANK (Destination) - GPWRDMMTA1408(1001HK1001HO00050520)FROM MUNSIEVILLE POLICE STATION MAIN TAXI RANK, LOAD TURN LEFT INTO MOGOPANE STREET, PROCEED AND TURN LEFT INTO ROBERTBROOM DRIVE, TURN LEFT INTO CECIL KNIGHT STREET, TURN LEFT AND JOIN VILJOEN STREET, PROCEED TO VOORTREKKER DRIVE, PASS SILVER FIELD SHOPPING CENTER, TURN LEFT INTO THE WITPOORTJIE STATION. DROP OFF AND LOAD.

RETURN USING THE SAME ROUTE BACK TO MUNSIEVILLE

- 7.1.1.7. MUNSIEVILLE POLICE STATION MAIN TAXI RANK (Origin), DELPORT TRAFFIC DEPARTMENT (Destination) -GPWRDMMTA1410(1001HK1001HN00050521)FROM MUNSIEVILLE POLICE STATION MAIN TAXI RANK, LOAD, TURN LEFT INTO MOKGATLE STREET, TURN LEFT INTO GOPANE STREET, TURN RIGHT INTO ROBERTBROOM DRIVE, TURN LEFT INTO MOORKROFT ROAD, TURN RIGHT INTO RUSTERNBURG ROAD, PROCEED AND TURN RIGHT INTO WHEELER STREET, TURN RIGHT TOWARDS DELPORT TRAFFIC DEPARTMENT, MAKE A U-TURN, DROP OFF AND PICK UP AND RETURN USING THE SAME ROUTE.
- 7.1.1.8. MUNSIEVILLE POLICE STATION MAIN TAXI RANK (Origin), MAGALIESBURG BP GARAGE TEMPORARY ALLOCATED TAXI RANK (Destination) - GPWRDMMTA1411(1001HK1001HL00050522)FROM MUNSIEVILLE POLICE STATION MAIN TAXI RANK, LOAD, TURN LEFT INTO MOKGATLE STREET, TURN LEFT INTO GOPANE STREET, TURN RIGHT INTO ROBERTBROOM DRIVE, PROCEED TO T-JUNCTION AND TURN RIGHT INTO RUSTERNBURG ROAD, PROCEED INTO MAGALIESBURG BP GARAGE TEMPORARY ALLOCATED TAXI RANK, DROP OFF AND LOAD. RETURN USING THE SAME ROUTE.
- 7.1.1.9. MUNSIEVILLE POLICE STATION MAIN TAXI RANK (Origin), LERATONG HOSPITAL MAIN TAXI RANK (Destination) -GPWRDMMTA1405(1001HK1001FB00050523)FROM MUNSIEVILLE POLICE STATION TAXI RANK, LOAD, TURN LEFT INTO MOKGATLE STREET, TURN LEFT INTO GOPANE STREET, TURN LEFT INTO ROBERTBROOM DRIVE, TURN RIGHT INTO STERKFONTEIN ROAD, TURN LEFT INTO PRESIDENT STREET, TURN RIGHT INTO KRUGER STREET, TURN LEFT INTO COMMISSIONER STREET, PROCEED STRAIGHT AND JOIN MAIN REEF ROAD, TURN RIGHT INTO LUISHAM STREET, PROCEED AND JOIN ADCOCK ROAD, PROCEED AND TURN RIGHT INTO LERATONG HOSPITAL MAIN TAXI RANK, DROP OFF AND LOAD.

RETURN THE SAME ROUTE. NO PICK UPS NO DROP OFFS.

7.1.1.1 MUNSIEVILLE POLICE STATION MAIN TAXI RANK (Origin), KRUGERSDORP STATION MAIN TAXI RANK (Destination) - GPWRDMMTA1409(1001HK1000CE00050524)FROM MUNSINVILLE POLICE STATION MAIN TAXI RANK, TURN LEFT INTO MOKGATLE STREET, TURN LEFT INTO GOPANE STREET, TURN LEFT INTO ROBERTBROOM DRIVE, TURN RIGHT INTO STERKFONTEIN ROAD, TURN LEFT INTO FOUNTEIN STREET, TURN LEFT INTO PRETORIA STREET MAIN RANK, DROP OFF, PROCEED AND TURN RIGHT INTO KRUGER STREET, PROCEED TO KRUGERSDORP STATION TAXI RANK, DROP OFF AND LOAD.

ALTENATIVELY: TURN RIGHT INTO VAN RIEBEEK STREET, TURN LEFT INTO COMMISSIONER STREET, TURN RIGHT INTO MUNSIE AVENUE, TURN LEFT INTO LUIPARD STREET, TURN RIGHT INTO KRUGER STREET AND PROCEED TO KRUGERSDORP STATION MAIN TAXI RANK, DROP OFF AND LOAD

RETURN ON THE SAME ROUTE PICK UP AND DROP OFF ALL THE WAY.

1) AOGPGP0120726 3	5 2) Moeketsi Elias Sithole 6309205787087	,	i Lokasie, Fochville, Fochville, 2515 CHVILLE TRANSPORT SERVICES
not available	New OL	5) 1 x 15 (Seating))
6)		Gazette Number:	GPGWR261(NEW APPLICATIONS) (09 Dec 2016)

- 7.1.) Proposed List of Routes
- 7.1.1.) Minibus taxi-type service
- 7.1.1.1. MPONENG MINE TAXI RANK (Western Deep levels South) (Origin), Ladybrand (Ladybrand) (Destination) -GPWRDM(GFTS)0709(1001EZ72012T10208339)DEPARTURE FROM MPONENG-MINE TO DESTINATION MASERU – BORDER

FROM MPONENG MINE TAXI RANK TURN LEFT INTO N12, PROCEED ON ROUTE TURN RIGHT INTO R500 PROCEED ENTER PARYS TOWN PROCEED ON BREE STREET THROUGH VREDEFORD PROCEED ON R72 TO KROONSTAD JOIN N1 HIGHWAY PROCEED ON R76 PROCEED ON R720 VIA STEYNSRUS PROCEED ON R70 VIA SENEGAL PROCEED ON R707 VIA MARGUAD PROCEED ON R708 VIA CLOCOLAN PROCEED ON R26 VIA PREHISTORIC ROCK PRINTINGS VIA LADYBRAND STRAIGHT TO MASERU BORDER IN THE REPUBLIC OF SOUTH AFRICA AND RETURN.

7.1.1.2. FOCHVILLE MAIN TAXI RANK (Origin), Potchefstroom Taxi Rank (Destination) -GPWRDM(GFTS)0708(1001HD60011A10208338)DEPARTURE FROM GREATER FOCHVILLE TAXI RANK TO DESTINATION POTCHEFSROOM FROM FOCHVILLE TAXI RANK INTO TO LOSBERG STREET PROCEED TURN LEFT INTO SKOOL STREET PROCEED TURN RIGHT INTO COIN STREET PROCEED TURN LEFT INTO CHURCH STREET PROCEED TURN LEFT INTO N12 PROCEED STRAIGHT INTO POTCHEFSTROOM TOWN TURN RIGHT INTO POTGIETER STREET PROCEED INTO GOUW STRAIGHT INTO MAIN TAXI RANK AND RETURN.

7.1.1.3. FOCHVILLE MAIN TAXI RANK (Origin), Mafikeng Taxi Rank (Destination) -GPWRDM(GFTS)0706(1001HD6000YX10208333)DEPARTURE FROM GREATER FOCHVILLE TAXI RANK TO DESTINATION MAHIKENG FROM FOCHVILLE TAXI RANK INTO LOSBERG STREET PROCEED TURN LEFT INTO SKOOL STREET PROCEED TURN RIGHT INTO COIN STREET PROCEED TURN LEFT INTO CHURCH STREET PROCEED LEFT INTO N12 PROCEED TRUN RIGHT INTO BLYVOOR MINE PROCEED TURN LEFT TO WELVERDIND PROCEED WELVERDIEND STRAIGHT TO KLERKSKRAAL PROCEED LEFT TO VENTERSDORP PROCEED STRAIGHT TO COLIGNY PROCEED STRAIGHT TO LICHTENBERG PROCEED STRAIGHT TO ITSOSENG PROCEED STRAIGHT TO MAHIKENG MAIN TAXI RANK AND RETURN.

- 7.1.1.4. FOCHVILLE MAIN TAXI RANK (Origin), VEREENIGING TAXIDO JUCTION TAXI RANK (Destination) -GPWRDM(KTA)0705(1001FX1001I310187307)FROM FOCHVILLE LOSBERG TAXI RANK TO LOOPSPRUIT STREET, INTO R500 TO R54 INTO R553 AND TURN RIGHT UNTIL TO VEREENIGING TAXI RANK.OFF LOAD AND LOAD AND GO BACK THE SAME WAY.
- 7.1.1.5. Kokosi EXT 1 (Mogale Street) (Origin), FOCHVILLE MAIN TAXI RANK (Destination) -GPWRDM(KTA)0704(10000S1001FX00187308)FROM KOKOSI TAXI RANK (BEN SHIBURI STREET) INTO CHURCH STREET AND TURN RIGHT INTO DU PREEZ STREET,TURN LEFT INTO SKOOL STREET,TURN RIGHT INTO LOSBERG STREET AND TURN LEFT INTO FOCHVILLE TAXI RANK AND GO BACK THE SAME WAY AFTER OFF LOADING AND LOADING.
- 7.1.1.6. FOCHVILLE MAIN TAXI RANK (Origin), CARLETONVILLE MAIN TAXI RANK (Destination) -GPWRDM(KTA)0703(1001FX10000M10187310)FROM FOCHVILLE LOSBERG TAXI RANK TO LOSBERG STREET ,INTO R500,PROCEED UNTILL N12 FOURWAY STOP,DRIVE STRAIGHT PAST UP TO CARLTONVILLE AND TURN LEFT INTO CARLTONVILLE TAXI RANK,OFF LOAD AND LOAD AND DRIVE BACK THE SAME ROUTE.

7.1.1.7. FOCHVILLE MAIN TAXI RANK (Origin), JOHANNESBURG WANDERES MAIN RANK (Destination) -GPWRDM(KTA)0701(1001FX1001M410187311)FROM FOCHVILLE LOSBERG TAXI RANK PROCEED STRAIGHT WITH LOSBERG STREET TO R500 INTO N12 EAST AND, JOIN M1 NORTH DRIVE UNTIL M2 EAST TO RISSIK STREET OFF RAMP PROCEED STRAIGHT AND TURN RIGHT INTO BREE STR.AND THEN LEFT INTO WANDERERS TAXI RANK.OFF LOAD AND LOAD GO BACK THROUGH WOLMARANS STR. ONTO M2 WEST TILL N12 AND STREIGHT BACK TO FOCHVILLE THE SAME WAY.

1) AOGPGP0120726 4	2) Moeketsi Elias Sithole 6309205787087	3)		Lokasie, Fochville, Fochville, 2515 HVILLE TRANSPORT SERVICES
not available	New OL	5)	1 x 15 (Seating)	
6)		Ga	azette Number:	GPGWR261(NEW APPLICATIONS) (09 Dec 2016)

7.1.) Proposed List of Routes

7.1.1.) Minibus taxi-type service

7.1.1.1. MPONENG MINE TAXI RANK (Western Deep levels South) (Origin), Ladybrand (Ladybrand) (Destination) -

GPWRDM(GFTS)0709(1001EZ72012T10208339)DEPARTURE FROM MPONENG-MINE TO DESTINATION MASERU – BORDER

FROM MPONENG MINE TAXI RANK TURN LEFT INTO N12, PROCEED ON ROUTE TURN RIGHT INTO R500 PROCEED ENTER PARYS TOWN PROCEED ON BREE STREET THROUGH VREDEFORD PROCEED ON R72 TO KROONSTAD JOIN N1 HIGHWAY PROCEED ON R76 PROCEED ON R720 VIA STEYNSRUS PROCEED ON R70 VIA SENEGAL PROCEED ON R707 VIA MARGUAD PROCEED ON R708 VIA CLOCOLAN PROCEED ON R26 VIA PREHISTORIC ROCK PRINTINGS VIA LADYBRAND STRAIGHT TO MASERU BORDER IN THE REPUBLIC OF SOUTH AFRICA AND RETURN.

7.1.1.2. FOCHVILLE MAIN TAXI RANK (Origin), Potchefstroom Taxi Rank (Destination) -GPWRDM(GFTS)0708(1001HD60011A10208338)DEPARTURE FROM GREATER FOCHVILLE TAXI RANK TO DESTINATION POTCHEFSROOM FROM FOCHVILLE TAXI RANK INTO TO LOSBERG STREET PROCEED TURN LEFT INTO SKOOL STREET PROCEED TURN RIGHT INTO COIN STREET PROCEED TURN LEFT INTO CHURCH STREET PROCEED TURN LEFT INTO N12 PROCEED STRAIGHT INTO POTCHEFSTROOM TOWN TURN RIGHT INTO POTGIETER STREET PROCEED INTO GOUW STRAIGHT INTO MAIN TAXI RANK AND RETURN.

- 7.1.1.3. FOCHVILLE MAIN TAXI RANK (Origin), Mafikeng Taxi Rank (Destination) -GPWRDM(GFTS)0706(1001HD6000YX10208333)DEPARTURE FROM GREATER FOCHVILLE TAXI RANK TO DESTINATION MAHIKENG FROM FOCHVILLE TAXI RANK INTO LOSBERG STREET PROCEED TURN LEFT INTO SKOOL STREET PROCEED TURN RIGHT INTO COIN STREET PROCEED TURN LEFT INTO CHURCH STREET PROCEED LEFT INTO N12 PROCEED TRUN RIGHT INTO BLYVOOR MINE PROCEED TURN LEFT TO WELVERDIND PROCEED WELVERDIEND STRAIGHT TO KLERKSKRAAL PROCEED LEFT TO VENTERSDORP PROCEED STRAIGHT TO COLIGNY PROCEED STRAIGHT TO LICHTENBERG PROCEED STRAIGHT TO ITSOSENG PROCEED STRAIGHT TO MAHIKENG MAIN TAXI RANK AND RETURN.
- 7.1.1.4. FOCHVILLE MAIN TAXI RANK (Origin), VEREENIGING TAXIDO JUCTION TAXI RANK (Destination) -GPWRDM(KTA)0705(1001FX1001I310187307)FROM FOCHVILLE LOSBERG TAXI RANK TO LOOPSPRUIT STREET, INTO R500 TO R54 INTO R553 AND TURN RIGHT UNTIL TO VEREENIGING TAXI RANK.OFF LOAD AND LOAD AND GO BACK THE SAME WAY.
- 7.1.1.5. Kokosi EXT 1 (Mogale Street) (Origin), FOCHVILLE MAIN TAXI RANK (Destination) -GPWRDM(KTA)0704(10000S1001FX00187308)FROM KOKOSI TAXI RANK (BEN SHIBURI STREET) INTO CHURCH STREET AND TURN RIGHT INTO DU PREEZ STREET,TURN LEFT INTO SKOOL STREET,TURN RIGHT INTO LOSBERG STREET AND TURN LEFT INTO FOCHVILLE TAXI RANK AND GO BACK THE SAME WAY AFTER OFF LOADING AND LOADING.
- 7.1.1.6. FOCHVILLE MAIN TAXI RANK (Origin), CARLETONVILLE MAIN TAXI RANK (Destination) -GPWRDM(KTA)0703(1001FX10000M10187310)FROM FOCHVILLE LOSBERG TAXI RANK TO LOSBERG STREET ,INTO R500,PROCEED UNTILL N12 FOURWAY STOP,DRIVE STRAIGHT PAST UP TO CARLTONVILLE AND TURN LEFT INTO CARLTONVILLE TAXI RANK,OFF LOAD AND LOAD AND DRIVE BACK THE SAME ROUTE.
- 7.1.1.7. FOCHVILLE MAIN TAXI RANK (Origin), JOHANNESBURG WANDERES MAIN RANK (Destination) -GPWRDM(KTA)0701(1001FX1001M410187311)FROM FOCHVILLE LOSBERG TAXI RANK PROCEED STRAIGHT WITH LOSBERG STREET TO R500 INTO N12 EAST AND, JOIN M1 NORTH DRIVE UNTIL M2 EAST TO RISSIK STREET OFF RAMP PROCEED STRAIGHT AND TURN RIGHT INTO BREE STR.AND THEN LEFT INTO WANDERERS TAXI RANK.OFF LOAD AND LOAD GO BACK THROUGH WOLMARANS STR. ONTO M2 WEST TILL N12 AND STREIGHT BACK TO FOCHVILLE THE SAME WAY.

- 1) AOGPGP0120710 2) T.F. JANKIE 7601019083086 2
- 3) 3491 DUKA STREET, WEDELA, RANDFONTEIN, 2499 WEDELA TAXI ASSOCIATION

- 4) not available New OL
- 6)

5) 1 x 15 (Seating)

Gazette Number: GPGWR261(NEW APPLICATIONS) (09 Dec 2016)

- 7.1.) Proposed List of Routes
- 7.1.1.) Minibus taxi-type service
- 7.1.1.1. WEDELA MAIN TAXI RANK (Origin), WESTERN DEEP LEVEL MINE TAXI RANK (Destination) -GPWRDMWETA1904(10000B1001HE00050435)FROM WEDELA MAIN TAXI RANK, LOAD, PROCEED TO WESTERN DEEP LEVELS; MPONENG MINE AND SAVUKA MINE, DROP OFF AND LOAD, PROCEED TO EKHAYELIHLE SETTLEMENT, DROP OFF AND LOAD, PROCEED TO TAUTONA MINE DROP OFF AND LOAD.RETURN THE SAME ROUTE.
- 7.1.1.2. WEDELA MAIN TAXI RANK (Origin), CARLETONVILLE MAIN TAXI RANK (Destination) -GPWRDMWETA1914(10000B10000M00050434)FROM WEDELA MAIN TAXI RANK, LOAD, PROCEED TO SAVUKA MINE, PASS EKHAYELIHLE RESIDENCE, PROCEED AND TURN LEFT INTO R500, DROP OFF AT LESLEY WILLIAMS HOSPITAL, PROCEED INTO ANNAN ROAD, DROP OFF AT 007 SHOPPING COMPLEX, PROCEED TO CARLETON JONES HIGH SCHOOL, PROCEED AND TURN LEFT INTO ONYX DRIVE, TURN LEFT INTO CARLTONVILLE MAIN TAXI RANK, DROP OFF AND LOAD AND BACK THE SAME ROUTE ALSO ALTERNATIVE TO ROUTE: GPWRDMWETA1902
- 7.1.1.3. WEDELA MAIN TAXI RANK (Origin), FOCHVILLE MAIN TAXI RANK (Destination) -GPWRDMWETA1912(10000B1001HD00050433)FROM WEDELA MAIN TAXI RANK, LOAD, PROCEED PASS EXT-3, PROCEED AND TURN LEFT INTO BLYVOOR ROAD, TURN LEFT INTO N12, PROCEED AND TURN RIGHT INTO ELANDSFONTEIN, FOCHVILLE ROAD, PROCEED AND TURN RIGHT INTO KOKOSI TOWNSHIP, TURN LEFT INTO BEN SHIBURU STREET AND PROCEED TO KOKOSI TAXI RANK, DROP OFF, TURN BACK INTO ELANDSFONTEIN AND FOCHVILLE ROAD, PROCEED TO ZENEX GARAGE, DROP OFF AND LOAD, TURN RIGHT INTO STEYN STREET, TURN LEFT INTO SKOOL STREET, PROCEED INTO FOCHVILLE MAIN TAXI RANK, DROP OFF AND LOAD.RETURN THE SAME ROUTE.
- 7.1.1.4. WEDELA MAIN TAXI RANK (Origin), CARLETONVILLE MAIN TAXI RANK (Destination) -GPWRDMWETA1902(10000B10000M00050432)FROM WEDELA MAIN TAXI RANK, LOAD PROCEED TO ELANDSRAND, TURN RIGHT INTO BLYVOOR ROAD, DROP OFF AND LOAD, PROCEED PASS BLYVOOR MINES, TURN RIGHT INTO R501 TURN LEFT INTO DOLOMITE STREET, TURN RIGHT INTO KAOLIN STREET, TURN LEFT AT OLD OK STORE, TURN RIGHT INTO ONYX DRIVE, TURN RIGHT INTO CARLTONVILLE MAIN TAXI RANK, DROP OFF AND LOAD AND BACK THE SAME ROUTE
- 7.1.1.5. ELANDSRAND GOLD MINE TAXI RANK (Origin), CARLETONVILLE MAIN TAXI RANK (Destination) -GPWRDMWETA1903(1001HC10000M00050431)FROM ELANDSRAND TAXI RANK, LOAD, PROCEED AND TURN RIGHT INTO BLYVOOR ROAD, DROP OFF AND LOAD AT BLYVOOR SPAR, PROCEED TO NEW VILLAGE, DROP OFF AND LOAD, PROCEED AND PASS BLYVOOR LAERSKOOL AND POST OFFICE, TURN RIGHT INTO R501 TURN LEFT INTO DOLOMITE STREET, TURN RIGHT INTO KAOLIN STREET, TURN LEFT AT OLD OK STORE, TURN RIGHT INTO ONYX DRIVE, PROCEED AND TURN RIGHT INTO CARLTONVILLE MAIN TAXI RANK, DROP OFF AND LOAD AND BACK THE SAME ROUTE.
- 7.1.1.6. ELANDSRAND GOLD MINE TAXI RANK (Origin), KHUTSONG EXTENSION 3 MAIN TAXI RANK (NXUMALO STREET) (Destination) GPWRDMWETA1919(1001HC10000E00050430)FROM ELANDSRAND GOLD MINE MAIN TAXI RANK, LOAD, PROCEED AND TURN LEFT INTO BLYVOOR ROAD, AND TURN RIGHT INTO DEELKRAAL /WELDVERDIEND ROAD, PROCEEED AND TURN LEFT INTO DEELKRAAL MAIN ROAD, DROP OFF AT DEELKRAAL VILLAGE, PROCEED TO DEELKRAAL MAIN TAXI RANK, DROP OFF AND LOAD, AND RETURN BACK ONTO DEELKRAL/WELVERDIEND ROAD, PROCEED AND TURN LEFT INTO MEVERDIEND/CARLETONVILLE ROAD AND TURN LEFT INTO SEVENTEENTH AVENUE, TURN RIGHT INTO 15TH AVENUE, TURN LEFT INTO SOMPANNE DRIVE, TURN LEFT INTO NZWANZWA DRIVE, AND PROCEED UP TO EXT 3 TAXI RANK, DROP OFF, PROCEED TO CARLTONVILLE MAIN TAXI RANK, DROP OFF AND LOAD.

RETURN ROUTE, FROM CARLTONVILLE MAIN TAXI RANK, TURN RIGHT INTO OSMIUM STREET, TURN RIGHT INTO KAOLINE STREET, PROCEED AND TURN LEFT INTO DOLLOMITE STREET, TURN RIGHT INTO R501, TURN LEFT INTO BLYVOOR ROAD, PROCEED TO NEW VILLAGE, DROP OFF AND LOAD, PROCEED TO BLYVOOR SPAR DROP OFF AND LOAD, PROCEDD TO ELLANDSRAND MINE, DROP OFF AND LOAD AT MAIN TAXI RANK, PROCEED TO WEDELA ON WEDELA/ELANDSRAND MINE ROAD. ENTER WEDELA AT SECOND AVENUE, TURN RIGHT INTO THIRD AVENUE, TURN LEFT INTO FIRST AVENUE, ENTER THE WEDELA MAIN TAXI RANK

7.1.1.7. ELANDSRAND GOLD MINE TAXI RANK (Origin), FOCHVILLE MAIN TAXI RANK (Destination) -GPWRDMWETA1913(1001HC1001HD00050429)FROM ELANDSRAND D MINE TAXI RANK, PROCEED AND TURN LEFT INTO BLYVOOR ROAD, PROCEED AND TURN LEFT INTO N12, TURN RIGHT INTO ELANDSFONTEIN/FOCHVILLE ROAD, PROCEED AND TURN RIGHT INTO KOKOSI TOWNSHIP, TURN LEFT INTO BEN SHIBURU STREET, PROCEED INTO KOKOSI TAXI RANK, DROP OFF AND LOAD, RETURN BACK INTO

ELANDSFONTEIN/FOCHVILLE ROAD, PROCEED TO ZENEX GARAGE DROP OFF AND LOAD, TURN RIGHT INTO STEYN STREET, TURN LEFT INTO SKOOL STREET, PROCEED INTO FOCHVILLE MAIN TAXI RANK, DROP OFF AND LOAD AND BACK THE SAME ROUTE.

1) AOGPGP0120710 2) M NGOSOWA 8906085850089 4	3) 3182 DUBE STREET, WEDELA TOWN SHIP, CARLETONVILLE, 2499 WEDELA TAXI ASSOCIATION
4) not available New OL6)	5) 1 x 15 (Seating) Gazette Number: GPGWR261(NEW APPLICATIONS) (09 Dec 2016)
7.1.) Proposed List of Routes	

7.1.1.) Minibus taxi-type service

7.1.1.1. WEDELA MAIN TAXI RANK (Origin), WESTERN DEEP LEVEL MINE TAXI RANK (Destination) -GPWRDMWETA1904(10000B1001HE00050435)FROM WEDELA MAIN TAXI RANK, LOAD, PROCEED TO WESTERN DEEP LEVELS; MPONENG MINE AND SAVUKA MINE, DROP OFF AND LOAD, PROCEED TO EKHAYELIHLE SETTLEMENT, DROP OFF AND LOAD, PROCEED TO TAUTONA MINE DROP OFF AND LOAD.RETURN THE SAME ROUTE.

- 7.1.1.2. WEDELA MAIN TAXI RANK (Origin), CARLETONVILLE MAIN TAXI RANK (Destination) -GPWRDMWETA1914(10000B10000M00050434)FROM WEDELA MAIN TAXI RANK, LOAD, PROCEED TO SAVUKA MINE, PASS EKHAYELIHLE RESIDENCE, PROCEED AND TURN LEFT INTO R500, DROP OFF AT LESLEY WILLIAMS HOSPITAL, PROCEED INTO ANNAN ROAD, DROP OFF AT 007 SHOPPING COMPLEX, PROCEED TO CARLETON JONES HIGH SCHOOL, PROCEED AND TURN LEFT INTO ONYX DRIVE, TURN LEFT INTO CARLTONVILLE MAIN TAXI RANK, DROP OFF AND LOAD AND BACK THE SAME ROUTE ALSO ALTERNATIVE TO ROUTE: GPWRDMWETA1902
- 7.1.1.3. WEDELA MAIN TAXI RANK (Origin), FOCHVILLE MAIN TAXI RANK (Destination) -GPWRDMWETA1912(10000B1001HD00050433)FROM WEDELA MAIN TAXI RANK, LOAD, PROCEED PASS EXT-3, PROCEED AND TURN LEFT INTO BLYVOOR ROAD, TURN LEFT INTO N12, PROCEED AND TURN RIGHT INTO ELANDSFONTEIN, FOCHVILLE ROAD, PROCEED AND TURN RIGHT INTO KOKOSI TOWNSHIP, TURN LEFT INTO BEN SHIBURU STREET AND PROCEED TO KOKOSI TAXI RANK, DROP OFF, TURN BACK INTO ELANDSFONTEIN AND FOCHVILLE ROAD, PROCEED TO ZENEX GARAGE, DROP OFF AND LOAD, TURN RIGHT INTO STEYN STREET, TURN LEFT INTO SKOOL STREET, PROCEED INTO FOCHVILLE MAIN TAXI RANK, DROP OFF AND LOAD.RETURN THE SAME ROUTE.
- 7.1.1.4. WEDELA MAIN TAXI RANK (Origin), CARLETONVILLE MAIN TAXI RANK (Destination) -GPWRDMWETA1902(10000B10000M00050432)FROM WEDELA MAIN TAXI RANK, LOAD PROCEED TO ELANDSRAND, TURN RIGHT INTO BLYVOOR ROAD, DROP OFF AND LOAD, PROCEED PASS BLYVOOR MINES, TURN RIGHT INTO R501 TURN LEFT INTO DOLOMITE STREET, TURN RIGHT INTO KAOLIN STREET, TURN LEFT AT OLD OK STORE, TURN RIGHT INTO ONYX DRIVE, TURN RIGHT INTO CARLTONVILLE MAIN TAXI RANK, DROP OFF AND LOAD AND BACK THE SAME ROUTE
- 7.1.1.5. ELANDSRAND GOLD MINE TAXI RANK (Origin), CARLETONVILLE MAIN TAXI RANK (Destination) -GPWRDMWETA1903(1001HC10000M00050431)FROM ELANDSRAND TAXI RANK, LOAD, PROCEED AND TURN RIGHT INTO BLYVOOR ROAD, DROP OFF AND LOAD AT BLYVOOR SPAR, PROCEED TO NEW VILLAGE, DROP OFF AND LOAD, PROCEED AND PASS BLYVOOR LAERSKOOL AND POST OFFICE, TURN RIGHT INTO R501 TURN LEFT INTO DOLOMITE STREET, TURN RIGHT INTO KAOLIN STREET, TURN LEFT AT OLD OK STORE, TURN RIGHT INTO ONYX DRIVE, PROCEED AND TURN RIGHT INTO CARLTONVILLE MAIN TAXI RANK, DROP OFF AND LOAD AND BACK THE SAME ROUTE.
- 7.1.1.6. ELANDSRAND GOLD MINE TAXI RANK (Origin), KHUTSONG EXTENSION 3 MAIN TAXI RANK (NXUMALO STREET) (Destination) - GPWRDMWETA1919(1001HC10000E00050430)FROM ELANDSRAND GOLD MINE MAIN TAXI RANK, LOAD, PROCEED AND TURN LEFT INTO BLYVOOR ROAD, AND TURN RIGHT INTO DEELKRAAL /WELDVERDIEND ROAD, PROCEEED AND TURN LEFT INTO DEELKRAAL MAIN ROAD, DROP - OFF AT DEELKRAAL VILLAGE, PROCEED TO DEELKRAAL MAIN TAXI RANK, DROP OFF AND LOAD, AND RETURN BACK ONTO DEELKRAL/WELVERDIEND ROAD, PROCEED AND TURN RIGHT INTO WELVERDIEND/CARLETONVILLE ROAD AND TURN LEFT INTO SEVENTEENTH AVENUE, TURN RIGHT INTO 15TH AVENUE, TURN LEFT INTO SOMPANNE DRIVE, TURN LEFT INTO NZWANZWA DRIVE, AND PROCEED UP TO EXT 3 TAXI RANK, DROP OFF, PROCEED TO CARLTONVILLE MAIN TAXI RANK, DROP OFF AND LOAD.

RETURN ROUTE, FROM CARLTONVILLE MAIN TAXI RANK, TURN RIGHT INTO OSMIUM STREET, TURN RIGHT INTO KAOLINE STREET, PROCEED AND TURN LEFT INTO DOLLOMITE STREET, TURN RIGHT INTO R501, TURN LEFT INTO BLYVOOR ROAD, PROCEED TO NEW VILLAGE, DROP OFF AND LOAD, PROCEED TO BLYVOOR SPAR DROP OFF AND LOAD, PROCEDD TO ELLANDSRAND MINE, DROP OFF AND LOAD AT MAIN TAXI RANK, PROCEED TO WEDELA ON WEDELA/ELANDSRAND MINE ROAD. ENTER WEDELA AT SECOND AVENUE, TURN

RIGHT INTO THIRD AVENUE, TURN LEFT INTO FIRST AVENUE, ENTER THE WEDELA MAIN TAXI RANK

7.1.1.7. ELANDSRAND GOLD MINE TAXI RANK (Origin), FOCHVILLE MAIN TAXI RANK (Destination) -GPWRDMWETA1913(1001HC1001HD00050429)FROM ELANDSRAND D MINE TAXI RANK, PROCEED AND TURN LEFT INTO BLYVOOR ROAD, PROCEED AND TURN LEFT INTO N12, TURN RIGHT INTO ELANDSFONTEIN/FOCHVILLE ROAD, PROCEED AND TURN RIGHT INTO KOKOSI TOWNSHIP, TURN LEFT INTO BEN SHIBURU STREET, PROCEED INTO KOKOSI TAXI RANK, DROP OFF AND LOAD, RETURN BACK INTO ELANDSFONTEIN/FOCHVILLE ROAD, PROCEED TO ZENEX GARAGE DROP OFF AND LOAD, TURN RIGHT INTO STEYN STREET, TURN LEFT INTO SKOOL STREET, PROCEED INTO FOCHVILLE MAIN TAXI RANK, DROP OFF AND LOAD AND BACK THE SAME ROUTE.

1) AOGPGP012071 8	2 2) M.M. MBANJWA 8610125901080	, , ,	EDELA, CARLETONVILLE, 2499 ASSOCIATION
 4) not available 6) 	New OL	5) 1 x 15 (Seating) GPGWR261(NEW APPLICATIONS)
0)		Gazelle Number.	(09 Dec 2016)

7.1.) Proposed List of Routes

- 7.1.1.) Minibus taxi-type service
- 7.1.1.1. ELANDSRAND GOLD MINE TAXI RANK (Origin), FOCHVILLE MAIN TAXI RANK (Destination) -GPWRDMWETA1913(1001HC1001HD00050429)FROM ELANDSRAND D MINE TAXI RANK, PROCEED AND TURN LEFT INTO BLYVOOR ROAD, PROCEED AND TURN LEFT INTO N12, TURN RIGHT INTO ELANDSFONTEIN/FOCHVILLE ROAD, PROCEED AND TURN RIGHT INTO KOKOSI TOWNSHIP, TURN LEFT INTO BEN SHIBURU STREET, PROCEED INTO KOKOSI TAXI RANK, DROP OFF AND LOAD, RETURN BACK INTO ELANDSFONTEIN/FOCHVILLE ROAD, PROCEED TO ZENEX GARAGE DROP OFF AND LOAD, TURN RIGHT INTO STEYN STREET, TURN LEFT INTO SKOOL STREET, PROCEED INTO FOCHVILLE MAIN TAXI RANK, DROP OFF AND LOAD AND BACK THE SAME ROUTE.
- 7.1.1.2. ELANDSRAND GOLD MINE TAXI RANK (Origin), KHUTSONG EXTENSION 3 MAIN TAXI RANK (NXUMALO STREET) (Destination) - GPWRDMWETA1919(1001HC10000E00050430)FROM ELANDSRAND GOLD MINE MAIN TAXI RANK, LOAD, PROCEED AND TURN LEFT INTO BLYVOOR ROAD, AND TURN RIGHT INTO DEELKRAAL /WELDVERDIEND ROAD, PROCEEED AND TURN LEFT INTO DEELKRAAL MAIN ROAD, DROP - OFF AT DEELKRAAL VILLAGE, PROCEED TO DEELKRAAL MAIN TAXI RANK, DROP OFF AND LOAD, AND RETURN BACK ONTO DEELKRAL/WELVERDIEND ROAD, PROCEED AND TURN RIGHT INTO WELVERDIEND/CARLETONVILLE ROAD AND TURN LEFT INTO SEVENTEENTH AVENUE, TURN RIGHT INTO 15TH AVENUE, TURN LEFT INTO SOMPANNE DRIVE, TURN LEFT INTO NZWANZWA DRIVE, AND PROCEED UP TO EXT 3 TAXI RANK, DROP OFF, PROCEED TO CARLTONVILLE MAIN TAXI RANK, DROP OFF AND LOAD.

RETURN ROUTE, FROM CARLTONVILLE MAIN TAXI RANK, TURN RIGHT INTO OSMIUM STREET, TURN RIGHT INTO KAOLINE STREET, PROCEED AND TURN LEFT INTO DOLLOMITE STREET, TURN RIGHT INTO R501, TURN LEFT INTO BLYVOOR ROAD, PROCEED TO NEW VILLAGE, DROP OFF AND LOAD, PROCEED TO BLYVOOR SPAR DROP OFF AND LOAD, PROCEDD TO ELLANDSRAND MINE, DROP OFF AND LOAD AT MAIN TAXI RANK, PROCEED TO WEDELA ON WEDELA/ELANDSRAND MINE ROAD. ENTER WEDELA AT SECOND AVENUE, TURN RIGHT INTO THIRD AVENUE, TURN LEFT INTO FIRST AVENUE, ENTER THE WEDELA MAIN TAXI RANK

- 7.1.1.3. ELANDSRAND GOLD MINE TAXI RANK (Origin), CARLETONVILLE MAIN TAXI RANK (Destination) -GPWRDMWETA1903(1001HC10000M00050431)FROM ELANDSRAND TAXI RANK, LOAD, PROCEED AND TURN RIGHT INTO BLYVOOR ROAD, DROP OFF AND LOAD AT BLYVOOR SPAR, PROCEED TO NEW VILLAGE, DROP OFF AND LOAD, PROCEED AND PASS BLYVOOR LAERSKOOL AND POST OFFICE, TURN RIGHT INTO R501 TURN LEFT INTO DOLOMITE STREET, TURN RIGHT INTO KAOLIN STREET, TURN LEFT AT OLD OK STORE, TURN RIGHT INTO ONYX DRIVE, PROCEED AND TURN RIGHT INTO CARLTONVILLE MAIN TAXI RANK, DROP OFF AND LOAD AND BACK THE SAME ROUTE.
- 7.1.1.4. WEDELA MAIN TAXI RANK (Origin), CARLETONVILLE MAIN TAXI RANK (Destination) -GPWRDMWETA1902(10000B10000M00050432)FROM WEDELA MAIN TAXI RANK, LOAD PROCEED TO ELANDSRAND, TURN RIGHT INTO BLYVOOR ROAD, DROP OFF AND LOAD, PROCEED PASS BLYVOOR MINES, TURN RIGHT INTO R501 TURN LEFT INTO DOLOMITE STREET, TURN RIGHT INTO KAOLIN STREET, TURN LEFT AT OLD OK STORE, TURN RIGHT INTO ONYX DRIVE, TURN RIGHT INTO CARLTONVILLE MAIN TAXI RANK, DROP OFF AND LOAD AND BACK THE SAME ROUTE
- 7.1.1.5. WEDELA MAIN TAXI RANK (Origin), FOCHVILLE MAIN TAXI RANK (Destination) -GPWRDMWETA1912(10000B1001HD00050433)FROM WEDELA MAIN TAXI RANK, LOAD, PROCEED PASS EXT-3, PROCEED AND TURN LEFT INTO BLYVOOR ROAD, TURN LEFT INTO N12, PROCEED AND TURN RIGHT INTO ELANDSFONTEIN, FOCHVILLE ROAD, PROCEED AND TURN RIGHT INTO KOKOSI TOWNSHIP, TURN LEFT INTO BEN SHIBURU STREET AND PROCEED TO KOKOSI TAXI RANK, DROP OFF, TURN BACK INTO ELANDSFONTEIN AND FOCHVILLE ROAD, PROCEED TO ZENEX GARAGE, DROP OFF AND LOAD, TURN RIGHT INTO STEYN STREET, TURN LEFT INTO SKOOL STREET, PROCEED INTO FOCHVILLE MAIN TAXI RANK, DROP OFF AND

LOAD.RETURN THE SAME ROUTE.

- 7.1.1.6. WEDELA MAIN TAXI RANK (Origin), CARLETONVILLE MAIN TAXI RANK (Destination) -GPWRDMWETA1914(10000B10000M00050434)FROM WEDELA MAIN TAXI RANK, LOAD, PROCEED TO SAVUKA MINE, PASS EKHAYELIHLE RESIDENCE, PROCEED AND TURN LEFT INTO R500, DROP OFF AT LESLEY WILLIAMS HOSPITAL, PROCEED INTO ANNAN ROAD, DROP OFF AT 007 SHOPPING COMPLEX, PROCEED TO CARLETON JONES HIGH SCHOOL, PROCEED AND TURN LEFT INTO ONYX DRIVE, TURN LEFT INTO CARLTONVILLE MAIN TAXI RANK, DROP OFF AND LOAD AND BACK THE SAME ROUTE ALSO ALTERNATIVE TO ROUTE: GPWRDMWETA1902
- 7.1.1.7. WEDELA MAIN TAXI RANK (Origin), WESTERN DEEP LEVEL MINE TAXI RANK (Destination) -GPWRDMWETA1904(10000B1001HE00050435)FROM WEDELA MAIN TAXI RANK, LOAD, PROCEED TO WESTERN DEEP LEVELS; MPONENG MINE AND SAVUKA MINE, DROP OFF AND LOAD, PROCEED TO EKHAYELIHLE SETTLEMENT, DROP OFF AND LOAD, PROCEED TO TAUTONA MINE DROP OFF AND LOAD.RETURN THE SAME ROUTE.
- 1) AOGPGP0120713 2) M.M. MBANJWA 8610125901080
 3) 4954 EXT 2, WEDELA, CARLETONVILLE, 2499

 1
 WEDELA TAXI ASSOCIATION

 4) not available
 New OL

 6)
 S) 1 x 15 (Seating)

 Gazette Number:
 GPGWR261(NEW APPLICATIONS)

 (09 Dec 2016)
- 7.1.) Proposed List of Routes
- 7.1.1.) Minibus taxi-type service
- 7.1.1.1. WEDELA MAIN TAXI RANK (Origin), WESTERN DEEP LEVEL MINE TAXI RANK (Destination) -GPWRDMWETA1904(10000B1001HE00050435)FROM WEDELA MAIN TAXI RANK, LOAD, PROCEED TO WESTERN DEEP LEVELS; MPONENG MINE AND SAVUKA MINE, DROP OFF AND LOAD, PROCEED TO EKHAYELIHLE SETTLEMENT, DROP OFF AND LOAD, PROCEED TO TAUTONA MINE DROP OFF AND LOAD.RETURN THE SAME ROUTE.
- 7.1.1.2. WEDELA MAIN TAXI RANK (Origin), CARLETONVILLE MAIN TAXI RANK (Destination) -GPWRDMWETA1914(10000B10000M00050434)FROM WEDELA MAIN TAXI RANK, LOAD, PROCEED TO SAVUKA MINE, PASS EKHAYELIHLE RESIDENCE, PROCEED AND TURN LEFT INTO R500, DROP OFF AT LESLEY WILLIAMS HOSPITAL, PROCEED INTO ANNAN ROAD, DROP OFF AT 007 SHOPPING COMPLEX, PROCEED TO CARLETON JONES HIGH SCHOOL, PROCEED AND TURN LEFT INTO ONYX DRIVE, TURN LEFT INTO CARLTONVILLE MAIN TAXI RANK, DROP OFF AND LOAD AND BACK THE SAME ROUTE ALSO ALTERNATIVE TO ROUTE: GPWRDMWETA1902
- 7.1.1.3. WEDELA MAIN TAXI RANK (Origin), FOCHVILLE MAIN TAXI RANK (Destination) -GPWRDMWETA1912(10000B1001HD00050433)FROM WEDELA MAIN TAXI RANK, LOAD, PROCEED PASS EXT-3, PROCEED AND TURN LEFT INTO BLYVOOR ROAD, TURN LEFT INTO N12, PROCEED AND TURN RIGHT INTO ELANDSFONTEIN, FOCHVILLE ROAD, PROCEED AND TURN RIGHT INTO KOKOSI TOWNSHIP, TURN LEFT INTO BEN SHIBURU STREET AND PROCEED TO KOKOSI TAXI RANK, DROP OFF, TURN BACK INTO ELANDSFONTEIN AND FOCHVILLE ROAD, PROCEED TO ZENEX GARAGE, DROP OFF AND LOAD, TURN RIGHT INTO STEYN STREET, TURN LEFT INTO SKOOL STREET, PROCEED INTO FOCHVILLE MAIN TAXI RANK, DROP OFF AND LOAD.RETURN THE SAME ROUTE.
- 7.1.1.4. WEDELA MAIN TAXI RANK (Origin), CARLETONVILLE MAIN TAXI RANK (Destination) -GPWRDMWETA1902(10000B10000M00050432)FROM WEDELA MAIN TAXI RANK, LOAD PROCEED TO ELANDSRAND, TURN RIGHT INTO BLYVOOR ROAD, DROP OFF AND LOAD, PROCEED PASS BLYVOOR MINES, TURN RIGHT INTO R501 TURN LEFT INTO DOLOMITE STREET, TURN RIGHT INTO KAOLIN STREET, TURN LEFT AT OLD OK STORE, TURN RIGHT INTO ONYX DRIVE, TURN RIGHT INTO CARLTONVILLE MAIN TAXI RANK, DROP OFF AND LOAD AND BACK THE SAME ROUTE
- 7.1.1.5. ELANDSRAND GOLD MINE TAXI RANK (Origin), CARLETONVILLE MAIN TAXI RANK (Destination) -GPWRDMWETA1903(1001HC10000M00050431)FROM ELANDSRAND TAXI RANK, LOAD, PROCEED AND TURN RIGHT INTO BLYVOOR ROAD, DROP OFF AND LOAD AT BLYVOOR SPAR, PROCEED TO NEW VILLAGE, DROP OFF AND LOAD, PROCEED AND PASS BLYVOOR LAERSKOOL AND POST OFFICE, TURN RIGHT INTO R501 TURN LEFT INTO DOLOMITE STREET, TURN RIGHT INTO KAOLIN STREET, TURN LEFT AT OLD OK STORE, TURN RIGHT INTO ONYX DRIVE, PROCEED AND TURN RIGHT INTO CARLTONVILLE MAIN TAXI RANK, DROP OFF AND LOAD AND BACK THE SAME ROUTE.
- 7.1.1.6. ELANDSRAND GOLD MINE TAXI RANK (Origin), KHUTSONG EXTENSION 3 MAIN TAXI RANK (NXUMALO STREET) (Destination) - GPWRDMWETA1919(1001HC10000E00050430)FROM ELANDSRAND GOLD MINE MAIN TAXI RANK, LOAD, PROCEED AND TURN LEFT INTO BLYVOOR ROAD, AND TURN RIGHT INTO DEELKRAAL

/WELDVERDIEND ROAD, PROCEEED AND TURN LEFT INTO DEELKRAAL MAIN ROAD, DROP - OFF AT DEELKRAAL VILLAGE, PROCEED TO DEELKRAAL MAIN TAXI RANK, DROP OFF AND LOAD, AND RETURN BACK ONTO DEELKRAL/WELVERDIEND ROAD, PROCEED AND TURN RIGHT INTO WELVERDIEND/CARLETONVILLE ROAD AND TURN LEFT INTO SEVENTEENTH AVENUE, TURN RIGHT INTO 15TH AVENUE, TURN LEFT INTO SOMPANNE DRIVE, TURN LEFT INTO NZWANZWA DRIVE, AND PROCEED UP TO EXT 3 TAXI RANK, DROP OFF, PROCEED TO CARLTONVILLE MAIN TAXI RANK, DROP OFF AND LOAD.

RETURN ROUTE, FROM CARLTONVILLE MAIN TAXI RANK, TURN RIGHT INTO OSMIUM STREET, TURN RIGHT INTO KAOLINE STREET, PROCEED AND TURN LEFT INTO DOLLOMITE STREET, TURN RIGHT INTO R501, TURN LEFT INTO BLYVOOR ROAD, PROCEED TO NEW VILLAGE, DROP OFF AND LOAD, PROCEED TO BLYVOOR SPAR DROP OFF AND LOAD, PROCEDD TO ELLANDSRAND MINE, DROP OFF AND LOAD AT MAIN TAXI RANK, PROCEED TO WEDELA ON WEDELA/ELANDSRAND MINE ROAD. ENTER WEDELA AT SECOND AVENUE, TURN RIGHT INTO THIRD AVENUE, TURN LEFT INTO FIRST AVENUE, ENTER THE WEDELA MAIN TAXI RANK

7.1.1.7. ELANDSRAND GOLD MINE TAXI RANK (Origin), FOCHVILLE MAIN TAXI RANK (Destination) -GPWRDMWETA1913(1001HC1001HD00050429)FROM ELANDSRAND D MINE TAXI RANK, PROCEED AND TURN LEFT INTO BLYVOOR ROAD, PROCEED AND TURN LEFT INTO N12, TURN RIGHT INTO ELANDSFONTEIN/FOCHVILLE ROAD, PROCEED AND TURN RIGHT INTO KOKOSI TOWNSHIP, TURN LEFT INTO BEN SHIBURU STREET, PROCEED INTO KOKOSI TAXI RANK, DROP OFF AND LOAD, RETURN BACK INTO ELANDSFONTEIN/FOCHVILLE ROAD, PROCEED TO ZENEX GARAGE DROP OFF AND LOAD, TURN RIGHT INTO STEYN STREET, TURN LEFT INTO SKOOL STREET, PROCEED INTO FOCHVILLE MAIN TAXI RANK, DROP OFF AND LOAD AND BACK THE SAME ROUTE.

JOHANNESBURG

Address to which representations must be submitted: The Secretary, Local Road Transportation Board, Private Bag X12, Johannesburg, 2000, and the respective applicant.

Adres waarheen vertoë gerig moet word: Die Sekretaris, Plaaslike Padvervoerraad, Privaat Sak X12, Johannesburg, 2000, en die betrokke applikant.

Full particulars in respect of each application are open to inspection at the Local Road Transportation Board's office.

Volle besonderhede ten opsigte van elke aansoek lê ter insae by die Plaaslike Padvervoerraad se kantoor.

GPGWR274, GPGWR279

1) AOGPGP0121456 2) Natse Simon Mrwebi 4108025423085 3) 1153 Chabedi street, KOKOSI LOCATION,

4) not available New OL

6)

FOCHVILLE, 2515 GREATER FOCHVILLE TRANSPORT SERVICES

5) 1 x 15 (Seating)

GPGWR274(NEW APPLICATIONS) Gazette Number: (03 Apr 2017)

- 7.1.) Proposed List of Routes
- 7.1.1.) Minibus taxi-type service
- 7.1.1.1. FOCHVILLE MAIN TAXI RANK (Origin), VEREENIGING TAXIDO JUCTION TAXI RANK (Destination) -GPWRDM(KTA)0705(1001FX1001I310187307)FROM FOCHVILLE LOSBERG TAXI RANK TO LOOPSPRUIT STREET, INTO R500 TO R54 INTO R553 AND TURN RIGHT UNTIL TO VEREENIGING TAXI RANK OFF LOAD AND LOAD AND GO BACK THE SAME WAY.
- 7.1.1.2. Kokosi EXT 1 (Mogale Street) (Origin), FOCHVILLE MAIN TAXI RANK (Destination) -GPWRDM(KTÀ)0704(10000S1001FX00187308)FROM KOKOSI TAXI RANK (BEN SHIBURI STREET) INTO CHURCH STREET AND TURN RIGHT INTO DU PREEZ STREET, TURN LEFT INTO SKOOL STREET , TURN RIGHT INTO LOSBERG STREET AND TURN LEFT INTO FOCHVILLE TAXI RANK AND GO BACK THE SAME WAY AFTER OFF LOADING AND LOADING.
- 7.1.1.3. FOCHVILLE MAIN TAXI RANK (Origin), CARLETONVILLE MAIN TAXI RANK (Destination) -GPWRDM(KTA)0703(1001FX10000M10187310)FROM FOCHVILLE LOSBERG TAXI RANK TO LOSBERG STREET ,INTO R500, PROCEED UNTILL N12 FOURWAY STOP, DRIVE STRAIGHT PAST UP TO CARLTONVILLE AND TURN LEFT INTO CARLTONVILLE TAXI RANK, OFF LOAD AND LOAD AND DRIVE BACK THE SAME ROUTE.
- 7.1.1.4. FOCHVILLE MAIN TAXI RANK (Origin), JOHANNESBURG WANDERES MAIN RANK (Destination) -GPWRDM(KTA)0701(1001FX1001M410187311)FROM FOCHVILLE LOSBERG TAXI RANK PROCEED STRAIGHT WITH LOSBERG STREET TO R500 INTO N12 EAST AND. JOIN M1 NORTH DRIVE UNTIL M2 EAST TO RISSIK STREET OFF RAMP PROCEED STRAIGHT AND TURN RIGHT INTO BREE STR AND THEN LEFT INTO WANDERERS TAXI RANK.OFF LOAD AND LOAD GO BACK THROUGH WOLMARANS STR. ONTO M2 WEST TILL N12 AND STREIGHT BACK TO FOCHVILLE THE SAME WAY.
- 7.1.1.5. FOCHVILLE MAIN TAXI RANK (Origin), Mafikeng Taxi Rank (Destination) -GPWRDM(GFTS)0706(1001HD6000YX10208333)DEPARTURE FROM GREATER FOCHVILLE TAXI RANK TO DESTINATION MAHIKENG FROM FOCHVILLE TAXI RANK INTO LOSBERG STREET PROCEED TURN LEFT INTO SKOOL STREET PROCEED TURN RIGHT INTO COIN STREET PROCEED TURN LEFT INTO CHURCH STREET PROCEED LEFT INTO N12 PROCEED TRUN RIGHT INTO BLYVOOR MINE PROCEED TURN LEFT TO WELVERDIND PROCEED WELVERDIEND STRAIGHT TO KLERKSKRAAL PROCEED LEFT TO VENTERSDORP PROCEED STRAIGHT TO COLIGNY PROCEED STRAIGHT TO LICHTENBERG PROCEED STRAIGHT TO ITSOSENG PROCEED STRAIGHT TO MAHIKENG MAIN TAXI RANK AND RETURN.
- 7.1.1.6. FOCHVILLE MAIN TAXI RANK (Origin), Potchefstroom Taxi Rank (Destination) -GPWRDM(GFTS)0708(1001HD60011A10208338)DEPARTURE FROM GREATER FOCHVILLE TAXI RANK TO DESTINATION POTCHEFSROOM FROM FOCHVILLE TAXI RANK INTO TO LOSBERG STREET PROCEED TURN LEFT INTO SKOOL STREET PROCEED TURN RIGHT INTO COIN STREET PROCEED TURN LEFT INTO CHURCH STREET PROCEED TURN LEFT INTO N12 PROCEED STRAIGHT INTO POTCHEFSTROOM TOWN TURN RIGHT INTO POTGIETER STREET PROCEED INTO GOUW STRAIGHT INTO MAIN TAXI RANK AND RETURN.
- 7.1.1.7. MPONENG MINE TAXI RANK (Western Deep levels South) (Origin), Ladybrand (Ladybrand) (Destination) -GPWRDM(GFTS)0709(1001EZ72012T10208339)DEPARTURE FROM MPONENG-MINE TO DESTINATION MASERU - BORDER

FROM MPONENG MINE TAXI RANK TURN LEFT INTO N12, PROCEED ON ROUTE TURN RIGHT INTO R500 PROCEED ENTER PARYS TOWN PROCEED ON BREE STREET THROUGH VREDEFORD PROCEED ON R72 TO KROONSTAD JOIN N1 HIGHWAY PROCEED ON R76 PROCEED ON R720 VIA STEYNSRUS PROCEED ON R70 VIA SENEGAL PROCEED ON R707 VIA MARGUAD PROCEED ON R708 VIA CLOCOLAN PROCEED ON R26 VIA PREHISTORIC ROCK PRINTINGS VIA LADYBRAND STRAIGHT TO MASERU BORDER IN THE REPUBLIC OF SOUTH AFRICA AND RETURN.

- 1) AOGPGP0121456 2) Natse Simon Mrwebi 4108025423085 3) 1153 Chabedi street, KOKOSI LOCATION, 9
 - FOCHVILLE, 2515 GREATER FOCHVILLE TRANSPORT SERVICES

4) not available New OL6)

5) 1 x 15 (Seating) Gazette Number: GPGWR274(NEW APPLICATIONS) (03 Apr 2017)

7.1.) Proposed List of Routes

7.1.1.) Minibus taxi-type service

- 7.1.1.1. FOCHVILLE MAIN TAXI RANK (Origin), VEREENIGING TAXIDO JUCTION TAXI RANK (Destination) -GPWRDM(KTA)0705(1001FX1001I310187307)FROM FOCHVILLE LOSBERG TAXI RANK TO LOOPSPRUIT STREET, INTO R500 TO R54 INTO R553 AND TURN RIGHT UNTIL TO VEREENIGING TAXI RANK.OFF LOAD AND LOAD AND GO BACK THE SAME WAY.
- 7.1.1.2. Kokosi EXT 1 (Mogale Street) (Origin), FOCHVILLE MAIN TAXI RANK (Destination) -GPWRDM(KTA)0704(10000S1001FX00187308)FROM KOKOSI TAXI RANK (BEN SHIBURI STREET) INTO CHURCH STREET AND TURN RIGHT INTO DU PREEZ STREET,TURN LEFT INTO SKOOL STREET,TURN RIGHT INTO LOSBERG STREET AND TURN LEFT INTO FOCHVILLE TAXI RANK AND GO BACK THE SAME WAY AFTER OFF LOADING AND LOADING.
- 7.1.1.3. FOCHVILLE MAIN TAXI RANK (Origin), CARLETONVILLE MAIN TAXI RANK (Destination) -GPWRDM(KTA)0703(1001FX10000M10187310)FROM FOCHVILLE LOSBERG TAXI RANK TO LOSBERG STREET ,INTO R500,PROCEED UNTILL N12 FOURWAY STOP,DRIVE STRAIGHT PAST UP TO CARLTONVILLE AND TURN LEFT INTO CARLTONVILLE TAXI RANK,OFF LOAD AND LOAD AND DRIVE BACK THE SAME ROUTE.
- 7.1.1.4. FOCHVILLE MAIN TAXI RANK (Origin), JOHANNESBURG WANDERES MAIN RANK (Destination) -GPWRDM(KTA)0701(1001FX1001M410187311)FROM FOCHVILLE LOSBERG TAXI RANK PROCEED STRAIGHT WITH LOSBERG STREET TO R500 INTO N12 EAST AND, JOIN M1 NORTH DRIVE UNTIL M2 EAST TO RISSIK STREET OFF RAMP PROCEED STRAIGHT AND TURN RIGHT INTO BREE STR.AND THEN LEFT INTO WANDERERS TAXI RANK.OFF LOAD AND LOAD GO BACK THROUGH WOLMARANS STR. ONTO M2 WEST TILL N12 AND STREIGHT BACK TO FOCHVILLE THE SAME WAY.
- 7.1.1.5. FOCHVILLE MAIN TAXI RANK (Origin), Mafikeng Taxi Rank (Destination) -GPWRDM(GFTS)0706(1001HD6000YX10208333)DEPARTURE FROM GREATER FOCHVILLE TAXI RANK TO DESTINATION MAHIKENG FROM FOCHVILLE TAXI RANK INTO LOSBERG STREET PROCEED TURN LEFT INTO SKOOL STREET PROCEED TURN RIGHT INTO COIN STREET PROCEED TURN LEFT INTO CHURCH STREET PROCEED LEFT INTO N12 PROCEED TRUN RIGHT INTO BLYVOOR MINE PROCEED TURN LEFT TO WELVERDIND PROCEED WELVERDIEND STRAIGHT TO KLERKSKRAAL PROCEED LEFT TO VENTERSDORP PROCEED STRAIGHT TO COLIGNY PROCEED STRAIGHT TO LICHTENBERG PROCEED STRAIGHT TO ITSOSENG PROCEED STRAIGHT TO MAHIKENG MAIN TAXI RANK AND RETURN.
- 7.1.1.6. FOCHVILLE MAIN TAXI RANK (Origin), Potchefstroom Taxi Rank (Destination) -GPWRDM(GFTS)0708(1001HD60011A10208338)DEPARTURE FROM GREATER FOCHVILLE TAXI RANK TO DESTINATION POTCHEFSROOM FROM FOCHVILLE TAXI RANK INTO TO LOSBERG STREET PROCEED TURN LEFT INTO SKOOL STREET PROCEED TURN RIGHT INTO COIN STREET PROCEED TURN LEFT INTO CHURCH STREET PROCEED TURN LEFT INTO N12 PROCEED STRAIGHT INTO POTCHEFSTROOM TOWN TURN RIGHT INTO POTGIETER STREET PROCEED INTO GOUW STRAIGHT INTO MAIN TAXI RANK AND RETURN.
- 7.1.1.7. MPONENG MINE TAXI RANK (Western Deep levels South) (Origin), Ladybrand (Ladybrand) (Destination) -GPWRDM(GFTS)0709(1001EZ72012T10208339)DEPARTURE FROM MPONENG-MINE TO DESTINATION MASERU – BORDER
 FROM MPONENG MINE TAXI RANK TURN LEFT INTO N12, PROCEED ON ROUTE TURN RIGHT INTO R500
 PROCEED ENTER PARYS TOWN PROCEED ON BREE STREET THROUGH VREDEFORD PROCEED ON R72 TO KROONSTAD JOIN N1 HIGHWAY PROCEED ON R76 PROCEED ON R720 VIA STEYNSRUS PROCEED ON R70 VIA SENEGAL PROCEED ON R707 VIA MARGUAD PROCEED ON R708 VIA CLOCOLAN PROCEED ON R26 VIA PREHISTORIC ROCK PRINTINGS VIA LADYBRAND STRAIGHT TO MASERU BORDER IN THE REPUBLIC OF SOUTH AFRICA AND RETURN.

1) AOGPGP0121457 2) Natse Simon Mrwebi 4108025423085		1153 Chabedi street, KOKOSI LOCATION,	
2		FOCHVILLE, 25	515 GREATER FOCHVILLE
		TRANSPORT S	ERVICES
not available	New OL	5) 1 x 15 (Seating))
6)		Gazette Number:	GPGWR274(NEW APPLICATIONS) (03 Apr 2017)

7.1.) Proposed List of Routes

- 7.1.1.) Minibus taxi-type service
- 7.1.1.1. FOCHVILLE MAIN TAXI RANK (Origin), VEREENIGING TAXIDO JUCTION TAXI RANK (Destination) -GPWRDM(KTA)0705(1001FX1001I310187307)FROM FOCHVILLE LOSBERG TAXI RANK TO LOOPSPRUIT STREET, INTO R500 TO R54 INTO R553 AND TURN RIGHT UNTIL TO VEREENIGING TAXI RANK.OFF LOAD AND LOAD AND GO BACK THE SAME WAY.
- 7.1.1.2. Kokosi EXT 1 (Mogale Street) (Origin), FOCHVILLE MAIN TAXI RANK (Destination) -GPWRDM(KTA)0704(10000S1001FX00187308)FROM KOKOSI TAXI RANK (BEN SHIBURI STREET) INTO CHURCH STREET AND TURN RIGHT INTO DU PREEZ STREET,TURN LEFT INTO SKOOL STREET ,TURN RIGHT INTO LOSBERG STREET AND TURN LEFT INTO FOCHVILLE TAXI RANK AND GO BACK THE SAME WAY AFTER OFF LOADING AND LOADING.
- 7.1.1.3. FOCHVILLE MAIN TAXI RANK (Origin), CARLETONVILLE MAIN TAXI RANK (Destination) -GPWRDM(KTA)0703(1001FX10000M10187310)FROM FOCHVILLE LOSBERG TAXI RANK TO LOSBERG STREET ,INTO R500,PROCEED UNTILL N12 FOURWAY STOP,DRIVE STRAIGHT PAST UP TO CARLTONVILLE AND TURN LEFT INTO CARLTONVILLE TAXI RANK,OFF LOAD AND LOAD AND DRIVE BACK THE SAME ROUTE.
- 7.1.1.4. FOCHVILLE MAIN TAXI RANK (Origin), JOHANNESBURG WANDERES MAIN RANK (Destination) -GPWRDM(KTA)0701(1001FX1001M410187311)FROM FOCHVILLE LOSBERG TAXI RANK PROCEED STRAIGHT WITH LOSBERG STREET TO R500 INTO N12 EAST AND, JOIN M1 NORTH DRIVE UNTIL M2 EAST TO RISSIK STREET OFF RAMP PROCEED STRAIGHT AND TURN RIGHT INTO BREE STR.AND THEN LEFT INTO WANDERERS TAXI RANK.OFF LOAD AND LOAD GO BACK THROUGH WOLMARANS STR. ONTO M2 WEST TILL N12 AND STREIGHT BACK TO FOCHVILLE THE SAME WAY.
- 7.1.1.5. FOCHVILLE MAIN TAXI RANK (Origin), Mafikeng Taxi Rank (Destination) -GPWRDM(GFTS)0706(1001HD6000YX10208333)DEPARTURE FROM GREATER FOCHVILLE TAXI RANK TO DESTINATION MAHIKENG FROM FOCHVILLE TAXI RANK INTO LOSBERG STREET PROCEED TURN LEFT INTO SKOOL STREET PROCEED TURN RIGHT INTO COIN STREET PROCEED TURN LEFT INTO CHURCH STREET PROCEED LEFT INTO N12 PROCEED TRUN RIGHT INTO BLYVOOR MINE PROCEED TURN LEFT TO WELVERDIND PROCEED WELVERDIEND STRAIGHT TO KLERKSKRAAL PROCEED LEFT TO VENTERSDORP PROCEED STRAIGHT TO COLIGNY PROCEED STRAIGHT TO LICHTENBERG PROCEED STRAIGHT TO ITSOSENG PROCEED STRAIGHT TO MAHIKENG MAIN TAXI RANK AND RETURN.
- 7.1.1.6. FOCHVILLE MAIN TAXI RANK (Origin), Potchefstroom Taxi Rank (Destination) -GPWRDM(GFTS)0708(1001HD60011A10208338)DEPARTURE FROM GREATER FOCHVILLE TAXI RANK TO DESTINATION POTCHEFSROOM FROM FOCHVILLE TAXI RANK INTO TO LOSBERG STREET PROCEED TURN LEFT INTO SKOOL STREET PROCEED TURN RIGHT INTO COIN STREET PROCEED TURN LEFT INTO CHURCH STREET PROCEED TURN LEFT INTO N12 PROCEED STRAIGHT INTO POTCHEFSTROOM TOWN TURN RIGHT INTO POTGIETER STREET PROCEED INTO GOUW STRAIGHT INTO MAIN TAXI RANK AND RETURN.
- 7.1.1.7. MPONENG MINE TAXI RANK (Western Deep levels South) (Origin), Ladybrand (Ladybrand) (Destination) -GPWRDM(GFTS)0709(1001EZ72012T10208339)DEPARTURE FROM MPONENG-MINE TO DESTINATION MASERU – BORDER

FROM MPONENG MINE TAXI RANK TURN LEFT INTO N12, PROCEED ON ROUTE TURN RIGHT INTO R500 PROCEED ENTER PARYS TOWN PROCEED ON BREE STREET THROUGH VREDEFORD PROCEED ON R72 TO KROONSTAD JOIN N1 HIGHWAY PROCEED ON R76 PROCEED ON R720 VIA STEYNSRUS PROCEED ON R70 VIA SENEGAL PROCEED ON R707 VIA MARGUAD PROCEED ON R708 VIA CLOCOLAN PROCEED ON R26 VIA PREHISTORIC ROCK PRINTINGS VIA LADYBRAND STRAIGHT TO MASERU BORDER IN THE REPUBLIC OF SOUTH AFRICA AND RETURN.

1) AOGPGP0121457 2) TE ZINJA 6207225682082

4) not availableNew OL6)

7.1.) Proposed List of Routes

7.1.1.) Minibus taxi-type service

 VKK 98 THAMBO, BEKKERSDAL, WESTONARIA, 1779 GREATER WESTONARIA TRANSPORT SERVICES
 1 x 15 (Seating) Gazette Number: GPGWR274(NEW APPLICATIONS) (03 Apr 2017) 7.1.1.1. WESTONARIA MAIN TAXI RANK (FORGES STREET) (Origin), RANDFONTEIN STATION MAIN TAXI RANK (Destination) - GPWRDMGWTS0501(1001GT1001G110050397)FROM WESTONARIA FORBES STREET MAIN TAXI RANK, LOAD, PROCEED INTO FORBES STREET, PROCEED INTO BOTHA STREET, PROCEED TO EDWARD STREET, PROCEED INTO R28, DROP-OFF AND LOAD NEXT TO SEGAETSHO ROAD, PROCEED TO NGQONYELA STREET, DROP -OFF AND PICK UP, PROCEED TO FOUR WAYS STOP, DROP OFF, PROCEED TO RANDFONTEIN MAIN REEF ROAD AND THEN TURN LEFT INTO TWEEDE STREET, TURN RIGHT INTO VILLAGE STREET, DROP OFF, PROCEED TO SUTHERLAND STREET, TURN RIGHT INTO RANDFONTEIN STATION MAIN TAXI RANK, DROP OFF AND LOAD. RETURN THE SAME ROUTE

7.1.1.2. BEKKERSDAL MAIN TAXI RANK KHOMO-EA-HLABA (Origin), RANDFONTEIN STATION MAIN TAXI RANK (Destination) - GPWRDMGWTS0525(1000141001G110050398)FROM KHOMO-EA-HLABA STREET, LOAD, TURN RIGHT INTO R28 TO RANDFONTEIN, PROCEED TO PELZVALLEY ROAD, DROP OFF AND PICK UP ALONG THE ROAD, PROCEED TO SEGAETSHO ROAD, DROP OFF AND PICK UP, PROCEED TO NGQONYELA STREET, DROP OFF AND PICK UP, PROCEED TO FOUR WAY STOP, DROP OFF, PROCEED TO RANDFONTEIN MAIN REEF ROAD, TURN LEFT INTO TWEEDE STREET, AND TURN RIGHT INTO VILLAGE STREET, DROP OFF, PROCEED TO SUTHERLAND STREET, TURN LEFT AND ENTER RANDFONTEIN STATION MAIN TAXI RANK, DROP OFF AND LOAD AND RETURN SAME ROUTE.

- 7.1.1.3. WESTONARIA MAIN TAXI RANK (DAVIES STREET) (Origin), LEEUDOORN MINE TAXI RANK (Destination) -GPWRDMGWTS0512(1000VO1001GY00050399)FROM WESTONARIA DAVIES STREET MAIN RANK, LOAD, TURN LEFT INTO PRESIDENT STEIN STREET, PROCEED AND TURN RIGHT INTO VAN BIEBEEK STREET, TURN RIGHT INTO JAN BLIGNAUT ROAD, PROCEED AND JOIN N12 LEADING TO POTCEFSTROOM, THEN TURN LEFT INTO A PRIVATE ROAD, DROP OFF AND LOAD, PROCEED PASS GLENHARVIE, THEN TURN RIGHT INTO A PRIVATE ROAD LEADING TO LEEUDORN MINE TAXI RANK, DROP OFF AND LOAD AND RETURN THE SAME ROUTE
- 7.1.1.4. WESTONARIA MAIN TAXI RANK (DAVIES STREET) (Origin), POORTJIE MAIN TAXI RANK (Destination) -GPWRDMGWTS0515(1000VO1001H000050400)FROM WESTONARIA DAVIES STREET RANK, LOAD, PROCEED INTO PRESIDENT STREET, PROCEED INTO NEPTUNUS STREET, THEN TURN RIGHT INTO R28, PROCEED PASS FOUR WAY STOP, ALONG R28 DROP OFF, PROCEED TO ENGEN GARAGE DROP OFF AND PICK UP, PROCEED TO JACHFONTEIN, DROP OFF AND PICK UP, PROCEED AND TURN LEFT INTO A ROAD LEADING TO POORTJIE MAIN RANK, DROP OFF AND LOAD AND RETURN THE SAME ROUTE
- 7.1.1.5. BEKKERSDAL MAIN TAXI RANK KHOMO-EA-HLABA (Origin), WESTERN AREAS MINE MAIN TAXI RANK (Destination) - GPWRDMGWTS0538(1000VO1001GV00050401)FROM BEKKERSDAL MAIN TAXI RANK, LOAD, TURN LEFT INTO KHOMO-EA-HLABA STREET, TURN LEFT INTO R28, PROCEED PAST SIMUNYE SETTLEMENT, TURN LEFT INTO N12, THEN TURN RIGHT INTO PRIVATE ROAD LEADING TO WESTERN AREAS MINE TAXI RANK, DROP OFF AND LOAD. AND RETURN THE SAME ROUTE
- 7.1.1.6. WESTONARIA MAIN TAXI RANK (DAVIES STREET) (Origin), ELISBURG MINE TAXI RANK (Destination) -GPWRDMGWTS0509(1000VO1001GW00050402)FROM WESTONARIA DAVIES STREET RANK, LOAD, PROCEED INTO PRESIDENT STREET, PROCEED INTO VAN RIEBEECK STREET, PROCEED INTO NEPTUNUS STREET, THEN TURN RIGHT INTO R28, PROCEED PASS FOUR WAY STOP, DROP OFF AND PICK UP ALONG R28, PROCEED INTO R28 ROAD LEADING TO VEREENIGING, THEN TURN RIGHT INTO A PRIVATE ROAD PASSING HILLSHAVEN, DROP OFF AND PICK UP, THEN PROCEED INTO D1520 ROAD, TURN LEFT INTO A PRIVATE ROAD LEADING TO ELISBURG MINE TAXI RANK. DROP OFF AND LOAD AND RETURN THE SAME ROUTE.
- 7.1.1.7. WESTONARIA MAIN TAXI RANK (DAVIES STREET) (Origin), LENASIA & BARA STATION MAIN TAXI RANK (TRADE ROUTE MALL) (Destination) GPWRDMGWTS0522(1000VO1001H300050403)FROM WESTONARIA DAVIES STREET RANK, LOAD, PROCEED INTO PRESIDENT STREET, PROCEED INTO VAN RIEBEECK STREET, PROCEED INTO NEPUTUNUS STREET, TURN RIGHT INTO R28, THEN LEFT INTO N12, PROCEED TO ZUURBEKOM GARAGE, DROP OFF AND LOAD, PROCEED INTO R558, LEADING TO LENASIA, PROCEED OVER THE RAILWAY CROSSING, PROCEED TO TRADE ROUTE MALL MAIN RANK, DROP OFF BACK, RETURN BACK TO N12 LEADING TO JOHANNESBURG, THEN TURN LEFT INTO OLD POTCHEFSTROOM ROAD, PROCEED TO PROTEA GARDEN MALL, DROP OFF, PROCEED TO MOROKA POLICE STATION, DROP OFF ALONG THE ROAD, PROCEED TO PIMVILLE, DROP OFF ALONG THE ROAD , PROCEED TO BARAGWANATH TAXI RANK, DROP OFF AND LOAD.
 - AND RETURN THE SAME ROUTE
- 7.1.1.8. WESTONARIA MAIN TAXI RANK (DAVIES STREET) (Origin), KLOOF MINE TAXI RANK (Destination) -GPWRDMGWTS0510(1000VO1001GX00050404)FROM WESTONARIA DAVIES STREET TAXI RANK, LOAD, TURN LEFT INTO PRESIDENT STYN STREET, TURN RIGHT INTO VAN RIEBEECK STREET, TURN RIGHT INTO JAN BLIGNAUT STREET, THEN TURN RIGHT INTO N12 LEADING TO POTCHEFSTROOM, THEN TURN LEFT INTO A

PRIVATE ROAD, DROP OFF AND PICK UP, TURN LEFT INTO BURNSKLOOF DRIVE, DROP OFF NEXT TO TOTAL GARAGE, PROCEED AND TURN LEFT INTO WATERKLOOF STREET, PROCEED PASS FOURWAY STOP, TURN RIGHT INTO BLOMSKLOOF DRIVE, PROCEED AND DROP OFF AND PICK UP AT SPAR, PROCEED AND TURN RIGHT INTO DE VILLIERSKLOOF STREET, DROP OFF, PROCEED AND TURN LEFT INTO PROTEA AVENUE, DROP OFF, TURN BACK AT PINE STREET AND RETURN ALONG PROTEA AVENUE, TURN LEFT INTO GLENHARVIE ROAD, PROCEED PASS KLOOF MINE MAIN OFFICES, PROCEED AND TURN LEFT NEXT TO THE KLOOF OLD POST OFFICES, PROCEED AND TURN RIGHT INTO THE MINE MAIN GATE, PROCEED INTO THE MINE TAXI RANK, DROP OFF AND LOAD.RETURN THE SAME ROUTE

- 7.1.1.9. BEKKERSDAL MAIN TAXI RANK KHOMO-EA-HLABA (Origin), LIBANON MINE TAXI RANK (Destination) -GPWRDMGWTS0513(1001H51001GZ00050376)FROM BEKEKRSDAL MAIN RANK, LOAD, TURN LEFT INTO KHOMO-EA-HLABA STREET, PROCEED TO R28 ROAD,TURN LEFT INTO R28, TURN RIGHT INTO VANDERBIJL STREET, TURN LEFT AND PROCEED OVER THE RAIL-WAY CROSSING,THEN TURN RIGHT AND LEFT THEN PROCEED STRAIGHT AND TURN RIGHT INTO BRIDGES STREET, PROCEED STRAIGHT TO LIBANON MINE TAXI RANK, DROP OFF AND LOAD RETURN USING SAME ROUTE BACK TO BEKKERSDAL
- 7.1.1.1 BEKKERSDAL MAIN TAXI RANK KHOMO-EA-HLABA (Origin), POORTJIE MAIN TAXI RANK (Destination) -GWRDMGWTS0539(1001H51001H000050377)FROM BEKKERSDAL KHOMO-EA-HLABA TAXI RANK, LOAD, TURN LEFT INTO KHOMO-EA-HLABA STREET, PROCEED AND TURN LEFT INTO R28, PROCEED PASS FOURWAY STOP (JHB-POTCH), PROCEED ON R28 AND ENTER POORTJIE MAIN TAXI RANK, DROP OFF AND LOAD AND BACK USING SAME ROUTE TO BEKKERSDAL VIA WESTONARIA
- 7.1.1.1 BEKKERSDAL MAIN TAXI RANK KHOMO-EA-HLABA (Origin), KLOOF MINE TAXI RANK (Destination) -GPWRDMGWTS0519(1001H51001GX00050378)FROM BEKKERSDAL MAIN RANK INTO KHOMO-EA-HLABA STREET, LOAD, TURN LEFT INTO R28, PROCEED PAST SIMUNYE SETTLEMENT INTO FOURWAY STOP, THEN TURN RIGHT INTO N12, PROCEED TILL PROTEA, DROP OFF AND LOAD ALONG THE ROAD, PROCEED TILL LIBANON PRIVATE ROAD, DROP OFF AND PICK UP ALONG THE ROAD, PROCEED AND TURN LEFT INTO GLENHARVIE PRIVATE ROAD, PROCEED AND TURN LEFT INTO BARNSKLOOF DRIVE, DROP OFF AND PICK UP NEXT TO TOTAL GARAGE, PROCEED AND DROP OFF ALONG THE ROAD TILL STOP SIGN, THEN TURN LEFT INTO WATERSKLOOF STREET, PROCEED PASSING FOUR-WAY STOP, TURN RIGHT INTO BLOMSKLOOF STREET, DROP OFF AND PICK UP AT SPAR, PROCEED AND TURN RIGHT INTO DEVILLIERS KLOOF STREET, DROP OFF AND PICK UP AT SPAR, PROCEED AND TURN LEFT INTO GLENHARVIE/KLOOF PRIVATE ROAD, PROCEED PASS KLOOF MINE OFFICES, DROP OFF AND PICK UP ALONG THE ROAD, PROCEED AND DROP OFF/PICK UP TILL PINE STREET AND RETURN THE SAME ROUTE, TURN LEFT INTO GLENHARVIE/KLOOF PRIVATE ROAD, PROCEED PASS KLOOF MINE OFFICES, DROP OFF AND PICK UP ALONG THE ROAD, PROCEED TO THREE WAY STOP AND TURN LEFT INTO KLOOF MINE TAXI RANK, DROP OFF AND LOAD AND BACK THE SAME ROUTE.
- 7.1.1.1 BEKKERSDAL MAIN TAXI RANK KHOMO-EA-HLABA (Origin), ELISBURG MINE TAXI RANK (Destination) -GPWRDMGWTS0518(1000141001GW00050379)FROM BEKKERSDAL MAIN RANK INTO KHOMO-EA-HLABA STREET, LOAD; PROCEED TO R28 ROAD, TURN LEFT INTO R28, THEN PROCEED STRAIGHT AND CROSS THE FOUR WAY STOP, DROP OFF AND PICK UP, THEN TURN RIGHT INTO A ROAD WHICH PASSES HILLSHAVEN, THEN TURN LEFT INTO A ROAD LEADING TOWARD THE MINE AND TURN LEFT INTO A PRIVATE MINE ROAD LEADING TO ELISBURG MINE RANK AND RETURN THE SAME ROUTE
- 7.1.1.1 BEKKERSDAL MAIN TAXI RANK KHOMO-EA-HLABA (Origin), POORTJIE MAIN TAXI RANK (Destination) -GPWRDMGWTS0516(1000141001H000050380)FROM BEKKERSDAL MAIN RANK KHOMO-EA-HLABA STREET, LOAD, TURN LEFT INTO R28, PROCEED PAST SIMUNYE SETTLEMENT, PROCEED PASS FOUR WAY STOP, PROCEED ALONG R28 TO ENGEN GARAGE, DROP OFF AND PICK UP, THEN PROCEED STRAIGHT ALONG A ROAD LEADING TO VEREENIGING THEN TURN LEFT INTO A ROAD LEADING TO POORTJIE TAXI RANK, DROP OFF AND LOAD AND RETURN THE SAME ROUTE.
- 7.1.1.1 WESTONARIA MAIN TAXI RANK (DAVIES STREET) (Origin), WESTERN AREAS MINE MAIN TAXI RANK (Destination) - GPWRDMGWTS0508(1000141001GV00050381)FROM WESTONARIA DAVIES STREET RANK, LOAD, PROCEED INTO PRESIDENT STREET, PROCEED INTO VAN RIEBECK STREET, PROCEED INTO NEPTUNUS STREET, THEN TURN RIGHT INTO R28, PROCEED AND TURN LEFT INTO N12, THEN TURN RIGHT INTO A PRIVATE ROAD LEADING STRAIGHT TO WESTERN AREAS MINE TAXI RANK, DROP OFF AND LOAD AND RETURN THE SAME ROUTE.
- 7.1.1.1 BEKKERSDAL MAIN TAXI RANK KHOMO-EA-HLABA (Origin), LEEUDOORN MINE TAXI RANK (Destination) -GPWRDMGWTS0533(1000141001GY00050382)FROM BEKKERSDAL MAIN RANK, LOAD, TURN LEFT INTO KHOMO-EA-HLABA STREET, PROCEED AND TURN LEFT INTO R28, THEN TURN RIGHT INTO N12, TURN LEFT INTO PRIVATE ROAD PASSING GLENHARVIE, THEN TURN RIGHT INTO LEEUDORN MINE TAXI RANK, DROP

OFF AND LOAD. AND RETURN SAME ROUTE

- 7.1.1.1 BEKKERSDAL MAIN TAXI RANK KHOMO-EA-HLABA (Origin), LIBANON MINE TAXI RANK (Destination) -GPWRDMGWTS0534(1000141001GZ00050383)FROM BEKEKRSDAL MAIN RANK, LOAD, TURN LEFT INTO KHOMO-EA-HLABA STREET, PROCEED AND TURN LEFT INTO R28, TURN RIGHT INTO VANDERBIJL STREET, TURN LEFT AND PROCEED OVER RAILWAY LINE, TURN RIGHT INTO BRIDGES STREET, THEN PROCEED STRAIGHT TO LIBANON MINE TAXI RANK, DROP OFF AND LOAD RETURN USING SAME ROUTE BACK TO BEKKERSDAL
- 7.1.1.1 BEKKERSDAL MAIN TAXI RANK KHOMO-EA-HLABA (Origin), KLOOF MINE TAXI RANK (Destination) -GWRDMGWTS0536(1000141001GX00050384)FROM BEKKERSDAL MAIN RANK, LOAD, TURN LEFT INTO KHOMO-EA-HLABA STREET, PROCEED AND TURN LEFT INTO R28, TURN RIGHT INTO N12, THEN TURN LEFT INTO ROAD PASSING GLENHARVIE, THEN TURN LEFT INTO PRIVATE ROAD LEADING STRAIGHT TO KLOOF MINE TAXI RANK, DROP OFF AND LOAD AND RETURN BACK SAME ROUTE
- 7.1.1.1 BEKKERSDAL MAIN TAXI RANK KHOMO-EA-HLABA (Origin), CARLETONVILLE MAIN TAXI RANK (Destination) -GPWRDMGWTS0535(10001410000M10050385)FROM BEKKERSDAL MAIN RANK, LOAD, TURN LEFT INTO KHOMO-EA-HLABA STREET, PROCEED AND TURN LEFT INTO R28, PROCEED TILL FOUR-WAY STOP (JHB-POTCH), TURN RIGHT INTO N12 WEST, PROCEED AND TURN RIGHT INTO R501, PROCEED UNTIL FOUR-WAY STOP, TURN RIGHT INTO ADNEW STREET, PROCEED OVER RAILWAY LINE INTO AGATE STREET, PROCEED ACROSS ANNAN ROAD, PROCEED INTO ONXY AVENUE, THEN TURN LEFT INTO CARLETONVILLE TAXI RANK, DROP OFF AND LOAD AND BACK THE SAME ROUTE
- 7.1.1.1 BEKKERSDAL MAIN TAXI RANK KHOMO-EA-HLABA (Origin), ELISBURG MINE TAXI RANK (Destination) -GPWRDMGWTS0537(1000141001GW00050386)FROM BEKKERSDAL MAIN RANK, LOAD, TURN LEFT INTO KHOMO-EA-HLABA STREET, PROCEED AND TURN LEFT INTO R28,TURN RIGHT INTO N12, PROCEED STRAIGHT UNTIL TURNING RIGHT INTO ROAD PASSING HILLSHAVEN, TURN LEFT INTO ROAD LEADING TO ELISBURG MINE TAXI RANK, DROP OFF AND LOAD AND RETURN BACK TO BEKKERSDAL PASS WESTONARIA
- 7.1.1.2 BEKKERSDAL MAIN TAXI RANK KHOMO-EA-HLABA (Origin), VENTERSPOST AND TOWNSHIP PICK UP POINT NEXT TO POST OFFICE (Destination) - GPWRDMGWTS0532(1000141001H100050387)FROM BEKKERSDAL MAIN RANK, LOAD, TURN LEFT INTO KHOMO-EA-HLABA STREET, PROCEED STRAIGHT AND PASS THE R28, TURN RIGHT INTO A ROAD LEADING TO VENTERSPOST, PROCEED AND DROP OFF AT STOP SIGN, TURN RIGHT INTO VENTERSPOST PRIVATE ROAD, PROCEED AND ENTER VENTERSPOST TOWNSHIP TEMPORARY TAXI RANK NEXT TO POST OFFICE, DROP OFF AND LOAD. RETURN BACK THE SAME ROUTE
- 7.1.1.2 BEKKERSDAL MAIN TAXI RANK KHOMO-EA-HLABA (Origin), LERATON HOSPITAL TAXI RANK (Destination) -GPWRDMGWTS0531(1000141001H910050388)FROM BEKKERSDAL MAIN RANK, LOAD, TURN LEFT INTO KHOMO-EA-HLABA STREET, TURN LEFT INTO PANYA-PANYA STREET, PROCEED TO THE NORTH WEST EXIT, TURN RIGHT INTO THE ROAD BETWEEN R28 & R558, THEN STRAIGHT AND TURN LEFT INTO R559. THEN STRAIGHT AND PASS A FOURWAY STOP, AND LEFT INTO LERATONG HOSPITAL MAIN TAXI RANK, DROP OFF AND LOAD. AND RETURN SAME ROUTE
- 7.1.1.2 BEKKERSDAL MAIN TAXI RANK KHOMO-EA-HLABA (Origin), COOKE 1, 2,3 & DOORNKOP MINE TAXI RANK (Destination) - GPWRDMGWTS0530(1000141001HA10050389)FROM BEKKERSDAL MAIN RANK, LOAD, TURN LEFT INTO KHOMO-EA-HLABA STREET, TURN LEFT INTO PANYA-PANYA STREET, THEN PROCEED TOWARDS THE NORTH-WEST, EXIT INTO THE ROAD BETWEEN R28 & R559, THEN TURN RIGHT INTO COOKE 2 MINE RANK, DROP OFF AND LOAD, PROCEED TO COOKE 3 MINE RANK, DROP OFF AND LOAD,PROCEED TO COOKE 1 MINE RANK, DROP OFF AND LOAD,RETURN BACK TO R559, PROCEED AND TURN LEFT INTO R558, PROCEED AND RETURN THE SAME ROUTE TO BEKKERSDAL
- 7.1.1.2 BEKKERSDAL MAIN TAXI RANK KHOMO-EA-HLABA (Origin), LENASIA & BARA MAIN TAXI RANK (STATRADE ROUTE MALL) (Destination) - GPWRDMGWTS0521(1000141001H200050390)FROM BEKKERSDAL MAIN RANK, RIGHT INTO KHOMO-EA-HLABA STREET, LOAD, THEN TURN LEFT INTO R28, THEN TURN LEFT INTO N12 LEADING TO JOHANNESBURG, THEN TURN RIGHT INTO R558 LEADING TO LENASIA, THEN TURN LEFT AND PROCEED OVER THE RAILWAY CROSSING, PROCEED TO MAIN RANK TRADE ROUTE MALL, DROP OFF, THEN BACK TO N12 LEADING TO JOHANNESBURG, THEN TURN LEFT INTO OLD POTCHEFSTROOM ROAD, STRAIGHT, PASS PROTEA GARDENS MALL, DROP OFF, PROCEED TO MARGWANATH TAXI RANK, DROP OFF

AND LOAD AND RETURN THE SAME ROUTE.

- 7.1.1.2 BEKKERSDAL MAIN TAXI RANK KHOMO-EA-HLABA (Origin), WESTERN AREAS MINE MAIN TAXI RANK (Destination) - GPWRDMGWTS0517(1000141001GV00050391)FROM BEKKERSDAL MAIN RANK KHOMO-EA-HLABA STREET, LOAD,TURN LEFT INTO R28 PROCEED, PROCEED PAST SIMUNYE SETTLEMENT, PROCEED TO FOUR WAY STOP, DROP OFF AND LOAD THEN TURN LEFT INTO N12, THEN TURN RIGHT INTO A PRIVATE ROAD LEADING STRAIGHT TO WESTERN AREAS MINE TAXI RANK, DROP OFF AND LOAD AND RETURN THE SAME ROUTE
- 7.1.1.2 BEKKERSDAL MAIN TAXI RANK KHOMO-EA-HLABA (Origin), WESTONARIA MAIN TAXI RANK (EDWARD STREET) (Destination) - GPWRDMGWTS0505(1000141001GU00050392)FROM BEKKERSDAL MAIN TAXI RANK, LOAD, TURN RIGHT INTO KHOMO-EA-HLABA STREET, PROCEED AND TURN LEFT INTO R28, PROCEED AND TURN RIGHT INTO VAN DER BEIJL STREET. DROP OFF AND PICK UP, PROCEED TO GRINAKER, DROP OFF AND PICK UP, THEN TURN LEFT TO RAILWAY CROSSING, THEN TURN RIGHT INTO INDUSTRIAL AREA INTO DARFCALL STREET, PROCEED AND TURN LEFT INTO EDWARD AVENUE, PROCEED AND TURN RIGHT INTO THE WESTONARIA EDWARD STREET TAXI RANK. DROP OFF AND LOAD.

RETURN THE SAM EROUTE

ALTERNATIVELY: FROM R28, DROP OFF AT REAKAGA ROAD, PROCEED AND TURN BACK INTO EDWARD STREET, PROCEED ON EDWARD AND DROP OFF ALONG THE ROAD, PROCEED UNTIL YOU EBTER THE WESTONARION EDWARD STREET TAXI RANK

RETURN: TURN RIGHT INTO FORBES STREET, TURN LEFT INTO BOTHA STREET, TURN RIGHT INTO EDWARD STREET, AND PROCEED THROUGH THE SAME ROUTE TO BEKKERSDAL MAIN TAXI RANK.

- 7.1.1.2 BEKKERSDAL MAIN TAXI RANK KHOMO-EA-HLABA (Origin), CARLETONVILLE MAIN TAXI RANK (Destination) -GPWRDMGWTS0529(10001410000M10050393)FROM BEKKERSDAL TAXI RANK ON KHOMO-EA-HLABA STREET, LOAD, TURN LEFT INTO R28, PROCEED PAST SIMUNYE SETTLEMENT UNTIL FOURWAY STOP (JOHANNESBURG-POTCHEFSTROOM). TURN RIGHT INTO N12 WEST, PROCEED AND TURN RIGHT INTO R501, PROCEED TO COROBRICK, DROP OFF, PROCEED TO EAST-DRIEFONTEIN ROAD, DROP OFF, PROCEED TO WEST-DRIEFONTEIN ROAD, DROP OFF, PROCEED TO FOURWAY STOP, TURN RIGHT INTO AGNEW ROAD, PROCEED OVER RAILWAY LINE INTO AGATE STREET, PROCEED PASS ANNAN ROAD, THEN TURN INTO ONXY AVENUE, AND THEN TURN LEFT INTO CARLETONVILLE TAXI RANK, DROP OFF AND LOAD AND BACK THE SAME ROUTE
- 7.1.1.2 BEKKERSDAL MAIN TAXI RANK KHOMO-EA-HLABA (Origin), JOHANNESBURG WANDERES MAIN RANK (Destination) - GPWRDMGWTS0524(1000141001H600050394)FROM BEKKERSDAL TAXI RANK, LOAD, PROCEED INTO KHOMO-EA-HLABA STREET, PROCEED PASS BEKKERSDAL WEST CLINIC UNTIL STOP SIGN, TURN RIGHT INTO R28. AT THE FOUR-WAY STOP, TURN LEFT INTO N12, PROCEED PASS ZUURBEKOM GARAGE, DROP OFF AND PICK UP, PROCEED TO LENZ N12 ROBOT, DROP OFF ALONG THE ROAD, PROCEED PASS THE SOWETO TURN-OFF, PROCEED ON N12, TURN LEFT INTO M2 EAST AND THEN TURN INTO RISSIK STREET. TURN RIGHT INTO BREE STREET AND THEN TURN LEFT INTO WANDERERS STREET, PROCEED AND ENTER WANDERES TAXI RANK. DROP OFF AND LOAD AND BACK THE SAME ROUTE.
- 7.1.1.2 BEKKERSDAL MAIN TAXI RANK KHOMO-EA-HLABA (Origin), MACHAENENG TAXI RANK (Destination) -GPWRDMGWTS0547(1000141001H800050395)FROM BEKKERSDAL TAXI RANK, LOAD, TURN LEFT INTO KHOMO-EA-HLABA STREET, PROCEED AND TURN LEFT INTO R28 TO VEREENIGING, PROCEED AND PASS THE JHB-POTCH FOUR-WAY STOP. PROCEED ON R28 AND TURN LEFT INTO GOLDEN HIGHWAY, AND TURN RIGHT INTO EVATON. COLLECT HAWKERS FROM THE FOLLOWING ADDRESS – 293 AVENDAL RD, 276 BATES ROAD, 293 WEST ROAD, 380 AVONDAL ROAD, 277 AVONDAL RD BACK THE SAME ROUTE
- 7.1.1.2 WESTONARIA MAIN TAXI RANK (EDWARD STREET) (Origin), COOKE 3 MINE TAXI RANK (Destination) -GPWRDMGWTS0527(1001GU1001HB10050405)FROM WESTONARIA EDWARD STREET MAIN TAXI RANK, LOAD, TURN RIGHT FORBES STREET, PROCEED AND TURN LEFT INTO VAN REEBIEK STREET, TURN LEFT INTO NEPTUNUS STREET, TURN RIGHT INTO R28, TURN LEFT INTO N12, PROCEED PASS SIMUNYE EXT 4, TURN LEFT INTO COOK SECTION PRIVATE RD, PROCEED ACROSS RAILWAY LINE, PROCEED AND ENTER COOK 3 MINE TAXI RANK, DROP OFF AND LOAD. RETURN THE SAME ROUTE
- 7.1.1.3 WESTONARIA MAIN TAXI RANK (DAVIES STREET) (Origin), VENTERSPOST AND TOWNSHIP PICK UP POINT NEXT TO POST OFFICE (Destination) - GPWRDMGWTS0520(1001GU1001H100050406)FROM WESTONARIA FORBES RANK, LOAD, TURN LEFT INTO FORBES STREET, THEN LEFT INTO CONDRINGTON STREET, THEN RIGHT OVER THE RAILWAY CROSSING, PROCEED AND TURN LEFT INTO VANDERBIJL STREET, PROCEED

STRAIGHT TO VENTERPOST MINE, DROP OFF AND LOAD, THEN PROCEED TO VENTERPOST TOWNSHIP, DROP OFF AND LOAD. AND RETURN THE SAME ROUTE.

- 7.1.1.3 WESTONARIA MAIN TAXI RANK (DAVIES STREET) (Origin), RANDFONTEIN STATION MAIN TAXI RANK (Destination) - GPWRDMGWTS0526(1001GT1001G110050407)FROM FORBES STREET TAXI RANK, LOAD, PROCEED INTO FORBES STREET, PROCEED INTO BOTHA STREET, PROCEED UP TO EDWARDS STREET, TURN RIGHT INTO R28, PROCEED TO PEZVALLEY ROAD, DROP OFF, PROCEED TO SEGAETSHO ROAD DROP OFF, PROCEED TO NGQONYELA STREET, DROP OFF, PROCEED TO FOUR-WAY STOP, DROP OFF, PROCEED TO MAIN REEF ROAD IN RANDFONTEIN, TURN LEFT INTO TWEEDE STREET, TURN RIGHT INTO VILLAGE STREET, DROP OFF, PROCEED TO SUTHERLAND STREET, TURN LEFT INTO RANDFONTEIN STATION TAXI RANK, DROP OFF AND LOAD AND RETURN THE SAME ROUTE.
- 7.1.1.3 BEKKERSDAL MAIN TAXI RANK KHOMO-EA-HLABA (Origin), LEEUDOORN MINE TAXI RANK (Destination) -GPWRDMGWTS0511(1001H51001GY00051613)FROM BEKKERSDAL MAIN TAXI RANK, LOAD, TURN RIGHT INTO KHOMO-EA-HLABA STREET, PROCEED TO R28 ROAD, TURN LEFT INTO R28, THEN TURN RIGHT INTO N12, LEADING TO POTCHEFSTROOM, THEN TURN LEFT INTO A PRIVATE ROAD, DROP OFF AND LOAD, PROCEED PASS GLENHARVIE, THEN TURN RIGHT INTO A PRIVATE ROAD LEADING TO LEEUDORN MINE TAXI RANK DROP OFF AND LOAD AND RETURN THE SAME ROUTE.
- 7.1.1.3 WESTONARIA MAIN TAXI RANK (DAVIES STREET) (Origin), LIBANON MINE TAXI RANK (Destination) -GPWRDMGWTS0514(1000VO1001GZ00051614)FROM WESTONARIA DAVIES STREET TAXI RANK, LOAD, TURN LEFT INTO PRESIDENT STYN STREET, TURN RIGHT INTO BOTHA STREET WHICH JOINS BRIDGES STREET, THEN PROCEED STRAIGHT TO LIBANON MINE TAXI RANK. DROP OFF AND LOAD. AND RETURN THE SAME ROUTE
- 7.1.1.3 WESTONARIA MAIN TAXI RANK (DAVIES STREET) (Origin), CARLETONVILLE MAIN TAXI RANK (Destination) -GPWRDMGWTS0528(1000VO10000M10051617)FROM DAVIES STREET TAXI RANK, LOAD, PROCEED INTO ALLEN STREET, TURN RIGHT INTO BOTHA STREET, TURN LEFT INTO LIBANON GOLD MINE PRIVATE ROAD, THEN TURN RIGHT INTO N12 (JOHANNESBURG-POTCHEFSTROOM ROAD), THEN TURN RIGHT INTO R501, PROCEED PASS COROBRICK, DROP OFF, PROCEED TO EAST-DRIEFONTEIN ROAD, DROP OFF, PROCEED TO WEST-DRIEFONTEIN ROAD, DROP OFF, PROCEED TO FOUR WAY STOP, TURN INTO AGNEW STREET, PROCEED OVER RAILWAY LINE INTO AGATE STREET,PROCEED PASS ANNAN ROAD, THEN TURN INTO ONYX AVENUE, THEN TURN LEFT INTO CARLETONVILLE TAXI RANK, DROP OFF AND LOAD. AND BACK SAME ROUTE.

1) AOGPGP0121458 2) SB TLHOBANE 8806295497087 7	3) 2610/01 BLYBANK, CARLETONVILLE, CARLETONVILLE, 2499 BLACK UNION OF SOUTHERN AFRICA TAXI OPERATORS
4) not available New OL6)	5) 1 x 15 (Seating) Gazette Number: GPGWR274(NEW APPLICATIONS) (03 Apr 2017)

7.1.) Proposed List of Routes

7.1.1.) Minibus taxi-type service

- 7.1.1.1. CARLETONVILLE MAIN TAXI RANK (Origin), BLYBANK MAIN TAXI RANK (Destination) -GPWRDMBUSATO0103(10000M1001IE00050841)FROM CARLTONVILLE MAIN TAXI RANK, LOAD, TURN RIGHT INTO ONYX DRIVE, TURN LEFT INTO ANNAN ROAD, TURN RIGHT INTO STATION STREET, PROCEED AND JOIN R501, TURN RIGHT INTO SEALYHAM LAAN, TURN RIGHT INTO PELICAN STREET AND TURN RIGHT INTO QUAIL STREET, ENTER THE BLYBANK TAXI RANK ON QUAIL STREET, DROP OFF AND LOAD AND RETURN BACK TO CARLTONVILLE MAIN TAXI RANK ON THE SAME ROUTE
- 7.1.1.2. CARLETONVILLE MAIN TAXI RANK (Origin), Randfontein Station (Randfontein) (Destination) -GPWRDM(BUSATO)0101(10000M1000C110048559)FROM CARLTONVILLE MAIN TAXI RANK, LOAD, TURN RIGHT INTO ONYX DRIVE; TURN LEFT INTO ANNAN ROAD, TURN RIGHT INTO STATION STREET, EXITING INTO R501 ROAD TO RANDFONTEIN. TURN LEFT INTO MERCEDES STREET, TURN LEFT INTO FEDLER STREET, TURN LEFT INTO SECOND STREET AND TURN RIGHT INTO STATION STREET TAXI RANK, DROP OFF AND LOAD AND RETURN BACK TO CARLTONVILLE MAIN TAXI RANK THE SAME ROUTE
- 7.1.1.3. CARLETONVILLE MAIN TAXI RANK (Origin), MARABASTAD MAIN TAXI RANK (Destination) -GPWRDM(BUSATO)0106(10000M1000LO10048562)FROM CARLTONVILLE MAIN TAXI RANK, LOAD, TURN RIGHT INTO ONYX RYLAAN, TURN LEFT INTO ANNAN ROAD, PROCEED AND TURN LEFT INTO STATION STREET, TURN RIGHT INTO ADA STREET, PROCEED INTO R500, PROCEED INTO R47,TURN RIGHT INTO R24, PROCEED INTO R563,TURN LEFT INTO R47, PROCEED AND JOIN R28. TURN LEFT INTO R511, ENTER CHURCH STREET AND ENTER PRETORIA (MARABASTAD) TAXI RANK, DROP OFF AND LOAD, AND RETURN BACK THE SAME ROUTE

TO CARLETONVILLE.

7.1.1.4. CARLETONVILLE MAIN TAXI RANK (Origin), EVATON TEMPORARY ALLOCATED TAXI RANK (Destination) -GPWRDM(BUSATO)0102(10000M1205SE10048565)FROM CARLTONVILLE MAIN TAXI RANK, LOAD TURN LEFT INTO OSMIUM STREET, TURN RIGHT INTO ANNAN ROAD, EXITING INTO R500 ROAD TO PARYS, TURN LEFT INTO RAATSAKRAAL ROAD AND TURN LEFT INTO GOLDEN HIGHWAY R553, TURN RIGHT INTO MOSHOESHOE STREET, TURN RIGHT INTO ADAMS STREET AND TURN LEFT INTO WEST STREET, ENTERING THE EVATON MAIN TAXI RANK, DROP OFF AND LOAD AND RETURN BACK TO CARLETONVILLE MAIN TAXI RANK.

1) AOGPGP0121462 2) P GECELO 5709145788080 3	3) 493 SONDERWATER STREET, KHUTSONG LOCATION, CARLETONVILLE, 2499 BLACK UNION		
	OF SOUTHERN AFRICA TAXI OPERATORS		
4) not available New OL	5) 1 x 15 (Seating)		
6)	Gazette Number: GPGWR274(NEW APPLICATIONS) (03 Apr 2017)		

7.1.) Proposed List of Routes

7.1.1.) Minibus taxi-type service

- 7.1.1.1. CARLETONVILLE MAIN TAXI RANK (Origin), BLYBANK MAIN TAXI RANK (Destination) -GPWRDMBUSATO0103(10000M1001IE00050841)FROM CARLTONVILLE MAIN TAXI RANK, LOAD, TURN RIGHT INTO ONYX DRIVE, TURN LEFT INTO ANNAN ROAD, TURN RIGHT INTO STATION STREET, PROCEED AND JOIN R501, TURN RIGHT INTO SEALYHAM LAAN, TURN RIGHT INTO PELICAN STREET AND TURN RIGHT INTO QUAIL STREET, ENTER THE BLYBANK TAXI RANK ON QUAIL STREET, DROP OFF AND LOAD AND RETURN BACK TO CARLTONVILLE MAIN TAXI RANK ON THE SAME ROUTE
- 7.1.1.2. CARLETONVILLE MAIN TAXI RANK (Origin), Randfontein Station (Randfontein) (Destination) -GPWRDM(BUSATO)0101(10000M1000C110048559)FROM CARLTONVILLE MAIN TAXI RANK, LOAD, TURN RIGHT INTO ONYX DRIVE; TURN LEFT INTO ANNAN ROAD, TURN RIGHT INTO STATION STREET, EXITING INTO R501 ROAD TO RANDFONTEIN. TURN LEFT INTO MERCEDES STREET, TURN LEFT INTO FEDLER STREET, TURN LEFT INTO SECOND STREET AND TURN RIGHT INTO STATION STREET TAXI RANK, DROP OFF AND LOAD AND RETURN BACK TO CARLTONVILLE MAIN TAXI RANK THE SAME ROUTE
- 7.1.1.3. CARLETONVILLE MAIN TAXI RANK (Origin), MARABASTAD MAIN TAXI RANK (Destination) -GPWRDM(BUSATO)0106(10000M1000LO10048562)FROM CARLTONVILLE MAIN TAXI RANK, LOAD, TURN RIGHT INTO ONYX RYLAAN, TURN LEFT INTO ANNAN ROAD, PROCEED AND TURN LEFT INTO STATION STREET, TURN RIGHT INTO ADA STREET, PROCEED INTO R500, PROCEED INTO R47,TURN RIGHT INTO R24, PROCEED INTO R563,TURN LEFT INTO R47, PROCEED AND JOIN R28. TURN LEFT INTO R511, ENTER CHURCH STREET AND ENTER PRETORIA (MARABASTAD) TAXI RANK, DROP OFF AND LOAD, AND RETURN BACK THE SAME ROUTE TO CARLETONVILLE.
- 7.1.1.4. CARLETONVILLE MAIN TAXI RANK (Origin), EVATON TEMPORARY ALLOCATED TAXI RANK (Destination) -GPWRDM(BUSATO)0102(10000M1205SE10048565)FROM CARLTONVILLE MAIN TAXI RANK, LOAD TURN LEFT INTO OSMIUM STREET, TURN RIGHT INTO ANNAN ROAD, EXITING INTO R500 ROAD TO PARYS, TURN LEFT INTO RAATSAKRAAL ROAD AND TURN LEFT INTO GOLDEN HIGHWAY R553, TURN RIGHT INTO MOSHOESHOE STREET, TURN RIGHT INTO ADAMS STREET AND TURN LEFT INTO WEST STREET, ENTERING THE EVATON MAIN TAXI RANK, DROP OFF AND LOAD AND RETURN BACK TO CARLETONVILLE MAIN TAXI RANK.

1) AOGPGP0121464 2) M MAMPUMLO 6612085836084 0	3) ROOM 104 HOSTEL, BEKKERSDAL, WESTONARIA, 1779 GREATER WESTONARIA TRANSPORT SERVICES
4) not available New OL	5) 1 x 15 (Seating)
6)	Gazette Number: GPGWR274(NEW APPLICATIONS) (03 Apr 2017)

- 7.1.) Proposed List of Routes
- 7.1.1.) Minibus taxi-type service
- 7.1.1.1. BEKKERSDAL MAIN TAXI RANK KHOMO-EA-HLABA (Origin), LIBANON MINE TAXI RANK (Destination) -GPWRDMGWTS0513(1001H51001GZ00050376)FROM BEKEKRSDAL MAIN RANK, LOAD, TURN LEFT INTO KHOMO-EA-HLABA STREET, PROCEED TO R28 ROAD,TURN LEFT INTO R28, TURN RIGHT INTO VANDERBIJL STREET, TURN LEFT AND PROCEED OVER THE RAIL-WAY CROSSING,THEN TURN RIGHT AND LEFT THEN PROCEED STRAIGHT AND TURN RIGHT INTO BRIDGES STREET, PROCEED STRAIGHT TO LIBANON MINE TAXI RANK, DROP OFF AND LOAD RETURN USING SAME ROUTE BACK TO BEKKERSDAL

- 7.1.1.2. BEKKERSDAL MAIN TAXI RANK KHOMO-EA-HLABA (Origin), POORTJIE MAIN TAXI RANK (Destination) -GWRDMGWTS0539(1001H51001H000050377)FROM BEKKERSDAL KHOMO-EA-HLABA TAXI RANK, LOAD, TURN LEFT INTO KHOMO-EA-HLABA STREET, PROCEED AND TURN LEFT INTO R28, PROCEED PASS FOURWAY STOP (JHB-POTCH), PROCEED ON R28 AND ENTER POORTJIE MAIN TAXI RANK, DROP OFF AND LOAD AND BACK USING SAME ROUTE TO BEKKERSDAL VIA WESTONARIA
- 7.1.1.3. BEKKERSDAL MAIN TAXI RANK KHOMO-EA-HLABA (Origin), KLOOF MINE TAXI RANK (Destination) -GPWRDMGWTS0519(1001H51001GX00050378)FROM BEKKERSDAL MAIN RANK INTO KHOMO-EA-HLABA STREET, LOAD, TURN LEFT INTO R28, PROCEED PAST SIMUNYE SETTLEMENT INTO FOURWAY STOP, THEN TURN RIGHT INTO N12, PROCEED TILL PROTEA, DROP OFF AND LOAD ALONG THE ROAD, PROCEED TILL LIBANON PRIVATE ROAD, DROP OFF AND PICK UP ALONG THE ROAD, PROCEED AND TURN LEFT INTO GLENHARVIE PRIVATE ROAD, PROCEED AND TURN LEFT INTO BARNSKLOOF DRIVE, DROP OFF AND PICK UP NEXT TO TOTAL GARAGE, PROCEED AND TURN LEFT INTO BARNSKLOOF DRIVE, DROP OFF AND PICK UP NEXT TO TOTAL GARAGE, PROCEED AND DROP OFF ALONG THE ROAD TILL STOP SIGN, THEN TURN LEFT INTO WATERSKLOOF STREET, PROCEED PASSING FOUR-WAY STOP, TURN RIGHT INTO BLOMSKLOOF STREET, DROP OFF AND PICK UP AT SPAR, PROCEED AND TURN RIGHT INTO DEVILLIERS KLOOF STREET, DROP OFF AND PICK UP AT SPAR, PROCEED AND TURN RIGHT INTO DEVILLIERS KLOOF STREET, DROP OFF AND PICK UP TILL T-JUNCTION, TURN LEFT INTO PROTEA STREET, PROCEED AND DROP OFF/PICK UP TILL PINE STREET AND RETURN THE SAME ROUTE, TURN LEFT INTO GLENHARVIE/KLOOF PRIVATE ROAD, PROCEED PASS KLOOF MINE OFFICES, DROP OFF AND PICK UP ALONG THE ROAD, PROCEED TO THREE WAY STOP AND TURN LEFT INTO KLOOF MINE TAXI RANK, DROP OFF AND LOAD AND BACK THE SAME ROUTE.
- 7.1.1.4. BEKKERSDAL MAIN TAXI RANK KHOMO-EA-HLABA (Origin), ELISBURG MINE TAXI RANK (Destination) -GPWRDMGWTS0518(1000141001GW00050379)FROM BEKKERSDAL MAIN RANK INTO KHOMO-EA-HLABA STREET, LOAD; PROCEED TO R28 ROAD, TURN LEFT INTO R28, THEN PROCEED STRAIGHT AND CROSS THE FOUR WAY STOP, DROP OFF AND PICK UP, THEN TURN RIGHT INTO A ROAD WHICH PASSES HILLSHAVEN, THEN TURN LEFT INTO A ROAD LEADING TOWARD THE MINE AND TURN LEFT INTO A PRIVATE MINE ROAD LEADING TO ELISBURG MINE RANK AND RETURN THE SAME ROUTE
- 7.1.1.5. BEKKERSDAL MAIN TAXI RANK KHOMO-EA-HLABA (Origin), POORTJIE MAIN TAXI RANK (Destination) -GPWRDMGWTS0516(1000141001H000050380)FROM BEKKERSDAL MAIN RANK KHOMO-EA-HLABA STREET, LOAD, TURN LEFT INTO R28, PROCEED PAST SIMUNYE SETTLEMENT, PROCEED PASS FOUR WAY STOP, PROCEED ALONG R28 TO ENGEN GARAGE, DROP OFF AND PICK UP, THEN PROCEED STRAIGHT ALONG A ROAD LEADING TO VEREENIGING THEN TURN LEFT INTO A ROAD LEADING TO POORTJIE TAXI RANK, DROP OFF AND LOAD AND RETURN THE SAME ROUTE.
- 7.1.1.6. WESTONARIA MAIN TAXI RANK (DAVIES STREET) (Origin), WESTERN AREAS MINE MAIN TAXI RANK (Destination) - GPWRDMGWTS0508(1000141001GV00050381)FROM WESTONARIA DAVIES STREET RANK, LOAD, PROCEED INTO PRESIDENT STREET, PROCEED INTO VAN RIEBECK STREET, PROCEED INTO NEPTUNUS STREET, THEN TURN RIGHT INTO R28, PROCEED AND TURN LEFT INTO N12, THEN TURN RIGHT INTO A PRIVATE ROAD LEADING STRAIGHT TO WESTERN AREAS MINE TAXI RANK, DROP OFF AND LOAD AND RETURN THE SAME ROUTE.
- 7.1.1.7. BEKKERSDAL MAIN TAXI RANK KHOMO-EA-HLABA (Origin), LEEUDOORN MINE TAXI RANK (Destination) -GPWRDMGWTS0533(1000141001GY00050382)FROM BEKKERSDAL MAIN RANK, LOAD, TURN LEFT INTO KHOMO-EA-HLABA STREET, PROCEED AND TURN LEFT INTO R28, THEN TURN RIGHT INTO N12, TURN LEFT INTO PRIVATE ROAD PASSING GLENHARVIE, THEN TURN RIGHT INTO LEEUDORN MINE TAXI RANK, DROP OFF AND LOAD. AND RETURN SAME ROUTE
- 7.1.1.8. BEKKERSDAL MAIN TAXI RANK KHOMO-EA-HLABA (Origin), LIBANON MINE TAXI RANK (Destination) -GPWRDMGWTS0534(1000141001GZ00050383)FROM BEKEKRSDAL MAIN RANK, LOAD, TURN LEFT INTO KHOMO-EA-HLABA STREET, PROCEED AND TURN LEFT INTO R28, TURN RIGHT INTO VANDERBIJL STREET, TURN LEFT AND PROCEED OVER RAILWAY LINE, TURN RIGHT INTO BRIDGES STREET, THEN PROCEED STRAIGHT TO LIBANON MINE TAXI RANK, DROP OFF AND LOAD RETURN USING SAME ROUTE BACK TO BEKKERSDAL
- 7.1.1.9. BEKKERSDAL MAIN TAXI RANK KHOMO-EA-HLABA (Origin), KLOOF MINE TAXI RANK (Destination) -GWRDMGWTS0536(1000141001GX00050384)FROM BEKKERSDAL MAIN RANK, LOAD, TURN LEFT INTO KHOMO-EA-HLABA STREET, PROCEED AND TURN LEFT INTO R28, TURN RIGHT INTO N12, THEN TURN LEFT INTO ROAD PASSING GLENHARVIE, THEN TURN LEFT INTO PRIVATE ROAD LEADING STRAIGHT TO KLOOF MINE TAXI RANK, DROP OFF AND LOAD AND RETURN BACK SAME ROUTE

- 7.1.1.1 BEKKERSDAL MAIN TAXI RANK KHOMO-EA-HLABA (Origin), CARLETONVILLE MAIN TAXI RANK (Destination) -GPWRDMGWTS0535(10001410000M10050385)FROM BEKKERSDAL MAIN RANK, LOAD, TURN LEFT INTO KHOMO-EA-HLABA STREET, PROCEED AND TURN LEFT INTO R28, PROCEED TILL FOUR-WAY STOP (JHB-POTCH), TURN RIGHT INTO N12 WEST, PROCEED AND TURN RIGHT INTO R501, PROCEED UNTIL FOUR-WAY STOP, TURN RIGHT INTO ADNEW STREET, PROCEED OVER RAILWAY LINE INTO AGATE STREET, PROCEED ACROSS ANNAN ROAD, PROCEED INTO ONXY AVENUE, THEN TURN LEFT INTO CARLETONVILLE TAXI RANK, DROP OFF AND LOAD AND BACK THE SAME ROUTE
- 7.1.1.1 BEKKERSDAL MAIN TAXI RANK KHOMO-EA-HLABA (Origin), ELISBURG MINE TAXI RANK (Destination) -GPWRDMGWTS0537(1000141001GW00050386)FROM BEKKERSDAL MAIN RANK, LOAD, TURN LEFT INTO KHOMO-EA-HLABA STREET, PROCEED AND TURN LEFT INTO R28,TURN RIGHT INTO N12, PROCEED STRAIGHT UNTIL TURNING RIGHT INTO ROAD PASSING HILLSHAVEN, TURN LEFT INTO ROAD LEADING TO ELISBURG MINE TAXI RANK, DROP OFF AND LOAD AND RETURN BACK TO BEKKERSDAL PASS WESTONARIA
- 7.1.1.1 BEKKERSDAL MAIN TAXI RANK KHOMO-EA-HLABA (Origin), VENTERSPOST AND TOWNSHIP PICK UP POINT NEXT TO POST OFFICE (Destination) - GPWRDMGWTS0532(1000141001H100050387)FROM BEKKERSDAL MAIN RANK, LOAD, TURN LEFT INTO KHOMO-EA-HLABA STREET, PROCEED STRAIGHT AND PASS THE R28, TURN RIGHT INTO A ROAD LEADING TO VENTERSPOST, PROCEED AND DROP OFF AT STOP SIGN, TURN RIGHT INTO VENTERSPOST PRIVATE ROAD, PROCEED AND ENTER VENTERSPOST TOWNSHIP TEMPORARY TAXI RANK NEXT TO POST OFFICE, DROP OFF AND LOAD. RETURN BACK THE SAME ROUTE
- 7.1.1.1 BEKKERSDAL MAIN TAXI RANK KHOMO-EA-HLABA (Origin), LERATON HOSPITAL TAXI RANK (Destination) -GPWRDMGWTS0531(1000141001H910050388)FROM BEKKERSDAL MAIN RANK, LOAD, TURN LEFT INTO KHOMO-EA-HLABA STREET, TURN LEFT INTO PANYA-PANYA STREET, PROCEED TO THE NORTH WEST EXIT, TURN RIGHT INTO THE ROAD BETWEEN R28 & R558, THEN STRAIGHT AND TURN LEFT INTO R559. THEN STRAIGHT AND PASS A FOURWAY STOP, AND LEFT INTO LERATONG HOSPITAL MAIN TAXI RANK, DROP OFF AND LOAD. AND RETURN SAME ROUTE
- 7.1.1.1 BEKKERSDAL MAIN TAXI RANK KHOMO-EA-HLABA (Origin), COOKE 1, 2,3 & DOORNKOP MINE TAXI RANK (Destination) - GPWRDMGWTS0530(1000141001HA10050389)FROM BEKKERSDAL MAIN RANK, LOAD, TURN LEFT INTO KHOMO-EA-HLABA STREET, TURN LEFT INTO PANYA-PANYA STREET, THEN PROCEED TOWARDS THE NORTH-WEST, EXIT INTO THE ROAD BETWEEN R28 & R559, THEN TURN RIGHT INTO COOKE 2 MINE RANK, DROP OFF AND LOAD, PROCEED TO COOKE 3 MINE RANK, DROP OFF AND LOAD,PROCEED TO COOKE 1 MINE RANK, DROP OFF AND LOAD,RETURN BACK TO R559, PROCEED AND TURN LEFT INTO R558, PROCEED AND RETURN THE SAME ROUTE TO BEKKERSDAL
- 7.1.1.1 BEKKERSDAL MAIN TAXI RANK KHOMO-EA-HLABA (Origin), LENASIA & BARA MAIN TAXI RANK (STATRADE ROUTE MALL) (Destination) GPWRDMGWTS0521(1000141001H200050390)FROM BEKKERSDAL MAIN RANK, RIGHT INTO KHOMO-EA-HLABA STREET, LOAD, THEN TURN LEFT INTO R28, THEN TURN LEFT INTO N12 LEADING TO JOHANNESBURG, THEN TURN RIGHT INTO R558 LEADING TO LENASIA, THEN TURN LEFT AND PROCEED OVER THE RAILWAY CROSSING, PROCEED TO MAIN RANK TRADE ROUTE MALL, DROP OFF, THEN BACK TO N12 LEADING TO JOHANNESBURG, THEN TURN LEFT INTO OLD POTCHEFSTROOM ROAD, STRAIGHT, PASS PROTEA GARDENS MALL, DROP OFF, PROCEED TO MOROKA POLICE STATION, DROP OFF ALONG THE ROAD, PROCEED TO PIMVILLE, DROP OFF, PROCEED TO BARAGWANATH TAXI RANK, DROP OFF AND LOAD AND RETURN THE SAME ROUTE.
- 7.1.1.1 BEKKERSDAL MAIN TAXI RANK KHOMO-EA-HLABA (Origin), WESTERN AREAS MINE MAIN TAXI RANK (Destination) - GPWRDMGWTS0517(1000141001GV00050391)FROM BEKKERSDAL MAIN RANK KHOMO-EA-HLABA STREET, LOAD,TURN LEFT INTO R28 PROCEED, PROCEED PAST SIMUNYE SETTLEMENT, PROCEED TO FOUR WAY STOP, DROP OFF AND LOAD THEN TURN LEFT INTO N12, THEN TURN RIGHT INTO A PRIVATE ROAD LEADING STRAIGHT TO WESTERN AREAS MINE TAXI RANK, DROP OFF AND LOAD AND RETURN THE SAME ROUTE
- 7.1.1.1 BEKKERSDAL MAIN TAXI RANK KHOMO-EA-HLABA (Origin), WESTONARIA MAIN TAXI RANK (EDWARD STREET) (Destination) - GPWRDMGWTS0505(1000141001GU00050392)FROM BEKKERSDAL MAIN TAXI RANK, LOAD, TURN RIGHT INTO KHOMO-EA-HLABA STREET, PROCEED AND TURN LEFT INTO R28, PROCEED AND TURN RIGHT INTO VAN DER BEIJL STREET. DROP OFF AND PICK UP, PROCEED TO GRINAKER, DROP OFF AND PICK UP, THEN TURN LEFT TO RAILWAY CROSSING, THEN TURN RIGHT INTO INDUSTRIAL AREA INTO DARFCALL STREET, PROCEED AND TURN LEFT INTO EDWARD AVENUE, PROCEED AND TURN RIGHT INTO THE WESTONARIA EDWARD STREET TAXI RANK. DROP OFF AND LOAD.

RETURN THE SAM EROUTE

ALTERNATIVELY: FROM R28, DROP OFF AT REAKAGA ROAD, PROCEED AND TURN BACK INTO EDWARD STREET, PROCEED ON EDWARD AND DROP OFF ALONG THE ROAD, PROCEED UNTIL YOU EBTER THE WESTONARION EDWARD STREET TAXI RANK

RETURN: TURN RIGHT INTO FORBES STREET, TURN LEFT INTO BOTHA STREET, TURN RIGHT INTO EDWARD STREET, AND PROCEED THROUGH THE SAME ROUTE TO BEKKERSDAL MAIN TAXI RANK.

- 7.1.1.1 BEKKERSDAL MAIN TAXI RANK KHOMO-EA-HLABA (Origin), CARLETONVILLE MAIN TAXI RANK (Destination) -GPWRDMGWTS0529(10001410000M10050393)FROM BEKKERSDAL TAXI RANK ON KHOMO-EA-HLABA STREET, LOAD, TURN LEFT INTO R28, PROCEED PAST SIMUNYE SETTLEMENT UNTIL FOURWAY STOP (JOHANNESBURG-POTCHEFSTROOM). TURN RIGHT INTO N12 WEST, PROCEED AND TURN RIGHT INTO R501, PROCEED TO COROBRICK, DROP OFF, PROCEED TO EAST-DRIEFONTEIN ROAD, DROP OFF, PROCEED TO WEST-DRIEFONTEIN ROAD, DROP OFF, PROCEED TO FOURWAY STOP, TURN RIGHT INTO AGNEW ROAD, PROCEED OVER RAILWAY LINE INTO AGATE STREET, PROCEED PASS ANNAN ROAD, THEN TURN INTO ONXY AVENUE, AND THEN TURN LEFT INTO CARLETONVILLE TAXI RANK, DROP OFF AND LOAD AND BACK THE SAME ROUTE
- 7.1.1.1 BEKKERSDAL MAIN TAXI RANK KHOMO-EA-HLABA (Origin), JOHANNESBURG WANDERES MAIN RANK (Destination) - GPWRDMGWTS0524(1000141001H600050394)FROM BEKKERSDAL TAXI RANK, LOAD, PROCEED INTO KHOMO-EA-HLABA STREET, PROCEED PASS BEKKERSDAL WEST CLINIC UNTIL STOP SIGN, TURN RIGHT INTO R28. AT THE FOUR-WAY STOP, TURN LEFT INTO N12, PROCEED PASS ZUURBEKOM GARAGE, DROP OFF AND PICK UP, PROCEED TO LENZ N12 ROBOT, DROP OFF ALONG THE ROAD, PROCEED PASS THE SOWETO TURN-OFF, PROCEED ON N12, TURN LEFT INTO M2 EAST AND THEN TURN INTO RISSIK STREET. TURN RIGHT INTO BREE STREET AND THEN TURN LEFT INTO WANDERERS STREET, PROCEED AND ENTER WANDERES TAXI RANK. DROP OFF AND LOAD AND BACK THE SAME ROUTE.
- 7.1.1.2 BEKKERSDAL MAIN TAXI RANK KHOMO-EA-HLABA (Origin), MACHAENENG TAXI RANK (Destination) -GPWRDMGWTS0547(1000141001H800050395)FROM BEKKERSDAL TAXI RANK, LOAD, TURN LEFT INTO KHOMO-EA-HLABA STREET, PROCEED AND TURN LEFT INTO R28 TO VEREENIGING, PROCEED AND PASS THE JHB-POTCH FOUR-WAY STOP. PROCEED ON R28 AND TURN LEFT INTO GOLDEN HIGHWAY, AND TURN RIGHT INTO EVATON. COLLECT HAWKERS FROM THE FOLLOWING ADDRESS – 293 AVENDAL RD, 276 BATES ROAD, 293 WEST ROAD, 380 AVONDAL ROAD, 277 AVONDAL RD BACK THE SAME ROUTE
- 7.1.1.2 WESTONARIA MAIN TAXI RANK (FORGES STREET) (Origin), RANDFONTEIN STATION MAIN TAXI RANK (Destination) - GPWRDMGWTS0501(1001GT1001G110050397)FROM WESTONARIA FORBES STREET MAIN TAXI RANK, LOAD, PROCEED INTO FORBES STREET, PROCEED INTO BOTHA STREET, PROCEED TO EDWARD STREET, PROCEED INTO R28, DROP-OFF AND LOAD NEXT TO SEGAETSHO ROAD, PROCEED TO NGQONYELA STREET, DROP -OFF AND PICK UP, PROCEED TO FOUR WAYS STOP, DROP OFF, PROCEED TO RANDFONTEIN MAIN REEF ROAD AND THEN TURN LEFT INTO TWEEDE STREET, TURN RIGHT INTO VILLAGE STREET, DROP OFF, PROCEED TO SUTHERLAND STREET, TURN RIGHT INTO RANDFONTEIN STATION MAIN TAXI RANK, DROP OFF AND LOAD. RETURN THE SAME ROUTE
- 7.1.1.2 WESTONARIA MAIN TAXI RANK (DAVIES STREET) (Origin), KLOOF MINE TAXI RANK (Destination) -GPWRDMGWTS0510(1000VO1001GX00050404)FROM WESTONARIA DAVIES STREET TAXI RANK, LOAD, TURN LEFT INTO PRESIDENT STYN STREET, TURN RIGHT INTO VAN RIEBEECK STREET, TURN RIGHT INTO JAN BLIGNAUT STREET, THEN TURN RIGHT INTO N12 LEADING TO POTCHEFSTROOM, THEN TURN LEFT INTO A PRIVATE ROAD, DROP OFF AND PICK UP, TURN LEFT INTO BURNSKLOOF DRIVE, DROP OFF NEXT TO TOTAL GARAGE, PROCEED AND TURN LEFT INTO WATERKLOOF STREET, PROCEED PASS FOURWAY STOP, TURN RIGHT INTO BLOMSKLOOF DRIVE, PROCEED AND DROP OFF AND PICK UP AT SPAR, PROCEED AND TURN RIGHT INTO DE VILLIERSKLOOF STREET, DROP OFF, PROCEED AND TURN LEFT INTO DROP OFF, TURN BACK AT PINE STREET AND RETURN ALONG PROTEA AVENUE, TURN LEFT INTO GLENHARVIE ROAD, PROCEED PASS KLOOF MINE MAIN OFFICES, PROCEED AND TURN LEFT NEXT TO THE KLOOF OLD POST OFFICES, PROCEED AND TURN RIGHT INTO THE MINE MAIN GATE, PROCEED INTO THE MINE TAXI RANK, DROP OFF AND LOAD.RETURN THE SAME ROUTE
- 7.1.1.2 WESTONARIA MAIN TAXI RANK (EDWARD STREET) (Origin), COOKE 3 MINE TAXI RANK (Destination) -GPWRDMGWTS0527(1001GU1001HB10050405)FROM WESTONARIA EDWARD STREET MAIN TAXI RANK, LOAD, TURN RIGHT FORBES STREET, PROCEED AND TURN LEFT INTO VAN REEBIEK STREET, TURN LEFT INTO NEPTUNUS STREET, TURN RIGHT INTO R28, TURN LEFT INTO N12, PROCEED PASS SIMUNYE EXT 4, TURN LEFT INTO COOK SECTION PRIVATE RD, PROCEED ACROSS RAILWAY LINE, PROCEED AND ENTER COOK 3 MINE TAXI RANK, DROP OFF AND LOAD. RETURN THE SAME ROUTE

- 7.1.1.2 WESTONARIA MAIN TAXI RANK (DAVIES STREET) (Origin), ELISBURG MINE TAXI RANK (Destination) -GPWRDMGWTS0509(1000VO1001GW00050402)FROM WESTONARIA DAVIES STREET RANK, LOAD, PROCEED INTO PRESIDENT STREET, PROCEED INTO VAN RIEBEECK STREET, PROCEED INTO NEPTUNUS STREET, THEN TURN RIGHT INTO R28, PROCEED PASS FOUR WAY STOP, DROP OFF AND PICK UP ALONG R28, PROCEED INTO R28 ROAD LEADING TO VEREENIGING, THEN TURN RIGHT INTO A PRIVATE ROAD PASSING HILLSHAVEN, DROP OFF AND PICK UP, THEN PROCEED INTO D1520 ROAD, TURN LEFT INTO A PRIVATE ROAD LEADING TO ELISBURG MINE TAXI RANK. DROP OFF AND LOAD AND RETURN THE SAME ROUTE.
- 7.1.1.2 WESTONARIA MAIN TAXI RANK (DAVIES STREET) (Origin), LENASIA & BARA STATION MAIN TAXI RANK (TRADE ROUTE MALL) (Destination) GPWRDMGWTS0522(1000VO1001H300050403)FROM WESTONARIA DAVIES STREET RANK, LOAD, PROCEED INTO PRESIDENT STREET, PROCEED INTO VAN RIEBEECK STREET, PROCEED INTO NEPUTUNUS STREET, TURN RIGHT INTO R28, THEN LEFT INTO N12, PROCEED TO ZUURBEKOM GARAGE, DROP OFF AND LOAD, PROCEED INTO R558, LEADING TO LENASIA, PROCEED OVER THE RAILWAY CROSSING, PROCEED TO TRADE ROUTE MALL MAIN RANK, DROP OFF BACK, RETURN BACK TO N12 LEADING TO JOHANNESBURG, THEN TURN LEFT INTO OLD POTCHEFSTROOM ROAD, PROCEED TO PROTEA GARDEN MALL, DROP OFF, PROCEED TO MOROKA POLICE STATION, DROP OFF ALONG THE ROAD, PROCEED TO PIMVILLE, DROP OFF ALONG THE ROAD , PROCEED TO BARAGWANATH TAXI RANK, DROP OFF AND LOAD. AND RETURN THE SAME ROUTE
- 7.1.1.2 WESTONARIA MAIN TAXI RANK (DAVIES STREET) (Origin), POORTJIE MAIN TAXI RANK (Destination) -GPWRDMGWTS0515(1000VO1001H000050400)FROM WESTONARIA DAVIES STREET RANK, LOAD, PROCEED INTO PRESIDENT STREET, PROCEED INTO NEPTUNUS STREET, THEN TURN RIGHT INTO R28, PROCEED PASS FOUR WAY STOP, ALONG R28 DROP OFF, PROCEED TO ENGEN GARAGE DROP OFF AND PICK UP, PROCEED TO JACHFONTEIN, DROP OFF AND PICK UP, PROCEED AND TURN LEFT INTO A ROAD LEADING TO POORTJIE MAIN RANK, DROP OFF AND LOAD AND RETURN THE SAME ROUTE
- 7.1.1.2 BEKKERSDAL MAIN TAXI RANK KHOMO-EA-HLABA (Origin), WESTERN AREAS MINE MAIN TAXI RANK (Destination) - GPWRDMGWTS0538(1000VO1001GV00050401)FROM BEKKERSDAL MAIN TAXI RANK, LOAD, TURN LEFT INTO KHOMO-EA-HLABA STREET, TURN LEFT INTO R28, PROCEED PAST SIMUNYE SETTLEMENT, TURN LEFT INTO N12, THEN TURN RIGHT INTO PRIVATE ROAD LEADING TO WESTERN AREAS MINE TAXI RANK, DROP OFF AND LOAD. AND RETURN THE SAME ROUTE
- 7.1.1.2 BEKKERSDAL MAIN TAXI RANK KHOMO-EA-HLABA (Origin), RANDFONTEIN STATION MAIN TAXI RANK (Destination) - GPWRDMGWTS0525(1000141001G110050398)FROM KHOMO-EA-HLABA STREET, LOAD, TURN RIGHT INTO R28 TO RANDFONTEIN, PROCEED TO PELZVALLEY ROAD, DROP OFF AND PICK UP ALONG THE ROAD, PROCEED TO SEGAETSHO ROAD, DROP OFF AND PICK UP, PROCEED TO NGQONYELA STREET, DROP OFF AND PICK UP, PROCEED TO FOUR WAY STOP, DROP OFF, PROCEED TO RANDFONTEIN MAIN REEF ROAD, TURN LEFT INTO TWEEDE STREET, AND TURN RIGHT INTO VILLAGE STREET, DROP OFF, PROCEED TO SUTHERLAND STREET, TURN LEFT AND ENTER RANDFONTEIN STATION MAIN TAXI RANK, DROP OFF AND LOAD AND RETURN SAME ROUTE.
- 7.1.1.2 WESTONARIA MAIN TAXI RANK (DAVIES STREET) (Origin), LEEUDOORN MINE TAXI RANK (Destination) -GPWRDMGWTS0512(1000VO1001GY00050399)FROM WESTONARIA DAVIES STREET MAIN RANK, LOAD, TURN LEFT INTO PRESIDENT STEIN STREET, PROCEED AND TURN RIGHT INTO VAN BIEBEEK STREET, TURN RIGHT INTO JAN BLIGNAUT ROAD, PROCEED AND JOIN N12 LEADING TO POTCEFSTROOM, THEN TURN LEFT INTO A PRIVATE ROAD, DROP OFF AND LOAD, PROCEED PASS GLENHARVIE, THEN TURN RIGHT INTO A PRIVATE ROAD LEADING TO LEEUDORN MINE TAXI RANK, DROP OFF AND LOAD AND RETURN THE SAME ROUTE
- 7.1.1.3 BEKKERSDAL MAIN TAXI RANK KHOMO-EA-HLABA (Origin), LEEUDOORN MINE TAXI RANK (Destination) -GPWRDMGWTS0511(1001H51001GY00051613)FROM BEKKERSDAL MAIN TAXI RANK, LOAD, TURN RIGHT INTO KHOMO-EA-HLABA STREET, PROCEED TO R28 ROAD, TURN LEFT INTO R28, THEN TURN RIGHT INTO N12, LEADING TO POTCHEFSTROOM, THEN TURN LEFT INTO A PRIVATE ROAD, DROP OFF AND LOAD, PROCEED PASS GLENHARVIE, THEN TURN RIGHT INTO A PRIVATE ROAD LEADING TO LEEUDORN MINE TAXI RANK DROP OFF AND LOAD AND RETURN THE SAME ROUTE.
- 7.1.1.3 WESTONARIA MAIN TAXI RANK (DAVIES STREET) (Origin), LIBANON MINE TAXI RANK (Destination) -GPWRDMGWTS0514(1000VO1001GZ00051614)FROM WESTONARIA DAVIES STREET TAXI RANK, LOAD, TURN LEFT INTO PRESIDENT STYN STREET, TURN RIGHT INTO BOTHA STREET WHICH JOINS BRIDGES STREET, THEN PROCEED STRAIGHT TO LIBANON MINE TAXI RANK. DROP OFF AND LOAD. AND RETURN THE SAME ROUTE

- 7.1.1.3 WESTONARIA MAIN TAXI RANK (DAVIES STREET) (Origin), VENTERSPOST AND TOWNSHIP PICK UP POINT NEXT TO POST OFFICE (Destination) - GPWRDMGWTS0520(1001GU1001H100050406)FROM WESTONARIA FORBES RANK, LOAD, TURN LEFT INTO FORBES STREET, THEN LEFT INTO CONDRINGTON STREET, THEN RIGHT OVER THE RAILWAY CROSSING, PROCEED AND TURN LEFT INTO VANDERBIJL STREET, PROCEED STRAIGHT TO VENTERPOST MINE, DROP OFF AND LOAD, THEN PROCEED TO VENTERPOST TOWNSHIP, DROP OFF AND LOAD. AND RETURN THE SAME ROUTE.
- 7.1.1.3 WESTONARIA MAIN TAXI RANK (DAVIES STREET) (Origin), RANDFONTEIN STATION MAIN TAXI RANK (Destination) - GPWRDMGWTS0526(1001GT1001G110050407)FROM FORBES STREET TAXI RANK, LOAD, PROCEED INTO FORBES STREET, PROCEED INTO BOTHA STREET, PROCEED UP TO EDWARDS STREET, TURN RIGHT INTO R28, PROCEED TO PEZVALLEY ROAD, DROP OFF, PROCEED TO SEGAETSHO ROAD DROP OFF, PROCEED TO NGQONYELA STREET, DROP OFF, PROCEED TO FOUR-WAY STOP, DROP OFF, PROCEED TO MAIN REEF ROAD IN RANDFONTEIN, TURN LEFT INTO TWEEDE STREET, TURN RIGHT INTO VILLAGE STREET, DROP OFF, PROCEED TO SUTHERLAND STREET, TURN LEFT INTO RANDFONTEIN STATION TAXI RANK, DROP OFF AND LOAD AND RETURN THE SAME ROUTE.

7.1.1.3 WESTONARIA MAIN TAXI RANK (DAVIES STREET) (Origin), CARLETONVILLE MAIN TAXI RANK (Destination) -GPWRDMGWTS0528(1000VO10000M10051617)FROM DAVIES STREET TAXI RANK, LOAD, PROCEED INTO ALLEN STREET, TURN RIGHT INTO BOTHA STREET, TURN LEFT INTO LIBANON GOLD MINE PRIVATE ROAD, THEN TURN RIGHT INTO N12 (JOHANNESBURG-POTCHEFSTROOM ROAD), THEN TURN RIGHT INTO R501, PROCEED PASS COROBRICK, DROP OFF, PROCEED TO EAST-DRIEFONTEIN ROAD, DROP OFF, PROCEED TO WEST-DRIEFONTEIN ROAD, DROP OFF, PROCEED TO FOUR WAY STOP, TURN INTO AGNEW STREET, PROCEED OVER RAILWAY LINE INTO AGATE STREET,PROCEED PASS ANNAN ROAD, THEN TURN INTO ONYX AVENUE, THEN TURN LEFT INTO CARLETONVILLE TAXI RANK, DROP OFF AND LOAD. AND BACK SAME ROUTE.

1) AOGPGP012148 2	6 2) SA MKHIZE 7412205614084	3) 9485 SIBANYONI STREET, KAGISO, WESTRA 1754 GREATER KRUGERSDORP TAXI ASSOCIATION	AND,
 4) not available 6) 	New OL	5) 1 x 15 (Seating) Gazette Number: GPGWR274(NEW APPLICAT (03 Apr 2017)	IONS)
		(03 Api 2017)	

- 7.1.) Proposed List of Routes
- 7.1.1.) Minibus taxi-type service
- 7.1.1.1. Kagiso Ext 12 Main Taxi Rank (Origin), Leratong Hospital Main Taxi Rank (Destination) -GPWRDMGKTA0418(1001FC1000CO00050130)FROM KAGISO EXT 12 MAIN TAXI RANK, LOAD, TURN RIGHT INTO GEBA STREET, PROCEED AND TURN RIGHT INTO MAIN REEF ROAD, PROCEED AND TURN LEFT INTO ADCOCK STREET, TURN LEFT INTO THE LERATONG HOSPITAL MAIN TAXI RANK, DROP OFF AND LOAD.RETURN BACK USING SAME ROUTE
- 7.1.1.2. Kagiso Ext 12 Main Taxi Rank (Origin), CHAMDOR PILLANS STREET DROP OFF AND PICK UP POINT (Destination) -GPWRDMGKTA0419(1001FC1001FE00050131)FROM KAGISO EXT 12 MAIN TAXI RANK, LOAD, TURN RIGHT INTO GEBA STREET, TURN LEFT INTO JACOB STREET, PROCEED AND TURN RIGHT INTO FRANSEN STREET, TURN LEFT INTO MCLEAN STREET AND TURN LEFT INTO PILLANS STREET, DROP OFF AND LOAD, PROCEED AND TURN LEFT INTO JACOB STREET, TURN RIGHT INTO GEBA AND PROCEED TO KAGISO EXT 12 MAIN TAXI RANK.
- 7.1.1.3. KAGISO EXT 12, 13, 14 MAIN TAXI RANK AT GEBA STREET (Origin), Monument Shopping Center Taxi Rank (Krugersdorp) (Destination) - GPWRDMGKTA0417(1001FF1000CW00050132)FROM KAGISO EXT 12, 13, 14 MAIN TAXI RANK AT GEBA STREET, LOAD, TURN RIGHT INTO GEBA STREET, TURN LEFT INTO JACOB STREET, AND TURN RIGHT FRASEN STREET, TURN RIGHT INTO MCLEAN, TURN LEFT INTO ADCOCK STREET, PROCEED PASS MAIN STREET, TURN RIGHT INTO BARRAT STREET, TURN LEFT INTO VOORTREKKER ROAD, PROCEED AND TURN RIGHT INTO MONUMENT SHOPPING COMPLEX MAIN TAXI RANK, DROP OFF AND LOAD, RETURN USING THE SAME ROUTE BACK TO KAGISO EXT 12, 13 AND 14 TAXI RANK AT GEBA STREET.
- 7.1.1.4. KAGISO EXT 6 TEMPORARY ALLOCATED TAXI RANK (BOMENO STREET) (Origin), LERATONG HOSPITAL MAIN TAXI RANK (Destination) - GPWRDMGKTA0421(1001FH1001FB00050133)FROM KAGISO EXT 6 TEMPORARY ALLOCATED TAXI RANK, LOAD, PROCEED INTO BOMENO STREET, TURN LEFT INTO UTHWANONG STREET, PROCEED AND TURN RIGHT INTO GEBA STREET, TURN LEFT INTO MAIN REEF ROAD, TURN LEFT INTO ADCOCK STREET, PROCEED AND TURN LEFT INTO LERATONG HOSPITAL MAIN TAXI RANK, DROP OFF AND LOAD.RETURN USING SAME ROUTE.
- 7.1.1.5. Kagiso Ext 12 Main Taxi Rank (Origin), LUIPAARDSVLEI STATION MAIN TAXI RANK (Destination) -

GPWRDMGKTA0416(1001FC1000CV00050134)FROM KAGISO EXT.12 MAIN TAXI RANK, LOAD, TURN RIGHT INTO GEBA STREET, PROCEED AND TURN LEFT INTO JACOB STREET, PROCEED AND TURN RIGHT INTO FRANSEN STREET, PROCEED AND TURN RIGHT INTO MACLEAN STREET, PROCEED AND TURN LEFT INTO ADCOCK STREET, PROCEED PASS MAIN REEF ROAD, TURN LEFT INTO BARRAT ROAD, TURN LEFT INTO THE LUIPAARDSVLEI STATION MAIN TAXI RANK, DROP OFF AND LOAD. RETURN USING THE SAME ROUTE BACK TO KAGISO MAIN TAXI RANK

- 7.1.1.6. Kagiso Main Taxi Rank (Kagiso) (Origin), Leratong Hospital Main Taxi Rank (Destination) -GPWRDMGKTA0423(1000CB1000CO00050135)FROM KAGISO MAIN TAXI RANK, LOAD, TURN LEFT INTO KAGISO AVENUE, PROCEED TO KAGISO MALL, DROP OFF, TURN LEFT INTO MAIN REEF AND TURN LEFT NTO ADCOCK STREET, PROCEED AND TURN LEFT INTO LERATONG HOSPITAL MAIN TAXI RANK, DROP OFF AND LOAD. RETURN USING SAME ROUTE.
- 7.1.1.7. KAGISO MAIN TAXI RANK (SONOP GARAGE) (Origin), Johannesburg Temporary allocated Taxi Rank (C/o Plein and King George Street) (Destination) - GPWRDMGKTA0404(1001F91001F710050136)FROM KAGISO MAIN TAXI RANK, LOAD, TURN RIGHT INTO KAGISO AVENUE, PROCEED AND JOIN TUDOR ROAD. TURN LEFT INTO STATION STREET AND TURN RIGHT INTO WINDSOR ROAD, PROCEED AND TURN LEFT INTO LUIPAARD STREET, TURN RIGHT INTO BARRAT ROAD, PROCEED INTO ONTDEKKERS ROAD, PROCEED INTO SMITH STREET, TURN RIGHT INTO KING GEORGE STREET, TURN RIGHT INTO NOORD STREET, DROP OFF AND LOAD.
- 7.1.1.8. Kagiso Main Taxi Rank (Kagiso) (Origin), Chamdor Industrial area (* Round route back to origin) (Destination) -GPWRDMGKTA0403(1000CB1001F600050137)FROM KAGISO MAIN TAXI RANK, LOAD, TURN RIGHT INTO KAGISO AVENUE, TURN RIGHT INTO JACOB STREET, PROCEED AND TURN LEFT INTO FRANSEN STREET, PROCEED AND TURN RIGHT INTO MACLEAN STREET, TURN RIGHT INTO ADCOCK STREET IN CHAMDOR, DROP OFF AND LOAD, TURN BACK AND RETURN BACK USING SAME ROUTE TO KAGISO MAIN TAXI RANK.
- 7.1.1.9. Leratong Hospital Main Taxi Rank (Origin), WITPOORTJIE SHOPPING CENTER MAIN TAXI RANK (Destination) -GPWRDMGKTA0420(1000CO1001FI00050138)FROM LERATONG HOSPITAL MAIN TAXI RANK, LOAD, TURN LEFT INTO ADCOCK STREET, TURN RIGHT INTO SHANNON STREET, TURN LEFT INTO BELL STREET, TURN RIGHT INTO DUBLIN STREET AND TURN RIGHT INTO OLIVER STREET, PROCEED UNTIL PICK N' PAY SHOPPING CENTRE, DROP OFF AND LOAD. RETURN BACK USING SAME ROUTE
- 7.1.1.1 Leratong Hospital Main Taxi Rank (Origin), CHAMDOR DROP OFF AND PICK UP POINT AT FRANSEN STREET (Destination) - GPWRDMGKTA0412(1000CO1001FD00050139)FROM LERATONG HOSPITAL MAIN TAXI RANK, LOAD, TURN LEFT INTO ADCOCK STREET, TURN LEFT INTO MCLEAN STREET, PROCEED AND TURN LEFT INTO FRANSEN STREET, TURN LEFT INTO JACOB STREET AND TURN RIGHT INTO ADCOCK AVENUE, PROCEED AND TURN RIGHT INTO LERATONG HOSPITAL MAIN TAXI RANK.DROP OFF AND PICK UP ALONG THE ROUTE
- 7.1.1.1 KAGISO MAIN TAXI RANK (SONOP GARAGE) (Origin), LERATONG HOSPITAL MAIN TAXI RANK (Destination) -GPWRDMGKTA0410(1001F91001FB00050140)FROM KAGISO SONOP MAIN TAXI RANK, LOAD, TURN RIGHT INTO SEBENZISA STREET, TURN LEFT INTO MOOROSI, TURN LEFT INTO THEMBA STREET, AND TURN LEFT INTO KAGISO AVENUE, AND TURN RIGHT INTO SEBENZISA STREET, AND TURN LEFT INTO GEBA STREET, AND TURN RIGHT INTO JACOB STREET, AND TURN RIGHT INTO ADCOCK STREET, AND ENTER THE LERATONG HOSPITAL MAIN TAXI RANK, DROP OFF AND LOAD AND RETURN USING SAME ROUTE.
- 7.1.1.1 KAGISO MAIN TAXI RANK (SONOP GARAGE) (Origin), PRETORIA STATION MAIN TAXI RANK (BOSMAN STREET) (Destination) - GPWRDMGKTA0407(1001F91001FJ10050141)FROM KAGISO SONOP MAIN TAXI RANK, LOAD, TURN RIGHT INTO KAGISO AVENUE, TURN LEFT INTO STATION ROAD, TURN LEFT INTO WINDSOR STREET, TURN RIGHT INTO PARDEKRAAL ROAD, TURN LEFT INTO LUIPAARD STREET, TURN RIGHT INTO MARKET, PROCEED INTO R28, PROCEED AND JOIN N14, PROCEED UNTIL YOU ENTER BEN SCHOEMAN ROAD, PROCEED AND ENTER PRETORIA AT C-MAXIMUM PRISON ON POTGIETER STREET, TURN RIGHT INTO JACOB MAREE STREET, PROCEED AND ENTER BOSMAN STREET MAIN TAXI RANK, DROP OFF AND LOAD,

ALTENATIVELY,

FROM POTGIETER STREET, TURN LEFT INTO PROES STREET, TURN LEFT INTO JERUSALEM STREET AND PROCEED TO MARABASTAD TAXI RANK, OFFLOAD ONLY AND RETURN BACK TO BOSMAN STATION MAIN TAXI RANK.RETURN BACK THE SAME ROUTE TO KAGISO SONOP MAIN TAXI RANK

7.1.1.1 KAGISO MAIN TAXI RANK (SONOP GARAGE) (Origin), KRUGERSDORP MAIN TAXI RANK (Pretoria Street) (Destination) - GPWRDMGKTA0409(1001F91000CD00050142)FROM KAGISO SONOP MAIN TAXI RANK, LOAD, TURN RIGHT INTO KAGISO AVENUE, PROCEED TO KAGISO 1, TURN RIGHT INTO DASTILE STREET, PROCEED AND TURN LEFT INTO AINSLIE AVENUE, PROCEED AND TURN LEFT INTO MACLEAN STREET, PROCEED AND TURN RIGHT INTO TUDOR ROAD, PROCEED AND TURN LEFT INTO STATION ROAD, PROCEED AND TURN LEFT INTO WINSOR ROAD, PROCEED AND TURN RIGHT INTO R28 PAARDEKRAAL ROAD, TURN LEFT INTO COMMISSIONER STREET, TURN RIGHT INTO FOUNTAIN STREET, PROCEED AND TURN RIGHT INTO PRETORIA STREET, PROCEED AND ENTER THE KRUGERSDORP PRETORIA STREET MAIN TAXI RANK, DROP OF AND LOAD.

ALTERNATIVE ROUTE:

FROM CNR SEBENZISA AND KAGISO DRIVE MINI RANK, TURN LEFT INTO SEBENZISA DRIVE, PROCEED AND PASS KAGISO AVENUE, PROCEED AND TURN LEFT INTO MOOROSI STREET, PROCEED AND TURN LEFT INTO THEMBA DRIVE, PROCEED AND TURN LEFT INTO KAGISO AVENUE, PROCEED AND TURN LEFT INTO OTLEGA DRIVE, PROCEED AND TURN RIGHT INTO K13, PROCEED INTO PAARDEKRAAL DRIVE R28, PROCEED AND TURN LEFT INTO LUIPAARD STREET, PROCEED AND TURN RIGHT INTO MARKET STREET, PROCEED AND TURN LEFT INTO COMMISSIONER STREET, PROCEED AND TURN RIGHT INTO FOUNTAIN STREET, PROCEED AND TURN RIGHT INTO PRETORIA STREET, PROCEED AND ENTER THE KRUGERSDORP PRETORIA STREET MAIN TAXI RANK.

RETURN USING SAME ROUTES

- 7.1.1.1 KAGISO MAIN TAXI RANK (SONOP GARAGE) (Origin), LUIPAARDSVLEI STATION MAIN TAXI RANK (Destination) -GPWRDMGKTA0408(1001F91000CV00050143)FROM KAGISO SONOP MAIN TAXI RANK, LOAD, TURN RIGHT INTO KAGISO AVENUE, PROCEED TO KAGISO 1, TURN RIGHT INTO DASTILE STREET, PROCEED AND TURN RIGHT INTO KAGISO AVENUE, PROCEED AND TURN LEFT INTO MACLEAN STREET, PROCEED AND TURN RIGHT INTO TUDOR ROAD, PROCEED AND TURN LEFT INTO STATION ROAD, PROCEED AND TURN RIGHT INTO WINSOR ROAD, PROCEED AND TURN LEFT MAIN REEF ROAD, PROCEED AND TURN RIGHT INTO BARRAT ROAD, PROCEED AND TURN RIGHT INTO THE LUIPAARDSVLEI STATION MAIN TAXI RANK, DROP OFF AND LOAD. RETURN THE SAME ROUTE DROP OFF AND PICK UP ALONG THE ROUTE.
- 7.1.1.1 KAGISO MAIN TAXI RANK (SONOP GARAGE) (Origin), Monument Shopping Center Taxi Rank (Krugersdorp) (Destination) - GPWRDMGKTA0405(1001F91000CW00050144)FROM KAGISO SONOP MAIN TAXI RANK, LOAD, TURN RIGHT INTO KAGISO AVENUE, PROCEED TO KAGISO 1, TURN RIGHT INTO DASTILE STREET, PROCEED AND TURN LEFT INTO AINSLIE AVE, PROCEED AND TURN LEFT INTO MACLEAN STREET, PROCEED AND TURN RIGHT INTO TUDOR ROAD, PROCEED AND TURN LEFT INTO STATION ROAD, PROCEED AND TURN RIGHT INTO WINSOR ROAD, PROCEED AND TURN LEFT MAIN REEF ROAD, PROCEED AND TURN RIGHT INTO BARRAT ROAD, TURN LEFT RESNICK STREET, PROCEED AND TURN LEFT INTO VOORTREKKER ROAD, PROCEED AND TURN RIGHT INTO ATHOS CENTER TEMPORARY ALLOCATED TAXI RANK DROP OFF AND LOAD AND RETURN BACK USING SAME ROUTE.
- 7.1.1.1 KAGISO MAIN TAXI RANK (SONOP GARAGE) (Origin), Westgate Main Taxi Rank (Roodepoort) (Destination) -GPWRDMGKTA0406(1001F91001F810050145)FROM KAGISO SONOP MAIN TAXI RANK, LOAD, TURN RIGHT INTO KAGISO AVENUE, PROCEED INTO TUDOR ROAD, PROCEED AND TURN LEFT INTO STATION STREET, TURN LEFT INTO WINDSOR ROAD, AND TURN LEFT INTO LUIPAARD ROAD, PROCEED AND TURN RIGHT INTO BARRAT ROAD, TURN RIGHT INTO ONTDEKKERS ROAD, PROCEED AND TURN RIGHT INTO BOONEY-DOONE STREET, TURN RIGHT INTO WEST GATE SHOPPING CENTRE MAIN TAXI RANK. DROP OFF AND LOAD.RETURN BACK USING SAME ROUTE DROP OFF AND LOAD AT WILRO GATE AND PRINCESS CROSSING ON FORWARD AND RETURN TRIPS.
- 7.1.1.1 KAGISO MAIN TAXI RANK (SONOP GARAGE) (Origin), Kagiso Ext 12 Main Taxi Rank (Destination) -GPWRDMGKTA0411(1001F91001FC00050146)FROM KAGISO SONOP MAIN RANK, LOAD TURN RIGHT INTO SEBENZISA STREET, TURN RIGHT TO GEBA STREET, PROCEED PASS MAIN REEF ROAD UNTIL KAGISO EXT 12 MAIN TAXI RANK, DROP OFF AND PICK UP, TURN LEFT INTO SANPIPER STREET, PROCEED TO SWANNEVILLE AND DROP OFF ALONG THE ROUTE. RETURN TO KAGISO SONOP ON THE SAME ROUTE
- 7.1.1.1 Kagiso Main Taxi Rank (Kagiso) (Origin), Witpoortjie Shopping Center Temporary allocated Taxi Rank (Destination) -GPWRDMGKTA0402(1000CB1001F500050147)FROM KAGISO MAIN TAXI RANK, LOAD, TURN RIGHT INTO SEBENZISA DRIVE, TURN LEFT INTO GEBA STREET, TURN RIGHT INTO ADCOCK STREET, TURN RIGHT INTO SHANON STREET, TURN LEFT INTO BELL STREET, PROCEED AND TURN RIGHT INTO DUBLIN STREET, PROCEED AND TURN RIGHT INTO OLIVER STREET, TURN RIGHT INTO WITPOORTJIE SHOPPING CENTER TEMPORARY ALLOCATED TAXI RANK. DROP OFF AND LOAD AND RETURN BACK USING SAME ROUTE.
- 7.1.1.1 Kagiso Main Taxi Rank (Kagiso) (Origin), Vlakfontein Temporary Allocated Taxi Rank (Destination) -GPWRDMGKTA0401(1000CB1001F310050148)FROM KAGISO MAIN TAXI RANK, LOAD, TURN RIGHT INTO SEBENZISA DRIVE, TURN LEFT INTO GEBA STREET, PROCEED AND TURN RIGHT INTO JACOB STREET, TURN RIGHT INTO ADCOCK STREET, PROCEED INTO IMPALA ROAD, PROCEED TO VLAKFONTEIN TEMPORARY ALLOCATED TAXI RANK, DROP OFF AND LOAD AND RETURN USING SAME ROUTE
- 7.1.1.2 KAGISO EXT 8 TEMPORARY ALLOCATED TAXI RANK (OTLEGA STREET) (Origin), Leratong Hospital Main Taxi Rank (Destination) - GPWRDMGKTA0422(1001FG1000CO00050149)FROM KAGISO EXT 8 TEMPORARY ALLOCATED TAXI RANK, LOAD, PROCEED INTO OTLEGA STREET, TURN LEFT INTO GEBA STREET, TURN RIGHT INTO JACOB STREET, TURN RIGHT INTO ADCOCK STREET, TURN RIGHT INTO LERATONG HOSPITAL MAIN TAXI RANK, DROP OFF AND LOAD.RETURN USING THE SAME ROUTE

- 1) AOGPGP0121491 2) SP MOKGOLA 5707055623081
- 0
- 4) not available New OL
- 6)

3) 3809 EXT 2, RIETVALLEI, KRUGERSDORP, 1753 KAGISO JHB BARA TRANSPORT SERVICES

5) 1 x 15 (Seating)

Gazette Number: GPGWR274(NEW APPLICATIONS) (03 Apr 2017)

- 7.1.) Proposed List of Routes
- 7.1.1.) Minibus taxi-type service
- 7.1.1.1. LERATONG HOSPITAL MAIN TAXI RANK (Origin), JOHANNESBURG PARK CITY MAIN TAXI RANK (Destination) -GPWRDMKJBTS0601(1001H91001KS10053947)DEPART FROM LERATONG HOSPITAL MAIN TAXI RANK, TURN RIGHT INTO ADCOCK STREET, PROCEED TO THE INTERCECTION AND TURN LEFT INTO MAIN REEF ROAD, PROCEED PASS ROODEPOORT, PASS ROBERTSVILLE, PASS STORMHILL, PASS HIGH GATE SHOPPING CENTER, PROCEED WITH R41 PASS CRISIS, PAS FORDSBURG, PROCEDD PASS JHB CENTRAL POLICE STATION INTO MARKET STREET, TURN LEFT INTO SOUR STREET, PROCEED AND TURN RIGHT INTO BREE STREE, PROCEED AND TURN LEFT INTO RISSIK STREET, TURN RIGHT INTO DE VILLIERS STREET, TURN LEFT INTO WANDERES STREET, PROCEED INTO JHB PARK CITY MAIN TAXI RANK.

RETURN TRIP: TURN RIGHT INTO WONDERES STREET, TURN RIGHT INTO DE VILLIERS, TURN RIGHT INTO RISSKIK, PROCEED AND TURN LEFT INTO WOLMARANS STREET, PROCEED AND TURN RIGHT INTO MI SOUTH, TURN RIGHT INTO M2 WEST ROODEPORT, PROCEED INTO MAIN REEF ROAD AND TURN RIGHT INTO ADCOCK STREET AND TURN LEFT INTO LERATONG HOSPITAL MAIN TAXI RANK DURING THE TRIPS, BOTH TO AND FROM THERE ARE DROP OFFS AND LOADS.

7.1.1.2. KRUGERSDORP STATION MAIN TAXI RANK (Origin), JOHANNESBURG PARK CENTRAL TAXI RANK/JACK MINCER (Destination) - GPWRDMKJBTS0602(1000CE1001KS10053948)DEPART FROM KRUGERSDORP STATION MAIN TAXI RANK,TURN RIGHT INTO MARKET STREET, PROCEED AND TURN RIGHT INTO LUIPARD STREET, PROCEED INTO MAIN ROAD, PROCEED AND PASS LUIPARDSVLEI STATION, PROCEED AND TURN RIGHT INTO ONDERKKERS ROAD, PROCEED RIGHT UP TO BRAAMFONTEIN, PROCEED INTO SMITH STREET, TURN RIGHT INTO HARRISON, TURN LEFT INTO DEVILLIERS, TURN LEFT INTO WONDERES AND LEFT INTO JHB PARK CITY MAIN TAXI RANK. BACK THE SAME ROUTE

DURING THE TRIPS, BOTH TO AND FROM THERE ARE DROP OFFS AND PICK-UPS, UP-TO AND AFTER HENDRIEK POTGIETER.

7.1.1.3. SWANNEVILLE (LUSAKA) EXT 2&3 MAIN TAXI RANK (Origin), JOHANNESBURG PARK CITY MAIN TAXI RANK (Destination) - GPWRDMKJBTS0603(1001HF1001KS10053949)DEPART FROM SWANNEVILLE (LUSAKA) EXT 2 AND 3, TURN RIGHT INTO THIRD AVENUE, PROCEED AND TURN LEFT INTO FIRST AVENUE, PROCEED AND TURN RIGHT INTO MAIN REEF ROAD RIGHT THROUGH TO JHB, PROCEED INTO MARKET STREET AND TURN LEFT INTO SOUR STREET, TURN RIGHT INTO BREE STREET AND TURN LEFT INTO RISSIK AND LEFT INTO WANDERES, TURN LEFT INTO THE PARK CITY MAIN TAXI RANK

RETURN TRIP :

FROM JHB PARK CITY MAIN TAXI RANK, TURN RIGHT INTO WANDERERS STREET, TURN RIGHT INTO DE VILIERS, TURN RIGHT INTO RISSIK STREET, PROCEED AND TURN LEFT INTO WOLMARANS STREET, PROCEED AND TURN RIGHT INTO M1 SOUTH, PROCEED AND TURN RIGHT INTO M2 WEST, PROCEED AND TURN LEFT INTO MAIN REEF ROAD STRAIGHT RIGHT THROUGH UNTILL YOU TURN LEFT INTO FIRST AVENUE, TURN RIGHT INTO THIRD AVENUE, TURN LEFT INTO THE SWANNEVILLE (LUSAKA) MAIN TAXI RANK EXT 2 AND 3

DURING THE TRIPS, BOTH TO AND FROM THERE ARE DROP OFFS AND PICK-UPS, UP-TO AND AFTER HIGH GATE SHOPPNG CENTER.

7.1.1.4. SWANEVILLE (LUSAKA) TEMPORARY ALLOCATED TAXI RANK AT THE BEGINNING OF SAN PIPER STREET (Origin), JOHANNESBURG PARK CITY MAIN TAXI RANK (Destination) -GPWRDMKJBTS0604(1001HF1001KS10053950)DEPART FROM SWANEVILLE(LUSAKA) TEMPORARY ALLOCATED TAXI RANK AT THE BEGINNING OF SAN PIPER STREET,PROCEED AND TURN RIGHT INTO GEBA STREET, PROCEED AND TURN RIGHT INTO MAIN REEF ROAD RIGHT THROUGH TO JHB, PROCEED INTO MARKET STREET AND TURN LEFT INTO SAUER STREET, TURN RIGHT INTO BREE STREET AND TURN LEFT INTO RISSIK, TURN RIGHT INTO DE VILLIERS AND LEFT INTO WANDERES, TURN LEFT INTO THE PARK CITY MAIN TAXI RANK

RETURN TRIP : FROM JHB PARK CITY MAIN TAXI RANK, TURN RIGHT INTO WANDERERS STREET, TURN RIGHT INTO DE VILIERS, TURN RIGHT INTO RISSIK STREET, PROCEED AND TURN LEFT INTO WOLMARANS STREET, PROCEED AND TURN RIGHT INTO M1 SOUTH, PROCEED AND TURN RIGHT INTO M2 WEST, PROCEED AND TURN LEFT INTO MAIN REEF ROAD STRAIGHT RIGHT THROUGH UNTILL YOU TURN LEFT INTO GEBA STREET, TURN LEFT INTO SAN PIPER STREET,PROCEED TO SWANEVILLE (LUSAKA) TEMPORARY ALLOCATED TAXI RANK AT THE BEGINNING OF SAN PIPER STREET.

DURING THE TRIPS, BOTH TO AND FROM THERE ARE DROP OFFS AND PICK-UPS, UP-TO HIGHGATE AND AFTER HIGHGATE ON RETURN TRIPS.

7.1.1.5. LERATONG HOSPITAL MAIN TAXI RANK (Origin), BARAGWANATH MAIN TAXI RANK (JOHANNESBURG) (Destination) - GPWRDMKJBTS0605(1001FB1001GE10053951)DEPART FROM LERATONG HOSPITAL MAIN TAXI RANK, TURN RIGHT INTO ADCOCK ROAD, PROCEED INTO IMPALA ROAD RIGHT THROUGH UP TO PROTEA GLEN, TURN LEFT BOULEVARD ROAD, PROCEED TO MDLALOSE ROAD, TURN RIGHT INTO NDABA STREET, TURN LEFT INTO M68, PROCEED RIGHT THROUGH UP TO BARAGWANATH HOSPTAL MAIN TAXI RANK. RETURN USING SAME ROUTE DURING THE TRIPS TO BARAGWANATH HOSPITAL MAIN TAXI RANK THERE IS ONLY OFFLOADING AND PICK-UPS ON RETURN TRIPS ONLY.

7.1.1.6. SWANEVILLE (LUSAKA) TEMPORARY ALLOCATED TAXI RANK AT THE BEGINNING OF SAN PIPER STREET (Origin), BARAGWANATH MAIN TAXI RANK (JOHANNESBURG) (Destination) -GPWRDMKJBTS0606(1001HF1001GE10053952)DEPART FROM SWANNEVILLE (LUSAKA) TEMPORARY ALLOCATED TAXI RANK AT THE BEGINNING OF SAN PIPER STREET, PROCEED AND TURN RIGHT INTO MAIN REEF ROAD, PRCEED AND TURN LEFT INTO IMPALA ROAD RIGHT THROUGH UP TO PROTEA GLEN, TURN LEFT INTO BOULEVARD ROAD, PROCEED TO MDLALOSE ROAD, TURN RIGHT INTO INDABA DRIVE, TURN LEFT INTO M68, PROCEED RIGHT THROUGH UP TO BARAGWANATH HOSPTAL MAIN TAXI RANK. RETURN USING SAME ROUTE DURING THE TRIPS TO BARAGWANATH HOSPITAL MAIN TAXI RANK THERE IS ONLY OFFLOADING AND PICK-UPS ON RETURN TRIPS ONLY.

7.1.1.7. LERATONG HOSPITAL MAIN TAXI RANK (Origin), LENASIA STATION MAIN TAXI RANK (Destination) -GPWRDMKJBTS0607(1001FB1001HJ10053953)DEPART FROM LERATONG MAIN TAXI RANK, TURN RIGHT INTO ADCOCK ROAD, ENTER INTO IMPALA ROAD,PROCEED INTO R558, PASS GREEN VILLAGE AND PROTEA GLEN T-JUCTION, TURN LEFT INTO R559, CROSS POTCH ROAD. TURN LEFT INTO R558 TO LENZ/SYFERFONTEIN. PROCEED ON R558 LENS ROAD, CROSS OVER RAIL LINE AND TURN RIGHT INTO LENASIA DRIVE - INTO THE LENASIA STATION MAIN RANK ON THE LEFT. VARIOUS PICK-UPS AND DROP-OFFS ALONG THE ROAD TO AND FROM

7.1.1.8. SWANEVILLE (LUSAKA) TEMPORARY ALLOCATED TAXI RANK AT THE BEGINNING OF SAN PIPER STREET (Origin), RANDFONTEIN MAIN TAXI RANK (Destination) - GPWRDMKJBTS0608(1001HF1001G510053954)FROM SWANEVILLE MAIN TAXI RANK ROAD PASS EXT 12, ENTER GEBA STREET INTO KAGISO AVENUE, TURN LEFT INTO MAIN REEF ROAD, R41, PROCEED AND TURN RIGHT INTO M13, ALTERNATIVELY STRAIGHT THROUGHT R41 UNTIL YOU ENTER OLD MAIN REEF ROAD, ENTER AZAADVILLE, TURN LEFT INTO TAJ MAHAL, TURN RIGHT INTO AZAADVILE AVE, TURN RIGHT INTO OLD MAIN REEF ROAD, PASS PONGWENI, TURN LEFT INTO MAIN REEF R28, TURN INTO CEMETRY RD, LEFT INTO RAILWAY STREET, TURN RIGHT INTO SUTHERLAND, TURN RIGHT INTO THE STATION MAIN TAXI RANK. RETURN BACK THE SAME ROUTE.

DROP OFF IN AZAADVILLE ON FORWARD TRIP AND PICK UP ON RETURN TRIP.

7.1.1.9. SWANNEVILLE (LUSAKA) EXT 2&3 MAIN TAXI RANK (Origin), RANDFONTEIN STATION MAIN TAXI RANK (Destination) - GPWRDMKJBTS0609(1001HF1001G110053955)FORM SWANNEVILLE (LUSAKA) EXT2 & 3 MAIN TAXI RANK, TURN RIGHT INTO THIRD AVE, TURN LEFT INTO FIRST AVE, TURN LEFT INTO MAIN FEEF RD R41, PROCEED AND TURN LEFT INTO MALGHUM RD, PASS RANDFONTEIN POLICE STATION INTO SUTHERLAND AVE, TURN RIGHT INTO STATION RD INTO MAIN RANK

RETURN ROUTE: FROM THE STATION MAIN RANK TURN LEFT INTPO STATION MAIN RD, ENTER RAILWAY STREET, TURN RIGHT INTO 9TH STREET TURN LEFT INTO MAIN REEF RD R28, TURN RIGHT INTO MAIN REEF RD R41, TURN RIGHT INTO FIRST AVE, TURN RIGHT INTO THIRD AVE AND ENTER THE MAIN RANK

FROM MALGHUM RD DROP OFF ONLY ALONG THE RD ON THE FOWARD TRI, BACK TRIPS PICK-UPS ONLY AS FROM R41

7.1.1.1 SWANNEVILLE (LUSAKA) EXT 2&3 MAIN TAXI RANK (Origin), KRUGERSDORP PRETORIA STREET MAIN TAXI RANK (Destination) - GPWRDMKJBTS0610(1001HF1001GA00053956)FROM SWANNEVILLE (LUSAKA) MAIN TAXI RANK EXT 2 & 3, TURN RIGHT INTO FIRST AVENUE, PROCEED TO THE T-JUNCTION AND TURN RIGHT INTO

R41, TURN LEFT INTO M13, PROCEED TO R28 AND TURN LEFT, TURN RIGHT INTO MONUMENT STREET, TURN RIGHT INTO KRUGER STREET, TURN LEFT INTO COMMISSIONER STREET, TURN RIGHT INTO FOUNTAIN STREET AND ENTER THE KRUGERSDORP PRETORIA STREET MAIN TAXI RANK.

RETURN TRIP

FROM KRUGERSDORP PRETORIA STREET MAIN TAXI RANK, TURN LEFT INTO PRETOIA STREET, TURN RIGHT INTO PARDEKRAAL AVENUE, PROCEED TO M13, TURN RIGHT INTO MAIN REEF RD R41, TURN LEFT INTO FIRST AVE, TURN RIGHT INTO THIRD AVE LEADING TO THE SWANNEVILLE (LUSAKA) MAIN TAXI RANK EXT 2 AND 3

FORWAD PICK UP ALONG THE ROUTE TO KRUGERSDORP, ON RETURN TRIP START PICK UP FROM M13.

7.1.1.1 SWANEVILLE (LUSAKA) TEMPORARY ALLOCATED TAXI RANK AT THE BEGINNING OF SAN PIPER STREET (Origin), LERATONG HOSPITAL MAIN TAXI RANK (Destination) -GPWRDMKJBTS0611(1001HF1001FB00053957)FROM SWANEVILLE (LUSAKA) TEMPORARY ALLOCATED TAXI RANKB AT THE BEGINNING OF SAN PIPER STREET, ENTER SAN PIPER, PASS EXT 12, TURN RIGHT GEBA STREET, TURN RIGHT INTO MAIN REEF RD R41, TURN LEFT INTO ADCOCK, TURN LEFT INTO THE LERATONG HOSPITAL MAIN TAXI RANK

FROM, TURN RIGHT INTO ADCOCK, TURN RIGHT INTO MAIN REEF RD R41, TURN LEFT INTO GEBA TREET, TURN LEFT INTO SAN PIPER AND ENTER THE SWANNEVILLVE (LUSAKA) TEMPORARY ALLOCATED MAIN TAXI RANK AT THE BEGINING LEFT ONTO SWANEVILLE ROAD VIA EXTENSION 12, TURN RIGHT INTO MAIN REEF ROAD R41, TURN LEFT INTO IMPALA ROAD RANK ON THE LEFT SIDE SAME IN RETURN.

PICK UP ON FORWARD TRIP AND RETURN TRIP ALONG THE ROUTE

 7.1.1.1 SWANNEVILLE (LUSAKA) EXT 2&3 MAIN TAXI RANK (Origin), LERATONG HOSPITAL MAIN TAXI RANK (Destination)
 - GPWRDMKJBTS0612(1001HF1001FB00053958)FROM SWANNEVILLE (LUSAKA) MAIN TAXI RANK EXT 2 & 3 , TURN RIGHT INTO 3RD, TURN LEFT INTO 1ST AVE, TURN RIGHT INTO R41 MAIN REEF RD, PASS EXT12, PROCEED TO LERATONG HOSPITAL, TURN LEFT INTO ADCOCK, TURN LEFT INTO LERATONG HOSPITAL MAIN TAXI RANK

RETURN ROUTE,

FROM THE LERATON HOSPITAL MAIN TAXI RANK, TURN RIGHT INTO ADCOCK, TURN RIGHT INTO MAIN REEF R41, PROCEED ALONG R41, TURN LEFT INTO 1ST, TURN RIGHT INTO 3RD AVE AND ENTER ENTER SWANNEVILLE (LUSAKA) MAIN TAXI RANK EXT 2 & 3

FORWARD AND RETURN TRIPS DROP OFFS AND PICK UPS ALONG THE ROUTE

7.1.1.1 SWANEVILLE (LUSAKA) TEMPORARY ALLOCATED TAXI RANK AT THE BEGINNING OF SAN PIPER STREET (Origin), ROODEPOORT AT LAPIES TEMPORARY TAXI RANK IN VAN WYK STREET (Destination) -GPWRDMKJBTS0613(1001HF1001HI10053959)FROM SWANNEVILLE TEMPORARY ALLOCATED TAXI RANK AT THE BEGINNING OF SAN PIPER STREET, PROCEED AND TURN RIGHT INTO GEBA STREET, PASS EXT 12 TURN RIGHT INTO MAIN REEF RD R41, PASS WITPOORTJIE INTO ROODEPOORT, TURN LEFT INTO DURBAN DEEP CROSSING INTO GUSTAV RD, TURN LEFT INTO GOUD, JOIN HADEL STREET, TURN RIGHT INTO PRESIDENT SQUARE STREET, JOIN VAN WYK, ENTER TEMPORARY RANK AT CONER VAN WYK AND GOVERNMENT STREETS,

RETURN,

FROM ROODEPOORT AT LAPIES TEMPORARY TAXI RAXI RANK IN VAN WYK STREET TURN RIGHT INTO GOV STREET, TURN RIGHT INTO MARE STREET, TURN LEFT INTO GUSTAV, TURN RIGHT INTO MAIN REEF RD R41, PROCEED ALONG R41, TURN LEFT INTO GEBA STREET, TURN LEFT INTO SAN PIPER AND ENTER SWANNEVILLE TEMPORARY ALLOCATED TAXI RANK AT THE BEGINNING OF SAN PIPER STREET

PICK UPS AND DROP OFFS ON BOTH FORWARD AND RETURN TRIPS ALONG THE ROUTE

7.1.1.1 SWANNEVILLE (LUSAKA) EXT 2&3 MAIN TAXI RANK (Origin), KRUGERSDORP (PRETORIUS STREET) TAXI RANK (Destination) - GPWRDMKJBTS0614(1001HF1000CE00053960)FROM RIETVLEI EXT 1 VIA EXT 2 & 3, TURN RIGHT INTO MAIN REEF ROAD, LEFT INTO K13 TO KRUGERSDORP, PRETORIUS STREET TAXI RANK. SAME IN RETURN

CANCELLED REFER TO ROUTE WRDM0152

7.1.1.1 TSEPISONG LOCATION EXT 1 MAIN TAXI RANK (Origin), BARAGWANATH MAIN TAXI RANK (JOHANNESBURG)

(Destination) - GPWRDMKJBTS0615(1001HI1001GE00053962)FROM TSEPISONG LOCATION EXT 1 MAIN TAXI RANK, PROCEED TO EXT 2 MAIN RANK PICK UP POINT, PROCEED INTO IMPALA ROAD RIGHT THROUGH UP TO PROTEA GLEN, TURN LEFT INTO BOULEVARD ROAD, PROCEED TO MDLALOSE ROAD, TURN RIGHT INTO NDABA STREET, TURN LEFT INTO M68, PROCEED RIGHT THROUGH UP TO BARAGWANATH HOSPITAL MAIN TAXI RANK. RETURN USING SAME ROUTE

DURING THE TRIPS TO BARAGWANATH HOSPITAL MAIN TAXI RANK THERE IS ONLY OFFLOADING AND PICK-UPS ON RETURN TRIPS ONLY.

7.1.1.1 TSEPISONG LOCATION EXT 1 MAIN TAXI RANK (Origin), JOHANNESBURG (FRAZER STREET) TEMPORARY ALLOCATED STREET (Destination) - GPWRDMKJBTS0616(1001HI1001RY00053963)FROM TSIPISONG LOCATION EXT 1 MAIN TAXI RANK, PROCEED TO EXT 2 MAIN RANK PICK UP POINT, PROCEED AND TURN LEFT INTO TO IMPALA RD, TURN RIGHT INTO MAIN REEF RD, PROCEED PASS ROODEPOORT, PASS ROBERTSVILLE, PASS STORMHILL, PASS HIGH GATE SHOPPING CENTER, PROCEED WITH R41 PASS CRISIS, PAS FORDSBURG, PROCEDD PASS JHB CENTRAL POLICE STATION INTO MARKET STREET, TURN LEFT INTO SOUR STREET, PROCEED AND TURN RIGHT INTO BREE STREET, TURN RIGHT INTO FRAZER STREET, ENTER TEMPORARY ALLOCATED TAXI RANK.

RETURN TRIP, TURN RIGHT INTO JEPPE, TURN RIGHT INTO SAUER STREET, STRAIGHT ALONG QUEEN ELIZABERTH BRIDGE, PROCEED AND TURN LEFT INTO WOLMARANS STREET, PROCEED AND TURN RIGHT INTO MI SOUTH, TURN RIGHT INTO M2 WEST ROODEPORT, PROCEED INTO MAIN REEF ROAD. TURN LEFT INTO IMPALA AND RIGHT INTO TSEPISONG LOCATION EXT 2 PICK UP POINT AND PROCEED TO EXT 1 MAIN TAXI RANK.

ON BACKWARD TRIP PICK UP FROM HIGHGATE, FORWARD TRIP ONLY OFFLOAD FROM HIGHGATE TO JHB

7.1.1.1 TSEPISONG LOCATION EXT 1 MAIN TAXI RANK (Origin), LENASIA MAIN TAXI RANK (Destination) -GPWRDMKJBTS0617(1001HI1001HJ00053964)FROM TSEPISONG LOCATION EXT 1 MAIN TAXI RANK, PROCEED TO EXT 2 MAIN RANK PICK UP POINT, ENTER INTO IMPALA ROAD,PROCEED INTO R558, PASS GREEN VILLAGE AND PROTEA GLEN T-JUCTION, TURN LEFT INTO R559, CROSS POTCH ROAD. TURN LEFT INTO R558 TO LENZ/SYFERFONTEIN. PROCEED ON R558 LENS ROAD, CROSS OVER RAIL LINE AND TURN RIGHT INTO LENASIA DRIVE - INTO THE LENASIA STATION MAIN RANK ON THE LEFT. RETURN BACK THE SAME ROUTE

VARIOUS PICK-UPS AND DROP-OFFS ALONG THE ROAD TO AND FROM

1) AOGPGP012149 1	1 2) SP MOKGOLA 5707055623081	 3809 EXT 2, RIETVALLEI, KRUGERSDORP, 1753 KAGISO JHB BARA TRANSPORT SERVICES 	
4) not available	New OL	5) 1 x 15 (Seating)	
6)		Gazette Number: GPGWR274(NEW APPLICATIONS) (03 Apr 2017)	

7.1.) Proposed List of Routes

7.1.1.) Minibus taxi-type service

7.1.1.1. TSEPISONG LOCATION EXT 1 MAIN TAXI RANK (Origin), JOHANNESBURG (FRAZER STREET) TEMPORARY ALLOCATED STREET (Destination) - GPWRDMKJBTS0616(1001HI1001RY00053963)FROM TSIPISONG LOCATION EXT 1 MAIN TAXI RANK, PROCEED TO EXT 2 MAIN RANK PICK UP POINT, PROCEED AND TURN LEFT INTO TO IMPALA RD, TURN RIGHT INTO MAIN REEF RD, PROCEED PASS ROODEPOORT, PASS ROBERTSVILLE, PASS STORMHILL, PASS HIGH GATE SHOPPING CENTER, PROCEED WITH R41 PASS CRISIS, PAS FORDSBURG, PROCEDD PASS JHB CENTRAL POLICE STATION INTO MARKET STREET, TURN LEFT INTO SOUR STREET, PROCEED AND TURN RIGHT INTO BREE STREET, TURN RIGHT INTO FRAZER STREET, ENTER TEMPORARY ALLOCATED TAXI RANK.

RETURN TRIP, TURN RIGHT INTO JEPPE, TURN RIGHT INTO SAUER STREET, STRAIGHT ALONG QUEEN ELIZABERTH BRIDGE, PROCEED AND TURN LEFT INTO WOLMARANS STREET, PROCEED AND TURN RIGHT INTO MI SOUTH, TURN RIGHT INTO M2 WEST ROODEPORT, PROCEED INTO MAIN REEF ROAD. TURN LEFT INTO IMPALA AND RIGHT INTO TSEPISONG LOCATION EXT 2 PICK UP POINT AND PROCEED TO EXT 1 MAIN TAXI RANK.

ON BACKWARD TRIP PICK UP FROM HIGHGATE, FORWARD TRIP ONLY OFFLOAD FROM HIGHGATE TO JHB

7.1.1.2. TSEPISONG LOCATION EXT 1 MAIN TAXI RANK (Origin), LENASIA MAIN TAXI RANK (Destination) -GPWRDMKJBTS0617(1001HI1001HJ00053964)FROM TSEPISONG LOCATION EXT 1 MAIN TAXI RANK, PROCEED

TO EXT 2 MAIN RANK PICK UP POINT, ENTER INTO IMPALA ROAD, PROCEED INTO R558, PASS GREEN VILLAGE AND PROTEA GLEN T-JUCTION, TURN LEFT INTO R559, CROSS POTCH ROAD. TURN LEFT INTO R558 TO LENZ/SYFERFONTEIN. PROCEED ON R558 LENS ROAD, CROSS OVER RAIL LINE AND TURN RIGHT INTO LENASIA DRIVE - INTO THE LENASIA STATION MAIN RANK ON THE LEFT. RETURN BACK THE SAME ROUTE

VARIOUS PICK-UPS AND DROP-OFFS ALONG THE ROAD TO AND FROM

7.1.1.3. SWANNEVILLE (LUSAKA) EXT 2&3 MAIN TAXI RANK (Origin), KRUGERSDORP (PRETORIUS STREET) TAXI RANK (Destination) - GPWRDMKJBTS0614(1001HF1000CE00053960)FROM RIETVLEI EXT 1 VIA EXT 2 & 3, TURN RIGHT INTO MAIN REEF ROAD, LEFT INTO K13 TO KRUGERSDORP, PRETORIUS STREET TAXI RANK. SAME IN RETURN

CANCELLED REFER TO ROUTE WRDM0152

7.1.1.4. TSEPISONG LOCATION EXT 1 MAIN TAXI RANK (Origin), BARAGWANATH MAIN TAXI RANK (JOHANNESBURG) (Destination) - GPWRDMKJBTS0615(1001HI1001GE00053962)FROM TSEPISONG LOCATION EXT 1 MAIN TAXI RANK, PROCEED TO EXT 2 MAIN RANK PICK UP POINT, PROCEED INTO IMPALA ROAD RIGHT THROUGH UP TO PROTEA GLEN, TURN LEFT INTO BOULEVARD ROAD, PROCEED TO MDLALOSE ROAD, TURN RIGHT INTO NDABA STREET, TURN LEFT INTO M68, PROCEED RIGHT THROUGH UP TO BARAGWANATH HOSPTAL MAIN TAXI RANK. RETURN USING SAME ROUTE DURING THE TRIPS TO BARAGWANATH HOSPITAL MAIN TAXI RANK THERE IS ONLY OFFLOADING AND PICK-UPS ON RETURN TRIPS ONLY.

7.1.1.5. SWANNEVILLE (LUSAKA) EXT 2&3 MAIN TAXI RANK (Origin), LERATONG HOSPITAL MAIN TAXI RANK (Destination) - GPWRDMKJBTS0612(1001HF1001FB00053958)FROM SWANNEVILLE (LUSAKA) MAIN TAXI RANK EXT 2 & 3 , TURN RIGHT INTO 3RD, TURN LEFT INTO 1ST AVE, TURN RIGHT INTO R41 MAIN REEF RD, PASS EXT12, PROCEED TO LERATONG HOSPITAL, TURN LEFT INTO ADCOCK, TURN LEFT INTO LERATONG HOSPITAL MAIN TAXI RANK

RETURN ROUTE,

FROM THE LERATON HOSPITAL MAIN TAXI RANK, TURN RIGHT INTO ADCOCK, TURN RIGHT INTO MAIN REEF R41, PROCEED ALONG R41, TURN LEFT INTO 1ST, TURN RIGHT INTO 3RD AVE AND ENTER ENTER SWANNEVILLE (LUSAKA) MAIN TAXI RANK EXT 2 & 3

FORWARD AND RETURN TRIPS DROP OFFS AND PICK UPS ALONG THE ROUTE

7.1.1.6. SWANEVILLE (LUSAKA) TEMPORARY ALLOCATED TAXI RANK AT THE BEGINNING OF SAN PIPER STREET (Origin), ROODEPOORT AT LAPIES TEMPORARY TAXI RANK IN VAN WYK STREET (Destination) -GPWRDMKJBTS0613(1001HF1001HI10053959)FROM SWANNEVILLE TEMPORARY ALLOCATED TAXI RANK AT THE BEGINNING OF SAN PIPER STREET, PROCEED AND TURN RIGHT INTO GEBA STREET, PASS EXT 12 TURN RIGHT INTO MAIN REEF RD R41, PASS WITPOORTJIE INTO ROODEPOORT, TURN LEFT INTO DURBAN DEEP CROSSING INTO GUSTAV RD, TURN LEFT INTO GOUD, JOIN HADEL STREET, TURN RIGHT INTO PRESIDENT SQUARE STREET, JOIN VAN WYK, ENTER TEMPORARY RANK AT CONER VAN WYK AND GOVERNMENT STREETS,

RETURN,

FROM ROODEPOORT AT LAPIES TEMPORARY TAXI RAXI RANK IN VAN WYK STREET TURN RIGHT INTO GOV STREET, TURN RIGHT INTO MARE STREET, TURN LEFT INTO GUSTAV, TURN RIGHT INTO MAIN REEF RD R41, PROCEED ALONG R41, TURN LEFT INTO GEBA STREET, TURN LEFT INTO SAN PIPER AND ENTER SWANNEVILLE TEMPORARY ALLOCATED TAXI RANK AT THE BEGINNING OF SAN PIPER STREET

PICK UPS AND DROP OFFS ON BOTH FORWARD AND RETURN TRIPS ALONG THE ROUTE

7.1.1.7. SWANNEVILLE (LUSAKA) EXT 2&3 MAIN TAXI RANK (Origin), KRUGERSDORP PRETORIA STREET MAIN TAXI RANK (Destination) - GPWRDMKJBTS0610(1001HF1001GA00053956)FROM SWANNEVILLE (LUSAKA) MAIN TAXI RANK EXT 2 & 3, TURN RIGHT INTO FIRST AVENUE, PROCEED TO THE T-JUNCTION AND TURN RIGHT INTO R41, TURN LEFT INTO M13, PROCEED TO R28 AND TURN LEFT, TURN RIGHT INTO MONUMENT STREET, TURN RIGHT INTO KRUGER STREET, TURN LEFT INTO COMMISSIONER STREET, TURN RIGHT INTO FOUNTAIN STREET AND ENTER THE KRUGERSDORP PRETORIA STREET MAIN TAXI RANK.

RETURN TRIP

FROM KRUGERSDORP PRETORIA STREET MAIN TAXI RANK, TURN LEFT INTO PRETOIA STREET, TURN RIGHT INTO PARDEKRAAL AVENUE, PROCEED TO M13, TURN RIGHT INTO MAIN REEF RD R41, TURN LEFT INTO

FIRST AVE. TURN RIGHT INTO THIRD AVE LEADING TO THE SWANNEVILLE (LUSAKA) MAIN TAXI RANK EXT 2 AND 3

FORWAD PICK UP ALONG THE ROUTE TO KRUGERSDORP, ON RETURN TRIP START PICK UP FROM M13.

7.1.1.8. SWANEVILLE (LUSAKA) TEMPORARY ALLOCATED TAXI RANK AT THE BEGINNING OF SAN PIPER STREET (Origin), LERATONG HOSPITAL MAIN TAXI RANK (Destination) -GPWRDMKJBTS0611(1001HF1001FB00053957)FROM SWANÉVILLE (LUSAKA) TEMPORARY ALLOCATED TAXI RANKB AT THE BEGINNING OF SAN PIPER STREET, ENTER SAN PIPER, PASS EXT 12, TURN RIGHT GEBA STREET, TURN RIGHT INTO MAIN REEF RD R41, TURN LEFT INTO ADCOCK, TURN LEFT INTO THE LERATONG HOSPITAL MAIN TAXI RANK

FROM. TURN RIGHT INTO ADCOCK. TURN RIGHT INTO MAIN REEF RD R41. TURN LEFT INTO GEBA TREET. TURN LEFT INTO SAN PIPER AND ENTER THE SWANNEVILLVE (LUSAKA) TEMPORARY ALLOCATED MAIN TAXI RANK AT THE BEGINING

LEFT ONTO SWANEVILLE ROAD VIA EXTENSION 12, TURN RIGHT INTO MAIN REEF ROAD R41, TURN LEFT INTO IMPALA ROAD RANK ON THE LEFT SIDE SAME IN RETURN.

PICK UP ON FORWARD TRIP AND RETURN TRIP ALONG THE ROUTE

7.1.1.9. SWANEVILLE (LUSAKA) TEMPORARY ALLOCATED TAXI RANK AT THE BEGINNING OF SAN PIPER STREET (Origin), RANDFONTEIN MAIN TAXI RANK (Destination) - GPWRDMKJBTS0608(1001HF1001G510053954)FROM SWANEVILLE MAIN TAXI RANK ROAD PASS EXT 12, ENTER GEBA STREET INTO KAGISO AVENUE, TURN LEFT INTO MAIN REEF ROAD, R41, PROCEED AND TURN RIGHT INTO M13, ALTERNATIVELY STRAIGHT THROUGHT R41 UNTIL YOU ENTER OLD MAIN REEF ROAD, ENTER AZAADVILLE, TURN LEFT INTO TAJ MAHAL, TURN RIGHT INTO AZAADVILE AVE, TURN RIGHT INTO OLD MAIN REEF ROAD, PASS PONGWENI, TURN LEFT INTO MAIN REEF R28, TURN INTO CEMETRY RD, LEFT INTO RAILWAY STREET, TURN RIGHT INTO SUTHERLAND, TURN RIGHT INTO THE STATION MAIN TAXI RANK. RETURN BACK THE SAME ROUTE.

DROP OFF IN AZAADVILLE ON FORWARD TRIP AND PICK UP ON RETURN TRIP.

7.1.1.1 SWANNEVILLE (LUSAKA) EXT 2&3 MAIN TAXI RANK (Origin), RANDFONTEIN STATION MAIN TAXI RANK (Destination) - GPWRDMKJBTS0609(1001HF1001G110053955)FORM SWANNEVILLE (LUSAKA) EXT2 & 3 MAIN TAXI RANK, TURN RIGHT INTO THIRD AVE, TURN LEFT INTÓ FIRST AVE, TURN LEFT INTO MAIN FEEF RD R41, PROCEED AND TURN LEFT INTO MALGHUM RD, PASS RANDFONTEIN POLICE STATION INTO SUTHERLAND AVE, TURN RIGHT INTO STATION RD INTO MAIN RANK

RETURN ROUTE: FROM THE STATION MAIN RANK TURN LEFT INTPO STATION MAIN RD, ENTER RAILWAY STREET, TURN RIGHT INTO 9TH STREET TURN LEFT INTO MAIN REEF RD R28, TURN RIGHT INTO MAIN REEF RD R41, TURN RIGHT INTO FIRST AVE, TURN RIGHT INTO THIRD AVE AND ENTER THE MAIN RANK

FROM MALGHUM RD DROP OFF ONLY ALONG THE RD ON THE FOWARD TRI, BACK TRIPS PICK-UPS ONLY AS FROM R41

7.1.1.1 SWANEVILLE (LUSAKA) TEMPORARY ALLOCATED TAXI RANK AT THE BEGINNING OF SAN PIPER STREET (Origin), BARAGWANATH MAIN TAXI RANK (JOHANNESBURG) (Destination) -GPWRDMKJBTS0606(1001HF1001GE10053952)DEPART FROM SWANNEVILLE (LUSAKA) TEMPORARY ALLOCATED TAXI RANK AT THE BEGINNING OF SAN PIPER STREET, PROCEED AND TURN RIGHT INTO MAIN REEF ROAD. PRCEED AND TURN LEFT INTO IMPALA ROAD RIGHT THROUGH UP TO PROTEA GLEN, TURN LEFT INTO BOULEVARD ROAD, PROCEED TO MDLALOSE ROAD, TURN RIGHT INTO INDABA DRIVE, TURN LEFT INTO M68, PROCEED RIGHT THROUGH UP TO BARAGWANATH HOSPTAL MAIN TAXI RANK. RETURN USING SAME ROUTE DURING THE TRIPS TO BARAGWANATH HOSPITAL MAIN TAXI RANK THERE IS ONLY OFFLOADING AND

7.1.1.1 LERATONG HOSPITAL MAIN TAXI RANK (Origin), LENASIA STATION MAIN TAXI RANK (Destination) -GPWRDMKJBTS0607(1001FB1001HJ10053953)DEPART FROM LERATONG MAIN TAXI RANK, TURN RIGHT INTO ADCOCK ROAD, ENTER INTO IMPALA ROAD, PROCEED INTO R558, PASS GREEN VILLAGE AND PROTEA GLEN T-JUCTION, TURN LEFT INTO R559, CROSS POTCH ROAD. TURN LEFT INTO R558 TO LENZ/SYFERFONTEIN. PROCEED ON R558 LENS ROAD, CROSS OVER RAIL LINE AND TURN RIGHT INTO LENASIA DRIVE - INTO THE LENASIA STATION MAIN RANK ON THE LEFT.

VARIOUS PICK-UPS AND DROP-OFFS ALONG THE ROAD TO AND FROM

PICK-UPS ON RETURN TRIPS ONLY.

7.1.1.1 SWANEVILLE (LUSAKA) TEMPORARY ALLOCATED TAXI RANK AT THE BEGINNING OF SAN PIPER STREET (Origin), JOHANNESBURG PARK CITY MAIN TAXI RANK (Destination) -GPWRDMKJBTS0604(1001HF1001KS10053950)DEPART FROM SWANEVILLE(LUSAKA) TEMPORARY ALLOCATED TAXI RANK AT THE BEGINNING OF SAN PIPER STREET,PROCEED AND TURN RIGHT INTO GEBA STREET, PROCEED AND TURN RIGHT INTO MAIN REEF ROAD RIGHT THROUGH TO JHB, PROCEED INTO MARKET STREET AND TURN LEFT INTO SAUER STREET, TURN RIGHT INTO BREE STREET AND TURN LEFT INTO RISSIK, TURN RIGHT INTO DE VILLIERS AND LEFT INTO WANDERES, TURN LEFT INTO THE PARK CITY MAIN TAXI RANK

RETURN TRIP :

FROM JHB PARK CITY MAIN TAXI RANK, TURN RIGHT INTO WANDERERS STREET, TURN RIGHT INTO DE VILIERS, TURN RIGHT INTO RISSIK STREET, PROCEED AND TURN LEFT INTO WOLMARANS STREET, PROCEED AND TURN RIGHT INTO M1 SOUTH, PROCEED AND TURN RIGHT INTO M2 WEST, PROCEED AND TURN LEFT INTO MAIN REEF ROAD STRAIGHT RIGHT THROUGH UNTILL YOU TURN LEFT INTO GEBA STREET, TURN LEFT INTO SAN PIPER STREET,PROCEED TO SWANEVILLE (LUSAKA) TEMPORARY ALLOCATED TAXI RANK AT THE BEGINNING OF SAN PIPER STREET.

DURING THE TRIPS, BOTH TO AND FROM THERE ARE DROP OFFS AND PICK-UPS, UP-TO HIGHGATE AND AFTER HIGHGATE ON RETURN TRIPS.

7.1.1.1 LERATONG HOSPITAL MAIN TAXI RANK (Origin), BARAGWANATH MAIN TAXI RANK (JOHANNESBURG) (Destination) - GPWRDMKJBTS0605(1001FB1001GE10053951)DEPART FROM LERATONG HOSPITAL MAIN TAXI RANK, TURN RIGHT INTO ADCOCK ROAD, PROCEED INTO IMPALA ROAD RIGHT THROUGH UP TO PROTEA GLEN, TURN LEFT BOULEVARD ROAD, PROCEED TO MDLALOSE ROAD, TURN RIGHT INTO NDABA STREET, TURN LEFT INTO M68, PROCEED RIGHT THROUGH UP TO BARAGWANATH HOSPTAL MAIN TAXI RANK. RETURN USING SAME ROUTE

DURING THE TRIPS TO BARAGWANATH HOSPITAL MAIN TAXI RANK THERE IS ONLY OFFLOADING AND PICK-UPS ON RETURN TRIPS ONLY.

7.1.1.1 KRUGERSDORP STATION MAIN TAXI RANK (Origin), JOHANNESBURG PARK CENTRAL TAXI RANK/JACK MINCER (Destination) - GPWRDMKJBTS0602(1000CE1001KS10053948)DEPART FROM KRUGERSDORP STATION MAIN TAXI RANK,TURN RIGHT INTO MARKET STREET, PROCEED AND TURN RIGHT INTO LUIPARD STREET, PROCEED INTO MAIN ROAD, PROCEED AND PASS LUIPARDSVLEI STATION, PROCEED AND TURN RIGHT INTO ONDERKKERS ROAD, PROCEED RIGHT UP TO BRAAMFONTEIN, PROCEED INTO SMITH STREET, TURN RIGHT INTO HARRISON, TURN LEFT INTO DEVILLIERS, TURN LEFT INTO WONDERES AND LEFT INTO JHB PARK CITY MAIN TAXI RANK. BACK THE SAME ROUTE

DURING THE TRIPS, BOTH TO AND FROM THERE ARE DROP OFFS AND PICK-UPS, UP-TO AND AFTER HENDRIEK POTGIETER.

7.1.1.1 SWANNEVILLE (LUSAKA) EXT 2&3 MAIN TAXI RANK (Origin), JOHANNESBURG PARK CITY MAIN TAXI RANK (Destination) - GPWRDMKJBTS0603(1001HF1001KS10053949)DEPART FROM SWANNEVILLE (LUSAKA) EXT 2 AND 3, TURN RIGHT INTO THIRD AVENUE, PROCEED AND TURN LEFT INTO FIRST AVENUE, PROCEED AND TURN RIGHT INTO MAIN REEF ROAD RIGHT THROUGH TO JHB, PROCEED INTO MARKET STREET AND TURN LEFT INTO SOUR STREET, TURN RIGHT INTO BREE STREET AND TURN LEFT INTO RISSIK AND LEFT INTO WANDERES, TURN LEFT INTO THE PARK CITY MAIN TAXI RANK

RETURN TRIP :

FROM JHB PARK CITY MAIN TAXI RANK, TURN RIGHT INTO WANDERERS STREET, TURN RIGHT INTO DE VILIERS, TURN RIGHT INTO RISSIK STREET, PROCEED AND TURN LEFT INTO WOLMARANS STREET, PROCEED AND TURN RIGHT INTO M1 SOUTH, PROCEED AND TURN RIGHT INTO M2 WEST, PROCEED AND TURN LEFT INTO MAIN REEF ROAD STRAIGHT RIGHT THROUGH UNTILL YOU TURN LEFT INTO FIRST AVENUE, TURN RIGHT INTO THIRD AVENUE, TURN LEFT INTO THE SWANNEVILLE (LUSAKA) MAIN TAXI RANK EXT 2 AND 3

DURING THE TRIPS, BOTH TO AND FROM THERE ARE DROP OFFS AND PICK-UPS, UP-TO AND AFTER HIGH GATE SHOPPNG CENTER.

7.1.1.1 LERATONG HOSPITAL MAIN TAXI RANK (Origin), JOHANNESBURG PARK CITY MAIN TAXI RANK (Destination) -GPWRDMKJBTS0601(1001H91001KS10053947)DEPART FROM LERATONG HOSPITAL MAIN TAXI RANK, TURN RIGHT INTO ADCOCK STREET, PROCEED TO THE INTERCECTION AND TURN LEFT INTO MAIN REEF ROAD, PROCEED PASS ROODEPOORT, PASS ROBERTSVILLE, PASS STORMHILL, PASS HIGH GATE SHOPPING CENTER, PROCEED WITH R41 PASS CRISIS, PAS FORDSBURG, PROCEDD PASS JHB CENTRAL POLICE STATION INTO MARKET STREET, TURN LEFT INTO SOUR STREET, PROCEED AND TURN RIGHT INTO BREE STREE, PROCEED AND TURN LEFT INTO RISSIK STREET, TURN RIGHT INTO DE VILLIERS STREET, TURN LEFT INTO WANDERES STREET, PROCEED INTO JHB PARK CITY MAIN TAXI RANK.

RETURN TRIP: TURN RIGHT INTO WONDERES STREET, TURN RIGHT INTO DE VILLIERS, TURN RIGHT INTO RISSKIK, PROCEED AND TURN LEFT INTO WOLMARANS STREET, PROCEED AND TURN RIGHT INTO MI SOUTH, TURN RIGHT INTO M2 WEST ROODEPORT, PROCEED INTO MAIN REEF ROAD AND TURN RIGHT INTO ADCOCK STREET AND TURN LEFT INTO LERATONG HOSPITAL MAIN TAXI RANK DURING THE TRIPS, BOTH TO AND FROM THERE ARE DROP OFFS AND LOADS.

1) AOGPGP0121491 2) SP MOKGOLA 5707055623081		3) 3809 EXT 2, RIETVALLEI, KRUGERSDORP, 1753 KAGISO JHB BARA TRANSPORT SERVICES	
3		KAGISO JHB B	ARA TRANSPORT SERVICES
4) not available	New OL	5) 1 x 15 (Seating)	
6)		Gazette Number:	GPGWR274(NEW APPLICATIONS)
			(03 Apr 2017)

- 7.1.) Proposed List of Routes
- 7.1.1.) Minibus taxi-type service
- 7.1.1.1. SWANNEVILLE (LUSAKA) EXT 2&3 MAIN TAXI RANK (Origin), RANDFONTEIN STATION MAIN TAXI RANK (Destination) - GPWRDMKJBTS0609(1001HF1001G110053955)FORM SWANNEVILLE (LUSAKA) EXT2 & 3 MAIN TAXI RANK, TURN RIGHT INTO THIRD AVE, TURN LEFT INTO FIRST AVE, TURN LEFT INTO MAIN FEEF RD R41, PROCEED AND TURN LEFT INTO MALGHUM RD, PASS RANDFONTEIN POLICE STATION INTO SUTHERLAND AVE, TURN RIGHT INTO STATION RD INTO MAIN RANK

RETURN ROUTE: FROM THE STATION MAIN RANK TURN LEFT INTPO STATION MAIN RD, ENTER RAILWAY STREET, TURN RIGHT INTO 9TH STREET TURN LEFT INTO MAIN REEF RD R28, TURN RIGHT INTO MAIN REEF RD R41, TURN RIGHT INTO FIRST AVE, TURN RIGHT INTO THIRD AVE AND ENTER THE MAIN RANK

FROM MALGHUM RD DROP OFF ONLY ALONG THE RD ON THE FOWARD TRI, BACK TRIPS PICK-UPS ONLY AS FROM R41

7.1.1.2. SWANNEVILLE (LUSAKA) EXT 2&3 MAIN TAXI RANK (Origin), KRUGERSDORP PRETORIA STREET MAIN TAXI RANK (Destination) - GPWRDMKJBTS0610(1001HF1001GA00053956)FROM SWANNEVILLE (LUSAKA) MAIN TAXI RANK EXT 2 & 3, TURN RIGHT INTO FIRST AVENUE, PROCEED TO THE T-JUNCTION AND TURN RIGHT INTO R41, TURN LEFT INTO M13, PROCEED TO R28 AND TURN LEFT, TURN RIGHT INTO MONUMENT STREET, TURN RIGHT INTO KRUGER STREET, TURN LEFT INTO COMMISSIONER STREET, TURN RIGHT INTO FOUNTAIN STREET AND ENTER THE KRUGERSDORP PRETORIA STREET MAIN TAXI RANK.

RETURN TRIP

FROM KRUGERSDORP PRETORIA STREET MAIN TAXI RANK, TURN LEFT INTO PRETOIA STREET, TURN RIGHT INTO PARDEKRAAL AVENUE, PROCEED TO M13, TURN RIGHT INTO MAIN REEF RD R41, TURN LEFT INTO FIRST AVE, TURN RIGHT INTO THIRD AVE LEADING TO THE SWANNEVILLE (LUSAKA) MAIN TAXI RANK EXT 2 AND 3

FORWAD PICK UP ALONG THE ROUTE TO KRUGERSDORP, ON RETURN TRIP START PICK UP FROM M13.

7.1.1.3. SWANEVILLE (LUSAKA) TEMPORARY ALLOCATED TAXI RANK AT THE BEGINNING OF SAN PIPER STREET (Origin), LERATONG HOSPITAL MAIN TAXI RANK (Destination) -GPWRDMKJBTS0611(1001HF1001FB00053957)FROM SWANEVILLE (LUSAKA) TEMPORARY ALLOCATED TAXI RANKB AT THE BEGINNING OF SAN PIPER STREET, ENTER SAN PIPER, PASS EXT 12, TURN RIGHT GEBA

STREET, TURN RIGHT INTO MAIN REEF RD R41, TURN LEFT INTO ADCOCK, TURN LEFT INTO THE LERATONG HOSPITAL MAIN TAXI RANK

FROM, TURN RIGHT INTO ADCOCK, TURN RIGHT INTO MAIN REEF RD R41, TURN LEFT INTO GEBA TREET, TURN LEFT INTO SAN PIPER AND ENTER THE SWANNEVILLVE (LUSAKA) TEMPORARY ALLOCATED MAIN TAXI RANK AT THE BEGINING

LEFT ONTO SWANEVILLE ROAD VIA EXTENSION 12, TURN RIGHT INTO MAIN REEF ROAD R41,TURN LEFT INTO IMPALA ROAD RANK ON THE LEFT SIDE SAME IN RETURN.

PICK UP ON FORWARD TRIP AND RETURN TRIP ALONG THE ROUTE

7.1.1.4. SWANNEVILLE (LUSAKA) EXT 2&3 MAIN TAXI RANK (Origin), LERATONG HOSPITAL MAIN TAXI RANK (Destination) - GPWRDMKJBTS0612(1001HF1001FB00053958)FROM SWANNEVILLE (LUSAKA) MAIN TAXI RANK EXT 2 & 3 , TURN RIGHT INTO 3RD, TURN LEFT INTO 1ST AVE, TURN RIGHT INTO R41 MAIN REEF RD, PASS EXT12, PROCEED TO LERATONG HOSPITAL, TURN LEFT INTO ADCOCK, TURN LEFT INTO LERATONG HOSPITAL MAIN

TAXI RANK

RETURN ROUTE,

FROM THE LERATON HOSPITAL MAIN TAXI RANK, TURN RIGHT INTO ADCOCK, TURN RIGHT INTO MAIN REEF R41, PROCEED ALONG R41, TURN LEFT INTO 1ST, TURN RIGHT INTO 3RD AVE AND ENTER ENTER SWANNEVILLE (LUSAKA) MAIN TAXI RANK EXT 2 & 3

FORWARD AND RETURN TRIPS DROP OFFS AND PICK UPS ALONG THE ROUTE

7.1.1.5. LERATONG HOSPITAL MAIN TAXI RANK (Origin), JOHANNESBURG PARK CITY MAIN TAXI RANK (Destination) -GPWRDMKJBTS0601(1001H91001KS10053947)DEPART FROM LERATONG HOSPITAL MAIN TAXI RANK, TURN RIGHT INTO ADCOCK STREET, PROCEED TO THE INTERCECTION AND TURN LEFT INTO MAIN REEF ROAD, PROCEED PASS ROODEPOORT, PASS ROBERTSVILLE, PASS STORMHILL, PASS HIGH GATE SHOPPING CENTER, PROCEED WITH R41 PASS CRISIS, PAS FORDSBURG, PROCEDD PASS JHB CENTRAL POLICE STATION INTO MARKET STREET, TURN LEFT INTO SOUR STREET, PROCEED AND TURN RIGHT INTO BREE STREE, PROCEED AND TURN LEFT INTO RISSIK STREET, TURN RIGHT INTO DE VILLIERS STREET,TURN LEFT INTO WANDERES STREET, PROCEED INTO JHB PARK CITY MAIN TAXI RANK.

RETURN TRIP: TURN RIGHT INTO WONDERES STREET, TURN RIGHT INTO DE VILLIERS, TURN RIGHT INTO RISSKIK, PROCEED AND TURN LEFT INTO WOLMARANS STREET, PROCEED AND TURN RIGHT INTO MI SOUTH, TURN RIGHT INTO M2 WEST ROODEPORT, PROCEED INTO MAIN REEF ROAD AND TURN RIGHT INTO ADCOCK STREET AND TURN LEFT INTO LERATONG HOSPITAL MAIN TAXI RANK DURING THE TRIPS, BOTH TO AND FROM THERE ARE DROP OFFS AND LOADS.

7.1.1.6. KRUGERSDORP STATION MAIN TAXI RANK (Origin), JOHANNESBURG PARK CENTRAL TAXI RANK/JACK MINCER (Destination) - GPWRDMKJBTS0602(1000CE1001KS10053948)DEPART FROM KRUGERSDORP STATION MAIN TAXI RANK,TURN RIGHT INTO MARKET STREET, PROCEED AND TURN RIGHT INTO LUIPARD STREET, PROCEED INTO MAIN ROAD, PROCEED AND PASS LUIPARDSVLEI STATION, PROCEED AND TURN RIGHT INTO ONDERKKERS ROAD, PROCEED RIGHT UP TO BRAAMFONTEIN, PROCEED INTO SMITH STREET, TURN RIGHT INTO HARRISON, TURN LEFT INTO DEVILLIERS, TURN LEFT INTO WONDERES AND LEFT INTO JHB PARK CITY MAIN TAXI RANK. BACK THE SAME ROUTE

DURING THE TRIPS, BOTH TO AND FROM THERE ARE DROP OFFS AND PICK-UPS, UP-TO AND AFTER HENDRIEK POTGIETER.

7.1.1.7. SWANNEVILLE (LUSAKA) EXT 2&3 MAIN TAXI RANK (Origin), JOHANNESBURG PARK CITY MAIN TAXI RANK (Destination) - GPWRDMKJBTS0603(1001HF1001KS10053949)DEPART FROM SWANNEVILLE (LUSAKA) EXT 2 AND 3, TURN RIGHT INTO THIRD AVENUE, PROCEED AND TURN LEFT INTO FIRST AVENUE, PROCEED AND TURN RIGHT INTO MAIN REEF ROAD RIGHT THROUGH TO JHB, PROCEED INTO MARKET STREET AND TURN LEFT INTO SOUR STREET, TURN RIGHT INTO BREE STREET AND TURN LEFT INTO RISSIK AND LEFT INTO WANDERES, TURN LEFT INTO THE PARK CITY MAIN TAXI RANK

RETURN TRIP :

FROM JHB PARK CITY MAIN TAXI RANK, TURN RIGHT INTO WANDERERS STREET, TURN RIGHT INTO DE VILIERS, TURN RIGHT INTO RISSIK STREET, PROCEED AND TURN LEFT INTO WOLMARANS STREET, PROCEED AND TURN RIGHT INTO M1 SOUTH, PROCEED AND TURN RIGHT INTO M2 WEST, PROCEED AND TURN LEFT INTO MAIN REEF ROAD STRAIGHT RIGHT THROUGH UNTILL YOU TURN LEFT INTO FIRST AVENUE, TURN RIGHT INTO THIRD AVENUE, TURN LEFT INTO THE SWANNEVILLE (LUSAKA) MAIN TAXI RANK EXT 2 AND 3

DURING THE TRIPS, BOTH TO AND FROM THERE ARE DROP OFFS AND PICK-UPS, UP-TO AND AFTER HIGH GATE SHOPPNG CENTER.

7.1.1.8. SWANEVILLE (LUSAKA) TEMPORARY ALLOCATED TAXI RANK AT THE BEGINNING OF SAN PIPER STREET (Origin), JOHANNESBURG PARK CITY MAIN TAXI RANK (Destination) -GPWRDMKJBTS0604(1001HF1001KS10053950)DEPART FROM SWANEVILLE(LUSAKA) TEMPORARY ALLOCATED TAXI RANK AT THE BEGINNING OF SAN PIPER STREET,PROCEED AND TURN RIGHT INTO GEBA STREET, PROCEED AND TURN RIGHT INTO MAIN REEF ROAD RIGHT THROUGH TO JHB, PROCEED INTO MARKET STREET AND TURN LEFT INTO SAUER STREET, TURN RIGHT INTO BREE STREET AND TURN LEFT INTO RISSIK, TURN RIGHT INTO DE VILLIERS AND LEFT INTO WANDERES, TURN LEFT INTO THE PARK CITY MAIN TAXI RANK

RETURN TRIP :

PICK-UPS ON RETURN TRIPS ONLY.

FROM JHB PARK CITY MAIN TAXI RANK, TURN RIGHT INTO WANDERERS STREET, TURN RIGHT INTO DE VILIERS, TURN RIGHT INTO RISSIK STREET, PROCEED AND TURN LEFT INTO WOLMARANS STREET, PROCEED AND TURN RIGHT INTO M1 SOUTH, PROCEED AND TURN RIGHT INTO M2 WEST, PROCEED AND TURN LEFT INTO MAIN REEF ROAD STRAIGHT RIGHT THROUGH UNTILL YOU TURN LEFT INTO GEBA STREET, TURN LEFT INTO SAN PIPER STREET,PROCEED TO SWANEVILLE (LUSAKA) TEMPORARY ALLOCATED TAXI RANK AT THE BEGINNING OF SAN PIPER STREET.

DURING THE TRIPS, BOTH TO AND FROM THERE ARE DROP OFFS AND PICK-UPS, UP-TO HIGHGATE AND AFTER HIGHGATE ON RETURN TRIPS.

7.1.1.9. LERATONG HOSPITAL MAIN TAXI RANK (Origin), BARAGWANATH MAIN TAXI RANK (JOHANNESBURG) (Destination) - GPWRDMKJBTS0605(1001FB1001GE10053951)DEPART FROM LERATONG HOSPITAL MAIN TAXI RANK, TURN RIGHT INTO ADCOCK ROAD, PROCEED INTO IMPALA ROAD RIGHT THROUGH UP TO PROTEA GLEN, TURN LEFT BOULEVARD ROAD, PROCEED TO MDLALOSE ROAD, TURN RIGHT INTO NDABA STREET, TURN LEFT INTO M68, PROCEED RIGHT THROUGH UP TO BARAGWANATH HOSPTAL MAIN TAXI RANK. RETURN USING SAME ROUTE DURING THE TRIPS TO BARAGWANATH HOSPITAL MAIN TAXI RANK THERE IS ONLY OFFLOADING AND

7.1.1.1 SWANEVILLE (LUSAKA) TEMPORARY ALLOCATED TAXI RANK AT THE BEGINNING OF SAN PIPER STREET (Origin), BARAGWANATH MAIN TAXI RANK (JOHANNESBURG) (Destination) -GPWRDMKJBTS0606(1001HF1001GE10053952)DEPART FROM SWANNEVILLE (LUSAKA) TEMPORARY ALLOCATED TAXI RANK AT THE BEGINNING OF SAN PIPER STREET, PROCEED AND TURN RIGHT INTO MAIN REEF ROAD, PRCEED AND TURN LEFT INTO IMPALA ROAD RIGHT THROUGH UP TO PROTEA GLEN, TURN LEFT INTO BOULEVARD ROAD, PROCEED TO MDLALOSE ROAD, TURN RIGHT INTO INDABA DRIVE, TURN LEFT INTO M68, PROCEED RIGHT THROUGH UP TO BARAGWANATH HOSPTAL MAIN TAXI RANK. RETURN USING SAME ROUTE DURING THE TRIPS TO BARAGWANATH HOSPITAL MAIN TAXI RANK THERE IS ONLY OFFLOADING AND PICK-UPS ON RETURN TRIPS ONLY.

- 7.1.1.1 LERATONG HOSPITAL MAIN TAXI RANK (Origin), LENASIA STATION MAIN TAXI RANK (Destination) -GPWRDMKJBTS0607(1001FB1001HJ10053953)DEPART FROM LERATONG MAIN TAXI RANK, TURN RIGHT INTO ADCOCK ROAD, ENTER INTO IMPALA ROAD,PROCEED INTO R558, PASS GREEN VILLAGE AND PROTEA GLEN T-JUCTION, TURN LEFT INTO R559, CROSS POTCH ROAD. TURN LEFT INTO R558 TO LENZ/SYFERFONTEIN. PROCEED ON R558 LENS ROAD, CROSS OVER RAIL LINE AND TURN RIGHT INTO LENASIA DRIVE - INTO THE LENASIA STATION MAIN RANK ON THE LEFT. VARIOUS PICK-UPS AND DROP-OFFS ALONG THE ROAD TO AND FROM
- 7.1.1.1 SWANEVILLE (LUSAKA) TEMPORARY ALLOCATED TAXI RANK AT THE BEGINNING OF SAN PIPER STREET (Origin), RANDFONTEIN MAIN TAXI RANK (Destination) - GPWRDMKJBTS0608(1001HF1001G510053954)FROM SWANEVILLE MAIN TAXI RANK ROAD PASS EXT 12, ENTER GEBA STREET INTO KAGISO AVENUE, TURN LEFT INTO MAIN REEF ROAD, R41, PROCEED AND TURN RIGHT INTO M13, ALTERNATIVELY STRAIGHT THROUGHT R41 UNTIL YOU ENTER OLD MAIN REEF ROAD, ENTER AZAADVILLE, TURN LEFT INTO TAJ MAHAL, TURN RIGHT INTO AZAADVILE AVE, TURN RIGHT INTO OLD MAIN REEF ROAD, PASS PONGWENI, TURN LEFT INTO MAIN REEF R28, TURN INTO CEMETRY RD, LEFT INTO RAILWAY STREET, TURN RIGHT INTO SUTHERLAND, TURN RIGHT INTO THE STATION MAIN TAXI RANK. RETURN BACK THE SAME ROUTE.

DROP OFF IN AZAADVILLE ON FORWARD TRIP AND PICK UP ON RETURN TRIP.

7.1.1.1 SWANEVILLE (LUSAKA) TEMPORARY ALLOCATED TAXI RANK AT THE BEGINNING OF SAN PIPER STREET (Origin), ROODEPOORT AT LAPIES TEMPORARY TAXI RANK IN VAN WYK STREET (Destination) -GPWRDMKJBTS0613(1001HF1001HI10053959)FROM SWANNEVILLE TEMPORARY ALLOCATED TAXI RANK AT THE BEGINNING OF SAN PIPER STREET, PROCEED AND TURN RIGHT INTO GEBA STREET, PASS EXT 12 TURN RIGHT INTO MAIN REEF RD R41, PASS WITPOORTJIE INTO ROODEPOORT, TURN LEFT INTO DURBAN DEEP CROSSING INTO GUSTAV RD, TURN LEFT INTO GOUD, JOIN HADEL STREET, TURN RIGHT INTO PRESIDENT SQUARE STREET, JOIN VAN WYK, ENTER TEMPORARY RANK AT CONER VAN WYK AND GOVERNMENT STREETS,

RETURN,

FROM ROODEPOORT AT LAPIES TEMPORARY TAXI RAXI RANK IN VAN WYK STREET TURN RIGHT INTO GOV STREET, TURN RIGHT INTO MARE STREET, TURN LEFT INTO GUSTAV, TURN RIGHT INTO MAIN REEF RD R41, PROCEED ALONG R41, TURN LEFT INTO GEBA STREET, TURN LEFT INTO SAN PIPER AND ENTER SWANNEVILLE TEMPORARY ALLOCATED TAXI RANK AT THE BEGINNING OF SAN PIPER STREET PICK UPS AND DROP OFFS ON BOTH FORWARD AND RETURN TRIPS ALONG THE ROUTE

7.1.1.1 SWANNEVILLE (LUSAKA) EXT 2&3 MAIN TAXI RANK (Origin), KRUGERSDORP (PRETORIUS STREET) TAXI RANK (Destination) - GPWRDMKJBTS0614(1001HF1000CE00053960)FROM RIETVLEI EXT 1 VIA EXT 2 & 3, TURN RIGHT INTO MAIN REEF ROAD, LEFT INTO K13 TO KRUGERSDORP, PRETORIUS STREET TAXI RANK. SAME IN RETURN

CANCELLED REFER TO ROUTE WRDM0152

- 7.1.1.1 TSEPISONG LOCATION EXT 1 MAIN TAXI RANK (Origin), BARAGWANATH MAIN TAXI RANK (JOHANNESBURG) (Destination) - GPWRDMKJBTS0615(1001HI1001GE00053962)FROM TSEPISONG LOCATION EXT 1 MAIN TAXI RANK, PROCEED TO EXT 2 MAIN RANK PICK UP POINT, PROCEED INTO IMPALA ROAD RIGHT THROUGH UP TO PROTEA GLEN, TURN LEFT INTO BOULEVARD ROAD, PROCEED TO MDLALOSE ROAD, TURN RIGHT INTO NDABA STREET, TURN LEFT INTO M68, PROCEED RIGHT THROUGH UP TO BARAGWANATH HOSPTAL MAIN TAXI RANK. RETURN USING SAME ROUTE DURING THE TRIPS TO BARAGWANATH HOSPITAL MAIN TAXI RANK THERE IS ONLY OFFLOADING AND PICK-UPS ON RETURN TRIPS ONLY.
- 7.1.1.1 TSEPISONG LOCATION EXT 1 MAIN TAXI RANK (Origin), JOHANNESBURG (FRAZER STREET) TEMPORARY ALLOCATED STREET (Destination) - GPWRDMKJBTS0616(1001HI1001RY00053963)FROM TSIPISONG LOCATION EXT 1 MAIN TAXI RANK, PROCEED TO EXT 2 MAIN RANK PICK UP POINT, PROCEED AND TURN LEFT INTO TO IMPALA RD, TURN RIGHT INTO MAIN REEF RD, PROCEED PASS ROODEPOORT, PASS ROBERTSVILLE, PASS STORMHILL, PASS HIGH GATE SHOPPING CENTER, PROCEED WITH R41 PASS CRISIS, PAS FORDSBURG, PROCEDD PASS JHB CENTRAL POLICE STATION INTO MARKET STREET, TURN LEFT INTO SOUR STREET, PROCEED AND TURN RIGHT INTO BREE STREET, TURN RIGHT INTO FRAZER STREET, ENTER TEMPORARY ALLOCATED TAXI RANK.

RETURN TRIP, TURN RIGHT INTO JEPPE, TURN RIGHT INTO SAUER STREET, STRAIGHT ALONG QUEEN ELIZABERTH BRIDGE, PROCEED AND TURN LEFT INTO WOLMARANS STREET, PROCEED AND TURN RIGHT INTO MI SOUTH, TURN RIGHT INTO M2 WEST ROODEPORT, PROCEED INTO MAIN REEF ROAD. TURN LEFT INTO IMPALA AND RIGHT INTO TSEPISONG LOCATION EXT 2 PICK UP POINT AND PROCEED TO EXT 1 MAIN TAXI RANK.

ON BACKWARD TRIP PICK UP FROM HIGHGATE, FORWARD TRIP ONLY OFFLOAD FROM HIGHGATE TO JHB

7.1.1.1 TSEPISONG LOCATION EXT 1 MAIN TAXI RANK (Origin), LENASIA MAIN TAXI RANK (Destination) -GPWRDMKJBTS0617(1001HI1001HJ00053964)FROM TSEPISONG LOCATION EXT 1 MAIN TAXI RANK, PROCEED TO EXT 2 MAIN RANK PICK UP POINT, ENTER INTO IMPALA ROAD,PROCEED INTO R558, PASS GREEN VILLAGE AND PROTEA GLEN T-JUCTION, TURN LEFT INTO R559, CROSS POTCH ROAD. TURN LEFT INTO R558 TO LENZ/SYFERFONTEIN. PROCEED ON R558 LENS ROAD, CROSS OVER RAIL LINE AND TURN RIGHT INTO LENASIA DRIVE - INTO THE LENASIA STATION MAIN RANK ON THE LEFT. RETURN BACK THE SAME ROUTE

VARIOUS PICK-UPS AND DROP-OFFS ALONG THE ROAD TO AND FROM

1) AOGPGP0121501 2) J.B SESELI 6306106432185 6	3) 8 KLOOF STR, CARL;TONVILLE, CARLTONVILLE, 2499 CARLETONVILLE LOCAL AND LONG DISTANCE TAXI ASSOCIATION
4) not available New OL6)	5) 1 x 15 (Seating) Gazette Number: GPGWR274(NEW APPLICATIONS) (03 Apr 2017)

7.1.) Proposed List of Routes

7.1.1.) Minibus taxi-type service

7.1.1.1. CARLETONVILLE MAIN TAXI RANK (Origin), Matatiele Taxi Rank (Destination) -GPWRDM(CALLDTA)0202(10000M30012Z10124664)FROM CARLTONVILLE TAXI RANK LOAD, TURN RIGHT TO ANNAN ROAD AND PROCEED TO R500 PROCEED PASS FOCHVILLE, TURN LEFT TO SEBOKENG ROAD UNTIL T-JUNTION AND TURN RIGHT TO VANDEBIJL ROAD PROCEED TO FOUR WAY STOP AND TURN LEFT TO R54, PROCEED PASS VILIERS, TURN RIGHT TO N3, PROCEED PASS WADEN, HARRYSMITH, MOUNTROSE, ESCORT, MOOI RIVER TO HARWICK, TURN LEFT AT T- JUNTION ,TURN RIGHT TO R617, PASS BULWER, UNDERBURG,SWARTBERG TO KOKSTAD AND TURN RIGHT TO R56 PASS CERDAVIWME TO MATATIELE MAIN TAXI RANK OFF AND LOAD.

RETURN THE SAME ROUTE TO CARLETONVILLE MAIN TAXI RANK.

- 7.1.1.2. CARLETONVILLE MAIN TAXI RANK (Origin), Butterworth AA (Mnquma Rural) (Destination) -GPWRDM(CALLDTA)0205(10000M3202OR10124665)FROM WEDELA MAIN TAXI RANK LOAD, THROUGH MPONENG MINE TURN LEFT INTO N12 PROCEED TURN RIGHT INTO R500 PASS FOCHVILLE TO PARYS TURN RIGHT INTO BREE STREET INTO R721 VREDEFORD R721 KROONSTAD TURN LEFT INTO N1 PASS VENTERSBURG PASS WINBURG PROCEED TO BLOEMFONTEIN TURN LEFT INTO N6 REDERSBURG TO SMITHFIELD THROUGH ROUXVILLE THROUGH ALIWAL NORTH THROUGH JAMES TOWN THROUGH QUEENSTOWN, TURN RIGHT TO COFIMVABA, PASS TSOMO, MQANDULI, TURN LEFT TO BUTTERWORTH MAIN TAXI RANK OFF LOAD AND LOAD. RETURN BACK SAME ROUTE REVERSED ROUTES THROUGH TOWNS AND CITIES AND ROUTE PER AGREFEMENT
- 7.1.1.3. CARLETONVILLE MAIN TAXI RANK (Origin), King Williams Town NU (Amahlati Rural) (Destination) -GPWRDM(CALLDTA)0209(10000M3204KM10124666)FROM WEDELA MAIN TAXI RANK LOAD, THROUGH MPONENG MINE TURN LEFT INTO N12 PROCEED TURN RIGHT INTO R500 PASS FOCHVILLE TO PARYS TURN RIGHT INTO BREE STREET INTO R721 VREDEFORD R721 KROONSTAD TURN LEFT INTO N1 PASS VENTERSBURG PASS WINBURG PROCEED TO BLOEMFONTEIN TURN LEFT INTO N6 REDERSBURG TO SMITHFIELD THROUGH ROUXVILLE THROUGH ALIWAL NORTH THROUGH JAMES TOWN THROUGH QUEENSTOWN DROP OFF PROCEED TO CATHCAT TO STURTERUHM AND TURN LEFT INTO R346 PROCEED TO KING WILLIAMS TOWN ENTER KING WILLIAMS TOWN MAIN TAXI RANK DROP OFF AND LOAD,

RETURN BACK THE SAME ROUTE.

7.1.1.4. CARLETONVILLE MAIN TAXI RANK (Origin), Umtata Main Rank (Destination) -

GPWRDM(CALLDTA)0207(10000M30014B10124667)FROM WEDELA MAIN TAXI RANK LOAD, TURN LEFT INTO BLYVOOR ROAD TURN RIGHT INTO N12 HIGH WAY TO POTCHESTROOM TURN LEFT INTO R501 TO VILJOENSKROON TURN RIGHT INTO R59 AND PROCEED TO BOTHAVILLE, TURN RIGHT INTO R30 VIA BOTHAVILLE, ELANDSRIDGE, ODENDAAL, WELKOM, THENUISSEN, BRANDFORT INTO N1 HIGHWAY IN BLOEMFONTEIN TURN LEFT INTO CHURCH STREET, TURN RIGHT INTO N6, PASS REDDERSBURG, SMITHFIELD, ROUXVILLE DROP OFF, ALIWAL NORTH DROP OFF, JAMESTOWN, QUEENSTOWN, TURN LEFT INTO R61, PASS QAMATA, COFIMVABA DROP OFF AND LOAD, TSOMO DROP AND LOAD, NGQAMAKWE DROP AND LOAD INTO N2 HIGH WAY THROUGH BUTTERWORTH DROP AND LOAD, IDUTYWA DROP AND LOAD, QUNU TO UMTATA MAIN TAXI RANK

ALTERNATIVELY ALIWAL NORTH TURN LEFT INTO R58 PASS LADY GREY PASS AND DROP OFF AT BARKLEY EAST AND PROCEED TO ELLIOT DROP OFF TURN RIGHT INTO R56 TURN LEFT INTO CALA ROAD TURN LEFT INTO ENGCOBO DRO OFF TURN LEFT INTO R61 THROUGH ENGCOBO PROCEED TO UMTATA MAIN TAXI RANK DROP OFF AND LOAD, DETURN LAGY THE CAME DOUTE

RETURN BACK THE SAME ROUTE.

- 7.1.1.5. CARLETONVILLE MAIN TAXI RANK (Origin), Ventersdorp Main Rank (Destination) -GPWRDM(CALLDTA)0212(10000M60011M10124668)FROM CARLTONVILLE TAXI RANK LOAD, PROCEED STRAIGHT TO ONYX DRIVE, TURN LEFT TO ANNAN ROAD AND ENTER R501 TO POTCHEFSTROOM ROAD. TURN RIGHT AND CROSS THE RAILWAY LINE THROUGH WELVERDIEN TO R30 ROAD PROCEEDING TO KLERKSKRAAL. AT THE T-JUNCTION, TURN LEFT TO R47 TO VENTERSDORP AND TURN RIGHT TO DE LANGE STREET, PROCEED STRAIGHT INTO VENTERSDORP TAXI RANK OFF LOAD AND LOAD AND RETURN BACK THE SAME ROUTE
- 7.1.1.6. CARLETONVILLE MAIN TAXI RANK (Origin), Umzimkhulu Taxi Rank (Destination) -GPWRDM(CALLDTA)0225(10000M20012T10124674)FROM CARLETONVILLE MAIN TAXI RANK LOAD, TURN LEFT INTO BLYVOOR ROAD PROCEED TURN LEFT INTO N12 PROCEED INTO N3 PASS VILLIERS TURN LEFT PASS HARRISMITH PASS VAN REENEN PASS ESCORT PASS MOOI RIVER PASS HOWICK PROCEED TO PIETERMARITZBURG INTO R56 TO UMZIMKHULU DROP OFF AND LOAD. AND BACK WITH R56 PROCEED TO IXOPO ENTER R612 THROUGH NYBROOK ENTER R617 TO BULWER AND BACK THE SAME ROUTE.
- 7.1.1.7. CARLETONVILLE MAIN TAXI RANK (Origin), Mount Frere (Destination) -GPEMM(CALLDTA)0201(10000M3100O310124675)FROM CARLETONVILLE TAXI RANK LOAD, TURN RIGHT TO ANNAN ROAD AND PROCEED STRAIGHT INTO R500 PROCEED STRAIGHT AND PASS FOCHVILLE, TURN LEFT TO SEBOKENG ROAD UNTIL T-JUNTION, TURN RIGHT TO VANDEBIJL ROAD PROCEED TO FOUR WAY STOP AND TURN LEFT TO R54, PROCEED PASS VILIERS, TURN RIGHT TO N3, PROCEED PASS WADEN, HARRYSMITH, MOUNTROSE, ESCORT, MOOI RIVER TO HARWICK, TURN LEFT AT T-JUNTION , TURN RIGHT TO R617, PASS BULWER, UNDERBURG, SWARTBERG TO KOKSTAD, PROCEED STRAIGHT TO N2, PASS MOUNT AYLIEFF, NTABANKULU TO MOUNT FRERE TAXI RANK OFF LOAD AND LOAD. RETURN BACK THE SAME ROUTE TO CARLETONVILLE MAIN TAXI RANK.
- 7.1.1.8. CARLETONVILLE MAIN TAXI RANK (Origin), Lusikisiki Taxi Rank (Destination) -GPWRDM(CALLDTA)0206(10000M3001EN10124676)FROM CARLTONVILLE TAXI RANK LOAD,TURN RIGHT TO

ANNAN ROAD AND PROCEED TO R500 PROCEED PASS FOCHVILLE, TURN LEFT TO SEBOKENG ROAD UNTIL T-JUNTION AND TURN RIGHT TO VANDEBIJL ROAD PROCEED TO FOUR WAY STOP AND TURN LEFT TO R54, PROCEED PASS VILIERS, TURN RIGHT TO N3, PROCEED PASS WADEN, HARRYSMITH, MOUNTROSE, ESCORT,MOOI RIVER TO HARWICK, TO PETERMARITZBURG, PROCEED TO SISULU STREET, TURN RIGHT TO R56 PASS RICHMOND, IXOPO, UMZIMKHULU, KORKSTAD PROCEED TO N2 AND TURN LEFT TO MAKUSHINI PROCEED INTO R61 TO BIZANA PASS FLAGSTAFF, PROCEED TO LUSIKISIKI OFF LOAD AND LOAD RANK. RETURN BACK THE SAME ROUTE.

7.1.1.9. CARLETONVILLE MAIN TAXI RANK (Origin), Maseru Bridge Taxi Rank(Ladybrand) (Destination) -GPWRDM(CALLDTA)0208(10000M7000VD10124784)FROM CARLETONVILLE MAIN TAXI RANK LOAD, TURN RIGHT INTO OXYN DRIVE, TURN RIGHT INTO ANNAN STREET, PROCEED AND JOIN R500, PROCEED STRAIGHT AND TURN LEFT INTO R50, PROCEED STRAIGHT AND TURN RIGHT INTO R553 PROCEED AND TURN LEFT INTO R57 TO HEILBRON, TURN LEFT INTO LANGMARK STREET, PROCEED STRAIGHT AND JOIN R57, TURN RIGHT INTO R707, PROCEED AND PASS LENDELY,ARLINGTON, PROCEED AND TURN RIGHT INTO N5, PASS THROUGH SENEKAL AND DROP OFF, PROCEED AND TURN LEFT INTO R707, PROCEED TO MAQUARD, PROCEED AND TURN LEFT INTO R708 TO CLOCOLAN, TURN RIGHT INTO R26, PROCEED TO LADYBRAND, TURN LEFT INTO N8 PROCEED STRAIGHT INTO MASERU BORDER POST TAXI RANK DROP OFF AND LOAD.

RETURN BACK SAME ROUTE TO CARLETONVILLE

MAIN TAXI RANK.

- 7.1.1.1 CARLETONVILLE MAIN TAXI RANK (Origin), WESTERN DEEP MINE SHAFT 2,3,9 MINES (Destination) -GPWRDMCALLDTA0203(10000M1001IG00050843)CARLETONVILLE MAIN TAXI RANK, LOAD, TURN LEFT INTO OSMIUM STREET, TURN RIGHT INTO ANNAN ROAD, PROCEED TO CALTON JONES, OFFLOAD AND LOAD, PROCEED 007, OFFLOAD AND LOAD,PROCEED TO R500 TO LESLEY WILLIAM, OFFLOAD AND PICK UP, TURN RIGHT INTO WESTERN DEPP LEVEL BOOM GATE, PROCEED TO MINE SHAFTS 2,3,9 TAXI RANK, DROP OFF AND LOAD, RETURN THE SAME USING ROUTE
- 7.1.1.1 CARLETONVILLE MAIN TAXI RANK (Origin), ELANDSRAND MINE TEMPORARY TAXI RANK (Destination) -GPWRDMCALLDTA0222(10000M1001IH00050844)FROM CARLTONVILLE MAIN TAXI RANK, LOAD TURN RIGHT INTO OSMIUM STREET, TURN LEFT INTO RADIUM STREET, TURN RIGHT INTO KAOLIN STREET, ENTER DOLLOMITE STREET, PROCEED UNTIL T-JUNX, TURN RIGHT INTO POSCHEFSTROOM ROAD, PROCEED UNTILL BLYFOR MINE, PROCEED UNTIL ELANDRAND MINE BOOM GATE, PROCEED AND ENTER THE ELANDSRAND MINE TAXI RANK, DROP OFF AND LOAD, AND RETURN BACK THE SAME ROUTE.
- 7.1.1.1 KHUTSONG MAIN TAXI RANK (Origin), ELANDSRAND GOLD MINE TAXI RANK (Destination) -GPWRDMCALLDTA0223(1001II1001HC00050845)AFROM KHUTSONG TAXI RANK, LOAD, PROCEED STRAIGHT TO FOURWAY AND TURN LEFT INTO WONDERFONTEIN ROAD. AT THE T-JUNCTION, TURN RIGHT TO R500 ROAD, PROCEED OVER THE HIGH-WAY, PROCEED STRAIGHT TO ADA STREET, STRAIGHT TO CARBON STREET. AT THE ROBOT, TURN RIGHT TO ONYX DRIVE AND TURN LEFT INTO REDIUM STREET, AT T-JUNCTION, TURN RIGHT TO KAOLIN STREET, AT THE FOURWAY STOP TURN INTO DOLOMITE. PROCEED STRAIGHT TO T-JUNCTION, TURN RIGHT INTO POTCH & J-BURG ROAD, PROCEED AND TURN LEFT INTO BLYVOOR ROAD, PROCEED TO ELANDSRAND ROAD AND TURN LEFT TO ELANDSRAND GOLD MINE, DROP OFF AND LOAD, AND RETURN BACK SAME ROUTE TO KHUTSONG TAXI RANK.

1) AOGPGP0121501 2) J.B SESELI 6306106432185 7	3) 8 KLOOF STR, CARL;TONVILLE, CARLTONVILLE, 2499 CARLETONVILLE LOCAL AND LONG DISTANCE TAXI ASSOCIATION
4) not available New OL6)	5) 1 x 15 (Seating) Gazette Number: GPGWR274(NEW APPLICATIONS)
,	(03 Apr 2017)

- 7.1.) Proposed List of Routes
- 7.1.1.) Minibus taxi-type service
- 7.1.1.1. KHUTSONG MAIN TAXI RANK (Origin), ELANDSRAND GOLD MINE TAXI RANK (Destination) -GPWRDMCALLDTA0223(1001II1001HC00050845)AFROM KHUTSONG TAXI RANK, LOAD, PROCEED STRAIGHT TO FOURWAY AND TURN LEFT INTO WONDERFONTEIN ROAD. AT THE T-JUNCTION, TURN RIGHT TO R500 ROAD, PROCEED OVER THE HIGH-WAY, PROCEED STRAIGHT TO ADA STREET, STRAIGHT TO CARBON STREET. AT THE ROBOT, TURN RIGHT TO ONYX DRIVE AND TURN LEFT INTO REDIUM STREET, AT T-JUNCTION, TURN RIGHT TO KAOLIN STREET, AT THE FOURWAY STOP TURN INTO DOLOMITE. PROCEED STRAIGHT TO T-JUNCTION, TURN RIGHT INTO POTCH & J-BURG ROAD, PROCEED AND TURN LEFT INTO BLYVOOR ROAD, PROCEED TO ELANDSRAND ROAD AND TURN LEFT TO ELANDSRAND GOLD MINE, DROP OFF AND LOAD, AND RETURN BACK SAME ROUTE TO KHUTSONG TAXI RANK.

- 7.1.1.2. CARLETONVILLE MAIN TAXI RANK (Origin), ELANDSRAND MINE TEMPORARY TAXI RANK (Destination) -GPWRDMCALLDTA0222(10000M1001IH00050844)FROM CARLTONVILLE MAIN TAXI RANK, LOAD TURN RIGHT INTO OSMIUM STREET, TURN LEFT INTO RADIUM STREET, TURN RIGHT INTO KAOLIN STREET, ENTER DOLLOMITE STREET, PROCEED UNTIL T-JUNX, TURN RIGHT INTO POSCHEFSTROOM ROAD, PROCEED UNTILL BLYFOR MINE, PROCEED UNTIL ELANDRAND MINE BOOM GATE, PROCEED AND ENTER THE ELANDSRAND MINE TAXI RANK, DROP OFF AND LOAD, AND RETURN BACK THE SAME ROUTE.
- 7.1.1.3. CARLETONVILLE MAIN TAXI RANK (Origin), WESTERN DEEP MINE SHAFT 2,3,9 MINES (Destination) -GPWRDMCALLDTA0203(10000M1001IG00050843)CARLETONVILLE MAIN TAXI RANK, LOAD, TURN LEFT INTO OSMIUM STREET, TURN RIGHT INTO ANNAN ROAD, PROCEED TO CALTON JONES, OFFLOAD AND LOAD, PROCEED 007, OFFLOAD AND LOAD,PROCEED TO R500 TO LESLEY WILLIAM, OFFLOAD AND PICK UP, TURN RIGHT INTO WESTERN DEPP LEVEL BOOM GATE, PROCEED TO MINE SHAFTS 2,3,9 TAXI RANK, DROP OFF AND LOAD, RETURN THE SAME USING ROUTE

7.1.1.4. CARLETONVILLE MAIN TAXI RANK (Origin), Lusikisiki Taxi Rank (Destination) -

- GPWRDM(CALLDTA)0206(10000M3001EN10124676)FROM CARLTONVILLE TAXI RANK LOAD, TURN RIGHT TO ANNAN ROAD AND PROCEED TO R500 PROCEED PASS FOCHVILLE, TURN LEFT TO SEBOKENG ROAD UNTIL T-JUNTION AND TURN RIGHT TO VANDEBIJL ROAD PROCEED TO FOUR WAY STOP AND TURN LEFT TO R54, PROCEED PASS VILIERS, TURN RIGHT TO N3, PROCEED PASS WADEN, HARRYSMITH, MOUNTROSE, ESCORT,MOOI RIVER TO HARWICK, TO PETERMARITZBURG, PROCEED TO SISULU STREET, TURN RIGHT TO R56 PASS RICHMOND, IXOPO, UMZIMKHULU, KORKSTAD PROCEED TO N2 AND TURN LEFT TO MAKUSHINI PROCEED INTO R61 TO BIZANA PASS FLAGSTAFF, PROCEED TO LUSIKISIKI OFF LOAD AND LOAD RANK. RETURN BACK THE SAME ROUTE.
- 7.1.1.5. CARLETONVILLE MAIN TAXI RANK (Origin), Maseru Bridge Taxi Rank(Ladybrand) (Destination) -GPWRDM(CALLDTA)0208(10000M7000VD10124784)FROM CARLETONVILLE MAIN TAXI RANK LOAD, TURN RIGHT INTO OXYN DRIVE, TURN RIGHT INTO ANNAN STREET, PROCEED AND JOIN R500, PROCEED STRAIGHT AND TURN LEFT INTO R50, PROCEED STRAIGHT AND TURN RIGHT INTO R553 PROCEED AND TURN LEFT INTO R57 TO HEILBRON, TURN LEFT INTO LANGMARK STREET, PROCEED STRAIGHT AND JOIN R57, TURN RIGHT INTO R707, PROCEED AND PASS LENDELY,ARLINGTON, PROCEED AND TURN RIGHT INTO N5, PASS THROUGH SENEKAL AND DROP OFF, PROCEED AND TURN LEFT INTO R707, PROCEED TO MAQUARD, PROCEED AND TURN LEFT INTO R708 TO CLOCOLAN, TURN RIGHT INTO R26, PROCEED TO LADYBRAND, TURN LEFT INTO N8 PROCEED STRAIGHT INTO MASERU BORDER POST TAXI RANK DROP OFF AND LOAD.

RETURN BACK SAME ROUTE TO CARLETONVILLE

MAIN TAXI RANK.

- 7.1.1.6. CARLETONVILLE MAIN TAXI RANK (Origin), Umzimkhulu Taxi Rank (Destination) -GPWRDM(CALLDTA)0225(10000M20012T10124674)FROM CARLETONVILLE MAIN TAXI RANK LOAD, TURN LEFT INTO BLYVOOR ROAD PROCEED TURN LEFT INTO N12 PROCEED INTO N3 PASS VILLIERS TURN LEFT PASS HARRISMITH PASS VAN REENEN PASS ESCORT PASS MOOI RIVER PASS HOWICK PROCEED TO PIETERMARITZBURG INTO R56 TO UMZIMKHULU DROP OFF AND LOAD. AND BACK WITH R56 PROCEED TO IXOPO ENTER R612 THROUGH NYBROOK ENTER R617 TO BULWER AND BACK THE SAME ROUTE.
- 7.1.1.7. CARLETONVILLE MAIN TAXI RANK (Origin), Mount Frere (Destination) -GPEMM(CALLDTA)0201(10000M3100O310124675)FROM CARLETONVILLE TAXI RANK LOAD, TURN RIGHT TO ANNAN ROAD AND PROCEED STRAIGHT INTO R500 PROCEED STRAIGHT AND PASS FOCHVILLE, TURN LEFT TO SEBOKENG ROAD UNTIL T-JUNTION, TURN RIGHT TO VANDEBIJL ROAD PROCEED TO FOUR WAY STOP AND TURN LEFT TO R54, PROCEED PASS VILIERS, TURN RIGHT TO N3, PROCEED PASS WADEN, HARRYSMITH, MOUNTROSE, ESCORT, MOOI RIVER TO HARWICK, TURN LEFT AT T-JUNTION , TURN RIGHT TO R617, PASS BULWER, UNDERBURG, SWARTBERG TO KOKSTAD, PROCEED STRAIGHT TO N2, PASS MOUNT AYLIEFF, NTABANKULU TO MOUNT FRERE TAXI RANK OFF LOAD AND LOAD. RETURN BACK THE SAME ROUTE TO CARLETONVILLE MAIN TAXI RANK.
- 7.1.1.8. CARLETONVILLE MAIN TAXI RANK (Origin), Umtata Main Rank (Destination) -GPWRDM(CALLDTA)0207(10000M30014B10124667)FROM WEDELA MAIN TAXI RANK LOAD,TURN LEFT INTO BLYVOOR ROAD TURN RIGHT INTO N12 HIGH WAY TO POTCHESTROOM TURN LEFT INTO R501 TO VILJOENSKROON TURN RIGHT INTO R59 AND PROCEED TO BOTHAVILLE,TURN RIGHT INTO R30 VIA BOTHAVILLE,ELANDSRIDGE,ODENDAAL,WELKOM,THENUISSEN,BRANDFORT INTO N1 HIGHWAY IN BLOEMFONTEIN TURN LEFT INTO CHURCH STREET, TURN RIGHT INTO N6, PASS REDDERSBURG, SMITHFIELD, ROUXVILLE DROP OFF, ALIWAL NORTH DROP OFF,JAMESTOWN,QUEENSTOWN, TURN LEFT INTO R61,PASS QAMATA,COFIMVABA DROP OFF AND LOAD, TSOMO DROP AND LOAD, NGQAMAKWE DROP AND LOAD INTO N2 HIGH WAY THROUGH BUTTERWORTH DROP AND LOAD, IDUTYWA DROP AND LOAD, QUNU TO UMTATA MAIN TAXI RANK

ALTERNATIVELY ALIWAL NORTH TURN LEFT INTO R58 PASS LADY GREY PASS AND DROP OFF AT BARKLEY EAST AND PROCEED TO ELLIOT DROP OFF TURN RIGHT INTO R56 TURN LEFT INTO CALA ROAD TURN LEFT

INTO ENGCOBO DRO OFF TURN LEFT INTO R61 THROUGH ENGCOBO PROCEED TO UMTATA MAIN TAXI RANK. DROP OFF AND LOAD. RETURN BACK THE SAME ROUTE.

- 7.1.1.9. CARLETONVILLE MAIN TAXI RANK (Origin), Ventersdorp Main Rank (Destination) -GPWRDM(CALLDTA)0212(10000M60011M10124668)FROM CARLTONVILLE TAXI RANK LOAD, PROCEED STRAIGHT TO ONYX DRIVE TURN LEFT TO ANNAN ROAD AND ENTER R501 TO POTCHEFSTROOM ROAD. TURN RIGHT AND CROSS THE RAILWAY LINE THROUGH WELVERDIEN TO R30 ROAD PROCEEDING TO KLERKSKRAAL. AT THE T-JUNCTION, TURN LEFT TO R47 TO VENTERSDORP AND TURN RIGHT TO DE LANGE STREET, PROCEED STRAIGHT INTO VENTERSDORP TAXI RANK OFF LOAD AND LOAD AND RETURN BACK THE SAME ROUTE
- 7.1.1.1 CARLETONVILLE MAIN TAXI RANK (Origin), Butterworth AA (Mnquma Rural) (Destination) -GPWRDM(CALLDTA)0205(10000M3202OR10124665)FROM WEDELA MAIN TAXI RANK LOAD, THROUGH MPONENG MINE TURN LEFT INTO N12 PROCEED TURN RIGHT INTO R500 PASS FOCHVILLE TO PARYS TURN RIGHT INTO BREE STREET INTO R721 VREDEFORD R721 KROONSTAD TURN LEFT INTO N1 PASS VENTERSBURG PASS WINBURG PROCEED TO BLOEMFONTEIN TURN LEFT INTO N6 REDERSBURG TO SMITHFIELD THROUGH ROUXVILLE THROUGH ALIWAL NORTH THROUGH JAMES TOWN THROUGH QUEENSTOWN, TURN RIGHT TO COFIMVABA, PASS TSOMO, MQANDULI, TURN LEFT TO BUTTERWORTH MAIN TAXI RANK OFF LOAD AND LOAD. RETURN BACK SAME ROUTE REVERSED ROUTES THROUGH TOWNS AND CITIES AND ROUTE PER AGREEMENT.
- 7.1.1.1 CARLETONVILLE MAIN TAXI RANK (Origin), King Williams Town NU (Amahlati Rural) (Destination) -GPWRDM(CALLDTA)0209(10000M3204KM10124666)FROM WEDELA MAIN TAXI RANK LOAD, THROUGH MPONENG MINE TURN LEFT INTO N12 PROCEED TURN RIGHT INTO R500 PASS FOCHVILLE TO PARYS TURN RIGHT INTO BREE STREET INTO R721 VREDEFORD R721 KROONSTAD TURN LEFT INTO N1 PASS VENTERSBURG PASS WINBURG PROCEED TO BLOEMFONTEIN TURN LEFT INTO N6 REDERSBURG TO SMITHFIELD THROUGH ROUXVILLE THROUGH ALIWAL NORTH THROUGH JAMES TOWN THROUGH QUEENSTOWN DROP OFF PROCEED TO CATHCAT TO STURTERUHM AND TURN LEFT INTO R346 PROCEED TO KING WILLIAMS TOWN ENTER KING WILLIAMS TOWN MAIN TAXI RANK DROP OFF AND LOAD,

RETURN BACK THE SAME ROUTE.

7.1.1.1 CARLETONVILLE MAIN TAXI RANK (Origin), Matatiele Taxi Rank (Destination) -GPWRDM(CALLDTA)0202(10000M30012Z10124664)FROM CARLTONVILLE TAXI RANK LOAD TURN RIGHT TO ANNAN RÒAD AND PROCEED TO R500 PROCEED PASS FOCHVILLE, TURN LEFT TO SEBOKENG ROAD UNTIL T-JUNTION AND TURN RIGHT TO VANDEBIJL ROAD PROCEED TO FOUR WAY STOP AND TURN LEFT TO R54, PROCEED PASS VILIERS, TURN RIGHT TO N3, PROCEED PASS WADEN, HARRYSMITH, MOUNTROSE, ESCORT, MOOI RIVER TO HARWICK, TURN LEFT AT T- JUNTION , TURN RIGHT TO R617, PASS BULWER UNDERBURG, SWARTBERG TO KOKSTAD AND TURN RIGHT TO R56 PASS CERDAVIWME TO MATATIELE MAIN TAXI RANK OFF AND LOAD. RETURN THE SAME ROUTE TO CARLETONVILLE MAIN TAXI RANK.

1) AOGPGP0121501 2) J.B SESELI 6306106432185 9		3) 8 KLOOF STR, CARL;TONVILLE, CARLTONVILLE, 2499 CARLETONVILLE LOCAL AND LONG DISTANCE TAXI ASSOCIATION	
 4) not available 6) 	New OL	5) 1 x 15 (Seating) Gazette Number:) GPGWR274(NEW APPLICATIONS) (03 Apr 2017)

- 7.1.) Proposed List of Routes
- 7.1.1.) Minibus taxi-type service
- 7.1.1.1. CARLETONVILLE MAIN TAXI RANK (Origin), Matatiele Taxi Rank (Destination) -
- GPWRDM(CALLDTA)0202(10000M30012Z10124664)FROM CARLTONVILLE TAXI RANK LOAD, TURN RIGHT TO ANNAN RÒAD AND PROCEED TO R500 PROCEED PASS FOCHVILLE, TURN LEFT TO SEBOKENG ROAD UNTIL T-JUNTION AND TURN RIGHT TO VANDEBIJL ROAD PROCEED TO FOUR WAY STOP AND TURN LEFT TO R54, PROCEED PASS VILIERS, TURN RIGHT TO N3, PROCEED PASS WADEN, HARRYSMITH, MOUNTROSE, ESCORT, MOOI RIVER TO HARWICK, TURN LEFT AT T- JUNTION ,TURN RIGHT TO R617, PASS BULWER, UNDERBURG, SWARTBERG TO KOKSTAD AND TURN RIGHT TO R56 PASS CERDAVIWME TO MATATIELE MAIN TAXI RANK OFF AND LOAD.

RETURN THE SAME ROUTE TO CARLETONVILLE MAIN TAXI RANK.

7.1.1.2. CARLETONVILLE MAIN TAXI RANK (Origin), Butterworth AA (Mnquma Rural) (Destination) -GPWRDM(CALLDTA)0205(10000M3202OR10124665)FROM WEDELA MAIN TAXI RANK LOAD, THROUGH

MPONENG MINE TURN LEFT INTO N12 PROCEED TURN RIGHT INTO R500 PASS FOCHVILLE TO PARYS TURN RIGHT INTO BREE STREET INTO R721 VREDEFORD R721 KROONSTAD TURN LEFT INTO N1 PASS VENTERSBURG PASS WINBURG PROCEED TO BLOEMFONTEIN TURN LEFT INTO N6 REDERSBURG TO SMITHFIELD THROUGH ROUXVILLE THROUGH ALIWAL NORTH THROUGH JAMES TOWN THROUGH QUEENSTOWN, TURN RIGHT TO COFIMVABA, PASS TSOMO, MQANDULI, TURN LEFT TO BUTTERWORTH MAIN TAXI. RANK OFF LOAD AND LOAD.

RETURN BACK SAME ROUTE REVERSED ROUTES THROUGH TOWNS AND CITIES AND ROUTE PER AGREEMENT.

7.1.1.3. CARLETONVILLE MAIN TAXI RANK (Origin), King Williams Town NU (Amahlati Rural) (Destination) -GPWRDM(CALLDTA)0209(10000M3204KM10124666)FROM WEDELA MAIN TAXI RANK LOAD, THROUGH MPONENG MINE TURN LEFT INTO N12 PROCEED TURN RIGHT INTO R500 PASS FOCHVILLE TO PARYS TURN RIGHT INTO BREE STREET INTO R721 VREDEFORD R721 KROONSTAD TURN LEFT INTO N1 PASS VENTERSBURG PASS WINBURG PROCEED TO BLOEMFONTEIN TURN LEFT INTO N6 REDERSBURG TO SMITHFIELD THROUGH ROUXVILLE THROUGH ALIWAL NORTH THROUGH JAMES TOWN THROUGH QUEENSTOWN DROP OFF PROCEED TO CATHCAT TO STURTERUHM AND TURN LEFT INTO R346 PROCEED TO KING WILLIAMS TOWN ENTER KING WILLIAMS TOWN MAIN TAXI RANK DROP OFF AND LOAD,

RETURN BACK THE SAME ROUTE.

7.1.1.4. CARLETONVILLE MAIN TAXI RANK (Origin), Umtata Main Rank (Destination) -

GPWRDM(CALLDTA)0207(10000M30014B10124667)FROM WEDELA MAIN TAXI RANK LOAD, TURN LEFT INTO BLYVOOR ROAD TURN RIGHT INTO N12 HIGH WAY TO POTCHESTROOM TURN LEFT INTO R501 TO VILJOENSKROON TURN RIGHT INTO R59 AND PROCEED TO BOTHAVILLE, TURN RIGHT INTO R30 VIA BOTHAVILLE, ELANDSRIDGE, ODENDAAL, WELKOM, THENUISSEN, BRANDFORT INTO N1 HIGHWAY IN BLOEMFONTEIN TURN LEFT INTO CHURCH STREET, TURN RIGHT INTO N6, PASS REDDERSBURG, SMITHFIELD, ROUXVILLE DROP OFF, ALIWAL NORTH DROP OFF, JAMESTOWN, QUEENSTOWN, TURN LEFT INTO R61, PASS QAMATA, COFIMVABA DROP OFF AND LOAD, TSOMO DROP AND LOAD, NGQAMAKWE DROP AND LOAD INTO N2 HIGH WAY THROUGH BUTTERWORTH DROP AND LOAD, IDUTYWA DROP AND LOAD, QUNU TO UMTATA MAIN TAXI RANK

ALTERNATIVELY ALIWAL NORTH TURN LEFT INTO R58 PASS LADY GREY PASS AND DROP OFF AT BARKLEY EAST AND PROCEED TO ELLIOT DROP OFF TURN RIGHT INTO R56 TURN LEFT INTO CALA ROAD TURN LEFT INTO ENGCOBO DRO OFF TURN LEFT INTO R61 THROUGH ENGCOBO PROCEED TO UMTATA MAIN TAXI RANK DROP OFF AND LOAD, RETURN BACK THE SAME ROUTE.

7.1.1.5. CARLETONVILLE MAIN TAXI RANK (Origin), Ventersdorp Main Rank (Destination) -GPWRDM(CALLDTA)0212(10000M60011M10124668)FROM CARLTONVILLE TAXI RANK LOAD, PROCEED STRAIGHT TO ONYX DRIVE, TURN LEFT TO ANNAN ROAD AND ENTER R501 TO POTCHEFSTROOM ROAD. TURN RIGHT AND CROSS THE RAILWAY LINE THROUGH WELVERDIEN TO R30 ROAD PROCEEDING TO KLERKSKRAAL. AT THE T-JUNCTION, TURN LEFT TO R47 TO VENTERSDORP AND TURN RIGHT TO DE LANGE STREET, PROCEED STRAIGHT INTO VENTERSDORP TAXI RANK OFF LOAD AND LOAD AND RETURN BACK THE SAME ROUTE

- 7.1.1.6. CARLETONVILLE MAIN TAXI RANK (Origin), Umzimkhulu Taxi Rank (Destination) -GPWRDM(CALLDTA)0225(10000M20012T10124674)FROM CARLETONVILLE MAIN TAXI RANK LOAD, TURN LEFT INTO BLYVOOR ROAD PROCEED TURN LEFT INTO N12 PROCEED INTO N3 PASS VILLIERS TURN LEFT PASS HARRISMITH PASS VAN REENEN PASS ESCORT PASS MOOI RIVER PASS HOWICK PROCEED TO PIETERMARITZBURG INTO R56 TO UMZIMKHULU DROP OFF AND LOAD. AND BACK WITH R56 PROCEED TO IXOPO ENTER R612 THROUGH NYBROOK ENTER R617 TO BULWER AND BACK THE SAME ROUTE.
- 7.1.1.7. CARLETONVILLE MAIN TAXI RANK (Origin), Lusikisiki Taxi Rank (Destination) -GPWRDM(CALLDTA)0206(10000M3001EN10124676)FROM CARLTONVILLE TAXI RANK LOAD, TURN RIGHT TO ANNAN ROAD AND PROCEED TO R500 PROCEED PASS FOCHVILLE, TURN LEFT TO SEBOKENG ROAD UNTIL T-JUNTION AND TURN RIGHT TO VANDEBIJL ROAD PROCEED TO FOUR WAY STOP AND TURN LEFT TO R54, PROCEED PASS VILIERS, TURN RIGHT TO N3, PROCEED PASS WADEN, HARRYSMITH, MOUNTROSE, ESCORT,MOOI RIVER TO HARWICK, TO PETERMARITZBURG, PROCEED TO SISULU STREET, TURN RIGHT TO R56 PASS RICHMOND, IXOPO, UMZIMKHULU, KORKSTAD PROCEED TO N2 AND TURN LEFT TO MAKUSHINI PROCEED INTO R61 TO BIZANA PASS FLAGSTAFF, PROCEED TO LUSIKISIKI OFF LOAD AND LOAD RANK. RETURN BACK THE SAME ROUTE.
- 7.1.1.8. CARLETONVILLE MAIN TAXI RANK (Origin), Mount Frere (Destination) -GPEMM(CALLDTA)0201(10000M31000310124675)FROM CARLETONVILLE TAXI RANK LOAD, TURN RIGHT TO ANNAN ROAD AND PROCEED STRAIGHT INTO R500 PROCEED STRAIGHT AND PASS FOCHVILLE, TURN LEFT TO SEBOKENG ROAD UNTIL T-JUNTION, TURN RIGHT TO VANDEBIJL ROAD PROCEED TO FOUR WAY STOP AND TURN LEFT TO R54, PROCEED PASS VILIERS, TURN RIGHT TO N3, PROCEED PASS WADEN, HARRYSMITH, MOUNTROSE, ESCORT, MOOI RIVER TO HARWICK, TURN LEFT AT T-JUNTION , TURN RIGHT TO R617, PASS BULWER, UNDERBURG, SWARTBERG TO KOKSTAD, PROCEED STRAIGHT TO N2, PASS MOUNT AYLIEFF, NTABANKULU TO MOUNT FRERE TAXI RANK OFF LOAD AND LOAD.

RETURN BACK THE SAME ROUTE TO CARLETONVILLE MAIN TAXI RANK.

7.1.1.9. CARLETONVILLE MAIN TAXI RANK (Origin), Maseru Bridge Taxi Rank(Ladybrand) (Destination) -GPWRDM(CALLDTA)0208(10000M7000VD10124784)FROM CARLETONVILLE MAIN TAXI RANK LOAD, TURN RIGHT INTO OXYN DRIVE, TURN RIGHT INTO ANNAN STREET, PROCEED AND JOIN R500, PROCEED STRAIGHT AND TURN LEFT INTO R50, PROCEED STRAIGHT AND TURN RIGHT INTO R553 PROCEED AND TURN LEFT INTO R57 TO HEILBRON, TURN LEFT INTO LANGMARK STREET, PROCEED STRAIGHT AND JOIN R57, TURN RIGHT INTO R707, PROCEED AND PASS LENDELY,ARLINGTON, PROCEED AND TURN RIGHT INTO N5, PASS THROUGH SENEKAL AND DROP OFF, PROCEED AND TURN LEFT INTO R707, PROCEED TO MAQUARD, PROCEED AND TURN LEFT INTO R708 TO CLOCOLAN, TURN RIGHT INTO R26, PROCEED TO LADYBRAND, TURN LEFT INTO N8 PROCEED STRAIGHT INTO MASERU BORDER POST TAXI RANK DROP OFF AND LOAD.

RETURN BACK SAME ROUTE TO CARLETONVILLE

MAIN TAXI RANK.

- 7.1.1.1 CARLETONVILLE MAIN TAXI RANK (Origin), WESTERN DEEP MINE SHAFT 2,3,9 MINES (Destination) -GPWRDMCALLDTA0203(10000M1001IG00050843)CARLETONVILLE MAIN TAXI RANK, LOAD, TURN LEFT INTO OSMIUM STREET, TURN RIGHT INTO ANNAN ROAD, PROCEED TO CALTON JONES, OFFLOAD AND LOAD, PROCEED 007, OFFLOAD AND LOAD,PROCEED TO R500 TO LESLEY WILLIAM, OFFLOAD AND PICK UP, TURN RIGHT INTO WESTERN DEPP LEVEL BOOM GATE, PROCEED TO MINE SHAFTS 2,3,9 TAXI RANK, DROP OFF AND LOAD, RETURN THE SAME USING ROUTE
- 7.1.1.1 CARLETONVILLE MAIN TAXI RANK (Origin), ELANDSRAND MINE TEMPORARY TAXI RANK (Destination) -GPWRDMCALLDTA0222(10000M1001IH00050844)FROM CARLTONVILLE MAIN TAXI RANK, LOAD TURN RIGHT INTO OSMIUM STREET, TURN LEFT INTO RADIUM STREET, TURN RIGHT INTO KAOLIN STREET, ENTER DOLLOMITE STREET, PROCEED UNTIL T-JUNX, TURN RIGHT INTO POSCHEFSTROOM ROAD, PROCEED UNTILL BLYFOR MINE, PROCEED UNTIL ELANDRAND MINE BOOM GATE, PROCEED AND ENTER THE ELANDSRAND MINE TAXI RANK, DROP OFF AND LOAD, AND RETURN BACK THE SAME ROUTE.
- 7.1.1.1 KHUTSONG MAIN TAXI RANK (Origin), ELANDSRAND GOLD MINE TAXI RANK (Destination) -GPWRDMCALLDTA0223(1001II1001HC00050845)AFROM KHUTSONG TAXI RANK, LOAD, PROCEED STRAIGHT TO FOURWAY AND TURN LEFT INTO WONDERFONTEIN ROAD. AT THE T-JUNCTION, TURN RIGHT TO R500 ROAD, PROCEED OVER THE HIGH-WAY, PROCEED STRAIGHT TO ADA STREET, STRAIGHT TO CARBON STREET. AT THE ROBOT, TURN RIGHT TO ONYX DRIVE AND TURN LEFT INTO REDIUM STREET, AT T-JUNCTION, TURN RIGHT TO KAOLIN STREET, AT THE FOURWAY STOP TURN INTO DOLOMITE. PROCEED STRAIGHT TO T-JUNCTION, TURN RIGHT INTO POTCH & J-BURG ROAD, PROCEED AND TURN LEFT INTO BLYVOOR ROAD, PROCEED TO ELANDSRAND ROAD AND TURN LEFT TO ELANDSRAND GOLD MINE, DROP OFF AND LOAD, AND RETURN BACK SAME ROUTE TO KHUTSONG TAXI RANK.

1) AOGPGP012150 2	2 2) MPHO BENNET DAVID MADUNA 7309025353085	CARLETONVIL	IG TOWNSHIP, CARLETONVILLE, LE, 2499 CARLETONVILLE LOCAL STANCE TAXI ASSOCIATION
 4) not available 6) 	New OL	5) 1 x 15 (Seating Gazette Number:) GPGWR274(NEW APPLICATIONS) (03 Apr 2017)

7.1.) Proposed List of Routes

7.1.1.) Minibus taxi-type service

- 7.1.1.1. KHUTSONG MAIN TAXI RANK (Origin), ELANDSRAND GOLD MINE TAXI RANK (Destination) -GPWRDMCALLDTA0223(1001II1001HC00050845)AFROM KHUTSONG TAXI RANK, LOAD, PROCEED STRAIGHT TO FOURWAY AND TURN LEFT INTO WONDERFONTEIN ROAD. AT THE T-JUNCTION, TURN RIGHT TO R500 ROAD, PROCEED OVER THE HIGH-WAY, PROCEED STRAIGHT TO ADA STREET, STRAIGHT TO CARBON STREET. AT THE ROBOT, TURN RIGHT TO ONYX DRIVE AND TURN LEFT INTO REDIUM STREET, AT T-JUNCTION, TURN RIGHT TO KAOLIN STREET, AT THE FOURWAY STOP TURN INTO DOLOMITE. PROCEED STRAIGHT TO T-JUNCTION, TURN RIGHT INTO POTCH & J-BURG ROAD, PROCEED AND TURN LEFT INTO BLYVOOR ROAD, PROCEED TO ELANDSRAND ROAD AND TURN LEFT TO ELANDSRAND GOLD MINE, DROP OFF AND LOAD, AND RETURN BACK SAME ROUTE TO KHUTSONG TAXI RANK.
- 7.1.1.2. CARLETONVILLE MAIN TAXI RANK (Origin), ELANDSRAND MINE TEMPORARY TAXI RANK (Destination) -GPWRDMCALLDTA0222(10000M1001IH00050844)FROM CARLTONVILLE MAIN TAXI RANK, LOAD TURN RIGHT INTO OSMIUM STREET, TURN LEFT INTO RADIUM STREET, TURN RIGHT INTO KAOLIN STREET, ENTER DOLLOMITE STREET, PROCEED UNTIL T-JUNX, TURN RIGHT INTO POSCHEFSTROOM ROAD, PROCEED UNTILL BLYFOR MINE, PROCEED UNTIL ELANDRAND MINE BOOM GATE, PROCEED AND ENTER THE ELANDSRAND

MINE TAXI RANK, DROP OFF AND LOAD, AND RETURN BACK THE SAME ROUTE.

- 7.1.1.3. CARLETONVILLE MAIN TAXI RANK (Origin), WESTERN DEEP MINE SHAFT 2,3,9 MINES (Destination) -GPWRDMCALLDTA0203(10000M1001IG00050843)CARLETONVILLE MAIN TAXI RANK, LOAD, TURN LEFT INTO OSMIUM STREET, TURN RIGHT INTO ANNAN ROAD, PROCEED TO CALTON JONES, OFFLOAD AND LOAD, PROCEED 007, OFFLOAD AND LOAD,PROCEED TO R500 TO LESLEY WILLIAM, OFFLOAD AND PICK UP, TURN RIGHT INTO WESTERN DEPP LEVEL BOOM GATE, PROCEED TO MINE SHAFTS 2,3,9 TAXI RANK, DROP OFF AND LOAD, RETURN THE SAME USING ROUTE
- 7.1.1.4. CARLETONVILLE MAIN TAXI RANK (Origin), Maseru Bridge Taxi Rank(Ladybrand) (Destination) -GPWRDM(CALLDTA)0208(10000M7000VD10124784)FROM CARLETONVILLE MAIN TAXI RANK LOAD, TURN RIGHT INTO OXYN DRIVE, TURN RIGHT INTO ANNAN STREET, PROCEED AND JOIN R500, PROCEED STRAIGHT AND TURN LEFT INTO R50, PROCEED STRAIGHT AND TURN RIGHT INTO R553 PROCEED AND TURN LEFT INTO R57 TO HEILBRON, TURN LEFT INTO LANGMARK STREET, PROCEED STRAIGHT AND JOIN R57, TURN RIGHT INTO R707, PROCEED AND PASS LENDELY, ARLINGTON, PROCEED AND TURN RIGHT INTO N5, PASS THROUGH SENEKAL AND DROP OFF, PROCEED AND TURN LEFT INTO R707, PROCEED TO MAQUARD, PROCEED AND TURN LEFT INTO R708 TO CLOCOLAN, TURN RIGHT INTO R26, PROCEED TO LADYBRAND, TURN LEFT INTO N8 PROCEED STRAIGHT INTO MASERU BORDER POST TAXI RANK DROP OFF AND LOAD.

RETURN BACK SAME ROUTE TO CARLETONVILLE

MAIN TAXI RANK.

- 7.1.1.5. CARLETONVILLE MAIN TAXI RANK (Origin), Lusikisiki Taxi Rank (Destination) -GPWRDM(CALLDTA)0206(10000M3001EN10124676)FROM CARLTONVILLE TAXI RANK LOAD, TURN RIGHT TO ANNAN ROAD AND PROCEED TO R500 PROCEED PASS FOCHVILLE, TURN LEFT TO SEBOKENG ROAD UNTIL T-JUNTION AND TURN RIGHT TO VANDEBIJL ROAD PROCEED TO FOUR WAY STOP AND TURN LEFT TO R54, PROCEED PASS VILIERS, TURN RIGHT TO N3, PROCEED PASS WADEN, HARRYSMITH, MOUNTROSE, ESCORT,MOOI RIVER TO HARWICK, TO PETERMARITZBURG, PROCEED TO SISULU STREET, TURN RIGHT TO R56 PASS RICHMOND, IXOPO, UMZIMKHULU, KORKSTAD PROCEED TO N2 AND TURN LEFT TO MAKUSHINI PROCEED INTO R61 TO BIZANA PASS FLAGSTAFF, PROCEED TO LUSIKISIKI OFF LOAD AND LOAD RANK. RETURN BACK THE SAME ROUTE.
- 7.1.1.6. CARLETONVILLE MAIN TAXI RANK (Origin), Umzimkhulu Taxi Rank (Destination) -GPWRDM(CALLDTA)0225(10000M20012T10124674)FROM CARLETONVILLE MAIN TAXI RANK LOAD, TURN LEFT INTO BLYVOOR ROAD PROCEED TURN LEFT INTO N12 PROCEED INTO N3 PASS VILLIERS TURN LEFT PASS HARRISMITH PASS VAN REENEN PASS ESCORT PASS MOOI RIVER PASS HOWICK PROCEED TO PIETERMARITZBURG INTO R56 TO UMZIMKHULU DROP OFF AND LOAD. AND BACK WITH R56 PROCEED TO IXOPO ENTER R612 THROUGH NYBROOK ENTER R617 TO BULWER AND BACK THE SAME ROUTE.
- 7.1.1.7. CARLETONVILLE MAIN TAXI RANK (Origin), Mount Frere (Destination) -GPEMM(CALLDTA)0201(10000M3100O310124675)FROM CARLETONVILLE TAXI RANK LOAD, TURN RIGHT TO ANNAN ROAD AND PROCEED STRAIGHT INTO R500 PROCEED STRAIGHT AND PASS FOCHVILLE, TURN LEFT TO SEBOKENG ROAD UNTIL T-JUNTION, TURN RIGHT TO VANDEBIJL ROAD PROCEED TO FOUR WAY STOP AND TURN LEFT TO R54, PROCEED PASS VILIERS, TURN RIGHT TO N3, PROCEED PASS WADEN, HARRYSMITH, MOUNTROSE, ESCORT, MOOI RIVER TO HARWICK, TURN LEFT AT T-JUNTION , TURN RIGHT TO R617, PASS BULWER, UNDERBURG, SWARTBERG TO KOKSTAD, PROCEED STRAIGHT TO N2, PASS MOUNT AYLIEFF, NTABANKULU TO MOUNT FRERE TAXI RANK OFF LOAD AND LOAD. RETURN BACK THE SAME ROUTE TO CARLETONVILLE MAIN TAXI RANK.
- 7.1.1.8. CARLETONVILLE MAIN TAXI RANK (Origin), Umtata Main Rank (Destination) -GPWRDM(CALLDTA)0207(10000M30014B10124667)FROM WEDELA MAIN TAXI RANK LOAD, TURN LEFT INTO BLYVOOR ROAD TURN RIGHT INTO N12 HIGH WAY TO POTCHESTROOM TURN LEFT INTO R501 TO VILJOENSKROON TURN RIGHT INTO R59 AND PROCEED TO BOTHAVILLE, TURN RIGHT INTO R30 VIA BOTHAVILLE, ELANDSRIDGE, ODENDAAL, WELKOM, THENUISSEN, BRANDFORT INTO N1 HIGHWAY IN BLOEMFONTEIN TURN LEFT INTO CHURCH STREET, TURN RIGHT INTO N6, PASS REDDERSBURG, SMITHFIELD, ROUXVILLE DROP OFF, ALIWAL NORTH DROP OFF, JAMESTOWN, QUEENSTOWN, TURN LEFT INTO R61, PASS QAMATA, COFIMVABA DROP OFF AND LOAD, TSOMO DROP AND LOAD, NGQAMAKWE DROP AND LOAD INTO N2 HIGH WAY THROUGH BUTTERWORTH DROP AND LOAD, IDUTYWA DROP AND LOAD, QUNU TO UMTATA MAIN TAXI RANK

ALTERNATIVELY ALIWAL NORTH TURN LEFT INTO R58 PASS LADY GREY PASS AND DROP OFF AT BARKLEY EAST AND PROCEED TO ELLIOT DROP OFF TURN RIGHT INTO R56 TURN LEFT INTO CALA ROAD TURN LEFT INTO ENGCOBO DRO OFF TURN LEFT INTO R61 THROUGH ENGCOBO PROCEED TO UMTATA MAIN TAXI RANK DROP OFF AND LOAD,

RETURN BACK THE SAME ROUTE.

7.1.1.9. CARLETONVILLE MAIN TAXI RANK (Origin), Ventersdorp Main Rank (Destination) -GPWRDM(CALLDTA)0212(10000M60011M10124668)FROM CARLTONVILLE TAXI RANK LOAD, PROCEED

STRAIGHT TO ONYX DRIVE.TURN LEFT TO ANNAN ROAD AND ENTER R501 TO POTCHEFSTROOM ROAD. TURN RIGHT AND CROSS THE RAILWAY LINE THROUGH WELVERDIEN TO R30 ROAD PROCEEDING TO KLERKSKRAAL. AT THE T-JUNCTION, TURN LEFT TO R47 TO VENTERSDORP AND TURN RIGHT TO DE LANGE STREET, PROCEED STRAIGHT INTO VENTERSDORP TAXI RANK OFF LOAD AND LOAD AND RETURN BACK THE SAME ROUTE

- 7.1.1.1 CARLETONVILLE MAIN TAXI RANK (Origin), Butterworth AA (Mnquma Rural) (Destination) -GPWRDM(CALLDTA)0205(10000M3202OR10124665)FROM WEDELA MAIN TAXI RANK LOAD, THROUGH MPONENG MINE TURN LEFT INTO N12 PROCEED TURN RIGHT INTO R500 PASS FOCHVILLE TO PARYS TURN RIGHT INTO BREE STREET INTO R721 VREDEFORD R721 KROONSTAD TURN LEFT INTO N1 PASS VENTERSBURG PASS WINBURG PROCEED TO BLOEMFONTEIN TURN LEFT INTO N6 REDERSBURG TO SMITHFIELD THROUGH ROUXVILLE THROUGH ALIWAL NORTH THROUGH JAMES TOWN THROUGH QUEENSTOWN, TURN RIGHT TO COFIMVABA, PASS TSOMO, MQANDULI, TURN LEFT TO BUTTERWORTH MAIN TAXI RANK OFF LOAD AND LOAD. RETURN BACK SAME ROUTE REVERSED ROUTES THROUGH TOWNS AND CITIES AND ROUTE PER
- AGREEMENT. 7.1.1.1 CARLETONVILLE MAIN TAXI RANK (Origin), King Williams Town NU (Amahlati Rural) (Destination) -GPWRDM(CALLDTA)0209(10000M3204KM10124666)FROM WEDELA MAIN TAXI RANK LOAD, THROUGH MPONENG MINE TURN LEFT INTO N12 PROCEED TURN RIGHT INTO R500 PASS FOCHVILLE TO PARYS TURN RIGHT INTO BREE STREET INTO R721 VREDEFORD R721 KROONSTAD TURN LEFT INTO N1 PASS
 - VENTERSBURG PASS WINBURG PROCEED TO BLOEMFONTEIN TURN LEFT INTO N6 REDERSBURG TO SMITHFIELD THROUGH ROUXVILLE THROUGH ALIWAL NORTH THROUGH JAMES TOWN THROUGH QUEENSTOWN DROP OFF PROCEED TO CATHCAT TO STURTERUHM AND TURN LEFT INTO R346 PROCEED TO KING WILLIAMS TOWN ENTER KING WILLIAMS TOWN MAIN TAXI RANK DROP OFF AND LOAD,

RETURN BACK THE SAME ROUTE.

7.1.1.1 CARLETONVILLE MAIN TAXI RANK (Origin), Matatiele Taxi Rank (Destination) -GPWRDM(CALLDTA)0202(10000M30012Z10124664)FROM CARLTONVILLE TAXI RANK LOAD, TURN RIGHT TO ANNAN ROAD AND PROCEED TO R500 PROCEED PASS FOCHVILLE, TURN LEFT TO SEBOKENG ROAD UNTIL T-JUNTION AND TURN RIGHT TO VANDEBIJL ROAD PROCEED TO FOUR WAY STOP AND TURN LEFT TO R54, PROCEED PASS VILIERS, TURN RIGHT TO N3, PROCEED PASS WADEN, HARRYSMITH, MOUNTROSE, ESCORT, MOOI RIVER TO HARWICK, TURN LEFT AT T- JUNTION , TURN RIGHT TO R617, PASS BULWER, UNDERBURG, SWARTBERG TO KOKSTAD AND TURN RIGHT TO R56 PASS CERDAVIWME TO MATATIELE MAIN TAXI RANK OFF AND LOAD.

RETURN THE SAME ROUTE TO CARLETONVILLE MAIN TAXI RANK.

1) AOGPGP0121502 2) MPHO BENNET DAVID MADUNA 3 7309025353085	 861 KHUTSONG TOWNSHIP, CARLETONVILLE, CARLETONVILLE, 2499 CARLETONVILLE LOCAL 	
3 7303023333003	AND LONG DISTANCE TAXI ASSOCIATION	
4) not available New OL	5) 1 x 15 (Seating)	
6)	Gazette Number: GPGWR274(NEW APPLICATIONS) (03 Apr 2017)	

7.1.) Proposed List of Routes

7.1.1.) Minibus taxi-type service

- 7.1.1.1. CARLETONVILLE MAIN TAXI RANK (Origin), Matatiele Taxi Rank (Destination) -GPWRDM(CALLDTA)0202(10000M30012Z10124664)FROM CARLTONVILLE TAXI RANK LOAD.TURN RIGHT TO ANNAN RÒAD AND PROCEED TO R500 PROCEED PASS FOCHVILLE, TURN LEFT TO SEBOKENG ROAD UNTIL T-JUNTION AND TURN RIGHT TO VANDEBIJL ROAD PROCEED TO FOUR WAY STOP AND TURN LEFT TO R54, PROCEED PASS VILIERS, TURN RIGHT TO N3, PROCEED PASS WADEN, HARRYSMITH, MOUNTROSE, ESCORT, MOOI RIVER TO HARWICK, TURN LEFT AT T- JUNTION , TURN RIGHT TO R617, PASS BULWER. UNDERBURG, SWARTBERG TO KOKSTAD AND TURN RIGHT TO R56 PASS CERDAVIWME TO MATATIELE MAIN TAXI RANK OFF AND LOAD RETURN THE SAME ROUTE TO CARLETONVILLE MAIN TAXI RANK.
- 7.1.1.2. CARLETONVILLE MAIN TAXI RANK (Origin), Butterworth AA (Mnquma Rural) (Destination) -GPWRDM(CALLDTA)0205(10000M3202OR10124665)FROM WEDELA MAIN TAXI RANK LOAD, THROUGH MPONENG MINE TURN LEFT INTO N12 PROCEED TURN RIGHT INTO R500 PASS FOCHVILLE TO PARYS TURN RIGHT INTO BREE STREET INTO R721 VREDEFORD R721 KROONSTAD TURN LEFT INTO N1 PASS VENTERSBURG PASS WINBURG PROCEED TO BLOEMFONTEIN TURN LEFT INTO N6 REDERSBURG TO SMITHFIELD THROUGH ROUXVILLE THROUGH ALIWAL NORTH THROUGH JAMES TOWN THROUGH QUEENSTOWN, TURN RIGHT TO COFIMVABA, PASS TSOMO, MQANDULI, TURN LEFT TO BUTTERWORTH MAIN TAXI RANK OFF LOAD AND LOAD.

RETURN BACK SAME ROUTE REVERSED ROUTES THROUGH TOWNS AND CITIES AND ROUTE PER AGREEMENT.

7.1.1.3. CARLETONVILLE MAIN TAXI RANK (Origin), King Williams Town NU (Amahlati Rural) (Destination) -GPWRDM(CALLDTA)0209(10000M3204KM10124666)FROM WEDELA MAIN TAXI RANK LOAD, THROUGH MPONENG MINE TURN LEFT INTO N12 PROCEED TURN RIGHT INTO R500 PASS FOCHVILLE TO PARYS TURN RIGHT INTO BREE STREET INTO R721 VREDEFORD R721 KROONSTAD TURN LEFT INTO N1 PASS VENTERSBURG PASS WINBURG PROCEED TO BLOEMFONTEIN TURN LEFT INTO N6 REDERSBURG TO SMITHFIELD THROUGH ROUXVILLE THROUGH ALIWAL NORTH THROUGH JAMES TOWN THROUGH QUEENSTOWN DROP OFF PROCEED TO CATHCAT TO STURTERUHM AND TURN LEFT INTO R346 PROCEED TO KING WILLIAMS TOWN ENTER KING WILLIAMS TOWN MAIN TAXI RANK DROP OFF AND LOAD,

RETURN BACK THE SAME ROUTE.

7.1.1.4. CARLETONVILLE MAIN TAXI RANK (Origin), Umtata Main Rank (Destination) -

GPWRDM(CALLDTA)0207(10000M30014B10124667)FROM WEDELA MAIN TAXI RANK LOAD, TURN LEFT INTO BLYVOOR ROAD TURN RIGHT INTO N12 HIGH WAY TO POTCHESTROOM TURN LEFT INTO R501 TO VILJOENSKROON TURN RIGHT INTO R59 AND PROCEED TO BOTHAVILLE, TURN RIGHT INTO R30 VIA BOTHAVILLE, ELANDSRIDGE, ODENDAAL, WELKOM, THENUISSEN, BRANDFORT INTO N1 HIGHWAY IN BLOEMFONTEIN TURN LEFT INTO CHURCH STREET, TURN RIGHT INTO N6, PASS REDDERSBURG, SMITHFIELD, ROUXVILLE DROP OFF, ALIWAL NORTH DROP OFF, JAMESTOWN, QUEENSTOWN, TURN LEFT INTO R61, PASS QAMATA, COFIMVABA DROP OFF AND LOAD, TSOMO DROP AND LOAD, NGQAMAKWE DROP AND LOAD INTO N2 HIGH WAY THROUGH BUTTERWORTH DROP AND LOAD, IDUTYWA DROP AND LOAD, QUNU TO UMTATA MAIN TAXI RANK

ALTERNATIVELY ALIWAL NORTH TURN LEFT INTO R58 PASS LADY GREY PASS AND DROP OFF AT BARKLEY EAST AND PROCEED TO ELLIOT DROP OFF TURN RIGHT INTO R56 TURN LEFT INTO CALA ROAD TURN LEFT INTO ENGCOBO DRO OFF TURN LEFT INTO R61 THROUGH ENGCOBO PROCEED TO UMTATA MAIN TAXI RANK DROP OFF AND LOAD,

RETURN BACK THE SAME ROUTE.

- 7.1.1.5. CARLETONVILLE MAIN TAXI RANK (Origin), Ventersdorp Main Rank (Destination) -GPWRDM(CALLDTA)0212(10000M60011M10124668)FROM CARLTONVILLE TAXI RANK LOAD, PROCEED STRAIGHT TO ONYX DRIVE, TURN LEFT TO ANNAN ROAD AND ENTER R501 TO POTCHEFSTROOM ROAD. TURN RIGHT AND CROSS THE RAILWAY LINE THROUGH WELVERDIEN TO R30 ROAD PROCEEDING TO KLERKSKRAAL. AT THE T-JUNCTION, TURN LEFT TO R47 TO VENTERSDORP AND TURN RIGHT TO DE LANGE STREET, PROCEED STRAIGHT INTO VENTERSDORP TAXI RANK OFF LOAD AND LOAD AND RETURN BACK THE SAME ROUTE
- 7.1.1.6. CARLETONVILLE MAIN TAXI RANK (Origin), Umzimkhulu Taxi Rank (Destination) -GPWRDM(CALLDTA)0225(10000M20012T10124674)FROM CARLETONVILLE MAIN TAXI RANK LOAD, TURN LEFT INTO BLYVOOR ROAD PROCEED TURN LEFT INTO N12 PROCEED INTO N3 PASS VILLIERS TURN LEFT PASS HARRISMITH PASS VAN REENEN PASS ESCORT PASS MOOI RIVER PASS HOWICK PROCEED TO PIETERMARITZBURG INTO R56 TO UMZIMKHULU DROP OFF AND LOAD. AND BACK WITH R56 PROCEED TO IXOPO ENTER R612 THROUGH NYBROOK ENTER R617 TO BULWER AND BACK THE SAME ROUTE.
- 7.1.1.7. CARLETONVILLE MAIN TAXI RANK (Origin), WESTERN DEEP MINE SHAFT 2,3,9 MINES (Destination) -GPWRDMCALLDTA0203(10000M1001IG00050843)CARLETONVILLE MAIN TAXI RANK, LOAD, TURN LEFT INTO OSMIUM STREET, TURN RIGHT INTO ANNAN ROAD, PROCEED TO CALTON JONES, OFFLOAD AND LOAD, PROCEED 007, OFFLOAD AND LOAD,PROCEED TO R500 TO LESLEY WILLIAM, OFFLOAD AND PICK UP, TURN RIGHT INTO WESTERN DEPP LEVEL BOOM GATE, PROCEED TO MINE SHAFTS 2,3,9 TAXI RANK, DROP OFF AND LOAD, RETURN THE SAME USING ROUTE
- 7.1.1.8. CARLETONVILLE MAIN TAXI RANK (Origin), ELANDSRAND MINE TEMPORARY TAXI RANK (Destination) -GPWRDMCALLDTA0222(10000M1001IH00050844)FROM CARLTONVILLE MAIN TAXI RANK, LOAD TURN RIGHT INTO OSMIUM STREET, TURN LEFT INTO RADIUM STREET, TURN RIGHT INTO KAOLIN STREET, ENTER DOLLOMITE STREET, PROCEED UNTIL T-JUNX, TURN RIGHT INTO POSCHEFSTROOM ROAD, PROCEED UNTILL BLYFOR MINE, PROCEED UNTIL ELANDRAND MINE BOOM GATE, PROCEED AND ENTER THE ELANDSRAND MINE TAXI RANK, DROP OFF AND LOAD, AND RETURN BACK THE SAME ROUTE.
- 7.1.1.9. KHUTSONG MAIN TAXI RANK (Origin), ELANDSRAND GOLD MINE TAXI RANK (Destination) -GPWRDMCALLDTA0223(1001II1001HC00050845)AFROM KHUTSONG TAXI RANK, LOAD, PROCEED STRAIGHT TO FOURWAY AND TURN LEFT INTO WONDERFONTEIN ROAD. AT THE T-JUNCTION, TURN RIGHT TO R500 ROAD, PROCEED OVER THE HIGH-WAY, PROCEED STRAIGHT TO ADA STREET, STRAIGHT TO CARBON STREET. AT THE ROBOT, TURN RIGHT TO ONYX DRIVE AND TURN LEFT INTO REDIUM STREET, AT T-JUNCTION, TURN RIGHT TO KAOLIN STREET, AT THE FOURWAY STOP TURN INTO DOLOMITE. PROCEED STRAIGHT TO T-JUNCTION, TURN RIGHT INTO POTCH & J-BURG ROAD, PROCEED AND TURN LEFT INTO BLYVOOR ROAD, PROCEED TO ELANDSRAND ROAD AND TURN LEFT TO ELANDSRAND GOLD MINE, DROP OFF AND LOAD, AND RETURN BACK SAME ROUTE TO KHUTSONG TAXI RANK.

- 7.1.1.1 CARLETONVILLE MAIN TAXI RANK (Origin), Mount Frere (Destination) -GPEMM(CALLDTA)0201(10000M3100O310124675)FROM CARLETONVILLE TAXI RANK LOAD, TURN RIGHT TO ANNAN ROAD AND PROCEED STRAIGHT INTO R500 PROCEED STRAIGHT AND PASS FOCHVILLE, TURN LEFT TO SEBOKENG ROAD UNTIL T-JUNTION, TURN RIGHT TO VANDEBIJL ROAD PROCEED TO FOUR WAY STOP AND TURN LEFT TO R54, PROCEED PASS VILIERS, TURN RIGHT TO N3, PROCEED PASS WADEN, HARRYSMITH, MOUNTROSE, ESCORT, MOOI RIVER TO HARWICK, TURN LEFT AT T-JUNTION , TURN RIGHT TO R617, PASS BULWER, UNDERBURG, SWARTBERG TO KOKSTAD, PROCEED STRAIGHT TO N2, PASS MOUNT AYLIEFF, NTABANKULU TO MOUNT FRERE TAXI RANK OFF LOAD AND LOAD. RETURN BACK THE SAME ROUTE TO CARLETONVILLE MAIN TAXI RANK.
- 7.1.1.1 CARLETONVILLE MAIN TAXI RANK (Origin), Lusikisiki Taxi Rank (Destination) -GPWRDM(CALLDTA)0206(10000M3001EN10124676)FROM CARLTONVILLE TAXI RANK LOAD, TURN RIGHT TO ANNAN ROAD AND PROCEED TO R500 PROCEED PASS FOCHVILLE, TURN LEFT TO SEBOKENG ROAD UNTIL T-JUNTION AND TURN RIGHT TO VANDEBIJL ROAD PROCEED TO FOUR WAY STOP AND TURN LEFT TO R54, PROCEED PASS VILIERS, TURN RIGHT TO N3, PROCEED PASS WADEN, HARRYSMITH, MOUNTROSE, ESCORT, MOOI RIVER TO HARWICK, TO PETERMARITZBURG, PROCEED TO SISULU STREET, TURN RIGHT TO R56 PASS RICHMOND, IXOPO, UMZIMKHULU, KORKSTAD PROCEED TO N2 AND TURN LEFT TO MAKUSHINI PROCEED INTO R61 TO BIZANA PASS FLAGSTAFF, PROCEED TO LUSIKISIKI OFF LOAD AND LOAD RANK. RETURN BACK THE SAME ROUTE.
- 7.1.1.1 CARLETONVILLE MAIN TAXI RANK (Origin), Maseru Bridge Taxi Rank(Ladybrand) (Destination) -GPWRDM(CALLDTA)0208(10000M7000VD10124784)FROM CARLETONVILLE MAIN TAXI RANK LOAD, TURN RIGHT INTO OXYN DRIVE, TURN RIGHT INTO ANNAN STREET, PROCEED AND JOIN R500, PROCEED STRAIGHT AND TURN LEFT INTO R50, PROCEED STRAIGHT AND TURN RIGHT INTO R553 PROCEED AND TURN LEFT INTO R57 TO HEILBRON, TURN LEFT INTO LANGMARK STREET, PROCEED STRAIGHT AND JOIN R57, TURN RIGHT INTO R707, PROCEED AND PASS LENDELY,ARLINGTON, PROCEED AND TURN RIGHT INTO N5, PASS THROUGH SENEKAL AND DROP OFF, PROCEED AND TURN LEFT INTO R707, PROCEED TO MAQUARD, PROCEED AND TURN LEFT INTO R708 TO CLOCOLAN, TURN RIGHT INTO R26, PROCEED TO LADYBRAND, TURN LEFT INTO N8 PROCEED STRAIGHT INTO MASERU BORDER POST TAXI RANK DROP OFF AND LOAD.

RETURN BACK SAME ROUTE TO CARLETONVILLE

MAIN TAXI RANK.

1) AOGPGP0121502 2) MPHO BENNET DAVID MADUNA		3) 861 KHUTSONG TOWNSHIP, CARLETONVILLE,	
6	7309025353085	CARLETONVILLE, 2499 CA	
		AND LONG DISTANCE TA	(I ASSOCIATION
not available	New OL	5) 1 x 15 (Seating)	
6)		Gazette Number: GPGWR27 (03 Apr 20	. ,

7.1.) Proposed List of Routes

7.1.1.) Minibus taxi-type service

7.1.1.1. CARLETONVILLE MAIN TAXI RANK (Origin), Maseru Bridge Taxi Rank(Ladybrand) (Destination) -GPWRDM(CALLDTA)0208(10000M7000VD10124784)FROM CARLETONVILLE MAIN TAXI RANK LOAD, TURN RIGHT INTO OXYN DRIVE, TURN RIGHT INTO ANNAN STREET, PROCEED AND JOIN R500, PROCEED STRAIGHT AND TURN LEFT INTO R50, PROCEED STRAIGHT AND TURN RIGHT INTO R553 PROCEED AND TURN LEFT INTO R57 TO HEILBRON, TURN LEFT INTO LANGMARK STREET, PROCEED STRAIGHT AND JOIN R57, TURN RIGHT INTO R707, PROCEED AND PASS LENDELY,ARLINGTON, PROCEED AND TURN RIGHT INTO N5, PASS THROUGH SENEKAL AND DROP OFF, PROCEED AND TURN LEFT INTO R707, PROCEED TO MAQUARD, PROCEED AND TURN LEFT INTO R708 TO CLOCOLAN, TURN RIGHT INTO R26, PROCEED TO LADYBRAND, TURN LEFT INTO N8 PROCEED STRAIGHT INTO MASERU BORDER POST TAXI RANK DROP OFF AND LOAD.

RETURN BACK SAME ROUTE TO CARLETONVILLE

MAIN TAXI RANK.

7.1.1.2. CARLETONVILLE MAIN TAXI RANK (Origin), Mount Frere (Destination) -

GPEMM(CALLDTA)0201(10000M3100O310124675)FROM CARLETONVILLE TAXI RANK LOAD, TURN RIGHT TO ANNAN ROAD AND PROCEED STRAIGHT INTO R500 PROCEED STRAIGHT AND PASS FOCHVILLE, TURN LEFT TO SEBOKENG ROAD UNTIL T-JUNTION, TURN RIGHT TO VANDEBIJL ROAD PROCEED TO FOUR WAY STOP AND TURN LEFT TO R54, PROCEED PASS VILIERS, TURN RIGHT TO N3, PROCEED PASS WADEN, HARRYSMITH, MOUNTROSE, ESCORT, MOOI RIVER TO HARWICK, TURN LEFT AT T-JUNTION , TURN RIGHT TO R617, PASS BULWER, UNDERBURG, SWARTBERG TO KOKSTAD, PROCEED STRAIGHT TO N2, PASS MOUNT AYLIEFF, NTABANKULU TO MOUNT FRERE TAXI RANK OFF LOAD AND LOAD.

RETURN BACK THE SAME ROUTE TO CARLETONVILLE MAIN TAXI RANK.

- 7.1.1.3. CARLETONVILLE MAIN TAXI RANK (Origin), Lusikisiki Taxi Rank (Destination) -GPWRDM(CALLDTA)0206(10000M3001EN10124676)FROM CARLTONVILLE TAXI RANK LOAD, TURN RIGHT TO ANNAN ROAD AND PROCEED TO R500 PROCEED PASS FOCHVILLE, TURN LEFT TO SEBOKENG ROAD UNTIL T-JUNTION AND TURN RIGHT TO VANDEBIJL ROAD PROCEED TO FOUR WAY STOP AND TURN LEFT TO R54, PROCEED PASS VILIERS, TURN RIGHT TO N3, PROCEED PASS WADEN, HARRYSMITH, MOUNTROSE, ESCORT, MOOI RIVER TO HARWICK, TO PETERMARITZBURG, PROCEED TO SISULU STREET, TURN RIGHT TO R56 PASS RICHMOND, IXOPO, UMZIMKHULU, KORKSTAD PROCEED TO N2 AND TURN LEFT TO MAKUSHINI PROCEED INTO R61 TO BIZANA PASS FLAGSTAFF, PROCEED TO LUSIKISIKI OFF LOAD AND LOAD RANK. RETURN BACK THE SAME ROUTE.
- 7.1.1.4. CARLETONVILLE MAIN TAXI RANK (Origin), Ventersdorp Main Rank (Destination) -GPWRDM(CALLDTA)0212(10000M60011M10124668)FROM CARLTONVILLE TAXI RANK LOAD, PROCEED STRAIGHT TO ONYX DRIVE, TURN LEFT TO ANNAN ROAD AND ENTER R501 TO POTCHEFSTROOM ROAD. TURN RIGHT AND CROSS THE RAILWAY LINE THROUGH WELVERDIEN TO R30 ROAD PROCEEDING TO KLERKSKRAAL. AT THE T-JUNCTION, TURN LEFT TO R47 TO VENTERSDORP AND TURN RIGHT TO DE LANGE STREET, PROCEED STRAIGHT INTO VENTERSDORP TAXI RANK OFF LOAD AND LOAD AND RETURN BACK THE SAME ROUTE
- 7.1.1.5. CARLETONVILLE MAIN TAXI RANK (Origin), Umzimkhulu Taxi Rank (Destination) -GPWRDM(CALLDTA)0225(10000M20012T10124674)FROM CARLETONVILLE MAIN TAXI RANK LOAD, TURN LEFT INTO BLYVOOR ROAD PROCEED TURN LEFT INTO N12 PROCEED INTO N3 PASS VILLIERS TURN LEFT PASS HARRISMITH PASS VAN REENEN PASS ESCORT PASS MOOI RIVER PASS HOWICK PROCEED TO PIETERMARITZBURG INTO R56 TO UMZIMKHULU DROP OFF AND LOAD. AND BACK WITH R56 PROCEED TO IXOPO ENTER R612 THROUGH NYBROOK ENTER R617 TO BULWER AND BACK THE SAME ROUTE.
- 7.1.1.6. CARLETONVILLE MAIN TAXI RANK (Origin), Matatiele Taxi Rank (Destination) -GPWRDM(CALLDTA)0202(10000M30012Z10124664)FROM CARLTONVILLE TAXI RANK LOAD,TURN RIGHT TO ANNAN ROAD AND PROCEED TO R500 PROCEED PASS FOCHVILLE, TURN LEFT TO SEBOKENG ROAD UNTIL T-JUNTION AND TURN RIGHT TO VANDEBIJL ROAD PROCEED TO FOUR WAY STOP AND TURN LEFT TO R54, PROCEED PASS VILIERS, TURN RIGHT TO N3, PROCEED PASS WADEN, HARRYSMITH, MOUNTROSE, ESCORT, MOOI RIVER TO HARWICK, TURN LEFT AT T- JUNTION ,TURN RIGHT TO R617, PASS BULWER, UNDERBURG,SWARTBERG TO KOKSTAD AND TURN RIGHT TO R56 PASS CERDAVIWME TO MATATIELE MAIN TAXI RANK OFF AND LOAD. RETURN THE SAME ROUTE TO CARLETONVILLE MAIN TAXI RANK.
- 7.1.1.7. CARLETONVILLE MAIN TAXI RANK (Origin), Butterworth AA (Mnquma Rural) (Destination) -GPWRDM(CALLDTA)0205(10000M3202OR10124665)FROM WEDELA MAIN TAXI RANK LOAD, THROUGH MPONENG MINE TURN LEFT INTO N12 PROCEED TURN RIGHT INTO R500 PASS FOCHVILLE TO PARYS TURN RIGHT INTO BREE STREET INTO R721 VREDEFORD R721 KROONSTAD TURN LEFT INTO N1 PASS VENTERSBURG PASS WINBURG PROCEED TO BLOEMFONTEIN TURN LEFT INTO N6 REDERSBURG TO SMITHFIELD THROUGH ROUXVILLE THROUGH ALIWAL NORTH THROUGH JAMES TOWN THROUGH QUEENSTOWN, TURN RIGHT TO COFIMVABA, PASS TSOMO, MQANDULI, TURN LEFT TO BUTTERWORTH MAIN TAXI RANK OFF LOAD AND LOAD. RETURN BACK SAME ROUTE REVERSED ROUTES THROUGH TOWNS AND CITIES AND ROUTE PER AGREEMENT.
- 7.1.1.8. CARLETONVILLE MAIN TAXI RANK (Origin), King Williams Town NU (Amahlati Rural) (Destination) -GPWRDM(CALLDTA)0209(10000M3204KM10124666)FROM WEDELA MAIN TAXI RANK LOAD, THROUGH MPONENG MINE TURN LEFT INTO N12 PROCEED TURN RIGHT INTO R500 PASS FOCHVILLE TO PARYS TURN RIGHT INTO BREE STREET INTO R721 VREDEFORD R721 KROONSTAD TURN LEFT INTO N1 PASS VENTERSBURG PASS WINBURG PROCEED TO BLOEMFONTEIN TURN LEFT INTO N6 REDERSBURG TO SMITHFIELD THROUGH ROUXVILLE THROUGH ALIWAL NORTH THROUGH JAMES TOWN THROUGH QUEENSTOWN DROP OFF PROCEED TO CATHCAT TO STURTERUHM AND TURN LEFT INTO R346 PROCEED TO KING WILLIAMS TOWN ENTER KING WILLIAMS TOWN MAIN TAXI RANK DROP OFF AND LOAD,

RETURN BACK THE SAME ROUTE.

7.1.1.9. CARLETONVILLE MAIN TAXI RANK (Origin), Umtata Main Rank (Destination) -

GPWRDM(CALLDTA)0207(10000M30014B10124667)FROM WEDELA MAIN TAXI RANK LOAD, TURN LEFT INTO BLYVOOR ROAD TURN RIGHT INTO N12 HIGH WAY TO POTCHESTROOM TURN LEFT INTO R501 TO VILJOENSKROON TURN RIGHT INTO R59 AND PROCEED TO BOTHAVILLE, TURN RIGHT INTO R30 VIA BOTHAVILLE, ELANDSRIDGE, ODENDAAL, WELKOM, THENUISSEN, BRANDFORT INTO N1 HIGHWAY IN BLOEMFONTEIN TURN LEFT INTO CHURCH STREET, TURN RIGHT INTO N6, PASS REDDERSBURG, SMITHFIELD, ROUXVILLE DROP OFF, ALIWAL NORTH DROP OFF, JAMESTOWN, QUEENSTOWN, TURN LEFT INTO R61, PASS QAMATA, COFIMVABA DROP OFF AND LOAD, TSOMO DROP AND LOAD, NGQAMAKWE DROP AND LOAD INTO N2 HIGH WAY THROUGH BUTTERWORTH DROP AND LOAD, IDUTYWA DROP AND LOAD, QUNU TO UMTATA MAIN TAXI RANK ALTERNATIVELY ALIWAL NORTH TURN LEFT INTO R58 PASS LADY GREY PASS AND DROP OFF AT BARKLEY EAST AND PROCEED TO ELLIOT DROP OFF TURN RIGHT INTO R56 TURN LEFT INTO CALA ROAD TURN LEFT INTO ENGCOBO DRO OFF TURN LEFT INTO R61 THROUGH ENGCOBO PROCEED TO UMTATA MAIN TAXI RANK DROP OFF AND LOAD, RETURN BACK THE SAME ROUTE.

7.1.1.1 CARLETONVILLE MAIN TAXI RANK (Origin), WESTERN DEEP MINE SHAFT 2,3,9 MINES (Destination) -GPWRDMCALLDTA0203(10000M1001IG00050843)CARLETONVILLE MAIN TAXI RANK, LOAD, TURN LEFT INTO OSMIUM STREET, TURN RIGHT INTO ANNAN ROAD, PROCEED TO CALTON JONES, OFFLOAD AND LOAD, PROCEED 007, OFFLOAD AND LOAD,PROCEED TO R500 TO LESLEY WILLIAM, OFFLOAD AND PICK UP, TURN RIGHT INTO WESTERN DEPP LEVEL BOOM GATE, PROCEED TO MINE SHAFTS 2,3,9 TAXI RANK, DROP OFF AND LOAD, RETURN THE SAME USING ROUTE

7.1.1.1 CARLETONVILLE MAIN TAXI RANK (Origin), ELANDSRAND MINE TEMPORARY TAXI RANK (Destination) -GPWRDMCALLDTA0222(10000M1001IH00050844)FROM CARLTONVILLE MAIN TAXI RANK, LOAD TURN RIGHT INTO OSMIUM STREET, TURN LEFT INTO RADIUM STREET, TURN RIGHT INTO KAOLIN STREET, ENTER DOLLOMITE STREET, PROCEED UNTIL T-JUNX, TURN RIGHT INTO POSCHEFSTROOM ROAD, PROCEED UNTILL BLYFOR MINE, PROCEED UNTIL ELANDRAND MINE BOOM GATE, PROCEED AND ENTER THE ELANDSRAND MINE TAXI RANK, DROP OFF AND LOAD, AND RETURN BACK THE SAME ROUTE.

7.1.1.1 KHUTSONG MAIN TAXI RANK (Origin), ELANDSRAND GOLD MINE TAXI RANK (Destination) -GPWRDMCALLDTA0223(1001II1001HC00050845)AFROM KHUTSONG TAXI RANK, LOAD, PROCEED STRAIGHT TO FOURWAY AND TURN LEFT INTO WONDERFONTEIN ROAD. AT THE T-JUNCTION, TURN RIGHT TO R500 ROAD, PROCEED OVER THE HIGH-WAY, PROCEED STRAIGHT TO ADA STREET, STRAIGHT TO CARBON STREET. AT THE ROBOT, TURN RIGHT TO ONYX DRIVE AND TURN LEFT INTO REDIUM STREET, AT T-JUNCTION, TURN RIGHT TO KAOLIN STREET, AT THE FOURWAY STOP TURN INTO DOLOMITE. PROCEED STRAIGHT TO T-JUNCTION, TURN RIGHT INTO POTCH & J-BURG ROAD, PROCEED AND TURN LEFT INTO BLYVOOR ROAD, PROCEED TO ELANDSRAND ROAD AND TURN LEFT TO ELANDSRAND GOLD MINE, DROP OFF AND LOAD, AND RETURN BACK SAME ROUTE TO KHUTSONG TAXI RANK.

1) AOGPGP0121502 2) MPHO BENNET DAVID MADUNA 7 7309025353085	3) 861 KHUTSONG TOWNSHIP, CARLETONVILLE, CARLETONVILLE, 2499 CARLETONVILLE LOCAL AND LONG DISTANCE TAXI ASSOCIATION
4) not available New OL6)	5) 1 x 15 (Seating) Gazette Number: GPGWR274(NEW APPLICATIONS) (03 Apr 2017)

7.1.) Proposed List of Routes

7.1.1.) Minibus taxi-type service

- 7.1.1.1. KHUTSONG MAIN TAXI RANK (Origin), ELANDSRAND GOLD MINE TAXI RANK (Destination) -GPWRDMCALLDTA0223(1001II1001HC00050845)AFROM KHUTSONG TAXI RANK, LOAD, PROCEED STRAIGHT TO FOURWAY AND TURN LEFT INTO WONDERFONTEIN ROAD. AT THE T-JUNCTION, TURN RIGHT TO R500 ROAD, PROCEED OVER THE HIGH-WAY, PROCEED STRAIGHT TO ADA STREET, STRAIGHT TO CARBON STREET. AT THE ROBOT, TURN RIGHT TO ONYX DRIVE AND TURN LEFT INTO REDIUM STREET, AT T-JUNCTION, TURN RIGHT TO KAOLIN STREET, AT THE FOURWAY STOP TURN INTO DOLOMITE. PROCEED STRAIGHT TO T-JUNCTION, TURN RIGHT INTO POTCH & J-BURG ROAD, PROCEED AND TURN LEFT INTO BLYVOOR ROAD, PROCEED TO ELANDSRAND ROAD AND TURN LEFT TO ELANDSRAND GOLD MINE, DROP OFF AND LOAD, AND RETURN BACK SAME ROUTE TO KHUTSONG TAXI RANK.
- 7.1.1.2. CARLETONVILLE MAIN TAXI RANK (Origin), WESTERN DEEP MINE SHAFT 2,3,9 MINES (Destination) -GPWRDMCALLDTA0203(10000M1001IG00050843)CARLETONVILLE MAIN TAXI RANK, LOAD, TURN LEFT INTO OSMIUM STREET, TURN RIGHT INTO ANNAN ROAD, PROCEED TO CALTON JONES, OFFLOAD AND LOAD, PROCEED 007, OFFLOAD AND LOAD,PROCEED TO R500 TO LESLEY WILLIAM, OFFLOAD AND PICK UP, TURN RIGHT INTO WESTERN DEPP LEVEL BOOM GATE, PROCEED TO MINE SHAFTS 2,3,9 TAXI RANK, DROP OFF AND LOAD, RETURN THE SAME USING ROUTE
- 7.1.1.3. CARLETONVILLE MAIN TAXI RANK (Origin), Umtata Main Rank (Destination) -GPWRDM(CALLDTA)0207(10000M30014B10124667)FROM WEDELA MAIN TAXI RANK LOAD, TURN LEFT INTO BLYVOOR ROAD TURN RIGHT INTO N12 HIGH WAY TO POTCHESTROOM TURN LEFT INTO R501 TO VILJOENSKROON TURN RIGHT INTO R59 AND PROCEED TO BOTHAVILLE, TURN RIGHT INTO R30 VIA BOTHAVILLE, ELANDSRIDGE, ODENDAAL, WELKOM, THENUISSEN, BRANDFORT INTO N1 HIGHWAY IN BLOEMFONTEIN TURN LEFT INTO CHURCH STREET, TURN RIGHT INTO N6, PASS REDDERSBURG,

SMITHFIELD, ROUXVILLE DROP OFF, ALIWAL NORTH DROP OFF, JAMESTOWN, QUEENSTOWN, TURN LEFT INTO R61, PASS QAMATA, COFIMVABA DROP OFF AND LOAD, TSOMO DROP AND LOAD, NGQAMAKWE DROP AND LOAD INTO N2 HIGH WAY THROUGH BUTTERWORTH DROP AND LOAD, IDUTYWA DROP AND LOAD, QUNU TO UMTATA MAIN TAXI RANK

ALTERNATIVELY ALIWAL NORTH TURN LEFT INTO R58 PASS LADY GREY PASS AND DROP OFF AT BARKLEY EAST AND PROCEED TO ELLIOT DROP OFF TURN RIGHT INTO R56 TURN LEFT INTO CALA ROAD TURN LEFT INTO ENGCOBO DRO OFF TURN LEFT INTO R61 THROUGH ENGCOBO PROCEED TO UMTATA MAIN TAXI RANK DROP OFF AND LOAD, RETURN BACK THE SAME ROUTE.

7.1.1.4. CARLETONVILLE MAIN TAXI RANK (Origin), Matatiele Taxi Rank (Destination) -

GPWRDM(CALLDTA)0202(10000M30012Z10124664)FROM CARLTONVILLE TAXI RANK LOAD,TURN RIGHT TO ANNAN ROAD AND PROCEED TO R500 PROCEED PASS FOCHVILLE, TURN LEFT TO SEBOKENG ROAD UNTIL T-JUNTION AND TURN RIGHT TO VANDEBIJL ROAD PROCEED TO FOUR WAY STOP AND TURN LEFT TO R54, PROCEED PASS VILIERS, TURN RIGHT TO N3, PROCEED PASS WADEN, HARRYSMITH, MOUNTROSE, ESCORT, MOOI RIVER TO HARWICK, TURN LEFT AT T- JUNTION ,TURN RIGHT TO R617, PASS BULWER, UNDERBURG,SWARTBERG TO KOKSTAD AND TURN RIGHT TO R56 PASS CERDAVIWME TO MATATIELE MAIN TAXI RANK OFF AND LOAD.

RETURN THE SAME ROUTE TO CARLETONVILLE MAIN TAXI RANK.

7.1.1.5. CARLETONVILLE MAIN TAXI RANK (Origin), King Williams Town NU (Amahlati Rural) (Destination) -GPWRDM(CALLDTA)0209(10000M3204KM10124666)FROM WEDELA MAIN TAXI RANK LOAD, THROUGH MPONENG MINE TURN LEFT INTO N12 PROCEED TURN RIGHT INTO R500 PASS FOCHVILLE TO PARYS TURN RIGHT INTO BREE STREET INTO R721 VREDEFORD R721 KROONSTAD TURN LEFT INTO N1 PASS VENTERSBURG PASS WINBURG PROCEED TO BLOEMFONTEIN TURN LEFT INTO N6 REDERSBURG TO SMITHFIELD THROUGH ROUXVILLE THROUGH ALIWAL NORTH THROUGH JAMES TOWN THROUGH QUEENSTOWN DROP OFF PROCEED TO CATHCAT TO STURTERUHM AND TURN LEFT INTO R346 PROCEED TO KING WILLIAMS TOWN ENTER KING WILLIAMS TOWN MAIN TAXI RANK DROP OFF AND LOAD,

RETURN BACK THE SAME ROUTE.

- 7.1.1.6. CARLETONVILLE MAIN TAXI RANK (Origin), Ventersdorp Main Rank (Destination) -GPWRDM(CALLDTA)0212(10000M60011M10124668)FROM CARLTONVILLE TAXI RANK LOAD, PROCEED STRAIGHT TO ONYX DRIVE, TURN LEFT TO ANNAN ROAD AND ENTER R501 TO POTCHEFSTROOM ROAD. TURN RIGHT AND CROSS THE RAILWAY LINE THROUGH WELVERDIEN TO R30 ROAD PROCEEDING TO KLERKSKRAAL. AT THE T-JUNCTION, TURN LEFT TO R47 TO VENTERSDORP AND TURN RIGHT TO DE LANGE STREET, PROCEED STRAIGHT INTO VENTERSDORP TAXI RANK OFF LOAD AND LOAD AND RETURN BACK THE SAME ROUTE
- 7.1.1.7. CARLETONVILLE MAIN TAXI RANK (Origin), Butterworth AA (Mnquma Rural) (Destination) -GPWRDM(CALLDTA)0205(10000M3202OR10124665)FROM WEDELA MAIN TAXI RANK LOAD, THROUGH MPONENG MINE TURN LEFT INTO N12 PROCEED TURN RIGHT INTO R500 PASS FOCHVILLE TO PARYS TURN RIGHT INTO BREE STREET INTO R721 VREDEFORD R721 KROONSTAD TURN LEFT INTO N1 PASS VENTERSBURG PASS WINBURG PROCEED TO BLOEMFONTEIN TURN LEFT INTO N6 REDERSBURG TO SMITHFIELD THROUGH ROUXVILLE THROUGH ALIWAL NORTH THROUGH JAMES TOWN THROUGH QUEENSTOWN, TURN RIGHT TO COFIMVABA, PASS TSOMO, MQANDULI, TURN LEFT TO BUTTERWORTH MAIN TAXI RANK OFF LOAD AND LOAD. RETURN BACK SAME ROUTE REVERSED ROUTES THROUGH TOWNS AND CITIES AND ROUTE PER AGREEMENT.
- 7.1.1.8. CARLETONVILLE MAIN TAXI RANK (Origin), ELANDSRAND MINE TEMPORARY TAXI RANK (Destination) -GPWRDMCALLDTA0222(10000M1001IH00050844)FROM CARLTONVILLE MAIN TAXI RANK, LOAD TURN RIGHT INTO OSMIUM STREET, TURN LEFT INTO RADIUM STREET, TURN RIGHT INTO KAOLIN STREET, ENTER DOLLOMITE STREET, PROCEED UNTIL T-JUNX, TURN RIGHT INTO POSCHEFSTROOM ROAD, PROCEED UNTILL BLYFOR MINE, PROCEED UNTIL ELANDRAND MINE BOOM GATE, PROCEED AND ENTER THE ELANDSRAND MINE TAXI RANK, DROP OFF AND LOAD, AND RETURN BACK THE SAME ROUTE.
- 7.1.1.9. CARLETONVILLE MAIN TAXI RANK (Origin), Umzimkhulu Taxi Rank (Destination) -GPWRDM(CALLDTA)0225(10000M20012T10124674)FROM CARLETONVILLE MAIN TAXI RANK LOAD, TURN LEFT INTO BLYVOOR ROAD PROCEED TURN LEFT INTO N12 PROCEED INTO N3 PASS VILLIERS TURN LEFT PASS HARRISMITH PASS VAN REENEN PASS ESCORT PASS MOOI RIVER PASS HOWICK PROCEED TO PIETERMARITZBURG INTO R56 TO UMZIMKHULU DROP OFF AND LOAD. AND BACK WITH R56 PROCEED TO IXOPO ENTER R612 THROUGH NYBROOK ENTER R617 TO BULWER AND BACK THE SAME ROUTE.
- 7.1.1.1 CARLETONVILLE MAIN TAXI RANK (Origin), Lusikisiki Taxi Rank (Destination) -GPWRDM(CALLDTA)0206(10000M3001EN10124676)FROM CARLTONVILLE TAXI RANK LOAD, TURN RIGHT TO ANNAN ROAD AND PROCEED TO R500 PROCEED PASS FOCHVILLE, TURN LEFT TO SEBOKENG ROAD UNTIL T-JUNTION AND TURN RIGHT TO VANDEBIJL ROAD PROCEED TO FOUR WAY STOP AND TURN LEFT TO R54,

PROCEED PASS VILIERS, TURN RIGHT TO N3, PROCEED PASS WADEN, HARRYSMITH, MOUNTROSE, ESCORT, MOOI RIVER TO HARWICK, TO PETERMARITZBURG, PROCEED TO SISULU STREET, TURN RIGHT TO R56 PASS RICHMOND, IXOPO, UMZIMKHULU, KORKSTAD PROCEED TO N2 AND TURN LEFT TO MAKUSHINI PROCEED INTO R61 TO BIZANA PASS FLAGSTAFF, PROCEED TO LUSIKISIKI OFF LOAD AND LOAD RANK. RETURN BACK THE SAME ROUTE.

- 7.1.1.1 CARLETONVILLE MAIN TAXI RANK (Origin), Mount Frere (Destination) -GPEMM(CALLDTA)0201(10000M3100O310124675)FROM CARLETONVILLE TAXI RANK LOAD, TURN RIGHT TO ANNAN ROAD AND PROCEED STRAIGHT INTO R500 PROCEED STRAIGHT AND PASS FOCHVILLE, TURN LEFT TO SEBOKENG ROAD UNTIL T-JUNTION, TURN RIGHT TO VANDEBIJL ROAD PROCEED TO FOUR WAY STOP AND TURN LEFT TO R54, PROCEED PASS VILIERS, TURN RIGHT TO N3, PROCEED PASS WADEN, HARRYSMITH, MOUNTROSE, ESCORT, MOOI RIVER TO HARWICK, TURN LEFT AT T-JUNTION , TURN RIGHT TO R617, PASS BULWER, UNDERBURG, SWARTBERG TO KOKSTAD, PROCEED STRAIGHT TO N2, PASS MOUNT AYLIEFF, NTABANKULU TO MOUNT FRERE TAXI RANK OFF LOAD AND LOAD. RETURN BACK THE SAME ROUTE TO CARLETONVILLE MAIN TAXI RANK.
- 7.1.1.1 CARLETONVILLE MAIN TAXI RANK (Origin), Maseru Bridge Taxi Rank(Ladybrand) (Destination) -GPWRDM(CALLDTA)0208(10000M7000VD10124784)FROM CARLETONVILLE MAIN TAXI RANK LOAD, TURN RIGHT INTO OXYN DRIVE, TURN RIGHT INTO ANNAN STREET, PROCEED AND JOIN R500, PROCEED STRAIGHT AND TURN LEFT INTO R50, PROCEED STRAIGHT AND TURN RIGHT INTO R553 PROCEED AND TURN LEFT INTO R57 TO HEILBRON, TURN LEFT INTO LANGMARK STREET, PROCEED STRAIGHT AND JOIN R57, TURN RIGHT INTO R707, PROCEED AND PASS LENDELY,ARLINGTON, PROCEED AND TURN RIGHT INTO N5, PASS THROUGH SENEKAL AND DROP OFF, PROCEED AND TURN LEFT INTO R707, PROCEED TO MAQUARD, PROCEED AND TURN LEFT INTO R708 TO CLOCOLAN, TURN RIGHT INTO R26, PROCEED TO LADYBRAND, TURN LEFT INTO N8 PROCEED STRAIGHT INTO MASERU BORDER POST TAXI RANK DROP OFF AND LOAD.

RETURN BACK SAME ROUTE TO CARLETONVILLE

MAIN TAXI RANK.

1) AOGPGP0121519 2) M.P MAINE 6810075569083 0	3) 21 RUBY STR., CARLTONVILLE, MERAFONG, 2499 CARLETONVILLE LOCAL AND LONG DISTANCE TAXI ASSOCIATION
 not available New OL 6) 	5) 1 x 15 (Seating) Gazette Number: GPGWR274(NEW APPLICATIONS) (03 Apr 2017)

- 7.1.) Proposed List of Routes
- 7.1.1.) Minibus taxi-type service
- 7.1.1.1. CARLETONVILLE MAIN TAXI RANK (Origin), Lusikisiki Taxi Rank (Destination) -
- GPWRDM(CALLDTA)0206(10000M3001EN10124676)FROM CARLTONVILLE TAXI RANK LOAD, TURN RIGHT TO ANNAN ROAD AND PROCEED TO R500 PROCEED PASS FOCHVILLE, TURN LEFT TO SEBOKENG ROAD UNTIL T-JUNTION AND TURN RIGHT TO VANDEBIJL ROAD PROCEED TO FOUR WAY STOP AND TURN LEFT TO R54, PROCEED PASS VILIERS, TURN RIGHT TO N3, PROCEED PASS WADEN, HARRYSMITH, MOUNTROSE, ESCORT,MOOI RIVER TO HARWICK, TO PETERMARITZBURG, PROCEED TO SISULU STREET, TURN RIGHT TO R56 PASS RICHMOND, IXOPO, UMZIMKHULU, KORKSTAD PROCEED TO N2 AND TURN LEFT TO MAKUSHINI PROCEED INTO R61 TO BIZANA PASS FLAGSTAFF, PROCEED TO LUSIKISIKI OFF LOAD AND LOAD RANK. RETURN BACK THE SAME ROUTE.
- 7.1.1.2. CARLETONVILLE MAIN TAXI RANK (Origin), Maseru Bridge Taxi Rank(Ladybrand) (Destination) -GPWRDM(CALLDTA)0208(10000M7000VD10124784)FROM CARLETONVILLE MAIN TAXI RANK LOAD, TURN RIGHT INTO OXYN DRIVE, TURN RIGHT INTO ANNAN STREET, PROCEED AND JOIN R500, PROCEED STRAIGHT AND TURN LEFT INTO R50, PROCEED STRAIGHT AND TURN RIGHT INTO R553 PROCEED AND TURN LEFT INTO R57 TO HEILBRON, TURN LEFT INTO LANGMARK STREET, PROCEED STRAIGHT AND JOIN R57, TURN RIGHT INTO R707, PROCEED AND PASS LENDELY,ARLINGTON, PROCEED AND TURN RIGHT INTO N5, PASS THROUGH SENEKAL AND DROP OFF, PROCEED AND TURN LEFT INTO R707, PROCEED TO MAQUARD, PROCEED AND TURN LEFT INTO R708 TO CLOCOLAN, TURN RIGHT INTO R26, PROCEED TO LADYBRAND, TURN LEFT INTO N8 PROCEED STRAIGHT INTO MASERU BORDER POST TAXI RANK DROP OFF AND LOAD.

RETURN BACK SAME ROUTE TO CARLETONVILLE

MAIN TAXI RANK.

7.1.1.3. CARLETONVILLE MAIN TAXI RANK (Origin), Umzimkhulu Taxi Rank (Destination) -GPWRDM(CALLDTA)0225(10000M20012T10124674)FROM CARLETONVILLE MAIN TAXI RANK LOAD, TURN LEFT INTO BLYVOOR ROAD PROCEED TURN LEFT INTO N12 PROCEED INTO N3 PASS VILLIERS TURN LEFT PASS HARRISMITH PASS VAN REENEN PASS ESCORT PASS MOOI RIVER PASS HOWICK PROCEED TO

PIETERMARITZBURG INTO R56 TO UMZIMKHULU DROP OFF AND LOAD. AND BACK WITH R56 PROCEED TO IXOPO ENTER R612 THROUGH NYBROOK ENTER R617 TO BULWER AND BACK THE SAME ROUTE.

7.1.1.4. CARLETONVILLE MAIN TAXI RANK (Origin), Mount Frere (Destination) -

GPEMM(CALLDTA)0201(10000M31000310124675)FROM CARLETONVILLE TAXI RANK LOAD, TURN RIGHT TO ANNAN ROAD AND PROCEED STRAIGHT INTO R500 PROCEED STRAIGHT AND PASS FOCHVILLE, TURN LEFT TO SEBOKENG ROAD UNTIL T-JUNTION, TURN RIGHT TO VANDEBIJL ROAD PROCEED TO FOUR WAY STOP AND TURN LEFT TO R54, PROCEED PASS VILIERS, TURN RIGHT TO N3, PROCEED PASS WADEN, HARRYSMITH, MOUNTROSE, ESCORT, MOOI RIVER TO HARWICK, TURN LEFT AT T-JUNTION , TURN RIGHT TO R617, PASS BULWER, UNDERBURG, SWARTBERG TO KOKSTAD, PROCEED STRAIGHT TO N2, PASS MOUNT AYLIEFF, NTABANKULU TO MOUNT FRERE TAXI RANK OFF LOAD AND LOAD. RETURN BACK THE SAME ROUTE TO CARLETONVILLE MAIN TAXI RANK.

- 7.1.1.5. CARLETONVILLE MAIN TAXI RANK (Origin), Butterworth AA (Mnquma Rural) (Destination) -GPWRDM(CALLDTA)0205(10000M3202OR10124665)FROM WEDELA MAIN TAXI RANK LOAD, THROUGH MPONENG MINE TURN LEFT INTO N12 PROCEED TURN RIGHT INTO R500 PASS FOCHVILLE TO PARYS TURN RIGHT INTO BREE STREET INTO R721 VREDEFORD R721 KROONSTAD TURN LEFT INTO N1 PASS VENTERSBURG PASS WINBURG PROCEED TO BLOEMFONTEIN TURN LEFT INTO N6 REDERSBURG TO SMITHFIELD THROUGH ROUXVILLE THROUGH ALIWAL NORTH THROUGH JAMES TOWN THROUGH QUEENSTOWN, TURN RIGHT TO COFIMVABA, PASS TSOMO, MQANDULI, TURN LEFT TO BUTTERWORTH MAIN TAXI RANK OFF LOAD AND LOAD. RETURN BACK SAME ROUTE REVERSED ROUTES THROUGH TOWNS AND CITIES AND ROUTE PER AGREEMENT.
- 7.1.1.6. CARLETONVILLE MAIN TAXI RANK (Origin), King Williams Town NU (Amahlati Rural) (Destination) -GPWRDM(CALLDTA)0209(10000M3204KM10124666)FROM WEDELA MAIN TAXI RANK LOAD, THROUGH MPONENG MINE TURN LEFT INTO N12 PROCEED TURN RIGHT INTO R500 PASS FOCHVILLE TO PARYS TURN RIGHT INTO BREE STREET INTO R721 VREDEFORD R721 KROONSTAD TURN LEFT INTO N1 PASS VENTERSBURG PASS WINBURG PROCEED TO BLOEMFONTEIN TURN LEFT INTO N6 REDERSBURG TO SMITHFIELD THROUGH ROUXVILLE THROUGH ALIWAL NORTH THROUGH JAMES TOWN THROUGH QUEENSTOWN DROP OFF PROCEED TO CATHCAT TO STURTERUHM AND TURN LEFT INTO R346 PROCEED TO KING WILLIAMS TOWN ENTER KING WILLIAMS TOWN MAIN TAXI RANK DROP OFF AND LOAD,

RETURN BACK THE SAME ROUTE.

7.1.1.7. CARLETONVILLE MAIN TAXI RANK (Origin), Matatiele Taxi Rank (Destination) -GPWRDM(CALLDTA)0202(10000M30012Z10124664)FROM CARLTONVILLE TAXI RANK LOAD,TURN RIGHT TO ANNAN ROAD AND PROCEED TO R500 PROCEED PASS FOCHVILLE, TURN LEFT TO SEBOKENG ROAD UNTIL T-JUNTION AND TURN RIGHT TO VANDEBIJL ROAD PROCEED TO FOUR WAY STOP AND TURN LEFT TO R54, PROCEED PASS VILIERS, TURN RIGHT TO N3, PROCEED PASS WADEN, HARRYSMITH, MOUNTROSE, ESCORT, MOOI RIVER TO HARWICK, TURN LEFT AT T- JUNTION ,TURN RIGHT TO R617, PASS BULWER, UNDERBURG,SWARTBERG TO KOKSTAD AND TURN RIGHT TO R56 PASS CERDAVIWME TO MATATIELE MAIN TAXI RANK OFF AND LOAD. RETURN THE SAME ROUTE TO CARLETONVILLE MAIN TAXI RANK.

7.1.1.8. CARLETONVILLE MAIN TAXI RANK (Origin), Umtata Main Rank (Destination) -GPWRDM(CALLDTA)0207(10000M30014B10124667)FROM WEDELA MAIN TAXI RANK LOAD, TURN LEFT INTO BLYVOOR ROAD TURN RIGHT INTO N12 HIGH WAY TO POTCHESTROOM TURN LEFT INTO R501 TO VILJOENSKROON TURN RIGHT INTO R59 AND PROCEED TO BOTHAVILLE, TURN RIGHT INTO R30 VIA

BOTHAVILLE, ELANDSRIDGE, ODENDAAL, WELKOM, THENUISSEN, BRANDFORT INTO N1 HIGHWAY IN BLOEMFONTEIN TURN LEFT INTO CHURCH STREET, TURN RIGHT INTO N6, PASS REDDERSBURG, SMITHFIELD, ROUXVILLE DROP OFF, ALIWAL NORTH DROP OFF, JAMESTOWN, QUEENSTOWN, TURN LEFT INTO R61, PASS QAMATA, COFIMVABA DROP OFF AND LOAD, TSOMO DROP AND LOAD, NGQAMAKWE DROP AND LOAD INTO N2 HIGH WAY THROUGH BUTTERWORTH DROP AND LOAD, IDUTYWA DROP AND LOAD, QUNU TO UMTATA MAIN TAXI RANK

ALTERNATIVELY ALIWAL NORTH TURN LEFT INTO R58 PASS LADY GREY PASS AND DROP OFF AT BARKLEY EAST AND PROCEED TO ELLIOT DROP OFF TURN RIGHT INTO R56 TURN LEFT INTO CALA ROAD TURN LEFT INTO ENGCOBO DRO OFF TURN LEFT INTO R61 THROUGH ENGCOBO PROCEED TO UMTATA MAIN TAXI RANK DROP OFF AND LOAD, RETURN BACK THE SAME ROUTE.

7.1.1.9. CARLETONVILLE MAIN TAXI RANK (Origin), Ventersdorp Main Rank (Destination) -GPWRDM(CALLDTA)0212(10000M60011M10124668)FROM CARLTONVILLE TAXI RANK LOAD, PROCEED STRAIGHT TO ONYX DRIVE, TURN LEFT TO ANNAN ROAD AND ENTER R501 TO POTCHEFSTROOM ROAD. TURN RIGHT AND CROSS THE RAILWAY LINE THROUGH WELVERDIEN TO R30 ROAD PROCEEDING TO KLERKSKRAAL. AT THE T-JUNCTION, TURN LEFT TO R47 TO VENTERSDORP AND TURN RIGHT TO DE LANGE STREET, PROCEED STRAIGHT INTO VENTERSDORP TAXI RANK OFF LOAD AND LOAD AND RETURN BACK THE SAME ROUTE

- 7.1.1.1 CARLETONVILLE MAIN TAXI RANK (Origin), WESTERN DEEP MINE SHAFT 2,3,9 MINES (Destination) -GPWRDMCALLDTA0203(10000M1001IG00050843)CARLETONVILLE MAIN TAXI RANK, LOAD, TURN LEFT INTO OSMIUM STREET, TURN RIGHT INTO ANNAN ROAD, PROCEED TO CALTON JONES, OFFLOAD AND LOAD, PROCEED 007, OFFLOAD AND LOAD,PROCEED TO R500 TO LESLEY WILLIAM, OFFLOAD AND PICK UP, TURN RIGHT INTO WESTERN DEPP LEVEL BOOM GATE, PROCEED TO MINE SHAFTS 2,3,9 TAXI RANK, DROP OFF AND LOAD, RETURN THE SAME USING ROUTE
- 7.1.1.1 CARLETONVILLE MAIN TAXI RANK (Origin), ELANDSRAND MINE TEMPORARY TAXI RANK (Destination) -GPWRDMCALLDTA0222(10000M1001IH00050844)FROM CARLTONVILLE MAIN TAXI RANK, LOAD TURN RIGHT INTO OSMIUM STREET, TURN LEFT INTO RADIUM STREET, TURN RIGHT INTO KAOLIN STREET, ENTER DOLLOMITE STREET, PROCEED UNTIL T-JUNX, TURN RIGHT INTO POSCHEFSTROOM ROAD, PROCEED UNTILL BLYFOR MINE, PROCEED UNTIL ELANDRAND MINE BOOM GATE, PROCEED AND ENTER THE ELANDSRAND MINE TAXI RANK, DROP OFF AND LOAD, AND RETURN BACK THE SAME ROUTE.

7.1.1.1 KHUTSONG MAIN TAXI RANK (Origin), ELANDSRAND GOLD MINE TAXI RANK (Destination) -GPWRDMCALLDTA0223(1001II1001HC00050845)AFROM KHUTSONG TAXI RANK, LOAD, PROCEED STRAIGHT TO FOURWAY AND TURN LEFT INTO WONDERFONTEIN ROAD. AT THE T-JUNCTION, TURN RIGHT TO R500 ROAD, PROCEED OVER THE HIGH-WAY, PROCEED STRAIGHT TO ADA STREET, STRAIGHT TO CARBON STREET. AT THE ROBOT, TURN RIGHT TO ONYX DRIVE AND TURN LEFT INTO REDIUM STREET, AT T-JUNCTION, TURN RIGHT TO KAOLIN STREET, AT THE FOURWAY STOP TURN INTO DOLOMITE. PROCEED STRAIGHT TO T-JUNCTION, TURN RIGHT INTO POTCH & J-BURG ROAD, PROCEED AND TURN LEFT INTO BLYVOOR ROAD, PROCEED TO ELANDSRAND ROAD AND TURN LEFT TO ELANDSRAND GOLD MINE, DROP OFF AND LOAD, AND RETURN BACK SAME ROUTE TO KHUTSONG TAXI RANK.

1) AOGPGP0121521 2) B MBUYISA 5905265599089

4) not available New OL

6)

3

 3) G1 - 3 NGUNI HOSTEL, VOSLOORUS, BOKSBURG, 1475 Vosloorus & Boksburg District Taxi Association
 5) 1 x 15 (Seating)
 Gazette Number: GPGWR274(NEW APPLICATIONS) (03 Apr 2017)

- 7.1.) Proposed List of Routes
- 7.1.1.) Minibus taxi-type service
- 7.1.1.1 VOSLOORUS TRANSFER TAXI RANK (Origin), JOHANNESBURG JACK MINCER TAXI RANK (Destination) -GPEMM(VBDTA)3101(10010V1001YI10057213)FROM VOSLOORUS TRANSFER TAXI RANK LOAD, PROCEED STRAIGHT INTO N3, PROCEED STRAIGHT INTO M2 WEST PROCEED OFF RAMP LEFT INTO CLEVELAND DROP OFF, RETURN BACK TO M2 WEST OFF RAMP LEFT INTO BENROSE DROP OFF, RETURN BACK TO M2 WEST PROCEED STRAIGHT AND OFF RAMP INTO JOE SLOVO DRIVE PROCEED AND TURN LEFT INTO MOSELEY STREET DROP OFF TURN RIGHT INTO END STREET DROP OFF, TURN LEFT INTO JEPPE STREET DROP OFF PROCEED STRAIGHT AND TURN RIGHT INTO KRUIS STREET DROP OFF, TURN RIGHT INTO BREE STREET DROP OFF AND TURN LEFT INTO WANDERERS STREET DROP OFF, TURN RIGHT INTO PLEIN STREET DROP OFF PROCEED STRAIGHT INTO JOHANNESBURG JACK MINCER TAXI RANK DROP OFF AND LOAD. IN RETURN TURN RIGHT INTO PLEIN STREET, TURN RIGHT INTO BANKET STREET, TURN LEFT INTO BREE STREET, TURN LEFT INTO END STREET, TURN RIGHT INTO BANKET STREET, TURN LEFT INTO BREE STREET, TURN LEFT INTO END STREET, TURN RIGHT INTO BANKET STREET, TURN LEFT INTO BREE STREET, TURN LEFT INTO END STREET, TURN RIGHT INTO BANKET STREET, TURN RIGHT INTO SIVERWRIGHT AVENUE M2 EAST, RETURN BACK THE SAME ROUTE TO VOSLOORUS TRANSFER TAXI RANK.
- 7.1.1.2. VOSLOORUS TRANSFER TAXI RANK (Origin), JOHANNESBURG JACK MINCER TAXI RANK (Destination) -GPEMM(VBDTA)3101A1(10010V1001YI10057214)FROM VOSLOORUS TRANSFER TAXI RANK LOAD, PROCEED STRAIGHT INTO N3, PROCEED STRAIGHT INTO M2 WEST PROCEED OFF RAMP LEFT INTO CLEVELAND DROP OFF, RETURN BACK TO M2 WEST OFF RAMP LEFT INTO BENROSE DROP OFF, RETURN BACK TO M2 WEST PROCEED STRAIGHT AND OFF RAMP LEFT INTO JOE SLOVO DRIVE PROCEED AND TURN LEFT INTO ANDERSON STREET DROP OFF, TURN RIGHT INTO TROYE STREET DROP OFF, TURN LEFT INTO JEPPE STREET DROP OFF, TURN RIGHT INTO KRUIS STREET DROP OFF, TURN RIGHT INTO BREE STREET DROP OFF AND TURN LEFT INTO WANDERERS STREET DROP OFF, TURN RIGHT INTO BREE STREET DROP OFF PROCEED STRAIGHT INTO VANDERERS STREET DROP OFF, TURN RIGHT INTO PLEIN STREET DROP OFF PROCEED STRAIGHT INTO PLEIN STREET, TURN RIGHT INTO BANKET STREET, TURN LEFT INTO BREE STREET, TURN LEFT INTO PLEIN STREET, TURN RIGHT INTO BANKET STREET, TURN LEFT INTO BREE STREET, TURN LEFT INTO PLEIN STREET, TURN RIGHT INTO BANKET STREET, TURN LEFT INTO BREE STREET, TURN LEFT INTO PLEIN STREET, TURN RIGHT INTO BANKET STREET, TURN RIGHT INTO BREE STREET, TURN LEFT INTO PLEIN STREET, TURN RIGHT INTO BANKET STREET, TURN RIGHT INTO SIVERWRIGHT AVENUE M2 EAST, RETURN BACK THE SAME ROUTE TO VOSLOORUS TRANSFER TAXI RANK.
- 7.1.1.3. Vosloorus Taxi Rank (Origin), JOHANNESBURG JACK MINCER TAXI RANK (Destination) -GPEMM(VBDTA)3102(10017V1001YI10057215)FROM VOSLOORUS SEBENZA TAXI RANK LOAD, TURN RIGHT INTO SAM SEKOATI STREET, TURN RIGHT INTO BARRY MARIAS STREET AND TURN LEFT INTO N3 , PROCEED STRAIGHT INTO M2 WEST PROCEED OFF RAMP LEFT INTO CLEVELAND DROP OFF, RETURN BACK TO M2 WEST OFF RAMP LEFT INTO BENROSE DROP OFF, RETURN BACK TO M2 WEST PROCEED STRAIGHT AND OFF RAMP LEFT INTO JOE SLOVO DRIVE PROCEED AND TURN LEFT INTO MOSELEY STREET DROP OFF TURN

RIGHT INTO END STREET DROP OFF, TURN LEFT INTO JEPPE STREET DROP OFF PROCEED STRAIGHT AND TURN RIGHT INTO KRUIS STREET DROP OFF, TURN RIGHT INTO BREE STREET DROP OFF AND TURN LEFT INTO WANDERERS STREET DROP OFF, TURN RIGHT INTO PLEIN STREET DROP OFF PROCEED STRAIGHT INTO JOHANNESBURG JACK MINCER TAXI RANK DROP OFF AND LOAD.

IN RETURN TURN RIGHT INTO PLEIN STREET, TURN RIGHT INTO BANKET STREET, TURN LEFT INTO BREE STREET, TURN LEFT INTO END STREET, TURN RIGHT INTO ROCKEY STREET, TURN RIGHT INTO SIVERWRIGHT AVENUE M2 EAST, RETURN BACK THE SAME ROUTE TO VOSLOORUS TRANSFER TAXI RANK.

7.1.1.4. Vosloorus Taxi Rank (Origin), JOHANNESBURG JACK MINCER TAXI RANK (Destination) -GPEMM(VBDTA)3102A1(10017V1001YI10057216)FROM SEBENZA TAXI RANK LOAD, TURN RIGHT INTO SAM SEKOATI STREET, TURN RIGHT INTO BARRY MARIAS STREET AND TURN LEFT INTO N3 , PROCEED STRAIGHT INTO M2 WEST PROCEED OFF RAMP LEFT INTO CLEVELAND DROP OFF, RETURN BACK TO M2 WEST OFF RAMP LEFT INTO BENROSE DROP OFF, RETURN BACK TO M2 WEST PROCEED STRAIGHT AND OFF RAMP LEFT INTO JOE SLOVO DRIVE PROCEED AND TURN LEFT INTO ANDERSON STREET DROP OFF, TURN RIGHT INTO TROYE STREET DROP OFF, TURN LEFT INTO JEPPE STREET DROP OFF, TURN RIGHT INTO KRUIS STREET DROP OFF, TURN RIGHT INTO BREE STREET DROP OFF AND TURN LEFT INTO WANDERERS STREET DROP OFF, TURN RIGHT INTO PLEIN STREET DROP OFF PROCEED STRAIGHT INTO JOHANNESBURG JACK MINCER TAXI RANK DROP OFF AND LOAD. IN RETURN TURN RIGHT INTO PLEIN STREET, TURN RIGHT INTO BANKET STREET, TURN LEFT INTO BREE

IN RETURN TURN RIGHT INTO PLEIN STREET, TURN RIGHT INTO BANKET STREET, TURN LEFT INTO BREE STREET, TURN LEFT INTO END STREET, TURN RIGHT INTO ROCKEY STREET, TURN RIGHT INTO SIVERWRIGHT AVENUE M2 EAST, RETURN BACK THE SAME ROUTE TO VOSLOORUS TRANSFER TAXI RANK.

- 7.1.1.5. VOSLOORUS CORNER MZUKUZA STREET & KUSASA STREET TEMPORARY ALLOCATED TAXI RANK (Origin), JOHANNESBURG JACK MINCER TAXI RANK (Destination) - GPEMM(VBDTA)3103(10022N1001Y110057217)FROM VOSLOORUS CORNER MZUKUZA STREET & KUSASA STREET TEMPORARY ALLOCATED TAXI RANK LOAD, TURN LEFT INTO KUSASA STREET, TURN RIGHT INTO NGUZA STREET, OR PROCEED AND JOIN SAM SEKOATI AVENUE, TURN LEFT SITHOHIMELA STREET, TURN RIGHT INTO SAM SEKOATI AVENUE, TURN RIGHT INTO BARRY MARIAS STREET AND TURN LEFT INTO N3 , PROCEED STRAIGHT INTO M2 WEST PROCEED OFF RAMP LEFT INTO CLEVELAND DROP OFF, RETURN BACK TO M2 WEST OFF RAMP LEFT INTO BENROSE DROP OFF, RETURN BACK TO M2 WEST PROCEED STRAIGHT AND OFF RAMP LEFT INTO JOE SLOVO DRIVE PROCEED AND TURN LEFT INTO ANDERSON STREET DROP OFF, TURN RIGHT INTO TROYE STREET DROP OFF, TURN LEFT INTO JEPPE STREET DROP OFF, TURN RIGHT INTO KUIS STREET DROP OFF, TURN RIGHT INTO BREE STREET DROP OFF AND TURN LEFT INTO WANDERERS STREET DROP OFF, TURN RIGHT INTO PLEIN STREET DROP OFF PROCEED STRAIGHT INTO JOHANNESBURG JACK MINCER TAXI RANK DROP OFF AND LOAD. IN RETURN TURN RIGHT INTO PLEIN STREET, TURN RIGHT INTO BANKET STREET, TURN LEFT INTO BREE STREET, TURN LEFT INTO PLEIN STREET, TURN RIGHT INTO BANKET STREET, TURN LEFT INTO BREE STREET, TURN LEFT INTO PLEIN STREET, TURN RIGHT INTO BANKET STREET, TURN LEFT INTO BREE STREET, TURN LEFT INTO PLEIN STREET, TURN RIGHT INTO BANKET STREET, TURN LEFT INTO BREE STREET, TURN LEFT INTO END STREET, TURN RIGHT INTO ROCKEY STREET, TURN RIGHT INTO SIVERWRIGHT AVENUE M2 EAST, RETURN BACK THE SAME ROUTE TO VOSLOORUS CORNER MZUKUZA STREET & KUSASA STREET TEMPORARY ALLOCATED TAXI RANK.
- 7.1.1.6. VOSLOORUS CORNER MZUKUZA STREET & KUSASA STREET TEMPORARY ALLOCATED TAXI RANK (Origin), JOHANNESBURG JACK MINCER TAXI RANK (Destination) - GPEMM(VBDTA)3103A1(10022N1001YI10057218)FROM VOSLOORUS CORNER MZUKUZA STREET & KUSASA STREET TEMPORARY ALLOCATED TAXI RANK LOAD, TURN LEFT INTO KUSASA STREET, TURN RIGHT INTO NGUZA STREET, OR PROCEED STRAIGHT AND JOIN SAM SEKOATI AVENUE, TURN LEFT INTO SITHOHIMELA STREET, TURN RIGHT INTO SAM SEKOATI AVENUE, TURN RIGHT INTO BARRY MARIAS STREET AND TURN LEFT INTO N3, PROCEED STRAIGHT INTO M2 WEST PROCEED OFF RAMP LEFT INTO CLEVELAND DROP OFF, RETURN BACK TO M2 WEST OFF RAMP LEFT INTO BENROSE DROP OFF, RETURN BACK TO M2 WEST PROCEED STRAIGHT AND OFF RAMP LEFT INTO JOE SLOVO DRIVE PROCEED AND TURN LEFT, PROCEED STRAIGHT AND OFF RAMP LEFT INTO JOE SLOVO DRIVE PROCEED AND TURN LEFT, PROCEED STRAIGHT AND OFF RAMP LEFT INTO JOE SLOVO DRIVE PROCEED AND TURN LEFT INTO MOSELEY STREET DROP OFF TURN RIGHT INTO END STREET DROP OFF, TURN LEFT INTO JEPPE STREET DROP OFF PROCEED STRAIGHT AND TURN RIGHT INTO KRUIS STREET DROP OFF, TURN RIGHT INTO BREE STREET DROP OFF AND TURN LEFT INTO WANDERERS STREET DROP OFF, TURN RIGHT INTO PLEIN STREET DROP OFF PROCEED STRAIGHT INTO JOHANNESBURG JACK MINCER TAXI RANK DROP OFF AND LOAD.

IN RETURN TURN RIGHT INTO PLEIN STREET, TURN RIGHT INTO BANKET STREET, TURN LEFT INTO BREE STREET, TURN LEFT INTO END STREET, TURN RIGHT INTO ROCKEY STREET, TURN RIGHT INTO SIVERWRIGHT AVENUE M2 EAST, RETURN BACK THE SAME ROUTE TO VOSLOORUS TRANSFER TAXI RANK.

7.1.1.7. VOSLOORUS LESEDI TAXI RANK (Origin), JOHANNESBURG JACK MINCER TAXI RANK (Destination) -GPEMM(VBDTA)3104(1002201001YI10057219)FROM VOSLOORUS LESEDI TAXI RANK LOAD, TURN RIGHT INTO MC BOTHA STREET, TURN LEFT INTO MOAGI STREET PROCEED AND JOIN T.P SILUMA DRIVE AND TURN RIGHT INTO BRICKFIELD ROAD AND TURN LEFT INTO N3 WEST PROCEED STRAIGHT INTO M2 WEST PROCEED OFF RAMP LEFT INTO CLEVELAND DROP OFF, RETURN BACK TO M2 WEST OFF RAMP LEFT INTO BENROSE DROP OFF, RETURN BACK TO M2 WEST PROCEED STRAIGHT AND OFF RAMP LEFT INTO JOE SLOVO DRIVE PROCEED AND TURN LEFT, PROCEED STRAIGHT AND OFF RAMP LEFT INTO JOE SLOVO DRIVE PROCEED AND TURN LEFT, PROCEED STRAIGHT AND OFF RAMP LEFT INTO JOE SLOVO DRIVE PROCEED AND TURN LEFT INTO MOSELEY STREET DROP OFF TURN RIGHT INTO END STREET DROP OFF, TURN LEFT INTO JEPPE STREET DROP OFF PROCEED STRAIGHT AND TURN RIGHT INTO KRUIS STREET DROP OFF, TURN RIGHT INTO BREE STREET DROP OFF AND TURN LEFT INTO WANDERERS STREET DROP OFF, TURN RIGHT INTO PLEIN STREET DROP OFF PROCEED STRAIGHT INTO JOHANNESBURG JACK MINCER TAXI RANK DROP OFF AND LOAD.

IN RETURN TURN RIGHT INTO PLEIN STREET, TURN RIGHT INTO BANKET STREET, TURN LEFT INTO BREE

STREET, TURN LEFT INTO END STREET, TURN RIGHT INTO ROCKEY STREET, TURN RIGHT INTO SIVERWRIGHT AVENUE M2 EAST, RETURN BACK THE SAME ROUTE TO VOSLOORUS LESEDI TAXI RANK.

7.1.1.8. VOSLOORUS LESEDI TAXI RANK (Origin), JOHANNESBURG JACK MINCER TAXI RANK (Destination) -GPEMM(VBDTA)3104A1(1002201001YI10057220)FROM VOSLOORUS LESEDI TAXI RANK LOAD, TURN RIGHT INTO MC BOTHA STREET, TURN LEFT INTO MOAGI STREET PROCEED AND JOIN T.P SILUMA DRIVE AND TURN RIGHT INTO BRICKFIELD ROAD AND TURN LEFT INTO N3 WEST PROCEED STRAIGHT INTO M2 WEST PROCEED OFF RAMP LEFT INTO CLEVELAND DROP OFF, RETURN BACK TO M2 WEST OFF RAMP LEFT INTO BENROSE DROP OFF, RETURN BACK TO M2 WEST PROCEED STRAIGHT AND OFF RAMP LEFT INTO JOE SLOVO DRIVE PROCEED AND TURN LEFT, PROCEED STRAIGHT AND OFF RAMP LEFT INTO JOE SLOVO DRIVE PROCEED AND TURN LEFT, PROCEED STRAIGHT AND OFF RAMP LEFT INTO JOE SLOVO DRIVE PROCEED AND TURN LEFT, PROCEED STRAIGHT AND OFF RAMP LEFT INTO JOE SLOVO DRIVE PROCEED AND TURN LEFT INTO ANDERSON STREET DROP OFF, TURN RIGHT INTO TROYE STREET DROP OFF, TURN LEFT INTO JEPPE STREET DROP OFF, TURN RIGHT INTO KRUIS STREET DROP OFF, TURN RIGHT INTO BREE STREET DROP OFF AND TURN LEFT INTO WANDERERS STREET DROP OFF, TURN RIGHT INTO PLEIN STREET DROP OFF PROCEED STRAIGHT INTO JOHANNESBURG JACK MINCER TAXI RANK DROP OFF AND LOAD.

IN RETURN TURN RIGHT INTO PLEIN STREET, TURN RIGHT INTO BANKET STREET, TURN LEFT INTO BREE STREET, TURN LEFT INTO END STREET, TURN RIGHT INTO ROCKEY STREET, TURN RIGHT INTO SIVERWRIGHT AVENUE M2 EAST, RETURN BACK THE SAME ROUTE TO VOSLOORUS LESEDI TAXI RANK.

7.1.1.9. VOSLOORUS PHASE 1 NGANU STREET TEMPORARY ALLOCATED TAXI RANK (Origin), JOHANNESBURG JACK MINCER TAXI RANK (Destination) - GPEMM(VBDTA)3105(10022P1001YI10057221)FROM VOSLOORUS PHASE 1 NGANU STREET TEMPORARY ALLOCATED TAXI RANK LOAD, TURN RIGHT INTO NGUNU STREET PROCEED AND TURN RIGHT INTO KHOZA STREET, TURN LEFT INTO ROETS DRIVE PROCEED AND TURN RIGHT INTO MC BOTHA STREET, TURN LEFT INTO MOAGI STREET PROCEED AND JOIN T.P SILUMA DRIVE AND TURN RIGHT INTO BRICKFIELD ROAD AND TURN LEFT INTO N3 WEST PROCEED STRAIGHT INTO M2 WEST PROCEED OFF RAMP LEFT INTO CLEVELAND DROP OFF, RETURN BACK TO M2 WEST OFF RAMP LEFT INTO BENROSE DROP OFF, RETURN BACK TO M2 WEST PROCEED STRAIGHT AND OFF RAMP LEFT INTO JOE SLOVO DRIVE PROCEED AND TURN LEFT, PROCEED STRAIGHT AND OFF RAMP LEFT INTO JOE SLOVO DRIVE PROCEED AND TURN LEFT, PROCEED STRAIGHT AND OFF RAMP LEFT INTO JOE SLOVO DRIVE PROCEED AND TURN LEFT, PROCEED STRAIGHT AND OFF RAMP LEFT INTO JOE SLOVO DRIVE PROCEED AND TURN LEFT, PROCEED STRAIGHT AND OFF RAMP LEFT INTO JOE SLOVO DRIVE PROCEED AND TURN LEFT, PROCEED STRAIGHT AND TURN RIGHT INTO KRUIS STREET DROP OFF, TURN RIGHT INTO MOSELEY STREET DROP OFF TURN RIGHT INTO KRUIS STREET DROP OFF, TURN RIGHT INTO BREE STREET DROP OFF AND TURN LEFT INTO WANDERERS STREET DROP OFF, TURN RIGHT INTO PLEIN STREET DROP OFF PROCEED STRAIGHT INTO JOHANNESBURG JACK MINCER TAXI RANK DROP OFF AND LOAD.

IN RETURN TURN RIGHT INTO PLEIN STREET, TURN RIGHT INTO BANKET STREET, TURN LEFT INTO BREE STREET, TURN LEFT INTO END STREET, TURN RIGHT INTO ROCKEY STREET, TURN RIGHT INTO SIVERWRIGHT AVENUE M2 EAST, RETURN BACK THE SAME ROUTE TO VOSLOORUS LESEDI TAXI RANK.

7.1.1.1 VOSLOORUS PHASE 1 NGANU STREET TEMPORARY ALLOCATED TAXI RANK (Origin), JOHANNESBURG JACK MINCER TAXI RANK (Destination) - GPEMM(VBDTA)3105A1(10022P1001YI10057222)FROM VOSLOORUS PHASE 1 NGANU STREET TEMPORARY ALLOCATED TAXI RANK LOAD, , TURN RIGHT INTO NGUNU STREET PROCEED AND TURN RIGHT INTO KHOZA STREET, TURN LEFT INTO ROETS DRIVE PROCEED AND TURN RIGHT INTO MCO BOTHA STREET, TURN LEFT INTO MOAGI STREET PROCEED AND JOIN T.P SILUMA DRIVE AND TURN RIGHT INTO BRICKFIELD ROAD AND TURN LEFT INTO N3 WEST PROCEED STRAIGHT INTO M2 WEST PROCEED OFF RAMP LEFT INTO CLEVELAND DROP OFF, RETURN BACK TO M2 WEST OFF RAMP LEFT INTO BENROSE DROP OFF, RETURN BACK TO M2 WEST PROCEED STRAIGHT AND OFF RAMP LEFT INTO JOE SLOVO DRIVE PROCEED AND TURN LEFT, PROCEED STRAIGHT AND OFF RAMP LEFT INTO JOE SLOVO DRIVE PROCEED AND TURN LEFT INTO ANDERSON STREET DROP OFF, TURN RIGHT INTO TROYE STREET DROP OFF, TURN LEFT INTO JEPPE STREET DROP OFF, TURN RIGHT INTO KRUIS STREET DROP OFF, TURN RIGHT INTO BREE STREET DROP OFF AND TURN LEFT INTO WANDERERS STREET DROP OFF, TURN RIGHT INTO PLEIN STREET DROP OFF PROCEED STRAIGHT INTO JOHANNESBURG JACK MINCER TAXI RANK DROP OFF AND LOAD.

IN RETURN TURN RIGHT INTO PLEIN STREET, TURN RIGHT INTO BANKET STREET, TURN LEFT INTO BREE STREET, TURN LEFT INTO END STREET, TURN RIGHT INTO ROCKEY STREET, TURN RIGHT INTO SIVERWRIGHT AVENUE M2 EAST, RETURN BACK THE SAME ROUTE TO VOSLOORUS PHASE 1 NGANU STREET TEMPORARY ALLOCATED TAXI RANK.

7.1.1.1 VOSLOORUS TRANSFER TAXI RANK (Origin), JOHANNESBURG JACK MINCER TAXI RANK (Destination) -GPEMM(VBDTA)3106(10010V1001YI10057223)FROM VOSLOORUS TRANSFER TAXI RANK LOAD,PROCEED STRAIGHT INTO N3,PROCEED STRAIGHT AND JOIN M2,PROCEED STRAIGHT AND TURN RIGHT INTO REFINERY ROAD,TURN LEFT INTO PARK STREET,PROCEED STRAIGHT INTO JACK STREET,PROCEED STRAIGHT AND TURN RIGHT INTO RAILWAY STREET,TURN LEFT INTO PLANTATION STREET DROP OFF AND LOAD.

RETURN ROUTE: FROM TAXI RANK PROCEED STRAIGHT INTO PLANTATION STREET, TURN RIGHT INTO PARK ROAD, PROCEED STRAIGHT INTO JACK STREET AND RETURN BACK SAME ROUTE TO VOSLOORUS TRANSFER TAXI RANK.

7.1.1.1 DUNSWART STATION TAXI RANK (Origin), ELANDSFONTEIN STATION TAXI RANK (Destination) -GPEMM(VBDTA)3107(1001JS1000IP00057224)FROM DUNSWART TAXI RANK LOAD,TURN LEFT INTO MAIN REEF ROAD,PROCEED STRAIGHT INTO CASON ROAD, PROCEED STRAIGHT AND PASS ANGELO AND LILLIANTON,PROCEED STRAIGHT INTO KNIGHTS HOSPITAL DROP OFF AND LOAD,TURN LEFT INTO MAIN STREET,PROCEED STRAIGHT AND PASS WITFIELD INDUSTRIA,PROCEED STRAIGHT INTO N12,TURN LEFT INTO JET PARK ROAD,TURN RIGHT INTO JET PARK ROAD,PROCEED STRAIGHT INTO ELANDSFONTEIN TAXI RANK DROP OFF AND LOAD AND RETURN BACK SAME ROUTE TO DUNSWART TAXI RANK.

ALTERNATIVE RETURN ROUTE:FROM ELANDSFONTEIN TAXI RANK,PROCEED STRAIGHT INTO J.P.ROAD,TURN RIGHT INTO GRIFFITHS ROAD,TURN LEFT INTO JONES ROAD,PROCEED STRAIGHT AND PASS E MPERORS PALACE DROP OFF AND LOAD,RETURN BACK TO JONES ROAD,TURN RIGHT INTO JONES ROAD,TURN LEFT INTO SPRINGBOK ROAD DROP OFF A AND LOAD,TURN LEFT INTO YALDWYN ROAD DROP OFF AND LOAD,PROCEED STRAIGHT INTO RICH ROAD,TUR LEFT INTO ATLAS ROAD,TURN RIGHT IN TO MERCURY STREET,PASS FINCH STREET,PROCEED STRAIGHT AN D TURN LEFT INTO VERNUS STREET,TURN LEFT INTO REIER STREET DROP OFF AND LOAD,TURN RIGHT INTO ATLAS VILLE TAXI RANK DROP OFF AND LOAD,TURN RIGHT INTO FINCH STREET.PROCEED STRAIGHT INTO ELIZABETH ROAD,PROCEED STRAIGHT INTO BARTLET ROAD,PASS THE FOLLOWING TOWNS: BEYERS PARK,IMPALA PARK,TURN LEFT INTO DOMEHL ROAD,PROCEED STRAIGHT AND TURN RIGHT INTO SKEW ROAD,TURN LEFT INTO PAUL SMITH ROAD,TURN RIGHT INTO ATLAS ROAD,TURN LEFT INTO COMMISIONER STREET,TURN RIGHT INTO CASON STREET INTO MAIN REEF ROAD INTO DUNSWART TAXI RANK.

- 7.1.1.1 DUNSWART STATION TAXI RANK (Origin), ELANDSFONTEIN STATION TAXI RANK (Destination) GPEMM (VBDTA)3107(1001JS1000IP00057225)FROM DUNSWART TAXI RANK LOAD,TURN LEFT INTO MAIN REEF ROAD,PROCEED STRAIGHT INTO CASON ROAD,TURN RIGHT INTO PRETORIA ROAD, PROCEED STRAIGHT INTO JET PARK ROAD,TURN RIGHT INTO JET PARK ROAD,TURN LEFT INTO JET PARK ROAD,INTO ELANDSFONTEIN TAXI RANK DROP OFF AND LOAD,AND RETURN BACK SAME ROUTE TO DUNSWART TAXI RANK.
- 7.1.1.1 DUNSWART STATION TAXI RANK (Origin), ELANDSFONTEIN STATION TAXI RANK (Destination) GPEMM (VBDTA)3107A1(1001JS1000IP00057226)FROM DUNSWART TAXI RANK LOAD,TURN LEFT INTO MAIN REEF ROAD,PROCEED STRAIGHT INTO CASON ROAD,TURN RIGHT INTO PRETORIA ROAD, PROCEED STRAIGHT INTO JET PARK ROAD,TURN RIGHT INTO JET PARK ROAD,TURN LEFT INTO JET PARK ROAD,INTO ELANDSFONTEIN TAXI RANK DROP OFF AND LOAD,AND RETURN BACK SAME ROUTE TO DUNSWART TAXI RANK.
- 7.1.1.1 MAILULA TAXI RANK(VOSLOORUS) (Origin), BOKSBURG TOWN MARKET TAXI RANK (Destination) GPEMM (VBDTA)3111(10022Q1001NW00057227)FRÓM VOSLOORUS MAILULA TAXI RANK LOAD, TURN RÍGHT INTO ROETS DRIVE, TURN LEFT INTO MOAGI STREET, TURN RIGHT INTO GAMPU STREET, TURN RIGHT INTO MABASO STREET, PROCEED STRAIGHT AND JOIN M.C. BOTHA DRIVE, PROCEED STRAIGHT AND JOIN BARRY MARAIS DRIVE, TURN RIGHT INTO OLD HEIDELBURG ROAD, TURN LEFT INTO HEIDELBURG ROAD, PROCEED STRAIGHT AND PASS VEGIELAND DROP OFF AND LOAD , TURN RIGHT INTO NORTH BOUNDARY ROAD, TURN RIGHT INTO AGULHAAS STREET, PASS GROENEVALE AND KLIPOORTJIE DROP OFF AND LOAD, TURN LEFT INTO RONDEBULT DROP OFF AND LOAD, PROCEED STRAIGHT AND OFF RAMP INTO M46, TURN LEFT INTO COMMISSIONER STREET INTO EAST RAND STATION DROP OFF AND LOAD, RETURN BACK TO COMMISSIONER STREET, TURN LEFT INTO RISSIK STREET, PROCEED STRAIGHT INTO COMET ROAD, PROCED STRAIGHT AND TURN RIGHT INTO RONDEBULT ROAD, PROCEED STRAIGHT AND TURN LEFT INTO RIETFONTEIN DROP OFF AND LOAD DROP OFF AND LOAD.PROCEED STRAIGHT INTO EAST RAND MALL DROP OFF AND LOAD.TURN RIGHT INTO NORTH RAND ROAD, PROCEED STRAIGHT AND TURN RIGHT INTO PRITCHARD STREET, PROCEED STRAIGHT AND TURN RIUGHT INTO LEEWPOORT STREET, TURN LEFT INTO PRETORIA ROAD, TURN LEFT INTO ADDERLEY ROAD INTO BOKSBURG TAXI RANK DROP OFF AND LOAD AND RETURN BACK SAME ROUTE TO MAILULA TAXI RANK (VOSLOORUS).
- 7.1.1.1 VOSLOORUS TRANSFER TAXI RANK (Origin), BOKSBURG TOWN MARKET TAXI RANK (Destination) GPEMM (VBDTA)3111 A1(10010V1001NW00057228)FROM VOSLOORUS TRANSFER TAXI RANK LOAD,PROCEED STRAIGHT INTO BARRY MARAIS DRIVE,TURN LEFT INTO VILLA LIZA DROP OFF AND LOAD ALONG THE ROUTE,PROCEED STRAIGHT INTO DAWN PARK DROP OFF AND LOAD ALONG THE ROUTE,TURN LEFT INTO RONDEBULT,TURN RIGHT INTO KING FISHER STREET,PROCEED STRAIGHT AND PASS SUNWARD PARK HOSPITAL DROP OFF AND LOAD ALONG THE ROUTE ,TURN LEFT INTO TRICHART STREET, PROCEED STRAIGHT AND PASS PARK RAND DROP OFF AND LOAD,TURN LEFT INTO ADDERLEY ROAD INTO BOKSBURG TAXI RANK DROP OFF AND LOAD AND RETURN BACK SAME ROUTE TO VOSLOORUS TAXI RANK.
- 7.1.1.1 VOSLOORUS TRANSFER TAXI RANK (Origin), DUNSWART STATION TAXI RANK (Destination) GPEMM (VBDTA)3113(10010V1001JS00057229)FROM VOSLOORUS TRANSFER TAXI RANK LOAD,PROCEED STRAIGHT INTO BARRY MARAIS ROAD,PROCEED STRAIGHT INTO OLD HEIDELBURG ROAD DROP OFF AND

LOAD, PROCEED STRAIGHT WITH BARRY MARAIS DRIVE, TO VILLA LIZA DROP OFF AND LOAD, PROCEED STRAIGHT INTO DAWN PARK DROP OFF AND LOAD, PROCEED STRAIGHT INTO HOLOMISA DROP OFF AND LOAD, PROCEED STRAIGHT INTO BOKSBURG PRISON DROP OFF AND LOAD, PROCEED STRAIGHT INTO VAN DYK ROAD, PROCEED STRAIGHT INTO ATLAS ROAD, PROCEED STRAIGHT INTO PAUL SMITH ROAD, PROCEED STRAIGHT INTO INDUSTRIAL SITE DROP OFF AND LOAD, TURN LEFT INTO 14TH AVENUE, TURN LEFT INTO MAIN REEF ROAD, INTO DUNSWART STATION TAXI RANK DROP OFF AND LOAD.

- 7.1.1.1 VOSLOORUS TRANSFER TAXI RANK (Origin), DUNSWART STATION TAXI RANK (Destination) GPEMM (VBDTA)3113 A1(10010V1001JS00057230)FROM VOSLOORUS TRANSFER TAXI RANK LOAD,PROCEED STRAIGHT INTO BARRY MARAIS ROAD,PROCEED STRAIGHT INTO OLD HEIDELBURG ROAD DROP OFF AND LOAD,PROCEED STRAIGHT WITH BARRY MARAIS DRIVE,TO VILLA LIZA DROP OFF AND LOAD,PROCEED STRAIGHT INTO DAWN PARK DROPOFF AND LOAD,PROCEED STRAIGHT INTO HOLOMISA DROP OFF AND LOAD,PROCEED STRAIGHT INTO BOKSBURG PRISON DROP OFF AND LOAD,PROCEED STRAIGHT INTO VAN DYK ROAD, TURN LEFT INTO BAKPAN ROAD,TURN RIGHT INTO COMMISSIONER STREET INTO LEVER BROTHERS DROP OFF AND LOAD,PASS COLGATE PALMOLIVE,PROCEED STRAIGHT AND TURN LEFT INTO MAIN REEF ROAD INTO DUNSWART STATION TAXI RANK DROP OFF AND LOAD AND RETURN BACK SAME ROUTE TO VOSLOORUS TRANSFER TAXI RANK.
- 7.1.1.1 DUNSWART STATION TAXI RANK (Origin), KEMPTON PARK STATION TAXI RANK (Destination) -GPEMM(VBDTA)3114(1001JS1001K600057231)FROM DUNSWART TAXI RANK LOAD, TURN LEFT INTO MAIN REEFR ROAD, PROCEED STRAIGHT INTO CASON ROAD, PROCEED STRAIGHT AN DTUR RIGHT INTO RIETFONTEIN ROAD, PROCFEED TRAIGHT INTO R21, OFF RAMP INTO GRIFFITHS ROAD, TURNN RIGHT INTO GRIFFITHS ROAD, TURN LEFT INTO JONES ROAD, PROCEED STRAIGHT AND PASS EMPERORS PALACE DROP OFF AND LOAD, TURN RIGHT INTO PRETORIA ROAD, PROCEED STRAIGHT INTO RHODES FIELD DROP OFF AND LOAD, TURN LEFT INTO KEMPTON PARK STATION TAXI RANK DROP OFF AND LOAD AND RETURN BACK SAME ROUTE TO DUNSWART TAXI RANK.

ALTERNATIVE RETURN ROUTE: FROM TAXI RANK TURN LEFT INTO PRETORIA ROAD, TURN RIGHT INTO CENTRAL AVENUE, TURN RIGHT INTO LANGENHOVEN ROAD, TURN LEFT INTO ALBETROS STREET, PROCEED STRAIGHT AND OFF RAMP INTO R23 BENONI ROAD, TURN RIGHT INTO ATLAS ROAD, PROCEED STRAIGHT INTO M43, TURN LEFT INTO COMMISSIONER STREET, TURN RIGHT INTO MAIN REEF ROAD INTO DUNSWART TAXI RANK.

7.1.1.2 ZONKIZIZWE EXTENSION 2 (SUNRISE) (Origin), GERMISTON STATION MAIN TAXI RANK (Destination) -GPEMM(VBDTA)3115(10022R1001N300057232)FROM ZONKIZIZWE EXTENSION 2(SUNRISE) TEMPORARY ALLOCATED TAXI RANK LOAD,PROCEED STRAIGHT INTO KHOTSO STREET,TURN LEFT INTO MERCURY STREET AND VERNUS STREET DROP OFF AND LOAD,PROCEED STRAIGHT INTO BIERMAN STREET,PROCEED STRAIGHT AND JOIN BRICKFIELD ROAD,PROCEED STRAIGHT AND JOIN LEONDALE ROAD DROP OFF AND LOAD,PROCEED STRAIGHT AND JOIN OSBORN ROAD DROP OFF AND LOAD,TURN LEFT INTO ROSSOUW STREET,PROCEED STRAIGHT AND JOIN WADEVILLE ROAD,TURN LEFT INTO DAVIDSON STREET,PRPOCEED STRAIGHT AND TURN LEFT INTO DEKEMA STREET,PROCEED STRAIGHT AND TURN LEFT INTO OSBORN STREET,PROCEED STRAIGHT AND JOIN OLIVIER ROAD,PROCEED STRAIGHT INTO VOORTREKKER STREET,TURN LEFT INTO ELSBURG ROAD DROP OFF AND LOAD,PROCEED STRAIGHT INTO MEYER STREET DROP OFF AND LOAD,TURN RIGHT INTO JACK STREET DROP OFF AND LOAD,PROCEED STRAIGHT AND JOIN PARK,TURN RIGHT INTO RAILWAY STREET TURN LEFT INTO GERMISTON STATION TAXI RANK DROP OFF AND LOAD.

RETURN ROUTE: FROM THE TAXI RANK TURN RIGHT INTO PLANTATION ROAD, TURN LEFT INTO RAILWAY STREET,TURN RIGHT INTO LINTON JONES,TURN LEFT INTO VICTORIA STREET,TURN LEFT INTO ELSBURG AND RETURN BACK THE SAME ROUTE TO ZONKIZIZWE EXTENION 2 (SUNRISE) TEMPORARY ALLOCATED TAXI RANK.

7.1.1.2 VOSLOORUS TRANSFER TAXI RANK (Origin), ALBERTON TAXI RANK (Destination) -GPEMM(VBDTA)3116(10010V10010U00057233)FROM VOSLOORUS TRANSFER TAXI RANK LOAD, PROCEED STRAIGHT INTO N3,PROCEED STRAIGHT AND OFF RAMP INTO GREY AVENUE,TURN LEFT INTO KRITZINGER ROAD,PROCEED STRAIGHT AND TURN RIGHT INTO KRITZINGER ROAD DROP OFF AND LOAD,TURN RIGHT INTO BLOWTALP STREET,PROCEED STRAIGHT AND TURN LEFT INTO RADIO ROAD DROP OFF AND LOAD,TURN RIGHT INTO ANDRIES PRETORIUS ROAD DROP OFF AND LOAD,TURN LEFT INTO 2ND AVENUE DROP OFF AND LOAD,TURN RIGHT INTO HENDRICK POT GIETER DROP OFF AND LOAD,TURN LEFT INTO 7TH STREET,PROCEED STRAIGHT AND JOIN REDRUTHN STREET DROP OFF AND LOAD,TURN LEFT INTO CLINTON ROAD,PROCEED STRAIGHT INTO SHOPRITE DROP OFF AND LOAD,PROCEEE TRAIGHT INTO UNION HOSPITAL DROP OFF AND LOAD,TURN RIGHT INTO RINGPAD WEG,TURN LEFT INTO HELSTON ROAD,TURN RIGHT INTO VOORTREKKER STREET,TURN LEFT INTO RING ROAD EAST INTO ALBERTON TAXI RANK DROP OFF AND LOAD.

RETURN ROUTE: FROM TAXI RANK TURN LEFT INTO PADSTOW STREET, TURN LEFT INTO VOORTREKKER STREET, TURN RIGHT INTO RING ROAD EAST, TURN LEFT INTO HEIDELBURG ROAD, PROCEED STRAIGHT AND OFF RAMP INTO N3, OFF RAMP INTO VOSLOORUS, TURN RIGHT INTO BARRY MARAIS DRIVE INTO VOSLOORUS TRANSFER TAXI RANK. ALTERNATIVE RETURN ROUTE:FROM TAXI RANK RETURN UNTIL BARRY MARAIS DRIVE,TURN RIGHT INTO M.C. BOTHA DRIVE, TURN LEFT INTO SAM SEKOATI DRIVE, TURN RIGHT INTO MASIANOKE STREET,PROCEED STRAIGHT AND PASS KINGDOM HALL,PROCEED TRAIGHT AND TURN LEFT INTO MOAGI STREET,PROCEED STRAIGHT AND TURN RIGHT INTO ROETS DRIVE DROP OFF AND LOAD,PROCEED STRAIGHT AND TURN RIGHT INTO DIBETSO STREET DROP OFF AND LOAD,TURN LEFT INTO MOAGI STREET,TURN RIGHT INTO HATTINGH DRIVE,TURN LEFT INTO M.C.BOTHA DRIVE INTO VOSLOORUS TRANSFER TAXI RANK DROP OFF AND LOAD.

7.1.1.2 VOSLOORUS TRANSFER TAXI RANK (Origin), ALBERTON TAXI RANK (Destination) - GPEMM(VBDTA)3116 A1(10010V10010U00057234)FROM VOSLOORUS TRANSFER TAXI RANK LOAD, PROCEED STRAIGHT INTO N3,OFF RAMP INTO HEIDELBURG ROAD,TURN RIGHT INTO HEIDELBURG ROAD ,TURN LEFT INTO VEREENIGING ROAD,TURN RIGHT INTO ANDRE MARIUS STREET,PROCEED STRAIGHT AND JOIN BOSWORTH STREET DROP OFF AND LOAD,TURN RIGHT INTO POT GIETER STREET DROP OFF AND LOAD,TURN RIGHT INTO DAN JACOBS STREET,TURN LEFT INTO VEREENIGING ROAD,TURN LEFT INTO HEIDELBURGB ROAD,TURN RIGHT INTO VOORTREKKER STREET,TURN RIGHT INTO RING ROAD EAST,INTO ALBERTON TAXI RANK DROP OFF AND LOAD AND RETURN BACK SAME ROUTE TO VOSLOORUS TRANSFER TAXI RANK.

ALTERNATIVE RETURN ROUTE: FROM TAXI RANK TURN LEFT INTO PADSTOW STREET, TURN LEFT INTO VOORTREKKER STREET, TURN RIGHT INTO RING ROAD EAS, TURN LEFT INTO HEIDELBURG ROAD, PROCEED STRAIGHT AND PASS LEONDALE, ROODEKOP, TURN RIGHT INTO OLD HEIDELBURG ROAD, TURN RIGHT INTO LEONDALE ROAD, TURN RIGHT INTO BRINKFIELD STREET, TURN LEFT INTO MOAGI STREET, INTO SPRUITVIEW SHOPPING COMPLEX DROP OFF AND LOAD, TURN LEFT INTO NOMBHELA DRIVE, PROCEED STRAIGHT AND TURN LEFT INTO M.C. BOTHA DRIVE INTO VOSLOORUS TRANSFRER TAXI RANK DROP OFF AND LOAD.

7.1.1.2 VOSLOORUS TRANSFER TAXI RANK (Origin), GERMISTON STATION MAIN TAXI RANK (Destination) -GPEMM(VBDTA)3117(10010V1001N300057235)FROM VOSLOORUS TRANSFER TAXI RANK LOAD,TURN RIGHT INTO BARRY MARAIS STREET,TURN RIGHT INTO OLD HEIDELBURG ROAD,TURN LEFT INTO HEIDELBURG ROAD,PROCEEED STRAIGHT INTO PLANTATION FARM DROP OFF AND LOAD,PROCEED STRAIGHT AND PASS RONDEBULT SCHOOL DROP OFF AND LOAD,PROCEED STRAIGHT INTO VEGIELAND DROP OFF AND LOAD,PROCEED STRAIGHT INTO ELSPARK PICK'N PAY DROP OFF AND LOAD,PROCEED STRAIGHT INTO GRACELAND DROP OFF AND LOAD,PROCEED STRAIGHT AND TURN LEFT INTO BURG ROAD,TURN RIGHT INTO VOORTREKKER STREET,TURN RIGHT INTO VOORTRELKKER STREET,PROCEED STRAIGHT AND PASS ELISBSURG STATION DROP OFF AND LOAD,TURN LEFT INTO ELSBURG ROAD,PROCEED STRAIGHT AND PASS PARK HILL,PROCEED STRAIGHT AND JOIN PRESIDENT STREET,PROCEED STRAIGHT AND JOIN MEYER STREET DROP OFF AND LOAD,PROCEED STRAIGHT AND JOIN JACK STREET DROP OFF,TURN RIGHT INTO RAILWAY STREET,TURN LEFT INTO PLANTATION STREET INTO GERMISTON STATION TAXI RANK DROP OFF AND LOAD.

RETURN ROUTE: FROM THE TAXI RANK, TURN LEFT INTO RAILWAY STREET, TURN LEFT INTO LINTON JONES STREET, PROCEED STRAIGHT AND JOIN LOWER STREET, TURN RIGHT INTO ELBURG ROAD, TURN LEFT INTO HEIDELBURG ROAD AND RETURN BACK SAME ROUTE TO VOSLOORUS TRANSFER TAXI RANK.

- 7.1.1.2 MAILULA TAXI RANK(VOSLOORUS) (Origin), GERMISTON STATION MAIN TAXI RANK (Destination) -GPEMM(VBDTA)3118(10022Q1001N300057236)FROM MAILULA TAXI RANK LOAD,TURN LEFT INTO MAHOOADISA ROAD,TURN RIGHT INTO BIERMAN STREET,PROCEEED STRAIGHT INTO BRINKFIELD STREET,PROCEED STRAIGHT INTO LEONDALE ROAD,PROCEED STRAIGHT AND TURN LEFT INTO OLD HEIDELBURG ROAD,TURN RIGHT INTO VAN DYK ROAD,TURN LEFT INTO OSBORN ROAD,PROCEED STRAIGHT INTO OLIVER STREET DROP OFF, PROCEED STRAIGHT INTO VOORTREKKER STREET,TURN LEFT INTO ELIBURG ROAD,PROCEED STRAIGHT INTO PRESIDENT STREET,TURN LEFT INTO MEYER STREET DROP OFF,TURN RIGHT INTO JACK STREET,TURN RIGHT INTO RAILWAY STREET,TURN LEFT INTO PLANTATION STREET INTO GERMISTON STATION TAXI RANK DROP OFF AND LOAD AND RETURN BACK SAME ROUTE TO MAILULA TAXI RANK.
- 7.1.1.2 VOSLOORUS LESEDI TAXI RANK (Origin), GERMISTON STATION MAIN TAXI RANK (Destination) -GPEMM(VBDTA)3119(10022O1001N300057237)FROM VOSLOORUS LESEDI TAXI RANK LOAD,TURN RIGHT INTO M.C BOTHA ROAD,PROCEED STRAIGHT AND JOIN BARRY MARAIS, TURN LEFT INTO OLD HEIDELBERG ROAD, PROCEED STRAIGHT AND TURN RIGHT TO VAN DYK ROAD,TURN LEFT INTO OSBORN STREET, PROCEED STRAIGHT INTO OLIVER STREET DROP OFF, PROCEED STRAIGHT INTO VOORTREKKER STREET,TURN LEFT INTO ELISBURG ROAD,PROCEED STRAIGHT INTO PRESIDENT STREET,TURN LEFT INTO MEYER STREET DROP OFF,TURN RIGHT INTO JACK STREET,TURN RIGHT INTO RAILWAY STREET,TURN LEFT INTO PLANTATION STREET INTO GERMISTON STATION TAXI RANK DROP OFF AND LOAD AND RETURN BACK SAME ROUTE TO VOSLOORUS LESEDI TAXI RANK.
- 7.1.1.2 SPRUITVIEW SHOPPING CENTRE (Origin), GERMISTON STATION MAIN TAXI RANK (Destination) -GPEMM(VBDTA)3120(1001US1001N300057238)FROM SPRUITVIEW SHOPPING COMPLEX TAXI RANK LOAD,TURN RIGHT INTO MOAGI STREET,TURN RIGHT INTO BRICKFIELD STREET,PROCEED STRAIGHT INTO

LEONDALE ROAD, PROCEED STRAIGHT AND PASS PHUMULA, PROCEED STRAIGHT INTO OSBORN ROAD, PROCEED STRAIGHT INTO OLIVIER STREET, PROCEED STRAIGHT INTO VOORTREKKER STREET, PROCEED STRAIGHT INTO TURN LEFT INTO ELSBURG ROAD, PROCEED STRAIGHT AND PASS PARK HILL, PROCEED STRAIGHT AND JOIN PRESIDENT STREET, PROCEED STRAIGHT AND JOIN MEYER STREET DROP OFF AND LOAD, PROCEED STRAIGHT AND JOIN JACK STREET DROP OFF, TURN RIGHT INTO RAILWAY STREET, TURN LEFT INTO PLANTATION STREET INTO GERMISTON STATION TAXI RANK DROP OFF AND LOAD. RETURN ROUTE: FROM THE TAXI RANK, TURN LEFT INTO RAILWAY STREET, TURN LEFT INTO LINTON JONES STREET, PROCEED STRAIGHT AND JOIN LOWER STREET, TURN RIGHT INTO ELBURG ROAD, TURN LEFT INTO HEIDELBURG ROAD AND RETURN BACK AME ROUTE TO SPRUITVIEW SHOPPING COMPLEX TAXI RANK.

- 7.1.1.2 PHUMULA TEMPORARY ALLOCATED TAXI RANK (Origin), JOHANNESBURG JACK MINCER TAXI RANK (Destination) - GPEMM(VBDTA)3121(10022S1001YI10057239)FROM PHUMULA TEMPORARY ALLOCATED TAXI RANK LOAD,TURN LEFT INTO OLD HEIDELBURG ROAD,PROCEED STRAIGHT AND PASS ROODEKOP DROP OFF,PROCEED STRAIGHT AND TURN RIGHT INTO N3,PROCEED STRAIGHT INTO M2 WEST,TURN LOEFT INTO JOE SLOVO DRIVE,TURN LEFT INTO SIMMET STREET DROP OFF,PROCEED STRAIGHT INTO JEPPE STREET DROP OFF,TURN RIGHT INTO KUIS STREET DROP OFF,TURN RIGHT INTO WANDERERS STREET DROP OFF,TURN RIGHT INTO PLEIN STREET DROP OFF,TURN RIGHT INTO KALEIN STREET DROP OFF,TURN LEFT INTO BREE STREET DROP OFF,TURN LEFT INTO TROY STREET DROP OFF,TURN LEFT INTO BREE STREET DROP OFF,TURN LEFT INTO TROY STREET DROP OFF,TURN LEFT INTO BREE STREET DROP OFF,TURN BACK SAME ROUTE TO PHUMULA TEMPORARY ALLOCATED TAXI RANK DROP OFF AND LOAD AND RETURN BACK SAME ROUTE TO PHUMULA TEMPORARY ALLOCATED TAXI RANK.
- 7.1.1.2 DUNSWART STATION TAXI RANK (Origin), Malandela(Tsakane) (Malandela) (Destination) -GPEMM(VBDTA)3122(1001JS10000900057240)FROM DUNSWART STATION TAXI RANK LOAD, TURNN RIGHT INTO MAINREEF ROAD, TURN LEFT INTO COMMISSIONER STREE, TURN LEFT INTO ATLAS STREET, PROCEED STRAIGHT INTO VAN DYK ROAD, TURN LEFT INTO JUBILLEE ROAD, PROCEED STRAIGHT INTO LOUW STREET, PROCEED STRAIGHT INTO R554 BRAKPAN ROAD, PROCEED STRAIGHT INTO CARNIVAL CITY DROP OFF AND LOAD, TURN RIGHT INTO HEIDELBURG ROAD, PROCEED STRAIGHT AND PASS DALPARK EXT.1 DROP OFF AND LOAD, TURN RIGHT INTO HEIDELBURG ROAD, PROCEED STRAIGHT AND PASS DALPARK EXT.1 DROP OFF AND LOAD, TURN RIGHT INTO 12TH STREET, PROCEED STRAIGHT AND JOIN ZULU STREET, TURN LEFT INTO MALANDELA STREET, TURN LEFT INTO MHLAMBE STREET, INTO MALANDELA TAXI RANK DROP OFF AND LOAD AND RETURN BACK SAME ROUTE TO DUNSWART TAXI RANK.
- 7.1.1.2 DUNSWART STATION TAXI RANK (Origin), DUDUZA TAXI RANK BAY NO.803 (Destination) -GPEMM(VBDTA)3122A1(1001JS1001V800057241)FROM DUNSWART STATION TAXI RANK LOAD, TURN RIGHT INTO MAIN REEF ROAD, TURN LEFT INTO COMMISSIONER STREE, TURN LEFT INTO ATLAS STREET, PROCEED STRAIGHT INTO VAN DYK ROAD, TURN LEFT INTO JUBILLEE ROAD, PROCEED STRAIGHT AND PASS CARNIVAL MALL DROP OFF AND LOAD, TURN RIGHT INTO HEIDELBURG ROAD, ,TURN LEFT INTO GELUKSDAL ROAD DROP OFF AND LOAD, TURN RIGHT INTO 12TH STREET, PROCEED STRAIGHT AND JOIN ZULU STREET, TURN LEFT INTO MALANDELA STREET DROP OFF AND LOAD, TURN LEFT INTO NDABEZITHA STRAIGHT DROP OFF AND LOAD,PROCEED STRAIGHT INTO DUDUZA TAXI RANJK DROP OFF AND LOAD. RETURN ROUTE: FROM TAXI RANK TURN LEFT INTO VLAKFONTEIN ROAD,PROCEED STRAIGHT INTO 12TH STREET,PROCEED STRAIGHT AND TURN LEFT INTO VLAKFONTEIN ROAD,PROCEED STRAIGHT INTO 12TH RIGHT INTO R23 BENONI,TURN LEFT INTO JUBILEE STREET AND RETURN SAME ROUTE TO DUNSWART TAXI RANK.
- 7.1.1.3 VALELISA TEMPORARY ALLOCATED TAXI RANK(DAWN PARK) (Origin), GERMISTON STATION MAIN TAXI RANK (Destination) - GPEMM(VBDTA)3123(10022T1001N300057242)FROM VALELISA TEMPORARY ALLOCATED TAXI RANK LOAD,PROCEED STRAIGHT INTO LAMA STREET,TURN RIGHT INTO WATERBUCK STREET,TURN RIGHT INTO ELEPHANT STREET,TURN LEFT INTO PATRIDGE STREET,PROCEED STRAIGHT INTO DAWN PARK TAXI RANK LOAD,RETURN BACK TO PATRIDGE STREET,TURN LEFT INTO BARRY MARAIS STREET,PROCEED STRAIGHT AND PASS HOLOMISA,TURN LEFT INTO EAST CENTRAL ROAD,PRO CEED STRAIGHT AND PASS WINDMILL PARK,TURN RIGHT INTO RONDEBULT ROAD,TURN LEFT INTO VAN DYK ROAD, PROCEED STRAIGHT AND TURN RIGHT INTO OLD HEIDELBURG ROAD,PROCEED STRAIGHT INTO ELSPARK PICK'N PAY DROP OFF AND LOAD,PROCEED STRAIGHT INTO GRACELAND DROP OFF AND LOAD,PROCEED STRAIGHT AND TURN LEFT INTO BURG ROAD,TURN RIGHT INTO VOORTREKKER STREET,TURN RIGHT INTO VOORTREKKER STREET,PROCEED STRAIGHT AND PASS ELISBURG STATION DROP OFF AND LOAD,TURN LEFT INTO STREET,PROCEED STRAIGHT AND PASS ELISBURG STATION DROP OFF AND LOAD,TURN LEFT INTO STREET,PROCEED STRAIGHT AND PASS ELISBURG STATION DROP OFF AND LOAD,TURN LEFT INTO STREET,PROCEED STRAIGHT AND PASS ELISBURG STATION DROP OFF AND LOAD,TURN LEFT INTO STREET,PROCEED STRAIGHT AND PASS ELISBURG STREET DROP OFF AND LOAD,TURN LEFT INTO STREET,PROCEED STRAIGHT AND PASS PARK HILL,PROCEED STRAIGHT AND JOIN PRESIDENT STREET,PROCEED STRAIGHT AND PASS PARK HILL,PROCEED STRAIGHT AND JOIN PRESIDENT STREET,PROCEED STRAIGHT AND PASS PARK HILL,PROCEED STRAIGHT AND JOIN PRESIDENT STREET,PROCEED STRAIGHT AND PASS PARK HILL,PROCEED STRAIGHT AND JOIN STREET INTO GERMISTON STATION TAXI RANK DROP OFF AND LOAD.

RETURN ROUTE: FROM THE TAXI RANK, TURN LEFT INTO RAILWAY STREET, TURN LEFT INTO LINTON JONES STREET, PROCEED STRAIGHT AND JOIN LOWER STREET, TURN RIGHT INTO ELBURG ROAD, TURN LEFT INTO HEIDELBURG ROAD, TURN LEFT INTO WEST CENTRAL, PROCEED STRAIGHT INTO SOUTH BOUNDARY, TURN RIGHT INTO EAST CENTRAL , AND RETURN BACK ROUTE TO VALELISA TEMPORARY ALLOCATED TAXI RANK(DAWN PARK)

7.1.1.3 SUNWARD PARK PICK' PAY TEMPORARY ALLOCATED TAXI RANK (Origin), GERMISTON STATION MAIN TAXI RANK (Destination) - GPEMM(VBDTA)3125(10022U1001N300057243)FROM SUNWARD PARK PICK 'N PAY TAXI RANK LOAD,PROCEED STRAIGHT INTO KING FISHER STREET, PROCEED STRAIGHT INTO FREEWAY PARK,TURN RIGHT INTO HEIDELBURG ROAD,PROCEED STRAIGHT INTO GRACELAND DROP OFF AND LOAD,PROCEED STRAIGHT AND TURN LEFT INTO BRUG STREET,TURN RIGHT INTO VOORTREKKER STREET DROP OFF AND LOAD,TURN LEFT INTO ELSBURG ROAD,PROCEED STRAIGHT INTO PRESIDENT STREET DROP OFF AND LOAD, PROCEED STRAIGHT AND JOIN MEYER STREET DROP OFF AND LOAD,PROCEED STRAIGHT AND JOIN JACK STREET DROP OFF,TURN RIGHT INTO RAILWAY STREET,TURN LEFT INTO PLANTATION STREET INTO GERMISTON STATION TAXI RANK DROP OFF AND LOAD.

RETURN ROUTE: FROM THE TAXI RANK,TURN LEFT INT0 RAILWAY STREET,TURN LEFT INTO LINTON JONES STREET,PROCEED STRAIGHT AND JOIN LOWER STREET,TURN RIGHT INTO ELSBURG ROAD, TURN LEFT INTO HEIDELBURG ROAD,PROCEED STRAIGHT INTO KING FISHER STREET,AND RETURN BACK SAME ROUTE TO SUNWARD PARK PICK' PAY TEMPORARY ALLOCATED TAXI RANK.

- 7.1.1.3 DUNSWART STATION TAXI RANK (Origin), KINGFISHER (Freeway Park) (Destination) -GPEMM(VBDTA)3127(1001JS1001N300057244)FROM DUNSWART TAXI RANK LOAD,TURN RIGHT INTO MAIN REEF ROAD,TURN LEFT INTO COMMISSIONER TREET,TURN LEFT INTO ATLAS ROAD,PROCEED STRAIGHT INTO VAN DYK ROAD,TURN RIGHT INJTO MIMOSA STREET,PROCEED STRAIGHT INTO PARK RAND SHOPPING COMPLEX DROP OFF AND LOAD,PROCEED STRAIGHT INTO VAN WYK RYLAAN,TURN LEFT INTO OPPERMAN STREET DROP OFF AND LOAD,TURN LEFT INTO SLATTER STREET DROP OFF AND LOAD,TURN RIGHT INTO KIRSCH STREET DROP OFF AND LOAD,TURN LEFT INTO TRICHARD TREET DROP OFF AND LOAD,PROCEED STRAIGHT INTO PARK RAND DROP OFF AND LOAD,TURN RIGHT INTO KING FISHER AVENUE DROP OFF AND LOAD,PROCEED STRAIGHT AND TURN LEFT INTO MORGENSTER ROAD DROP OFF AND LOAD,TURN LEFT INTO RONDEBULT ROAD,TURN RIGHT INTO KING FISHER AVENUE DROP OFF AND LOAD,TURN BACK SAME ROUTE TO DUNSWART TAXI RANK.
- 7.1.1.3 DUNSWART STATION TAXI RANK (Origin), GERMISTON STATION MAIN TAXI RANK (Destination) -GPEMM(VBDTA)3128(1001JS1001N300057245)FROM DUNSWART STATION TAXI RANK LOAD, PROCEED STRAIGHT INTO ATLAS ROAD,TURN RIGHT INTO MAIN REEF ROAD, TURN RIGHT INTO COMMISSIONER STREET,PROCEED STRAIGHT INTO LEEUPORT, PROCEED STRAIGHT AND PASS BOKSBURG TAXI RANK DROP OFF AND LOAD, PROCEED STRAIGHT AND TURN RIGHT INTO RONDEBULT ROAD,OFF RAMP INTO M46, TURN LEFT INTO COMMISSIONER STREET, PROCEED STRAIGHT INTO EAST RAND STATION DROP OFF AND LOAD, PROCEED STRAIGHT INTO LINTON JONES STREET DROP OFF AND LOAD,PROCEED STRAIGHT INTO RAMAPHOSA SQUATTER CAMP DROP OFF AND LOAD,PROCEED STRAIGHT INTO DELMO GARDENS,PROCEED STRAIGHT INTO DELMO PARK DROP OFF AND LOAD,PROCEED STRAIGHT INTO ANGELO HOSTEL, TURN RIGHT INTO RAILWAY STREET,TURN RIGHT INTO PLANTATION STREET INTO GERMISTON STATION TAXI RANK DROP OFF AND LOAD AND RETURN BACK SAME ROUTE TO DUNSWART STATION TAXI RANK.
- 7.1.1.3 DUNSWART STATION TAXI RANK (Origin), JOHANNESBURG JACK MINCER TAXI RANK (Destination) -GPEMM(VBDTA)3129(1001JS1001YI10057246)FROM DUNSWART TAXI RAN LOAD,TURN LEFT INTO MIAN REEF ROAD,PROCEED STRAIGHT INTO CASON ROAD DROP OFF AND LOAD,TURN RIGHT INTO RIETFONTEIN ROAD,TURN RIGHT INTO BENTEL ROAD DROP OFF AND LOAD,PROCEED STRAIGHT INTO EAST RAND MALL DROP OFF AND LOAD,RETURN BACK TO BENTEL ROAD,TURN RIGHT INTO RIETFONTEIN ROAD,PROCEED STRAIGHT INTO R21,OFF RAMP INTO N12 TO WEST,PROCEED STRAIGHT AND OFF RAMP INTO R29,PROCEED STRAIGHT INTO BROADWAY ROAD,PROCEED STRAIGHT INTO KISHENER STREET,PROCEED STRAIGHT INTO BEZUIDENHOUT DROP OFF AND LOAD,PROCEED STRAIGHT INTO COMMISSIONER STREET,TURN RIGHT INTO TROY STREET,PROCEED STRAIGHT INTO TWIST STREET,TURN LEFT INTO PLEIN STREET INTO JOHANNEBURG JACK MINCER TAXI RANK DROP OFF AND LOAD.

RETURN ROUTE: FROM TAXI RANK, TURN LEFT INTO TWIST STREET, PROCEED STRAIGHT INTO SMITH STREET, TURN LEFT INTO BEZUIDENHOUT STREET ANDN RETURN BACK SAME ROUTE TO DUNSWART TAXI RANK.

- 7.1.1.3 BOKSBURG TOWN MARKET TAXI RANK (Origin), GERMISTON STATION MAIN TAXI RANK (Destination) -GPEMM(VBDTA)3130(1001NW1001N300057247)ROM BOKSBURG TAXI RANK LOAD,TURN LEFT INTO LEEWPOORT STREET, TURN RIGHT INTO RONDEBULT ROAD, OFF RAMP INTO M46, TURN LEFT INTO COMMISSIONER STREET, PROCEED STRAIGHT INTO EAST RAND STATION DROP OFF AND LOAD, PROCEED STRAIGHT INTO LINTON JONES STREET DROP OFF AND LOAD,PROCEED STRAIGHT INTO RAMOPHOSA SQUATTER CAMP DROP OFF AND LOAD,PROCEED STRAIGHT INTO DELMO GARDENS,PROCEED STRAIGHT INTO DELMO PARK DROP OFF AND LOAD,PROCEED STRAIGHT INTO ANGELO HOSTEL, TURN RIGHT INTO RAILWAY STREET,TURN RIGHT INTO PLANTATION STREET INTO GERMISTON STATION TAXI RANK DROP OFF AND LOAD AND RETURN BACK SAME ROUTE TO DUNSWART STATION TAXI RANK.
- 7.1.1.3 BOKSBURG TOWN MARKET TAXI RANK (Origin), BENONI STATION TAXI RANK (Destination) -GPEMM(VBDTA)3131(1001NW1000P100057248)3131 FROM BOKSBURG TAXI RANK LOAD, PROCEED STRAIGHT INTO LEEUWPOORT STREET DROP OFF AND LOAD, PROCEED STRAIGHT INTO COMMISSIONER STREET

DROP OFF AND LOAD, TURN RIGHT INTO LINCOLN ROAD DROP OFF AND LOAD, TURN RIGHT INTO BIRMINGHAM STREET DROP OFF AND LOAD, TURN LEFT INTO LUTON ROAD INTO BENONI STATION TAXI RANK DROP OFF AND LOAD AND RETURN BACK SAME ROUTE TO BOSBURG TAXI RANK.

7.1.1.3 VOSLOORUS TRANSFER TAXI RANK (Origin), BENONI STATION-LAKESIDE MAIN TAXI RANK (Destination) -GPEMM(VBDTA)3132(10010V1001SY00057249)FROM VOSLOORUS TRANSFER TAXI RANK LOAD, TURN RIGHT INTO BARRY MARAIS STREET, TURN RIGHT INTO VAN DYK STREET, TURN RIGHT INTO BRAKPAN ROAD, DROP OFF AT CARNIVAL CITY, TURN LEFT INTO HEIDELBURG ROAD, PROCEED STRAIGHT ANDN TURN LEFT INTO ACTOVILLE, TURN RIGHT INTO LUTON STREET, INTO BENONI STATION TAXI RANK DROP OFF AND LOAD, PROCEED STRAIGHT INTO LUVERPOOL STREET, TURN RIGHT INTO HARPUR STREET, TURN LEFT INTO VOORTREKKER STREET, PROCEED STRAIGHT INTO NORTHMEAD, PROCEED STRAIGHT INTO SOUTH AND MAIN STREET DROP OFF AND LOAD, PROCEED STRAIGHT INTO LAKEIDE MALL TAXI RANK DROP OFF AND LOAD.

RETURN ROUTE: FROM LAKESIDE MALL TAXI RANK, TURN LEFT INTO WILLSTEAD STREET, TURN LEFT INTO VOORTREKKER STREET, TURN RIGHT INTO TOM JONES STREET, INTO HEIDELBURG ROAD INTO VOSLOORUS TRANFER TAXI RANK.

7.1.1.3 VOSLOORUS TRANSFER TAXI RANK (Origin), BENONI STATION-LAKESIDE MAIN TAXI RANK (Destination) -GPEMM(VBDTA)3132A1(10010V1001SY00057250)FROM VOSLOORUS TRANSFER TAXI RANK LOAD, TURN RIGHT INTO BARRY MARAIS STREET, PROCEED STRAIGHT AND JOIN VAN DYK STREET, TURN RIGHT INTI JUBILLEE STREET, PROCEED STRAIGHT INTO CARNIVAL MALL DROP OFF AND LOAD, TURN LEFT INTO HEIDELBURG ROAD, PROCEED STRAIGHT ANDN TURN LEFT INTO ACTOVILLE, TURN RIGHT INTO LUTON STREET, INTO BENONI STATION TAXI RANK DROP OFF AND LOAD, PROCEED STRAIGHT INTO LOTON STREET, TURN RIGHT INTO HARPUR STREET, TURN LEFT INTO VOORTREKKER STREET, PROCEED STRAIGHT INTO NORTHMEAD, PROCEED STRAIGHT INTO SOUTH AND MAIN STREET DROP OFF AND LOAD, PROCEED STRAIGHT INTO LAKESIDE MALL TAXI RANK DROP OFF AND LOAD.

RETURN ROUTE: FROM LAKESIDE MALL TAXI RANK,TURN LEFT INTO WILLSTEAD STREET ,TURN LEFT INTO VOORTREKKER STREET,TURN RIGHT INTO TOM JONES STREET, INTO HEIDELBURG ROAD INTO VOSLOORUS TRANFER TAXI RANK.

7.1.1.3 EAST RAND MALL TEMPORARY ALLOCATED TAXI RANK (Origin), DAVEYTON MAIN TAXI RANK (Destination) -GPEMM(VBDTA)3134(1001001001K000057251)FROM EAST RAND MALL ALLOCATED TAXI RANK LOAD, TURN RIGHT INTO NORTH RAND ROAD DROP OFF AND LOAD,TURN LEFT INTO ATLAS ROAD DROP OFF LOAD,PROCEED STRAIGHT AND JOIN N12,OFF RAMP INTO HEALD ROAD,TURN RIGHT INTO R51 DROP OFF AND LOAD,PROCEED STRAIGHT INTO DAVEYTON TAXI RANK DROP OFF AND LOAD AND RETURN BACK SAME ROUTE TO EAST RAND MALL TEMPORARY ALLOCATED TAXI RANK.

ALTERNATIVE RETURN ROUTE: FROM THE TAXI RANK, TURN LEFT INTO EISELEN STREET, TURN RIGHT INTO HEALD ROAD, PROCEED STRAIGHT AND JOIN HARRY GWALA, PROCEED STRAIGHT INTO CLOVERDEAN, TURN LEFT INTO PUTFONTEIN ROAD, PROCEED STRAIGHT AND TURN RIGHT INTO N12, TURN LEFT INTO RIETFONTEIN ROAD, INTO EAST RAND MALL TEMPORARY ALLOCATED TAXI RANK.

- 7.1.1.4 DUNSWART STATION TAXI RANK (Origin), Pongola Taxi Rank (Destination) -GPEMM(VBDTA)3108.INP(1001JS20019F10119225)FROM DUNSWART STATION TAXI RANK LOAD,TURN RIGHT INTO MAIN REEF ROAD, TURN RIGHT INTO VAN DYK, TURN LEFT INTO JUBILEE ROAD, TURN RIGHT INTO HEIDELBERG ROAD AND TURN LEFT INTO N17 FREEWAY TO LEANDRA, TURN RIGHT INTO N2 ROAD, PROCEED STRAIGHT INTO KINROSS DROP OFF, PASS THE FOLLOWING TOWNS: TRICHARDT DROP OFF, BETHAL DROP OFF, ERMELO DROP OFF, PIET RETIEF TAXI RANK DROP OFF, PROCEED STRAIGHT INTO PONGOLA TAXI RANK DROP OFF AND LOAD AND RETURN BACK SAME ROUTE TO DUNSWART STATION TAXI RANK.
- 7.1.1.4 VOSLOORUS TRANSFER TAXI RANK (Origin), Pietermaritzburg Taxi Rank (Destination) -GPEMM(VBDTA)3109.INP(10010V20018310119226)FROM VOSLOORUS TRANSFER TAXI RANK LOAD, TURN RIGHT INTO BARRY MARAIS ROAD, TURN LEFT INTO N3, PROCEED STRAIGHT INTO HEIDELBERG, PASS THE FOLLOWING TOWNS: VILLIERS, WARDEN, HARRYSMITH, DROP OFF, VAN REENEN, PROCEED STRAIGHT INTO LADYSMITH TAXI RANK DROP OFF, PROCEED STRAIGHT INTO COLENZO, ESCOURT, MOOI RIVER INTO PIETERMARITZBURG TAXI RANK DROP OFF ONLY AND RETURN BACK SAME ROUTE TO LADYSMITH TAXI RANK LOAD AND RETURN BACK SAME ROUTE TO VOSLOORUS TRANSFER TAXI RANK.
- 7.1.1.4 VOSLOORUS TRANSFER TAXI RANK (Origin), Pietersburg Central (Pietersburg) (Destination) -GPEMM(VBDTA)3110.INP(10010V52090G10119227)FROM VOSLOORUS TRANSFER TAXI RANK, TURN RIGHT INTO BARRY MARAIS ROAD, TURN LEFT INTO M43, TURN LEFT INTO RIETFONTEIN ROAD, PROCCED STRAIGHT AND JOIN R21, AND PASS JOHANNESBURG INTERNATIONAL AIRPORT, PROCEED AND TURN LEFT ON THE OFF RAMP JOINING N1, PROCEED STRAIGHT INTO PIETERSBURG FREEWAY AND INTO PIETERSBURG STATION DROP OFF AND LOAD AND RETURN BACK SAME ROUTE TO VOSLOORUS TRANSFER TAXI RANK.

- 7.1.1.4 VOSLOORUS TRANSFER TAXI RANK (Origin), Ulundi Plaza Taxi Rank (Destination) -GPEMM(VBDTA)3112.INP(10010V20019I10119229)FROM VOSLOORUS TRANSFER TAXI RANK LOAD TURN RIGHT INTO BARRY MARAIS, TURN LEFT INTO N3, TURN LEFT INTO R23 BALFOUR ROAD, PROCEED STRAIGHT INTO MPUMALANGA, PROCEED STRAIGHT INTO R23, PROCEED STRAIGHT INTO STANDERTON TAXI RANK DROP OFF RETURN BACK TO R23, TURN RIGHT INTO ROMBARD STREET, TURN LEFT INTO HANDEL STREET, PROCEED STRAIGHT INTO VOLKRUST TAXI RANK DROP OFF, PROCEED STRAIGHT INTO N11, TURN LEFT INTO R34, PASS UTRECHT R33, TURN LEFT INTO R34, PROCEED STRAIGHT INTO VRYHEID ROAD, INTO VRYHEID TAXI RANK DROP OFF, PASS BABANANGO, PROCEED STRAIGHT INTO R34 MELMOTH ROAD, PROCEED STRAIGHT INTO MELMOTH TAXI RANK DROP OFF, TURN RIGHT INTO PRINCESS MAGOGO STREET, PROCEED STRAIGHT INTO R66 MAHLABATHINI, TURN RIGHT INTO MKABAYI STREET, PROCEED STRAIGHT INTO ULUNDI TAXI RANK DROP OFF AND LOAD AND RETURN BACK SAME ROUTE TO VOSLOORUS TRANSFER TAXI RANK.
- 7.1.1.4 VOSLOORUS TRANSFER TAXI RANK (Origin), Ulundi Plaza Taxi Rank (Destination) -GPEMM(VBDTA)3112..A1.INP(10010V20019I10119230)FROM VOSLOORUS TRANSFER TAXI RANK LOAD TURN RIGHT INTO BARRY MARAIS, TURN LEFT INTO N3, TURN LEFT INTO R23 BALFOUR ROAD, PROCEED STRAIGHT INTO MPUMALANGA, PROCEED STRAIGHT INTO R23, PROCEED STRAIGHT INTO STANDERTON TAXI RANK DROP OFF RETURN BACK TO R23, TURN RIGHT INTO ROMBARD STREET, TURN LEFT INTO HANDEL STREET, PROCEED STRAIGHT INTO VOLKRUST TAXI RANK DROP OFF, PROCEED STRAIGHT INTO N11, TURN LEFT INTO R34, PASS UTRECHT R33, TURN LEFT INTO R34, PROCEED STRAIGHT INTO VRYHEID ROAD, INTO VRYHEID TAXI RANK DROP OFF, PASS BABANANGO, PROCEED STRAIGHT INTO R34 MELMOTH ROAD, PROCEED STRAIGHT INTO MELMOTH TAXI RANK DROP OFF, TURN RIGHT INTO PRINCESS MAGOGO STREET, PROCEED STRAIGHT INTO R66 MAHLABATHINI, TURN LEFT INTO R244 NTLAZATSHE ROAD, TURN LEFT INTO R700 DLEBE ROAD, PROCEED STRAIGHT INTO VULUNDI TAXI RANK DROP OFF AND LOAD AND RETURN BACK SAME ROUTE TO VOSLOORUS TRANSFER TAXI RANK.
- 7.1.1.4 VOSLOORUS TRANSFER TAXI RANK (Origin), Vryheid Taxi Rank (Destination) -GPEMM(VBDTA)3124.INP(10010V2001A410119231)FROM VOSLOORUS TRANSFER TAXI RANK LOAD, TURN RIGHT INTO BARRY MARAIS, TURN LEFT INTO N3, TURN LEFT INTO R23 BALFOUR ROAD, PROCEED STRAIGHT INTO MPUMALANGA, PROCEED STRAIGHT INTO R23, PROCEED STRAIGHT INTO STANDERTON TAXI RANK DROP OFF RETURN BACK TO R23, TURN RIGHT INTO ROMBARD STREET, TURN LEFT INTO HANDEL STREET, PROCEED STRAIGHT INTO VOLKRUST TAXI RANK DROP OFF, TURN LEFT INTO N11, TURN LEFT INTO R34 UTRECHT, PROCEED STRAIGHT AND TURN LEFT INTO VRYHEID TOWN INTO VRYHEID TAXI RANK DROP OFF, PROCEED STRAIGHT INTO MONDLO TAXI RANK DROP OFF AND LOAD AND RETURN BACK SAME ROUTE TO VOSLOORUS TRANSFER TAXI RANK.
- 7.1.1.4 VOSLOORUS TRANSFER TAXI RANK (Origin), Nqutu Taxi Rank (Destination) -GPEMM(VBDTA)3126.INP(10010V2001A010119233)FROM VOSLOORUS TRANSFER TAXI RANK LOAD, TURN RIGHT INTO BARRY MARAIS ROAD, TURN LEFT INTO N3 FREEWAY, PASS HEIDELBURG AND TURN LEFT INTO R23, PASS THE FOLLOWING TOWNS :BALFOUR, GREYLINGSTAD, STANDERTON, VOLKSRAST, PROCEED STRAIGHT AND JOIN N11, PASS NEWCASTLE, TURN LEFT INTO DUNNOUSER, TURN LEFT INTO R621, DUNDEE ROAD, TURN LEFT INTO DUNDEE TAXI RANK DROP OFF, RETURN BACK TO R621, TURN LEFT INTO R68, PROCEED STRAIGHT INTO NQUTU TAXI RANK DROP OFF AND LOAD AND RETURN BACK SAME ROUTE TO VOSLOORUS TRANSFER TAXI RANK. ALTERNATIVE RETURN ROUTE: FROM NQUTHU TAXI RANK TURN RIGHT INTO R34. PROCEED STRAIGHT INTO

ALTERNATIVE RETURN ROUTE: FROM NQUTHU TAXI RANK TURN RIGHT INTO R34, PROCEED STRAIGHT INTO BLOOD RIVER, PROCEEED STRAIGHT INTO UTRECHT, PROCEED STRAIGHT AND JOIN N11, BACK SAME ROUTE TO VOSLOORUS TRANSFER TAXI RANK.

- 7.1.1.4 VOSLOORUS TRANSFER TAXI RANK (Origin), Newcastle Taxi Rank (Destination) -GPEMM(VBDTA)3133.INP(10010V20018Z10119234)FROM VOSLOORUS TRANSFER TAXI RANK LOAD, TURN RIGHT INTO BARRY MARAIS ROAD,TURN LEFT INTO N3 FREEWAY, PASS HEIDELBURG AND TURN LEFT INTO R23, PASS THE FOLLOWING TOWNS: BALFOUR, GREYLINGSTAD, STANDERTON, VOLKSRAST, PROCEED STRAIGHT AND JOIN N11, PROCEED STRAIGHT INTO NEWCASTLE TAXI RANK DROP OFF AND LOAD AND RETURN BACK SAME ROUTE TO VOSLOORUS TRANSFER TAXI RANK.
- 7.1.1.4 VOSLOORUS TRANSFER TAXI RANK (Origin), Dennilton (Greater Groblersdal Rural) (Destination) -GPEMM(VBDTA)3137.INP(10010V8200UX10119236)FROM DUNSWARTSTATION TAXI RANK LOAD, PROCEED STRAIGHT INTO ATLAS ROAD, TURN RIGHT INTO N12 FREEWAY OFF-RAMP, PROCEED STRAIGHT INTO OLD PRETORIA ROAD R25, PROCEED STRAIGHT INTO BAPSFONTEIN DROP OFF, PROCEED STRAIGHT INTO BRONKHORSPRUIT DROP OFF, PROCEED STRAIGHT INTO VERENA DROP OFF, PROCEED STRAIGHT INTO DENNILTON TAXI RANK DROP OFF AND LOAD, AND RETURN BACK THE SAME ROUTE TO VOSLOORUS TRAN SFER TAXI RANK.

- 7.1.1.4 VOSLOORUS TRANSFER TAXI RANK (Origin), Nkandla Taxi Rank (Destination) -GPEMM(VBDTA)3141.INP(10010V20019Z10119238)FROM VOSLOORUS TRANSFER TAXI RANK LOAD, TURN RIGHT INTO BARRY MARAIS ROAD, TURN LEFT INTO N3, PASS HEIDELBURG, PROCEED STRAIGHT AND OFF RAMP INTO R23, PROCEED STRAIGHT INTO BALFOUR, PROCEED STRAIGHT AND PASS STANDERTON, TURN RIGHT INTO N11, TURN LEFT INTO R34, PROCEED STRAIGHT INTO UTRECHT, PROCEED STRAIGHT AND PASS BLOOD RIVER, PROCEED STRAIGHT AND PASS NQUTHU, PROCEED STRAIGHT AND TURN RIGHT INTO P50/3 ROAD, PROCEED STRAIGHT INTO FORTRUIS SHOP, DROP OFF, PROCEED STRAIGHT INTO NKANDLA, TURN RIGHT INTO NKANDLA TAXI RANK DROP OFF AND LOAD AND RETURN BACK SAME ROUTE TO VOSLOORUS TRANSFER TAXI RANK.
- 7.1.1.5 VOSLOORUS TRANSFER TAXI RANK (Origin), Babanango Taxi Rank (Destination) -GPEMM(VBDTA)3142.INP(10010V20019R10119240)FROM VOSLOORUS TRANSFER TAXI RANK LOAD TURN RIGHT INTO BARRY MARAIS ROAD, TURN LEFT INTO N3, PASS HEIDELBURG, TURN LEFT INTO R23, PASS BALFOUR, GREYLINGSTAD, STANDERTON, VOLKRAST, PROCEED STRAIGHT AND JOIN N11, TURN LEFT INTO UTRECHT R34, PROCEED STRAIGHT INTO BLOOD RIVER, PROCEED STRAIGHT INTO NQUTHU TAXI RANK, PROCEED STRAIGHT INTO BABANANGO TAXI RANK DROP OFF AND LOAD AND RETURN BACK SAME ROUTE TO VOSLOORUS TRANSFER TAXI RANK.
- 7.1.1.5 VOSLOORUS TRANSFER TAXI RANK (Origin), Dundee Taxi Rank (Destination) -GPEMM(VBDTA)3143.INP(10010V2001AT10119241)FROM VOSLOORUS TRANSFER TAXI RANK LOAD, TURN RIGHT INTO BARRY MARAIS ROAD, TURN LEFT INTO N3, PASS HEIDELBURG, TURN LEFT INTO R23, PASS BALFOUR, GREYLINGSTAD, STANDERTON, VOLKRAST, PROCEED STRAIGHT AND JOIN N11, PASS NEW CASTLE, TURN LEFT INTO DUNHOUSER R621, TURN LEFT INTO DUNDEE TAXI RANK DROP OFF AND LOAD AND RETURN BACK SAME ROUTE TO VOSLOORUS TRANSFER TAXI RANK.
- 7.1.1.5 VOSLOORUS TRANSFER TAXI RANK (Origin), Nongoma Taxi Rank (Destination) -GPEMM(VBDTA)3144.INP(1001OV20019H10119242)FROM VOSLOORUS TRANSFER TAXI RANK LOAD, TURN RIGHT INTO BARRY MARAIS ROAD, TURN LEFT INTO N3, PASS HEIDELBURG,TURN LEFT INTO R23, PASS BALFOUR, GREYLINGSTAD, STANDERTON, BOMBARD STREET, HANDEL STREET, BOTHA ROAD, STANDERTON TOWN, VOLKRAST, JUBERT LAINGSNER VOLKRAST TOWNPROCEED STRAIGHT AND JOIN N11, TURN LEFT INTO R34, PASS UTRECHT ROAD, TURN LEFT INTO BLOOD RIVER, PROCEED STRAIGHT INTO VRYHEID TOWN, TURN LEFT INTO HLOBANE R69, PASS ALFA, PASS NGOME, TURN RIGHT INTO R618, PROCEED STRAIGHT INTO NONGOMA TAXI RANK DROP OFF AND LOAD AND RETURN BACK SAME ROUTE TO VOSLOORUS TRANSFER TAXI RANK.

3) 2086 NOTSI STREET, KAGISO 2, KAGISO, 1754 GREATER KRUGERSDORP TAXI ASSOCIATION	
5) 1 x 12 (Seating)	
Gazette Number: GPGWR274(NEW APPLICATIONS) (03 Apr 2017)	

7.1.) Proposed List of Routes

7.1.1.) Minibus taxi-type service

- 7.1.1.1. Kagiso Main Taxi Rank (Kagiso) (Origin), Witpoortjie Shopping Center Temporary allocated Taxi Rank (Destination) -GPWRDMGKTA0402(1000CB1001F500050147)FROM KAGISO MAIN TAXI RANK, LOAD, TURN RIGHT INTO SEBENZISA DRIVE, TURN LEFT INTO GEBA STREET, TURN RIGHT INTO ADCOCK STREET, TURN RIGHT INTO SHANON STREET, TURN LEFT INTO BELL STREET, PROCEED AND TURN RIGHT INTO DUBLIN STREET, PROCEED AND TURN RIGHT INTO OLIVER STREET, TURN RIGHT INTO WITPOORTJIE SHOPPING CENTER TEMPORARY ALLOCATED TAXI RANK. DROP OFF AND LOAD AND RETURN BACK USING SAME ROUTE.
- 7.1.1.2. Kagiso Main Taxi Rank (Kagiso) (Origin), Vlakfontein Temporary Allocated Taxi Rank (Destination) -GPWRDMGKTA0401(1000CB1001F310050148)FROM KAGISO MAIN TAXI RANK, LOAD, TURN RIGHT INTO SEBENZISA DRIVE, TURN LEFT INTO GEBA STREET, PROCEED AND TURN RIGHT INTO JACOB STREET, TURN RIGHT INTO ADCOCK STREET, PROCEED INTO IMPALA ROAD, PROCEED TO VLAKFONTEIN TEMPORARY ALLOCATED TAXI RANK, DROP OFF AND LOAD AND RETURN USING SAME ROUTE
- 7.1.1.3. KAGISO MAIN TAXI RANK (SONOP GARAGE) (Origin), Westgate Main Taxi Rank (Roodepoort) (Destination) -GPWRDMGKTA0406(1001F91001F810050145)FROM KAGISO SONOP MAIN TAXI RANK, LOAD, TURN RIGHT INTO KAGISO AVENUE, PROCEED INTO TUDOR ROAD, PROCEED AND TURN LEFT INTO STATION STREET, TURN LEFT INTO WINDSOR ROAD, AND TURN LEFT INTO LUIPAARD ROAD, PROCEED AND TURN RIGHT INTO BARRAT ROAD, TURN RIGHT INTO ONTDEKKERS ROAD, PROCEED AND TURN RIGHT INTO BOONEY-DOONE

STREET, TURN RIGHT INTO WEST GATE SHOPPING CENTRE MAIN TAXI RANK. DROP OFF AND LOAD.RETURN BACK USING SAME ROUTE DROP OFF AND LOAD AT WILRO GATE AND PRINCESS CROSSING ON FORWARD AND RETURN TRIPS.

- 7.1.1.4. KAGISO MAIN TAXI RANK (SONOP GARAGE) (Origin), Kagiso Ext 12 Main Taxi Rank (Destination) -GPWRDMGKTA0411(1001F91001FC00050146)FROM KAGISO SONOP MAIN RANK, LOAD TURN RIGHT INTO SEBENZISA STREET, TURN RIGHT TO GEBA STREET, PROCEED PASS MAIN REEF ROAD UNTIL KAGISO EXT 12 MAIN TAXI RANK, DROP OFF AND PICK UP, TURN LEFT INTO SANPIPER STREET, PROCEED TO SWANNEVILLE AND DROP OFF ALONG THE ROUTE. RETURN TO KAGISO SONOP ON THE SAME ROUTE
- 7.1.1.5. Kagiso Main Taxi Rank (Kagiso) (Origin), Chamdor Industrial area (* Round route back to origin) (Destination) -GPWRDMGKTA0403(1000CB1001F600050137)FROM KAGISO MAIN TAXI RANK, LOAD, TURN RIGHT INTO KAGISO AVENUE, TURN RIGHT INTO JACOB STREET, PROCEED AND TURN LEFT INTO FRANSEN STREET, PROCEED AND TURN RIGHT INTO MACLEAN STREET, TURN RIGHT INTO ADCOCK STREET IN CHAMDOR, DROP OFF AND LOAD, TURN BACK AND RETURN BACK USING SAME ROUTE TO KAGISO MAIN TAXI RANK.
- 7.1.1.6. Leratong Hospital Main Taxi Rank (Origin), WITPOORTJIE SHOPPING CENTER MAIN TAXI RANK (Destination) -GPWRDMGKTA0420(1000CO1001FI00050138)FROM LERATONG HOSPITAL MAIN TAXI RANK, LOAD, TURN LEFT INTO ADCOCK STREET, TURN RIGHT INTO SHANNON STREET, TURN LEFT INTO BELL STREET, TURN RIGHT INTO DUBLIN STREET AND TURN RIGHT INTO OLIVER STREET, PROCEED UNTIL PICK N' PAY SHOPPING CENTRE, DROP OFF AND LOAD. RETURN BACK USING SAME ROUTE
- 7.1.1.7. Leratong Hospital Main Taxi Rank (Origin), CHAMDOR DROP OFF AND PICK UP POINT AT FRANSEN STREET (Destination) - GPWRDMGKTA0412(1000CO1001FD00050139)FROM LERATONG HOSPITAL MAIN TAXI RANK, LOAD, TURN LEFT INTO ADCOCK STREET, TURN LEFT INTO MCLEAN STREET, PROCEED AND TURN LEFT INTO FRANSEN STREET, TURN LEFT INTO JACOB STREET AND TURN RIGHT INTO ADCOCK AVENUE, PROCEED AND TURN RIGHT INTO LERATONG HOSPITAL MAIN TAXI RANK.DROP OFF AND PICK UP ALONG THE ROUTE
- 7.1.1.8. KAGISO MAIN TAXI RANK (SONOP GARAGE) (Origin), LERATONG HOSPITAL MAIN TAXI RANK (Destination) -GPWRDMGKTA0410(1001F91001FB00050140)FROM KAGISO SONOP MAIN TAXI RANK, LOAD, TURN RIGHT INTO SEBENZISA STREET, TURN LEFT INTO MOOROSI, TURN LEFT INTO THEMBA STREET, AND TURN LEFT INTO KAGISO AVENUE, AND TURN RIGHT INTO SEBENZISA STREET, AND TURN LEFT INTO GEBA STREET, AND TURN RIGHT INTO JACOB STREET, AND TURN RIGHT INTO ADCOCK STREET, AND ENTER THE LERATONG HOSPITAL MAIN TAXI RANK, DROP OFF AND LOAD AND RETURN USING SAME ROUTE.
- 7.1.1.9. KAGISO MAIN TAXI RANK (SONOP GARAGE) (Origin), PRETORIA STATION MAIN TAXI RANK (BOSMAN STREET) (Destination) - GPWRDMGKTA0407(1001F91001FJ10050141)FROM KAGISO SONOP MAIN TAXI RANK, LOAD, TURN RIGHT INTO KAGISO AVENUE, TURN LEFT INTO STATION ROAD, TURN LEFT INTO WINDSOR STREET, TURN RIGHT INTO PARDEKRAAL ROAD, TURN LEFT INTO LUIPAARD STREET, TURN RIGHT INTO MARKET, PROCEED INTO R28, PROCEED AND JOIN N14, PROCEED UNTIL YOU ENTER BEN SCHOEMAN ROAD, PROCEED AND ENTER PRETORIA AT C-MAXIMUM PRISON ON POTGIETER STREET, TURN RIGHT INTO JACOB MAREE STREET, PROCEED AND ENTER BOSMAN STREET MAIN TAXI RANK, DROP OFF AND LOAD,

ALTENATIVELY,

FROM POTGIETER STREET, TURN LEFT INTO PROES STREET, TURN LEFT INTO JERUSALEM STREET AND PROCEED TO MARABASTAD TAXI RANK, OFFLOAD ONLY AND RETURN BACK TO BOSMAN STATION MAIN TAXI RANK.RETURN BACK THE SAME ROUTE TO KAGISO SONOP MAIN TAXI RANK

7.1.1.1 KAGISO MAIN TAXI RANK (SONOP GARAGE) (Origin), KRUGERSDORP MAIN TAXI RANK (Pretoria Street) (Destination) - GPWRDMGKTA0409(1001F91000CD00050142)FROM KAGISO SONOP MAIN TAXI RANK, LOAD, TURN RIGHT INTO KAGISO AVENUE, PROCEED TO KAGISO 1, TURN RIGHT INTO DASTILE STREET, PROCEED AND TURN LEFT INTO MACLEAN STREET, PROCEED AND TURN RIGHT INTO TUDOR ROAD, PROCEED AND TURN LEFT INTO MACLEAN STREET, PROCEED AND TURN RIGHT INTO TUDOR ROAD, PROCEED AND TURN LEFT INTO STATION ROAD, PROCEED AND TURN LEFT INTO WINSOR ROAD, PROCEED AND TURN RIGHT INTO FOUNTAIN STREET, PROCEED AND TURN LEFT INTO STATION ROAD, TURN LEFT INTO STATION ROAD, TURN LEFT INTO STATION ROAD, PROCEED AND TURN RIGHT INTO FOUNTAIN STREET, PROCEED AND TURN RIGHT INTO PRETORIA STREET, PROCEED AND TURN RIGHT INTO PRETORIA STREET, PROCEED AND ENTER THE KRUGERSDORP PRETORIA STREET MAIN TAXI RANK, DROP OF AND LOAD.

ALTERNATIVE ROUTE:

FROM CNR SEBENZISA AND KAGISO DRIVE MINI RANK, TURN LEFT INTO SEBENZISA DRIVE, PROCEED AND PASS KAGISO AVENUE, PROCEED AND TURN LEFT INTO MOOROSI STREET, PROCEED AND TURN LEFT INTO THEMBA DRIVE, PROCEED AND TURN LEFT INTO KAGISO AVENUE, PROCEED AND TURN LEFT INTO OTLEGA DRIVE, PROCEED AND TURN RIGHT INTO K13, PROCEED INTO PAARDEKRAAL DRIVE R28, PROCEED AND TURN LEFT INTO LUIPAARD STREET, PROCEED AND TURN RIGHT INTO MARKET STREET, PROCEED AND TURN LEFT INTO COMMISSIONER STREET, PROCEED AND TURN RIGHT INTO FOUNTAIN STREET, PROCEED AND ENTER THE KRUGERSDORP PRETORIA STREET MAIN TAXI RANK.

RETURN USING SAME ROUTES

- 7.1.1.1 KAGISO MAIN TAXI RANK (SONOP GARAGE) (Origin), LUIPAARDSVLEI STATION MAIN TAXI RANK (Destination) -GPWRDMGKTA0408(1001F91000CV00050143)FROM KAGISO SONOP MAIN TAXI RANK, LOAD, TURN RIGHT INTO KAGISO AVENUE, PROCEED TO KAGISO 1, TURN RIGHT INTO DASTILE STREET, PROCEED AND TURN RIGHT INTO INTO AINSLIE AVENUE, PROCEED AND TURN LEFT INTO MACLEAN STREET, PROCEED AND TURN RIGHT INTO TUDOR ROAD, PROCEED AND TURN LEFT INTO STATION ROAD, PROCEED AND TURN RIGHT INTO WINSOR ROAD, PROCEED AND TURN LEFT MAIN REEF ROAD, PROCEED AND TURN RIGHT INTO BARRAT ROAD, PROCEED AND TURN RIGHT INTO THE LUIPAARDSVLEI STATION MAIN TAXI RANK, DROP OFF AND LOAD. RETURN THE SAME ROUTE DROP OFF AND PICK UP ALONG THE ROUTE.
- 7.1.1.1 KAGISO MAIN TAXI RANK (SONOP GARAGE) (Origin), Monument Shopping Center Taxi Rank (Krugersdorp) (Destination) - GPWRDMGKTA0405(1001F91000CW00050144)FROM KAGISO SONOP MAIN TAXI RANK, LOAD, TURN RIGHT INTO KAGISO AVENUE, PROCEED TO KAGISO 1, TURN RIGHT INTO DASTILE STREET, PROCEED AND TURN LEFT INTO AINSLIE AVE, PROCEED AND TURN LEFT INTO MACLEAN STREET, PROCEED AND TURN RIGHT INTO TUDOR ROAD, PROCEED AND TURN LEFT INTO STATION ROAD, PROCEED AND TURN RIGHT INTO WINSOR ROAD, PROCEED AND TURN LEFT MAIN REEF ROAD, PROCEED AND TURN RIGHT INTO WINSOR ROAD, TURN LEFT RESNICK STREET, PROCEED AND TURN LEFT INTO VOORTREKKER ROAD, PROCEED AND TURN LEFT RESNICK STREET, PROCEED AND TURN LEFT INTO VOORTREKKER ROAD, PROCEED AND TURN RIGHT INTO ATHOS CENTER TEMPORARY ALLOCATED TAXI RANK DROP OFF AND LOAD AND RETURN BACK USING SAME ROUTE.
- 7.1.1.1 Kagiso Ext 12 Main Taxi Rank (Origin), Leratong Hospital Main Taxi Rank (Destination) -GPWRDMGKTA0418(1001FC1000CO00050130)FROM KAGISO EXT 12 MAIN TAXI RANK, LOAD, TURN RIGHT INTO GEBA STREET, PROCEED AND TURN RIGHT INTO MAIN REEF ROAD, PROCEED AND TURN LEFT INTO ADCOCK STREET, TURN LEFT INTO THE LERATONG HOSPITAL MAIN TAXI RANK, DROP OFF AND LOAD.RETURN BACK USING SAME ROUTE
- 7.1.1.1 Kagiso Ext 12 Main Taxi Rank (Origin), CHAMDOR PILLANS STREET DROP OFF AND PICK UP POINT (Destination) -GPWRDMGKTA0419(1001FC1001FE00050131)FROM KAGISO EXT 12 MAIN TAXI RANK, LOAD, TURN RIGHT INTO GEBA STREET, TURN LEFT INTO JACOB STREET, PROCEED AND TURN RIGHT INTO FRANSEN STREET, TURN LEFT INTO MCLEAN STREET AND TURN LEFT INTO PILLANS STREET, DROP OFF AND LOAD, PROCEED AND TURN LEFT INTO JACOB STREET, TURN RIGHT INTO GEBA AND PROCEED TO KAGISO EXT 12 MAIN TAXI RANK.
- 7.1.1.1 KAGISO EXT 12, 13, 14 MAIN TAXI RANK AT GEBA STREET (Origin), Monument Shopping Center Taxi Rank (Krugersdorp) (Destination) - GPWRDMGKTA0417(1001FF1000CW00050132)FROM KAGISO EXT 12, 13, 14 MAIN TAXI RANK AT GEBA STREET, LOAD, TURN RIGHT INTO GEBA STREET, TURN LEFT INTO JACOB STREET, AND TURN RIGHT FRASEN STREET, TURN RIGHT INTO MCLEAN, TURN LEFT INTO ADCOCK STREET, PROCEED PASS MAIN STREET, TURN RIGHT INTO BARRAT STREET, TURN LEFT INTO VOORTREKKER ROAD, PROCEED AND TURN RIGHT INTO MONUMENT SHOPPING COMPLEX MAIN TAXI RANK, DROP OFF AND LOAD, RETURN USING THE SAME ROUTE BACK TO KAGISO EXT 12, 13 AND 14 TAXI RANK AT GEBA STREET.
- 7.1.1.1 KAGISO EXT 6 TEMPORARY ALLOCATED TAXI RANK (BOMENO STREET) (Origin), LERATONG HOSPITAL MAIN TAXI RANK (Destination) - GPWRDMGKTA0421(1001FH1001FB00050133)FROM KAGISO EXT 6 TEMPORARY ALLOCATED TAXI RANK, LOAD, PROCEED INTO BOMENO STREET, TURN LEFT INTO UTHWANONG STREET, PROCEED AND TURN RIGHT INTO GEBA STREET, TURN LEFT INTO MAIN REEF ROAD, TURN LEFT INTO ADCOCK STREET, PROCEED AND TURN LEFT INTO LERATONG HOSPITAL MAIN TAXI RANK, DROP OFF AND LOAD.RETURN USING SAME ROUTE.
- 7.1.1.1 Kagiso Ext 12 Main Taxi Rank (Origin), LUIPAARDSVLEI STATION MAIN TAXI RANK (Destination) -GPWRDMGKTA0416(1001FC1000CV00050134)FROM KAGISO EXT.12 MAIN TAXI RANK, LOAD, TURN RIGHT INTO GEBA STREET, PROCEED AND TURN LEFT INTO JACOB STREET, PROCEED AND TURN RIGHT INTO FRANSEN STREET, PROCEED AND TURN RIGHT INTO MACLEAN STREET, PROCEED AND TURN LEFT INTO ADCOCK STREET, PROCEED PASS MAIN REEF ROAD, TURN LEFT INTO BARRAT ROAD, TURN LEFT INTO THE LUIPAARDSVLEI STATION MAIN TAXI RANK, DROP OFF AND LOAD. RETURN USING THE SAME ROUTE BACK TO KAGISO MAIN TAXI RANK
- 7.1.1.1 Kagiso Main Taxi Rank (Kagiso) (Origin), Leratong Hospital Main Taxi Rank (Destination) -GPWRDMGKTA0423(1000CB1000CO00050135)FROM KAGISO MAIN TAXI RANK, LOAD, TURN LEFT INTO KAGISO AVENUE, PROCEED TO KAGISO MALL, DROP OFF, TURN LEFT INTO MAIN REEF AND TURN LEFT NTO ADCOCK STREET, PROCEED AND TURN LEFT INTO LERATONG HOSPITAL MAIN TAXI RANK, DROP OFF AND LOAD. RETURN USING SAME ROUTE.
- 7.1.1.1 KAGISO MAIN TAXI RANK (SONOP GARAGE) (Origin), Johannesburg Temporary allocated Taxi Rank (C/o Plein and King George Street) (Destination) - GPWRDMGKTA0404(1001F91001F710050136)FROM KAGISO MAIN TAXI RANK, LOAD, TURN RIGHT INTO KAGISO AVENUE, PROCEED AND JOIN TUDOR ROAD. TURN LEFT INTO STATION STREET AND TURN RIGHT INTO WINDSOR ROAD, PROCEED AND TURN LEFT INTO LUIPAARD STREET, TURN RIGHT INTO BARRAT ROAD, PROCEED INTO ONTDEKKERS ROAD, PROCEED INTO SMITH STREET, TURN RIGHT INTO KING GEORGE STREET, TURN RIGHT INTO NOORD STREET, DROP OFF AND LOAD.

7.1.1.2 KAGISO EXT 8 TEMPORARY ALLOCATED TAXI RANK (OTLEGA STREET) (Origin), Leratong Hospital Main Taxi Rank (Destination) - GPWRDMGKTA0422(1001FG1000CO00050149)FROM KAGISO EXT 8 TEMPORARY ALLOCATED TAXI RANK, LOAD, PROCEED INTO OTLEGA STREET, TURN LEFT INTO GEBA STREET, TURN RIGHT INTO JACOB STREET, TURN RIGHT INTO ADCOCK STREET, TURN RIGHT INTO LERATONG HOSPITAL MAIN TAXI RANK, DROP OFF AND LOAD.RETURN USING THE SAME ROUTE

1) AOGPGP0121524 2) K ZUNGU 8209305833088 8	3) 8 13768 ALBERT LUTHULI S, KAGISO, WESTRAND, 1754 GREATER KRUGERSDORP TAXI ASSOCIATION
4) not available New OL6)	5) 1 x 15 (Seating) Gazette Number: GPGWR274(NEW APPLICATIONS) (03 Apr 2017)

7.1.) Proposed List of Routes

- 7.1.1.1. Kagiso Main Taxi Rank (Kagiso) (Origin), Witpoortjie Shopping Center Temporary allocated Taxi Rank (Destination) -GPWRDMGKTA0402(1000CB1001F500050147)FROM KAGISO MAIN TAXI RANK, LOAD, TURN RIGHT INTO SEBENZISA DRIVE, TURN LEFT INTO GEBA STREET, TURN RIGHT INTO ADCOCK STREET, TURN RIGHT INTO SHANON STREET, TURN LEFT INTO BELL STREET, PROCEED AND TURN RIGHT INTO DUBLIN STREET, PROCEED AND TURN RIGHT INTO OLIVER STREET, TURN RIGHT INTO WITPOORTJIE SHOPPING CENTER TEMPORARY ALLOCATED TAXI RANK. DROP OFF AND LOAD AND RETURN BACK USING SAME ROUTE.
- 7.1.1.2. KAGISO EXT 8 TEMPORARY ALLOCATED TAXI RANK (OTLEGA STREET) (Origin), Leratong Hospital Main Taxi Rank (Destination) - GPWRDMGKTA0422(1001FG1000CO00050149)FROM KAGISO EXT 8 TEMPORARY ALLOCATED TAXI RANK, LOAD, PROCEED INTO OTLEGA STREET, TURN LEFT INTO GEBA STREET, TURN RIGHT INTO JACOB STREET, TURN RIGHT INTO ADCOCK STREET, TURN RIGHT INTO LERATONG HOSPITAL MAIN TAXI RANK, DROP OFF AND LOAD.RETURN USING THE SAME ROUTE
- 7.1.1.3. KAGISO MAIN TAXI RANK (SONOP GARAGE) (Origin), Johannesburg Temporary allocated Taxi Rank (C/o Plein and King George Street) (Destination) GPWRDMGKTA0404(1001F91001F710050136)FROM KAGISO MAIN TAXI RANK, LOAD, TURN RIGHT INTO KAGISO AVENUE, PROCEED AND JOIN TUDOR ROAD. TURN LEFT INTO STATION STREET AND TURN RIGHT INTO WINDSOR ROAD, PROCEED AND TURN LEFT INTO LUIPAARD STREET, TURN RIGHT INTO BARRAT ROAD, PROCEED INTO ONTDEKKERS ROAD, PROCEED INTO SMITH STREET, TURN RIGHT INTO KING GEORGE STREET, TURN RIGHT INTO NOORD STREET, DROP OFF AND LOAD.
- 7.1.1.4. Kagiso Ext 12 Main Taxi Rank (Origin), CHAMDOR PILLANS STREET DROP OFF AND PICK UP POINT (Destination) -GPWRDMGKTA0419(1001FC1001FE00050131)FROM KAGISO EXT 12 MAIN TAXI RANK, LOAD, TURN RIGHT INTO GEBA STREET, TURN LEFT INTO JACOB STREET, PROCEED AND TURN RIGHT INTO FRANSEN STREET, TURN LEFT INTO MCLEAN STREET AND TURN LEFT INTO PILLANS STREET, DROP OFF AND LOAD, PROCEED AND TURN LEFT INTO JACOB STREET, TURN RIGHT INTO GEBA AND PROCEED TO KAGISO EXT 12 MAIN TAXI RANK.
- 7.1.1.5. KAGISO EXT 6 TEMPORARY ALLOCATED TAXI RANK (BOMENO STREET) (Origin), LERATONG HOSPITAL MAIN TAXI RANK (Destination) - GPWRDMGKTA0421(1001FH1001FB00050133)FROM KAGISO EXT 6 TEMPORARY ALLOCATED TAXI RANK, LOAD, PROCEED INTO BOMENO STREET, TURN LEFT INTO UTHWANONG STREET, PROCEED AND TURN RIGHT INTO GEBA STREET, TURN LEFT INTO MAIN REEF ROAD, TURN LEFT INTO ADCOCK STREET, PROCEED AND TURN LEFT INTO LERATONG HOSPITAL MAIN TAXI RANK, DROP OFF AND LOAD.RETURN USING SAME ROUTE.
- 7.1.1.6. Kagiso Main Taxi Rank (Kagiso) (Origin), Leratong Hospital Main Taxi Rank (Destination) -GPWRDMGKTA0423(1000CB1000CO00050135)FROM KAGISO MAIN TAXI RANK, LOAD, TURN LEFT INTO KAGISO AVENUE, PROCEED TO KAGISO MALL, DROP OFF, TURN LEFT INTO MAIN REEF AND TURN LEFT NTO ADCOCK STREET, PROCEED AND TURN LEFT INTO LERATONG HOSPITAL MAIN TAXI RANK, DROP OFF AND LOAD. RETURN USING SAME ROUTE.
- 7.1.1.7. Kagiso Main Taxi Rank (Kagiso) (Origin), Chamdor Industrial area (* Round route back to origin) (Destination) -GPWRDMGKTA0403(1000CB1001F600050137)FROM KAGISO MAIN TAXI RANK, LOAD, TURN RIGHT INTO KAGISO AVENUE, TURN RIGHT INTO JACOB STREET, PROCEED AND TURN LEFT INTO FRANSEN STREET, PROCEED AND TURN RIGHT INTO MACLEAN STREET, TURN RIGHT INTO ADCOCK STREET IN CHAMDOR, DROP OFF AND LOAD, TURN BACK AND RETURN BACK USING SAME ROUTE TO KAGISO MAIN TAXI RANK.
- 7.1.1.8. Kagiso Ext 12 Main Taxi Rank (Origin), LUIPAARDSVLEI STATION MAIN TAXI RANK (Destination) -GPWRDMGKTA0416(1001FC1000CV00050134)FROM KAGISO EXT.12 MAIN TAXI RANK, LOAD, TURN RIGHT INTO GEBA STREET, PROCEED AND TURN LEFT INTO JACOB STREET, PROCEED AND TURN RIGHT INTO FRANSEN STREET, PROCEED AND TURN RIGHT INTO MACLEAN STREET, PROCEED AND TURN LEFT INTO ADCOCK

^{7.1.1.)} Minibus taxi-type service

STREET, PROCEED PASS MAIN REEF ROAD, TURN LEFT INTO BARRAT ROAD, TURN LEFT INTO THE LUIPAARDSVLEI STATION MAIN TAXI RANK, DROP OFF AND LOAD. RETURN USING THE SAME ROUTE BACK TO KAGISO MAIN TAXI RANK

- 7.1.1.9. KAGISO EXT 12, 13, 14 MAIN TAXI RANK AT GEBA STREET (Origin), Monument Shopping Center Taxi Rank (Krugersdorp) (Destination) - GPWRDMGKTA0417(1001FF1000CW00050132)FROM KAGISO EXT 12, 13, 14 MAIN TAXI RANK AT GEBA STREET, LOAD, TURN RIGHT INTO GEBA STREET, TURN LEFT INTO JACOB STREET, AND TURN RIGHT FRASEN STREET, TURN RIGHT INTO MCLEAN, TURN LEFT INTO ADCOCK STREET, PROCEED PASS MAIN STREET, TURN RIGHT INTO BARRAT STREET, TURN LEFT INTO VOORTREKKER ROAD, PROCEED AND TURN RIGHT INTO MONUMENT SHOPPING COMPLEX MAIN TAXI RANK, DROP OFF AND LOAD, RETURN USING THE SAME ROUTE BACK TO KAGISO EXT 12, 13 AND 14 TAXI RANK AT GEBA STREET.
- 7.1.1.1 Kagiso Ext 12 Main Taxi Rank (Origin), Leratong Hospital Main Taxi Rank (Destination) -GPWRDMGKTA0418(1001FC1000C000050130)FROM KAGISO EXT 12 MAIN TAXI RANK, LOAD, TURN RIGHT INTO GEBA STREET, PROCEED AND TURN RIGHT INTO MAIN REEF ROAD, PROCEED AND TURN LEFT INTO ADCOCK STREET, TURN LEFT INTO THE LERATONG HOSPITAL MAIN TAXI RANK, DROP OFF AND LOAD.RETURN BACK USING SAME ROUTE
- 7.1.1.1 KAGISO MAIN TAXI RANK (SONOP GARAGE) (Origin), Monument Shopping Center Taxi Rank (Krugersdorp) (Destination) - GPWRDMGKTA0405(1001F91000CW00050144)FROM KAGISO SONOP MAIN TAXI RANK, LOAD, TURN RIGHT INTO KAGISO AVENUE, PROCEED TO KAGISO 1, TURN RIGHT INTO DASTILE STREET, PROCEED AND TURN LEFT INTO AINSLIE AVE, PROCEED AND TURN LEFT INTO MACLEAN STREET, PROCEED AND TURN RIGHT INTO TUDOR ROAD, PROCEED AND TURN LEFT INTO STATION ROAD, PROCEED AND TURN RIGHT INTO WINSOR ROAD, PROCEED AND TURN LEFT MAIN REEF ROAD, PROCEED AND TURN RIGHT INTO BARRAT ROAD, TURN LEFT RESNICK STREET, PROCEED AND TURN LEFT INTO VOORTREKKER ROAD, PROCEED AND TURN RIGHT INTO ATHOS CENTER TEMPORARY ALLOCATED TAXI RANK DROP OFF AND LOAD AND RETURN BACK USING SAME ROUTE.
- 7.1.1.1 KAGISO MAIN TAXI RANK (SONOP GARAGE) (Origin), KRUGERSDORP MAIN TAXI RANK (Pretoria Street) (Destination) - GPWRDMGKTA0409(1001F91000CD00050142)FROM KAGISO SONOP MAIN TAXI RANK, LOAD, TURN RIGHT INTO KAGISO AVENUE, PROCEED TO KAGISO 1, TURN RIGHT INTO DASTILE STREET, PROCEED AND TURN LEFT INTO AINSLIE AVENUE, PROCEED AND TURN LEFT INTO MACLEAN STREET, PROCEED AND TURN RIGHT INTO TUDOR ROAD, PROCEED AND TURN LEFT INTO STATION ROAD, PROCEED AND TURN LEFT INTO WINSOR ROAD, PROCEED AND TURN RIGHT INTO R28 PAARDEKRAAL ROAD, TURN LEFT INTO COMMISSIONER STREET, TURN RIGHT INTO FOUNTAIN STREET, PROCEED AND TURN RIGHT INTO PRETORIA STREET, PROCEED AND ENTER THE KRUGERSDORP PRETORIA STREET MAIN TAXI RANK, DROP OF AND LOAD.

ALTERNATIVE ROUTE:


FROM CNR SEBENZISA AND KAGISO DRIVE MINI RANK, TURN LEFT INTO SEBENZISA DRIVE, PROCEED AND PASS KAGISO AVENUE, PROCEED AND TURN LEFT INTO MOOROSI STREET, PROCEED AND TURN LEFT INTO THEMBA DRIVE, PROCEED AND TURN LEFT INTO KAGISO AVENUE, PROCEED AND TURN LEFT INTO OTLEGA DRIVE, PROCEED AND TURN RIGHT INTO K13, PROCEED INTO PAARDEKRAAL DRIVE R28, PROCEED AND TURN LEFT INTO LUIPAARD STREET, PROCEED AND TURN RIGHT INTO MARKET STREET, PROCEED AND TURN LEFT INTO COMMISSIONER STREET, PROCEED AND TURN RIGHT INTO FOUNTAIN STREET, PROCEED AND TURN RIGHT INTO FOUNTAIN STREET, PROCEED AND TURN RIGHT INTO PRETORIA STREET, PROCEED AND ENTER THE KRUGERSDORP PRETORIA STREET MAIN TAXI RANK.

RETURN USING SAME ROUTES

- 7.1.1.1 KAGISO MAIN TAXI RANK (SONOP GARAGE) (Origin), LERATONG HOSPITAL MAIN TAXI RANK (Destination) -GPWRDMGKTA0410(1001F91001FB00050140)FROM KAGISO SONOP MAIN TAXI RANK, LOAD, TURN RIGHT INTO SEBENZISA STREET, TURN LEFT INTO MOOROSI, TURN LEFT INTO THEMBA STREET, AND TURN LEFT INTO KAGISO AVENUE, AND TURN RIGHT INTO SEBENZISA STREET, AND TURN LEFT INTO GEBA STREET, AND TURN RIGHT INTO JACOB STREET, AND TURN RIGHT INTO ADCOCK STREET, AND ENTER THE LERATONG HOSPITAL MAIN TAXI RANK, DROP OFF AND LOAD AND RETURN USING SAME ROUTE.
- 7.1.1.1 Leratong Hospital Main Taxi Rank (Origin), WITPOORTJIE SHOPPING CENTER MAIN TAXI RANK (Destination) -GPWRDMGKTA0420(1000CO1001FI00050138)FROM LERATONG HOSPITAL MAIN TAXI RANK, LOAD, TURN LEFT INTO ADCOCK STREET, TURN RIGHT INTO SHANNON STREET, TURN LEFT INTO BELL STREET, TURN RIGHT INTO DUBLIN STREET AND TURN RIGHT INTO OLIVER STREET, PROCEED UNTIL PICK N' PAY SHOPPING CENTRE, DROP OFF AND LOAD. RETURN BACK USING SAME ROUTE
- 7.1.1.1 KAGISO MAIN TAXI RANK (SONOP GARAGE) (Origin), Kagiso Ext 12 Main Taxi Rank (Destination) -GPWRDMGKTA0411(1001F91001FC00050146)FROM KAGISO SONOP MAIN RANK, LOAD TURN RIGHT INTO SEBENZISA STREET, TURN RIGHT TO GEBA STREET, PROCEED PASS MAIN REEF ROAD UNTIL KAGISO EXT 12 MAIN TAXI RANK, DROP OFF AND PICK UP, TURN LEFT INTO SANPIPER STREET, PROCEED TO SWANNEVILLE AND DROP OFF ALONG THE ROUTE. RETURN TO KAGISO SONOP ON THE SAME ROUTE

CONTINUES ON PAGE 258 - PART 3

This gazette is also available free online at www.gpwonline.co.za



- 7.1.1.1 Leratong Hospital Main Taxi Rank (Origin), CHAMDOR DROP OFF AND PICK UP POINT AT FRANSEN STREET (Destination) - GPWRDMGKTA0412(1000CO1001FD00050139)FROM LERATONG HOSPITAL MAIN TAXI RANK, LOAD, TURN LEFT INTO ADCOCK STREET, TURN LEFT INTO MCLEAN STREET, PROCEED AND TURN LEFT INTO FRANSEN STREET, TURN LEFT INTO JACOB STREET AND TURN RIGHT INTO ADCOCK AVENUE, PROCEED AND TURN RIGHT INTO LERATONG HOSPITAL MAIN TAXI RANK.DROP OFF AND PICK UP ALONG THE ROUTE
- 7.1.1.1 KAGISO MAIN TAXI RANK (SONOP GARAGE) (Origin), PRETORIA STATION MAIN TAXI RANK (BOSMAN STREET) (Destination) - GPWRDMGKTA0407(1001F91001FJ10050141)FROM KAGISO SONOP MAIN TAXI RANK, LOAD, TURN RIGHT INTO KAGISO AVENUE, TURN LEFT INTO STATION ROAD, TURN LEFT INTO WINDSOR STREET, TURN RIGHT INTO PARDEKRAAL ROAD, TURN LEFT INTO LUIPAARD STREET, TURN RIGHT INTO MARKET, PROCEED INTO R28, PROCEED AND JOIN N14, PROCEED UNTIL YOU ENTER BEN SCHOEMAN ROAD, PROCEED AND ENTER PRETORIA AT C-MAXIMUM PRISON ON POTGIETER STREET, TURN RIGHT INTO JACOB MAREE STREET, PROCEED AND ENTER BOSMAN STREET MAIN TAXI RANK, DROP OFF AND LOAD,

ALTENATIVELY,

FROM POTGIETER STREET, TURN LEFT INTO PROES STREET, TURN LEFT INTO JERUSALEM STREET AND PROCEED TO MARABASTAD TAXI RANK, OFFLOAD ONLY AND RETURN BACK TO BOSMAN STATION MAIN TAXI RANK.RETURN BACK THE SAME ROUTE TO KAGISO SONOP MAIN TAXI RANK

- 7.1.1.1 KAGISO MAIN TAXI RANK (SONOP GARAGE) (Origin), LUIPAARDSVLEI STATION MAIN TAXI RANK (Destination) -GPWRDMGKTA0408(1001F91000CV00050143)FROM KAGISO SONOP MAIN TAXI RANK, LOAD, TURN RIGHT INTO KAGISO AVENUE, PROCEED TO KAGISO 1, TURN RIGHT INTO DASTILE STREET, PROCEED AND TURN RIGHT INTO KAGISO AVENUE, PROCEED AND TURN LEFT INTO MACLEAN STREET, PROCEED AND TURN RIGHT INTO TUDOR ROAD, PROCEED AND TURN LEFT INTO STATION ROAD, PROCEED AND TURN RIGHT INTO WINSOR ROAD, PROCEED AND TURN LEFT MAIN REEF ROAD, PROCEED AND TURN RIGHT INTO BARRAT ROAD, PROCEED AND TURN RIGHT INTO THE LUIPAARDSVLEI STATION MAIN TAXI RANK, DROP OFF AND LOAD. RETURN THE SAME ROUTE DROP OFF AND PICK UP ALONG THE ROUTE.
- 7.1.1.1 KAGISO MAIN TAXI RANK (SONOP GARAGE) (Origin), Westgate Main Taxi Rank (Roodepoort) (Destination) -GPWRDMGKTA0406(1001F91001F810050145)FROM KAGISO SONOP MAIN TAXI RANK, LOAD, TURN RIGHT INTO KAGISO AVENUE, PROCEED INTO TUDOR ROAD, PROCEED AND TURN LEFT INTO STATION STREET, TURN LEFT INTO WINDSOR ROAD, AND TURN LEFT INTO LUIPAARD ROAD, PROCEED AND TURN RIGHT INTO BARRAT ROAD, TURN RIGHT INTO ONTDEKKERS ROAD, PROCEED AND TURN RIGHT INTO BOONEY-DOONE STREET, TURN RIGHT INTO WEST GATE SHOPPING CENTRE MAIN TAXI RANK. DROP OFF AND LOAD.RETURN BACK USING SAME ROUTE DROP OFF AND LOAD AT WILRO GATE AND PRINCESS CROSSING ON FORWARD AND RETURN TRIPS.
- 7.1.1.2 Kagiso Main Taxi Rank (Kagiso) (Origin), Vlakfontein Temporary Allocated Taxi Rank (Destination) -GPWRDMGKTA0401(1000CB1001F310050148)FROM KAGISO MAIN TAXI RANK, LOAD, TURN RIGHT INTO SEBENZISA DRIVE, TURN LEFT INTO GEBA STREET, PROCEED AND TURN RIGHT INTO JACOB STREET, TURN RIGHT INTO ADCOCK STREET, PROCEED INTO IMPALA ROAD, PROCEED TO VLAKFONTEIN TEMPORARY ALLOCATED TAXI RANK, DROP OFF AND LOAD AND RETURN USING SAME ROUTE

1) AOGPGP0121525 2) K ZUNGU 8209305833088 0	3) 8 13768 ALBERT LUTHULI S, KAGISO, WESTRAND, 1754 GREATER KRUGERSDORP TAXI ASSOCIATION
4) not available New OL6)	5) 1 x 15 (Seating) Gazette Number: GPGWR274(NEW APPLICATIONS) (03 Apr 2017)

- 7.1.) Proposed List of Routes
- 7.1.1.) Minibus taxi-type service
- 7.1.1.1. Kagiso Main Taxi Rank (Kagiso) (Origin), Vlakfontein Temporary Allocated Taxi Rank (Destination) -GPWRDMGKTA0401(1000CB1001F310050148)FROM KAGISO MAIN TAXI RANK, LOAD, TURN RIGHT INTO SEBENZISA DRIVE, TURN LEFT INTO GEBA STREET, PROCEED AND TURN RIGHT INTO JACOB STREET, TURN RIGHT INTO ADCOCK STREET, PROCEED INTO IMPALA ROAD, PROCEED TO VLAKFONTEIN TEMPORARY ALLOCATED TAXI RANK, DROP OFF AND LOAD AND RETURN USING SAME ROUTE
- 7.1.1.2. KAGISO EXT 8 TEMPORARY ALLOCATED TAXI RANK (OTLEGA STREET) (Origin), Leratong Hospital Main Taxi Rank (Destination) - GPWRDMGKTA0422(1001FG1000CO00050149)FROM KAGISO EXT 8 TEMPORARY ALLOCATED TAXI RANK, LOAD, PROCEED INTO OTLEGA STREET, TURN LEFT INTO GEBA STREET, TURN RIGHT INTO JACOB STREET, TURN RIGHT INTO ADCOCK STREET, TURN RIGHT INTO LERATONG HOSPITAL MAIN TAXI RANK, DROP OFF AND LOAD.RETURN USING THE SAME ROUTE

- 7.1.1.3. KAGISO MAIN TAXI RANK (SONOP GARAGE) (Origin), Kagiso Ext 12 Main Taxi Rank (Destination) -GPWRDMGKTA0411(1001F91001FC00050146)FROM KAGISO SONOP MAIN RANK, LOAD TURN RIGHT INTO SEBENZISA STREET, TURN RIGHT TO GEBA STREET, PROCEED PASS MAIN REEF ROAD UNTIL KAGISO EXT 12 MAIN TAXI RANK, DROP OFF AND PICK UP, TURN LEFT INTO SANPIPER STREET, PROCEED TO SWANNEVILLE AND DROP OFF ALONG THE ROUTE. RETURN TO KAGISO SONOP ON THE SAME ROUTE
- 7.1.1.4. Kagiso Main Taxi Rank (Kagiso) (Origin), Witpoortjie Shopping Center Temporary allocated Taxi Rank (Destination) -GPWRDMGKTA0402(1000CB1001F500050147)FROM KAGISO MAIN TAXI RANK, LOAD, TURN RIGHT INTO SEBENZISA DRIVE, TURN LEFT INTO GEBA STREET, TURN RIGHT INTO ADCOCK STREET, TURN RIGHT INTO SHANON STREET, TURN LEFT INTO BELL STREET, PROCEED AND TURN RIGHT INTO DUBLIN STREET, PROCEED AND TURN RIGHT INTO OLIVER STREET, TURN RIGHT INTO WITPOORTJIE SHOPPING CENTER TEMPORARY ALLOCATED TAXI RANK. DROP OFF AND LOAD AND RETURN BACK USING SAME ROUTE.
- 7.1.1.5. Leratong Hospital Main Taxi Rank (Origin), WITPOORTJIE SHOPPING CENTER MAIN TAXI RANK (Destination) -GPWRDMGKTA0420(1000CO1001FI00050138)FROM LERATONG HOSPITAL MAIN TAXI RANK, LOAD, TURN LEFT INTO ADCOCK STREET, TURN RIGHT INTO SHANNON STREET, TURN LEFT INTO BELL STREET, TURN RIGHT INTO DUBLIN STREET AND TURN RIGHT INTO OLIVER STREET, PROCEED UNTIL PICK N' PAY SHOPPING CENTRE, DROP OFF AND LOAD. RETURN BACK USING SAME ROUTE
- 7.1.1.6. Leratong Hospital Main Taxi Rank (Origin), CHAMDOR DROP OFF AND PICK UP POINT AT FRANSEN STREET (Destination) - GPWRDMGKTA0412(1000CO1001FD00050139)FROM LERATONG HOSPITAL MAIN TAXI RANK, LOAD, TURN LEFT INTO ADCOCK STREET, TURN LEFT INTO MCLEAN STREET, PROCEED AND TURN LEFT INTO FRANSEN STREET, TURN LEFT INTO JACOB STREET AND TURN RIGHT INTO ADCOCK AVENUE, PROCEED AND TURN RIGHT INTO LERATONG HOSPITAL MAIN TAXI RANK.DROP OFF AND PICK UP ALONG THE ROUTE
- 7.1.1.7. KAGISO MAIN TAXI RANK (SONOP GARAGE) (Origin), LERATONG HOSPITAL MAIN TAXI RANK (Destination) -GPWRDMGKTA0410(1001F91001FB00050140)FROM KAGISO SONOP MAIN TAXI RANK, LOAD, TURN RIGHT INTO SEBENZISA STREET, TURN LEFT INTO MOOROSI, TURN LEFT INTO THEMBA STREET, AND TURN LEFT INTO KAGISO AVENUE, AND TURN RIGHT INTO SEBENZISA STREET, AND TURN LEFT INTO GEBA STREET, AND TURN RIGHT INTO JACOB STREET, AND TURN RIGHT INTO ADCOCK STREET, AND ENTER THE LERATONG HOSPITAL MAIN TAXI RANK, DROP OFF AND LOAD AND RETURN USING SAME ROUTE.
- 7.1.1.8. KAGISO MAIN TAXI RANK (SONOP GARAGE) (Origin), PRETORIA STATION MAIN TAXI RANK (BOSMAN STREET) (Destination) - GPWRDMGKTA0407(1001F91001FJ10050141)FROM KAGISO SONOP MAIN TAXI RANK, LOAD, TURN RIGHT INTO KAGISO AVENUE, TURN LEFT INTO STATION ROAD, TURN LEFT INTO WINDSOR STREET, TURN RIGHT INTO PARDEKRAAL ROAD, TURN LEFT INTO LUIPAARD STREET, TURN RIGHT INTO MARKET, PROCEED INTO R28, PROCEED AND JOIN N14, PROCEED UNTIL YOU ENTER BEN SCHOEMAN ROAD, PROCEED AND ENTER PRETORIA AT C-MAXIMUM PRISON ON POTGIETER STREET, TURN RIGHT INTO JACOB MAREE STREET, PROCEED AND ENTER BOSMAN STREET MAIN TAXI RANK, DROP OFF AND LOAD,

ALTENATIVELY,

FROM POTGIETER STREET, TURN LEFT INTO PROES STREET, TURN LEFT INTO JERUSALEM STREET AND PROCEED TO MARABASTAD TAXI RANK, OFFLOAD ONLY AND RETURN BACK TO BOSMAN STATION MAIN TAXI RANK.RETURN BACK THE SAME ROUTE TO KAGISO SONOP MAIN TAXI RANK

7.1.1.9. KAGISO MAIN TAXI RANK (SONOP GARAGE) (Origin), KRUGERSDORP MAIN TAXI RANK (Pretoria Street) (Destination) - GPWRDMGKTA0409(1001F91000CD00050142)FROM KAGISO SONOP MAIN TAXI RANK, LOAD, TURN RIGHT INTO KAGISO AVENUE, PROCEED TO KAGISO 1, TURN RIGHT INTO DASTILE STREET, PROCEED AND TURN LEFT INTO AINSLIE AVENUE, PROCEED AND TURN LEFT INTO MACLEAN STREET, PROCEED AND TURN RIGHT INTO TUDOR ROAD, PROCEED AND TURN LEFT INTO STATION ROAD, PROCEED AND TURN LEFT INTO WINSOR ROAD, PROCEED AND TURN RIGHT INTO R28 PAARDEKRAAL ROAD, TURN LEFT INTO COMMISSIONER STREET, TURN RIGHT INTO FOUNTAIN STREET, PROCEED AND TURN RIGHT INTO PRETORIA STREET, PROCEED AND ENTER THE KRUGERSDORP PRETORIA STREET MAIN TAXI RANK, DROP OF AND LOAD.

ALTERNATIVE ROUTE:

FROM CNR SEBENZISA AND KAGISO DRIVE MINI RANK, TURN LEFT INTO SEBENZISA DRIVE, PROCEED AND PASS KAGISO AVENUE, PROCEED AND TURN LEFT INTO MOOROSI STREET, PROCEED AND TURN LEFT INTO THEMBA DRIVE, PROCEED AND TURN LEFT INTO KAGISO AVENUE, PROCEED AND TURN LEFT INTO OTLEGA DRIVE, PROCEED AND TURN RIGHT INTO K13, PROCEED INTO PAARDEKRAAL DRIVE R28, PROCEED AND TURN LEFT INTO LUIPAARD STREET, PROCEED AND TURN RIGHT INTO MARKET STREET, PROCEED AND TURN LEFT INTO COMMISSIONER STREET, PROCEED AND TURN RIGHT INTO FOUNTAIN STREET, PROCEED AND TURN RIGHT INTO FOUNTAIN STREET, PROCEED AND TURN RIGHT INTO PRETORIA STREET, PROCEED AND ENTER THE KRUGERSDORP PRETORIA STREET MAIN TAXI RANK.

RETURN USING SAME ROUTES

- 7.1.1.1 KAGISO MAIN TAXI RANK (SONOP GARAGE) (Origin), LUIPAARDSVLEI STATION MAIN TAXI RANK (Destination) -GPWRDMGKTA0408(1001F91000CV00050143)FROM KAGISO SONOP MAIN TAXI RANK, LOAD, TURN RIGHT INTO KAGISO AVENUE, PROCEED TO KAGISO 1, TURN RIGHT INTO DASTILE STREET, PROCEED AND TURN LEFT INTO AINSLIE AVENUE, PROCEED AND TURN LEFT INTO MACLEAN STREET, PROCEED AND TURN RIGHT INTO TUDOR ROAD, PROCEED AND TURN LEFT INTO STATION ROAD, PROCEED AND TURN RIGHT INTO WINSOR ROAD, PROCEED AND TURN LEFT MAIN REEF ROAD, PROCEED AND TURN RIGHT INTO BARRAT ROAD, PROCEED AND TURN RIGHT INTO THE LUIPAARDSVLEI STATION MAIN TAXI RANK, DROP OFF AND LOAD. RETURN THE SAME ROUTE DROP OFF AND PICK UP ALONG THE ROUTE.
- 7.1.1.1 KAGISO MAIN TAXI RANK (SONOP GARAGE) (Origin), Monument Shopping Center Taxi Rank (Krugersdorp) (Destination) - GPWRDMGKTA0405(1001F91000CW00050144)FROM KAGISO SONOP MAIN TAXI RANK, LOAD, TURN RIGHT INTO KAGISO AVENUE, PROCEED TO KAGISO 1, TURN RIGHT INTO DASTILE STREET, PROCEED AND TURN LEFT INTO AINSLIE AVE, PROCEED AND TURN LEFT INTO MACLEAN STREET, PROCEED AND TURN RIGHT INTO TUDOR ROAD, PROCEED AND TURN LEFT INTO STATION ROAD, PROCEED AND TURN RIGHT INTO WINSOR ROAD, PROCEED AND TURN LEFT MAIN REEF ROAD, PROCEED AND TURN RIGHT INTO BARRAT ROAD, TURN LEFT RESNICK STREET, PROCEED AND TURN LEFT INTO VOORTREKKER ROAD, PROCEED AND TURN RIGHT INTO ATHOS CENTER TEMPORARY ALLOCATED TAXI RANK DROP OFF AND LOAD AND RETURN BACK USING SAME ROUTE.
- 7.1.1.1 KAGISO MAIN TAXI RANK (SONOP GARAGE) (Origin), Westgate Main Taxi Rank (Roodepoort) (Destination) -GPWRDMGKTA0406(1001F91001F810050145)FROM KAGISO SONOP MAIN TAXI RANK, LOAD, TURN RIGHT INTO KAGISO AVENUE, PROCEED INTO TUDOR ROAD, PROCEED AND TURN LEFT INTO STATION STREET, TURN LEFT INTO WINDSOR ROAD, AND TURN LEFT INTO LUIPAARD ROAD, PROCEED AND TURN RIGHT INTO BARRAT ROAD, TURN RIGHT INTO ONTDEKKERS ROAD, PROCEED AND TURN RIGHT INTO BOONEY-DOONE STREET, TURN RIGHT INTO WEST GATE SHOPPING CENTRE MAIN TAXI RANK. DROP OFF AND LOAD.RETURN BACK USING SAME ROUTE DROP OFF AND LOAD AT WILRO GATE AND PRINCESS CROSSING ON FORWARD AND RETURN TRIPS.
- 7.1.1.1 Kagiso Ext 12 Main Taxi Rank (Origin), Leratong Hospital Main Taxi Rank (Destination) -GPWRDMGKTA0418(1001FC1000CO00050130)FROM KAGISO EXT 12 MAIN TAXI RANK, LOAD, TURN RIGHT INTO GEBA STREET, PROCEED AND TURN RIGHT INTO MAIN REEF ROAD, PROCEED AND TURN LEFT INTO ADCOCK STREET, TURN LEFT INTO THE LERATONG HOSPITAL MAIN TAXI RANK, DROP OFF AND LOAD.RETURN BACK USING SAME ROUTE
- 7.1.1.1 Kagiso Ext 12 Main Taxi Rank (Origin), CHAMDOR PILLANS STREET DROP OFF AND PICK UP POINT (Destination) -GPWRDMGKTA0419(1001FC1001FE00050131)FROM KAGISO EXT 12 MAIN TAXI RANK, LOAD, TURN RIGHT INTO GEBA STREET, TURN LEFT INTO JACOB STREET, PROCEED AND TURN RIGHT INTO FRANSEN STREET, TURN LEFT INTO MCLEAN STREET AND TURN LEFT INTO PILLANS STREET, DROP OFF AND LOAD, PROCEED AND TURN LEFT INTO JACOB STREET, TURN RIGHT INTO GEBA AND PROCEED TO KAGISO EXT 12 MAIN TAXI RANK.
- 7.1.1.1 KAGISO EXT 12, 13, 14 MAIN TAXI RANK AT GEBA STREET (Origin), Monument Shopping Center Taxi Rank (Krugersdorp) (Destination) - GPWRDMGKTA0417(1001FF1000CW00050132)FROM KAGISO EXT 12, 13, 14 MAIN TAXI RANK AT GEBA STREET, LOAD, TURN RIGHT INTO GEBA STREET, TURN LEFT INTO JACOB STREET, AND TURN RIGHT FRASEN STREET, TURN RIGHT INTO MCLEAN, TURN LEFT INTO ADCOCK STREET, PROCEED PASS MAIN STREET, TURN RIGHT INTO BARRAT STREET, TURN LEFT INTO VOORTREKKER ROAD, PROCEED AND TURN RIGHT INTO MONUMENT SHOPPING COMPLEX MAIN TAXI RANK, DROP OFF AND LOAD, RETURN USING THE SAME ROUTE BACK TO KAGISO EXT 12, 13 AND 14 TAXI RANK AT GEBA STREET.
- 7.1.1.1 KAGISO EXT 6 TEMPORARY ALLOCATED TAXI RANK (BOMENO STREET) (Origin), LERATONG HOSPITAL MAIN TAXI RANK (Destination) - GPWRDMGKTA0421(1001FH1001FB00050133)FROM KAGISO EXT 6 TEMPORARY ALLOCATED TAXI RANK, LOAD, PROCEED INTO BOMENO STREET, TURN LEFT INTO UTHWANONG STREET, PROCEED AND TURN RIGHT INTO GEBA STREET, TURN LEFT INTO MAIN REEF ROAD, TURN LEFT INTO ADCOCK STREET, PROCEED AND TURN LEFT INTO LERATONG HOSPITAL MAIN TAXI RANK, DROP OFF AND LOAD.RETURN USING SAME ROUTE.
- 7.1.1.1 Kagiso Ext 12 Main Taxi Rank (Origin), LUIPAARDSVLEI STATION MAIN TAXI RANK (Destination) -GPWRDMGKTA0416(1001FC1000CV00050134)FROM KAGISO EXT.12 MAIN TAXI RANK, LOAD, TURN RIGHT INTO GEBA STREET, PROCEED AND TURN LEFT INTO JACOB STREET, PROCEED AND TURN RIGHT INTO FRANSEN STREET, PROCEED AND TURN RIGHT INTO MACLEAN STREET, PROCEED AND TURN LEFT INTO ADCOCK STREET, PROCEED PASS MAIN REEF ROAD, TURN LEFT INTO BARRAT ROAD, TURN LEFT INTO THE LUIPAARDSVLEI STATION MAIN TAXI RANK, DROP OFF AND LOAD. RETURN USING THE SAME ROUTE BACK TO KAGISO MAIN TAXI RANK
- 7.1.1.1 Kagiso Main Taxi Rank (Kagiso) (Origin), Leratong Hospital Main Taxi Rank (Destination) -GPWRDMGKTA0423(1000CB1000CO00050135)FROM KAGISO MAIN TAXI RANK, LOAD, TURN LEFT INTO KAGISO AVENUE, PROCEED TO KAGISO MALL, DROP OFF, TURN LEFT INTO MAIN REEF AND TURN LEFT NTO ADCOCK STREET, PROCEED AND TURN LEFT INTO LERATONG HOSPITAL MAIN TAXI RANK, DROP OFF AND LOAD.

RETURN USING SAME ROUTE.

- 7.1.1.1 KAGISO MAIN TAXI RANK (SONOP GARAGE) (Origin), Johannesburg Temporary allocated Taxi Rank (C/o Plein and King George Street) (Destination) GPWRDMGKTA0404(1001F91001F710050136)FROM KAGISO MAIN TAXI RANK, LOAD, TURN RIGHT INTO KAGISO AVENUE, PROCEED AND JOIN TUDOR ROAD. TURN LEFT INTO STATION STREET AND TURN RIGHT INTO WINDSOR ROAD, PROCEED AND TURN LEFT INTO LUIPAARD STREET, TURN RIGHT INTO BARRAT ROAD, PROCEED INTO ONTDEKKERS ROAD, PROCEED INTO SMITH STREET, TURN RIGHT INTO KING GEORGE STREET, TURN RIGHT INTO NOORD STREET, DROP OFF AND LOAD.
- 7.1.1.2 Kagiso Main Taxi Rank (Kagiso) (Origin), Chamdor Industrial area (* Round route back to origin) (Destination) -GPWRDMGKTA0403(1000CB1001F600050137)FROM KAGISO MAIN TAXI RANK, LOAD, TURN RIGHT INTO KAGISO AVENUE, TURN RIGHT INTO JACOB STREET, PROCEED AND TURN LEFT INTO FRANSEN STREET, PROCEED AND TURN RIGHT INTO MACLEAN STREET, TURN RIGHT INTO ADCOCK STREET IN CHAMDOR, DROP OFF AND LOAD, TURN BACK AND RETURN BACK USING SAME ROUTE TO KAGISO MAIN TAXI RANK.

- 1) AOGPGP0121491 2) SP MOKGOLA 5707055623081
- 4
- 4) not available New OL
- 6)

3) 3809 EXT 2, RIETVALLEI, KRUGERSDORP, 1753 KAGISO JHB BARA TRANSPORT SERVICES

5) 1 x 15 (Seating)

Gazette Number: GPGWR274(NEW APPLICATIONS) (03 Apr 2017)

7.1.) Proposed List of Routes

7.1.1.) Minibus taxi-type service

7.1.1.1. LERATONG HOSPITAL MAIN TAXI RANK (Origin), JOHANNESBURG PARK CITY MAIN TAXI RANK (Destination) -GPWRDMKJBTS0601(1001H91001KS10053947)DEPART FROM LERATONG HOSPITAL MAIN TAXI RANK, TURN RIGHT INTO ADCOCK STREET, PROCEED TO THE INTERCECTION AND TURN LEFT INTO MAIN REEF ROAD, PROCEED PASS ROODEPOORT, PASS ROBERTSVILLE, PASS STORMHILL, PASS HIGH GATE SHOPPING CENTER, PROCEED WITH R41 PASS CRISIS, PAS FORDSBURG, PROCEDD PASS JHB CENTRAL POLICE STATION INTO MARKET STREET, TURN LEFT INTO SOUR STREET, PROCEED AND TURN RIGHT INTO BREE STREE, PROCEED AND TURN LEFT INTO RISSIK STREET, TURN RIGHT INTO DE VILLIERS STREET, TURN LEFT INTO WANDERES STREET, PROCEED INTO JHB PARK CITY MAIN TAXI RANK.

RETURN TRIP: TURN RIGHT INTO WONDERES STREET, TURN RIGHT INTO DE VILLIERS, TURN RIGHT INTO RISSKIK, PROCEED AND TURN LEFT INTO WOLMARANS STREET, PROCEED AND TURN RIGHT INTO MI SOUTH, TURN RIGHT INTO M2 WEST ROODEPORT, PROCEED INTO MAIN REEF ROAD AND TURN RIGHT INTO ADCOCK STREET AND TURN LEFT INTO LERATONG HOSPITAL MAIN TAXI RANK DURING THE TRIPS, BOTH TO AND FROM THERE ARE DROP OFFS AND LOADS.

7.1.1.2. KRUGERSDORP STATION MAIN TAXI RANK (Origin), JOHANNESBURG PARK CENTRAL TAXI RANK/JACK MINCER (Destination) - GPWRDMKJBTS0602(1000CE1001KS10053948)DEPART FROM KRUGERSDORP STATION MAIN TAXI RANK,TURN RIGHT INTO MARKET STREET, PROCEED AND TURN RIGHT INTO LUIPARD STREET, PROCEED INTO MAIN ROAD, PROCEED AND PASS LUIPARDSVLEI STATION, PROCEED AND TURN RIGHT INTO ONDERKKERS ROAD, PROCEED RIGHT UP TO BRAAMFONTEIN, PROCEED INTO SMITH STREET, TURN RIGHT INTO HARRISON, TURN LEFT INTO DEVILLIERS, TURN LEFT INTO WONDERES AND LEFT INTO JHB PARK CITY MAIN TAXI RANK. BACK THE SAME ROUTE

DURING THE TRIPS, BOTH TO AND FROM THERE ARE DROP OFFS AND PICK-UPS, UP-TO AND AFTER HENDRIEK POTGIETER.

7.1.1.3. SWANNEVILLE (LUSAKA) EXT 2&3 MAIN TAXI RANK (Origin), JOHANNESBURG PARK CITY MAIN TAXI RANK (Destination) - GPWRDMKJBTS0603(1001HF1001KS10053949)DEPART FROM SWANNEVILLE (LUSAKA) EXT 2 AND 3, TURN RIGHT INTO THIRD AVENUE, PROCEED AND TURN LEFT INTO FIRST AVENUE, PROCEED AND TURN RIGHT INTO MAIN REEF ROAD RIGHT THROUGH TO JHB, PROCEED INTO MARKET STREET AND TURN LEFT INTO SOUR STREET, TURN RIGHT INTO BREE STREET AND TURN LEFT INTO RISSIK AND LEFT INTO WANDERES, TURN LEFT INTO THE PARK CITY MAIN TAXI RANK

RETURN TRIP :

FROM JHB PARK CITY MAIN TAXI RANK, TURN RIGHT INTO WANDERERS STREET, TURN RIGHT INTO DE VILIERS, TURN RIGHT INTO RISSIK STREET, PROCEED AND TURN LEFT INTO WOLMARANS STREET, PROCEED AND TURN RIGHT INTO M1 SOUTH, PROCEED AND TURN RIGHT INTO M2 WEST, PROCEED AND TURN LEFT INTO MAIN REEF ROAD STRAIGHT RIGHT THROUGH UNTILL YOU TURN LEFT INTO FIRST AVENUE, TURN RIGHT INTO THIRD AVENUE, TURN LEFT INTO THE SWANNEVILLE (LUSAKA) MAIN TAXI RANK EXT 2 AND 3

DURING THE TRIPS, BOTH TO AND FROM THERE ARE DROP OFFS AND PICK-UPS, UP-TO AND AFTER HIGH GATE SHOPPNG CENTER.

7.1.1.4. SWANEVILLE (LUSAKA) TEMPORARY ALLOCATED TAXI RANK AT THE BEGINNING OF SAN PIPER STREET (Origin), JOHANNESBURG PARK CITY MAIN TAXI RANK (Destination) -GPWRDMKJBTS0604(1001HF1001KS10053950)DEPART FROM SWANEVILLE(LUSAKA) TEMPORARY ALLOCATED TAXI RANK AT THE BEGINNING OF SAN PIPER STREET,PROCEED AND TURN RIGHT INTO GEBA STREET, PROCEED AND TURN RIGHT INTO MAIN REEF ROAD RIGHT THROUGH TO JHB, PROCEED INTO MARKET STREET AND TURN LEFT INTO SAUER STREET, TURN RIGHT INTO BREE STREET AND TURN LEFT INTO RISSIK, TURN RIGHT INTO DE VILLIERS AND LEFT INTO WANDERES, TURN LEFT INTO THE PARK CITY MAIN TAXI RANK

RETURN TRIP : FROM JHB PARK CITY MAIN TAXI RANK, TURN RIGHT INTO WANDERERS STREET, TURN RIGHT INTO DE VILIERS, TURN RIGHT INTO RISSIK STREET, PROCEED AND TURN LEFT INTO WOLMARANS STREET, PROCEED AND TURN RIGHT INTO M1 SOUTH, PROCEED AND TURN RIGHT INTO M2 WEST, PROCEED AND TURN LEFT INTO MAIN REEF ROAD STRAIGHT RIGHT THROUGH UNTILL YOU TURN LEFT INTO GEBA STREET, TURN LEFT INTO SAN PIPER STREET,PROCEED TO SWANEVILLE (LUSAKA) TEMPORARY ALLOCATED TAXI RANK AT THE BEGINNING OF SAN PIPER STREET.

DURING THE TRIPS, BOTH TO AND FROM THERE ARE DROP OFFS AND PICK-UPS, UP-TO HIGHGATE AND AFTER HIGHGATE ON RETURN TRIPS.

7.1.1.5. LERATONG HOSPITAL MAIN TAXI RANK (Origin), BARAGWANATH MAIN TAXI RANK (JOHANNESBURG) (Destination) - GPWRDMKJBTS0605(1001FB1001GE10053951)DEPART FROM LERATONG HOSPITAL MAIN TAXI RANK, TURN RIGHT INTO ADCOCK ROAD, PROCEED INTO IMPALA ROAD RIGHT THROUGH UP TO PROTEA GLEN, TURN LEFT BOULEVARD ROAD, PROCEED TO MDLALOSE ROAD, TURN RIGHT INTO NDABA STREET, TURN LEFT INTO M68, PROCEED RIGHT THROUGH UP TO BARAGWANATH HOSPTAL MAIN TAXI RANK. RETURN USING SAME ROUTE DURING THE TRIPS TO BARAGWANATH HOSPITAL MAIN TAXI RANK THERE IS ONLY OFFLOADING AND PICK-UPS ON RETURN TRIPS ONLY.

7.1.1.6. SWANEVILLE (LUSAKA) TEMPORARY ALLOCATED TAXI RANK AT THE BEGINNING OF SAN PIPER STREET (Origin), BARAGWANATH MAIN TAXI RANK (JOHANNESBURG) (Destination) -GPWRDMKJBTS0606(1001HF1001GE10053952)DEPART FROM SWANNEVILLE (LUSAKA) TEMPORARY ALLOCATED TAXI RANK AT THE BEGINNING OF SAN PIPER STREET, PROCEED AND TURN RIGHT INTO MAIN REEF ROAD, PRCEED AND TURN LEFT INTO IMPALA ROAD RIGHT THROUGH UP TO PROTEA GLEN, TURN LEFT INTO BOULEVARD ROAD, PROCEED TO MDLALOSE ROAD, TURN RIGHT INTO INDABA DRIVE, TURN LEFT INTO M68, PROCEED RIGHT THROUGH UP TO BARAGWANATH HOSPTAL MAIN TAXI RANK. RETURN USING SAME ROUTE DURING THE TRIPS TO BARAGWANATH HOSPITAL MAIN TAXI RANK THERE IS ONLY OFFLOADING AND PICK-UPS ON RETURN TRIPS ONLY.

7.1.1.7. LERATONG HOSPITAL MAIN TAXI RANK (Origin), LENASIA STATION MAIN TAXI RANK (Destination) -GPWRDMKJBTS0607(1001FB1001HJ10053953)DEPART FROM LERATONG MAIN TAXI RANK, TURN RIGHT INTO ADCOCK ROAD, ENTER INTO IMPALA ROAD,PROCEED INTO R558, PASS GREEN VILLAGE AND PROTEA GLEN T-JUCTION, TURN LEFT INTO R559, CROSS POTCH ROAD. TURN LEFT INTO R558 TO LENZ/SYFERFONTEIN. PROCEED ON R558 LENS ROAD, CROSS OVER RAIL LINE AND TURN RIGHT INTO LENASIA DRIVE - INTO THE LENASIA STATION MAIN RANK ON THE LEFT. VARIOUS PICK-UPS AND DROP-OFFS ALONG THE ROAD TO AND FROM

7.1.1.8. SWANEVILLE (LUSAKA) TEMPORARY ALLOCATED TAXI RANK AT THE BEGINNING OF SAN PIPER STREET (Origin), RANDFONTEIN MAIN TAXI RANK (Destination) - GPWRDMKJBTS0608(1001HF1001G510053954)FROM SWANEVILLE MAIN TAXI RANK ROAD PASS EXT 12, ENTER GEBA STREET INTO KAGISO AVENUE, TURN LEFT INTO MAIN REEF ROAD, R41, PROCEED AND TURN RIGHT INTO M13, ALTERNATIVELY STRAIGHT THROUGHT R41 UNTIL YOU ENTER OLD MAIN REEF ROAD, ENTER AZAADVILLE, TURN LEFT INTO TAJ MAHAL, TURN RIGHT INTO AZAADVILE AVE, TURN RIGHT INTO OLD MAIN REEF ROAD, PASS PONGWENI, TURN LEFT INTO MAIN REEF R28, TURN INTO CEMETRY RD, LEFT INTO RAILWAY STREET, TURN RIGHT INTO SUTHERLAND, TURN RIGHT INTO THE STATION MAIN TAXI RANK. RETURN BACK THE SAME ROUTE.

DROP OFF IN AZAADVILLE ON FORWARD TRIP AND PICK UP ON RETURN TRIP.

7.1.1.9. SWANNEVILLE (LUSAKA) EXT 2&3 MAIN TAXI RANK (Origin), RANDFONTEIN STATION MAIN TAXI RANK (Destination) - GPWRDMKJBTS0609(1001HF1001G110053955)FORM SWANNEVILLE (LUSAKA) EXT2 & 3 MAIN TAXI RANK, TURN RIGHT INTO THIRD AVE, TURN LEFT INTO FIRST AVE, TURN LEFT INTO MAIN FEEF RD R41, PROCEED AND TURN LEFT INTO MALGHUM RD, PASS RANDFONTEIN POLICE STATION INTO SUTHERLAND AVE, TURN RIGHT INTO STATION RD INTO MAIN RANK

RETURN ROUTE: FROM THE STATION MAIN RANK TURN LEFT INTPO STATION MAIN RD, ENTER RAILWAY STREET, TURN RIGHT INTO 9TH STREET TURN LEFT INTO MAIN REEF RD R28, TURN RIGHT INTO MAIN REEF RD R41, TURN RIGHT INTO FIRST AVE, TURN RIGHT INTO THIRD AVE AND ENTER THE MAIN RANK

FROM MALGHUM RD DROP OFF ONLY ALONG THE RD ON THE FOWARD TRI, BACK TRIPS PICK-UPS ONLY AS FROM R41

7.1.1.1 SWANNEVILLE (LUSAKA) EXT 2&3 MAIN TAXI RANK (Origin), KRUGERSDORP PRETORIA STREET MAIN TAXI RANK (Destination) - GPWRDMKJBTS0610(1001HF1001GA00053956)FROM SWANNEVILLE (LUSAKA) MAIN TAXI RANK EXT 2 & 3, TURN RIGHT INTO FIRST AVENUE, PROCEED TO THE T-JUNCTION AND TURN RIGHT INTO

R41, TURN LEFT INTO M13, PROCEED TO R28 AND TURN LEFT, TURN RIGHT INTO MONUMENT STREET, TURN RIGHT INTO KRUGER STREET, TURN LEFT INTO COMMISSIONER STREET, TURN RIGHT INTO FOUNTAIN STREET AND ENTER THE KRUGERSDORP PRETORIA STREET MAIN TAXI RANK.

RETURN TRIP

FROM KRUGERSDORP PRETORIA STREET MAIN TAXI RANK, TURN LEFT INTO PRETOIA STREET, TURN RIGHT INTO PARDEKRAAL AVENUE, PROCEED TO M13, TURN RIGHT INTO MAIN REEF RD R41, TURN LEFT INTO FIRST AVE, TURN RIGHT INTO THIRD AVE LEADING TO THE SWANNEVILLE (LUSAKA) MAIN TAXI RANK EXT 2 AND 3

FORWAD PICK UP ALONG THE ROUTE TO KRUGERSDORP, ON RETURN TRIP START PICK UP FROM M13.

7.1.1.1 SWANEVILLE (LUSAKA) TEMPORARY ALLOCATED TAXI RANK AT THE BEGINNING OF SAN PIPER STREET (Origin), LERATONG HOSPITAL MAIN TAXI RANK (Destination) -GPWRDMKJBTS0611(1001HF1001FB00053957)FROM SWANEVILLE (LUSAKA) TEMPORARY ALLOCATED TAXI RANKB AT THE BEGINNING OF SAN PIPER STREET, ENTER SAN PIPER, PASS EXT 12, TURN RIGHT GEBA STREET, TURN RIGHT INTO MAIN REEF RD R41, TURN LEFT INTO ADCOCK, TURN LEFT INTO THE LERATONG HOSPITAL MAIN TAXI RANK

FROM, TURN RIGHT INTO ADCOCK, TURN RIGHT INTO MAIN REEF RD R41, TURN LEFT INTO GEBA TREET, TURN LEFT INTO SAN PIPER AND ENTER THE SWANNEVILLVE (LUSAKA) TEMPORARY ALLOCATED MAIN TAXI RANK AT THE BEGINING LEFT ONTO SWANEVILLE ROAD VIA EXTENSION 12, TURN RIGHT INTO MAIN REEF ROAD R41, TURN LEFT INTO IMPALA ROAD RANK ON THE LEFT SIDE SAME IN RETURN.

PICK UP ON FORWARD TRIP AND RETURN TRIP ALONG THE ROUTE

 7.1.1.1 SWANNEVILLE (LUSAKA) EXT 2&3 MAIN TAXI RANK (Origin), LERATONG HOSPITAL MAIN TAXI RANK (Destination)

 GPWRDMKJBTS0612(1001HF1001FB00053958)FROM SWANNEVILLE (LUSAKA) MAIN TAXI RANK EXT 2 & 3 , TURN RIGHT INTO 3RD, TURN LEFT INTO 1ST AVE, TURN RIGHT INTO R41 MAIN REEF RD, PASS EXT12, PROCEED TO LERATONG HOSPITAL, TURN LEFT INTO ADCOCK, TURN LEFT INTO LERATONG HOSPITAL MAIN TAXI RANK

RETURN ROUTE,

FROM THE LERATON HOSPITAL MAIN TAXI RANK, TURN RIGHT INTO ADCOCK, TURN RIGHT INTO MAIN REEF R41, PROCEED ALONG R41, TURN LEFT INTO 1ST, TURN RIGHT INTO 3RD AVE AND ENTER ENTER SWANNEVILLE (LUSAKA) MAIN TAXI RANK EXT 2 & 3

FORWARD AND RETURN TRIPS DROP OFFS AND PICK UPS ALONG THE ROUTE

7.1.1.1 SWANEVILLE (LUSAKA) TEMPORARY ALLOCATED TAXI RANK AT THE BEGINNING OF SAN PIPER STREET (Origin), ROODEPOORT AT LAPIES TEMPORARY TAXI RANK IN VAN WYK STREET (Destination) -GPWRDMKJBTS0613(1001HF1001HI10053959)FROM SWANNEVILLE TEMPORARY ALLOCATED TAXI RANK AT THE BEGINNING OF SAN PIPER STREET, PROCEED AND TURN RIGHT INTO GEBA STREET, PASS EXT 12 TURN RIGHT INTO MAIN REEF RD R41, PASS WITPOORTJIE INTO ROODEPOORT, TURN LEFT INTO DURBAN DEEP CROSSING INTO GUSTAV RD, TURN LEFT INTO GOUD, JOIN HADEL STREET, TURN RIGHT INTO PRESIDENT SQUARE STREET, JOIN VAN WYK, ENTER TEMPORARY RANK AT CONER VAN WYK AND GOVERNMENT STREETS,

RETURN,

FROM ROODEPOORT AT LAPIES TEMPORARY TAXI RAXI RANK IN VAN WYK STREET TURN RIGHT INTO GOV STREET, TURN RIGHT INTO MARE STREET, TURN LEFT INTO GUSTAV, TURN RIGHT INTO MAIN REEF RD R41, PROCEED ALONG R41, TURN LEFT INTO GEBA STREET, TURN LEFT INTO SAN PIPER AND ENTER SWANNEVILLE TEMPORARY ALLOCATED TAXI RANK AT THE BEGINNING OF SAN PIPER STREET

PICK UPS AND DROP OFFS ON BOTH FORWARD AND RETURN TRIPS ALONG THE ROUTE

7.1.1.1 SWANNEVILLE (LUSAKA) EXT 2&3 MAIN TAXI RANK (Origin), KRUGERSDORP (PRETORIUS STREET) TAXI RANK (Destination) - GPWRDMKJBTS0614(1001HF1000CE00053960)FROM RIETVLEI EXT 1 VIA EXT 2 & 3, TURN RIGHT INTO MAIN REEF ROAD, LEFT INTO K13 TO KRUGERSDORP, PRETORIUS STREET TAXI RANK. SAME IN RETURN

CANCELLED REFER TO ROUTE WRDM0152

7.1.1.1 TSEPISONG LOCATION EXT 1 MAIN TAXI RANK (Origin), BARAGWANATH MAIN TAXI RANK (JOHANNESBURG)

(Destination) - GPWRDMKJBTS0615(1001HI1001GE00053962)FROM TSEPISONG LOCATION EXT 1 MAIN TAXI RANK, PROCEED TO EXT 2 MAIN RANK PICK UP POINT,

PROCEED INTO IMPALA ROAD RIGHT THROUGH UP TO PROTEA GLEN, TURN LEFT INTO BOULEVARD ROAD, PROCEED TO MDLALOSE ROAD, TURN RIGHT INTO NDABA STREET, TURN LEFT INTO M68, PROCEED RIGHT THROUGH UP TO BARAGWANATH HOSPTAL MAIN TAXI RANK. RETURN USING SAME ROUTE

DURING THE TRIPS TO BARAGWANATH HOSPITAL MAIN TAXI RANK THERE IS ONLY OFFLOADING AND PICK-UPS ON RETURN TRIPS ONLY.

7.1.1.1 TSEPISONG LOCATION EXT 1 MAIN TAXI RANK (Origin), JOHANNESBURG (FRAZER STREET) TEMPORARY ALLOCATED STREET (Destination) - GPWRDMKJBTS0616(1001HI1001RY00053963)FROM TSIPISONG LOCATION EXT 1 MAIN TAXI RANK, PROCEED TO EXT 2 MAIN RANK PICK UP POINT, PROCEED AND TURN LEFT INTO TO IMPALA RD, TURN RIGHT INTO MAIN REEF RD, PROCEED PASS ROODEPOORT, PASS ROBERTSVILLE, PASS STORMHILL, PASS HIGH GATE SHOPPING CENTER, PROCEED WITH R41 PASS CRISIS, PAS FORDSBURG, PROCEDD PASS JHB CENTRAL POLICE STATION INTO MARKET STREET, TURN LEFT INTO SOUR STREET, PROCEED AND TURN RIGHT INTO BREE STREET, TURN RIGHT INTO FRAZER STREET, ENTER TEMPORARY ALLOCATED TAXI RANK.

RETURN TRIP, TURN RIGHT INTO JEPPE, TURN RIGHT INTO SAUER STREET, STRAIGHT ALONG QUEEN ELIZABERTH BRIDGE, PROCEED AND TURN LEFT INTO WOLMARANS STREET, PROCEED AND TURN RIGHT INTO MI SOUTH, TURN RIGHT INTO M2 WEST ROODEPORT, PROCEED INTO MAIN REEF ROAD. TURN LEFT INTO IMPALA AND RIGHT INTO TSEPISONG LOCATION EXT 2 PICK UP POINT AND PROCEED TO EXT 1 MAIN TAXI RANK.

ON BACKWARD TRIP PICK UP FROM HIGHGATE, FORWARD TRIP ONLY OFFLOAD FROM HIGHGATE TO JHB

7.1.1.1 TSEPISONG LOCATION EXT 1 MAIN TAXI RANK (Origin), LENASIA MAIN TAXI RANK (Destination) -GPWRDMKJBTS0617(1001HI1001HJ00053964)FROM TSEPISONG LOCATION EXT 1 MAIN TAXI RANK, PROCEED TO EXT 2 MAIN RANK PICK UP POINT, ENTER INTO IMPALA ROAD,PROCEED INTO R558, PASS GREEN VILLAGE AND PROTEA GLEN T-JUCTION, TURN LEFT INTO R559, CROSS POTCH ROAD. TURN LEFT INTO R558 TO LENZ/SYFERFONTEIN. PROCEED ON R558 LENS ROAD, CROSS OVER RAIL LINE AND TURN RIGHT INTO LENASIA DRIVE - INTO THE LENASIA STATION MAIN RANK ON THE LEFT. RETURN BACK THE SAME ROUTE

VARIOUS PICK-UPS AND DROP-OFFS ALONG THE ROAD TO AND FROM

1) AOGPGP0121514 0	2) F QHELE 8409070913087	,	PLACE, WEDELA, WESTRAND, 2499 ASSOCIATION
4) not available 6)	New OL	5) 1 x 14 (Seating) Gazette Number:) GPGWR274(NEW APPLICATIONS) (03 Apr 2017)

7.1.) Proposed List of Routes

7.1.1.) Minibus taxi-type service

- 7.1.1.1. ELANDSRAND GOLD MINE TAXI RANK (Origin), FOCHVILLE MAIN TAXI RANK (Destination) -GPWRDMWETA1913(1001HC1001HD00050429)FROM ELANDSRAND D MINE TAXI RANK, PROCEED AND TURN LEFT INTO BLYVOOR ROAD, PROCEED AND TURN LEFT INTO N12, TURN RIGHT INTO ELANDSFONTEIN/FOCHVILLE ROAD, PROCEED AND TURN RIGHT INTO KOKOSI TOWNSHIP, TURN LEFT INTO BEN SHIBURU STREET, PROCEED INTO KOKOSI TAXI RANK, DROP OFF AND LOAD, RETURN BACK INTO ELANDSFONTEIN/FOCHVILLE ROAD, PROCEED TO ZENEX GARAGE DROP OFF AND LOAD, TURN RIGHT INTO STEYN STREET, TURN LEFT INTO SKOOL STREET, PROCEED INTO FOCHVILLE MAIN TAXI RANK, DROP OFF AND LOAD AND BACK THE SAME ROUTE.
- 7.1.1.2. ELANDSRAND GOLD MINE TAXI RANK (Origin), KHUTSONG EXTENSION 3 MAIN TAXI RANK (NXUMALO STREET) (Destination) - GPWRDMWETA1919(1001HC10000E00050430)FROM ELANDSRAND GOLD MINE MAIN TAXI RANK, LOAD, PROCEED AND TURN LEFT INTO BLYVOOR ROAD, AND TURN RIGHT INTO DEELKRAAL /WELDVERDIEND ROAD, PROCEEED AND TURN LEFT INTO DEELKRAAL MAIN ROAD, DROP - OFF AT DEELKRAAL VILLAGE, PROCEED TO DEELKRAAL MAIN TAXI RANK, DROP OFF AND LOAD, AND RETURN BACK ONTO DEELKRAL/WELVERDIEND ROAD, PROCEED AND TURN RIGHT INTO WELVERDIEND/CARLETONVILLE ROAD AND TURN LEFT INTO SEVENTEENTH AVENUE, TURN RIGHT INTO 15TH AVENUE, TURN LEFT INTO SOMPANNE DRIVE, TURN LEFT INTO NZWANZWA DRIVE, AND PROCEED UP TO EXT 3 TAXI RANK, DROP OFF, PROCEED TO CARLTONVILLE MAIN TAXI RANK, DROP OFF AND LOAD.

RETURN ROUTE, FROM CARLTONVILLE MAIN TAXI RANK, TURN RIGHT INTO OSMIUM STREET, TURN RIGHT

INTO KAOLINE STREET, PROCEED AND TURN LEFT INTO DOLLOMITE STREET, TURN RIGHT INTO R501, TURN LEFT INTO BLYVOOR ROAD, PROCEED TO NEW VILLAGE, DROP OFF AND LOAD, PROCEED TO BLYVOOR SPAR DROP OFF AND LOAD, PROCEDD TO ELLANDSRAND MINE, DROP OFF AND LOAD AT MAIN TAXI RANK, PROCEED TO WEDELA ON WEDELA/ELANDSRAND MINE ROAD. ENTER WEDELA AT SECOND AVENUE, TURN RIGHT INTO THIRD AVENUE, TURN LEFT INTO FIRST AVENUE, ENTER THE WEDELA MAIN TAXI RANK

- 7.1.1.3. ELANDSRAND GOLD MINE TAXI RANK (Origin), CARLETONVILLE MAIN TAXI RANK (Destination) -GPWRDMWETA1903(1001HC10000M00050431)FROM ELANDSRAND TAXI RANK, LOAD, PROCEED AND TURN RIGHT INTO BLYVOOR ROAD, DROP OFF AND LOAD AT BLYVOOR SPAR, PROCEED TO NEW VILLAGE, DROP OFF AND LOAD, PROCEED AND PASS BLYVOOR LAERSKOOL AND POST OFFICE, TURN RIGHT INTO R501 TURN LEFT INTO DOLOMITE STREET, TURN RIGHT INTO KAOLIN STREET, TURN LEFT AT OLD OK STORE, TURN RIGHT INTO ONYX DRIVE, PROCEED AND TURN RIGHT INTO CARLTONVILLE MAIN TAXI RANK, DROP OFF AND LOAD AND BACK THE SAME ROUTE.
- 7.1.1.4. WEDELA MAIN TAXI RANK (Origin), CARLETONVILLE MAIN TAXI RANK (Destination) -GPWRDMWETA1902(10000B10000M00050432)FROM WEDELA MAIN TAXI RANK, LOAD PROCEED TO ELANDSRAND, TURN RIGHT INTO BLYVOOR ROAD, DROP OFF AND LOAD, PROCEED PASS BLYVOOR MINES, TURN RIGHT INTO R501 TURN LEFT INTO DOLOMITE STREET, TURN RIGHT INTO KAOLIN STREET, TURN LEFT AT OLD OK STORE, TURN RIGHT INTO ONYX DRIVE, TURN RIGHT INTO CARLTONVILLE MAIN TAXI RANK, DROP OFF AND LOAD AND BACK THE SAME ROUTE
- 7.1.1.5. WEDELA MAIN TAXI RANK (Origin), FOCHVILLE MAIN TAXI RANK (Destination) -GPWRDMWETA1912(10000B1001HD00050433)FROM WEDELA MAIN TAXI RANK, LOAD, PROCEED PASS EXT-3, PROCEED AND TURN LEFT INTO BLYVOOR ROAD, TURN LEFT INTO N12, PROCEED AND TURN RIGHT INTO ELANDSFONTEIN, FOCHVILLE ROAD, PROCEED AND TURN RIGHT INTO KOKOSI TOWNSHIP, TURN LEFT INTO BEN SHIBURU STREET AND PROCEED TO KOKOSI TAXI RANK, DROP OFF, TURN BACK INTO ELANDSFONTEIN AND FOCHVILLE ROAD, PROCEED TO ZENEX GARAGE, DROP OFF AND LOAD, TURN RIGHT INTO STEYN STREET, TURN LEFT INTO SKOOL STREET, PROCEED INTO FOCHVILLE MAIN TAXI RANK, DROP OFF AND LOAD.RETURN THE SAME ROUTE.
- 7.1.1.6. WEDELA MAIN TAXI RANK (Origin), CARLETONVILLE MAIN TAXI RANK (Destination) -GPWRDMWETA1914(10000B10000M00050434)FROM WEDELA MAIN TAXI RANK, LOAD, PROCEED TO SAVUKA MINE, PASS EKHAYELIHLE RESIDENCE, PROCEED AND TURN LEFT INTO R500, DROP OFF AT LESLEY WILLIAMS HOSPITAL, PROCEED INTO ANNAN ROAD, DROP OFF AT 007 SHOPPING COMPLEX, PROCEED TO CARLETON JONES HIGH SCHOOL, PROCEED AND TURN LEFT INTO ONYX DRIVE, TURN LEFT INTO CARLTONVILLE MAIN TAXI RANK, DROP OFF AND LOAD AND BACK THE SAME ROUTE ALSO ALTERNATIVE TO ROUTE: GPWRDMWETA1902
- 7.1.1.7. WEDELA MAIN TAXI RANK (Origin), WESTERN DEEP LEVEL MINE TAXI RANK (Destination) -GPWRDMWETA1904(10000B1001HE00050435)FROM WEDELA MAIN TAXI RANK, LOAD, PROCEED TO WESTERN DEEP LEVELS; MPONENG MINE AND SAVUKA MINE, DROP OFF AND LOAD, PROCEED TO EKHAYELIHLE SETTLEMENT, DROP OFF AND LOAD, PROCEED TO TAUTONA MINE DROP OFF AND LOAD.RETURN THE SAME ROUTE.

1) AOGPGP0121514 2) F QHELE 840907 1	20913087 3) 1600 MAGALI PLACE, WEDELA, WESTRAND, 2499 WEDELA TAXI ASSOCIATION
4) not available New OL	5) 1 x 14 (Seating)
6)	Gazette Number: GPGWR274(NEW APPLICATIONS) (03 Apr 2017)

- 7.1.) Proposed List of Routes
- 7.1.1.) Minibus taxi-type service
- 7.1.1.1. WEDELA MAIN TAXI RANK (Origin), CARLETONVILLE MAIN TAXI RANK (Destination) -GPWRDMWETA1914(10000B10000M00050434)FROM WEDELA MAIN TAXI RANK, LOAD, PROCEED TO SAVUKA MINE, PASS EKHAYELIHLE RESIDENCE, PROCEED AND TURN LEFT INTO R500, DROP OFF AT LESLEY WILLIAMS HOSPITAL, PROCEED INTO ANNAN ROAD, DROP OFF AT 007 SHOPPING COMPLEX, PROCEED TO CARLETON JONES HIGH SCHOOL, PROCEED AND TURN LEFT INTO ONYX DRIVE, TURN LEFT INTO CARLTONVILLE MAIN TAXI RANK, DROP OFF AND LOAD AND BACK THE SAME ROUTE ALSO ALTERNATIVE TO ROUTE: GPWRDMWETA1902
- 7.1.1.2. WEDELA MAIN TAXI RANK (Origin), WESTERN DEEP LEVEL MINE TAXI RANK (Destination) -GPWRDMWETA1904(10000B1001HE00050435)FROM WEDELA MAIN TAXI RANK, LOAD, PROCEED TO WESTERN DEEP LEVELS; MPONENG MINE AND SAVUKA MINE, DROP OFF AND LOAD, PROCEED TO EKHAYELIHLE SETTLEMENT, DROP OFF AND LOAD, PROCEED TO TAUTONA MINE DROP OFF AND LOAD.RETURN THE SAME ROUTE.

- 7.1.1.3. WEDELA MAIN TAXI RANK (Origin), CARLETONVILLE MAIN TAXI RANK (Destination) -GPWRDMWETA1902(10000B10000M00050432)FROM WEDELA MAIN TAXI RANK, LOAD PROCEED TO ELANDSRAND, TURN RIGHT INTO BLYVOOR ROAD, DROP OFF AND LOAD, PROCEED PASS BLYVOOR MINES, TURN RIGHT INTO R501 TURN LEFT INTO DOLOMITE STREET, TURN RIGHT INTO KAOLIN STREET, TURN LEFT AT OLD OK STORE, TURN RIGHT INTO ONYX DRIVE, TURN RIGHT INTO CARLTONVILLE MAIN TAXI RANK, DROP OFF AND LOAD AND BACK THE SAME ROUTE
- 7.1.1.4. WEDELA MAIN TAXI RANK (Origin), FOCHVILLE MAIN TAXI RANK (Destination) -GPWRDMWETA1912(10000B1001HD00050433)FROM WEDELA MAIN TAXI RANK, LOAD, PROCEED PASS EXT-3, PROCEED AND TURN LEFT INTO BLYVOOR ROAD, TURN LEFT INTO N12, PROCEED AND TURN RIGHT INTO ELANDSFONTEIN, FOCHVILLE ROAD, PROCEED AND TURN RIGHT INTO KOKOSI TOWNSHIP, TURN LEFT INTO BEN SHIBURU STREET AND PROCEED TO KOKOSI TAXI RANK, DROP OFF, TURN BACK INTO ELANDSFONTEIN AND FOCHVILLE ROAD, PROCEED TO ZENEX GARAGE, DROP OFF AND LOAD, TURN RIGHT INTO STEYN STREET, TURN LEFT INTO SKOOL STREET, PROCEED INTO FOCHVILLE MAIN TAXI RANK, DROP OFF AND LOAD.RETURN THE SAME ROUTE.
- 7.1.1.5. ELANDSRAND GOLD MINE TAXI RANK (Origin), KHUTSONG EXTENSION 3 MAIN TAXI RANK (NXUMALO STREET) (Destination) - GPWRDMWETA1919(1001HC10000E00050430)FROM ELANDSRAND GOLD MINE MAIN TAXI RANK, LOAD, PROCEED AND TURN LEFT INTO BLYVOOR ROAD, AND TURN RIGHT INTO DEELKRAAL /WELDVERDIEND ROAD, PROCEEED AND TURN LEFT INTO DEELKRAAL MAIN ROAD, DROP - OFF AT DEELKRAAL VILLAGE, PROCEED TO DEELKRAAL MAIN TAXI RANK, DROP OFF AND LOAD, AND RETURN BACK ONTO DEELKRAL/WELVERDIEND ROAD, PROCEED AND TURN RIGHT INTO WELVERDIEND/CARLETONVILLE ROAD AND TURN LEFT INTO SEVENTEENTH AVENUE, TURN RIGHT INTO 15TH AVENUE, TURN LEFT INTO SOMPANNE DRIVE, TURN LEFT INTO NZWANZWA DRIVE, AND PROCEED UP TO EXT 3 TAXI RANK, DROP OFF, PROCEED TO CARLTONVILLE MAIN TAXI RANK, DROP OFF AND LOAD.

RETURN ROUTE, FROM CARLTONVILLE MAIN TAXI RANK, TURN RIGHT INTO OSMIUM STREET, TURN RIGHT INTO KAOLINE STREET, PROCEED AND TURN LEFT INTO DOLLOMITE STREET, TURN RIGHT INTO R501, TURN LEFT INTO BLYVOOR ROAD, PROCEED TO NEW VILLAGE, DROP OFF AND LOAD, PROCEED TO BLYVOOR SPAR DROP OFF AND LOAD, PROCEDD TO ELLANDSRAND MINE, DROP OFF AND LOAD AT MAIN TAXI RANK, PROCEED TO WEDELA ON WEDELA/ELANDSRAND MINE ROAD. ENTER WEDELA AT SECOND AVENUE, TURN RIGHT INTO THIRD AVENUE, TURN LEFT INTO FIRST AVENUE, ENTER THE WEDELA MAIN TAXI RANK

- 7.1.1.6. ELANDSRAND GOLD MINE TAXI RANK (Origin), CARLETONVILLE MAIN TAXI RANK (Destination) -GPWRDMWETA1903(1001HC10000M00050431)FROM ELANDSRAND TAXI RANK, LOAD, PROCEED AND TURN RIGHT INTO BLYVOOR ROAD, DROP OFF AND LOAD AT BLYVOOR SPAR, PROCEED TO NEW VILLAGE, DROP OFF AND LOAD, PROCEED AND PASS BLYVOOR LAERSKOOL AND POST OFFICE, TURN RIGHT INTO R501 TURN LEFT INTO DOLOMITE STREET, TURN RIGHT INTO KAOLIN STREET, TURN LEFT AT OLD OK STORE, TURN RIGHT INTO ONYX DRIVE, PROCEED AND TURN RIGHT INTO CARLTONVILLE MAIN TAXI RANK, DROP OFF AND LOAD AND BACK THE SAME ROUTE.
- 7.1.1.7. ELANDSRAND GOLD MINE TAXI RANK (Origin), FOCHVILLE MAIN TAXI RANK (Destination) -GPWRDMWETA1913(1001HC1001HD00050429)FROM ELANDSRAND D MINE TAXI RANK, PROCEED AND TURN LEFT INTO BLYVOOR ROAD, PROCEED AND TURN LEFT INTO N12, TURN RIGHT INTO ELANDSFONTEIN/FOCHVILLE ROAD, PROCEED AND TURN RIGHT INTO KOKOSI TOWNSHIP, TURN LEFT INTO BEN SHIBURU STREET, PROCEED INTO KOKOSI TAXI RANK, DROP OFF AND LOAD, RETURN BACK INTO ELANDSFONTEIN/FOCHVILLE ROAD, PROCEED TO ZENEX GARAGE DROP OFF AND LOAD, TURN RIGHT INTO STEYN STREET, TURN LEFT INTO SKOOL STREET, PROCEED INTO FOCHVILLE MAIN TAXI RANK, DROP OFF AND LOAD AND BACK THE SAME ROUTE.

1) AOGPGP0121518 2) NOMVUME NQIWA 7909050819080 5	3) 7334 EXT 7, KHUTSONG, CARLETONVILLE, WESTRAND, 2499 CARLETONVILLE LOCAL AND LONG DISTANCE TAXI ASSOCIATION
4) not available New OL6)	5) 1 x 15 (Seating) Gazette Number: GPGWR274(NEW APPLICATIONS) (03 Apr 2017)

7.1.) Proposed List of Routes

7.1.1.) Minibus taxi-type service

7.1.1.1. CARLETONVILLE MAIN TAXI RANK (Origin), Maseru Bridge Taxi Rank(Ladybrand) (Destination) -GPWRDM(CALLDTA)0208(10000M7000VD10124784)FROM CARLETONVILLE MAIN TAXI RANK LOAD, TURN RIGHT INTO OXYN DRIVE, TURN RIGHT INTO ANNAN STREET, PROCEED AND JOIN R500, PROCEED STRAIGHT AND TURN LEFT INTO R50, PROCEED STRAIGHT AND TURN RIGHT INTO R553 PROCEED AND TURN LEFT INTO R57 TO HEILBRON, TURN LEFT INTO LANGMARK STREET, PROCEED STRAIGHT AND JOIN R57, TURN RIGHT INTO R707, PROCEED AND PASS LENDELY,ARLINGTON, PROCEED AND TURN RIGHT INTO N5, PASS THROUGH SENEKAL AND DROP OFF, PROCEED AND TURN LEFT INTO R707, PROCEED TO MAQUARD, PROCEED AND TURN LEFT INTO R708 TO CLOCOLAN, TURN RIGHT INTO R26, PROCEED TO LADYBRAND,

TURN LEFT INTO N8 PROCEED STRAIGHT INTO MASERU BORDER POST TAXI RANK DROP OFF AND LOAD.

RETURN BACK SAME ROUTE TO CARLETONVILLE

MAIN TAXI RANK.

- 7.1.1.2. CARLETONVILLE MAIN TAXI RANK (Origin), Lusikisiki Taxi Rank (Destination) -GPWRDM(CALLDTA)0206(10000M3001EN10124676)FROM CARLTONVILLE TAXI RANK LOAD, TURN RIGHT TO ANNAN ROAD AND PROCEED TO R500 PROCEED PASS FOCHVILLE, TURN LEFT TO SEBOKENG ROAD UNTIL T-JUNTION AND TURN RIGHT TO VANDEBIJL ROAD PROCEED TO FOUR WAY STOP AND TURN LEFT TO R54, PROCEED PASS VILIERS, TURN RIGHT TO NANDEBIJL ROAD PROCEED TO FOUR WAY STOP AND TURN LEFT TO R54, PROCEED PASS VILIERS, TURN RIGHT TO N3, PROCEED PASS WADEN, HARRYSMITH, MOUNTROSE, ESCORT,MOOI RIVER TO HARWICK, TO PETERMARITZBURG, PROCEED TO SISULU STREET, TURN RIGHT TO R56 PASS RICHMOND, IXOPO, UMZIMKHULU, KORKSTAD PROCEED TO N2 AND TURN LEFT TO MAKUSHINI PROCEED INTO R61 TO BIZANA PASS FLAGSTAFF, PROCEED TO LUSIKISIKI OFF LOAD AND LOAD RANK. RETURN BACK THE SAME ROUTE.
- 7.1.1.3. CARLETONVILLE MAIN TAXI RANK (Origin), Umzimkhulu Taxi Rank (Destination) -GPWRDM(CALLDTA)0225(10000M20012T10124674)FROM CARLETONVILLE MAIN TAXI RANK LOAD, TURN LEFT INTO BLYVOOR ROAD PROCEED TURN LEFT INTO N12 PROCEED INTO N3 PASS VILLIERS TURN LEFT PASS HARRISMITH PASS VAN REENEN PASS ESCORT PASS MOOI RIVER PASS HOWICK PROCEED TO PIETERMARITZBURG INTO R56 TO UMZIMKHULU DROP OFF AND LOAD. AND BACK WITH R56 PROCEED TO IXOPO ENTER R612 THROUGH NYBROOK ENTER R617 TO BULWER AND BACK THE SAME ROUTE.
- 7.1.1.4. CARLETONVILLE MAIN TAXI RANK (Origin), Mount Frere (Destination) -GPEMM(CALLDTA)0201(10000M3100O310124675)FROM CARLETONVILLE TAXI RANK LOAD, TURN RIGHT TO ANNAN ROAD AND PROCEED STRAIGHT INTO R500 PROCEED STRAIGHT AND PASS FOCHVILLE, TURN LEFT TO SEBOKENG ROAD UNTIL T-JUNTION, TURN RIGHT TO VANDEBIJL ROAD PROCEED TO FOUR WAY STOP AND TURN LEFT TO R54, PROCEED PASS VILIERS, TURN RIGHT TO N3, PROCEED PASS WADEN, HARRYSMITH, MOUNTROSE, ESCORT, MOOI RIVER TO HARWICK, TURN LEFT AT T-JUNTION , TURN RIGHT TO R617, PASS BULWER, UNDERBURG, SWARTBERG TO KOKSTAD, PROCEED STRAIGHT TO N2, PASS MOUNT AYLIEFF, NTABANKULU TO MOUNT FRERE TAXI RANK OFF LOAD AND LOAD. RETURN BACK THE SAME ROUTE TO CARLETONVILLE MAIN TAXI RANK.
- 7.1.1.5. CARLETONVILLE MAIN TAXI RANK (Origin), WESTERN DEEP MINE SHAFT 2,3,9 MINES (Destination) -GPWRDMCALLDTA0203(10000M1001IG00050843)CARLETONVILLE MAIN TAXI RANK, LOAD, TURN LEFT INTO OSMIUM STREET, TURN RIGHT INTO ANNAN ROAD, PROCEED TO CALTON JONES, OFFLOAD AND LOAD, PROCEED 007, OFFLOAD AND LOAD,PROCEED TO R500 TO LESLEY WILLIAM, OFFLOAD AND PICK UP, TURN RIGHT INTO WESTERN DEPP LEVEL BOOM GATE, PROCEED TO MINE SHAFTS 2,3,9 TAXI RANK, DROP OFF AND LOAD, RETURN THE SAME USING ROUTE
- 7.1.1.6. CARLETONVILLE MAIN TAXI RANK (Origin), ELANDSRAND MINE TEMPORARY TAXI RANK (Destination) -GPWRDMCALLDTA0222(10000M1001IH00050844)FROM CARLTONVILLE MAIN TAXI RANK, LOAD TURN RIGHT INTO OSMIUM STREET, TURN LEFT INTO RADIUM STREET, TURN RIGHT INTO KAOLIN STREET, ENTER DOLLOMITE STREET, PROCEED UNTIL T-JUNX, TURN RIGHT INTO POSCHEFSTROOM ROAD, PROCEED UNTILL BLYFOR MINE, PROCEED UNTIL ELANDRAND MINE BOOM GATE, PROCEED AND ENTER THE ELANDSRAND MINE TAXI RANK, DROP OFF AND LOAD, AND RETURN BACK THE SAME ROUTE.
- 7.1.1.7. KHUTSONG MAIN TAXI RANK (Origin), ELANDSRAND GOLD MINE TAXI RANK (Destination) -GPWRDMCALLDTA0223(1001II1001HC00050845)AFROM KHUTSONG TAXI RANK, LOAD, PROCEED STRAIGHT TO FOURWAY AND TURN LEFT INTO WONDERFONTEIN ROAD. AT THE T-JUNCTION, TURN RIGHT TO R500 ROAD, PROCEED OVER THE HIGH-WAY, PROCEED STRAIGHT TO ADA STREET, STRAIGHT TO CARBON STREET. AT THE ROBOT, TURN RIGHT TO ONYX DRIVE AND TURN LEFT INTO REDIUM STREET, AT T-JUNCTION, TURN RIGHT TO KAOLIN STREET, AT THE FOURWAY STOP TURN INTO DOLOMITE. PROCEED STRAIGHT TO T-JUNCTION, TURN RIGHT INTO POTCH & J-BURG ROAD, PROCEED AND TURN LEFT INTO BLYVOOR ROAD, PROCEED TO ELANDSRAND ROAD AND TURN LEFT TO ELANDSRAND GOLD MINE, DROP OFF AND LOAD, AND RETURN BACK SAME ROUTE TO KHUTSONG TAXI RANK.
- 7.1.1.8. CARLETONVILLE MAIN TAXI RANK (Origin), Matatiele Taxi Rank (Destination) -GPWRDM(CALLDTA)0202(10000M30012Z10124664)FROM CARLTONVILLE TAXI RANK LOAD,TURN RIGHT TO ANNAN ROAD AND PROCEED TO R500 PROCEED PASS FOCHVILLE, TURN LEFT TO SEBOKENG ROAD UNTIL T-JUNTION AND TURN RIGHT TO VANDEBIJL ROAD PROCEED TO FOUR WAY STOP AND TURN LEFT TO R54, PROCEED PASS VILIERS, TURN RIGHT TO N3, PROCEED PASS WADEN, HARRYSMITH, MOUNTROSE, ESCORT, MOOI RIVER TO HARWICK, TURN LEFT AT T- JUNTION ,TURN RIGHT TO R617, PASS BULWER, UNDERBURG,SWARTBERG TO KOKSTAD AND TURN RIGHT TO R56 PASS CERDAVIWME TO MATATIELE MAIN TAXI RANK OFF AND LOAD. RETURN THE SAME ROUTE TO CARLETONVILLE MAIN TAXI RANK.

7.1.1.9. CARLETONVILLE MAIN TAXI RANK (Origin), Butterworth AA (Mnquma Rural) (Destination) -GPWRDM(CALLDTA)0205(10000M3202OR10124665)FROM WEDELA MAIN TAXI RANK LOAD, THROUGH MPONENG MINE TURN LEFT INTO N12 PROCEED TURN RIGHT INTO R500 PASS FOCHVILLE TO PARYS TURN RIGHT INTO BREE STREET INTO R721 VREDEFORD R721 KROONSTAD TURN LEFT INTO N1 PASS VENTERSBURG PASS WINBURG PROCEED TO BLOEMFONTEIN TURN LEFT INTO N6 REDERSBURG TO SMITHFIELD THROUGH ROUXVILLE THROUGH ALIWAL NORTH THROUGH JAMES TOWN THROUGH QUEENSTOWN, TURN RIGHT TO COFIMVABA, PASS TSOMO, MQANDULI, TURN LEFT TO BUTTERWORTH MAIN TAXI RANK OFF LOAD AND LOAD. RETURN BACK SAME ROUTE REVERSED ROUTES THROUGH TOWNS AND CITIES AND ROUTE PER

AGREEMENT.

7.1.1.1 CARLETONVILLE MAIN TAXI RANK (Origin), King Williams Town NU (Amahlati Rural) (Destination) -GPWRDM(CALLDTA)0209(10000M3204KM10124666)FROM WEDELA MAIN TAXI RANK LOAD, THROUGH MPONENG MINE TURN LEFT INTO N12 PROCEED TURN RIGHT INTO R500 PASS FOCHVILLE TO PARYS TURN RIGHT INTO BREE STREET INTO R721 VREDEFORD R721 KROONSTAD TURN LEFT INTO N1 PASS VENTERSBURG PASS WINBURG PROCEED TO BLOEMFONTEIN TURN LEFT INTO N6 REDERSBURG TO SMITHFIELD THROUGH ROUXVILLE THROUGH ALIWAL NORTH THROUGH JAMES TOWN THROUGH QUEENSTOWN DROP OFF PROCEED TO CATHCAT TO STURTERUHM AND TURN LEFT INTO R346 PROCEED TO KING WILLIAMS TOWN ENTER KING WILLIAMS TOWN MAIN TAXI RANK DROP OFF AND LOAD,

RETURN BACK THE SAME ROUTE.

7.1.1.1 CARLETONVILLE MAIN TAXI RANK (Origin), Umtata Main Rank (Destination) -

GPWRDM(CALLDTA)0207(10000M30014B10124667)FROM WEDELA MAIN TAXI RANK LOAD, TURN LEFT INTO BLYVOOR ROAD TURN RIGHT INTO N12 HIGH WAY TO POTCHESTROOM TURN LEFT INTO R501 TO VILJOENSKROON TURN RIGHT INTO R59 AND PROCEED TO BOTHAVILLE, TURN RIGHT INTO R30 VIA BOTHAVILLE, ELANDSRIDGE, ODENDAAL, WELKOM, THENUISSEN, BRANDFORT INTO N1 HIGHWAY IN BLOEMFONTEIN TURN LEFT INTO CHURCH STREET, TURN RIGHT INTO N6, PASS REDDERSBURG, SMITHFIELD, ROUXVILLE DROP OFF, ALIWAL NORTH DROP OFF, JAMESTOWN, QUEENSTOWN, TURN LEFT INTO R61, PASS QAMATA, COFIMVABA DROP OFF AND LOAD, TSOMO DROP AND LOAD, NGQAMAKWE DROP AND LOAD INTO N2 HIGH WAY THROUGH BUTTERWORTH DROP AND LOAD, IDUTYWA DROP AND LOAD, QUNU TO UMTATA MAIN TAXI RANK

ALTERNATIVELY ALIWAL NORTH TURN LEFT INTO R58 PASS LADY GREY PASS AND DROP OFF AT BARKLEY EAST AND PROCEED TO ELLIOT DROP OFF TURN RIGHT INTO R56 TURN LEFT INTO CALA ROAD TURN LEFT INTO ENGCOBO DRO OFF TURN LEFT INTO R61 THROUGH ENGCOBO PROCEED TO UMTATA MAIN TAXI RANK DROP OFF AND LOAD, RETURN BACK THE SAME ROUTE.

7.1.1.1 CARLETONVILLE MAIN TAXI RANK (Origin), Ventersdorp Main Rank (Destination) -GPWRDM(CALLDTA)0212(10000M60011M10124668)FROM CARLTONVILLE TAXI RANK LOAD, PROCEED STRAIGHT TO ONYX DRIVE, TURN LEFT TO ANNAN ROAD AND ENTER R501 TO POTCHEFSTROOM ROAD. TURN RIGHT AND CROSS THE RAILWAY LINE THROUGH WELVERDIEN TO R30 ROAD PROCEEDING TO KLERKSKRAAL. AT THE T-JUNCTION, TURN LEFT TO R47 TO VENTERSDORP AND TURN RIGHT TO DE LANGE STREET, PROCEED STRAIGHT INTO VENTERSDORP TAXI RANK OFF LOAD AND LOAD AND RETURN BACK THE SAME ROUTE

1) AOGPGP0121519 2) NOMVUME NQIWA 7909050819080 9	3) 7334 EXT 7, KHUTSONG, CARLETONVILLE, WESTRAND, 2499 CARLETONVILLE LOCAL AND LONG DISTANCE TAXI ASSOCIATION
 not available New OL 6) 	5) 1 x 15 (Seating) Gazette Number: GPGWR274(NEW APPLICATIONS) (03 Apr 2017)

7.1.) Proposed List of Routes

- 7.1.1.) Minibus taxi-type service
- 7.1.1.1. CARLETONVILLE MAIN TAXI RANK (Origin), Lusikisiki Taxi Rank (Destination) -

GPWRDM(CALLDTA)0206(10000M3001EN10124676)FROM CARLTONVILLE TAXI RANK LOAD, TURN RIGHT TO ANNAN ROAD AND PROCEED TO R500 PROCEED PASS FOCHVILLE, TURN LEFT TO SEBOKENG ROAD UNTIL T-JUNTION AND TURN RIGHT TO VANDEBIJL ROAD PROCEED TO FOUR WAY STOP AND TURN LEFT TO R54, PROCEED PASS VILIERS, TURN RIGHT TO N3, PROCEED PASS WADEN, HARRYSMITH, MOUNTROSE, ESCORT,MOOI RIVER TO HARWICK, TO PETERMARITZBURG, PROCEED TO SISULU STREET, TURN RIGHT TO R56 PASS RICHMOND, IXOPO, UMZIMKHULU, KORKSTAD PROCEED TO N2 AND TURN LEFT TO MAKUSHINI PROCEED INTO R61 TO BIZANA PASS FLAGSTAFF, PROCEED TO LUSIKISIKI OFF LOAD AND LOAD RANK. RETURN BACK THE SAME ROUTE.

7.1.1.2. CARLETONVILLE MAIN TAXI RANK (Origin), Maseru Bridge Taxi Rank(Ladybrand) (Destination) -

GPWRDM(CALLDTA)0208(10000M7000VD10124784)FROM CARLETONVILLE MAIN TAXI RANK LOAD, TURN RIGHT INTO OXYN DRIVE, TURN RIGHT INTO ANNAN STREET, PROCEED AND JOIN R500, PROCEED STRAIGHT AND TURN LEFT INTO R50, PROCEED STRAIGHT AND TURN RIGHT INTO R553 PROCEED AND TURN LEFT INTO R57 TO HEILBRON, TURN LEFT INTO LANGMARK STREET, PROCEED STRAIGHT AND JOIN R57, TURN RIGHT INTO R707, PROCEED AND PASS LENDELY, ARLINGTON, PROCEED AND TURN RIGHT INTO N5, PASS THROUGH SENEKAL AND DROP OFF, PROCEED AND TURN LEFT INTO R707, PROCEED TO MAQUARD, PROCEED AND TURN LEFT INTO R708 TO CLOCOLAN, TURN RIGHT INTO R26, PROCEED TO LADYBRAND, TURN LEFT INTO N8 PROCEED STRAIGHT INTO MASERU BORDER POST TAXI RANK DROP OFF AND LOAD.

RETURN BACK SAME ROUTE TO CARLETONVILLE

MAIN TAXI RANK.

- 7.1.1.3. CARLETONVILLE MAIN TAXI RANK (Origin), ELANDSRAND MINE TEMPORARY TAXI RANK (Destination) -GPWRDMCALLDTA0222(10000M1001IH00050844)FROM CARLTONVILLE MAIN TAXI RANK, LOAD TURN RIGHT INTO OSMIUM STREET, TURN LEFT INTO RADIUM STREET, TURN RIGHT INTO KAOLIN STREET, ENTER DOLLOMITE STREET, PROCEED UNTIL T-JUNX, TURN RIGHT INTO POSCHEFSTROOM ROAD, PROCEED UNTILL BLYFOR MINE, PROCEED UNTIL ELANDRAND MINE BOOM GATE, PROCEED AND ENTER THE ELANDSRAND MINE TAXI RANK, DROP OFF AND LOAD, AND RETURN BACK THE SAME ROUTE.
- 7.1.1.4. KHUTSONG MAIN TAXI RANK (Origin), ELANDSRAND GOLD MINE TAXI RANK (Destination) -GPWRDMCALLDTA0223(1001II1001HC00050845)AFROM KHUTSONG TAXI RANK, LOAD, PROCEED STRAIGHT TO FOURWAY AND TURN LEFT INTO WONDERFONTEIN ROAD. AT THE T-JUNCTION, TURN RIGHT TO R500 ROAD, PROCEED OVER THE HIGH-WAY, PROCEED STRAIGHT TO ADA STREET, STRAIGHT TO CARBON STREET. AT THE ROBOT, TURN RIGHT TO ONYX DRIVE AND TURN LEFT INTO REDIUM STREET, AT T-JUNCTION, TURN RIGHT TO KAOLIN STREET, AT THE FOURWAY STOP TURN INTO DOLOMITE. PROCEED STRAIGHT TO T-JUNCTION, TURN RIGHT INTO POTCH & J-BURG ROAD, PROCEED AND TURN LEFT INTO BLYVOOR ROAD, PROCEED TO ELANDSRAND ROAD AND TURN LEFT TO ELANDSRAND GOLD MINE, DROP OFF AND LOAD, AND RETURN BACK SAME ROUTE TO KHUTSONG TAXI RANK.
- 7.1.1.5. CARLETONVILLE MAIN TAXI RANK (Origin), WESTERN DEEP MINE SHAFT 2,3,9 MINES (Destination) -GPWRDMCALLDTA0203(10000M1001IG00050843)CARLETONVILLE MAIN TAXI RANK, LOAD, TURN LEFT INTO OSMIUM STREET, TURN RIGHT INTO ANNAN ROAD, PROCEED TO CALTON JONES, OFFLOAD AND LOAD, PROCEED 007, OFFLOAD AND LOAD,PROCEED TO R500 TO LESLEY WILLIAM, OFFLOAD AND PICK UP, TURN RIGHT INTO WESTERN DEPP LEVEL BOOM GATE, PROCEED TO MINE SHAFTS 2,3,9 TAXI RANK, DROP OFF AND LOAD, RETURN THE SAME USING ROUTE
- 7.1.1.6. CARLETONVILLE MAIN TAXI RANK (Origin), Matatiele Taxi Rank (Destination) -GPWRDM(CALLDTA)0202(10000M30012Z10124664)FROM CARLTONVILLE TAXI RANK LOAD,TURN RIGHT TO ANNAN ROAD AND PROCEED TO R500 PROCEED PASS FOCHVILLE, TURN LEFT TO SEBOKENG ROAD UNTIL T-JUNTION AND TURN RIGHT TO VANDEBIJL ROAD PROCEED TO FOUR WAY STOP AND TURN LEFT TO R54, PROCEED PASS VILIERS, TURN RIGHT TO N3, PROCEED PASS WADEN, HARRYSMITH, MOUNTROSE, ESCORT, MOOI RIVER TO HARWICK, TURN LEFT AT T- JUNTION ,TURN RIGHT TO R617, PASS BULWER, UNDERBURG,SWARTBERG TO KOKSTAD AND TURN RIGHT TO R56 PASS CERDAVIWME TO MATATIELE MAIN TAXI RANK OFF AND LOAD. RETURN THE SAME ROUTE TO CARLETONVILLE MAIN TAXI RANK.
- 7.1.1.7. CARLETONVILLE MAIN TAXI RANK (Origin), Butterworth AA (Mnquma Rural) (Destination) -GPWRDM(CALLDTA)0205(10000M3202OR10124665)FROM WEDELA MAIN TAXI RANK LOAD, THROUGH MPONENG MINE TURN LEFT INTO N12 PROCEED TURN RIGHT INTO R500 PASS FOCHVILLE TO PARYS TURN RIGHT INTO BREE STREET INTO R721 VREDEFORD R721 KROONSTAD TURN LEFT INTO N1 PASS VENTERSBURG PASS WINBURG PROCEED TO BLOEMFONTEIN TURN LEFT INTO N6 REDERSBURG TO SMITHFIELD THROUGH ROUXVILLE THROUGH ALIWAL NORTH THROUGH JAMES TOWN THROUGH QUEENSTOWN, TURN RIGHT TO COFIMVABA, PASS TSOMO, MQANDULI, TURN LEFT TO BUTTERWORTH MAIN TAXI RANK OFF LOAD AND LOAD. RETURN BACK SAME ROUTE REVERSED ROUTES THROUGH TOWNS AND CITIES AND ROUTE PER AGREEMENT.
- 7.1.1.8. CARLETONVILLE MAIN TAXI RANK (Origin), King Williams Town NU (Amahlati Rural) (Destination) -GPWRDM(CALLDTA)0209(10000M3204KM10124666)FROM WEDELA MAIN TAXI RANK LOAD, THROUGH MPONENG MINE TURN LEFT INTO N12 PROCEED TURN RIGHT INTO R500 PASS FOCHVILLE TO PARYS TURN RIGHT INTO BREE STREET INTO R721 VREDEFORD R721 KROONSTAD TURN LEFT INTO N1 PASS VENTERSBURG PASS WINBURG PROCEED TO BLOEMFONTEIN TURN LEFT INTO N6 REDERSBURG TO SMITHFIELD THROUGH ROUXVILLE THROUGH ALIWAL NORTH THROUGH JAMES TOWN THROUGH QUEENSTOWN DROP OFF PROCEED TO CATHCAT TO STURTERUHM AND TURN LEFT INTO R346 PROCEED TO KING WILLIAMS TOWN ENTER KING WILLIAMS TOWN MAIN TAXI RANK DROP OFF AND LOAD,

RETURN BACK THE SAME ROUTE.

7.1.1.9. CARLETONVILLE MAIN TAXI RANK (Origin), Umtata Main Rank (Destination) -

GPWRDM(CALLDTA)0207(10000M30014B10124667)FROM WEDELA MAIN TAXI RANK LOAD, TURN LEFT INTO BLYVOOR ROAD TURN RIGHT INTO N12 HIGH WAY TO POTCHESTROOM TURN LEFT INTO R501 TO VILJOENSKROON TURN RIGHT INTO R59 AND PROCEED TO BOTHAVILLE, TURN RIGHT INTO R30 VIA BOTHAVILLE, ELANDSRIDGE, ODENDAAL, WELKOM, THENUISSEN, BRANDFORT INTO N1 HIGHWAY IN BLOEMFONTEIN TURN LEFT INTO CHURCH STREET, TURN RIGHT INTO N6, PASS REDDERSBURG, SMITHFIELD, ROUXVILLE DROP OFF, ALIWAL NORTH DROP OFF, JAMESTOWN, QUEENSTOWN, TURN LEFT INTO R61, PASS QAMATA, COFIMVABA DROP OFF AND LOAD, TSOMO DROP AND LOAD, NGQAMAKWE DROP AND LOAD INTO N2 HIGH WAY THROUGH BUTTERWORTH DROP AND LOAD, IDUTYWA DROP AND LOAD, QUNU TO UMTATA MAIN TAXI RANK

ALTERNATIVELY ALIWAL NORTH TURN LEFT INTO R58 PASS LADY GREY PASS AND DROP OFF AT BARKLEY EAST AND PROCEED TO ELLIOT DROP OFF TURN RIGHT INTO R56 TURN LEFT INTO CALA ROAD TURN LEFT INTO ENGCOBO DRO OFF TURN LEFT INTO R61 THROUGH ENGCOBO PROCEED TO UMTATA MAIN TAXI RANK DROP OFF AND LOAD, RETURN BACK THE SAME ROUTE.

- 7.1.1.1 CARLETONVILLE MAIN TAXI RANK (Origin), Ventersdorp Main Rank (Destination) -GPWRDM(CALLDTA)0212(10000M60011M10124668)FROM CARLTONVILLE TAXI RANK LOAD, PROCEED STRAIGHT TO ONYX DRIVE, TURN LEFT TO ANNAN ROAD AND ENTER R501 TO POTCHEFSTROOM ROAD. TURN RIGHT AND CROSS THE RAILWAY LINE THROUGH WELVERDIEN TO R30 ROAD PROCEEDING TO KLERKSKRAAL. AT THE T-JUNCTION, TURN LEFT TO R47 TO VENTERSDORP AND TURN RIGHT TO DE LANGE STREET, PROCEED STRAIGHT INTO VENTERSDORP TAXI RANK OFF LOAD AND LOAD AND RETURN BACK THE SAME ROUTE
- 7.1.1.1 CARLETONVILLE MAIN TAXI RANK (Origin), Umzimkhulu Taxi Rank (Destination) -GPWRDM(CALLDTA)0225(10000M20012T10124674)FROM CARLETONVILLE MAIN TAXI RANK LOAD, TURN LEFT INTO BLYVOOR ROAD PROCEED TURN LEFT INTO N12 PROCEED INTO N3 PASS VILLIERS TURN LEFT PASS HARRISMITH PASS VAN REENEN PASS ESCORT PASS MOOI RIVER PASS HOWICK PROCEED TO PIETERMARITZBURG INTO R56 TO UMZIMKHULU DROP OFF AND LOAD. AND BACK WITH R56 PROCEED TO IXOPO ENTER R612 THROUGH NYBROOK ENTER R617 TO BULWER AND BACK THE SAME ROUTE.

7.1.1.1 CARLETONVILLE MAIN TAXI RANK (Origin), Mount Frere (Destination) -GPEMM(CALLDTA)0201(10000M3100O310124675)FROM CARLETONVILLE TAXI RANK LOAD, TURN RIGHT TO ANNAN ROAD AND PROCEED STRAIGHT INTO R500 PROCEED STRAIGHT AND PASS FOCHVILLE, TURN LEFT TO SEBOKENG ROAD UNTIL T-JUNTION, TURN RIGHT TO VANDEBIJL ROAD PROCEED TO FOUR WAY STOP AND TURN LEFT TO R54, PROCEED PASS VILIERS, TURN RIGHT TO N3, PROCEED PASS WADEN, HARRYSMITH, MOUNTROSE, ESCORT, MOOI RIVER TO HARWICK, TURN LEFT AT T-JUNTION , TURN RIGHT TO R617, PASS BULWER, UNDERBURG, SWARTBERG TO KOKSTAD, PROCEED STRAIGHT TO N2, PASS MOUNT AYLIEFF, NTABANKULU TO MOUNT FRERE TAXI RANK OFF LOAD AND LOAD. RETURN BACK THE SAME ROUTE TO CARLETONVILLE MAIN TAXI RANK.

1) AOGPGP0121521 2) MK MANCI 7901065626089 1	3) 20 UMFOLOZ STREET, CARLETONVILLE, CARLETONVILLE, 2499 BLACK UNION OF SOUTHERN AFRICA TAXI OPERATORS
4) not available New OL6)	5) 1 x 15 (Seating) Gazette Number: GPGWR274(NEW APPLICATIONS) (03 Apr 2017)

7.1.) Proposed List of Routes

7.1.1.) Minibus taxi-type service

7.1.1.1. CARLETONVILLE MAIN TAXI RANK (Origin), Randfontein Station (Randfontein) (Destination) -GPWRDM(BUSATO)0101(10000M1000C110048559)FROM CARLTONVILLE MAIN TAXI RANK, LOAD, TURN RIGHT INTO ONYX DRIVE; TURN LEFT INTO ANNAN ROAD, TURN RIGHT INTO STATION STREET, EXITING INTO R501 ROAD TO RANDFONTEIN. TURN LEFT INTO MERCEDES STREET, TURN LEFT INTO FEDLER STREET, TURN LEFT INTO SECOND STREET AND TURN RIGHT INTO STATION STREET TAXI RANK, DROP OFF AND LOAD AND RETURN BACK TO CARLTONVILLE MAIN TAXI RANK THE SAME ROUTE

^{7.1.1.2.} CARLETONVILLE MAIN TAXI RANK (Origin), MARABASTAD MAIN TAXI RANK (Destination) -GPWRDM(BUSATO)0106(10000M1000LO10048562)FROM CARLTONVILLE MAIN TAXI RANK, LOAD, TURN RIGHT INTO ONYX RYLAAN, TURN LEFT INTO ANNAN ROAD, PROCEED AND TURN LEFT INTO STATION STREET, TURN RIGHT INTO ADA STREET, PROCEED INTO R500, PROCEED INTO R47,TURN RIGHT INTO R24, PROCEED INTO R563,TURN LEFT INTO R47, PROCEED AND JOIN R28. TURN LEFT INTO R511, ENTER CHURCH STREET AND ENTER PRETORIA (MARABASTAD) TAXI RANK, DROP OFF AND LOAD, AND RETURN BACK THE SAME ROUTE TO CARLETONVILLE.

- 7.1.1.3. CARLETONVILLE MAIN TAXI RANK (Origin), EVATON TEMPORARY ALLOCATED TAXI RANK (Destination) -GPWRDM(BUSATO)0102(10000M1205SE10048565)FROM CARLTONVILLE MAIN TAXI RANK, LOAD TURN LEFT INTO OSMIUM STREET, TURN RIGHT INTO ANNAN ROAD, EXITING INTO R500 ROAD TO PARYS, TURN LEFT INTO RAATSAKRAAL ROAD AND TURN LEFT INTO GOLDEN HIGHWAY R553, TURN RIGHT INTO MOSHOESHOE STREET, TURN RIGHT INTO ADAMS STREET AND TURN LEFT INTO WEST STREET, ENTERING THE EVATON MAIN TAXI RANK, DROP OFF AND LOAD AND RETURN BACK TO CARLETONVILLE MAIN TAXI RANK.
- 7.1.1.4. CARLETONVILLE MAIN TAXI RANK (Origin), BLYBANK MAIN TAXI RANK (Destination) -GPWRDMBUSATO0103(10000M1001IE00050841)FROM CARLTONVILLE MAIN TAXI RANK, LOAD, TURN RIGHT INTO ONYX DRIVE, TURN LEFT INTO ANNAN ROAD, TURN RIGHT INTO STATION STREET, PROCEED AND JOIN R501, TURN RIGHT INTO SEALYHAM LAAN, TURN RIGHT INTO PELICAN STREET AND TURN RIGHT INTO QUAIL STREET, ENTER THE BLYBANK TAXI RANK ON QUAIL STREET, DROP OFF AND LOAD AND RETURN BACK TO CARLTONVILLE MAIN TAXI RANK ON THE SAME ROUTE

1) AOGPGP0121529 2) PT NQAMBI 4703045671083 2	3) 4803 EXT 3, WEDELA, CARLETONVILLE, 2499 CARLETONVILLE LOCAL AND LONG DISTANCE TAXI ASSOCIATION
4) not available New OL6)	5) 1 x 15 (Seating) Gazette Number: GPGWR274(NEW APPLICATIONS) (03 Apr 2017)

7.1.) Proposed List of Routes

- 7.1.1.) Minibus taxi-type service
- 7.1.1.1. CARLETONVILLE MAIN TAXI RANK (Origin), WESTERN DEEP MINE SHAFT 2,3,9 MINES (Destination) -GPWRDMCALLDTA0203(10000M1001IG00050843)CARLETONVILLE MAIN TAXI RANK, LOAD, TURN LEFT INTO OSMIUM STREET, TURN RIGHT INTO ANNAN ROAD, PROCEED TO CALTON JONES, OFFLOAD AND LOAD, PROCEED 007, OFFLOAD AND LOAD,PROCEED TO R500 TO LESLEY WILLIAM, OFFLOAD AND PICK UP, TURN RIGHT INTO WESTERN DEPP LEVEL BOOM GATE, PROCEED TO MINE SHAFTS 2,3,9 TAXI RANK, DROP OFF AND LOAD, RETURN THE SAME USING ROUTE
- 7.1.1.2. CARLETONVILLE MAIN TAXI RANK (Origin), ELANDSRAND MINE TEMPORARY TAXI RANK (Destination) -GPWRDMCALLDTA0222(10000M1001IH00050844)FROM CARLTONVILLE MAIN TAXI RANK, LOAD TURN RIGHT INTO OSMIUM STREET, TURN LEFT INTO RADIUM STREET, TURN RIGHT INTO KAOLIN STREET, ENTER DOLLOMITE STREET, PROCEED UNTIL T-JUNX, TURN RIGHT INTO POSCHEFSTROOM ROAD, PROCEED UNTILL BLYFOR MINE, PROCEED UNTIL ELANDRAND MINE BOOM GATE, PROCEED AND ENTER THE ELANDSRAND MINE TAXI RANK, DROP OFF AND LOAD, AND RETURN BACK THE SAME ROUTE.
- 7.1.1.3. KHUTSONG MAIN TAXI RANK (Origin), ELANDSRAND GOLD MINE TAXI RANK (Destination) -GPWRDMCALLDTA0223(1001II1001HC00050845)AFROM KHUTSONG TAXI RANK, LOAD, PROCEED STRAIGHT TO FOURWAY AND TURN LEFT INTO WONDERFONTEIN ROAD. AT THE T-JUNCTION, TURN RIGHT TO R500 ROAD, PROCEED OVER THE HIGH-WAY, PROCEED STRAIGHT TO ADA STREET, STRAIGHT TO CARBON STREET. AT THE ROBOT, TURN RIGHT TO ONYX DRIVE AND TURN LEFT INTO REDIUM STREET, AT T-JUNCTION, TURN RIGHT TO KAOLIN STREET, AT THE FOURWAY STOP TURN INTO DOLOMITE. PROCEED STRAIGHT TO T-JUNCTION, TURN RIGHT INTO POTCH & J-BURG ROAD, PROCEED AND TURN LEFT INTO BLYVOOR ROAD, PROCEED TO ELANDSRAND ROAD AND TURN LEFT TO ELANDSRAND GOLD MINE, DROP OFF AND LOAD, AND RETURN BACK SAME ROUTE TO KHUTSONG TAXI RANK.
- 7.1.1.4. CARLETONVILLE MAIN TAXI RANK (Origin), Matatiele Taxi Rank (Destination) -GPWRDM(CALLDTA)0202(10000M30012Z10124664)FROM CARLTONVILLE TAXI RANK LOAD,TURN RIGHT TO ANNAN ROAD AND PROCEED TO R500 PROCEED PASS FOCHVILLE, TURN LEFT TO SEBOKENG ROAD UNTIL T-JUNTION AND TURN RIGHT TO VANDEBIJL ROAD PROCEED TO FOUR WAY STOP AND TURN LEFT TO R54, PROCEED PASS VILIERS, TURN RIGHT TO N3, PROCEED PASS WADEN, HARRYSMITH, MOUNTROSE, ESCORT, MOOI RIVER TO HARWICK, TURN LEFT AT T- JUNTION ,TURN RIGHT TO R617, PASS BULWER, UNDERBURG,SWARTBERG TO KOKSTAD AND TURN RIGHT TO R56 PASS CERDAVIWME TO MATATIELE MAIN TAXI RANK OFF AND LOAD. RETURN THE SAME ROUTE TO CARLETONVILLE MAIN TAXI RANK.
- 7.1.1.5. CARLETONVILLE MAIN TAXI RANK (Origin), Butterworth AA (Mnquma Rural) (Destination) -GPWRDM(CALLDTA)0205(10000M3202OR10124665)FROM WEDELA MAIN TAXI RANK LOAD, THROUGH MPONENG MINE TURN LEFT INTO N12 PROCEED TURN RIGHT INTO R500 PASS FOCHVILLE TO PARYS TURN RIGHT INTO BREE STREET INTO R721 VREDEFORD R721 KROONSTAD TURN LEFT INTO N1 PASS VENTERSBURG PASS WINBURG PROCEED TO BLOEMFONTEIN TURN LEFT INTO N6 REDERSBURG TO SMITHFIELD THROUGH ROUXVILLE THROUGH ALIWAL NORTH THROUGH JAMES TOWN THROUGH QUEENSTOWN, TURN RIGHT TO COFIMVABA, PASS TSOMO, MQANDULI, TURN LEFT TO BUTTERWORTH MAIN

TAXI RANK OFF LOAD AND LOAD.

RETURN BACK SAME ROUTE REVERSED ROUTES THROUGH TOWNS AND CITIES AND ROUTE PER AGREEMENT.

7.1.1.6. CARLETONVILLE MAIN TAXI RANK (Origin), King Williams Town NU (Amahlati Rural) (Destination) -GPWRDM(CALLDTA)0209(10000M3204KM10124666)FROM WEDELA MAIN TAXI RANK LOAD, THROUGH MPONENG MINE TURN LEFT INTO N12 PROCEED TURN RIGHT INTO R500 PASS FOCHVILLE TO PARYS TURN RIGHT INTO BREE STREET INTO R721 VREDEFORD R721 KROONSTAD TURN LEFT INTO N1 PASS VENTERSBURG PASS WINBURG PROCEED TO BLOEMFONTEIN TURN LEFT INTO N6 REDERSBURG TO SMITHFIELD THROUGH ROUXVILLE THROUGH ALIWAL NORTH THROUGH JAMES TOWN THROUGH QUEENSTOWN DROP OFF PROCEED TO CATHCAT TO STURTERUHM AND TURN LEFT INTO R346 PROCEED TO KING WILLIAMS TOWN ENTER KING WILLIAMS TOWN MAIN TAXI RANK DROP OFF AND LOAD,

RETURN BACK THE SAME ROUTE.

7.1.1.7. CARLETONVILLE MAIN TAXI RANK (Origin), Umtata Main Rank (Destination) -

GPWRDM(CALLDTA)0207(10000M30014B10124667)FROM WEDELA MAIN TAXI RANK LOAD, TURN LEFT INTO BLYVOOR ROAD TURN RIGHT INTO N12 HIGH WAY TO POTCHESTROOM TURN LEFT INTO R501 TO VILJOENSKROON TURN RIGHT INTO R59 AND PROCEED TO BOTHAVILLE, TURN RIGHT INTO R30 VIA BOTHAVILLE, ELANDSRIDGE, ODENDAAL, WELKOM, THENUISSEN, BRANDFORT INTO N1 HIGHWAY IN BLOEMFONTEIN TURN LEFT INTO CHURCH STREET, TURN RIGHT INTO N6, PASS REDDERSBURG, SMITHFIELD, ROUXVILLE DROP OFF, ALIWAL NORTH DROP OFF, JAMESTOWN, QUEENSTOWN, TURN LEFT INTO R61, PASS QAMATA, COFIMVABA DROP OFF AND LOAD, TSOMO DROP AND LOAD, NGQAMAKWE DROP AND LOAD INTO N2 HIGH WAY THROUGH BUTTERWORTH DROP AND LOAD, IDUTYWA DROP AND LOAD, QUNU TO UMTATA MAIN TAXI RANK

ALTERNATIVELY ALIWAL NORTH TURN LEFT INTO R58 PASS LADY GREY PASS AND DROP OFF AT BARKLEY EAST AND PROCEED TO ELLIOT DROP OFF TURN RIGHT INTO R56 TURN LEFT INTO CALA ROAD TURN LEFT INTO ENGCOBO DRO OFF TURN LEFT INTO R61 THROUGH ENGCOBO PROCEED TO UMTATA MAIN TAXI RANK DROP OFF AND LOAD, RETURN BACK THE SAME ROUTE.

- 7.1.1.8. CARLETONVILLE MAIN TAXI RANK (Origin), Ventersdorp Main Rank (Destination) -GPWRDM(CALLDTA)0212(10000M60011M10124668)FROM CARLTONVILLE TAXI RANK LOAD, PROCEED STRAIGHT TO ONYX DRIVE, TURN LEFT TO ANNAN ROAD AND ENTER R501 TO POTCHEFSTROOM ROAD. TURN RIGHT AND CROSS THE RAILWAY LINE THROUGH WELVERDIEN TO R30 ROAD PROCEEDING TO KLERKSKRAAL. AT THE T-JUNCTION, TURN LEFT TO R47 TO VENTERSDORP AND TURN RIGHT TO DE LANGE STREET, PROCEED STRAIGHT INTO VENTERSDORP TAXI RANK OFF LOAD AND LOAD AND RETURN BACK THE SAME ROUTE
- 7.1.1.9. CARLETONVILLE MAIN TAXI RANK (Origin), Umzimkhulu Taxi Rank (Destination) -GPWRDM(CALLDTA)0225(10000M20012T10124674)FROM CARLETONVILLE MAIN TAXI RANK LOAD, TURN LEFT INTO BLYVOOR ROAD PROCEED TURN LEFT INTO N12 PROCEED INTO N3 PASS VILLIERS TURN LEFT PASS HARRISMITH PASS VAN REENEN PASS ESCORT PASS MOOI RIVER PASS HOWICK PROCEED TO PIETERMARITZBURG INTO R56 TO UMZIMKHULU DROP OFF AND LOAD. AND BACK WITH R56 PROCEED TO IXOPO ENTER R612 THROUGH NYBROOK ENTER R617 TO BULWER AND BACK THE SAME ROUTE.
- 7.1.1.1 CARLETONVILLE MAIN TAXI RANK (Origin), Mount Frere (Destination) -GPEMM(CALLDTA)0201(10000M3100O310124675)FROM CARLETONVILLE TAXI RANK LOAD, TURN RIGHT TO ANNAN ROAD AND PROCEED STRAIGHT INTO R500 PROCEED STRAIGHT AND PASS FOCHVILLE, TURN LEFT TO SEBOKENG ROAD UNTIL T-JUNTION, TURN RIGHT TO VANDEBIJL ROAD PROCEED TO FOUR WAY STOP AND TURN LEFT TO R54, PROCEED PASS VILIERS, TURN RIGHT TO N3, PROCEED PASS WADEN, HARRYSMITH, MOUNTROSE, ESCORT, MOOI RIVER TO HARWICK, TURN LEFT AT T-JUNTION , TURN RIGHT TO R617, PASS BULWER, UNDERBURG, SWARTBERG TO KOKSTAD, PROCEED STRAIGHT TO N2, PASS MOUNT AYLIEFF, NTABANKULU TO MOUNT FRERE TAXI RANK OFF LOAD AND LOAD. RETURN BACK THE SAME ROUTE TO CARLETONVILLE MAIN TAXI RANK.
- 7.1.1.1 CARLETONVILLE MAIN TAXI RANK (Origin), Lusikisiki Taxi Rank (Destination) -GPWRDM(CALLDTA)0206(10000M3001EN10124676)FROM CARLTONVILLE TAXI RANK LOAD, TURN RIGHT TO ANNAN ROAD AND PROCEED TO R500 PROCEED PASS FOCHVILLE, TURN LEFT TO SEBOKENG ROAD UNTIL T-JUNTION AND TURN RIGHT TO VANDEBIJL ROAD PROCEED TO FOUR WAY STOP AND TURN LEFT TO R54, PROCEED PASS VILIERS, TURN RIGHT TO N3, PROCEED PASS WADEN, HARRYSMITH, MOUNTROSE, ESCORT, MOOI RIVER TO HARWICK, TO PETERMARITZBURG, PROCEED TO SISULU STREET, TURN RIGHT TO R56 PASS RICHMOND, IXOPO, UMZIMKHULU, KORKSTAD PROCEED TO N2 AND TURN LEFT TO MAKUSHINI PROCEED INTO R61 TO BIZANA PASS FLAGSTAFF, PROCEED TO LUSIKISIKI OFF LOAD AND LOAD RANK. RETURN BACK THE SAME ROUTE.
- 7.1.1.1 CARLETONVILLE MAIN TAXI RANK (Origin), Maseru Bridge Taxi Rank(Ladybrand) (Destination) -GPWRDM(CALLDTA)0208(10000M7000VD10124784)FROM CARLETONVILLE MAIN TAXI RANK LOAD, TURN RIGHT INTO OXYN DRIVE, TURN RIGHT INTO ANNAN STREET, PROCEED AND JOIN R500, PROCEED STRAIGHT

AND TURN LEFT INTO R50, PROCEED STRAIGHT AND TURN RIGHT INTO R553 PROCEED AND TURN LEFT INTO R57 TO HEILBRON, TURN LEFT INTO LANGMARK STREET, PROCEED STRAIGHT AND JOIN R57, TURN RIGHT INTO R707, PROCEED AND PASS LENDELY, ARLINGTON, PROCEED AND TURN RIGHT INTO N5, PASS THROUGH SENEKAL AND DROP OFF, PROCEED AND TURN LEFT INTO R707, PROCEED TO MAQUARD, PROCEED AND TURN LEFT INTO R708 TO CLOCOLAN, TURN RIGHT INTO R26, PROCEED TO LADYBRAND, TURN LEFT INTO N8 PROCEED STRAIGHT INTO MASERU BORDER POST TAXI RANK DROP OFF AND LOAD.

RETURN BACK SAME ROUTE TO CARLETONVILLE

MAIN TAXI RANK.

1) AOGPGP0121530 2) RA MARIMA 6204100391087 1	3) 5 DIAMOND STREET, KHUTSONG, CARLETONVILLE, 2499 CARLETONVILLE LOCAL AND LONG DISTANCE TAXI ASSOCIATION
4) not available New OL6)	5) 1 x 15 (Seating) Gazette Number: GPGWR274(NEW APPLICATIONS) (03 Apr 2017)

7.1.) Proposed List of Routes

7.1.1.) Minibus taxi-type service

7.1.1.1. CARLETONVILLE MAIN TAXI RANK (Origin), Maseru Bridge Taxi Rank(Ladybrand) (Destination) -GPWRDM(CALLDTA)0208(10000M7000VD10124784)FROM CARLETONVILLE MAIN TAXI RANK LOAD, TURN RIGHT INTO OXYN DRIVE, TURN RIGHT INTO ANNAN STREET, PROCEED AND JOIN R500, PROCEED STRAIGHT AND TURN LEFT INTO R50, PROCEED STRAIGHT AND TURN RIGHT INTO R553 PROCEED AND TURN LEFT INTO R57 TO HEILBRON, TURN LEFT INTO LANGMARK STREET, PROCEED STRAIGHT AND JOIN R57, TURN RIGHT INTO R707, PROCEED AND PASS LENDELY, ARLINGTON, PROCEED AND TURN RIGHT INTO N5, PASS THROUGH SENEKAL AND DROP OFF, PROCEED AND TURN LEFT INTO R707, PROCEED TO MAQUARD, PROCEED AND TURN LEFT INTO R708 TO CLOCOLAN, TURN RIGHT INTO R26, PROCEED TO LADYBRAND, TURN LEFT INTO N8 PROCEED STRAIGHT INTO MASERU BORDER POST TAXI RANK DROP OFF AND LOAD.

RETURN BACK SAME ROUTE TO CARLETONVILLE

MAIN TAXI RANK.

- 7.1.1.2. CARLETONVILLE MAIN TAXI RANK (Origin), Mount Frere (Destination) -GPEMM(CALLDTA)0201(10000M3100O310124675)FROM CARLETONVILLE TAXI RANK LOAD, TURN RIGHT TO ANNAN ROAD AND PROCEED STRAIGHT INTO R500 PROCEED STRAIGHT AND PASS FOCHVILLE, TURN LEFT TO SEBOKENG ROAD UNTIL T-JUNTION, TURN RIGHT TO VANDEBIJL ROAD PROCEED TO FOUR WAY STOP AND TURN LEFT TO R54, PROCEED PASS VILIERS, TURN RIGHT TO N3, PROCEED PASS WADEN, HARRYSMITH, MOUNTROSE, ESCORT, MOOI RIVER TO HARWICK, TURN LEFT AT T-JUNTION , TURN RIGHT TO R617, PASS BULWER, UNDERBURG, SWARTBERG TO KOKSTAD, PROCEED STRAIGHT TO N2, PASS MOUNT AYLIEFF, NTABANKULU TO MOUNT FRERE TAXI RANK OFF LOAD AND LOAD. RETURN BACK THE SAME ROUTE TO CARLETONVILLE MAIN TAXI RANK.
- 7.1.1.3. CARLETONVILLE MAIN TAXI RANK (Origin), Lusikisiki Taxi Rank (Destination) -GPWRDM(CALLDTA)0206(10000M3001EN10124676)FROM CARLTONVILLE TAXI RANK LOAD, TURN RIGHT TO ANNAN ROAD AND PROCEED TO R500 PROCEED PASS FOCHVILLE, TURN LEFT TO SEBOKENG ROAD UNTIL T-JUNTION AND TURN RIGHT TO VANDEBIJL ROAD PROCEED TO FOUR WAY STOP AND TURN LEFT TO R54, PROCEED PASS VILIERS, TURN RIGHT TO N3, PROCEED PASS WADEN, HARRYSMITH, MOUNTROSE, ESCORT, MOOI RIVER TO HARWICK, TO PETERMARITZBURG, PROCEED TO SISULU STREET, TURN RIGHT TO R56 PASS RICHMOND, IXOPO, UMZIMKHULU, KORKSTAD PROCEED TO N2 AND TURN LEFT TO MAKUSHINI PROCEED INTO R61 TO BIZANA PASS FLAGSTAFF, PROCEED TO LUSIKISIKI OFF LOAD AND LOAD RANK. RETURN BACK THE SAME ROUTE.
- 7.1.1.4. CARLETONVILLE MAIN TAXI RANK (Origin), Ventersdorp Main Rank (Destination) -GPWRDM(CALLDTA)0212(10000M60011M10124668)FROM CARLTONVILLE TAXI RANK LOAD, PROCEED STRAIGHT TO ONYX DRIVE, TURN LEFT TO ANNAN ROAD AND ENTER R501 TO POTCHEFSTROOM ROAD. TURN RIGHT AND CROSS THE RAILWAY LINE THROUGH WELVERDIEN TO R30 ROAD PROCEEDING TO KLERKSKRAAL. AT THE T-JUNCTION, TURN LEFT TO R47 TO VENTERSDORP AND TURN RIGHT TO DE LANGE STREET, PROCEED STRAIGHT INTO VENTERSDORP TAXI RANK OFF LOAD AND LOAD AND RETURN BACK THE SAME ROUTE
- 7.1.1.5. CARLETONVILLE MAIN TAXI RANK (Origin), Umzimkhulu Taxi Rank (Destination) -GPWRDM(CALLDTA)0225(10000M20012T10124674)FROM CARLETONVILLE MAIN TAXI RANK LOAD, TURN LEFT INTO BLYVOOR ROAD PROCEED TURN LEFT INTO N12 PROCEED INTO N3 PASS VILLIERS TURN LEFT PASS HARRISMITH PASS VAN REENEN PASS ESCORT PASS MOOI RIVER PASS HOWICK PROCEED TO PIETERMARITZBURG INTO R56 TO UMZIMKHULU DROP OFF AND LOAD. AND BACK WITH R56 PROCEED TO

IXOPO ENTER R612 THROUGH NYBROOK ENTER R617 TO BULWER AND BACK THE SAME ROUTE.

7.1.1.6. CARLETONVILLE MAIN TAXI RANK (Origin), King Williams Town NU (Amahlati Rural) (Destination) -GPWRDM(CALLDTA)0209(10000M3204KM10124666)FROM WEDELA MAIN TAXI RANK LOAD, THROUGH MPONENG MINE TURN LEFT INTO N12 PROCEED TURN RIGHT INTO R500 PASS FOCHVILLE TO PARYS TURN RIGHT INTO BREE STREET INTO R721 VREDEFORD R721 KROONSTAD TURN LEFT INTO N1 PASS VENTERSBURG PASS WINBURG PROCEED TO BLOEMFONTEIN TURN LEFT INTO N6 REDERSBURG TO SMITHFIELD THROUGH ROUXVILLE THROUGH ALIWAL NORTH THROUGH JAMES TOWN THROUGH QUEENSTOWN DROP OFF PROCEED TO CATHCAT TO STURTERUHM AND TURN LEFT INTO R346 PROCEED TO KING WILLIAMS TOWN ENTER KING WILLIAMS TOWN MAIN TAXI RANK DROP OFF AND LOAD,

RETURN BACK THE SAME ROUTE.

7.1.1.7. CARLETONVILLE MAIN TAXI RANK (Origin), Umtata Main Rank (Destination) -GPWRDM(CALLDTA)0207(10000M30014B10124667)FROM WEDELA MAIN TAXI RANK LOAD, TURN LEFT INTO BLYVOOR ROAD TURN RIGHT INTO N12 HIGH WAY TO POTCHESTROOM TURN LEFT INTO R501 TO VILJOENSKROON TURN RIGHT INTO R59 AND PROCEED TO BOTHAVILLE, TURN RIGHT INTO R30 VIA BOTHAVILLE, ELANDSRIDGE, ODENDAAL, WELKOM, THENUISSEN, BRANDFORT INTO N1 HIGHWAY IN BLOEMFONTEIN TURN LEFT INTO CHURCH STREET, TURN RIGHT INTO N6, PASS REDDERSBURG, SMITHFIELD, ROUXVILLE DROP OFF, ALIWAL NORTH DROP OFF, JAMESTOWN, QUEENSTOWN, TURN LEFT INTO R61, PASS QAMATA, COFIMVABA DROP OFF AND LOAD, TSOMO DROP AND LOAD, NGQAMAKWE DROP AND LOAD INTO N2 HIGH WAY THROUGH BUTTERWORTH DROP AND LOAD. IDUTYWA DROP AND LOAD. QUNU TO UMTATA MAIN TAXI RANK

ALTERNATIVELY ALIWAL NORTH TURN LEFT INTO R58 PASS LADY GREY PASS AND DROP OFF AT BARKLEY EAST AND PROCEED TO ELLIOT DROP OFF TURN RIGHT INTO R56 TURN LEFT INTO CALA ROAD TURN LEFT INTO ENGCOBO DRO OFF TURN LEFT INTO R61 THROUGH ENGCOBO PROCEED TO UMTATA MAIN TAXI RANK DROP OFF AND LOAD, RETURN BACK THE SAME ROUTE.

- 7.1.1.8. CARLETONVILLE MAIN TAXI RANK (Origin), WESTERN DEEP MINE SHAFT 2,3,9 MINES (Destination) -GPWRDMCALLDTA0203(10000M1001IG00050843)CARLETONVILLE MAIN TAXI RANK, LOAD, TURN LEFT INTO OSMIUM STREET, TURN RIGHT INTO ANNAN ROAD, PROCEED TO CALTON JONES, OFFLOAD AND LOAD, PROCEED 007, OFFLOAD AND LOAD PROCEED TO R500 TO LESLEY WILLIAM, OFFLOAD AND PICK UP, TURN RIGHT INTO WESTERN DEPP LEVEL BOOM GATE, PROCEED TO MINE SHAFTS 2,3,9 TAXI RANK, DROP OFF AND LOAD, RETURN THE SAME USING ROUTE
- 7.1.1.9. CARLETONVILLE MAIN TAXI RANK (Origin), ELANDSRAND MINE TEMPORARY TAXI RANK (Destination) -GPWRDMCALLDTA0222(10000M1001IH00050844)FROM CARLTONVILLE MAIN TAXI RANK, LOAD TURN RIGHT INTO OSMIUM STREET, TURN LEFT INTO RADIUM STREET, TURN RIGHT INTO KAOLIN STREET, ENTER DOLLOMITE STREET, PROCEED UNTIL T-JUNX, TURN RIGHT INTO POSCHEFSTROOM ROAD, PROCEED UNTILL BLYFOR MINE, PROCEED UNTIL ELANDRAND MINE BOOM GATE, PROCEED AND ENTER THE ELANDSRAND MINE TAXI RANK, DROP OFF AND LOAD, AND RETURN BACK THE SAME ROUTE.
- 7.1.1.1 KHUTSONG MAIN TAXI RANK (Origin), ELANDSRAND GOLD MINE TAXI RANK (Destination) -GPWRDMCALLDTA0223(1001II1001HC00050845)AFROM KHUTSONG TAXI RANK, LOAD, PROCEED STRAIGHT TO FOURWAY AND TURN LEFT INTO WONDERFONTEIN ROAD. AT THE T-JUNCTION, TURN RIGHT TO R500 ROAD, PROCEED OVER THE HIGH-WAY, PROCEED STRAIGHT TO ADA STREET, STRAIGHT TO CARBON STREET. AT THE ROBOT, TURN RIGHT TO ONYX DRIVE AND TURN LEFT INTO REDIUM STREET, AT T-JUNCTION, TURN RIGHT TO KAOLIN STREET, AT THE FOURWAY STOP TURN INTO DOLOMITE. PROCEED STRAIGHT TO T-JUNCTION, TURN RIGHT INTO POTCH & J-BURG ROAD, PROCEED AND TURN LEFT INTO BLYVOOR ROAD, PROCEED TO ELANDSRAND ROAD AND TURN LEFT TO ELANDSRAND GOLD MINE, DROP OFF AND LOAD, AND RETURN BACK SAME ROUTE TO KHUTSONG TAXI RANK.
- 7.1.1.1 CARLETONVILLE MAIN TAXI RANK (Origin), Matatiele Taxi Rank (Destination) -GPWRDM(CALLDTA)0202(10000M30012Z10124664)FROM CARLTONVILLE TAXI RANK LOAD, TURN RIGHT TO ANNAN ROAD AND PROCEED TO R500 PROCEED PASS FOCHVILLE, TURN LEFT TO SEBOKENG ROAD UNTIL T-JUNTION AND TURN RIGHT TO VANDEBIJL ROAD PROCEED TO FOUR WAY STOP AND TURN LEFT TO R54, PROCEED PASS VILIERS, TURN RIGHT TO N3, PROCEED PASS WADEN, HARRYSMITH, MOUNTROSE, ESCORT, MOOI RIVER TO HARWICK, TURN LEFT AT T- JUNTION ,TURN RIGHT TO R617, PASS BULWER. UNDERBURG, SWARTBERG TO KOKSTAD AND TURN RIGHT TO R56 PASS CERDAVIWME TO MATATIELE MAIN TAXI RANK OFF AND LOAD.

RETURN THE SAME ROUTE TO CARLETONVILLE MAIN TAXI RANK.

7.1.1.1 CARLETONVILLE MAIN TAXI RANK (Origin), Butterworth AA (Mnquma Rural) (Destination) -GPWRDM(CALLDTA)0205(10000M3202OR10124665)FROM WEDELA MAIN TAXI RANK LOAD, THROUGH MPONENG MINE TURN LEFT INTO N12 PROCEED TURN RIGHT INTO R500 PASS FOCHVILLE TO PARYS TURN

RIGHT INTO BREE STREET INTO R721 VREDEFORD R721 KROONSTAD TURN LEFT INTO N1 PASS VENTERSBURG PASS WINBURG PROCEED TO BLOEMFONTEIN TURN LEFT INTO N6 REDERSBURG TO SMITHFIELD THROUGH ROUXVILLE THROUGH ALIWAL NORTH THROUGH JAMES TOWN THROUGH QUEENSTOWN, TURN RIGHT TO COFIMVABA, PASS TSOMO, MQANDULI, TURN LEFT TO BUTTERWORTH MAIN TAXI RANK OFF LOAD AND LOAD. RETURN BACK SAME ROUTE REVERSED ROUTES THROUGH TOWNS AND CITIES AND ROUTE PER AGREEMENT.

1) AOGPGP0121530 2) RA MARIMA 6204100391087 2 4) not available New OL 6) 3) 5 DIAMOND STREET, KHUTSONG, CARLETONVILLE, 2499 CARLETONVILLE LOCAL AND LONG DISTANCE TAXI ASSOCIATION 5) 1 x 15 (Seating) Gazette Number: GPGWR274(NEW APPLICATIONS) (03 Apr 2017)

7.1.) Proposed List of Routes

7.1.1.) Minibus taxi-type service

- 7.1.1.1. CARLETONVILLE MAIN TAXI RANK (Origin), WESTERN DEEP MINE SHAFT 2,3,9 MINES (Destination) -GPWRDMCALLDTA0203(10000M1001IG00050843)CARLETONVILLE MAIN TAXI RANK, LOAD, TURN LEFT INTO OSMIUM STREET, TURN RIGHT INTO ANNAN ROAD, PROCEED TO CALTON JONES, OFFLOAD AND LOAD, PROCEED 007, OFFLOAD AND LOAD,PROCEED TO R500 TO LESLEY WILLIAM, OFFLOAD AND PICK UP, TURN RIGHT INTO WESTERN DEPP LEVEL BOOM GATE, PROCEED TO MINE SHAFTS 2,3,9 TAXI RANK, DROP OFF AND LOAD, RETURN THE SAME USING ROUTE
- 7.1.1.2. CARLETONVILLE MAIN TAXI RANK (Origin), ELANDSRAND MINE TEMPORARY TAXI RANK (Destination) -GPWRDMCALLDTA0222(10000M1001IH00050844)FROM CARLTONVILLE MAIN TAXI RANK, LOAD TURN RIGHT INTO OSMIUM STREET, TURN LEFT INTO RADIUM STREET, TURN RIGHT INTO KAOLIN STREET, ENTER DOLLOMITE STREET, PROCEED UNTIL T-JUNX, TURN RIGHT INTO POSCHEFSTROOM ROAD, PROCEED UNTILL BLYFOR MINE, PROCEED UNTIL ELANDRAND MINE BOOM GATE, PROCEED AND ENTER THE ELANDSRAND MINE TAXI RANK, DROP OFF AND LOAD, AND RETURN BACK THE SAME ROUTE.
- 7.1.1.3. KHUTSONG MAIN TAXI RANK (Origin), ELANDSRAND GOLD MINE TAXI RANK (Destination) -GPWRDMCALLDTA0223(1001II1001HC00050845)AFROM KHUTSONG TAXI RANK, LOAD, PROCEED STRAIGHT TO FOURWAY AND TURN LEFT INTO WONDERFONTEIN ROAD. AT THE T-JUNCTION, TURN RIGHT TO R500 ROAD, PROCEED OVER THE HIGH-WAY, PROCEED STRAIGHT TO ADA STREET, STRAIGHT TO CARBON STREET. AT THE ROBOT, TURN RIGHT TO ONYX DRIVE AND TURN LEFT INTO REDIUM STREET, AT T-JUNCTION, TURN RIGHT TO KAOLIN STREET, AT THE FOURWAY STOP TURN INTO DOLOMITE. PROCEED STRAIGHT TO T-JUNCTION, TURN RIGHT INTO POTCH & J-BURG ROAD, PROCEED AND TURN LEFT INTO BLYVOOR ROAD, PROCEED TO ELANDSRAND ROAD AND TURN LEFT TO ELANDSRAND GOLD MINE, DROP OFF AND LOAD, AND RETURN BACK SAME ROUTE TO KHUTSONG TAXI RANK.
- 7.1.1.4. CARLETONVILLE MAIN TAXI RANK (Origin), Matatiele Taxi Rank (Destination) -GPWRDM(CALLDTA)0202(10000M30012Z10124664)FROM CARLTONVILLE TAXI RANK LOAD,TURN RIGHT TO ANNAN ROAD AND PROCEED TO R500 PROCEED PASS FOCHVILLE, TURN LEFT TO SEBOKENG ROAD UNTIL T-JUNTION AND TURN RIGHT TO VANDEBIJL ROAD PROCEED TO FOUR WAY STOP AND TURN LEFT TO R54, PROCEED PASS VILIERS, TURN RIGHT TO N3, PROCEED PASS WADEN, HARRYSMITH, MOUNTROSE, ESCORT, MOOI RIVER TO HARWICK, TURN LEFT AT T- JUNTION ,TURN RIGHT TO R617, PASS BULWER, UNDERBURG,SWARTBERG TO KOKSTAD AND TURN RIGHT TO R56 PASS CERDAVIWME TO MATATIELE MAIN TAXI RANK OFF AND LOAD. RETURN THE SAME ROUTE TO CARLETONVILLE MAIN TAXI RANK.
- 7.1.1.5. CARLETONVILLE MAIN TAXI RANK (Origin), Butterworth AA (Mnquma Rural) (Destination) -GPWRDM(CALLDTA)0205(10000M3202OR10124665)FROM WEDELA MAIN TAXI RANK LOAD, THROUGH MPONENG MINE TURN LEFT INTO N12 PROCEED TURN RIGHT INTO R500 PASS FOCHVILLE TO PARYS TURN RIGHT INTO BREE STREET INTO R721 VREDEFORD R721 KROONSTAD TURN LEFT INTO N1 PASS VENTERSBURG PASS WINBURG PROCEED TO BLOEMFONTEIN TURN LEFT INTO N6 REDERSBURG TO SMITHFIELD THROUGH ROUXVILLE THROUGH ALIWAL NORTH THROUGH JAMES TOWN THROUGH QUEENSTOWN, TURN RIGHT TO COFIMVABA, PASS TSOMO, MQANDULI, TURN LEFT TO BUTTERWORTH MAIN TAXI RANK OFF LOAD AND LOAD. RETURN BACK SAME ROUTE REVERSED ROUTES THROUGH TOWNS AND CITIES AND ROUTE PER AGREEMENT.
- 7.1.1.6. CARLETONVILLE MAIN TAXI RANK (Origin), King Williams Town NU (Amahlati Rural) (Destination) -GPWRDM(CALLDTA)0209(10000M3204KM10124666)FROM WEDELA MAIN TAXI RANK LOAD, THROUGH

MPONENG MINE TURN LEFT INTO N12 PROCEED TURN RIGHT INTO R500 PASS FOCHVILLE TO PARYS TURN RIGHT INTO BREE STREET INTO R721 VREDEFORD R721 KROONSTAD TURN LEFT INTO N1 PASS VENTERSBURG PASS WINBURG PROCEED TO BLOEMFONTEIN TURN LEFT INTO N6 REDERSBURG TO SMITHFIELD THROUGH ROUXVILLE THROUGH ALIWAL NORTH THROUGH JAMES TOWN THROUGH QUEENSTOWN DROP OFF PROCEED TO CATHCAT TO STURTERUHM AND TURN LEFT INTO R346 PROCEED TO KING WILLIAMS TOWN ENTER KING WILLIAMS TOWN MAIN TAXI RANK DROP OFF AND LOAD,

RETURN BACK THE SAME ROUTE.

7.1.1.7. CARLETONVILLE MAIN TAXI RANK (Origin), Umtata Main Rank (Destination) -

GPWRDM(CALLDTA)0207(10000M30014B10124667)FROM WEDELA MAIN TAXI RANK LOAD, TURN LEFT INTO BLYVOOR ROAD TURN RIGHT INTO N12 HIGH WAY TO POTCHESTROOM TURN LEFT INTO R501 TO VILJOENSKROON TURN RIGHT INTO R59 AND PROCEED TO BOTHAVILLE, TURN RIGHT INTO R30 VIA BOTHAVILLE, ELANDSRIDGE, ODENDAAL, WELKOM, THENUISSEN, BRANDFORT INTO N1 HIGHWAY IN BLOEMFONTEIN TURN LEFT INTO CHURCH STREET, TURN RIGHT INTO N6, PASS REDDERSBURG, SMITHFIELD, ROUXVILLE DROP OFF, ALIWAL NORTH DROP OFF, JAMESTOWN, QUEENSTOWN, TURN LEFT INTO R61, PASS QAMATA, COFIMVABA DROP OFF AND LOAD, TSOMO DROP AND LOAD, NGQAMAKWE DROP AND LOAD INTO N2 HIGH WAY THROUGH BUTTERWORTH DROP AND LOAD, IDUTYWA DROP AND LOAD, QUNU TO UMTATA MAIN TAXI RANK

ALTERNATIVELY ALIWAL NORTH TURN LEFT INTO R58 PASS LADY GREY PASS AND DROP OFF AT BARKLEY EAST AND PROCEED TO ELLIOT DROP OFF TURN RIGHT INTO R56 TURN LEFT INTO CALA ROAD TURN LEFT INTO ENGCOBO DRO OFF TURN LEFT INTO R61 THROUGH ENGCOBO PROCEED TO UMTATA MAIN TAXI RANK DROP OFF AND LOAD, RETURN BACK THE SAME ROUTE.

7.1.1.8. CARLETONVILLE MAIN TAXI RANK (Origin), Ventersdorp Main Rank (Destination) -GPWRDM(CALLDTA)0212(10000M60011M10124668)FROM CARLTONVILLE TAXI RANK LOAD, PROCEED STRAIGHT TO ONYX DRIVE, TURN LEFT TO ANNAN ROAD AND ENTER R501 TO POTCHEFSTROOM ROAD. TURN RIGHT AND CROSS THE RAILWAY LINE THROUGH WELVERDIEN TO R30 ROAD PROCEEDING TO KLERKSKRAAL. AT THE T-JUNCTION, TURN LEFT TO R47 TO VENTERSDORP AND TURN RIGHT TO DE LANGE STREET, PROCEED STRAIGHT INTO VENTERSDORP TAXI RANK OFF LOAD AND LOAD AND RETURN BACK THE SAME ROUTE

- 7.1.1.9. CARLETONVILLE MAIN TAXI RANK (Origin), Umzimkhulu Taxi Rank (Destination) -GPWRDM(CALLDTA)0225(10000M20012T10124674)FROM CARLETONVILLE MAIN TAXI RANK LOAD, TURN LEFT INTO BLYVOOR ROAD PROCEED TURN LEFT INTO N12 PROCEED INTO N3 PASS VILLIERS TURN LEFT PASS HARRISMITH PASS VAN REENEN PASS ESCORT PASS MOOI RIVER PASS HOWICK PROCEED TO PIETERMARITZBURG INTO R56 TO UMZIMKHULU DROP OFF AND LOAD. AND BACK WITH R56 PROCEED TO IXOPO ENTER R612 THROUGH NYBROOK ENTER R617 TO BULWER AND BACK THE SAME ROUTE.
- 7.1.1.1 CARLETONVILLE MAIN TAXI RANK (Origin), Mount Frere (Destination) -GPEMM(CALLDTA)0201(10000M3100O310124675)FROM CARLETONVILLE TAXI RANK LOAD, TURN RIGHT TO ANNAN ROAD AND PROCEED STRAIGHT INTO R500 PROCEED STRAIGHT AND PASS FOCHVILLE, TURN LEFT TO SEBOKENG ROAD UNTIL T-JUNTION, TURN RIGHT TO VANDEBIJL ROAD PROCEED TO FOUR WAY STOP AND TURN LEFT TO R54, PROCEED PASS VILIERS, TURN RIGHT TO N3, PROCEED PASS WADEN, HARRYSMITH, MOUNTROSE, ESCORT, MOOI RIVER TO HARWICK, TURN LEFT AT T-JUNTION , TURN RIGHT TO R617, PASS BULWER, UNDERBURG, SWARTBERG TO KOKSTAD, PROCEED STRAIGHT TO N2, PASS MOUNT AYLIEFF, NTABANKULU TO MOUNT FRERE TAXI RANK OFF LOAD AND LOAD. RETURN BACK THE SAME ROUTE TO CARLETONVILLE MAIN TAXI RANK.
- 7.1.1.1 CARLETONVILLE MAIN TAXI RANK (Origin), Lusikisiki Taxi Rank (Destination) -GPWRDM(CALLDTA)0206(10000M3001EN10124676)FROM CARLTONVILLE TAXI RANK LOAD, TURN RIGHT TO ANNAN ROAD AND PROCEED TO R500 PROCEED PASS FOCHVILLE, TURN LEFT TO SEBOKENG ROAD UNTIL T-JUNTION AND TURN RIGHT TO VANDEBIJL ROAD PROCEED TO FOUR WAY STOP AND TURN LEFT TO R54, PROCEED PASS VILIERS, TURN RIGHT TO N3, PROCEED PASS WADEN, HARRYSMITH, MOUNTROSE, ESCORT, MOOI RIVER TO HARWICK, TO PETERMARITZBURG, PROCEED TO SISULU STREET, TURN RIGHT TO R56 PASS RICHMOND, IXOPO, UMZIMKHULU, KORKSTAD PROCEED TO N2 AND TURN LEFT TO MAKUSHINI PROCEED INTO R61 TO BIZANA PASS FLAGSTAFF, PROCEED TO LUSIKISIKI OFF LOAD AND LOAD RANK. RETURN BACK THE SAME ROUTE.
- 7.1.1.1 CARLETONVILLE MAIN TAXI RANK (Origin), Maseru Bridge Taxi Rank(Ladybrand) (Destination) -GPWRDM(CALLDTA)0208(10000M7000VD10124784)FROM CARLETONVILLE MAIN TAXI RANK LOAD, TURN RIGHT INTO OXYN DRIVE, TURN RIGHT INTO ANNAN STREET, PROCEED AND JOIN R500, PROCEED STRAIGHT AND TURN LEFT INTO R50, PROCEED STRAIGHT AND TURN RIGHT INTO R553 PROCEED AND TURN LEFT INTO R57 TO HEILBRON, TURN LEFT INTO LANGMARK STREET, PROCEED STRAIGHT AND JOIN R57, TURN RIGHT INTO R707, PROCEED AND PASS LENDELY,ARLINGTON, PROCEED AND TURN RIGHT INTO N5, PASS THROUGH SENEKAL AND DROP OFF, PROCEED AND TURN LEFT INTO R707, PROCEED TO MAQUARD, PROCEED AND TURN LEFT INTO R708 TO CLOCOLAN, TURN RIGHT INTO R26, PROCEED TO LADYBRAND, TURN LEFT INTO N8 PROCEED STRAIGHT INTO MASERU BORDER POST TAXI RANK DROP OFF AND LOAD.

RETURN BACK SAME ROUTE TO CARLETONVILLE

MAIN TAXI RANK.

1) AOGPGP012153 5	1 2) PN TSUSI 6403215668088	2499 CARLETO	BLYVOORUITSIG, CARLTONVILLE, DNVILLE LOCAL AND LONG KI ASSOCIATION
 4) not available 6) 	New OL	5) 1 x 15 (Seating)	GPGWR274(NEW APPLICATIONS)
			(03 Apr 2017)

7.1.) Proposed List of Routes

7.1.1.) Minibus taxi-type service

7.1.1.1. CARLETONVILLE MAIN TAXI RANK (Origin), King Williams Town NU (Amahlati Rural) (Destination) -GPWRDM(CALLDTA)0209(10000M3204KM10124666)FROM WEDELA MAIN TAXI RANK LOAD, THROUGH MPONENG MINE TURN LEFT INTO N12 PROCEED TURN RIGHT INTO R500 PASS FOCHVILLE TO PARYS TURN RIGHT INTO BREE STREET INTO R721 VREDEFORD R721 KROONSTAD TURN LEFT INTO N1 PASS VENTERSBURG PASS WINBURG PROCEED TO BLOEMFONTEIN TURN LEFT INTO N6 REDERSBURG TO SMITHFIELD THROUGH ROUXVILLE THROUGH ALIWAL NORTH THROUGH JAMES TOWN THROUGH QUEENSTOWN DROP OFF PROCEED TO CATHCAT TO STURTERUHM AND TURN LEFT INTO R346 PROCEED TO KING WILLIAMS TOWN ENTER KING WILLIAMS TOWN MAIN TAXI RANK DROP OFF AND LOAD,

RETURN BACK THE SAME ROUTE.

- 7.1.1.2. CARLETONVILLE MAIN TAXI RANK (Origin), WESTERN DEEP MINE SHAFT 2,3,9 MINES (Destination) -GPWRDMCALLDTA0203(10000M1001IG00050843)CARLETONVILLE MAIN TAXI RANK, LOAD, TURN LEFT INTO OSMIUM STREET, TURN RIGHT INTO ANNAN ROAD, PROCEED TO CALTON JONES, OFFLOAD AND LOAD, PROCEED 007, OFFLOAD AND LOAD,PROCEED TO R500 TO LESLEY WILLIAM, OFFLOAD AND PICK UP, TURN RIGHT INTO WESTERN DEPP LEVEL BOOM GATE, PROCEED TO MINE SHAFTS 2,3,9 TAXI RANK, DROP OFF AND LOAD, RETURN THE SAME USING ROUTE
- 7.1.1.3. KHUTSONG MAIN TAXI RANK (Origin), ELANDSRAND GOLD MINE TAXI RANK (Destination) -GPWRDMCALLDTA0223(1001II1001HC00050845)AFROM KHUTSONG TAXI RANK, LOAD, PROCEED STRAIGHT TO FOURWAY AND TURN LEFT INTO WONDERFONTEIN ROAD. AT THE T-JUNCTION, TURN RIGHT TO R500 ROAD, PROCEED OVER THE HIGH-WAY, PROCEED STRAIGHT TO ADA STREET, STRAIGHT TO CARBON STREET. AT THE ROBOT, TURN RIGHT TO ONYX DRIVE AND TURN LEFT INTO REDIUM STREET, AT T-JUNCTION, TURN RIGHT TO KAOLIN STREET, AT THE FOURWAY STOP TURN INTO DOLOMITE. PROCEED STRAIGHT TO T-JUNCTION, TURN RIGHT INTO POTCH & J-BURG ROAD, PROCEED AND TURN LEFT INTO BLYVOOR ROAD, PROCEED TO ELANDSRAND ROAD AND TURN LEFT TO ELANDSRAND GOLD MINE, DROP OFF AND LOAD, AND RETURN BACK SAME ROUTE TO KHUTSONG TAXI RANK.
- 7.1.1.4. CARLETONVILLE MAIN TAXI RANK (Origin), Umtata Main Rank (Destination) -GPWRDM(CALLDTA)0207(10000M30014B10124667)FROM WEDELA MAIN TAXI RANK LOAD, TURN LEFT INTO BLYVOOR ROAD TURN RIGHT INTO N12 HIGH WAY TO POTCHESTROOM TURN LEFT INTO R501 TO VILJOENSKROON TURN RIGHT INTO R59 AND PROCEED TO BOTHAVILLE, TURN RIGHT INTO R30 VIA BOTHAVILLE, ELANDSRIDGE, ODENDAAL, WELKOM, THENUISSEN, BRANDFORT INTO N1 HIGHWAY IN BLOEMFONTEIN TURN LEFT INTO CHURCH STREET, TURN RIGHT INTO N6, PASS REDDERSBURG, SMITHFIELD, ROUXVILLE DROP OFF, ALIWAL NORTH DROP OFF, JAMESTOWN, QUEENSTOWN, TURN LEFT INTO R61, PASS QAMATA, COFIMVABA DROP OFF AND LOAD, TSOMO DROP AND LOAD, NGQAMAKWE DROP AND LOAD INTO N2 HIGH WAY THROUGH BUTTERWORTH DROP AND LOAD, IDUTYWA DROP AND LOAD, QUNU TO UMTATA MAIN TAXI RANK

ALTERNATIVELY ALIWAL NORTH TURN LEFT INTO R58 PASS LADY GREY PASS AND DROP OFF AT BARKLEY EAST AND PROCEED TO ELLIOT DROP OFF TURN RIGHT INTO R56 TURN LEFT INTO CALA ROAD TURN LEFT INTO ENGCOBO DRO OFF TURN LEFT INTO R61 THROUGH ENGCOBO PROCEED TO UMTATA MAIN TAXI RANK DROP OFF AND LOAD, RETURN BACK THE SAME ROUTE.

7.1.1.5. CARLETONVILLE MAIN TAXI RANK (Origin), Ventersdorp Main Rank (Destination) -GPWRDM(CALLDTA)0212(10000M60011M10124668)FROM CARLTONVILLE TAXI RANK LOAD, PROCEED STRAIGHT TO ONYX DRIVE, TURN LEFT TO ANNAN ROAD AND ENTER R501 TO POTCHEFSTROOM ROAD. TURN RIGHT AND CROSS THE RAILWAY LINE THROUGH WELVERDIEN TO R30 ROAD PROCEEDING TO KLERKSKRAAL. AT THE T-JUNCTION, TURN LEFT TO R47 TO VENTERSDORP AND TURN RIGHT TO DE LANGE STREET, PROCEED STRAIGHT INTO VENTERSDORP TAXI RANK OFF LOAD AND LOAD AND RETURN BACK THE SAME ROUTE

7.1.1.6. CARLETONVILLE MAIN TAXI RANK (Origin), Matatiele Taxi Rank (Destination) -GPWRDM(CALLDTA)0202(10000M30012Z10124664)FROM CARLTONVILLE TAXI RANK LOAD, TURN RIGHT TO ANNAN ROAD AND PROCEED TO R500 PROCEED PASS FOCHVILLE, TURN LEFT TO SEBOKENG ROAD UNTIL T-JUNTION AND TURN RIGHT TO VANDEBIJL ROAD PROCEED TO FOUR WAY STOP AND TURN LEFT TO R54, PROCEED PASS VILIERS, TURN RIGHT TO N3, PROCEED PASS WADEN, HARRYSMITH, MOUNTROSE, ESCORT, MOOI RIVER TO HARWICK, TURN LEFT AT T- JUNTION ,TURN RIGHT TO R617, PASS BULWER, UNDERBURG,SWARTBERG TO KOKSTAD AND TURN RIGHT TO R56 PASS CERDAVIWME TO MATATIELE MAIN TAXI RANK OFF AND LOAD.

RETURN THE SAME ROUTE TO CARLETONVILLE MAIN TAXI RANK.

- 7.1.1.7. CARLETONVILLE MAIN TAXI RANK (Origin), ELANDSRAND MINE TEMPORARY TAXI RANK (Destination) -GPWRDMCALLDTA0222(10000M1001IH00050844)FROM CARLTONVILLE MAIN TAXI RANK, LOAD TURN RIGHT INTO OSMIUM STREET, TURN LEFT INTO RADIUM STREET, TURN RIGHT INTO KAOLIN STREET, ENTER DOLLOMITE STREET, PROCEED UNTIL T-JUNX, TURN RIGHT INTO POSCHEFSTROOM ROAD, PROCEED UNTILL BLYFOR MINE, PROCEED UNTIL ELANDRAND MINE BOOM GATE, PROCEED AND ENTER THE ELANDSRAND MINE TAXI RANK, DROP OFF AND LOAD, AND RETURN BACK THE SAME ROUTE.
- 7.1.1.8. CARLETONVILLE MAIN TAXI RANK (Origin), Butterworth AA (Mnquma Rural) (Destination) -GPWRDM(CALLDTA)0205(10000M3202OR10124665)FROM WEDELA MAIN TAXI RANK LOAD, THROUGH MPONENG MINE TURN LEFT INTO N12 PROCEED TURN RIGHT INTO R500 PASS FOCHVILLE TO PARYS TURN RIGHT INTO BREE STREET INTO R721 VREDEFORD R721 KROONSTAD TURN LEFT INTO N1 PASS VENTERSBURG PASS WINBURG PROCEED TO BLOEMFONTEIN TURN LEFT INTO N6 REDERSBURG TO SMITHFIELD THROUGH ROUXVILLE THROUGH ALIWAL NORTH THROUGH JAMES TOWN THROUGH QUEENSTOWN, TURN RIGHT TO COFIMVABA, PASS TSOMO, MQANDULI, TURN LEFT TO BUTTERWORTH MAIN TAXI RANK OFF LOAD AND LOAD. RETURN BACK SAME ROUTE REVERSED ROUTES THROUGH TOWNS AND CITIES AND ROUTE PER AGREEMENT.
- 7.1.1.9. CARLETONVILLE MAIN TAXI RANK (Origin), Umzimkhulu Taxi Rank (Destination) -GPWRDM(CALLDTA)0225(10000M20012T10124674)FROM CARLETONVILLE MAIN TAXI RANK LOAD, TURN LEFT INTO BLYVOOR ROAD PROCEED TURN LEFT INTO N12 PROCEED INTO N3 PASS VILLIERS TURN LEFT PASS HARRISMITH PASS VAN REENEN PASS ESCORT PASS MOOI RIVER PASS HOWICK PROCEED TO PIETERMARITZBURG INTO R56 TO UMZIMKHULU DROP OFF AND LOAD. AND BACK WITH R56 PROCEED TO IXOPO ENTER R612 THROUGH NYBROOK ENTER R617 TO BULWER AND BACK THE SAME ROUTE.
- 7.1.1.1 CARLETONVILLE MAIN TAXI RANK (Origin), Mount Frere (Destination) -GPEMM(CALLDTA)0201(10000M3100O310124675)FROM CARLETONVILLE TAXI RANK LOAD, TURN RIGHT TO ANNAN ROAD AND PROCEED STRAIGHT INTO R500 PROCEED STRAIGHT AND PASS FOCHVILLE, TURN LEFT TO SEBOKENG ROAD UNTIL T-JUNTION, TURN RIGHT TO VANDEBIJL ROAD PROCEED TO FOUR WAY STOP AND TURN LEFT TO R54, PROCEED PASS VILIERS, TURN RIGHT TO N3, PROCEED PASS WADEN, HARRYSMITH, MOUNTROSE, ESCORT, MOOI RIVER TO HARWICK, TURN LEFT AT T-JUNTION , TURN RIGHT TO R617, PASS BULWER, UNDERBURG, SWARTBERG TO KOKSTAD, PROCEED STRAIGHT TO N2, PASS MOUNT AYLIEFF, NTABANKULU TO MOUNT FRERE TAXI RANK OFF LOAD AND LOAD. RETURN BACK THE SAME ROUTE TO CARLETONVILLE MAIN TAXI RANK.
- 7.1.1.1 CARLETONVILLE MAIN TAXI RANK (Origin), Lusikisiki Taxi Rank (Destination) -GPWRDM(CALLDTA)0206(10000M3001EN10124676)FROM CARLTONVILLE TAXI RANK LOAD, TURN RIGHT TO ANNAN ROAD AND PROCEED TO R500 PROCEED PASS FOCHVILLE, TURN LEFT TO SEBOKENG ROAD UNTIL T-JUNTION AND TURN RIGHT TO VANDEBIJL ROAD PROCEED TO FOUR WAY STOP AND TURN LEFT TO R54, PROCEED PASS VILIERS, TURN RIGHT TO N3, PROCEED PASS WADEN, HARRYSMITH, MOUNTROSE, ESCORT, MOOI RIVER TO HARWICK, TO PETERMARITZBURG, PROCEED TO SISULU STREET, TURN RIGHT TO R56 PASS RICHMOND, IXOPO, UMZIMKHULU, KORKSTAD PROCEED TO N2 AND TURN LEFT TO MAKUSHINI PROCEED INTO R61 TO BIZANA PASS FLAGSTAFF, PROCEED TO LUSIKISIKI OFF LOAD AND LOAD RANK. RETURN BACK THE SAME ROUTE.
- 7.1.1.1 CARLETONVILLE MAIN TAXI RANK (Origin), Maseru Bridge Taxi Rank(Ladybrand) (Destination) -GPWRDM(CALLDTA)0208(10000M7000VD10124784)FROM CARLETONVILLE MAIN TAXI RANK LOAD, TURN RIGHT INTO OXYN DRIVE, TURN RIGHT INTO ANNAN STREET, PROCEED AND JOIN R500, PROCEED STRAIGHT AND TURN LEFT INTO R50, PROCEED STRAIGHT AND TURN RIGHT INTO R553 PROCEED AND TURN LEFT INTO R57 TO HEILBRON, TURN LEFT INTO LANGMARK STREET, PROCEED STRAIGHT AND JOIN R57, TURN RIGHT INTO R707, PROCEED AND PASS LENDELY,ARLINGTON, PROCEED AND TURN RIGHT INTO N5, PASS THROUGH SENEKAL AND DROP OFF, PROCEED AND TURN LEFT INTO R707, PROCEED TO MAQUARD, PROCEED AND TURN LEFT INTO R708 TO CLOCOLAN, TURN RIGHT INTO R26, PROCEED TO LADYBRAND, TURN LEFT INTO N8 PROCEED STRAIGHT INTO MASERU BORDER POST TAXI RANK DROP OFF AND LOAD.

RETURN BACK SAME ROUTE TO CARLETONVILLE

MAIN TAXI RANK.

1) AOGPGP0121531 6	2) JP MASITHA 7702275933087	1724 CARLETC	D, ROODEPOORT, ROODEPOORT, NVILLE LOCAL AND LONG
 4) not available 6) 	New OL	5) 1 x 15 (Seating) Gazette Number:	GPGWR274(NEW APPLICATIONS) (03 Apr 2017)

7.1.) Proposed List of Routes

7.1.1.) Minibus taxi-type service

7.1.1.1. CARLETONVILLE MAIN TAXI RANK (Origin), Maseru Bridge Taxi Rank(Ladybrand) (Destination) -GPWRDM(CALLDTA)0208(10000M7000VD10124784)FROM CARLETONVILLE MAIN TAXI RANK LOAD, TURN RIGHT INTO OXYN DRIVE, TURN RIGHT INTO ANNAN STREET, PROCEED AND JOIN R500, PROCEED STRAIGHT AND TURN LEFT INTO R50, PROCEED STRAIGHT AND TURN RIGHT INTO R553 PROCEED AND TURN LEFT INTO R57 TO HEILBRON, TURN LEFT INTO LANGMARK STREET, PROCEED STRAIGHT AND JOIN R57, TURN RIGHT INTO R707, PROCEED AND PASS LENDELY, ARLINGTON, PROCEED AND TURN RIGHT INTO N5, PASS THROUGH SENEKAL AND DROP OFF, PROCEED AND TURN LEFT INTO R707, PROCEED TO MAQUARD, PROCEED AND TURN LEFT INTO R708 TO CLOCOLAN, TURN RIGHT INTO R26, PROCEED TO LADYBRAND, TURN LEFT INTO N8 PROCEED STRAIGHT INTO MASERU BORDER POST TAXI RANK DROP OFF AND LOAD.

RETURN BACK SAME ROUTE TO CARLETONVILLE

MAIN TAXI RANK.

- 7.1.1.2. CARLETONVILLE MAIN TAXI RANK (Origin), WESTERN DEEP MINE SHAFT 2,3,9 MINES (Destination) -GPWRDMCALLDTA0203(10000M1001IG00050843)CARLETONVILLE MAIN TAXI RANK, LOAD, TURN LEFT INTO OSMIUM STREET, TURN RIGHT INTO ANNAN ROAD, PROCEED TO CALTON JONES, OFFLOAD AND LOAD, PROCEED 007, OFFLOAD AND LOAD,PROCEED TO R500 TO LESLEY WILLIAM, OFFLOAD AND PICK UP, TURN RIGHT INTO WESTERN DEPP LEVEL BOOM GATE, PROCEED TO MINE SHAFTS 2,3,9 TAXI RANK, DROP OFF AND LOAD, RETURN THE SAME USING ROUTE
- 7.1.1.3. CARLETONVILLE MAIN TAXI RANK (Origin), ELANDSRAND MINE TEMPORARY TAXI RANK (Destination) -GPWRDMCALLDTA0222(10000M1001IH00050844)FROM CARLTONVILLE MAIN TAXI RANK, LOAD TURN RIGHT INTO OSMIUM STREET, TURN LEFT INTO RADIUM STREET, TURN RIGHT INTO KAOLIN STREET, ENTER DOLLOMITE STREET, PROCEED UNTIL T-JUNX, TURN RIGHT INTO POSCHEFSTROOM ROAD, PROCEED UNTILL BLYFOR MINE, PROCEED UNTIL ELANDRAND MINE BOOM GATE, PROCEED AND ENTER THE ELANDSRAND MINE TAXI RANK, DROP OFF AND LOAD, AND RETURN BACK THE SAME ROUTE.
- 7.1.1.4. KHUTSONG MAIN TAXI RANK (Origin), ELANDSRAND GOLD MINE TAXI RANK (Destination) -GPWRDMCALLDTA0223(1001II1001HC00050845)AFROM KHUTSONG TAXI RANK, LOAD, PROCEED STRAIGHT TO FOURWAY AND TURN LEFT INTO WONDERFONTEIN ROAD. AT THE T-JUNCTION, TURN RIGHT TO R500 ROAD, PROCEED OVER THE HIGH-WAY, PROCEED STRAIGHT TO ADA STREET, STRAIGHT TO CARBON STREET. AT THE ROBOT, TURN RIGHT TO ONYX DRIVE AND TURN LEFT INTO REDIUM STREET, AT T-JUNCTION, TURN RIGHT TO KAOLIN STREET, AT THE FOURWAY STOP TURN INTO DOLOMITE. PROCEED STRAIGHT TO T-JUNCTION, TURN RIGHT INTO POTCH & J-BURG ROAD, PROCEED AND TURN LEFT INTO BLYVOOR ROAD, PROCEED TO ELANDSRAND ROAD AND TURN LEFT TO ELANDSRAND GOLD MINE, DROP OFF AND LOAD, AND RETURN BACK SAME ROUTE TO KHUTSONG TAXI RANK.
- 7.1.1.5. CARLETONVILLE MAIN TAXI RANK (Origin), Matatiele Taxi Rank (Destination) -GPWRDM(CALLDTA)0202(10000M30012Z10124664)FROM CARLTONVILLE TAXI RANK LOAD,TURN RIGHT TO ANNAN ROAD AND PROCEED TO R500 PROCEED PASS FOCHVILLE, TURN LEFT TO SEBOKENG ROAD UNTIL T-JUNTION AND TURN RIGHT TO VANDEBIJL ROAD PROCEED TO FOUR WAY STOP AND TURN LEFT TO R54, PROCEED PASS VILIERS, TURN RIGHT TO N3, PROCEED PASS WADEN, HARRYSMITH, MOUNTROSE, ESCORT, MOOI RIVER TO HARWICK, TURN LEFT AT T- JUNTION ,TURN RIGHT TO R617, PASS BULWER, UNDERBURG,SWARTBERG TO KOKSTAD AND TURN RIGHT TO R56 PASS CERDAVIWME TO MATATIELE MAIN TAXI RANK OFF AND LOAD. RETURN THE SAME ROUTE TO CARLETONVILLE MAIN TAXI RANK.
- 7.1.1.6. CARLETONVILLE MAIN TAXI RANK (Origin), Butterworth AA (Mnquma Rural) (Destination) -GPWRDM(CALLDTA)0205(10000M3202OR10124665)FROM WEDELA MAIN TAXI RANK LOAD, THROUGH MPONENG MINE TURN LEFT INTO N12 PROCEED TURN RIGHT INTO R500 PASS FOCHVILLE TO PARYS TURN RIGHT INTO BREE STREET INTO R721 VREDEFORD R721 KROONSTAD TURN LEFT INTO N1 PASS VENTERSBURG PASS WINBURG PROCEED TO BLOEMFONTEIN TURN LEFT INTO N6 REDERSBURG TO

SMITHFIELD THROUGH ROUXVILLE THROUGH ALIWAL NORTH THROUGH JAMES TOWN THROUGH QUEENSTOWN, TURN RIGHT TO COFIMVABA, PASS TSOMO, MQANDULI, TURN LEFT TO BUTTERWORTH MAIN TAXI RANK OFF LOAD AND LOAD. RETURN BACK SAME ROUTE REVERSED ROUTES THROUGH TOWNS AND CITIES AND ROUTE PER AGREEMENT

- 7.1.1.7. CARLETONVILLE MAIN TAXI RANK (Origin), Mount Frere (Destination) -GPEMM(CALLDTA)0201(10000M3100O310124675)FROM CARLETONVILLE TAXI RANK LOAD, TURN RIGHT TO ANNAN ROAD AND PROCEED STRAIGHT INTO R500 PROCEED STRAIGHT AND PASS FOCHVILLE, TURN LEFT TO SEBOKENG ROAD UNTIL T-JUNTION, TURN RIGHT TO VANDEBIJL ROAD PROCEED TO FOUR WAY STOP AND TURN LEFT TO R54, PROCEED PASS VILIERS, TURN RIGHT TO N3, PROCEED PASS WADEN, HARRYSMITH, MOUNTROSE, ESCORT, MOOI RIVER TO HARWICK, TURN LEFT AT T-JUNTION , TURN RIGHT TO R617, PASS BULWER, UNDERBURG, SWARTBERG TO KOKSTAD, PROCEED STRAIGHT TO N2, PASS MOUNT AYLIEFF, NTABANKULU TO MOUNT FRERE TAXI RANK OFF LOAD AND LOAD. RETURN BACK THE SAME ROUTE TO CARLETONVILLE MAIN TAXI RANK.
- 7.1.1.8. CARLETONVILLE MAIN TAXI RANK (Origin), Lusikisiki Taxi Rank (Destination) -GPWRDM(CALLDTA)0206(10000M3001EN10124676)FROM CARLTONVILLE TAXI RANK LOAD, TURN RIGHT TO ANNAN ROAD AND PROCEED TO R500 PROCEED PASS FOCHVILLE, TURN LEFT TO SEBOKENG ROAD UNTIL T-JUNTION AND TURN RIGHT TO VANDEBIJL ROAD PROCEED TO FOUR WAY STOP AND TURN LEFT TO R54, PROCEED PASS VILIERS, TURN RIGHT TO N3, PROCEED PASS WADEN, HARRYSMITH, MOUNTROSE, ESCORT,MOOI RIVER TO HARWICK, TO PETERMARITZBURG, PROCEED TO SISULU STREET, TURN RIGHT TO R56 PASS RICHMOND, IXOPO, UMZIMKHULU, KORKSTAD PROCEED TO N2 AND TURN LEFT TO MAKUSHINI PROCEED INTO R61 TO BIZANA PASS FLAGSTAFF, PROCEED TO LUSIKISIKI OFF LOAD AND LOAD RANK. RETURN BACK THE SAME ROUTE.
- 7.1.1.9. CARLETONVILLE MAIN TAXI RANK (Origin), Ventersdorp Main Rank (Destination) -GPWRDM(CALLDTA)0212(10000M60011M10124668)FROM CARLTONVILLE TAXI RANK LOAD, PROCEED STRAIGHT TO ONYX DRIVE, TURN LEFT TO ANNAN ROAD AND ENTER R501 TO POTCHEFSTROOM ROAD. TURN RIGHT AND CROSS THE RAILWAY LINE THROUGH WELVERDIEN TO R30 ROAD PROCEEDING TO KLERKSKRAAL. AT THE T-JUNCTION, TURN LEFT TO R47 TO VENTERSDORP AND TURN RIGHT TO DE LANGE STREET, PROCEED STRAIGHT INTO VENTERSDORP TAXI RANK OFF LOAD AND LOAD AND RETURN BACK THE SAME ROUTE
- 7.1.1.1 CARLETONVILLE MAIN TAXI RANK (Origin), Umzimkhulu Taxi Rank (Destination) -GPWRDM(CALLDTA)0225(10000M20012T10124674)FROM CARLETONVILLE MAIN TAXI RANK LOAD, TURN LEFT INTO BLYVOOR ROAD PROCEED TURN LEFT INTO N12 PROCEED INTO N3 PASS VILLIERS TURN LEFT PASS HARRISMITH PASS VAN REENEN PASS ESCORT PASS MOOI RIVER PASS HOWICK PROCEED TO PIETERMARITZBURG INTO R56 TO UMZIMKHULU DROP OFF AND LOAD. AND BACK WITH R56 PROCEED TO IXOPO ENTER R612 THROUGH NYBROOK ENTER R617 TO BULWER AND BACK THE SAME ROUTE.
- 7.1.1.1 CARLETONVILLE MAIN TAXI RANK (Origin), King Williams Town NU (Amahlati Rural) (Destination) -GPWRDM(CALLDTA)0209(10000M3204KM10124666)FROM WEDELA MAIN TAXI RANK LOAD, THROUGH MPONENG MINE TURN LEFT INTO N12 PROCEED TURN RIGHT INTO R500 PASS FOCHVILLE TO PARYS TURN RIGHT INTO BREE STREET INTO R721 VREDEFORD R721 KROONSTAD TURN LEFT INTO N1 PASS VENTERSBURG PASS WINBURG PROCEED TO BLOEMFONTEIN TURN LEFT INTO N6 REDERSBURG TO SMITHFIELD THROUGH ROUXVILLE THROUGH ALIWAL NORTH THROUGH JAMES TOWN THROUGH QUEENSTOWN DROP OFF PROCEED TO CATHCAT TO STURTERUHM AND TURN LEFT INTO R346 PROCEED TO KING WILLIAMS TOWN ENTER KING WILLIAMS TOWN MAIN TAXI RANK DROP OFF AND LOAD,

RETURN BACK THE SAME ROUTE.

7.1.1.1 CARLETONVILLE MAIN TAXI RANK (Origin), Umtata Main Rank (Destination) -

GPWRDM(CALLDTA)0207(10000M30014B10124667)FROM WEDELA MAIN TAXI RANK LOAD, TURN LEFT INTO BLYVOOR ROAD TURN RIGHT INTO N12 HIGH WAY TO POTCHESTROOM TURN LEFT INTO R501 TO VILJOENSKROON TURN RIGHT INTO R59 AND PROCEED TO BOTHAVILLE, TURN RIGHT INTO R30 VIA BOTHAVILLE, ELANDSRIDGE, ODENDAAL, WELKOM, THENUISSEN, BRANDFORT INTO N1 HIGHWAY IN BLOEMFONTEIN TURN LEFT INTO CHURCH STREET, TURN RIGHT INTO N6, PASS REDDERSBURG, SMITHFIELD, ROUXVILLE DROP OFF, ALIWAL NORTH DROP OFF, JAMESTOWN, QUEENSTOWN, TURN LEFT INTO R61, PASS QAMATA, COFIMVABA DROP OFF AND LOAD, TSOMO DROP AND LOAD, NGQAMAKWE DROP AND LOAD INTO N2 HIGH WAY THROUGH BUTTERWORTH DROP AND LOAD, IDUTYWA DROP AND LOAD, QUNU TO UMTATA MAIN TAXI RANK

ALTERNATIVELY ALIWAL NORTH TURN LEFT INTO R58 PASS LADY GREY PASS AND DROP OFF AT BARKLEY EAST AND PROCEED TO ELLIOT DROP OFF TURN RIGHT INTO R56 TURN LEFT INTO CALA ROAD TURN LEFT INTO ENGCOBO DRO OFF TURN LEFT INTO R61 THROUGH ENGCOBO PROCEED TO UMTATA MAIN TAXI RANK DROP OFF AND LOAD, RETURN BACK THE SAME ROUTE.

1) AOGPGP0121531 2) JP MASITHA 7702275933087 8	3) 982 SPAARGELD, ROODEPOORT, ROODEPOORT, 1724 CARLETONVILLE LOCAL AND LONG
4) not available New OL	DISTANCE TAXI ASSOCIATION 5) 1 x 15 (Seating)
6)	Gazette Number: GPGWR274(NEW APPLICATIONS) (03 Apr 2017)

7.1.) Proposed List of Routes

7.1.1.) Minibus taxi-type service

- 7.1.1.1. CARLETONVILLE MAIN TAXI RANK (Origin), WESTERN DEEP MINE SHAFT 2,3,9 MINES (Destination) -GPWRDMCALLDTA0203(10000M1001IG00050843)CARLETONVILLE MAIN TAXI RANK, LOAD, TURN LEFT INTO OSMIUM STREET, TURN RIGHT INTO ANNAN ROAD, PROCEED TO CALTON JONES, OFFLOAD AND LOAD, PROCEED 007, OFFLOAD AND LOAD,PROCEED TO R500 TO LESLEY WILLIAM, OFFLOAD AND PICK UP, TURN RIGHT INTO WESTERN DEPP LEVEL BOOM GATE, PROCEED TO MINE SHAFTS 2,3,9 TAXI RANK, DROP OFF AND LOAD, RETURN THE SAME USING ROUTE
- 7.1.1.2. CARLETONVILLE MAIN TAXI RANK (Origin), ELANDSRAND MINE TEMPORARY TAXI RANK (Destination) -GPWRDMCALLDTA0222(10000M1001IH00050844)FROM CARLTONVILLE MAIN TAXI RANK, LOAD TURN RIGHT INTO OSMIUM STREET, TURN LEFT INTO RADIUM STREET, TURN RIGHT INTO KAOLIN STREET, ENTER DOLLOMITE STREET, PROCEED UNTIL T-JUNX, TURN RIGHT INTO POSCHEFSTROOM ROAD, PROCEED UNTILL BLYFOR MINE, PROCEED UNTIL ELANDRAND MINE BOOM GATE, PROCEED AND ENTER THE ELANDSRAND MINE TAXI RANK, DROP OFF AND LOAD, AND RETURN BACK THE SAME ROUTE.
- 7.1.1.3. KHUTSONG MAIN TAXI RANK (Origin), ELANDSRAND GOLD MINE TAXI RANK (Destination) -GPWRDMCALLDTA0223(1001II1001HC00050845)AFROM KHUTSONG TAXI RANK, LOAD, PROCEED STRAIGHT TO FOURWAY AND TURN LEFT INTO WONDERFONTEIN ROAD. AT THE T-JUNCTION, TURN RIGHT TO R500 ROAD, PROCEED OVER THE HIGH-WAY, PROCEED STRAIGHT TO ADA STREET, STRAIGHT TO CARBON STREET. AT THE ROBOT, TURN RIGHT TO ONYX DRIVE AND TURN LEFT INTO REDIUM STREET, AT T-JUNCTION, TURN RIGHT TO KAOLIN STREET, AT THE FOURWAY STOP TURN INTO DOLOMITE. PROCEED STRAIGHT TO T-JUNCTION, TURN RIGHT INTO POTCH & J-BURG ROAD, PROCEED AND TURN LEFT INTO BLYVOOR ROAD, PROCEED TO ELANDSRAND ROAD AND TURN LEFT TO ELANDSRAND GOLD MINE, DROP OFF AND LOAD, AND RETURN BACK SAME ROUTE TO KHUTSONG TAXI RANK.
- 7.1.1.4. CARLETONVILLE MAIN TAXI RANK (Origin), Ventersdorp Main Rank (Destination) -GPWRDM(CALLDTA)0212(10000M60011M10124668)FROM CARLTONVILLE TAXI RANK LOAD, PROCEED STRAIGHT TO ONYX DRIVE, TURN LEFT TO ANNAN ROAD AND ENTER R501 TO POTCHEFSTROOM ROAD. TURN RIGHT AND CROSS THE RAILWAY LINE THROUGH WELVERDIEN TO R30 ROAD PROCEEDING TO KLERKSKRAAL. AT THE T-JUNCTION, TURN LEFT TO R47 TO VENTERSDORP AND TURN RIGHT TO DE LANGE STREET, PROCEED STRAIGHT INTO VENTERSDORP TAXI RANK OFF LOAD AND LOAD AND RETURN BACK THE SAME ROUTE
- 7.1.1.5. CARLETONVILLE MAIN TAXI RANK (Origin), Umzimkhulu Taxi Rank (Destination) -GPWRDM(CALLDTA)0225(10000M20012T10124674)FROM CARLETONVILLE MAIN TAXI RANK LOAD, TURN LEFT INTO BLYVOOR ROAD PROCEED TURN LEFT INTO N12 PROCEED INTO N3 PASS VILLIERS TURN LEFT PASS HARRISMITH PASS VAN REENEN PASS ESCORT PASS MOOI RIVER PASS HOWICK PROCEED TO PIETERMARITZBURG INTO R56 TO UMZIMKHULU DROP OFF AND LOAD. AND BACK WITH R56 PROCEED TO IXOPO ENTER R612 THROUGH NYBROOK ENTER R617 TO BULWER AND BACK THE SAME ROUTE.
- 7.1.1.6. CARLETONVILLE MAIN TAXI RANK (Origin), King Williams Town NU (Amahlati Rural) (Destination) -GPWRDM(CALLDTA)0209(10000M3204KM10124666)FROM WEDELA MAIN TAXI RANK LOAD, THROUGH MPONENG MINE TURN LEFT INTO N12 PROCEED TURN RIGHT INTO R500 PASS FOCHVILLE TO PARYS TURN RIGHT INTO BREE STREET INTO R721 VREDEFORD R721 KROONSTAD TURN LEFT INTO N1 PASS VENTERSBURG PASS WINBURG PROCEED TO BLOEMFONTEIN TURN LEFT INTO N6 REDERSBURG TO SMITHFIELD THROUGH ROUXVILLE THROUGH ALIWAL NORTH THROUGH JAMES TOWN THROUGH QUEENSTOWN DROP OFF PROCEED TO CATHCAT TO STURTERUHM AND TURN LEFT INTO R346 PROCEED TO KING WILLIAMS TOWN ENTER KING WILLIAMS TOWN MAIN TAXI RANK DROP OFF AND LOAD,

RETURN BACK THE SAME ROUTE.

7.1.1.7. CARLETONVILLE MAIN TAXI RANK (Origin), Umtata Main Rank (Destination) -GPWRDM(CALLDTA)0207(10000M30014B10124667)FROM WEDELA MAIN TAXI RANK LOAD, TURN LEFT INTO BLYVOOR ROAD TURN RIGHT INTO N12 HIGH WAY TO POTCHESTROOM TURN LEFT INTO R501 TO VILJOENSKROON TURN RIGHT INTO R59 AND PROCEED TO BOTHAVILLE, TURN RIGHT INTO R30 VIA BOTHAVILLE, ELANDSRIDGE, ODENDAAL, WELKOM, THENUISSEN, BRANDFORT INTO N1 HIGHWAY IN BLOEMFONTEIN TURN LEFT INTO CHURCH STREET, TURN RIGHT INTO N6, PASS REDDERSBURG, SMITHFIELD, ROUXVILLE DROP OFF, ALIWAL NORTH DROP OFF, JAMESTOWN, QUEENSTOWN, TURN LEFT

INTO R61.PASS QAMATA.COFIMVABA DROP OFF AND LOAD. TSOMO DROP AND LOAD. NGQAMAKWE DROP AND LOAD INTO N2 HIGH WAY THROUGH BUTTERWORTH DROP AND LOAD, IDUTYWA DROP AND LOAD, QUNU TO UMTATA MAIN TAXI RANK

ALTERNATIVELY ALIWAL NORTH TURN LEFT INTO R58 PASS LADY GREY PASS AND DROP OFF AT BARKLEY EAST AND PROCEED TO ELLIOT DROP OFF TURN RIGHT INTO R56 TURN LEFT INTO CALA ROAD TURN LEFT INTO ENGCOBO DRO OFF TURN LEFT INTO R61 THROUGH ENGCOBO PROCEED TO UMTATA MAIN TAXI RANK DROP OFF AND LOAD.

RETURN BACK THE SAME ROUTE.

7.1.1.8. CARLETONVILLE MAIN TAXI RANK (Origin), Matatiele Taxi Rank (Destination) -

GPWRDM(CALLDTA)0202(10000M30012Z10124664)FROM CARLTONVILLE TAXI RANK LOAD, TURN RIGHT TO ANNAN ROAD AND PROCEED TO R500 PROCEED PASS FOCHVILLE, TURN LEFT TO SEBOKENG ROAD UNTIL T-JUNTION AND TURN RIGHT TO VANDEBIJL ROAD PROCEED TO FOUR WAY STOP AND TURN LEFT TO R54, PROCEED PASS VILIERS, TURN RIGHT TO N3, PROCEED PASS WADEN, HARRYSMITH, MOUNTROSE, ESCORT, MOOI RIVER TO HARWICK, TURN LEFT AT T- JUNTION, TURN RIGHT TO R617, PASS BULWER UNDERBURG, SWARTBERG TO KOKSTAD AND TURN RIGHT TO R56 PASS CERDAVIWME TO MATATIELE MAIN TAXI RANK OFF AND LOAD.

RETURN THE SAME ROUTE TO CARLETONVILLE MAIN TAXI RANK.

- 7.1.1.9. CARLETONVILLE MAIN TAXI RANK (Origin), Butterworth AA (Mnguma Rural) (Destination) -GPWRDM(CALLDTA)0205(10000M3202OR10124665)FROM WEDELA MAIN TAXI RANK LOAD, THROUGH MPONENG MINE TURN LEFT INTO N12 PROCEED TURN RIGHT INTO R500 PASS FOCHVILLE TO PARYS TURN RIGHT INTO BREE STREET INTO R721 VREDEFORD R721 KROONSTAD TURN LEFT INTO N1 PASS VENTERSBURG PASS WINBURG PROCEED TO BLOEMFONTEIN TURN LEFT INTO N6 REDERSBURG TO SMITHFIELD THROUGH ROUXVILLE THROUGH ALIWAL NORTH THROUGH JAMES TOWN THROUGH QUEENSTOWN, TURN RIGHT TO COFIMVABA, PASS TSOMO, MQANDULI, TURN LEFT TO BUTTERWORTH MAIN TAXI RANK OFF LOAD AND LOAD. RETURN BACK SAME ROUTE REVERSED ROUTES THROUGH TOWNS AND CITIES AND ROUTE PER
- 7.1.1.1 CARLETONVILLE MAIN TAXI RANK (Origin), Maseru Bridge Taxi Rank(Ladybrand) (Destination) -GPWRDM(CALLDTA)0208(10000M7000VD10124784)FROM CARLETONVILLE MAIN TAXI RANK LOAD, TURN RIGHT INTO OXYN DRIVE, TURN RIGHT INTO ANNAN STREET, PROCEED AND JOIN R500, PROCEED STRAIGHT AND TURN LEFT INTO R50, PROCEED STRAIGHT AND TURN RIGHT INTO R553 PROCEED AND TURN LEFT INTO R57 TO HEILBRON, TURN LEFT INTO LANGMARK STREET, PROCEED STRAIGHT AND JOIN R57, TURN RIGHT INTO R707, PROCEED AND PASS LENDELY, ARLINGTON, PROCEED AND TURN RIGHT INTO N5, PASS THROUGH SENEKAL AND DROP OFF, PROCEED AND TURN LEFT INTO R707, PROCEED TO MAQUARD, PROCEED AND TURN LEFT INTO R708 TO CLOCOLAN, TURN RIGHT INTO R26, PROCEED TO LADYBRAND, TURN LEFT INTO N8 PROCEED STRAIGHT INTO MASERU BORDER POST TAXI RANK DROP OFF AND LOAD.

RETURN BACK SAME ROUTE TO CARLETONVILLE

MAIN TAXI RANK.

AGREEMENT.

- 7.1.1.1 CARLETONVILLE MAIN TAXI RANK (Origin), Mount Frere (Destination) -GPEMM(CALLDTA)0201(10000M3100O310124675)FROM CARLETONVILLE TAXI RANK LOAD TURN RIGHT TO ANNAN ROAD AND PROCEED STRAIGHT INTO R500 PROCEED STRAIGHT AND PASS FOCHVILLE, TURN LEFT TO SEBOKENG ROAD UNTIL T-JUNTION, TURN RIGHT TO VANDEBIJL ROAD PROCEED TO FOUR WAY STOP AND TURN LEFT TO R54, PROCEED PASS VILIERS, TURN RIGHT TO N3, PROCEED PASS WADEN, HARRYSMITH, MOUNTROSE, ESCORT, MOOI RIVER TO HARWICK, TURN LEFT AT T-JUNTION , TURN RIGHT TO R617, PASS BULWER, UNDERBURG, SWARTBERG TO KOKSTAD, PROCEED STRAIGHT TO N2, PASS MOUNT AYLIEFF, NTABANKULU TO MOUNT FRERE TAXI RANK OFF LOAD AND LOAD. RETURN BACK THE SAME ROUTE TO CARLETONVILLE MAIN TAXI RANK.
- 7.1.1.1 CARLETONVILLE MAIN TAXI RANK (Origin), Lusikisiki Taxi Rank (Destination) -GPWRDM(CALLDTA)0206(10000M3001EN10124676)FROM CARLTONVILLE TAXI RANK LOAD, TURN RIGHT TO ANNAN ROAD AND PROCEED TO R500 PROCEED PASS FOCHVILLE, TURN LEFT TO SEBOKENG ROAD UNTIL T-JUNTION AND TURN RIGHT TO VANDEBIJL ROAD PROCEED TO FOUR WAY STOP AND TURN LEFT TO R54, PROCEED PASS VILIERS, TURN RIGHT TO N3, PROCEED PASS WADEN, HARRYSMITH, MOUNTROSE. ESCORT, MOOI RIVER TO HARWICK, TO PETERMARITZBURG, PROCEED TO SISULU STREET, TURN RIGHT TO R56 PASS RICHMOND, IXOPO, UMZIMKHULU, KORKSTAD PROCEED TO N2 AND TURN LEFT TO MAKUSHINI PROCEED INTO R61 TO BIZANA PASS FLAGSTAFF, PROCEED TO LUSIKISIKI OFF LOAD AND LOAD RANK. RETURN BACK THE SAME ROUTE.

3

1) AOGPGP0121533 2) ML TLAPI 5205285701082 3) 5353/51, WEDELA, CARLTONVILLE, 2499 CARLETONVILLE LOCAL AND LONG DISTANCE

4) not available New OL

6)

TAXI ASSOCIATION 5) 1 x 14 (Seating) Gazette Number: GPGWR274(NEW APPLICATIONS) (03 Apr 2017)

7.1.) Proposed List of Routes

7.1.1.) Minibus taxi-type service

- 7.1.1.1. CARLETONVILLE MAIN TAXI RANK (Origin), Mount Frere (Destination) -GPEMM(CALLDTA)0201(10000M3100O310124675)FROM CARLETONVILLE TAXI RANK LOAD, TURN RIGHT TO ANNAN ROAD AND PROCEED STRAIGHT INTO R500 PROCEED STRAIGHT AND PASS FOCHVILLE, TURN LEFT TO SEBOKENG ROAD UNTIL T-JUNTION, TURN RIGHT TO VANDEBIJL ROAD PROCEED TO FOUR WAY STOP AND TURN LEFT TO R54, PROCEED PASS VILIERS, TURN RIGHT TO N3, PROCEED PASS WADEN, HARRYSMITH, MOUNTROSE, ESCORT, MOOI RIVER TO HARWICK, TURN LEFT AT T-JUNTION , TURN RIGHT TO R617, PASS BULWER, UNDERBURG, SWARTBERG TO KOKSTAD, PROCEED STRAIGHT TO N2, PASS MOUNT AYLIEFF, NTABANKULU TO MOUNT FRERE TAXI RANK OFF LOAD AND LOAD. RETURN BACK THE SAME ROUTE TO CARLETONVILLE MAIN TAXI RANK.
- 7.1.1.2. CARLETONVILLE MAIN TAXI RANK (Origin), Umzimkhulu Taxi Rank (Destination) -GPWRDM(CALLDTA)0225(10000M20012T10124674)FROM CARLETONVILLE MAIN TAXI RANK LOAD, TURN LEFT INTO BLYVOOR ROAD PROCEED TURN LEFT INTO N12 PROCEED INTO N3 PASS VILLIERS TURN LEFT PASS HARRISMITH PASS VAN REENEN PASS ESCORT PASS MOOI RIVER PASS HOWICK PROCEED TO PIETERMARITZBURG INTO R56 TO UMZIMKHULU DROP OFF AND LOAD. AND BACK WITH R56 PROCEED TO IXOPO ENTER R612 THROUGH NYBROOK ENTER R617 TO BULWER AND BACK THE SAME ROUTE.
- 7.1.1.3. CARLETONVILLE MAIN TAXI RANK (Origin), Maseru Bridge Taxi Rank(Ladybrand) (Destination) -GPWRDM(CALLDTA)0208(10000M7000VD10124784)FROM CARLETONVILLE MAIN TAXI RANK LOAD, TURN RIGHT INTO OXYN DRIVE, TURN RIGHT INTO ANNAN STREET, PROCEED AND JOIN R500, PROCEED STRAIGHT AND TURN LEFT INTO R50, PROCEED STRAIGHT AND TURN RIGHT INTO R553 PROCEED AND TURN LEFT INTO R57 TO HEILBRON, TURN LEFT INTO LANGMARK STREET, PROCEED STRAIGHT AND JOIN R57, TURN RIGHT INTO R707, PROCEED AND PASS LENDELY,ARLINGTON, PROCEED AND TURN RIGHT INTO N5, PASS THROUGH SENEKAL AND DROP OFF, PROCEED AND TURN LEFT INTO R707, PROCEED TO MAQUARD, PROCEED AND TURN LEFT INTO R708 TO CLOCOLAN, TURN RIGHT INTO R26, PROCEED TO LADYBRAND, TURN LEFT INTO N8 PROCEED STRAIGHT INTO MASERU BORDER POST TAXI RANK DROP OFF AND LOAD.

RETURN BACK SAME ROUTE TO CARLETONVILLE

MAIN TAXI RANK.

- 7.1.1.4. CARLETONVILLE MAIN TAXI RANK (Origin), Lusikisiki Taxi Rank (Destination) -
- GPWRDM(CALLDTA)0206(10000M3001EN10124676)FROM CARLTONVILLE TAXI RANK LOAD, TURN RIGHT TO ANNAN ROAD AND PROCEED TO R500 PROCEED PASS FOCHVILLE, TURN LEFT TO SEBOKENG ROAD UNTIL T-JUNTION AND TURN RIGHT TO VANDEBIJL ROAD PROCEED TO FOUR WAY STOP AND TURN LEFT TO R54, PROCEED PASS VILIERS, TURN RIGHT TO N3, PROCEED PASS WADEN, HARRYSMITH, MOUNTROSE, ESCORT, MOOI RIVER TO HARWICK, TO PETERMARITZBURG, PROCEED TO SISULU STREET, TURN RIGHT TO R56 PASS RICHMOND, IXOPO, UMZIMKHULU, KORKSTAD PROCEED TO N2 AND TURN LEFT TO MAKUSHINI PROCEED INTO R61 TO BIZANA PASS FLAGSTAFF, PROCEED TO LUSIKISIKI OFF LOAD AND LOAD RANK. RETURN BACK THE SAME ROUTE.
- 7.1.1.5. CARLETONVILLE MAIN TAXI RANK (Origin), King Williams Town NU (Amahlati Rural) (Destination) -GPWRDM(CALLDTA)0209(10000M3204KM10124666)FROM WEDELA MAIN TAXI RANK LOAD, THROUGH MPONENG MINE TURN LEFT INTO N12 PROCEED TURN RIGHT INTO R500 PASS FOCHVILLE TO PARYS TURN RIGHT INTO BREE STREET INTO R721 VREDEFORD R721 KROONSTAD TURN LEFT INTO N1 PASS VENTERSBURG PASS WINBURG PROCEED TO BLOEMFONTEIN TURN LEFT INTO N6 REDERSBURG TO SMITHFIELD THROUGH ROUXVILLE THROUGH ALIWAL NORTH THROUGH JAMES TOWN THROUGH QUEENSTOWN DROP OFF PROCEED TO CATHCAT TO STURTERUHM AND TURN LEFT INTO R346 PROCEED TO KING WILLIAMS TOWN ENTER KING WILLIAMS TOWN MAIN TAXI RANK DROP OFF AND LOAD,

RETURN BACK THE SAME ROUTE.

7.1.1.6. CARLETONVILLE MAIN TAXI RANK (Origin), Butterworth AA (Mnquma Rural) (Destination) -GPWRDM(CALLDTA)0205(10000M3202OR10124665)FROM WEDELA MAIN TAXI RANK LOAD, THROUGH MPONENG MINE TURN LEFT INTO N12 PROCEED TURN RIGHT INTO R500 PASS FOCHVILLE TO PARYS TURN RIGHT INTO BREE STREET INTO R721 VREDEFORD R721 KROONSTAD TURN LEFT INTO N1 PASS VENTERSBURG PASS WINBURG PROCEED TO BLOEMFONTEIN TURN LEFT INTO N6 REDERSBURG TO SMITHFIELD THROUGH ROUXVILLE THROUGH ALIWAL NORTH THROUGH JAMES TOWN THROUGH QUEENSTOWN, TURN RIGHT TO COFIMVABA, PASS TSOMO, MQANDULI, TURN LEFT TO BUTTERWORTH MAIN TAXI RANK OFF LOAD AND LOAD. RETURN BACK SAME ROUTE REVERSED ROUTES THROUGH TOWNS AND CITIES AND ROUTE PER

RETURN BACK SAME ROUTE REVERSED ROUTES THROUGH TOWNS AND CITIES AND ROUTE PER AGREEMENT.

7.1.1.7. CARLETONVILLE MAIN TAXI RANK (Origin), Umtata Main Rank (Destination) -

GPWRDM(CALLDTA)0207(10000M30014B10124667)FROM WEDELA MAIN TAXI RANK LOAD, TURN LEFT INTO BLYVOOR ROAD TURN RIGHT INTO N12 HIGH WAY TO POTCHESTROOM TURN LEFT INTO R501 TO VILJOENSKROON TURN RIGHT INTO R59 AND PROCEED TO BOTHAVILLE, TURN RIGHT INTO R30 VIA BOTHAVILLE, ELANDSRIDGE, ODENDAAL, WELKOM, THENUISSEN, BRANDFORT INTO N1 HIGHWAY IN BLOEMFONTEIN TURN LEFT INTO CHURCH STREET, TURN RIGHT INTO N6, PASS REDDERSBURG, SMITHFIELD, ROUXVILLE DROP OFF, ALIWAL NORTH DROP OFF, JAMESTOWN, QUEENSTOWN, TURN LEFT INTO R61, PASS QAMATA, COFIMVABA DROP OFF AND LOAD, TSOMO DROP AND LOAD, NGQAMAKWE DROP AND LOAD INTO N2 HIGH WAY THROUGH BUTTERWORTH DROP AND LOAD, IDUTYWA DROP AND LOAD, QUNU TO UMTATA MAIN TAXI RANK

ALTERNATIVELY ALIWAL NORTH TURN LEFT INTO R58 PASS LADY GREY PASS AND DROP OFF AT BARKLEY EAST AND PROCEED TO ELLIOT DROP OFF TURN RIGHT INTO R56 TURN LEFT INTO CALA ROAD TURN LEFT INTO ENGCOBO DRO OFF TURN LEFT INTO R61 THROUGH ENGCOBO PROCEED TO UMTATA MAIN TAXI RANK DROP OFF AND LOAD, RETURN BACK THE SAME ROUTE.

7.1.1.8. CARLETONVILLE MAIN TAXI RANK (Origin), Ventersdorp Main Rank (Destination) -GPWRDM(CALLDTA)0212(10000M60011M10124668)FROM CARLTONVILLE TAXI RANK LOAD, PROCEED STRAIGHT TO ONYX DRIVE, TURN LEFT TO ANNAN ROAD AND ENTER R501 TO POTCHEFSTROOM ROAD. TURN RIGHT AND CROSS THE RAILWAY LINE THROUGH WELVERDIEN TO R30 ROAD PROCEEDING TO KLERKSKRAAL. AT THE T-JUNCTION, TURN LEFT TO R47 TO VENTERSDORP AND TURN RIGHT TO DE LANGE STREET, PROCEED STRAIGHT INTO VENTERSDORP TAXI RANK OFF LOAD AND LOAD AND RETURN BACK THE SAME ROUTE

- 7.1.1.9. KHUTSONG MAIN TAXI RANK (Origin), ELANDSRAND GOLD MINE TAXI RANK (Destination) -GPWRDMCALLDTA0223(1001II1001HC00050845)AFROM KHUTSONG TAXI RANK, LOAD, PROCEED STRAIGHT TO FOURWAY AND TURN LEFT INTO WONDERFONTEIN ROAD. AT THE T-JUNCTION, TURN RIGHT TO R500 ROAD, PROCEED OVER THE HIGH-WAY, PROCEED STRAIGHT TO ADA STREET, STRAIGHT TO CARBON STREET. AT THE ROBOT, TURN RIGHT TO ONYX DRIVE AND TURN LEFT INTO REDIUM STREET, AT T-JUNCTION, TURN RIGHT TO KAOLIN STREET, AT THE FOURWAY STOP TURN INTO DOLOMITE. PROCEED STRAIGHT TO T-JUNCTION, TURN RIGHT INTO POTCH & J-BURG ROAD, PROCEED AND TURN LEFT INTO BLYVOOR ROAD, PROCEED TO ELANDSRAND ROAD AND TURN LEFT TO ELANDSRAND GOLD MINE, DROP OFF AND LOAD, AND RETURN BACK SAME ROUTE TO KHUTSONG TAXI RANK.
- 7.1.1.1 CARLETONVILLE MAIN TAXI RANK (Origin), Matatiele Taxi Rank (Destination) -GPWRDM(CALLDTA)0202(10000M30012Z10124664)FROM CARLTONVILLE TAXI RANK LOAD,TURN RIGHT TO ANNAN ROAD AND PROCEED TO R500 PROCEED PASS FOCHVILLE, TURN LEFT TO SEBOKENG ROAD UNTIL T-JUNTION AND TURN RIGHT TO VANDEBIJL ROAD PROCEED TO FOUR WAY STOP AND TURN LEFT TO R54, PROCEED PASS VILIERS, TURN RIGHT TO N3, PROCEED PASS WADEN, HARRYSMITH, MOUNTROSE, ESCORT, MOOI RIVER TO HARWICK, TURN LEFT AT T- JUNTION ,TURN RIGHT TO R617, PASS BULWER, UNDERBURG,SWARTBERG TO KOKSTAD AND TURN RIGHT TO R56 PASS CERDAVIWME TO MATATIELE MAIN TAXI RANK OFF AND LOAD. RETURN THE SAME ROUTE TO CARLETONVILLE MAIN TAXI RANK.
- 7.1.1.1 CARLETONVILLE MAIN TAXI RANK (Origin), WESTERN DEEP MINE SHAFT 2,3,9 MINES (Destination) -GPWRDMCALLDTA0203(10000M1001IG00050843)CARLETONVILLE MAIN TAXI RANK, LOAD, TURN LEFT INTO OSMIUM STREET, TURN RIGHT INTO ANNAN ROAD, PROCEED TO CALTON JONES, OFFLOAD AND LOAD, PROCEED 007, OFFLOAD AND LOAD,PROCEED TO R500 TO LESLEY WILLIAM, OFFLOAD AND PICK UP, TURN RIGHT INTO WESTERN DEPP LEVEL BOOM GATE, PROCEED TO MINE SHAFTS 2,3,9 TAXI RANK, DROP OFF AND LOAD, RETURN THE SAME USING ROUTE
- 7.1.1.1 CARLETONVILLE MAIN TAXI RANK (Origin), ELANDSRAND MINE TEMPORARY TAXI RANK (Destination) -GPWRDMCALLDTA0222(10000M1001IH00050844)FROM CARLTONVILLE MAIN TAXI RANK, LOAD TURN RIGHT INTO OSMIUM STREET, TURN LEFT INTO RADIUM STREET, TURN RIGHT INTO KAOLIN STREET, ENTER DOLLOMITE STREET, PROCEED UNTIL T-JUNX, TURN RIGHT INTO POSCHEFSTROOM ROAD, PROCEED UNTILL BLYFOR MINE, PROCEED UNTIL ELANDRAND MINE BOOM GATE, PROCEED AND ENTER THE ELANDSRAND MINE TAXI RANK, DROP OFF AND LOAD, AND RETURN BACK THE SAME ROUTE.

1) AOGPGP0121533 2) ML TLAPI 5205285701082 5	3) 5353/51, WEDELA, CARLTONVILLE, 2499 CARLETONVILLE LOCAL AND LONG DISTANCE TAXI ASSOCIATION
4) not available New OL6)	5) 1 x 15 (Seating) Gazette Number: GPGWR274(NFW APPI ICATIONS)

ς,

(03 Apr

(03 Apr 2017)

7.1.) Proposed List of Routes

7.1.1.) Minibus taxi-type service

- 7.1.1.1. CARLETONVILLE MAIN TAXI RANK (Origin), Umzimkhulu Taxi Rank (Destination) -GPWRDM(CALLDTA)0225(10000M20012T10124674)FROM CARLETONVILLE MAIN TAXI RANK LOAD, TURN LEFT INTO BLYVOOR ROAD PROCEED TURN LEFT INTO N12 PROCEED INTO N3 PASS VILLIERS TURN LEFT PASS HARRISMITH PASS VAN REENEN PASS ESCORT PASS MOOI RIVER PASS HOWICK PROCEED TO PIETERMARITZBURG INTO R56 TO UMZIMKHULU DROP OFF AND LOAD. AND BACK WITH R56 PROCEED TO IXOPO ENTER R612 THROUGH NYBROOK ENTER R617 TO BULWER AND BACK THE SAME ROUTE.
- 7.1.1.2. CARLETONVILLE MAIN TAXI RANK (Origin), Butterworth AA (Mnquma Rural) (Destination) -GPWRDM(CALLDTA)0205(10000M3202OR10124665)FROM WEDELA MAIN TAXI RANK LOAD, THROUGH MPONENG MINE TURN LEFT INTO N12 PROCEED TURN RIGHT INTO R500 PASS FOCHVILLE TO PARYS TURN RIGHT INTO BREE STREET INTO R721 VREDEFORD R721 KROONSTAD TURN LEFT INTO N1 PASS VENTERSBURG PASS WINBURG PROCEED TO BLOEMFONTEIN TURN LEFT INTO N6 REDERSBURG TO SMITHFIELD THROUGH ROUXVILLE THROUGH ALIWAL NORTH THROUGH JAMES TOWN THROUGH QUEENSTOWN, TURN RIGHT TO COFIMVABA, PASS TSOMO, MQANDULI, TURN LEFT TO BUTTERWORTH MAIN TAXI RANK OFF LOAD AND LOAD. RETURN BACK SAME ROUTE REVERSED ROUTES THROUGH TOWNS AND CITIES AND ROUTE PER AGREEMENT.
- 7.1.1.3. CARLETONVILLE MAIN TAXI RANK (Origin), King Williams Town NU (Amahlati Rural) (Destination) -GPWRDM(CALLDTA)0209(10000M3204KM10124666)FROM WEDELA MAIN TAXI RANK LOAD, THROUGH MPONENG MINE TURN LEFT INTO N12 PROCEED TURN RIGHT INTO R500 PASS FOCHVILLE TO PARYS TURN RIGHT INTO BREE STREET INTO R721 VREDEFORD R721 KROONSTAD TURN LEFT INTO N1 PASS VENTERSBURG PASS WINBURG PROCEED TO BLOEMFONTEIN TURN LEFT INTO N6 REDERSBURG TO SMITHFIELD THROUGH ROUXVILLE THROUGH ALIWAL NORTH THROUGH JAMES TOWN THROUGH QUEENSTOWN DROP OFF PROCEED TO CATHCAT TO STURTERUHM AND TURN LEFT INTO R346 PROCEED TO KING WILLIAMS TOWN ENTER KING WILLIAMS TOWN MAIN TAXI RANK DROP OFF AND LOAD,

RETURN BACK THE SAME ROUTE.

7.1.1.4. CARLETONVILLE MAIN TAXI RANK (Origin), Umtata Main Rank (Destination) -GPWRDM(CALLDTA)0207(10000M30014B10124667)FROM WEDELA MAIN TAXI RANK LOAD, TURN LEFT INTO BLYVOOR ROAD TURN RIGHT INTO N12 HIGH WAY TO POTCHESTROOM TURN LEFT INTO R501 TO VILJOENSKROON TURN RIGHT INTO R59 AND PROCEED TO BOTHAVILLE, TURN RIGHT INTO R30 VIA BOTHAVILLE, ELANDSRIDGE, ODENDAAL, WELKOM, THENUISSEN, BRANDFORT INTO N1 HIGHWAY IN BLOEMFONTEIN TURN LEFT INTO CHURCH STREET, TURN RIGHT INTO N6, PASS REDDERSBURG, SMITHFIELD, ROUXVILLE DROP OFF, ALIWAL NORTH DROP OFF, JAMESTOWN, QUEENSTOWN, TURN LEFT INTO R61, PASS QAMATA, COFIMVABA DROP OFF AND LOAD, TSOMO DROP AND LOAD, NGQAMAKWE DROP AND LOAD INTO N2 HIGH WAY THROUGH BUTTERWORTH DROP AND LOAD, IDUTYWA DROP AND LOAD, QUNU TO UMTATA MAIN TAXI RANK

ALTERNATIVELY ALIWAL NORTH TURN LEFT INTO R58 PASS LADY GREY PASS AND DROP OFF AT BARKLEY EAST AND PROCEED TO ELLIOT DROP OFF TURN RIGHT INTO R56 TURN LEFT INTO CALA ROAD TURN LEFT INTO ENGCOBO DRO OFF TURN LEFT INTO R61 THROUGH ENGCOBO PROCEED TO UMTATA MAIN TAXI RANK DROP OFF AND LOAD, RETURN BACK THE SAME ROUTE.

- 7.1.1.5. CARLETONVILLE MAIN TAXI RANK (Origin), Ventersdorp Main Rank (Destination) -GPWRDM(CALLDTA)0212(10000M60011M10124668)FROM CARLTONVILLE TAXI RANK LOAD, PROCEED STRAIGHT TO ONYX DRIVE, TURN LEFT TO ANNAN ROAD AND ENTER R501 TO POTCHEFSTROOM ROAD. TURN RIGHT AND CROSS THE RAILWAY LINE THROUGH WELVERDIEN TO R30 ROAD PROCEEDING TO KLERKSKRAAL. AT THE T-JUNCTION, TURN LEFT TO R47 TO VENTERSDORP AND TURN RIGHT TO DE LANGE STREET, PROCEED STRAIGHT INTO VENTERSDORP TAXI RANK OFF LOAD AND LOAD AND RETURN BACK THE SAME ROUTE
- 7.1.1.6. CARLETONVILLE MAIN TAXI RANK (Origin), WESTERN DEEP MINE SHAFT 2,3,9 MINES (Destination) -GPWRDMCALLDTA0203(10000M1001IG00050843)CARLETONVILLE MAIN TAXI RANK, LOAD, TURN LEFT INTO OSMIUM STREET, TURN RIGHT INTO ANNAN ROAD, PROCEED TO CALTON JONES, OFFLOAD AND LOAD, PROCEED 007, OFFLOAD AND LOAD,PROCEED TO R500 TO LESLEY WILLIAM, OFFLOAD AND PICK UP, TURN RIGHT INTO WESTERN DEPP LEVEL BOOM GATE, PROCEED TO MINE SHAFTS 2,3,9 TAXI RANK, DROP OFF AND LOAD, RETURN THE SAME USING ROUTE
- 7.1.1.7. CARLETONVILLE MAIN TAXI RANK (Origin), ELANDSRAND MINE TEMPORARY TAXI RANK (Destination) -GPWRDMCALLDTA0222(10000M1001IH00050844)FROM CARLTONVILLE MAIN TAXI RANK, LOAD TURN RIGHT INTO OSMIUM STREET, TURN LEFT INTO RADIUM STREET, TURN RIGHT INTO KAOLIN STREET, ENTER

DOLLOMITE STREET, PROCEED UNTIL T-JUNX, TURN RIGHT INTO POSCHEFSTROOM ROAD, PROCEED UNTILL BLYFOR MINE, PROCEED UNTIL ELANDRAND MINE BOOM GATE, PROCEED AND ENTER THE ELANDSRAND MINE TAXI RANK, DROP OFF AND LOAD, AND RETURN BACK THE SAME ROUTE.

- 7.1.1.8. KHUTSONG MAIN TAXI RANK (Origin), ELANDSRAND GOLD MINE TAXI RANK (Destination) -GPWRDMCALLDTA0223(1001II1001HC00050845)AFROM KHUTSONG TAXI RANK, LOAD, PROCEED STRAIGHT TO FOURWAY AND TURN LEFT INTO WONDERFONTEIN ROAD. AT THE T-JUNCTION, TURN RIGHT TO R500 ROAD, PROCEED OVER THE HIGH-WAY, PROCEED STRAIGHT TO ADA STREET, STRAIGHT TO CARBON STREET. AT THE ROBOT, TURN RIGHT TO ONYX DRIVE AND TURN LEFT INTO REDIUM STREET, AT T-JUNCTION, TURN RIGHT TO KAOLIN STREET, AT THE FOURWAY STOP TURN INTO DOLOMITE. PROCEED STRAIGHT TO T-JUNCTION, TURN RIGHT INTO POTCH & J-BURG ROAD, PROCEED AND TURN LEFT INTO BLYVOOR ROAD, PROCEED TO ELANDSRAND ROAD AND TURN LEFT TO ELANDSRAND GOLD MINE, DROP OFF AND LOAD, AND RETURN BACK SAME ROUTE TO KHUTSONG TAXI RANK.
- 7.1.1.9. CARLETONVILLE MAIN TAXI RANK (Origin), Matatiele Taxi Rank (Destination) -GPWRDM(CALLDTA)0202(10000M30012Z10124664)FROM CARLTONVILLE TAXI RANK LOAD, TURN RIGHT TO ANNAN ROAD AND PROCEED TO R500 PROCEED PASS FOCHVILLE, TURN LEFT TO SEBOKENG ROAD UNTIL T-JUNTION AND TURN RIGHT TO VANDEBIJL ROAD PROCEED TO FOUR WAY STOP AND TURN LEFT TO R54, PROCEED PASS VILIERS, TURN RIGHT TO N3, PROCEED PASS WADEN, HARRYSMITH, MOUNTROSE, ESCORT, MOOI RIVER TO HARWICK, TURN LEFT AT T- JUNTION ,TURN RIGHT TO R617, PASS BULWER, UNDERBURG,SWARTBERG TO KOKSTAD AND TURN RIGHT TO R56 PASS CERDAVIWME TO MATATIELE MAIN TAXI RANK OFF AND LOAD. RETURN THE SAME ROUTE TO CARLETONVILLE MAIN TAXI RANK.
- 7.1.1.1 CARLETONVILLE MAIN TAXI RANK (Origin), Lusikisiki Taxi Rank (Destination) -GPWRDM(CALLDTA)0206(10000M3001EN10124676)FROM CARLTONVILLE TAXI RANK LOAD, TURN RIGHT TO ANNAN ROAD AND PROCEED TO R500 PROCEED PASS FOCHVILLE, TURN LEFT TO SEBOKENG ROAD UNTIL T-JUNTION AND TURN RIGHT TO VANDEBIJL ROAD PROCEED TO FOUR WAY STOP AND TURN LEFT TO R54, PROCEED PASS VILIERS, TURN RIGHT TO N3, PROCEED PASS WADEN, HARRYSMITH, MOUNTROSE, ESCORT, MOOI RIVER TO HARWICK, TO PETERMARITZBURG, PROCEED TO SISULU STREET, TURN RIGHT TO R56 PASS RICHMOND, IXOPO, UMZIMKHULU, KORKSTAD PROCEED TO N2 AND TURN LEFT TO MAKUSHINI PROCEED INTO R61 TO BIZANA PASS FLAGSTAFF, PROCEED TO LUSIKISIKI OFF LOAD AND LOAD RANK. RETURN BACK THE SAME ROUTE.
- 7.1.1.1 CARLETONVILLE MAIN TAXI RANK (Origin), Maseru Bridge Taxi Rank(Ladybrand) (Destination) -GPWRDM(CALLDTA)0208(10000M7000VD10124784)FROM CARLETONVILLE MAIN TAXI RANK LOAD, TURN RIGHT INTO OXYN DRIVE, TURN RIGHT INTO ANNAN STREET, PROCEED AND JOIN R500, PROCEED STRAIGHT AND TURN LEFT INTO R50, PROCEED STRAIGHT AND TURN RIGHT INTO R553 PROCEED AND TURN LEFT INTO R57 TO HEILBRON, TURN LEFT INTO LANGMARK STREET, PROCEED STRAIGHT AND JOIN R57, TURN RIGHT INTO R707, PROCEED AND PASS LENDELY,ARLINGTON, PROCEED AND TURN RIGHT INTO N5, PASS THROUGH SENEKAL AND DROP OFF, PROCEED AND TURN LEFT INTO R707, PROCEED TO MAQUARD, PROCEED AND TURN LEFT INTO R708 TO CLOCOLAN, TURN RIGHT INTO R26, PROCEED TO LADYBRAND, TURN LEFT INTO N8 PROCEED STRAIGHT INTO MASERU BORDER POST TAXI RANK DROP OFF AND LOAD.

RETURN BACK SAME ROUTE TO CARLETONVILLE

MAIN TAXI RANK.

7.1.1.1 CARLETONVILLE MAIN TAXI RANK (Origin), Mount Frere (Destination) -GPEMM(CALLDTA)0201(10000M3100O310124675)FROM CARLETONVILLE TAXI RANK LOAD, TURN RIGHT TO ANNAN ROAD AND PROCEED STRAIGHT INTO R500 PROCEED STRAIGHT AND PASS FOCHVILLE, TURN LEFT TO SEBOKENG ROAD UNTIL T-JUNTION, TURN RIGHT TO VANDEBIJL ROAD PROCEED TO FOUR WAY STOP AND TURN LEFT TO R54, PROCEED PASS VILIERS, TURN RIGHT TO N3, PROCEED PASS WADEN, HARRYSMITH, MOUNTROSE, ESCORT, MOOI RIVER TO HARWICK, TURN LEFT AT T-JUNTION , TURN RIGHT TO R617, PASS BULWER, UNDERBURG, SWARTBERG TO KOKSTAD, PROCEED STRAIGHT TO N2, PASS MOUNT AYLIEFF, NTABANKULU TO MOUNT FRERE TAXI RANK OFF LOAD AND LOAD. RETURN BACK THE SAME ROUTE TO CARLETONVILLE MAIN TAXI RANK.

- 1) AOGPGP0121026 2) ME NKOSI 8008275299084
- 8
- 4) not available New OL

3) 1302 BLOCK 6, SWANEVILLE, MOGALE CITY, 1754 Lusaka United Taxi Association

5) 1 x 15 (Seating)

6)

Gazette Number: **GPGWR274(NEW APPLICATIONS)** (03 Apr 2017)

- 7.1.) Proposed List of Routes
- 7.1.1.) Minibus taxi-type service
- 7.1.1.1. SWANNEVILLE MAIN TAXI RANK (LUSAKA) (Origin), LUIPAARDSVLEI STATION MAIN TAXI RANK (Destination) -GPWRDMLUTA1205(1001HF1000CV00050486)FROM SWANNEVILLE (LUSAKA) MAIN TAXI RANK, LOAD, TURN RIGHT INTO SAN PIPER ROAD, PROCEED INTO KAGISO AVENUE, PROCEED AND PASS KAGISO EXTENSION 12, TURN RIGHT INTO GEBA STREET, PROCEED TO CHAMDOR AND TURN RIGHT INTO FRANSEN STREET, TURN RIGHT INTO MACLEAN STREET, TURN LEFT INTO ADCOCK ROAD, TURN LEFT INTO BARRAT ROAD, TURN LEFT AGAIN INTO LUIPARRDSVLEI STATION MAIN TAXI RANK, DROP OFF AND LOAD.RETURN ROUTE: SAME ROUTE BACK TO SWANNEVILLE (LUSAKA) MAIN TAXI RANK
- 7.1.1.2. SWANNEVILLE MAIN TAXI RANK (LUSAKA) (Origin), LERATONG HOSPITAL MAIN TAXI RANK (Destination) -GPWRDMLUTA1203(1001HF1001FB00050487)FROM SWANNEVILLE (LUSAKA) MAIN TAXI RANK, LOAD, TURN RIGHT INTO SAN PIPER STREET, PROCEED TO KAGISO EXT 12, DROP OFF, TURN RIGHT INTO GEBA STREET, PROCEED AND TURN RIGHT INTO MAIN REEF ROAD, TURN LEFT INTO ADCOCK ROAD AND TURN LEFT INTO LERATONG HOSPITAL MAIN TAXI RANK, DROP OFF AND LOAD AND BACK THE SAME ROUTE TO SWANNEVILLE (LUSAKA) MAIN TAXI RANK. ON RETURN TRIP THE DROP POINTS ARE PICK UP POINTS.
- 7.1.1.3. SWANNEVILLE MAIN TAXI RANK (LUSAKA) (Origin). CHAMDOR TEMPORARY ALLOCATED TAXI RANK (@ JACKOB STREET) (Destination) - GPWRDMLUTA1202(1001HF1001HG00050509)FROM SWANNEVILLE MAIN TAXI RANK, LOAD TURN RIGHT INTO SAN PIPER STREET, PROCEED TO KAGISO EXT 12, DROP OFF, TURN RIGHT INTO GEBA STREET, PROCEED TO KAGISO EXTENSION 6, DROP OFF, PROCEED TO KAGISO EAST PARK, DROP OFF, PROCEED TO KAGISO TSAKANI, DROP OFF, TURN LEFT INTO JACOB STREET, TURN RIGHT INTO CHAMDOR (TEMPORARY ALLOCATED TAXI RANK) AT JACOB STREET, DROP OFF AND LOAD.BACK THE SAME ROUTE TO SWANNEVILLE MAIN TAXI RANK
- 7.1.1.4. SWANNEVILLE MAIN TAXI RANK (LUSAKA) (Origin), KRUGERSDORP MAIN TAXI RANK (Pretoria Street) (Destination) - GPWRDMLUTA1201(1001HF1000CD00050510)FROM SWANNEVILLE(LUSAKA) MAIN TAXI RANK, LOAD, TURN RIGHT INTO SAN PIPER ROAD, PROCEED INTO KAGISO AVENUE, PROCEED AND PASS KAGISO EXT12, EXT14, AND EXT 9, TURN LEFT INTO OLD RANDFONTEIN ROAD, PASS KAGISO EXTENSION 6, TURN RIGHT INTO K13, PASS KAGISO EXTENSION 8, PROCEED TO PERDEKRAAL ROAD, TURN LEFT INTO COMMISSIONER STREET, DROP OFF AT BUS STOP OPPOSITE FIRE STATION IN KRUGERDORP, PROCEED INTO COMMISSIONER STREET, DROP OFF AT ACKERMANS STORE DROP OFF POINT, PROCEED INTO COMMISSIONER STREET, TURN RIGHT INTO FOUNTAIN STREET, DROP OFF AT DROP OFF POINT NEXT TO TRAFFIC DEPARTMENT, PROCEED INTO FOUNTAIN STREET, TURN RIGHT INTO PRETORIA STREET INTO KRUGERSDORP PRETORIA STREET MAIN TAXI RANK, DROP OFF; PROCEED INTO PRETORIA STREET, TURN LEFT INTO MARKET STREET, TURN LEFT INTO R28, TURN LEFT INTO KEYWEST SHOPPING MALL, DROP OFF.

RETURN TRIP TO THE KRUGERSDORP PRETORIA STREET MAIN TAXI RANK FROM KEY-WEST MALL TURN RIGHT INTO R28, TURN RIGHT INTO MARKET STREET, TURN RIGHT INTO PRETORIA STREET INTO KRUGERSDORP PRETORIA STREET MAIN TAXI RANK

RETURN TRIP TO SWANNEVILLE LUSAKA MAIN TAXI RANK: LOAD, TURN LEFT INTO PRETORIA STREET, PROCEED INTO FOUNTAIN STREET, TURN LEFT INTO COMMISSIONER STREET, TURN RIGHT INTO PERDEKRAAL STREET, PROCEED INTO K13, PASS KAGISO EXTENSION 8, TURN LEFT INTO OLD RANDFONTEIN ROAD, TURN RIGHT INTO KAGISO AVENUE, DROP OFF AT EXTENSION 9, 14, 12; PROCEED AND TURN LEFT INTO SAN PIPER STREET, TURN LEFT INTO SWANNEVILLE (LUSAKA) MAIN TAXI RANK.

7.1.1.5. SWANNEVILLE MAIN TAXI RANK (LUSAKA) (Origin), KAGISO MAIN TAXI RANK (SONOP GARAGE) (Destination) -GPWRDMLUTA1204(1001HF1001F900050511)FROM SWANNEVILLE(LUSAKA) MAIN TAXI RANK, LOAD, TURN RIGHT INTO SAN PIPER ROAD, PROCEED INTO KAGISO AVENUE, PROCEED AND PASS KAGISO EXTENSION 12, EXTENSION 14 AND EXTENSION 9, PROCEED INTO KAGISO AVENUE, PROCEED AND TURN AROUND AT NEW SHOP SUPERMARKET, PROCEED TO KAGISO AVENUE, TURN LEFT INTO KAGISO (SONOP GARAGE) MAIN TAXI RANK, DROP OFF AND LOAD.

RETURN ROUTE AS FOLLOWS

TURN RIGHT INTO KAGISO AVENUE, PROCEED TO EXTENSION 9,14,12; PROCEED TO SAN PIPER STREET, TURN LEFT INTO SWANNEVILLE (LUSAKA) MAIN TAXI RANK

ON RETURN TRIPS THEY PICK UP PASSENGERS FROM KAGISO MALL AND BEYOND.

7.1.1.6. SWANNEVILLE MAIN TAXI RANK (LUSAKA) (Origin), WESTGATE COMPLEX MAIN TAXI RANK (Destination) -

GPWRDMLUTA1206(1001HF1001HH00050513)FROM SWANNEVILLE (LUSAKA) MAIN TAXI RANK, LOAD, TURN RIGHT INTO SAN PIPER ROAD, PROCEED INTO KAGISO AVENUE, PROCEED AND PASS KAGISO EXTENSION 12, TURN RIGHT INTO GEBA STREET, TURN RIGHT TO MAIN REEF ROAD, TURN LEFT INTO ADCOCK STREET, PROCEED TO CHAMDOR, TURN RIGHT INTO MAIN ROAD, PROCEED TO WITPOORTJIE, OFFLOAD; PROCEED INTO MAIN ROAD TO HORIZON STATION, OFFLOAD; PROCEED ON MAIN ROAD, PROCEED TO WILGESPRUIT DRIVE, DROP OFF, PROCEED TO BONNE-DOONE DRIVE, DROP OFF AND PROCEED INTO WESTGATE SHOPPING COMPLEX MAIN TAXI RANK, DROP OFF AND LOAD RETURN ROUTE: SAME ROUTE BACK TO SWANNEVILLE (LUSAKA) MAIN TAXI RANK

1) AOGPGP0121071 2 7	2) PHINEAS NDLAZI 6101245337084	3) 3491 DUIKER S WEDELA TAXI	TREET, WEDELA, WEST RAND, 2499
4) not available	New OL	5) 1 x 15 (Seating)	
6)		Gazette Number:	GPGWR274(NEW APPLICATIONS) (03 Apr 2017)

7.1.) Proposed List of Routes

7.1.1.) Minibus taxi-type service

- 7.1.1.1. ELANDSRAND GOLD MINE TAXI RANK (Origin), FOCHVILLE MAIN TAXI RANK (Destination) -GPWRDMWETA1913(1001HC1001HD00050429)FROM ELANDSRAND D MINE TAXI RANK, PROCEED AND TURN LEFT INTO BLYVOOR ROAD, PROCEED AND TURN LEFT INTO N12, TURN RIGHT INTO ELANDSFONTEIN/FOCHVILLE ROAD, PROCEED AND TURN RIGHT INTO KOKOSI TOWNSHIP, TURN LEFT INTO BEN SHIBURU STREET, PROCEED INTO KOKOSI TAXI RANK, DROP OFF AND LOAD, RETURN BACK INTO ELANDSFONTEIN/FOCHVILLE ROAD, PROCEED TO ZENEX GARAGE DROP OFF AND LOAD, TURN RIGHT INTO STEYN STREET, TURN LEFT INTO SKOOL STREET, PROCEED INTO FOCHVILLE MAIN TAXI RANK, DROP OFF AND LOAD AND BACK THE SAME ROUTE.
- 7.1.1.2. ELANDSRAND GOLD MINE TAXI RANK (Origin), KHUTSONG EXTENSION 3 MAIN TAXI RANK (NXUMALO STREET) (Destination) GPWRDMWETA1919(1001HC10000E00050430)FROM ELANDSRAND GOLD MINE MAIN TAXI RANK, LOAD, PROCEED AND TURN LEFT INTO BLYVOOR ROAD, AND TURN RIGHT INTO DEELKRAAL /WELDVERDIEND ROAD, PROCEEED AND TURN LEFT INTO DEELKRAAL MAIN ROAD, DROP OFF AT DEELKRAAL VILLAGE, PROCEED TO DEELKRAAL MAIN TAXI RANK, DROP OFF AND LOAD, AND RETURN BACK ONTO DEELKRAL/WELVERDIEND ROAD, PROCEED AND TURN LEFT INTO MEVERDIEND/CARLETONVILLE ROAD AND TURN LEFT INTO SEVENTEENTH AVENUE, TURN RIGHT INTO MELVERDIEND/CARLETONVILLE SOMPANNE DRIVE, TURN LEFT INTO NZWANZWA DRIVE, AND PROCEED UP TO EXT 3 TAXI RANK, DROP OFF, PROCEED TO CARLTONVILLE MAIN TAXI RANK, DROP OFF AND LOAD.

RETURN ROUTE, FROM CARLTONVILLE MAIN TAXI RANK, TURN RIGHT INTO OSMIUM STREET, TURN RIGHT INTO KAOLINE STREET, PROCEED AND TURN LEFT INTO DOLLOMITE STREET, TURN RIGHT INTO R501, TURN LEFT INTO BLYVOOR ROAD, PROCEED TO NEW VILLAGE, DROP OFF AND LOAD, PROCEED TO BLYVOOR SPAR DROP OFF AND LOAD, PROCEDD TO ELLANDSRAND MINE, DROP OFF AND LOAD AT MAIN TAXI RANK, PROCEED TO WEDELA ON WEDELA/ELANDSRAND MINE ROAD. ENTER WEDELA AT SECOND AVENUE, TURN RIGHT INTO THIRD AVENUE, TURN LEFT INTO FIRST AVENUE, ENTER THE WEDELA MAIN TAXI RANK

- 7.1.1.3. ELANDSRAND GOLD MINE TAXI RANK (Origin), CARLETONVILLE MAIN TAXI RANK (Destination) -GPWRDMWETA1903(1001HC10000M00050431)FROM ELANDSRAND TAXI RANK, LOAD, PROCEED AND TURN RIGHT INTO BLYVOOR ROAD, DROP OFF AND LOAD AT BLYVOOR SPAR, PROCEED TO NEW VILLAGE, DROP OFF AND LOAD, PROCEED AND PASS BLYVOOR LAERSKOOL AND POST OFFICE, TURN RIGHT INTO R501 TURN LEFT INTO DOLOMITE STREET, TURN RIGHT INTO KAOLIN STREET, TURN LEFT AT OLD OK STORE, TURN RIGHT INTO ONYX DRIVE, PROCEED AND TURN RIGHT INTO CARLTONVILLE MAIN TAXI RANK, DROP OFF AND LOAD AND BACK THE SAME ROUTE.
- 7.1.1.4. WEDELA MAIN TAXI RANK (Origin), CARLETONVILLE MAIN TAXI RANK (Destination) -GPWRDMWETA1902(10000B10000M00050432)FROM WEDELA MAIN TAXI RANK, LOAD PROCEED TO ELANDSRAND, TURN RIGHT INTO BLYVOOR ROAD, DROP OFF AND LOAD, PROCEED PASS BLYVOOR MINES, TURN RIGHT INTO R501 TURN LEFT INTO DOLOMITE STREET, TURN RIGHT INTO KAOLIN STREET, TURN LEFT AT OLD OK STORE, TURN RIGHT INTO ONYX DRIVE, TURN RIGHT INTO CARLTONVILLE MAIN TAXI RANK, DROP OFF AND LOAD AND BACK THE SAME ROUTE
- 7.1.1.5. WEDELA MAIN TAXI RANK (Origin), FOCHVILLE MAIN TAXI RANK (Destination) -GPWRDMWETA1912(10000B1001HD00050433)FROM WEDELA MAIN TAXI RANK, LOAD, PROCEED PASS EXT-3, PROCEED AND TURN LEFT INTO BLYVOOR ROAD, TURN LEFT INTO N12, PROCEED AND TURN RIGHT INTO ELANDSFONTEIN, FOCHVILLE ROAD, PROCEED AND TURN RIGHT INTO KOKOSI TOWNSHIP, TURN LEFT INTO BEN SHIBURU STREET AND PROCEED TO KOKOSI TAXI RANK, DROP OFF, TURN BACK INTO ELANDSFONTEIN AND FOCHVILLE ROAD, PROCEED TO ZENEX GARAGE, DROP OFF AND LOAD, TURN RIGHT INTO STEYN STREET, TURN LEFT INTO SKOOL STREET, PROCEED INTO FOCHVILLE MAIN TAXI RANK, DROP OFF AND LOAD.RETURN THE SAME ROUTE.

- 7.1.1.6. WEDELA MAIN TAXI RANK (Origin), CARLETONVILLE MAIN TAXI RANK (Destination) -GPWRDMWETA1914(10000B10000M00050434)FROM WEDELA MAIN TAXI RANK, LOAD, PROCEED TO SAVUKA MINE, PASS EKHAYELIHLE RESIDENCE, PROCEED AND TURN LEFT INTO R500, DROP OFF AT LESLEY WILLIAMS HOSPITAL, PROCEED INTO ANNAN ROAD, DROP OFF AT 007 SHOPPING COMPLEX, PROCEED TO CARLETON JONES HIGH SCHOOL, PROCEED AND TURN LEFT INTO ONYX DRIVE, TURN LEFT INTO CARLTONVILLE MAIN TAXI RANK, DROP OFF AND LOAD AND BACK THE SAME ROUTE ALSO ALTERNATIVE TO ROUTE: GPWRDMWETA1902
- 7.1.1.7. WEDELA MAIN TAXI RANK (Origin), WESTERN DEEP LEVEL MINE TAXI RANK (Destination) -GPWRDMWETA1904(10000B1001HE00050435)FROM WEDELA MAIN TAXI RANK, LOAD, PROCEED TO WESTERN DEEP LEVELS; MPONENG MINE AND SAVUKA MINE, DROP OFF AND LOAD, PROCEED TO EKHAYELIHLE SETTLEMENT, DROP OFF AND LOAD, PROCEED TO TAUTONA MINE DROP OFF AND LOAD.RETURN THE SAME ROUTE.

1) AOGPGP0121074 2) AJT MOSITO 8109235818086 2	3) 37 KOBIE STREET, KRUGERSDORP, KRUGERSDORP, 1739 MUNSIEVILLE TAXI ASSOCIATION
4) not available New OL6)	5) 1 x 15 (Seating) Gazette Number: GPGWR274(NEW APPLICATIONS) (03 Apr 2017)

- 7.1.) Proposed List of Routes
- 7.1.1.) Minibus taxi-type service
- 7.1.1.1. KRUGERSDORP STATION MAIN TAXI RANK (Origin), RANDFONTEIN STATION MAIN TAXI RANK (Destination) -GPWRDMMTA1402(1000CE1001G110050515)FROM KRUGERDORP STATION MAIN TAXI RANK, LOAD, TURN LEFT INTO GEORGE NORTON STREET, TURN RIGHT INTO MONUMENT STREET, TURN RIGHT INTO MAIN REEF ROAD, PROCEED AND TURN RIGHT INTO STATION STREET AT HOMELAKE STATION, PROCEED ALONG STATION STREET UNTIL YOU TURN RIGHT INTO SUTHERLAND STREET. PROCEED TO RANDFONTEIN STATION MAIN TAXI RANK, DROP OFF AND LOAD. RETURN THE SAME ROUTE FIRST PICK UP FROM EXCEL GARAGE ALONG THE R28 ON FORWARD TRIP, ON RETURN TRIP FIRST PICK FROM ROAD HOUSE ON MAIN REEF ROAD.
- 7.1.1.2. KRUGERSDORP STATION MAIN TAXI RANK (Origin), LENASIA STATION MAIN TAXI RANK (Destination) -GPWRDMMTA1406(1000CE1001HJ10050516)FROM KRUGERSDORP MAIN STATION TAXI RANK, LOAD, TURN RIGHT INTO MARKET STREET, PROCEED AND TURN RIGHT INTO LUIPARD STREET, TURN RIGHT INTO K14, TURN LEFT INTO M14, PROCEED AND TURN RIGHT INTO R558, PROCEED AND TURN RIGHT INTO IMPALA ROAD, PROCEED AND CROSS THE RAILWAY LINE, TURN RIGHT INTO LENASIA DRIVE, TURN LEFT INTO RAIWAY STREET, TURN LEFT INTO ROSE STREET AND ENTER LENASIA STATION MAIN TAXI RANK, DROP OFF AND LOAD.

RETURN THE SAME ROUTE. NO PICK-UPS AND DROP-OFFS

7.1.1.3. KRUGERSDORP STATION MAIN TAXI RANK (Origin), PARK CITY MAIN TAXI RANK (Johannesburg) (Destination) -GPWRDMMTA1404(1001GA1000Z710050517)FROM KRUGERSDORP STATION MAIN TAXI RANK, LOAD, TURN RIGHT INTO GEORGE NORTON STREET, TURN RIGHT INTO MARKET STREET, TURN RIGHT INTO LUIPAARD STREET, PROCEED TO COMMISSIONER STREET, TURN LEFT INTO BARRAT ROAD, TURN RIGHT INTO ONDEKKERS ROAD, PROCEED AND JOIN SMITH STREET IN BRAAMFONTEIN, TURN RIGHT INTO HARRISON STREET, TURN LEFT INTO DEVILLIERS STREET PROCEED AND TURN LEFT INTO WANDERERS STREET AND TURN LEFT AGAIN INTO JOHANNESBURG PARK CITY MAIN TAXI RANK, DROP OFF AND LOAD. RETURN:

FROM PARK CITY RANK TURN RIGHT INTO RISSIK, TURN LEFT INTO WOLMARANS, PROCEED AND JOIN ODERKKERS AND FROM THERE JOIN THE SAME ROUTE AS FOLLOWED TO JHB, BACK TO KRUGERSDORP MAIN STATION.

PICK UP ONLY AFTER CROSSING NORTON STREET IN ROODEPOORT. NO PICK-UPS ON FORWARD TRIP.

7.1.1.4. KRUGERSDORP STATION MAIN TAXI RANK (Origin), WESTGATE SHOPPING MALL MAIN TAXI RANK (Destination) - GPWRDMMTA1412(1000CE1001GC10050518)FROM KRUGERSDORP STATION MAIN TAXI RANK, LOAD, TURN RIGHT INTO GEORGE NORTON STREET, TURN RIGHT INTO MARKET STREET, TURN RIGHT INTO LUIPAARD STREET, PROCEED TO COMMISSIONER STREET, TURN LEFT INTO BARRAT ROAD, TURN RIGHT INTO ONDEKKERS ROAD, PROCEED AND TURN RIGHT INTO BONNY-DOONE STREET, PROCEED ALONG RAILWAY

LINE, TURN LEFT INTO THE WESTGATE MALL MAIN TAXI RANK, DROP OFF AND LOAD.

RETURN USING SAME ROUTE BACK TO KRUGERSDORP.

7.1.1.5. KRUGERSDORP STATION MAIN TAXI RANK (Origin), BOSMONT STATION TAXI RANK IN PRETORIA (Destination) -GPWRDMMTS1401(1000CE1001HP00050519)FROM KRUGERSDORP STATION MAIN TAXI RANK, LOAD, TURN RIGHT AND ENTER MARKET STREET, PROCEED AND TURN LEFT INTO PARDEKRAAL ROAD, PROCEED INTO R28, PROCEED AND JOIN N14, PROCEED UNTIL YOU ENTER BEN SCHOEMAN STREET, ENTER PRETORIA AT C-MAXIMUM PRISON ON POTGIETER STREET, TURN RIGHT INTO JACOB MAREE STREET, ENTER BOSMAN STREET MAIN TAXI RANK, DROP OFF AND LOAD.

ALTENATIVELY, FROM POTGIETER STREET, TURN LEFT INTO PROES STREET, TURN LEFT INTO JERUSALEM STREET AND PROCEED TO MARABASTAD TAXI RANK, OFFLOAD ONLY AND RETURN BACK TO BOSMONT STATION MAIN TAXI RANK. LOAD

RETURN BACK THE SAME ROUTE TO KRUGERSDORP STATION MAIN TAXI RANK

7.1.1.6. MUNSIEVILLE POLICE STATION MAIN TAXI RANK (Origin), WITPOORTJIE STATION MAIN TAXI RANK (Destination) - GPWRDMMTA1408(1001HK1001HO00050520)FROM MUNSIEVILLE POLICE STATION MAIN TAXI RANK, LOAD TURN LEFT INTO MOGOPANE STREET, PROCEED AND TURN LEFT INTO ROBERTBROOM DRIVE, TURN LEFT INTO CECIL KNIGHT STREET, TURN LEFT AND JOIN VILJOEN STREET, PROCEED TO VOORTREKKER DRIVE, PASS SILVER FIELD SHOPPING CENTER, TURN LEFT INTO THE WITPOORTJIE STATION. DROP OFF AND LOAD.

RETURN USING THE SAME ROUTE BACK TO MUNSIEVILLE

- 7.1.1.7. MUNSIEVILLE POLICE STATION MAIN TAXI RANK (Origin), DELPORT TRAFFIC DEPARTMENT (Destination) -GPWRDMMTA1410(1001HK1001HN00050521)FROM MUNSIEVILLE POLICE STATION MAIN TAXI RANK, LOAD, TURN LEFT INTO MOKGATLE STREET, TURN LEFT INTO GOPANE STREET, TURN RIGHT INTO ROBERTBROOM DRIVE, TURN LEFT INTO MOORKROFT ROAD, TURN RIGHT INTO RUSTERNBURG ROAD, PROCEED AND TURN RIGHT INTO WHEELER STREET, TURN RIGHT TOWARDS DELPORT TRAFFIC DEPARTMENT, MAKE A U-TURN, DROP OFF AND PICK UP AND RETURN USING THE SAME ROUTE.
- 7.1.1.8. MUNSIEVILLE POLICE STATION MAIN TAXI RANK (Origin), MAGALIESBURG BP GARAGE TEMPORARY ALLOCATED TAXI RANK (Destination) - GPWRDMMTA1411(1001HK1001HL00050522)FROM MUNSIEVILLE POLICE STATION MAIN TAXI RANK, LOAD, TURN LEFT INTO MOKGATLE STREET, TURN LEFT INTO GOPANE STREET, TURN RIGHT INTO ROBERTBROOM DRIVE, PROCEED TO T-JUNCTION AND TURN RIGHT INTO RUSTERNBURG ROAD, PROCEED INTO MAGALIESBURG BP GARAGE TEMPORARY ALLOCATED TAXI RANK, DROP OFF AND LOAD. RETURN USING THE SAME ROUTE.
- 7.1.1.9. MUNSIEVILLE POLICE STATION MAIN TAXI RANK (Origin), LERATONG HOSPITAL MAIN TAXI RANK (Destination) -GPWRDMMTA1405(1001HK1001FB00050523)FROM MUNSIEVILLE POLICE STATION TAXI RANK, LOAD, TURN LEFT INTO MOKGATLE STREET, TURN LEFT INTO GOPANE STREET, TURN LEFT INTO ROBERTBROOM DRIVE, TURN RIGHT INTO STERKFONTEIN ROAD, TURN LEFT INTO PRESIDENT STREET, TURN RIGHT INTO KRUGER STREET, TURN LEFT INTO COMMISSIONER STREET, PROCEED STRAIGHT AND JOIN MAIN REEF ROAD, TURN RIGHT INTO LUISHAM STREET, PROCEED AND JOIN ADCOCK ROAD, PROCEED AND TURN RIGHT INTO LERATONG HOSPITAL MAIN TAXI RANK, DROP OFF AND LOAD.

RETURN THE SAME ROUTE. NO PICK UPS NO DROP OFFS.

7.1.1.1 MUNSIEVILLE POLICE STATION MAIN TAXI RANK (Origin), KRUGERSDORP STATION MAIN TAXI RANK (Destination) - GPWRDMMTA1409(1001HK1000CE00050524)FROM MUNSINVILLE POLICE STATION MAIN TAXI RANK, TURN LEFT INTO MOKGATLE STREET, TURN LEFT INTO GOPANE STREET, TURN LEFT INTO ROBERTBROOM DRIVE, TURN RIGHT INTO STERKFONTEIN ROAD, TURN LEFT INTO FOUNTEIN STREET, TURN LEFT INTO PRETORIA STREET MAIN RANK, DROP OFF, PROCEED AND TURN RIGHT INTO KRUGER STREET, PROCEED TO KRUGERSDORP STATION TAXI RANK, DROP OFF AND LOAD.

ALTENATIVELY: TURN RIGHT INTO VAN RIEBEEK STREET, TURN LEFT INTO COMMISSIONER STREET, TURN RIGHT INTO MUNSIE AVENUE, TURN LEFT INTO LUIPARD STREET, TURN RIGHT INTO KRUGER STREET AND PROCEED TO KRUGERSDORP STATION MAIN TAXI RANK, DROP OFF AND LOAD

RETURN ON THE SAME ROUTE PICK UP AND DROP OFF ALL THE WAY.

 AOGPGP0121080 2) T.D THOLWANA 6110085701085 8 4) not available New OL 6) 	 3) P.O.BOX 6980, OBERHOLZER, CARLTONVILLE, 2499 CARLETONVILLE UNITED TAXI ASSOCIATION 5) 1 x 15 (Seating) Gazette Number: GPGWR274(NEW APPLICATIONS) (03 Apr 2017)

7.1.) Proposed List of Routes

7.1.1.) Minibus taxi-type service

7.1.1.1. CARLETONVILLE MAIN TAXI RANK (Origin), WELVERDIEND MAIN TAXI RANK (on 10th Avenue) (Destination) -GPWRDMCUTA0304(10000M10000100049945)FROM CARLETONVILLE MAIN TAXI RANK, TURN RIGHT INTO ONYX DRIVE, TURN LEFT INTO ANNAN ROAD, AND TURN LEFT INTO STATION STREET. PROCEED INTO OBERHOLZER MAIN TAXI RANK PICKUP ONLY, AND PROCEED PASS FRIENDLY SUPERMARKET, PROCEED INTO R501, PROCEED PASS WELVERDIEND POLICE STATION, OFFLOAD AND PICK UP, MAKE A U-TURN AT POLICE STATION AND REJOIN R501, TURN LEFT AND CROSS RAIL-LINE INTO 17TH AVENUE, TURN LEFT INTO 10TH AVENUE, TURN RIGHT INTO WELVERDIEND MAIN TAXI RANK AND

RETURN USING SAME ROUTE

7.1.1.2. CARLETONVILLE MAIN TAXI RANK (Origin), EAST DRIEFONTEIN MINE TAXI RANK (Driefontein) (Destination) -GPWRDMCUTA0321(10000M10000P00049946)FROM CARLETONVILLE MAIN TAXI RANK,TURN RIGHT INTO ONYX DRIVE, PROCEED INTO AGATE STREET, TURN RIGHT INTO AGNEW ROAD, TURN LEFT INTO N12, PROCEED TO CEMENTATION, DROP OFF, PROCEED AND TURN RIGHT INTO LEEUWPOORT DRIVE, TURN RIGHT INTO EAST DRIEFONTEIN MINE TAXI RANK AND

BACK THE SAME ROUTE.

- 7.1.1.3. CARLETONVILLE MAIN TAXI RANK (Origin), WESTDRIEFONTEIN MINE TAXI RANK (Westdriefontein) (Destination) -GPWRDMCUTA0322(10000M10000Q00049947)FROM CARLETONVILLE MAIN TAXI RANK, TURN RIGHT INTO ONYX DRIVE, PROCEED INTO AGATE STREET, TURN RIGHT INTO AGNEW ROAD, TURN LEFT INTO N12, TURN RIGHT INTO PRIVATE ROAD, DROP OFF AT MARRIED COUTERS, PROCEED TO NO. 4 MINE TAXI RANK, DROP OFF AND PICK UP, RETURN THE SAME ROUTE
- 7.1.1.4. CARLETONVILLE MAIN TAXI RANK (Origin), KHUTSONG EXTENSION 3 MAIN TAXI RANK (NXUMALO STREET) (Destination) - GPWRDMCUTA0331(10000M10000E00049948)FROM CARLTONVILLE MAIN TAXI RANK, LOAD, TURN RIGHT INTO ONYX DRIVE, TURN LEFT ANNAN ROAD, TURN LEFT INTO SOUTH STREET, TURN RIGHT INTO ADA STREET, PROCEED AND TURN LEFT INTO WELVERDIEND ROAD, TURN LEFT INTO KHUTSONG SOUTH MAIN TAXI RANK. DROP AND PICK UP, TURN RIGHT INTO SOMPANO STREET, PROCEED AND TURN LEFT INTO MOFOBE STREET, TURN LEFT INTO NXUMALO DRIVE, PROCEED AND TURN RIGHT INTO NZWANZWA DRIVE, TURN LEFT INTO NXUMALO DRIVE, PROCEED INTO KHUTSONG MAIN TAXI RANK ON NXUMALO STREET, DROP OFF AND LOAD,

RETURN THE SAME ROUTE

- 7.1.1.5. CARLETONVILLE MAIN TAXI RANK (Origin), Khutsong South Taxi Rank (Khutsong South) (Destination) -GPWRDMCUTA0303A(10000M10000800049949)FROM CARLTONVILLE MAIN TAXI RANK, LOAD, TURN RIGHT INTO ONYX DRIVE, TURN LEFT INTO ANNAN ROAD, PROCEED AND TURN LEFT INTO SOUTH STREET, TURN RIGHT INTO ADA STREET, PROCEED AND TURN RIGHT INTO OBERHOLZER MAIN TAXI RANK, LOAD AND PROCEED PASS TRAFFIC DEPARTMENT AND JOIN R500, TURN LEFT INTO WELVERDIEND ROAD AND PROCEED TO WATERSEDGE GARAGE, DROP OFF, PROCEED TO LIVING GOLD, DROP OFF AND LOAD, PROCEED AND TURN LEFT INTO KHUTSONG SOUTH MAIN TAXI RANK,DROP OFF AND LOAD ALTERNATE TO ROUTE GPWRDMCUTA0303
- 7.1.1.6. CARLETONVILLE MAIN TAXI RANK (Origin), MPONENG MINE TAXI RANK (Western Deep levels South) (Destination) -GPWRDMCUTA0324(10000M1001EZ00049950)FROM CARLTONVILLE MAIN TAXI RANK, TURN RIGHT INTO ONYX DRIVE, TURN RIGHT INTO ANNAN ROAD, PROCEED INTO R500, PROCEED TO WALMASERU SETTLEMENT, DROP OFF AND PICK UP, TURN RIGHT INTO PRIVATE ROAD AND PROCEED TO MPONENG MINE TAXI RANK AND

RETURN THE SAME ROUTE

7.1.1.7. CARLETONVILLE MAIN TAXI RANK (Origin), DEPAN FARMS AND BRANDVLEI FARMS (Destination) -GPWRDMCUTA0329(10000M1001F100049951)FROM CARLTONVILLE MAIN TAXI RANK, TURN RIGHT ONXY DRIVE, TURN RIGHT INTO ANNAN ROAD, PROCEED INTO STATION STREET, TURN LEFT INTO VAN ZYL STREET, LOAD, TURN LEFT INTO ADA ROAD, PROCEED INTO R500, PROCEED TO DEPAN FARMS, DROP OFF AND LOAD, PROCEED PASS FOURWAY STOP, TURN RIGHT INTO KRUGERSDORP ROAD, PROCEED TO BRANDTVLEI, DROP OFF AND PICK UP AT BRANDTVLEI GARAGE, MAKE A U-TURN AND RETURN BACK THE SAME ROUTE 7.1.1.8. CARLETONVILLE MAIN TAXI RANK (Origin), NEW INDUSTRIAL (HAWLAGE STREET TAXI RANK) (Destination) -GPWRDMCUTA0333(10000M1001EX00049952)FROM CARLTONVILLE MAIN TAXI RANK,TURN RIGHT INTO ONYX DRIVE, PROCEED INTO ARGATE STREET, TURN RIGHT INTO AGNEW ROAD, PROCEED ACROSS RAILWAY LINE, TURN LEFT INTO HAWLAGE STREET, PROCEED AND ENTER INTO INDUSTRIA AREA HAWLAGE STREET TAXI RANK,

RETURN THE SAME ROUTE

7.1.1.9. KHUTSONG EXTENSION 3 MAIN TAXI RANK (NXUMALO STREET) (Origin), WELVERDIEND MAIN TAXI RANK (on 10th Avenue) (Destination) - GPWRDMCUTA0336(10000E10000100049953)FROM KHUTSONG MAIN TAXI RANK ON NXUMALO STREET, TURN LEFT INTO NZWANZWA DRIVE, PROCEED AND TURN RIGHT INTO SOMPANE DRIVE, PROCEED AND TURN RIGHT INTO WEVERDIEND ROAD, DROP OFF AND LOAD, PROCEED AND TURN LEFT INTO SEVENTEETH AVENUE, TURN RIGHT INTO TENTH AVENUE, PROCEED AND ENTER THE WELVERDIEND MAIN TAXI RANK ON 10TH AVENUE,

RETURN BACK THE SAME ROUTE

7.1.1.1 KHUTSONG EXTENSION 3 MAIN TAXI RANK (NXUMALO STREET) (Origin), Carletonville Taxi Rank (EXT 7& 9) (Destination) - GPWRDMCUTA0334(10000E1001EW00049954)FROM KHUTSONG MAIN TAXI RANK ON NXUMALO STREET, TURN LEFT INTO NZWANZWA DRIVE, PROCEED AND TURN RIGHT INTO SOMPANE DRIVE, TURN LEFT INTO WELVERDIEND ROAD, PROCEED AND TURN RIGHT INTO R500, PROCEED AND TURN LEFT AFTER THE BRIDGE INTO STATION STREET, PROCEED AND TURN LEFT INTO PAUL KRUGER STREET, TURN RIGHT INTO ONYX DRIVE, TURN RIGHT INTO CORRONATION STREET, TURN LEFT INTO BLOUBERG STREET, DROP OFF AND PICK UP ALL THE WAY

AND RETURN ALONG THE SAME ROUTE

7.1.1.1 KHUTSONG EXTENSION 3 MAIN TAXI RANK (NXUMALO STREET) (Origin), Carletonville Taxi Rank (EXT 7& 9) (Destination) - GPWRDMCUTA0335(10000E1001EW00049955)FROM KHUTSONG MAIN TAXI RANK ON NXUMALO STREET, TURN LEFT INTO NZWANZWA DRIVE, PROCEED AND TURN RIGHT INTO SOMPANE DRIVE, TURN LEFT INTO WELVERDIEND ROAD, PROCEED AND TURN RIGHT INTO R500, PROCEED AND TURN LEFT AFTER THE BRIDGE INTO STATION STREET, PROCEED AND TURN LEFT INTO PAUL KRUGER STREET, TURN RIGHT INTO ONYX DRIVE, TURN RIGHT INTO CORRONATION STREET, TURN LEFT INTO BLOUBERG STREET, DROP OFF, PICK UP ALL THE WAY

ON RETURN DROP OFF AND PICK UP AT CHECKER'S STORE

AND RETURN ALONG THE SAME ROUTE

7.1.1.1 CARLETONVILLE MAIN TAXI RANK (Origin), HARMONY GOLD MINE TAXI RANK (Destination) -GPWRDMCUTA0337(10000M1001EY00049956)FROM THE CARLETONVILLE MAIN TAXI RANK, TURN LEFT INTO ONYX DRIVE. PROCEED TO CHECKERS, DROP OFF AND LOAD, PROCEED AND TURN RIGHT INTO N12 / R29, PROCEED AND TURN LEFT INTO HARMONEY DRIVE, PROCEED INTO HARMONY MINE NO.1 TAXI RANK, DROP OFF AND PICK UP, RETURN TO HARMONY DRIVE AND PROCEED TO HARMONY MINE NO. 3 TAXI RANK DROP AND PICK UP,

RETURN THE SAME ROUTE

7.1.1.1 CARLETONVILLE MAIN TAXI RANK (Origin), KHUTSONG EXTENSION 3 MAIN TAXI RANK (NXUMALO STREET) (Destination) - GPWRDMCUTA0303(10000M10000E00049932)FROM CARLETONVILLE MAIN TAXI RANK)TURN RIGHT INTO ONYX DRIVE, PROCEED INTO AGATE STR, TURN RIGHT INTO AGNEW ROAD, TURN LEFT INTO N12 TO JOHANNESBURG, TURN RIGHT INTO R558, TURN LEFT AND PROCEED ACROSS RAILWAY LINE INTO LENASIA DRIVE, ENTER LENASIA MAIN TAXI RANK DROP OFF AND PROCEED INTO NERVANE DRIVE, TURN RIGHT INTO N12, TURN LEFT INTO SOUTH GATE SHOPPING MALL MAIN TAXI RANK, DROP OFF ONLY, RETURN TO N12, PROCEED AND TURN LEFT INTO RISSIK STREET, PROCEED AND TURN RIGHT INTO DE VILLIERS STR... PROCEED AND TURN LEFT INTO WANDERES STREET, PROCEED AND TURN LEFT INTO PARK CITY MAIN TAXI RANK DROP OFF LOAD

AND BACK SAME ROUTE.

7.1.1.1 CARLETONVILLE MAIN TAXI RANK (Origin), Deelkraal Mine Taxi Rank (Deelkraal) (Destination) -GPWRDMCUTA0319(10000M10000700049935)FROM CARLETONVILLE MAIN TAXI RANK, TURN LEFT INTO ONYX DRIVE. PROCEED AND TURN RIGHT INTO N12/ R29, TURN LEFT INTO WELVERDIEND / EANDSRAND DRIVE, PROCEED AND TURN RIGHT INTO DEELKRAAL DRIVE, PROCEED AND TURN LEFT INTO DEELKRAAL VILLAGE, DROP OFF AND PICK UP AND PROCEED INTO DEELKRAAL MINE MAIN TAXI RANK DROP PICKUP

AND BACK SAME ROUTE.

7.1.1.1 CARLETONVILLE MAIN TAXI RANK (Origin), Blyvoor Mine Taxi Rank (Blyvoor Rank) (Destination) -GPWRDMCUTA0305(10000M10000C00049937)FROM CARLETONVILLE MAIN TAXI RANK, TURN LEFT, INTO ONYX DRIVE, PROCEED, TURN LEFT INTO DOLOMITE DRIVE, PROCEED AND TURN RIGHT INTO N12 / R 29, TURN LEFT INTO BLYVOOR DRIVE, TURN LEFT INTO BLYVOOR VILLAGE MAIN TAXI RANK, DROP OFF AND PICKUP, PROCEED TO NEW VILLAGE SETTLEMENT, TURN RIGHT INTO VALHALLA STREET DROP OFF AND PICK UP, PROCEED INTO 40TH AVE, PROCEED AND CURVE INTO 35TH AVENUE, PROCEED INTO NO. 2 AND NO. 3 MINE TAXI RANK DROP OFF PICKUP

AND BACK SAME ROUTE.

7.1.1.1 CARLETONVILLE MAIN TAXI RANK (Origin), Tshwane Main Taxi Rank (Bloed Street) (Destination) -GPWRDMCUTA0345(10000M1001EV10049938)FROM CARLETONVILLE MAIN TAXI RANK, TURN RIGHT INTO ONYX DRIVE, TURN LEFT INTO ANNAN ROAD, TURN LEFT INTO STATION STREET, TURN LEFT INTO TARLTON, PROCEED INTO R500 PASS TRAFFIC DEPARTMENT, PASS DE PAN SETTLEMENT, TURN RIGHT INTO N14, TURN RIGHT AT THE T-JUNCTION INTO HEKPOORT/KRUGERSDORP ROAD, TURN LEFT TO REJOIN N14, TURN LEFT AT 4 WAY- STOP AT MULDERSDRIFT GARAGE, DROP OFF ONLY PROCEED AND TURN LEFT INTO CENTURION MAIN TAXI RANK, DROP OFF ONLY, PROCEED INTO R28 AND ENTER BOSMAN STREET TURN RIGHT INTO SOUTHPANSBERG STREET AND ENTER BLOED STREET MAIN TAXI RANK DROP OFF,

RETURN: TURN LEFT INTO SCHUBBAT STREET, PROCEED TO R28, PROCEED AND RETURN BACK THE SAME ROUTE

7.1.1.1 CARLETONVILLE MAIN TAXI RANK (Origin), Baragwanath Hospital Main Taxi Rank (old Potchefstroom Road) (Destination) - GPWRDMCUTA0312(10000M10008210049939)FROM CARLETONVILLE MAIN TAXI RANK, TURN RIGHT INTO ONYX DRIVE, PROCEED INTO AGATE STREET, TURN RIGHT INTO AGNEW ROAD, TURN LEFT INTO N12 TO JOHANNESBURG, TURN LEFT INTO R68, TURN RIGHT INTO OLD POTCH RD (SOWETO), PROCEED PASS MOROKA POLICE STATION INTO BARAGWANATH HOSPITAL MAIN TAXI RANK, DROP OFF AND LOAD

AND BACK SAME ROUTE.

7.1.1.1 CARLETONVILLE MAIN TAXI RANK (Origin), Leratong Hospital Main Taxi Rank (Destination) -GPWRDMCUTA0315(10000M1000CO10049941)FROM CARLETONVILLE MAIN TAXI RANK, TURN RIGHT INTO ONYX DRIVE. PROCEED INTO AGATE STREET. TURN RIGHT INTO AGNEW ROAD, TURN LEFT INTO N12 TO JOHANNESBURG, TURN LEFT INTO R28, PROCEED PASS RANDFONTEIN INTO MAIN REEF ROAD TO KRUGERSDORP, TURN LEFT INTO MONUMENT ROAD, PROCEED INTO KRUGER STREET, TURN LEFT INTO LUIPAARD MAIN TAXI RANK DROP OFF ONLY AND PROCEED LEFT INTO PRETORIA STREET, PROCEED INTO KRUGERSDORP MAIN TAXI RANK, DROP OFF ONLY, PROCEED AND TURN RIGHT INTO R558, PROCEED INTO ADCOCK ROAD, PROCEED INTO LERATONG HOSPITAL MAIN TAXI RANK DROP AND LOAD,

BACK THE SAME ROUTE

7.1.1.1 CARLETONVILLE MAIN TAXI RANK (Origin), WESTONARIA MAIN TAXI RANK (DAVIES STREET) (Destination) -GPWRDMCUTA0338(10000M1000VO10049942)FROM CARLETONVILLE MAIN TAXI RANK, TURN RIGHT INTO ONYX DRIVE, PROCEED INTO AGATE STREET. TURN RIGHT INTO AGNEW ROAD, TURN LEFT INTO N12, PROCEED AND TURN RIGHT INTO BLIGNAUT LAAN, PROCEED INTO VAN REEBECK STREET, TURN LEFT INTO DAVIE STREET, PROCEED AND ENTER THE WESTONARIA MAIN TAXI RANK,

RETURN THE SAME ROUTE

7.1.1.2 CARLETONVILLE MAIN TAXI RANK (Origin), COROBRICKOR MAIN TAXI RANK (Destination) -GPWRDMCUTA0328(10000M1001F000049944)FROM CARLETONVILLE MAIN TAXI RANK, TURN RIGHT INTO ONYX DRIVE, PROCEED INTO AGATE STREET. TURN RIGHT INTO AGNEW ROAD, TURN LEFT INTO N12, PROCEED TO CEMENTATION, DROP OFF ONLY, PROCEED AND TURN RIGHT INTO LEEUWPOORT DRIVE, PROCEED TO LEEUWPOORT SQUATERS CAMP, PROCEED TO LEEUWPOORT MAIN TAXI RANK, DROP-PICKUP, AND REJOIN LEEUWPOORT DR. TURN RIGHT INTO N12, TURN LEFT INTO COROBRICKOR MAIN TAXI RANK

AND BACK THE SAME ROUTE

7.1.1.2 CARLETONVILLE MAIN TAXI RANK (Origin), JOHANNESBURG PARK CITY MAIN TAXI RANK (Destination) -GPWRDM(CUTA)0313(10000M1001S010119737)FROM CARLETONVILLE MAIN TAXI RANK)TURN RIGHT INTO ONYX DRIVE, PROCEED INTO AGATE STR, TURN RIGHT INTO AGNEW ROAD, TURN LEFT INTO N12 TO JOHANNESBURG, TURN RIGHT INTO R558, TURN LEFT AND PROCEED ACROSS RAILWAY LINE INTO LENASIA DRIVE, ENTER LENASIA MAIN TAXI RANK DROP OFF AND PROCEED INTO NERVANE DRIVE, TURN RIGHT INTO N12, TURN LEFT INTO SOUTH GATE SHOPPING MALL MAIN TAXI RANK, DROP OFF ONLY, RETURN TO N12, PROCEED AND TURN LEFT INTO RISSIK STREET, PROCEED AND TURN RIGHT INTO DE VILLIERS STR.. PROCEED AND TURN LEFT INTO WANDERES STREET, PROCEED AND TURN LEFT INTO PARK CITY MAIN TAXI RANK DROP OFF LOAD

AND BACK SAME ROUTE.

1) AOGPGP0121095	5 2) PHINEAS NDLAZI 6101245337084	3) 3491 DUIKER S	TREET, WEDELA, WEST RAND, 2499
1		WEDELA TAXI	ASSOCIATION
 4) not available 6) 	New OL	5) 1 x 15 (Seating) Gazette Number:	GPGWR274(NEW APPLICATIONS) (03 Apr 2017)

7.1.) Proposed List of Routes

7.1.1.) Minibus taxi-type service

- 7.1.1.1. WEDELA MAIN TAXI RANK (Origin), FOCHVILLE MAIN TAXI RANK (Destination) -GPWRDMWETA1912(10000B1001HD00050433)FROM WEDELA MAIN TAXI RANK, LOAD, PROCEED PASS EXT-3, PROCEED AND TURN LEFT INTO BLYVOOR ROAD, TURN LEFT INTO N12, PROCEED AND TURN RIGHT INTO ELANDSFONTEIN, FOCHVILLE ROAD, PROCEED AND TURN RIGHT INTO KOKOSI TOWNSHIP, TURN LEFT INTO BEN SHIBURU STREET AND PROCEED TO KOKOSI TAXI RANK, DROP OFF, TURN BACK INTO ELANDSFONTEIN AND FOCHVILLE ROAD, PROCEED TO ZENEX GARAGE, DROP OFF AND LOAD, TURN RIGHT INTO STEYN STREET, TURN LEFT INTO SKOOL STREET, PROCEED INTO FOCHVILLE MAIN TAXI RANK, DROP OFF AND LOAD.RETURN THE SAME ROUTE.
- 7.1.1.2. WEDELA MAIN TAXI RANK (Origin), CARLETONVILLE MAIN TAXI RANK (Destination) -GPWRDMWETA1914(10000B10000M00050434)FROM WEDELA MAIN TAXI RANK, LOAD, PROCEED TO SAVUKA MINE, PASS EKHAYELIHLE RESIDENCE, PROCEED AND TURN LEFT INTO R500, DROP OFF AT LESLEY WILLIAMS HOSPITAL, PROCEED INTO ANNAN ROAD, DROP OFF AT 007 SHOPPING COMPLEX, PROCEED TO CARLETON JONES HIGH SCHOOL, PROCEED AND TURN LEFT INTO ONYX DRIVE, TURN LEFT INTO CARLTONVILLE MAIN TAXI RANK, DROP OFF AND LOAD AND BACK THE SAME ROUTE ALSO ALTERNATIVE TO ROUTE: GPWRDMWETA1902
- 7.1.1.3. ELANDSRAND GOLD MINE TAXI RANK (Origin), FOCHVILLE MAIN TAXI RANK (Destination) -GPWRDMWETA1913(1001HC1001HD00050429)FROM ELANDSRAND D MINE TAXI RANK, PROCEED AND TURN LEFT INTO BLYVOOR ROAD, PROCEED AND TURN LEFT INTO N12, TURN RIGHT INTO ELANDSFONTEIN/FOCHVILLE ROAD, PROCEED AND TURN RIGHT INTO KOKOSI TOWNSHIP, TURN LEFT INTO BEN SHIBURU STREET, PROCEED INTO KOKOSI TAXI RANK, DROP OFF AND LOAD, RETURN BACK INTO ELANDSFONTEIN/FOCHVILLE ROAD, PROCEED TO ZENEX GARAGE DROP OFF AND LOAD, TURN RIGHT INTO STEYN STREET, TURN LEFT INTO SKOOL STREET, PROCEED INTO FOCHVILLE MAIN TAXI RANK, DROP OFF AND LOAD AND BACK THE SAME ROUTE.
- 7.1.1.4. ELANDSRAND GOLD MINE TAXI RANK (Origin), KHUTSONG EXTENSION 3 MAIN TAXI RANK (NXUMALO STREET) (Destination) GPWRDMWETA1919(1001HC10000E00050430)FROM ELANDSRAND GOLD MINE MAIN TAXI RANK, LOAD, PROCEED AND TURN LEFT INTO BLYVOOR ROAD, AND TURN RIGHT INTO DEELKRAAL /WELDVERDIEND ROAD, PROCEEED AND TURN LEFT INTO DEELKRAAL MAIN ROAD, DROP OFF AT DEELKRAAL VILLAGE, PROCEED TO DEELKRAAL MAIN TAXI RANK, DROP OFF AND LOAD, AND RETURN BACK ONTO DEELKRAL/WELVERDIEND ROAD, PROCEED AND TURN LEFT INTO MEVERDIEND/CARLETONVILLE ROAD AND TURN LEFT INTO SEVENTEENTH AVENUE, TURN RIGHT INTO 15TH AVENUE, TURN LEFT INTO SOMPANNE DRIVE, TURN LEFT INTO NZWANZWA DRIVE, AND PROCEED UP TO EXT 3 TAXI RANK, DROP OFF, PROCEED TO CARLTONVILLE MAIN TAXI RANK, DROP OFF AND LOAD.

RETURN ROUTE, FROM CARLTONVILLE MAIN TAXI RANK, TURN RIGHT INTO OSMIUM STREET, TURN RIGHT INTO KAOLINE STREET, PROCEED AND TURN LEFT INTO DOLLOMITE STREET, TURN RIGHT INTO R501, TURN LEFT INTO BLYVOOR ROAD, PROCEED TO NEW VILLAGE, DROP OFF AND LOAD, PROCEED TO BLYVOOR SPAR DROP OFF AND LOAD, PROCEDD TO ELLANDSRAND MINE, DROP OFF AND LOAD AT MAIN TAXI RANK, PROCEED TO WEDELA ON WEDELA/ELANDSRAND MINE ROAD. ENTER WEDELA AT SECOND AVENUE, TURN RIGHT INTO THIRD AVENUE, TURN LEFT INTO FIRST AVENUE, ENTER THE WEDELA MAIN TAXI RANK

- 7.1.1.5. ELANDSRAND GOLD MINE TAXI RANK (Origin), CARLETONVILLE MAIN TAXI RANK (Destination) -GPWRDMWETA1903(1001HC10000M00050431)FROM ELANDSRAND TAXI RANK, LOAD, PROCEED AND TURN RIGHT INTO BLYVOOR ROAD, DROP OFF AND LOAD AT BLYVOOR SPAR, PROCEED TO NEW VILLAGE, DROP OFF AND LOAD, PROCEED AND PASS BLYVOOR LAERSKOOL AND POST OFFICE, TURN RIGHT INTO R501 TURN LEFT INTO DOLOMITE STREET, TURN RIGHT INTO KAOLIN STREET, TURN LEFT AT OLD OK STORE, TURN RIGHT INTO ONYX DRIVE, PROCEED AND TURN RIGHT INTO CARLTONVILLE MAIN TAXI RANK, DROP OFF AND LOAD AND BACK THE SAME ROUTE.
- 7.1.1.6. WEDELA MAIN TAXI RANK (Origin), CARLETONVILLE MAIN TAXI RANK (Destination) -GPWRDMWETA1902(10000B10000M00050432)FROM WEDELA MAIN TAXI RANK, LOAD PROCEED TO ELANDSRAND, TURN RIGHT INTO BLYVOOR ROAD, DROP OFF AND LOAD, PROCEED PASS BLYVOOR MINES,

TURN RIGHT INTO R501 TURN LEFT INTO DOLOMITE STREET, TURN RIGHT INTO KAOLIN STREET, TURN LEFT AT OLD OK STORE, TURN RIGHT INTO ONYX DRIVE, TURN RIGHT INTO CARLTONVILLE MAIN TAXI RANK, DROP OFF AND LOAD AND BACK THE SAME ROUTE

7.1.1.7. WEDELA MAIN TAXI RANK (Origin), WESTERN DEEP LEVEL MINE TAXI RANK (Destination) -GPWRDMWETA1904(10000B1001HE00050435)FROM WEDELA MAIN TAXI RANK, LOAD, PROCEED TO WESTERN DEEP LEVELS; MPONENG MINE AND SAVUKA MINE, DROP OFF AND LOAD, PROCEED TO EKHAYELIHLE SETTLEMENT, DROP OFF AND LOAD, PROCEED TO TAUTONA MINE DROP OFF AND LOAD.RETURN THE SAME ROUTE.

1) AOGPGP0121095 2) DH METHULA 8911181044082 3	3) 3210 GIRRAFF STREET, WEDELA, JOHANNESBURG, 2499 WEDELA TAXI ASSOCIATION
4) not available New OL6)	5) 1 x 13 (Seating) Gazette Number: GPGWR274(NEW APPLICATIONS) (03 Apr 2017)

7.1.) Proposed List of Routes

7.1.1.) Minibus taxi-type service

- 7.1.1.1. WEDELA MAIN TAXI RANK (Origin), CARLETONVILLE MAIN TAXI RANK (Destination) -GPWRDMWETA1902(10000B10000M00050432)FROM WEDELA MAIN TAXI RANK, LOAD PROCEED TO ELANDSRAND, TURN RIGHT INTO BLYVOOR ROAD, DROP OFF AND LOAD, PROCEED PASS BLYVOOR MINES, TURN RIGHT INTO R501 TURN LEFT INTO DOLOMITE STREET, TURN RIGHT INTO KAOLIN STREET, TURN LEFT AT OLD OK STORE, TURN RIGHT INTO ONYX DRIVE, TURN RIGHT INTO CARLTONVILLE MAIN TAXI RANK, DROP OFF AND LOAD AND BACK THE SAME ROUTE
- 7.1.1.2. WEDELA MAIN TAXI RANK (Origin), FOCHVILLE MAIN TAXI RANK (Destination) -GPWRDMWETA1912(10000B1001HD00050433)FROM WEDELA MAIN TAXI RANK, LOAD, PROCEED PASS EXT-3, PROCEED AND TURN LEFT INTO BLYVOOR ROAD, TURN LEFT INTO N12, PROCEED AND TURN RIGHT INTO ELANDSFONTEIN, FOCHVILLE ROAD, PROCEED AND TURN RIGHT INTO KOKOSI TOWNSHIP, TURN LEFT INTO BEN SHIBURU STREET AND PROCEED TO KOKOSI TAXI RANK, DROP OFF, TURN BACK INTO ELANDSFONTEIN AND FOCHVILLE ROAD, PROCEED TO ZENEX GARAGE, DROP OFF AND LOAD, TURN RIGHT INTO STEYN STREET, TURN LEFT INTO SKOOL STREET, PROCEED INTO FOCHVILLE MAIN TAXI RANK, DROP OFF AND LOAD.RETURN THE SAME ROUTE.
- 7.1.1.3. ELANDSRAND GOLD MINE TAXI RANK (Origin), KHUTSONG EXTENSION 3 MAIN TAXI RANK (NXUMALO STREET) (Destination) - GPWRDMWETA1919(1001HC10000E00050430)FROM ELANDSRAND GOLD MINE MAIN TAXI RANK, LOAD, PROCEED AND TURN LEFT INTO BLYVOOR ROAD, AND TURN RIGHT INTO DEELKRAAL /WELDVERDIEND ROAD, PROCEEED AND TURN LEFT INTO DEELKRAAL MAIN ROAD, DROP - OFF AT DEELKRAAL VILLAGE, PROCEED TO DEELKRAAL MAIN TAXI RANK, DROP OFF AND LOAD, AND RETURN BACK ONTO DEELKRAL/WELVERDIEND ROAD, PROCEED AND TURN RIGHT INTO WELVERDIEND/CARLETONVILLE ROAD AND TURN LEFT INTO SEVENTEENTH AVENUE, TURN RIGHT INTO 15TH AVENUE, TURN LEFT INTO SOMPANNE DRIVE, TURN LEFT INTO NZWANZWA DRIVE, AND PROCEED UP TO EXT 3 TAXI RANK, DROP OFF, PROCEED TO CARLTONVILLE MAIN TAXI RANK, DROP OFF AND LOAD.

RETURN ROUTE, FROM CARLTONVILLE MAIN TAXI RANK, TURN RIGHT INTO OSMIUM STREET, TURN RIGHT INTO KAOLINE STREET, PROCEED AND TURN LEFT INTO DOLLOMITE STREET, TURN RIGHT INTO R501, TURN LEFT INTO BLYVOOR ROAD, PROCEED TO NEW VILLAGE, DROP OFF AND LOAD, PROCEED TO BLYVOOR SPAR DROP OFF AND LOAD, PROCEDD TO ELLANDSRAND MINE, DROP OFF AND LOAD AT MAIN TAXI RANK, PROCEED TO WEDELA ON WEDELA/ELANDSRAND MINE ROAD. ENTER WEDELA AT SECOND AVENUE, TURN RIGHT INTO THIRD AVENUE, TURN LEFT INTO FIRST AVENUE, ENTER THE WEDELA MAIN TAXI RANK

- 7.1.1.4. ELANDSRAND GOLD MINE TAXI RANK (Origin), CARLETONVILLE MAIN TAXI RANK (Destination) -GPWRDMWETA1903(1001HC10000M00050431)FROM ELANDSRAND TAXI RANK, LOAD, PROCEED AND TURN RIGHT INTO BLYVOOR ROAD, DROP OFF AND LOAD AT BLYVOOR SPAR, PROCEED TO NEW VILLAGE, DROP OFF AND LOAD, PROCEED AND PASS BLYVOOR LAERSKOOL AND POST OFFICE, TURN RIGHT INTO R501 TURN LEFT INTO DOLOMITE STREET, TURN RIGHT INTO KAOLIN STREET, TURN LEFT AT OLD OK STORE, TURN RIGHT INTO ONYX DRIVE, PROCEED AND TURN RIGHT INTO CARLTONVILLE MAIN TAXI RANK, DROP OFF AND LOAD AND BACK THE SAME ROUTE.
- 7.1.1.5. WEDELA MAIN TAXI RANK (Origin), CARLETONVILLE MAIN TAXI RANK (Destination) -GPWRDMWETA1914(10000B10000M00050434)FROM WEDELA MAIN TAXI RANK, LOAD, PROCEED TO SAVUKA MINE, PASS EKHAYELIHLE RESIDENCE, PROCEED AND TURN LEFT INTO R500, DROP OFF AT LESLEY WILLIAMS HOSPITAL, PROCEED INTO ANNAN ROAD, DROP OFF AT 007 SHOPPING COMPLEX, PROCEED TO CARLETON JONES HIGH SCHOOL, PROCEED AND TURN LEFT INTO ONYX DRIVE, TURN LEFT INTO CARLTONVILLE MAIN TAXI RANK, DROP OFF AND LOAD AND BACK THE SAME ROUTE ALSO ALTERNATIVE TO

ROUTE: GPWRDMWETA1902

- 7.1.1.6. WEDELA MAIN TAXI RANK (Origin), WESTERN DEEP LEVEL MINE TAXI RANK (Destination) -GPWRDMWETA1904(10000B1001HE00050435)FROM WEDELA MAIN TAXI RANK, LOAD, PROCEED TO WESTERN DEEP LEVELS; MPONENG MINE AND SAVUKA MINE, DROP OFF AND LOAD, PROCEED TO EKHAYELIHLE SETTLEMENT, DROP OFF AND LOAD, PROCEED TO TAUTONA MINE DROP OFF AND LOAD.RETURN THE SAME ROUTE.
- 7.1.1.7. ELANDSRAND GOLD MINE TAXI RANK (Origin), FOCHVILLE MAIN TAXI RANK (Destination) -GPWRDMWETA1913(1001HC1001HD00050429)FROM ELANDSRAND D MINE TAXI RANK, PROCEED AND TURN LEFT INTO BLYVOOR ROAD, PROCEED AND TURN LEFT INTO N12, TURN RIGHT INTO ELANDSFONTEIN/FOCHVILLE ROAD, PROCEED AND TURN RIGHT INTO KOKOSI TOWNSHIP, TURN LEFT INTO BEN SHIBURU STREET, PROCEED INTO KOKOSI TAXI RANK, DROP OFF AND LOAD, RETURN BACK INTO ELANDSFONTEIN/FOCHVILLE ROAD, PROCEED TO ZENEX GARAGE DROP OFF AND LOAD, TURN RIGHT INTO STEYN STREET, TURN LEFT INTO SKOOL STREET, PROCEED INTO FOCHVILLE MAIN TAXI RANK, DROP OFF AND LOAD AND BACK THE SAME ROUTE.

1) AOGPGP0121 5	116 2) J SEFATSE 6812255570089	3) 5470 EXT 3A, RIETFVALLEI, MOGALE CITY, 1754 KAGISO JHB BARA TRANSPORT SERVICES	
 4) not available 6) 	New OL	5) 1 x 15 (Seating) Gazette Number: GPGWR274(NEW APPLICATIONS) (03 Apr 2017)	

- 7.1.) Proposed List of Routes
- 7.1.1.) Minibus taxi-type service
- 7.1.1.1. LERATONG HOSPITAL MAIN TAXI RANK (Origin), JOHANNESBURG PARK CITY MAIN TAXI RANK (Destination) -GPWRDMKJBTS0601(1001H91001KS10053947)DEPART FROM LERATONG HOSPITAL MAIN TAXI RANK, TURN RIGHT INTO ADCOCK STREET, PROCEED TO THE INTERCECTION AND TURN LEFT INTO MAIN REEF ROAD, PROCEED PASS ROODEPOORT, PASS ROBERTSVILLE, PASS STORMHILL, PASS HIGH GATE SHOPPING CENTER, PROCEED WITH R41 PASS CRISIS, PAS FORDSBURG, PROCEDD PASS JHB CENTRAL POLICE STATION INTO MARKET STREET, TURN LEFT INTO SOUR STREET, PROCEED AND TURN RIGHT INTO BREE STREE, PROCEED AND TURN LEFT INTO RISSIK STREET, TURN RIGHT INTO DE VILLIERS STREET, TURN LEFT INTO WANDERES STREET, PROCEED INTO JHB PARK CITY MAIN TAXI RANK.

RETURN TRIP: TURN RIGHT INTO WONDERES STREET, TURN RIGHT INTO DE VILLIERS, TURN RIGHT INTO RISSKIK, PROCEED AND TURN LEFT INTO WOLMARANS STREET, PROCEED AND TURN RIGHT INTO MI SOUTH, TURN RIGHT INTO M2 WEST ROODEPORT, PROCEED INTO MAIN REEF ROAD AND TURN RIGHT INTO ADCOCK STREET AND TURN LEFT INTO LERATONG HOSPITAL MAIN TAXI RANK DURING THE TRIPS, BOTH TO AND FROM THERE ARE DROP OFFS AND LOADS.

7.1.1.2. KRUGERSDORP STATION MAIN TAXI RANK (Origin), JOHANNESBURG PARK CENTRAL TAXI RANK/JACK MINCER (Destination) - GPWRDMKJBTS0602(1000CE1001KS10053948)DEPART FROM KRUGERSDORP STATION MAIN TAXI RANK,TURN RIGHT INTO MARKET STREET, PROCEED AND TURN RIGHT INTO LUIPARD STREET, PROCEED INTO MAIN ROAD, PROCEED AND PASS LUIPARDSVLEI STATION, PROCEED AND TURN RIGHT INTO ONDERKKERS ROAD, PROCEED RIGHT UP TO BRAAMFONTEIN, PROCEED INTO SMITH STREET, TURN RIGHT INTO HARRISON, TURN LEFT INTO DEVILLIERS, TURN LEFT INTO WONDERES AND LEFT INTO JHB PARK CITY MAIN TAXI RANK. BACK THE SAME ROUTE

DURING THE TRIPS, BOTH TO AND FROM THERE ARE DROP OFFS AND PICK-UPS, UP-TO AND AFTER HENDRIEK POTGIETER.

7.1.1.3. SWANNEVILLE (LUSAKA) EXT 2&3 MAIN TAXI RANK (Origin), JOHANNESBURG PARK CITY MAIN TAXI RANK (Destination) - GPWRDMKJBTS0603(1001HF1001KS10053949)DEPART FROM SWANNEVILLE (LUSAKA) EXT 2 AND 3, TURN RIGHT INTO THIRD AVENUE, PROCEED AND TURN LEFT INTO FIRST AVENUE, PROCEED AND TURN RIGHT INTO MAIN REEF ROAD RIGHT THROUGH TO JHB, PROCEED INTO MARKET STREET AND TURN LEFT INTO SOUR STREET, TURN RIGHT INTO BREE STREET AND TURN LEFT INTO RISSIK AND LEFT INTO WANDERES, TURN LEFT INTO THE PARK CITY MAIN TAXI RANK

RETURN TRIP :

FROM JHB PARK CITY MAIN TAXI RANK, TURN RIGHT INTO WANDERERS STREET, TURN RIGHT INTO DE VILIERS, TURN RIGHT INTO RISSIK STREET, PROCEED AND TURN LEFT INTO WOLMARANS STREET, PROCEED AND TURN RIGHT INTO M1 SOUTH, PROCEED AND TURN RIGHT INTO M2 WEST, PROCEED AND TURN LEFT INTO MAIN REEF ROAD STRAIGHT RIGHT THROUGH UNTILL YOU TURN LEFT INTO FIRST AVENUE,

3

TURN RIGHT INTO THIRD AVENUE, TURN LEFT INTO THE SWANNEVILLE (LUSAKA) MAIN TAXI RANK EXT 2 AND

DURING THE TRIPS, BOTH TO AND FROM THERE ARE DROP OFFS AND PICK-UPS, UP-TO AND AFTER HIGH GATE SHOPPNG CENTER.

7.1.1.4. SWANEVILLE (LUSAKA) TEMPORARY ALLOCATED TAXI RANK AT THE BEGINNING OF SAN PIPER STREET (Origin), JOHANNESBURG PARK CITY MAIN TAXI RANK (Destination) -GPWRDMKJBTS0604(1001HF1001KS10053950)DEPART FROM SWANEVILLE(LUSAKA) TEMPORARY ALLOCATED TAXI RANK AT THE BEGINNING OF SAN PIPER STREET,PROCEED AND TURN RIGHT INTO GEBA STREET, PROCEED AND TURN RIGHT INTO MAIN REEF ROAD RIGHT THROUGH TO JHB, PROCEED INTO MARKET STREET AND TURN LEFT INTO SAUER STREET, TURN RIGHT INTO BREE STREET AND TURN LEFT INTO RISSIK, TURN RIGHT INTO DE VILLIERS AND LEFT INTO WANDERES, TURN LEFT INTO THE PARK CITY MAIN TAXI RANK

RETURN TRIP :

FROM JHB PARK CITY MAIN TAXI RANK, TURN RIGHT INTO WANDERERS STREET, TURN RIGHT INTO DE VILIERS, TURN RIGHT INTO RISSIK STREET, PROCEED AND TURN LEFT INTO WOLMARANS STREET, PROCEED AND TURN RIGHT INTO M1 SOUTH, PROCEED AND TURN RIGHT INTO M2 WEST, PROCEED AND TURN LEFT INTO MAIN REEF ROAD STRAIGHT RIGHT THROUGH UNTILL YOU TURN LEFT INTO GEBA STREET, TURN LEFT INTO SAN PIPER STREET,PROCEED TO SWANEVILLE (LUSAKA) TEMPORARY ALLOCATED TAXI RANK AT THE BEGINNING OF SAN PIPER STREET.

DURING THE TRIPS, BOTH TO AND FROM THERE ARE DROP OFFS AND PICK-UPS, UP-TO HIGHGATE AND AFTER HIGHGATE ON RETURN TRIPS.

7.1.1.5. LERATONG HOSPITAL MAIN TAXI RANK (Origin), BARAGWANATH MAIN TAXI RANK (JOHANNESBURG) (Destination) - GPWRDMKJBTS0605(1001FB1001GE10053951)DEPART FROM LERATONG HOSPITAL MAIN TAXI RANK, TURN RIGHT INTO ADCOCK ROAD, PROCEED INTO IMPALA ROAD RIGHT THROUGH UP TO PROTEA GLEN, TURN LEFT BOULEVARD ROAD, PROCEED TO MDLALOSE ROAD, TURN RIGHT INTO NDABA STREET, TURN LEFT INTO M68, PROCEED RIGHT THROUGH UP TO BARAGWANATH HOSPTAL MAIN TAXI RANK. RETURN USING SAME ROUTE DURING THE TRIPS TO BARAGWANATH HOSPITAL MAIN TAXI RANK THERE IS ONLY OFFLOADING AND

DURING THE TRIPS TO BARAGWANATH HOSPITAL MAIN TAXI RANK THERE IS ONLY OFFLOADING AND PICK-UPS ON RETURN TRIPS ONLY.

7.1.1.6. SWANEVILLE (LUSAKA) TEMPORARY ALLOCATED TAXI RANK AT THE BEGINNING OF SAN PIPER STREET (Origin), BARAGWANATH MAIN TAXI RANK (JOHANNESBURG) (Destination) -GPWRDMKJBTS0606(1001HF1001GE10053952)DEPART FROM SWANNEVILLE (LUSAKA) TEMPORARY ALLOCATED TAXI RANK AT THE BEGINNING OF SAN PIPER STREET, PROCEED AND TURN RIGHT INTO MAIN REEF ROAD, PRCEED AND TURN LEFT INTO IMPALA ROAD RIGHT THROUGH UP TO PROTEA GLEN, TURN LEFT INTO BOULEVARD ROAD, PROCEED TO MDLALOSE ROAD, TURN RIGHT INTO INDABA DRIVE, TURN LEFT INTO M68, PROCEED RIGHT THROUGH UP TO BARAGWANATH HOSPTAL MAIN TAXI RANK. RETURN USING SAME ROUTE DURING THE TRIPS TO BARAGWANATH HOSPITAL MAIN TAXI RANK THERE IS ONLY OFFLOADING AND PICK-UPS ON RETURN TRIPS ONLY.

- 7.1.1.7. LERATONG HOSPITAL MAIN TAXI RANK (Origin), LENASIA STATION MAIN TAXI RANK (Destination) -GPWRDMKJBTS0607(1001FB1001HJ10053953)DEPART FROM LERATONG MAIN TAXI RANK, TURN RIGHT INTO ADCOCK ROAD, ENTER INTO IMPALA ROAD,PROCEED INTO R558, PASS GREEN VILLAGE AND PROTEA GLEN T-JUCTION, TURN LEFT INTO R559, CROSS POTCH ROAD. TURN LEFT INTO R558 TO LENZ/SYFERFONTEIN. PROCEED ON R558 LENS ROAD, CROSS OVER RAIL LINE AND TURN RIGHT INTO LENASIA DRIVE - INTO THE LENASIA STATION MAIN RANK ON THE LEFT. VARIOUS PICK-UPS AND DROP-OFFS ALONG THE ROAD TO AND FROM
- 7.1.1.8. SWANEVILLE (LUSAKA) TEMPORARY ALLOCATED TAXI RANK AT THE BEGINNING OF SAN PIPER STREET (Origin), RANDFONTEIN MAIN TAXI RANK (Destination) - GPWRDMKJBTS0608(1001HF1001G510053954)FROM SWANEVILLE MAIN TAXI RANK ROAD PASS EXT 12, ENTER GEBA STREET INTO KAGISO AVENUE, TURN LEFT INTO MAIN REEF ROAD, R41, PROCEED AND TURN RIGHT INTO M13, ALTERNATIVELY STRAIGHT THROUGHT R41 UNTIL YOU ENTER OLD MAIN REEF ROAD, ENTER AZAADVILLE, TURN LEFT INTO TAJ MAHAL, TURN RIGHT INTO AZAADVILE AVE, TURN RIGHT INTO OLD MAIN REEF ROAD, PASS PONGWENI, TURN LEFT INTO MAIN REEF R28, TURN INTO CEMETRY RD, LEFT INTO RAILWAY STREET, TURN RIGHT INTO SUTHERLAND, TURN RIGHT INTO THE STATION MAIN TAXI RANK. RETURN BACK THE SAME ROUTE.

DROP OFF IN AZAADVILLE ON FORWARD TRIP AND PICK UP ON RETURN TRIP.

7.1.1.9. SWANNEVILLE (LUSAKA) EXT 2&3 MAIN TAXI RANK (Origin), RANDFONTEIN STATION MAIN TAXI RANK (Destination) - GPWRDMKJBTS0609(1001HF1001G110053955)FORM SWANNEVILLE (LUSAKA) EXT2 & 3 MAIN TAXI RANK, TURN RIGHT INTO THIRD AVE, TURN LEFT INTO FIRST AVE, TURN LEFT INTO MAIN FEEF RD R41, PROCEED AND TURN LEFT INTO MALGHUM RD, PASS RANDFONTEIN POLICE STATION INTO SUTHERLAND AVE, TURN RIGHT INTO STATION RD INTO MAIN RANK

RETURN ROUTE: FROM THE STATION MAIN RANK TURN LEFT INTPO STATION MAIN RD, ENTER RAILWAY STREET, TURN RIGHT INTO 9TH STREET TURN LEFT INTO MAIN REEF RD R28, TURN RIGHT INTO MAIN REEF RD R41, TURN RIGHT INTO FIRST AVE, TURN RIGHT INTO THIRD AVE AND ENTER THE MAIN RANK

FROM MALGHUM RD DROP OFF ONLY ALONG THE RD ON THE FOWARD TRI, BACK TRIPS PICK-UPS ONLY AS FROM R41

7.1.1.1 SWANNEVILLE (LUSAKA) EXT 2&3 MAIN TAXI RANK (Origin), KRUGERSDORP PRETORIA STREET MAIN TAXI RANK (Destination) - GPWRDMKJBTS0610(1001HF1001GA00053956)FROM SWANNEVILLE (LUSAKA) MAIN TAXI RANK EXT 2 & 3, TURN RIGHT INTO FIRST AVENUE, PROCEED TO THE T-JUNCTION AND TURN RIGHT INTO R41, TURN LEFT INTO M13, PROCEED TO R28 AND TURN LEFT, TURN RIGHT INTO MONUMENT STREET, TURN RIGHT INTO KRUGER STREET, TURN LEFT INTO COMMISSIONER STREET, TURN RIGHT INTO FOUNTAIN STREET AND ENTER THE KRUGERSDORP PRETORIA STREET MAIN TAXI RANK.

RETURN TRIP

FROM KRUGERSDORP PRETORIA STREET MAIN TAXI RANK, TURN LEFT INTO PRETOIA STREET, TURN RIGHT INTO PARDEKRAAL AVENUE, PROCEED TO M13, TURN RIGHT INTO MAIN REEF RD R41, TURN LEFT INTO FIRST AVE, TURN RIGHT INTO THIRD AVE LEADING TO THE SWANNEVILLE (LUSAKA) MAIN TAXI RANK EXT 2 AND 3

FORWAD PICK UP ALONG THE ROUTE TO KRUGERSDORP, ON RETURN TRIP START PICK UP FROM M13.

7.1.1.1 SWANEVILLE (LUSAKA) TEMPORARY ALLOCATED TAXI RANK AT THE BEGINNING OF SAN PIPER STREET (Origin), LERATONG HOSPITAL MAIN TAXI RANK (Destination) -GPWRDMKJBTS0611(1001HF1001FB00053957)FROM SWANEVILLE (LUSAKA) TEMPORARY ALLOCATED TAXI RANKB AT THE BEGINNING OF SAN PIPER STREET , ENTER SAN PIPER, PASS EXT 12, TURN RIGHT GEBA STREET, TURN RIGHT INTO MAIN REEF RD R41, TURN LEFT INTO ADCOCK, TURN LEFT INTO THE LERATONG HOSPITAL MAIN TAXI RANK

FROM, TURN RIGHT INTO ADCOCK, TURN RIGHT INTO MAIN REEF RD R41, TURN LEFT INTO GEBA TREET, TURN LEFT INTO SAN PIPER AND ENTER THE SWANNEVILLVE (LUSAKA) TEMPORARY ALLOCATED MAIN TAXI RANK AT THE BEGINING

LEFT ONTO SWANEVILLE ROAD VIA EXTENSION 12, TURN RIGHT INTO MAIN REEF ROAD R41, TURN LEFT INTO IMPALA ROAD RANK ON THE LEFT SIDE SAME IN RETURN.

PICK UP ON FORWARD TRIP AND RETURN TRIP ALONG THE ROUTE

7.1.1.1 SWANNEVILLE (LUSAKA) EXT 2&3 MAIN TAXI RANK (Origin), LERATONG HOSPITAL MAIN TAXI RANK (Destination) - GPWRDMKJBTS0612(1001HF1001FB00053958)FROM SWANNEVILLE (LUSAKA) MAIN TAXI RANK EXT 2 & 3 , TURN RIGHT INTO 3RD, TURN LEFT INTO 1ST AVE, TURN RIGHT INTO R41 MAIN REEF RD, PASS EXT12, PROCEED TO LERATONG HOSPITAL, TURN LEFT INTO ADCOCK, TURN LEFT INTO LERATONG HOSPITAL MAIN TAXI RANK

RETURN ROUTE, FROM THE LERATON HOSPITAL MAIN TAXI RANK, TURN RIGHT INTO ADCOCK, TURN RIGHT INTO MAIN REEF R41, PROCEED ALONG R41, TURN LEFT INTO 1ST, TURN RIGHT INTO 3RD AVE AND ENTER ENTER SWANNEVILLE (LUSAKA) MAIN TAXI RANK EXT 2 & 3

FORWARD AND RETURN TRIPS DROP OFFS AND PICK UPS ALONG THE ROUTE

7.1.1.1 SWANEVILLE (LUSAKA) TEMPORARY ALLOCATED TAXI RANK AT THE BEGINNING OF SAN PIPER STREET (Origin), ROODEPOORT AT LAPIES TEMPORARY TAXI RANK IN VAN WYK STREET (Destination) -GPWRDMKJBTS0613(1001HF1001HI10053959)FROM SWANNEVILLE TEMPORARY ALLOCATED TAXI RANK AT THE BEGINNING OF SAN PIPER STREET, PROCEED AND TURN RIGHT INTO GEBA STREET, PASS EXT 12 TURN RIGHT INTO MAIN REEF RD R41, PASS WITPOORTJIE INTO ROODEPOORT, TURN LEFT INTO DURBAN DEEP CROSSING INTO GUSTAV RD, TURN LEFT INTO GOUD, JOIN HADEL STREET, TURN RIGHT INTO PRESIDENT SQUARE STREET, JOIN VAN WYK, ENTER TEMPORARY RANK AT CONER VAN WYK AND

GOVERNMENT STREETS,

RETURN,

FROM ROODEPOORT AT LAPIES TEMPORARY TAXI RAXI RANK IN VAN WYK STREET TURN RIGHT INTO GOV STREET, TURN RIGHT INTO MARE STREET, TURN LEFT INTO GUSTAV, TURN RIGHT INTO MAIN REEF RD R41, PROCEED ALONG R41, TURN LEFT INTO GEBA STREET, TURN LEFT INTO SAN PIPER AND ENTER SWANNEVILLE TEMPORARY ALLOCATED TAXI RANK AT THE BEGINNING OF SAN PIPER STREET

PICK UPS AND DROP OFFS ON BOTH FORWARD AND RETURN TRIPS ALONG THE ROUTE

7.1.1.1 SWANNEVILLE (LUSAKA) EXT 2&3 MAIN TAXI RANK (Origin), KRUGERSDORP (PRETORIUS STREET) TAXI RANK (Destination) - GPWRDMKJBTS0614(1001HF1000CE00053960)FROM RIETVLEI EXT 1 VIA EXT 2 & 3, TURN RIGHT INTO MAIN REEF ROAD, LEFT INTO K13 TO KRUGERSDORP, PRETORIUS STREET TAXI RANK. SAME IN RETURN

CANCELLED REFER TO ROUTE WRDM0152

- 7.1.1.1 TSEPISONG LOCATION EXT 1 MAIN TAXI RANK (Origin), BARAGWANATH MAIN TAXI RANK (JOHANNESBURG) (Destination) - GPWRDMKJBTS0615(1001HI1001GE00053962)FROM TSEPISONG LOCATION EXT 1 MAIN TAXI RANK, PROCEED TO EXT 2 MAIN RANK PICK UP POINT, PROCEED INTO IMPALA ROAD RIGHT THROUGH UP TO PROTEA GLEN, TURN LEFT INTO BOULEVARD ROAD, PROCEED TO MDLALOSE ROAD, TURN RIGHT INTO NDABA STREET, TURN LEFT INTO M68, PROCEED RIGHT THROUGH UP TO BARAGWANATH HOSPTAL MAIN TAXI RANK. RETURN USING SAME ROUTE DURING THE TRIPS TO BARAGWANATH HOSPITAL MAIN TAXI RANK THERE IS ONLY OFFLOADING AND PICK-UPS ON RETURN TRIPS ONLY.
- 7.1.1.1 TSEPISONG LOCATION EXT 1 MAIN TAXI RANK (Origin), JOHANNESBURG (FRAZER STREET) TEMPORARY ALLOCATED STREET (Destination) - GPWRDMKJBTS0616(1001HI1001RY00053963)FROM TSIPISONG LOCATION EXT 1 MAIN TAXI RANK, PROCEED TO EXT 2 MAIN RANK PICK UP POINT, PROCEED AND TURN LEFT INTO TO IMPALA RD, TURN RIGHT INTO MAIN REEF RD, PROCEED PASS ROODEPOORT, PASS ROBERTSVILLE, PASS STORMHILL, PASS HIGH GATE SHOPPING CENTER, PROCEED WITH R41 PASS CRISIS, PAS FORDSBURG, PROCEDD PASS JHB CENTRAL POLICE STATION INTO MARKET STREET, TURN LEFT INTO SOUR STREET, PROCEED AND TURN RIGHT INTO BREE STREET, TURN RIGHT INTO FRAZER STREET, ENTER TEMPORARY ALLOCATED TAXI RANK.

RETURN TRIP, TURN RIGHT INTO JEPPE, TURN RIGHT INTO SAUER STREET, STRAIGHT ALONG QUEEN ELIZABERTH BRIDGE, PROCEED AND TURN LEFT INTO WOLMARANS STREET, PROCEED AND TURN RIGHT INTO MI SOUTH, TURN RIGHT INTO M2 WEST ROODEPORT, PROCEED INTO MAIN REEF ROAD. TURN LEFT INTO IMPALA AND RIGHT INTO TSEPISONG LOCATION EXT 2 PICK UP POINT AND PROCEED TO EXT 1 MAIN TAXI RANK.

ON BACKWARD TRIP PICK UP FROM HIGHGATE, FORWARD TRIP ONLY OFFLOAD FROM HIGHGATE TO JHB

7.1.1.1 TSEPISONG LOCATION EXT 1 MAIN TAXI RANK (Origin), LENASIA MAIN TAXI RANK (Destination) -GPWRDMKJBTS0617(1001HI1001HJ00053964)FROM TSEPISONG LOCATION EXT 1 MAIN TAXI RANK, PROCEED TO EXT 2 MAIN RANK PICK UP POINT, ENTER INTO IMPALA ROAD,PROCEED INTO R558, PASS GREEN VILLAGE AND PROTEA GLEN T-JUCTION, TURN LEFT INTO R559, CROSS POTCH ROAD. TURN LEFT INTO R558 TO LENZ/SYFERFONTEIN. PROCEED ON R558 LENS ROAD, CROSS OVER RAIL LINE AND TURN RIGHT INTO LENASIA DRIVE - INTO THE LENASIA STATION MAIN RANK ON THE LEFT. RETURN BACK THE SAME ROUTE

VARIOUS PICK-UPS AND DROP-OFFS ALONG THE ROAD TO AND FROM

1) AOGPGP0121134 2) MI KOKOTA 5907145812088

6

4) not available New OL

6)

7.1.) Proposed List of Routes

7.1.1.) Minibus taxi-type service

 3) 10461 BOMENO STREET, RIVERSIDE, KAGISO, 1754 Magaliesburg Rural Taxi Association
 5) 1 x 15 (Seating)
 Gazette Number: GPGWR274(NEW APPLICATIONS) (03 Apr 2017)

- 7.1.1.1. MAGALIES MAIN TAXI RANK (R24) (Origin), RANDFONTEIN STATION MAIN TAXI RANK (Destination) -GPWRDM(MARUTA)1303(1000C01001G110154503)FROM MAGALIESBURG MAIN TAXI RANK, LOAD, TURN LEFT INTO FIRST STREET, TURN RIGHT INTO R509, PROCEED INTO R24, TURN RIGHT INTO ORIENT RAIL ROAD, PROCEED STRAIGHT TO BRAANDVLEI, PROCEED STRAIGHT TO BOTHA STREET, TURN LEFT INTO LAZAR AVENUE, TURN RIGHT INTO STEP STREET, TURN RIGHT INTO SUTHERLAND STREET, TURN LEFT INTO STATION STREET INTO RANDFONTEIN STATION MAIN TAXI RANK, DROP OFF AND LOAD. RETURN BACK ON SAME ROUTE
- 7.1.1.2. MAGALIESBURG MAIN TAXI RANK (Origin), KRUGERSDORP MAIN TAXI RANK (LUIPAARD STREET) (Destination) -GPWRDM(MARUTA)1304(1001GK1000CF00154505)FROM MAGALIESBURG TOWNSHIP FOURWAY STOP ON SCHOEMAN AND RELEBOGILE STREETS, LOAD, PROCEED STRAIGHT INTO SCHOEMAN STREET, TURN LEFT INTO R509, PROCEED TO MAGALIESBURG MAIN TAXI RANK DROP OFF AND LOAD, PROCEED BACK INTO R509, PROCEED TO R24, PROCEED TO ORIENT HILLS DROP OFF AND LOAD, PROCEED TO TARALTON DROP OFF ONLY, PROCEED TO WATERVAL DROP OFF ONLY, PROCEED AND TURN RIGHT INTO LUIPAARD STREET AND TURN RIGHT INTO KRUGERSDORP MAIN TAXI RANK ON LUIPAARD STREET, DROP OFF AND LOAD. RETURN BACK ON SAME ROUTE TO MAGALIESBURG FOURWAY STOP ON SCHOEMAN AND RELEBOGILE STREET
- 7.1.1.3. MAGALIESBURG MAIN TAXI RANK (Origin), Swartruggens (Swartruggens) (Destination) -GPWWRDM(MARUTA)1301(1001GK62014J10163960)FROM MAGALIESBURG TAXI RANK LOAD, TURN LEFT INTO FIRST STREET, TURN LEFT INTO R24, TURN LEFT R509, PROCEED STRAIGHT INTO BOONS DROP OFF AND LOAD, ALONG THE ROUTE, PROCEED STRAIGHT INTO DERBY, DROP OF AND LOAD, PROCED STRAIGHT INTO KOSTER, DROP OFF AND LOAD, TURN RIGHT INTO GERMISON STREET IN KOSTER, TURN LEFT INTO N4, PROCEED STRAIGHT INTO SWARTRUGGENS, TURN RIGHT INTO SWARTRUGGENS TAXI RANK DROP OFF AND LOAD AND RETURN BACK SAME ROUTE TO MAGALIESBURG MAIN TAXI RANK.
- 7.1.1.4. MAGALIESBURG MAIN TAXI RANK (Origin), Rustenburg Taxi Rank(Rustenburg) (Destination) -GPWRDM(MARUTA)1302(1001GK6000YJ10163962)FROM MAGALIESBURG TAXI RANK LOAD, TURN LEFT TO FIRST STREET, TURN LEFT INTO R509, TURN RIGHT INTO R24,PROCEED STRAIGHT INTO MANHARAAND DROP OFF AND LOAD,TURN LEFT INTO VAN STADEN IN RUSTENBURG,TURN RIGHT INTO THABO MBEKI STREET,TURN RIGHT INTO RUSTENBURG TAXI RANK DROP OFF AND LOAD. RETURN ROUTE:FROM THE RANK TURN LEFT INTO R560,DOORNSRUIT,PROCEED STRAIGHT TO HEKPOORT,PROCEED AND TURN RIGHT INTO R563,TURN RIGHT INTO WATERVAL BEKKERSKOOL, TURN LEFT INTO R24,TURN LEFT INTO R509,TURN RIGHT INTO FIRST STREET,INTO MAGALIESBURG TAXI RANK.

1) AOGPGP0121155 2) J.V MNISI 6504245510081	 2218EXTENTION 3, FOCHVILLE, CARLTONVILLE,
7	2515 WEDELA TAXI ASSOCIATION
4) not available New OL6)	5) 1 x 13 (Seating) Gazette Number: GPGWR274(NEW APPLICATIONS) (03 Apr 2017)

7.1.) Proposed List of Routes

7.1.1.) Minibus taxi-type service

- 7.1.1.1. ELANDSRAND GOLD MINE TAXI RANK (Origin), FOCHVILLE MAIN TAXI RANK (Destination) -GPWRDMWETA1913(1001HC1001HD00050429)FROM ELANDSRAND D MINE TAXI RANK, PROCEED AND TURN LEFT INTO BLYVOOR ROAD, PROCEED AND TURN LEFT INTO N12, TURN RIGHT INTO ELANDSFONTEIN/FOCHVILLE ROAD, PROCEED AND TURN RIGHT INTO KOKOSI TOWNSHIP, TURN LEFT INTO BEN SHIBURU STREET, PROCEED INTO KOKOSI TAXI RANK, DROP OFF AND LOAD, RETURN BACK INTO ELANDSFONTEIN/FOCHVILLE ROAD, PROCEED TO ZENEX GARAGE DROP OFF AND LOAD, TURN RIGHT INTO STEYN STREET, TURN LEFT INTO SKOOL STREET, PROCEED INTO FOCHVILLE MAIN TAXI RANK, DROP OFF AND LOAD AND BACK THE SAME ROUTE.
- 7.1.1.2. ELANDSRAND GOLD MINE TAXI RANK (Origin), KHUTSONG EXTENSION 3 MAIN TAXI RANK (NXUMALO STREET) (Destination) - GPWRDMWETA1919(1001HC10000E00050430)FROM ELANDSRAND GOLD MINE MAIN TAXI RANK, LOAD, PROCEED AND TURN LEFT INTO BLYVOOR ROAD, AND TURN RIGHT INTO DEELKRAAL /WELDVERDIEND ROAD, PROCEEED AND TURN LEFT INTO DEELKRAAL MAIN ROAD, DROP - OFF AT DEELKRAAL VILLAGE, PROCEED TO DEELKRAAL MAIN TAXI RANK, DROP OFF AND LOAD, AND RETURN BACK ONTO DEELKRAL/WELVERDIEND ROAD, PROCEED AND TURN RIGHT INTO WELVERDIEND/CARLETONVILLE ROAD AND TURN LEFT INTO SEVENTEENTH AVENUE, TURN RIGHT INTO 15TH AVENUE, TURN LEFT INTO SOMPANNE DRIVE, TURN LEFT INTO NZWANZWA DRIVE, AND PROCEED UP TO EXT 3 TAXI RANK, DROP OFF, PROCEED TO CARLTONVILLE MAIN TAXI RANK, DROP OFF AND LOAD.

RETURN ROUTE, FROM CARLTONVILLE MAIN TAXI RANK, TURN RIGHT INTO OSMIUM STREET, TURN RIGHT INTO KAOLINE STREET, PROCEED AND TURN LEFT INTO DOLLOMITE STREET, TURN RIGHT INTO R501, TURN LEFT INTO BLYVOOR ROAD, PROCEED TO NEW VILLAGE, DROP OFF AND LOAD, PROCEED TO BLYVOOR SPAR DROP OFF AND LOAD, PROCEDD TO ELLANDSRAND MINE, DROP OFF AND LOAD AT MAIN TAXI RANK, PROCEED TO WEDELA ON WEDELA/ELANDSRAND MINE ROAD. ENTER WEDELA AT SECOND AVENUE, TURN

RIGHT INTO THIRD AVENUE, TURN LEFT INTO FIRST AVENUE, ENTER THE WEDELA MAIN TAXI RANK

- 7.1.1.3. ELANDSRAND GOLD MINE TAXI RANK (Origin), CARLETONVILLE MAIN TAXI RANK (Destination) -GPWRDMWETA1903(1001HC10000M00050431)FROM ELANDSRAND TAXI RANK, LOAD, PROCEED AND TURN RIGHT INTO BLYVOOR ROAD, DROP OFF AND LOAD AT BLYVOOR SPAR, PROCEED TO NEW VILLAGE, DROP OFF AND LOAD, PROCEED AND PASS BLYVOOR LAERSKOOL AND POST OFFICE, TURN RIGHT INTO R501 TURN LEFT INTO DOLOMITE STREET, TURN RIGHT INTO KAOLIN STREET, TURN LEFT AT OLD OK STORE, TURN RIGHT INTO ONYX DRIVE, PROCEED AND TURN RIGHT INTO CARLTONVILLE MAIN TAXI RANK, DROP OFF AND LOAD AND BACK THE SAME ROUTE.
- 7.1.1.4. WEDELA MAIN TAXI RANK (Origin), CARLETONVILLE MAIN TAXI RANK (Destination) -GPWRDMWETA1902(10000B10000M00050432)FROM WEDELA MAIN TAXI RANK, LOAD PROCEED TO ELANDSRAND, TURN RIGHT INTO BLYVOOR ROAD, DROP OFF AND LOAD, PROCEED PASS BLYVOOR MINES, TURN RIGHT INTO R501 TURN LEFT INTO DOLOMITE STREET, TURN RIGHT INTO KAOLIN STREET, TURN LEFT AT OLD OK STORE, TURN RIGHT INTO ONYX DRIVE, TURN RIGHT INTO CARLTONVILLE MAIN TAXI RANK, DROP OFF AND LOAD AND BACK THE SAME ROUTE
- 7.1.1.5. WEDELA MAIN TAXI RANK (Origin), FOCHVILLE MAIN TAXI RANK (Destination) -GPWRDMWETA1912(10000B1001HD00050433)FROM WEDELA MAIN TAXI RANK, LOAD, PROCEED PASS EXT-3, PROCEED AND TURN LEFT INTO BLYVOOR ROAD, TURN LEFT INTO N12, PROCEED AND TURN RIGHT INTO ELANDSFONTEIN, FOCHVILLE ROAD, PROCEED AND TURN RIGHT INTO KOKOSI TOWNSHIP, TURN LEFT INTO BEN SHIBURU STREET AND PROCEED TO KOKOSI TAXI RANK, DROP OFF, TURN BACK INTO ELANDSFONTEIN AND FOCHVILLE ROAD, PROCEED TO ZENEX GARAGE, DROP OFF AND LOAD, TURN RIGHT INTO STEYN STREET, TURN LEFT INTO SKOOL STREET, PROCEED INTO FOCHVILLE MAIN TAXI RANK, DROP OFF AND LOAD.RETURN THE SAME ROUTE.
- 7.1.1.6. WEDELA MAIN TAXI RANK (Origin), CARLETONVILLE MAIN TAXI RANK (Destination) -GPWRDMWETA1914(10000B10000M00050434)FROM WEDELA MAIN TAXI RANK, LOAD, PROCEED TO SAVUKA MINE, PASS EKHAYELIHLE RESIDENCE, PROCEED AND TURN LEFT INTO R500, DROP OFF AT LESLEY WILLIAMS HOSPITAL, PROCEED INTO ANNAN ROAD, DROP OFF AT 007 SHOPPING COMPLEX, PROCEED TO CARLETON JONES HIGH SCHOOL, PROCEED AND TURN LEFT INTO ONYX DRIVE, TURN LEFT INTO CARLTONVILLE MAIN TAXI RANK, DROP OFF AND LOAD AND BACK THE SAME ROUTE ALSO ALTERNATIVE TO ROUTE: GPWRDMWETA1902
- 7.1.1.7. WEDELA MAIN TAXI RANK (Origin), WESTERN DEEP LEVEL MINE TAXI RANK (Destination) -GPWRDMWETA1904(10000B1001HE00050435)FROM WEDELA MAIN TAXI RANK, LOAD, PROCEED TO WESTERN DEEP LEVELS; MPONENG MINE AND SAVUKA MINE, DROP OFF AND LOAD, PROCEED TO EKHAYELIHLE SETTLEMENT, DROP OFF AND LOAD, PROCEED TO TAUTONA MINE DROP OFF AND LOAD.RETURN THE SAME ROUTE.

1) AOGPGP0121167 1	7 2) Themba Nduna Mahluza 60122567840	/	/E STR, FOCHVILLE, FOCHVILLE, R FOCHVILLE TRANSPORT
		SERVICES	
not available	New OL	5) 1 x 15 (Seating)
6)		Gazette Number:	GPGWR274(NEW APPLICATIONS) (03 Apr 2017)

7.1.) Proposed List of Routes

7.1.1.) Minibus taxi-type service

- 7.1.1.1. FOCHVILLE MAIN TAXI RANK (Origin), VEREENIGING TAXIDO JUCTION TAXI RANK (Destination) -GPWRDM(KTA)0705(1001FX1001I310187307)FROM FOCHVILLE LOSBERG TAXI RANK TO LOOPSPRUIT STREET, INTO R500 TO R54 INTO R553 AND TURN RIGHT UNTIL TO VEREENIGING TAXI RANK.OFF LOAD AND LOAD AND GO BACK THE SAME WAY.
- 7.1.1.2. Kokosi EXT 1 (Mogale Street) (Origin), FOCHVILLE MAIN TAXI RANK (Destination) -GPWRDM(KTA)0704(10000S1001FX00187308)FROM KOKOSI TAXI RANK (BEN SHIBURI STREET) INTO CHURCH STREET AND TURN RIGHT INTO DU PREEZ STREET,TURN LEFT INTO SKOOL STREET,TURN RIGHT INTO LOSBERG STREET AND TURN LEFT INTO FOCHVILLE TAXI RANK AND GO BACK THE SAME WAY AFTER OFF LOADING AND LOADING.
- 7.1.1.3. FOCHVILLE MAIN TAXI RANK (Origin), CARLETONVILLE MAIN TAXI RANK (Destination) -GPWRDM(KTA)0703(1001FX10000M10187310)FROM FOCHVILLE LOSBERG TAXI RANK TO LOSBERG STREET ,INTO R500,PROCEED UNTILL N12 FOURWAY STOP,DRIVE STRAIGHT PAST UP TO CARLTONVILLE AND TURN LEFT INTO CARLTONVILLE TAXI RANK,OFF LOAD AND LOAD AND DRIVE BACK THE SAME ROUTE.

- 7.1.1.4. FOCHVILLE MAIN TAXI RANK (Origin), JOHANNESBURG WANDERES MAIN RANK (Destination) -GPWRDM(KTA)0701(1001FX1001M410187311)FROM FOCHVILLE LOSBERG TAXI RANK PROCEED STRAIGHT WITH LOSBERG STREET TO R500 INTO N12 EAST AND, JOIN M1 NORTH DRIVE UNTIL M2 EAST TO RISSIK STREET OFF RAMP PROCEED STRAIGHT AND TURN RIGHT INTO BREE STR.AND THEN LEFT INTO WANDERERS TAXI RANK.OFF LOAD AND LOAD GO BACK THROUGH WOLMARANS STR. ONTO M2 WEST TILL N12 AND STREIGHT BACK TO FOCHVILLE THE SAME WAY.
- 7.1.1.5. FOCHVILLE MAIN TAXI RANK (Origin), Mafikeng Taxi Rank (Destination) -GPWRDM(GFTS)0706(1001HD6000YX10208333)DEPARTURE FROM GREATER FOCHVILLE TAXI RANK TO DESTINATION MAHIKENG FROM FOCHVILLE TAXI RANK INTO LOSBERG STREET PROCEED TURN LEFT INTO SKOOL STREET PROCEED TURN RIGHT INTO COIN STREET PROCEED TURN LEFT INTO CHURCH STREET PROCEED LEFT INTO N12 PROCEED TRUN RIGHT INTO BLYVOOR MINE PROCEED TURN LEFT TO WELVERDIND PROCEED WELVERDIEND STRAIGHT TO KLERKSKRAAL PROCEED LEFT TO VENTERSDORP PROCEED STRAIGHT TO COLIGNY PROCEED STRAIGHT TO LICHTENBERG PROCEED STRAIGHT TO ITSOSENG PROCEED STRAIGHT TO MAHIKENG MAIN TAXI RANK AND RETURN.
- 7.1.1.6. FOCHVILLE MAIN TAXI RANK (Origin), Potchefstroom Taxi Rank (Destination) -GPWRDM(GFTS)0708(1001HD60011A10208338)DEPARTURE FROM GREATER FOCHVILLE TAXI RANK TO DESTINATION POTCHEFSROOM FROM FOCHVILLE TAXI RANK INTO TO LOSBERG STREET PROCEED TURN LEFT INTO SKOOL STREET PROCEED TURN RIGHT INTO COIN STREET PROCEED TURN LEFT INTO CHURCH STREET PROCEED TURN LEFT INTO N12 PROCEED STRAIGHT INTO POTCHEFSTROOM TOWN TURN RIGHT INTO POTGIETER STREET PROCEED INTO GOUW STRAIGHT INTO MAIN TAXI RANK AND RETURN.
- 7.1.1.7. MPONENG MINE TAXI RANK (Western Deep levels South) (Origin), Ladybrand (Ladybrand) (Destination) -GPWRDM(GFTS)0709(1001EZ72012T10208339)DEPARTURE FROM MPONENG-MINE TO DESTINATION MASERU – BORDER

FROM MPONENG MINE TAXI RANK TURN LEFT INTO N12, PROCEED ON ROUTE TURN RIGHT INTO R500 PROCEED ENTER PARYS TOWN PROCEED ON BREE STREET THROUGH VREDEFORD PROCEED ON R72 TO KROONSTAD JOIN N1 HIGHWAY PROCEED ON R76 PROCEED ON R720 VIA STEYNSRUS PROCEED ON R70 VIA SENEGAL PROCEED ON R707 VIA MARGUAD PROCEED ON R708 VIA CLOCOLAN PROCEED ON R26 VIA PREHISTORIC ROCK PRINTINGS VIA LADYBRAND STRAIGHT TO MASERU BORDER IN THE REPUBLIC OF SOUTH AFRICA AND RETURN.

1) AOGPGP01211	67 2) Themba Nduna Mahluza 60	12256784082) 1928 SOBUKWE STR, FOCHVILLE, FOCHVILLE,
2		2515 GREATER FOCHVILLE TRANSPORT
		SERVICES
not available	New OL	5) 1 x 15 (Seating)
6)		Gazette Number: GPGWR274(NEW APPLICATIONS)
		(03 Apr 2017)

7.1.) Proposed List of Routes

7.1.1.) Minibus taxi-type service

- 7.1.1.1. FOCHVILLE MAIN TAXI RANK (Origin), Potchefstroom Taxi Rank (Destination) -GPWRDM(GFTS)0708(1001HD60011A10208338)DEPARTURE FROM GREATER FOCHVILLE TAXI RANK TO DESTINATION POTCHEFSROOM FROM FOCHVILLE TAXI RANK INTO TO LOSBERG STREET PROCEED TURN LEFT INTO SKOOL STREET PROCEED TURN RIGHT INTO COIN STREET PROCEED TURN LEFT INTO CHURCH STREET PROCEED TURN LEFT INTO N12 PROCEED STRAIGHT INTO POTCHEFSTROOM TOWN TURN RIGHT INTO POTGIETER STREET PROCEED INTO GOUW STRAIGHT INTO MAIN TAXI RANK AND RETURN.
- 7.1.1.2. MPONENG MINE TAXI RANK (Western Deep levels South) (Origin), Ladybrand (Ladybrand) (Destination) -GPWRDM(GFTS)0709(1001EZ72012T10208339)DEPARTURE FROM MPONENG-MINE TO DESTINATION MASERU – BORDER
 FROM MPONENG MINE TAXI RANK TURN LEFT INTO N12, PROCEED ON ROUTE TURN RIGHT INTO R500
 PROCEED ENTER PARYS TOWN PROCEED ON BREE STREET THROUGH VREDEFORD PROCEED ON R72 TO KROONSTAD JOIN N1 HIGHWAY PROCEED ON R76 PROCEED ON R720 VIA STEYNSRUS PROCEED ON R70 VIA SENEGAL PROCEED ON R707 VIA MARGUAD PROCEED ON R708 VIA CLOCOLAN PROCEED ON R26 VIA PREHISTORIC ROCK PRINTINGS VIA LADYBRAND STRAIGHT TO MASERU BORDER IN THE REPUBLIC OF SOUTH AFRICA AND RETURN.
- 7.1.1.3. FOCHVILLE MAIN TAXI RANK (Origin), JOHANNESBURG WANDERES MAIN RANK (Destination) -GPWRDM(KTA)0701(1001FX1001M410187311)FROM FOCHVILLE LOSBERG TAXI RANK PROCEED STRAIGHT

WITH LOSBERG STREET TO R500 INTO N12 EAST AND, JOIN M1 NORTH DRIVE UNTIL M2 EAST TO RISSIK STREET OFF RAMP PROCEED STRAIGHT AND TURN RIGHT INTO BREE STR.AND THEN LEFT INTO WANDERERS TAXI RANK.OFF LOAD AND LOAD GO BACK THROUGH WOLMARANS STR. ONTO M2 WEST TILL N12 AND STREIGHT BACK TO FOCHVILLE THE SAME WAY.

- 7.1.1.4. FOCHVILLE MAIN TAXI RANK (Origin), Mafikeng Taxi Rank (Destination) -GPWRDM(GFTS)0706(1001HD6000YX10208333)DEPARTURE FROM GREATER FOCHVILLE TAXI RANK TO DESTINATION MAHIKENG FROM FOCHVILLE TAXI RANK INTO LOSBERG STREET PROCEED TURN LEFT INTO SKOOL STREET PROCEED TURN RIGHT INTO COIN STREET PROCEED TURN LEFT INTO CHURCH STREET PROCEED LEFT INTO N12 PROCEED TRUN RIGHT INTO BLYVOOR MINE PROCEED TURN LEFT TO WELVERDIND PROCEED WELVERDIEND STRAIGHT TO KLERKSKRAAL PROCEED LEFT TO VENTERSDORP PROCEED STRAIGHT TO COLIGNY PROCEED STRAIGHT TO LICHTENBERG PROCEED STRAIGHT TO ITSOSENG PROCEED STRAIGHT TO MAHIKENG MAIN TAXI RANK AND RETURN.
- 7.1.1.5. Kokosi EXT 1 (Mogale Street) (Origin), FOCHVILLE MAIN TAXI RANK (Destination) -GPWRDM(KTA)0704(10000S1001FX00187308)FROM KOKOSI TAXI RANK (BEN SHIBURI STREET) INTO CHURCH STREET AND TURN RIGHT INTO DU PREEZ STREET,TURN LEFT INTO SKOOL STREET,TURN RIGHT INTO LOSBERG STREET AND TURN LEFT INTO FOCHVILLE TAXI RANK AND GO BACK THE SAME WAY AFTER OFF LOADING AND LOADING.
- 7.1.1.6. FOCHVILLE MAIN TAXI RANK (Origin), CARLETONVILLE MAIN TAXI RANK (Destination) -GPWRDM(KTA)0703(1001FX10000M10187310)FROM FOCHVILLE LOSBERG TAXI RANK TO LOSBERG STREET ,INTO R500,PROCEED UNTILL N12 FOURWAY STOP,DRIVE STRAIGHT PAST UP TO CARLTONVILLE AND TURN LEFT INTO CARLTONVILLE TAXI RANK,OFF LOAD AND LOAD AND DRIVE BACK THE SAME ROUTE.
- 7.1.1.7. FOCHVILLE MAIN TAXI RANK (Origin), VEREENIGING TAXIDO JUCTION TAXI RANK (Destination) -GPWRDM(KTA)0705(1001FX1001I310187307)FROM FOCHVILLE LOSBERG TAXI RANK TO LOOPSPRUIT STREET, INTO R500 TO R54 INTO R553 AND TURN RIGHT UNTIL TO VEREENIGING TAXI RANK.OFF LOAD AND LOAD AND GO BACK THE SAME WAY.

1) AOGPGP012119 3	95 2) SEIKEPO PAULINA MOEPENG 9103070395085	3) 2580SEKHUKHINI STR, FOCHVILLE, FOCHVILLE, 2515 GREATER FOCHVILLE TRANSPORT SERVICES	
4) not available 6)	New OL	5) 1 x 14 (Seating) Gazette Number: GPGWR274(NEW APPLICATIONS) (03 Apr 2017)	

7.1.) Proposed List of Routes

7.1.1.) Minibus taxi-type service

- 7.1.1.1. FOCHVILLE MAIN TAXI RANK (Origin), VEREENIGING TAXIDO JUCTION TAXI RANK (Destination) -GPWRDM(KTA)0705(1001FX1001I310187307)FROM FOCHVILLE LOSBERG TAXI RANK TO LOOPSPRUIT STREET, INTO R500 TO R54 INTO R553 AND TURN RIGHT UNTIL TO VEREENIGING TAXI RANK.OFF LOAD AND LOAD AND GO BACK THE SAME WAY.
- 7.1.1.2. Kokosi EXT 1 (Mogale Street) (Origin), FOCHVILLE MAIN TAXI RANK (Destination) -GPWRDM(KTA)0704(10000S1001FX00187308)FROM KOKOSI TAXI RANK (BEN SHIBURI STREET) INTO CHURCH STREET AND TURN RIGHT INTO DU PREEZ STREET,TURN LEFT INTO SKOOL STREET ,TURN RIGHT INTO LOSBERG STREET AND TURN LEFT INTO FOCHVILLE TAXI RANK AND GO BACK THE SAME WAY AFTER OFF LOADING AND LOADING.
- 7.1.1.3. FOCHVILLE MAIN TAXI RANK (Origin), CARLETONVILLE MAIN TAXI RANK (Destination) -GPWRDM(KTA)0703(1001FX10000M10187310)FROM FOCHVILLE LOSBERG TAXI RANK TO LOSBERG STREET ,INTO R500,PROCEED UNTILL N12 FOURWAY STOP,DRIVE STRAIGHT PAST UP TO CARLTONVILLE AND TURN LEFT INTO CARLTONVILLE TAXI RANK,OFF LOAD AND LOAD AND DRIVE BACK THE SAME ROUTE.
- 7.1.1.4. FOCHVILLE MAIN TAXI RANK (Origin), JOHANNESBURG WANDERES MAIN RANK (Destination) -GPWRDM(KTA)0701(1001FX1001M410187311)FROM FOCHVILLE LOSBERG TAXI RANK PROCEED STRAIGHT WITH LOSBERG STREET TO R500 INTO N12 EAST AND, JOIN M1 NORTH DRIVE UNTIL M2 EAST TO RISSIK STREET OFF RAMP PROCEED STRAIGHT AND TURN RIGHT INTO BREE STR.AND THEN LEFT INTO

WANDERERS TAXI RANK.OFF LOAD AND LOAD GO BACK THROUGH WOLMARANS STR. ONTO M2 WEST TILL N12 AND STREIGHT BACK TO FOCHVILLE THE SAME WAY.

7.1.1.5. FOCHVILLE MAIN TAXI RANK (Origin), Mafikeng Taxi Rank (Destination) -GPWRDM(GFTS)0706(1001HD6000YX10208333)DEPARTURE FROM GREATER FOCHVILLE TAXI RANK TO DESTINATION MAHIKENG FROM FOCHVILLE TAXI RANK INTO LOSBERG STREET PROCEED TURN LEFT INTO SKOOL STREET PROCEED TURN RIGHT INTO COIN STREET PROCEED TURN LEFT INTO CHURCH STREET PROCEED LEFT INTO N12 PROCEED TRUN RIGHT INTO BLYVOOR MINE PROCEED TURN LEFT TO WELVERDIND PROCEED WELVERDIEND STRAIGHT TO KLERKSKRAAL PROCEED LEFT TO VENTERSDORP PROCEED STRAIGHT TO COLIGNY PROCEED STRAIGHT TO LICHTENBERG PROCEED STRAIGHT TO ITSOSENG PROCEED STRAIGHT TO MAHIKENG MAIN TAXI RANK (Origin), Potchefstroom Taxi Rank (Destination) -GPWRDM(GFTS)0708(1001HD60011A10208338)DEPARTURE FROM GREATER FOCHVILLE TAXI RANK TO DESTINATION POTCHEFSROOM FROM FOCHVILLE TAXI RANK INTO TO LOSBERG STREET PROCEED TURN LEFT INTO SKOOL STREET

PROCEED TURN RIGHT INTO COIN STREET PROCEED TURN LEFT INTO SKOOL STREET PROCEED TURN RIGHT INTO COIN STREET PROCEED TURN LEFT INTO CHURCH STREET PROCEED TURN LEFT INTO N12 PROCEED STRAIGHT INTO POTCHEFSTROOM TOWN TURN RIGHT INTO POTGIETER STREET PROCEED INTO GOUW STRAIGHT INTO MAIN TAXI RANK AND RETURN.

7.1.1.7. MPONENG MINE TAXI RANK (Western Deep levels South) (Origin), Ladybrand (Ladybrand) (Destination) -GPWRDM(GFTS)0709(1001EZ72012T10208339)DEPARTURE FROM MPONENG-MINE TO DESTINATION MASERU – BORDER

FROM MPONENG MINE TAXI RANK TURN LEFT INTO N12, PROCEED ON ROUTE TURN RIGHT INTO R500 PROCEED ENTER PARYS TOWN PROCEED ON BREE STREET THROUGH VREDEFORD PROCEED ON R72 TO KROONSTAD JOIN N1 HIGHWAY PROCEED ON R76 PROCEED ON R720 VIA STEYNSRUS PROCEED ON R70 VIA SENEGAL PROCEED ON R707 VIA MARGUAD PROCEED ON R708 VIA CLOCOLAN PROCEED ON R26 VIA PREHISTORIC ROCK PRINTINGS VIA LADYBRAND STRAIGHT TO MASERU BORDER IN THE REPUBLIC OF SOUTH AFRICA AND RETURN.

> 5) 1 x 14 (Seating) Gazette Number:

3) 678 Makoko Str, Extention 1, Kokosi Location, 018 GREATER FOCHVILLE TRANSPORT SERVICES

(03 Apr 2017)

GPGWR274(NEW APPLICATIONS)

1) AOGPGP0121195 2) TS Tsilo 6204265289084

7

- 4) not available New OL
- 6)

7.1.) Proposed List of Routes

- 7.1.1.) Minibus taxi-type service
- 7.1.1.1. MPONENG MINE TAXI RANK (Western Deep levels South) (Origin), Ladybrand (Ladybrand) (Destination) -GPWRDM(GFTS)0709(1001EZ72012T10208339)DEPARTURE FROM MPONENG-MINE TO DESTINATION MASERU – BORDER

FROM MPONENG MINE TAXI RANK TURN LEFT INTO N12, PROCEED ON ROUTE TURN RIGHT INTO R500 PROCEED ENTER PARYS TOWN PROCEED ON BREE STREET THROUGH VREDEFORD PROCEED ON R72 TO KROONSTAD JOIN N1 HIGHWAY PROCEED ON R76 PROCEED ON R720 VIA STEYNSRUS PROCEED ON R70 VIA SENEGAL PROCEED ON R707 VIA MARGUAD PROCEED ON R708 VIA CLOCOLAN PROCEED ON R26 VIA PREHISTORIC ROCK PRINTINGS VIA LADYBRAND STRAIGHT TO MASERU BORDER IN THE REPUBLIC OF SOUTH AFRICA AND RETURN.

7.1.1.2. FOCHVILLE MAIN TAXI RANK (Origin), JOHANNESBURG WANDERES MAIN RANK (Destination) -GPWRDM(KTA)0701(1001FX1001M410187311)FROM FOCHVILLE LOSBERG TAXI RANK PROCEED STRAIGHT WITH LOSBERG STREET TO R500 INTO N12 EAST AND, JOIN M1 NORTH DRIVE UNTIL M2 EAST TO RISSIK STREET OFF RAMP PROCEED STRAIGHT AND TURN RIGHT INTO BREE STR.AND THEN LEFT INTO WANDERERS TAXI RANK.OFF LOAD AND LOAD GO BACK THROUGH WOLMARANS STR. ONTO M2 WEST TILL N12 AND STREIGHT BACK TO FOCHVILLE THE SAME WAY.

7.1.1.3. FOCHVILLE MAIN TAXI RANK (Origin), Mafikeng Taxi Rank (Destination) -GPWRDM(GFTS)0706(1001HD6000YX10208333)DEPARTURE FROM GREATER FOCHVILLE TAXI RANK TO DESTINATION MAHIKENG FROM FOCHVILLE TAXI RANK INTO LOSBERG STREET PROCEED TURN LEFT INTO SKOOL STREET PROCEED TURN RIGHT INTO COIN STREET PROCEED TURN LEFT INTO CHURCH STREET PROCEED LEFT INTO N12 PROCEED TRUN RIGHT INTO BLYVOOR MINE PROCEED TURN LEFT TO WELVERDIND PROCEED WELVERDIEND STRAIGHT TO KLERKSKRAAL PROCEED LEFT TO VENTERSDORP PROCEED STRAIGHT TO COLIGNY PROCEED STRAIGHT TO LICHTENBERG PROCEED STRAIGHT TO ITSOSENG PROCEED STRAIGHT TO MAHIKENG MAIN TAXI RANK AND RETURN.

- 7.1.1.4. FOCHVILLE MAIN TAXI RANK (Origin), Potchefstroom Taxi Rank (Destination) -GPWRDM(GFTS)0708(1001HD60011A10208338)DEPARTURE FROM GREATER FOCHVILLE TAXI RANK TO DESTINATION POTCHEFSROOM FROM FOCHVILLE TAXI RANK INTO TO LOSBERG STREET PROCEED TURN LEFT INTO SKOOL STREET PROCEED TURN RIGHT INTO COIN STREET PROCEED TURN LEFT INTO CHURCH STREET PROCEED TURN LEFT INTO N12 PROCEED STRAIGHT INTO POTCHEFSTROOM TOWN TURN RIGHT INTO POTGIETER STREET PROCEED INTO GOUW STRAIGHT INTO MAIN TAXI RANK AND RETURN.
- 7.1.1.5. FOCHVILLE MAIN TAXI RANK (Origin), VEREENIGING TAXIDO JUCTION TAXI RANK (Destination) -GPWRDM(KTA)0705(1001FX1001I310187307)FROM FOCHVILLE LOSBERG TAXI RANK TO LOOPSPRUIT STREET, INTO R500 TO R54 INTO R553 AND TURN RIGHT UNTIL TO VEREENIGING TAXI RANK.OFF LOAD AND LOAD AND GO BACK THE SAME WAY.
- 7.1.1.6. Kokosi EXT 1 (Mogale Street) (Origin), FOCHVILLE MAIN TAXI RANK (Destination) -GPWRDM(KTA)0704(10000S1001FX00187308)FROM KOKOSI TAXI RANK (BEN SHIBURI STREET) INTO CHURCH STREET AND TURN RIGHT INTO DU PREEZ STREET,TURN LEFT INTO SKOOL STREET ,TURN RIGHT INTO LOSBERG STREET AND TURN LEFT INTO FOCHVILLE TAXI RANK AND GO BACK THE SAME WAY AFTER OFF LOADING AND LOADING.
- 7.1.1.7. FOCHVILLE MAIN TAXI RANK (Origin), CARLETONVILLE MAIN TAXI RANK (Destination) -GPWRDM(KTA)0703(1001FX10000M10187310)FROM FOCHVILLE LOSBERG TAXI RANK TO LOSBERG STREET ,INTO R500,PROCEED UNTILL N12 FOURWAY STOP,DRIVE STRAIGHT PAST UP TO CARLTONVILLE AND TURN LEFT INTO CARLTONVILLE TAXI RANK,OFF LOAD AND LOAD AND DRIVE BACK THE SAME ROUTE.

1) AOGPGP0121216 2) AA HAMEL 7106285472088	 16260 stand, extension 12, kagiso, 1754 Magaliesburg
8	Rural Taxi Association
4) not available New OL6)	5) 1 x 15 (Seating) Gazette Number: GPGWR274(NEW APPLICATIONS) (03 Apr 2017)

7.1.) Proposed List of Routes

- 7.1.1.) Minibus taxi-type service
- 7.1.1.1. MAGALIES MAIN TAXI RANK (R24) (Origin), RANDFONTEIN STATION MAIN TAXI RANK (Destination) -GPWRDM(MARUTA)1303(1000C01001G110154503)FROM MAGALIESBURG MAIN TAXI RANK, LOAD, TURN LEFT INTO FIRST STREET, TURN RIGHT INTO R509, PROCEED INTO R24, TURN RIGHT INTO ORIENT RAIL ROAD, PROCEED STRAIGHT TO BRAANDVLEI, PROCEED STRAIGHT TO BOTHA STREET, TURN LEFT INTO LAZAR AVENUE, TURN RIGHT INTO STEP STREET, TURN RIGHT INTO SUTHERLAND STREET, TURN LEFT INTO STATION STREET INTO RANDFONTEIN STATION MAIN TAXI RANK, DROP OFF AND LOAD. RETURN BACK ON SAME ROUTE
- 7.1.1.2. MAGALIESBURG MAIN TAXI RANK (Origin), KRUGERSDORP MAIN TAXI RANK (LUIPAARD STREET) (Destination) -GPWRDM(MARUTA)1304(1001GK1000CF00154505)FROM MAGALIESBURG TOWNSHIP FOURWAY STOP ON SCHOEMAN AND RELEBOGILE STREETS, LOAD, PROCEED STRAIGHT INTO SCHOEMAN STREET, TURN LEFT INTO R509, PROCEED TO MAGALIESBURG MAIN TAXI RANK DROP OFF AND LOAD, PROCEED BACK INTO R509, PROCEED TO R24, PROCEED TO ORIENT HILLS DROP OFF AND LOAD, PROCEED TO TARALTON DROP OFF ONLY, PROCEED TO WATERVAL DROP OFF ONLY, PROCEED AND TURN RIGHT INTO LUIPAARD STREET AND TURN RIGHT INTO KRUGERSDORP MAIN TAXI RANK ON LUIPAARD STREET, DROP OFF AND LOAD. RETURN BACK ON SAME ROUTE TO MAGALIESBURG FOURWAY STOP ON SCHOEMAN AND RELEBOGILE STREET
- 7.1.1.3. MAGALIESBURG MAIN TAXI RANK (Origin), Swartruggens (Swartruggens) (Destination) -GPWWRDM(MARUTA)1301(1001GK62014J10163960)FROM MAGALIESBURG TAXI RANK LOAD, TURN LEFT INTO FIRST STREET, TURN LEFT INTO R24, TURN LEFT R509, PROCEED STRAIGHT INTO BOONS DROP OFF AND LOAD, ALONG THE ROUTE, PROCEED STRAIGHT INTO DERBY, DROP OF AND LOAD, PROCED STRAIGHT INTO KOSTER, DROP OFF AND LOAD, TURN RIGHT INTO GERMISON STREET IN KOSTER, TURN LEFT INTO N4, PROCEED STRAIGHT INTO SWARTRUGGENS, TURN RIGHT INTO SWARTRUGGENS TAXI RANK DROP OFF AND LOAD AND RETURN BACK SAME ROUTE TO MAGALIESBURG MAIN TAXI RANK.
- 7.1.1.4. MAGALIESBURG MAIN TAXI RANK (Origin), Rustenburg Taxi Rank(Rustenburg) (Destination) -GPWRDM(MARUTA)1302(1001GK6000YJ10163962)FROM MAGALIESBURG TAXI RANK LOAD, TURN LEFT TO FIRST STREET, TURN LEFT INTO R509, TURN RIGHT INTO R24,PROCEED STRAIGHT INTO MANHARAAND DROP OFF AND LOAD,TURN LEFT INTO VAN STADEN IN RUSTENBURG,TURN RIGHT INTO THABO MBEKI STREET,TURN RIGHT INTO RUSTENBURG TAXI RANK DROP OFF AND LOAD. RETURN ROUTE:FROM THE RANK TURN LEFT INTO R560,DOORNSRUIT,PROCEED STRAIGHT TO

HEKPOORT, PROCEED AND TURN RIGHT INTO R563, TURN RIGHT INTO WATERVAL BEKKERSKOOL, TURN LEFT INTO R24, TURN LEFT INTO R509, TURN RIGHT INTO FIRST STREET, INTO MAGALIESBURG TAXI RANK.

5) 1 x 15 (Seating)

Gazette Number:

3) 81 ONTODEKKERS ROAD, WESTGATE, WESTGATE,

(03 Apr 2017)

GPGWR274(NEW APPLICATIONS)

1734 WEDELA TAXI ASSOCIATION

1) AOGPGP0121237 2) JM ZIKALALA 7408095624084

4) not available New OL

6)

6

7.1.) Proposed List of Routes

7.1.1.) Minibus taxi-type service

- 7.1.1.1. WEDELA MAIN TAXI RANK (Origin), WESTERN DEEP LEVEL MINE TAXI RANK (Destination) -GPWRDMWETA1904(10000B1001HE00050435)FROM WEDELA MAIN TAXI RANK, LOAD, PROCEED TO WESTERN DEEP LEVELS; MPONENG MINE AND SAVUKA MINE, DROP OFF AND LOAD, PROCEED TO EKHAYELIHLE SETTLEMENT, DROP OFF AND LOAD, PROCEED TO TAUTONA MINE DROP OFF AND LOAD.RETURN THE SAME ROUTE.
- 7.1.1.2. ELANDSRAND GOLD MINE TAXI RANK (Origin), FOCHVILLE MAIN TAXI RANK (Destination) -GPWRDMWETA1913(1001HC1001HD00050429)FROM ELANDSRAND D MINE TAXI RANK, PROCEED AND TURN LEFT INTO BLYVOOR ROAD, PROCEED AND TURN LEFT INTO N12, TURN RIGHT INTO ELANDSFONTEIN/FOCHVILLE ROAD, PROCEED AND TURN RIGHT INTO KOKOSI TOWNSHIP, TURN LEFT INTO BEN SHIBURU STREET, PROCEED INTO KOKOSI TAXI RANK, DROP OFF AND LOAD, RETURN BACK INTO ELANDSFONTEIN/FOCHVILLE ROAD, PROCEED TO ZENEX GARAGE DROP OFF AND LOAD, TURN RIGHT INTO STEYN STREET, TURN LEFT INTO SKOOL STREET, PROCEED INTO FOCHVILLE MAIN TAXI RANK, DROP OFF AND LOAD AND BACK THE SAME ROUTE.
- 7.1.1.3. ELANDSRAND GOLD MINE TAXI RANK (Origin), KHUTSONG EXTENSION 3 MAIN TAXI RANK (NXUMALO STREET) (Destination) - GPWRDMWETA1919(1001HC10000E00050430)FROM ELANDSRAND GOLD MINE MAIN TAXI RANK, LOAD, PROCEED AND TURN LEFT INTO BLYVOOR ROAD, AND TURN RIGHT INTO DEELKRAAL /WELDVERDIEND ROAD, PROCEEED AND TURN LEFT INTO DEELKRAAL MAIN ROAD, DROP - OFF AT DEELKRAAL VILLAGE, PROCEED TO DEELKRAAL MAIN TAXI RANK, DROP OFF AND LOAD, AND RETURN BACK ONTO DEELKRAL/WELVERDIEND ROAD, PROCEED AND TURN RIGHT INTO WELVERDIEND/CARLETONVILLE ROAD AND TURN LEFT INTO SEVENTEENTH AVENUE, TURN RIGHT INTO 15TH AVENUE, TURN LEFT INTO SOMPANNE DRIVE, TURN LEFT INTO NZWANZWA DRIVE, AND PROCEED UP TO EXT 3 TAXI RANK, DROP OFF, PROCEED TO CARLTONVILLE MAIN TAXI RANK, DROP OFF AND LOAD.

RETURN ROUTE, FROM CARLTONVILLE MAIN TAXI RANK, TURN RIGHT INTO OSMIUM STREET, TURN RIGHT INTO KAOLINE STREET, PROCEED AND TURN LEFT INTO DOLLOMITE STREET, TURN RIGHT INTO R501, TURN LEFT INTO BLYVOOR ROAD, PROCEED TO NEW VILLAGE, DROP OFF AND LOAD, PROCEED TO BLYVOOR SPAR DROP OFF AND LOAD, PROCEDD TO ELLANDSRAND MINE, DROP OFF AND LOAD AT MAIN TAXI RANK, PROCEED TO WEDELA ON WEDELA/ELANDSRAND MINE ROAD. ENTER WEDELA AT SECOND AVENUE, TURN RIGHT INTO THIRD AVENUE, TURN LEFT INTO FIRST AVENUE, ENTER THE WEDELA MAIN TAXI RANK

- 7.1.1.4. ELANDSRAND GOLD MINE TAXI RANK (Origin), CARLETONVILLE MAIN TAXI RANK (Destination) -GPWRDMWETA1903(1001HC10000M00050431)FROM ELANDSRAND TAXI RANK, LOAD, PROCEED AND TURN RIGHT INTO BLYVOOR ROAD, DROP OFF AND LOAD AT BLYVOOR SPAR, PROCEED TO NEW VILLAGE, DROP OFF AND LOAD, PROCEED AND PASS BLYVOOR LAERSKOOL AND POST OFFICE, TURN RIGHT INTO R501 TURN LEFT INTO DOLOMITE STREET, TURN RIGHT INTO KAOLIN STREET, TURN LEFT AT OLD OK STORE, TURN RIGHT INTO ONYX DRIVE, PROCEED AND TURN RIGHT INTO CARLTONVILLE MAIN TAXI RANK, DROP OFF AND LOAD AND BACK THE SAME ROUTE.
- 7.1.1.5. WEDELA MAIN TAXI RANK (Origin), CARLETONVILLE MAIN TAXI RANK (Destination) -GPWRDMWETA1902(10000B10000M00050432)FROM WEDELA MAIN TAXI RANK, LOAD PROCEED TO ELANDSRAND, TURN RIGHT INTO BLYVOOR ROAD, DROP OFF AND LOAD, PROCEED PASS BLYVOOR MINES, TURN RIGHT INTO R501 TURN LEFT INTO DOLOMITE STREET, TURN RIGHT INTO KAOLIN STREET, TURN LEFT AT OLD OK STORE, TURN RIGHT INTO ONYX DRIVE, TURN RIGHT INTO CARLTONVILLE MAIN TAXI RANK, DROP OFF AND LOAD AND BACK THE SAME ROUTE
- 7.1.1.6. WEDELA MAIN TAXI RANK (Origin), FOCHVILLE MAIN TAXI RANK (Destination) -GPWRDMWETA1912(10000B1001HD00050433)FROM WEDELA MAIN TAXI RANK, LOAD, PROCEED PASS EXT-3, PROCEED AND TURN LEFT INTO BLYVOOR ROAD, TURN LEFT INTO N12, PROCEED AND TURN RIGHT INTO ELANDSFONTEIN, FOCHVILLE ROAD, PROCEED AND TURN RIGHT INTO KOKOSI TOWNSHIP, TURN LEFT INTO BEN SHIBURU STREET AND PROCEED TO KOKOSI TAXI RANK, DROP OFF, TURN BACK INTO ELANDSFONTEIN AND FOCHVILLE ROAD, PROCEED TO ZENEX GARAGE, DROP OFF AND LOAD, TURN RIGHT INTO STEYN STREET, TURN LEFT INTO SKOOL STREET, PROCEED INTO FOCHVILLE MAIN TAXI RANK, DROP OFF AND LOAD.RETURN THE SAME ROUTE.

7.1.1.7. WEDELA MAIN TAXI RANK (Origin), CARLETONVILLE MAIN TAXI RANK (Destination) -GPWRDMWETA1914(10000B10000M00050434)FROM WEDELA MAIN TAXI RANK, LOAD, PROCEED TO SAVUKA MINE, PASS EKHAYELIHLE RESIDENCE, PROCEED AND TURN LEFT INTO R500, DROP OFF AT LESLEY WILLIAMS HOSPITAL, PROCEED INTO ANNAN ROAD, DROP OFF AT 007 SHOPPING COMPLEX, PROCEED TO CARLETON JONES HIGH SCHOOL, PROCEED AND TURN LEFT INTO ONYX DRIVE, TURN LEFT INTO CARLTONVILLE MAIN TAXI RANK, DROP OFF AND LOAD AND BACK THE SAME ROUTE ALSO ALTERNATIVE TO ROUTE: GPWRDMWETA1902

1) AOGPGP012125	57 2) Petrus Seabata Molelle 590826575	10803) 434 Kgampe street, KOKOSI LOCATION, FOCHVILL	E,
6		2515 GREATER FOCHVILLE TRANSPORT	
		SERVICES	
not available	New OL	5) 1 x 15 (Seating)	
6)		Gazette Number: GPGWR274(NEW APPLICATIONS) (03 Apr 2017))

7.1.) Proposed List of Routes

7.1.1.) Minibus taxi-type service

- 7.1.1.1. FOCHVILLE MAIN TAXI RANK (Origin), VEREENIGING TAXIDO JUCTION TAXI RANK (Destination) -GPWRDM(KTA)0705(1001FX1001I310187307)FROM FOCHVILLE LOSBERG TAXI RANK TO LOOPSPRUIT STREET, INTO R500 TO R54 INTO R553 AND TURN RIGHT UNTIL TO VEREENIGING TAXI RANK.OFF LOAD AND LOAD AND GO BACK THE SAME WAY.
- 7.1.1.2. Kokosi EXT 1 (Mogale Street) (Origin), FOCHVILLE MAIN TAXI RANK (Destination) -GPWRDM(KTA)0704(10000S1001FX00187308)FROM KOKOSI TAXI RANK (BEN SHIBURI STREET) INTO CHURCH STREET AND TURN RIGHT INTO DU PREEZ STREET,TURN LEFT INTO SKOOL STREET,TURN RIGHT INTO LOSBERG STREET AND TURN LEFT INTO FOCHVILLE TAXI RANK AND GO BACK THE SAME WAY AFTER OFF LOADING AND LOADING.
- 7.1.1.3. FOCHVILLE MAIN TAXI RANK (Origin), CARLETONVILLE MAIN TAXI RANK (Destination) -GPWRDM(KTA)0703(1001FX10000M10187310)FROM FOCHVILLE LOSBERG TAXI RANK TO LOSBERG STREET ,INTO R500,PROCEED UNTILL N12 FOURWAY STOP,DRIVE STRAIGHT PAST UP TO CARLTONVILLE AND TURN LEFT INTO CARLTONVILLE TAXI RANK,OFF LOAD AND LOAD AND DRIVE BACK THE SAME ROUTE.
- 7.1.1.4. FOCHVILLE MAIN TAXI RANK (Origin), JOHANNESBURG WANDERES MAIN RANK (Destination) -GPWRDM(KTA)0701(1001FX1001M410187311)FROM FOCHVILLE LOSBERG TAXI RANK PROCEED STRAIGHT WITH LOSBERG STREET TO R500 INTO N12 EAST AND, JOIN M1 NORTH DRIVE UNTIL M2 EAST TO RISSIK STREET OFF RAMP PROCEED STRAIGHT AND TURN RIGHT INTO BREE STR.AND THEN LEFT INTO WANDERERS TAXI RANK.OFF LOAD AND LOAD GO BACK THROUGH WOLMARANS STR. ONTO M2 WEST TILL N12 AND STREIGHT BACK TO FOCHVILLE THE SAME WAY.
- 7.1.1.5. FOCHVILLE MAIN TAXI RANK (Origin), Mafikeng Taxi Rank (Destination) -GPWRDM(GFTS)0706(1001HD6000YX10208333)DEPARTURE FROM GREATER FOCHVILLE TAXI RANK TO DESTINATION MAHIKENG FROM FOCHVILLE TAXI RANK INTO LOSBERG STREET PROCEED TURN LEFT INTO SKOOL STREET PROCEED TURN RIGHT INTO COIN STREET PROCEED TURN LEFT INTO CHURCH STREET PROCEED LEFT INTO N12 PROCEED TRUN RIGHT INTO BLYVOOR MINE PROCEED TURN LEFT TO WELVERDIND PROCEED WELVERDIEND STRAIGHT TO KLERKSKRAAL PROCEED LEFT TO VENTERSDORP PROCEED STRAIGHT TO COLIGNY PROCEED STRAIGHT TO LICHTENBERG PROCEED STRAIGHT TO ITSOSENG PROCEED STRAIGHT TO MAHIKENG MAIN TAXI RANK AND RETURN.
- 7.1.1.6. FOCHVILLE MAIN TAXI RANK (Origin), Potchefstroom Taxi Rank (Destination) -GPWRDM(GFTS)0708(1001HD60011A10208338)DEPARTURE FROM GREATER FOCHVILLE TAXI RANK TO DESTINATION POTCHEFSROOM FROM FOCHVILLE TAXI RANK INTO TO LOSBERG STREET PROCEED TURN LEFT INTO SKOOL STREET PROCEED TURN RIGHT INTO COIN STREET PROCEED TURN LEFT INTO CHURCH STREET PROCEED TURN LEFT INTO N12 PROCEED STRAIGHT INTO POTCHEFSTROOM TOWN TURN RIGHT INTO POTGIETER STREET PROCEED INTO GOUW STRAIGHT INTO MAIN TAXI RANK AND RETURN.
- 7.1.1.7. MPONENG MINE TAXI RANK (Western Deep levels South) (Origin), Ladybrand (Ladybrand) (Destination) -GPWRDM(GFTS)0709(1001EZ72012T10208339)DEPARTURE FROM MPONENG-MINE TO DESTINATION MASERU – BORDER
 FROM MPONENG MINE TAXI RANK TURN LEFT INTO N12, PROCEED ON ROUTE TURN RIGHT INTO R500
 PROCEED ENTER PARYS TOWN PROCEED ON BREE STREET THROUGH VREDEFORD PROCEED ON R72 TO

KROONSTAD JOIN N1 HIGHWAY PROCEED ON R76 PROCEED ON R720 VIA STEYNSRUS PROCEED ON R70 VIA SENEGAL PROCEED ON R707 VIA MARGUAD PROCEED ON R708 VIA CLOCOLAN PROCEED ON R26 VIA PREHISTORIC ROCK PRINTINGS VIA LADYBRAND STRAIGHT TO MASERU BORDER IN THE REPUBLIC OF SOUTH AFRICA AND RETURN.

1) AOGPGP0121361 0	2) K.L. NTILANE 8809146341082	,	ON 1 INGWE STREET, FOCHVILLE, WEDELA TAXI ASSOCIATION
 4) not available 6) 	New OL	5) 1 x 13 (Seating) Gazette Number:	GPGWR274(NEW APPLICATIONS) (03 Apr 2017)

7.1.) Proposed List of Routes

7.1.1.) Minibus taxi-type service

7.1.1.1. ELANDSRAND GOLD MINE TAXI RANK (Origin), FOCHVILLE MAIN TAXI RANK (Destination) -GPWRDMWETA1913(1001HC1001HD00050429)FROM ELANDSRAND D MINE TAXI RANK, PROCEED AND TURN LEFT INTO BLYVOOR ROAD, PROCEED AND TURN LEFT INTO N12, TURN RIGHT INTO ELANDSFONTEIN/FOCHVILLE ROAD, PROCEED AND TURN RIGHT INTO KOKOSI TOWNSHIP, TURN LEFT INTO BEN SHIBURU STREET, PROCEED INTO KOKOSI TAXI RANK, DROP OFF AND LOAD, RETURN BACK INTO ELANDSFONTEIN/FOCHVILLE ROAD, PROCEED TO ZENEX GARAGE DROP OFF AND LOAD, TURN RIGHT INTO STEYN STREET, TURN LEFT INTO SKOOL STREET, PROCEED INTO FOCHVILLE MAIN TAXI RANK, DROP OFF AND LOAD AND BACK THE SAME ROUTE.

- 7.1.1.2. ELANDSRAND GOLD MINE TAXI RANK (Origin), CARLETONVILLE MAIN TAXI RANK (Destination) -GPWRDMWETA1903(1001HC10000M00050431)FROM ELANDSRAND TAXI RANK, LOAD, PROCEED AND TURN RIGHT INTO BLYVOOR ROAD, DROP OFF AND LOAD AT BLYVOOR SPAR, PROCEED TO NEW VILLAGE, DROP OFF AND LOAD, PROCEED AND PASS BLYVOOR LAERSKOOL AND POST OFFICE, TURN RIGHT INTO R501 TURN LEFT INTO DOLOMITE STREET, TURN RIGHT INTO KAOLIN STREET, TURN LEFT AT OLD OK STORE, TURN RIGHT INTO ONYX DRIVE, PROCEED AND TURN RIGHT INTO CARLTONVILLE MAIN TAXI RANK, DROP OFF AND LOAD AND BACK THE SAME ROUTE.
- 7.1.1.3. WEDELA MAIN TAXI RANK (Origin), FOCHVILLE MAIN TAXI RANK (Destination) -GPWRDMWETA1912(10000B1001HD00050433)FROM WEDELA MAIN TAXI RANK, LOAD, PROCEED PASS EXT-3, PROCEED AND TURN LEFT INTO BLYVOOR ROAD, TURN LEFT INTO N12, PROCEED AND TURN RIGHT INTO ELANDSFONTEIN, FOCHVILLE ROAD, PROCEED AND TURN RIGHT INTO KOKOSI TOWNSHIP, TURN LEFT INTO BEN SHIBURU STREET AND PROCEED TO KOKOSI TAXI RANK, DROP OFF, TURN BACK INTO ELANDSFONTEIN AND FOCHVILLE ROAD, PROCEED TO ZENEX GARAGE, DROP OFF AND LOAD, TURN RIGHT INTO STEYN STREET, TURN LEFT INTO SKOOL STREET, PROCEED INTO FOCHVILLE MAIN TAXI RANK, DROP OFF AND LOAD.RETURN THE SAME ROUTE.
- 7.1.1.4. WEDELA MAIN TAXI RANK (Origin), WESTERN DEEP LEVEL MINE TAXI RANK (Destination) -GPWRDMWETA1904(10000B1001HE00050435)FROM WEDELA MAIN TAXI RANK, LOAD, PROCEED TO WESTERN DEEP LEVELS; MPONENG MINE AND SAVUKA MINE, DROP OFF AND LOAD, PROCEED TO EKHAYELIHLE SETTLEMENT, DROP OFF AND LOAD, PROCEED TO TAUTONA MINE DROP OFF AND LOAD.RETURN THE SAME ROUTE.
- 7.1.1.5. WEDELA MAIN TAXI RANK (Origin), CARLETONVILLE MAIN TAXI RANK (Destination) -GPWRDMWETA1914(10000B10000M00050434)FROM WEDELA MAIN TAXI RANK, LOAD, PROCEED TO SAVUKA MINE, PASS EKHAYELIHLE RESIDENCE, PROCEED AND TURN LEFT INTO R500, DROP OFF AT LESLEY WILLIAMS HOSPITAL, PROCEED INTO ANNAN ROAD, DROP OFF AT 007 SHOPPING COMPLEX, PROCEED TO CARLETON JONES HIGH SCHOOL, PROCEED AND TURN LEFT INTO ONYX DRIVE, TURN LEFT INTO CARLTONVILLE MAIN TAXI RANK, DROP OFF AND LOAD AND BACK THE SAME ROUTE ALSO ALTERNATIVE TO ROUTE: GPWRDMWETA1902
- 7.1.1.6. WEDELA MAIN TAXI RANK (Origin), CARLETONVILLE MAIN TAXI RANK (Destination) -GPWRDMWETA1902(10000B10000M00050432)FROM WEDELA MAIN TAXI RANK, LOAD PROCEED TO ELANDSRAND, TURN RIGHT INTO BLYVOOR ROAD, DROP OFF AND LOAD, PROCEED PASS BLYVOOR MINES, TURN RIGHT INTO R501 TURN LEFT INTO DOLOMITE STREET, TURN RIGHT INTO KAOLIN STREET, TURN LEFT AT OLD OK STORE, TURN RIGHT INTO ONYX DRIVE, TURN RIGHT INTO CARLTONVILLE MAIN TAXI RANK, DROP OFF AND LOAD AND BACK THE SAME ROUTE
- 7.1.1.7. ELANDSRAND GOLD MINE TAXI RANK (Origin), KHUTSONG EXTENSION 3 MAIN TAXI RANK (NXUMALO STREET) (Destination) - GPWRDMWETA1919(1001HC10000E00050430)FROM ELANDSRAND GOLD MINE MAIN TAXI RANK, LOAD, PROCEED AND TURN LEFT INTO BLYVOOR ROAD, AND TURN RIGHT INTO DEELKRAAL /WELDVERDIEND ROAD, PROCEEED AND TURN LEFT INTO DEELKRAAL MAIN ROAD, DROP - OFF AT DEELKRAAL VILLAGE, PROCEED TO DEELKRAAL MAIN TAXI RANK, DROP OFF AND LOAD, AND RETURN BACK ONTO DEELKRAL/WELVERDIEND ROAD, PROCEED AND TURN RIGHT INTO WELVERDIEND/CARLETONVILLE

ROAD AND TURN LEFT INTO SEVENTEENTH AVENUE, TURN RIGHT INTO 15TH AVENUE, TURN LEFT INTO SOMPANNE DRIVE, TURN LEFT INTO NZWANZWA DRIVE, AND PROCEED UP TO EXT 3 TAXI RANK, DROP OFF, PROCEED TO CARLTONVILLE MAIN TAXI RANK, DROP OFF AND LOAD.

RETURN ROUTE, FROM CARLTONVILLE MAIN TAXI RANK, TURN RIGHT INTO OSMIUM STREET, TURN RIGHT INTO KAOLINE STREET, PROCEED AND TURN LEFT INTO DOLLOMITE STREET, TURN RIGHT INTO R501, TURN LEFT INTO BLYVOOR ROAD, PROCEED TO NEW VILLAGE, DROP OFF AND LOAD, PROCEED TO BLYVOOR SPAR DROP OFF AND LOAD, PROCEDD TO ELLANDSRAND MINE, DROP OFF AND LOAD AT MAIN TAXI RANK, PROCEED TO WEDELA ON WEDELA/ELANDSRAND MINE ROAD. ENTER WEDELA AT SECOND AVENUE, TURN RIGHT INTO THIRD AVENUE, TURN LEFT INTO FIRST AVENUE, ENTER THE WEDELA MAIN TAXI RANK

1) AOGPGP0121431 2) TP MAKGOE 7211155868082 5	3) 11348 EXT 7 WARROR STREET, MOHLAKENG, WESTRAND, 1759 BLACK UNION OF SOUTHERN AFRICA TAXI OPERATORS
4) not available New OL6)	5) 1 x 15 (Seating) Gazette Number: GPGWR274(NEW APPLICATIONS) (03 Apr 2017)

7.1.) Proposed List of Routes

- 7.1.1.) Minibus taxi-type service
- 7.1.1.1. CARLETONVILLE MAIN TAXI RANK (Origin), MARABASTAD MAIN TAXI RANK (Destination) -GPWRDM(BUSATO)0106(10000M1000LO10048562)FROM CARLTONVILLE MAIN TAXI RANK, LOAD, TURN RIGHT INTO ONYX RYLAAN, TURN LEFT INTO ANNAN ROAD, PROCEED AND TURN LEFT INTO STATION STREET, TURN RIGHT INTO ADA STREET, PROCEED INTO R500, PROCEED INTO R47,TURN RIGHT INTO R24, PROCEED INTO R563,TURN LEFT INTO R47, PROCEED AND JOIN R28. TURN LEFT INTO R511, ENTER CHURCH STREET AND ENTER PRETORIA (MARABASTAD) TAXI RANK, DROP OFF AND LOAD, AND RETURN BACK THE SAME ROUTE TO CARLETONVILLE.
- 7.1.1.2. CARLETONVILLE MAIN TAXI RANK (Origin), EVATON TEMPORARY ALLOCATED TAXI RANK (Destination) -GPWRDM(BUSATO)0102(10000M1205SE10048565)FROM CARLTONVILLE MAIN TAXI RANK, LOAD TURN LEFT INTO OSMIUM STREET, TURN RIGHT INTO ANNAN ROAD, EXITING INTO R500 ROAD TO PARYS, TURN LEFT INTO RAATSAKRAAL ROAD AND TURN LEFT INTO GOLDEN HIGHWAY R553, TURN RIGHT INTO MOSHOESHOE STREET, TURN RIGHT INTO ADAMS STREET AND TURN LEFT INTO WEST STREET, ENTERING THE EVATON MAIN TAXI RANK, DROP OFF AND LOAD AND RETURN BACK TO CARLETONVILLE MAIN TAXI RANK.
- 7.1.1.3. CARLETONVILLE MAIN TAXI RANK (Origin), Randfontein Station (Randfontein) (Destination) -GPWRDM(BUSATO)0101(10000M1000C110048559)FROM CARLTONVILLE MAIN TAXI RANK, LOAD, TURN RIGHT INTO ONYX DRIVE; TURN LEFT INTO ANNAN ROAD, TURN RIGHT INTO STATION STREET, EXITING INTO R501 ROAD TO RANDFONTEIN. TURN LEFT INTO MERCEDES STREET, TURN LEFT INTO FEDLER STREET, TURN LEFT INTO SECOND STREET AND TURN RIGHT INTO STATION STREET TAXI RANK, DROP OFF AND LOAD AND RETURN BACK TO CARLTONVILLE MAIN TAXI RANK THE SAME ROUTE
- 7.1.1.4. CARLETONVILLE MAIN TAXI RANK (Origin), BLYBANK MAIN TAXI RANK (Destination) -GPWRDMBUSATO0103(10000M1001IE00050841)FROM CARLTONVILLE MAIN TAXI RANK, LOAD, TURN RIGHT INTO ONYX DRIVE, TURN LEFT INTO ANNAN ROAD, TURN RIGHT INTO STATION STREET, PROCEED AND JOIN R501, TURN RIGHT INTO SEALYHAM LAAN, TURN RIGHT INTO PELICAN STREET AND TURN RIGHT INTO QUAIL STREET, ENTER THE BLYBANK TAXI RANK ON QUAIL STREET, DROP OFF AND LOAD AND RETURN BACK TO CARLTONVILLE MAIN TAXI RANK ON THE SAME ROUTE

 AOGPGP0121447 2) ME MOKOENA 6211110548085 9 not available New OL 	 3) 4340 EXT3, WEDELA, CARLETONVILLE, 2499 WEDELA TAXI ASSOCIATION 5) 1 x 15 (Seating) 	
6)	Gazette Number: GPGWR274(NEW APPLICATIONS) (03 Apr 2017)	

7.1.) Proposed List of Routes

7.1.1.) Minibus taxi-type service

7.1.1.1. ELANDSRAND GOLD MINE TAXI RANK (Origin), FOCHVILLE MAIN TAXI RANK (Destination) -GPWRDMWETA1913(1001HC1001HD00050429)FROM ELANDSRAND D MINE TAXI RANK, PROCEED AND TURN LEFT INTO BLYVOOR ROAD, PROCEED AND TURN LEFT INTO N12, TURN RIGHT INTO ELANDSFONTEIN/FOCHVILLE ROAD, PROCEED AND TURN RIGHT INTO KOKOSI TOWNSHIP, TURN LEFT INTO BEN SHIBURU STREET, PROCEED INTO KOKOSI TAXI RANK, DROP OFF AND LOAD, RETURN BACK INTO ELANDSFONTEIN/FOCHVILLE ROAD, PROCEED TO ZENEX GARAGE DROP OFF AND LOAD, TURN RIGHT INTO STEYN STREET, TURN LEFT INTO SKOOL STREET, PROCEED INTO FOCHVILLE MAIN TAXI RANK, DROP OFF AND LOAD AND BACK THE SAME ROUTE. 7.1.1.2. ELANDSRAND GOLD MINE TAXI RANK (Origin), KHUTSONG EXTENSION 3 MAIN TAXI RANK (NXUMALO STREET) (Destination) - GPWRDMWETA1919(1001HC10000E00050430)FROM ELANDSRAND GOLD MINE MAIN TAXI RANK, LOAD, PROCEED AND TURN LEFT INTO BLYVOOR ROAD, AND TURN RIGHT INTO DEELKRAAL //WELDVERDIEND ROAD, PROCEEED AND TURN LEFT INTO DEELKRAAL MAIN ROAD, DROP - OFF AT DEELKRAAL VILLAGE, PROCEED TO DEELKRAAL MAIN TAXI RANK, DROP OFF AND LOAD, AND RETURN BACK ONTO DEELKRAL/WELVERDIEND ROAD, PROCEED AND TURN LEFT INTO MEVERDIEND/CARLETONVILLE ROAD AND TURN LEFT INTO SEVENTEENTH AVENUE, TURN RIGHT INTO VELVERDIEND/CARLETONVILLE SOMPANNE DRIVE, TURN LEFT INTO NZWANZWA DRIVE, AND PROCEED UP TO EXT 3 TAXI RANK, DROP OFF, PROCEED TO CARLTONVILLE MAIN TAXI RANK, DROP OFF AND LOAD.

RETURN ROUTE, FROM CARLTONVILLE MAIN TAXI RANK, TURN RIGHT INTO OSMIUM STREET, TURN RIGHT INTO KAOLINE STREET, PROCEED AND TURN LEFT INTO DOLLOMITE STREET, TURN RIGHT INTO R501, TURN LEFT INTO BLYVOOR ROAD, PROCEED TO NEW VILLAGE, DROP OFF AND LOAD, PROCEED TO BLYVOOR SPAR DROP OFF AND LOAD, PROCEDD TO ELLANDSRAND MINE, DROP OFF AND LOAD AT MAIN TAXI RANK, PROCEED TO WEDELA ON WEDELA/ELANDSRAND MINE ROAD. ENTER WEDELA AT SECOND AVENUE, TURN RIGHT INTO THIRD AVENUE, TURN LEFT INTO FIRST AVENUE, ENTER THE WEDELA MAIN TAXI RANK

- 7.1.1.3. ELANDSRAND GOLD MINE TAXI RANK (Origin), CARLETONVILLE MAIN TAXI RANK (Destination) -GPWRDMWETA1903(1001HC10000M00050431)FROM ELANDSRAND TAXI RANK, LOAD, PROCEED AND TURN RIGHT INTO BLYVOOR ROAD, DROP OFF AND LOAD AT BLYVOOR SPAR, PROCEED TO NEW VILLAGE, DROP OFF AND LOAD, PROCEED AND PASS BLYVOOR LAERSKOOL AND POST OFFICE, TURN RIGHT INTO R501 TURN LEFT INTO DOLOMITE STREET, TURN RIGHT INTO KAOLIN STREET, TURN LEFT AT OLD OK STORE, TURN RIGHT INTO ONYX DRIVE, PROCEED AND TURN RIGHT INTO CARLTONVILLE MAIN TAXI RANK, DROP OFF AND LOAD AND BACK THE SAME ROUTE.
- 7.1.1.4. WEDELA MAIN TAXI RANK (Origin), CARLETONVILLE MAIN TAXI RANK (Destination) -GPWRDMWETA1902(10000B10000M00050432)FROM WEDELA MAIN TAXI RANK, LOAD PROCEED TO ELANDSRAND, TURN RIGHT INTO BLYVOOR ROAD, DROP OFF AND LOAD, PROCEED PASS BLYVOOR MINES, TURN RIGHT INTO R501 TURN LEFT INTO DOLOMITE STREET, TURN RIGHT INTO KAOLIN STREET, TURN LEFT AT OLD OK STORE, TURN RIGHT INTO ONYX DRIVE, TURN RIGHT INTO CARLTONVILLE MAIN TAXI RANK, DROP OFF AND LOAD AND BACK THE SAME ROUTE
- 7.1.1.5. WEDELA MAIN TAXI RANK (Origin), FOCHVILLE MAIN TAXI RANK (Destination) -GPWRDMWETA1912(10000B1001HD00050433)FROM WEDELA MAIN TAXI RANK, LOAD, PROCEED PASS EXT-3, PROCEED AND TURN LEFT INTO BLYVOOR ROAD, TURN LEFT INTO N12, PROCEED AND TURN RIGHT INTO ELANDSFONTEIN, FOCHVILLE ROAD, PROCEED AND TURN RIGHT INTO KOKOSI TOWNSHIP, TURN LEFT INTO BEN SHIBURU STREET AND PROCEED TO KOKOSI TAXI RANK, DROP OFF, TURN BACK INTO ELANDSFONTEIN AND FOCHVILLE ROAD, PROCEED TO ZENEX GARAGE, DROP OFF AND LOAD, TURN RIGHT INTO STEYN STREET, TURN LEFT INTO SKOOL STREET, PROCEED INTO FOCHVILLE MAIN TAXI RANK, DROP OFF AND LOAD.RETURN THE SAME ROUTE.
- 7.1.1.6. WEDELA MAIN TAXI RANK (Origin), CARLETONVILLE MAIN TAXI RANK (Destination) -GPWRDMWETA1914(10000B10000M00050434)FROM WEDELA MAIN TAXI RANK, LOAD, PROCEED TO SAVUKA MINE, PASS EKHAYELIHLE RESIDENCE, PROCEED AND TURN LEFT INTO R500, DROP OFF AT LESLEY WILLIAMS HOSPITAL, PROCEED INTO ANNAN ROAD, DROP OFF AT 007 SHOPPING COMPLEX, PROCEED TO CARLETON JONES HIGH SCHOOL, PROCEED AND TURN LEFT INTO ONYX DRIVE, TURN LEFT INTO CARLTONVILLE MAIN TAXI RANK, DROP OFF AND LOAD AND BACK THE SAME ROUTE ALSO ALTERNATIVE TO ROUTE: GPWRDMWETA1902
- 7.1.1.7. WEDELA MAIN TAXI RANK (Origin), WESTERN DEEP LEVEL MINE TAXI RANK (Destination) -GPWRDMWETA1904(10000B1001HE00050435)FROM WEDELA MAIN TAXI RANK, LOAD, PROCEED TO WESTERN DEEP LEVELS; MPONENG MINE AND SAVUKA MINE, DROP OFF AND LOAD, PROCEED TO EKHAYELIHLE SETTLEMENT, DROP OFF AND LOAD, PROCEED TO TAUTONA MINE DROP OFF AND LOAD.RETURN THE SAME ROUTE.

1) AOGPGP0121448 4	3 2) SJ MOLETSANE 6509115357083	, , ,	OBERHOLZER, CARLTONVILLE, 2502 OF SOUTHERN AFRICA TAXI
 4) not available 6) 	New OL	5) 1 x 15 (Seating) Gazette Number:	GPGWR274(NEW APPLICATIONS) (03 Apr 2017)

7.1.) Proposed List of Routes

7.1.1.) Minibus taxi-type service

7.1.1.1. CARLETONVILLE MAIN TAXI RANK (Origin), EVATON TEMPORARY ALLOCATED TAXI RANK (Destination) -GPWRDM(BUSATO)0102(10000M1205SE10048565)FROM CARLTONVILLE MAIN TAXI RANK, LOAD TURN LEFT

INTO OSMIUM STREET, TURN RIGHT INTO ANNAN ROAD, EXITING INTO R500 ROAD TO PARYS, TURN LEFT INTO RAATSAKRAAL ROAD AND TURN LEFT INTO GOLDEN HIGHWAY R553, TURN RIGHT INTO MOSHOESHOE STREET, TURN RIGHT INTO ADAMS STREET AND TURN LEFT INTO WEST STREET, ENTERING THE EVATON MAIN TAXI RANK, DROP OFF AND LOAD AND RETURN BACK TO CARLETONVILLE MAIN TAXI RANK.

- 7.1.1.2. CARLETONVILLE MAIN TAXI RANK (Origin), Randfontein Station (Randfontein) (Destination) -GPWRDM(BUSATO)0101(10000M1000C110048559)FROM CARLTONVILLE MAIN TAXI RANK, LOAD, TURN RIGHT INTO ONYX DRIVE; TURN LEFT INTO ANNAN ROAD, TURN RIGHT INTO STATION STREET, EXITING INTO R501 ROAD TO RANDFONTEIN. TURN LEFT INTO MERCEDES STREET, TURN LEFT INTO FEDLER STREET, TURN LEFT INTO SECOND STREET AND TURN RIGHT INTO STATION STREET TAXI RANK, DROP OFF AND LOAD AND RETURN BACK TO CARLTONVILLE MAIN TAXI RANK THE SAME ROUTE
- 7.1.1.3. CARLETONVILLE MAIN TAXI RANK (Origin), MARABASTAD MAIN TAXI RANK (Destination) -GPWRDM(BUSATO)0106(10000M1000LO10048562)FROM CARLTONVILLE MAIN TAXI RANK, LOAD, TURN RIGHT INTO ONYX RYLAAN, TURN LEFT INTO ANNAN ROAD, PROCEED AND TURN LEFT INTO STATION STREET, TURN RIGHT INTO ADA STREET, PROCEED INTO R500, PROCEED INTO R47,TURN RIGHT INTO R24, PROCEED INTO R563,TURN LEFT INTO R47, PROCEED AND JOIN R28. TURN LEFT INTO R511, ENTER CHURCH STREET AND ENTER PRETORIA (MARABASTAD) TAXI RANK, DROP OFF AND LOAD, AND RETURN BACK THE SAME ROUTE TO CARLETONVILLE.
- 7.1.1.4. CARLETONVILLE MAIN TAXI RANK (Origin), BLYBANK MAIN TAXI RANK (Destination) -GPWRDMBUSAT00103(10000M1001IE00050841)FROM CARLTONVILLE MAIN TAXI RANK, LOAD, TURN RIGHT INTO ONYX DRIVE, TURN LEFT INTO ANNAN ROAD, TURN RIGHT INTO STATION STREET, PROCEED AND JOIN R501, TURN RIGHT INTO SEALYHAM LAAN, TURN RIGHT INTO PELICAN STREET AND TURN RIGHT INTO QUAIL STREET, ENTER THE BLYBANK TAXI RANK ON QUAIL STREET, DROP OFF AND LOAD AND RETURN BACK TO CARLTONVILLE MAIN TAXI RANK ON THE SAME ROUTE

- 1) AOGPGP0121512 2) C MANGCAKA 6006166261082 3
- 3) 7334 EXT 5, KHUTSONG TOWNSHIP, CARLETONVILLE, 2499 CARLETONVILLE LOCAL AND LONG DISTANCE TAXI ASSOCIATION

4) not available New OL6)

5) 1 x 13 (Seating) Gazette Number: GPGWR274(NEW APPLICATIONS)

(03 Apr 2017)

7.1.) Proposed List of Routes7.1.1.) Minibus taxi-type service

- 7.1.1.1. CARLETONVILLE MAIN TAXI RANK (Origin), WESTERN DEEP MINE SHAFT 2,3,9 MINES (Destination) -GPWRDMCALLDTA0203(10000M1001IG00050843)CARLETONVILLE MAIN TAXI RANK, LOAD, TURN LEFT INTO OSMIUM STREET, TURN RIGHT INTO ANNAN ROAD, PROCEED TO CALTON JONES, OFFLOAD AND LOAD, PROCEED 007, OFFLOAD AND LOAD,PROCEED TO R500 TO LESLEY WILLIAM, OFFLOAD AND PICK UP, TURN RIGHT INTO WESTERN DEPP LEVEL BOOM GATE, PROCEED TO MINE SHAFTS 2,3,9 TAXI RANK, DROP OFF AND LOAD, RETURN THE SAME USING ROUTE
- 7.1.1.2. CARLETONVILLE MAIN TAXI RANK (Origin), ELANDSRAND MINE TEMPORARY TAXI RANK (Destination) -GPWRDMCALLDTA0222(10000M1001IH00050844)FROM CARLTONVILLE MAIN TAXI RANK, LOAD TURN RIGHT INTO OSMIUM STREET, TURN LEFT INTO RADIUM STREET, TURN RIGHT INTO KAOLIN STREET, ENTER DOLLOMITE STREET, PROCEED UNTIL T-JUNX, TURN RIGHT INTO POSCHEFSTROOM ROAD, PROCEED UNTILL BLYFOR MINE, PROCEED UNTIL ELANDRAND MINE BOOM GATE, PROCEED AND ENTER THE ELANDSRAND MINE TAXI RANK, DROP OFF AND LOAD, AND RETURN BACK THE SAME ROUTE.
- 7.1.1.3. KHUTSONG MAIN TAXI RANK (Origin), ELANDSRAND GOLD MINE TAXI RANK (Destination) -GPWRDMCALLDTA0223(1001II1001HC00050845)AFROM KHUTSONG TAXI RANK, LOAD, PROCEED STRAIGHT TO FOURWAY AND TURN LEFT INTO WONDERFONTEIN ROAD. AT THE T-JUNCTION, TURN RIGHT TO R500 ROAD, PROCEED OVER THE HIGH-WAY, PROCEED STRAIGHT TO ADA STREET, STRAIGHT TO CARBON STREET. AT THE ROBOT, TURN RIGHT TO ONYX DRIVE AND TURN LEFT INTO REDIUM STREET, AT T-JUNCTION, TURN RIGHT TO KAOLIN STREET, AT THE FOURWAY STOP TURN INTO DOLOMITE. PROCEED STRAIGHT TO T-JUNCTION, TURN RIGHT INTO POTCH & J-BURG ROAD, PROCEED AND TURN LEFT INTO BLYVOOR ROAD, PROCEED TO ELANDSRAND ROAD AND TURN LEFT TO ELANDSRAND GOLD MINE, DROP OFF AND LOAD, AND RETURN BACK SAME ROUTE TO KHUTSONG TAXI RANK.
- 7.1.1.4. CARLETONVILLE MAIN TAXI RANK (Origin), Matatiele Taxi Rank (Destination) -GPWRDM(CALLDTA)0202(10000M30012Z10124664)FROM CARLTONVILLE TAXI RANK LOAD,TURN RIGHT TO ANNAN ROAD AND PROCEED TO R500 PROCEED PASS FOCHVILLE, TURN LEFT TO SEBOKENG ROAD UNTIL T-JUNTION AND TURN RIGHT TO VANDEBIJL ROAD PROCEED TO FOUR WAY STOP AND TURN LEFT TO R54, PROCEED PASS VILIERS, TURN RIGHT TO N3, PROCEED PASS WADEN, HARRYSMITH, MOUNTROSE, ESCORT, MOOI RIVER TO HARWICK, TURN LEFT AT T- JUNTION ,TURN RIGHT TO R617, PASS BULWER, UNDERBURG,SWARTBERG TO KOKSTAD AND TURN RIGHT TO R56 PASS CERDAVIWME TO MATATIELE MAIN TAXI RANK OFF AND LOAD. RETURN THE SAME ROUTE TO CARLETONVILLE MAIN TAXI RANK.
- 7.1.1.5. CARLETONVILLE MAIN TAXI RANK (Origin), Butterworth AA (Mnquma Rural) (Destination) -GPWRDM(CALLDTA)0205(10000M3202OR10124665)FROM WEDELA MAIN TAXI RANK LOAD, THROUGH MPONENG MINE TURN LEFT INTO N12 PROCEED TURN RIGHT INTO R500 PASS FOCHVILLE TO PARYS TURN RIGHT INTO BREE STREET INTO R721 VREDEFORD R721 KROONSTAD TURN LEFT INTO N1 PASS VENTERSBURG PASS WINBURG PROCEED TO BLOEMFONTEIN TURN LEFT INTO N6 REDERSBURG TO SMITHFIELD THROUGH ROUXVILLE THROUGH ALIWAL NORTH THROUGH JAMES TOWN THROUGH QUEENSTOWN, TURN RIGHT TO COFIMVABA, PASS TSOMO, MQANDULI, TURN LEFT TO BUTTERWORTH MAIN TAXI RANK OFF LOAD AND LOAD. RETURN BACK SAME ROUTE REVERSED ROUTES THROUGH TOWNS AND CITIES AND ROUTE PER AGREEMENT.
- 7.1.1.6. CARLETONVILLE MAIN TAXI RANK (Origin), King Williams Town NU (Amahlati Rural) (Destination) -GPWRDM(CALLDTA)0209(10000M3204KM10124666)FROM WEDELA MAIN TAXI RANK LOAD, THROUGH MPONENG MINE TURN LEFT INTO N12 PROCEED TURN RIGHT INTO R500 PASS FOCHVILLE TO PARYS TURN RIGHT INTO BREE STREET INTO R721 VREDEFORD R721 KROONSTAD TURN LEFT INTO N1 PASS VENTERSBURG PASS WINBURG PROCEED TO BLOEMFONTEIN TURN LEFT INTO N6 REDERSBURG TO SMITHFIELD THROUGH ROUXVILLE THROUGH ALIWAL NORTH THROUGH JAMES TOWN THROUGH QUEENSTOWN DROP OFF PROCEED TO CATHCAT TO STURTERUHM AND TURN LEFT INTO R346 PROCEED TO KING WILLIAMS TOWN ENTER KING WILLIAMS TOWN MAIN TAXI RANK DROP OFF AND LOAD,

RETURN BACK THE SAME ROUTE.

7.1.1.7. CARLETONVILLE MAIN TAXI RANK (Origin), Umtata Main Rank (Destination) -

GPWRDM(CALLDTA)0207(10000M30014B10124667)FROM WEDELA MAIN TAXI RANK LOAD, TURN LEFT INTO BLYVOOR ROAD TURN RIGHT INTO N12 HIGH WAY TO POTCHESTROOM TURN LEFT INTO R501 TO VILJOENSKROON TURN RIGHT INTO R59 AND PROCEED TO BOTHAVILLE, TURN RIGHT INTO R30 VIA BOTHAVILLE, ELANDSRIDGE, ODENDAAL, WELKOM, THENUISSEN, BRANDFORT INTO N1 HIGHWAY IN BLOEMFONTEIN TURN LEFT INTO CHURCH STREET, TURN RIGHT INTO N6, PASS REDDERSBURG, SMITHFIELD, ROUXVILLE DROP OFF, ALIWAL NORTH DROP OFF, JAMESTOWN, QUEENSTOWN, TURN LEFT INTO R61, PASS QAMATA, COFIMVABA DROP OFF AND LOAD, TSOMO DROP AND LOAD, NGQAMAKWE DROP AND LOAD INTO N2 HIGH WAY THROUGH BUTTERWORTH DROP AND LOAD, IDUTYWA DROP AND LOAD, QUNU TO UMTATA MAIN TAXI RANK

ALTERNATIVELY ALIWAL NORTH TURN LEFT INTO R58 PASS LADY GREY PASS AND DROP OFF AT BARKLEY EAST AND PROCEED TO ELLIOT DROP OFF TURN RIGHT INTO R56 TURN LEFT INTO CALA ROAD TURN LEFT INTO ENGCOBO DRO OFF TURN LEFT INTO R61 THROUGH ENGCOBO PROCEED TO UMTATA MAIN TAXI RANK DROP OFF AND LOAD,

RETURN BACK THE SAME ROUTE.

- 7.1.1.8. CARLETONVILLE MAIN TAXI RANK (Origin), Ventersdorp Main Rank (Destination) -GPWRDM(CALLDTA)0212(10000M60011M10124668)FROM CARLTONVILLE TAXI RANK LOAD, PROCEED STRAIGHT TO ONYX DRIVE, TURN LEFT TO ANNAN ROAD AND ENTER R501 TO POTCHEFSTROOM ROAD. TURN RIGHT AND CROSS THE RAILWAY LINE THROUGH WELVERDIEN TO R30 ROAD PROCEEDING TO KLERKSKRAAL. AT THE T-JUNCTION, TURN LEFT TO R47 TO VENTERSDORP AND TURN RIGHT TO DE LANGE STREET, PROCEED STRAIGHT INTO VENTERSDORP TAXI RANK OFF LOAD AND LOAD AND RETURN BACK THE SAME ROUTE
- 7.1.1.9. CARLETONVILLE MAIN TAXI RANK (Origin), Umzimkhulu Taxi Rank (Destination) -GPWRDM(CALLDTA)0225(10000M20012T10124674)FROM CARLETONVILLE MAIN TAXI RANK LOAD, TURN LEFT INTO BLYVOOR ROAD PROCEED TURN LEFT INTO N12 PROCEED INTO N3 PASS VILLIERS TURN LEFT PASS HARRISMITH PASS VAN REENEN PASS ESCORT PASS MOOI RIVER PASS HOWICK PROCEED TO PIETERMARITZBURG INTO R56 TO UMZIMKHULU DROP OFF AND LOAD. AND BACK WITH R56 PROCEED TO IXOPO ENTER R612 THROUGH NYBROOK ENTER R617 TO BULWER AND BACK THE SAME ROUTE.
- 7.1.1.1 CARLETONVILLE MAIN TAXI RANK (Origin), Mount Frere (Destination) -GPEMM(CALLDTA)0201(10000M3100O310124675)FROM CARLETONVILLE TAXI RANK LOAD, TURN RIGHT TO ANNAN ROAD AND PROCEED STRAIGHT INTO R500 PROCEED STRAIGHT AND PASS FOCHVILLE, TURN LEFT TO SEBOKENG ROAD UNTIL T-JUNTION, TURN RIGHT TO VANDEBIJL ROAD PROCEED TO FOUR WAY STOP AND TURN LEFT TO R54, PROCEED PASS VILIERS, TURN RIGHT TO N3, PROCEED PASS WADEN, HARRYSMITH, MOUNTROSE, ESCORT, MOOI RIVER TO HARWICK, TURN LEFT AT T-JUNTION , TURN RIGHT TO R617, PASS BULWER, UNDERBURG, SWARTBERG TO KOKSTAD, PROCEED STRAIGHT TO N2, PASS MOUNT AYLIEFF, NTABANKULU TO MOUNT FRERE TAXI RANK OFF LOAD AND LOAD. RETURN BACK THE SAME ROUTE TO CARLETONVILLE MAIN TAXI RANK.
- 7.1.1.1 CARLETONVILLE MAIN TAXI RANK (Origin), Lusikisiki Taxi Rank (Destination) -GPWRDM(CALLDTA)0206(10000M3001EN10124676)FROM CARLTONVILLE TAXI RANK LOAD, TURN RIGHT TO ANNAN ROAD AND PROCEED TO R500 PROCEED PASS FOCHVILLE, TURN LEFT TO SEBOKENG ROAD UNTIL T-JUNTION AND TURN RIGHT TO VANDEBIJL ROAD PROCEED TO FOUR WAY STOP AND TURN LEFT TO R54, PROCEED PASS VILIERS, TURN RIGHT TO N3, PROCEED PASS WADEN, HARRYSMITH, MOUNTROSE, ESCORT, MOOI RIVER TO HARWICK, TO PETERMARITZBURG, PROCEED TO SISULU STREET, TURN RIGHT TO R56 PASS RICHMOND, IXOPO, UMZIMKHULU, KORKSTAD PROCEED TO N2 AND TURN LEFT TO MAKUSHINI PROCEED INTO R61 TO BIZANA PASS FLAGSTAFF, PROCEED TO LUSIKISIKI OFF LOAD AND LOAD RANK. RETURN BACK THE SAME ROUTE.
- 7.1.1.1 CARLETONVILLE MAIN TAXI RANK (Origin), Maseru Bridge Taxi Rank(Ladybrand) (Destination) -GPWRDM(CALLDTA)0208(10000M7000VD10124784)FROM CARLETONVILLE MAIN TAXI RANK LOAD, TURN RIGHT INTO OXYN DRIVE, TURN RIGHT INTO ANNAN STREET, PROCEED AND JOIN R500, PROCEED STRAIGHT AND TURN LEFT INTO R50, PROCEED STRAIGHT AND TURN RIGHT INTO R553 PROCEED AND TURN LEFT INTO R57 TO HEILBRON, TURN LEFT INTO LANGMARK STREET, PROCEED STRAIGHT AND JOIN R57, TURN RIGHT INTO R707, PROCEED AND PASS LENDELY, ARLINGTON, PROCEED AND TURN RIGHT INTO N5, PASS THROUGH SENEKAL AND DROP OFF, PROCEED AND TURN LEFT INTO R707, PROCEED TO MAQUARD, PROCEED AND TURN LEFT INTO R708 TO CLOCOLAN, TURN RIGHT INTO R26, PROCEED TO LADYBRAND, TURN LEFT INTO N8 PROCEED STRAIGHT INTO MASERU BORDER POST TAXI RANK DROP OFF AND LOAD.

RETURN BACK SAME ROUTE TO CARLETONVILLE

MAIN TAXI RANK.

- 1) AOGPGP0121195 2) Johannes Magakwe 4811285619082 0
- 4) not available New OL
- 6)

3) P O Box 875, Fochville, Fochville, 2515 GREATER FOCHVILLE TRANSPORT SERVICES

5) 1 x 22 (Seating) Gazette Number: **GPGWR274(NEW APPLICATIONS)** (03 Apr 2017)

- 7.1.) Proposed List of Routes
- 7.1.1.) Minibus taxi-type service
- 7.1.1.1. FOCHVILLE MAIN TAXI RANK (Origin), VEREENIGING TAXIDO JUCTION TAXI RANK (Destination) -GPWRDM(KTA)0705(1001FX1001I310187307)FROM FOCHVILLE LOSBERG TAXI RANK TO LOOPSPRUIT STREET. INTO R500 TO R54 INTO R553 AND TURN RIGHT UNTIL TO VEREENIGING TAXI RANK OFF LOAD AND LOAD AND GO BACK THE SAME WAY.
- 7.1.1.2. Kokosi EXT 1 (Mogale Street) (Origin), FOCHVILLE MAIN TAXI RANK (Destination) -GPWRDM(KTA)0704(10000S1001FX00187308)FROM KOKOSI TAXI RANK (BEN SHIBURI STREET) INTO CHURCH STREET AND TURN RIGHT INTO DU PREEZ STREET, TURN LEFT INTO SKOOL STREET, TURN RIGHT INTO LOSBERG STREET AND TURN LEFT INTO FOCHVILLE TAXI RANK AND GO BACK THE SAME WAY AFTER OFF LOADING AND LOADING.
- 7.1.1.3. FOCHVILLE MAIN TAXI RANK (Origin), CARLETONVILLE MAIN TAXI RANK (Destination) -GPWRDM(KTA)0703(1001FX10000M10187310)FROM FOCHVILLE LOSBERG TAXI RANK TO LOSBERG STREET ,INTO R500,PROCEED UNTILL N12 FOURWAY STOP, DRIVE STRAIGHT PAST UP TO CARLTONVILLE AND TURN LEFT INTO CARLTONVILLE TAXI RANK, OFF LOAD AND LOAD AND DRIVE BACK THE SAME ROUTE.
- 7.1.1.4. FOCHVILLE MAIN TAXI RANK (Origin), JOHANNESBURG WANDERES MAIN RANK (Destination) -GPWRDM(KTA)0701(1001FX1001M410187311)FROM FOCHVILLE LOSBERG TAXI RANK PROCEED STRAIGHT WITH LOSBERG STREET TO R500 INTO N12 EAST AND, JOIN M1 NORTH DRIVE UNTIL M2 EAST TO RISSIK STREET OFF RAMP PROCEED STRAIGHT AND TURN RIGHT INTO BREE STR.AND THEN LEFT INTO WANDERERS TAXI RANK.OFF LOAD AND LOAD GO BACK THROUGH WOLMARANS STR. ONTO M2 WEST TILL N12 AND STREIGHT BACK TO FOCHVILLE THE SAME WAY.
- 7.1.1.5. FOCHVILLE MAIN TAXI RANK (Origin), Mafikeng Taxi Rank (Destination) -GPWRDM(GFTS)0706(1001HD6000YX10208333)DEPARTURE FROM GREATER FOCHVILLE TAXI RANK TO DESTINATION MAHIKENG FROM FOCHVILLE TAXI RANK INTO LOSBERG STREET PROCEED TURN LEFT INTO SKOOL STREET PROCEED TURN RIGHT INTO COIN STREET PROCEED TURN LEFT INTO CHURCH STREET PROCEED LEFT INTO N12 PROCEED TRUN RIGHT INTO BLYVOOR MINE PROCEED TURN LEFT TO WELVERDIND PROCEED WELVERDIEND STRAIGHT TO KLERKSKRAAL PROCEED LEFT TO VENTERSDORP PROCEED STRAIGHT TO COLIGNY PROCEED STRAIGHT TO LICHTENBERG PROCEED STRAIGHT TO ITSOSENG PROCEED STRAIGHT TO MAHIKENG MAIN TAXI RANK AND RETURN.
- 7.1.1.6. FOCHVILLE MAIN TAXI RANK (Origin), Potchefstroom Taxi Rank (Destination) -GPWRDM(GFTS)0708(1001HD60011A10208338)DEPARTURE FROM GREATER FOCHVILLE TAXI RANK TO DESTINATION POTCHEFSROOM FROM FOCHVILLE TAXI RANK INTO TO LOSBERG STREET PROCEED TURN LEFT INTO SKOOL STREET PROCEED TURN RIGHT INTO COIN STREET PROCEED TURN LEFT INTO CHURCH STREET PROCEED TURN LEFT INTO N12 PROCEED STRAIGHT INTO POTCHEFSTROOM TOWN TURN RIGHT INTO POTGIETER STREET PROCEED INTO GOUW STRAIGHT INTO MAIN TAXI RANK AND RETURN.
- 7.1.1.7. MPONENG MINE TAXI RANK (Western Deep levels South) (Origin), Ladybrand (Ladybrand) (Destination) -GPWRDM(GFTS)0709(1001EZ72012T10208339)DEPARTURE FROM MPONENG-MINE TO DESTINATION MASERU - BORDER FROM MPONENG MINE TAXI RANK TURN LEFT INTO N12, PROCEED ON ROUTE TURN RIGHT INTO R500 PROCEED ENTER PARYS TOWN PROCEED ON BREE STREET THROUGH VREDEFORD PROCEED ON R72 TO KROONSTAD JOIN N1 HIGHWAY PROCEED ON R76 PROCEED ON R720 VIA STEYNSRUS PROCEED ON R70 VIA SENEGAL PROCEED ON R707 VIA MARGUAD PROCEED ON R708 VIA CLOCOLAN PROCEED ON R26 VIA PREHISTORIC ROCK PRINTINGS VIA LADYBRAND STRAIGHT TO MASERU BORDER IN THE REPUBLIC OF SOUTH AFRICA AND RETURN.

1) AOGPGP0121195 2) Ntaposana Phillemon Sentsho		3) PO BOX 875, Fochville, FOCHVILLE, 2575 GREATER
2	5406135574089	FOCHVILLE TRANSPORT SERVICES
not available	New OL	5) 1 x 15 (Seating)
6)		Gazette Number: GPGWR274(NEW APPLICATIONS)

۰,

(03 Apr 2017)

7.1.) Proposed List of Routes

7.1.) Proposed List of Routes

7.1.1.) Minibus taxi-type service

- 7.1.1.1. FOCHVILLE MAIN TAXI RANK (Origin), VEREENIGING TAXIDO JUCTION TAXI RANK (Destination) -GPWRDM(KTA)0705(1001FX1001I310187307)FROM FOCHVILLE LOSBERG TAXI RANK TO LOOPSPRUIT STREET, INTO R500 TO R54 INTO R553 AND TURN RIGHT UNTIL TO VEREENIGING TAXI RANK.OFF LOAD AND LOAD AND GO BACK THE SAME WAY.
- 7.1.1.2. Kokosi EXT 1 (Mogale Street) (Origin), FOCHVILLE MAIN TAXI RANK (Destination) -GPWRDM(KTA)0704(10000S1001FX00187308)FROM KOKOSI TAXI RANK (BEN SHIBURI STREET) INTO CHURCH STREET AND TURN RIGHT INTO DU PREEZ STREET,TURN LEFT INTO SKOOL STREET,TURN RIGHT INTO LOSBERG STREET AND TURN LEFT INTO FOCHVILLE TAXI RANK AND GO BACK THE SAME WAY AFTER OFF LOADING AND LOADING.
- 7.1.1.3. FOCHVILLE MAIN TAXI RANK (Origin), CARLETONVILLE MAIN TAXI RANK (Destination) -GPWRDM(KTA)0703(1001FX10000M10187310)FROM FOCHVILLE LOSBERG TAXI RANK TO LOSBERG STREET ,INTO R500,PROCEED UNTILL N12 FOURWAY STOP,DRIVE STRAIGHT PAST UP TO CARLTONVILLE AND TURN LEFT INTO CARLTONVILLE TAXI RANK,OFF LOAD AND LOAD AND DRIVE BACK THE SAME ROUTE.
- 7.1.1.4. FOCHVILLE MAIN TAXI RANK (Origin), JOHANNESBURG WANDERES MAIN RANK (Destination) -GPWRDM(KTA)0701(1001FX1001M410187311)FROM FOCHVILLE LOSBERG TAXI RANK PROCEED STRAIGHT WITH LOSBERG STREET TO R500 INTO N12 EAST AND, JOIN M1 NORTH DRIVE UNTIL M2 EAST TO RISSIK STREET OFF RAMP PROCEED STRAIGHT AND TURN RIGHT INTO BREE STR.AND THEN LEFT INTO WANDERERS TAXI RANK.OFF LOAD AND LOAD GO BACK THROUGH WOLMARANS STR. ONTO M2 WEST TILL N12 AND STREIGHT BACK TO FOCHVILLE THE SAME WAY.
- 7.1.1.5. FOCHVILLE MAIN TAXI RANK (Origin), Mafikeng Taxi Rank (Destination) -GPWRDM(GFTS)0706(1001HD6000YX10208333)DEPARTURE FROM GREATER FOCHVILLE TAXI RANK TO DESTINATION MAHIKENG FROM FOCHVILLE TAXI RANK INTO LOSBERG STREET PROCEED TURN LEFT INTO SKOOL STREET PROCEED TURN RIGHT INTO COIN STREET PROCEED TURN LEFT INTO CHURCH STREET PROCEED LEFT INTO N12 PROCEED TRUN RIGHT INTO BLYVOOR MINE PROCEED TURN LEFT TO WELVERDIND PROCEED WELVERDIEND STRAIGHT TO KLERKSKRAAL PROCEED LEFT TO VENTERSDORP PROCEED STRAIGHT TO COLIGNY PROCEED STRAIGHT TO LICHTENBERG PROCEED STRAIGHT TO ITSOSENG PROCEED STRAIGHT TO MAHIKENG MAIN TAXI RANK AND RETURN.
- 7.1.1.6. FOCHVILLE MAIN TAXI RANK (Origin), Potchefstroom Taxi Rank (Destination) -GPWRDM(GFTS)0708(1001HD60011A10208338)DEPARTURE FROM GREATER FOCHVILLE TAXI RANK TO DESTINATION POTCHEFSROOM FROM FOCHVILLE TAXI RANK INTO TO LOSBERG STREET PROCEED TURN LEFT INTO SKOOL STREET PROCEED TURN RIGHT INTO COIN STREET PROCEED TURN LEFT INTO CHURCH STREET PROCEED TURN LEFT INTO N12 PROCEED STRAIGHT INTO POTCHEFSTROOM TOWN TURN RIGHT INTO POTGIETER STREET PROCEED INTO GOUW STRAIGHT INTO MAIN TAXI RANK AND RETURN.
- 7.1.1.7. MPONENG MINE TAXI RANK (Western Deep levels South) (Origin), Ladybrand (Ladybrand) (Destination) -GPWRDM(GFTS)0709(1001EZ72012T10208339)DEPARTURE FROM MPONENG-MINE TO DESTINATION MASERU – BORDER
 FROM MPONENG MINE TAXI RANK TURN LEFT INTO N12, PROCEED ON ROUTE TURN RIGHT INTO R500
 PROCEED ENTER PARYS TOWN PROCEED ON BREE STREET THROUGH VREDEFORD PROCEED ON R72 TO KROONSTAD JOIN N1 HIGHWAY PROCEED ON R76 PROCEED ON R720 VIA STEYNSRUS PROCEED ON R70 VIA SENEGAL PROCEED ON R707 VIA MARGUAD PROCEED ON R708 VIA CLOCOLAN PROCEED ON R26 VIA PREHISTORIC ROCK PRINTINGS VIA LADYBRAND STRAIGHT TO MASERU BORDER IN THE REPUBLIC OF SOUTH AFRICA AND RETURN.

1) AOGPGP0121206 2) TD SHELEMBE 7202125539085 1	3) 3 EDWARD AVENUE, WESTONARIA, WESTONARIA, 1779 GREATER WESTONARIA TRANSPORT SERVICES
4) not available New OL6)	5) 1 x 15 (Seating) Gazette Number: GPGWR274(NEW APPLICATIONS) (03 Apr 2017)

- 7.1.1.) Minibus taxi-type service
- 7.1.1.1. BEKKERSDAL MAIN TAXI RANK KHOMO-EA-HLABA (Origin), LIBANON MINE TAXI RANK (Destination) -GPWRDMGWTS0513(1001H51001GZ00050376)FROM BEKEKRSDAL MAIN RANK, LOAD, TURN LEFT INTO KHOMO-EA-HLABA STREET, PROCEED TO R28 ROAD,TURN LEFT INTO R28, TURN RIGHT INTO VANDERBIJL STREET, TURN LEFT AND PROCEED OVER THE RAIL-WAY CROSSING,THEN TURN RIGHT AND LEFT THEN PROCEED STRAIGHT AND TURN RIGHT INTO BRIDGES STREET, PROCEED STRAIGHT TO LIBANON MINE TAXI RANK, DROP OFF AND LOAD RETURN USING SAME ROUTE BACK TO BEKKERSDAL
- 7.1.1.2. BEKKERSDAL MAIN TAXI RANK KHOMO-EA-HLABA (Origin), POORTJIE MAIN TAXI RANK (Destination) -GWRDMGWTS0539(1001H51001H000050377)FROM BEKKERSDAL KHOMO-EA-HLABA TAXI RANK, LOAD, TURN LEFT INTO KHOMO-EA-HLABA STREET, PROCEED AND TURN LEFT INTO R28, PROCEED PASS FOURWAY STOP (JHB-POTCH), PROCEED ON R28 AND ENTER POORTJIE MAIN TAXI RANK, DROP OFF AND LOAD AND BACK USING SAME ROUTE TO BEKKERSDAL VIA WESTONARIA
- 7.1.1.3. BEKKERSDAL MAIN TAXI RANK KHOMO-EA-HLABA (Origin), KLOOF MINE TAXI RANK (Destination) -GPWRDMGWTS0519(1001H51001GX00050378)FROM BEKKERSDAL MAIN RANK INTO KHOMO-EA-HLABA STREET, LOAD, TURN LEFT INTO R28, PROCEED PAST SIMUNYE SETTLEMENT INTO FOURWAY STOP, THEN TURN RIGHT INTO N12, PROCEED TILL PROTEA, DROP OFF AND LOAD ALONG THE ROAD, PROCEED TILL LIBANON PRIVATE ROAD, DROP OFF AND PICK UP ALONG THE ROAD, PROCEED AND TURN LEFT INTO GLENHARVIE PRIVATE ROAD, PROCEED AND TURN LEFT INTO BARNSKLOOF DRIVE, DROP OFF AND PICK UP NEXT TO TOTAL GARAGE, PROCEED AND DROP OFF ALONG THE ROAD TILL STOP SIGN, THEN TURN LEFT INTO WATERSKLOOF STREET, PROCEED PASSING FOUR-WAY STOP, TURN RIGHT INTO BLOMSKLOOF STREET, DROP OFF AND PICK UP AT SPAR, PROCEED AND TURN RIGHT INTO DEVILLIERS KLOOF STREET, DROP OFF AND PICK UP TILL T-JUNCTION, TURN LEFT INTO PROTEA STREET, PROCEED AND DROP OFF/PICK UP TILL PINE STREET AND RETURN THE SAME ROUTE, TURN LEFT INTO GLENHARVIE/KLOOF PRIVATE ROAD, PROCEED PASS KLOOF MINE OFFICES, DROP OFF AND PICK UP ALONG THE ROAD, PROCEED TO THREE WAY STOP AND TURN LEFT INTO KLOOF MINE TAXI RANK, DROP OFF AND LOAD AND BACK THE SAME ROUTE.
- 7.1.1.4. BEKKERSDAL MAIN TAXI RANK KHOMO-EA-HLABA (Origin), ELISBURG MINE TAXI RANK (Destination) -GPWRDMGWTS0518(1000141001GW00050379)FROM BEKKERSDAL MAIN RANK INTO KHOMO-EA-HLABA STREET, LOAD; PROCEED TO R28 ROAD, TURN LEFT INTO R28, THEN PROCEED STRAIGHT AND CROSS THE FOUR WAY STOP, DROP OFF AND PICK UP, THEN TURN RIGHT INTO A ROAD WHICH PASSES HILLSHAVEN, THEN TURN LEFT INTO A ROAD LEADING TOWARD THE MINE AND TURN LEFT INTO A PRIVATE MINE ROAD LEADING TO ELISBURG MINE RANK AND RETURN THE SAME ROUTE
- 7.1.1.5. BEKKERSDAL MAIN TAXI RANK KHOMO-EA-HLABA (Origin), POORTJIE MAIN TAXI RANK (Destination) -GPWRDMGWTS0516(1000141001H000050380)FROM BEKKERSDAL MAIN RANK KHOMO-EA-HLABA STREET, LOAD, TURN LEFT INTO R28, PROCEED PAST SIMUNYE SETTLEMENT, PROCEED PASS FOUR WAY STOP, PROCEED ALONG R28 TO ENGEN GARAGE, DROP OFF AND PICK UP, THEN PROCEED STRAIGHT ALONG A ROAD LEADING TO VEREENIGING THEN TURN LEFT INTO A ROAD LEADING TO POORTJIE TAXI RANK, DROP OFF AND LOAD AND RETURN THE SAME ROUTE.
- 7.1.1.6. WESTONARIA MAIN TAXI RANK (DAVIES STREET) (Origin), WESTERN AREAS MINE MAIN TAXI RANK (Destination) - GPWRDMGWTS0508(1000141001GV00050381)FROM WESTONARIA DAVIES STREET RANK, LOAD, PROCEED INTO PRESIDENT STREET, PROCEED INTO VAN RIEBECK STREET, PROCEED INTO NEPTUNUS STREET, THEN TURN RIGHT INTO R28, PROCEED AND TURN LEFT INTO N12, THEN TURN RIGHT INTO A PRIVATE ROAD LEADING STRAIGHT TO WESTERN AREAS MINE TAXI RANK, DROP OFF AND LOAD AND RETURN THE SAME ROUTE.
- 7.1.1.7. BEKKERSDAL MAIN TAXI RANK KHOMO-EA-HLABA (Origin), LEEUDOORN MINE TAXI RANK (Destination) -GPWRDMGWTS0533(1000141001GY00050382)FROM BEKKERSDAL MAIN RANK, LOAD, TURN LEFT INTO KHOMO-EA-HLABA STREET, PROCEED AND TURN LEFT INTO R28, THEN TURN RIGHT INTO N12, TURN LEFT INTO PRIVATE ROAD PASSING GLENHARVIE, THEN TURN RIGHT INTO LEEUDORN MINE TAXI RANK, DROP OFF AND LOAD. AND RETURN SAME ROUTE
- 7.1.1.8. BEKKERSDAL MAIN TAXI RANK KHOMO-EA-HLABA (Origin), LIBANON MINE TAXI RANK (Destination) -GPWRDMGWTS0534(1000141001GZ00050383)FROM BEKEKRSDAL MAIN RANK, LOAD, TURN LEFT INTO KHOMO-EA-HLABA STREET, PROCEED AND TURN LEFT INTO R28, TURN RIGHT INTO VANDERBIJL STREET, TURN LEFT AND PROCEED OVER RAILWAY LINE, TURN RIGHT INTO BRIDGES STREET, THEN PROCEED

STRAIGHT TO LIBANON MINE TAXI RANK, DROP OFF AND LOAD RETURN USING SAME ROUTE BACK TO BEKKERSDAL

- 7.1.1.9. BEKKERSDAL MAIN TAXI RANK KHOMO-EA-HLABA (Origin), KLOOF MINE TAXI RANK (Destination) -GWRDMGWTS0536(1000141001GX00050384)FROM BEKKERSDAL MAIN RANK, LOAD, TURN LEFT INTO KHOMO-EA-HLABA STREET, PROCEED AND TURN LEFT INTO R28, TURN RIGHT INTO N12, THEN TURN LEFT INTO ROAD PASSING GLENHARVIE, THEN TURN LEFT INTO PRIVATE ROAD LEADING STRAIGHT TO KLOOF MINE TAXI RANK, DROP OFF AND LOAD AND RETURN BACK SAME ROUTE
- 7.1.1.1 BEKKERSDAL MAIN TAXI RANK KHOMO-EA-HLABA (Origin), CARLETONVILLE MAIN TAXI RANK (Destination) -GPWRDMGWTS0535(10001410000M10050385)FROM BEKKERSDAL MAIN RANK, LOAD, TURN LEFT INTO KHOMO-EA-HLABA STREET, PROCEED AND TURN LEFT INTO R28, PROCEED TILL FOUR-WAY STOP (JHB-POTCH), TURN RIGHT INTO N12 WEST, PROCEED AND TURN RIGHT INTO R501, PROCEED UNTIL FOUR-WAY STOP, TURN RIGHT INTO ADNEW STREET, PROCEED OVER RAILWAY LINE INTO AGATE STREET, PROCEED ACROSS ANNAN ROAD, PROCEED INTO ONXY AVENUE, THEN TURN LEFT INTO CARLETONVILLE TAXI RANK, DROP OFF AND LOAD AND BACK THE SAME ROUTE
- 7.1.1.1 BEKKERSDAL MAIN TAXI RANK KHOMO-EA-HLABA (Origin), ELISBURG MINE TAXI RANK (Destination) -GPWRDMGWTS0537(1000141001GW00050386)FROM BEKKERSDAL MAIN RANK, LOAD, TURN LEFT INTO KHOMO-EA-HLABA STREET, PROCEED AND TURN LEFT INTO R28,TURN RIGHT INTO N12, PROCEED STRAIGHT UNTIL TURNING RIGHT INTO ROAD PASSING HILLSHAVEN, TURN LEFT INTO ROAD LEADING TO ELISBURG MINE TAXI RANK, DROP OFF AND LOAD AND RETURN BACK TO BEKKERSDAL PASS WESTONARIA
- 7.1.1.1 BEKKERSDAL MAIN TAXI RANK KHOMO-EA-HLABA (Origin), VENTERSPOST AND TOWNSHIP PICK UP POINT NEXT TO POST OFFICE (Destination) - GPWRDMGWTS0532(1000141001H100050387)FROM BEKKERSDAL MAIN RANK, LOAD, TURN LEFT INTO KHOMO-EA-HLABA STREET, PROCEED STRAIGHT AND PASS THE R28, TURN RIGHT INTO A ROAD LEADING TO VENTERSPOST, PROCEED AND DROP OFF AT STOP SIGN, TURN RIGHT INTO VENTERSPOST PRIVATE ROAD, PROCEED AND ENTER VENTERSPOST TOWNSHIP TEMPORARY TAXI RANK NEXT TO POST OFFICE, DROP OFF AND LOAD. RETURN BACK THE SAME ROUTE
- 7.1.1.1 BEKKERSDAL MAIN TAXI RANK KHOMO-EA-HLABA (Origin), LERATON HOSPITAL TAXI RANK (Destination) -GPWRDMGWTS0531(1000141001H910050388)FROM BEKKERSDAL MAIN RANK, LOAD, TURN LEFT INTO KHOMO-EA-HLABA STREET, TURN LEFT INTO PANYA-PANYA STREET, PROCEED TO THE NORTH WEST EXIT, TURN RIGHT INTO THE ROAD BETWEEN R28 & R558, THEN STRAIGHT AND TURN LEFT INTO R559. THEN STRAIGHT AND PASS A FOURWAY STOP, AND LEFT INTO LERATONG HOSPITAL MAIN TAXI RANK, DROP OFF AND LOAD. AND RETURN SAME ROUTE
- 7.1.1.1 BEKKERSDAL MAIN TAXI RANK KHOMO-EA-HLABA (Origin), COOKE 1, 2,3 & DOORNKOP MINE TAXI RANK (Destination) - GPWRDMGWTS0530(1000141001HA10050389)FROM BEKKERSDAL MAIN RANK, LOAD, TURN LEFT INTO KHOMO-EA-HLABA STREET, TURN LEFT INTO PANYA-PANYA STREET, THEN PROCEED TOWARDS THE NORTH-WEST, EXIT INTO THE ROAD BETWEEN R28 & R559, THEN TURN RIGHT INTO COOKE 2 MINE RANK, DROP OFF AND LOAD, PROCEED TO COOKE 3 MINE RANK, DROP OFF AND LOAD,PROCEED TO COOKE 1 MINE RANK, DROP OFF AND LOAD,RETURN BACK TO R559, PROCEED AND TURN LEFT INTO R558, PROCEED AND RETURN THE SAME ROUTE TO BEKKERSDAL
- 7.1.1.1 BEKKERSDAL MAIN TAXI RANK KHOMO-EA-HLABA (Origin), LENASIA & BARA MAIN TAXI RANK (STATRADE ROUTE MALL) (Destination) - GPWRDMGWTS0521(1000141001H200050390)FROM BEKKERSDAL MAIN RANK, RIGHT INTO KHOMO-EA-HLABA STREET, LOAD, THEN TURN LEFT INTO R28, THEN TURN LEFT INTO N12 LEADING TO JOHANNESBURG, THEN TURN RIGHT INTO R558 LEADING TO LENASIA, THEN TURN LEFT AND PROCEED OVER THE RAILWAY CROSSING, PROCEED TO MAIN RANK TRADE ROUTE MALL, DROP OFF, THEN BACK TO N12 LEADING TO JOHANNESBURG, THEN TURN LEFT INTO OLD POTCHEFSTROOM ROAD, STRAIGHT, PASS PROTEA GARDENS MALL, DROP OFF, PROCEED TO MOROKA POLICE STATION, DROP OFF ALONG THE ROAD, PROCEED TO PIMVILLE, DROP OFF, PROCEED TO BARAGWANATH TAXI RANK, DROP OFF AND LOAD AND RETURN THE SAME ROUTE.
- 7.1.1.1 BEKKERSDAL MAIN TAXI RANK KHOMO-EA-HLABA (Origin), WESTERN AREAS MINE MAIN TAXI RANK (Destination) - GPWRDMGWTS0517(1000141001GV00050391)FROM BEKKERSDAL MAIN RANK KHOMO-EA-HLABA STREET, LOAD,TURN LEFT INTO R28 PROCEED, PROCEED PAST SIMUNYE SETTLEMENT, PROCEED TO FOUR WAY STOP, DROP OFF AND LOAD THEN TURN LEFT INTO N12, THEN TURN RIGHT INTO A PRIVATE ROAD LEADING STRAIGHT TO WESTERN AREAS MINE TAXI RANK, DROP OFF AND LOAD

AND RETURN THE SAME ROUTE

7.1.1.1 BEKKERSDAL MAIN TAXI RANK KHOMO-EA-HLABA (Origin), WESTONARIA MAIN TAXI RANK (EDWARD STREET) (Destination) - GPWRDMGWTS0505(1000141001GU00050392)FROM BEKKERSDAL MAIN TAXI RANK, LOAD, TURN RIGHT INTO KHOMO-EA-HLABA STREET, PROCEED AND TURN LEFT INTO R28, PROCEED AND TURN RIGHT INTO VAN DER BEIJL STREET. DROP OFF AND PICK UP, PROCEED TO GRINAKER, DROP OFF AND PICK UP, THEN TURN LEFT TO RAILWAY CROSSING, THEN TURN RIGHT INTO INDUSTRIAL AREA INTO DARFCALL STREET, PROCEED AND TURN LEFT INTO EDWARD AVENUE, PROCEED AND TURN RIGHT INTO THE WESTONARIA EDWARD STREET TAXI RANK. DROP OFF AND LOAD.

RETURN THE SAM EROUTE

ALTERNATIVELY: FROM R28, DROP OFF AT REAKAGA ROAD, PROCEED AND TURN BACK INTO EDWARD STREET, PROCEED ON EDWARD AND DROP OFF ALONG THE ROAD, PROCEED UNTIL YOU EBTER THE WESTONARION EDWARD STREET TAXI RANK

RETURN: TURN RIGHT INTO FORBES STREET, TURN LEFT INTO BOTHA STREET, TURN RIGHT INTO EDWARD STREET, AND PROCEED THROUGH THE SAME ROUTE TO BEKKERSDAL MAIN TAXI RANK.

- 7.1.1.1 BEKKERSDAL MAIN TAXI RANK KHOMO-EA-HLABA (Origin), CARLETONVILLE MAIN TAXI RANK (Destination) -GPWRDMGWTS0529(10001410000M10050393)FROM BEKKERSDAL TAXI RANK ON KHOMO-EA-HLABA STREET, LOAD, TURN LEFT INTO R28, PROCEED PAST SIMUNYE SETTLEMENT UNTIL FOURWAY STOP (JOHANNESBURG-POTCHEFSTROOM). TURN RIGHT INTO N12 WEST, PROCEED AND TURN RIGHT INTO R501, PROCEED TO COROBRICK, DROP OFF, PROCEED TO EAST-DRIEFONTEIN ROAD, DROP OFF, PROCEED TO WEST-DRIEFONTEIN ROAD, DROP OFF, PROCEED TO FOURWAY STOP, TURN RIGHT INTO AGNEW ROAD, PROCEED OVER RAILWAY LINE INTO AGATE STREET, PROCEED PASS ANNAN ROAD, THEN TURN INTO ONXY AVENUE, AND THEN TURN LEFT INTO CARLETONVILLE TAXI RANK, DROP OFF AND LOAD AND BACK THE SAME ROUTE
- 7.1.1.1 BEKKERSDAL MAIN TAXI RANK KHOMO-EA-HLABA (Origin), JOHANNESBURG WANDERES MAIN RANK (Destination) - GPWRDMGWTS0524(1000141001H600050394)FROM BEKKERSDAL TAXI RANK, LOAD, PROCEED INTO KHOMO-EA-HLABA STREET, PROCEED PASS BEKKERSDAL WEST CLINIC UNTIL STOP SIGN, TURN RIGHT INTO R28. AT THE FOUR-WAY STOP, TURN LEFT INTO N12, PROCEED PASS ZUURBEKOM GARAGE, DROP OFF AND PICK UP, PROCEED TO LENZ N12 ROBOT, DROP OFF ALONG THE ROAD, PROCEED PASS THE SOWETO TURN-OFF, PROCEED ON N12, TURN LEFT INTO M2 EAST AND THEN TURN INTO RISSIK STREET. TURN RIGHT INTO BREE STREET AND THEN TURN LEFT INTO WANDERERS STREET, PROCEED AND ENTER WANDERES TAXI RANK. DROP OFF AND LOAD AND BACK THE SAME ROUTE.
- 7.1.1.2 BEKKERSDAL MAIN TAXI RANK KHOMO-EA-HLABA (Origin), MACHAENENG TAXI RANK (Destination) -GPWRDMGWTS0547(1000141001H800050395)FROM BEKKERSDAL TAXI RANK, LOAD, TURN LEFT INTO KHOMO-EA-HLABA STREET, PROCEED AND TURN LEFT INTO R28 TO VEREENIGING, PROCEED AND PASS THE JHB-POTCH FOUR-WAY STOP. PROCEED ON R28 AND TURN LEFT INTO GOLDEN HIGHWAY, AND TURN RIGHT INTO EVATON. COLLECT HAWKERS FROM THE FOLLOWING ADDRESS – 293 AVENDAL RD, 276 BATES ROAD, 293 WEST ROAD, 380 AVONDAL ROAD, 277 AVONDAL RD BACK THE SAME ROUTE
- 7.1.1.2 WESTONARIA MAIN TAXI RANK (FORGES STREET) (Origin), RANDFONTEIN STATION MAIN TAXI RANK (Destination) - GPWRDMGWTS0501(1001GT1001G110050397)FROM WESTONARIA FORBES STREET MAIN TAXI RANK, LOAD, PROCEED INTO FORBES STREET, PROCEED INTO BOTHA STREET, PROCEED TO EDWARD STREET, PROCEED INTO R28, DROP-OFF AND LOAD NEXT TO SEGAETSHO ROAD, PROCEED TO NGQONYELA STREET, DROP -OFF AND PICK UP, PROCEED TO FOUR WAYS STOP, DROP OFF, PROCEED TO RANDFONTEIN MAIN REEF ROAD AND THEN TURN LEFT INTO TWEEDE STREET, TURN RIGHT INTO VILLAGE STREET, DROP OFF, PROCEED TO SUTHERLAND STREET, TURN RIGHT INTO RANDFONTEIN STATION MAIN TAXI RANK, DROP OFF AND LOAD. RETURN THE SAME ROUTE
- 7.1.1.2 BEKKERSDAL MAIN TAXI RANK KHOMO-EA-HLABA (Origin), RANDFONTEIN STATION MAIN TAXI RANK (Destination) - GPWRDMGWTS0525(1000141001G110050398)FROM KHOMO-EA-HLABA STREET, LOAD, TURN RIGHT INTO R28 TO RANDFONTEIN, PROCEED TO PELZVALLEY ROAD, DROP OFF AND PICK UP ALONG THE ROAD, PROCEED TO SEGAETSHO ROAD, DROP OFF AND PICK UP, PROCEED TO NGQONYELA STREET, DROP OFF AND PICK UP, PROCEED TO FOUR WAY STOP, DROP OFF, PROCEED TO RANDFONTEIN MAIN REEF ROAD, TURN LEFT INTO TWEEDE STREET, AND TURN RIGHT INTO VILLAGE STREET, DROP OFF, PROCEED TO SUTHERLAND STREET, TURN LEFT AND ENTER RANDFONTEIN STATION MAIN TAXI RANK, DROP OFF AND LOAD AND RETURN SAME ROUTE.
- 7.1.1.2 WESTONARIA MAIN TAXI RANK (DAVIES STREET) (Origin), LEEUDOORN MINE TAXI RANK (Destination) -

GPWRDMGWTS0512(1000VO1001GY00050399)FROM WESTONARIA DAVIES STREET MAIN RANK, LOAD, TURN LEFT INTO PRESIDENT STEIN STREET, PROCEED AND TURN RIGHT INTO VAN BIEBEEK STREET, TURN RIGHT INTO JAN BLIGNAUT ROAD, PROCEED AND JOIN N12 LEADING TO POTCEFSTROOM, THEN TURN LEFT INTO A PRIVATE ROAD, DROP OFF AND LOAD, PROCEED PASS GLENHARVIE, THEN TURN RIGHT INTO A PRIVATE ROAD LEADING TO LEEUDORN MINE TAXI RANK, DROP OFF AND LOAD AND RETURN THE SAME ROUTE

- 7.1.1.2 WESTONARIA MAIN TAXI RANK (DAVIES STREET) (Origin), POORTJIE MAIN TAXI RANK (Destination) -GPWRDMGWTS0515(1000VO1001H000050400)FROM WESTONARIA DAVIES STREET RANK, LOAD, PROCEED INTO PRESIDENT STREET, PROCEED INTO NEPTUNUS STREET, THEN TURN RIGHT INTO R28, PROCEED PASS FOUR WAY STOP, ALONG R28 DROP OFF, PROCEED TO ENGEN GARAGE DROP OFF AND PICK UP, PROCEED TO JACHFONTEIN, DROP OFF AND PICK UP, PROCEED AND TURN LEFT INTO A ROAD LEADING TO POORTJIE MAIN RANK, DROP OFF AND LOAD AND RETURN THE SAME ROUTE
- 7.1.1.2 BEKKERSDAL MAIN TAXI RANK KHOMO-EA-HLABA (Origin), WESTERN AREAS MINE MAIN TAXI RANK (Destination) - GPWRDMGWTS0538(1000VO1001GV00050401)FROM BEKKERSDAL MAIN TAXI RANK, LOAD, TURN LEFT INTO KHOMO-EA-HLABA STREET, TURN LEFT INTO R28, PROCEED PAST SIMUNYE SETTLEMENT, TURN LEFT INTO N12, THEN TURN RIGHT INTO PRIVATE ROAD LEADING TO WESTERN AREAS MINE TAXI RANK, DROP OFF AND LOAD AND RETURN THE SAME ROUTE
- 7.1.1.2 WESTONARIA MAIN TAXI RANK (DAVIES STREET) (Origin), ELISBURG MINE TAXI RANK (Destination) -GPWRDMGWTS0509(1000VO1001GW00050402)FROM WESTONARIA DAVIES STREET RANK, LOAD, PROCEED INTO PRESIDENT STREET, PROCEED INTO VAN RIEBEECK STREET, PROCEED INTO NEPTUNUS STREET, THEN TURN RIGHT INTO R28, PROCEED PASS FOUR WAY STOP, DROP OFF AND PICK UP ALONG R28, PROCEED INTO R28 ROAD LEADING TO VEREENIGING, THEN TURN RIGHT INTO A PRIVATE ROAD PASSING HILLSHAVEN, DROP OFF AND PICK UP, THEN PROCEED INTO D1520 ROAD, TURN LEFT INTO A PRIVATE ROAD LEADING TO ELISBURG MINE TAXI RANK. DROP OFF AND LOAD AND RETURN THE SAME ROUTE.
- 7.1.1.2 WESTONARIA MAIN TAXI RANK (DAVIES STREET) (Origin), LENASIA & BARA STATION MAIN TAXI RANK (TRADE ROUTE MALL) (Destination) - GPWRDMGWTS0522(1000VO1001H300050403)FROM WESTONARIA DAVIES STREET RANK, LOAD, PROCEED INTO PRESIDENT STREET, PROCEED INTO VAN RIEBEECK STREET, PROCEED INTO NEPUTUNUS STREET, TURN RIGHT INTO R28, THEN LEFT INTO N12, PROCEED TO ZUURBEKOM GARAGE, DROP OFF AND LOAD, PROCEED INTO R558, LEADING TO LENASIA, PROCEED OVER THE RAILWAY CROSSING, PROCEED TO TRADE ROUTE MALL MAIN RANK, DROP OFF BACK, RETURN BACK TO N12 LEADING TO JOHANNESBURG, THEN TURN LEFT INTO OLD POTCHEFSTROOM ROAD, PROCEED TO PROTEA GARDEN MALL, DROP OFF, PROCEED TO MOROKA POLICE STATION, DROP OFF ALONG THE ROAD. PROCEED TO PIMVILLE, DROP OFF ALONG THE ROAD , PROCEED TO BARAGWANATH TAXI RANK, DROP OFF AND LOAD

AND RETURN THE SAME ROUTE

- 7.1.1.2 WESTONARIA MAIN TAXI RANK (DAVIES STREET) (Origin), KLOOF MINE TAXI RANK (Destination) -GPWRDMGWTS0510(1000VO1001GX00050404)FROM WESTONARIA DAVIES STREET TAXI RANK, LOAD, TURN LEFT INTO PRESIDENT STYN STREET, TURN RIGHT INTO VAN RIEBEECK STREET, TURN RIGHT INTO JAN BLIGNAUT STREET. THEN TURN RIGHT INTO N12 LEADING TO POTCHEFSTROOM. THEN TURN LEFT INTO A PRIVATE ROAD, DROP OFF AND PICK UP, TURN LEFT INTO BURNSKLOOF DRIVE, DROP OFF NEXT TO TOTAL GARAGE, PROCEED AND TURN LEFT INTO WATERKLOOF STREET, PROCEED PASS FOURWAY STOP, TURN RIGHT INTO BLOMSKLOOF DRIVE, PROCEED AND DROP OFF AND PICK UP AT SPAR, PROCEED AND TURN RIGHT INTO DE VILLIERSKLOOF STREET, DROP OFF, PROCEED AND TURN LEFT INTO PROTEA AVENUE, DROP OFF, TURN BACK AT PINE STREET AND RETURN ALONG PROTEA AVENUE, TURN LEFT INTO GLENHARVIE ROAD, PROCEED PASS KLOOF MINE MAIN OFFICES, PROCEED AND TURN LEFT NEXT TO THE KLOOF OLD POST OFFICES, PROCEED AND TURN RIGHT INTO THE MINE MAIN GATE, PROCEED INTO THE MINE TAXI RANK, DROP OFF AND LOAD.RETURN THE SAME ROUTE
- 7.1.1.2 WESTONARIA MAIN TAXI RANK (EDWARD STREET) (Origin), COOKE 3 MINE TAXI RANK (Destination) -GPWRDMGWTS0527(1001GU1001HB10050405)FROM WESTONARIA EDWARD STREET MAIN TAXI RANK, LOAD, TURN RIGHT FORBES STREET, PROCEED AND TURN LEFT INTO VAN REEBIEK STREET, TURN LEFT INTO NEPTUNUS STREET, TURN RIGHT INTO R28, TURN LEFT INTO N12, PROCEED PASS SIMUNYE EXT 4, TURN LEFT INTO COOK SECTION PRIVATE RD, PROCEED ACROSS RAILWAY LINE, PROCEED AND ENTER COOK 3 MINE TAXI RANK, DROP OFF AND LOAD. RETURN THE SAME ROUTE
- 7.1.1.3 WESTONARIA MAIN TAXI RANK (DAVIES STREET) (Origin), VENTERSPOST AND TOWNSHIP PICK UP POINT NEXT TO POST OFFICE (Destination) - GPWRDMGWTS0520(1001GU1001H100050406)FROM WESTONARIA

FORBES RANK, LOAD, TURN LEFT INTO FORBES STREET, THEN LEFT INTO CONDRINGTON STREET, THEN RIGHT OVER THE RAILWAY CROSSING, PROCEED AND TURN LEFT INTO VANDERBIJL STREET, PROCEED STRAIGHT TO VENTERPOST MINE, DROP OFF AND LOAD, THEN PROCEED TO VENTERPOST TOWNSHIP, DROP OFF AND LOAD.

AND RETURN THE SAME ROUTE.

- 7.1.1.3 WESTONARIA MAIN TAXI RANK (DAVIES STREET) (Origin), RANDFONTEIN STATION MAIN TAXI RANK (Destination) - GPWRDMGWTS0526(1001GT1001G110050407)FROM FORBES STREET TAXI RANK, LOAD, PROCEED INTO FORBES STREET, PROCEED INTO BOTHA STREET, PROCEED UP TO EDWARDS STREET, TURN RIGHT INTO R28, PROCEED TO PEZVALLEY ROAD, DROP OFF, PROCEED TO SEGAETSHO ROAD DROP OFF, PROCEED TO NGQONYELA STREET, DROP OFF, PROCEED TO FOUR-WAY STOP, DROP OFF, PROCEED TO MAIN REEF ROAD IN RANDFONTEIN, TURN LEFT INTO TWEEDE STREET, TURN RIGHT INTO VILLAGE STREET, DROP OFF, PROCEED TO SUTHERLAND STREET, TURN LEFT INTO RANDFONTEIN STATION TAXI RANK, DROP OFF AND LOAD AND RETURN THE SAME ROUTE.
- 7.1.1.3 BEKKERSDAL MAIN TAXI RANK KHOMO-EA-HLABA (Origin), LEEUDOORN MINE TAXI RANK (Destination) -GPWRDMGWTS0511(1001H51001GY00051613)FROM BEKKERSDAL MAIN TAXI RANK, LOAD, TURN RIGHT INTO KHOMO-EA-HLABA STREET, PROCEED TO R28 ROAD, TURN LEFT INTO R28, THEN TURN RIGHT INTO N12, LEADING TO POTCHEFSTROOM, THEN TURN LEFT INTO A PRIVATE ROAD, DROP OFF AND LOAD, PROCEED PASS GLENHARVIE, THEN TURN RIGHT INTO A PRIVATE ROAD LEADING TO LEEUDORN MINE TAXI RANK DROP OFF AND LOAD AND RETURN THE SAME ROUTE.
- 7.1.1.3 WESTONARIA MAIN TAXI RANK (DAVIES STREET) (Origin), LIBANON MINE TAXI RANK (Destination) -GPWRDMGWTS0514(1000VO1001GZ00051614)FROM WESTONARIA DAVIES STREET TAXI RANK, LOAD, TURN LEFT INTO PRESIDENT STYN STREET, TURN RIGHT INTO BOTHA STREET WHICH JOINS BRIDGES STREET, THEN PROCEED STRAIGHT TO LIBANON MINE TAXI RANK. DROP OFF AND LOAD. AND RETURN THE SAME ROUTE
- 7.1.1.3 WESTONARIA MAIN TAXI RANK (DAVIES STREET) (Origin), CARLETONVILLE MAIN TAXI RANK (Destination) -GPWRDMGWTS0528(1000VO10000M10051617)FROM DAVIES STREET TAXI RANK, LOAD, PROCEED INTO ALLEN STREET, TURN RIGHT INTO BOTHA STREET, TURN LEFT INTO LIBANON GOLD MINE PRIVATE ROAD, THEN TURN RIGHT INTO N12 (JOHANNESBURG-POTCHEFSTROOM ROAD), THEN TURN RIGHT INTO R501, PROCEED PASS COROBRICK, DROP OFF, PROCEED TO EAST-DRIEFONTEIN ROAD, DROP OFF, PROCEED TO WEST-DRIEFONTEIN ROAD, DROP OFF, PROCEED TO FOUR WAY STOP, TURN INTO AGNEW STREET, PROCEED OVER RAILWAY LINE INTO AGATE STREET,PROCEED PASS ANNAN ROAD, THEN TURN INTO ONYX AVENUE, THEN TURN LEFT INTO CARLETONVILLE TAXI RANK, DROP OFF AND LOAD. AND BACK SAME ROUTE.

1) AOGPGP0121206 2) TD SHELEMBE 7202125539085 3	3) 3 EDWARD AVENUE, WESTONARIA, WESTONARIA, 1779 GREATER WESTONARIA TRANSPORT SERVICES
4) not available New OL	5) 1 x 15 (Seating)
6)	Gazette Number: GPGWR274(NEW APPLICATIONS) (03 Apr 2017)

7.1.) Proposed List of Routes

7.1.1.) Minibus taxi-type service

- 7.1.1.1. WESTONARIA MAIN TAXI RANK (DAVIES STREET) (Origin), CARLETONVILLE MAIN TAXI RANK (Destination) -GPWRDMGWTS0528(1000VO10000M10051617)FROM DAVIES STREET TAXI RANK, LOAD, PROCEED INTO ALLEN STREET, TURN RIGHT INTO BOTHA STREET, TURN LEFT INTO LIBANON GOLD MINE PRIVATE ROAD, THEN TURN RIGHT INTO N12 (JOHANNESBURG-POTCHEFSTROOM ROAD), THEN TURN RIGHT INTO R501, PROCEED PASS COROBRICK, DROP OFF, PROCEED TO EAST-DRIEFONTEIN ROAD, DROP OFF, PROCEED TO WEST-DRIEFONTEIN ROAD, DROP OFF, PROCEED TO FOUR WAY STOP, TURN INTO AGNEW STREET, PROCEED OVER RAILWAY LINE INTO AGATE STREET,PROCEED PASS ANNAN ROAD, THEN TURN INTO ONYX AVENUE, THEN TURN LEFT INTO CARLETONVILLE TAXI RANK, DROP OFF AND LOAD. AND BACK SAME ROUTE.
- 7.1.1.2. BEKKERSDAL MAIN TAXI RANK KHOMO-EA-HLABA (Origin), LEEUDOORN MINE TAXI RANK (Destination) -GPWRDMGWTS0511(1001H51001GY00051613)FROM BEKKERSDAL MAIN TAXI RANK, LOAD, TURN RIGHT INTO KHOMO-EA-HLABA STREET, PROCEED TO R28 ROAD, TURN LEFT INTO R28, THEN TURN RIGHT INTO N12, LEADING TO POTCHEFSTROOM, THEN TURN LEFT INTO A PRIVATE ROAD, DROP OFF AND LOAD, PROCEED PASS GLENHARVIE, THEN TURN RIGHT INTO A PRIVATE ROAD LEADING TO LEEUDORN MINE TAXI RANK DROP OFF AND LOAD AND RETURN THE SAME ROUTE.

- 7.1.1.3. WESTONARIA MAIN TAXI RANK (DAVIES STREET) (Origin), LIBANON MINE TAXI RANK (Destination) -GPWRDMGWTS0514(1000VO1001GZ00051614)FROM WESTONARIA DAVIES STREET TAXI RANK, LOAD, TURN LEFT INTO PRESIDENT STYN STREET, TURN RIGHT INTO BOTHA STREET WHICH JOINS BRIDGES STREET, THEN PROCEED STRAIGHT TO LIBANON MINE TAXI RANK. DROP OFF AND LOAD. AND RETURN THE SAME ROUTE
- 7.1.1.4. BEKKERSDAL MAIN TAXI RANK KHOMO-EA-HLABA (Origin), LIBANON MINE TAXI RANK (Destination) -GPWRDMGWTS0513(1001H51001GZ00050376)FROM BEKEKRSDAL MAIN RANK, LOAD, TURN LEFT INTO KHOMO-EA-HLABA STREET, PROCEED TO R28 ROAD,TURN LEFT INTO R28, TURN RIGHT INTO VANDERBIJL STREET, TURN LEFT AND PROCEED OVER THE RAIL-WAY CROSSING,THEN TURN RIGHT AND LEFT THEN PROCEED STRAIGHT AND TURN RIGHT INTO BRIDGES STREET, PROCEED STRAIGHT TO LIBANON MINE TAXI RANK, DROP OFF AND LOAD RETURN USING SAME ROUTE BACK TO BEKKERSDAL
- 7.1.1.5. BEKKERSDAL MAIN TAXI RANK KHOMO-EA-HLABA (Origin), POORTJIE MAIN TAXI RANK (Destination) -GWRDMGWTS0539(1001H51001H000050377)FROM BEKKERSDAL KHOMO-EA-HLABA TAXI RANK, LOAD, TURN LEFT INTO KHOMO-EA-HLABA STREET, PROCEED AND TURN LEFT INTO R28, PROCEED PASS FOURWAY STOP (JHB-POTCH), PROCEED ON R28 AND ENTER POORTJIE MAIN TAXI RANK, DROP OFF AND LOAD AND BACK USING SAME ROUTE TO BEKKERSDAL VIA WESTONARIA
- 7.1.1.6. BEKKERSDAL MAIN TAXI RANK KHOMO-EA-HLABA (Origin), KLOOF MINE TAXI RANK (Destination) -GPWRDMGWTS0519(1001H51001GX00050378)FROM BEKKERSDAL MAIN RANK INTO KHOMO-EA-HLABA STREET, LOAD, TURN LEFT INTO R28, PROCEED PAST SIMUNYE SETTLEMENT INTO FOURWAY STOP, THEN TURN RIGHT INTO N12, PROCEED TILL PROTEA, DROP OFF AND LOAD ALONG THE ROAD, PROCEED TILL LIBANON PRIVATE ROAD, DROP OFF AND PICK UP ALONG THE ROAD, PROCEED AND TURN LEFT INTO GLENHARVIE PRIVATE ROAD, PROCEED AND TURN LEFT INTO BARNSKLOOF DRIVE, DROP OFF AND PICK UP NEXT TO TOTAL GARAGE, PROCEED AND TURN LEFT INTO BARNSKLOOF DRIVE, DROP OFF AND PICK UP NEXT TO TOTAL GARAGE, PROCEED AND DROP OFF ALONG THE ROAD TILL STOP SIGN, THEN TURN LEFT INTO WATERSKLOOF STREET, PROCEED PASSING FOUR-WAY STOP, TURN RIGHT INTO BLOMSKLOOF STREET, DROP OFF AND PICK UP AT SPAR, PROCEED AND TURN RIGHT INTO DEVILLIERS KLOOF STREET, DROP OFF AND PICK UP AT SPAR, PROCEED AND TURN LEFT INTO GLENHARVIE/KLOOF PRIVATE ROAD, PROCEED PASS KLOOF MINE OFFICES, DROP OFF AND PICK UP ALONG THE ROAD, PROCEED AND DROP OFF/PICK WAY STOP AND TURN LEFT INTO KLOOF MINE TAXI RANK, DROP OFF AND LOAD AND BACK THE SAME ROUTE.
- 7.1.1.7. BEKKERSDAL MAIN TAXI RANK KHOMO-EA-HLABA (Origin), ELISBURG MINE TAXI RANK (Destination) -GPWRDMGWTS0518(1000141001GW00050379)FROM BEKKERSDAL MAIN RANK INTO KHOMO-EA-HLABA STREET, LOAD; PROCEED TO R28 ROAD, TURN LEFT INTO R28, THEN PROCEED STRAIGHT AND CROSS THE FOUR WAY STOP, DROP OFF AND PICK UP, THEN TURN RIGHT INTO A ROAD WHICH PASSES HILLSHAVEN, THEN TURN LEFT INTO A ROAD LEADING TOWARD THE MINE AND TURN LEFT INTO A PRIVATE MINE ROAD LEADING TO ELISBURG MINE RANK AND RETURN THE SAME ROUTE
- 7.1.1.8. BEKKERSDAL MAIN TAXI RANK KHOMO-EA-HLABA (Origin), POORTJIE MAIN TAXI RANK (Destination) -GPWRDMGWTS0516(1000141001H000050380)FROM BEKKERSDAL MAIN RANK KHOMO-EA-HLABA STREET, LOAD, TURN LEFT INTO R28, PROCEED PAST SIMUNYE SETTLEMENT, PROCEED PASS FOUR WAY STOP, PROCEED ALONG R28 TO ENGEN GARAGE, DROP OFF AND PICK UP, THEN PROCEED STRAIGHT ALONG A ROAD LEADING TO VEREENIGING THEN TURN LEFT INTO A ROAD LEADING TO POORTJIE TAXI RANK, DROP OFF AND LOAD AND RETURN THE SAME ROUTE.
- 7.1.1.9. WESTONARIA MAIN TAXI RANK (DAVIES STREET) (Origin), WESTERN AREAS MINE MAIN TAXI RANK (Destination) - GPWRDMGWTS0508(1000141001GV00050381)FROM WESTONARIA DAVIES STREET RANK, LOAD, PROCEED INTO PRESIDENT STREET, PROCEED INTO VAN RIEBECK STREET, PROCEED INTO NEPTUNUS STREET, THEN TURN RIGHT INTO R28, PROCEED AND TURN LEFT INTO N12, THEN TURN RIGHT INTO A PRIVATE ROAD LEADING STRAIGHT TO WESTERN AREAS MINE TAXI RANK, DROP OFF AND LOAD AND RETURN THE SAME ROUTE.
- 7.1.1.1 BEKKERSDAL MAIN TAXI RANK KHOMO-EA-HLABA (Origin), LEEUDOORN MINE TAXI RANK (Destination) -GPWRDMGWTS0533(1000141001GY00050382)FROM BEKKERSDAL MAIN RANK, LOAD, TURN LEFT INTO KHOMO-EA-HLABA STREET, PROCEED AND TURN LEFT INTO R28, THEN TURN RIGHT INTO N12, TURN LEFT INTO PRIVATE ROAD PASSING GLENHARVIE, THEN TURN RIGHT INTO LEEUDORN MINE TAXI RANK, DROP OFF AND LOAD. AND RETURN SAME ROUTE

- 7.1.1.1 BEKKERSDAL MAIN TAXI RANK KHOMO-EA-HLABA (Origin), LIBANON MINE TAXI RANK (Destination) -GPWRDMGWTS0534(1000141001GZ00050383)FROM BEKEKRSDAL MAIN RANK, LOAD, TURN LEFT INTO KHOMO-EA-HLABA STREET, PROCEED AND TURN LEFT INTO R28, TURN RIGHT INTO VANDERBIJL STREET, TURN LEFT AND PROCEED OVER RAILWAY LINE, TURN RIGHT INTO BRIDGES STREET, THEN PROCEED STRAIGHT TO LIBANON MINE TAXI RANK, DROP OFF AND LOAD RETURN USING SAME ROUTE BACK TO BEKKERSDAL
- 7.1.1.1 BEKKERSDAL MAIN TAXI RANK KHOMO-EA-HLABA (Origin), KLOOF MINE TAXI RANK (Destination) -GWRDMGWTS0536(1000141001GX00050384)FROM BEKKERSDAL MAIN RANK, LOAD, TURN LEFT INTO KHOMO-EA-HLABA STREET, PROCEED AND TURN LEFT INTO R28, TURN RIGHT INTO N12, THEN TURN LEFT INTO ROAD PASSING GLENHARVIE, THEN TURN LEFT INTO PRIVATE ROAD LEADING STRAIGHT TO KLOOF MINE TAXI RANK, DROP OFF AND LOAD AND RETURN BACK SAME ROUTE
- 7.1.1.1 BEKKERSDAL MAIN TAXI RANK KHOMO-EA-HLABA (Origin), CARLETONVILLE MAIN TAXI RANK (Destination) -GPWRDMGWTS0535(10001410000M10050385)FROM BEKKERSDAL MAIN RANK, LOAD, TURN LEFT INTO KHOMO-EA-HLABA STREET, PROCEED AND TURN LEFT INTO R28, PROCEED TILL FOUR-WAY STOP (JHB-POTCH), TURN RIGHT INTO N12 WEST, PROCEED AND TURN RIGHT INTO R501, PROCEED UNTIL FOUR-WAY STOP, TURN RIGHT INTO ADNEW STREET, PROCEED OVER RAILWAY LINE INTO AGATE STREET, PROCEED ACROSS ANNAN ROAD, PROCEED INTO ONXY AVENUE, THEN TURN LEFT INTO CARLETONVILLE TAXI RANK, DROP OFF AND LOAD AND BACK THE SAME ROUTE
- 7.1.1.1 BEKKERSDAL MAIN TAXI RANK KHOMO-EA-HLABA (Origin), ELISBURG MINE TAXI RANK (Destination) -GPWRDMGWTS0537(1000141001GW00050386)FROM BEKKERSDAL MAIN RANK, LOAD, TURN LEFT INTO KHOMO-EA-HLABA STREET, PROCEED AND TURN LEFT INTO R28,TURN RIGHT INTO N12, PROCEED STRAIGHT UNTIL TURNING RIGHT INTO ROAD PASSING HILLSHAVEN, TURN LEFT INTO ROAD LEADING TO ELISBURG MINE TAXI RANK, DROP OFF AND LOAD AND RETURN BACK TO BEKKERSDAL PASS WESTONARIA
- 7.1.1.1 BEKKERSDAL MAIN TAXI RANK KHOMO-EA-HLABA (Origin), VENTERSPOST AND TOWNSHIP PICK UP POINT NEXT TO POST OFFICE (Destination) - GPWRDMGWTS0532(1000141001H100050387)FROM BEKKERSDAL MAIN RANK, LOAD, TURN LEFT INTO KHOMO-EA-HLABA STREET, PROCEED STRAIGHT AND PASS THE R28, TURN RIGHT INTO A ROAD LEADING TO VENTERSPOST, PROCEED AND DROP OFF AT STOP SIGN, TURN RIGHT INTO VENTERSPOST PRIVATE ROAD, PROCEED AND ENTER VENTERSPOST TOWNSHIP TEMPORARY TAXI RANK NEXT TO POST OFFICE, DROP OFF AND LOAD. RETURN BACK THE SAME ROUTE
- 7.1.1.1 BEKKERSDAL MAIN TAXI RANK KHOMO-EA-HLABA (Origin), LERATON HOSPITAL TAXI RANK (Destination) -GPWRDMGWTS0531(1000141001H910050388)FROM BEKKERSDAL MAIN RANK, LOAD, TURN LEFT INTO KHOMO-EA-HLABA STREET, TURN LEFT INTO PANYA-PANYA STREET, PROCEED TO THE NORTH WEST EXIT, TURN RIGHT INTO THE ROAD BETWEEN R28 & R558, THEN STRAIGHT AND TURN LEFT INTO R559. THEN STRAIGHT AND PASS A FOURWAY STOP, AND LEFT INTO LERATONG HOSPITAL MAIN TAXI RANK, DROP OFF AND LOAD. AND RETURN SAME ROUTE
- 7.1.1.1 BEKKERSDAL MAIN TAXI RANK KHOMO-EA-HLABA (Origin), COOKE 1, 2,3 & DOORNKOP MINE TAXI RANK (Destination) - GPWRDMGWTS0530(1000141001HA10050389)FROM BEKKERSDAL MAIN RANK, LOAD, TURN LEFT INTO KHOMO-EA-HLABA STREET, TURN LEFT INTO PANYA-PANYA STREET, THEN PROCEED TOWARDS THE NORTH-WEST, EXIT INTO THE ROAD BETWEEN R28 & R559, THEN TURN RIGHT INTO COOKE 2 MINE RANK, DROP OFF AND LOAD, PROCEED TO COOKE 3 MINE RANK, DROP OFF AND LOAD,PROCEED TO COOKE 1 MINE RANK, DROP OFF AND LOAD,RETURN BACK TO R559, PROCEED AND TURN LEFT INTO R558, PROCEED AND RETURN THE SAME ROUTE TO BEKKERSDAL
- 7.1.1.1 BEKKERSDAL MAIN TAXI RANK KHOMO-EA-HLABA (Origin), LENASIA & BARA MAIN TAXI RANK (STATRADE ROUTE MALL) (Destination) - GPWRDMGWTS0521(1000141001H200050390)FROM BEKKERSDAL MAIN RANK, RIGHT INTO KHOMO-EA-HLABA STREET, LOAD, THEN TURN LEFT INTO R28, THEN TURN LEFT INTO N12 LEADING TO JOHANNESBURG, THEN TURN RIGHT INTO R558 LEADING TO LENASIA, THEN TURN LEFT AND PROCEED OVER THE RAILWAY CROSSING, PROCEED TO MAIN RANK TRADE ROUTE MALL, DROP OFF, THEN BACK TO N12 LEADING TO JOHANNESBURG, THEN TURN LEFT INTO OLD POTCHEFSTROOM ROAD, STRAIGHT, PASS PROTEA GARDENS MALL, DROP OFF, PROCEED TO MOROKA POLICE STATION, DROP OFF ALONG THE ROAD, PROCEED TO PIMVILLE, DROP OFF, PROCEED TO BARAGWANATH TAXI RANK, DROP OFF AND LOAD AND RETURN THE SAME ROUTE.
- 7.1.1.1 BEKKERSDAL MAIN TAXI RANK KHOMO-EA-HLABA (Origin), WESTERN AREAS MINE MAIN TAXI RANK

(Destination) - GPWRDMGWTS0517(1000141001GV00050391)FROM BEKKERSDAL MAIN RANK KHOMO-EA-HLABA STREET, LOAD,TURN LEFT INTO R28 PROCEED, PROCEED PAST SIMUNYE SETTLEMENT, PROCEED TO FOUR WAY STOP, DROP OFF AND LOAD THEN TURN LEFT INTO N12, THEN TURN RIGHT INTO A PRIVATE ROAD LEADING STRAIGHT TO WESTERN AREAS MINE TAXI RANK, DROP OFF AND LOAD AND RETURN THE SAME ROUTE

7.1.1.2 BEKKERSDAL MAIN TAXI RANK KHOMO-EA-HLABA (Origin), WESTONARIA MAIN TAXI RANK (EDWARD STREET) (Destination) - GPWRDMGWTS0505(1000141001GU00050392)FROM BEKKERSDAL MAIN TAXI RANK, LOAD, TURN RIGHT INTO KHOMO-EA-HLABA STREET, PROCEED AND TURN LEFT INTO R28, PROCEED AND TURN RIGHT INTO VAN DER BEIJL STREET. DROP OFF AND PICK UP, PROCEED TO GRINAKER, DROP OFF AND PICK UP, THEN TURN LEFT TO RAILWAY CROSSING, THEN TURN RIGHT INTO INDUSTRIAL AREA INTO DARFCALL STREET, PROCEED AND TURN LEFT INTO EDWARD AVENUE, PROCEED AND TURN RIGHT INTO THE WESTONARIA EDWARD STREET TAXI RANK. DROP OFF AND LOAD.

RETURN THE SAM EROUTE

ALTERNATIVELY: FROM R28, DROP OFF AT REAKAGA ROAD, PROCEED AND TURN BACK INTO EDWARD STREET, PROCEED ON EDWARD AND DROP OFF ALONG THE ROAD, PROCEED UNTIL YOU EBTER THE WESTONARION EDWARD STREET TAXI RANK

RETURN: TURN RIGHT INTO FORBES STREET, TURN LEFT INTO BOTHA STREET, TURN RIGHT INTO EDWARD STREET, AND PROCEED THROUGH THE SAME ROUTE TO BEKKERSDAL MAIN TAXI RANK.

- 7.1.1.2 BEKKERSDAL MAIN TAXI RANK KHOMO-EA-HLABA (Origin), CARLETONVILLE MAIN TAXI RANK (Destination) -GPWRDMGWTS0529(10001410000M10050393)FROM BEKKERSDAL TAXI RANK ON KHOMO-EA-HLABA STREET, LOAD, TURN LEFT INTO R28, PROCEED PAST SIMUNYE SETTLEMENT UNTIL FOURWAY STOP (JOHANNESBURG-POTCHEFSTROOM). TURN RIGHT INTO N12 WEST, PROCEED AND TURN RIGHT INTO R501, PROCEED TO COROBRICK, DROP OFF, PROCEED TO EAST-DRIEFONTEIN ROAD, DROP OFF, PROCEED TO WEST-DRIEFONTEIN ROAD, DROP OFF, PROCEED TO FOURWAY STOP, TURN RIGHT INTO AGNEW ROAD, PROCEED OVER RAILWAY LINE INTO AGATE STREET, PROCEED PASS ANNAN ROAD, THEN TURN INTO ONXY AVENUE, AND THEN TURN LEFT INTO CARLETONVILLE TAXI RANK, DROP OFF AND LOAD AND BACK THE SAME ROUTE
- 7.1.1.2 BEKKERSDAL MAIN TAXI RANK KHOMO-EA-HLABA (Origin), JOHANNESBURG WANDERES MAIN RANK (Destination) - GPWRDMGWTS0524(1000141001H600050394)FROM BEKKERSDAL TAXI RANK, LOAD, PROCEED INTO KHOMO-EA-HLABA STREET, PROCEED PASS BEKKERSDAL WEST CLINIC UNTIL STOP SIGN, TURN RIGHT INTO R28. AT THE FOUR-WAY STOP, TURN LEFT INTO N12, PROCEED PASS ZUURBEKOM GARAGE, DROP OFF AND PICK UP, PROCEED TO LENZ N12 ROBOT, DROP OFF ALONG THE ROAD, PROCEED PASS THE SOWETO TURN-OFF, PROCEED ON N12, TURN LEFT INTO M2 EAST AND THEN TURN INTO RISSIK STREET. TURN RIGHT INTO BREE STREET AND THEN TURN LEFT INTO WANDERERS STREET, PROCEED AND ENTER WANDERES TAXI RANK. DROP OFF AND LOAD AND BACK THE SAME ROUTE.
- 7.1.1.2 BEKKERSDAL MAIN TAXI RANK KHOMO-EA-HLABA (Origin), MACHAENENG TAXI RANK (Destination) -GPWRDMGWTS0547(1000141001H800050395)FROM BEKKERSDAL TAXI RANK, LOAD, TURN LEFT INTO KHOMO-EA-HLABA STREET, PROCEED AND TURN LEFT INTO R28 TO VEREENIGING, PROCEED AND PASS THE JHB-POTCH FOUR-WAY STOP. PROCEED ON R28 AND TURN LEFT INTO GOLDEN HIGHWAY, AND TURN RIGHT INTO EVATON. COLLECT HAWKERS FROM THE FOLLOWING ADDRESS – 293 AVENDAL RD, 276 BATES ROAD, 293 WEST ROAD, 380 AVONDAL ROAD, 277 AVONDAL RD BACK THE SAME ROUTE
- 7.1.1.2 WESTONARIA MAIN TAXI RANK (FORGES STREET) (Origin), RANDFONTEIN STATION MAIN TAXI RANK (Destination) - GPWRDMGWTS0501(1001GT1001G110050397)FROM WESTONARIA FORBES STREET MAIN TAXI RANK, LOAD, PROCEED INTO FORBES STREET, PROCEED INTO BOTHA STREET, PROCEED TO EDWARD STREET, PROCEED INTO R28, DROP-OFF AND LOAD NEXT TO SEGAETSHO ROAD, PROCEED TO NGQONYELA STREET, DROP -OFF AND PICK UP, PROCEED TO FOUR WAYS STOP, DROP OFF, PROCEED TO RANDFONTEIN MAIN REEF ROAD AND THEN TURN LEFT INTO TWEEDE STREET, TURN RIGHT INTO VILLAGE STREET, DROP OFF, PROCEED TO SUTHERLAND STREET, TURN RIGHT INTO RANDFONTEIN STATION MAIN TAXI RANK, DROP OFF AND LOAD. RETURN THE SAME ROUTE
- 7.1.1.2 BEKKERSDAL MAIN TAXI RANK KHOMO-EA-HLABA (Origin), RANDFONTEIN STATION MAIN TAXI RANK (Destination) - GPWRDMGWTS0525(1000141001G110050398)FROM KHOMO-EA-HLABA STREET, LOAD, TURN RIGHT INTO R28 TO RANDFONTEIN, PROCEED TO PELZVALLEY ROAD, DROP OFF AND PICK UP ALONG THE ROAD, PROCEED TO SEGAETSHO ROAD, DROP OFF AND PICK UP, PROCEED TO NGQONYELA STREET, DROP OFF AND PICK UP, PROCEED TO FOUR WAY STOP, DROP OFF, PROCEED TO RANDFONTEIN MAIN REEF ROAD, TURN LEFT INTO TWEEDE STREET, AND TURN RIGHT INTO VILLAGE STREET, DROP OFF, PROCEED TO SUTHERLAND STREET, TURN LEFT AND ENTER RANDFONTEIN STATION MAIN TAXI RANK, DROP OFF

AND LOAD AND RETURN SAME ROUTE.

- 7.1.1.2 WESTONARIA MAIN TAXI RANK (DAVIES STREET) (Origin), LEEUDOORN MINE TAXI RANK (Destination) -GPWRDMGWTS0512(1000VO1001GY00050399)FROM WESTONARIA DAVIES STREET MAIN RANK, LOAD, TURN LEFT INTO PRESIDENT STEIN STREET, PROCEED AND TURN RIGHT INTO VAN BIEBEEK STREET, TURN RIGHT INTO JAN BLIGNAUT ROAD, PROCEED AND JOIN N12 LEADING TO POTCEFSTROOM, THEN TURN LEFT INTO A PRIVATE ROAD, DROP OFF AND LOAD, PROCEED PASS GLENHARVIE, THEN TURN RIGHT INTO A PRIVATE ROAD LEADING TO LEEUDORN MINE TAXI RANK, DROP OFF AND LOAD AND RETURN THE SAME ROUTE
- 7.1.1.2 WESTONARIA MAIN TAXI RANK (DAVIES STREET) (Origin), POORTJIE MAIN TAXI RANK (Destination) -GPWRDMGWTS0515(1000VO1001H000050400)FROM WESTONARIA DAVIES STREET RANK, LOAD, PROCEED INTO PRESIDENT STREET, PROCEED INTO NEPTUNUS STREET, THEN TURN RIGHT INTO R28, PROCEED PASS FOUR WAY STOP, ALONG R28 DROP OFF, PROCEED TO ENGEN GARAGE DROP OFF AND PICK UP, PROCEED TO JACHFONTEIN, DROP OFF AND PICK UP, PROCEED AND TURN LEFT INTO A ROAD LEADING TO POORTJIE MAIN RANK, DROP OFF AND LOAD AND RETURN THE SAME ROUTE
- 7.1.1.2 BEKKERSDAL MAIN TAXI RANK KHOMO-EA-HLABA (Origin), WESTERN AREAS MINE MAIN TAXI RANK (Destination) - GPWRDMGWTS0538(1000VO1001GV00050401)FROM BEKKERSDAL MAIN TAXI RANK, LOAD, TURN LEFT INTO KHOMO-EA-HLABA STREET, TURN LEFT INTO R28, PROCEED PAST SIMUNYE SETTLEMENT, TURN LEFT INTO N12, THEN TURN RIGHT INTO PRIVATE ROAD LEADING TO WESTERN AREAS MINE TAXI RANK, DROP OFF AND LOAD. AND RETURN THE SAME ROUTE
- 7.1.1.2 WESTONARIA MAIN TAXI RANK (DAVIES STREET) (Origin), ELISBURG MINE TAXI RANK (Destination) -GPWRDMGWTS0509(1000VO1001GW00050402)FROM WESTONARIA DAVIES STREET RANK, LOAD, PROCEED INTO PRESIDENT STREET, PROCEED INTO VAN RIEBEECK STREET, PROCEED INTO NEPTUNUS STREET, THEN TURN RIGHT INTO R28, PROCEED PASS FOUR WAY STOP, DROP OFF AND PICK UP ALONG R28, PROCEED INTO R28 ROAD LEADING TO VEREENIGING, THEN TURN RIGHT INTO A PRIVATE ROAD PASSING HILLSHAVEN, DROP OFF AND PICK UP, THEN PROCEED INTO D1520 ROAD, TURN LEFT INTO A PRIVATE ROAD LEADING TO ELISBURG MINE TAXI RANK. DROP OFF AND LOAD AND RETURN THE SAME ROUTE.
- 7.1.1.3 WESTONARIA MAIN TAXI RANK (DAVIES STREET) (Origin), LENASIA & BARA STATION MAIN TAXI RANK (TRADE ROUTE MALL) (Destination) - GPWRDMGWTS0522(1000VO1001H300050403)FROM WESTONARIA DAVIES STREET RANK, LOAD, PROCEED INTO PRESIDENT STREET, PROCEED INTO VAN RIEBEECK STREET, PROCEED INTO NEPUTUNUS STREET, TURN RIGHT INTO R28, THEN LEFT INTO N12, PROCEED TO ZUURBEKOM GARAGE, DROP OFF AND LOAD, PROCEED INTO R558, LEADING TO LENASIA, PROCEED OVER THE RAILWAY CROSSING, PROCEED TO TRADE ROUTE MALL MAIN RANK, DROP OFF BACK, RETURN BACK TO N12 LEADING TO JOHANNESBURG, THEN TURN LEFT INTO OLD POTCHEFSTROOM ROAD, PROCEED TO PROTEA GARDEN MALL, DROP OFF, PROCEED TO MOROKA POLICE STATION, DROP OFF ALONG THE ROAD, PROCEED TO PIMVILLE, DROP OFF ALONG THE ROAD , PROCEED TO BARAGWANATH TAXI RANK, DROP OFF AND LOAD.
 - AND RETURN THE SAME ROUTE
- 7.1.1.3 WESTONARIA MAIN TAXI RANK (DAVIES STREET) (Origin), KLOOF MINE TAXI RANK (Destination) -GPWRDMGWTS0510(1000VO1001GX00050404)FROM WESTONARIA DAVIES STREET TAXI RANK, LOAD, TURN LEFT INTO PRESIDENT STYN STREET, TURN RIGHT INTO VAN RIEBEECK STREET, TURN RIGHT INTO JAN BLIGNAUT STREET, THEN TURN RIGHT INTO N12 LEADING TO POTCHEFSTROOM, THEN TURN LEFT INTO A PRIVATE ROAD, DROP OFF AND PICK UP, TURN LEFT INTO BURNSKLOOF DRIVE, DROP OFF NEXT TO TOTAL GARAGE, PROCEED AND TURN LEFT INTO WATERKLOOF STREET, PROCEED PASS FOURWAY STOP, TURN RIGHT INTO BLOMSKLOOF DRIVE, PROCEED AND DROP OFF AND PICK UP AT SPAR, PROCEED AND TURN RIGHT INTO DE VILLIERSKLOOF STREET, DROP OFF, PROCEED AND TURN LEFT INTO DROP OFF, TURN BACK AT PINE STREET AND RETURN ALONG PROTEA AVENUE, TURN LEFT INTO GLENHARVIE ROAD, PROCEED PASS KLOOF MINE MAIN OFFICES, PROCEED AND TURN LEFT INTO THE KLOOF OLD POST OFFICES, PROCEED AND TURN RIGHT INTO THE MINE MAIN GATE, PROCEED INTO THE MINE TAXI RANK, DROP OFF AND LOAD.RETURN THE SAME ROUTE
- 7.1.1.3 WESTONARIA MAIN TAXI RANK (EDWARD STREET) (Origin), COOKE 3 MINE TAXI RANK (Destination) -GPWRDMGWTS0527(1001GU1001HB10050405)FROM WESTONARIA EDWARD STREET MAIN TAXI RANK, LOAD, TURN RIGHT FORBES STREET, PROCEED AND TURN LEFT INTO VAN REEBIEK STREET, TURN LEFT INTO NEPTUNUS STREET, TURN RIGHT INTO R28, TURN LEFT INTO N12, PROCEED PASS SIMUNYE EXT 4, TURN LEFT INTO COOK SECTION PRIVATE RD, PROCEED ACROSS RAILWAY LINE, PROCEED AND ENTER COOK 3 MINE TAXI RANK, DROP OFF AND LOAD. RETURN THE SAME ROUTE

- 7.1.1.3 WESTONARIA MAIN TAXI RANK (DAVIES STREET) (Origin), VENTERSPOST AND TOWNSHIP PICK UP POINT NEXT TO POST OFFICE (Destination) - GPWRDMGWTS0520(1001GU1001H100050406)FROM WESTONARIA FORBES RANK, LOAD, TURN LEFT INTO FORBES STREET, THEN LEFT INTO CONDRINGTON STREET, THEN RIGHT OVER THE RAILWAY CROSSING, PROCEED AND TURN LEFT INTO VANDERBIJL STREET, PROCEED STRAIGHT TO VENTERPOST MINE, DROP OFF AND LOAD, THEN PROCEED TO VENTERPOST TOWNSHIP, DROP OFF AND LOAD. AND RETURN THE SAME ROUTE.
- 7.1.1.3 WESTONARIA MAIN TAXI RANK (DAVIES STREET) (Origin), RANDFONTEIN STATION MAIN TAXI RANK (Destination) - GPWRDMGWTS0526(1001GT1001G110050407)FROM FORBES STREET TAXI RANK, LOAD, PROCEED INTO FORBES STREET, PROCEED INTO BOTHA STREET, PROCEED UP TO EDWARDS STREET, TURN RIGHT INTO R28, PROCEED TO PEZVALLEY ROAD, DROP OFF, PROCEED TO SEGAETSHO ROAD DROP OFF, PROCEED TO NGQONYELA STREET, DROP OFF, PROCEED TO FOUR-WAY STOP, DROP OFF, PROCEED TO MAIN REEF ROAD IN RANDFONTEIN, TURN LEFT INTO TWEEDE STREET, TURN RIGHT INTO VILLAGE STREET, DROP OFF, PROCEED TO SUTHERLAND STREET, TURN LEFT INTO RANDFONTEIN STATION TAXI RANK, DROP OFF AND LOAD AND RETURN THE SAME ROUTE.

1) AOGPGP0121217 0	7 2) AA HAMEL 7106285472088	 3) 16260 stand, e Rural Taxi Ass 	xtension 12, kagiso, 1754 Magaliesburg ociation
 4) not available 6) 	New OL	5) 1 x 15 (Seating Gazette Number:	• •

7.1.) Proposed List of Routes

7.1.1.) Minibus taxi-type service

- 7.1.1.1. MAGALIES MAIN TAXI RANK (R24) (Origin), RANDFONTEIN STATION MAIN TAXI RANK (Destination) -GPWRDM(MARUTA)1303(1000C01001G110154503)FROM MAGALIESBURG MAIN TAXI RANK, LOAD, TURN LEFT INTO FIRST STREET, TURN RIGHT INTO R509, PROCEED INTO R24, TURN RIGHT INTO ORIENT RAIL ROAD, PROCEED STRAIGHT TO BRAANDVLEI, PROCEED STRAIGHT TO BOTHA STREET, TURN LEFT INTO LAZAR AVENUE, TURN RIGHT INTO STEP STREET, TURN RIGHT INTO SUTHERLAND STREET, TURN LEFT INTO STATION STREET INTO RANDFONTEIN STATION MAIN TAXI RANK, DROP OFF AND LOAD. RETURN BACK ON SAME ROUTE
- 7.1.1.2. MAGALIESBURG MAIN TAXI RANK (Origin), KRUGERSDORP MAIN TAXI RANK (LUIPAARD STREET) (Destination) -GPWRDM(MARUTA)1304(1001GK1000CF00154505)FROM MAGALIESBURG TOWNSHIP FOURWAY STOP ON SCHOEMAN AND RELEBOGILE STREETS, LOAD, PROCEED STRAIGHT INTO SCHOEMAN STREET, TURN LEFT INTO R509, PROCEED TO MAGALIESBURG MAIN TAXI RANK DROP OFF AND LOAD, PROCEED BACK INTO R509, PROCEED TO R24, PROCEED TO ORIENT HILLS DROP OFF AND LOAD, PROCEED TO TARALTON DROP OFF ONLY, PROCEED TO WATERVAL DROP OFF ONLY, PROCEED AND TURN RIGHT INTO LUIPAARD STREET AND TURN RIGHT INTO KRUGERSDORP MAIN TAXI RANK ON LUIPAARD STREET, DROP OFF AND LOAD. RETURN BACK ON SAME ROUTE TO MAGALIESBURG FOURWAY STOP ON SCHOEMAN AND RELEBOGILE STREET
- 7.1.1.3. MAGALIESBURG MAIN TAXI RANK (Origin), Swartruggens (Swartruggens) (Destination) -GPWWRDM(MARUTA)1301(1001GK62014J10163960)FROM MAGALIESBURG TAXI RANK LOAD,TURN LEFT INTO FIRST STREET,TURN LEFT INTO R24,TURN LEFT R509,PROCEED STRAIGHT INTO BOONS DROP OFF AND LOAD,ALONG THE ROUTE,PROCEED STRAIGHT INTO DERBY,DROP OF AND LOAD,PROCED STRAIGHT INTO KOSTER,DROP OFF AND LOAD,TURN RIGHT INTO GERMISON STREET IN KOSTER,TURN LEFT INTO N4,PROCEED STRAIGHT INTO SWARTRUGGENS,TURN RIGHT INTO SWARTRUGGENS TAXI RANK DROP OFF AND LOAD AND RETURN BACK SAME ROUTE TO MAGALIESBURG MAIN TAXI RANK.
- 7.1.1.4. MAGALIESBURG MAIN TAXI RANK (Origin), Rustenburg Taxi Rank(Rustenburg) (Destination) -GPWRDM(MARUTA)1302(1001GK6000YJ10163962)FROM MAGALIESBURG TAXI RANK LOAD, TURN LEFT TO FIRST STREET, TURN LEFT INTO R509, TURN RIGHT INTO R24,PROCEED STRAIGHT INTO MANHARAAND DROP OFF AND LOAD,TURN LEFT INTO VAN STADEN IN RUSTENBURG,TURN RIGHT INTO THABO MBEKI STREET,TURN RIGHT INTO RUSTENBURG TAXI RANK DROP OFF AND LOAD. RETURN ROUTE:FROM THE RANK TURN LEFT INTO R560,DOORNSRUIT,PROCEED STRAIGHT TO HEKPOORT,PROCEED AND TURN RIGHT INTO R563,TURN RIGHT INTO WATERVAL BEKKERSKOOL, TURN LEFT INTO R24,TURN LEFT INTO R509,TURN RIGHT INTO FIRST STREET,INTO MAGALIESBURG TAXI RANK.

1) AOGPGP0121260 2) TA Nameka 6409165545085

3) 552 Moono Str, Kokosi, FOCHVILLE, 2551 GREATER FOCHVILLE TRANSPORT SERVICES 4) not available New OL6)

5) 1 x 15 (Seating) Gazette Number: GPGWR274(NEW AF

GPGWR274(NEW APPLICATIONS) (03 Apr 2017)

7.1.) Proposed List of Routes

7.1.1.) Minibus taxi-type service

7.1.1.1. FOCHVILLE MAIN TAXI RANK (Origin), VEREENIGING TAXIDO JUCTION TAXI RANK (Destination) -GPWRDM(KTA)0705(1001FX1001I310187307)FROM FOCHVILLE LOSBERG TAXI RANK TO LOOPSPRUIT STREET, INTO R500 TO R54 INTO R553 AND TURN RIGHT UNTIL TO VEREENIGING TAXI RANK.OFF LOAD AND LOAD AND GO BACK THE SAME WAY.

7.1.1.2. Kokosi EXT 1 (Mogale Street) (Origin), FOCHVILLE MAIN TAXI RANK (Destination) -GPWRDM(KTA)0704(10000S1001FX00187308)FROM KOKOSI TAXI RANK (BEN SHIBURI STREET) INTO CHURCH STREET AND TURN RIGHT INTO DU PREEZ STREET,TURN LEFT INTO SKOOL STREET,TURN RIGHT INTO LOSBERG STREET AND TURN LEFT INTO FOCHVILLE TAXI RANK AND GO BACK THE SAME WAY AFTER OFF LOADING AND LOADING.

- 7.1.1.3. FOCHVILLE MAIN TAXI RANK (Origin), CARLETONVILLE MAIN TAXI RANK (Destination) -GPWRDM(KTA)0703(1001FX10000M10187310)FROM FOCHVILLE LOSBERG TAXI RANK TO LOSBERG STREET ,INTO R500,PROCEED UNTILL N12 FOURWAY STOP,DRIVE STRAIGHT PAST UP TO CARLTONVILLE AND TURN LEFT INTO CARLTONVILLE TAXI RANK,OFF LOAD AND LOAD AND DRIVE BACK THE SAME ROUTE.
- 7.1.1.4. FOCHVILLE MAIN TAXI RANK (Origin), JOHANNESBURG WANDERES MAIN RANK (Destination) -GPWRDM(KTA)0701(1001FX1001M410187311)FROM FOCHVILLE LOSBERG TAXI RANK PROCEED STRAIGHT WITH LOSBERG STREET TO R500 INTO N12 EAST AND, JOIN M1 NORTH DRIVE UNTIL M2 EAST TO RISSIK STREET OFF RAMP PROCEED STRAIGHT AND TURN RIGHT INTO BREE STR.AND THEN LEFT INTO WANDERERS TAXI RANK.OFF LOAD AND LOAD GO BACK THROUGH WOLMARANS STR. ONTO M2 WEST TILL N12 AND STREIGHT BACK TO FOCHVILLE THE SAME WAY.
- 7.1.1.5. FOCHVILLE MAIN TAXI RANK (Origin), Mafikeng Taxi Rank (Destination) -GPWRDM(GFTS)0706(1001HD6000YX10208333)DEPARTURE FROM GREATER FOCHVILLE TAXI RANK TO DESTINATION MAHIKENG FROM FOCHVILLE TAXI RANK INTO LOSBERG STREET PROCEED TURN LEFT INTO SKOOL STREET PROCEED TURN RIGHT INTO COIN STREET PROCEED TURN LEFT INTO CHURCH STREET PROCEED LEFT INTO N12 PROCEED TRUN RIGHT INTO BLYVOOR MINE PROCEED TURN LEFT TO WELVERDIND PROCEED WELVERDIEND STRAIGHT TO KLERKSKRAAL PROCEED LEFT TO VENTERSDORP PROCEED STRAIGHT TO COLIGNY PROCEED STRAIGHT TO LICHTENBERG PROCEED STRAIGHT TO ITSOSENG PROCEED STRAIGHT TO MAHIKENG MAIN TAXI RANK AND RETURN.

7.1.1.6. FOCHVILLE MAIN TAXI RANK (Origin), Potchefstroom Taxi Rank (Destination) -GPWRDM(GFTS)0708(1001HD60011A10208338)DEPARTURE FROM GREATER FOCHVILLE TAXI RANK TO DESTINATION POTCHEFSROOM FROM FOCHVILLE TAXI RANK INTO TO LOSBERG STREET PROCEED TURN LEFT INTO SKOOL STREET PROCEED TURN RIGHT INTO COIN STREET PROCEED TURN LEFT INTO CHURCH STREET PROCEED TURN LEFT INTO N12 PROCEED STRAIGHT INTO POTCHEFSTROOM TOWN TURN RIGHT INTO POTGIETER STREET PROCEED INTO GOUW STRAIGHT INTO MAIN TAXI RANK AND RETURN.

7.1.1.7. MPONENG MINE TAXI RANK (Western Deep levels South) (Origin), Ladybrand (Ladybrand) (Destination) -GPWRDM(GFTS)0709(1001EZ72012T10208339)DEPARTURE FROM MPONENG-MINE TO DESTINATION MASERU – BORDER
FROM MPONENG MINE TAXI RANK TURN LEFT INTO N12, PROCEED ON ROUTE TURN RIGHT INTO R500
PROCEED ENTER PARYS TOWN PROCEED ON BREE STREET THROUGH VREDEFORD PROCEED ON R72 TO KROONSTAD JOIN N1 HIGHWAY PROCEED ON R76 PROCEED ON R720 VIA STEYNSRUS PROCEED ON R70 VIA SENEGAL PROCEED ON R707 VIA MARGUAD PROCEED ON R708 VIA CLOCOLAN PROCEED ON R26 VIA PREHISTORIC ROCK PRINTINGS VIA LADYBRAND STRAIGHT TO MASERU BORDER IN THE REPUBLIC OF SOUTH AFRICA AND RETURN.

1) AOGPGP0121260 1	2) TA Nameka 6409165545085	, , ,	Kokosi, FOCHVILLE, 2551 GREATER RANSPORT SERVICES
 4) not available 6) 	New OL	5) 1 x 15 (Seating) Gazette Number:	
			(03 Apr 2017)

- 7.1.) Proposed List of Routes
- 7.1.1.) Minibus taxi-type service
- 7.1.1.1. FOCHVILLE MAIN TAXI RANK (Origin), Mafikeng Taxi Rank (Destination) -GPWRDM(GFTS)0706(1001HD6000YX10208333)DEPARTURE FROM GREATER FOCHVILLE TAXI RANK TO DESTINATION MAHIKENG FROM FOCHVILLE TAXI RANK INTO LOSBERG STREET PROCEED TURN LEFT INTO SKOOL STREET PROCEED TURN RIGHT INTO COIN STREET PROCEED TURN LEFT INTO CHURCH STREET PROCEED LEFT INTO N12 PROCEED TRUN RIGHT INTO BLYVOOR MINE PROCEED TURN LEFT TO WELVERDIND PROCEED WELVERDIEND STRAIGHT TO KLERKSKRAAL PROCEED LEFT TO VENTERSDORP PROCEED STRAIGHT TO COLIGNY PROCEED STRAIGHT TO LICHTENBERG PROCEED STRAIGHT TO ITSOSENG PROCEED STRAIGHT TO MAHIKENG MAIN TAXI RANK AND RETURN.
- 7.1.1.2. FOCHVILLE MAIN TAXI RANK (Origin), CARLETONVILLE MAIN TAXI RANK (Destination) -GPWRDM(KTA)0703(1001FX10000M10187310)FROM FOCHVILLE LOSBERG TAXI RANK TO LOSBERG STREET ,INTO R500,PROCEED UNTILL N12 FOURWAY STOP,DRIVE STRAIGHT PAST UP TO CARLTONVILLE AND TURN LEFT INTO CARLTONVILLE TAXI RANK,OFF LOAD AND LOAD AND DRIVE BACK THE SAME ROUTE.
- 7.1.1.3. FOCHVILLE MAIN TAXI RANK (Origin), JOHANNESBURG WANDERES MAIN RANK (Destination) -GPWRDM(KTA)0701(1001FX1001M410187311)FROM FOCHVILLE LOSBERG TAXI RANK PROCEED STRAIGHT WITH LOSBERG STREET TO R500 INTO N12 EAST AND, JOIN M1 NORTH DRIVE UNTIL M2 EAST TO RISSIK STREET OFF RAMP PROCEED STRAIGHT AND TURN RIGHT INTO BREE STR.AND THEN LEFT INTO WANDERERS TAXI RANK.OFF LOAD AND LOAD GO BACK THROUGH WOLMARANS STR. ONTO M2 WEST TILL N12 AND STREIGHT BACK TO FOCHVILLE THE SAME WAY.
- 7.1.1.4. FOCHVILLE MAIN TAXI RANK (Origin), VEREENIGING TAXIDO JUCTION TAXI RANK (Destination) -GPWRDM(KTA)0705(1001FX1001I310187307)FROM FOCHVILLE LOSBERG TAXI RANK TO LOOPSPRUIT STREET, INTO R500 TO R54 INTO R553 AND TURN RIGHT UNTIL TO VEREENIGING TAXI RANK.OFF LOAD AND LOAD AND GO BACK THE SAME WAY.
- 7.1.1.5. Kokosi EXT 1 (Mogale Street) (Origin), FOCHVILLE MAIN TAXI RANK (Destination) -GPWRDM(KTA)0704(10000S1001FX00187308)FROM KOKOSI TAXI RANK (BEN SHIBURI STREET) INTO CHURCH STREET AND TURN RIGHT INTO DU PREEZ STREET,TURN LEFT INTO SKOOL STREET ,TURN RIGHT INTO LOSBERG STREET AND TURN LEFT INTO FOCHVILLE TAXI RANK AND GO BACK THE SAME WAY AFTER OFF LOADING AND LOADING.
- 7.1.1.6. FOCHVILLE MAIN TAXI RANK (Origin), Potchefstroom Taxi Rank (Destination) -GPWRDM(GFTS)0708(1001HD60011A10208338)DEPARTURE FROM GREATER FOCHVILLE TAXI RANK TO DESTINATION POTCHEFSROOM FROM FOCHVILLE TAXI RANK INTO TO LOSBERG STREET PROCEED TURN LEFT INTO SKOOL STREET PROCEED TURN RIGHT INTO COIN STREET PROCEED TURN LEFT INTO CHURCH STREET PROCEED TURN LEFT INTO N12 PROCEED STRAIGHT INTO POTCHEFSTROOM TOWN TURN RIGHT INTO POTGIETER STREET PROCEED INTO GOUW STRAIGHT INTO MAIN TAXI RANK AND RETURN.
- 7.1.1.7. MPONENG MINE TAXI RANK (Western Deep levels South) (Origin), Ladybrand (Ladybrand) (Destination) -GPWRDM(GFTS)0709(1001EZ72012T10208339)DEPARTURE FROM MPONENG-MINE TO DESTINATION MASERU – BORDER
 FROM MPONENG MINE TAXI RANK TURN LEFT INTO N12, PROCEED ON ROUTE TURN RIGHT INTO R500
 PROCEED ENTER PARYS TOWN PROCEED ON BREE STREET THROUGH VREDEFORD PROCEED ON R72 TO KROONSTAD JOIN N1 HIGHWAY PROCEED ON R76 PROCEED ON R720 VIA STEYNSRUS PROCEED ON R70 VIA SENEGAL PROCEED ON R707 VIA MARGUAD PROCEED ON R708 VIA CLOCOLAN PROCEED ON R26 VIA PREHISTORIC ROCK PRINTINGS VIA LADYBRAND STRAIGHT TO MASERU BORDER IN THE REPUBLIC OF

1) AOGPGP0121260 4	0 2) TA Nameka 6409165545085		Kokosi, FOCHVILLE, 2551 GREATER ANSPORT SERVICES
 4) not available 6) 	New OL	5) 1 x 15 (Seating) Gazette Number:	GPGWR274(NEW APPLICATIONS) (03 Apr 2017)

7.1.) Proposed List of Routes

7.1.1.) Minibus taxi-type service

SOUTH AFRICA AND RETURN.

7.1.1.1. Kokosi EXT 1 (Mogale Street) (Origin), FOCHVILLE MAIN TAXI RANK (Destination) -

GPWRDM(KTA)0704(10000S1001FX00187308)FROM KOKOSI TAXI RANK (BEN SHIBURI STREET) INTO CHURCH STREET AND TURN RIGHT INTO DU PREEZ STREET,TURN LEFT INTO SKOOL STREET,TURN RIGHT INTO LOSBERG STREET AND TURN LEFT INTO FOCHVILLE TAXI RANK AND GO BACK THE SAME WAY AFTER OFF LOADING AND LOADING.

- 7.1.1.2. FOCHVILLE MAIN TAXI RANK (Origin), CARLETONVILLE MAIN TAXI RANK (Destination) -GPWRDM(KTA)0703(1001FX10000M10187310)FROM FOCHVILLE LOSBERG TAXI RANK TO LOSBERG STREET ,INTO R500,PROCEED UNTILL N12 FOURWAY STOP,DRIVE STRAIGHT PAST UP TO CARLTONVILLE AND TURN LEFT INTO CARLTONVILLE TAXI RANK,OFF LOAD AND LOAD AND DRIVE BACK THE SAME ROUTE.
- 7.1.1.3. FOCHVILLE MAIN TAXI RANK (Origin), JOHANNESBURG WANDERES MAIN RANK (Destination) -GPWRDM(KTA)0701(1001FX1001M410187311)FROM FOCHVILLE LOSBERG TAXI RANK PROCEED STRAIGHT WITH LOSBERG STREET TO R500 INTO N12 EAST AND, JOIN M1 NORTH DRIVE UNTIL M2 EAST TO RISSIK STREET OFF RAMP PROCEED STRAIGHT AND TURN RIGHT INTO BREE STR.AND THEN LEFT INTO WANDERERS TAXI RANK.OFF LOAD AND LOAD GO BACK THROUGH WOLMARANS STR. ONTO M2 WEST TILL N12 AND STREIGHT BACK TO FOCHVILLE THE SAME WAY.
- 7.1.1.4. FOCHVILLE MAIN TAXI RANK (Origin), Mafikeng Taxi Rank (Destination) -GPWRDM(GFTS)0706(1001HD6000YX10208333)DEPARTURE FROM GREATER FOCHVILLE TAXI RANK TO DESTINATION MAHIKENG FROM FOCHVILLE TAXI RANK INTO LOSBERG STREET PROCEED TURN LEFT INTO SKOOL STREET PROCEED TURN RIGHT INTO COIN STREET PROCEED TURN LEFT INTO CHURCH STREET PROCEED LEFT INTO N12 PROCEED TRUN RIGHT INTO BLYVOOR MINE PROCEED TURN LEFT TO WELVERDIND PROCEED WELVERDIEND STRAIGHT TO KLERKSKRAAL PROCEED LEFT TO VENTERSDORP PROCEED STRAIGHT TO COLIGNY PROCEED STRAIGHT TO LICHTENBERG PROCEED STRAIGHT TO ITSOSENG PROCEED STRAIGHT TO MAHIKENG MAIN TAXI RANK AND RETURN.
- 7.1.1.5. FOCHVILLE MAIN TAXI RANK (Origin), VEREENIGING TAXIDO JUCTION TAXI RANK (Destination) -GPWRDM(KTA)0705(1001FX1001I310187307)FROM FOCHVILLE LOSBERG TAXI RANK TO LOOPSPRUIT STREET, INTO R500 TO R54 INTO R553 AND TURN RIGHT UNTIL TO VEREENIGING TAXI RANK.OFF LOAD AND LOAD AND GO BACK THE SAME WAY.
- 7.1.1.6. FOCHVILLE MAIN TAXI RANK (Origin), Potchefstroom Taxi Rank (Destination) -GPWRDM(GFTS)0708(1001HD60011A10208338)DEPARTURE FROM GREATER FOCHVILLE TAXI RANK TO DESTINATION POTCHEFSROOM FROM FOCHVILLE TAXI RANK INTO TO LOSBERG STREET PROCEED TURN LEFT INTO SKOOL STREET PROCEED TURN RIGHT INTO COIN STREET PROCEED TURN LEFT INTO CHURCH STREET PROCEED TURN LEFT INTO N12 PROCEED STRAIGHT INTO POTCHEFSTROOM TOWN TURN RIGHT INTO POTGIETER STREET PROCEED INTO GOUW STRAIGHT INTO MAIN TAXI RANK AND RETURN.
- 7.1.1.7. MPONENG MINE TAXI RANK (Western Deep levels South) (Origin), Ladybrand (Ladybrand) (Destination) -GPWRDM(GFTS)0709(1001EZ72012T10208339)DEPARTURE FROM MPONENG-MINE TO DESTINATION MASERU – BORDER
 FROM MPONENG MINE TAXI RANK TURN LEFT INTO N12, PROCEED ON ROUTE TURN RIGHT INTO R500
 PROCEED ENTER PARYS TOWN PROCEED ON BREE STREET THROUGH VREDEFORD PROCEED ON R72 TO KROONSTAD JOIN N1 HIGHWAY PROCEED ON R76 PROCEED ON R720 VIA STEYNSRUS PROCEED ON R70 VIA SENEGAL PROCEED ON R707 VIA MARGUAD PROCEED ON R708 VIA CLOCOLAN PROCEED ON R26 VIA PREHISTORIC ROCK PRINTINGS VIA LADYBRAND STRAIGHT TO MASERU BORDER IN THE REPUBLIC OF SOUTH AFRICA AND RETURN.

1) AOGPGP0121264 3	2) V MCHUNU 7201015582080	,	REET, RANDFONTEIN, WESTRAND, Randfontein Baragwanath Taxi
 4) not available 6) 	New OL	5) 1 x 15 (Seating) Gazette Number:	GPGWR274(NEW APPLICATIONS)
0)			(03 Apr 2017)

7.1.) Proposed List of Routes

7.1.1.) Minibus taxi-type service

7.1.1.1. LERATON HOSPITAL TAXI RANK (Origin), RANDFONTEIN MAIN TAXI RANK (Destination) -GPWRDMLERABATA1101A(1001H91001G510050831)FROM LERATONG HOSPITAL MAIN TAXI RANK, LOAD, TURN RIGHT INTO ADCOCK RAOD, TURN RIGHT AT ROBOT INTO MAIN REEF ROAD, PICK UP AT THE ROBOTS, PROCEED TO EXT 12 AND DROP OFF AND LOAD AT THE ROBOTS, PROCEED TO EXT 14, TURN RIGHT INTO

OLD RANDFONTEIN ROAD, DROP OFF AND LOAD, PROCEED TO EXTENSION 9, DROP OFF AND LOAD, PROCEED TO FOURWAY STOP AT KAGISO MALL DROP OFF AND LOAD, PROCEED AND PASS NEXT TO AZAADVILLE TOWNSHIP, DROP OFF AND LOAD, PROCEED ACROSS THE RAILWAY LINE, TURN LEFT INTO BONGWENI ROAD, PROCEED STRAIGHT TO ROADHOUSE AND TURN LEFT INTO MAIN REEF ROAD ENTER RANDFONTEIN, PROCEED AND TURN RIGHT INTO SUTHERLAND STREET, PROCEED AND TURN RIGHT INTO STATION STREET AND TURN LEFT INTO RANDFONTEIN STATION MAIN RANK, DROP OFF AND LOAD

RETURN SAME ROUTE

7.1.1.2. LERATONG HOSPITAL MAIN TAXI RANK (Origin), MOHLAKENG MAIN TAXI RANK (@ RALIRATA STREET) (Destination) - GPWRDMLERABATA1102(1001FB1001IB10050837)FROM LERATONG HOSPITAL MAIN TAXI RANK, LOAD, TURN RIGHT INTO ADCOCK ROAD, PROCEED STRAIGHT TO FOURWAY STOP, TURN RIGHT INTO MAIN REEF ROAD, PROCEED STRAIGHT ON MAIN REEF ROAD TO NEW MAIN REEF ROAD TO RANDFONTEIN, TURN LEFT AT THE TOTAL GARAGE INTO CECIL STREET, TURN LEFT INTO MAIN REEF ROAD, PASS LICENSING DEP, TURN RIGHT INTO PIET UYS STREET, DROP OFF, PROCEED STRAIGHT UNTILL THE ROBOTS, JOIN RALIRATA STREET, PASS MUNICEPAL OFFICES, TURN LEFT INTO INGONYELA STREET. PROCEED STRAIGHT UNTILL FOURWAY STOP, TURN RIGHT INTO MAGALIFA STREET, PROCEED ON MAGALIFA STREET UNTIL THREEWAY STOP, AND TURN RIGHT INTO SELOPE THEMA, PROCEED TO THREE WAY STOP AND TURN LEFT AND JOIN RALIRATA, PORCEED UNTILL FOURWAY STOP AND TURN RIGHT INTO LEBOSA STREET, PROCEED AND TURN RIGHT INTO TURBANAL STREET, PROCEED UNTILL FOURWAY STOP, TURN DUTIL FOURWAY STOP, TURN RIGHT INTO SELOPE THEMA, PROCEED TO THREE WAY STOP, AND TURN RIGHT INTO SELOPE THEMA, PROCEED TO THREE WAY STOP AND TURN LEFT AND JOIN RALIRATA, PORCEED UNTILL FOURWAY STOP AND TURN RIGHT INTO LEBOSA STREET, PROCEED AND TURN RIGHT INTO TURBANAL STREET, PROCEED UNTILL FOURWAY STOP, TURN LEFT INTO NHLAPO STREET, PROCEED ON NHLAPO UNTIL ROBOTS, TURN RIGHT INTO LEMBEDE STREET, PROCEED UNTILL THREE WAY STOP, TURN LEFT INTO TURBENAL STREET, PROCEED AND JOIN RALIRATA STREET, ENTER MOHLAKENG TAXI RANK ON RALIRATA. STREET, DROP OFF AND LOAD.

RETURN THROUGH RALIRATA, TURN LEFT INTO R559, TURN RIGHT INTO R28, PASS CITY CENTER UNTILL DELMAS, ALTERNATIVELY INTO LISTER ROAD OR OLD RANDFONTEIN ROAD, PROCEED ACROSS THE RAILWAY LINE, DROP AND PICK UP NEXT TO AZAADVILLE, PROCEED AND PASS KAGISO EXT 6, DROP OFF AND LOAD AT KAGISO MALL, PASS EXT14 AND 12, DROP OFF AND LOAD, TURN LEFT INTO NEW MAIN REEF ROAD, PROCEED ACROSS EXT 12 ROBOTS, DROP OFF AND LOAD, UNTILL ADCOCK ROBOTS, TURN LEFT AND PROCEED UNTIL LERATONG MAIN TAXI RANK.

- 7.1.1.3. LERATONG HOSPITAL MAIN TAXI RANK (Origin), RANDFONTEIN STATION MAIN TAXI RANK (Destination) -GPWRDMLERABATA1101(1001FB1001G110050838)FROM LERATONG HOSPITAL MAIN TAXI RANK, LOAD, TURN RIGHT INTO ADCOCK ROAD, TURN RIGHT AT ROBOT INTO MAIN REEF ROAD, PICK UP AT THE ROBOTS, PROCEED TO EXT 12, DROP OFF AND LOAD AT THE ROBOTS, PROCEED TO EXT 14, TURN RIGHT INTO OLD RANDFONTEIN ROAD, DROP OFF AND LOAD, PROCEED TO EXTENSION 9, DROP OFF AND LOAD, PROCEED TO FOURWAY STOP AT KAGISO MALL DROP OFF AND LOAD, PROCEED AND PASS NEXT TO AZAADVILLE TOWNSHIP, DROP OFF AND LOAD, PROCEED ACROSS THE RAILWAY LINE, TURN LEFT INTO BONGWENI ROAD, DROP OFF AND LOAD, PROCEED TO SIR ALBERT HOSPITAL, DROP OFF AND LOAD, PROCEED AND TURN LEFT AT THE T-JUNCTION INTO MAIN REEF ROAD, ENTER RANDFONTEIN, PROCEED AND TURN LEFT AT THE T-JUNCTION INTO MAIN REEF ROAD, ENTER RANDFONTEIN, PROCEED AND TURN LEFT AT THE T-JUNCTION INTO MAIN REF ROAD, ENTER RANDFONTEIN, PROCEED AND TURN LEFT INTO STATION MAIN TAXI RANK, DROP OFF AND LOAD. RETURN BACK USING SAME ROUTE
- 7.1.1.4. RANDFONTEIN STATION MAIN TAXI RANK (Origin), BARAGWANATH MAIN TAXI RANK (JOHANNESBURG) (Destination) - GPWRDMLERABATA1103(1001G11001GE10050839)FROM RANDFONTEIN MAIN STATION RANK, LOAD, TURN LEFT INTO SUTHERLAND ROAD, PROCEED TO THE ROBOT, TURN RIGHT INTO MAIN REEF ROAD, PROCEED STRAIGHT PASS RANDFONTEIN LICENSING DEPARTMENT, TURN LEFT AT FOURWAY STOP, TURN LEFT INTO ZULBER ROAD, PROCEED PASS KOOKWAAN MINE, TURN LEFT INTO DOBSONVILLE ROAD, PROCEED UNTILL T-JUNCTIONN, TURN RIGHT INTO ADCOCK R558, PROCEED AND ENTER PROTEA GLEN, DROP OFF, PROCEED PASS THE ROBOT, TURN LEFT INTO RED CURRENT ROAD, PROCEED STRAIGHT UNTIL THREE WAY STOP, TURN RIGHT AND JOIN NDABA ROAD, PROCEED STRAIGHT UNTILL THE ROBOT, TURN LEFT INTO THE OLD POTCHEFSTROOM ROAD AT PROTEA SOUTH, DROP OFF ON DEDICATED STOPS ON THE ROAD, PROCEED TO BARAGWANATH MAIN TAXI RANK, DROP OFF AND LOAD. RETURN USING THE SAME ROUTE.
- 7.1.1.5. RANDFONTEIN STATION MAIN TAXI RANK (Origin), PHUMLANI MAIN TAXI RANK (Destination) -GPWRDMLERABATA1104(1001G11001IC00050840)FROM RANDFONTEIN TAXI RANK, LOAD, TURN LEFT INTO SEVENTH AVENUE, PROCEED AND TURN LEFT INTO MAIN REEF ROAD, PROCEED TO DELMAS MILLING COMPANY, DROP OFF, TURN RIGHT INTO LISTER STREET, PROCEED TO SIR ALBERT HOSPITAL, DROP OFF AND LOAD, PROCEED STRAIGHT TO BONGWENI VILLAGE, DROP OFF AND LOAD ALTERNATIVELY: FROM BONGWENI VILLAGE, ENTER PHUMLANI MAIN TAXI RANK, DROP OFF AND LOAD, TURN LEFT INTO MAIN REEF ROAD, PROCEED BACK TO THE RANDFONTEIN TAXI RANK, DROP OFF AND LOAD.

1) AOGPGP0121283 2) Doctor Sibisi 6607165458080

4) not available New OL

6)

0

 2941 Silwane Street, Kagiso II, Krugersdorp, 1754 GREATER KRUGERSDORP TAXI ASSOCIATION
 1 x 13 (Seating)
 Gazette Number: GPGWR274(NEW APPLICATIONS)

(03 Apr 2017)

- 7.1.) Proposed List of Routes
- 7.1.1.) Minibus taxi-type service
- 7.1.1.1. KAGISO EXT 8 TEMPORARY ALLOCATED TAXI RANK (OTLEGA STREET) (Origin), Leratong Hospital Main Taxi Rank (Destination) - GPWRDMGKTA0422(1001FG1000CO00050149)FROM KAGISO EXT 8 TEMPORARY ALLOCATED TAXI RANK, LOAD, PROCEED INTO OTLEGA STREET, TURN LEFT INTO GEBA STREET, TURN RIGHT INTO JACOB STREET, TURN RIGHT INTO ADCOCK STREET, TURN RIGHT INTO LERATONG HOSPITAL MAIN TAXI RANK, DROP OFF AND LOAD.RETURN USING THE SAME ROUTE
- 7.1.1.2. KAGISO MAIN TAXI RANK (SONOP GARAGE) (Origin), LERATONG HOSPITAL MAIN TAXI RANK (Destination) -GPWRDMGKTA0410(1001F91001FB00050140)FROM KAGISO SONOP MAIN TAXI RANK, LOAD, TURN RIGHT INTO SEBENZISA STREET, TURN LEFT INTO MOOROSI, TURN LEFT INTO THEMBA STREET, AND TURN LEFT INTO KAGISO AVENUE, AND TURN RIGHT INTO SEBENZISA STREET, AND TURN LEFT INTO GEBA STREET, AND TURN RIGHT INTO JACOB STREET, AND TURN RIGHT INTO ADCOCK STREET, AND ENTER THE LERATONG HOSPITAL MAIN TAXI RANK, DROP OFF AND LOAD AND RETURN USING SAME ROUTE.
- 7.1.1.3. KAGISO MAIN TAXI RANK (SONOP GARAGE) (Origin), PRETORIA STATION MAIN TAXI RANK (BOSMAN STREET) (Destination) - GPWRDMGKTA0407(1001F91001FJ10050141)FROM KAGISO SONOP MAIN TAXI RANK, LOAD, TURN RIGHT INTO KAGISO AVENUE, TURN LEFT INTO STATION ROAD, TURN LEFT INTO WINDSOR STREET, TURN RIGHT INTO PARDEKRAAL ROAD, TURN LEFT INTO LUIPAARD STREET, TURN RIGHT INTO MARKET, PROCEED INTO R28, PROCEED AND JOIN N14, PROCEED UNTIL YOU ENTER BEN SCHOEMAN ROAD, PROCEED AND ENTER PRETORIA AT C-MAXIMUM PRISON ON POTGIETER STREET, TURN RIGHT INTO JACOB MAREE STREET, PROCEED AND ENTER BOSMAN STREET MAIN TAXI RANK, DROP OFF AND LOAD,

ALTENATIVELY,

FROM POTGIETER STREET, TURN LEFT INTO PROES STREET, TURN LEFT INTO JERUSALEM STREET AND PROCEED TO MARABASTAD TAXI RANK, OFFLOAD ONLY AND RETURN BACK TO BOSMAN STATION MAIN TAXI RANK.RETURN BACK THE SAME ROUTE TO KAGISO SONOP MAIN TAXI RANK

7.1.1.4. KAGISO MAIN TAXI RANK (SONOP GARAGE) (Origin), KRUGERSDORP MAIN TAXI RANK (Pretoria Street) (Destination) - GPWRDMGKTA0409(1001F91000CD00050142)FROM KAGISO SONOP MAIN TAXI RANK, LOAD, TURN RIGHT INTO KAGISO AVENUE, PROCEED TO KAGISO 1, TURN RIGHT INTO DASTILE STREET, PROCEED AND TURN LEFT INTO AINSLIE AVENUE, PROCEED AND TURN LEFT INTO MACLEAN STREET, PROCEED AND TURN RIGHT INTO TUDOR ROAD, PROCEED AND TURN LEFT INTO STATION ROAD, PROCEED AND TURN LEFT INTO WINSOR ROAD, PROCEED AND TURN RIGHT INTO R28 PAARDEKRAAL ROAD, TURN LEFT INTO COMMISSIONER STREET, TURN RIGHT INTO FOUNTAIN STREET, PROCEED AND TURN RIGHT INTO PRETORIA STREET, PROCEED AND ENTER THE KRUGERSDORP PRETORIA STREET MAIN TAXI RANK, DROP OF AND LOAD.

ALTERNATIVE ROUTE:

FROM CNR SEBENZISA AND KAGISO DRIVE MINI RANK, TURN LEFT INTO SEBENZISA DRIVE, PROCEED AND PASS KAGISO AVENUE, PROCEED AND TURN LEFT INTO MOOROSI STREET, PROCEED AND TURN LEFT INTO THEMBA DRIVE, PROCEED AND TURN LEFT INTO KAGISO AVENUE, PROCEED AND TURN LEFT INTO OTLEGA DRIVE, PROCEED AND TURN RIGHT INTO K13, PROCEED INTO PAARDEKRAAL DRIVE R28, PROCEED AND TURN LEFT INTO LUIPAARD STREET, PROCEED AND TURN RIGHT INTO MARKET STREET, PROCEED AND TURN LEFT INTO COMMISSIONER STREET, PROCEED AND TURN RIGHT INTO FOUNTAIN STREET, PROCEED AND TURN RIGHT INTO FOUNTAIN STREET, PROCEED AND TURN RIGHT INTO FOUNTAIN STREET, PROCEED AND TURN RIGHT INTO PRETORIA STREET, PROCEED AND ENTER THE KRUGERSDORP PRETORIA STREET MAIN TAXI RANK.

RETURN USING SAME ROUTES

7.1.1.5. KAGISO MAIN TAXI RANK (SONOP GARAGE) (Origin), Monument Shopping Center Taxi Rank (Krugersdorp) (Destination) - GPWRDMGKTA0405(1001F91000CW00050144)FROM KAGISO SONOP MAIN TAXI RANK, LOAD, TURN RIGHT INTO KAGISO AVENUE, PROCEED TO KAGISO 1, TURN RIGHT INTO DASTILE STREET, PROCEED AND TURN LEFT INTO AINSLIE AVE, PROCEED AND TURN LEFT INTO MACLEAN STREET, PROCEED AND TURN RIGHT INTO TUDOR ROAD, PROCEED AND TURN LEFT INTO STATION ROAD, PROCEED AND TURN RIGHT INTO WINSOR ROAD, PROCEED AND TURN LEFT MAIN REEF ROAD, PROCEED AND TURN RIGHT INTO BARRAT ROAD, TURN LEFT RESNICK STREET, PROCEED AND TURN LEFT INTO VOORTREKKER ROAD, PROCEED AND TURN RIGHT INTO ATHOS CENTER TEMPORARY ALLOCATED TAXI RANK DROP OFF AND LOAD AND RETURN BACK USING SAME ROUTE.

- 7.1.1.6. KAGISO MAIN TAXI RANK (SONOP GARAGE) (Origin), LUIPAARDSVLEI STATION MAIN TAXI RANK (Destination) -GPWRDMGKTA0408(1001F91000CV00050143)FROM KAGISO SONOP MAIN TAXI RANK, LOAD, TURN RIGHT INTO KAGISO AVENUE, PROCEED TO KAGISO 1, TURN RIGHT INTO DASTILE STREET, PROCEED AND TURN RIGHT INTO KAGISO AVENUE, PROCEED AND TURN LEFT INTO MACLEAN STREET, PROCEED AND TURN RIGHT INTO TUDOR ROAD, PROCEED AND TURN LEFT INTO STATION ROAD, PROCEED AND TURN RIGHT INTO WINSOR ROAD, PROCEED AND TURN LEFT MAIN REEF ROAD, PROCEED AND TURN RIGHT INTO BARRAT ROAD, PROCEED AND TURN RIGHT INTO THE LUIPAARDSVLEI STATION MAIN TAXI RANK, DROP OFF AND LOAD. RETURN THE SAME ROUTE DROP OFF AND PICK UP ALONG THE ROUTE.
- 7.1.1.7. KAGISO MAIN TAXI RANK (SONOP GARAGE) (Origin), Kagiso Ext 12 Main Taxi Rank (Destination) -GPWRDMGKTA0411(1001F91001FC00050146)FROM KAGISO SONOP MAIN RANK, LOAD TURN RIGHT INTO SEBENZISA STREET, TURN RIGHT TO GEBA STREET, PROCEED PASS MAIN REEF ROAD UNTIL KAGISO EXT 12 MAIN TAXI RANK, DROP OFF AND PICK UP, TURN LEFT INTO SANPIPER STREET, PROCEED TO SWANNEVILLE AND DROP OFF ALONG THE ROUTE. RETURN TO KAGISO SONOP ON THE SAME ROUTE
- 7.1.1.8. KAGISO MAIN TAXI RANK (SONOP GARAGE) (Origin), Westgate Main Taxi Rank (Roodepoort) (Destination) -GPWRDMGKTA0406(1001F91001F810050145)FROM KAGISO SONOP MAIN TAXI RANK, LOAD, TURN RIGHT INTO KAGISO AVENUE, PROCEED INTO TUDOR ROAD, PROCEED AND TURN LEFT INTO STATION STREET, TURN LEFT INTO WINDSOR ROAD, AND TURN LEFT INTO LUIPAARD ROAD, PROCEED AND TURN RIGHT INTO BARRAT ROAD, TURN RIGHT INTO ONTDEKKERS ROAD, PROCEED AND TURN RIGHT INTO BOONEY-DOONE STREET, TURN RIGHT INTO WEST GATE SHOPPING CENTRE MAIN TAXI RANK. DROP OFF AND LOAD.RETURN BACK USING SAME ROUTE DROP OFF AND LOAD AT WILRO GATE AND PRINCESS CROSSING ON FORWARD AND RETURN TRIPS.
- 7.1.1.9. Kagiso Main Taxi Rank (Kagiso) (Origin), Witpoortjie Shopping Center Temporary allocated Taxi Rank (Destination) -GPWRDMGKTA0402(1000CB1001F500050147)FROM KAGISO MAIN TAXI RANK, LOAD, TURN RIGHT INTO SEBENZISA DRIVE, TURN LEFT INTO GEBA STREET, TURN RIGHT INTO ADCOCK STREET, TURN RIGHT INTO SHANON STREET, TURN LEFT INTO BELL STREET, PROCEED AND TURN RIGHT INTO DUBLIN STREET, PROCEED AND TURN RIGHT INTO OLIVER STREET, TURN RIGHT INTO WITPOORTJIE SHOPPING CENTER TEMPORARY ALLOCATED TAXI RANK. DROP OFF AND LOAD AND RETURN BACK USING SAME ROUTE.
- 7.1.1.1 Kagiso Main Taxi Rank (Kagiso) (Origin), Vlakfontein Temporary Allocated Taxi Rank (Destination) -GPWRDMGKTA0401(1000CB1001F310050148)FROM KAGISO MAIN TAXI RANK, LOAD, TURN RIGHT INTO SEBENZISA DRIVE, TURN LEFT INTO GEBA STREET, PROCEED AND TURN RIGHT INTO JACOB STREET, TURN RIGHT INTO ADCOCK STREET, PROCEED INTO IMPALA ROAD, PROCEED TO VLAKFONTEIN TEMPORARY ALLOCATED TAXI RANK, DROP OFF AND LOAD AND RETURN USING SAME ROUTE
- 7.1.1.1 Kagiso Ext 12 Main Taxi Rank (Origin), Leratong Hospital Main Taxi Rank (Destination) -GPWRDMGKTA0418(1001FC1000CO00050130)FROM KAGISO EXT 12 MAIN TAXI RANK, LOAD, TURN RIGHT INTO GEBA STREET, PROCEED AND TURN RIGHT INTO MAIN REEF ROAD, PROCEED AND TURN LEFT INTO ADCOCK STREET, TURN LEFT INTO THE LERATONG HOSPITAL MAIN TAXI RANK, DROP OFF AND LOAD.RETURN BACK USING SAME ROUTE
- 7.1.1.1 Kagiso Ext 12 Main Taxi Rank (Origin), CHAMDOR PILLANS STREET DROP OFF AND PICK UP POINT (Destination) -GPWRDMGKTA0419(1001FC1001FE00050131)FROM KAGISO EXT 12 MAIN TAXI RANK, LOAD, TURN RIGHT INTO GEBA STREET, TURN LEFT INTO JACOB STREET, PROCEED AND TURN RIGHT INTO FRANSEN STREET, TURN LEFT INTO MCLEAN STREET AND TURN LEFT INTO PILLANS STREET, DROP OFF AND LOAD, PROCEED AND TURN LEFT INTO JACOB STREET, TURN RIGHT INTO GEBA AND PROCEED TO KAGISO EXT 12 MAIN TAXI RANK.
- 7.1.1.1 KAGISO EXT 12, 13, 14 MAIN TAXI RANK AT GEBA STREET (Origin), Monument Shopping Center Taxi Rank (Krugersdorp) (Destination) - GPWRDMGKTA0417(1001FF1000CW00050132)FROM KAGISO EXT 12, 13, 14 MAIN TAXI RANK AT GEBA STREET, LOAD, TURN RIGHT INTO GEBA STREET, TURN LEFT INTO JACOB STREET, AND TURN RIGHT FRASEN STREET, TURN RIGHT INTO MCLEAN, TURN LEFT INTO ADCOCK STREET, PROCEED PASS MAIN STREET, TURN RIGHT INTO BARRAT STREET, TURN LEFT INTO VOORTREKKER ROAD, PROCEED AND TURN RIGHT INTO MONUMENT SHOPPING COMPLEX MAIN TAXI RANK, DROP OFF AND LOAD, RETURN USING THE SAME ROUTE BACK TO KAGISO EXT 12, 13 AND 14 TAXI RANK AT GEBA STREET.
- 7.1.1.1 KAGISO EXT 6 TEMPORARY ALLOCATED TAXI RANK (BOMENO STREET) (Origin), LERATONG HOSPITAL MAIN TAXI RANK (Destination) - GPWRDMGKTA0421(1001FH1001FB00050133)FROM KAGISO EXT 6 TEMPORARY ALLOCATED TAXI RANK, LOAD, PROCEED INTO BOMENO STREET, TURN LEFT INTO UTHWANONG STREET, PROCEED AND TURN RIGHT INTO GEBA STREET, TURN LEFT INTO MAIN REEF ROAD, TURN LEFT INTO ADCOCK STREET, PROCEED AND TURN LEFT INTO LERATONG HOSPITAL MAIN TAXI RANK, DROP OFF AND LOAD.RETURN USING SAME ROUTE.

- 7.1.1.1 Kagiso Ext 12 Main Taxi Rank (Origin), LUIPAARDSVLEI STATION MAIN TAXI RANK (Destination) -GPWRDMGKTA0416(1001FC1000CV00050134)FROM KAGISO EXT.12 MAIN TAXI RANK, LOAD, TURN RIGHT INTO GEBA STREET, PROCEED AND TURN LEFT INTO JACOB STREET, PROCEED AND TURN RIGHT INTO FRANSEN STREET, PROCEED AND TURN RIGHT INTO MACLEAN STREET, PROCEED AND TURN LEFT INTO ADCOCK STREET, PROCEED PASS MAIN REEF ROAD, TURN LEFT INTO BARRAT ROAD, TURN LEFT INTO THE LUIPAARDSVLEI STATION MAIN TAXI RANK, DROP OFF AND LOAD. RETURN USING THE SAME ROUTE BACK TO KAGISO MAIN TAXI RANK
- 7.1.1.1 KAGISO MAIN TAXI RANK (SONOP GARAGE) (Origin), Johannesburg Temporary allocated Taxi Rank (C/o Plein and King George Street) (Destination) - GPWRDMGKTA0404(1001F91001F710050136)FROM KAGISO MAIN TAXI RANK, LOAD, TURN RIGHT INTO KAGISO AVENUE, PROCEED AND JOIN TUDOR ROAD. TURN LEFT INTO STATION STREET AND TURN RIGHT INTO WINDSOR ROAD, PROCEED AND TURN LEFT INTO LUIPAARD STREET, TURN RIGHT INTO BARRAT ROAD, PROCEED INTO ONTDEKKERS ROAD, PROCEED INTO SMITH STREET, TURN RIGHT INTO KING GEORGE STREET, TURN RIGHT INTO NOORD STREET, DROP OFF AND LOAD.
- 7.1.1.1 Kagiso Main Taxi Rank (Kagiso) (Origin), Leratong Hospital Main Taxi Rank (Destination) -GPWRDMGKTA0423(1000CB1000CO00050135)FROM KAGISO MAIN TAXI RANK, LOAD, TURN LEFT INTO KAGISO AVENUE, PROCEED TO KAGISO MALL, DROP OFF, TURN LEFT INTO MAIN REEF AND TURN LEFT NTO ADCOCK STREET, PROCEED AND TURN LEFT INTO LERATONG HOSPITAL MAIN TAXI RANK, DROP OFF AND LOAD. RETURN USING SAME ROUTE.
- 7.1.1.1 Leratong Hospital Main Taxi Rank (Origin), WITPOORTJIE SHOPPING CENTER MAIN TAXI RANK (Destination) -GPWRDMGKTA0420(1000CO1001FI00050138)FROM LERATONG HOSPITAL MAIN TAXI RANK, LOAD, TURN LEFT INTO ADCOCK STREET, TURN RIGHT INTO SHANNON STREET, TURN LEFT INTO BELL STREET, TURN RIGHT INTO DUBLIN STREET AND TURN RIGHT INTO OLIVER STREET, PROCEED UNTIL PICK N' PAY SHOPPING CENTRE, DROP OFF AND LOAD. RETURN BACK USING SAME ROUTE
- 7.1.1.1 Kagiso Main Taxi Rank (Kagiso) (Origin), Chamdor Industrial area (* Round route back to origin) (Destination) -GPWRDMGKTA0403(1000CB1001F600050137)FROM KAGISO MAIN TAXI RANK, LOAD, TURN RIGHT INTO KAGISO AVENUE, TURN RIGHT INTO JACOB STREET, PROCEED AND TURN LEFT INTO FRANSEN STREET, PROCEED AND TURN RIGHT INTO MACLEAN STREET, TURN RIGHT INTO ADCOCK STREET IN CHAMDOR, DROP OFF AND LOAD, TURN BACK AND RETURN BACK USING SAME ROUTE TO KAGISO MAIN TAXI RANK.
- 7.1.1.2 Leratong Hospital Main Taxi Rank (Origin), CHAMDOR DROP OFF AND PICK UP POINT AT FRANSEN STREET (Destination) - GPWRDMGKTA0412(1000CO1001FD00050139)FROM LERATONG HOSPITAL MAIN TAXI RANK, LOAD, TURN LEFT INTO ADCOCK STREET, TURN LEFT INTO MCLEAN STREET, PROCEED AND TURN LEFT INTO FRANSEN STREET, TURN LEFT INTO JACOB STREET AND TURN RIGHT INTO ADCOCK AVENUE, PROCEED AND TURN RIGHT INTO LERATONG HOSPITAL MAIN TAXI RANK.DROP OFF AND PICK UP ALONG THE ROUTE

1) AOGPGP012	1286 2) B.N NHLAPO 4304135246082	3) P.O BOX 2, MAGALIESBURG, KRUGERSDORP, 1791	
´ 9	,	Magaliesburg Rural Taxi Association	
not available	New OL	5) 1 x 15 (Seating)	
6)		Gazette Number: GPGWR274(NEW APPLICATIONS) (03 Apr 2017)	

7.1.) Proposed List of Routes

7.1.1.) Minibus taxi-type service

- 7.1.1.1. MAGALIES MAIN TAXI RANK (R24) (Origin), RANDFONTEIN STATION MAIN TAXI RANK (Destination) -GPWRDM(MARUTA)1303(1000C01001G110154503)FROM MAGALIESBURG MAIN TAXI RANK, LOAD, TURN LEFT INTO FIRST STREET, TURN RIGHT INTO R509, PROCEED INTO R24, TURN RIGHT INTO ORIENT RAIL ROAD, PROCEED STRAIGHT TO BRAANDVLEI, PROCEED STRAIGHT TO BOTHA STREET, TURN LEFT INTO LAZAR AVENUE, TURN RIGHT INTO STEP STREET, TURN RIGHT INTO SUTHERLAND STREET, TURN LEFT INTO STATION STREET INTO RANDFONTEIN STATION MAIN TAXI RANK, DROP OFF AND LOAD. RETURN BACK ON SAME ROUTE
- 7.1.1.2. MAGALIESBURG MAIN TAXI RANK (Origin), KRUGERSDORP MAIN TAXI RANK (LUIPAARD STREET) (Destination) -GPWRDM(MARUTA)1304(1001GK1000CF00154505)FROM MAGALIESBURG TOWNSHIP FOURWAY STOP ON SCHOEMAN AND RELEBOGILE STREETS, LOAD, PROCEED STRAIGHT INTO SCHOEMAN STREET, TURN LEFT INTO R509, PROCEED TO MAGALIESBURG MAIN TAXI RANK DROP OFF AND LOAD, PROCEED BACK INTO R509, PROCEED TO R24, PROCEED TO ORIENT HILLS DROP OFF AND LOAD, PROCEED TO TARALTON DROP OFF ONLY, PROCEED TO WATERVAL DROP OFF ONLY, PROCEED AND TURN RIGHT INTO LUIPAARD STREET AND TURN RIGHT INTO KRUGERSDORP MAIN TAXI RANK ON LUIPAARD STREET, DROP OFF AND LOAD. RETURN BACK ON SAME ROUTE TO MAGALIESBURG FOURWAY STOP ON SCHOEMAN AND RELEBOGILE STREET
- 7.1.1.3. MAGALIESBURG MAIN TAXI RANK (Origin), Swartruggens (Swartruggens) (Destination) -

GPWWRDM(MARUTA)1301(1001GK62014J10163960)FROM MAGALIESBURG TAXI RANK LOAD,TURN LEFT INTO FIRST STREET,TURN LEFT INTO R24,TURN LEFT R509,PROCEED STRAIGHT INTO BOONS DROP OFF AND LOAD,ALONG THE ROUTE,PROCEED STRAIGHT INTO DERBY,DROP OF AND LOAD,PROCED STRAIGHT INTO KOSTER,DROP OFF AND LOAD,TURN RIGHT INTO GERMISON STREET IN KOSTER,TURN LEFT INTO N4,PROCEED STRAIGHT INTO SWARTRUGGENS,TURN RIGHT INTO SWARTRUGGENS TAXI RANK DROP OFF AND LOAD AND RETURN BACK SAME ROUTE TO MAGALIESBURG MAIN TAXI RANK.

7.1.1.4. MAGALIESBURG MAIN TAXI RANK (Origin), Rustenburg Taxi Rank(Rustenburg) (Destination) -GPWRDM(MARUTA)1302(1001GK6000YJ10163962)FROM MAGALIESBURG TAXI RANK LOAD, TURN LEFT TO FIRST STREET, TURN LEFT INTO R509, TURN RIGHT INTO R24,PROCEED STRAIGHT INTO MANHARAAND DROP OFF AND LOAD,TURN LEFT INTO VAN STADEN IN RUSTENBURG,TURN RIGHT INTO THABO MBEKI STREET,TURN RIGHT INTO RUSTENBURG TAXI RANK DROP OFF AND LOAD. RETURN ROUTE:FROM THE RANK TURN LEFT INTO R560,DOORNSRUIT,PROCEED STRAIGHT TO HEKPOORT,PROCEED AND TURN RIGHT INTO R563,TURN RIGHT INTO WATERVAL BEKKERSKOOL, TURN LEFT INTO R24,TURN LEFT INTO R509,TURN RIGHT INTO FIRST STREET,INTO MAGALIESBURG TAXI RANK.

1) AOGPGP01212	88 2) Zwelindzima Edward Caiya	3) 515 EXT 2, Kokosi, Foschville, 2515 GREATER	
3	4401045335086	FOCHVILLE TRANSPORT SERVICES	
not available	New OL	5) 1 x 15 (Seating)	
6)		Gazette Number: GPGWR274(NEW APPLICATIONS) (03 Apr 2017)	

- 7.1.) Proposed List of Routes
- 7.1.1.) Minibus taxi-type service
- 7.1.1.1. FOCHVILLE MAIN TAXI RANK (Origin), VEREENIGING TAXIDO JUCTION TAXI RANK (Destination) -GPWRDM(KTA)0705(1001FX1001I310187307)FROM FOCHVILLE LOSBERG TAXI RANK TO LOOPSPRUIT STREET, INTO R500 TO R54 INTO R553 AND TURN RIGHT UNTIL TO VEREENIGING TAXI RANK.OFF LOAD AND LOAD AND GO BACK THE SAME WAY.
- 7.1.1.2. Kokosi EXT 1 (Mogale Street) (Origin), FOCHVILLE MAIN TAXI RANK (Destination) -GPWRDM(KTA)0704(10000S1001FX00187308)FROM KOKOSI TAXI RANK (BEN SHIBURI STREET) INTO CHURCH STREET AND TURN RIGHT INTO DU PREEZ STREET,TURN LEFT INTO SKOOL STREET ,TURN RIGHT INTO LOSBERG STREET AND TURN LEFT INTO FOCHVILLE TAXI RANK AND GO BACK THE SAME WAY AFTER OFF LOADING AND LOADING.
- 7.1.1.3. FOCHVILLE MAIN TAXI RANK (Origin), CARLETONVILLE MAIN TAXI RANK (Destination) -GPWRDM(KTA)0703(1001FX10000M10187310)FROM FOCHVILLE LOSBERG TAXI RANK TO LOSBERG STREET ,INTO R500,PROCEED UNTILL N12 FOURWAY STOP,DRIVE STRAIGHT PAST UP TO CARLTONVILLE AND TURN LEFT INTO CARLTONVILLE TAXI RANK,OFF LOAD AND LOAD AND DRIVE BACK THE SAME ROUTE.
- 7.1.1.4. FOCHVILLE MAIN TAXI RANK (Origin), JOHANNESBURG WANDERES MAIN RANK (Destination) -GPWRDM(KTA)0701(1001FX1001M410187311)FROM FOCHVILLE LOSBERG TAXI RANK PROCEED STRAIGHT WITH LOSBERG STREET TO R500 INTO N12 EAST AND, JOIN M1 NORTH DRIVE UNTIL M2 EAST TO RISSIK STREET OFF RAMP PROCEED STRAIGHT AND TURN RIGHT INTO BREE STR.AND THEN LEFT INTO WANDERERS TAXI RANK.OFF LOAD AND LOAD GO BACK THROUGH WOLMARANS STR. ONTO M2 WEST TILL N12 AND STREIGHT BACK TO FOCHVILLE THE SAME WAY.
- 7.1.1.5. FOCHVILLE MAIN TAXI RANK (Origin), Mafikeng Taxi Rank (Destination) -GPWRDM(GFTS)0706(1001HD6000YX10208333)DEPARTURE FROM GREATER FOCHVILLE TAXI RANK TO DESTINATION MAHIKENG FROM FOCHVILLE TAXI RANK INTO LOSBERG STREET PROCEED TURN LEFT INTO SKOOL STREET PROCEED TURN RIGHT INTO COIN STREET PROCEED TURN LEFT INTO CHURCH STREET PROCEED LEFT INTO N12 PROCEED TRUN RIGHT INTO BLYVOOR MINE PROCEED TURN LEFT TO WELVERDIND PROCEED WELVERDIEND STRAIGHT TO KLERKSKRAAL PROCEED LEFT TO VENTERSDORP PROCEED STRAIGHT TO COLIGNY PROCEED STRAIGHT TO LICHTENBERG PROCEED STRAIGHT TO ITSOSENG PROCEED STRAIGHT TO MAHIKENG MAIN TAXI RANK AND RETURN.
- 7.1.1.6. FOCHVILLE MAIN TAXI RANK (Origin), Potchefstroom Taxi Rank (Destination) -GPWRDM(GFTS)0708(1001HD60011A10208338)DEPARTURE FROM GREATER FOCHVILLE TAXI RANK TO DESTINATION POTCHEFSROOM FROM FOCHVILLE TAXI RANK INTO TO LOSBERG STREET PROCEED TURN LEFT INTO SKOOL STREET PROCEED TURN RIGHT INTO COIN STREET PROCEED TURN LEFT INTO CHURCH STREET PROCEED TURN LEFT INTO N12 PROCEED STRAIGHT INTO POTCHEFSTROOM TOWN TURN RIGHT INTO POTGIETER STREET

PROCEED INTO GOUW STRAIGHT INTO MAIN TAXI RANK AND RETURN.

7.1.1.7. MPONENG MINE TAXI RANK (Western Deep levels South) (Origin), Ladybrand (Ladybrand) (Destination) -GPWRDM(GFTS)0709(1001EZ72012T10208339)DEPARTURE FROM MPONENG-MINE TO DESTINATION MASERU – BORDER

FROM MPONENG MINE TAXI RANK TURN LEFT INTO N12, PROCEED ON ROUTE TURN RIGHT INTO R500 PROCEED ENTER PARYS TOWN PROCEED ON BREE STREET THROUGH VREDEFORD PROCEED ON R72 TO KROONSTAD JOIN N1 HIGHWAY PROCEED ON R76 PROCEED ON R720 VIA STEYNSRUS PROCEED ON R70 VIA SENEGAL PROCEED ON R707 VIA MARGUAD PROCEED ON R708 VIA CLOCOLAN PROCEED ON R26 VIA PREHISTORIC ROCK PRINTINGS VIA LADYBRAND STRAIGHT TO MASERU BORDER IN THE REPUBLIC OF SOUTH AFRICA AND RETURN.

1) AOGPGP01213 4	11 2) MM MPAMBANE 5609105725082		/A STREET, WEDELA, LE, 2499 WEDELA TAXI
 4) not available 6) 	New OL	5) 1 x 15 (Seating) Gazette Number:) GPGWR274(NEW APPLICATIONS) (03 Apr 2017)

7.1.) Proposed List of Routes

7.1.1.) Minibus taxi-type service

- 7.1.1.1. ELANDSRAND GOLD MINE TAXI RANK (Origin), FOCHVILLE MAIN TAXI RANK (Destination) -GPWRDMWETA1913(1001HC1001HD00050429)FROM ELANDSRAND D MINE TAXI RANK, PROCEED AND TURN LEFT INTO BLYVOOR ROAD, PROCEED AND TURN LEFT INTO N12, TURN RIGHT INTO ELANDSFONTEIN/FOCHVILLE ROAD, PROCEED AND TURN RIGHT INTO KOKOSI TOWNSHIP, TURN LEFT INTO BEN SHIBURU STREET, PROCEED INTO KOKOSI TAXI RANK, DROP OFF AND LOAD, RETURN BACK INTO ELANDSFONTEIN/FOCHVILLE ROAD, PROCEED TO ZENEX GARAGE DROP OFF AND LOAD, TURN RIGHT INTO STEYN STREET, TURN LEFT INTO SKOOL STREET, PROCEED INTO FOCHVILLE MAIN TAXI RANK, DROP OFF AND LOAD AND BACK THE SAME ROUTE.
- 7.1.1.2. ELANDSRAND GOLD MINE TAXI RANK (Origin), KHUTSONG EXTENSION 3 MAIN TAXI RANK (NXUMALO STREET) (Destination) - GPWRDMWETA1919(1001HC10000E00050430)FROM ELANDSRAND GOLD MINE MAIN TAXI RANK, LOAD, PROCEED AND TURN LEFT INTO BLYVOOR ROAD, AND TURN RIGHT INTO DEELKRAAL /WELDVERDIEND ROAD, PROCEEED AND TURN LEFT INTO DEELKRAAL MAIN ROAD, DROP - OFF AT DEELKRAAL VILLAGE, PROCEED TO DEELKRAAL MAIN TAXI RANK, DROP OFF AND LOAD, AND RETURN BACK ONTO DEELKRAL/WELVERDIEND ROAD, PROCEED AND TURN RIGHT INTO WELVERDIEND/CARLETONVILLE ROAD AND TURN LEFT INTO SEVENTEENTH AVENUE, TURN RIGHT INTO 15TH AVENUE, TURN LEFT INTO SOMPANNE DRIVE, TURN LEFT INTO NZWANZWA DRIVE, AND PROCEED UP TO EXT 3 TAXI RANK, DROP OFF, PROCEED TO CARLTONVILLE MAIN TAXI RANK, DROP OFF AND LOAD.

RETURN ROUTE, FROM CARLTONVILLE MAIN TAXI RANK, TURN RIGHT INTO OSMIUM STREET, TURN RIGHT INTO KAOLINE STREET, PROCEED AND TURN LEFT INTO DOLLOMITE STREET, TURN RIGHT INTO R501, TURN LEFT INTO BLYVOOR ROAD, PROCEED TO NEW VILLAGE, DROP OFF AND LOAD, PROCEED TO BLYVOOR SPAR DROP OFF AND LOAD, PROCEDD TO ELLANDSRAND MINE, DROP OFF AND LOAD AT MAIN TAXI RANK, PROCEED TO WEDELA ON WEDELA/ELANDSRAND MINE ROAD. ENTER WEDELA AT SECOND AVENUE, TURN RIGHT INTO THIRD AVENUE, TURN LEFT INTO FIRST AVENUE, ENTER THE WEDELA MAIN TAXI RANK

- 7.1.1.3. ELANDSRAND GOLD MINE TAXI RANK (Origin), CARLETONVILLE MAIN TAXI RANK (Destination) -GPWRDMWETA1903(1001HC10000M00050431)FROM ELANDSRAND TAXI RANK, LOAD, PROCEED AND TURN RIGHT INTO BLYVOOR ROAD, DROP OFF AND LOAD AT BLYVOOR SPAR, PROCEED TO NEW VILLAGE, DROP OFF AND LOAD, PROCEED AND PASS BLYVOOR LAERSKOOL AND POST OFFICE, TURN RIGHT INTO R501 TURN LEFT INTO DOLOMITE STREET, TURN RIGHT INTO KAOLIN STREET, TURN LEFT AT OLD OK STORE, TURN RIGHT INTO ONYX DRIVE, PROCEED AND TURN RIGHT INTO CARLTONVILLE MAIN TAXI RANK, DROP OFF AND LOAD AND BACK THE SAME ROUTE.
- 7.1.1.4. WEDELA MAIN TAXI RANK (Origin), CARLETONVILLE MAIN TAXI RANK (Destination) -GPWRDMWETA1902(10000B10000M00050432)FROM WEDELA MAIN TAXI RANK, LOAD PROCEED TO ELANDSRAND, TURN RIGHT INTO BLYVOOR ROAD, DROP OFF AND LOAD, PROCEED PASS BLYVOOR MINES, TURN RIGHT INTO R501 TURN LEFT INTO DOLOMITE STREET, TURN RIGHT INTO KAOLIN STREET, TURN LEFT AT OLD OK STORE, TURN RIGHT INTO ONYX DRIVE, TURN RIGHT INTO CARLTONVILLE MAIN TAXI RANK, DROP OFF AND LOAD AND BACK THE SAME ROUTE
- 7.1.1.5. WEDELA MAIN TAXI RANK (Origin), FOCHVILLE MAIN TAXI RANK (Destination) -GPWRDMWETA1912(10000B1001HD00050433)FROM WEDELA MAIN TAXI RANK, LOAD, PROCEED PASS EXT-3, PROCEED AND TURN LEFT INTO BLYVOOR ROAD, TURN LEFT INTO N12, PROCEED AND TURN RIGHT INTO ELANDSFONTEIN, FOCHVILLE ROAD, PROCEED AND TURN RIGHT INTO KOKOSI TOWNSHIP, TURN LEFT INTO BEN SHIBURU STREET AND PROCEED TO KOKOSI TAXI RANK, DROP OFF, TURN BACK INTO ELANDSFONTEIN

AND FOCHVILLE ROAD, PROCEED TO ZENEX GARAGE, DROP OFF AND LOAD, TURN RIGHT INTO STEYN STREET, TURN LEFT INTO SKOOL STREET, PROCEED INTO FOCHVILLE MAIN TAXI RANK, DROP OFF AND LOAD.RETURN THE SAME ROUTE.

- 7.1.1.6. WEDELA MAIN TAXI RANK (Origin), CARLETONVILLE MAIN TAXI RANK (Destination) -GPWRDMWETA1914(10000B10000M00050434)FROM WEDELA MAIN TAXI RANK, LOAD, PROCEED TO SAVUKA MINE, PASS EKHAYELIHLE RESIDENCE, PROCEED AND TURN LEFT INTO R500, DROP OFF AT LESLEY WILLIAMS HOSPITAL, PROCEED INTO ANNAN ROAD, DROP OFF AT 007 SHOPPING COMPLEX, PROCEED TO CARLETON JONES HIGH SCHOOL, PROCEED AND TURN LEFT INTO ONYX DRIVE, TURN LEFT INTO CARLTONVILLE MAIN TAXI RANK, DROP OFF AND LOAD AND BACK THE SAME ROUTE ALSO ALTERNATIVE TO ROUTE: GPWRDMWETA1902
- 7.1.1.7. WEDELA MAIN TAXI RANK (Origin), WESTERN DEEP LEVEL MINE TAXI RANK (Destination) -GPWRDMWETA1904(10000B1001HE00050435)FROM WEDELA MAIN TAXI RANK, LOAD, PROCEED TO WESTERN DEEP LEVELS; MPONENG MINE AND SAVUKA MINE, DROP OFF AND LOAD, PROCEED TO EKHAYELIHLE SETTLEMENT, DROP OFF AND LOAD, PROCEED TO TAUTONA MINE DROP OFF AND LOAD.RETURN THE SAME ROUTE.

1) AOGPGP0121318 2) OG MJALI 7306075343081 9	3) 716 IKHAYALETHU, KHUTSONG, CARLETONVILLE, 2499 BLACK UNION OF SOUTHERN AFRICA TAXI OPERATORS
4) not available New OL6)	5) 1 x 15 (Seating) Gazette Number: GPGWR274(NEW APPLICATIONS) (03 Apr 2017)

7.1.) Proposed List of Routes

7.1.1.) Minibus taxi-type service

- 7.1.1.1. CARLETONVILLE MAIN TAXI RANK (Origin), BLYBANK MAIN TAXI RANK (Destination) -GPWRDMBUSATO0103(10000M1001IE00050841)FROM CARLTONVILLE MAIN TAXI RANK, LOAD, TURN RIGHT INTO ONYX DRIVE, TURN LEFT INTO ANNAN ROAD, TURN RIGHT INTO STATION STREET, PROCEED AND JOIN R501, TURN RIGHT INTO SEALYHAM LAAN, TURN RIGHT INTO PELICAN STREET AND TURN RIGHT INTO QUAIL STREET, ENTER THE BLYBANK TAXI RANK ON QUAIL STREET, DROP OFF AND LOAD AND RETURN BACK TO CARLTONVILLE MAIN TAXI RANK ON THE SAME ROUTE
- 7.1.1.2. CARLETONVILLE MAIN TAXI RANK (Origin), MARABASTAD MAIN TAXI RANK (Destination) -GPWRDM(BUSATO)0106(10000M1000LO10048562)FROM CARLTONVILLE MAIN TAXI RANK, LOAD, TURN RIGHT INTO ONYX RYLAAN, TURN LEFT INTO ANNAN ROAD, PROCEED AND TURN LEFT INTO STATION STREET, TURN RIGHT INTO ADA STREET, PROCEED INTO R500, PROCEED INTO R47,TURN RIGHT INTO R24, PROCEED INTO R563,TURN LEFT INTO R47, PROCEED AND JOIN R28. TURN LEFT INTO R511, ENTER CHURCH STREET AND ENTER PRETORIA (MARABASTAD) TAXI RANK, DROP OFF AND LOAD, AND RETURN BACK THE SAME ROUTE TO CARLETONVILLE.
- 7.1.1.3. CARLETONVILLE MAIN TAXI RANK (Origin), EVATON TEMPORARY ALLOCATED TAXI RANK (Destination) -GPWRDM(BUSATO)0102(10000M1205SE10048565)FROM CARLTONVILLE MAIN TAXI RANK, LOAD TURN LEFT INTO OSMIUM STREET, TURN RIGHT INTO ANNAN ROAD, EXITING INTO R500 ROAD TO PARYS, TURN LEFT INTO RAATSAKRAAL ROAD AND TURN LEFT INTO GOLDEN HIGHWAY R553, TURN RIGHT INTO MOSHOESHOE STREET, TURN RIGHT INTO ADAMS STREET AND TURN LEFT INTO WEST STREET, ENTERING THE EVATON MAIN TAXI RANK, DROP OFF AND LOAD AND RETURN BACK TO CARLETONVILLE MAIN TAXI RANK.
- 7.1.1.4. CARLETONVILLE MAIN TAXI RANK (Origin), Randfontein Station (Randfontein) (Destination) -GPWRDM(BUSATO)0101(10000M1000C110048559)FROM CARLTONVILLE MAIN TAXI RANK, LOAD, TURN RIGHT INTO ONYX DRIVE; TURN LEFT INTO ANNAN ROAD, TURN RIGHT INTO STATION STREET, EXITING INTO R501 ROAD TO RANDFONTEIN. TURN LEFT INTO MERCEDES STREET, TURN LEFT INTO FEDLER STREET, TURN LEFT INTO SECOND STREET AND TURN RIGHT INTO STATION STREET TAXI RANK, DROP OFF AND LOAD AND RETURN BACK TO CARLTONVILLE MAIN TAXI RANK THE SAME ROUTE

1) AOGPGP0121319 2) OG MJALI 7306075343081 3	3) 716 IKHAYALETHU, KHUTSONG, CARLETONVILLE, 2499 BLACK UNION OF SOUTHERN AFRICA TAXI OPERATORS
4) not available New OL6)	5) 1 x 15 (Seating) Gazette Number: GPGWR274(NEW APPLICATIONS) (03 Apr 2017)
7.1.) Proposed List of Routes	

- 7.1.1.) Minibus taxi-type service
- 7.1.1.1. CARLETONVILLE MAIN TAXI RANK (Origin), Randfontein Station (Randfontein) (Destination) -GPWRDM(BUSATO)0101(10000M1000C110048559)FROM CARLTONVILLE MAIN TAXI RANK, LOAD, TURN RIGHT INTO ONYX DRIVE; TURN LEFT INTO ANNAN ROAD, TURN RIGHT INTO STATION STREET, EXITING INTO R501 ROAD TO RANDFONTEIN. TURN LEFT INTO MERCEDES STREET, TURN LEFT INTO FEDLER STREET, TURN LEFT INTO SECOND STREET AND TURN RIGHT INTO STATION STREET TAXI RANK, DROP OFF AND LOAD AND RETURN BACK TO CARLTONVILLE MAIN TAXI RANK THE SAME ROUTE
- 7.1.1.2. CARLETONVILLE MAIN TAXI RANK (Origin), MARABASTAD MAIN TAXI RANK (Destination) -GPWRDM(BUSATO)0106(10000M1000LO10048562)FROM CARLTONVILLE MAIN TAXI RANK, LOAD, TURN RIGHT INTO ONYX RYLAAN, TURN LEFT INTO ANNAN ROAD, PROCEED AND TURN LEFT INTO STATION STREET, TURN RIGHT INTO ADA STREET, PROCEED INTO R500, PROCEED INTO R47,TURN RIGHT INTO R24, PROCEED INTO R563,TURN LEFT INTO R47, PROCEED AND JOIN R28. TURN LEFT INTO R511, ENTER CHURCH STREET AND ENTER PRETORIA (MARABASTAD) TAXI RANK, DROP OFF AND LOAD, AND RETURN BACK THE SAME ROUTE TO CARLETONVILLE.
- 7.1.1.3. CARLETONVILLE MAIN TAXI RANK (Origin), EVATON TEMPORARY ALLOCATED TAXI RANK (Destination) -GPWRDM(BUSATO)0102(10000M1205SE10048565)FROM CARLTONVILLE MAIN TAXI RANK, LOAD TURN LEFT INTO OSMIUM STREET, TURN RIGHT INTO ANNAN ROAD, EXITING INTO R500 ROAD TO PARYS, TURN LEFT INTO RAATSAKRAAL ROAD AND TURN LEFT INTO GOLDEN HIGHWAY R553, TURN RIGHT INTO MOSHOESHOE STREET, TURN RIGHT INTO ADAMS STREET AND TURN LEFT INTO WEST STREET, ENTERING THE EVATON MAIN TAXI RANK, DROP OFF AND LOAD AND RETURN BACK TO CARLETONVILLE MAIN TAXI RANK.
- 7.1.1.4. CARLETONVILLE MAIN TAXI RANK (Origin), BLYBANK MAIN TAXI RANK (Destination) -GPWRDMBUSATO0103(10000M1001IE00050841)FROM CARLTONVILLE MAIN TAXI RANK, LOAD, TURN RIGHT INTO ONYX DRIVE, TURN LEFT INTO ANNAN ROAD, TURN RIGHT INTO STATION STREET, PROCEED AND JOIN R501, TURN RIGHT INTO SEALYHAM LAAN, TURN RIGHT INTO PELICAN STREET AND TURN RIGHT INTO QUAIL STREET, ENTER THE BLYBANK TAXI RANK ON QUAIL STREET, DROP OFF AND LOAD AND RETURN BACK TO CARLTONVILLE MAIN TAXI RANK ON THE SAME ROUTE

1) AOGPGP0121319 2) NM MNGOMEZULU 7507271253087 8	3) 6936 EXT3, KHUTSONG, CARLETONVILLE, 2499 BLACK UNION OF SOUTHERN AFRICA TAXI OPERATORS
4) not available New OL6)	5) 1 x 15 (Seating) Gazette Number: GPGWR274(NEW APPLICATIONS) (03 Apr 2017)

- 7.1.) Proposed List of Routes
- 7.1.1.) Minibus taxi-type service
- 7.1.1.1. CARLETONVILLE MAIN TAXI RANK (Origin), BLYBANK MAIN TAXI RANK (Destination) -GPWRDMBUSAT00103(10000M1001IE00050841)FROM CARLTONVILLE MAIN TAXI RANK, LOAD, TURN RIGHT INTO ONYX DRIVE, TURN LEFT INTO ANNAN ROAD, TURN RIGHT INTO STATION STREET, PROCEED AND JOIN R501, TURN RIGHT INTO SEALYHAM LAAN, TURN RIGHT INTO PELICAN STREET AND TURN RIGHT INTO QUAIL STREET, ENTER THE BLYBANK TAXI RANK ON QUAIL STREET, DROP OFF AND LOAD AND RETURN BACK TO CARLTONVILLE MAIN TAXI RANK ON THE SAME ROUTE
- 7.1.1.2. CARLETONVILLE MAIN TAXI RANK (Origin), EVATON TEMPORARY ALLOCATED TAXI RANK (Destination) -GPWRDM(BUSATO)0102(10000M1205SE10048565)FROM CARLTONVILLE MAIN TAXI RANK, LOAD TURN LEFT INTO OSMIUM STREET, TURN RIGHT INTO ANNAN ROAD, EXITING INTO R500 ROAD TO PARYS, TURN LEFT INTO RAATSAKRAAL ROAD AND TURN LEFT INTO GOLDEN HIGHWAY R553, TURN RIGHT INTO MOSHOESHOE STREET, TURN RIGHT INTO ADAMS STREET AND TURN LEFT INTO WEST STREET, ENTERING THE EVATON MAIN TAXI RANK, DROP OFF AND LOAD AND RETURN BACK TO CARLETONVILLE MAIN TAXI RANK.
- 7.1.1.3. CARLETONVILLE MAIN TAXI RANK (Origin), MARABASTAD MAIN TAXI RANK (Destination) -GPWRDM(BUSATO)0106(10000M1000LO10048562)FROM CARLTONVILLE MAIN TAXI RANK, LOAD, TURN RIGHT INTO ONYX RYLAAN, TURN LEFT INTO ANNAN ROAD, PROCEED AND TURN LEFT INTO STATION STREET, TURN RIGHT INTO ADA STREET, PROCEED INTO R500, PROCEED INTO R47,TURN RIGHT INTO R24, PROCEED INTO R563,TURN LEFT INTO R47, PROCEED AND JOIN R28. TURN LEFT INTO R511, ENTER CHURCH STREET AND ENTER PRETORIA (MARABASTAD) TAXI RANK, DROP OFF AND LOAD, AND RETURN BACK THE SAME ROUTE TO CARLETONVILLE.
- 7.1.1.4. CARLETONVILLE MAIN TAXI RANK (Origin), Randfontein Station (Randfontein) (Destination) -GPWRDM(BUSATO)0101(10000M1000C110048559)FROM CARLTONVILLE MAIN TAXI RANK, LOAD, TURN RIGHT INTO ONYX DRIVE; TURN LEFT INTO ANNAN ROAD, TURN RIGHT INTO STATION STREET, EXITING INTO R501 ROAD TO RANDFONTEIN. TURN LEFT INTO MERCEDES STREET, TURN LEFT INTO FEDLER STREET, TURN LEFT INTO SECOND STREET AND TURN RIGHT INTO STATION STREET TAXI RANK, DROP OFF AND LOAD AND RETURN BACK TO CARLTONVILLE MAIN TAXI RANK THE SAME ROUTE

1) AOGPGP0121353 2) S TWALA 8105065400086

New OL 4) not available

6)

3) 2709 DINIZULU STREET, KAGISO, WESTRAND, 1754 GREATER KRUGERSDORP TAXI ASSOCIATION 5) 1 x 15 (Seating) GPGWR274(NEW APPLICATIONS) Gazette Number: (03 Apr 2017)

7.1.) Proposed List of Routes

7.1.1.) Minibus taxi-type service

- 7.1.1.1. Kagiso Ext 12 Main Taxi Rank (Origin), Leratong Hospital Main Taxi Rank (Destination) -GPWRDMGKTA0418(1001FC1000CO00050130)FROM KAGISO EXT 12 MAIN TAXI RANK, LOAD, TURN RIGHT INTO GEBA STREET, PROCEED AND TURN RIGHT INTO MAIN REEF ROAD, PROCEED AND TURN LEFT INTO ADCOCK STREET, TURN LEFT INTO THE LERATONG HOSPITAL MAIN TAXI RANK, DROP OFF AND LOAD.RETURN BACK USING SAME ROUTE
- 7.1.1.2. Leratong Hospital Main Taxi Rank (Origin), WITPOORTJIE SHOPPING CENTER MAIN TAXI RANK (Destination) -GPWRDMGKTA0420(1000CO1001FI00050138)FROM LERATONG HOSPITAL MAIN TAXI RANK, LOAD, TURN LEFT INTO ADCOCK STREET, TURN RIGHT INTO SHANNON STREET, TURN LEFT INTO BELL STREET, TURN RIGHT INTO DUBLIN STREET AND TURN RIGHT INTO OLIVER STREET, PROCEED UNTIL PICK N' PAY SHOPPING CENTRE, DROP OFF AND LOAD. RETURN BACK USING SAME ROUTE
- 7.1.1.3. Kagiso Main Taxi Rank (Kagiso) (Origin), Leratong Hospital Main Taxi Rank (Destination) -GPWRDMGKTA0423(1000CB1000CO00050135)FROM KAGISO MAIN TAXI RANK, LOAD, TURN LEFT INTO KAGISO AVENUE, PROCEED TO KAGISO MALL, DROP OFF, TURN LEFT INTO MAIN REEF AND TURN LEFT NTO ADCOCK STREET, PROCEED AND TURN LEFT INTO LERATONG HOSPITAL MAIN TAXI RANK, DROP OFF AND LOAD. RETURN USING SAME ROUTE.
- 7.1.1.4. Kagiso Main Taxi Rank (Kagiso) (Origin), Chamdor Industrial area (* Round route back to origin) (Destination) -GPWRDMGKTA0403(1000CB1001F600050137)FROM KAGISO MAIN TAXI RANK, LOAD, TURN RIGHT INTO KAGISO AVENUE, TURN RIGHT INTO JACOB STREET, PROCEED AND TURN LEFT INTO FRANSEN STREET, PROCEED AND TURN RIGHT INTO MACLEAN STREET, TURN RIGHT INTO ADCOCK STREET IN CHAMDOR, DROP OFF AND LOAD, TURN BACK AND RETURN BACK USING SAME ROUTE TO KAGISO MAIN TAXI RANK.
- 7.1.1.5. KAGISO MAIN TAXI RANK (SONOP GARAGE) (Origin), Johannesburg Temporary allocated Taxi Rank (C/o Plein and King George Street) (Destination) - GPWRDMGKTA0404(1001F91001F710050136)FROM KAGISO MAIN TAXI RANK, LOAD, TURN RIGHT INTO KAGISO AVENUE, PROCEED AND JOIN TUDOR ROAD. TURN LEFT INTO STATION STREET AND TURN RIGHT INTO WINDSOR ROAD, PROCEED AND TURN LEFT INTO LUIPAARD STREET, TURN RIGHT INTO BARRAT ROAD, PROCEED INTO ONTDEKKERS ROAD, PROCEED INTO SMITH STREET, TURN RIGHT INTO KING GEORGE STREET, TURN RIGHT INTO NOORD STREET, DROP OFF AND LOAD.
- 7.1.1.6. Kagiso Ext 12 Main Taxi Rank (Origin), LUIPAARDSVLEI STATION MAIN TAXI RANK (Destination) -GPWRDMGKTA0416(1001FC1000CV00050134)FROM KAGISO EXT.12 MAIN TAXI RANK, LOAD, TURN RIGHT INTO GEBA STREET, PROCEED AND TURN LEFT INTO JACOB STREET, PROCEED AND TURN RIGHT INTO FRANSEN STREET, PROCEED AND TURN RIGHT INTO MACLEAN STREET, PROCEED AND TURN LEFT INTO ADCOCK STREET, PROCEED PASS MAIN REEF ROAD, TURN LEFT INTO BARRAT ROAD, TURN LEFT INTO THE LUIPAARDSVLEI STATION MAIN TAXI RANK, DROP OFF AND LOAD. RETURN USING THE SAME ROUTE BACK TO KAGISO MAIN TAXI RANK
- 7.1.1.7. Kagiso Ext 12 Main Taxi Rank (Origin), CHAMDOR PILLANS STREET DROP OFF AND PICK UP POINT (Destination) -GPWRDMGKTA0419(1001FC1001FE00050131)FROM KAGISO EXT 12 MAIN TAXI RANK, LOAD, TURN RIGHT INTO GEBA STREET, TURN LEFT INTO JACOB STREET, PROCEED AND TURN RIGHT INTO FRANSEN STREET, TURN LEFT INTO MCLEAN STREET AND TURN LEFT INTO PILLANS STREET, DROP OFF AND LOAD, PROCEED AND TURN LEFT INTO JACOB STREET, TURN RIGHT INTO GEBA AND PROCEED TO KAGISO EXT 12 MAIN TAXI RANK.
- 7.1.1.8. KAGISO EXT 6 TEMPORARY ALLOCATED TAXI RANK (BOMENO STREET) (Origin), LERATONG HOSPITAL MAIN TAXI RANK (Destination) - GPWRDMGKTA0421(1001FH1001FB00050133)FROM KAGISO EXT 6 TEMPORARY ALLOCATED TAXI RANK, LOAD, PROCEED INTO BOMENO STREET, TÚRN LEFT INTO UTHWANONG STREET, PROCEED AND TURN RIGHT INTO GEBA STREET, TURN LEFT INTO MAIN REEF ROAD, TURN LEFT INTO ADCOCK STREET, PROCEED AND TURN LEFT INTO LERATONG HOSPITAL MAIN TAXI RANK, DROP OFF AND LOAD.RETURN USING SAME ROUTE.
- 7.1.1.9. KAGISO EXT 12, 13, 14 MAIN TAXI RANK AT GEBA STREET (Origin), Monument Shopping Center Taxi Rank (Krugersdorp) (Destination) - GPWRDMGKTA0417(1001FF1000CW00050132)FROM KAGISO EXT 12, 13, 14 MAIN TAXI RANK AT GEBA STREET, LOAD, TURN RIGHT INTO GEBA STREET, TURN LEFT INTO JACOB STREET, AND TURN RIGHT FRASEN STREET, TURN RIGHT INTO MCLEAN, TURN LEFT INTO ADCOCK STREET, PROCEED PASS MAIN STREET, TURN RIGHT INTO BARRAT STREET, TURN LEFT INTO VOORTREKKER ROAD, PROCEED

AND TURN RIGHT INTO MONUMENT SHOPPING COMPLEX MAIN TAXI RANK, DROP OFF AND LOAD, RETURN USING THE SAME ROUTE BACK TO KAGISO EXT 12, 13 AND 14 TAXI RANK AT GEBA STREET.

- 7.1.1.1 Kagiso Main Taxi Rank (Kagiso) (Origin), Witpoortjie Shopping Center Temporary allocated Taxi Rank (Destination) -GPWRDMGKTA0402(1000CB1001F500050147)FROM KAGISO MAIN TAXI RANK, LOAD, TURN RIGHT INTO SEBENZISA DRIVE, TURN LEFT INTO GEBA STREET, TURN RIGHT INTO ADCOCK STREET, TURN RIGHT INTO SHANON STREET, TURN LEFT INTO BELL STREET, PROCEED AND TURN RIGHT INTO DUBLIN STREET, PROCEED AND TURN RIGHT INTO OLIVER STREET, TURN RIGHT INTO WITPOORTJIE SHOPPING CENTER TEMPORARY ALLOCATED TAXI RANK. DROP OFF AND LOAD AND RETURN BACK USING SAME ROUTE.
- 7.1.1.1 KAGISO EXT 8 TEMPORARY ALLOCATED TAXI RANK (OTLEGA STREET) (Origin), Leratong Hospital Main Taxi Rank (Destination) - GPWRDMGKTA0422(1001FG1000CO00050149)FROM KAGISO EXT 8 TEMPORARY ALLOCATED TAXI RANK, LOAD, PROCEED INTO OTLEGA STREET, TURN LEFT INTO GEBA STREET, TURN RIGHT INTO JACOB STREET, TURN RIGHT INTO ADCOCK STREET, TURN RIGHT INTO LERATONG HOSPITAL MAIN TAXI RANK, DROP OFF AND LOAD.RETURN USING THE SAME ROUTE
- 7.1.1.1 Kagiso Main Taxi Rank (Kagiso) (Origin), Vlakfontein Temporary Allocated Taxi Rank (Destination) -GPWRDMGKTA0401(1000CB1001F310050148)FROM KAGISO MAIN TAXI RANK, LOAD, TURN RIGHT INTO SEBENZISA DRIVE, TURN LEFT INTO GEBA STREET, PROCEED AND TURN RIGHT INTO JACOB STREET, TURN RIGHT INTO ADCOCK STREET, PROCEED INTO IMPALA ROAD, PROCEED TO VLAKFONTEIN TEMPORARY ALLOCATED TAXI RANK, DROP OFF AND LOAD AND RETURN USING SAME ROUTE
- 7.1.1.1 KAGISO MAIN TAXI RANK (SONOP GARAGE) (Origin), Kagiso Ext 12 Main Taxi Rank (Destination) -GPWRDMGKTA0411(1001F91001FC00050146)FROM KAGISO SONOP MAIN RANK, LOAD TURN RIGHT INTO SEBENZISA STREET, TURN RIGHT TO GEBA STREET, PROCEED PASS MAIN REEF ROAD UNTIL KAGISO EXT 12 MAIN TAXI RANK, DROP OFF AND PICK UP, TURN LEFT INTO SANPIPER STREET, PROCEED TO SWANNEVILLE AND DROP OFF ALONG THE ROUTE. RETURN TO KAGISO SONOP ON THE SAME ROUTE
- 7.1.1.1 KAGISO MAIN TAXI RANK (SONOP GARAGE) (Origin), LUIPAARDSVLEI STATION MAIN TAXI RANK (Destination) -GPWRDMGKTA0408(1001F91000CV00050143)FROM KAGISO SONOP MAIN TAXI RANK, LOAD, TURN RIGHT INTO KAGISO AVENUE, PROCEED TO KAGISO 1, TURN RIGHT INTO DASTILE STREET, PROCEED AND TURN RIGHT INTO INTO AINSLIE AVENUE, PROCEED AND TURN LEFT INTO MACLEAN STREET, PROCEED AND TURN RIGHT INTO TUDOR ROAD, PROCEED AND TURN LEFT INTO STATION ROAD, PROCEED AND TURN RIGHT INTO WINSOR ROAD, PROCEED AND TURN LEFT MAIN REEF ROAD, PROCEED AND TURN RIGHT INTO BARRAT ROAD, PROCEED AND TURN RIGHT INTO THE LUIPAARDSVLEI STATION MAIN TAXI RANK, DROP OFF AND LOAD. RETURN THE SAME ROUTE DROP OFF AND PICK UP ALONG THE ROUTE.
- 7.1.1.1 KAGISO MAIN TAXI RANK (SONOP GARAGE) (Origin), Westgate Main Taxi Rank (Roodepoort) (Destination) -GPWRDMGKTA0406(1001F91001F810050145)FROM KAGISO SONOP MAIN TAXI RANK, LOAD, TURN RIGHT INTO KAGISO AVENUE, PROCEED INTO TUDOR ROAD, PROCEED AND TURN LEFT INTO STATION STREET, TURN LEFT INTO WINDSOR ROAD, AND TURN LEFT INTO LUIPAARD ROAD, PROCEED AND TURN RIGHT INTO BARRAT ROAD, TURN RIGHT INTO ONTDEKKERS ROAD, PROCEED AND TURN RIGHT INTO BOONEY-DOONE STREET, TURN RIGHT INTO WEST GATE SHOPPING CENTRE MAIN TAXI RANK. DROP OFF AND LOAD.RETURN BACK USING SAME ROUTE DROP OFF AND LOAD AT WILRO GATE AND PRINCESS CROSSING ON FORWARD AND RETURN TRIPS.
- 7.1.1.1 KAGISO MAIN TAXI RANK (SONOP GARAGE) (Origin), Monument Shopping Center Taxi Rank (Krugersdorp) (Destination) - GPWRDMGKTA0405(1001F91000CW00050144)FROM KAGISO SONOP MAIN TAXI RANK, LOAD, TURN RIGHT INTO KAGISO AVENUE, PROCEED TO KAGISO 1, TURN RIGHT INTO DASTILE STREET, PROCEED AND TURN LEFT INTO AINSLIE AVE, PROCEED AND TURN LEFT INTO MACLEAN STREET, PROCEED AND TURN RIGHT INTO TUDOR ROAD, PROCEED AND TURN LEFT INTO STATION ROAD, PROCEED AND TURN RIGHT INTO WINSOR ROAD, PROCEED AND TURN LEFT MAIN REEF ROAD, PROCEED AND TURN RIGHT INTO BARRAT ROAD, TURN LEFT RESNICK STREET, PROCEED AND TURN LEFT INTO VOORTREKKER ROAD, PROCEED AND TURN RIGHT INTO ATHOS CENTER TEMPORARY ALLOCATED TAXI RANK DROP OFF AND LOAD AND RETURN BACK USING SAME ROUTE.
- 7.1.1.1 KAGISO MAIN TAXI RANK (SONOP GARAGE) (Origin), KRUGERSDORP MAIN TAXI RANK (Pretoria Street) (Destination) - GPWRDMGKTA0409(1001F91000CD00050142)FROM KAGISO SONOP MAIN TAXI RANK, LOAD, TURN RIGHT INTO KAGISO AVENUE, PROCEED TO KAGISO 1, TURN RIGHT INTO DASTILE STREET, PROCEED AND TURN LEFT INTO AINSLIE AVENUE, PROCEED AND TURN LEFT INTO MACLEAN STREET, PROCEED AND TURN RIGHT INTO TUDOR ROAD, PROCEED AND TURN LEFT INTO STATION ROAD, PROCEED AND TURN LEFT INTO WINSOR ROAD, PROCEED AND TURN RIGHT INTO R28 PAARDEKRAAL ROAD, TURN LEFT INTO COMMISSIONER STREET, TURN RIGHT INTO FOUNTAIN STREET, PROCEED AND TURN RIGHT INTO PRETORIA STREET, PROCEED AND ENTER THE KRUGERSDORP PRETORIA STREET MAIN TAXI RANK, DROP OF AND LOAD.

ALTERNATIVE ROUTE:

FROM CNR SEBENZISA AND KAGISO DRIVE MINI RANK, TURN LEFT INTO SEBENZISA DRIVE, PROCEED AND

PASS KAGISO AVENUE, PROCEED AND TURN LEFT INTO MOOROSI STREET, PROCEED AND TURN LEFT INTO THEMBA DRIVE, PROCEED AND TURN LEFT INTO KAGISO AVENUE, PROCEED AND TURN LEFT INTO OTLEGA DRIVE, PROCEED AND TURN RIGHT INTO K13, PROCEED INTO PAARDEKRAAL DRIVE R28, PROCEED AND TURN LEFT INTO LUIPAARD STREET, PROCEED AND TURN RIGHT INTO MARKET STREET, PROCEED AND TURN LEFT INTO COMMISSIONER STREET, PROCEED AND TURN RIGHT INTO FOUNTAIN STREET, PROCEED AND TURN RIGHT INTO PRETORIA STREET, PROCEED AND ENTER THE KRUGERSDORP PRETORIA STREET MAIN TAXI RANK. RETURN USING SAME ROUTES

7.1.1.1 Leratong Hospital Main Taxi Rank (Origin), CHAMDOR DROP OFF AND PICK UP POINT AT FRANSEN STREET (Destination) - GPWRDMGKTA0412(1000CO1001FD00050139)FROM LERATONG HOSPITAL MAIN TAXI RANK, LOAD, TURN LEFT INTO ADCOCK STREET, TURN LEFT INTO MCLEAN STREET, PROCEED AND TURN LEFT INTO FRANSEN STREET, TURN LEFT INTO JACOB STREET AND TURN RIGHT INTO ADCOCK AVENUE,

7.1.1.1 KAGISO MAIN TAXI RANK (SONOP GARAGE) (Origin), PRETORIA STATION MAIN TAXI RANK (BOSMAN STREET) (Destination) - GPWRDMGKTA0407(1001F91001FJ10050141)FROM KAGISO SONOP MAIN TAXI RANK, LOAD, TURN RIGHT INTO KAGISO AVENUE, TURN LEFT INTO STATION ROAD, TURN LEFT INTO WINDSOR STREET, TURN RIGHT INTO PARDEKRAAL ROAD, TURN LEFT INTO LUIPAARD STREET, TURN RIGHT INTO MARKET, PROCEED INTO R28, PROCEED AND JOIN N14, PROCEED UNTIL YOU ENTER BEN SCHOEMAN ROAD, PROCEED AND ENTER PRETORIA AT C-MAXIMUM PRISON ON POTGIETER STREET, TURN RIGHT INTO JACOB MAREE STREET, PROCEED AND ENTER BOSMAN STREET MAIN TAXI RANK, DROP OFF AND LOAD,

PROCEED AND TURN RIGHT INTO LERATONG HOSPITAL MAIN TAXI RANK DROP OFF AND PICK UP ALONG

ALTENATIVELY,

THE ROUTE

FROM POTGIETER STREET, TURN LEFT INTO PROES STREET, TURN LEFT INTO JERUSALEM STREET AND PROCEED TO MARABASTAD TAXI RANK, OFFLOAD ONLY AND RETURN BACK TO BOSMAN STATION MAIN TAXI RANK.RETURN BACK THE SAME ROUTE TO KAGISO SONOP MAIN TAXI RANK

7.1.1.2 KAGISO MAIN TAXI RANK (SONOP GARAGE) (Origin), LERATONG HOSPITAL MAIN TAXI RANK (Destination) -GPWRDMGKTA0410(1001F91001FB00050140)FROM KAGISO SONOP MAIN TAXI RANK, LOAD, TURN RIGHT INTO SEBENZISA STREET, TURN LEFT INTO MOOROSI, TURN LEFT INTO THEMBA STREET, AND TURN LEFT INTO KAGISO AVENUE, AND TURN RIGHT INTO SEBENZISA STREET, AND TURN LEFT INTO GEBA STREET, AND TURN RIGHT INTO JACOB STREET, AND TURN RIGHT INTO ADCOCK STREET, AND ENTER THE LERATONG HOSPITAL MAIN TAXI RANK, DROP OFF AND LOAD AND RETURN USING SAME ROUTE.

1) AOGPGP0121354 5	2) P.G NAGE 8309205993089	,	R, KAGISO 2, KRUGERSDORP, 1754 JGERSDORP TAXI ASSOCIATION
not available	New OL	5) 1 x 15 (Seating))
6)		Gazette Number:	GPGWR274(NEW APPLICATIONS) (03 Apr 2017)

7.1.) Proposed List of Routes

- 7.1.1.1. KAGISO EXT 6 TEMPORARY ALLOCATED TAXI RANK (BOMENO STREET) (Origin), LERATONG HOSPITAL MAIN TAXI RANK (Destination) - GPWRDMGKTA0421(1001FH1001FB00050133)FROM KAGISO EXT 6 TEMPORARY ALLOCATED TAXI RANK, LOAD, PROCEED INTO BOMENO STREET, TURN LEFT INTO UTHWANONG STREET, PROCEED AND TURN RIGHT INTO GEBA STREET, TURN LEFT INTO MAIN REEF ROAD, TURN LEFT INTO ADCOCK STREET, PROCEED AND TURN LEFT INTO LERATONG HOSPITAL MAIN TAXI RANK, DROP OFF AND LOAD.RETURN USING SAME ROUTE.
- 7.1.1.2. Kagiso Ext 12 Main Taxi Rank (Origin), LUIPAARDSVLEI STATION MAIN TAXI RANK (Destination) -GPWRDMGKTA0416(1001FC1000CV00050134)FROM KAGISO EXT.12 MAIN TAXI RANK, LOAD, TURN RIGHT INTO GEBA STREET, PROCEED AND TURN LEFT INTO JACOB STREET, PROCEED AND TURN RIGHT INTO FRANSEN STREET, PROCEED AND TURN RIGHT INTO MACLEAN STREET, PROCEED AND TURN LEFT INTO ADCOCK STREET, PROCEED PASS MAIN REEF ROAD, TURN LEFT INTO BARRAT ROAD, TURN LEFT INTO THE LUIPAARDSVLEI STATION MAIN TAXI RANK, DROP OFF AND LOAD. RETURN USING THE SAME ROUTE BACK TO KAGISO MAIN TAXI RANK
- 7.1.1.3. Kagiso Main Taxi Rank (Kagiso) (Origin), Leratong Hospital Main Taxi Rank (Destination) -GPWRDMGKTA0423(1000CB1000CO00050135)FROM KAGISO MAIN TAXI RANK, LOAD, TURN LEFT INTO KAGISO AVENUE, PROCEED TO KAGISO MALL, DROP OFF, TURN LEFT INTO MAIN REEF AND TURN LEFT NTO ADCOCK STREET, PROCEED AND TURN LEFT INTO LERATONG HOSPITAL MAIN TAXI RANK, DROP OFF AND LOAD. RETURN USING SAME ROUTE.

^{7.1.1.)} Minibus taxi-type service

- 7.1.1.4. KAGISO MAIN TAXI RANK (SONOP GARAGE) (Origin), Johannesburg Temporary allocated Taxi Rank (C/o Plein and King George Street) (Destination) - GPWRDMGKTA0404(1001F91001F710050136)FROM KAGISO MAIN TAXI RANK, LOAD, TURN RIGHT INTO KAGISO AVENUE, PROCEED AND JOIN TUDOR ROAD. TURN LEFT INTO STATION STREET AND TURN RIGHT INTO WINDSOR ROAD, PROCEED AND TURN LEFT INTO LUIPAARD STREET, TURN RIGHT INTO BARRAT ROAD, PROCEED INTO ONTDEKKERS ROAD, PROCEED INTO SMITH STREET, TURN RIGHT INTO KING GEORGE STREET, TURN RIGHT INTO NOORD STREET, DROP OFF AND LOAD.
- 7.1.1.5. Kagiso Main Taxi Rank (Kagiso) (Origin), Chamdor Industrial area (* Round route back to origin) (Destination) -GPWRDMGKTA0403(1000CB1001F600050137)FROM KAGISO MAIN TAXI RANK, LOAD, TURN RIGHT INTO KAGISO AVENUE, TURN RIGHT INTO JACOB STREET, PROCEED AND TURN LEFT INTO FRANSEN STREET, PROCEED AND TURN RIGHT INTO MACLEAN STREET, TURN RIGHT INTO ADCOCK STREET IN CHAMDOR, DROP OFF AND LOAD, TURN BACK AND RETURN BACK USING SAME ROUTE TO KAGISO MAIN TAXI RANK.
- 7.1.1.6. Leratong Hospital Main Taxi Rank (Origin), WITPOORTJIE SHOPPING CENTER MAIN TAXI RANK (Destination) -GPWRDMGKTA0420(1000CO1001FI00050138)FROM LERATONG HOSPITAL MAIN TAXI RANK, LOAD, TURN LEFT INTO ADCOCK STREET, TURN RIGHT INTO SHANNON STREET, TURN LEFT INTO BELL STREET, TURN RIGHT INTO DUBLIN STREET AND TURN RIGHT INTO OLIVER STREET, PROCEED UNTIL PICK N' PAY SHOPPING CENTRE, DROP OFF AND LOAD. RETURN BACK USING SAME ROUTE
- 7.1.1.7. Leratong Hospital Main Taxi Rank (Origin), CHAMDOR DROP OFF AND PICK UP POINT AT FRANSEN STREET (Destination) - GPWRDMGKTA0412(1000CO1001FD00050139)FROM LERATONG HOSPITAL MAIN TAXI RANK, LOAD, TURN LEFT INTO ADCOCK STREET, TURN LEFT INTO MCLEAN STREET, PROCEED AND TURN LEFT INTO FRANSEN STREET, TURN LEFT INTO JACOB STREET AND TURN RIGHT INTO ADCOCK AVENUE, PROCEED AND TURN RIGHT INTO LERATONG HOSPITAL MAIN TAXI RANK.DROP OFF AND PICK UP ALONG THE ROUTE
- 7.1.1.8. KAGISO MAIN TAXI RANK (SONOP GARAGE) (Origin), LERATONG HOSPITAL MAIN TAXI RANK (Destination) -GPWRDMGKTA0410(1001F91001FB00050140)FROM KAGISO SONOP MAIN TAXI RANK, LOAD, TURN RIGHT INTO SEBENZISA STREET, TURN LEFT INTO MOOROSI, TURN LEFT INTO THEMBA STREET, AND TURN LEFT INTO KAGISO AVENUE, AND TURN RIGHT INTO SEBENZISA STREET, AND TURN LEFT INTO GEBA STREET, AND TURN RIGHT INTO JACOB STREET, AND TURN RIGHT INTO ADCOCK STREET, AND ENTER THE LERATONG HOSPITAL MAIN TAXI RANK, DROP OFF AND LOAD AND RETURN USING SAME ROUTE.
- 7.1.1.9. KAGISO MAIN TAXI RANK (SONOP GARAGE) (Origin), PRETORIA STATION MAIN TAXI RANK (BOSMAN STREET) (Destination) - GPWRDMGKTA0407(1001F91001FJ10050141)FROM KAGISO SONOP MAIN TAXI RANK, LOAD, TURN RIGHT INTO KAGISO AVENUE, TURN LEFT INTO STATION ROAD, TURN LEFT INTO WINDSOR STREET, TURN RIGHT INTO PARDEKRAAL ROAD, TURN LEFT INTO LUIPAARD STREET, TURN RIGHT INTO MARKET, PROCEED INTO R28, PROCEED AND JOIN N14, PROCEED UNTIL YOU ENTER BEN SCHOEMAN ROAD, PROCEED AND ENTER PRETORIA AT C-MAXIMUM PRISON ON POTGIETER STREET, TURN RIGHT INTO JACOB MAREE STREET, PROCEED AND ENTER BOSMAN STREET MAIN TAXI RANK, DROP OFF AND LOAD,

ALTENATIVELY,

FROM POTGIETER STREET, TURN LEFT INTO PROES STREET, TURN LEFT INTO JERUSALEM STREET AND PROCEED TO MARABASTAD TAXI RANK, OFFLOAD ONLY AND RETURN BACK TO BOSMAN STATION MAIN TAXI RANK.RETURN BACK THE SAME ROUTE TO KAGISO SONOP MAIN TAXI RANK

7.1.1.1 KAGISO MAIN TAXI RANK (SONOP GARAGE) (Origin), KRUGERSDORP MAIN TAXI RANK (Pretoria Street) (Destination) - GPWRDMGKTA0409(1001F91000CD00050142)FROM KAGISO SONOP MAIN TAXI RANK, LOAD, TURN RIGHT INTO KAGISO AVENUE, PROCEED TO KAGISO 1, TURN RIGHT INTO DASTILE STREET, PROCEED AND TURN LEFT INTO AINSLIE AVENUE, PROCEED AND TURN LEFT INTO MACLEAN STREET, PROCEED AND TURN RIGHT INTO TUDOR ROAD, PROCEED AND TURN LEFT INTO STATION ROAD, PROCEED AND TURN LEFT INTO WINSOR ROAD, PROCEED AND TURN RIGHT INTO R28 PAARDEKRAAL ROAD, TURN LEFT INTO COMMISSIONER STREET, TURN RIGHT INTO FOUNTAIN STREET, PROCEED AND TURN RIGHT INTO PRETORIA STREET, PROCEED AND ENTER THE KRUGERSDORP PRETORIA STREET MAIN TAXI RANK, DROP OF AND LOAD.

ALTERNATIVE ROUTE:

FROM CNR SEBENZISA AND KAGISO DRIVE MINI RANK, TURN LEFT INTO SEBENZISA DRIVE, PROCEED AND PASS KAGISO AVENUE, PROCEED AND TURN LEFT INTO MOOROSI STREET, PROCEED AND TURN LEFT INTO THEMBA DRIVE, PROCEED AND TURN LEFT INTO KAGISO AVENUE, PROCEED AND TURN LEFT INTO OTLEGA DRIVE, PROCEED AND TURN RIGHT INTO K13, PROCEED INTO PAARDEKRAAL DRIVE R28, PROCEED AND TURN LEFT INTO LUIPAARD STREET, PROCEED AND TURN RIGHT INTO MARKET STREET, PROCEED AND TURN LEFT INTO COMMISSIONER STREET, PROCEED AND TURN RIGHT INTO FOUNTAIN STREET, PROCEED AND TURN RIGHT INTO FOUNTAIN STREET, PROCEED AND TURN RIGHT INTO PRETORIA STREET, PROCEED AND ENTER THE KRUGERSDORP PRETORIA STREET MAIN TAXI RANK.

RETURN USING SAME ROUTES

342 No. 40855

- 7.1.1.1 KAGISO MAIN TAXI RANK (SONOP GARAGE) (Origin), LUIPAARDSVLEI STATION MAIN TAXI RANK (Destination) -GPWRDMGKTA0408(1001F91000CV00050143)FROM KAGISO SONOP MAIN TAXI RANK, LOAD, TURN RIGHT INTO KAGISO AVENUE, PROCEED TO KAGISO 1, TURN RIGHT INTO DASTILE STREET, PROCEED AND TURN LEFT INTO AINSLIE AVENUE, PROCEED AND TURN LEFT INTO MACLEAN STREET, PROCEED AND TURN RIGHT INTO TUDOR ROAD, PROCEED AND TURN LEFT INTO STATION ROAD, PROCEED AND TURN RIGHT INTO WINSOR ROAD, PROCEED AND TURN LEFT MAIN REEF ROAD, PROCEED AND TURN RIGHT INTO BARRAT ROAD, PROCEED AND TURN RIGHT INTO THE LUIPAARDSVLEI STATION MAIN TAXI RANK, DROP OFF AND LOAD. RETURN THE SAME ROUTE DROP OFF AND PICK UP ALONG THE ROUTE.
- 7.1.1.1 KAGISO MAIN TAXI RANK (SONOP GARAGE) (Origin), Monument Shopping Center Taxi Rank (Krugersdorp) (Destination) - GPWRDMGKTA0405(1001F91000CW00050144)FROM KAGISO SONOP MAIN TAXI RANK, LOAD, TURN RIGHT INTO KAGISO AVENUE, PROCEED TO KAGISO 1, TURN RIGHT INTO DASTILE STREET, PROCEED AND TURN LEFT INTO AINSLIE AVE, PROCEED AND TURN LEFT INTO MACLEAN STREET, PROCEED AND TURN RIGHT INTO TUDOR ROAD, PROCEED AND TURN LEFT INTO STATION ROAD, PROCEED AND TURN RIGHT INTO WINSOR ROAD, PROCEED AND TURN LEFT MAIN REEF ROAD, PROCEED AND TURN RIGHT INTO BARRAT ROAD, TURN LEFT RESNICK STREET, PROCEED AND TURN LEFT INTO VOORTREKKER ROAD, PROCEED AND TURN RIGHT INTO ATHOS CENTER TEMPORARY ALLOCATED TAXI RANK DROP OFF AND LOAD AND RETURN BACK USING SAME ROUTE.
- 7.1.1.1 KAGISO MAIN TAXI RANK (SONOP GARAGE) (Origin), Westgate Main Taxi Rank (Roodepoort) (Destination) -GPWRDMGKTA0406(1001F91001F810050145)FROM KAGISO SONOP MAIN TAXI RANK. LOAD. TURN RIGHT INTO KAGISO AVENUE, PROCEED INTO TUDOR ROAD, PROCEED AND TURN LEFT INTO STATION STREET, TURN LEFT INTO WINDSOR ROAD, AND TURN LEFT INTO LUIPAARD ROAD, PROCEED AND TURN RIGHT INTO BARRAT ROAD, TURN RIGHT INTO ONTDEKKERS ROAD, PROCEED AND TURN RIGHT INTO BOONEY-DOONE STREET, TURN RIGHT INTO WEST GATE SHOPPING CENTRE MAIN TAXI RANK. DROP OFF AND LOAD.RETURN BACK USING SAME ROUTE DROP OFF AND LOAD AT WILRO GATE AND PRINCESS CROSSING ON FORWARD AND RETURN TRIPS.
- 7.1.1.1 KAGISO MAIN TAXI RANK (SONOP GARAGE) (Origin), Kagiso Ext 12 Main Taxi Rank (Destination) -GPWRDMGKTA0411(1001F91001FC00050146)FROM KAGISO SONOP MAIN RANK, LOAD TURN RIGHT INTO SEBENZISA STREET, TURN RIGHT TO GEBA STREET, PROCEED PASS MAIN REEF ROAD UNTIL KAGISO EXT 12 MAIN TAXI RANK, DROP OFF AND PICK UP, TURN LEFT INTO SANPIPER STREET, PROCEED TO SWANNEVILLE AND DROP OFF ALONG THE ROUTE. RETURN TO KAGISO SONOP ON THE SAME ROUTE
- 7.1.1.1 Kagiso Main Taxi Rank (Kagiso) (Origin), Witpoortjie Shopping Center Temporary allocated Taxi Rank (Destination) -GPWRDMGKTA0402(1000CB1001F500050147)FROM KAGISO MAIN TAXI RANK, LOAD, TURN RIGHT INTO SEBENZISA DRIVE, TURN LEFT INTO GEBA STREET, TURN RIGHT INTO ADCOCK STREET, TURN RIGHT INTO SHANON STREET, TURN LEFT INTO BELL STREET, PROCEED AND TURN RIGHT INTO DUBLIN STREET, PROCEED AND TURN RIGHT INTO OLIVER STREET, TURN RIGHT INTO WITPOORTJIE SHOPPING CENTER TEMPORARY ALLOCATED TAXI RANK. DROP OFF AND LOAD AND RETURN BACK USING SAME ROUTE.
- 7.1.1.1 Kagiso Main Taxi Rank (Kagiso) (Origin), Vlakfontein Temporary Allocated Taxi Rank (Destination) -GPWRDMGKTA0401(1000CB1001F310050148)FROM KAGISO MAIN TAXI RANK, LOAD, TURN RIGHT INTO SEBENZISA DRIVE, TURN LEFT INTO GEBA STREET, PROCEED AND TURN RIGHT INTO JACOB STREET, TURN RIGHT INTO ADCOCK STREET, PROCEED INTO IMPALA ROAD, PROCEED TO VLAKFONTEIN TEMPORARY ALLOCATED TAXI RANK, DROP OFF AND LOAD AND RETURN USING SAME ROUTE
- 7.1.1.1 KAGISO EXT 8 TEMPORARY ALLOCATED TAXI RANK (OTLEGA STREET) (Origin), Leratong Hospital Main Taxi Rank (Destination) - GPWRDMGKTA0422(1001FG1000CO00050149)FROM KAGISO EXT 8 TEMPORARY ALLOCATED TAXI RANK, LOAD, PROCEED INTO OTLEGA STREET, TURN LEFT INTO GEBA STREET, TURN RIGHT INTO JACOB STREET, TURN RIGHT INTO ADCOCK STREET, TURN RIGHT INTO LERATONG HOSPITAL MAIN TAXI RANK, DROP OFF AND LOAD RETURN USING THE SAME ROUTE
- 7.1.1.1 Kagiso Ext 12 Main Taxi Rank (Origin), CHAMDOR PILLANS STREET DROP OFF AND PICK UP POINT (Destination) -GPWRDMGKTA0419(1001FC1001FÉ00050131)FROM KAGISO EXT 12 MAIN TAXI RANK, LOAD, TURN RIGHT INTO GEBA STREET, TURN LEFT INTO JACOB STREET, PROCEED AND TURN RIGHT INTO FRANSEN STREET, TURN LEFT INTO MCLEAN STREET AND TURN LEFT INTO PILLANS STREET, DROP OFF AND LOAD, PROCEED AND TURN LEFT INTO JACOB STREET, TURN RIGHT INTO GEBA AND PROCEED TO KAGISO EXT 12 MAIN TAXI RANK.
- 7.1.1.1 KAGISO EXT 12, 13, 14 MAIN TAXI RANK AT GEBA STREET (Origin), Monument Shopping Center Taxi Rank (Krugersdorp) (Destination) - GPWRDMGKTA0417(1001FF1000CW00050132)FROM KAGISO EXT 12, 13, 14 MAIN TAXI RANK AT GEBA STREET, LOAD, TURN RIGHT INTO GEBA STREET, TURN LEFT INTO JACOB STREET, AND TURN RIGHT FRASEN STREET, TURN RIGHT INTO MCLEAN, TURN LEFT INTO ADCOCK STREET, PROCEED PASS MAIN STREET, TURN RIGHT INTO BARRAT STREET, TURN LEFT INTO VOORTREKKER ROAD, PROCEED AND TURN RIGHT INTO MONUMENT SHOPPING COMPLEX MAIN TAXI RANK, DROP OFF AND LOAD, RETURN USING THE SAME ROUTE BACK TO KAGISO EXT 12. 13 AND 14 TAXI RANK AT GEBA STREET.

7.1.1.2 Kagiso Ext 12 Main Taxi Rank (Origin), Leratong Hospital Main Taxi Rank (Destination) -GPWRDMGKTA0418(1001FC1000C000050130)FROM KAGISO EXT 12 MAIN TAXI RANK, LOAD, TURN RIGHT INTO GEBA STREET, PROCEED AND TURN RIGHT INTO MAIN REEF ROAD, PROCEED AND TURN LEFT INTO ADCOCK STREET, TURN LEFT INTO THE LERATONG HOSPITAL MAIN TAXI RANK, DROP OFF AND LOAD.RETURN BACK USING SAME ROUTE

1) AOGPGP0121354 2) P.G NAG 6	,		R, KAGISO 2, KRUGERSDORP, 1754 GERSDORP TAXI ASSOCIATION
4) not available New OL	5)	1 x 15 (Seating)	
6)	Gaz	zette Number:	GPGWR274(NEW APPLICATIONS) (03 Apr 2017)

7.1.) Proposed List of Routes

7.1.1.) Minibus taxi-type service

- 7.1.1.1. Kagiso Ext 12 Main Taxi Rank (Origin), Leratong Hospital Main Taxi Rank (Destination) -GPWRDMGKTA0418(1001FC1000C000050130)FROM KAGISO EXT 12 MAIN TAXI RANK, LOAD, TURN RIGHT INTO GEBA STREET, PROCEED AND TURN RIGHT INTO MAIN REEF ROAD, PROCEED AND TURN LEFT INTO ADCOCK STREET, TURN LEFT INTO THE LERATONG HOSPITAL MAIN TAXI RANK, DROP OFF AND LOAD.RETURN BACK USING SAME ROUTE
- 7.1.1.2. KAGISO EXT 12, 13, 14 MAIN TAXI RANK AT GEBA STREET (Origin), Monument Shopping Center Taxi Rank (Krugersdorp) (Destination) - GPWRDMGKTA0417(1001FF1000CW00050132)FROM KAGISO EXT 12, 13, 14 MAIN TAXI RANK AT GEBA STREET, LOAD, TURN RIGHT INTO GEBA STREET, TURN LEFT INTO JACOB STREET, AND TURN RIGHT FRASEN STREET, TURN RIGHT INTO MCLEAN, TURN LEFT INTO ADCOCK STREET, PROCEED PASS MAIN STREET, TURN RIGHT INTO BARRAT STREET, TURN LEFT INTO VOORTREKKER ROAD, PROCEED AND TURN RIGHT INTO MONUMENT SHOPPING COMPLEX MAIN TAXI RANK, DROP OFF AND LOAD, RETURN USING THE SAME ROUTE BACK TO KAGISO EXT 12, 13 AND 14 TAXI RANK AT GEBA STREET.
- 7.1.1.3. Kagiso Ext 12 Main Taxi Rank (Origin), CHAMDOR PILLANS STREET DROP OFF AND PICK UP POINT (Destination) -GPWRDMGKTA0419(1001FC1001FE00050131)FROM KAGISO EXT 12 MAIN TAXI RANK, LOAD, TURN RIGHT INTO GEBA STREET, TURN LEFT INTO JACOB STREET, PROCEED AND TURN RIGHT INTO FRANSEN STREET, TURN LEFT INTO MCLEAN STREET AND TURN LEFT INTO PILLANS STREET, DROP OFF AND LOAD, PROCEED AND TURN LEFT INTO JACOB STREET, TURN RIGHT INTO GEBA AND PROCEED TO KAGISO EXT 12 MAIN TAXI RANK.
- 7.1.1.4. KAGISO EXT 6 TEMPORARY ALLOCATED TAXI RANK (BOMENO STREET) (Origin), LERATONG HOSPITAL MAIN TAXI RANK (Destination) - GPWRDMGKTA0421(1001FH1001FB00050133)FROM KAGISO EXT 6 TEMPORARY ALLOCATED TAXI RANK, LOAD, PROCEED INTO BOMENO STREET, TURN LEFT INTO UTHWANONG STREET, PROCEED AND TURN RIGHT INTO GEBA STREET, TURN LEFT INTO MAIN REEF ROAD, TURN LEFT INTO ADCOCK STREET, PROCEED AND TURN LEFT INTO LERATONG HOSPITAL MAIN TAXI RANK, DROP OFF AND LOAD.RETURN USING SAME ROUTE.
- 7.1.1.5. Kagiso Ext 12 Main Taxi Rank (Origin), LUIPAARDSVLEI STATION MAIN TAXI RANK (Destination) -GPWRDMGKTA0416(1001FC1000CV00050134)FROM KAGISO EXT.12 MAIN TAXI RANK, LOAD, TURN RIGHT INTO GEBA STREET, PROCEED AND TURN LEFT INTO JACOB STREET, PROCEED AND TURN RIGHT INTO FRANSEN STREET, PROCEED AND TURN RIGHT INTO MACLEAN STREET, PROCEED AND TURN LEFT INTO ADCOCK STREET, PROCEED PASS MAIN REEF ROAD, TURN LEFT INTO BARRAT ROAD, TURN LEFT INTO THE LUIPAARDSVLEI STATION MAIN TAXI RANK, DROP OFF AND LOAD. RETURN USING THE SAME ROUTE BACK TO KAGISO MAIN TAXI RANK
- 7.1.1.6. Kagiso Main Taxi Rank (Kagiso) (Origin), Leratong Hospital Main Taxi Rank (Destination) -GPWRDMGKTA0423(1000CB1000CO00050135)FROM KAGISO MAIN TAXI RANK, LOAD, TURN LEFT INTO KAGISO AVENUE, PROCEED TO KAGISO MALL, DROP OFF, TURN LEFT INTO MAIN REEF AND TURN LEFT NTO ADCOCK STREET, PROCEED AND TURN LEFT INTO LERATONG HOSPITAL MAIN TAXI RANK, DROP OFF AND LOAD. RETURN USING SAME ROUTE.
- 7.1.1.7. KAGISO MAIN TAXI RANK (SONOP GARAGE) (Origin), Johannesburg Temporary allocated Taxi Rank (C/o Plein and King George Street) (Destination) GPWRDMGKTA0404(1001F91001F710050136)FROM KAGISO MAIN TAXI RANK, LOAD, TURN RIGHT INTO KAGISO AVENUE, PROCEED AND JOIN TUDOR ROAD. TURN LEFT INTO STATION STREET AND TURN RIGHT INTO WINDSOR ROAD, PROCEED AND TURN LEFT INTO LUIPAARD STREET, TURN RIGHT INTO BARRAT ROAD, PROCEED INTO ONTDEKKERS ROAD, PROCEED INTO SMITH STREET, TURN RIGHT INTO KING GEORGE STREET, TURN RIGHT INTO NOORD STREET, DROP OFF AND LOAD.
- 7.1.1.8. Leratong Hospital Main Taxi Rank (Origin), CHAMDOR DROP OFF AND PICK UP POINT AT FRANSEN STREET (Destination) GPWRDMGKTA0412(1000CO1001FD00050139)FROM LERATONG HOSPITAL MAIN TAXI RANK, LOAD, TURN LEFT INTO ADCOCK STREET, TURN LEFT INTO MCLEAN STREET, PROCEED AND TURN LEFT

INTO FRANSEN STREET, TURN LEFT INTO JACOB STREET AND TURN RIGHT INTO ADCOCK AVENUE, PROCEED AND TURN RIGHT INTO LERATONG HOSPITAL MAIN TAXI RANK.DROP OFF AND PICK UP ALONG THE ROUTE

- 7.1.1.9. KAGISO MAIN TAXI RANK (SONOP GARAGE) (Origin), LERATONG HOSPITAL MAIN TAXI RANK (Destination) -GPWRDMGKTA0410(1001F91001FB00050140)FROM KAGISO SONOP MAIN TAXI RANK, LOAD, TURN RIGHT INTO SEBENZISA STREET, TURN LEFT INTO MOOROSI, TURN LEFT INTO THEMBA STREET, AND TURN LEFT INTO KAGISO AVENUE, AND TURN RIGHT INTO SEBENZISA STREET, AND TURN LEFT INTO GEBA STREET, AND TURN RIGHT INTO JACOB STREET, AND TURN RIGHT INTO ADCOCK STREET, AND ENTER THE LERATONG HOSPITAL MAIN TAXI RANK, DROP OFF AND LOAD AND RETURN USING SAME ROUTE.
- 7.1.1.1 Kagiso Main Taxi Rank (Kagiso) (Origin), Chamdor Industrial area (* Round route back to origin) (Destination) -GPWRDMGKTA0403(1000CB1001F600050137)FROM KAGISO MAIN TAXI RANK, LOAD, TURN RIGHT INTO KAGISO AVENUE, TURN RIGHT INTO JACOB STREET, PROCEED AND TURN LEFT INTO FRANSEN STREET, PROCEED AND TURN RIGHT INTO MACLEAN STREET, TURN RIGHT INTO ADCOCK STREET IN CHAMDOR, DROP OFF AND LOAD, TURN BACK AND RETURN BACK USING SAME ROUTE TO KAGISO MAIN TAXI RANK.
- 7.1.1.1 Leratong Hospital Main Taxi Rank (Origin), WITPOORTJIE SHOPPING CENTER MAIN TAXI RANK (Destination) -GPWRDMGKTA0420(1000CO1001FI00050138)FROM LERATONG HOSPITAL MAIN TAXI RANK, LOAD, TURN LEFT INTO ADCOCK STREET, TURN RIGHT INTO SHANNON STREET, TURN LEFT INTO BELL STREET, TURN RIGHT INTO DUBLIN STREET AND TURN RIGHT INTO OLIVER STREET, PROCEED UNTIL PICK N' PAY SHOPPING CENTRE, DROP OFF AND LOAD. RETURN BACK USING SAME ROUTE
- 7.1.1.1 KAGISO EXT 8 TEMPORARY ALLOCATED TAXI RANK (OTLEGA STREET) (Origin), Leratong Hospital Main Taxi Rank (Destination) - GPWRDMGKTA0422(1001FG1000CO00050149)FROM KAGISO EXT 8 TEMPORARY ALLOCATED TAXI RANK, LOAD, PROCEED INTO OTLEGA STREET, TURN LEFT INTO GEBA STREET, TURN RIGHT INTO JACOB STREET, TURN RIGHT INTO ADCOCK STREET, TURN RIGHT INTO LERATONG HOSPITAL MAIN TAXI RANK, DROP OFF AND LOAD.RETURN USING THE SAME ROUTE
- 7.1.1.1 KAGISO MAIN TAXI RANK (SONOP GARAGE) (Origin), PRETORIA STATION MAIN TAXI RANK (BOSMAN STREET) (Destination) - GPWRDMGKTA0407(1001F91001FJ10050141)FROM KAGISO SONOP MAIN TAXI RANK, LOAD, TURN RIGHT INTO KAGISO AVENUE, TURN LEFT INTO STATION ROAD, TURN LEFT INTO WINDSOR STREET, TURN RIGHT INTO PARDEKRAAL ROAD, TURN LEFT INTO LUIPAARD STREET, TURN RIGHT INTO MARKET, PROCEED INTO R28, PROCEED AND JOIN N14, PROCEED UNTIL YOU ENTER BEN SCHOEMAN ROAD, PROCEED AND ENTER PRETORIA AT C-MAXIMUM PRISON ON POTGIETER STREET, TURN RIGHT INTO JACOB MAREE STREET, PROCEED AND ENTER BOSMAN STREET MAIN TAXI RANK, DROP OFF AND LOAD,

ALTENATIVELY,

FROM POTGIETER STREET, TURN LEFT INTO PROES STREET, TURN LEFT INTO JERUSALEM STREET AND PROCEED TO MARABASTAD TAXI RANK, OFFLOAD ONLY AND RETURN BACK TO BOSMAN STATION MAIN TAXI RANK.RETURN BACK THE SAME ROUTE TO KAGISO SONOP MAIN TAXI RANK

7.1.1.1 KAGISO MAIN TAXI RANK (SONOP GARAGE) (Origin), KRUGERSDORP MAIN TAXI RANK (Pretoria Street) (Destination) - GPWRDMGKTA0409(1001F91000CD00050142)FROM KAGISO SONOP MAIN TAXI RANK, LOAD, TURN RIGHT INTO KAGISO AVENUE, PROCEED TO KAGISO 1, TURN RIGHT INTO DASTILE STREET, PROCEED AND TURN LEFT INTO MACLEAN STREET, PROCEED AND TURN RIGHT INTO TUDOR ROAD, PROCEED AND TURN LEFT INTO MACLEAN STREET, PROCEED AND TURN RIGHT INTO TUDOR ROAD, PROCEED AND TURN LEFT INTO STATION ROAD, PROCEED AND TURN LEFT INTO WINSOR ROAD, PROCEED AND TURN RIGHT INTO R28 PAARDEKRAAL ROAD, TURN LEFT INTO COMMISSIONER STREET, TURN RIGHT INTO FOUNTAIN STREET, PROCEED AND TURN RIGHT INTO PRETORIA STREET, PROCEED AND ENTER THE KRUGERSDORP PRETORIA STREET MAIN TAXI RANK, DROP OF AND LOAD.

ALTERNATIVE ROUTE:

FROM CNR SEBENZISA AND KAGISO DRIVE MINI RANK, TURN LEFT INTO SEBENZISA DRIVE, PROCEED AND PASS KAGISO AVENUE, PROCEED AND TURN LEFT INTO MOOROSI STREET, PROCEED AND TURN LEFT INTO THEMBA DRIVE, PROCEED AND TURN LEFT INTO KAGISO AVENUE, PROCEED AND TURN LEFT INTO OTLEGA DRIVE, PROCEED AND TURN RIGHT INTO K13, PROCEED INTO PAARDEKRAAL DRIVE R28, PROCEED AND TURN LEFT INTO LUIPAARD STREET, PROCEED AND TURN RIGHT INTO MARKET STREET, PROCEED AND TURN LEFT INTO COMMISSIONER STREET, PROCEED AND TURN RIGHT INTO FOUNTAIN STREET, PROCEED AND TURN RIGHT INTO FOUNTAIN STREET, PROCEED AND TURN RIGHT INTO FOUNTAIN STREET, PROCEED AND TURN RIGHT INTO PRETORIA STREET, PROCEED AND ENTER THE KRUGERSDORP PRETORIA STREET MAIN TAXI RANK.

RETURN USING SAME ROUTES

7.1.1.1 KAGISO MAIN TAXI RANK (SONOP GARAGE) (Origin), LUIPAARDSVLEI STATION MAIN TAXI RANK (Destination) -GPWRDMGKTA0408(1001F91000CV00050143)FROM KAGISO SONOP MAIN TAXI RANK, LOAD, TURN RIGHT INTO KAGISO AVENUE, PROCEED TO KAGISO 1, TURN RIGHT INTO DASTILE STREET, PROCEED AND TURN LEFT INTO AINSLIE AVENUE, PROCEED AND TURN LEFT INTO MACLEAN STREET, PROCEED AND TURN RIGHT INTO TUDOR ROAD, PROCEED AND TURN LEFT INTO STATION ROAD, PROCEED AND TURN RIGHT INTO WINSOR ROAD, PROCEED AND TURN LEFT MAIN REEF ROAD, PROCEED AND TURN RIGHT INTO BARRAT ROAD, PROCEED AND TURN RIGHT INTO THE LUIPAARDSVLEI STATION MAIN TAXI RANK, DROP OFF AND LOAD. RETURN THE SAME ROUTE DROP OFF AND PICK UP ALONG THE ROUTE.

- 7.1.1.1 KAGISO MAIN TAXI RANK (SONOP GARAGE) (Origin), Monument Shopping Center Taxi Rank (Krugersdorp) (Destination) - GPWRDMGKTA0405(1001F91000CW00050144)FROM KAGISO SONOP MAIN TAXI RANK, LOAD, TURN RIGHT INTO KAGISO AVENUE, PROCEED TO KAGISO 1, TURN RIGHT INTO DASTILE STREET, PROCEED AND TURN LEFT INTO AINSLIE AVE, PROCEED AND TURN LEFT INTO MACLEAN STREET, PROCEED AND TURN RIGHT INTO TUDOR ROAD, PROCEED AND TURN LEFT INTO STATION ROAD, PROCEED AND TURN RIGHT INTO WINSOR ROAD, PROCEED AND TURN LEFT MAIN REEF ROAD, PROCEED AND TURN RIGHT INTO BARRAT ROAD, TURN LEFT RESNICK STREET, PROCEED AND TURN LEFT INTO VOORTREKKER ROAD, PROCEED AND TURN RIGHT INTO ATHOS CENTER TEMPORARY ALLOCATED TAXI RANK DROP OFF AND LOAD AND RETURN BACK USING SAME ROUTE.
- 7.1.1.1 Kagiso Main Taxi Rank (Kagiso) (Origin), Witpoortjie Shopping Center Temporary allocated Taxi Rank (Destination) -GPWRDMGKTA0402(1000CB1001F500050147)FROM KAGISO MAIN TAXI RANK, LOAD, TURN RIGHT INTO SEBENZISA DRIVE, TURN LEFT INTO GEBA STREET, TURN RIGHT INTO ADCOCK STREET, TURN RIGHT INTO SHANON STREET, TURN LEFT INTO BELL STREET, PROCEED AND TURN RIGHT INTO DUBLIN STREET, PROCEED AND TURN RIGHT INTO OLIVER STREET, TURN RIGHT INTO WITPOORTJIE SHOPPING CENTER TEMPORARY ALLOCATED TAXI RANK. DROP OFF AND LOAD AND RETURN BACK USING SAME ROUTE.
- 7.1.1.1 Kagiso Main Taxi Rank (Kagiso) (Origin), Vlakfontein Temporary Allocated Taxi Rank (Destination) -GPWRDMGKTA0401(1000CB1001F310050148)FROM KAGISO MAIN TAXI RANK, LOAD, TURN RIGHT INTO SEBENZISA DRIVE, TURN LEFT INTO GEBA STREET, PROCEED AND TURN RIGHT INTO JACOB STREET, TURN RIGHT INTO ADCOCK STREET, PROCEED INTO IMPALA ROAD, PROCEED TO VLAKFONTEIN TEMPORARY ALLOCATED TAXI RANK, DROP OFF AND LOAD AND RETURN USING SAME ROUTE
- 7.1.1.1 KAGISO MAIN TAXI RANK (SONOP GARAGE) (Origin), Westgate Main Taxi Rank (Roodepoort) (Destination) -GPWRDMGKTA0406(1001F91001F810050145)FROM KAGISO SONOP MAIN TAXI RANK, LOAD, TURN RIGHT INTO KAGISO AVENUE, PROCEED INTO TUDOR ROAD, PROCEED AND TURN LEFT INTO STATION STREET, TURN LEFT INTO WINDSOR ROAD, AND TURN LEFT INTO LUIPAARD ROAD, PROCEED AND TURN RIGHT INTO BARRAT ROAD, TURN RIGHT INTO ONTDEKKERS ROAD, PROCEED AND TURN RIGHT INTO BOONEY-DOONE STREET, TURN RIGHT INTO WEST GATE SHOPPING CENTRE MAIN TAXI RANK. DROP OFF AND LOAD.RETURN BACK USING SAME ROUTE DROP OFF AND LOAD AT WILRO GATE AND PRINCESS CROSSING ON FORWARD AND RETURN TRIPS.
- 7.1.1.2 KAGISO MAIN TAXI RANK (SONOP GARAGE) (Origin), Kagiso Ext 12 Main Taxi Rank (Destination) -GPWRDMGKTA0411(1001F91001FC00050146)FROM KAGISO SONOP MAIN RANK, LOAD TURN RIGHT INTO SEBENZISA STREET, TURN RIGHT TO GEBA STREET, PROCEED PASS MAIN REEF ROAD UNTIL KAGISO EXT 12 MAIN TAXI RANK, DROP OFF AND PICK UP, TURN LEFT INTO SANPIPER STREET, PROCEED TO SWANNEVILLE AND DROP OFF ALONG THE ROUTE. RETURN TO KAGISO SONOP ON THE SAME ROUTE

1) AOGPGP0121354 2) P.G NAGE 8309205993089 7		3) 7134 GEBA STR, KAGISO 2, KRUGERSDORP, 1754 GREATER KRUGERSDORP TAXI ASSOCIATION	
not available	New OL	5) 1 x 15 (Seating)	
6)		Gazette Number:	GPGWR274(NEW APPLICATIONS) (03 Apr 2017)

- 7.1.) Proposed List of Routes
- 7.1.1.) Minibus taxi-type service
- 7.1.1.1. Kagiso Main Taxi Rank (Kagiso) (Origin), Vlakfontein Temporary Allocated Taxi Rank (Destination) -GPWRDMGKTA0401(1000CB1001F310050148)FROM KAGISO MAIN TAXI RANK, LOAD, TURN RIGHT INTO SEBENZISA DRIVE, TURN LEFT INTO GEBA STREET, PROCEED AND TURN RIGHT INTO JACOB STREET, TURN RIGHT INTO ADCOCK STREET, PROCEED INTO IMPALA ROAD, PROCEED TO VLAKFONTEIN TEMPORARY ALLOCATED TAXI RANK, DROP OFF AND LOAD AND RETURN USING SAME ROUTE
- 7.1.1.2. KAGISO EXT 8 TEMPORARY ALLOCATED TAXI RANK (OTLEGA STREET) (Origin), Leratong Hospital Main Taxi Rank (Destination) - GPWRDMGKTA0422(1001FG1000CO00050149)FROM KAGISO EXT 8 TEMPORARY ALLOCATED TAXI RANK, LOAD, PROCEED INTO OTLEGA STREET, TURN LEFT INTO GEBA STREET, TURN RIGHT INTO JACOB STREET, TURN RIGHT INTO ADCOCK STREET, TURN RIGHT INTO LERATONG HOSPITAL MAIN TAXI RANK, DROP OFF AND LOAD.RETURN USING THE SAME ROUTE
- 7.1.1.3. KAGISO MAIN TAXI RANK (SONOP GARAGE) (Origin), Kagiso Ext 12 Main Taxi Rank (Destination) -

GPWRDMGKTA0411(1001F91001FC00050146)FROM KAGISO SONOP MAIN RANK, LOAD TURN RIGHT INTO SEBENZISA STREET, TURN RIGHT TO GEBA STREET, PROCEED PASS MAIN REEF ROAD UNTIL KAGISO EXT 12 MAIN TAXI RANK, DROP OFF AND PICK UP, TURN LEFT INTO SANPIPER STREET, PROCEED TO SWANNEVILLE AND DROP OFF ALONG THE ROUTE. RETURN TO KAGISO SONOP ON THE SAME ROUTE

- 7.1.1.4. Kagiso Main Taxi Rank (Kagiso) (Origin), Witpoortjie Shopping Center Temporary allocated Taxi Rank (Destination) -GPWRDMGKTA0402(1000CB1001F500050147)FROM KAGISO MAIN TAXI RANK, LOAD, TURN RIGHT INTO SEBENZISA DRIVE, TURN LEFT INTO GEBA STREET, TURN RIGHT INTO ADCOCK STREET, TURN RIGHT INTO SHANON STREET, TURN LEFT INTO BELL STREET, PROCEED AND TURN RIGHT INTO DUBLIN STREET, PROCEED AND TURN RIGHT INTO OLIVER STREET, TURN RIGHT INTO WITPOORTJIE SHOPPING CENTER TEMPORARY ALLOCATED TAXI RANK. DROP OFF AND LOAD AND RETURN BACK USING SAME ROUTE.
- 7.1.1.5. KAGISO MAIN TAXI RANK (SONOP GARAGE) (Origin), LERATONG HOSPITAL MAIN TAXI RANK (Destination) -GPWRDMGKTA0410(1001F91001FB00050140)FROM KAGISO SONOP MAIN TAXI RANK, LOAD, TURN RIGHT INTO SEBENZISA STREET, TURN LEFT INTO MOOROSI, TURN LEFT INTO THEMBA STREET, AND TURN LEFT INTO KAGISO AVENUE, AND TURN RIGHT INTO SEBENZISA STREET, AND TURN LEFT INTO GEBA STREET, AND TURN RIGHT INTO JACOB STREET, AND TURN RIGHT INTO ADCOCK STREET, AND ENTER THE LERATONG HOSPITAL MAIN TAXI RANK, DROP OFF AND LOAD AND RETURN USING SAME ROUTE.
- 7.1.1.6. KAGISO MAIN TAXI RANK (SONOP GARAGE) (Origin), PRETORIA STATION MAIN TAXI RANK (BOSMAN STREET) (Destination) - GPWRDMGKTA0407(1001F91001FJ10050141)FROM KAGISO SONOP MAIN TAXI RANK, LOAD, TURN RIGHT INTO KAGISO AVENUE, TURN LEFT INTO STATION ROAD, TURN LEFT INTO WINDSOR STREET, TURN RIGHT INTO PARDEKRAAL ROAD, TURN LEFT INTO LUIPAARD STREET, TURN RIGHT INTO MARKET, PROCEED INTO R28, PROCEED AND JOIN N14, PROCEED UNTIL YOU ENTER BEN SCHOEMAN ROAD, PROCEED AND ENTER PRETORIA AT C-MAXIMUM PRISON ON POTGIETER STREET, TURN RIGHT INTO JACOB MAREE STREET, PROCEED AND ENTER BOSMAN STREET MAIN TAXI RANK, DROP OFF AND LOAD,

ALTENATIVELY,

FROM POTGIETER STREET, TURN LEFT INTO PROES STREET, TURN LEFT INTO JERUSALEM STREET AND PROCEED TO MARABASTAD TAXI RANK, OFFLOAD ONLY AND RETURN BACK TO BOSMAN STATION MAIN TAXI RANK.RETURN BACK THE SAME ROUTE TO KAGISO SONOP MAIN TAXI RANK

7.1.1.7. KAGISO MAIN TAXI RANK (SONOP GARAGE) (Origin), KRUGERSDORP MAIN TAXI RANK (Pretoria Street) (Destination) - GPWRDMGKTA0409(1001F91000CD00050142)FROM KAGISO SONOP MAIN TAXI RANK, LOAD, TURN RIGHT INTO KAGISO AVENUE, PROCEED TO KAGISO 1, TURN RIGHT INTO DASTILE STREET, PROCEED AND TURN LEFT INTO AINSLIE AVENUE, PROCEED AND TURN LEFT INTO MACLEAN STREET, PROCEED AND TURN RIGHT INTO TUDOR ROAD, PROCEED AND TURN LEFT INTO MACLEAN STREET, PROCEED AND TURN RIGHT INTO TUDOR ROAD, PROCEED AND TURN LEFT INTO STATION ROAD, PROCEED AND TURN LEFT INTO WINSOR ROAD, PROCEED AND TURN RIGHT INTO R28 PAARDEKRAAL ROAD, TURN LEFT INTO COMMISSIONER STREET, TURN RIGHT INTO FOUNTAIN STREET, PROCEED AND TURN RIGHT INTO PRETORIA STREET, PROCEED AND ENTER THE KRUGERSDORP PRETORIA STREET MAIN TAXI RANK, DROP OF AND LOAD.

ALTERNATIVE ROUTE:

FROM CNR SEBENZISA AND KAGISO DRIVE MINI RANK, TURN LEFT INTO SEBENZISA DRIVE, PROCEED AND PASS KAGISO AVENUE, PROCEED AND TURN LEFT INTO MOOROSI STREET, PROCEED AND TURN LEFT INTO THEMBA DRIVE, PROCEED AND TURN LEFT INTO KAGISO AVENUE, PROCEED AND TURN LEFT INTO OTLEGA DRIVE, PROCEED AND TURN RIGHT INTO K13, PROCEED INTO PAARDEKRAAL DRIVE R28, PROCEED AND TURN LEFT INTO LUIPAARD STREET, PROCEED AND TURN RIGHT INTO MARKET STREET, PROCEED AND TURN LEFT INTO COMMISSIONER STREET, PROCEED AND TURN RIGHT INTO FOUNTAIN STREET, PROCEED AND TURN RIGHT INTO PRETORIA STREET, PROCEED AND ENTER THE KRUGERSDORP PRETORIA STREET MAIN TAXI RANK.

RETURN USING SAME ROUTES

- 7.1.1.8. KAGISO MAIN TAXI RANK (SONOP GARAGE) (Origin), LUIPAARDSVLEI STATION MAIN TAXI RANK (Destination) -GPWRDMGKTA0408(1001F91000CV00050143)FROM KAGISO SONOP MAIN TAXI RANK, LOAD, TURN RIGHT INTO KAGISO AVENUE, PROCEED TO KAGISO 1, TURN RIGHT INTO DASTILE STREET, PROCEED AND TURN LEFT INTO AINSLIE AVENUE, PROCEED AND TURN LEFT INTO MACLEAN STREET, PROCEED AND TURN RIGHT INTO TUDOR ROAD, PROCEED AND TURN LEFT INTO STATION ROAD, PROCEED AND TURN RIGHT INTO WINSOR ROAD, PROCEED AND TURN LEFT MAIN REEF ROAD, PROCEED AND TURN RIGHT INTO BARRAT ROAD, PROCEED AND TURN RIGHT INTO THE LUIPAARDSVLEI STATION MAIN TAXI RANK, DROP OFF AND LOAD. RETURN THE SAME ROUTE DROP OFF AND PICK UP ALONG THE ROUTE.
- 7.1.1.9. KAGISO MAIN TAXI RANK (SONOP GARAGE) (Origin), Monument Shopping Center Taxi Rank (Krugersdorp) (Destination) - GPWRDMGKTA0405(1001F91000CW00050144)FROM KAGISO SONOP MAIN TAXI RANK, LOAD, TURN RIGHT INTO KAGISO AVENUE, PROCEED TO KAGISO 1, TURN RIGHT INTO DASTILE STREET, PROCEED AND TURN LEFT INTO AINSLIE AVE, PROCEED AND TURN LEFT INTO MACLEAN STREET, PROCEED AND TURN RIGHT INTO TUDOR ROAD, PROCEED AND TURN LEFT INTO STATION ROAD, PROCEED AND TURN RIGHT

INTO WINSOR ROAD, PROCEED AND TURN LEFT MAIN REEF ROAD, PROCEED AND TURN RIGHT INTO BARRAT ROAD, TURN LEFT RESNICK STREET, PROCEED AND TURN LEFT INTO VOORTREKKER ROAD, PROCEED AND TURN RIGHT INTO ATHOS CENTER TEMPORARY ALLOCATED TAXI RANK DROP OFF AND LOAD AND RETURN BACK USING SAME ROUTE.

- 7.1.1.1 KAGISO MAIN TAXI RANK (SONOP GARAGE) (Origin), Westgate Main Taxi Rank (Roodepoort) (Destination) -GPWRDMGKTA0406(1001F91001F810050145)FROM KAGISO SONOP MAIN TAXI RANK, LOAD, TURN RIGHT INTO KAGISO AVENUE, PROCEED INTO TUDOR ROAD, PROCEED AND TURN LEFT INTO STATION STREET, TURN LEFT INTO WINDSOR ROAD, AND TURN LEFT INTO LUIPAARD ROAD, PROCEED AND TURN RIGHT INTO BARRAT ROAD, TURN RIGHT INTO ONTDEKKERS ROAD, PROCEED AND TURN RIGHT INTO BOONEY-DOONE STREET, TURN RIGHT INTO WEST GATE SHOPPING CENTRE MAIN TAXI RANK. DROP OFF AND LOAD.RETURN BACK USING SAME ROUTE DROP OFF AND LOAD AT WILRO GATE AND PRINCESS CROSSING ON FORWARD AND RETURN TRIPS.
- 7.1.1.1 Leratong Hospital Main Taxi Rank (Origin), WITPOORTJIE SHOPPING CENTER MAIN TAXI RANK (Destination) -GPWRDMGKTA0420(1000CO1001FI00050138)FROM LERATONG HOSPITAL MAIN TAXI RANK, LOAD, TURN LEFT INTO ADCOCK STREET, TURN RIGHT INTO SHANNON STREET, TURN LEFT INTO BELL STREET, TURN RIGHT INTO DUBLIN STREET AND TURN RIGHT INTO OLIVER STREET, PROCEED UNTIL PICK N' PAY SHOPPING CENTRE, DROP OFF AND LOAD. RETURN BACK USING SAME ROUTE
- 7.1.1.1 Leratong Hospital Main Taxi Rank (Origin), CHAMDOR DROP OFF AND PICK UP POINT AT FRANSEN STREET (Destination) - GPWRDMGKTA0412(1000CO1001FD00050139)FROM LERATONG HOSPITAL MAIN TAXI RANK, LOAD, TURN LEFT INTO ADCOCK STREET, TURN LEFT INTO MCLEAN STREET, PROCEED AND TURN LEFT INTO FRANSEN STREET, TURN LEFT INTO JACOB STREET AND TURN RIGHT INTO ADCOCK AVENUE, PROCEED AND TURN RIGHT INTO LERATONG HOSPITAL MAIN TAXI RANK.DROP OFF AND PICK UP ALONG THE ROUTE
- 7.1.1.1 KAGISO MAIN TAXI RANK (SONOP GARAGE) (Origin), Johannesburg Temporary allocated Taxi Rank (C/o Plein and King George Street) (Destination) - GPWRDMGKTA0404(1001F91001F710050136)FROM KAGISO MAIN TAXI RANK, LOAD, TURN RIGHT INTO KAGISO AVENUE, PROCEED AND JOIN TUDOR ROAD. TURN LEFT INTO STATION STREET AND TURN RIGHT INTO WINDSOR ROAD, PROCEED AND TURN LEFT INTO LUIPAARD STREET, TURN RIGHT INTO BARRAT ROAD, PROCEED INTO ONTDEKKERS ROAD, PROCEED INTO SMITH STREET, TURN RIGHT INTO KING GEORGE STREET, TURN RIGHT INTO NOORD STREET, DROP OFF AND LOAD.
- 7.1.1.1 Kagiso Main Taxi Rank (Kagiso) (Origin), Chamdor Industrial area (* Round route back to origin) (Destination) -GPWRDMGKTA0403(1000CB1001F600050137)FROM KAGISO MAIN TAXI RANK, LOAD, TURN RIGHT INTO KAGISO AVENUE, TURN RIGHT INTO JACOB STREET, PROCEED AND TURN LEFT INTO FRANSEN STREET, PROCEED AND TURN RIGHT INTO MACLEAN STREET, TURN RIGHT INTO ADCOCK STREET IN CHAMDOR, DROP OFF AND LOAD, TURN BACK AND RETURN BACK USING SAME ROUTE TO KAGISO MAIN TAXI RANK.
- 7.1.1.1 Kagiso Ext 12 Main Taxi Rank (Origin), LUIPAARDSVLEI STATION MAIN TAXI RANK (Destination) -GPWRDMGKTA0416(1001FC1000CV00050134)FROM KAGISO EXT.12 MAIN TAXI RANK, LOAD, TURN RIGHT INTO GEBA STREET, PROCEED AND TURN LEFT INTO JACOB STREET, PROCEED AND TURN RIGHT INTO FRANSEN STREET, PROCEED AND TURN RIGHT INTO MACLEAN STREET, PROCEED AND TURN LEFT INTO ADCOCK STREET, PROCEED PASS MAIN REEF ROAD, TURN LEFT INTO BARRAT ROAD, TURN LEFT INTO THE LUIPAARDSVLEI STATION MAIN TAXI RANK, DROP OFF AND LOAD. RETURN USING THE SAME ROUTE BACK TO KAGISO MAIN TAXI RANK
- 7.1.1.1 Kagiso Main Taxi Rank (Kagiso) (Origin), Leratong Hospital Main Taxi Rank (Destination) -GPWRDMGKTA0423(1000CB1000CO00050135)FROM KAGISO MAIN TAXI RANK, LOAD, TURN LEFT INTO KAGISO AVENUE, PROCEED TO KAGISO MALL, DROP OFF, TURN LEFT INTO MAIN REEF AND TURN LEFT NTO ADCOCK STREET, PROCEED AND TURN LEFT INTO LERATONG HOSPITAL MAIN TAXI RANK, DROP OFF AND LOAD. RETURN USING SAME ROUTE.
- 7.1.1.1 KAGISO EXT 12, 13, 14 MAIN TAXI RANK AT GEBA STREET (Origin), Monument Shopping Center Taxi Rank (Krugersdorp) (Destination) - GPWRDMGKTA0417(1001FF1000CW00050132)FROM KAGISO EXT 12, 13, 14 MAIN TAXI RANK AT GEBA STREET, LOAD, TURN RIGHT INTO GEBA STREET, TURN LEFT INTO JACOB STREET, AND TURN RIGHT FRASEN STREET, TURN RIGHT INTO MCLEAN, TURN LEFT INTO ADCOCK STREET, PROCEED PASS MAIN STREET, TURN RIGHT INTO BARRAT STREET, TURN LEFT INTO VOORTREKKER ROAD, PROCEED AND TURN RIGHT INTO MONUMENT SHOPPING COMPLEX MAIN TAXI RANK, DROP OFF AND LOAD, RETURN USING THE SAME ROUTE BACK TO KAGISO EXT 12, 13 AND 14 TAXI RANK AT GEBA STREET.
- 7.1.1.1 KAGISO EXT 6 TEMPORARY ALLOCATED TAXI RANK (BOMENO STREET) (Origin), LERATONG HOSPITAL MAIN TAXI RANK (Destination) - GPWRDMGKTA0421(1001FH1001FB00050133)FROM KAGISO EXT 6 TEMPORARY ALLOCATED TAXI RANK, LOAD, PROCEED INTO BOMENO STREET, TURN LEFT INTO UTHWANONG STREET, PROCEED AND TURN RIGHT INTO GEBA STREET, TURN LEFT INTO MAIN REEF ROAD, TURN LEFT INTO ADCOCK STREET, PROCEED AND TURN LEFT INTO LERATONG HOSPITAL MAIN TAXI RANK, DROP OFF AND LOAD.RETURN USING SAME ROUTE.

- 7.1.1.1 Kagiso Ext 12 Main Taxi Rank (Origin), Leratong Hospital Main Taxi Rank (Destination) -GPWRDMGKTA0418(1001FC1000C000050130)FROM KAGISO EXT 12 MAIN TAXI RANK, LOAD, TURN RIGHT INTO GEBA STREET, PROCEED AND TURN RIGHT INTO MAIN REEF ROAD, PROCEED AND TURN LEFT INTO ADCOCK STREET, TURN LEFT INTO THE LERATONG HOSPITAL MAIN TAXI RANK, DROP OFF AND LOAD.RETURN BACK USING SAME ROUTE
- 7.1.1.2 Kagiso Ext 12 Main Taxi Rank (Origin), CHAMDOR PILLANS STREET DROP OFF AND PICK UP POINT (Destination) -GPWRDMGKTA0419(1001FC1001FE00050131)FROM KAGISO EXT 12 MAIN TAXI RANK, LOAD, TURN RIGHT INTO GEBA STREET, TURN LEFT INTO JACOB STREET, PROCEED AND TURN RIGHT INTO FRANSEN STREET, TURN LEFT INTO MCLEAN STREET AND TURN LEFT INTO PILLANS STREET, DROP OFF AND LOAD, PROCEED AND TURN LEFT INTO JACOB STREET, TURN RIGHT INTO GEBA AND PROCEED TO KAGISO EXT 12 MAIN TAXI RANK.

1) AOGPGP0121541 2) Moholo Thedars Mahloko 4803125865083) 824 EXTENSION 05, CARLETONVILLE, WESTRAND, 7 2499 CARLETONVILLE LOCAL AND LONG

4) not available New OL

6)

DISTANCE TAXI ASSOCIATION 5) 1 x 15 (Seating) Gazette Number: GPGWR274(NEW APPLICATIONS)

(03 Apr 2017)

7.1.) Proposed List of Routes

7.1.1.) Minibus taxi-type service

- 7.1.1.1. CARLETONVILLE MAIN TAXI RANK (Origin), WESTERN DEEP MINE SHAFT 2,3,9 MINES (Destination) -GPWRDMCALLDTA0203(10000M1001IG00050843)CARLETONVILLE MAIN TAXI RANK, LOAD, TURN LEFT INTO OSMIUM STREET, TURN RIGHT INTO ANNAN ROAD, PROCEED TO CALTON JONES, OFFLOAD AND LOAD, PROCEED 007, OFFLOAD AND LOAD,PROCEED TO R500 TO LESLEY WILLIAM, OFFLOAD AND PICK UP, TURN RIGHT INTO WESTERN DEPP LEVEL BOOM GATE, PROCEED TO MINE SHAFTS 2,3,9 TAXI RANK, DROP OFF AND LOAD, RETURN THE SAME USING ROUTE
- 7.1.1.2. CARLETONVILLE MAIN TAXI RANK (Origin), ELANDSRAND MINE TEMPORARY TAXI RANK (Destination) -GPWRDMCALLDTA0222(10000M1001IH00050844)FROM CARLTONVILLE MAIN TAXI RANK, LOAD TURN RIGHT INTO OSMIUM STREET, TURN LEFT INTO RADIUM STREET, TURN RIGHT INTO KAOLIN STREET, ENTER DOLLOMITE STREET, PROCEED UNTIL T-JUNX, TURN RIGHT INTO POSCHEFSTROOM ROAD, PROCEED UNTILL BLYFOR MINE, PROCEED UNTIL ELANDRAND MINE BOOM GATE, PROCEED AND ENTER THE ELANDSRAND MINE TAXI RANK, DROP OFF AND LOAD, AND RETURN BACK THE SAME ROUTE.
- 7.1.1.3. KHUTSONG MAIN TAXI RANK (Origin), ELANDSRAND GOLD MINE TAXI RANK (Destination) -GPWRDMCALLDTA0223(1001II1001HC00050845)AFROM KHUTSONG TAXI RANK, LOAD, PROCEED STRAIGHT TO FOURWAY AND TURN LEFT INTO WONDERFONTEIN ROAD. AT THE T-JUNCTION, TURN RIGHT TO R500 ROAD, PROCEED OVER THE HIGH-WAY, PROCEED STRAIGHT TO ADA STREET, STRAIGHT TO CARBON STREET. AT THE ROBOT, TURN RIGHT TO ONYX DRIVE AND TURN LEFT INTO REDIUM STREET, AT T-JUNCTION, TURN RIGHT TO KAOLIN STREET, AT THE FOURWAY STOP TURN INTO DOLOMITE. PROCEED STRAIGHT TO T-JUNCTION, TURN RIGHT INTO POTCH & J-BURG ROAD, PROCEED AND TURN LEFT INTO BLYVOOR ROAD, PROCEED TO ELANDSRAND ROAD AND TURN LEFT TO ELANDSRAND GOLD MINE, DROP OFF AND LOAD, AND RETURN BACK SAME ROUTE TO KHUTSONG TAXI RANK.
- 7.1.1.4. CARLETONVILLE MAIN TAXI RANK (Origin), Matatiele Taxi Rank (Destination) -GPWRDM(CALLDTA)0202(10000M30012Z10124664)FROM CARLTONVILLE TAXI RANK LOAD,TURN RIGHT TO ANNAN ROAD AND PROCEED TO R500 PROCEED PASS FOCHVILLE, TURN LEFT TO SEBOKENG ROAD UNTIL T-JUNTION AND TURN RIGHT TO VANDEBIJL ROAD PROCEED TO FOUR WAY STOP AND TURN LEFT TO R54, PROCEED PASS VILIERS, TURN RIGHT TO N3, PROCEED PASS WADEN, HARRYSMITH, MOUNTROSE, ESCORT, MOOI RIVER TO HARWICK, TURN LEFT AT T- JUNTION ,TURN RIGHT TO R617, PASS BULWER, UNDERBURG,SWARTBERG TO KOKSTAD AND TURN RIGHT TO R56 PASS CERDAVIWME TO MATATIELE MAIN TAXI RANK OFF AND LOAD. RETURN THE SAME ROUTE TO CARLETONVILLE MAIN TAXI RANK.
- 7.1.1.5. CARLETONVILLE MAIN TAXI RANK (Origin), Butterworth AA (Mnquma Rural) (Destination) -GPWRDM(CALLDTA)0205(10000M3202OR10124665)FROM WEDELA MAIN TAXI RANK LOAD, THROUGH MPONENG MINE TURN LEFT INTO N12 PROCEED TURN RIGHT INTO R500 PASS FOCHVILLE TO PARYS TURN RIGHT INTO BREE STREET INTO R721 VREDEFORD R721 KROONSTAD TURN LEFT INTO N1 PASS VENTERSBURG PASS WINBURG PROCEED TO BLOEMFONTEIN TURN LEFT INTO N6 REDERSBURG TO SMITHFIELD THROUGH ROUXVILLE THROUGH ALIWAL NORTH THROUGH JAMES TOWN THROUGH QUEENSTOWN, TURN RIGHT TO COFIMVABA, PASS TSOMO, MQANDULI, TURN LEFT TO BUTTERWORTH MAIN TAXI RANK OFF LOAD AND LOAD. RETURN BACK SAME ROUTE REVERSED ROUTES THROUGH TOWNS AND CITIES AND ROUTE PER AGREEMENT.
- 7.1.1.6. CARLETONVILLE MAIN TAXI RANK (Origin), King Williams Town NU (Amahlati Rural) (Destination) -GPWRDM(CALLDTA)0209(10000M3204KM10124666)FROM WEDELA MAIN TAXI RANK LOAD, THROUGH MPONENG MINE TURN LEFT INTO N12 PROCEED TURN RIGHT INTO R500 PASS FOCHVILLE TO PARYS TURN RIGHT INTO BREE STREET INTO R721 VREDEFORD R721 KROONSTAD TURN LEFT INTO N1 PASS VENTERSBURG PASS WINBURG PROCEED TO BLOEMFONTEIN TURN LEFT INTO N6 REDERSBURG TO SMITHFIELD THROUGH ROUXVILLE THROUGH ALIWAL NORTH THROUGH JAMES TOWN THROUGH QUEENSTOWN DROP OFF PROCEED TO CATHCAT TO STURTERUHM AND TURN LEFT INTO R346 PROCEED TO KING WILLIAMS TOWN ENTER KING WILLIAMS TOWN MAIN TAXI RANK DROP OFF AND LOAD,

RETURN BACK THE SAME ROUTE.

7.1.1.7. CARLETONVILLE MAIN TAXI RANK (Origin), Umtata Main Rank (Destination) -

GPWRDM(CALLDTA)0207(10000M30014B10124667)FROM WEDELA MAIN TAXI RANK LOAD, TURN LEFT INTO BLYVOOR ROAD TURN RIGHT INTO N12 HIGH WAY TO POTCHESTROOM TURN LEFT INTO R501 TO VILJOENSKROON TURN RIGHT INTO R59 AND PROCEED TO BOTHAVILLE, TURN RIGHT INTO R30 VIA BOTHAVILLE, ELANDSRIDGE, ODENDAAL, WELKOM, THENUISSEN, BRANDFORT INTO N1 HIGHWAY IN BLOEMFONTEIN TURN LEFT INTO CHURCH STREET, TURN RIGHT INTO N6, PASS REDDERSBURG, SMITHFIELD, ROUXVILLE DROP OFF, ALIWAL NORTH DROP OFF, JAMESTOWN, QUEENSTOWN, TURN LEFT INTO R61, PASS QAMATA, COFIMVABA DROP OFF AND LOAD, TSOMO DROP AND LOAD, NGQAMAKWE DROP AND LOAD INTO N2 HIGH WAY THROUGH BUTTERWORTH DROP AND LOAD, IDUTYWA DROP AND LOAD, QUNU TO UMTATA MAIN TAXI RANK

ALTERNATIVELY ALIWAL NORTH TURN LEFT INTO R58 PASS LADY GREY PASS AND DROP OFF AT BARKLEY EAST AND PROCEED TO ELLIOT DROP OFF TURN RIGHT INTO R56 TURN LEFT INTO CALA ROAD TURN LEFT INTO ENGCOBO DRO OFF TURN LEFT INTO R61 THROUGH ENGCOBO PROCEED TO UMTATA MAIN TAXI RANK DROP OFF AND LOAD,

RETURN BACK THE SAME ROUTE.

- 7.1.1.8. CARLETONVILLE MAIN TAXI RANK (Origin), Ventersdorp Main Rank (Destination) -GPWRDM(CALLDTA)0212(10000M60011M10124668)FROM CARLTONVILLE TAXI RANK LOAD, PROCEED STRAIGHT TO ONYX DRIVE, TURN LEFT TO ANNAN ROAD AND ENTER R501 TO POTCHEFSTROOM ROAD. TURN RIGHT AND CROSS THE RAILWAY LINE THROUGH WELVERDIEN TO R30 ROAD PROCEEDING TO KLERKSKRAAL. AT THE T-JUNCTION, TURN LEFT TO R47 TO VENTERSDORP AND TURN RIGHT TO DE LANGE STREET, PROCEED STRAIGHT INTO VENTERSDORP TAXI RANK OFF LOAD AND LOAD AND RETURN BACK THE SAME ROUTE
- 7.1.1.9. CARLETONVILLE MAIN TAXI RANK (Origin), Umzimkhulu Taxi Rank (Destination) -GPWRDM(CALLDTA)0225(10000M20012T10124674)FROM CARLETONVILLE MAIN TAXI RANK LOAD, TURN LEFT INTO BLYVOOR ROAD PROCEED TURN LEFT INTO N12 PROCEED INTO N3 PASS VILLIERS TURN LEFT PASS HARRISMITH PASS VAN REENEN PASS ESCORT PASS MOOI RIVER PASS HOWICK PROCEED TO PIETERMARITZBURG INTO R56 TO UMZIMKHULU DROP OFF AND LOAD. AND BACK WITH R56 PROCEED TO IXOPO ENTER R612 THROUGH NYBROOK ENTER R617 TO BULWER AND BACK THE SAME ROUTE.
- 7.1.1.1 CARLETONVILLE MAIN TAXI RANK (Origin), Mount Frere (Destination) -GPEMM(CALLDTA)0201(10000M3100O310124675)FROM CARLETONVILLE TAXI RANK LOAD, TURN RIGHT TO ANNAN ROAD AND PROCEED STRAIGHT INTO R500 PROCEED STRAIGHT AND PASS FOCHVILLE, TURN LEFT TO SEBOKENG ROAD UNTIL T-JUNTION, TURN RIGHT TO VANDEBIJL ROAD PROCEED TO FOUR WAY STOP AND TURN LEFT TO R54, PROCEED PASS VILIERS, TURN RIGHT TO N3, PROCEED PASS WADEN, HARRYSMITH, MOUNTROSE, ESCORT, MOOI RIVER TO HARWICK, TURN LEFT AT T-JUNTION , TURN RIGHT TO R617, PASS BULWER, UNDERBURG, SWARTBERG TO KOKSTAD, PROCEED STRAIGHT TO N2, PASS MOUNT AYLIEFF, NTABANKULU TO MOUNT FRERE TAXI RANK OFF LOAD AND LOAD. RETURN BACK THE SAME ROUTE TO CARLETONVILLE MAIN TAXI RANK.
- 7.1.1.1 CARLETONVILLE MAIN TAXI RANK (Origin), Lusikisiki Taxi Rank (Destination) -GPWRDM(CALLDTA)0206(10000M3001EN10124676)FROM CARLTONVILLE TAXI RANK LOAD, TURN RIGHT TO ANNAN ROAD AND PROCEED TO R500 PROCEED PASS FOCHVILLE, TURN LEFT TO SEBOKENG ROAD UNTIL T-JUNTION AND TURN RIGHT TO VANDEBIJL ROAD PROCEED TO FOUR WAY STOP AND TURN LEFT TO R54, PROCEED PASS VILIERS, TURN RIGHT TO N3, PROCEED PASS WADEN, HARRYSMITH, MOUNTROSE, ESCORT, MOOI RIVER TO HARWICK, TO PETERMARITZBURG, PROCEED TO SISULU STREET, TURN RIGHT TO R56 PASS RICHMOND, IXOPO, UMZIMKHULU, KORKSTAD PROCEED TO N2 AND TURN LEFT TO MAKUSHINI PROCEED INTO R61 TO BIZANA PASS FLAGSTAFF, PROCEED TO LUSIKISIKI OFF LOAD AND LOAD RANK. RETURN BACK THE SAME ROUTE.
- 7.1.1.1 CARLETONVILLE MAIN TAXI RANK (Origin), Maseru Bridge Taxi Rank(Ladybrand) (Destination) -GPWRDM(CALLDTA)0208(10000M7000VD10124784)FROM CARLETONVILLE MAIN TAXI RANK LOAD, TURN RIGHT INTO OXYN DRIVE, TURN RIGHT INTO ANNAN STREET, PROCEED AND JOIN R500, PROCEED STRAIGHT AND TURN LEFT INTO R50, PROCEED STRAIGHT AND TURN RIGHT INTO R553 PROCEED AND TURN LEFT INTO R57 TO HEILBRON, TURN LEFT INTO LANGMARK STREET, PROCEED STRAIGHT AND JOIN R57, TURN RIGHT INTO R707, PROCEED AND PASS LENDELY,ARLINGTON, PROCEED AND TURN RIGHT INTO N5, PASS THROUGH SENEKAL AND DROP OFF, PROCEED AND TURN LEFT INTO R707, PROCEED TO MAQUARD, PROCEED AND TURN LEFT INTO R708 TO CLOCOLAN, TURN RIGHT INTO R26, PROCEED TO LADYBRAND, TURN LEFT INTO N8 PROCEED STRAIGHT INTO MASERU BORDER POST TAXI RANK DROP OFF AND LOAD.

RETURN BACK SAME ROUTE TO CARLETONVILLE

MAIN TAXI RANK.

1) AOGPGP0121541 2) Moholo Thedars Mahloko 48031258650889 824 EXTENSION 05, CARLETONVILLE, WESTRAND, 8 2499 CARLETONVILLE LOCAL AND LONG DISTANCE TAXI ASSOCIATION

6)

5) 1 x 15 (Seating) Gazette Number: GPGWR274(NEW APPLICATIONS) (03 Apr 2017)

No. 40855 351

7.1.) Proposed List of Routes

7.1.1.) Minibus taxi-type service

- 7.1.1.1. CARLETONVILLE MAIN TAXI RANK (Origin), WESTERN DEEP MINE SHAFT 2,3,9 MINES (Destination) -GPWRDMCALLDTA0203(10000M1001IG00050843)CARLETONVILLE MAIN TAXI RANK, LOAD, TURN LEFT INTO OSMIUM STREET, TURN RIGHT INTO ANNAN ROAD, PROCEED TO CALTON JONES, OFFLOAD AND LOAD, PROCEED 007, OFFLOAD AND LOAD,PROCEED TO R500 TO LESLEY WILLIAM, OFFLOAD AND PICK UP, TURN RIGHT INTO WESTERN DEPP LEVEL BOOM GATE, PROCEED TO MINE SHAFTS 2,3,9 TAXI RANK, DROP OFF AND LOAD, RETURN THE SAME USING ROUTE
- 7.1.1.2. CARLETONVILLE MAIN TAXI RANK (Origin), ELANDSRAND MINE TEMPORARY TAXI RANK (Destination) -GPWRDMCALLDTA0222(10000M1001IH00050844)FROM CARLTONVILLE MAIN TAXI RANK, LOAD TURN RIGHT INTO OSMIUM STREET, TURN LEFT INTO RADIUM STREET, TURN RIGHT INTO KAOLIN STREET, ENTER DOLLOMITE STREET, PROCEED UNTIL T-JUNX, TURN RIGHT INTO POSCHEFSTROOM ROAD, PROCEED UNTILL BLYFOR MINE, PROCEED UNTIL ELANDRAND MINE BOOM GATE, PROCEED AND ENTER THE ELANDSRAND MINE TAXI RANK, DROP OFF AND LOAD, AND RETURN BACK THE SAME ROUTE.
- 7.1.1.3. KHUTSONG MAIN TAXI RANK (Origin), ELANDSRAND GOLD MINE TAXI RANK (Destination) -GPWRDMCALLDTA0223(1001II1001HC00050845)AFROM KHUTSONG TAXI RANK, LOAD, PROCEED STRAIGHT TO FOURWAY AND TURN LEFT INTO WONDERFONTEIN ROAD. AT THE T-JUNCTION, TURN RIGHT TO R500 ROAD, PROCEED OVER THE HIGH-WAY, PROCEED STRAIGHT TO ADA STREET, STRAIGHT TO CARBON STREET. AT THE ROBOT, TURN RIGHT TO ONYX DRIVE AND TURN LEFT INTO REDIUM STREET, AT T-JUNCTION, TURN RIGHT TO KAOLIN STREET, AT THE FOURWAY STOP TURN INTO DOLOMITE. PROCEED STRAIGHT TO T-JUNCTION, TURN RIGHT INTO POTCH & J-BURG ROAD, PROCEED AND TURN LEFT INTO BLYVOOR ROAD, PROCEED TO ELANDSRAND ROAD AND TURN LEFT TO ELANDSRAND GOLD MINE, DROP OFF AND LOAD, AND RETURN BACK SAME ROUTE TO KHUTSONG TAXI RANK.
- 7.1.1.4. CARLETONVILLE MAIN TAXI RANK (Origin), Matatiele Taxi Rank (Destination) -GPWRDM(CALLDTA)0202(10000M30012Z10124664)FROM CARLTONVILLE TAXI RANK LOAD,TURN RIGHT TO ANNAN ROAD AND PROCEED TO R500 PROCEED PASS FOCHVILLE, TURN LEFT TO SEBOKENG ROAD UNTIL T-JUNTION AND TURN RIGHT TO VANDEBIJL ROAD PROCEED TO FOUR WAY STOP AND TURN LEFT TO R54, PROCEED PASS VILIERS, TURN RIGHT TO N3, PROCEED PASS WADEN, HARRYSMITH, MOUNTROSE, ESCORT, MOOI RIVER TO HARWICK, TURN LEFT AT T- JUNTION ,TURN RIGHT TO R617, PASS BULWER, UNDERBURG,SWARTBERG TO KOKSTAD AND TURN RIGHT TO R56 PASS CERDAVIWME TO MATATIELE MAIN TAXI RANK OFF AND LOAD. RETURN THE SAME ROUTE TO CARLETONVILLE MAIN TAXI RANK.
- 7.1.1.5. CARLETONVILLE MAIN TAXI RANK (Origin), Butterworth AA (Mnquma Rural) (Destination) -GPWRDM(CALLDTA)0205(10000M3202OR10124665)FROM WEDELA MAIN TAXI RANK LOAD, THROUGH MPONENG MINE TURN LEFT INTO N12 PROCEED TURN RIGHT INTO R500 PASS FOCHVILLE TO PARYS TURN RIGHT INTO BREE STREET INTO R721 VREDEFORD R721 KROONSTAD TURN LEFT INTO N1 PASS VENTERSBURG PASS WINBURG PROCEED TO BLOEMFONTEIN TURN LEFT INTO N6 REDERSBURG TO SMITHFIELD THROUGH ROUXVILLE THROUGH ALIWAL NORTH THROUGH JAMES TOWN THROUGH QUEENSTOWN, TURN RIGHT TO COFIMVABA, PASS TSOMO, MQANDULI, TURN LEFT TO BUTTERWORTH MAIN TAXI RANK OFF LOAD AND LOAD. RETURN BACK SAME ROUTE REVERSED ROUTES THROUGH TOWNS AND CITIES AND ROUTE PER AGREEMENT.
- 7.1.1.6. CARLETONVILLE MAIN TAXI RANK (Origin), King Williams Town NU (Amahlati Rural) (Destination) -GPWRDM(CALLDTA)0209(10000M3204KM10124666)FROM WEDELA MAIN TAXI RANK LOAD, THROUGH MPONENG MINE TURN LEFT INTO N12 PROCEED TURN RIGHT INTO R500 PASS FOCHVILLE TO PARYS TURN RIGHT INTO BREE STREET INTO R721 VREDEFORD R721 KROONSTAD TURN LEFT INTO N1 PASS VENTERSBURG PASS WINBURG PROCEED TO BLOEMFONTEIN TURN LEFT INTO N6 REDERSBURG TO SMITHFIELD THROUGH ROUXVILLE THROUGH ALIWAL NORTH THROUGH JAMES TOWN THROUGH QUEENSTOWN DROP OFF PROCEED TO CATHCAT TO STURTERUHM AND TURN LEFT INTO R346 PROCEED TO KING WILLIAMS TOWN ENTER KING WILLIAMS TOWN MAIN TAXI RANK DROP OFF AND LOAD,

RETURN BACK THE SAME ROUTE.

7.1.1.7. CARLETONVILLE MAIN TAXI RANK (Origin), Umtata Main Rank (Destination) -GPWRDM(CALLDTA)0207(10000M30014B10124667)FROM WEDELA MAIN TAXI RANK LOAD, TURN LEFT INTO BLYVOOR ROAD TURN RIGHT INTO N12 HIGH WAY TO POTCHESTROOM TURN LEFT INTO R501 TO VILJOENSKROON TURN RIGHT INTO R59 AND PROCEED TO BOTHAVILLE, TURN RIGHT INTO R30 VIA

BOTHAVILLE, ELANDSRIDGE, ODENDAAL, WELKOM, THENUISSEN, BRANDFORT INTO N1 HIGHWAY IN BLOEMFONTEIN TURN LEFT INTO CHURCH STREET, TURN RIGHT INTO N6, PASS REDDERSBURG, SMITHFIELD, ROUXVILLE DROP OFF, ALIWAL NORTH DROP OFF, JAMESTOWN, QUEENSTOWN, TURN LEFT INTO R61, PASS QAMATA, COFIMVABA DROP OFF AND LOAD, TSOMO DROP AND LOAD, NGQAMAKWE DROP AND LOAD INTO N2 HIGH WAY THROUGH BUTTERWORTH DROP AND LOAD, IDUTYWA DROP AND LOAD, QUNU TO UMTATA MAIN TAXI RANK

ALTERNATIVELY ALIWAL NORTH TURN LEFT INTO R58 PASS LADY GREY PASS AND DROP OFF AT BARKLEY EAST AND PROCEED TO ELLIOT DROP OFF TURN RIGHT INTO R56 TURN LEFT INTO CALA ROAD TURN LEFT INTO ENGCOBO DRO OFF TURN LEFT INTO R61 THROUGH ENGCOBO PROCEED TO UMTATA MAIN TAXI RANK DROP OFF AND LOAD, RETURN BACK THE SAME ROUTE.

7.1.1.8. CARLETONVILLE MAIN TAXI RANK (Origin), Ventersdorp Main Rank (Destination) -GPWRDM(CALLDTA)0212(10000M60011M10124668)FROM CARLTONVILLE TAXI RANK LOAD, PROCEED STRAIGHT TO ONYX DRIVE, TURN LEFT TO ANNAN ROAD AND ENTER R501 TO POTCHEFSTROOM R0.

STRAIGHT TO ONYX DRIVE, TURN LEFT TO ANNAN ROAD AND ENTER R501 TO POTCHEFSTROOM ROAD. TURN RIGHT AND CROSS THE RAILWAY LINE THROUGH WELVERDIEN TO R30 ROAD PROCEEDING TO KLERKSKRAAL. AT THE T-JUNCTION, TURN LEFT TO R47 TO VENTERSDORP AND TURN RIGHT TO DE LANGE STREET, PROCEED STRAIGHT INTO VENTERSDORP TAXI RANK OFF LOAD AND LOAD AND RETURN BACK THE SAME ROUTE

- 7.1.1.9. CARLETONVILLE MAIN TAXI RANK (Origin), Umzimkhulu Taxi Rank (Destination) -GPWRDM(CALLDTA)0225(10000M20012T10124674)FROM CARLETONVILLE MAIN TAXI RANK LOAD, TURN LEFT INTO BLYVOOR ROAD PROCEED TURN LEFT INTO N12 PROCEED INTO N3 PASS VILLIERS TURN LEFT PASS HARRISMITH PASS VAN REENEN PASS ESCORT PASS MOOI RIVER PASS HOWICK PROCEED TO PIETERMARITZBURG INTO R56 TO UMZIMKHULU DROP OFF AND LOAD. AND BACK WITH R56 PROCEED TO IXOPO ENTER R612 THROUGH NYBROOK ENTER R617 TO BULWER AND BACK THE SAME ROUTE.
- 7.1.1.1 CARLETONVILLE MAIN TAXI RANK (Origin), Mount Frere (Destination) -GPEMM(CALLDTA)0201(10000M3100O310124675)FROM CARLETONVILLE TAXI RANK LOAD, TURN RIGHT TO ANNAN ROAD AND PROCEED STRAIGHT INTO R500 PROCEED STRAIGHT AND PASS FOCHVILLE, TURN LEFT TO SEBOKENG ROAD UNTIL T-JUNTION, TURN RIGHT TO VANDEBIJL ROAD PROCEED TO FOUR WAY STOP AND TURN LEFT TO R54, PROCEED PASS VILIERS, TURN RIGHT TO N3, PROCEED PASS WADEN, HARRYSMITH, MOUNTROSE, ESCORT, MOOI RIVER TO HARWICK, TURN LEFT AT T-JUNTION , TURN RIGHT TO R617, PASS BULWER, UNDERBURG, SWARTBERG TO KOKSTAD, PROCEED STRAIGHT TO N2, PASS MOUNT AYLIEFF, NTABANKULU TO MOUNT FRERE TAXI RANK OFF LOAD AND LOAD. RETURN BACK THE SAME ROUTE TO CARLETONVILLE MAIN TAXI RANK.
- 7.1.1.1 CARLETONVILLE MAIN TAXI RANK (Origin), Lusikisiki Taxi Rank (Destination) -GPWRDM(CALLDTA)0206(10000M3001EN10124676)FROM CARLTONVILLE TAXI RANK LOAD, TURN RIGHT TO ANNAN ROAD AND PROCEED TO R500 PROCEED PASS FOCHVILLE, TURN LEFT TO SEBOKENG ROAD UNTIL T-JUNTION AND TURN RIGHT TO VANDEBIJL ROAD PROCEED TO FOUR WAY STOP AND TURN LEFT TO R54, PROCEED PASS VILIERS, TURN RIGHT TO N3, PROCEED PASS WADEN, HARRYSMITH, MOUNTROSE, ESCORT,MOOI RIVER TO HARWICK, TO PETERMARITZBURG, PROCEED TO SISULU STREET, TURN RIGHT TO R56 PASS RICHMOND, IXOPO, UMZIMKHULU, KORKSTAD PROCEED TO N2 AND TURN LEFT TO MAKUSHINI PROCEED INTO R61 TO BIZANA PASS FLAGSTAFF, PROCEED TO LUSIKISIKI OFF LOAD AND LOAD RANK. RETURN BACK THE SAME ROUTE.
- 7.1.1.1 CARLETONVILLE MAIN TAXI RANK (Origin), Maseru Bridge Taxi Rank(Ladybrand) (Destination) -GPWRDM(CALLDTA)0208(10000M7000VD10124784)FROM CARLETONVILLE MAIN TAXI RANK LOAD, TURN RIGHT INTO OXYN DRIVE, TURN RIGHT INTO ANNAN STREET, PROCEED AND JOIN R500, PROCEED STRAIGHT AND TURN LEFT INTO R50, PROCEED STRAIGHT AND TURN RIGHT INTO R553 PROCEED AND TURN LEFT INTO R57 TO HEILBRON, TURN LEFT INTO LANGMARK STREET, PROCEED STRAIGHT AND JOIN R57, TURN RIGHT INTO R707, PROCEED AND PASS LENDELY,ARLINGTON, PROCEED AND TURN RIGHT INTO N5, PASS THROUGH SENEKAL AND DROP OFF, PROCEED AND TURN LEFT INTO R707, PROCEED TO MAQUARD, PROCEED AND TURN LEFT INTO R708 TO CLOCOLAN, TURN RIGHT INTO R26, PROCEED TO LADYBRAND, TURN LEFT INTO N8 PROCEED STRAIGHT INTO MASERU BORDER POST TAXI RANK DROP OFF AND LOAD.

RETURN BACK SAME ROUTE TO CARLETONVILLE

MAIN TAXI RANK.

 AOGPGP0121543 2) CJ TSHABALALA 5505225274086 9 4) not available New OL 	 3) 4557 NKOSANA STR, KHUTSONG, CARLTONVILLE, 2499 CARLETONVILLE LOCAL AND LONG DISTANCE TAXI ASSOCIATION 5) 1 x 15 (Seating)
6)	Gazette Number: GPGWR274(NEW APPLICATIONS) (03 Apr 2017)
	1

(~~*·*...,

7.1.) Proposed List of Routes

7.1.1.) Minibus taxi-type service

- 7.1.1.1. CARLETONVILLE MAIN TAXI RANK (Origin), Lusikisiki Taxi Rank (Destination) -
 - GPWRDM(CALLDTA)0206(10000M3001EN10124676)FROM CARLTONVILLE TAXI RANK LOAD, TURN RIGHT TO ANNAN ROAD AND PROCEED TO R500 PROCEED PASS FOCHVILLE, TURN LEFT TO SEBOKENG ROAD UNTIL T-JUNTION AND TURN RIGHT TO VANDEBIJL ROAD PROCEED TO FOUR WAY STOP AND TURN LEFT TO R54, PROCEED PASS VILIERS, TURN RIGHT TO N3, PROCEED PASS WADEN, HARRYSMITH, MOUNTROSE, ESCORT, MOOI RIVER TO HARWICK, TO PETERMARITZBURG, PROCEED TO SISULU STREET, TURN RIGHT TO R56 PASS RICHMOND, IXOPO, UMZIMKHULU, KORKSTAD PROCEED TO N2 AND TURN LEFT TO MAKUSHINI PROCEED INTO R61 TO BIZANA PASS FLAGSTAFF, PROCEED TO LUSIKISIKI OFF LOAD AND LOAD RANK. RETURN BACK THE SAME ROUTE.
- 7.1.1.2. CARLETONVILLE MAIN TAXI RANK (Origin), Maseru Bridge Taxi Rank(Ladybrand) (Destination) -GPWRDM(CALLDTA)0208(10000M7000VD10124784)FROM CARLETONVILLE MAIN TAXI RANK LOAD, TURN RIGHT INTO OXYN DRIVE, TURN RIGHT INTO ANNAN STREET, PROCEED AND JOIN R500, PROCEED STRAIGHT AND TURN LEFT INTO R50, PROCEED STRAIGHT AND TURN RIGHT INTO R553 PROCEED AND TURN LEFT INTO R57 TO HEILBRON, TURN LEFT INTO LANGMARK STREET, PROCEED STRAIGHT AND JOIN R57, TURN RIGHT INTO R707, PROCEED AND PASS LENDELY, ARLINGTON, PROCEED AND TURN RIGHT INTO N5, PASS THROUGH SENEKAL AND DROP OFF, PROCEED AND TURN LEFT INTO R707, PROCEED TO MAQUARD, PROCEED AND TURN LEFT INTO R708 TO CLOCOLAN, TURN RIGHT INTO R26, PROCEED TO LADYBRAND, TURN LEFT INTO N8 PROCEED STRAIGHT INTO MASERU BORDER POST TAXI RANK DROP OFF AND LOAD.

RETURN BACK SAME ROUTE TO CARLETONVILLE

MAIN TAXI RANK.

- 7.1.1.3. CARLETONVILLE MAIN TAXI RANK (Origin), Umzimkhulu Taxi Rank (Destination) -GPWRDM(CALLDTA)0225(10000M20012T10124674)FROM CARLETONVILLE MAIN TAXI RANK LOAD, TURN LEFT INTO BLYVOOR ROAD PROCEED TURN LEFT INTO N12 PROCEED INTO N3 PASS VILLIERS TURN LEFT PASS HARRISMITH PASS VAN REENEN PASS ESCORT PASS MOOI RIVER PASS HOWICK PROCEED TO PIETERMARITZBURG INTO R56 TO UMZIMKHULU DROP OFF AND LOAD. AND BACK WITH R56 PROCEED TO IXOPO ENTER R612 THROUGH NYBROOK ENTER R617 TO BULWER AND BACK THE SAME ROUTE.
- 7.1.1.4. CARLETONVILLE MAIN TAXI RANK (Origin), Mount Frere (Destination) -GPEMM(CALLDTA)0201(10000M3100O310124675)FROM CARLETONVILLE TAXI RANK LOAD,TURN RIGHT TO ANNAN ROAD AND PROCEED STRAIGHT INTO R500 PROCEED STRAIGHT AND PASS FOCHVILLE, TURN LEFT TO SEBOKENG ROAD UNTIL T-JUNTION, TURN RIGHT TO VANDEBIJL ROAD PROCEED TO FOUR WAY STOP AND TURN LEFT TO R54, PROCEED PASS VILIERS, TURN RIGHT TO N3, PROCEED PASS WADEN, HARRYSMITH, MOUNTROSE, ESCORT,MOOI RIVER TO HARWICK,TURN LEFT AT T-JUNTION ,TURN RIGHT TO R617, PASS BULWER,UNDERBURG, SWARTBERG TO KOKSTAD, PROCEED STRAIGHT TO N2, PASS MOUNT AYLIEFF,NTABANKULU TO MOUNT FRERE TAXI RANK OFF LOAD AND LOAD. RETURN BACK THE SAME ROUTE TO CARLETONVILLE MAIN TAXI RANK.
- 7.1.1.5. CARLETONVILLE MAIN TAXI RANK (Origin), WESTERN DEEP MINE SHAFT 2,3,9 MINES (Destination) -GPWRDMCALLDTA0203(10000M1001IG00050843)CARLETONVILLE MAIN TAXI RANK, LOAD, TURN LEFT INTO OSMIUM STREET, TURN RIGHT INTO ANNAN ROAD, PROCEED TO CALTON JONES, OFFLOAD AND LOAD, PROCEED 007, OFFLOAD AND LOAD,PROCEED TO R500 TO LESLEY WILLIAM, OFFLOAD AND PICK UP, TURN RIGHT INTO WESTERN DEPP LEVEL BOOM GATE, PROCEED TO MINE SHAFTS 2,3,9 TAXI RANK, DROP OFF AND LOAD, RETURN THE SAME USING ROUTE
- 7.1.1.6. CARLETONVILLE MAIN TAXI RANK (Origin), ELANDSRAND MINE TEMPORARY TAXI RANK (Destination) -GPWRDMCALLDTA0222(10000M1001IH00050844)FROM CARLTONVILLE MAIN TAXI RANK, LOAD TURN RIGHT INTO OSMIUM STREET, TURN LEFT INTO RADIUM STREET, TURN RIGHT INTO KAOLIN STREET, ENTER DOLLOMITE STREET, PROCEED UNTIL T-JUNX, TURN RIGHT INTO POSCHEFSTROOM ROAD, PROCEED UNTILL BLYFOR MINE, PROCEED UNTIL ELANDRAND MINE BOOM GATE, PROCEED AND ENTER THE ELANDSRAND MINE TAXI RANK, DROP OFF AND LOAD, AND RETURN BACK THE SAME ROUTE.
- 7.1.1.7. KHUTSONG MAIN TAXI RANK (Origin), ELANDSRAND GOLD MINE TAXI RANK (Destination) -GPWRDMCALLDTA0223(1001II1001HC00050845)AFROM KHUTSONG TAXI RANK, LOAD, PROCEED STRAIGHT TO FOURWAY AND TURN LEFT INTO WONDERFONTEIN ROAD. AT THE T-JUNCTION, TURN RIGHT TO R500 ROAD, PROCEED OVER THE HIGH-WAY, PROCEED STRAIGHT TO ADA STREET, STRAIGHT TO CARBON STREET. AT THE ROBOT, TURN RIGHT TO ONYX DRIVE AND TURN LEFT INTO REDIUM STREET, AT T-JUNCTION, TURN RIGHT TO KAOLIN STREET, AT THE FOURWAY STOP TURN INTO DOLOMITE. PROCEED STRAIGHT TO T-JUNCTION, TURN RIGHT INTO POTCH & J-BURG ROAD, PROCEED AND TURN LEFT INTO BLYVOOR ROAD, PROCEED TO ELANDSRAND ROAD AND TURN LEFT TO ELANDSRAND GOLD MINE, DROP OFF AND LOAD, AND RETURN BACK SAME ROUTE TO KHUTSONG TAXI RANK.

7.1.1.8. CARLETONVILLE MAIN TAXI RANK (Origin), Matatiele Taxi Rank (Destination) -GPWRDM(CALLDTA)0202(10000M30012Z10124664)FROM CARLTONVILLE TAXI RANK LOAD,TURN RIGHT TO ANNAN ROAD AND PROCEED TO R500 PROCEED PASS FOCHVILLE, TURN LEFT TO SEBOKENG ROAD UNTIL T-JUNTION AND TURN RIGHT TO VANDEBIJL ROAD PROCEED TO FOUR WAY STOP AND TURN LEFT TO R54, PROCEED PASS VILIERS, TURN RIGHT TO N3, PROCEED PASS WADEN, HARRYSMITH, MOUNTROSE, ESCORT, MOOI RIVER TO HARWICK, TURN LEFT AT T- JUNTION ,TURN RIGHT TO R617, PASS BULWER, UNDERBURG,SWARTBERG TO KOKSTAD AND TURN RIGHT TO R56 PASS CERDAVIWME TO MATATIELE MAIN TAXI RANK OFF AND LOAD. RETURN THE SAME ROUTE TO CARLETONVILLE MAIN TAXI RANK.

7.1.1.9. CARLETONVILLE MAIN TAXI RANK (Origin), Butterworth AA (Mnquma Rural) (Destination) -GPWRDM(CALLDTA)0205(10000M3202OR10124665)FROM WEDELA MAIN TAXI RANK LOAD, THROUGH MPONENG MINE TURN LEFT INTO N12 PROCEED TURN RIGHT INTO R500 PASS FOCHVILLE TO PARYS TURN RIGHT INTO BREE STREET INTO R721 VREDEFORD R721 KROONSTAD TURN LEFT INTO N1 PASS VENTERSBURG PASS WINBURG PROCEED TO BLOEMFONTEIN TURN LEFT INTO N6 REDERSBURG TO SMITHFIELD THROUGH ROUXVILLE THROUGH ALIWAL NORTH THROUGH JAMES TOWN THROUGH QUEENSTOWN, TURN RIGHT TO COFIMVABA, PASS TSOMO, MQANDULI, TURN LEFT TO BUTTERWORTH MAIN TAXI RANK OFF LOAD AND LOAD. RETURN BACK SAME ROUTE REVERSED ROUTES THROUGH TOWNS AND CITIES AND ROUTE PER

RETURN BACK SAME ROUTE REVERSED ROUTES THROUGH TOWNS AND CITIES AND ROUTE PER AGREEMENT.

7.1.1.1 CARLETONVILLE MAIN TAXI RANK (Origin), King Williams Town NU (Amahlati Rural) (Destination) -GPWRDM(CALLDTA)0209(10000M3204KM10124666)FROM WEDELA MAIN TAXI RANK LOAD, THROUGH MPONENG MINE TURN LEFT INTO N12 PROCEED TURN RIGHT INTO R500 PASS FOCHVILLE TO PARYS TURN RIGHT INTO BREE STREET INTO R721 VREDEFORD R721 KROONSTAD TURN LEFT INTO N1 PASS VENTERSBURG PASS WINBURG PROCEED TO BLOEMFONTEIN TURN LEFT INTO N6 REDERSBURG TO SMITHFIELD THROUGH ROUXVILLE THROUGH ALIWAL NORTH THROUGH JAMES TOWN THROUGH QUEENSTOWN DROP OFF PROCEED TO CATHCAT TO STURTERUHM AND TURN LEFT INTO R346 PROCEED TO KING WILLIAMS TOWN ENTER KING WILLIAMS TOWN MAIN TAXI RANK DROP OFF AND LOAD,

RETURN BACK THE SAME ROUTE.

7.1.1.) Minibus taxi-type service

7.1.1.1 CARLETONVILLE MAIN TAXI RANK (Origin), Umtata Main Rank (Destination) -GPWRDM(CALLDTA)0207(10000M30014B10124667)FROM WEDELA MAIN TAXI RANK LOAD,TURN LEFT INTO BLYVOOR ROAD TURN RIGHT INTO N12 HIGH WAY TO POTCHESTROOM TURN LEFT INTO R501 TO VILJOENSKROON TURN RIGHT INTO R59 AND PROCEED TO BOTHAVILLE,TURN RIGHT INTO R30 VIA BOTHAVILLE,ELANDSRIDGE,ODENDAAL,WELKOM,THENUISSEN,BRANDFORT INTO N1 HIGHWAY IN BLOEMFONTEIN TURN LEFT INTO CHURCH STREET, TURN RIGHT INTO N6, PASS REDDERSBURG, SMITHFIELD, ROUXVILLE DROP OFF, ALIWAL NORTH DROP OFF,JAMESTOWN,QUEENSTOWN, TURN LEFT INTO R61,PASS QAMATA,COFIMVABA DROP OFF AND LOAD, TSOMO DROP AND LOAD, NGQAMAKWE DROP AND LOAD INTO N2 HIGH WAY THROUGH BUTTERWORTH DROP AND LOAD, IDUTYWA DROP AND LOAD, QUNU TO UMTATA MAIN TAXI RANK

ALTERNATIVELY ALIWAL NORTH TURN LEFT INTO R58 PASS LADY GREY PASS AND DROP OFF AT BARKLEY EAST AND PROCEED TO ELLIOT DROP OFF TURN RIGHT INTO R56 TURN LEFT INTO CALA ROAD TURN LEFT INTO ENGCOBO DRO OFF TURN LEFT INTO R61 THROUGH ENGCOBO PROCEED TO UMTATA MAIN TAXI RANK DROP OFF AND LOAD, RETURN BACK THE SAME ROUTE.

7.1.1.1 CARLETONVILLE MAIN TAXI RANK (Origin), Ventersdorp Main Rank (Destination) -GPWRDM(CALLDTA)0212(10000M60011M10124668)FROM CARLTONVILLE TAXI RANK LOAD, PROCEED STRAIGHT TO ONYX DRIVE, TURN LEFT TO ANNAN ROAD AND ENTER R501 TO POTCHEFSTROOM ROAD. TURN RIGHT AND CROSS THE RAILWAY LINE THROUGH WELVERDIEN TO R30 ROAD PROCEEDING TO KLERKSKRAAL. AT THE T-JUNCTION, TURN LEFT TO R47 TO VENTERSDORP AND TURN RIGHT TO DE LANGE STREET, PROCEED STRAIGHT INTO VENTERSDORP TAXI RANK OFF LOAD AND LOAD AND RETURN BACK THE SAME ROUTE

1) AOGPGP0121546 2) Z MAQINGENI 4702205554089 3	3) KHUTSONG HOSTEL, F2 ROOM 4, CARLTONVILLE, 2499 CARLETONVILLE LOCAL AND LONG DISTANCE TAXI ASSOCIATION	
4) not available New OL6)	5) 1 x 15 (Seating) Gazette Number: GPGWR274(NEW APPLICATIONS) (03 Apr 2017)	
7.1.) Proposed List of Routes		

7.1.1.1. CARLETONVILLE MAIN TAXI RANK (Origin), Lusikisiki Taxi Rank (Destination) -

GPWRDM(CALLDTA)0206(10000M3001EN10124676)FROM CARLTONVILLE TAXI RANK LOAD, TURN RIGHT TO ANNAN ROAD AND PROCEED TO R500 PROCEED PASS FOCHVILLE, TURN LEFT TO SEBOKENG ROAD UNTIL T-JUNTION AND TURN RIGHT TO VANDEBIJL ROAD PROCEED TO FOUR WAY STOP AND TURN LEFT TO R54, PROCEED PASS VILIERS, TURN RIGHT TO N3, PROCEED PASS WADEN, HARRYSMITH, MOUNTROSE, ESCORT,MOOI RIVER TO HARWICK, TO PETERMARITZBURG, PROCEED TO SISULU STREET, TURN RIGHT TO R56 PASS RICHMOND, IXOPO, UMZIMKHULU, KORKSTAD PROCEED TO N2 AND TURN LEFT TO MAKUSHINI PROCEED INTO R61 TO BIZANA PASS FLAGSTAFF, PROCEED TO LUSIKISIKI OFF LOAD AND LOAD RANK. RETURN BACK THE SAME ROUTE.

7.1.1.2. CARLETONVILLE MAIN TAXI RANK (Origin), Maseru Bridge Taxi Rank(Ladybrand) (Destination) -GPWRDM(CALLDTA)0208(10000M7000VD10124784)FROM CARLETONVILLE MAIN TAXI RANK LOAD, TURN RIGHT INTO OXYN DRIVE, TURN RIGHT INTO ANNAN STREET, PROCEED AND JOIN R500, PROCEED STRAIGHT AND TURN LEFT INTO R50, PROCEED STRAIGHT AND TURN RIGHT INTO R553 PROCEED AND TURN LEFT INTO R57 TO HEILBRON, TURN LEFT INTO LANGMARK STREET, PROCEED STRAIGHT AND JOIN R57, TURN RIGHT INTO R707, PROCEED AND PASS LENDELY,ARLINGTON, PROCEED AND TURN RIGHT INTO N5, PASS THROUGH SENEKAL AND DROP OFF, PROCEED AND TURN LEFT INTO R707, PROCEED TO MAQUARD, PROCEED AND TURN LEFT INTO R708 TO CLOCOLAN, TURN RIGHT INTO R26, PROCEED TO LADYBRAND, TURN LEFT INTO N8 PROCEED STRAIGHT INTO MASERU BORDER POST TAXI RANK DROP OFF AND LOAD.

RETURN BACK SAME ROUTE TO CARLETONVILLE

MAIN TAXI RANK.

- 7.1.1.3. CARLETONVILLE MAIN TAXI RANK (Origin), Mount Frere (Destination) -GPEMM(CALLDTA)0201(10000M3100O310124675)FROM CARLETONVILLE TAXI RANK LOAD, TURN RIGHT TO ANNAN ROAD AND PROCEED STRAIGHT INTO R500 PROCEED STRAIGHT AND PASS FOCHVILLE, TURN LEFT TO SEBOKENG ROAD UNTIL T-JUNTION, TURN RIGHT TO VANDEBIJL ROAD PROCEED TO FOUR WAY STOP AND TURN LEFT TO R54, PROCEED PASS VILIERS, TURN RIGHT TO N3, PROCEED PASS WADEN, HARRYSMITH, MOUNTROSE, ESCORT, MOOI RIVER TO HARWICK, TURN LEFT AT T-JUNTION , TURN RIGHT TO R617, PASS BULWER, UNDERBURG, SWARTBERG TO KOKSTAD, PROCEED STRAIGHT TO N2, PASS MOUNT AYLIEFF, NTABANKULU TO MOUNT FRERE TAXI RANK OFF LOAD AND LOAD. RETURN BACK THE SAME ROUTE TO CARLETONVILLE MAIN TAXI RANK.
- 7.1.1.4. CARLETONVILLE MAIN TAXI RANK (Origin), WESTERN DEEP MINE SHAFT 2,3,9 MINES (Destination) -GPWRDMCALLDTA0203(10000M1001IG00050843)CARLETONVILLE MAIN TAXI RANK, LOAD, TURN LEFT INTO OSMIUM STREET, TURN RIGHT INTO ANNAN ROAD, PROCEED TO CALTON JONES, OFFLOAD AND LOAD, PROCEED 007, OFFLOAD AND LOAD,PROCEED TO R500 TO LESLEY WILLIAM, OFFLOAD AND PICK UP, TURN RIGHT INTO WESTERN DEPP LEVEL BOOM GATE, PROCEED TO MINE SHAFTS 2,3,9 TAXI RANK, DROP OFF AND LOAD, RETURN THE SAME USING ROUTE
- 7.1.1.5. CARLETONVILLE MAIN TAXI RANK (Origin), Butterworth AA (Mnquma Rural) (Destination) -GPWRDM(CALLDTA)0205(10000M3202OR10124665)FROM WEDELA MAIN TAXI RANK LOAD, THROUGH MPONENG MINE TURN LEFT INTO N12 PROCEED TURN RIGHT INTO R500 PASS FOCHVILLE TO PARYS TURN RIGHT INTO BREE STREET INTO R721 VREDEFORD R721 KROONSTAD TURN LEFT INTO N1 PASS VENTERSBURG PASS WINBURG PROCEED TO BLOEMFONTEIN TURN LEFT INTO N6 REDERSBURG TO SMITHFIELD THROUGH ROUXVILLE THROUGH ALIWAL NORTH THROUGH JAMES TOWN THROUGH QUEENSTOWN, TURN RIGHT TO COFIMVABA, PASS TSOMO, MQANDULI, TURN LEFT TO BUTTERWORTH MAIN TAXI RANK OFF LOAD AND LOAD. RETURN BACK SAME ROUTE REVERSED ROUTES THROUGH TOWNS AND CITIES AND ROUTE PER AGREEMENT.
- 7.1.1.6. CARLETONVILLE MAIN TAXI RANK (Origin), Umtata Main Rank (Destination) -GPWRDM(CALLDTA)0207(10000M30014B10124667)FROM WEDELA MAIN TAXI RANK LOAD,TURN LEFT INTO BLYVOOR ROAD TURN RIGHT INTO N12 HIGH WAY TO POTCHESTROOM TURN LEFT INTO R501 TO VILJOENSKROON TURN RIGHT INTO R59 AND PROCEED TO BOTHAVILLE,TURN RIGHT INTO R30 VIA BOTHAVILLE,ELANDSRIDGE,ODENDAAL,WELKOM,THENUISSEN,BRANDFORT INTO N1 HIGHWAY IN BLOEMFONTEIN TURN LEFT INTO CHURCH STREET, TURN RIGHT INTO N6, PASS REDDERSBURG, SMITHFIELD, ROUXVILLE DROP OFF, ALIWAL NORTH DROP OFF,JAMESTOWN,QUEENSTOWN, TURN LEFT INTO R61,PASS QAMATA,COFIMVABA DROP OFF AND LOAD, TSOMO DROP AND LOAD, NGQAMAKWE DROP AND LOAD INTO N2 HIGH WAY THROUGH BUTTERWORTH DROP AND LOAD, IDUTYWA DROP AND LOAD, QUNU TO UMTATA MAIN TAXI RANK

ALTERNATIVELY ALIWAL NORTH TURN LEFT INTO R58 PASS LADY GREY PASS AND DROP OFF AT BARKLEY EAST AND PROCEED TO ELLIOT DROP OFF TURN RIGHT INTO R56 TURN LEFT INTO CALA ROAD TURN LEFT INTO ENGCOBO DRO OFF TURN LEFT INTO R61 THROUGH ENGCOBO PROCEED TO UMTATA MAIN TAXI RANK DROP OFF AND LOAD, RETURN BACK THE SAME ROUTE.

- 7.1.1.7. CARLETONVILLE MAIN TAXI RANK (Origin), Umzimkhulu Taxi Rank (Destination) -GPWRDM(CALLDTA)0225(10000M20012T10124674)FROM CARLETONVILLE MAIN TAXI RANK LOAD, TURN LEFT INTO BLYVOOR ROAD PROCEED TURN LEFT INTO N12 PROCEED INTO N3 PASS VILLIERS TURN LEFT PASS HARRISMITH PASS VAN REENEN PASS ESCORT PASS MOOI RIVER PASS HOWICK PROCEED TO PIETERMARITZBURG INTO R56 TO UMZIMKHULU DROP OFF AND LOAD. AND BACK WITH R56 PROCEED TO IXOPO ENTER R612 THROUGH NYBROOK ENTER R617 TO BULWER AND BACK THE SAME ROUTE.
- 7.1.1.8. CARLETONVILLE MAIN TAXI RANK (Origin), Ventersdorp Main Rank (Destination) -GPWRDM(CALLDTA)0212(10000M60011M10124668)FROM CARLTONVILLE TAXI RANK LOAD, PROCEED STRAIGHT TO ONYX DRIVE, TURN LEFT TO ANNAN ROAD AND ENTER R501 TO POTCHEFSTROOM ROAD. TURN RIGHT AND CROSS THE RAILWAY LINE THROUGH WELVERDIEN TO R30 ROAD PROCEEDING TO KLERKSKRAAL. AT THE T-JUNCTION, TURN LEFT TO R47 TO VENTERSDORP AND TURN RIGHT TO DE LANGE STREET PROCEED STRAIGHT INTO VENTERSDORP TAXI RANK OFF LOAD AND LOAD AND RETURN BACK THE SAME ROUTE
- 7.1.1.9. CARLETONVILLE MAIN TAXI RANK (Origin), King Williams Town NU (Amahlati Rural) (Destination) -GPWRDM(CALLDTA)0209(10000M3204KM10124666)FROM WEDELA MAIN TAXI RANK LOAD, THROUGH MPONENG MINE TURN LEFT INTO N12 PROCEED TURN RIGHT INTO R500 PASS FOCHVILLE TO PARYS TURN RIGHT INTO BREE STREET INTO R721 VREDEFORD R721 KROONSTAD TURN LEFT INTO N1 PASS VENTERSBURG PASS WINBURG PROCEED TO BLOEMFONTEIN TURN LEFT INTO N6 REDERSBURG TO SMITHFIELD THROUGH ROUXVILLE THROUGH ALIWAL NORTH THROUGH JAMES TOWN THROUGH QUEENSTOWN DROP OFF PROCEED TO CATHCAT TO STURTERUHM AND TURN LEFT INTO R346 PROCEED TO KING WILLIAMS TOWN ENTER KING WILLIAMS TOWN MAIN TAXI RANK DROP OFF AND LOAD,

RETURN BACK THE SAME ROUTE.

7.1.1.1 CARLETONVILLE MAIN TAXI RANK (Origin), Matatiele Taxi Rank (Destination) -GPWRDM(CALLDTA)0202(10000M30012Z10124664)FROM CARLTONVILLE TAXI RANK LOAD.TURN RIGHT TO ANNAN ROAD AND PROCEED TO R500 PROCEED PASS FOCHVILLE, TURN LEFT TO SEBOKENG ROAD UNTIL T-JUNTION AND TURN RIGHT TO VANDEBIJL ROAD PROCEED TO FOUR WAY STOP AND TURN LEFT TO R54, PROCEED PASS VILIERS, TURN RIGHT TO N3, PROCEED PASS WADEN, HARRYSMITH, MOUNTROSE. ESCORT, MOOI RIVER TO HARWICK, TURN LEFT AT T- JUNTION , TURN RIGHT TO R617, PASS BULWER, UNDERBURG, SWARTBERG TO KOKSTAD AND TURN RIGHT TO R56 PASS CERDAVIWME TO MATATIELE MAIN TAXI RANK OFF AND LOAD.

RETURN THE SAME ROUTE TO CARLETONVILLE MAIN TAXI RANK.

- 7.1.1.1 CARLETONVILLE MAIN TAXI RANK (Origin), ELANDSRAND MINE TEMPORARY TAXI RANK (Destination) -GPWRDMCALLDTA0222(10000M1001IH00050844)FROM CARLTONVILLE MAIN TAXI RANK, LOAD TURN RIGHT INTO OSMIUM STREET, TURN LEFT INTO RADIUM STREET, TURN RIGHT INTO KAOLIN STREET, ENTER DOLLOMITE STREET, PROCEED UNTIL T-JUNX, TURN RIGHT INTO POSCHEFSTROOM ROAD, PROCEED UNTILL BLYFOR MINE, PROCEED UNTIL ELANDRAND MINE BOOM GATE, PROCEED AND ENTER THE ELANDSRAND MINE TAXI RANK, DROP OFF AND LOAD, AND RETURN BACK THE SAME ROUTE.
- 7.1.1.1 KHUTSONG MAIN TAXI RANK (Origin), ELANDSRAND GOLD MINE TAXI RANK (Destination) -GPWRDMCALLDTA0223(1001II)1001HC00050845)AFROM KHUTSONG TAXI RANK, LOAD, PROCEED STRAIGHT TO FOURWAY AND TURN LEFT INTO WONDERFONTEIN ROAD. AT THE T-JUNCTION, TURN RIGHT TO R500 ROAD, PROCEED OVER THE HIGH-WAY, PROCEED STRAIGHT TO ADA STREET, STRAIGHT TO CARBON STREET. AT THE ROBOT, TURN RIGHT TO ONYX DRIVE AND TURN LEFT INTO REDIUM STREET, AT T-JUNCTION, TURN RIGHT TO KAOLIN STREET, AT THE FOURWAY STOP TURN INTO DOLOMITE. PROCEED STRAIGHT TO T-JUNCTION, TURN RIGHT INTO POTCH & J-BURG ROAD, PROCEED AND TURN LEFT INTO BLYVOOR ROAD, PROCEED TO ELANDSRAND ROAD AND TURN LEFT TO ELANDSRAND GOLD MINE, DROP OFF AND LOAD, AND RETURN BACK SAME ROUTE TO KHUTSONG TAXI RANK.

1) AOGPGP01215 4	46 2) Z MAQINGENI 4702205554089	2499 CARLETO	OSTEL, F2 ROOM 4, CARLTONVILLE, DNVILLE LOCAL AND LONG XI ASSOCIATION
4) not available 6)	New OL	5) 1 x 15 (Seating) Gazette Number:) GPGWR274(NEW APPLICATIONS) (03 Apr 2017)

7.1.) Proposed List of Routes

7.1.1.) Minibus taxi-type service

7.1.1.1. CARLETONVILLE MAIN TAXI RANK (Origin), Mount Frere (Destination) -GPEMM(CALLDTA)0201(10000M3100O310124675)FROM CARLETONVILLE TAXI RANK LOAD, TURN RIGHT TO ANNAN ROAD AND PROCEED STRAIGHT INTO R500 PROCEED STRAIGHT AND PASS FOCHVILLE, TURN LEFT TO SEBOKENG ROAD UNTIL T-JUNTION, TURN RIGHT TO VANDEBIJL ROAD PROCEED TO FOUR WAY STOP AND TURN LEFT TO R54, PROCEED PASS VILIERS, TURN RIGHT TO N3, PROCEED PASS WADEN, HARRYSMITH, MOUNTROSE, ESCORT, MOOI RIVER TO HARWICK, TURN LEFT AT T-JUNTION, TURN RIGHT TO R617, PASS BULWER, UNDERBURG, SWARTBERG TO KOKSTAD, PROCEED STRAIGHT TO N2, PASS MOUNT AYLIEFF, NTABANKULU TO MOUNT FRERE TAXI RANK OFF LOAD AND LOAD. RETURN BACK THE SAME ROUTE TO CARLETONVILLE MAIN TAXI RANK.

7.1.1.2. CARLETONVILLE MAIN TAXI RANK (Origin), Maseru Bridge Taxi Rank(Ladybrand) (Destination) -GPWRDM(CALLDTA)0208(10000M7000VD10124784)FROM CARLETONVILLE MAIN TAXI RANK LOAD, TURN RIGHT INTO OXYN DRIVE, TURN RIGHT INTO ANNAN STREET, PROCEED AND JOIN R500, PROCEED STRAIGHT AND TURN LEFT INTO R50, PROCEED STRAIGHT AND TURN RIGHT INTO R553 PROCEED AND TURN LEFT INTO R57 TO HEILBRON, TURN LEFT INTO LANGMARK STREET, PROCEED STRAIGHT AND JOIN R57, TURN RIGHT INTO R707, PROCEED AND PASS LENDELY, ARLINGTON, PROCEED AND TURN RIGHT INTO N5, PASS THROUGH SENEKAL AND DROP OFF, PROCEED AND TURN LEFT INTO R707, PROCEED TO MAQUARD, PROCEED AND TURN LEFT INTO R708 TO CLOCOLAN, TURN RIGHT INTO R26, PROCEED TO LADYBRAND, TURN LEFT INTO N8 PROCEED STRAIGHT INTO MASERU BORDER POST TAXI RANK DROP OFF AND LOAD.

RETURN BACK SAME ROUTE TO CARLETONVILLE

MAIN TAXI RANK.

- 7.1.1.3. CARLETONVILLE MAIN TAXI RANK (Origin), Lusikisiki Taxi Rank (Destination) -GPWRDM(CALLDTA)0206(10000M3001EN10124676)FROM CARLTONVILLE TAXI RANK LOAD, TURN RIGHT TO ANNAN ROAD AND PROCEED TO R500 PROCEED PASS FOCHVILLE, TURN LEFT TO SEBOKENG ROAD UNTIL T-JUNTION AND TURN RIGHT TO VANDEBIJL ROAD PROCEED TO FOUR WAY STOP AND TURN LEFT TO R54, PROCEED PASS VILIERS, TURN RIGHT TO N3, PROCEED PASS WADEN, HARRYSMITH, MOUNTROSE, ESCORT,MOOI RIVER TO HARWICK, TO PETERMARITZBURG, PROCEED TO SISULU STREET, TURN RIGHT TO R56 PASS RICHMOND, IXOPO, UMZIMKHULU, KORKSTAD PROCEED TO N2 AND TURN LEFT TO MAKUSHINI PROCEED INTO R61 TO BIZANA PASS FLAGSTAFF, PROCEED TO LUSIKISIKI OFF LOAD AND LOAD RANK. RETURN BACK THE SAME ROUTE.
- 7.1.1.4. CARLETONVILLE MAIN TAXI RANK (Origin), Ventersdorp Main Rank (Destination) -GPWRDM(CALLDTA)0212(10000M60011M10124668)FROM CARLTONVILLE TAXI RANK LOAD, PROCEED STRAIGHT TO ONYX DRIVE, TURN LEFT TO ANNAN ROAD AND ENTER R501 TO POTCHEFSTROOM ROAD. TURN RIGHT AND CROSS THE RAILWAY LINE THROUGH WELVERDIEN TO R30 ROAD PROCEEDING TO KLERKSKRAAL. AT THE T-JUNCTION, TURN LEFT TO R47 TO VENTERSDORP AND TURN RIGHT TO DE LANGE STREET, PROCEED STRAIGHT INTO VENTERSDORP TAXI RANK OFF LOAD AND LOAD AND RETURN BACK THE SAME ROUTE
- 7.1.1.5. CARLETONVILLE MAIN TAXI RANK (Origin), Umzimkhulu Taxi Rank (Destination) -GPWRDM(CALLDTA)0225(10000M20012T10124674)FROM CARLETONVILLE MAIN TAXI RANK LOAD, TURN LEFT INTO BLYVOOR ROAD PROCEED TURN LEFT INTO N12 PROCEED INTO N3 PASS VILLIERS TURN LEFT PASS HARRISMITH PASS VAN REENEN PASS ESCORT PASS MOOI RIVER PASS HOWICK PROCEED TO PIETERMARITZBURG INTO R56 TO UMZIMKHULU DROP OFF AND LOAD. AND BACK WITH R56 PROCEED TO IXOPO ENTER R612 THROUGH NYBROOK ENTER R617 TO BULWER AND BACK THE SAME ROUTE.
- 7.1.1.6. CARLETONVILLE MAIN TAXI RANK (Origin), King Williams Town NU (Amahlati Rural) (Destination) -GPWRDM(CALLDTA)0209(10000M3204KM10124666)FROM WEDELA MAIN TAXI RANK LOAD, THROUGH MPONENG MINE TURN LEFT INTO N12 PROCEED TURN RIGHT INTO R500 PASS FOCHVILLE TO PARYS TURN RIGHT INTO BREE STREET INTO R721 VREDEFORD R721 KROONSTAD TURN LEFT INTO N1 PASS VENTERSBURG PASS WINBURG PROCEED TO BLOEMFONTEIN TURN LEFT INTO N6 REDERSBURG TO SMITHFIELD THROUGH ROUXVILLE THROUGH ALIWAL NORTH THROUGH JAMES TOWN THROUGH QUEENSTOWN DROP OFF PROCEED TO CATHCAT TO STURTERUHM AND TURN LEFT INTO R346 PROCEED TO KING WILLIAMS TOWN ENTER KING WILLIAMS TOWN MAIN TAXI RANK DROP OFF AND LOAD,

RETURN BACK THE SAME ROUTE.

7.1.1.7. CARLETONVILLE MAIN TAXI RANK (Origin), Umtata Main Rank (Destination) -GPWRDM(CALLDTA)0207(10000M30014B10124667)FROM WEDELA MAIN TAXI RANK LOAD, TURN LEFT INTO BLYVOOR ROAD TURN RIGHT INTO N12 HIGH WAY TO POTCHESTROOM TURN LEFT INTO R501 TO VILJOENSKROON TURN RIGHT INTO R59 AND PROCEED TO BOTHAVILLE, TURN RIGHT INTO R30 VIA BOTHAVILLE, ELANDSRIDGE, ODENDAAL, WELKOM, THENUISSEN, BRANDFORT INTO N1 HIGHWAY IN BLOEMFONTEIN TURN LEFT INTO CHURCH STREET, TURN RIGHT INTO N6, PASS REDDERSBURG, SMITHFIELD, ROUXVILLE DROP OFF, ALIWAL NORTH DROP OFF, JAMESTOWN, QUEENSTOWN, TURN LEFT INTO R61, PASS QAMATA, COFIMVABA DROP OFF AND LOAD, TSOMO DROP AND LOAD, NGQAMAKWE DROP AND LOAD INTO N2 HIGH WAY THROUGH BUTTERWORTH DROP AND LOAD, IDUTYWA DROP AND LOAD, QUNU TO UMTATA MAIN TAXI RANK

ALTERNATIVELY ALIWAL NORTH TURN LEFT INTO R58 PASS LADY GREY PASS AND DROP OFF AT BARKLEY EAST AND PROCEED TO ELLIOT DROP OFF TURN RIGHT INTO R56 TURN LEFT INTO CALA ROAD TURN LEFT

INTO ENGCOBO DRO OFF TURN LEFT INTO R61 THROUGH ENGCOBO PROCEED TO UMTATA MAIN TAXI RANK DROP OFF AND LOAD, RETURN BACK THE SAME ROUTE.

7.1.1.8. CARLETONVILLE MAIN TAXI RANK (Origin), Matatiele Taxi Rank (Destination) -GPWRDM(CALLDTA)0202(10000M30012Z10124664)FROM CARLTONVILLE TAXI RANK LOAD,TURN RIGHT TO ANNAN ROAD AND PROCEED TO R500 PROCEED PASS FOCHVILLE, TURN LEFT TO SEBOKENG ROAD UNTIL T-JUNTION AND TURN RIGHT TO VANDEBIJL ROAD PROCEED TO FOUR WAY STOP AND TURN LEFT TO R54, PROCEED PASS VILIERS, TURN RIGHT TO N3, PROCEED PASS WADEN, HARRYSMITH, MOUNTROSE, ESCORT, MOOI RIVER TO HARWICK, TURN LEFT AT T- JUNTION ,TURN RIGHT TO R617, PASS BULWER, UNDERBURG,SWARTBERG TO KOKSTAD AND TURN RIGHT TO R56 PASS CERDAVIWME TO MATATIELE MAIN TAXI RANK OFF AND LOAD.

RETURN THE SAME ROUTE TO CARLETONVILLE MAIN TAXI RANK.

- 7.1.1.9. CARLETONVILLE MAIN TAXI RANK (Origin), Butterworth AA (Mnquma Rural) (Destination) -GPWRDM(CALLDTA)0205(10000M3202OR10124665)FROM WEDELA MAIN TAXI RANK LOAD, THROUGH MPONENG MINE TURN LEFT INTO N12 PROCEED TURN RIGHT INTO R500 PASS FOCHVILLE TO PARYS TURN RIGHT INTO BREE STREET INTO R721 VREDEFORD R721 KROONSTAD TURN LEFT INTO N1 PASS VENTERSBURG PASS WINBURG PROCEED TO BLOEMFONTEIN TURN LEFT INTO N6 REDERSBURG TO SMITHFIELD THROUGH ROUXVILLE THROUGH ALIWAL NORTH THROUGH JAMES TOWN THROUGH QUEENSTOWN, TURN RIGHT TO COFIMVABA, PASS TSOMO, MQANDULI, TURN LEFT TO BUTTERWORTH MAIN TAXI RANK OFF LOAD AND LOAD. RETURN BACK SAME ROUTE REVERSED ROUTES THROUGH TOWNS AND CITIES AND ROUTE PER AGREEMENT.
- 7.1.1.1 CARLETONVILLE MAIN TAXI RANK (Origin), ELANDSRAND MINE TEMPORARY TAXI RANK (Destination) -GPWRDMCALLDTA0222(10000M1001IH00050844)FROM CARLTONVILLE MAIN TAXI RANK, LOAD TURN RIGHT INTO OSMIUM STREET, TURN LEFT INTO RADIUM STREET, TURN RIGHT INTO KAOLIN STREET, ENTER DOLLOMITE STREET, PROCEED UNTIL T-JUNX, TURN RIGHT INTO POSCHEFSTROOM ROAD, PROCEED UNTILL BLYFOR MINE, PROCEED UNTIL ELANDRAND MINE BOOM GATE, PROCEED AND ENTER THE ELANDSRAND MINE TAXI RANK, DROP OFF AND LOAD, AND RETURN BACK THE SAME ROUTE.
- 7.1.1.1 KHUTSONG MAIN TAXI RANK (Origin), ELANDSRAND GOLD MINE TAXI RANK (Destination) -GPWRDMCALLDTA0223(1001II1001HC00050845)AFROM KHUTSONG TAXI RANK, LOAD, PROCEED STRAIGHT TO FOURWAY AND TURN LEFT INTO WONDERFONTEIN ROAD. AT THE T-JUNCTION, TURN RIGHT TO R500 ROAD, PROCEED OVER THE HIGH-WAY, PROCEED STRAIGHT TO ADA STREET, STRAIGHT TO CARBON STREET. AT THE ROBOT, TURN RIGHT TO ONYX DRIVE AND TURN LEFT INTO REDIUM STREET, AT T-JUNCTION, TURN RIGHT TO KAOLIN STREET, AT THE FOURWAY STOP TURN INTO DOLOMITE. PROCEED STRAIGHT TO T-JUNCTION, TURN RIGHT INTO POTCH & J-BURG ROAD, PROCEED AND TURN LEFT INTO BLYVOOR ROAD, PROCEED TO ELANDSRAND ROAD AND TURN LEFT TO ELANDSRAND GOLD MINE, DROP OFF AND LOAD, AND RETURN BACK SAME ROUTE TO KHUTSONG TAXI RANK.
- 7.1.1.1 CARLETONVILLE MAIN TAXI RANK (Origin), WESTERN DEEP MINE SHAFT 2,3,9 MINES (Destination) -GPWRDMCALLDTA0203(10000M1001IG00050843)CARLETONVILLE MAIN TAXI RANK, LOAD, TURN LEFT INTO OSMIUM STREET, TURN RIGHT INTO ANNAN ROAD, PROCEED TO CALTON JONES, OFFLOAD AND LOAD, PROCEED 007, OFFLOAD AND LOAD,PROCEED TO R500 TO LESLEY WILLIAM, OFFLOAD AND PICK UP, TURN RIGHT INTO WESTERN DEPP LEVEL BOOM GATE, PROCEED TO MINE SHAFTS 2,3,9 TAXI RANK, DROP OFF AND LOAD, RETURN THE SAME USING ROUTE

1) AOGPGP0121546 2) VM JI 7703151253087 5	3) NO 6 SHELTON STREET, CARLETONVILLE, WESTRAND, 2499 CARLETONVILLE LOCAL AND LONG DISTANCE TAXI ASSOCIATION	
4) not available New OL6)	5) 1 x 15 (Seating) Gazette Number: GPGWR274(NEW APPLICATIONS) (03 Apr 2017)	

7.1.) Proposed List of Routes

7.1.1.) Minibus taxi-type service

7.1.1.1. CARLETONVILLE MAIN TAXI RANK (Origin), Maseru Bridge Taxi Rank(Ladybrand) (Destination) -GPWRDM(CALLDTA)0208(10000M7000VD10124784)FROM CARLETONVILLE MAIN TAXI RANK LOAD, TURN RIGHT INTO OXYN DRIVE, TURN RIGHT INTO ANNAN STREET, PROCEED AND JOIN R500, PROCEED STRAIGHT AND TURN LEFT INTO R50, PROCEED STRAIGHT AND TURN RIGHT INTO R553 PROCEED AND TURN LEFT INTO R57 TO HEILBRON, TURN LEFT INTO LANGMARK STREET, PROCEED STRAIGHT AND JOIN R57, TURN RIGHT INTO R707, PROCEED AND PASS LENDELY,ARLINGTON, PROCEED AND TURN RIGHT INTO N5, PASS THROUGH SENEKAL AND DROP OFF, PROCEED AND TURN LEFT INTO R707, PROCEED TO MAQUARD, PROCEED AND TURN LEFT INTO R708 TO CLOCOLAN, TURN RIGHT INTO R26, PROCEED TO LADYBRAND, TURN LEFT INTO N8 PROCEED STRAIGHT INTO MASERU BORDER POST TAXI RANK DROP OFF AND LOAD.

RETURN BACK SAME ROUTE TO CARLETONVILLE

MAIN TAXI RANK.

7.1.1.2. CARLETONVILLE MAIN TAXI RANK (Origin), Matatiele Taxi Rank (Destination) -GPWRDM(CALLDTA)0202(10000M30012Z10124664)FROM CARLTONVILLE TAXI RANK LOAD, TURN RIGHT TO ANNAN ROAD AND PROCEED TO R500 PROCEED PASS FOCHVILLE, TURN LEFT TO SEBOKENG ROAD UNTIL T-JUNTION AND TURN RIGHT TO VANDEBIJL ROAD PROCEED TO FOUR WAY STOP AND TURN LEFT TO R54, PROCEED PASS VILIERS, TURN RIGHT TO N3, PROCEED PASS WADEN, HARRYSMITH, MOUNTROSE, ESCORT, MOOI RIVER TO HARWICK, TURN LEFT AT T- JUNTION ,TURN RIGHT TO R617, PASS BULWER, UNDERBURG,SWARTBERG TO KOKSTAD AND TURN RIGHT TO R56 PASS CERDAVIWME TO MATATIELE MAIN TAXI RANK OFF AND LOAD.

RETURN THE SAME ROUTE TO CARLETONVILLE MAIN TAXI RANK.

- 7.1.1.3. CARLETONVILLE MAIN TAXI RANK (Origin), Butterworth AA (Mnquma Rural) (Destination) -GPWRDM(CALLDTA)0205(10000M3202OR10124665)FROM WEDELA MAIN TAXI RANK LOAD, THROUGH MPONENG MINE TURN LEFT INTO N12 PROCEED TURN RIGHT INTO R500 PASS FOCHVILLE TO PARYS TURN RIGHT INTO BREE STREET INTO R721 VREDEFORD R721 KROONSTAD TURN LEFT INTO N1 PASS VENTERSBURG PASS WINBURG PROCEED TO BLOEMFONTEIN TURN LEFT INTO N6 REDERSBURG TO SMITHFIELD THROUGH ROUXVILLE THROUGH ALIWAL NORTH THROUGH JAMES TOWN THROUGH QUEENSTOWN, TURN RIGHT TO COFIMVABA, PASS TSOMO, MQANDULI, TURN LEFT TO BUTTERWORTH MAIN TAXI RANK OFF LOAD AND LOAD. RETURN BACK SAME ROUTE REVERSED ROUTES THROUGH TOWNS AND CITIES AND ROUTE PER AGREEMENT.
- 7.1.1.4. CARLETONVILLE MAIN TAXI RANK (Origin), WESTERN DEEP MINE SHAFT 2,3,9 MINES (Destination) -GPWRDMCALLDTA0203(10000M1001IG00050843)CARLETONVILLE MAIN TAXI RANK, LOAD, TURN LEFT INTO OSMIUM STREET, TURN RIGHT INTO ANNAN ROAD, PROCEED TO CALTON JONES, OFFLOAD AND LOAD, PROCEED 007, OFFLOAD AND LOAD,PROCEED TO R500 TO LESLEY WILLIAM, OFFLOAD AND PICK UP, TURN RIGHT INTO WESTERN DEPP LEVEL BOOM GATE, PROCEED TO MINE SHAFTS 2,3,9 TAXI RANK, DROP OFF AND LOAD, RETURN THE SAME USING ROUTE
- 7.1.1.5. CARLETONVILLE MAIN TAXI RANK (Origin), ELANDSRAND MINE TEMPORARY TAXI RANK (Destination) -GPWRDMCALLDTA0222(10000M1001IH00050844)FROM CARLTONVILLE MAIN TAXI RANK, LOAD TURN RIGHT INTO OSMIUM STREET, TURN LEFT INTO RADIUM STREET, TURN RIGHT INTO KAOLIN STREET, ENTER DOLLOMITE STREET, PROCEED UNTIL T-JUNX, TURN RIGHT INTO POSCHEFSTROOM ROAD, PROCEED UNTILL BLYFOR MINE, PROCEED UNTIL ELANDRAND MINE BOOM GATE, PROCEED AND ENTER THE ELANDSRAND MINE TAXI RANK, DROP OFF AND LOAD, AND RETURN BACK THE SAME ROUTE.
- 7.1.1.6. KHUTSONG MAIN TAXI RANK (Origin), ELANDSRAND GOLD MINE TAXI RANK (Destination) -GPWRDMCALLDTA0223(1001II1001HC00050845)AFROM KHUTSONG TAXI RANK, LOAD, PROCEED STRAIGHT TO FOURWAY AND TURN LEFT INTO WONDERFONTEIN ROAD. AT THE T-JUNCTION, TURN RIGHT TO R500 ROAD, PROCEED OVER THE HIGH-WAY, PROCEED STRAIGHT TO ADA STREET, STRAIGHT TO CARBON STREET. AT THE ROBOT, TURN RIGHT TO ONYX DRIVE AND TURN LEFT INTO REDIUM STREET, AT T-JUNCTION, TURN RIGHT TO KAOLIN STREET, AT THE FOURWAY STOP TURN INTO DOLOMITE. PROCEED STRAIGHT TO T-JUNCTION, TURN RIGHT INTO POTCH & J-BURG ROAD, PROCEED AND TURN LEFT INTO BLYVOOR ROAD, PROCEED TO ELANDSRAND ROAD AND TURN LEFT TO ELANDSRAND GOLD MINE, DROP OFF AND LOAD, AND RETURN BACK SAME ROUTE TO KHUTSONG TAXI RANK.
- 7.1.1.7. CARLETONVILLE MAIN TAXI RANK (Origin), King Williams Town NU (Amahlati Rural) (Destination) -GPWRDM(CALLDTA)0209(10000M3204KM10124666)FROM WEDELA MAIN TAXI RANK LOAD, THROUGH MPONENG MINE TURN LEFT INTO N12 PROCEED TURN RIGHT INTO R500 PASS FOCHVILLE TO PARYS TURN RIGHT INTO BREE STREET INTO R721 VREDEFORD R721 KROONSTAD TURN LEFT INTO N1 PASS VENTERSBURG PASS WINBURG PROCEED TO BLOEMFONTEIN TURN LEFT INTO N6 REDERSBURG TO SMITHFIELD THROUGH ROUXVILLE THROUGH ALIWAL NORTH THROUGH JAMES TOWN THROUGH QUEENSTOWN DROP OFF PROCEED TO CATHCAT TO STURTERUHM AND TURN LEFT INTO R346 PROCEED TO KING WILLIAMS TOWN ENTER KING WILLIAMS TOWN MAIN TAXI RANK DROP OFF AND LOAD,

RETURN BACK THE SAME ROUTE.

7.1.1.8. CARLETONVILLE MAIN TAXI RANK (Origin), Umtata Main Rank (Destination) -GPWRDM(CALLDTA)0207(10000M30014B10124667)FROM WEDELA MAIN TAXI RANK LOAD, TURN LEFT INTO BLYVOOR ROAD TURN RIGHT INTO N12 HIGH WAY TO POTCHESTROOM TURN LEFT INTO R501 TO

VILJOENSKROON TURN RIGHT INTO R59 AND PROCEED TO BOTHAVILLE. TURN RIGHT INTO R30 VIA BOTHAVILLE, ELANDSRIDGE, ODENDAAL, WELKOM, THENUISSEN, BRANDFORT INTO N1 HIGHWAY IN BLOEMFONTEIN TURN LEFT INTO CHURCH STREET, TURN RIGHT INTO N6, PASS REDDERSBURG, SMITHFIELD, ROUXVILLE DROP OFF, ALIWAL NORTH DROP OFF, JAMESTOWN, QUEENSTOWN, TURN LEFT INTO R61, PASS QAMATA, COFIMVABA DROP OFF AND LOAD, TSOMO DROP AND LOAD, NGQAMAKWE DROP AND LOAD INTO N2 HIGH WAY THROUGH BUTTERWORTH DROP AND LOAD, IDUTYWA DROP AND LOAD, QUNU TO UMTATA MAIN TAXI RANK

ALTERNATIVELY ALIWAL NORTH TURN LEFT INTO R58 PASS LADY GREY PASS AND DROP OFF AT BARKLEY EAST AND PROCEED TO ELLIOT DROP OFF TURN RIGHT INTO R56 TURN LEFT INTO CALA ROAD TURN LEFT INTO ENGCOBO DRO OFF TURN LEFT INTO R61 THROUGH ENGCOBO PROCEED TO UMTATA MAIN TAXI RANK DROP OFF AND LOAD, RETURN BACK THE SAME ROUTE.

7.1.1.9. CARLETONVILLE MAIN TAXI RANK (Origin), Ventersdorp Main Rank (Destination) -GPWRDM(CALLDTA)0212(10000M60011M10124668)FROM CARLTONVILLE TAXI RANK LOAD, PROCEED STRAIGHT TO ONYX DRIVE, TURN LEFT TO ANNAN ROAD AND ENTER R501 TO POTCHEFSTROOM ROAD. TURN RIGHT AND CROSS THE RAILWAY LINE THROUGH WELVERDIEN TO R30 ROAD PROCEEDING TO KLERKSKRAAL. AT THE T-JUNCTION, TURN LEFT TO R47 TO VENTERSDORP AND TURN RIGHT TO DE LANGE STREET, PROCEED STRAIGHT INTO VENTERSDORP TAXI RANK OFF LOAD AND LOAD AND RETURN BACK THE SAME ROUTE

- 7.1.1.1 CARLETONVILLE MAIN TAXI RANK (Origin), Umzimkhulu Taxi Rank (Destination) -GPWRDM(CALLDTA)0225(10000M20012T10124674)FROM CARLETONVILLE MAIN TAXI RANK LOAD, TURN LEFT INTO BLYVOOR ROAD PROCEED TURN LEFT INTO N12 PROCEED INTO N3 PASS VILLIERS TURN LEFT PASS HARRISMITH PASS VAN REENEN PASS ESCORT PASS MOOI RIVER PASS HOWICK PROCEED TO PIETERMARITZBURG INTO R56 TO UMZIMKHULU DROP OFF AND LOAD. AND BACK WITH R56 PROCEED TO IXOPO ENTER R612 THROUGH NYBROOK ENTER R617 TO BULWER AND BACK THE SAME ROUTE.
- 7.1.1.1 CARLETONVILLE MAIN TAXI RANK (Origin), Mount Frere (Destination) -GPEMM(CALLDTA)0201(10000M3100O310124675)FROM CARLETONVILLE TAXI RANK LOAD, TURN RIGHT TO ANNAN ROAD AND PROCEED STRAIGHT INTO R500 PROCEED STRAIGHT AND PASS FOCHVILLE, TURN LEFT TO SEBOKENG ROAD UNTIL T-JUNTION, TURN RIGHT TO VANDEBIJL ROAD PROCEED TO FOUR WAY STOP AND TURN LEFT TO R54, PROCEED PASS VILIERS, TURN RIGHT TO N3, PROCEED PASS WADEN, HARRYSMITH, MOUNTROSE, ESCORT, MOOI RIVER TO HARWICK, TURN LEFT AT T-JUNTION, TURN RIGHT TO R617, PASS BULWER, UNDERBURG, SWARTBERG TO KOKSTAD, PROCEED STRAIGHT TO N2, PASS MOUNT AYLIEFF, NTABANKULU TO MOUNT FRERE TAXI RANK OFF LOAD AND LOAD. RETURN BACK THE SAME ROUTE TO CARLETONVILLE MAIN TAXI RANK.

7.1.1.1 CARLETONVILLE MAIN TAXI RANK (Origin), Lusikisiki Taxi Rank (Destination) -GPWRDM(CALLDTA)0206(10000M3001EN10124676)FROM CARLTONVILLE TAXI RANK LOAD, TURN RIGHT TO ANNAN ROAD AND PROCEED TO R500 PROCEED PASS FOCHVILLE, TURN LEFT TO SEBOKENG ROAD UNTIL T-JUNTION AND TURN RIGHT TO VANDEBIJL ROAD PROCEED TO FOUR WAY STOP AND TURN LEFT TO R54. PROCEED PASS VILIERS, TURN RIGHT TO N3, PROCEED PASS WADEN, HARRYSMITH, MOUNTROSE, ESCORT, MOOI RIVER TO HARWICK, TO PETERMARITZBURG, PROCEED TO SISULU STREET, TURN RIGHT TO R56 PASS RICHMOND, IXOPO, UMZIMKHULU, KORKSTAD PROCEED TO N2 AND TURN LEFT TO MAKUSHINI PROCEED INTO R61 TO BIZANA PASS FLAGSTAFF, PROCEED TO LUSIKISIKI OFF LOAD AND LOAD RANK. RETURN BACK THE SAME ROUTE.

1) AOGPGP0121547 2) RM LEFATA 6710055253080 6

6)

Super Cab Transport Association 5) 1 x 22 (Seating) **GPGWR274(NEW APPLICATIONS)** Gazette Number:

(03 Apr 2017)

3) P.O.BOX1394, WESTONARIA, WESTONARIA, 1780

- 7.1.) Proposed List of Routes
- 7.1.1.) Minibus taxi-type service
- 7.1.1.1. CARLETONVILLE MAIN TAXI RANK (Origin), Maseru Bridge Taxi Rank(Ladybrand) (Destination) -GPWRDM(SCTA)1807(10000M7000VD10153177)FROM ČARLTONVILLE TAXI RANK TURN RIHGT INTO ONYX DRIVE, TURN RIGHT INTO ANNAN ROAD, PROCEED INTO R500 TURN RIHGT INTO BREE STREET AT PARYS. PROCEED AND JOIN R59 TO TO VREEDEFORD AND JOIN VOORTREKER STREET, PROCEED AND JOIN R721 TO KROONSTAD, TURN LEFT INTO N1, OFF RAMP FROM N1 INTO R76 TO STEYNSRUS, PROCEED STRAIHGT AND TURN RIHGT INTO R720, PROCEED AND TURN LEFT INTO R708, PROCEED STRAIHGT AND TURN LEFT IN TO N5. JOIN VOORTREKER STREET IN SENEKAL OFF LOAD, TURN BACK TO N5. PROCEED AND TURN LEFT INTO R707, PROCEED STRAIHGT UNTIL MARQUARD DROP OFF, PROCEED AND TURN LEFT INTO R708 TO CLOCOLAN AND TURN RIHGT INTO EERSTE STRAAT SUID AND PROCEED UNTIL SHELL GARAGE DROP OFF, TURN LEFT TO EESTE STRAAT SUID, TURN RIHGT INTO R708, TURN RIHGT INTO R26, PROCEED STRAIHGT TO

⁴⁾ not available New OI

LADYBRAND AND TURN RIHGT TO JOUBERT STREET, TURN LEFT INTO PIET RETIEF STREET DROP OFF, PROCEED STRAIHGT INTO R26, PROCEED AND TURN LEFT INTO N8, PROCEED STRAIHGT INTO LADYBRAND RSA BORDER TAXI DROP OFF AND LOAD RETURN BACK THE SAME ROUTE TO CARLTONVILLE TAXI RANK.

- 7.1.1.2. WESTONARIA MAIN TAXI RANK (EDWARD STREET) (Origin), Maseru Bridge Taxi Rank(Ladybrand) (Destination) -GPWRDM(SCTA)1803(1001GU7000VD10153235)FROM WESTONARIA ENGEN GARAGE TEMPORARY ALLOCATED TAXI RANK LOAD, PROCEED INTO DA GAMA STREET, TURN LEFT INTO HARLEM STREET, TURN RIHGT INTO VAN RIEBEECK STREET, TURN LEFT INTO NEPTUNUS STREET, TURN RIGHT INTO R28, TURN RIHGT INTO N12, PROCEED STRAIHGT INTO R500,TURN RIHGT INTO BREE STREET AT PARYS, PROCEED AND JOIN R59 TO TO VREEDEFORD AND JOIN VOORTREKER STREET, PROCEED AND JOIN R721 TO KROONSTART, TURN LEFT INTO N1, OFF RAMP FROM N1 INTO R76 TO STEYNSRUS, PROCEED STRAIHGT AND TURN RIHGT INTO R720, PROCEED AND TURN LEFT INTO R708, PROCEED STRAIHGT AND TURN LEFT INTO N5, JOIN VOORTREKER STREET IN SENEKAL OFF LOAD, TURN BACK TO N5, PROCEED AND TURN LEFT INTO R707, PROCEED STRAIHGT UNTIL MARQUARD DROP OFF, PROCEED AND TURN LEFT INTO R708 TO CLOCOLAN AND TURN RIHGT INTO ERSTE STRAAT SUID AND PROCEED UNTIL SHELL GARAGE DROP OFF, TURN LEFT TO EESTE STRAAT SUID, TURN RIHGT INTO R708, TURN RIHGT INTO R26, PROCEED STRAIHGT TO LADYBRAND AND TURN RIHGT TO JOUBERT STREET, TURN LEFT INTO PIET RETIEF STREET DROP OFF, PROCEED STRAIHGT INTO R26, PROCEED AND TURN LEFT INTO R26, PROCEED STRAIHGT NTO LADYBRAND AND TURN RIHGT TO JOUBERT STREET, TURN LEFT INTO N8, PROCEED STRAIHGT INTO LADYBRAND RSA BORDER TAXI DROP OFF AND LOAD RETURN BACK THE SAME ROUTE TO WESTONAREA TAXI RANK.
- 7.1.1.3. CARLETONVILLE MAIN TAXI RANK (Origin), Maseru Bridge Taxi Rank(Ladybrand) (Destination) GPWRDM(SCTA) 1806(10000M7000VD10153239)FROM CARLTONVILLE TAXI RANK TURN RIHGT INTO ONYX DRIVE, TURN RIGHT INTO ANNAN ROAD, PROCEED INTO R500, TURN LEFT INTO N12 AND PROCEED STRAIHGT AND TURN RIHGT INTO R28 TO POORTJIE, PROCEED STRAIGHT AND TURN RIHGT TO N1, PROCEED STRAIGHT AND TURN RIHGT TO N1, PROCEED STRAIHGT AND OFF RAMP TO R57 TO VANDERBIJLPARK, PROCEED TO SASOLBURG, PROCEED TO HEILBRON, TURN LEFT INTO LANDMARK STREET, PROCEED AND JOIN R57 TO PIETRUS STYN, TURN RIHGT TO R707 TO LINDLEY, PROCEED PASS ARLINGTON, PRCOCEED UNTIL T JUNTION AND TURN RIHGT TO N5, PRCOEED STRAIHGT AND JOIN VOORTREKER STREET SENEKAL DROP OFF, TURN BACK AND JOIN N5, TURN RIHGT INTO R70, PROCEED TO ROSENDAL DROP OFF, PROCEED AND TURN RIHGT INTO R26, PROCEED AND TURN LEFT INTO END STREET, PROCEED STRAIHGT INTO FICKSBURG RSA BORDER TAXI RANK DROP OFF AND LOAD, RETURN BACK THE SAME ROUTE TO CARLTONVILLE TAXI RANK.
- 7.1.1.4. WESTONARIA MAIN TAXI RANK (DAVIES STREET) (Origin), Ficksburg NU (Setsoto Rural) (Destination) -GPWRDM(SCTA)18O1(1000VO7204V610153240)FROM WESTONARIA ENGEN GARAGE TEMPORARY ALLOCATED TAXI RANK LOAD, PROCEED INTO DA GAMA STREET, TURN LEFT INTO HARLEM STREET, TURN RIHGT INTO VAN RIEBEECK STREET, TURN LEFT INTO NEPTUNUS STREET, TURN RIGHT INTO R28 TO POORTJIE, PROCEED STRAIHGT INTO R553 GOLDEN HIHGWAY TURN LEFT INTO R28, PROCEED TO VEREENING AND JOIN BOY LOUW ROAD, PROCEED AND JOIN BEACONSFIELD AVENUE, TURN RIGHT INTO UNION STREET. PROCEED AND TURN LEFT INTO R82 PROCEED STRAIGHT UNTIL AT THE FOURWAY STOP TURN LEFT INTO R57 PROCEED STRAIGHT AND TURN LEFT INTO LANGMARK STREET, PROCEED STRAIGHT ALONG R57 TO PETRUS STYEN, PROCEED STRAIGHT ON R57, TURN RIHGT AT FOURWAY STOP INTO R26, PROCEED STRAIGHT TO BETHLEHEM AND JOIN HOSPITAL ROAD, PROCEED AND JOIN EEUFEES STREET, TURN RIGHT INTO KERK STREET, TURN RIGHT INTO CAMBRIDGE STREET TEMPORARY ALLOCATED TAXI RANK IN BETHTLEM DROP OFF, PROCEED ON CAMBRIDGE AND JOIN R26 PROCEED STRAIGHT AND TURN LEFT INTO RIETZ STREET, PROCEED AND JOIN ROBERTSONS STREET PROCEED STRAIGHT INTO ROBERTONS STREET TEMPORARY ALLOCATED TAXI RANK IN FOURIESBURG DROP OFF, TURN RIGHT INTO DE-LA HAPPER STREET PROCEED STRAIGHT UNTIL FOURWAYS AND JOIN CALEDONSPOORT ROAD PROCEED INTO CALEDONSPOORT RSA BORDER TEMPORARY ALLOCATED TAXI RANK DROP OFF AND LOAD, RETURN BACK THE SAME ROUTE TO WESTONARIA TAXI RANK.
- 7.1.1.5. WESTONARIA MAIN TAXI RANK (DAVIES STREET) (Origin), Maseru Bridge Taxi Rank(Ladybrand) (Destination) -GPWRDM(SCTA)1804(1000V07000VD10153242)FROM WESTONARIA ENGEN GARAGE TEMPORARY ALLOCATED TAXI RANK LOAD, PROCEED INTO DA GAMA STREET TURN LEFT INTO HARLEM STREET TURN RIGHT INTO VAN RIEBEECK STREET AT THE CIRCLE TURN LEFT INTO NEPTUNUS STREET TURN RIGHT INTO R28 TO POORTJIE, PROCEED STRAIGHT UPTO R553 GOLDEN HIGHWAY. TURN RIHGT AT THE FOURWAY STOP, PROCEED STRAIGHT ON R553 GOLDEN HIGHWAY, AT THE FOURWAYS STOP TURN LEFT INTO R28 PROCEED STRAIGHT AND TURN RIGHT INTO MAREKA STREET TURN RIGHT INTO PULA GARAGE DROP OFF AND LOAD, RETURN BACK TO R28 (BOY LOUW ROAD) PROCEED AND JOIN BEACONSFIELD AVENUE, TURN RIGHT INTO UNION STREET, TURN LEFT INTO UNION STREET PROCEED AND TURN LEFT INTO R82 PROCEED STRAIGHT UNTIL AT THE FOURWAY STOP TURN LEFT INTO R57 PROCEED STRAIGHT AND TURN LEFT INTO LANGMARK STREET DROP OFF AND LOAD AT HEILBRON TAXI RANK, RETURN BACK INTO LANGMARK STREET PROCEED AND JOIN R57 PROCEED STRAIGHT ALONG R57 AT PETRUS STYEN DROP OFF AND LOAD, PROCEED STRAIGHT ON R57, TEMPORARY ALLOCATED TAXI RANK, PROCEED AND JOIN VILJOEN STREET, TURN LEFT INTO R26, PROCEED STRAIGHT AND JOIN HOSPITAL ROAD, PROCEED AND JOIN EEUFEES STREET, TURN RIGHT INTO KERK STREET, TURN RIGHT INTO CAMBRIDGE STREET TEMPORARY ALLOCATED TAXI RANK IN BETHTLEM DROP OFF AND LOAD, PROCEED ON CAMBRIDGE AND JOIN R26 PROCEED

STRAIGHT AND TURN LEFT INTO RIETZ STREET, PROCEED AND JOIN ROBERTSONS STREET PROCEED STRAIGHT INTO ROBERTONS STREET TEMPORARY ALLOCATED TAXI RANK IN FOURIESBURG DROP OFF AND LOAD, TURN RIGHT INTO DE-LA HAPPER STREET PROCEED STRAIGHT UNTIL FOURWAYS AND JOIN CALEDONSPOORT ROAD PROCEED INTO CALEDONSPOORT RSA BORDER TEMPORARY ALLOCATED TAXI RANK DROP OFF AND LOAD. RETURN BACK THE SAME ROUTE UNTIL BETHLEM CAMBRIDGE STREET TEMPORARY ALLOCATED TAXI RANK, TURN RIGHT INTO COMMISSIONER STREET, RETURN BACK THE SAME ROUTE TO WESTONARIA TAXI RANK.

7.1.1.6. WESTONARIA MAIN TAXI RANK (DAVIES STREET) (Origin), Ficksburg Bridge Taxi Rank(Ficksburg) (Destination) -GPWRDM(SCTA)1802(1000V07000RB10153253)FROM WESTONARIA ENGEN GARAGE TEMPORARY ALLOCATED TAXI RANK LOAD, PROCEED INTO DA GAMA STREET, TURN LEFT INTO HARLEM STREET, TURN RIHGT INTO VAN RIEBEECK STREET, TURN LEFT INTO NEPTUNUS STREET, TURN RIGHT INTO R28 TO POORTJIE, PROCEED STRAIHGT INTO R553 GOLDEN HIHGWAY TURN LEFT INTO R28, PROCEED TO VEREENING AND JOIN BOY LOUW ROAD, PROCEED AND JOIN BEACONSFIELD AVENUE, TURN RIGHT INTO UNION STREET. PROCEED AND TURN LEFT INTO R82 PROCEED STRAIGHT UNTIL AT THE FOURWAY STOP TURN LEFT INTO R57 PROCEED STRAIGHT AND TURN LEFT INTO LANGMARK STREET IN HEILBRON, PROCEED STRAIGHT ALONG R57 TO PETRUS STYEN, TURN RIHGT TO R707 TO LINDLEY, PROCEED PASS ARLINGTON, PROCEED UNTIL T JUNTION AND TURN RIHGT TO N5, PROEED STRAIGHT AND JOIN VOORTREKER STREET SENEKAL DROP OFF, TURN BACK AND JOIN N5, TURN RIHGT INTO R70, PROCEED TO ROSENDAL DROP OFF, PROCEED AND TURN RIHGT INTO R26, PROCEED AND TURN LEFT INTO END STREET, PROCEED STRAIHGT INTO FICKSBURG BORDER TAXI RANK DROP OFF AND RETURN BACK THE SAME ROUTE TO WESTONARIA ENGEN GARAGE TEMPORARY ALLOCATED TAXI RANK.

1) AOGPGP012154 9	7 2) RM LEFATA 6710055253080	 P.O.BOX1394, WESTONARIA, WESTONARIA, 1780 Super Cab Transport Association 	
not available	New OL	5) 1 x 22 (Seating)	
6)		Gazette Number: GPGWR274(NEW APPLICATIONS) (03 Apr 2017)	

7.1.) Proposed List of Routes

7.1.1.) Minibus taxi-type service

- 7.1.1.1. WESTONARIA MAIN TAXI RANK (DAVIES STREET) (Origin), Ficksburg Bridge Taxi Rank(Ficksburg) (Destination) -GPWRDM(SCTA)1802(1000V07000RB10153253)FROM WESTONARIA ENGEN GARAGE TEMPORARY ALLOCATED TAXI RANK LOAD, PROCEED INTO DA GAMA STREET, TURN LEFT INTO HARLEM STREET, TURN RIHGT INTO VAN RIEBEECK STREET, TURN LEFT INTO NEPTUNUS STREET, TURN RIGHT INTO R28 TO POORTJIE, PROCEED STRAIHGT INTO R553 GOLDEN HIHGWAY TURN LEFT INTO R28, PROCEED TO VEREENING AND JOIN BOY LOUW ROAD, PROCEED AND JOIN BEACONSFIELD AVENUE, TURN RIGHT INTO UNION STREET. PROCEED AND TURN LEFT INTO R82 PROCEED STRAIGHT UNTIL AT THE FOURWAY STOP TURN LEFT INTO R57 PROCEED STRAIGHT AND TURN LEFT INTO LANGMARK STREET IN HEILBRON, PROCEED STRAIGHT ALONG R57 TO PETRUS STYEN, TURN RIHGT TO R70 TO LINDLEY, PROCEED PASS ARLINGTON, PROCEED UNTIL T JUNTION AND TURN RIHGT TO N5, PROEED STRAIHGT AND JOIN VOORTREKER STREET SENEKAL DROP OFF, TURN BACK AND JOIN N5, TURN RIHGT INTO R70, PROCEED TO ROSENDAL DROP OFF, PROCEED AND TURN RIHGT INTO R26, PROCEED AND TURN LEFT INTO END STREET, PROCEED STRAIHGT INTO FICKSBURG BORDER TAXI RANK DROP OFF AND RETURN BACK THE SAME ROUTE TO WESTONARIA ENGEN GARAGE TEMPORARY ALLOCATED TAXI RANK.
- 7.1.1.2. CARLETONVILLE MAIN TAXI RANK (Origin), Maseru Bridge Taxi Rank(Ladybrand) (Destination) -GPWRDM(SCTA)1807(10000M7000VD10153177)FROM CARLTONVILLE TAXI RANK TURN RIHGT INTO ONYX DRIVE, TURN RIGHT INTO ANNAN ROAD, PROCEED INTO R500 TURN RIHGT INTO BREE STREET AT PARYS, PROCEED AND JOIN R59 TO TO VREEDEFORD AND JOIN VOORTREKER STREET, PROCEED AND JOIN R721 TO KROONSTAD, TURN LEFT INTO N1, OFF RAMP FROM N1 INTO R76 TO STEYNSRUS, PROCEED STRAIHGT AND TURN RIHGT INTO R720, PROCEED AND TURN LEFT INTO R708, PROCEED STRAIHGT AND TURN LEFT IN TO N5, JOIN VOORTREKER STREET IN SENEKAL OFF LOAD, TURN BACK TO N5, PROCEED AND TURN LEFT INTO R707, PROCEED STRAIHGT UNTIL MARQUARD DROP OFF, PROCEED AND TURN LEFT INTO R708 TO CLOCOLAN AND TURN RIHGT INTO EERSTE STRAAT SUID AND PROCEED UNTIL SHELL GARAGE DROP OFF, TURN LEFT TO EESTE STRAAT SUID, TURN RIHGT INTO R708, TURN RIHGT INTO R26, PROCEED STRAIHGT TO LADYBRAND AND TURN RIHGT TO JOUBERT STREET, TURN LEFT INTO R26, PROCEED STRAIHGT TO LADYBRAND AND TURN RIHGT TO JOUBERT STREET, TURN LEFT INTO PIET RETIEF STREET DROP OFF, PROCEED STRAIHGT INTO R26, PROCEED AND TURN LEFT INTO N8, PROCEED STRAIHGT INTO LADYBRAND RSA BORDER TAXI DROP OFF AND LOAD RETURN BACK THE SAME ROUTE TO CARLTONVILLE TAXI RANK.
- 7.1.1.3. WESTONARIA MAIN TAXI RANK (DAVIES STREET) (Origin), Ficksburg NU (Setsoto Rural) (Destination) -GPWRDM(SCTA)1801(1000V07204V610153240)FROM WESTONARIA ENGEN GARAGE TEMPORARY ALLOCATED TAXI RANK LOAD, PROCEED INTO DA GAMA STREET, TURN LEFT INTO HARLEM STREET, TURN RIHGT INTO VAN RIEBEECK STREET, TURN LEFT INTO NEPTUNUS STREET, TURN RIGHT INTO R28 TO

POORTJIE, PROCEED STRAIHGT INTO R553 GOLDEN HIHGWAY TURN LEFT INTO R28, PROCEED TO VEREENING AND JOIN BOY LOUW ROAD, PROCEED AND JOIN BEACONSFIELD AVENUE, TURN RIGHT INTO UNION STREET. PROCEED AND TURN LEFT INTO R82 PROCEED STRAIGHT UNTIL AT THE FOURWAY STOP TURN LEFT INTO R57 PROCEED STRAIGHT AND TURN LEFT INTO LANGMARK STREET, PROCEED STRAIGHT ALONG R57 TO PETRUS STYEN, PROCEED STRAIGHT ON R57, TURN RIHGT AT FOURWAY STOP INTO R26, PROCEED STRAIGHT TO BETHLEHEM AND JOIN HOSPITAL ROAD, PROCEED AND JOIN EEUFEES STREET, TURN RIGHT INTO KERK STREET, TURN RIGHT INTO CAMBRIDGE STREET TEMPORARY ALLOCATED TAXI RANK IN BETHTLEM DROP OFF, PROCEED ON CAMBRIDGE AND JOIN R26 PROCEED STRAIGHT AND TURN LEFT INTO RIETZ STREET, PROCEED AND JOIN ROBERTSONS STREET PROCEED STRAIGHT INTO ROBERTONS STREET TEMPORARY ALLOCATED TAXI RANK IN FOURIESBURG DROP OFF, TURN RIGHT INTO DE-LA HAPPER STREET PROCEED STRAIGHT UNTIL FOURWAYS AND JOIN CALEDONSPOORT ROAD PROCEED INTO CALEDONSPOORT RSA BORDER TEMPORARY ALLOCATED TAXI RANK DROP OFF AND LOAD, RETURN BACK THE SAME ROUTE TO WESTONARIA TAXI RANK.

- 7.1.1.4. WESTONARIA MAIN TAXI RANK (DAVIES STREET) (Origin), Maseru Bridge Taxi Rank(Ladybrand) (Destination) -GPWRDM(SCTA)1804(1000V07000VD10153242)FROM WESTONARIA ENGEN GARAGE TEMPORARY ALLOCATED TAXI RANK LOAD, PROCEED INTO DA GAMA STREET TURN LEFT INTO HARLEM STREET TURN RIGHT INTO VAN RIEBEECK STREET AT THE CIRCLE TURN LEFT INTO NEPTUNUS STREET TURN RIGHT INTO R28 TO POORTJIE, , PROCEED STRAIGHT UPTO R553 GOLDEN HIGHWAY. TURN RIHGT AT THE FOURWAY STOP, PROCEED STRAIGHT ON R553 GOLDEN HIGHWAY, AT THE FOURWAYS STOP TURN LEFT INTO R28 PROCEED STRAIGHT AND TURN RIGHT INTO MAREKA STREET TURN RIGHT INTO PULA GARAGE DROP OFF AND LOAD, RETURN BACK TO R28 (BOY LOUW ROAD) PROCEED AND JOIN BEACONSFIELD AVENUE, TURN RIGHT INTO UNION STREET, TURN LEFT INTO UNION STREET PROCEED AND TURN LEFT INTO R82 PROCEED STRAIGHT UNTIL AT THE FOURWAY STOP TURN LEFT INTO R57 PROCEED STRAIGHT AND TURN LEFT INTO LANGMARK STREET DROP OFF AND LOAD AT HEILBRON TAXI RANK, RETURN BACK INTO LANGMARK STREET PROCEED AND JOIN R57 PROCEED STRAIGHT ALONG R57 AT PETRUS STYEN DROP OFF AND LOAD. PROCEED STRAIGHT ON R57, TEMPORARY ALLOCATED TAXI RANK, PROCEED AND JOIN VILJOEN STREET, TURN LEFT INTO R26, PROCEED STRAIGHT AND JOIN HOSPITAL ROAD, PROCEED AND JOIN EEUFEES STREET, TURN RIGHT INTO KERK STREET, TURN RIGHT INTO CAMBRIDGE STREET TEMPORARY ALLOCATED TAXI RANK IN BETHTLEM DROP OFF AND LOAD, PROCEED ON CAMBRIDGE AND JOIN R26 PROCEED STRAIGHT AND TURN LEFT INTO RIETZ STREET, PROCEED AND JOIN ROBERTSONS STREET PROCEED STRAIGHT INTO ROBERTONS STREET TEMPORARY ALLOCATED TAXI RANK IN FOURIESBURG DROP OFF AND LOAD, TURN RIGHT INTO DE-LA HAPPER STREET PROCEED STRAIGHT UNTIL FOURWAYS AND JOIN CALEDONSPOORT ROAD PROCEED INTO CALEDONSPOORT RSA BORDER TEMPORARY ALLOCATED TAXI RANK DROP OFF AND LOAD. RETURN BACK THE SAME ROUTE UNTIL BETHLEM CAMBRIDGE STREET TEMPORARY ALLOCATED TAXI RANK, TURN RIGHT INTO COMMISSIONER STREET, RETURN BACK THE SAME ROUTE TO WESTONARIA TAXI RANK.
- 7.1.1.5. WESTONARIA MAIN TAXI RANK (EDWARD STREET) (Origin), Maseru Bridge Taxi Rank(Ladybrand) (Destination) -GPWRDM(SCTA)1803(1001GU7000VD10153235)FROM WESTONARIA ENGEN GARAGE TEMPORARY ALLOCATED TAXI RANK LOAD, PROCEED INTO DA GAMA STREET, TURN LEFT INTO HARLEM STREET, TURN RIHGT INTO VAN RIEBEECK STREET, TURN LEFT INTO NEPTUNUS STREET, TURN RIGHT INTO R28, TURN RIHGT INTO N12, PROCEED STRAIHGT INTO R500,TURN RIHGT INTO BREE STREET AT PARYS, PROCEED AND JOIN R59 TO TO VREEDEFORD AND JOIN VOORTREKER STREET, PROCEED AND JOIN R721 TO KROONSTART, TURN LEFT INTO N1, OFF RAMP FROM N1 INTO R76 TO STEYNSRUS, PROCEED STRAIHGT AND TURN RIHGT INTO R720, PROCEED AND TURN LEFT INTO R708, PROCEED STRAIHGT AND TURN LEFT INTO N5, JOIN VOORTREKER STREET IN SENEKAL OFF LOAD, TURN BACK TO N5, PROCEED AND TURN LEFT INTO R707, PROCEED STRAIHGT UNTIL MARQUARD DROP OFF, PROCEED AND TURN LEFT INTO R708 TO CLOCOLAN AND TURN RIHGT INTO ERSTE STRAAT SUID AND PROCEED UNTIL SHELL GARAGE DROP OFF, TURN LEFT TO EESTE STRAAT SUID, TURN RIHGT INTO R708, TURN RIHGT INTO R26, PROCEED STRAIHGT TO LADYBRAND AND TURN RIHGT TO JOUBERT STREET, TURN LEFT INTO PIET RETIEF STREET DROP OFF, PROCEED STRAIHGT INTO R26, PROCEED AND TURN LEFT INTO PIET RETIEF STREET DROP OFF, PROCEED STRAIHGT INTO R26, PROCEED AND TURN LEFT INTO AND PROCEED STRAIHGT INTO R26, PROCEED STRAIHGT NTO LADYBRAND AND TURN RIHGT TO JOUBERT STREET, TURN LEFT INTO N8, PROCEED STRAIHGT INTO LADYBRAND RSA BORDER TAXI DROP OFF AND LOAD RETURN BACK THE SAME ROUTE TO WESTONAREA TAXI RANK.

7.1.1.6. CARLETONVILLE MAIN TAXI RANK (Origin), Maseru Bridge Taxi Rank(Ladybrand) (Destination) - GPWRDM(SCTA) 1806(10000M7000VD10153239)FROM CARLTONVILLE TAXI RANK TURN RIHGT INTO ONYX DRIVE, TURN RIGHT INTO ANNAN ROAD, PROCEED INTO R500, TURN LEFT INTO N12 AND PROCEED STRAIHGT AND TURN RIHGT INTO R28 TO POORTJIE, PROCEED STRAIGHT

AND TURN RIHGT TO N1, PROCEED STRAIHGT AND OFF RAMP TO R57 TO VANDERBIJLPARK, PROCEED TO SASOLBURG, PROCEED TO HEILBRON, TURN LEFT INTO LANDMARK STREET, PROCEED AND JOIN R57 TO PIETRUS STYN, TURN RIHGT TO R707 TO LINDLEY, PROCEED PASS ARLINGTON, PRCOCEED UNTIL T JUNTION AND TURN RIHGT TO N5, PRCOEED STRAIHGT AND JOIN VOORTREKER STREET SENEKAL DROP OFF, TURN BACK AND JOIN N5, TURN RIHGT INTO R70, PROCEED TO ROSENDAL DROP OFF, PROCEED AND TURN RIHGT INTO R26, PROCEED AND TURN LEFT INTO END STREET, PROCEED STRAIHGT INTO FICKSBURG RSA BORDER TAXI RANK DROP OFF AND LOAD, RETURN BACK THE SAME ROUTE TO CARLTONVILLE TAXI RANK.

5) 1 x 15 (Seating)

Gazette Number:

- 1) AOGPGP0120202 2) G NDLASI 6706175618087 9
- 743 RASKOKWANA STREET, MUNSIEVILLE, KRUGERSDORP, 1739 Krugersdorp Zeerust Long Distance Transport Association

(03 Apr 2017)

GPGWR274(NEW APPLICATIONS)

- 4) not available New OL
- 6)
- 7.1.) Proposed List of Routes
- 7.1.1.) Minibus taxi-type service
- 7.1.1.1. KRUGERSDORP STATION MAIN TAXI RANK (Origin), PARK CITY MAIN TAXI RANK (Johannesburg) (Destination) -GPWRDMKRUZELDTA1002(1000CE1000Z710050501)KRUGERSDORP STATION MAIN TAXI RANK, LOAD, PROCEED AND ENTER MARKET STREET, TURN RIGHT INTO LUIPAARD STREET, PROCEED INTO BARRAT ROAD. TURN RIGHT INTO ONTDEKKERS ROAD, PROCEED AND PASS NEWLANDS AT BRIXTON, PROCEED TO SMIT STREET AND TURN RIGHT INTO WANDERERS STREET TAXI RANK, DROP OFF AND LOAD.

RETURN TRIP FROM JHB PARK CITY MAIN TAXI RANK, TURN RIGHT INTO WANDERES STREET, TURN RIGHT INTO DE VILLIERS STREET, TURN RIGHT INTO RISSIK STREET, TURN LEFT INTO WOLMARANS STREET, PROCEED STRAIGHT THROUGH TO ONDEKKERS, TURN LEFT INTO VOORTREKKER STREET, PROCEED AND TURN RIGHT INT MAIN ROAD, PROCEED INTO LUIPARD STREET, TURN LEFT INTO MARKET STREET, PROCEED INTO KRUGERSDORP MAIN TAXI RANK, DROP OFF AND LOAD. PICK-UP POINTS UP TO DE LA REY, ON FORWARD ROUTE. AND DROP OFF AND PICK UP FROM BRIXTON ON RETURN TRIP.

- 7.1.1.2. KRUGERSDORP STATION MAIN TAXI RANK (Origin), ROODEPOORT MAIN TAXI RANK (Destination) -GPWRDMKRUZELDTA1001(1000CE1001HI10050505)KRUGERSDORP STATION MAIN TAXI RANK, LOAD, TURN RIGHT MARKET STREET, TURN RIGHT AT LUIPAARD STREET, PROCEED STRAIGHT INTO BARRAT ROAD, TURN RIGHT INTO ONTDEKKERS ROAD, PASS WITPOORTJIE STATION. TURN RIGHT AT PROGRESS STREET, ENTER MAIN STREET AND TURN LEFT AT STATION STREET, ENTER ROODEPOORT TAXI RANK, DROP OFF AND LOAD AND BACK THE SAME ROUTE.
- 7.1.1.3. KRUGERSDORP STATION MAIN TAXI RANK (Origin), RANDFONTEIN STATION MAIN TAXI RANK (Destination) -GPWRDM(KRUZELDTA)0903(1000CE1001G110121845)KRUGERSDORP STATION MAIN TAXI RANK, LOAD, PROCEED INTO GEORGE NORTON STREET, TURN LEFT INTO MILLS STREET, TURN RIGHT INTO R28, TURN RIGHT AT RAILWAY STREET. PROCEED TO RANDFONTEIN STATION MAIN TAXI RANK, DROP OFF AND LOAD. RETURN USING THE SAME ROUTE.

VARIOUS DROP OFFS AND PICK UPS ALONG THE SAME ROUTE

1) AOGPGP0120203 2) G NDLASI 6706175618087 0	 743 RASKOKWANA STREET, MUNSIEVILLE, KRUGERSDORP, 1739 Krugersdorp Zeerust Long Distance Transport Association 	
4) not available New OL6)	5) 1 x 15 (Seating) Gazette Number: GPGWR274(NEW APPLICATIONS) (03 Apr 2017)	

7.1.) Proposed List of Routes

7.1.1.) Minibus taxi-type service

7.1.1.1. KRUGERSDORP STATION MAIN TAXI RANK (Origin), PARK CITY MAIN TAXI RANK (Johannesburg) (Destination) -GPWRDMKRUZELDTA1002(1000CE1000Z710050501)KRUGERSDORP STATION MAIN TAXI RANK, LOAD, PROCEED AND ENTER MARKET STREET, TURN RIGHT INTO LUIPAARD STREET, PROCEED INTO BARRAT ROAD. TURN RIGHT INTO ONTDEKKERS ROAD, PROCEED AND PASS NEWLANDS AT BRIXTON, PROCEED TO SMIT STREET AND TURN RIGHT INTO WANDERERS STREET TAXI RANK, DROP OFF AND LOAD.

RETURN TRIP

FROM JHB PARK CITY MAIN TAXI RANK, TURN RIGHT INTO WANDERES STREET, TURN RIGHT INTO DE VILLIERS STREET, TURN RIGHT INTO RISSIK STREET, TURN LEFT INTO WOLMARANS STREET, PROCEED STRAIGHT THROUGH TO ONDEKKERS, TURN LEFT INTO VOORTREKKER STREET, PROCEED AND TURN RIGHT INT MAIN ROAD, PROCEED INTO LUIPARD STREET, TURN LEFT INTO MARKET STREET, PROCEED INTO KRUGERSDORP MAIN TAXI RANK, DROP OFF AND LOAD. PICK-UP POINTS UP TO DE LA REY. ON FORWARD ROUTE, AND DROP OFF AND PICK UP FROM BRIXTON ON

PICK-UP POINTS UP TO DE LA REY, ON FORWARD ROUTE. AND DROP OFF AND PICK UP FROM BRIXTON ON RETURN TRIP.

7.1.1.2. KRUGERSDORP STATION MAIN TAXI RANK (Origin), ROODEPOORT MAIN TAXI RANK (Destination) -

GPWRDMKRUZELDTA1001(1000CE1001HI10050505)KRUGERSDORP STATION MAIN TAXI RANK, LOAD, TURN RIGHT MARKET STREET, TURN RIGHT AT LUIPAARD STREET, PROCEED STRAIGHT INTO BARRAT ROAD, TURN RIGHT INTO ONTDEKKERS ROAD, PASS WITPOORTJIE STATION. TURN RIGHT AT PROGRESS STREET, ENTER MAIN STREET AND TURN LEFT AT STATION STREET, ENTER ROODEPOORT TAXI RANK, DROP OFF AND LOAD AND BACK THE SAME ROUTE.

7.1.1.3. KRUGERSDORP STATION MAIN TAXI RANK (Origin), RANDFONTEIN STATION MAIN TAXI RANK (Destination) -GPWRDM(KRUZELDTA)0903(1000CE1001G110121845)KRUGERSDORP STATION MAIN TAXI RANK, LOAD, PROCEED INTO GEORGE NORTON STREET, TURN LEFT INTO MILLS STREET, TURN RIGHT INTO R28, TURN RIGHT AT RAILWAY STREET. PROCEED TO RANDFONTEIN STATION MAIN TAXI RANK, DROP OFF AND LOAD. RETURN USING THE SAME ROUTE.

VARIOUS DROP OFFS AND PICK UPS ALONG THE SAME ROUTE

1) AOGPGP012020	06 2) SAMUEL MBHUNGANI 65011257	400853) 6294 KHUTSON	NG SOUTH EXT 4, MERAFONG,
2		CARLETONVIL	LE, 2499 CARLETONVILLE UNITED
		TAXI ASSOCIA	TION
not available	New OL	5) 1 x 15 (Seating))
6)		Gazette Number:	GPGWR274(NEW APPLICATIONS) (03 Apr 2017)

- 7.1.) Proposed List of Routes
- 7.1.1.) Minibus taxi-type service
- 7.1.1.1. CARLETONVILLE MAIN TAXI RANK (Origin), KHUTSONG EXTENSION 3 MAIN TAXI RANK (NXUMALO STREET) (Destination) - GPWRDMCUTA0303(10000M10000E00049932)FROM CARLETONVILLE MAIN TAXI RANK)TURN RIGHT INTO ONYX DRIVE, PROCEED INTO AGATE STR, TURN RIGHT INTO AGNEW ROAD, TURN LEFT INTO N12 TO JOHANNESBURG, TURN RIGHT INTO R558, TURN LEFT AND PROCEED ACROSS RAILWAY LINE INTO LENASIA DRIVE, ENTER LENASIA MAIN TAXI RANK DROP OFF AND PROCEED INTO NERVANE DRIVE, TURN RIGHT INTO N12, TURN LEFT INTO SOUTH GATE SHOPPING MALL MAIN TAXI RANK, DROP OFF ONLY, RETURN TO N12, PROCEED AND TURN LEFT INTO RISSIK STREET, PROCEED AND TURN RIGHT INTO DE VILLIERS STR... PROCEED AND TURN LEFT INTO WANDERES STREET, PROCEED AND TURN LEFT INTO PARK CITY MAIN TAXI RANK DROP OFF LOAD

AND BACK SAME ROUTE.

7.1.1.2. CARLETONVILLE MAIN TAXI RANK (Origin), Deelkraal Mine Taxi Rank (Deelkraal) (Destination) -GPWRDMCUTA0319(10000M10000700049935)FROM CARLETONVILLE MAIN TAXI RANK, TURN LEFT INTO ONYX DRIVE. PROCEED AND TURN RIGHT INTO N12/ R29, TURN LEFT INTO WELVERDIEND / EANDSRAND DRIVE, PROCEED AND TURN RIGHT INTO DEELKRAAL DRIVE, PROCEED AND TURN LEFT INTO DEELKRAAL VILLAGE, DROP OFF AND PICK UP AND PROCEED INTO DEELKRAAL MINE MAIN TAXI RANK DROP PICKUP

AND BACK SAME ROUTE.

7.1.1.3. CARLETONVILLE MAIN TAXI RANK (Origin), Blyvoor Mine Taxi Rank (Blyvoor Rank) (Destination) -GPWRDMCUTA0305(10000M10000C00049937)FROM CARLETONVILLE MAIN TAXI RANK, TURN LEFT, INTO ONYX DRIVE, PROCEED, TURN LEFT INTO DOLOMITE DRIVE, PROCEED AND TURN RIGHT INTO N12 / R 29, TURN LEFT INTO BLYVOOR DRIVE, TURN LEFT INTO BLYVOOR VILLAGE MAIN TAXI RANK, DROP OFF AND PICKUP, PROCEED TO NEW VILLAGE SETTLEMENT, TURN RIGHT INTO VALHALLA STREET DROP OFF AND PICK UP, PROCEED INTO 40TH AVE, PROCEED AND CURVE INTO 35TH AVENUE, PROCEED INTO NO. 2 AND NO. 3 MINE TAXI RANK DROP OFF PICKUP

AND BACK SAME ROUTE.

7.1.1.4. CARLETONVILLE MAIN TAXI RANK (Origin), Tshwane Main Taxi Rank (Bloed Street) (Destination) -GPWRDMCUTA0345(10000M1001EV10049938)FROM CARLETONVILLE MAIN TAXI RANK, TURN RIGHT INTO ONYX DRIVE, TURN LEFT INTO ANNAN ROAD, TURN LEFT INTO STATION STREET, TURN LEFT INTO TARLTON, PROCEED INTO R500 PASS TRAFFIC DEPARTMENT, PASS DE PAN SETTLEMENT, TURN RIGHT INTO N14, TURN RIGHT AT THE T-JUNCTION INTO HEKPOORT/KRUGERSDORP ROAD, TURN LEFT TO REJOIN N14, TURN LEFT AT 4 WAY- STOP AT MULDERSDRIFT GARAGE, DROP OFF ONLY PROCEED AND TURN LEFT INTO CENTURION MAIN TAXI RANK, DROP OFF ONLY, PROCEED INTO R28 AND ENTER BOSMAN STREET TURN RIGHT INTO SOUTHPANSBERG STREET AND ENTER BLOED STREET MAIN TAXI RANK DROP OFF,

RETURN: TURN LEFT INTO SCHUBBAT STREET, PROCEED TO R28, PROCEED AND RETURN BACK THE SAME ROUTE

7.1.1.5. CARLETONVILLE MAIN TAXI RANK (Origin), Baragwanath Hospital Main Taxi Rank (old Potchefstroom Road) (Destination) - GPWRDMCUTA0312(10000M10008210049939)FROM CARLETONVILLE MAIN TAXI RANK, TURN RIGHT INTO ONYX DRIVE, PROCEED INTO AGATE STREET, TURN RIGHT INTO AGNEW ROAD, TURN LEFT INTO N12 TO JOHANNESBURG, TURN LEFT INTO R68, TURN RIGHT INTO OLD POTCH RD (SOWETO), PROCEED PASS MOROKA POLICE STATION INTO BARAGWANATH HOSPITAL MAIN TAXI RANK, DROP OFF AND LOAD

AND BACK SAME ROUTE.

7.1.1.6. CARLETONVILLE MAIN TAXI RANK (Origin), Leratong Hospital Main Taxi Rank (Destination) -GPWRDMCUTA0315(10000M1000CO10049941)FROM CARLETONVILLE MAIN TAXI RANK, TURN RIGHT INTO ONYX DRIVE. PROCEED INTO AGATE STREET. TURN RIGHT INTO AGNEW ROAD, TURN LEFT INTO N12 TO JOHANNESBURG, TURN LEFT INTO R28, PROCEED PASS RANDFONTEIN INTO MAIN REEF ROAD TO KRUGERSDORP, TURN LEFT INTO MONUMENT ROAD, PROCEED INTO KRUGER STREET, TURN LEFT INTO LUIPAARD MAIN TAXI RANK DROP OFF ONLY AND PROCEED LEFT INTO PRETORIA STREET, PROCEED INTO KRUGERSDORP MAIN TAXI RANK, DROP OFF ONLY, PROCEED AND TURN RIGHT INTO R558, PROCEED INTO ADCOCK ROAD, PROCEED INTO LERATONG HOSPITAL MAIN TAXI RANK DROP AND LOAD,

BACK THE SAME ROUTE

7.1.1.7. CARLETONVILLE MAIN TAXI RANK (Origin), WESTONARIA MAIN TAXI RANK (DAVIES STREET) (Destination) -GPWRDMCUTA0338(10000M1000VO10049942)FROM CARLETONVILLE MAIN TAXI RANK, TURN RIGHT INTO ONYX DRIVE, PROCEED INTO AGATE STREET. TURN RIGHT INTO AGNEW ROAD, TURN LEFT INTO N12, PROCEED AND TURN RIGHT INTO BLIGNAUT LAAN, PROCEED INTO VAN REEBECK STREET, TURN LEFT INTO DAVIE STREET, PROCEED AND ENTER THE WESTONARIA MAIN TAXI RANK,

RETURN THE SAME ROUTE

7.1.1.8. CARLETONVILLE MAIN TAXI RANK (Origin), COROBRICKOR MAIN TAXI RANK (Destination) -GPWRDMCUTA0328(10000M1001F000049944)FROM CARLETONVILLE MAIN TAXI RANK, TURN RIGHT INTO ONYX DRIVE, PROCEED INTO AGATE STREET. TURN RIGHT INTO AGNEW ROAD, TURN LEFT INTO N12, PROCEED TO CEMENTATION, DROP OFF ONLY, PROCEED AND TURN RIGHT INTO LEEUWPOORT DRIVE, PROCEED TO LEEUWPOORT SQUATERS CAMP, PROCEED TO LEEUWPOORT MAIN TAXI RANK, DROP-PICKUP, AND REJOIN LEEUWPOORT DR. TURN RIGHT INTO N12, TURN LEFT INTO COROBRICKOR MAIN TAXI RANK

AND BACK THE SAME ROUTE

7.1.1.9. CARLETONVILLE MAIN TAXI RANK (Origin), WELVERDIEND MAIN TAXI RANK (on 10th Avenue) (Destination) -GPWRDMCUTA0304(10000M10000100049945)FROM CARLETONVILLE MAIN TAXI RANK, TURN RIGHT INTO ONYX DRIVE, TURN LEFT INTO ANNAN ROAD, AND TURN LEFT INTO STATION STREET. PROCEED INTO OBERHOLZER MAIN TAXI RANK PICKUP ONLY, AND PROCEED PASS FRIENDLY SUPERMARKET, PROCEED INTO R501, PROCEED PASS WELVERDIEND POLICE STATION, OFFLOAD AND PICK UP, MAKE A U-TURN AT POLICE STATION AND REJOIN R501, TURN LEFT AND CROSS RAIL-LINE INTO 17TH AVENUE, TURN LEFT INTO 10TH AVENUE, TURN RIGHT INTO WELVERDIEND MAIN TAXI RANK AND

RETURN USING SAME ROUTE

7.1.1.1 CARLETONVILLE MAIN TAXI RANK (Origin), EAST DRIEFONTEIN MINE TAXI RANK (Driefontein) (Destination) -GPWRDMCUTA0321(10000M10000P00049946)FROM CARLETONVILLE MAIN TAXI RANK,TURN RIGHT INTO ONYX DRIVE, PROCEED INTO AGATE STREET, TURN RIGHT INTO AGNEW ROAD, TURN LEFT INTO N12, PROCEED TO CEMENTATION, DROP OFF, PROCEED AND TURN RIGHT INTO LEEUWPOORT DRIVE, TURN RIGHT INTO EAST DRIEFONTEIN MINE TAXI RANK AND

BACK THE SAME ROUTE.

- 7.1.1.1 CARLETONVILLE MAIN TAXI RANK (Origin), WESTDRIEFONTEIN MINE TAXI RANK (Westdriefontein) (Destination) -GPWRDMCUTA0322(10000M10000Q00049947)FROM CARLETONVILLE MAIN TAXI RANK, TURN RIGHT INTO ONYX DRIVE, PROCEED INTO AGATE STREET, TURN RIGHT INTO AGNEW ROAD, TURN LEFT INTO N12, TURN RIGHT INTO PRIVATE ROAD, DROP OFF AT MARRIED COUTERS, PROCEED TO NO. 4 MINE TAXI RANK, DROP OFF AND PICK UP, RETURN THE SAME ROUTE
- 7.1.1.1 CARLETONVILLE MAIN TAXI RANK (Origin), KHUTSONG EXTENSION 3 MAIN TAXI RANK (NXUMALO STREET) (Destination) - GPWRDMCUTA0331(10000M10000E00049948)FROM CARLTONVILLE MAIN TAXI RANK, LOAD, TURN RIGHT INTO ONYX DRIVE, TURN LEFT ANNAN ROAD, TURN LEFT INTO SOUTH STREET, TURN RIGHT INTO ADA STREET, PROCEED AND TURN LEFT INTO WELVERDIEND ROAD, TURN LEFT INTO KHUTSONG SOUTH MAIN TAXI RANK. DROP AND PICK UP, TURN RIGHT INTO SOMPANO STREET, PROCEED AND TURN LEFT INTO MOFOBE STREET, TURN LEFT INTO NXUMALO DRIVE, PROCEED AND TURN RIGHT INTO NZWANZWA DRIVE, TURN LEFT INTO NXUMALO DRIVE, PROCEED INTO KHUTSONG MAIN TAXI RANK ON NXUMALO STREET, DROP OFF AND LOAD,

RETURN THE SAME ROUTE

- 7.1.1.1 CARLETONVILLE MAIN TAXI RANK (Origin), Khutsong South Taxi Rank (Khutsong South) (Destination) -GPWRDMCUTA0303A(10000M10000800049949)FROM CARLTONVILLE MAIN TAXI RANK, LOAD, TURN RIGHT INTO ONYX DRIVE, TURN LEFT INTO ANNAN ROAD, PROCEED AND TURN LEFT INTO SOUTH STREET, TURN RIGHT INTO ADA STREET, PROCEED AND TURN RIGHT INTO OBERHOLZER MAIN TAXI RANK, LOAD AND PROCEED PASS TRAFFIC DEPARTMENT AND JOIN R500, TURN LEFT INTO WELVERDIEND ROAD AND PROCEED TO WATERSEDGE GARAGE, DROP OFF, PROCEED TO LIVING GOLD, DROP OFF AND LOAD, PROCEED AND TURN LEFT INTO KHUTSONG SOUTH MAIN TAXI RANK,DROP OFF AND LOAD ALTERNATE TO ROUTE GPWRDMCUTA0303
- 7.1.1.1 CARLETONVILLE MAIN TAXI RANK (Origin), MPONENG MINE TAXI RANK (Western Deep levels South) (Destination) -GPWRDMCUTA0324(10000M1001EZ00049950)FROM CARLTONVILLE MAIN TAXI RANK, TURN RIGHT INTO ONYX DRIVE, TURN RIGHT INTO ANNAN ROAD, PROCEED INTO R500, PROCEED TO WALMASERU SETTLEMENT, DROP OFF AND PICK UP, TURN RIGHT INTO PRIVATE ROAD AND PROCEED TO MPONENG MINE TAXI RANK AND

RETURN THE SAME ROUTE

- 7.1.1.1 CARLETONVILLE MAIN TAXI RANK (Origin), DEPAN FARMS AND BRANDVLEI FARMS (Destination) -GPWRDMCUTA0329(10000M1001F100049951)FROM CARLTONVILLE MAIN TAXI RANK, TURN RIGHT ONXY DRIVE, TURN RIGHT INTO ANNAN ROAD, PROCEED INTO STATION STREET, TURN LEFT INTO VAN ZYL STREET, LOAD, TURN LEFT INTO ADA ROAD, PROCEED INTO R500, PROCEED TO DEPAN FARMS, DROP OFF AND LOAD, PROCEED PASS FOURWAY STOP, TURN RIGHT INTO KRUGERSDORP ROAD, PROCEED TO BRANDTVLEI, DROP OFF AND PICK UP AT BRANDTVLEI GARAGE, MAKE A U-TURN AND RETURN BACK THE SAME ROUTE
- 7.1.1.1 CARLETONVILLE MAIN TAXI RANK (Origin), NEW INDUSTRIAL (HAWLAGE STREET TAXI RANK) (Destination) -GPWRDMCUTA0333(10000M1001EX00049952)FROM CARLTONVILLE MAIN TAXI RANK,TURN RIGHT INTO ONYX DRIVE, PROCEED INTO ARGATE STREET, TURN RIGHT INTO AGNEW ROAD, PROCEED ACROSS RAILWAY LINE, TURN LEFT INTO HAWLAGE STREET, PROCEED AND ENTER INTO INDUSTRIA AREA HAWLAGE STREET TAXI RANK,

RETURN THE SAME ROUTE

7.1.1.1 KHUTSONG EXTENSION 3 MAIN TAXI RANK (NXUMALO STREET) (Origin), WELVERDIEND MAIN TAXI RANK (on 10th Avenue) (Destination) - GPWRDMCUTA0336(10000E10000100049953)FROM KHUTSONG MAIN TAXI RANK ON NXUMALO STREET, TURN LEFT INTO NZWANZWA DRIVE, PROCEED AND TURN RIGHT INTO SOMPANE DRIVE, PROCEED AND TURN RIGHT INTO WEVERDIEND ROAD, DROP OFF AND LOAD, PROCEED AND TURN LEFT INTO SEVENTEETH AVENUE, TURN RIGHT INTO TENTH AVENUE, PROCEED AND ENTER THE WELVERDIEND MAIN TAXI RANK ON 10TH AVENUE,

RETURN BACK THE SAME ROUTE

7.1.1.1 KHUTSONG EXTENSION 3 MAIN TAXI RANK (NXUMALO STREET) (Origin), Carletonville Taxi Rank (EXT 7& 9) (Destination) - GPWRDMCUTA0334(10000E1001EW00049954)FROM KHUTSONG MAIN TAXI RANK ON NXUMALO STREET, TURN LEFT INTO NZWANZWA DRIVE, PROCEED AND TURN RIGHT INTO SOMPANE DRIVE, TURN LEFT INTO WELVERDIEND ROAD, PROCEED AND TURN RIGHT INTO R500, PROCEED AND TURN LEFT AFTER THE BRIDGE INTO STATION STREET, PROCEED AND TURN LEFT INTO PAUL KRUGER STREET, TURN RIGHT INTO ONYX DRIVE, TURN RIGHT INTO CORRONATION STREET, TURN LEFT INTO BLOUBERG STREET, DROP OFF AND PICK UP ALL THE WAY

AND RETURN ALONG THE SAME ROUTE

7.1.1.1 KHUTSONG EXTENSION 3 MAIN TAXI RANK (NXUMALO STREET) (Origin), Carletonville Taxi Rank (EXT 7& 9) (Destination) - GPWRDMCUTA0335(10000E1001EW00049955)FROM KHUTSONG MAIN TAXI RANK ON NXUMALO STREET, TURN LEFT INTO NZWANZWA DRIVE, PROCEED AND TURN RIGHT INTO SOMPANE DRIVE, TURN LEFT INTO WELVERDIEND ROAD, PROCEED AND TURN RIGHT INTO R500, PROCEED AND TURN LEFT AFTER THE BRIDGE INTO STATION STREET, PROCEED AND TURN LEFT INTO PAUL KRUGER STREET, TURN RIGHT INTO ONYX DRIVE, TURN RIGHT INTO CORRONATION STREET, TURN LEFT INTO BLOUBERG STREET, DROP OFF, PICK UP ALL THE WAY

ON RETURN DROP OFF AND PICK UP AT CHECKER'S STORE

AND RETURN ALONG THE SAME ROUTE

7.1.1.2 CARLETONVILLE MAIN TAXI RANK (Origin), HARMONY GOLD MINE TAXI RANK (Destination) -GPWRDMCUTA0337(10000M1001EY00049956)FROM THE CARLETONVILLE MAIN TAXI RANK, TURN LEFT INTO

ONYX DRIVE. PROCEED TO CHECKERS, DROP OFF AND LOAD, PROCEED AND TURN RIGHT INTO N12 / R29, PROCEED AND TURN LEFT INTO HARMONEY DRIVE, PROCEED INTO HARMONY MINE NO.1 TAXI RANK, DROP OFF AND PICK UP, RETURN TO HARMONY DRIVE AND PROCEED TO HARMONY MINE NO. 3 TAXI RANK DROP AND PICK UP,

RETURN THE SAME ROUTE

7.1.1.2 CARLETONVILLE MAIN TAXI RANK (Origin), JOHANNESBURG PARK CITY MAIN TAXI RANK (Destination) -GPWRDM(CUTA)0313(10000M1001S010119737)FROM CARLETONVILLE MAIN TAXI RANK)TURN RIGHT INTO ONYX DRIVE, PROCEED INTO AGATE STR, TURN RIGHT INTO AGNEW ROAD, TURN LEFT INTO N12 TO JOHANNESBURG, TURN RIGHT INTO R558, TURN LEFT AND PROCEED ACROSS RAILWAY LINE INTO LENASIA DRIVE, ENTER LENASIA MAIN TAXI RANK DROP OFF AND PROCEED INTO NERVANE DRIVE, TURN RIGHT INTO N12, TURN LEFT INTO SOUTH GATE SHOPPING MALL MAIN TAXI RANK, DROP OFF ONLY, RETURN TO N12, PROCEED AND TURN LEFT INTO RISSIK STREET, PROCEED AND TURN RIGHT INTO DE VILLIERS STR.. PROCEED AND TURN LEFT INTO WANDERES STREET, PROCEED AND TURN LEFT INTO PARK CITY MAIN TAXI RANK DROP OFF LOAD

AND BACK SAME ROUTE.

1) AOGPGP0120217 2) S.M ZULU 8502135613088	3) 594 CHAKA STREET, KAGISO, WEST RAND, 2002
0	GREATER KRUGERSDORP TAXI ASSOCIATION
4) not available New OL6)	5) 1 x 15 (Seating) Gazette Number: GPGWR274(NEW APPLICATIONS) (03 Apr 2017)

7.1.) Proposed List of Routes

7.1.1.) Minibus taxi-type service

- 7.1.1.1. Kagiso Ext 12 Main Taxi Rank (Origin), Leratong Hospital Main Taxi Rank (Destination) -GPWRDMGKTA0418(1001FC1000CO00050130)FROM KAGISO EXT 12 MAIN TAXI RANK, LOAD, TURN RIGHT INTO GEBA STREET, PROCEED AND TURN RIGHT INTO MAIN REEF ROAD, PROCEED AND TURN LEFT INTO ADCOCK STREET, TURN LEFT INTO THE LERATONG HOSPITAL MAIN TAXI RANK, DROP OFF AND LOAD.RETURN BACK USING SAME ROUTE
- 7.1.1.2. Kagiso Ext 12 Main Taxi Rank (Origin), CHAMDOR PILLANS STREET DROP OFF AND PICK UP POINT (Destination) -GPWRDMGKTA0419(1001FC1001FE00050131)FROM KAGISO EXT 12 MAIN TAXI RANK, LOAD, TURN RIGHT INTO GEBA STREET, TURN LEFT INTO JACOB STREET, PROCEED AND TURN RIGHT INTO FRANSEN STREET, TURN LEFT INTO MCLEAN STREET AND TURN LEFT INTO PILLANS STREET, DROP OFF AND LOAD, PROCEED AND TURN LEFT INTO JACOB STREET, TURN RIGHT INTO GEBA AND PROCEED TO KAGISO EXT 12 MAIN TAXI RANK.
- 7.1.1.3. KAGISO EXT 12, 13, 14 MAIN TAXI RANK AT GEBA STREET (Origin), Monument Shopping Center Taxi Rank (Krugersdorp) (Destination) - GPWRDMGKTA0417(1001FF1000CW00050132)FROM KAGISO EXT 12, 13, 14 MAIN TAXI RANK AT GEBA STREET, LOAD, TURN RIGHT INTO GEBA STREET, TURN LEFT INTO JACOB STREET, AND TURN RIGHT FRASEN STREET, TURN RIGHT INTO MCLEAN, TURN LEFT INTO ADCOCK STREET, PROCEED PASS MAIN STREET, TURN RIGHT INTO BARRAT STREET, TURN LEFT INTO VOORTREKKER ROAD, PROCEED AND TURN RIGHT INTO MONUMENT SHOPPING COMPLEX MAIN TAXI RANK, DROP OFF AND LOAD, RETURN USING THE SAME ROUTE BACK TO KAGISO EXT 12, 13 AND 14 TAXI RANK AT GEBA STREET.
- 7.1.1.4. KAGISO EXT 6 TEMPORARY ALLOCATED TAXI RANK (BOMENO STREET) (Origin), LERATONG HOSPITAL MAIN TAXI RANK (Destination) - GPWRDMGKTA0421(1001FH1001FB00050133)FROM KAGISO EXT 6 TEMPORARY ALLOCATED TAXI RANK, LOAD, PROCEED INTO BOMENO STREET, TURN LEFT INTO UTHWANONG STREET, PROCEED AND TURN RIGHT INTO GEBA STREET, TURN LEFT INTO MAIN REEF ROAD, TURN LEFT INTO ADCOCK STREET, PROCEED AND TURN LEFT INTO LERATONG HOSPITAL MAIN TAXI RANK, DROP OFF AND LOAD.RETURN USING SAME ROUTE.
- 7.1.1.5. Kagiso Ext 12 Main Taxi Rank (Origin), LUIPAARDSVLEI STATION MAIN TAXI RANK (Destination) -GPWRDMGKTA0416(1001FC1000CV00050134)FROM KAGISO EXT.12 MAIN TAXI RANK, LOAD, TURN RIGHT INTO GEBA STREET, PROCEED AND TURN LEFT INTO JACOB STREET, PROCEED AND TURN RIGHT INTO FRANSEN STREET, PROCEED AND TURN RIGHT INTO MACLEAN STREET, PROCEED AND TURN LEFT INTO ADCOCK STREET, PROCEED PASS MAIN REEF ROAD, TURN LEFT INTO BARRAT ROAD, TURN LEFT INTO THE LUIPAARDSVLEI STATION MAIN TAXI RANK, DROP OFF AND LOAD. RETURN USING THE SAME ROUTE BACK TO KAGISO MAIN TAXI RANK
- 7.1.1.6. Kagiso Main Taxi Rank (Kagiso) (Origin), Leratong Hospital Main Taxi Rank (Destination) -GPWRDMGKTA0423(1000CB1000CO00050135)FROM KAGISO MAIN TAXI RANK, LOAD, TURN LEFT INTO KAGISO

AVENUE, PROCEED TO KAGISO MALL, DROP OFF, TURN LEFT INTO MAIN REEF AND TURN LEFT NTO ADCOCK STREET, PROCEED AND TURN LEFT INTO LERATONG HOSPITAL MAIN TAXI RANK, DROP OFF AND LOAD. RETURN USING SAME ROUTE.

- 7.1.1.7. KAGISO MAIN TAXI RANK (SONOP GARAGE) (Origin), Johannesburg Temporary allocated Taxi Rank (C/o Plein and King George Street) (Destination) - GPWRDMGKTA0404(1001F91001F710050136)FROM KAGISO MAIN TAXI RANK, LOAD, TURN RIGHT INTO KAGISO AVENUE, PROCEED AND JOIN TUDOR ROAD. TURN LEFT INTO STATION STREET AND TURN RIGHT INTO WINDSOR ROAD, PROCEED AND TURN LEFT INTO LUIPAARD STREET, TURN RIGHT INTO BARRAT ROAD, PROCEED INTO ONTDEKKERS ROAD, PROCEED INTO SMITH STREET, TURN RIGHT INTO KING GEORGE STREET, TURN RIGHT INTO NOORD STREET, DROP OFF AND LOAD.
- 7.1.1.8. Kagiso Main Taxi Rank (Kagiso) (Origin), Chamdor Industrial area (* Round route back to origin) (Destination) -GPWRDMGKTA0403(1000CB1001F600050137)FROM KAGISO MAIN TAXI RANK, LOAD, TURN RIGHT INTO KAGISO AVENUE, TURN RIGHT INTO JACOB STREET, PROCEED AND TURN LEFT INTO FRANSEN STREET, PROCEED AND TURN RIGHT INTO MACLEAN STREET, TURN RIGHT INTO ADCOCK STREET IN CHAMDOR, DROP OFF AND LOAD, TURN BACK AND RETURN BACK USING SAME ROUTE TO KAGISO MAIN TAXI RANK.
- 7.1.1.9. Leratong Hospital Main Taxi Rank (Origin), WITPOORTJIE SHOPPING CENTER MAIN TAXI RANK (Destination) -GPWRDMGKTA0420(1000CO1001FI00050138)FROM LERATONG HOSPITAL MAIN TAXI RANK, LOAD, TURN LEFT INTO ADCOCK STREET, TURN RIGHT INTO SHANNON STREET, TURN LEFT INTO BELL STREET, TURN RIGHT INTO DUBLIN STREET AND TURN RIGHT INTO OLIVER STREET, PROCEED UNTIL PICK N' PAY SHOPPING CENTRE, DROP OFF AND LOAD. RETURN BACK USING SAME ROUTE
- 7.1.1.1 Leratong Hospital Main Taxi Rank (Origin), CHAMDOR DROP OFF AND PICK UP POINT AT FRANSEN STREET (Destination) - GPWRDMGKTA0412(1000CO1001FD00050139)FROM LERATONG HOSPITAL MAIN TAXI RANK, LOAD, TURN LEFT INTO ADCOCK STREET, TURN LEFT INTO MCLEAN STREET, PROCEED AND TURN LEFT INTO FRANSEN STREET, TURN LEFT INTO JACOB STREET AND TURN RIGHT INTO ADCOCK AVENUE, PROCEED AND TURN RIGHT INTO LERATONG HOSPITAL MAIN TAXI RANK.DROP OFF AND PICK UP ALONG THE ROUTE
- 7.1.1.1 KAGISO MAIN TAXI RANK (SONOP GARAGE) (Origin), LERATONG HOSPITAL MAIN TAXI RANK (Destination) -GPWRDMGKTA0410(1001F91001FB00050140)FROM KAGISO SONOP MAIN TAXI RANK, LOAD, TURN RIGHT INTO SEBENZISA STREET, TURN LEFT INTO MOOROSI, TURN LEFT INTO THEMBA STREET, AND TURN LEFT INTO KAGISO AVENUE, AND TURN RIGHT INTO SEBENZISA STREET, AND TURN LEFT INTO GEBA STREET, AND TURN RIGHT INTO JACOB STREET, AND TURN RIGHT INTO ADCOCK STREET, AND ENTER THE LERATONG HOSPITAL MAIN TAXI RANK, DROP OFF AND LOAD AND RETURN USING SAME ROUTE.
- 7.1.1.1 KAGISO MAIN TAXI RANK (SONOP GARAGE) (Origin), PRETORIA STATION MAIN TAXI RANK (BOSMAN STREET) (Destination) - GPWRDMGKTA0407(1001F91001FJ10050141)FROM KAGISO SONOP MAIN TAXI RANK, LOAD, TURN RIGHT INTO KAGISO AVENUE, TURN LEFT INTO STATION ROAD, TURN LEFT INTO WINDSOR STREET, TURN RIGHT INTO PARDEKRAAL ROAD, TURN LEFT INTO LUIPAARD STREET, TURN RIGHT INTO MARKET, PROCEED INTO R28, PROCEED AND JOIN N14, PROCEED UNTIL YOU ENTER BEN SCHOEMAN ROAD, PROCEED AND ENTER PRETORIA AT C-MAXIMUM PRISON ON POTGIETER STREET, TURN RIGHT INTO JACOB MAREE STREET, PROCEED AND ENTER BOSMAN STREET MAIN TAXI RANK, DROP OFF AND LOAD,

ALTENATIVELY,

FROM POTGIETER STREET, TURN LEFT INTO PROES STREET, TURN LEFT INTO JERUSALEM STREET AND PROCEED TO MARABASTAD TAXI RANK, OFFLOAD ONLY AND RETURN BACK TO BOSMAN STATION MAIN TAXI RANK.RETURN BACK THE SAME ROUTE TO KAGISO SONOP MAIN TAXI RANK

7.1.1.1 KAGISO MAIN TAXI RANK (SONOP GARAGE) (Origin), KRUGERSDORP MAIN TAXI RANK (Pretoria Street) (Destination) - GPWRDMGKTA0409(1001F91000CD00050142)FROM KAGISO SONOP MAIN TAXI RANK, LOAD, TURN RIGHT INTO KAGISO AVENUE, PROCEED TO KAGISO 1, TURN RIGHT INTO DASTILE STREET, PROCEED AND TURN LEFT INTO AINSLIE AVENUE, PROCEED AND TURN LEFT INTO MACLEAN STREET, PROCEED AND TURN RIGHT INTO TUDOR ROAD, PROCEED AND TURN LEFT INTO STATION ROAD, PROCEED AND TURN LEFT INTO WINSOR ROAD, PROCEED AND TURN RIGHT INTO R28 PAARDEKRAAL ROAD, TURN LEFT INTO COMMISSIONER STREET, TURN RIGHT INTO FOUNTAIN STREET, PROCEED AND TURN RIGHT INTO PRETORIA STREET, PROCEED AND ENTER THE KRUGERSDORP PRETORIA STREET MAIN TAXI RANK, DROP OF AND LOAD.

ALTERNATIVE ROUTE:

FROM CNR SEBENZISA AND KAGISO DRIVE MINI RANK, TURN LEFT INTO SEBENZISA DRIVE, PROCEED AND PASS KAGISO AVENUE, PROCEED AND TURN LEFT INTO MOOROSI STREET, PROCEED AND TURN LEFT INTO THEMBA DRIVE, PROCEED AND TURN LEFT INTO KAGISO AVENUE, PROCEED AND TURN LEFT INTO OTLEGA DRIVE, PROCEED AND TURN RIGHT INTO K13, PROCEED INTO PAARDEKRAAL DRIVE R28, PROCEED AND TURN LEFT INTO LUIPAARD STREET, PROCEED AND TURN RIGHT INTO MARKET STREET, PROCEED AND TURN LEFT INTO COMMISSIONER STREET, PROCEED AND TURN RIGHT INTO FOUNTAIN STREET, PROCEED AND TURN RIGHT INTO FOUNTAIN STREET, PROCEED AND TURN RIGHT INTO PRETORIA STREET, PROCEED AND ENTER THE KRUGERSDORP PRETORIA STREET MAIN TAXI RANK.

RETURN USING SAME ROUTES

- 7.1.1.1 KAGISO MAIN TAXI RANK (SONOP GARAGE) (Origin), LUIPAARDSVLEI STATION MAIN TAXI RANK (Destination) -GPWRDMGKTA0408(1001F91000CV00050143)FROM KAGISO SONOP MAIN TAXI RANK, LOAD, TURN RIGHT INTO KAGISO AVENUE, PROCEED TO KAGISO 1, TURN RIGHT INTO DASTILE STREET, PROCEED AND TURN RIGHT INTO INTO AINSLIE AVENUE, PROCEED AND TURN LEFT INTO MACLEAN STREET, PROCEED AND TURN RIGHT INTO TUDOR ROAD, PROCEED AND TURN LEFT INTO STATION ROAD, PROCEED AND TURN RIGHT INTO WINSOR ROAD, PROCEED AND TURN LEFT MAIN REEF ROAD, PROCEED AND TURN RIGHT INTO BARRAT ROAD, PROCEED AND TURN RIGHT INTO THE LUIPAARDSVLEI STATION MAIN TAXI RANK, DROP OFF AND LOAD. RETURN THE SAME ROUTE DROP OFF AND PICK UP ALONG THE ROUTE.
- 7.1.1.1 KAGISO MAIN TAXI RANK (SONOP GARAGE) (Origin), Monument Shopping Center Taxi Rank (Krugersdorp) (Destination) - GPWRDMGKTA0405(1001F91000CW00050144)FROM KAGISO SONOP MAIN TAXI RANK, LOAD, TURN RIGHT INTO KAGISO AVENUE, PROCEED TO KAGISO 1, TURN RIGHT INTO DASTILE STREET, PROCEED AND TURN LEFT INTO AINSLIE AVE, PROCEED AND TURN LEFT INTO MACLEAN STREET, PROCEED AND TURN RIGHT INTO TUDOR ROAD, PROCEED AND TURN LEFT INTO STATION ROAD, PROCEED AND TURN RIGHT INTO WINSOR ROAD, PROCEED AND TURN LEFT MAIN REEF ROAD, PROCEED AND TURN RIGHT INTO BARRAT ROAD, TURN LEFT RESNICK STREET, PROCEED AND TURN LEFT INTO VOORTREKKER ROAD, PROCEED AND TURN RIGHT INTO ATHOS CENTER TEMPORARY ALLOCATED TAXI RANK DROP OFF AND LOAD AND RETURN BACK USING SAME ROUTE.
- 7.1.1.1 KAGISO EXT 8 TEMPORARY ALLOCATED TAXI RANK (OTLEGA STREET) (Origin), Leratong Hospital Main Taxi Rank (Destination) - GPWRDMGKTA0422(1001FG1000CO00050149)FROM KAGISO EXT 8 TEMPORARY ALLOCATED TAXI RANK, LOAD, PROCEED INTO OTLEGA STREET, TURN LEFT INTO GEBA STREET, TURN RIGHT INTO JACOB STREET, TURN RIGHT INTO ADCOCK STREET, TURN RIGHT INTO LERATONG HOSPITAL MAIN TAXI RANK, DROP OFF AND LOAD.RETURN USING THE SAME ROUTE
- 7.1.1.1 KAGISO MAIN TAXI RANK (SONOP GARAGE) (Origin), Westgate Main Taxi Rank (Roodepoort) (Destination) -GPWRDMGKTA0406(1001F91001F810050145)FROM KAGISO SONOP MAIN TAXI RANK, LOAD, TURN RIGHT INTO KAGISO AVENUE, PROCEED INTO TUDOR ROAD, PROCEED AND TURN LEFT INTO STATION STREET, TURN LEFT INTO WINDSOR ROAD, AND TURN LEFT INTO LUIPAARD ROAD, PROCEED AND TURN RIGHT INTO BARRAT ROAD, TURN RIGHT INTO ONTDEKKERS ROAD, PROCEED AND TURN RIGHT INTO BOONEY-DOONE STREET, TURN RIGHT INTO WEST GATE SHOPPING CENTRE MAIN TAXI RANK. DROP OFF AND LOAD.RETURN BACK USING SAME ROUTE DROP OFF AND LOAD AT WILRO GATE AND PRINCESS CROSSING ON FORWARD AND RETURN TRIPS.
- 7.1.1.1 KAGISO MAIN TAXI RANK (SONOP GARAGE) (Origin), Kagiso Ext 12 Main Taxi Rank (Destination) -GPWRDMGKTA0411(1001F91001FC00050146)FROM KAGISO SONOP MAIN RANK, LOAD TURN RIGHT INTO SEBENZISA STREET, TURN RIGHT TO GEBA STREET, PROCEED PASS MAIN REEF ROAD UNTIL KAGISO EXT 12 MAIN TAXI RANK, DROP OFF AND PICK UP, TURN LEFT INTO SANPIPER STREET, PROCEED TO SWANNEVILLE AND DROP OFF ALONG THE ROUTE. RETURN TO KAGISO SONOP ON THE SAME ROUTE
- 7.1.1.1 Kagiso Main Taxi Rank (Kagiso) (Origin), Witpoortjie Shopping Center Temporary allocated Taxi Rank (Destination) -GPWRDMGKTA0402(1000CB1001F500050147)FROM KAGISO MAIN TAXI RANK, LOAD, TURN RIGHT INTO SEBENZISA DRIVE, TURN LEFT INTO GEBA STREET, TURN RIGHT INTO ADCOCK STREET, TURN RIGHT INTO SHANON STREET, TURN LEFT INTO BELL STREET, PROCEED AND TURN RIGHT INTO DUBLIN STREET, PROCEED AND TURN RIGHT INTO OLIVER STREET, TURN RIGHT INTO WITPOORTJIE SHOPPING CENTER TEMPORARY ALLOCATED TAXI RANK. DROP OFF AND LOAD AND RETURN BACK USING SAME ROUTE.
- 7.1.1.2 Kagiso Main Taxi Rank (Kagiso) (Origin), Vlakfontein Temporary Allocated Taxi Rank (Destination) -GPWRDMGKTA0401(1000CB1001F310050148)FROM KAGISO MAIN TAXI RANK, LOAD, TURN RIGHT INTO SEBENZISA DRIVE, TURN LEFT INTO GEBA STREET, PROCEED AND TURN RIGHT INTO JACOB STREET, TURN RIGHT INTO ADCOCK STREET, PROCEED INTO IMPALA ROAD, PROCEED TO VLAKFONTEIN TEMPORARY ALLOCATED TAXI RANK, DROP OFF AND LOAD AND RETURN USING SAME ROUTE

1) AOGPGP0120217 2) L. SANGWENI 830105597408 4	7 3) 309 NYAMAKAZI STREET, KAGISO 1 MOGALE, WEST RAND, 1739 KRUGERSDORP & DISTRICT TAXI UNION
4) not available New OL	5) 1 x 15 (Seating)
6)	Gazette Number: GPGWR274(NEW APPLICATIONS) (03 Apr 2017)
7.1.) Proposed List of Routes	

7.1.1.) Minibus taxi-type service

- 7.1.1.1. KAGISO EXT. 12 TEMPORARY ALLOCATED TAXI RANK (Origin), MONUMENT ATHOS CENTER TEMPORARY TAXI RANK (Destination) - GPWRDMKRUDITU0815(1001GF1001GL00050261)FROM KAGISO EXT. 12 TEMPORARY ALLOCATED TAXI RANK, TURN RIGHT INTO GEBA STREET, PROCEED AND CROSS MAIN REEF ROAD, LOAD AND PROCEED AND TURN LEFT INTO SEBENZISA DRIVE, PROCEED AND TURN RIGHT INTO KAGISO AVENUE, PROCEED TO KAGISO 1, TURN RIGHT INTO DASTILE STREET, PROCEED AND TURN LEFT INTO AINSLIE AVE, PROCEED AND TURN LEFT INTO MACLEAN STREET, PROCEED AND TURN RIGHT INTO TUDOR ROAD, PROCEED AND TURN LEFT INTO STATION ROAD, PROCEED AND TURN RIGHT INTO TUDOR ROAD, PROCEED AND TURN LEFT INTO STATION ROAD, PROCEED AND TURN RIGHT INTO WINSOR ROAD, PROCEED AND TURN LEFT MAIN REEF ROAD, PROCEED AND TURN RIGHT INTO BARRAT ROAD, TURN LEFT RESNICK STREET, PROCEED AND TURN LEFT INTO VOORTREKKER ROAD, PROCEED AND TURN RIGHT INTO ATHOS CENTER TEMPORARY ALLOCATED TAXI RANK.RETURN USING SAME ROUTE.
- 7.1.1.2. KAGISO EXT. 12 TEMPORARY ALLOCATED TAXI RANK (Origin), KRUGERSDORP MAIN TAXI RANK (Pretoria Street) (Destination) GPWRDMKRUDITU0802(1001GF1000CD00050262)FROM KAGISO EXT. 12 TEMPORARY ALLOCATED TAXI RANK, TURN RIGHT INTO GEBA STREET, PROCEED AND PASS MAIN REEF ROAD, LOAD AND OFFLOAD, PROCEED AND TURN LEFT INTO SEBENZISA DRIVE, PROCEED AND TURN RIGHT INTO KAGISO AVENUE, PROCEED TO KAGISO 1, TURN RIGHT INTO DASTILE STREET, PROCEED AND TURN LEFT INTO AINSLIE AVE, PROCEED AND TURN LEFT INTO MACLEAN STREET, PROCEE AND TURN RIGHT INTO TUDOR ROAD, PROCEED AND TURN LEFT INTO STATION ROAD, PROCEED AND TURN RIGHT INTO TODOR ROAD, DROCEED AND TURN RIGHT INTO R28 PAARDEKRAAL ROAD, TURN LEFT INTO COMMISSIONER STREET, TURN RIGHT INTO FOUNTAIN STREET, PROCEED AND TURN RIGHT INTO PRETORIA STREET, PROCEED AND TURN RIGHT INTO R28 PAARDEKRAAL ROAD, TURN LEFT INTO COMMISSIONER STREET, TURN RIGHT INTO FOUNTAIN STREET, PROCEED AND TURN RIGHT INTO PRETORIA STREET, PROCEED AND TURN RIGHT INTO FOUNTAIN STREET, PROCEED AND TURN RIGHT INTO PRETORIA STREET, PROCEED AND TURN RIGHT INTO FOUNTAIN STREET, PROCEED AND TURN RIGHT INTO PRETORIA STREET, PROCEED AND TURN RIGHT INTO FOUNTAIN STREET, PROCEED AND TURN RIGHT INTO PRETORIA STREET, PROCEED AND TURN RIGHT INTO FOUNTAIN STREET, PROCEED AND TURN RIGHT INTO PRETORIA STREET, PROCEED AND TURN RIGHT INTO FOUNTAIN STREET, PROCEED AND TURN RIGHT INTO PRETORIA STREET, PROCEED AND TURN RIGHT INTO FOUNTAIN STREET, PROCEED AND TURN RIGHT INTO PRETORIA STREET, PROCEED AND FOUNTAIN STREET, PROCEED AND TURN RIGHT INTO PRETORIA STREET, PROCEED AND TURN RIGHT INTO FOUNTAIN STREET, PROCEED AND TURN RIGHT INTO PRETORIA STREET, PROCEED AND FOUNTAIN STREET, PROCEED AND TURN RIGHT INTO PRETORIA STREET, PROCEED AND FOUNTAIN FOUNTAIN STREET, PROCEED AND TURN RIGHT INTO PRETORIA STREET, PROCEED AND FOUNTAIN FOUNTAIN STREET, PROCEED AND TURN RIGHT INTO PRETORIA STREET, PROCEED AND FOUNTAIN FOUNTAIN STREET, PROCEED AND FOUNTAIN FOUNTAIN FOUNTAIN FOUNTAIN FOUNTAIN FOUNTAIN FOUNTAIN FOUNTAIN FOUNTAIN FOUNT

ALTENATIVE ROUTE:

FROM CNR SEBENZISA AND KAGISO DRIVE MINI RANK, TURN LEFT INTO SEBENZISA DRIVE, PROCEED AND PASS KAGISO AVENUE, PROCEED AND TURN LEFT INTO MOOROSI STREET, PROCEED AND TURN LEFT INTO THEMBA DRIVE, PROCEED AND TURN LEFT INTO KAGISO AVENUE, PROCEED AND TURN LEFT INTO OTLEGA DRIVE, PROCEED AND TURN RIGHT INTO K13, PROCEED INTO PAARDEKRAAL DRIVE R28, PROCEED AND TURN LEFT INTO LUIPAARD STREET, PROCEED AND TURN RIGHT INTO MARKET STREET, PROCEED AND TURN LEFT INTO COMMISSIONER STREET, PROCEED AND TURN RIGHT INTO FOUNTAIN STREET, PROCEED AND TURN RIGHT INTO FOUNTAIN STREET, PROCEED AND TURN RIGHT INTO PRETORIA STREET, PROCEED AND ENTER THE KRUGERSDORP PRETORIA STREET MAIN TAXI RANK.

7.1.1.3. KAGISO EXT. 12 TEMPORARY ALLOCATED TAXI RANK (Origin), KRUGERSDORP KEY-WEST SHOPPING CENTER MAIN TAXI RANK (Destination) - GPWRDMKRUDITU0809(1001GF1000CG00050263)FROM KAGISO EXT. 12 TEMPORARY ALLOCATED TAXI RANK, TURN RIGHT INTO GEBA STREET, PROCEED AND PASS MAIN REEF ROAD, LOAD AND OFFLOAD, PROCEED AND TURN LEFT INTO SEBENZISA DRIVE, PROCEED AND TURN RIGHT INTO KAGISO AVENUE, PROCEED TO KAGISO 1, TURN RIGHT INTO DASTILE STREET, PROCEED AND TURN RIGHT INTO KAGISO AVENUE, PROCEED AND TURN LEFT INTO MACLEAN STREET, PROCEED AND TURN RIGHT INTO TUDOR ROAD, PROCEED AND TURN LEFT INTO MACLEAN STREET, PROCEED AND TURN RIGHT INTO TUDOR ROAD, PROCEED AND TURN LEFT INTO STATION ROAD, PROCEED AND TURN RIGHT INTO WINSOR ROAD, PROCEED AND TURN LEFT INTO MAIN REEF ROAD, PROCEED AND TURN RIGHT INTO BARRAT ROAD, TURN LEFT RESNICK STREET, PROCEED AND TURN LEFT INTO VOORTREKKER ROAD, PASS MONUMENT MALL, PROCEED AND PASS ATHOS CENTER, PROCEED INTO VILJOEN STREET, TURN RIGHT INTO CECIL KNIGHT STREET, PROCEED AND TURN RIGHT INTO RANT-EN-DAL SHOPPING COMPLEX AT CNR ROBERT BROOM DRIVE AND CECIL KNIGHT STREETS, DROP OFF, TURN LEFT AND RETURN TO CECIL KNIGHT STREET, PASS VILJOEN STREET, PROCEED AND TURN LEFT INTO KEY-WEST SHOPPING CENTER TAXI RANK.

PICK UP AND DROP OFF ALONG THE ROUTE.

7.1.1.4. KAGISO EXT. 12 TEMPORARY ALLOCATED TAXI RANK (Origin), BOLITONIA MILL STREET DROP OFF POINT (Destination) - GPWRDMKRUDITU0811(1001GF1001GJ00050264)FROM KAGISO EXT. 12 TEMPORARY ALLOCATED TAXI RANK, TURN RIGHT INTO GEBA STREET, PROCEED AND PASS MAIN REEF ROAD, LOAD AND OFFLOAD, PROCEED AND TURN LEFT INTO SEBENZISA DRIVE, PROCEED AND TURN RIGHT INTO KAGISO AVENUE, PROCEED TO KAGISO 1, TURN RIGHT INTO DASTILE STREET, PROCEED AND TURN LEFT INTO AINSLIE AVE, PROCEED AND TURN LEFT INTO MACLEAN STREET, PROCEED AND TURN RIGHT INTO TUDOR ROAD, PROCEED AND TURN LEFT INTO STATION ROAD, PROCEED AND TURN RIGHT INTO TUDOR ROAD, PROCEED AND TURN LEFT INTO STATION ROAD, PROCEED AND TURN LEFT INTO WINSOR ROAD, PROCEED AND TURN RIGHT R28 PAARDEKRAAL ROAD, TURN LEFT LUIPAARD STREET, PROCEED AND TURN LEFT INTO MILL STREET DROP OFF POINT,

RETURN TO PRETORIA STREET MAIN TAXI RANK: USING THE FOLLOWING ROUTE: FROM MILL STREET TURN RIGHT TURN RIGHT INTO LUIPAARD STREET, PROCEED AND TURN LEFT INTO KRUGER STREET, TURN LEFT INTO PETORIA STREET, RIGHT INTO THE PRETORIA STREET MAIN RANK.

7.1.1.5. KAGISO EXT. 12 TEMPORARY ALLOCATED TAXI RANK (Origin), LUIPAARDSVLEI STATION MAIN TAXI RANK (Destination) - GPWRDMKRUDITU0801(1001GF1000CV00050265)FROM KAGISO EXT.12 TEMPORARY ALLOCATED TAXI RANK, TURN RIGHT INTO GEBA STREET, PROCEED AND PASS MAIN REEF ROAD, LOAD AND OFFLOAD, PROCEED AND TURN LEFT INTO SEBENZISA DRIVE, PROCEED AND TURN RIGHT INTO KAGISO AVENUE, PROCEED TO KAGISO 1, TURN RIGHT INTO DASTILE STREET, PROCEED AND TURN LEFT INTO AINSLIE

AVENUE, PROCEED AND TURN LEFT INTO MACLEAN STREET, PROCEE AND TURN RIGHT INTO TUDOR ROAD, PROCEED AND TURN LEFT INTO STATION ROAD, PROCEED AND TURN RIGHT INTO WINSOR ROAD, PROCEED AND TURN MAIN REEF ROAD, PROCEE AND TURN RIGHT INTO BARRAT ROAD, PROCEED AND TURN RIGHT INTO THE LUIPAARDSVLEI STATION MAIN TAXI RANK.

DROP OFF AND PICK UP ALONG THE ROUTE.

RETURN ROUTE THE SAME UNTIL SEBENZISA DRIVE:

TURN RIGHT INTO SEBENZISA DRIVE, PROCEED TO RIVERSIDE, TURN LEFT INTO MOOROSI STREET, PROCEED AND TURN LEFT INTO THEMBA DRIVE, PROCEED AND TURN RIGHT INTO KAGISO AVENUE, PROCEED PASS KAGISO MALL, PROCEED AND PASS OLD RANDFONTEIN ROAD, PROCEED AND PASS KAGISO EXT 9, PROCEED INTO SAN PIPER STREET, PROCEED AND TURN LEFT INTO GEBA STREET, PROCEED AND TURN RIGHT INTO KAGISO EXT. 12 TEMPORARY ALLOCATED TAXI RANK

- 7.1.1.6. KRUGERSDORP MAIN TAXI RANK (Pretoria Street) (Origin), WESTGATE SHOPPING MALL MAIN TAXI RANK (Destination) - GPWRDMKRUDITU0813(1000CD1001GC10050266)FROM KRUGERSDORP MAIN TAXI RANK, TURN LEFT INTO PRETORIA STREET, LEFT INTO MARKET STREET, LEFT INTO R28, RIGHT INTO VOORTREKKERS STREET, PROCEED AND PASS ANTHOS CENTRE, DROP OFF AND LOAD, PROCEED TO MONUMENT MALL, DROP OFF AND LOAD, PROCEED TO WITPOORTJIE STATION, DROP OFF AND LOAD, PROCEED TO WILROGATE, DROP OFF, TURN RIGHT INTO RUHAMAH DRIVE, TURN LEFT INTO BONY-DOONE STREET, TURN LEFT INTO WESTGATE TAXI RANK AND BACK SAME ROUTE.
- 7.1.1.7. KRUGERSDORP STATION MAIN TAXI RANK (Origin), RANDFONTEIN STATION MAIN TAXI RANK (Destination) -GPWRDMKRUDITU0803(1000CE1001G110050267)FROM KRUGERSDORP STATION TAXI RANK, TURN RIGHT INTO GEORGE NORTON STREET, TURN RIGHT INTO KRUGER STREET AND LEFT INTO MONUMENT STREET, TURN RIGHT INTO R28, DROP OFF AND LOAD AT LINDELANI, PROCEED TO ROAD HOUSE, DROP OFF AND LOAD PROCEED TO DELMAS MILLING COMPANY, DROP OFF AND LOAD, RIGHT INTO CEMETERY STREET,TURN LEFT INTO RAILWAY STREET PROCEED TO RANDFONTEIN STATION TAXI RANK AND

BACK THE SAME ROUTE TO KRUGERSDORP STATION TAXI RANK.

7.1.1.8. KRUGERSDORP MAIN TAXI RANK (LUIPAARD STREET) (Origin), MAGALIESBURG MAIN TAXI RANK (Destination) -GPWRDMKRUDITU0806(1000CF1001GK00050268)FROM LUIPAARD STREET MAIN TAXI RANK, TURN LEFT INTO LUIPAARD STREET INTO INDUSTRIA STREET, TURN LEFT INTO R24 PROCEED TO TARLTON, DROP OFF AND LOAD, PROCEED TO ORIENT, DROP OFF AND LOAD, PROCEED TO MAGALIESBURG TAXI RANK.

RETURN SAME ON ROUTE

7.1.1.9. KRUGERSDORP MAIN TAXI RANK (Pretoria Street) (Origin), MULDERSDRIFT KOEDOE CAFE TEMPORARY ALLOCATED TAXI RANK (Destination) - GPWRDMKRUDITU0804(1000CD1001GG00050272)KRUGERSDORP PRETORIA STREET TAXI RANK, TURN LEFT INTO PRETORIA STREET, LEFT INTO MARKET STREET PROCEED ONTO THE R28 KADIMA COUNTRY CLUB, DROP OFF AND LOAD, PROCEED TO CHANCLIFF, DROP OFF, PROCEED TO PINEHAVEN GARAGE, DROP OFF AND LOAD, PROCEED AND OFFRAMP AND TURN RIGHT INTO OLD PRETORIA ROAD TO MULDER'S DRIFT CBD, DROP OFF AND LOAD, PROCEED AND RIGHT INTO BEYERS NAUDE, TURN LEFT INTO OLD PRETORIA ROAD, PROCEED TO LION PARK, DROP OFF AND LOAD, PROCEED TO KUDOE CAFÉ, DROP OFF AND LOAD.

RETURN ON SAME ROUTE.

7.1.1.1 KRUGERSDORP MAIN TAXI RANK (LUIPAARD STREET) (Origin), KOSTER MAIN TAXI RANK (Destination) -GPWRDMKRUDITU0808(1000CF1001GH00050273)KRUGERSDORP STATION TAXI RANK, TURN RIGHT INTO GEORGE NORTON STREET, TURN RIGHT INTO KRUGER STREET, TURN LEFT INTO LUIPAARD STREET, PROCEED INTO INDUSTRIA STREET, PROCEEDS INTO R24 TO TARLTON PASS MAGALIESBURG, TURN LEFT INTO THE R509, PROCEED PASS DERBY, PROCEED TO KOSTER, PROCEED AND TURN RIGHT INTO TAXI RANK AND

RETURN ON SAME ROUTE DROP OFF AND LOAD ALONG THE ROUTE.

7.1.1.1 KRUGERSDORP STATION MAIN TAXI RANK (Origin), PARK CITY MAIN TAXI RANK (Johannesburg) (Destination) -GPWRDMKRUDITU0814(1000CE1000Z710050274)KRUGERSDORP STATION TAXI RANK, TURN RIGHT INTO MARKET STREET, PROCEED AND TURN RIGHT INTO LUIPAARD STREET, PROCEED INTO COMMISSIONER, TURN LEFT INTO BARRATT ROAD, PROCEED PASS LUIPAARDSVLEI STATION, PROCEED AND TURN RIGHT INTO VOORTREKKER ROAD, PROCEED INTO ONDEKKERS ROAD, PROCEED PASS WILROGATE, PROCEED

PASS WESTGATE SHOPPING CENTRE, PROCEED DROP OFF AND LOAD AT HORIZON VIEW, PROCEED DROP OFF AND LOAD AT FLORIDA JUNCTION, PROCEED AND DROP OFF AND LOAD AT FLORA CENTRE, PROCEED AND PASS HENDRIK POTGIETER INTERSECTION, PROCEED TO NEWLANDS, BRIXTON, OFF-LOAD. PROCEED TO BRAAMFONTEIN INTO SMITH STREET, TURN RIGHT INTO HARRISON STREET, PROCEED AND TURN LEFT INTO DEVILLIERS STREET, PROCEED AND TURN LEFT INTO WANDERERS STREET, TURN LEFT INTO PARK CITY MAIN TAXI RANK.

RETURN ROUTE

TURN RIGHT INTO WANDERERS STREET, TURN RIGHT INTO DEVILLIERS STREET, RIGHT INTO RISSIK STREET, PROCEED AND TURN LEFT INTO WOLMARANS STREET, PROCEED TO BRAAMFONTEIN, BRIXTON, NEWLANDS, DROP OFF AND LOAD, PROCEED INTO ONDEKKERS ROAD, FLORA CENTRE, DROP OFF AND LOAD, FLORIDA JUNCTION, DROP OFF AND LOAD, HORIZON VIEW, DROP OFF AND LOAD, PROCEED TO WESTGATE SHOPPING CENTRE, DROP OFF, PROCEED TO WILROGATE, DROP OFF, PROCEED TO WITPOORTJIE STATION, DROP OFF, PROCEED AND TURN LEFT INTO BARRATT ROAD, PROCEED TO LUIPAARDSVLEI STATION, DROP OFF, PROCEED AND TURN RIGHT INTO COMMISSIONER STREET, TURN LEFT INTO LUIPAARD STREET, TURN LEFT INTO MARKET STREET AND LEFT INTO KRUGERSDORP STATION MAIN TAXI RANK.

- 7.1.1.1 KRUGERSDORP MAIN TAXI RANK (LUIPAARD STREET) (Origin), MAGALIESBURG MAIN TAXI RANK (Destination) -GPWRDMKRUDITU0812(1000CF1001GK00050275)LUIPAARD STREET MAIN TAXI RANK LEFT INTO LUIPAARD STREET INTO INDUSTRIA STREET, LEFT INTO R24, PROCEED TO TARLTON, DROP OFF AND LOAD, PROCEED TO ORIENT, DROP OFF AND LOAD, PROCEED TO MAGALIESBURG MAIN TAXI RANK AND PROCEED AND TURN LEFT TO R509, RIGHT INTO THEMBALETHU STREET, PROCEED INTO BLAAUWBANK (MOGALE TOWNSHIP) DROP OFF ONLY AND LOAD ON RETURN TO THE MAGALIESBURG MAIN RANK AND RETURN THE SAME ROUTE, DROP OFF AND LOAD TO LUIPAARD STREET MAIN TAXI RANK. RETURN SAME ROUTE
- 7.1.1.1 KRUGERSDORP KEY-WEST SHOPPING CENTER MAIN TAXI RANK (Origin), CARLETONVILLE MAIN TAXI RANK (Destination) GPWRDMKRUDITU0830(1000CG10000M10050276)FROM KEY-WEST TAXI RANK, TURN INTO PAARDEKRAAL AVENUE, PROCEED AND TURN RIGHT INTO WINDSOR ROAD, PROCEED INTO MAIN REEF ROAD, PROCEED AND TURN RIGHT INTO R559, PROCEED AND PASS FINSBURY, PROCEED AND PASS THE HIGHWAY SPAR, PROCEED AND PASS VLEIKOP, PROCEED AND TURN RIGHT INTO R501, PROCEED PASS BLYBANK, PROCEED AND PASS RAILWAY STREET, PROCEED AND TURN LEFT INTO ANNAN ROAD, PROCEED AND TURN RIGHT INTO ONYX, PROCEED AND TURN LEFT INTO CARLTONVILLE MAIN TAXI RANK.

RETURN USING THE SAME ROUTE

- 7.1.1.1 KEY-WEST TEMPORARY ALLOCATRED TAXI RANK (KRUGERSDORP) (Origin), BEKKERSDAL MAIN TAXI RANK (WESTONARIA) (Destination) - GPWRDMKRUDITU0821(1001GS10001410050277)FROM KRUGERSDORP (KEY-WEST) TEMPORARY ALLOCATED TAXI RANK, TURN RIGHT PAARDEKRAAL DRIVE, TURN RIGHT INTO WINDSOR ROAD, R28, PROCEED INTO MAIN REEF ROAD, PROCEED TO RANDFONTEIN, PROCEED AND TURN LEFT INTO KGOMOYATLHABA, PROCEED TO BEKKERSDAL MAIN TAXI RANK AND BACK ON THE SAME ROUTE TO KRUGERSDORP (KEY-WEST) TEMPORARY ALLOCATED TAXI RANK. RETURN BACK THE SAME ROUTE
- 7.1.1.1 KRUGERSDORP STATION MAIN TAXI RANK (Origin), HEUNINGKLIP TEMPORARY ALLOCATED TAXI RANK (Pineheaven Loading Area) (Destination) - GPWRDMKRUDITU0833(1000CE1001GQ00050278)FROM KRUGERSDORP MAIN TAXI RANK, LOAD, TURN LEFT INTO FOUNTAIN STREET PROCEED INTO PRETORIA STREET, TURN LEFT INTO MARKET STREET, PROCEED AND TURN LEFT INTO PAARDEKRAAL ROAD, PROCEED STRAIGHT INTO R28, PROCEED TO PINEHEAVEN, TURN INTO N14, PROCEED TO HEUNINGKLIP, DROP OFF AND LOAD, PROCEED TO KROMDRAAI, MAKE A U-TURN AND RETURN BACK TO PINEHEAVEN TEMPORARY ALLOCATED TAXI RANK.

RETURN BACK USING SAME ROUTE.

- 7.1.1.1 KRUGERSDORP MAIN TAXI RANK (LUIPAARD STREET) (Origin), KROMDRAAI TEMPORARY ALLOCATED TAXI RANK (Destination) - GPWRDMKRUDITU0832(1000CF1001GP00050279)FROM KRUGERSDORP MAIN TAXI RANK, LOAD, TURN RIGHT INTO FOUNTAIN STREET, TURN RIGHT INTO FOURTH STREET, TURN LEFT INTO ROBERT BROOM STREET, AND TURN RIGHT INTO R563 TO STERKFONTEIN, DROP OFF AND LOAD, PROCEED AND TURN RIGHT INTO KROMDRAAI ROAD, PROCEED INTO KROMDRAAI TEMPORARY ALLOCATED TAXI RANK. DROP OFF AND LOAD. RETURN BACK USING SAME ROUTE.
- 7.1.1.1 KRUGERSDORP MAIN TAXI RANK (LUIPAARD STREET) (Origin), HEKPOORT TEMPORARY ALLOCATED TAXI RANK (Destination) - GPWRDMKRUDITU0834(1000CF1001GR00050280)FROM KRUGERSDORP MAIN TAXI RANK,

LOAD, TURN RIGHT INTO FOUNTAIN STREET, TURN RIGHT INTO FOURTH STREET, TURN LEFT INTO ROBERT BROOM STREET, AND TURN RIGHT INTO R563 TO STERKFONTEIN, DROP OFF AND LOAD, PROCEED TO T-JUNCTION TURN RIGHT INTO R560, PROCEED TO SHAMBECK, DROP OFF AND LOAD, MAKE A U-TURN AND PROCEED WITH R560 TO HEKPOORT TEMPORARY ALLOCATED TAXI RANK. DROP OFF AND LOAD

- 7.1.1.1 KRUGERSDORP MAIN TAXI RANK (Pretoria Street) (Origin), TSHEPISONG TEMPORARY ALLOCATED TAXI RANK (Destination) GPWRDMKRUDITU0828(1000CD1001GN00050281)KRUGERSDORP MAIN TAXI RANK, TURN LEFT INTO PRETORIA STREET, PROCEED AND TURN RIGHT INTO PARDEKRAAL DRIVE AND LEFT INTO WINDSOR ROAD PROCEED AND TURN RIGHT INTO STATION ROAD, TURN RIGHT INTO TUDOR ROAD, LEFT INTO MCLEAN STREET PROCEED AND TURN RIGHT INTO ADCOCK (R558), PROCEED AND TURN RIGHT INTO LERATONG MAIN TAXI RANK, DROP OFF AND TURN RIGHT INTO ADCOCK (R558), PROCEED INTO IMPALA ROAD (R558) TURN RIGHT AT THE SECOND TURN OFF INTO TSHEPISONG, DROP OFF AND LOAD, PROCEED TO EBUMNANDINI, DROP OFF AND LOAD, PROCEED AND TURN RIGHT INTO SANDPIPER STREET, LOAD AND OFF-LOAD, PROCEED TO KAGISO AVENUE, LOAD AND OFF-LOAD, TURN LEFT INTO MARKET STREET, DROP OFF AT KRUGERSDORP LIBRARY, PROCEED AND TURN LEFT INTO COMMISSIONER STREET, DROP OFF AT ACKERMANS, PROCEED AND TURN RIGHT INTO FOUNTAIN STREET, DROP OFF AT ACKERMANS, PROCEED AND TURN RIGHT INTO FOUNTAIN STREET, DROP OFF.
- 7.1.1.1 KRUGERSDORP MAIN TAXI RANK (LUIPAARD STREET) (Origin), BRANDVLEI DROP OFF POINT AT RISING SUN STORE (Destination) - GPWRDMKRUDITU0831(1000CF1001GO00050282)LUIPAARD STREET MAIN TAXI RANK, TURN LEFT INTO LUIPAARDS STREET, PROCEED INTO INDUSTRIAL ROAD, PROCEED LEFT INTO R24, PROCEED TO TARLTON POST OFFICE, LOAD AND OFF LOAD, TURN LEFT INTO R41, PROCEED TO BRANDVLEI RISING SUN SUPERMARKET, DROP OFF AND LOAD, AND RETURN SAME ROUTE TO LUIPAARD STREET MAIN TAXI RANK.RETURN USING SAME ROUTE

7.1.1.2 KRUGERSDORP STATION MAIN TAXI RANK (Origin), Burgersfort Taxi Rank (Destination) -GPWRDM(KRUDITU)0824(1000CE5000ZA10132917)FROM KAGISO LERATONG MAIN TAXI RANK LOAD, TURN RIGHT INTO ADCOCK STREET, TURN RIGHT INTO MAIN REEF ROAD TO RANDFONTEIN, PROCEED AND TURN RIGHT INTO M13 PROCEED STRAIGHT AND JOIN R28, PROCEED STRAIGHT AND JOIN N1, OFF RAMP INTO ZAMBEZI TURN LEFT INTO MOLOTO ROAD PROCEED AND TURN RIGHT INTO DENNILTON GROBLERSDAL ROAD PROCEED STRAIGHT AND TURN LEFT INTO R25, PROCEED STRAIGHT AND PASS GROBLERSDAL, PASS MOTETEMA, PASS TAFELKOP, PROCEED TO JANE FURSE PROCEED STRAIGHT INTO BURGERSFORT TAXI RANK, DROP OFF AND LOAD RETURN BACK THE SAME ROUTE. FROM KRUGERSDORP MAIN TAXI RANK LOAD, PROCEED STRAIGHT INTO FOUNTAIN STREET,TURN RIGHT

INTO VON BRANDIS STREET, TURN RIGHT INTO FOURTH AVENUE, TURN LEFT INTO FOUNTAIN STREET, TURN RIGHT INTO VON BRANDIS STREET, TURN RIGHT INTO FOURTH AVENUE, TURN LEFT INTO ROBERT BROOM STREET, TURN RIGHT INTO R563, PROCEED INTO FOURWAY STOP, PROCEED AND PASS STERKFONTEIN HOSPITAL, PROCEED STRAIGHT INTO MARUPENG, PROCEED STRAIGHT INTO FESTIVE, PROCEED AND TURN LEFT INTO R560 TO BEKKERSKOOL, PROCEED STRAIGHT INTO SCHUMBURG SCHOOL, PROCEED STRAIGHT AND PASS SKEERPOORT DROP OF AND LOAD, PROCEED AND TURN LEFT INTO R511, TURN RIGHT INTO CROCODILE ROAD, PROCEED STRAIGHT INTO BRITS MAIN TAXI RANK DROP OFF AND LOAD, AND RETURN BACK SAME ROUTE TO KRUGERSDORP MAIN TAXI RANK.

1) AOGPGP0120217 7	2) T.W BUTHELEZI 7507055344086	, , ,	GALE CITY, KAGISO, 1754 GREATER RP TAXI ASSOCIATION
4) not available	New OL	5) 1 x 15 (Seating))
6)		Gazette Number:	GPGWR274(NEW APPLICATIONS) (03 Apr 2017)

- 7.1.) Proposed List of Routes
- 7.1.1.) Minibus taxi-type service
- 7.1.1.1. Kagiso Main Taxi Rank (Kagiso) (Origin), Vlakfontein Temporary Allocated Taxi Rank (Destination) -GPWRDMGKTA0401(1000CB1001F310050148)FROM KAGISO MAIN TAXI RANK, LOAD, TURN RIGHT INTO SEBENZISA DRIVE, TURN LEFT INTO GEBA STREET, PROCEED AND TURN RIGHT INTO JACOB STREET, TURN RIGHT INTO ADCOCK STREET, PROCEED INTO IMPALA ROAD, PROCEED TO VLAKFONTEIN TEMPORARY ALLOCATED TAXI RANK, DROP OFF AND LOAD AND RETURN USING SAME ROUTE
- 7.1.1.2. KAGISO EXT 8 TEMPORARY ALLOCATED TAXI RANK (OTLEGA STREET) (Origin), Leratong Hospital Main Taxi Rank (Destination) - GPWRDMGKTA0422(1001FG1000CO00050149)FROM KAGISO EXT 8 TEMPORARY ALLOCATED TAXI RANK, LOAD, PROCEED INTO OTLEGA STREET, TURN LEFT INTO GEBA STREET, TURN RIGHT INTO JACOB STREET, TURN RIGHT INTO ADCOCK STREET, TURN RIGHT INTO LERATONG HOSPITAL MAIN TAXI RANK, DROP OFF AND LOAD.RETURN USING THE SAME ROUTE

- 7.1.1.3. Kagiso Ext 12 Main Taxi Rank (Origin), Leratong Hospital Main Taxi Rank (Destination) -GPWRDMGKTA0418(1001FC1000CO00050130)FROM KAGISO EXT 12 MAIN TAXI RANK, LOAD, TURN RIGHT INTO GEBA STREET, PROCEED AND TURN RIGHT INTO MAIN REEF ROAD, PROCEED AND TURN LEFT INTO ADCOCK STREET, TURN LEFT INTO THE LERATONG HOSPITAL MAIN TAXI RANK, DROP OFF AND LOAD.RETURN BACK USING SAME ROUTE
- 7.1.1.4. Kagiso Ext 12 Main Taxi Rank (Origin), CHAMDOR PILLANS STREET DROP OFF AND PICK UP POINT (Destination) -GPWRDMGKTA0419(1001FC1001FE00050131)FROM KAGISO EXT 12 MAIN TAXI RANK, LOAD, TURN RIGHT INTO GEBA STREET, TURN LEFT INTO JACOB STREET, PROCEED AND TURN RIGHT INTO FRANSEN STREET, TURN LEFT INTO MCLEAN STREET AND TURN LEFT INTO PILLANS STREET, DROP OFF AND LOAD, PROCEED AND TURN LEFT INTO JACOB STREET, TURN RIGHT INTO GEBA AND PROCEED TO KAGISO EXT 12 MAIN TAXI RANK.
- 7.1.1.5. KAGISO EXT 12, 13, 14 MAIN TAXI RANK AT GEBA STREET (Origin), Monument Shopping Center Taxi Rank (Krugersdorp) (Destination) - GPWRDMGKTA0417(1001FF1000CW00050132)FROM KAGISO EXT 12, 13, 14 MAIN TAXI RANK AT GEBA STREET, LOAD, TURN RIGHT INTO GEBA STREET, TURN LEFT INTO JACOB STREET, AND TURN RIGHT FRASEN STREET, TURN RIGHT INTO MCLEAN, TURN LEFT INTO ADCOCK STREET, PROCEED PASS MAIN STREET, TURN RIGHT INTO BARRAT STREET, TURN LEFT INTO VOORTREKKER ROAD, PROCEED AND TURN RIGHT INTO MONUMENT SHOPPING COMPLEX MAIN TAXI RANK, DROP OFF AND LOAD, RETURN USING THE SAME ROUTE BACK TO KAGISO EXT 12, 13 AND 14 TAXI RANK AT GEBA STREET.
- 7.1.1.6. KAGISO EXT 6 TEMPORARY ALLOCATED TAXI RANK (BOMENO STREET) (Origin), LERATONG HOSPITAL MAIN TAXI RANK (Destination) - GPWRDMGKTA0421(1001FH1001FB00050133)FROM KAGISO EXT 6 TEMPORARY ALLOCATED TAXI RANK, LOAD, PROCEED INTO BOMENO STREET, TURN LEFT INTO UTHWANONG STREET, PROCEED AND TURN RIGHT INTO GEBA STREET, TURN LEFT INTO MAIN REEF ROAD, TURN LEFT INTO ADCOCK STREET, PROCEED AND TURN LEFT INTO LERATONG HOSPITAL MAIN TAXI RANK, DROP OFF AND LOAD.RETURN USING SAME ROUTE.
- 7.1.1.7. Kagiso Ext 12 Main Taxi Rank (Origin), LUIPAARDSVLEI STATION MAIN TAXI RANK (Destination) -GPWRDMGKTA0416(1001FC1000CV00050134)FROM KAGISO EXT.12 MAIN TAXI RANK, LOAD, TURN RIGHT INTO GEBA STREET, PROCEED AND TURN LEFT INTO JACOB STREET, PROCEED AND TURN RIGHT INTO FRANSEN STREET, PROCEED AND TURN RIGHT INTO MACLEAN STREET, PROCEED AND TURN LEFT INTO ADCOCK STREET, PROCEED PASS MAIN REEF ROAD, TURN LEFT INTO BARRAT ROAD, TURN LEFT INTO THE LUIPAARDSVLEI STATION MAIN TAXI RANK, DROP OFF AND LOAD. RETURN USING THE SAME ROUTE BACK TO KAGISO MAIN TAXI RANK
- 7.1.1.8. Kagiso Main Taxi Rank (Kagiso) (Origin), Leratong Hospital Main Taxi Rank (Destination) -GPWRDMGKTA0423(1000CB1000CO00050135)FROM KAGISO MAIN TAXI RANK, LOAD, TURN LEFT INTO KAGISO AVENUE, PROCEED TO KAGISO MALL, DROP OFF, TURN LEFT INTO MAIN REEF AND TURN LEFT NTO ADCOCK STREET, PROCEED AND TURN LEFT INTO LERATONG HOSPITAL MAIN TAXI RANK, DROP OFF AND LOAD. RETURN USING SAME ROUTE.
- 7.1.1.9. KAGISO MAIN TAXI RANK (SONOP GARAGE) (Origin), Johannesburg Temporary allocated Taxi Rank (C/o Plein and King George Street) (Destination) GPWRDMGKTA0404(1001F91001F710050136)FROM KAGISO MAIN TAXI RANK, LOAD, TURN RIGHT INTO KAGISO AVENUE, PROCEED AND JOIN TUDOR ROAD. TURN LEFT INTO STATION STREET AND TURN RIGHT INTO WINDSOR ROAD, PROCEED AND TURN LEFT INTO LUIPAARD STREET, TURN RIGHT INTO BARRAT ROAD, PROCEED INTO ONTDEKKERS ROAD, PROCEED INTO SMITH STREET, TURN RIGHT INTO KING GEORGE STREET, TURN RIGHT INTO NOORD STREET, DROP OFF AND LOAD.
- 7.1.1.1 Kagiso Main Taxi Rank (Kagiso) (Origin), Chamdor Industrial area (* Round route back to origin) (Destination) -GPWRDMGKTA0403(1000CB1001F600050137)FROM KAGISO MAIN TAXI RANK, LOAD, TURN RIGHT INTO KAGISO AVENUE, TURN RIGHT INTO JACOB STREET, PROCEED AND TURN LEFT INTO FRANSEN STREET, PROCEED AND TURN RIGHT INTO MACLEAN STREET, TURN RIGHT INTO ADCOCK STREET IN CHAMDOR, DROP OFF AND LOAD, TURN BACK AND RETURN BACK USING SAME ROUTE TO KAGISO MAIN TAXI RANK.
- 7.1.1.1 Leratong Hospital Main Taxi Rank (Origin), WITPOORTJIE SHOPPING CENTER MAIN TAXI RANK (Destination) -GPWRDMGKTA0420(1000CO1001FI00050138)FROM LERATONG HOSPITAL MAIN TAXI RANK, LOAD, TURN LEFT INTO ADCOCK STREET, TURN RIGHT INTO SHANNON STREET, TURN LEFT INTO BELL STREET, TURN RIGHT INTO DUBLIN STREET AND TURN RIGHT INTO OLIVER STREET, PROCEED UNTIL PICK N' PAY SHOPPING CENTRE, DROP OFF AND LOAD. RETURN BACK USING SAME ROUTE
- 7.1.1.1 Leratong Hospital Main Taxi Rank (Origin), CHAMDOR DROP OFF AND PICK UP POINT AT FRANSEN STREET (Destination) - GPWRDMGKTA0412(1000CO1001FD00050139)FROM LERATONG HOSPITAL MAIN TAXI RANK, LOAD, TURN LEFT INTO ADCOCK STREET, TURN LEFT INTO MCLEAN STREET, PROCEED AND TURN LEFT INTO FRANSEN STREET, TURN LEFT INTO JACOB STREET AND TURN RIGHT INTO ADCOCK AVENUE, PROCEED AND TURN RIGHT INTO LERATONG HOSPITAL MAIN TAXI RANK.DROP OFF AND PICK UP ALONG THE ROUTE
- 7.1.1.1 KAGISO MAIN TAXI RANK (SONOP GARAGE) (Origin), LERATONG HOSPITAL MAIN TAXI RANK (Destination) -

GPWRDMGKTA0410(1001F91001FB00050140)FROM KAGISO SONOP MAIN TAXI RANK, LOAD, TURN RIGHT INTO SEBENZISA STREET, TURN LEFT INTO MOOROSI, TURN LEFT INTO THEMBA STREET, AND TURN LEFT INTO KAGISO AVENUE, AND TURN RIGHT INTO SEBENZISA STREET, AND TURN LEFT INTO GEBA STREET, AND TURN RIGHT INTO JACOB STREET, AND TURN RIGHT INTO ADCOCK STREET, AND ENTER THE LERATONG HOSPITAL MAIN TAXI RANK, DROP OFF AND LOAD AND RETURN USING SAME ROUTE.

7.1.1.1 KAGISO MAIN TAXI RANK (SONOP GARAGE) (Origin), PRETORIA STATION MAIN TAXI RANK (BOSMAN STREET) (Destination) - GPWRDMGKTA0407(1001F91001FJ10050141)FROM KAGISO SONOP MAIN TAXI RANK, LOAD, TURN RIGHT INTO KAGISO AVENUE, TURN LEFT INTO STATION ROAD, TURN LEFT INTO WINDSOR STREET, TURN RIGHT INTO PARDEKRAAL ROAD, TURN LEFT INTO LUIPAARD STREET, TURN RIGHT INTO MARKET, PROCEED INTO R28, PROCEED AND JOIN N14, PROCEED UNTIL YOU ENTER BEN SCHOEMAN ROAD, PROCEED AND ENTER PRETORIA AT C-MAXIMUM PRISON ON POTGIETER STREET, TURN RIGHT INTO JACOB MAREE STREET, PROCEED AND ENTER BOSMAN STREET MAIN TAXI RANK, DROP OFF AND LOAD,

ALTENATIVELY,

FROM POTGIETER STREET, TURN LEFT INTO PROES STREET, TURN LEFT INTO JERUSALEM STREET AND PROCEED TO MARABASTAD TAXI RANK, OFFLOAD ONLY AND RETURN BACK TO BOSMAN STATION MAIN TAXI RANK.RETURN BACK THE SAME ROUTE TO KAGISO SONOP MAIN TAXI RANK

7.1.1.1 KAGISO MAIN TAXI RANK (SONOP GARAGE) (Origin), KRUGERSDORP MAIN TAXI RANK (Pretoria Street) (Destination) - GPWRDMGKTA0409(1001F91000CD00050142)FROM KAGISO SONOP MAIN TAXI RANK, LOAD, TURN RIGHT INTO KAGISO AVENUE, PROCEED TO KAGISO 1, TURN RIGHT INTO DASTILE STREET, PROCEED AND TURN LEFT INTO AINSLIE AVENUE, PROCEED AND TURN LEFT INTO MACLEAN STREET, PROCEED AND TURN RIGHT INTO TUDOR ROAD, PROCEED AND TURN LEFT INTO STATION ROAD, PROCEED AND TURN LEFT INTO WINSOR ROAD, PROCEED AND TURN RIGHT INTO R28 PAARDEKRAAL ROAD, TURN LEFT INTO COMMISSIONER STREET, TURN RIGHT INTO FOUNTAIN STREET, PROCEED AND TURN RIGHT INTO PRETORIA STREET, PROCEED AND ENTER THE KRUGERSDORP PRETORIA STREET MAIN TAXI RANK, DROP OF AND LOAD.

ALTERNATIVE ROUTE:

FROM CNR SEBENZISA AND KAGISO DRIVE MINI RANK, TURN LEFT INTO SEBENZISA DRIVE, PROCEED AND PASS KAGISO AVENUE, PROCEED AND TURN LEFT INTO MOOROSI STREET, PROCEED AND TURN LEFT INTO THEMBA DRIVE, PROCEED AND TURN LEFT INTO KAGISO AVENUE, PROCEED AND TURN LEFT INTO OTLEGA DRIVE, PROCEED AND TURN RIGHT INTO K13, PROCEED INTO PAARDEKRAAL DRIVE R28, PROCEED AND TURN LEFT INTO LUIPAARD STREET, PROCEED AND TURN RIGHT INTO MARKET STREET, PROCEED AND TURN LEFT INTO COMMISSIONER STREET, PROCEED AND TURN RIGHT INTO FOUNTAIN STREET, PROCEED AND TURN RIGHT INTO FOUNTAIN STREET, PROCEED AND TURN RIGHT INTO PRETORIA STREET, PROCEED AND ENTER THE KRUGERSDORP PRETORIA STREET MAIN TAXI RANK.

RETURN USING SAME ROUTES

- 7.1.1.1 KAGISO MAIN TAXI RANK (SONOP GARAGE) (Origin), LUIPAARDSVLEI STATION MAIN TAXI RANK (Destination) -GPWRDMGKTA0408(1001F91000CV00050143)FROM KAGISO SONOP MAIN TAXI RANK, LOAD, TURN RIGHT INTO KAGISO AVENUE, PROCEED TO KAGISO 1, TURN RIGHT INTO DASTILE STREET, PROCEED AND TURN LEFT INTO AINSLIE AVENUE, PROCEED AND TURN LEFT INTO MACLEAN STREET, PROCEED AND TURN RIGHT INTO TUDOR ROAD, PROCEED AND TURN LEFT INTO STATION ROAD, PROCEED AND TURN RIGHT INTO WINSOR ROAD, PROCEED AND TURN LEFT MAIN REEF ROAD, PROCEED AND TURN RIGHT INTO BARRAT ROAD, PROCEED AND TURN RIGHT INTO THE LUIPAARDSVLEI STATION MAIN TAXI RANK, DROP OFF AND LOAD. RETURN THE SAME ROUTE DROP OFF AND PICK UP ALONG THE ROUTE.
- 7.1.1.1 KAGISO MAIN TAXI RANK (SONOP GARAGE) (Origin), Monument Shopping Center Taxi Rank (Krugersdorp) (Destination) GPWRDMGKTA0405(1001F91000CW00050144)FROM KAGISO SONOP MAIN TAXI RANK, LOAD, TURN RIGHT INTO KAGISO AVENUE, PROCEED TO KAGISO 1, TURN RIGHT INTO DASTILE STREET, PROCEED AND TURN LEFT INTO MACLEAN STREET, PROCEED AND TURN LEFT INTO TUDOR ROAD, PROCEED AND TURN LEFT INTO MACLEAN STREET, PROCEED AND TURN RIGHT INTO TUDOR ROAD, PROCEED AND TURN LEFT INTO STATION ROAD, PROCEED AND TURN RIGHT INTO WINSOR ROAD, PROCEED AND TURN LEFT MAIN REEF ROAD, PROCEED AND TURN RIGHT INTO BARRAT ROAD, TURN LEFT RESNICK STREET, PROCEED AND TURN LEFT INTO VOORTREKKER ROAD, PROCEED AND TURN RIGHT INTO ATHOS CENTER TEMPORARY ALLOCATED TAXI RANK DROP OFF AND LOAD AND RETURN BACK USING SAME ROUTE.
- 7.1.1.1 KAGISO MAIN TAXI RANK (SONOP GARAGE) (Origin), Westgate Main Taxi Rank (Roodepoort) (Destination) -GPWRDMGKTA0406(1001F91001F810050145)FROM KAGISO SONOP MAIN TAXI RANK, LOAD, TURN RIGHT INTO KAGISO AVENUE, PROCEED INTO TUDOR ROAD, PROCEED AND TURN LEFT INTO STATION STREET, TURN LEFT INTO WINDSOR ROAD, AND TURN LEFT INTO LUIPAARD ROAD, PROCEED AND TURN RIGHT INTO BARRAT ROAD, TURN RIGHT INTO ONTDEKKERS ROAD, PROCEED AND TURN RIGHT INTO BOONEY-DOONE STREET, TURN RIGHT INTO WEST GATE SHOPPING CENTRE MAIN TAXI RANK. DROP OFF AND LOAD.RETURN BACK USING SAME ROUTE DROP OFF AND LOAD AT WILRO GATE AND PRINCESS CROSSING ON FORWARD AND RETURN TRIPS.

- 7.1.1.1 KAGISO MAIN TAXI RANK (SONOP GARAGE) (Origin), Kagiso Ext 12 Main Taxi Rank (Destination) -GPWRDMGKTA0411(1001F91001FC00050146)FROM KAGISO SONOP MAIN RANK, LOAD TURN RIGHT INTO SEBENZISA STREET, TURN RIGHT TO GEBA STREET, PROCEED PASS MAIN REEF ROAD UNTIL KAGISO EXT 12 MAIN TAXI RANK, DROP OFF AND PICK UP, TURN LEFT INTO SANPIPER STREET, PROCEED TO SWANNEVILLE AND DROP OFF ALONG THE ROUTE. RETURN TO KAGISO SONOP ON THE SAME ROUTE
- 7.1.1.2 Kagiso Main Taxi Rank (Kagiso) (Origin), Witpoortjie Shopping Center Temporary allocated Taxi Rank (Destination) -GPWRDMGKTA0402(1000CB1001F500050147)FROM KAGISO MAIN TAXI RANK, LOAD, TURN RIGHT INTO SEBENZISA DRIVE, TURN LEFT INTO GEBA STREET, TURN RIGHT INTO ADCOCK STREET, TURN RIGHT INTO SHANON STREET, TURN LEFT INTO BELL STREET, PROCEED AND TURN RIGHT INTO DUBLIN STREET, PROCEED AND TURN RIGHT INTO OLIVER STREET, TURN RIGHT INTO WITPOORTJIE SHOPPING CENTER TEMPORARY ALLOCATED TAXI RANK. DROP OFF AND LOAD AND RETURN BACK USING SAME ROUTE.

1) AOGPGP0120217 2) SYDNEY XOLANI D 9 7411195325081	LAMINI 3) 3697 NGALONKULU STREET, KAGISO, MOGALE CITY, 1754 GREATER KRUGERSDORP TAXI ASSOCIATION
4) not available New OL6)	5) 1 x 15 (Seating) Gazette Number: GPGWR274(NEW APPLICATIONS) (03 Apr 2017)

- 7.1.) Proposed List of Routes
- 7.1.1.) Minibus taxi-type service
- 7.1.1.1. KAGISO MAIN TAXI RANK (SONOP GARAGE) (Origin), Monument Shopping Center Taxi Rank (Krugersdorp) (Destination) - GPWRDMGKTA0405(1001F91000CW00050144)FROM KAGISO SONOP MAIN TAXI RANK, LOAD, TURN RIGHT INTO KAGISO AVENUE, PROCEED TO KAGISO 1, TURN RIGHT INTO DASTILE STREET, PROCEED AND TURN LEFT INTO AINSLIE AVE, PROCEED AND TURN LEFT INTO MACLEAN STREET, PROCEED AND TURN RIGHT INTO TUDOR ROAD, PROCEED AND TURN LEFT INTO STATION ROAD, PROCEED AND TURN RIGHT INTO WINSOR ROAD, PROCEED AND TURN LEFT MAIN REEF ROAD, PROCEED AND TURN RIGHT INTO BARRAT ROAD, TURN LEFT RESNICK STREET, PROCEED AND TURN LEFT INTO VOORTREKKER ROAD, PROCEED AND TURN RIGHT INTO ATHOS CENTER TEMPORARY ALLOCATED TAXI RANK DROP OFF AND LOAD AND RETURN BACK USING SAME ROUTE.
- 7.1.1.2. KAGISO MAIN TAXI RANK (SONOP GARAGE) (Origin), Westgate Main Taxi Rank (Roodepoort) (Destination) -GPWRDMGKTA0406(1001F91001F810050145)FROM KAGISO SONOP MAIN TAXI RANK, LOAD, TURN RIGHT INTO KAGISO AVENUE, PROCEED INTO TUDOR ROAD, PROCEED AND TURN LEFT INTO STATION STREET, TURN LEFT INTO WINDSOR ROAD, AND TURN LEFT INTO LUIPAARD ROAD, PROCEED AND TURN RIGHT INTO BARRAT ROAD, TURN RIGHT INTO ONTDEKKERS ROAD, PROCEED AND TURN RIGHT INTO BOONEY-DOONE STREET, TURN RIGHT INTO WEST GATE SHOPPING CENTRE MAIN TAXI RANK. DROP OFF AND LOAD.RETURN BACK USING SAME ROUTE DROP OFF AND LOAD AT WILRO GATE AND PRINCESS CROSSING ON FORWARD AND RETURN TRIPS.
- 7.1.1.3. KAGISO MAIN TAXI RANK (SONOP GARAGE) (Origin), KRUGERSDORP MAIN TAXI RANK (Pretoria Street) (Destination) - GPWRDMGKTA0409(1001F91000CD00050142)FROM KAGISO SONOP MAIN TAXI RANK, LOAD, TURN RIGHT INTO KAGISO AVENUE, PROCEED TO KAGISO 1, TURN RIGHT INTO DASTILE STREET, PROCEED AND TURN LEFT INTO AINSLIE AVENUE, PROCEED AND TURN LEFT INTO MACLEAN STREET, PROCEED AND TURN RIGHT INTO TUDOR ROAD, PROCEED AND TURN LEFT INTO STATION ROAD, PROCEED AND TURN LEFT INTO WINSOR ROAD, PROCEED AND TURN RIGHT INTO R28 PAARDEKRAAL ROAD, TURN LEFT INTO COMMISSIONER STREET, TURN RIGHT INTO FOUNTAIN STREET, PROCEED AND TURN RIGHT INTO PRETORIA STREET, PROCEED AND ENTER THE KRUGERSDORP PRETORIA STREET MAIN TAXI RANK, DROP OF AND LOAD.

ALTERNATIVE ROUTE: FROM CNR SEBENZISA AND KAGISO DRIVE MINI RANK, TURN LEFT INTO SEBENZISA DRIVE, PROCEED AND PASS KAGISO AVENUE, PROCEED AND TURN LEFT INTO MOOROSI STREET, PROCEED AND TURN LEFT INTO THEMBA DRIVE, PROCEED AND TURN LEFT INTO KAGISO AVENUE, PROCEED AND TURN LEFT INTO OTLEGA DRIVE, PROCEED AND TURN RIGHT INTO K13, PROCEED INTO PAARDEKRAAL DRIVE R28, PROCEED AND TURN LEFT INTO LUIPAARD STREET, PROCEED AND TURN RIGHT INTO MARKET STREET, PROCEED AND TURN LEFT INTO COMMISSIONER STREET,PROCEED AND TURN RIGHT INTO FOUNTAIN STREET, PROCEED AND TURN RIGHT INTO PRETORIA STREET, PROCEED AND TURN RIGHT INTO FOUNTAIN STREET, PROCEED AND TURN RIGHT INTO PRETORIA STREET, PROCEED AND ENTER THE KRUGERSDORP PRETORIA STREET MAIN TAXI RANK. RETURN USING SAME ROUTES

7.1.1.4. KAGISO MAIN TAXI RANK (SONOP GARAGE) (Origin), LUIPAARDSVLEI STATION MAIN TAXI RANK (Destination) -

GPWRDMGKTA0408(1001F91000CV00050143)FROM KAGISO SONOP MAIN TAXI RANK, LOAD, TURN RIGHT INTO KAGISO AVENUE, PROCEED TO KAGISO 1, TURN RIGHT INTO DASTILE STREET, PROCEED AND TURN LEFT INTO AINSLIE AVENUE, PROCEED AND TURN LEFT INTO MACLEAN STREET, PROCEED AND TURN RIGHT INTO TUDOR ROAD, PROCEED AND TURN LEFT INTO STATION ROAD, PROCEED AND TURN RIGHT INTO WINSOR ROAD, PROCEED AND TURN LEFT MAIN REEF ROAD, PROCEED AND TURN RIGHT INTO BARRAT ROAD, PROCEED AND TURN RIGHT INTO THE LUIPAARDSVLEI STATION MAIN TAXI RANK, DROP OFF AND LOAD. RETURN THE SAME ROUTE DROP OFF AND PICK UP ALONG THE ROUTE.

- 7.1.1.5. KAGISO MAIN TAXI RANK (SONOP GARAGE) (Origin), LERATONG HOSPITAL MAIN TAXI RANK (Destination) -GPWRDMGKTA0410(1001F91001FB00050140)FROM KAGISO SONOP MAIN TAXI RANK, LOAD, TURN RIGHT INTO SEBENZISA STREET, TURN LEFT INTO MOOROSI, TURN LEFT INTO THEMBA STREET, AND TURN LEFT INTO KAGISO AVENUE, AND TURN RIGHT INTO SEBENZISA STREET, AND TURN LEFT INTO GEBA STREET, AND TURN RIGHT INTO JACOB STREET, AND TURN RIGHT INTO ADCOCK STREET, AND ENTER THE LERATONG HOSPITAL MAIN TAXI RANK, DROP OFF AND LOAD AND RETURN USING SAME ROUTE.
- 7.1.1.6. KAGISO MAIN TAXI RANK (SONOP GARAGE) (Origin), PRETORIA STATION MAIN TAXI RANK (BOSMAN STREET) (Destination) - GPWRDMGKTA0407(1001F91001FJ10050141)FROM KAGISO SONOP MAIN TAXI RANK, LOAD, TURN RIGHT INTO KAGISO AVENUE, TURN LEFT INTO STATION ROAD, TURN LEFT INTO WINDSOR STREET, TURN RIGHT INTO PARDEKRAAL ROAD, TURN LEFT INTO LUIPAARD STREET, TURN RIGHT INTO MARKET, PROCEED INTO R28, PROCEED AND JOIN N14, PROCEED UNTIL YOU ENTER BEN SCHOEMAN ROAD, PROCEED AND ENTER PRETORIA AT C-MAXIMUM PRISON ON POTGIETER STREET, TURN RIGHT INTO JACOB MAREE STREET, PROCEED AND ENTER BOSMAN STREET MAIN TAXI RANK, DROP OFF AND LOAD,

ALTENATIVELY,

FROM POTGIETER STREET, TURN LEFT INTO PROES STREET, TURN LEFT INTO JERUSALEM STREET AND PROCEED TO MARABASTAD TAXI RANK, OFFLOAD ONLY AND RETURN BACK TO BOSMAN STATION MAIN TAXI RANK.RETURN BACK THE SAME ROUTE TO KAGISO SONOP MAIN TAXI RANK

- 7.1.1.7. Leratong Hospital Main Taxi Rank (Origin), WITPOORTJIE SHOPPING CENTER MAIN TAXI RANK (Destination) -GPWRDMGKTA0420(1000CO1001FI00050138)FROM LERATONG HOSPITAL MAIN TAXI RANK, LOAD, TURN LEFT INTO ADCOCK STREET, TURN RIGHT INTO SHANNON STREET, TURN LEFT INTO BELL STREET, TURN RIGHT INTO DUBLIN STREET AND TURN RIGHT INTO OLIVER STREET, PROCEED UNTIL PICK N' PAY SHOPPING CENTRE, DROP OFF AND LOAD. RETURN BACK USING SAME ROUTE
- 7.1.1.8. Leratong Hospital Main Taxi Rank (Origin), CHAMDOR DROP OFF AND PICK UP POINT AT FRANSEN STREET (Destination) - GPWRDMGKTA0412(1000CO1001FD00050139)FROM LERATONG HOSPITAL MAIN TAXI RANK, LOAD, TURN LEFT INTO ADCOCK STREET, TURN LEFT INTO MCLEAN STREET, PROCEED AND TURN LEFT INTO FRANSEN STREET, TURN LEFT INTO JACOB STREET AND TURN RIGHT INTO ADCOCK AVENUE, PROCEED AND TURN RIGHT INTO LERATONG HOSPITAL MAIN TAXI RANK.DROP OFF AND PICK UP ALONG THE ROUTE
- 7.1.1.9. KAGISO MAIN TAXI RANK (SONOP GARAGE) (Origin), Johannesburg Temporary allocated Taxi Rank (C/o Plein and King George Street) (Destination) - GPWRDMGKTA0404(1001F91001F710050136)FROM KAGISO MAIN TAXI RANK, LOAD, TURN RIGHT INTO KAGISO AVENUE, PROCEED AND JOIN TUDOR ROAD. TURN LEFT INTO STATION STREET AND TURN RIGHT INTO WINDSOR ROAD, PROCEED AND TURN LEFT INTO LUIPAARD STREET, TURN RIGHT INTO BARRAT ROAD, PROCEED INTO ONTDEKKERS ROAD, PROCEED INTO SMITH STREET, TURN RIGHT INTO KING GEORGE STREET, TURN RIGHT INTO NOORD STREET, DROP OFF AND LOAD.
- 7.1.1.1 Kagiso Main Taxi Rank (Kagiso) (Origin), Chamdor Industrial area (* Round route back to origin) (Destination) -GPWRDMGKTA0403(1000CB1001F600050137)FROM KAGISO MAIN TAXI RANK, LOAD, TURN RIGHT INTO KAGISO AVENUE, TURN RIGHT INTO JACOB STREET, PROCEED AND TURN LEFT INTO FRANSEN STREET, PROCEED AND TURN RIGHT INTO MACLEAN STREET, TURN RIGHT INTO ADCOCK STREET IN CHAMDOR, DROP OFF AND LOAD, TURN BACK AND RETURN BACK USING SAME ROUTE TO KAGISO MAIN TAXI RANK.
- 7.1.1.1 Kagiso Ext 12 Main Taxi Rank (Origin), LUIPAARDSVLEI STATION MAIN TAXI RANK (Destination) -GPWRDMGKTA0416(1001FC1000CV00050134)FROM KAGISO EXT.12 MAIN TAXI RANK, LOAD, TURN RIGHT INTO GEBA STREET, PROCEED AND TURN LEFT INTO JACOB STREET, PROCEED AND TURN RIGHT INTO FRANSEN STREET, PROCEED AND TURN RIGHT INTO MACLEAN STREET, PROCEED AND TURN LEFT INTO ADCOCK STREET, PROCEED PASS MAIN REEF ROAD, TURN LEFT INTO BARRAT ROAD, TURN LEFT INTO THE LUIPAARDSVLEI STATION MAIN TAXI RANK, DROP OFF AND LOAD. RETURN USING THE SAME ROUTE BACK TO KAGISO MAIN TAXI RANK
- 7.1.1.1 Kagiso Main Taxi Rank (Kagiso) (Origin), Leratong Hospital Main Taxi Rank (Destination) -GPWRDMGKTA0423(1000CB1000CO00050135)FROM KAGISO MAIN TAXI RANK, LOAD, TURN LEFT INTO KAGISO AVENUE, PROCEED TO KAGISO MALL, DROP OFF, TURN LEFT INTO MAIN REEF AND TURN LEFT NTO ADCOCK STREET, PROCEED AND TURN LEFT INTO LERATONG HOSPITAL MAIN TAXI RANK, DROP OFF AND LOAD. RETURN USING SAME ROUTE.
- 7.1.1.1 KAGISO EXT 12, 13, 14 MAIN TAXI RANK AT GEBA STREET (Origin), Monument Shopping Center Taxi Rank

(Krugersdorp) (Destination) - GPWRDMGKTA0417(1001FF1000CW00050132)FROM KAGISO EXT 12, 13, 14 MAIN TAXI RANK AT GEBA STREET, LOAD, TURN RIGHT INTO GEBA STREET, TURN LEFT INTO JACOB STREET, AND TURN RIGHT FRASEN STREET, TURN RIGHT INTO MCLEAN, TURN LEFT INTO ADCOCK STREET, PROCEED PASS MAIN STREET, TURN RIGHT INTO BARRAT STREET, TURN LEFT INTO VOORTREKKER ROAD, PROCEED AND TURN RIGHT INTO MONUMENT SHOPPING COMPLEX MAIN TAXI RANK, DROP OFF AND LOAD, RETURN USING THE SAME ROUTE BACK TO KAGISO EXT 12, 13 AND 14 TAXI RANK AT GEBA STREET.

- 7.1.1.1 KAGISO EXT 6 TEMPORARY ALLOCATED TAXI RANK (BOMENO STREET) (Origin), LERATONG HOSPITAL MAIN TAXI RANK (Destination) - GPWRDMGKTA0421(1001FH1001FB00050133)FROM KAGISO EXT 6 TEMPORARY ALLOCATED TAXI RANK, LOAD, PROCEED INTO BOMENO STREET, TURN LEFT INTO UTHWANONG STREET, PROCEED AND TURN RIGHT INTO GEBA STREET, TURN LEFT INTO MAIN REEF ROAD, TURN LEFT INTO ADCOCK STREET, PROCEED AND TURN LEFT INTO LERATONG HOSPITAL MAIN TAXI RANK, DROP OFF AND LOAD.RETURN USING SAME ROUTE.
- 7.1.1.1 Kagiso Ext 12 Main Taxi Rank (Origin), Leratong Hospital Main Taxi Rank (Destination) -GPWRDMGKTA0418(1001FC1000CO00050130)FROM KAGISO EXT 12 MAIN TAXI RANK, LOAD, TURN RIGHT INTO GEBA STREET, PROCEED AND TURN RIGHT INTO MAIN REEF ROAD, PROCEED AND TURN LEFT INTO ADCOCK STREET, TURN LEFT INTO THE LERATONG HOSPITAL MAIN TAXI RANK, DROP OFF AND LOAD.RETURN BACK USING SAME ROUTE
- 7.1.1.1 Kagiso Ext 12 Main Taxi Rank (Origin), CHAMDOR PILLANS STREET DROP OFF AND PICK UP POINT (Destination) -GPWRDMGKTA0419(1001FC1001FE00050131)FROM KAGISO EXT 12 MAIN TAXI RANK, LOAD, TURN RIGHT INTO GEBA STREET, TURN LEFT INTO JACOB STREET, PROCEED AND TURN RIGHT INTO FRANSEN STREET, TURN LEFT INTO MCLEAN STREET AND TURN LEFT INTO PILLANS STREET, DROP OFF AND LOAD, PROCEED AND TURN LEFT INTO JACOB STREET, TURN RIGHT INTO GEBA AND PROCEED TO KAGISO EXT 12 MAIN TAXI RANK.
- 7.1.1.1 KAGISO MAIN TAXI RANK (SONOP GARAGE) (Origin), Kagiso Ext 12 Main Taxi Rank (Destination) -GPWRDMGKTA0411(1001F91001FC00050146)FROM KAGISO SONOP MAIN RANK, LOAD TURN RIGHT INTO SEBENZISA STREET, TURN RIGHT TO GEBA STREET, PROCEED PASS MAIN REEF ROAD UNTIL KAGISO EXT 12 MAIN TAXI RANK, DROP OFF AND PICK UP, TURN LEFT INTO SANPIPER STREET, PROCEED TO SWANNEVILLE AND DROP OFF ALONG THE ROUTE. RETURN TO KAGISO SONOP ON THE SAME ROUTE
- 7.1.1.1 Kagiso Main Taxi Rank (Kagiso) (Origin), Witpoortjie Shopping Center Temporary allocated Taxi Rank (Destination) -GPWRDMGKTA0402(1000CB1001F500050147)FROM KAGISO MAIN TAXI RANK, LOAD, TURN RIGHT INTO SEBENZISA DRIVE, TURN LEFT INTO GEBA STREET, TURN RIGHT INTO ADCOCK STREET, TURN RIGHT INTO SHANON STREET, TURN LEFT INTO BELL STREET, PROCEED AND TURN RIGHT INTO DUBLIN STREET, PROCEED AND TURN RIGHT INTO OLIVER STREET, TURN RIGHT INTO WITPOORTJIE SHOPPING CENTER TEMPORARY ALLOCATED TAXI RANK. DROP OFF AND LOAD AND RETURN BACK USING SAME ROUTE.
- 7.1.1.1 Kagiso Main Taxi Rank (Kagiso) (Origin), Vlakfontein Temporary Allocated Taxi Rank (Destination) -GPWRDMGKTA0401(1000CB1001F310050148)FROM KAGISO MAIN TAXI RANK, LOAD, TURN RIGHT INTO SEBENZISA DRIVE, TURN LEFT INTO GEBA STREET, PROCEED AND TURN RIGHT INTO JACOB STREET, TURN RIGHT INTO ADCOCK STREET, PROCEED INTO IMPALA ROAD, PROCEED TO VLAKFONTEIN TEMPORARY ALLOCATED TAXI RANK, DROP OFF AND LOAD AND RETURN USING SAME ROUTE
- 7.1.1.2 KAGISO EXT 8 TEMPORARY ALLOCATED TAXI RANK (OTLEGA STREET) (Origin), Leratong Hospital Main Taxi Rank (Destination) - GPWRDMGKTA0422(1001FG1000CO00050149)FROM KAGISO EXT 8 TEMPORARY ALLOCATED TAXI RANK, LOAD, PROCEED INTO OTLEGA STREET, TURN LEFT INTO GEBA STREET, TURN RIGHT INTO JACOB STREET, TURN RIGHT INTO ADCOCK STREET, TURN RIGHT INTO LERATONG HOSPITAL MAIN TAXI RANK, DROP OFF AND LOAD.RETURN USING THE SAME ROUTE

1) AOGPGP0121319 2) B SIGAJI 6405240919089 5		3) 13 KING FISHER DR, EAST DRIEFONTEIN GM, CARLTONVILLE, 2499 BLACK UNION OF SOUTHERN AFRICA TAXI OPERATORS	
not available	New OL	5) 1 x 15 (Seating))
6)		Gazette Number:	GPGWR274(NEW APPLICATIONS) (03 Apr 2017)

7.1.) Proposed List of Routes

7.1.1.) Minibus taxi-type service

7.1.1.1. CARLETONVILLE MAIN TAXI RANK (Origin), MARABASTAD MAIN TAXI RANK (Destination) -GPWRDM(BUSATO)0106(10000M1000LO10048562)FROM CARLTONVILLE MAIN TAXI RANK, LOAD, TURN RIGHT INTO ONYX RYLAAN, TURN LEFT INTO ANNAN ROAD, PROCEED AND TURN LEFT INTO STATION STREET, TURN RIGHT INTO ADA STREET, PROCEED INTO R500, PROCEED INTO R47,TURN RIGHT INTO R24, PROCEED INTO

R563, TURN LEFT INTO R47, PROCEED AND JOIN R28. TURN LEFT INTO R511, ENTER CHURCH STREET AND ENTER PRETORIA (MARABASTAD) TAXI RANK, DROP OFF AND LOAD, AND RETURN BACK THE SAME ROUTE TO CARLETONVILLE.

- 7.1.1.2. CARLETONVILLE MAIN TAXI RANK (Origin), EVATON TEMPORARY ALLOCATED TAXI RANK (Destination) -GPWRDM(BUSATO)0102(10000M1205SE10048565)FROM CARLTONVILLE MAIN TAXI RANK, LOAD TURN LEFT INTO OSMIUM STREET, TURN RIGHT INTO ANNAN ROAD, EXITING INTO R500 ROAD TO PARYS, TURN LEFT INTO RAATSAKRAAL ROAD AND TURN LEFT INTO GOLDEN HIGHWAY R553, TURN RIGHT INTO MOSHOESHOE STREET, TURN RIGHT INTO ADAMS STREET AND TURN LEFT INTO WEST STREET, ENTERING THE EVATON MAIN TAXI RANK, DROP OFF AND LOAD AND RETURN BACK TO CARLETONVILLE MAIN TAXI RANK.
- 7.1.1.3. CARLETONVILLE MAIN TAXI RANK (Origin), Randfontein Station (Randfontein) (Destination) -GPWRDM(BUSATO)0101(10000M1000C110048559)FROM CARLTONVILLE MAIN TAXI RANK, LOAD, TURN RIGHT INTO ONYX DRIVE; TURN LEFT INTO ANNAN ROAD, TURN RIGHT INTO STATION STREET, EXITING INTO R501 ROAD TO RANDFONTEIN. TURN LEFT INTO MERCEDES STREET, TURN LEFT INTO FEDLER STREET, TURN LEFT INTO SECOND STREET AND TURN RIGHT INTO STATION STREET TAXI RANK, DROP OFF AND LOAD AND RETURN BACK TO CARLTONVILLE MAIN TAXI RANK THE SAME ROUTE
- 7.1.1.4. CARLETONVILLE MAIN TAXI RANK (Origin), BLYBANK MAIN TAXI RANK (Destination) -GPWRDMBUSATO0103(10000M1001IE00050841)FROM CARLTONVILLE MAIN TAXI RANK, LOAD, TURN RIGHT INTO ONYX DRIVE, TURN LEFT INTO ANNAN ROAD, TURN RIGHT INTO STATION STREET, PROCEED AND JOIN R501, TURN RIGHT INTO SEALYHAM LAAN, TURN RIGHT INTO PELICAN STREET AND TURN RIGHT INTO QUAIL STREET, ENTER THE BLYBANK TAXI RANK ON QUAIL STREET, DROP OFF AND LOAD AND RETURN BACK TO CARLTONVILLE MAIN TAXI RANK ON THE SAME ROUTE

1) AOGPGP0121320 2) NM MNGOMEZULU 7507271253087 0	3) 6936 EXT3, KHUTSONG, CARLETONVILLE, 2499 BLACK UNION OF SOUTHERN AFRICA TAXI OPERATORS		
4) not available New OL6)	5) 1 x 15 (Seating) Gazette Number: GPGWR274(NEW APPLICATIONS) (03 Apr 2017)		

7.1.) Proposed List of Routes

- 7.1.1.) Minibus taxi-type service
- 7.1.1.1. CARLETONVILLE MAIN TAXI RANK (Origin), BLYBANK MAIN TAXI RANK (Destination) -GPWRDMBUSATO0103(10000M1001IE00050841)FROM CARLTONVILLE MAIN TAXI RANK, LOAD, TURN RIGHT INTO ONYX DRIVE, TURN LEFT INTO ANNAN ROAD, TURN RIGHT INTO STATION STREET, PROCEED AND JOIN R501, TURN RIGHT INTO SEALYHAM LAAN, TURN RIGHT INTO PELICAN STREET AND TURN RIGHT INTO QUAIL STREET, ENTER THE BLYBANK TAXI RANK ON QUAIL STREET, DROP OFF AND LOAD AND RETURN BACK TO CARLTONVILLE MAIN TAXI RANK ON THE SAME ROUTE
- 7.1.1.2. CARLETONVILLE MAIN TAXI RANK (Origin), Randfontein Station (Randfontein) (Destination) -GPWRDM(BUSATO)0101(10000M1000C110048559)FROM CARLTONVILLE MAIN TAXI RANK, LOAD, TURN RIGHT INTO ONYX DRIVE; TURN LEFT INTO ANNAN ROAD, TURN RIGHT INTO STATION STREET, EXITING INTO R501 ROAD TO RANDFONTEIN. TURN LEFT INTO MERCEDES STREET, TURN LEFT INTO FEDLER STREET, TURN LEFT INTO SECOND STREET AND TURN RIGHT INTO STATION STREET TAXI RANK, DROP OFF AND LOAD AND RETURN BACK TO CARLTONVILLE MAIN TAXI RANK THE SAME ROUTE
- 7.1.1.3. CARLETONVILLE MAIN TAXI RANK (Origin), MARABASTAD MAIN TAXI RANK (Destination) -GPWRDM(BUSATO)0106(10000M1000LO10048562)FROM CARLTONVILLE MAIN TAXI RANK, LOAD, TURN RIGHT INTO ONYX RYLAAN, TURN LEFT INTO ANNAN ROAD, PROCEED AND TURN LEFT INTO STATION STREET, TURN RIGHT INTO ADA STREET, PROCEED INTO R500, PROCEED INTO R47, TURN RIGHT INTO R24, PROCEED INTO R563, TURN LEFT INTO R47, PROCEED AND JOIN R28. TURN LEFT INTO R511, ENTER CHURCH STREET AND ENTER PRETORIA (MARABASTAD) TAXI RANK, DROP OFF AND LOAD, AND RETURN BACK THE SAME ROUTE TO CARLETONVILLE.
- 7.1.1.4. CARLETONVILLE MAIN TAXI RANK (Origin), EVATON TEMPORARY ALLOCATED TAXI RANK (Destination) -GPWRDM(BUSATO)0102(10000M1205SE10048565)FROM CARLTONVILLE MAIN TAXI RANK, LOAD TURN LEFT INTO OSMIUM STREET, TURN RIGHT INTO ANNAN ROAD, EXITING INTO R500 ROAD TO PARYS, TURN LEFT INTO RAATSAKRAAL ROAD AND TURN LEFT INTO GOLDEN HIGHWAY R553, TURN RIGHT INTO MOSHOESHOE STREET, TURN RIGHT INTO ADAMS STREET AND TURN LEFT INTO WEST STREET, ENTERING THE EVATON MAIN TAXI RANK, DROP OFF AND LOAD AND RETURN BACK TO CARLETONVILLE MAIN TAXI RANK.

1) AOGPGP0121399 2) Mooketsi Mishack Mokele 5608115650082 1590 Mogijima Street, Kokosi, Foschville, 2515 2 GREATER FOCHVILLE TRANSPORT SERVICES 4) not available New OL6)

5) 1 x 15 (Seating) Gazette Number: GPGWR274(NEW APPLICATIONS) (03 Apr 2017)

7.1.) Proposed List of Routes

7.1.1.) Minibus taxi-type service

- 7.1.1.1. Kokosi EXT 1 (Mogale Street) (Origin), FOCHVILLE MAIN TAXI RANK (Destination) -GPWRDM(KTA)0704(10000S1001FX00187308)FROM KOKOSI TAXI RANK (BEN SHIBURI STREET) INTO CHURCH STREET AND TURN RIGHT INTO DU PREEZ STREET,TURN LEFT INTO SKOOL STREET,TURN RIGHT INTO LOSBERG STREET AND TURN LEFT INTO FOCHVILLE TAXI RANK AND GO BACK THE SAME WAY AFTER OFF LOADING AND LOADING.
- 7.1.1.2. FOCHVILLE MAIN TAXI RANK (Origin), VEREENIGING TAXIDO JUCTION TAXI RANK (Destination) -GPWRDM(KTA)0705(1001FX1001I310187307)FROM FOCHVILLE LOSBERG TAXI RANK TO LOOPSPRUIT STREET, INTO R500 TO R54 INTO R553 AND TURN RIGHT UNTIL TO VEREENIGING TAXI RANK.OFF LOAD AND LOAD AND GO BACK THE SAME WAY.
- 7.1.1.3. FOCHVILLE MAIN TAXI RANK (Origin), CARLETONVILLE MAIN TAXI RANK (Destination) -GPWRDM(KTA)0703(1001FX10000M10187310)FROM FOCHVILLE LOSBERG TAXI RANK TO LOSBERG STREET ,INTO R500,PROCEED UNTILL N12 FOURWAY STOP,DRIVE STRAIGHT PAST UP TO CARLTONVILLE AND TURN LEFT INTO CARLTONVILLE TAXI RANK,OFF LOAD AND LOAD AND DRIVE BACK THE SAME ROUTE.
- 7.1.1.4. FOCHVILLE MAIN TAXI RANK (Origin), JOHANNESBURG WANDERES MAIN RANK (Destination) -GPWRDM(KTA)0701(1001FX1001M410187311)FROM FOCHVILLE LOSBERG TAXI RANK PROCEED STRAIGHT WITH LOSBERG STREET TO R500 INTO N12 EAST AND, JOIN M1 NORTH DRIVE UNTIL M2 EAST TO RISSIK STREET OFF RAMP PROCEED STRAIGHT AND TURN RIGHT INTO BREE STR.AND THEN LEFT INTO WANDERERS TAXI RANK.OFF LOAD AND LOAD GO BACK THROUGH WOLMARANS STR. ONTO M2 WEST TILL N12 AND STREIGHT BACK TO FOCHVILLE THE SAME WAY.
- 7.1.1.5. FOCHVILLE MAIN TAXI RANK (Origin), Mafikeng Taxi Rank (Destination) -GPWRDM(GFTS)0706(1001HD6000YX10208333)DEPARTURE FROM GREATER FOCHVILLE TAXI RANK TO DESTINATION MAHIKENG FROM FOCHVILLE TAXI RANK INTO LOSBERG STREET PROCEED TURN LEFT INTO SKOOL STREET PROCEED TURN RIGHT INTO COIN STREET PROCEED TURN LEFT INTO CHURCH STREET PROCEED LEFT INTO N12 PROCEED TRUN RIGHT INTO BLYVOOR MINE PROCEED TURN LEFT TO WELVERDIND PROCEED WELVERDIEND STRAIGHT TO KLERKSKRAAL PROCEED LEFT TO VENTERSDORP PROCEED STRAIGHT TO COLIGNY PROCEED STRAIGHT TO LICHTENBERG PROCEED STRAIGHT TO ITSOSENG PROCEED STRAIGHT TO MAHIKENG MAIN TAXI RANK AND RETURN.
- 7.1.1.6. FOCHVILLE MAIN TAXI RANK (Origin), Potchefstroom Taxi Rank (Destination) -GPWRDM(GFTS)0708(1001HD60011A10208338)DEPARTURE FROM GREATER FOCHVILLE TAXI RANK TO DESTINATION POTCHEFSROOM FROM FOCHVILLE TAXI RANK INTO TO LOSBERG STREET PROCEED TURN LEFT INTO SKOOL STREET PROCEED TURN RIGHT INTO COIN STREET PROCEED TURN LEFT INTO CHURCH STREET PROCEED TURN LEFT INTO N12 PROCEED STRAIGHT INTO POTCHEFSTROOM TOWN TURN RIGHT INTO POTGIETER STREET PROCEED INTO GOUW STRAIGHT INTO MAIN TAXI RANK AND RETURN.
- 7.1.1.7. MPONENG MINE TAXI RANK (Western Deep levels South) (Origin), Ladybrand (Ladybrand) (Destination) -GPWRDM(GFTS)0709(1001EZ72012T10208339)DEPARTURE FROM MPONENG-MINE TO DESTINATION MASERU – BORDER
 FROM MPONENG MINE TAXI RANK TURN LEFT INTO N12, PROCEED ON ROUTE TURN RIGHT INTO R500 PROCEED ENTER PARYS TOWN PROCEED ON BREE STREET THROUGH VREDEFORD PROCEED ON R72 TO KROONSTAD JOIN N1 HIGHWAY PROCEED ON R76 PROCEED ON R720 VIA STEYNSRUS PROCEED ON R70 VIA SENEGAL PROCEED ON R707 VIA MARGUAD PROCEED ON R708 VIA CLOCOLAN PROCEED ON R26 VIA PREHISTORIC ROCK PRINTINGS VIA LADYBRAND STRAIGHT TO MASERU BORDER IN THE REPUBLIC OF SOUTH AFRICA AND RETURN.

 AOGPGP01214 	05 2) Leah Thabeya Moletsane 70	04010446083) 158 Ben Shiburi Avenue, Fochville, FOCHVILLE, 2515
5		GREATER FOCHVILLE TRANSPORT SERVICES
not available	New OL	5) 1 x 15 (Seating)
6)		Gazette Number: GPGWR274(NEW APPLICATIONS)
		(03 Apr 2017)

- 7.1.) Proposed List of Routes
- 7.1.1.) Minibus taxi-type service
- 7.1.1.1. MPONENG MINE TAXI RANK (Western Deep levels South) (Origin), Ladybrand (Ladybrand) (Destination) -GPWRDM(GFTS)0709(1001EZ72012T10208339)DEPARTURE FROM MPONENG-MINE TO DESTINATION MASERU – BORDER

FROM MPONENG MINE TAXI RANK TURN LEFT INTO N12, PROCEED ON ROUTE TURN RIGHT INTO R500 PROCEED ENTER PARYS TOWN PROCEED ON BREE STREET THROUGH VREDEFORD PROCEED ON R72 TO KROONSTAD JOIN N1 HIGHWAY PROCEED ON R76 PROCEED ON R720 VIA STEYNSRUS PROCEED ON R70 VIA SENEGAL PROCEED ON R707 VIA MARGUAD PROCEED ON R708 VIA CLOCOLAN PROCEED ON R26 VIA PREHISTORIC ROCK PRINTINGS VIA LADYBRAND STRAIGHT TO MASERU BORDER IN THE REPUBLIC OF SOUTH AFRICA AND RETURN.

7.1.1.2. FOCHVILLE MAIN TAXI RANK (Origin), Mafikeng Taxi Rank (Destination) -GPWRDM(GFTS)0706(1001HD6000YX10208333)DEPARTURE FROM GREATER FOCHVILLE TAXI RANK TO DESTINATION MAHIKENG FROM FOCHVILLE TAXI RANK INTO LOSBERG STREET PROCEED TURN LEFT INTO SKOOL STREET PROCEED TURN RIGHT INTO COIN STREET PROCEED TURN LEFT INTO CHURCH STREET PROCEED LEFT INTO N12 PROCEED TRUN RIGHT INTO BLYVOOR MINE PROCEED TURN LEFT TO WELVERDIND PROCEED WELVERDIEND STRAIGHT TO KLERKSKRAAL PROCEED LEFT TO VENTERSDORP PROCEED STRAIGHT TO COLIGNY PROCEED STRAIGHT TO LICHTENBERG PROCEED STRAIGHT TO ITSOSENG PROCEED STRAIGHT TO MAHIKENG MAIN TAXI RANK AND RETURN.

7.1.1.3. FOCHVILLE MAIN TAXI RANK (Origin), Potchefstroom Taxi Rank (Destination) -GPWRDM(GFTS)0708(1001HD60011A10208338)DEPARTURE FROM GREATER FOCHVILLE TAXI RANK TO DESTINATION POTCHEFSROOM FROM FOCHVILLE TAXI RANK INTO TO LOSBERG STREET PROCEED TURN LEFT INTO SKOOL STREET PROCEED TURN RIGHT INTO COIN STREET PROCEED TURN LEFT INTO CHURCH STREET PROCEED TURN LEFT INTO N12 PROCEED STRAIGHT INTO POTCHEFSTROOM TOWN TURN RIGHT INTO POTGIETER STREET PROCEED INTO GOUW STRAIGHT INTO MAIN TAXI RANK AND RETURN.

- 7.1.1.4. Kokosi EXT 1 (Mogale Street) (Origin), FOCHVILLE MAIN TAXI RANK (Destination) -GPWRDM(KTA)0704(10000S1001FX00187308)FROM KOKOSI TAXI RANK (BEN SHIBURI STREET) INTO CHURCH STREET AND TURN RIGHT INTO DU PREEZ STREET,TURN LEFT INTO SKOOL STREET ,TURN RIGHT INTO LOSBERG STREET AND TURN LEFT INTO FOCHVILLE TAXI RANK AND GO BACK THE SAME WAY AFTER OFF LOADING AND LOADING.
- 7.1.1.5. FOCHVILLE MAIN TAXI RANK (Origin), JOHANNESBURG WANDERES MAIN RANK (Destination) -GPWRDM(KTA)0701(1001FX1001M410187311)FROM FOCHVILLE LOSBERG TAXI RANK PROCEED STRAIGHT WITH LOSBERG STREET TO R500 INTO N12 EAST AND, JOIN M1 NORTH DRIVE UNTIL M2 EAST TO RISSIK STREET OFF RAMP PROCEED STRAIGHT AND TURN RIGHT INTO BREE STR.AND THEN LEFT INTO WANDERERS TAXI RANK.OFF LOAD AND LOAD GO BACK THROUGH WOLMARANS STR. ONTO M2 WEST TILL N12 AND STREIGHT BACK TO FOCHVILLE THE SAME WAY.
- 7.1.1.6. FOCHVILLE MAIN TAXI RANK (Origin), CARLETONVILLE MAIN TAXI RANK (Destination) -GPWRDM(KTA)0703(1001FX10000M10187310)FROM FOCHVILLE LOSBERG TAXI RANK TO LOSBERG STREET ,INTO R500,PROCEED UNTILL N12 FOURWAY STOP,DRIVE STRAIGHT PAST UP TO CARLTONVILLE AND TURN LEFT INTO CARLTONVILLE TAXI RANK,OFF LOAD AND LOAD AND DRIVE BACK THE SAME ROUTE.
- 7.1.1.7. FOCHVILLE MAIN TAXI RANK (Origin), VEREENIGING TAXIDO JUCTION TAXI RANK (Destination) -GPWRDM(KTA)0705(1001FX1001I310187307)FROM FOCHVILLE LOSBERG TAXI RANK TO LOOPSPRUIT STREET, INTO R500 TO R54 INTO R553 AND TURN RIGHT UNTIL TO VEREENIGING TAXI RANK.OFF LOAD AND LOAD AND GO BACK THE SAME WAY.

1) AOGPGP0121405 2) MJ Phukuile 7303175368084 7	 158 Ben Shibuki Ave, Kokosi Location, Fochville, 2515 GREATER FOCHVILLE TRANSPORT SERVICES 	
4) not available New OL6)	5) 1 x 15 (Seating) Gazette Number: GPGWR274(NEW APPLICATIONS) (03 Apr 2017)	
7.1 Droppood List of Douton		


7.1.) Proposed List of Routes

7.1.1.) Minibus taxi-type service

7.1.1.1. FOCHVILLE MAIN TAXI RANK (Origin), VEREENIGING TAXIDO JUCTION TAXI RANK (Destination) -

CONTINUES ON PAGE 386 - PART 4

This gazette is also available free online at www.gpwonline.co.za



GPWRDM(KTA)0705(1001FX1001I310187307)FROM FOCHVILLE LOSBERG TAXI RANK TO LOOPSPRUIT STREET, INTO R500 TO R54 INTO R553 AND TURN RIGHT UNTIL TO VEREENIGING TAXI RANK.OFF LOAD AND LOAD AND GO BACK THE SAME WAY.

- 7.1.1.2. Kokosi EXT 1 (Mogale Street) (Origin), FOCHVILLE MAIN TAXI RANK (Destination) -GPWRDM(KTA)0704(10000S1001FX00187308)FROM KOKOSI TAXI RANK (BEN SHIBURI STREET) INTO CHURCH STREET AND TURN RIGHT INTO DU PREEZ STREET,TURN LEFT INTO SKOOL STREET ,TURN RIGHT INTO LOSBERG STREET AND TURN LEFT INTO FOCHVILLE TAXI RANK AND GO BACK THE SAME WAY AFTER OFF LOADING AND LOADING.
- 7.1.1.3. FOCHVILLE MAIN TAXI RANK (Origin), CARLETONVILLE MAIN TAXI RANK (Destination) -GPWRDM(KTA)0703(1001FX10000M10187310)FROM FOCHVILLE LOSBERG TAXI RANK TO LOSBERG STREET ,INTO R500,PROCEED UNTILL N12 FOURWAY STOP,DRIVE STRAIGHT PAST UP TO CARLTONVILLE AND TURN LEFT INTO CARLTONVILLE TAXI RANK,OFF LOAD AND LOAD AND DRIVE BACK THE SAME ROUTE.
- 7.1.1.4. FOCHVILLE MAIN TAXI RANK (Origin), JOHANNESBURG WANDERES MAIN RANK (Destination) -GPWRDM(KTA)0701(1001FX1001M410187311)FROM FOCHVILLE LOSBERG TAXI RANK PROCEED STRAIGHT WITH LOSBERG STREET TO R500 INTO N12 EAST AND, JOIN M1 NORTH DRIVE UNTIL M2 EAST TO RISSIK STREET OFF RAMP PROCEED STRAIGHT AND TURN RIGHT INTO BREE STR.AND THEN LEFT INTO WANDERERS TAXI RANK.OFF LOAD AND LOAD GO BACK THROUGH WOLMARANS STR. ONTO M2 WEST TILL N12 AND STREIGHT BACK TO FOCHVILLE THE SAME WAY.
- 7.1.1.5. FOCHVILLE MAIN TAXI RANK (Origin), Mafikeng Taxi Rank (Destination) -GPWRDM(GFTS)0706(1001HD6000YX10208333)DEPARTURE FROM GREATER FOCHVILLE TAXI RANK TO DESTINATION MAHIKENG FROM FOCHVILLE TAXI RANK INTO LOSBERG STREET PROCEED TURN LEFT INTO SKOOL STREET PROCEED TURN RIGHT INTO COIN STREET PROCEED TURN LEFT INTO CHURCH STREET PROCEED LEFT INTO N12 PROCEED TRUN RIGHT INTO BLYVOOR MINE PROCEED TURN LEFT TO WELVERDIND PROCEED WELVERDIEND STRAIGHT TO KLERKSKRAAL PROCEED LEFT TO VENTERSDORP PROCEED STRAIGHT TO COLIGNY PROCEED STRAIGHT TO LICHTENBERG PROCEED STRAIGHT TO ITSOSENG PROCEED STRAIGHT TO MAHIKENG MAIN TAXI RANK AND RETURN.
- 7.1.1.6. FOCHVILLE MAIN TAXI RANK (Origin), Potchefstroom Taxi Rank (Destination) -GPWRDM(GFTS)0708(1001HD60011A10208338)DEPARTURE FROM GREATER FOCHVILLE TAXI RANK TO DESTINATION POTCHEFSROOM FROM FOCHVILLE TAXI RANK INTO TO LOSBERG STREET PROCEED TURN LEFT INTO SKOOL STREET PROCEED TURN RIGHT INTO COIN STREET PROCEED TURN LEFT INTO CHURCH STREET PROCEED TURN LEFT INTO N12 PROCEED STRAIGHT INTO POTCHEFSTROOM TOWN TURN RIGHT INTO POTGIETER STREET PROCEED INTO GOUW STRAIGHT INTO MAIN TAXI RANK AND RETURN.
- 7.1.1.7. MPONENG MINE TAXI RANK (Western Deep levels South) (Origin), Ladybrand (Ladybrand) (Destination) -GPWRDM(GFTS)0709(1001EZ72012T10208339)DEPARTURE FROM MPONENG-MINE TO DESTINATION MASERU – BORDER

FROM MPONENG MINE TAXI RANK TURN LEFT INTO N12, PROCEED ON ROUTE TURN RIGHT INTO R500 PROCEED ENTER PARYS TOWN PROCEED ON BREE STREET THROUGH VREDEFORD PROCEED ON R72 TO KROONSTAD JOIN N1 HIGHWAY PROCEED ON R76 PROCEED ON R720 VIA STEYNSRUS PROCEED ON R70 VIA SENEGAL PROCEED ON R707 VIA MARGUAD PROCEED ON R708 VIA CLOCOLAN PROCEED ON R26 VIA PREHISTORIC ROCK PRINTINGS VIA LADYBRAND STRAIGHT TO MASERU BORDER IN THE REPUBLIC OF SOUTH AFRICA AND RETURN.

1) AOGPGP0121413 6	2) N RASMENI 5703185786088	,	ANYA STREET, BEKKERSDAAL, 1779 GREATER WESTONARIA ERVICES
 4) not available 6) 	New OL	5) 1 x 15 (Seating) Gazette Number:	GPGWR274(NEW APPLICATIONS) (03 Apr 2017)

7.1.) Proposed List of Routes

7.1.1.) Minibus taxi-type service

7.1.1.1. WESTONARIA MAIN TAXI RANK (DAVIES STREET) (Origin), RANDFONTEIN STATION MAIN TAXI RANK (Destination) - GPWRDMGWTS0526(1001GT1001G110050407)FROM FORBES STREET TAXI RANK, LOAD, PROCEED INTO FORBES STREET, PROCEED INTO BOTHA STREET, PROCEED UP TO EDWARDS STREET, TURN RIGHT INTO R28, PROCEED TO PEZVALLEY ROAD, DROP OFF, PROCEED TO SEGAETSHO ROAD DROP

OFF, PROCEED TO NGQONYELA STREET, DROP OFF, PROCEED TO FOUR-WAY STOP, DROP OFF, PROCEED TO MAIN REEF ROAD IN RANDFONTEIN, TURN LEFT INTO TWEEDE STREET, TURN RIGHT INTO VILLAGE STREET, DROP OFF, PROCEED TO SUTHERLAND STREET, TURN LEFT INTO RANDFONTEIN STATION TAXI RANK, DROP OFF AND LOAD AND RETURN THE SAME ROUTE.

- 7.1.1.2. BEKKERSDAL MAIN TAXI RANK KHOMO-EA-HLABA (Origin), LEEUDOORN MINE TAXI RANK (Destination) -GPWRDMGWTS0511(1001H51001GY00051613)FROM BEKKERSDAL MAIN TAXI RANK, LOAD, TURN RIGHT INTO KHOMO-EA-HLABA STREET, PROCEED TO R28 ROAD, TURN LEFT INTO R28, THEN TURN RIGHT INTO N12, LEADING TO POTCHEFSTROOM, THEN TURN LEFT INTO A PRIVATE ROAD, DROP OFF AND LOAD, PROCEED PASS GLENHARVIE, THEN TURN RIGHT INTO A PRIVATE ROAD LEADING TO LEEUDORN MINE TAXI RANK DROP OFF AND LOAD AND RETURN THE SAME ROUTE.
- 7.1.1.3. WESTONARIA MAIN TAXI RANK (DAVIES STREET) (Origin), LIBANON MINE TAXI RANK (Destination) -GPWRDMGWTS0514(1000VO1001GZ00051614)FROM WESTONARIA DAVIES STREET TAXI RANK, LOAD, TURN LEFT INTO PRESIDENT STYN STREET, TURN RIGHT INTO BOTHA STREET WHICH JOINS BRIDGES STREET, THEN PROCEED STRAIGHT TO LIBANON MINE TAXI RANK. DROP OFF AND LOAD. AND RETURN THE SAME ROUTE
- 7.1.1.4. WESTONARIA MAIN TAXI RANK (DAVIES STREET) (Origin), CARLETONVILLE MAIN TAXI RANK (Destination) -GPWRDMGWTS0528(1000VO10000M10051617)FROM DAVIES STREET TAXI RANK, LOAD, PROCEED INTO ALLEN STREET, TURN RIGHT INTO BOTHA STREET, TURN LEFT INTO LIBANON GOLD MINE PRIVATE ROAD, THEN TURN RIGHT INTO N12 (JOHANNESBURG-POTCHEFSTROOM ROAD), THEN TURN RIGHT INTO R501, PROCEED PASS COROBRICK, DROP OFF, PROCEED TO EAST-DRIEFONTEIN ROAD, DROP OFF, PROCEED TO WEST-DRIEFONTEIN ROAD, DROP OFF, PROCEED TO FOUR WAY STOP, TURN INTO AGNEW STREET, PROCEED OVER RAILWAY LINE INTO AGATE STREET,PROCEED PASS ANNAN ROAD, THEN TURN INTO ONYX AVENUE, THEN TURN LEFT INTO CARLETONVILLE TAXI RANK, DROP OFF AND LOAD. AND BACK SAME ROUTE.
- 7.1.1.5. WESTONARIA MAIN TAXI RANK (DAVIES STREET) (Origin), LENASIA & BARA STATION MAIN TAXI RANK (TRADE ROUTE MALL) (Destination) - GPWRDMGWTS0522(1000VO1001H300050403)FROM WESTONARIA DAVIES STREET RANK, LOAD, PROCEED INTO PRESIDENT STREET, PROCEED INTO VAN RIEBEECK STREET, PROCEED INTO NEPUTUNUS STREET, TURN RIGHT INTO R28, THEN LEFT INTO N12, PROCEED TO ZUURBEKOM GARAGE, DROP OFF AND LOAD, PROCEED INTO R558, LEADING TO LENASIA, PROCEED OVER THE RAILWAY CROSSING, PROCEED TO TRADE ROUTE MALL MAIN RANK, DROP OFF BACK, RETURN BACK TO N12 LEADING TO JOHANNESBURG, THEN TURN LEFT INTO OLD POTCHEFSTROOM ROAD, PROCEED TO PROTEA GARDEN MALL, DROP OFF, PROCEED TO MOROKA POLICE STATION, DROP OFF ALONG THE ROAD, PROCEED TO PIMVILLE, DROP OFF ALONG THE ROAD , PROCEED TO BARAGWANATH TAXI RANK, DROP OFF AND LOAD.

AND RETURN THE SAME ROUTE

- 7.1.1.6. WESTONARIA MAIN TAXI RANK (DAVIES STREET) (Origin), KLOOF MINE TAXI RANK (Destination) -GPWRDMGWTS0510(1000VO1001GX00050404)FROM WESTONARIA DAVIES STREET TAXI RANK, LOAD, TURN LEFT INTO PRESIDENT STYN STREET, TURN RIGHT INTO VAN RIEBEECK STREET, TURN RIGHT INTO JAN BLIGNAUT STREET, THEN TURN RIGHT INTO N12 LEADING TO POTCHEFSTROOM, THEN TURN LEFT INTO A PRIVATE ROAD, DROP OFF AND PICK UP, TURN LEFT INTO BURNSKLOOF DRIVE, DROP OFF NEXT TO TOTAL GARAGE, PROCEED AND TURN LEFT INTO WATERKLOOF STREET, PROCEED PASS FOURWAY STOP, TURN RIGHT INTO BLOMSKLOOF DRIVE, PROCEED AND DROP OFF AND PICK UP AT SPAR, PROCEED AND TURN RIGHT INTO DE VILLIERSKLOOF STREET, DROP OFF, PROCEED AND TURN LEFT INTO PROTEA AVENUE, DROP OFF, TURN BACK AT PINE STREET AND RETURN ALONG PROTEA AVENUE, TURN LEFT INTO GLENHARVIE ROAD, PROCEED PASS KLOOF MINE MAIN OFFICES, PROCEED AND TURN LEFT NEXT TO THE KLOOF OLD POST OFFICES, PROCEED AND TURN RIGHT INTO THE MAIN GATE, PROCEED INTO THE MINE TAXI RANK, DROP OFF AND LOAD.RETURN THE SAME ROUTE
- 7.1.1.7. WESTONARIA MAIN TAXI RANK (EDWARD STREET) (Origin), COOKE 3 MINE TAXI RANK (Destination) -GPWRDMGWTS0527(1001GU1001HB10050405)FROM WESTONARIA EDWARD STREET MAIN TAXI RANK, LOAD, TURN RIGHT FORBES STREET, PROCEED AND TURN LEFT INTO VAN REEBIEK STREET, TURN LEFT INTO NEPTUNUS STREET, TURN RIGHT INTO R28, TURN LEFT INTO N12, PROCEED PASS SIMUNYE EXT 4, TURN LEFT INTO COOK SECTION PRIVATE RD, PROCEED ACROSS RAILWAY LINE, PROCEED AND ENTER COOK 3 MINE TAXI RANK, DROP OFF AND LOAD. RETURN THE SAME ROUTE
- 7.1.1.8. WESTONARIA MAIN TAXI RANK (DAVIES STREET) (Origin), VENTERSPOST AND TOWNSHIP PICK UP POINT NEXT TO POST OFFICE (Destination) - GPWRDMGWTS0520(1001GU1001H100050406)FROM WESTONARIA FORBES RANK, LOAD, TURN LEFT INTO FORBES STREET, THEN LEFT INTO CONDRINGTON STREET, THEN RIGHT OVER THE RAILWAY CROSSING, PROCEED AND TURN LEFT INTO VANDERBIJL STREET, PROCEED STRAIGHT TO VENTERPOST MINE, DROP OFF AND LOAD, THEN PROCEED TO VENTERPOST TOWNSHIP,

DROP OFF AND LOAD. AND RETURN THE SAME ROUTE.

- 7.1.1.9. BEKKERSDAL MAIN TAXI RANK KHOMO-EA-HLABA (Origin), JOHANNESBURG WANDERES MAIN RANK (Destination) - GPWRDMGWTS0524(1000141001H600050394)FROM BEKKERSDAL TAXI RANK, LOAD, PROCEED INTO KHOMO-EA-HLABA STREET, PROCEED PASS BEKKERSDAL WEST CLINIC UNTIL STOP SIGN, TURN RIGHT INTO R28. AT THE FOUR-WAY STOP, TURN LEFT INTO N12, PROCEED PASS ZUURBEKOM GARAGE, DROP OFF AND PICK UP, PROCEED TO LENZ N12 ROBOT, DROP OFF ALONG THE ROAD, PROCEED PASS THE SOWETO TURN-OFF, PROCEED ON N12, TURN LEFT INTO M2 EAST AND THEN TURN INTO RISSIK STREET. TURN RIGHT INTO BREE STREET AND THEN TURN LEFT INTO WANDERERS STREET, PROCEED AND ENTER WANDERES TAXI RANK. DROP OFF AND LOAD AND BACK THE SAME ROUTE.
- 7.1.1.1 BEKKERSDAL MAIN TAXI RANK KHOMO-EA-HLABA (Origin), MACHAENENG TAXI RANK (Destination) -GPWRDMGWTS0547(1000141001H800050395)FROM BEKKERSDAL TAXI RANK, LOAD, TURN LEFT INTO KHOMO-EA-HLABA STREET, PROCEED AND TURN LEFT INTO R28 TO VEREENIGING, PROCEED AND PASS THE JHB-POTCH FOUR-WAY STOP. PROCEED ON R28 AND TURN LEFT INTO GOLDEN HIGHWAY, AND TURN RIGHT INTO EVATON. COLLECT HAWKERS FROM THE FOLLOWING ADDRESS – 293 AVENDAL RD, 276 BATES ROAD, 293 WEST ROAD, 380 AVONDAL ROAD, 277 AVONDAL RD BACK THE SAME ROUTE
- 7.1.1.1 WESTONARIA MAIN TAXI RANK (FORGES STREET) (Origin), RANDFONTEIN STATION MAIN TAXI RANK (Destination) - GPWRDMGWTS0501(1001GT1001G110050397)FROM WESTONARIA FORBES STREET MAIN TAXI RANK, LOAD, PROCEED INTO FORBES STREET, PROCEED INTO BOTHA STREET, PROCEED TO EDWARD STREET, PROCEED INTO R28, DROP-OFF AND LOAD NEXT TO SEGAETSHO ROAD, PROCEED TO NGQONYELA STREET, DROP -OFF AND PICK UP, PROCEED TO FOUR WAYS STOP, DROP OFF, PROCEED TO RANDFONTEIN MAIN REEF ROAD AND THEN TURN LEFT INTO TWEEDE STREET, TURN RIGHT INTO VILLAGE STREET, DROP OFF, PROCEED TO SUTHERLAND STREET, TURN RIGHT INTO RANDFONTEIN STATION MAIN TAXI RANK, DROP OFF AND LOAD. RETURN THE SAME ROUTE
- 7.1.1.1 BEKKERSDAL MAIN TAXI RANK KHOMO-EA-HLABA (Origin), RANDFONTEIN STATION MAIN TAXI RANK (Destination) - GPWRDMGWTS0525(1000141001G110050398)FROM KHOMO-EA-HLABA STREET, LOAD, TURN RIGHT INTO R28 TO RANDFONTEIN, PROCEED TO PELZVALLEY ROAD, DROP OFF AND PICK UP ALONG THE ROAD, PROCEED TO SEGAETSHO ROAD, DROP OFF AND PICK UP, PROCEED TO NGQONYELA STREET, DROP OFF AND PICK UP, PROCEED TO FOUR WAY STOP, DROP OFF, PROCEED TO RANDFONTEIN MAIN REEF ROAD, TURN LEFT INTO TWEEDE STREET, AND TURN RIGHT INTO VILLAGE STREET, DROP OFF, PROCEED TO SUTHERLAND STREET, TURN LEFT AND ENTER RANDFONTEIN STATION MAIN TAXI RANK, DROP OFF AND LOAD AND RETURN SAME ROUTE.
- 7.1.1.1 WESTONARIA MAIN TAXI RANK (DAVIES STREET) (Origin), LEEUDOORN MINE TAXI RANK (Destination) -GPWRDMGWTS0512(1000VO1001GY00050399)FROM WESTONARIA DAVIES STREET MAIN RANK, LOAD, TURN LEFT INTO PRESIDENT STEIN STREET, PROCEED AND TURN RIGHT INTO VAN BIEBEEK STREET, TURN RIGHT INTO JAN BLIGNAUT ROAD, PROCEED AND JOIN N12 LEADING TO POTCEFSTROOM, THEN TURN LEFT INTO A PRIVATE ROAD, DROP OFF AND LOAD, PROCEED PASS GLENHARVIE, THEN TURN RIGHT INTO A PRIVATE ROAD LEADING TO LEEUDORN MINE TAXI RANK, DROP OFF AND LOAD AND RETURN THE SAME ROUTE
- 7.1.1.1 WESTONARIA MAIN TAXI RANK (DAVIES STREET) (Origin), POORTJIE MAIN TAXI RANK (Destination) -GPWRDMGWTS0515(1000VO1001H000050400)FROM WESTONARIA DAVIES STREET RANK, LOAD, PROCEED INTO PRESIDENT STREET, PROCEED INTO NEPTUNUS STREET, THEN TURN RIGHT INTO R28, PROCEED PASS FOUR WAY STOP, ALONG R28 DROP OFF, PROCEED TO ENGEN GARAGE DROP OFF AND PICK UP, PROCEED TO JACHFONTEIN, DROP OFF AND PICK UP, PROCEED AND TURN LEFT INTO A ROAD LEADING TO POORTJIE MAIN RANK, DROP OFF AND LOAD AND RETURN THE SAME ROUTE
- 7.1.1.1 BEKKERSDAL MAIN TAXI RANK KHOMO-EA-HLABA (Origin), WESTERN AREAS MINE MAIN TAXI RANK (Destination) - GPWRDMGWTS0538(1000VO1001GV00050401)FROM BEKKERSDAL MAIN TAXI RANK, LOAD, TURN LEFT INTO KHOMO-EA-HLABA STREET, TURN LEFT INTO R28, PROCEED PAST SIMUNYE SETTLEMENT, TURN LEFT INTO N12, THEN TURN RIGHT INTO PRIVATE ROAD LEADING TO WESTERN AREAS MINE TAXI RANK, DROP OFF AND LOAD. AND RETURN THE SAME ROUTE
- 7.1.1.1 WESTONARIA MAIN TAXI RANK (DAVIES STREET) (Origin), ELISBURG MINE TAXI RANK (Destination) -GPWRDMGWTS0509(1000VO1001GW00050402)FROM WESTONARIA DAVIES STREET RANK, LOAD, PROCEED INTO PRESIDENT STREET, PROCEED INTO VAN RIEBEECK STREET, PROCEED INTO NEPTUNUS STREET, THEN TURN RIGHT INTO R28, PROCEED PASS FOUR WAY STOP, DROP OFF AND PICK UP ALONG R28,

PROCEED INTO R28 ROAD LEADING TO VEREENIGING, THEN TURN RIGHT INTO A PRIVATE ROAD PASSING HILLSHAVEN, DROP OFF AND PICK UP, THEN PROCEED INTO D1520 ROAD, TURN LEFT INTO A PRIVATE ROAD LEADING TO ELISBURG MINE TAXI RANK. DROP OFF AND LOAD AND RETURN THE SAME ROUTE.

- 7.1.1.1 BEKKERSDAL MAIN TAXI RANK KHOMO-EA-HLABA (Origin), LIBANON MINE TAXI RANK (Destination) -GPWRDMGWTS0513(1001H51001GZ00050376)FROM BEKEKRSDAL MAIN RANK, LOAD, TURN LEFT INTO KHOMO-EA-HLABA STREET, PROCEED TO R28 ROAD,TURN LEFT INTO R28, TURN RIGHT INTO VANDERBIJL STREET, TURN LEFT AND PROCEED OVER THE RAIL-WAY CROSSING,THEN TURN RIGHT AND LEFT THEN PROCEED STRAIGHT AND TURN RIGHT INTO BRIDGES STREET, PROCEED STRAIGHT TO LIBANON MINE TAXI RANK, DROP OFF AND LOAD RETURN USING SAME ROUTE BACK TO BEKKERSDAL
- 7.1.1.1 BEKKERSDAL MAIN TAXI RANK KHOMO-EA-HLABA (Origin), POORTJIE MAIN TAXI RANK (Destination) -GWRDMGWTS0539(1001H51001H000050377)FROM BEKKERSDAL KHOMO-EA-HLABA TAXI RANK, LOAD, TURN LEFT INTO KHOMO-EA-HLABA STREET, PROCEED AND TURN LEFT INTO R28, PROCEED PASS FOURWAY STOP (JHB-POTCH), PROCEED ON R28 AND ENTER POORTJIE MAIN TAXI RANK, DROP OFF AND LOAD AND BACK USING SAME ROUTE TO BEKKERSDAL VIA WESTONARIA
- 7.1.1.1 BEKKERSDAL MAIN TAXI RANK KHOMO-EA-HLABA (Origin), KLOOF MINE TAXI RANK (Destination) -GPWRDMGWTS0519(1001H51001GX00050378)FROM BEKKERSDAL MAIN RANK INTO KHOMO-EA-HLABA STREET, LOAD, TURN LEFT INTO R28, PROCEED PAST SIMUNYE SETTLEMENT INTO FOURWAY STOP, THEN TURN RIGHT INTO N12, PROCEED TILL PROTEA, DROP OFF AND LOAD ALONG THE ROAD, PROCEED TILL LIBANON PRIVATE ROAD, DROP OFF AND PICK UP ALONG THE ROAD, PROCEED AND TURN LEFT INTO GLENHARVIE PRIVATE ROAD, PROCEED AND TURN LEFT INTO BARNSKLOOF DRIVE, DROP OFF AND PICK UP NEXT TO TOTAL GARAGE, PROCEED AND DROP OFF ALONG THE ROAD TILL STOP SIGN, THEN TURN LEFT INTO WATERSKLOOF STREET, PROCEED PASSING FOUR-WAY STOP, TURN RIGHT INTO BLOMSKLOOF STREET, DROP OFF AND PICK UP AT SPAR, PROCEED AND TURN RIGHT INTO DEVILLIERS KLOOF STREET, DROP OFF AND PICK UP AT SPAR, PROCEED AND TURN LEFT INTO GLENHARVIE/KLOOF PRIVATE ROAD, PROCEED AND RETURN THE SAME ROUTE, TURN LEFT INTO GLENHARVIE/KLOOF PRIVATE ROAD, PROCEED PASS KLOOF MINE OFFICES, DROP OFF AND PICK UP ALONG THE ROAD, PROCEED TO THREE WAY STOP AND TURN LEFT INTO KLOOF MINE TAXI RANK, DROP OFF AND LOAD AND BACK THE SAME ROUTE.
- 7.1.1.2 BEKKERSDAL MAIN TAXI RANK KHOMO-EA-HLABA (Origin), ELISBURG MINE TAXI RANK (Destination) -GPWRDMGWTS0518(1000141001GW00050379)FROM BEKKERSDAL MAIN RANK INTO KHOMO-EA-HLABA STREET, LOAD; PROCEED TO R28 ROAD, TURN LEFT INTO R28, THEN PROCEED STRAIGHT AND CROSS THE FOUR WAY STOP, DROP OFF AND PICK UP, THEN TURN RIGHT INTO A ROAD WHICH PASSES HILLSHAVEN, THEN TURN LEFT INTO A ROAD LEADING TOWARD THE MINE AND TURN LEFT INTO A PRIVATE MINE ROAD LEADING TO ELISBURG MINE RANK AND RETURN THE SAME ROUTE
- 7.1.1.2 BEKKERSDAL MAIN TAXI RANK KHOMO-EA-HLABA (Origin), POORTJIE MAIN TAXI RANK (Destination) -GPWRDMGWTS0516(1000141001H000050380)FROM BEKKERSDAL MAIN RANK KHOMO-EA-HLABA STREET, LOAD, TURN LEFT INTO R28, PROCEED PAST SIMUNYE SETTLEMENT, PROCEED PASS FOUR WAY STOP, PROCEED ALONG R28 TO ENGEN GARAGE, DROP OFF AND PICK UP, THEN PROCEED STRAIGHT ALONG A ROAD LEADING TO VEREENIGING THEN TURN LEFT INTO A ROAD LEADING TO POORTJIE TAXI RANK, DROP OFF AND LOAD AND RETURN THE SAME ROUTE.
- 7.1.1.2 WESTONARIA MAIN TAXI RANK (DAVIES STREET) (Origin), WESTERN AREAS MINE MAIN TAXI RANK (Destination) - GPWRDMGWTS0508(1000141001GV00050381)FROM WESTONARIA DAVIES STREET RANK, LOAD, PROCEED INTO PRESIDENT STREET, PROCEED INTO VAN RIEBECK STREET, PROCEED INTO NEPTUNUS STREET, THEN TURN RIGHT INTO R28, PROCEED AND TURN LEFT INTO N12, THEN TURN RIGHT INTO A PRIVATE ROAD LEADING STRAIGHT TO WESTERN AREAS MINE TAXI RANK, DROP OFF AND LOAD AND RETURN THE SAME ROUTE.
- 7.1.1.2 BEKKERSDAL MAIN TAXI RANK KHOMO-EA-HLABA (Origin), LEEUDOORN MINE TAXI RANK (Destination) -GPWRDMGWTS0533(1000141001GY00050382)FROM BEKKERSDAL MAIN RANK, LOAD, TURN LEFT INTO KHOMO-EA-HLABA STREET, PROCEED AND TURN LEFT INTO R28, THEN TURN RIGHT INTO N12, TURN LEFT INTO PRIVATE ROAD PASSING GLENHARVIE, THEN TURN RIGHT INTO LEEUDORN MINE TAXI RANK, DROP OFF AND LOAD. AND RETURN SAME ROUTE
- 7.1.1.2 BEKKERSDAL MAIN TAXI RANK KHOMO-EA-HLABA (Origin), LIBANON MINE TAXI RANK (Destination) -

GPWRDMGWTS0534(1000141001GZ00050383)FROM BEKEKRSDAL MAIN RANK, LOAD, TURN LEFT INTO KHOMO-EA-HLABA STREET, PROCEED AND TURN LEFT INTO R28, TURN RIGHT INTO VANDERBIJL STREET, TURN LEFT AND PROCEED OVER RAILWAY LINE, TURN RIGHT INTO BRIDGES STREET, THEN PROCEED STRAIGHT TO LIBANON MINE TAXI RANK, DROP OFF AND LOAD RETURN USING SAME ROUTE BACK TO BEKKERSDAL

- 7.1.1.2 BEKKERSDAL MAIN TAXI RANK KHOMO-EA-HLABA (Origin), KLOOF MINE TAXI RANK (Destination) -GWRDMGWTS0536(1000141001GX00050384)FROM BEKKERSDAL MAIN RANK, LOAD, TURN LEFT INTO KHOMO-EA-HLABA STREET, PROCEED AND TURN LEFT INTO R28, TURN RIGHT INTO N12, THEN TURN LEFT INTO ROAD PASSING GLENHARVIE, THEN TURN LEFT INTO PRIVATE ROAD LEADING STRAIGHT TO KLOOF MINE TAXI RANK, DROP OFF AND LOAD AND RETURN BACK SAME ROUTE
- 7.1.1.2 BEKKERSDAL MAIN TAXI RANK KHOMO-EA-HLABA (Origin), CARLETONVILLE MAIN TAXI RANK (Destination) -GPWRDMGWTS0535(10001410000M10050385)FROM BEKKERSDAL MAIN RANK, LOAD, TURN LEFT INTO KHOMO-EA-HLABA STREET, PROCEED AND TURN LEFT INTO R28, PROCEED TILL FOUR-WAY STOP (JHB-POTCH), TURN RIGHT INTO N12 WEST, PROCEED AND TURN RIGHT INTO R501, PROCEED UNTIL FOUR-WAY STOP, TURN RIGHT INTO ADNEW STREET, PROCEED OVER RAILWAY LINE INTO AGATE STREET, PROCEED ACROSS ANNAN ROAD, PROCEED INTO ONXY AVENUE, THEN TURN LEFT INTO CARLETONVILLE TAXI RANK, DROP OFF AND LOAD AND BACK THE SAME ROUTE
- 7.1.1.2 BEKKERSDAL MAIN TAXI RANK KHOMO-EA-HLABA (Origin), ELISBURG MINE TAXI RANK (Destination) -GPWRDMGWTS0537(1000141001GW00050386)FROM BEKKERSDAL MAIN RANK, LOAD, TURN LEFT INTO KHOMO-EA-HLABA STREET, PROCEED AND TURN LEFT INTO R28,TURN RIGHT INTO N12, PROCEED STRAIGHT UNTIL TURNING RIGHT INTO ROAD PASSING HILLSHAVEN, TURN LEFT INTO ROAD LEADING TO ELISBURG MINE TAXI RANK, DROP OFF AND LOAD AND RETURN BACK TO BEKKERSDAL PASS WESTONARIA
- 7.1.1.2 BEKKERSDAL MAIN TAXI RANK KHOMO-EA-HLABA (Origin), VENTERSPOST AND TOWNSHIP PICK UP POINT NEXT TO POST OFFICE (Destination) - GPWRDMGWTS0532(1000141001H100050387)FROM BEKKERSDAL MAIN RANK, LOAD, TURN LEFT INTO KHOMO-EA-HLABA STREET, PROCEED STRAIGHT AND PASS THE R28, TURN RIGHT INTO A ROAD LEADING TO VENTERSPOST, PROCEED AND DROP OFF AT STOP SIGN, TURN RIGHT INTO VENTERSPOST PRIVATE ROAD, PROCEED AND ENTER VENTERSPOST TOWNSHIP TEMPORARY TAXI RANK NEXT TO POST OFFICE, DROP OFF AND LOAD. RETURN BACK THE SAME ROUTE
- 7.1.1.2 BEKKERSDAL MAIN TAXI RANK KHOMO-EA-HLABA (Origin), LERATON HOSPITAL TAXI RANK (Destination) -GPWRDMGWTS0531(1000141001H910050388)FROM BEKKERSDAL MAIN RANK, LOAD, TURN LEFT INTO KHOMO-EA-HLABA STREET, TURN LEFT INTO PANYA-PANYA STREET, PROCEED TO THE NORTH WEST EXIT, TURN RIGHT INTO THE ROAD BETWEEN R28 & R558, THEN STRAIGHT AND TURN LEFT INTO R559. THEN STRAIGHT AND PASS A FOURWAY STOP, AND LEFT INTO LERATONG HOSPITAL MAIN TAXI RANK, DROP OFF AND LOAD. AND RETURN SAME ROUTE
- 7.1.1.3 BEKKERSDAL MAIN TAXI RANK KHOMO-EA-HLABA (Origin), COOKE 1, 2,3 & DOORNKOP MINE TAXI RANK (Destination) - GPWRDMGWTS0530(1000141001HA10050389)FROM BEKKERSDAL MAIN RANK, LOAD, TURN LEFT INTO KHOMO-EA-HLABA STREET, TURN LEFT INTO PANYA-PANYA STREET, THEN PROCEED TOWARDS THE NORTH-WEST, EXIT INTO THE ROAD BETWEEN R28 & R559, THEN TURN RIGHT INTO COOKE 2 MINE RANK, DROP OFF AND LOAD, PROCEED TO COOKE 3 MINE RANK, DROP OFF AND LOAD,PROCEED TO COOKE 1 MINE RANK, DROP OFF AND LOAD,RETURN BACK TO R559, PROCEED AND TURN LEFT INTO R558, PROCEED AND RETURN THE SAME ROUTE TO BEKKERSDAL
- 7.1.1.3 BEKKERSDAL MAIN TAXI RANK KHOMO-EA-HLABA (Origin), LENASIA & BARA MAIN TAXI RANK (STATRADE ROUTE MALL) (Destination) - GPWRDMGWTS0521(1000141001H200050390)FROM BEKKERSDAL MAIN RANK, RIGHT INTO KHOMO-EA-HLABA STREET, LOAD, THEN TURN LEFT INTO R28, THEN TURN LEFT INTO N12 LEADING TO JOHANNESBURG, THEN TURN RIGHT INTO R558 LEADING TO LENASIA, THEN TURN LEFT AND PROCEED OVER THE RAILWAY CROSSING, PROCEED TO MAIN RANK TRADE ROUTE MALL, DROP OFF, THEN BACK TO N12 LEADING TO JOHANNESBURG, THEN TURN LEFT INTO OLD POTCHEFSTROOM ROAD, STRAIGHT, PASS PROTEA GARDENS MALL, DROP OFF, PROCEED TO MOROKA POLICE STATION, DROP OFF ALONG THE ROAD, PROCEED TO PIMVILLE, DROP OFF, PROCEED TO BARAGWANATH TAXI RANK, DROP OFF AND LOAD AND RETURN THE SAME ROUTE.
- 7.1.1.3 BEKKERSDAL MAIN TAXI RANK KHOMO-EA-HLABA (Origin), WESTERN AREAS MINE MAIN TAXI RANK (Destination) - GPWRDMGWTS0517(1000141001GV00050391)FROM BEKKERSDAL MAIN RANK KHOMO-EA-HLABA

STREET, LOAD, TURN LEFT INTO R28 PROCEED, PROCEED PAST SIMUNYE SETTLEMENT, PROCEED TO FOUR WAY STOP, DROP OFF AND LOAD THEN TURN LEFT INTO N12, THEN TURN RIGHT INTO A PRIVATE ROAD LEADING STRAIGHT TO WESTERN AREAS MINE TAXI RANK, DROP OFF AND LOAD AND RETURN THE SAME ROUTE

7.1.1.3 BEKKERSDAL MAIN TAXI RANK KHOMO-EA-HLABA (Origin), WESTONARIA MAIN TAXI RANK (EDWARD STREET) (Destination) - GPWRDMGWTS0505(1000141001GU00050392)FROM BEKKERSDAL MAIN TAXI RANK, LOAD, TURN RIGHT INTO KHOMO-EA-HLABA STREET, PROCEED AND TURN LEFT INTO R28, PROCEED AND TURN RIGHT INTO VAN DER BEIJL STREET. DROP OFF AND PICK UP, PROCEED TO GRINAKER, DROP OFF AND PICK UP, THEN TURN LEFT TO RAILWAY CROSSING, THEN TURN RIGHT INTO INDUSTRIAL AREA INTO DARFCALL STREET, PROCEED AND TURN LEFT INTO EDWARD AVENUE, PROCEED AND TURN RIGHT INTO THE WESTONARIA EDWARD STREET TAXI RANK. DROP OFF AND LOAD.

RETURN THE SAM EROUTE

ALTERNATIVELY: FROM R28, DROP OFF AT REAKAGA ROAD, PROCEED AND TURN BACK INTO EDWARD STREET, PROCEED ON EDWARD AND DROP OFF ALONG THE ROAD, PROCEED UNTIL YOU EBTER THE WESTONARION EDWARD STREET TAXI RANK

RETURN: TURN RIGHT INTO FORBES STREET, TURN LEFT INTO BOTHA STREET, TURN RIGHT INTO EDWARD STREET, AND PROCEED THROUGH THE SAME ROUTE TO BEKKERSDAL MAIN TAXI RANK.

7.1.1.3 BEKKERSDAL MAIN TAXI RANK KHOMO-EA-HLABA (Origin), CARLETONVILLE MAIN TAXI RANK (Destination) -GPWRDMGWTS0529(10001410000M10050393)FROM BEKKERSDAL TAXI RANK ON KHOMO-EA-HLABA STREET, LOAD, TURN LEFT INTO R28, PROCEED PAST SIMUNYE SETTLEMENT UNTIL FOURWAY STOP (JOHANNESBURG-POTCHEFSTROOM). TURN RIGHT INTO N12 WEST, PROCEED AND TURN RIGHT INTO R501, PROCEED TO COROBRICK, DROP OFF, PROCEED TO EAST-DRIEFONTEIN ROAD, DROP OFF, PROCEED TO WEST-DRIEFONTEIN ROAD, DROP OFF, PROCEED TO FOURWAY STOP, TURN RIGHT INTO AGNEW ROAD, PROCEED OVER RAILWAY LINE INTO AGATE STREET, PROCEED PASS ANNAN ROAD, THEN TURN INTO ONXY AVENUE, AND THEN TURN LEFT INTO CARLETONVILLE TAXI RANK, DROP OFF AND LOAD AND BACK THE SAME ROUTE

1) AOGPGP01214 7	3 2) N RASMENI 5703185786088	,	PANYA STREET, BEKKERSDAAL, A, 1779 GREATER WESTONARIA SERVICES
 4) not available 6) 	New OL	5) 1 x 15 (Seating Gazette Number:	I) GPGWR274(NEW APPLICATIONS) (03 Apr 2017)

7.1.) Proposed List of Routes

7.1.1.) Minibus taxi-type service

- 7.1.1.1. BEKKERSDAL MAIN TAXI RANK KHOMO-EA-HLABA (Origin), CARLETONVILLE MAIN TAXI RANK (Destination) -GPWRDMGWTS0529(10001410000M10050393)FROM BEKKERSDAL TAXI RANK ON KHOMO-EA-HLABA STREET, LOAD, TURN LEFT INTO R28, PROCEED PAST SIMUNYE SETTLEMENT UNTIL FOURWAY STOP (JOHANNESBURG-POTCHEFSTROOM). TURN RIGHT INTO N12 WEST, PROCEED AND TURN RIGHT INTO R501, PROCEED TO COROBRICK, DROP OFF, PROCEED TO EAST-DRIEFONTEIN ROAD, DROP OFF, PROCEED TO WEST-DRIEFONTEIN ROAD, DROP OFF, PROCEED TO FOURWAY STOP, TURN RIGHT INTO AGNEW ROAD, PROCEED OVER RAILWAY LINE INTO AGATE STREET, PROCEED PASS ANNAN ROAD, THEN TURN INTO ONXY AVENUE, AND THEN TURN LEFT INTO CARLETONVILLE TAXI RANK, DROP OFF AND LOAD AND BACK THE SAME ROUTE
- 7.1.1.2. BEKKERSDAL MAIN TAXI RANK KHOMO-EA-HLABA (Origin), JOHANNESBURG WANDERES MAIN RANK (Destination) - GPWRDMGWTS0524(1000141001H600050394)FROM BEKKERSDAL TAXI RANK, LOAD, PROCEED INTO KHOMO-EA-HLABA STREET, PROCEED PASS BEKKERSDAL WEST CLINIC UNTIL STOP SIGN, TURN RIGHT INTO R28. AT THE FOUR-WAY STOP, TURN LEFT INTO N12, PROCEED PASS ZUURBEKOM GARAGE, DROP OFF AND PICK UP, PROCEED TO LENZ N12 ROBOT, DROP OFF ALONG THE ROAD, PROCEED PASS THE SOWETO TURN-OFF, PROCEED ON N12, TURN LEFT INTO M2 EAST AND THEN TURN INTO RISSIK STREET. TURN RIGHT INTO BREE STREET AND THEN TURN LEFT INTO WANDERERS STREET, PROCEED AND ENTER WANDERES TAXI RANK. DROP OFF AND LOAD AND BACK THE SAME ROUTE.
- 7.1.1.3. BEKKERSDAL MAIN TAXI RANK KHOMO-EA-HLABA (Origin), WESTERN AREAS MINE MAIN TAXI RANK (Destination) - GPWRDMGWTS0517(1000141001GV00050391)FROM BEKKERSDAL MAIN RANK KHOMO-EA-HLABA STREET, LOAD,TURN LEFT INTO R28 PROCEED, PROCEED PAST SIMUNYE SETTLEMENT, PROCEED TO FOUR

WAY STOP, DROP OFF AND LOAD THEN TURN LEFT INTO N12, THEN TURN RIGHT INTO A PRIVATE ROAD LEADING STRAIGHT TO WESTERN AREAS MINE TAXI RANK, DROP OFF AND LOAD AND RETURN THE SAME ROUTE

7.1.1.4. BEKKERSDAL MAIN TAXI RANK KHOMO-EA-HLABA (Origin), WESTONARIA MAIN TAXI RANK (EDWARD STREET) (Destination) - GPWRDMGWTS0505(1000141001GU00050392)FROM BEKKERSDAL MAIN TAXI RANK, LOAD, TURN RIGHT INTO KHOMO-EA-HLABA STREET, PROCEED AND TURN LEFT INTO R28, PROCEED AND TURN RIGHT INTO VAN DER BEIJL STREET. DROP OFF AND PICK UP, PROCEED TO GRINAKER, DROP OFF AND PICK UP, THEN TURN LEFT TO RAILWAY CROSSING, THEN TURN RIGHT INTO INDUSTRIAL AREA INTO DARFCALL STREET, PROCEED AND TURN LEFT INTO EDWARD AVENUE, PROCEED AND TURN RIGHT INTO THE WESTONARIA EDWARD STREET TAXI RANK. DROP OFF AND LOAD.

RETURN THE SAM EROUTE

ALTERNATIVELY: FROM R28, DROP OFF AT REAKAGA ROAD, PROCEED AND TURN BACK INTO EDWARD STREET, PROCEED ON EDWARD AND DROP OFF ALONG THE ROAD, PROCEED UNTIL YOU EBTER THE WESTONARION EDWARD STREET TAXI RANK

RETURN: TURN RIGHT INTO FORBES STREET, TURN LEFT INTO BOTHA STREET, TURN RIGHT INTO EDWARD STREET, AND PROCEED THROUGH THE SAME ROUTE TO BEKKERSDAL MAIN TAXI RANK.

- 7.1.1.5. BEKKERSDAL MAIN TAXI RANK KHOMO-EA-HLABA (Origin), COOKE 1, 2,3 & DOORNKOP MINE TAXI RANK (Destination) - GPWRDMGWTS0530(1000141001HA10050389)FROM BEKKERSDAL MAIN RANK, LOAD, TURN LEFT INTO KHOMO-EA-HLABA STREET, TURN LEFT INTO PANYA-PANYA STREET, THEN PROCEED TOWARDS THE NORTH-WEST, EXIT INTO THE ROAD BETWEEN R28 & R559, THEN TURN RIGHT INTO COOKE 2 MINE RANK, DROP OFF AND LOAD, PROCEED TO COOKE 3 MINE RANK, DROP OFF AND LOAD,PROCEED TO COOKE 1 MINE RANK, DROP OFF AND LOAD,RETURN BACK TO R559, PROCEED AND TURN LEFT INTO R558, PROCEED AND RETURN THE SAME ROUTE TO BEKKERSDAL
- 7.1.1.6. BEKKERSDAL MAIN TAXI RANK KHOMO-EA-HLABA (Origin), LENASIA & BARA MAIN TAXI RANK (STATRADE ROUTE MALL) (Destination) GPWRDMGWTS0521(1000141001H200050390)FROM BEKKERSDAL MAIN RANK, RIGHT INTO KHOMO-EA-HLABA STREET, LOAD, THEN TURN LEFT INTO R28, THEN TURN LEFT INTO N12 LEADING TO JOHANNESBURG, THEN TURN RIGHT INTO R558 LEADING TO LENASIA, THEN TURN LEFT AND PROCEED OVER THE RAILWAY CROSSING, PROCEED TO MAIN RANK TRADE ROUTE MALL, DROP OFF, THEN BACK TO N12 LEADING TO JOHANNESBURG, THEN TURN LEFT INTO OLD POTCHEFSTROOM ROAD, STRAIGHT, PASS PROTEA GARDENS MALL, DROP OFF, PROCEED TO MOROKA POLICE STATION, DROP OFF ALONG THE ROAD, PROCEED TO PIMVILLE, DROP OFF, PROCEED TO BARAGWANATH TAXI RANK, DROP OFF AND LOAD AND RETURN THE SAME ROUTE.
- 7.1.1.7. BEKKERSDAL MAIN TAXI RANK KHOMO-EA-HLABA (Origin), VENTERSPOST AND TOWNSHIP PICK UP POINT NEXT TO POST OFFICE (Destination) - GPWRDMGWTS0532(1000141001H100050387)FROM BEKKERSDAL MAIN RANK, LOAD, TURN LEFT INTO KHOMO-EA-HLABA STREET, PROCEED STRAIGHT AND PASS THE R28, TURN RIGHT INTO A ROAD LEADING TO VENTERSPOST, PROCEED AND DROP OFF AT STOP SIGN, TURN RIGHT INTO VENTERSPOST PRIVATE ROAD, PROCEED AND ENTER VENTERSPOST TOWNSHIP TEMPORARY TAXI RANK NEXT TO POST OFFICE, DROP OFF AND LOAD. RETURN BACK THE SAME ROUTE
- 7.1.1.8. BEKKERSDAL MAIN TAXI RANK KHOMO-EA-HLABA (Origin), LERATON HOSPITAL TAXI RANK (Destination) -GPWRDMGWTS0531(1000141001H910050388)FROM BEKKERSDAL MAIN RANK, LOAD, TURN LEFT INTO KHOMO-EA-HLABA STREET, TURN LEFT INTO PANYA-PANYA STREET, PROCEED TO THE NORTH WEST EXIT, TURN RIGHT INTO THE ROAD BETWEEN R28 & R558, THEN STRAIGHT AND TURN LEFT INTO R559. THEN STRAIGHT AND PASS A FOURWAY STOP, AND LEFT INTO LERATONG HOSPITAL MAIN TAXI RANK, DROP OFF AND LOAD. AND RETURN SAME ROUTE
- 7.1.1.9. BEKKERSDAL MAIN TAXI RANK KHOMO-EA-HLABA (Origin), CARLETONVILLE MAIN TAXI RANK (Destination) -GPWRDMGWTS0535(10001410000M10050385)FROM BEKKERSDAL MAIN RANK, LOAD, TURN LEFT INTO KHOMO-EA-HLABA STREET, PROCEED AND TURN LEFT INTO R28, PROCEED TILL FOUR-WAY STOP (JHB-POTCH), TURN RIGHT INTO N12 WEST, PROCEED AND TURN RIGHT INTO R501, PROCEED UNTIL FOUR-WAY STOP, TURN RIGHT INTO ADNEW STREET, PROCEED OVER RAILWAY LINE INTO AGATE STREET, PROCEED ACROSS ANNAN ROAD, PROCEED INTO ONXY AVENUE, THEN TURN LEFT INTO CARLETONVILLE TAXI RANK, DROP OFF AND LOAD AND BACK THE SAME ROUTE
- 7.1.1.1 BEKKERSDAL MAIN TAXI RANK KHOMO-EA-HLABA (Origin), ELISBURG MINE TAXI RANK (Destination) -

GPWRDMGWTS0537(1000141001GW00050386)FROM BEKKERSDAL MAIN RANK, LOAD, TURN LEFT INTO KHOMO-EA-HLABA STREET, PROCEED AND TURN LEFT INTO R28,TURN RIGHT INTO N12, PROCEED STRAIGHT UNTIL TURNING RIGHT INTO ROAD PASSING HILLSHAVEN, TURN LEFT INTO ROAD LEADING TO ELISBURG MINE TAXI RANK, DROP OFF AND LOAD AND RETURN BACK TO BEKKERSDAL PASS WESTONARIA

- 7.1.1.1 BEKKERSDAL MAIN TAXI RANK KHOMO-EA-HLABA (Origin), LIBANON MINE TAXI RANK (Destination) -GPWRDMGWTS0534(1000141001GZ00050383)FROM BEKEKRSDAL MAIN RANK, LOAD, TURN LEFT INTO KHOMO-EA-HLABA STREET, PROCEED AND TURN LEFT INTO R28, TURN RIGHT INTO VANDERBIJL STREET, TURN LEFT AND PROCEED OVER RAILWAY LINE, TURN RIGHT INTO BRIDGES STREET, THEN PROCEED STRAIGHT TO LIBANON MINE TAXI RANK, DROP OFF AND LOAD RETURN USING SAME ROUTE BACK TO BEKKERSDAL
- 7.1.1.1 BEKKERSDAL MAIN TAXI RANK KHOMO-EA-HLABA (Origin), KLOOF MINE TAXI RANK (Destination) -GWRDMGWTS0536(1000141001GX00050384)FROM BEKKERSDAL MAIN RANK, LOAD, TURN LEFT INTO KHOMO-EA-HLABA STREET, PROCEED AND TURN LEFT INTO R28, TURN RIGHT INTO N12, THEN TURN LEFT INTO ROAD PASSING GLENHARVIE, THEN TURN LEFT INTO PRIVATE ROAD LEADING STRAIGHT TO KLOOF MINE TAXI RANK, DROP OFF AND LOAD AND RETURN BACK SAME ROUTE
- 7.1.1.1 WESTONARIA MAIN TAXI RANK (DAVIES STREET) (Origin), WESTERN AREAS MINE MAIN TAXI RANK (Destination) - GPWRDMGWTS0508(1000141001GV00050381)FROM WESTONARIA DAVIES STREET RANK, LOAD, PROCEED INTO PRESIDENT STREET, PROCEED INTO VAN RIEBECK STREET, PROCEED INTO NEPTUNUS STREET, THEN TURN RIGHT INTO R28, PROCEED AND TURN LEFT INTO N12, THEN TURN RIGHT INTO A PRIVATE ROAD LEADING STRAIGHT TO WESTERN AREAS MINE TAXI RANK, DROP OFF AND LOAD AND RETURN THE SAME ROUTE.
- 7.1.1.1 BEKKERSDAL MAIN TAXI RANK KHOMO-EA-HLABA (Origin), LEEUDOORN MINE TAXI RANK (Destination) -GPWRDMGWTS0533(1000141001GY00050382)FROM BEKKERSDAL MAIN RANK, LOAD, TURN LEFT INTO KHOMO-EA-HLABA STREET, PROCEED AND TURN LEFT INTO R28, THEN TURN RIGHT INTO N12, TURN LEFT INTO PRIVATE ROAD PASSING GLENHARVIE, THEN TURN RIGHT INTO LEEUDORN MINE TAXI RANK, DROP OFF AND LOAD. AND RETURN SAME ROUTE
- 7.1.1.1 BEKKERSDAL MAIN TAXI RANK KHOMO-EA-HLABA (Origin), ELISBURG MINE TAXI RANK (Destination) -GPWRDMGWTS0518(1000141001GW00050379)FROM BEKKERSDAL MAIN RANK INTO KHOMO-EA-HLABA STREET, LOAD; PROCEED TO R28 ROAD, TURN LEFT INTO R28, THEN PROCEED STRAIGHT AND CROSS THE FOUR WAY STOP, DROP OFF AND PICK UP, THEN TURN RIGHT INTO A ROAD WHICH PASSES HILLSHAVEN, THEN TURN LEFT INTO A ROAD LEADING TOWARD THE MINE AND TURN LEFT INTO A PRIVATE MINE ROAD LEADING TO ELISBURG MINE RANK AND RETURN THE SAME ROUTE
- 7.1.1.1 BEKKERSDAL MAIN TAXI RANK KHOMO-EA-HLABA (Origin), POORTJIE MAIN TAXI RANK (Destination) -GPWRDMGWTS0516(1000141001H000050380)FROM BEKKERSDAL MAIN RANK KHOMO-EA-HLABA STREET, LOAD, TURN LEFT INTO R28, PROCEED PAST SIMUNYE SETTLEMENT, PROCEED PASS FOUR WAY STOP, PROCEED ALONG R28 TO ENGEN GARAGE, DROP OFF AND PICK UP, THEN PROCEED STRAIGHT ALONG A ROAD LEADING TO VEREENIGING THEN TURN LEFT INTO A ROAD LEADING TO POORTJIE TAXI RANK, DROP OFF AND LOAD AND RETURN THE SAME ROUTE.
- 7.1.1.1 BEKKERSDAL MAIN TAXI RANK KHOMO-EA-HLABA (Origin), POORTJIE MAIN TAXI RANK (Destination) -GWRDMGWTS0539(1001H51001H000050377)FROM BEKKERSDAL KHOMO-EA-HLABA TAXI RANK, LOAD, TURN LEFT INTO KHOMO-EA-HLABA STREET, PROCEED AND TURN LEFT INTO R28, PROCEED PASS FOURWAY STOP (JHB-POTCH), PROCEED ON R28 AND ENTER POORTJIE MAIN TAXI RANK, DROP OFF AND LOAD AND BACK USING SAME ROUTE TO BEKKERSDAL VIA WESTONARIA
- 7.1.1.1 BEKKERSDAL MAIN TAXI RANK KHOMO-EA-HLABA (Origin), KLOOF MINE TAXI RANK (Destination) -GPWRDMGWTS0519(1001H51001GX00050378)FROM BEKKERSDAL MAIN RANK INTO KHOMO-EA-HLABA STREET, LOAD, TURN LEFT INTO R28, PROCEED PAST SIMUNYE SETTLEMENT INTO FOURWAY STOP, THEN TURN RIGHT INTO N12, PROCEED TILL PROTEA, DROP OFF AND LOAD ALONG THE ROAD, PROCEED TILL LIBANON PRIVATE ROAD, DROP OFF AND PICK UP ALONG THE ROAD, PROCEED AND TURN LEFT INTO GLENHARVIE PRIVATE ROAD, PROCEED AND TURN LEFT INTO BARNSKLOOF DRIVE, DROP OFF AND PICK UP NEXT TO TOTAL GARAGE, PROCEED AND DROP OFF ALONG THE ROAD TILL STOP SIGN, THEN TURN LEFT INTO WATERSKLOOF STREET, PROCEED PASSING FOUR-WAY STOP, TURN RIGHT INTO BLOMSKLOOF STREET, DROP OFF AND PICK UP AT SPAR, PROCEED AND TURN RIGHT INTO DEVILLIERS KLOOF STREET, DROP OFF AND PICK UP TILL T-JUNCTION, TURN LEFT INTO PROTEA STREET, PROCEED AND DROP OFF/PICK

UP TILL PINE STREET AND RETURN THE SAME ROUTE, TURN LEFT INTO GLENHARVIE/KLOOF PRIVATE ROAD, PROCEED PASS KLOOF MINE OFFICES, DROP OFF AND PICK UP ALONG THE ROAD, PROCEED TO THREE WAY STOP AND TURN LEFT INTO KLOOF MINE TAXI RANK, DROP OFF AND LOAD AND BACK THE SAME ROUTE.

- 7.1.1.1 BEKKERSDAL MAIN TAXI RANK KHOMO-EA-HLABA (Origin), LIBANON MINE TAXI RANK (Destination) -GPWRDMGWTS0513(1001H51001GZ00050376)FROM BEKEKRSDAL MAIN RANK, LOAD, TURN LEFT INTO KHOMO-EA-HLABA STREET, PROCEED TO R28 ROAD,TURN LEFT INTO R28, TURN RIGHT INTO VANDERBIJL STREET, TURN LEFT AND PROCEED OVER THE RAIL-WAY CROSSING,THEN TURN RIGHT AND LEFT THEN PROCEED STRAIGHT AND TURN RIGHT INTO BRIDGES STREET, PROCEED STRAIGHT TO LIBANON MINE TAXI RANK, DROP OFF AND LOAD RETURN USING SAME ROUTE BACK TO BEKKERSDAL
- 7.1.1.2 WESTONARIA MAIN TAXI RANK (DAVIES STREET) (Origin), ELISBURG MINE TAXI RANK (Destination) -GPWRDMGWTS0509(1000VO1001GW00050402)FROM WESTONARIA DAVIES STREET RANK, LOAD, PROCEED INTO PRESIDENT STREET, PROCEED INTO VAN RIEBEECK STREET, PROCEED INTO NEPTUNUS STREET, THEN TURN RIGHT INTO R28, PROCEED PASS FOUR WAY STOP, DROP OFF AND PICK UP ALONG R28, PROCEED INTO R28 ROAD LEADING TO VEREENIGING, THEN TURN RIGHT INTO A PRIVATE ROAD PASSING HILLSHAVEN, DROP OFF AND PICK UP, THEN PROCEED INTO D1520 ROAD, TURN LEFT INTO A PRIVATE ROAD LEADING TO ELISBURG MINE TAXI RANK. DROP OFF AND LOAD AND RETURN THE SAME ROUTE.
- 7.1.1.2 WESTONARIA MAIN TAXI RANK (DAVIES STREET) (Origin), LENASIA & BARA STATION MAIN TAXI RANK (TRADE ROUTE MALL) (Destination) GPWRDMGWTS0522(1000VO1001H300050403)FROM WESTONARIA DAVIES STREET RANK, LOAD, PROCEED INTO PRESIDENT STREET, PROCEED INTO VAN RIEBEECK STREET, PROCEED INTO NEPUTUNUS STREET, TURN RIGHT INTO R28, THEN LEFT INTO N12, PROCEED TO ZUURBEKOM GARAGE, DROP OFF AND LOAD, PROCEED INTO R558, LEADING TO LENASIA, PROCEED OVER THE RAILWAY CROSSING, PROCEED TO TRADE ROUTE MALL MAIN RANK, DROP OFF BACK, RETURN BACK TO N12 LEADING TO JOHANNESBURG, THEN TURN LEFT INTO OLD POTCHEFSTROOM ROAD, PROCEED TO PROTEA GARDEN MALL, DROP OFF, PROCEED TO MOROKA POLICE STATION, DROP OFF ALONG THE ROAD, PROCEED TO PIMVILLE, DROP OFF ALONG THE ROAD , PROCEED TO BARAGWANATH TAXI RANK, DROP OFF AND LOAD.

AND RETURN THE SAME ROUTE

- 7.1.1.2 WESTONARIA MAIN TAXI RANK (DAVIES STREET) (Origin), POORTJIE MAIN TAXI RANK (Destination) -GPWRDMGWTS0515(1000VO1001H000050400)FROM WESTONARIA DAVIES STREET RANK, LOAD, PROCEED INTO PRESIDENT STREET, PROCEED INTO NEPTUNUS STREET, THEN TURN RIGHT INTO R28, PROCEED PASS FOUR WAY STOP, ALONG R28 DROP OFF, PROCEED TO ENGEN GARAGE DROP OFF AND PICK UP, PROCEED TO JACHFONTEIN, DROP OFF AND PICK UP, PROCEED AND TURN LEFT INTO A ROAD LEADING TO POORTJIE MAIN RANK, DROP OFF AND LOAD AND RETURN THE SAME ROUTE
- 7.1.1.2 BEKKERSDAL MAIN TAXI RANK KHOMO-EA-HLABA (Origin), WESTERN AREAS MINE MAIN TAXI RANK (Destination) - GPWRDMGWTS0538(1000VO1001GV00050401)FROM BEKKERSDAL MAIN TAXI RANK, LOAD, TURN LEFT INTO KHOMO-EA-HLABA STREET, TURN LEFT INTO R28, PROCEED PAST SIMUNYE SETTLEMENT, TURN LEFT INTO N12, THEN TURN RIGHT INTO PRIVATE ROAD LEADING TO WESTERN AREAS MINE TAXI RANK, DROP OFF AND LOAD. AND RETURN THE SAME ROUTE
- 7.1.1.2 BEKKERSDAL MAIN TAXI RANK KHOMO-EA-HLABA (Origin), RANDFONTEIN STATION MAIN TAXI RANK (Destination) - GPWRDMGWTS0525(1000141001G110050398)FROM KHOMO-EA-HLABA STREET, LOAD, TURN RIGHT INTO R28 TO RANDFONTEIN, PROCEED TO PELZVALLEY ROAD, DROP OFF AND PICK UP ALONG THE ROAD, PROCEED TO SEGAETSHO ROAD, DROP OFF AND PICK UP, PROCEED TO NGQONYELA STREET, DROP OFF AND PICK UP, PROCEED TO FOUR WAY STOP, DROP OFF, PROCEED TO RANDFONTEIN MAIN REEF ROAD, TURN LEFT INTO TWEEDE STREET, AND TURN RIGHT INTO VILLAGE STREET, DROP OFF, PROCEED TO SUTHERLAND STREET, TURN LEFT AND ENTER RANDFONTEIN STATION MAIN TAXI RANK, DROP OFF AND LOAD AND RETURN SAME ROUTE.
- 7.1.1.2 WESTONARIA MAIN TAXI RANK (DAVIES STREET) (Origin), LEEUDOORN MINE TAXI RANK (Destination) -GPWRDMGWTS0512(1000VO1001GY00050399)FROM WESTONARIA DAVIES STREET MAIN RANK, LOAD, TURN LEFT INTO PRESIDENT STEIN STREET, PROCEED AND TURN RIGHT INTO VAN BIEBEEK STREET, TURN RIGHT INTO JAN BLIGNAUT ROAD, PROCEED AND JOIN N12 LEADING TO POTCEFSTROOM, THEN TURN LEFT INTO A PRIVATE ROAD, DROP OFF AND LOAD, PROCEED PASS GLENHARVIE, THEN TURN RIGHT INTO A PRIVATE ROAD LEADING TO LEEUDORN MINE TAXI RANK, DROP OFF AND LOAD AND RETURN THE SAME ROUTE

- 7.1.1.2 BEKKERSDAL MAIN TAXI RANK KHOMO-EA-HLABA (Origin), MACHAENENG TAXI RANK (Destination) -GPWRDMGWTS0547(1000141001H800050395)FROM BEKKERSDAL TAXI RANK, LOAD, TURN LEFT INTO KHOMO-EA-HLABA STREET, PROCEED AND TURN LEFT INTO R28 TO VEREENIGING, PROCEED AND PASS THE JHB-POTCH FOUR-WAY STOP. PROCEED ON R28 AND TURN LEFT INTO GOLDEN HIGHWAY, AND TURN RIGHT INTO EVATON. COLLECT HAWKERS FROM THE FOLLOWING ADDRESS – 293 AVENDAL RD, 276 BATES ROAD, 293 WEST ROAD, 380 AVONDAL ROAD, 277 AVONDAL RD BACK THE SAME ROUTE
- 7.1.1.2 WESTONARIA MAIN TAXI RANK (FORGES STREET) (Origin), RANDFONTEIN STATION MAIN TAXI RANK (Destination) - GPWRDMGWTS0501(1001GT1001G110050397)FROM WESTONARIA FORBES STREET MAIN TAXI RANK, LOAD, PROCEED INTO FORBES STREET, PROCEED INTO BOTHA STREET, PROCEED TO EDWARD STREET, PROCEED INTO R28, DROP-OFF AND LOAD NEXT TO SEGAETSHO ROAD, PROCEED TO NGQONYELA STREET, DROP -OFF AND PICK UP, PROCEED TO FOUR WAYS STOP, DROP OFF, PROCEED TO RANDFONTEIN MAIN REEF ROAD AND THEN TURN LEFT INTO TWEEDE STREET, TURN RIGHT INTO VILLAGE STREET, DROP OFF, PROCEED TO SUTHERLAND STREET, TURN RIGHT INTO RANDFONTEIN STATION MAIN TAXI RANK, DROP OFF AND LOAD. RETURN THE SAME ROUTE
- 7.1.1.2 WESTONARIA MAIN TAXI RANK (DAVIES STREET) (Origin), VENTERSPOST AND TOWNSHIP PICK UP POINT NEXT TO POST OFFICE (Destination) - GPWRDMGWTS0520(1001GU1001H100050406)FROM WESTONARIA FORBES RANK, LOAD, TURN LEFT INTO FORBES STREET, THEN LEFT INTO CONDRINGTON STREET, THEN RIGHT OVER THE RAILWAY CROSSING, PROCEED AND TURN LEFT INTO VANDERBIJL STREET, PROCEED STRAIGHT TO VENTERPOST MINE, DROP OFF AND LOAD, THEN PROCEED TO VENTERPOST TOWNSHIP, DROP OFF AND LOAD. AND RETURN THE SAME ROUTE.
- 7.1.1.2 WESTONARIA MAIN TAXI RANK (DAVIES STREET) (Origin), RANDFONTEIN STATION MAIN TAXI RANK (Destination) - GPWRDMGWTS0526(1001GT1001G110050407)FROM FORBES STREET TAXI RANK, LOAD, PROCEED INTO FORBES STREET, PROCEED INTO BOTHA STREET, PROCEED UP TO EDWARDS STREET, TURN RIGHT INTO R28, PROCEED TO PEZVALLEY ROAD, DROP OFF, PROCEED TO SEGAETSHO ROAD DROP OFF, PROCEED TO NGQONYELA STREET, DROP OFF, PROCEED TO FOUR-WAY STOP, DROP OFF, PROCEED TO MAIN REEF ROAD IN RANDFONTEIN, TURN LEFT INTO TWEEDE STREET, TURN RIGHT INTO VILLAGE STREET, DROP OFF, PROCEED TO SUTHERLAND STREET, TURN LEFT INTO RANDFONTEIN STATION TAXI RANK, DROP OFF AND LOAD AND RETURN THE SAME ROUTE.
- 7.1.1.3 WESTONARIA MAIN TAXI RANK (DAVIES STREET) (Origin), KLOOF MINE TAXI RANK (Destination) -GPWRDMGWTS0510(1000VO1001GX00050404)FROM WESTONARIA DAVIES STREET TAXI RANK, LOAD, TURN LEFT INTO PRESIDENT STYN STREET, TURN RIGHT INTO VAN RIEBEECK STREET, TURN RIGHT INTO JAN BLIGNAUT STREET, THEN TURN RIGHT INTO N12 LEADING TO POTCHEFSTROOM, THEN TURN LEFT INTO A PRIVATE ROAD, DROP OFF AND PICK UP, TURN LEFT INTO BURNSKLOOF DRIVE, DROP OFF NEXT TO TOTAL GARAGE, PROCEED AND TURN LEFT INTO WATERKLOOF STREET, PROCEED PASS FOURWAY STOP, TURN RIGHT INTO BLOMSKLOOF DRIVE, PROCEED AND DROP OFF AND PICK UP AT SPAR, PROCEED AND TURN RIGHT INTO DE VILLIERSKLOOF STREET, DROP OFF, PROCEED AND TURN LEFT INTO DROP OFF, TURN BACK AT PINE STREET AND RETURN ALONG PROTEA AVENUE, TURN LEFT INTO GLENHARVIE ROAD, PROCEED PASS KLOOF MINE MAIN OFFICES, PROCEED AND TURN LEFT NEXT TO THE KLOOF OLD POST OFFICES, PROCEED AND TURN RIGHT INTO THE MAIN GATE, PROCEED INTO THE MINE TAXI RANK, DROP OFF AND LOAD.RETURN THE SAME ROUTE
- 7.1.1.3 WESTONARIA MAIN TAXI RANK (EDWARD STREET) (Origin), COOKE 3 MINE TAXI RANK (Destination) -GPWRDMGWTS0527(1001GU1001HB10050405)FROM WESTONARIA EDWARD STREET MAIN TAXI RANK, LOAD, TURN RIGHT FORBES STREET, PROCEED AND TURN LEFT INTO VAN REEBIEK STREET, TURN LEFT INTO NEPTUNUS STREET, TURN RIGHT INTO R28, TURN LEFT INTO N12, PROCEED PASS SIMUNYE EXT 4, TURN LEFT INTO COOK SECTION PRIVATE RD, PROCEED ACROSS RAILWAY LINE, PROCEED AND ENTER COOK 3 MINE TAXI RANK, DROP OFF AND LOAD. RETURN THE SAME ROUTE
- 7.1.1.3 WESTONARIA MAIN TAXI RANK (DAVIES STREET) (Origin), CARLETONVILLE MAIN TAXI RANK (Destination) -GPWRDMGWTS0528(1000VO10000M10051617)FROM DAVIES STREET TAXI RANK, LOAD, PROCEED INTO ALLEN STREET, TURN RIGHT INTO BOTHA STREET, TURN LEFT INTO LIBANON GOLD MINE PRIVATE ROAD, THEN TURN RIGHT INTO N12 (JOHANNESBURG-POTCHEFSTROOM ROAD), THEN TURN RIGHT INTO R501, PROCEED PASS COROBRICK, DROP OFF, PROCEED TO EAST-DRIEFONTEIN ROAD, DROP OFF, PROCEED TO WEST-DRIEFONTEIN ROAD, DROP OFF, PROCEED TO FOUR WAY STOP, TURN INTO AGNEW STREET, PROCEED OVER RAILWAY LINE INTO AGATE STREET,PROCEED PASS ANNAN ROAD, THEN TURN INTO ONYX AVENUE, THEN TURN LEFT INTO CARLETONVILLE TAXI RANK, DROP OFF AND LOAD. AND BACK SAME ROUTE.

- 7.1.1.3 BEKKERSDAL MAIN TAXI RANK KHOMO-EA-HLABA (Origin), LEEUDOORN MINE TAXI RANK (Destination) -GPWRDMGWTS0511(1001H51001GY00051613)FROM BEKKERSDAL MAIN TAXI RANK, LOAD, TURN RIGHT INTO KHOMO-EA-HLABA STREET, PROCEED TO R28 ROAD, TURN LEFT INTO R28, THEN TURN RIGHT INTO N12, LEADING TO POTCHEFSTROOM, THEN TURN LEFT INTO A PRIVATE ROAD, DROP OFF AND LOAD, PROCEED PASS GLENHARVIE, THEN TURN RIGHT INTO A PRIVATE ROAD LEADING TO LEEUDORN MINE TAXI RANK DROP OFF AND LOAD AND RETURN THE SAME ROUTE.
- 7.1.1.3 WESTONARIA MAIN TAXI RANK (DAVIES STREET) (Origin), LIBANON MINE TAXI RANK (Destination) -GPWRDMGWTS0514(1000VO1001GZ00051614)FROM WESTONARIA DAVIES STREET TAXI RANK, LOAD, TURN LEFT INTO PRESIDENT STYN STREET, TURN RIGHT INTO BOTHA STREET WHICH JOINS BRIDGES STREET, THEN PROCEED STRAIGHT TO LIBANON MINE TAXI RANK. DROP OFF AND LOAD. AND RETURN THE SAME ROUTE

1) AOGPGP01214 0	17 2) MAPULE LENAH LE	SITO 59060306840 8) 219 SEROBABETSE STREET, KOKOSI, FOCHVILLE, 2515 GREATER FOCHVILLE TRANSPORT
-		SERVICES
not available	New OL	5) 1 x 15 (Seating)
6)		Gazette Number: GPGWR274(NEW APPLICATIONS)

- 6)
- 7.1.) Proposed List of Routes
- 7.1.1.) Minibus taxi-type service
- 7.1.1.1. FOCHVILLE MAIN TAXI RANK (Origin), VEREENIGING TAXIDO JUCTION TAXI RANK (Destination) -GPWRDM(KTA)0705(1001FX1001I310187307)FROM FOCHVILLE LOSBERG TAXI RANK TO LOOPSPRUIT STREET, INTO R500 TO R54 INTO R553 AND TURN RIGHT UNTIL TO VEREENIGING TAXI RANK.OFF LOAD AND LOAD AND GO BACK THE SAME WAY.

(03 Apr 2017)

- 7.1.1.2. Kokosi EXT 1 (Mogale Street) (Origin), FOCHVILLE MAIN TAXI RANK (Destination) -GPWRDM(KTA)0704(10000S1001FX00187308)FROM KOKOSI TAXI RANK (BEN SHIBURI STREET) INTO CHURCH STREET AND TURN RIGHT INTO DU PREEZ STREET, TURN LEFT INTO SKOOL STREET , TURN RIGHT INTO LOSBERG STREET AND TURN LEFT INTO FOCHVILLE TAXI RANK AND GO BACK THE SAME WAY AFTER OFF LOADING AND LOADING.
- 7.1.1.3. FOCHVILLE MAIN TAXI RANK (Origin), CARLETONVILLE MAIN TAXI RANK (Destination) -GPWRDM(KTA)0703(1001FX10000M10187310)FROM FOCHVILLE LOSBERG TAXI RANK TO LOSBERG STREET ,INTO R500,PROCEED UNTILL N12 FOURWAY STOP, DRIVE STRAIGHT PAST UP TO CARLTONVILLE AND TURN LEFT INTO CARLTONVILLE TAXI RANK, OFF LOAD AND LOAD AND DRIVE BACK THE SAME ROUTE.
- 7.1.1.4. FOCHVILLE MAIN TAXI RANK (Origin), JOHANNESBURG WANDERES MAIN RANK (Destination) -GPWRDM(KTA)0701(1001FX1001M410187311)FROM FOCHVILLE LOSBERG TAXI RANK PROCEED STRAIGHT WITH LOSBERG STREET TO R500 INTO N12 EAST AND, JOIN M1 NORTH DRIVE UNTIL M2 EAST TO RISSIK STREET OFF RAMP PROCEED STRAIGHT AND TURN RIGHT INTO BREE STR.AND THEN LEFT INTO WANDERERS TAXI RANK.OFF LOAD AND LOAD GO BACK THROUGH WOLMARANS STR. ONTO M2 WEST TILL N12 AND STREIGHT BACK TO FOCHVILLE THE SAME WAY.
- 7.1.1.5. FOCHVILLE MAIN TAXI RANK (Origin), Mafikeng Taxi Rank (Destination) -GPWRDM(GFTS)0706(1001HD6000YX10208333)DEPARTURE FROM GREATER FOCHVILLE TAXI RANK TO **DESTINATION MAHIKENG** FROM FOCHVILLE TAXI RANK INTO LOSBERG STREET PROCEED TURN LEFT INTO SKOOL STREET PROCEED TURN RIGHT INTO COIN STREET PROCEED TURN LEFT INTO CHURCH STREET PROCEED LEFT INTO N12 PROCEED TRUN RIGHT INTO BLYVOOR MINE PROCEED TURN LEFT TO WELVERDIND PROCEED WELVERDIEND STRAIGHT TO KLERKSKRAAL PROCEED LEFT TO VENTERSDORP PROCEED STRAIGHT TO COLIGNY PROCEED STRAIGHT TO LICHTENBERG PROCEED STRAIGHT TO ITSOSENG PROCEED STRAIGHT TO MAHIKENG MAIN TAXI RANK AND RETURN.
- 7.1.1.6. FOCHVILLE MAIN TAXI RANK (Origin), Potchefstroom Taxi Rank (Destination) -GPWRDM(GFTS)0708(1001HD60011A10208338)DEPARTURE FROM GREATER FOCHVILLE TAXI RANK TO DESTINATION POTCHEFSROOM FROM FOCHVILLE TAXI RANK INTO TO LOSBERG STREET PROCEED TURN LEFT INTO SKOOL STREET PROCEED TURN RIGHT INTO COIN STREET PROCEED TURN LEFT INTO CHURCH STREET PROCEED TURN LEFT INTO N12 PROCEED STRAIGHT INTO POTCHEFSTROOM TOWN TURN RIGHT INTO POTGIETER STREET PROCEED INTO GOUW STRAIGHT INTO MAIN TAXI RANK AND RETURN.

7.1.1.7. MPONENG MINE TAXI RANK (Western Deep levels South) (Origin), Ladybrand (Ladybrand) (Destination) -GPWRDM(GFTS)0709(1001EZ72012T10208339)DEPARTURE FROM MPONENG-MINE TO DESTINATION MASERU – BORDER

FROM MPONENG MINE TAXI RANK TURN LEFT INTO N12, PROCEED ON ROUTE TURN RIGHT INTO R500 PROCEED ENTER PARYS TOWN PROCEED ON BREE STREET THROUGH VREDEFORD PROCEED ON R72 TO KROONSTAD JOIN N1 HIGHWAY PROCEED ON R76 PROCEED ON R720 VIA STEYNSRUS PROCEED ON R70 VIA SENEGAL PROCEED ON R707 VIA MARGUAD PROCEED ON R708 VIA CLOCOLAN PROCEED ON R26 VIA PREHISTORIC ROCK PRINTINGS VIA LADYBRAND STRAIGHT TO MASERU BORDER IN THE REPUBLIC OF SOUTH AFRICA AND RETURN.

- 1) AOGPGP0121562 2) MW LIRA 6701225331088 5
- 3) P.O. BOX 790, RANDFONTEIN, RANDFONREIN, 1760 CARLETONVILLE LOCAL AND LONG DISTANCE TAXI ASSOCIATION

4) not available New OL6)

5) 1 x 15 (Seating) Gazette Number: GPGWR274(NEW APPLICATIONS)

(03 Apr 2017)

7.1.) Proposed List of Routes7.1.1.) Minibus taxi-type service

- 7.1.1.1. CARLETONVILLE MAIN TAXI RANK (Origin), WESTERN DEEP MINE SHAFT 2,3,9 MINES (Destination) -GPWRDMCALLDTA0203(10000M1001IG00050843)CARLETONVILLE MAIN TAXI RANK, LOAD, TURN LEFT INTO OSMIUM STREET, TURN RIGHT INTO ANNAN ROAD, PROCEED TO CALTON JONES, OFFLOAD AND LOAD, PROCEED 007, OFFLOAD AND LOAD,PROCEED TO R500 TO LESLEY WILLIAM, OFFLOAD AND PICK UP, TURN RIGHT INTO WESTERN DEPP LEVEL BOOM GATE, PROCEED TO MINE SHAFTS 2,3,9 TAXI RANK, DROP OFF AND LOAD, RETURN THE SAME USING ROUTE
- 7.1.1.2. CARLETONVILLE MAIN TAXI RANK (Origin), ELANDSRAND MINE TEMPORARY TAXI RANK (Destination) -GPWRDMCALLDTA0222(10000M1001IH00050844)FROM CARLTONVILLE MAIN TAXI RANK, LOAD TURN RIGHT INTO OSMIUM STREET, TURN LEFT INTO RADIUM STREET, TURN RIGHT INTO KAOLIN STREET, ENTER DOLLOMITE STREET, PROCEED UNTIL T-JUNX, TURN RIGHT INTO POSCHEFSTROOM ROAD, PROCEED UNTILL BLYFOR MINE, PROCEED UNTIL ELANDRAND MINE BOOM GATE, PROCEED AND ENTER THE ELANDSRAND MINE TAXI RANK, DROP OFF AND LOAD, AND RETURN BACK THE SAME ROUTE.
- 7.1.1.3. KHUTSONG MAIN TAXI RANK (Origin), ELANDSRAND GOLD MINE TAXI RANK (Destination) -GPWRDMCALLDTA0223(1001II1001HC00050845)AFROM KHUTSONG TAXI RANK, LOAD, PROCEED STRAIGHT TO FOURWAY AND TURN LEFT INTO WONDERFONTEIN ROAD. AT THE T-JUNCTION, TURN RIGHT TO R500 ROAD, PROCEED OVER THE HIGH-WAY, PROCEED STRAIGHT TO ADA STREET, STRAIGHT TO CARBON STREET. AT THE ROBOT, TURN RIGHT TO ONYX DRIVE AND TURN LEFT INTO REDIUM STREET, AT T-JUNCTION, TURN RIGHT TO KAOLIN STREET, AT THE FOURWAY STOP TURN INTO DOLOMITE. PROCEED STRAIGHT TO T-JUNCTION, TURN RIGHT INTO POTCH & J-BURG ROAD, PROCEED AND TURN LEFT INTO BLYVOOR ROAD, PROCEED TO ELANDSRAND ROAD AND TURN LEFT TO ELANDSRAND GOLD MINE, DROP OFF AND LOAD, AND RETURN BACK SAME ROUTE TO KHUTSONG TAXI RANK.
- 7.1.1.4. CARLETONVILLE MAIN TAXI RANK (Origin), Matatiele Taxi Rank (Destination) -GPWRDM(CALLDTA)0202(10000M30012Z10124664)FROM CARLTONVILLE TAXI RANK LOAD,TURN RIGHT TO ANNAN ROAD AND PROCEED TO R500 PROCEED PASS FOCHVILLE, TURN LEFT TO SEBOKENG ROAD UNTIL T-JUNTION AND TURN RIGHT TO VANDEBIJL ROAD PROCEED TO FOUR WAY STOP AND TURN LEFT TO R54, PROCEED PASS VILIERS, TURN RIGHT TO N3, PROCEED PASS WADEN, HARRYSMITH, MOUNTROSE, ESCORT, MOOI RIVER TO HARWICK, TURN LEFT AT T- JUNTION ,TURN RIGHT TO R617, PASS BULWER, UNDERBURG,SWARTBERG TO KOKSTAD AND TURN RIGHT TO R56 PASS CERDAVIWME TO MATATIELE MAIN TAXI RANK OFF AND LOAD. RETURN THE SAME ROUTE TO CARLETONVILLE MAIN TAXI RANK.
- 7.1.1.5. CARLETONVILLE MAIN TAXI RANK (Origin), Butterworth AA (Mnquma Rural) (Destination) -GPWRDM(CALLDTA)0205(10000M3202OR10124665)FROM WEDELA MAIN TAXI RANK LOAD, THROUGH MPONENG MINE TURN LEFT INTO N12 PROCEED TURN RIGHT INTO R500 PASS FOCHVILLE TO PARYS TURN RIGHT INTO BREE STREET INTO R721 VREDEFORD R721 KROONSTAD TURN LEFT INTO N1 PASS VENTERSBURG PASS WINBURG PROCEED TO BLOEMFONTEIN TURN LEFT INTO N6 REDERSBURG TO SMITHFIELD THROUGH ROUXVILLE THROUGH ALIWAL NORTH THROUGH JAMES TOWN THROUGH QUEENSTOWN, TURN RIGHT TO COFIMVABA, PASS TSOMO, MQANDULI, TURN LEFT TO BUTTERWORTH MAIN TAXI RANK OFF LOAD AND LOAD. RETURN BACK SAME ROUTE REVERSED ROUTES THROUGH TOWNS AND CITIES AND ROUTE PER AGREEMENT.
- 7.1.1.6. CARLETONVILLE MAIN TAXI RANK (Origin), King Williams Town NU (Amahlati Rural) (Destination) -GPWRDM(CALLDTA)0209(10000M3204KM10124666)FROM WEDELA MAIN TAXI RANK LOAD, THROUGH MPONENG MINE TURN LEFT INTO N12 PROCEED TURN RIGHT INTO R500 PASS FOCHVILLE TO PARYS TURN RIGHT INTO BREE STREET INTO R721 VREDEFORD R721 KROONSTAD TURN LEFT INTO N1 PASS VENTERSBURG PASS WINBURG PROCEED TO BLOEMFONTEIN TURN LEFT INTO N6 REDERSBURG TO SMITHFIELD THROUGH ROUXVILLE THROUGH ALIWAL NORTH THROUGH JAMES TOWN THROUGH QUEENSTOWN DROP OFF PROCEED TO CATHCAT TO STURTERUHM AND TURN LEFT INTO R346 PROCEED TO KING WILLIAMS TOWN ENTER KING WILLIAMS TOWN MAIN TAXI RANK DROP OFF AND LOAD,

RETURN BACK THE SAME ROUTE.

7.1.1.7. CARLETONVILLE MAIN TAXI RANK (Origin), Umtata Main Rank (Destination) -

GPWRDM(CALLDTA)0207(10000M30014B10124667)FROM WEDELA MAIN TAXI RANK LOAD, TURN LEFT INTO BLYVOOR ROAD TURN RIGHT INTO N12 HIGH WAY TO POTCHESTROOM TURN LEFT INTO R501 TO VILJOENSKROON TURN RIGHT INTO R59 AND PROCEED TO BOTHAVILLE, TURN RIGHT INTO R30 VIA BOTHAVILLE, ELANDSRIDGE, ODENDAAL, WELKOM, THENUISSEN, BRANDFORT INTO N1 HIGHWAY IN BLOEMFONTEIN TURN LEFT INTO CHURCH STREET, TURN RIGHT INTO N6, PASS REDDERSBURG, SMITHFIELD, ROUXVILLE DROP OFF, ALIWAL NORTH DROP OFF, JAMESTOWN, QUEENSTOWN, TURN LEFT INTO R61, PASS QAMATA, COFIMVABA DROP OFF AND LOAD, TSOMO DROP AND LOAD, NGQAMAKWE DROP AND LOAD INTO N2 HIGH WAY THROUGH BUTTERWORTH DROP AND LOAD, IDUTYWA DROP AND LOAD, QUNU TO UMTATA MAIN TAXI RANK

ALTERNATIVELY ALIWAL NORTH TURN LEFT INTO R58 PASS LADY GREY PASS AND DROP OFF AT BARKLEY EAST AND PROCEED TO ELLIOT DROP OFF TURN RIGHT INTO R56 TURN LEFT INTO CALA ROAD TURN LEFT INTO ENGCOBO DRO OFF TURN LEFT INTO R61 THROUGH ENGCOBO PROCEED TO UMTATA MAIN TAXI RANK DROP OFF AND LOAD, DETURN DROK THE CAME DOUTE

RETURN BACK THE SAME ROUTE.

- 7.1.1.8. CARLETONVILLE MAIN TAXI RANK (Origin), Ventersdorp Main Rank (Destination) -GPWRDM(CALLDTA)0212(10000M60011M10124668)FROM CARLTONVILLE TAXI RANK LOAD, PROCEED STRAIGHT TO ONYX DRIVE, TURN LEFT TO ANNAN ROAD AND ENTER R501 TO POTCHEFSTROOM ROAD. TURN RIGHT AND CROSS THE RAILWAY LINE THROUGH WELVERDIEN TO R30 ROAD PROCEEDING TO KLERKSKRAAL. AT THE T-JUNCTION, TURN LEFT TO R47 TO VENTERSDORP AND TURN RIGHT TO DE LANGE STREET, PROCEED STRAIGHT INTO VENTERSDORP TAXI RANK OFF LOAD AND LOAD AND RETURN BACK THE SAME ROUTE
- 7.1.1.9. CARLETONVILLE MAIN TAXI RANK (Origin), Umzimkhulu Taxi Rank (Destination) -GPWRDM(CALLDTA)0225(10000M20012T10124674)FROM CARLETONVILLE MAIN TAXI RANK LOAD, TURN LEFT INTO BLYVOOR ROAD PROCEED TURN LEFT INTO N12 PROCEED INTO N3 PASS VILLIERS TURN LEFT PASS HARRISMITH PASS VAN REENEN PASS ESCORT PASS MOOI RIVER PASS HOWICK PROCEED TO PIETERMARITZBURG INTO R56 TO UMZIMKHULU DROP OFF AND LOAD. AND BACK WITH R56 PROCEED TO IXOPO ENTER R612 THROUGH NYBROOK ENTER R617 TO BULWER AND BACK THE SAME ROUTE.
- 7.1.1.1 CARLETONVILLE MAIN TAXI RANK (Origin), Mount Frere (Destination) -GPEMM(CALLDTA)0201(10000M3100O310124675)FROM CARLETONVILLE TAXI RANK LOAD, TURN RIGHT TO ANNAN ROAD AND PROCEED STRAIGHT INTO R500 PROCEED STRAIGHT AND PASS FOCHVILLE, TURN LEFT TO SEBOKENG ROAD UNTIL T-JUNTION, TURN RIGHT TO VANDEBIJL ROAD PROCEED TO FOUR WAY STOP AND TURN LEFT TO R54, PROCEED PASS VILIERS, TURN RIGHT TO N3, PROCEED PASS WADEN, HARRYSMITH, MOUNTROSE, ESCORT, MOOI RIVER TO HARWICK, TURN LEFT AT T-JUNTION , TURN RIGHT TO R617, PASS BULWER, UNDERBURG, SWARTBERG TO KOKSTAD, PROCEED STRAIGHT TO N2, PASS MOUNT AYLIEFF, NTABANKULU TO MOUNT FRERE TAXI RANK OFF LOAD AND LOAD. RETURN BACK THE SAME ROUTE TO CARLETONVILLE MAIN TAXI RANK.
- 7.1.1.1 CARLETONVILLE MAIN TAXI RANK (Origin), Lusikisiki Taxi Rank (Destination) -GPWRDM(CALLDTA)0206(10000M3001EN10124676)FROM CARLTONVILLE TAXI RANK LOAD, TURN RIGHT TO ANNAN ROAD AND PROCEED TO R500 PROCEED PASS FOCHVILLE, TURN LEFT TO SEBOKENG ROAD UNTIL T-JUNTION AND TURN RIGHT TO VANDEBIJL ROAD PROCEED TO FOUR WAY STOP AND TURN LEFT TO R54, PROCEED PASS VILIERS, TURN RIGHT TO N3, PROCEED PASS WADEN, HARRYSMITH, MOUNTROSE, ESCORT, MOOI RIVER TO HARWICK, TO PETERMARITZBURG, PROCEED TO SISULU STREET, TURN RIGHT TO R56 PASS RICHMOND, IXOPO, UMZIMKHULU, KORKSTAD PROCEED TO N2 AND TURN LEFT TO MAKUSHINI PROCEED INTO R61 TO BIZANA PASS FLAGSTAFF, PROCEED TO LUSIKISIKI OFF LOAD AND LOAD RANK. RETURN BACK THE SAME ROUTE.
- 7.1.1.1 CARLETONVILLE MAIN TAXI RANK (Origin), Maseru Bridge Taxi Rank(Ladybrand) (Destination) -GPWRDM(CALLDTA)0208(10000M7000VD10124784)FROM CARLETONVILLE MAIN TAXI RANK LOAD, TURN RIGHT INTO OXYN DRIVE, TURN RIGHT INTO ANNAN STREET, PROCEED AND JOIN R500, PROCEED STRAIGHT AND TURN LEFT INTO R50, PROCEED STRAIGHT AND TURN RIGHT INTO R553 PROCEED AND TURN LEFT INTO R57 TO HEILBRON, TURN LEFT INTO LANGMARK STREET, PROCEED STRAIGHT AND JOIN R57, TURN RIGHT INTO R707, PROCEED AND PASS LENDELY, ARLINGTON, PROCEED AND TURN RIGHT INTO N5, PASS THROUGH SENEKAL AND DROP OFF, PROCEED AND TURN LEFT INTO R707, PROCEED TO MAQUARD, PROCEED AND TURN LEFT INTO R708 TO CLOCOLAN, TURN RIGHT INTO R26, PROCEED TO LADYBRAND, TURN LEFT INTO N8 PROCEED STRAIGHT INTO MASERU BORDER POST TAXI RANK DROP OFF AND LOAD.

RETURN BACK SAME ROUTE TO CARLETONVILLE

MAIN TAXI RANK.

1) AOGPGP0121562 2) MW LIRA 6701225331088 7 3) P.O. BOX 790, RANDFONTEIN, RANDFONREIN, 1760 CARLETONVILLE LOCAL AND LONG DISTANCE TAXI ASSOCIATION 4) not available New OL6)

5) 1 x 15 (Seating) Gazette Number: GPGWR274(NEW APPLICATIONS) (03 Apr 2017)

7.1.) Proposed List of Routes

7.1.1.) Minibus taxi-type service

- 7.1.1.1. CARLETONVILLE MAIN TAXI RANK (Origin), WESTERN DEEP MINE SHAFT 2,3,9 MINES (Destination) -GPWRDMCALLDTA0203(10000M1001IG00050843)CARLETONVILLE MAIN TAXI RANK, LOAD, TURN LEFT INTO OSMIUM STREET, TURN RIGHT INTO ANNAN ROAD, PROCEED TO CALTON JONES, OFFLOAD AND LOAD, PROCEED 007, OFFLOAD AND LOAD,PROCEED TO R500 TO LESLEY WILLIAM, OFFLOAD AND PICK UP, TURN RIGHT INTO WESTERN DEPP LEVEL BOOM GATE, PROCEED TO MINE SHAFTS 2,3,9 TAXI RANK, DROP OFF AND LOAD, RETURN THE SAME USING ROUTE
- 7.1.1.2. CARLETONVILLE MAIN TAXI RANK (Origin), ELANDSRAND MINE TEMPORARY TAXI RANK (Destination) -GPWRDMCALLDTA0222(10000M1001IH00050844)FROM CARLTONVILLE MAIN TAXI RANK, LOAD TURN RIGHT INTO OSMIUM STREET, TURN LEFT INTO RADIUM STREET, TURN RIGHT INTO KAOLIN STREET, ENTER DOLLOMITE STREET, PROCEED UNTIL T-JUNX, TURN RIGHT INTO POSCHEFSTROOM ROAD, PROCEED UNTILL BLYFOR MINE, PROCEED UNTIL ELANDRAND MINE BOOM GATE, PROCEED AND ENTER THE ELANDSRAND MINE TAXI RANK, DROP OFF AND LOAD, AND RETURN BACK THE SAME ROUTE.
- 7.1.1.3. KHUTSONG MAIN TAXI RANK (Origin), ELANDSRAND GOLD MINE TAXI RANK (Destination) -GPWRDMCALLDTA0223(1001II1001HC00050845)AFROM KHUTSONG TAXI RANK, LOAD, PROCEED STRAIGHT TO FOURWAY AND TURN LEFT INTO WONDERFONTEIN ROAD. AT THE T-JUNCTION, TURN RIGHT TO R500 ROAD, PROCEED OVER THE HIGH-WAY, PROCEED STRAIGHT TO ADA STREET, STRAIGHT TO CARBON STREET. AT THE ROBOT, TURN RIGHT TO ONYX DRIVE AND TURN LEFT INTO REDIUM STREET, AT T-JUNCTION, TURN RIGHT TO KAOLIN STREET, AT THE FOURWAY STOP TURN INTO DOLOMITE. PROCEED STRAIGHT TO T-JUNCTION, TURN RIGHT INTO POTCH & J-BURG ROAD, PROCEED AND TURN LEFT INTO BLYVOOR ROAD, PROCEED TO ELANDSRAND ROAD AND TURN LEFT TO ELANDSRAND GOLD MINE, DROP OFF AND LOAD, AND RETURN BACK SAME ROUTE TO KHUTSONG TAXI RANK.
- 7.1.1.4. CARLETONVILLE MAIN TAXI RANK (Origin), Matatiele Taxi Rank (Destination) -GPWRDM(CALLDTA)0202(10000M30012Z10124664)FROM CARLTONVILLE TAXI RANK LOAD,TURN RIGHT TO ANNAN ROAD AND PROCEED TO R500 PROCEED PASS FOCHVILLE, TURN LEFT TO SEBOKENG ROAD UNTIL T-JUNTION AND TURN RIGHT TO VANDEBIJL ROAD PROCEED TO FOUR WAY STOP AND TURN LEFT TO R54, PROCEED PASS VILIERS, TURN RIGHT TO N3, PROCEED PASS WADEN, HARRYSMITH, MOUNTROSE, ESCORT, MOOI RIVER TO HARWICK, TURN LEFT AT T- JUNTION ,TURN RIGHT TO R617, PASS BULWER, UNDERBURG,SWARTBERG TO KOKSTAD AND TURN RIGHT TO R56 PASS CERDAVIWME TO MATATIELE MAIN TAXI RANK OFF AND LOAD. RETURN THE SAME ROUTE TO CARLETONVILLE MAIN TAXI RANK.
- 7.1.1.5. CARLETONVILLE MAIN TAXI RANK (Origin), Butterworth AA (Mnquma Rural) (Destination) -GPWRDM(CALLDTA)0205(10000M3202OR10124665)FROM WEDELA MAIN TAXI RANK LOAD, THROUGH MPONENG MINE TURN LEFT INTO N12 PROCEED TURN RIGHT INTO R500 PASS FOCHVILLE TO PARYS TURN RIGHT INTO BREE STREET INTO R721 VREDEFORD R721 KROONSTAD TURN LEFT INTO N1 PASS VENTERSBURG PASS WINBURG PROCEED TO BLOEMFONTEIN TURN LEFT INTO N6 REDERSBURG TO SMITHFIELD THROUGH ROUXVILLE THROUGH ALIWAL NORTH THROUGH JAMES TOWN THROUGH QUEENSTOWN, TURN RIGHT TO COFIMVABA, PASS TSOMO, MQANDULI, TURN LEFT TO BUTTERWORTH MAIN TAXI RANK OFF LOAD AND LOAD. RETURN BACK SAME ROUTE REVERSED ROUTES THROUGH TOWNS AND CITIES AND ROUTE PER AGREEMENT.
- 7.1.1.6. CARLETONVILLE MAIN TAXI RANK (Origin), King Williams Town NU (Amahlati Rural) (Destination) -GPWRDM(CALLDTA)0209(10000M3204KM10124666)FROM WEDELA MAIN TAXI RANK LOAD, THROUGH MPONENG MINE TURN LEFT INTO N12 PROCEED TURN RIGHT INTO R500 PASS FOCHVILLE TO PARYS TURN RIGHT INTO BREE STREET INTO R721 VREDEFORD R721 KROONSTAD TURN LEFT INTO N1 PASS VENTERSBURG PASS WINBURG PROCEED TO BLOEMFONTEIN TURN LEFT INTO N6 REDERSBURG TO SMITHFIELD THROUGH ROUXVILLE THROUGH ALIWAL NORTH THROUGH JAMES TOWN THROUGH QUEENSTOWN DROP OFF PROCEED TO CATHCAT TO STURTERUHM AND TURN LEFT INTO R346 PROCEED TO KING WILLIAMS TOWN ENTER KING WILLIAMS TOWN MAIN TAXI RANK DROP OFF AND LOAD,

RETURN BACK THE SAME ROUTE.

7.1.1.7. CARLETONVILLE MAIN TAXI RANK (Origin), Umtata Main Rank (Destination) -GPWRDM(CALLDTA)0207(10000M30014B10124667)FROM WEDELA MAIN TAXI RANK LOAD, TURN LEFT INTO BLYVOOR ROAD TURN RIGHT INTO N12 HIGH WAY TO POTCHESTROOM TURN LEFT INTO R501 TO VILJOENSKROON TURN RIGHT INTO R59 AND PROCEED TO BOTHAVILLE, TURN RIGHT INTO R30 VIA

BOTHAVILLE, ELANDSRIDGE, ODENDAAL, WELKOM, THENUISSEN, BRANDFORT INTO N1 HIGHWAY IN BLOEMFONTEIN TURN LEFT INTO CHURCH STREET, TURN RIGHT INTO N6, PASS REDDERSBURG, SMITHFIELD, ROUXVILLE DROP OFF, ALIWAL NORTH DROP OFF, JAMESTOWN, QUEENSTOWN, TURN LEFT INTO R61, PASS QAMATA, COFIMVABA DROP OFF AND LOAD, TSOMO DROP AND LOAD, NGQAMAKWE DROP AND LOAD INTO N2 HIGH WAY THROUGH BUTTERWORTH DROP AND LOAD, IDUTYWA DROP AND LOAD, QUNU TO UMTATA MAIN TAXI RANK

ALTERNATIVELY ALIWAL NORTH TURN LEFT INTO R58 PASS LADY GREY PASS AND DROP OFF AT BARKLEY EAST AND PROCEED TO ELLIOT DROP OFF TURN RIGHT INTO R56 TURN LEFT INTO CALA ROAD TURN LEFT INTO ENGCOBO DRO OFF TURN LEFT INTO R61 THROUGH ENGCOBO PROCEED TO UMTATA MAIN TAXI RANK DROP OFF AND LOAD, RETURN BACK THE SAME ROUTE.

- 7.1.1.8. CARLETONVILLE MAIN TAXI RANK (Origin), Ventersdorp Main Rank (Destination) -GPWRDM(CALLDTA)0212(10000M60011M10124668)FROM CARLTONVILLE TAXI RANK LOAD, PROCEED STRAIGHT TO ONYX DRIVE, TURN LEFT TO ANNAN ROAD AND ENTER R501 TO POTCHEFSTROOM ROAD. TURN RIGHT AND CROSS THE RAILWAY LINE THROUGH WELVERDIEN TO R30 ROAD PROCEEDING TO KLERKSKRAAL. AT THE T-JUNCTION, TURN LEFT TO R47 TO VENTERSDORP AND TURN RIGHT TO DE LANGE STREET, PROCEED STRAIGHT INTO VENTERSDORP TAXI RANK OFF LOAD AND LOAD AND RETURN BACK THE SAME ROUTE
- 7.1.1.9. CARLETONVILLE MAIN TAXI RANK (Origin), Umzimkhulu Taxi Rank (Destination) -GPWRDM(CALLDTA)0225(10000M20012T10124674)FROM CARLETONVILLE MAIN TAXI RANK LOAD, TURN LEFT INTO BLYVOOR ROAD PROCEED TURN LEFT INTO N12 PROCEED INTO N3 PASS VILLIERS TURN LEFT PASS HARRISMITH PASS VAN REENEN PASS ESCORT PASS MOOI RIVER PASS HOWICK PROCEED TO PIETERMARITZBURG INTO R56 TO UMZIMKHULU DROP OFF AND LOAD. AND BACK WITH R56 PROCEED TO IXOPO ENTER R612 THROUGH NYBROOK ENTER R617 TO BULWER AND BACK THE SAME ROUTE.
- 7.1.1.1 CARLETONVILLE MAIN TAXI RANK (Origin), Mount Frere (Destination) -GPEMM(CALLDTA)0201(10000M3100O310124675)FROM CARLETONVILLE TAXI RANK LOAD, TURN RIGHT TO ANNAN ROAD AND PROCEED STRAIGHT INTO R500 PROCEED STRAIGHT AND PASS FOCHVILLE, TURN LEFT TO SEBOKENG ROAD UNTIL T-JUNTION, TURN RIGHT TO VANDEBIJL ROAD PROCEED TO FOUR WAY STOP AND TURN LEFT TO R54, PROCEED PASS VILIERS, TURN RIGHT TO N3, PROCEED PASS WADEN, HARRYSMITH, MOUNTROSE, ESCORT, MOOI RIVER TO HARWICK, TURN LEFT AT T-JUNTION , TURN RIGHT TO R617, PASS BULWER, UNDERBURG, SWARTBERG TO KOKSTAD, PROCEED STRAIGHT TO N2, PASS MOUNT AYLIEFF, NTABANKULU TO MOUNT FRERE TAXI RANK OFF LOAD AND LOAD. RETURN BACK THE SAME ROUTE TO CARLETONVILLE MAIN TAXI RANK.
- 7.1.1.1 CARLETONVILLE MAIN TAXI RANK (Origin), Lusikisiki Taxi Rank (Destination) -GPWRDM(CALLDTA)0206(10000M3001EN10124676)FROM CARLTONVILLE TAXI RANK LOAD, TURN RIGHT TO ANNAN ROAD AND PROCEED TO R500 PROCEED PASS FOCHVILLE, TURN LEFT TO SEBOKENG ROAD UNTIL T-JUNTION AND TURN RIGHT TO VANDEBIJL ROAD PROCEED TO FOUR WAY STOP AND TURN LEFT TO R54, PROCEED PASS VILIERS, TURN RIGHT TO N3, PROCEED PASS WADEN, HARRYSMITH, MOUNTROSE, ESCORT, MOOI RIVER TO HARWICK, TO PETERMARITZBURG, PROCEED TO SISULU STREET, TURN RIGHT TO R56 PASS RICHMOND, IXOPO, UMZIMKHULU, KORKSTAD PROCEED TO N2 AND TURN LEFT TO MAKUSHINI PROCEED INTO R61 TO BIZANA PASS FLAGSTAFF, PROCEED TO LUSIKISIKI OFF LOAD AND LOAD RANK. RETURN BACK THE SAME ROUTE.
- 7.1.1.1 CARLETONVILLE MAIN TAXI RANK (Origin), Maseru Bridge Taxi Rank(Ladybrand) (Destination) -GPWRDM(CALLDTA)0208(10000M7000VD10124784)FROM CARLETONVILLE MAIN TAXI RANK LOAD, TURN RIGHT INTO OXYN DRIVE, TURN RIGHT INTO ANNAN STREET, PROCEED AND JOIN R500, PROCEED STRAIGHT AND TURN LEFT INTO R50, PROCEED STRAIGHT AND TURN RIGHT INTO R553 PROCEED AND TURN LEFT INTO R57 TO HEILBRON, TURN LEFT INTO LANGMARK STREET, PROCEED STRAIGHT AND JOIN R57, TURN RIGHT INTO R707, PROCEED AND PASS LENDELY,ARLINGTON, PROCEED AND TURN RIGHT INTO N5, PASS THROUGH SENEKAL AND DROP OFF, PROCEED AND TURN LEFT INTO R707, PROCEED TO MAQUARD, PROCEED AND TURN LEFT INTO R708 TO CLOCOLAN, TURN RIGHT INTO R26, PROCEED TO LADYBRAND, TURN LEFT INTO N8 PROCEED STRAIGHT INTO MASERU BORDER POST TAXI RANK DROP OFF AND LOAD.

RETURN BACK SAME ROUTE TO CARLETONVILLE

MAIN TAXI RANK.

1) AOGPGP0121564 2) N FICA 6904145656085 0	3) 20 GOLD STREET, CARLTONVILLE, MERAFONG, 2499 BLACK UNION OF SOUTHERN AFRICA TAXI OPERATORS
4) not available New OL	5) 1 x 15 (Seating)
6)	Gazette Number: GPGWR274(NEW APPLICATIONS) (03 Apr 2017)

(~~ · · · · · · ·)

7.1.) Proposed List of Routes

- 7.1.1.) Minibus taxi-type service
- 7.1.1.1. CARLETONVILLE MAIN TAXI RANK (Origin), Randfontein Station (Randfontein) (Destination) -GPWRDM(BUSATO)0101(10000M1000C110048559)FROM CARLTONVILLE MAIN TAXI RANK, LOAD, TURN RIGHT INTO ONYX DRIVE; TURN LEFT INTO ANNAN ROAD, TURN RIGHT INTO STATION STREET, EXITING INTO R501 ROAD TO RANDFONTEIN. TURN LEFT INTO MERCEDES STREET, TURN LEFT INTO FEDLER STREET, TURN LEFT INTO SECOND STREET AND TURN RIGHT INTO STATION STREET TAXI RANK, DROP OFF AND LOAD AND RETURN BACK TO CARLTONVILLE MAIN TAXI RANK THE SAME ROUTE
- 7.1.1.2. CARLETONVILLE MAIN TAXI RANK (Origin), MARABASTAD MAIN TAXI RANK (Destination) -GPWRDM(BUSATO)0106(10000M1000LO10048562)FROM CARLTONVILLE MAIN TAXI RANK, LOAD, TURN RIGHT INTO ONYX RYLAAN, TURN LEFT INTO ANNAN ROAD, PROCEED AND TURN LEFT INTO STATION STREET, TURN RIGHT INTO ADA STREET, PROCEED INTO R500, PROCEED INTO R47,TURN RIGHT INTO R24, PROCEED INTO R563,TURN LEFT INTO R47, PROCEED AND JOIN R28. TURN LEFT INTO R511, ENTER CHURCH STREET AND ENTER PRETORIA (MARABASTAD) TAXI RANK, DROP OFF AND LOAD, AND RETURN BACK THE SAME ROUTE TO CARLETONVILLE.
- 7.1.1.3. CARLETONVILLE MAIN TAXI RANK (Origin), EVATON TEMPORARY ALLOCATED TAXI RANK (Destination) -GPWRDM(BUSATO)0102(10000M1205SE10048565)FROM CARLTONVILLE MAIN TAXI RANK, LOAD TURN LEFT INTO OSMIUM STREET, TURN RIGHT INTO ANNAN ROAD, EXITING INTO R500 ROAD TO PARYS, TURN LEFT INTO RAATSAKRAAL ROAD AND TURN LEFT INTO GOLDEN HIGHWAY R553, TURN RIGHT INTO MOSHOESHOE STREET, TURN RIGHT INTO ADAMS STREET AND TURN LEFT INTO WEST STREET, ENTERING THE EVATON MAIN TAXI RANK, DROP OFF AND LOAD AND RETURN BACK TO CARLETONVILLE MAIN TAXI RANK.
- 7.1.1.4. CARLETONVILLE MAIN TAXI RANK (Origin), BLYBANK MAIN TAXI RANK (Destination) -GPWRDMBUSATO0103(10000M1001IE00050841)FROM CARLTONVILLE MAIN TAXI RANK, LOAD, TURN RIGHT INTO ONYX DRIVE, TURN LEFT INTO ANNAN ROAD, TURN RIGHT INTO STATION STREET, PROCEED AND JOIN R501, TURN RIGHT INTO SEALYHAM LAAN, TURN RIGHT INTO PELICAN STREET AND TURN RIGHT INTO QUAIL STREET, ENTER THE BLYBANK TAXI RANK ON QUAIL STREET, DROP OFF AND LOAD AND RETURN BACK TO CARLTONVILLE MAIN TAXI RANK ON THE SAME ROUTE

1) AOGPGP0121564 2) Z. XWESO 7301016103082 1	 BOXER STREET 2666/37, BLY-BANK, WESTRAND, 2499 BLACK UNION OF SOUTHERN AFRICA TAXI OPERATORS
4) not available New OL6)	5) 1 x 15 (Seating) Gazette Number: GPGWR274(NEW APPLICATIONS) (03 Apr 2017)

7.1.) Proposed List of Routes

7.1.1.) Minibus taxi-type service

- 7.1.1.1. CARLETONVILLE MAIN TAXI RANK (Origin), BLYBANK MAIN TAXI RANK (Destination) -GPWRDMBUSATO0103(10000M1001IE00050841)FROM CARLTONVILLE MAIN TAXI RANK, LOAD, TURN RIGHT INTO ONYX DRIVE, TURN LEFT INTO ANNAN ROAD, TURN RIGHT INTO STATION STREET, PROCEED AND JOIN R501, TURN RIGHT INTO SEALYHAM LAAN, TURN RIGHT INTO PELICAN STREET AND TURN RIGHT INTO QUAIL STREET, ENTER THE BLYBANK TAXI RANK ON QUAIL STREET, DROP OFF AND LOAD AND RETURN BACK TO CARLTONVILLE MAIN TAXI RANK ON THE SAME ROUTE
- 7.1.1.2. CARLETONVILLE MAIN TAXI RANK (Origin), MARABASTAD MAIN TAXI RANK (Destination) -GPWRDM(BUSATO)0106(10000M1000LO10048562)FROM CARLTONVILLE MAIN TAXI RANK, LOAD, TURN RIGHT INTO ONYX RYLAAN, TURN LEFT INTO ANNAN ROAD, PROCEED AND TURN LEFT INTO STATION STREET, TURN RIGHT INTO ADA STREET, PROCEED INTO R500, PROCEED INTO R47,TURN RIGHT INTO R24, PROCEED INTO R563,TURN LEFT INTO R47, PROCEED AND JOIN R28. TURN LEFT INTO R511, ENTER CHURCH STREET AND ENTER PRETORIA (MARABASTAD) TAXI RANK, DROP OFF AND LOAD, AND RETURN BACK THE SAME ROUTE TO CARLETONVILLE.
- 7.1.1.3. CARLETONVILLE MAIN TAXI RANK (Origin), EVATON TEMPORARY ALLOCATED TAXI RANK (Destination) -GPWRDM(BUSATO)0102(10000M1205SE10048565)FROM CARLTONVILLE MAIN TAXI RANK, LOAD TURN LEFT INTO OSMIUM STREET, TURN RIGHT INTO ANNAN ROAD, EXITING INTO R500 ROAD TO PARYS, TURN LEFT INTO RAATSAKRAAL ROAD AND TURN LEFT INTO GOLDEN HIGHWAY R553, TURN RIGHT INTO MOSHOESHOE STREET, TURN RIGHT INTO ADAMS STREET AND TURN LEFT INTO WEST STREET, ENTERING THE EVATON MAIN TAXI RANK, DROP OFF AND LOAD AND RETURN BACK TO CARLETONVILLE MAIN TAXI RANK.
- 7.1.1.4. CARLETONVILLE MAIN TAXI RANK (Origin), Randfontein Station (Randfontein) (Destination) -GPWRDM(BUSATO)0101(10000M1000C110048559)FROM CARLTONVILLE MAIN TAXI RANK, LOAD, TURN RIGHT INTO ONYX DRIVE; TURN LEFT INTO ANNAN ROAD, TURN RIGHT INTO STATION STREET, EXITING INTO R501 ROAD TO RANDFONTEIN. TURN LEFT INTO MERCEDES STREET, TURN LEFT INTO FEDLER STREET, TURN

LEFT INTO SECOND STREET AND TURN RIGHT INTO STATION STREET TAXI RANK, DROP OFF AND LOAD AND RETURN BACK TO CARLTONVILLE MAIN TAXI RANK THE SAME ROUTE

1) AOGPGP0121564 2) Z. XWESO 7301016103082 2	 BOXER STREET 2666/37, BLY-BANK, WESTRAND, 2499 BLACK UNION OF SOUTHERN AFRICA TAXI OPERATORS
4) not available New OL	5) 1 x 15 (Seating)
6)	Gazette Number: GPGWR274(NEW APPLICATIONS) (03 Apr 2017)

7.1.) Proposed List of Routes

7.1.1.) Minibus taxi-type service

- 7.1.1.1. CARLETONVILLE MAIN TAXI RANK (Origin), BLYBANK MAIN TAXI RANK (Destination) -GPWRDMBUSAT00103(10000M1001IE00050841)FROM CARLTONVILLE MAIN TAXI RANK, LOAD, TURN RIGHT INTO ONYX DRIVE, TURN LEFT INTO ANNAN ROAD, TURN RIGHT INTO STATION STREET, PROCEED AND JOIN R501, TURN RIGHT INTO SEALYHAM LAAN, TURN RIGHT INTO PELICAN STREET AND TURN RIGHT INTO QUAIL STREET, ENTER THE BLYBANK TAXI RANK ON QUAIL STREET, DROP OFF AND LOAD AND RETURN BACK TO CARLTONVILLE MAIN TAXI RANK ON THE SAME ROUTE
- 7.1.1.2. CARLETONVILLE MAIN TAXI RANK (Origin), Randfontein Station (Randfontein) (Destination) -GPWRDM(BUSATO)0101(10000M1000C110048559)FROM CARLTONVILLE MAIN TAXI RANK, LOAD, TURN RIGHT INTO ONYX DRIVE; TURN LEFT INTO ANNAN ROAD, TURN RIGHT INTO STATION STREET, EXITING INTO R501 ROAD TO RANDFONTEIN. TURN LEFT INTO MERCEDES STREET, TURN LEFT INTO FEDLER STREET, TURN LEFT INTO SECOND STREET AND TURN RIGHT INTO STATION STREET TAXI RANK, DROP OFF AND LOAD AND RETURN BACK TO CARLTONVILLE MAIN TAXI RANK THE SAME ROUTE
- 7.1.1.3. CARLETONVILLE MAIN TAXI RANK (Origin), MARABASTAD MAIN TAXI RANK (Destination) -GPWRDM(BUSATO)0106(10000M1000LO10048562)FROM CARLTONVILLE MAIN TAXI RANK, LOAD, TURN RIGHT INTO ONYX RYLAAN, TURN LEFT INTO ANNAN ROAD, PROCEED AND TURN LEFT INTO STATION STREET, TURN RIGHT INTO ADA STREET, PROCEED INTO R500, PROCEED INTO R47,TURN RIGHT INTO R24, PROCEED INTO R563,TURN LEFT INTO R47, PROCEED AND JOIN R28. TURN LEFT INTO R511, ENTER CHURCH STREET AND ENTER PRETORIA (MARABASTAD) TAXI RANK, DROP OFF AND LOAD, AND RETURN BACK THE SAME ROUTE TO CARLETONVILLE.
- 7.1.1.4. CARLETONVILLE MAIN TAXI RANK (Origin), EVATON TEMPORARY ALLOCATED TAXI RANK (Destination) -GPWRDM(BUSATO)0102(10000M1205SE10048565)FROM CARLTONVILLE MAIN TAXI RANK, LOAD TURN LEFT INTO OSMIUM STREET, TURN RIGHT INTO ANNAN ROAD, EXITING INTO R500 ROAD TO PARYS, TURN LEFT INTO RAATSAKRAAL ROAD AND TURN LEFT INTO GOLDEN HIGHWAY R553, TURN RIGHT INTO MOSHOESHOE STREET, TURN RIGHT INTO ADAMS STREET AND TURN LEFT INTO WEST STREET, ENTERING THE EVATON MAIN TAXI RANK, DROP OFF AND LOAD AND RETURN BACK TO CARLETONVILLE MAIN TAXI RANK.

1) AOGPGP0121567 2) S.Z THWESHA 7204046950086 5	3) 67 BAREND STR., CARLTONVILLE, MERAFONG, 2499 CARLETONVILLE LOCAL AND LONG DISTANCE TAXI ASSOCIATION
4) not available New OL6)	5) 1 x 15 (Seating) Gazette Number: GPGWR274(NEW APPLICATIONS) (03 Apr 2017)

7.1.) Proposed List of Routes

7.1.1.) Minibus taxi-type service

- 7.1.1.1. CARLETONVILLE MAIN TAXI RANK (Origin), WESTERN DEEP MINE SHAFT 2,3,9 MINES (Destination) -GPWRDMCALLDTA0203(10000M1001IG00050843)CARLETONVILLE MAIN TAXI RANK, LOAD, TURN LEFT INTO OSMIUM STREET, TURN RIGHT INTO ANNAN ROAD, PROCEED TO CALTON JONES, OFFLOAD AND LOAD, PROCEED 007, OFFLOAD AND LOAD,PROCEED TO R500 TO LESLEY WILLIAM, OFFLOAD AND PICK UP, TURN RIGHT INTO WESTERN DEPP LEVEL BOOM GATE, PROCEED TO MINE SHAFTS 2,3,9 TAXI RANK, DROP OFF AND LOAD, RETURN THE SAME USING ROUTE
- 7.1.1.2. CARLETONVILLE MAIN TAXI RANK (Origin), ELANDSRAND MINE TEMPORARY TAXI RANK (Destination) -GPWRDMCALLDTA0222(10000M1001IH00050844)FROM CARLTONVILLE MAIN TAXI RANK, LOAD TURN RIGHT INTO OSMIUM STREET, TURN LEFT INTO RADIUM STREET, TURN RIGHT INTO KAOLIN STREET, ENTER DOLLOMITE STREET, PROCEED UNTIL T-JUNX, TURN RIGHT INTO POSCHEFSTROOM ROAD, PROCEED UNTILL BLYFOR MINE, PROCEED UNTIL ELANDRAND MINE BOOM GATE, PROCEED AND ENTER THE ELANDSRAND MINE TAXI RANK, DROP OFF AND LOAD, AND RETURN BACK THE SAME ROUTE.

- 7.1.1.3. KHUTSONG MAIN TAXI RANK (Origin), ELANDSRAND GOLD MINE TAXI RANK (Destination) -GPWRDMCALLDTA0223(1001II1001HC00050845)AFROM KHUTSONG TAXI RANK, LOAD, PROCEED STRAIGHT TO FOURWAY AND TURN LEFT INTO WONDERFONTEIN ROAD. AT THE T-JUNCTION, TURN RIGHT TO R500 ROAD, PROCEED OVER THE HIGH-WAY, PROCEED STRAIGHT TO ADA STREET, STRAIGHT TO CARBON STREET. AT THE ROBOT, TURN RIGHT TO ONYX DRIVE AND TURN LEFT INTO REDIUM STREET, AT T-JUNCTION, TURN RIGHT TO KAOLIN STREET, AT THE FOURWAY STOP TURN INTO DOLOMITE. PROCEED STRAIGHT TO T-JUNCTION, TURN RIGHT INTO POTCH & J-BURG ROAD, PROCEED AND TURN LEFT INTO BLYVOOR ROAD, PROCEED TO ELANDSRAND ROAD AND TURN LEFT TO ELANDSRAND GOLD MINE, DROP OFF AND LOAD, AND RETURN BACK SAME ROUTE TO KHUTSONG TAXI RANK.
- 7.1.1.4. CARLETONVILLE MAIN TAXI RANK (Origin), Matatiele Taxi Rank (Destination) -GPWRDM(CALLDTA)0202(10000M30012Z10124664)FROM CARLTONVILLE TAXI RANK LOAD.TURN RIGHT TO ANNAN RÒAD AND PROCEED TO R500 PROCEED PASS FOCHVILLE, TURN LEFT TO SEBOKENG ROAD UNTIL T-JUNTION AND TURN RIGHT TO VANDEBIJL ROAD PROCEED TO FOUR WAY STOP AND TURN LEFT TO R54. PROCEED PASS VILIERS, TURN RIGHT TO N3, PROCEED PASS WADEN, HARRYSMITH, MOUNTROSE, ESCORT, MOOI RIVER TO HARWICK, TURN LEFT AT T- JUNTION , TURN RIGHT TO R617, PASS BULWER, UNDERBURG, SWARTBERG TO KOKSTAD AND TURN RIGHT TO R56 PASS CERDAVIWME TO MATATIELE MAIN TAXI RANK OFF AND LOAD

RETURN THE SAME ROUTE TO CARLETONVILLE MAIN TAXI RANK.

- 7.1.1.5. CARLETONVILLE MAIN TAXI RANK (Origin), Butterworth AA (Mnguma Rural) (Destination) -GPWRDM(CALLDTA)0205(10000M3202OR10124665)FROM WEDELA MAIN TAXI RANK LOAD, THROUGH MPONENG MINE TURN LEFT INTO N12 PROCEED TURN RIGHT INTO R500 PASS FOCHVILLE TO PARYS TURN RIGHT INTO BREE STREET INTO R721 VREDEFORD R721 KROONSTAD TURN LEFT INTO N1 PASS VENTERSBURG PASS WINBURG PROCEED TO BLOEMFONTEIN TURN LEFT INTO N6 REDERSBURG TO SMITHFIELD THROUGH ROUXVILLE THROUGH ALIWAL NORTH THROUGH JAMES TOWN THROUGH QUEENSTOWN, TURN RIGHT TO COFIMVABA, PASS TSOMO, MQANDULI, TURN LEFT TO BUTTERWORTH MAIN TAXI RANK OFF LOAD AND LOAD. RETURN BACK SAME ROUTE REVERSED ROUTES THROUGH TOWNS AND CITIES AND ROUTE PER
- 7.1.1.6. CARLETONVILLE MAIN TAXI RANK (Origin), King Williams Town NU (Amahlati Rural) (Destination) -GPWRDM(CALLDTA)0209(10000M3204KM10124666)FROM WEDELA MAIN TAXI RANK LOAD, THROUGH MPONENG MINE TURN LEFT INTO N12 PROCEED TURN RIGHT INTO R500 PASS FOCHVILLE TO PARYS TURN RIGHT INTO BREE STREET INTO R721 VREDEFORD R721 KROONSTAD TURN LEFT INTO N1 PASS VENTERSBURG PASS WINBURG PROCEED TO BLOEMFONTEIN TURN LEFT INTO N6 REDERSBURG TO SMITHFIELD THROUGH ROUXVILLE THROUGH ALIWAL NORTH THROUGH JAMES TOWN THROUGH QUEENSTOWN DROP OFF PROCEED TO CATHCAT TO STURTERUHM AND TURN LEFT INTO R346 PROCEED TO KING WILLIAMS TOWN ENTER KING WILLIAMS TOWN MAIN TAXI RANK DROP OFF AND LOAD.

RETURN BACK THE SAME ROUTE.

AGREEMENT

7.1.1.7. CARLETONVILLE MAIN TAXI RANK (Origin), Umtata Main Rank (Destination) -GPWRDM(CALLDTA)0207(10000M30014B10124667)FROM WEDELA MAIN TAXI RANK LOAD, TURN LEFT INTO BLYVOOR ROAD TURN RIGHT INTO N12 HIGH WAY TO POTCHESTROOM TURN LEFT INTO R501 TO VILJOENSKROON TURN RIGHT INTO R59 AND PROCEED TO BOTHAVILLE, TURN RIGHT INTO R30 VIA BOTHAVILLE, ELANDSRIDGE, ODENDAAL, WELKOM, THENUISSEN, BRANDFORT INTO N1 HIGHWAY IN BLOEMFONTEIN TURN LEFT INTO CHURCH STREET, TURN RIGHT INTO N6, PASS REDDERSBURG, SMITHFIELD, ROUXVILLE DROP OFF, ALIWAL NORTH DROP OFF, JAMESTOWN, QUEENSTOWN, TURN LEFT INTO R61, PASS QAMATA, COFIMVABA DROP OFF AND LOAD, TSOMO DROP AND LOAD, NGQAMAKWE DROP AND LOAD INTO N2 HIGH WAY THROUGH BUTTERWORTH DROP AND LOAD, IDUTYWA DROP AND LOAD, QUNU TO UMTATA MAIN TAXI RANK

ALTERNATIVELY ALIWAL NORTH TURN LEFT INTO R58 PASS LADY GREY PASS AND DROP OFF AT BARKLEY EAST AND PROCEED TO ELLIOT DROP OFF TURN RIGHT INTO R56 TURN LEFT INTO CALA ROAD TURN LEFT INTO ENGCOBO DRO OFF TURN LEFT INTO R61 THROUGH ENGCOBO PROCEED TO UMTATA MAIN TAXI RANK DROP OFF AND LOAD,

RETURN BACK THE SAME ROUTE.

7.1.1.8. CARLETONVILLE MAIN TAXI RANK (Origin), Ventersdorp Main Rank (Destination) -GPWRDM(CALLDTA)0212(10000M60011M10124668)FROM CARLTONVILLE TAXI RANK LOAD, PROCEED STRAIGHT TO ONYX DRIVE, TURN LEFT TO ANNAN ROAD AND ENTER R501 TO POTCHEFSTROOM ROAD. TURN RIGHT AND CROSS THE RAILWAY LINE THROUGH WELVERDIEN TO R30 ROAD PROCEEDING TO KLERKSKRAAL. AT THE T-JUNCTION, TURN LEFT TO R47 TO VENTERSDORP AND TURN RIGHT TO DE LANGE STREET, PROCEED STRAIGHT INTO VENTERSDORP TAXI RANK OFF LOAD AND LOAD AND RETURN BACK THE SAME ROUTE

7.1.1.9. CARLETONVILLE MAIN TAXI RANK (Origin), Umzimkhulu Taxi Rank (Destination) -

GPWRDM(CALLDTA)0225(10000M20012T10124674)FROM CARLETONVILLE MAIN TAXI RANK LOAD, TURN LEFT INTO BLYVOOR ROAD PROCEED TURN LEFT INTO N12 PROCEED INTO N3 PASS VILLIERS TURN LEFT PASS HARRISMITH PASS VAN REENEN PASS ESCORT PASS MOOI RIVER PASS HOWICK PROCEED TO PIETERMARITZBURG INTO R56 TO UMZIMKHULU DROP OFF AND LOAD. AND BACK WITH R56 PROCEED TO IXOPO ENTER R612 THROUGH NYBROOK ENTER R617 TO BULWER AND BACK THE SAME ROUTE.

- 7.1.1.1 CARLETONVILLE MAIN TAXI RANK (Origin), Mount Frere (Destination) -GPEMM(CALLDTA)0201(10000M3100O310124675)FROM CARLETONVILLE TAXI RANK LOAD, TURN RIGHT TO ANNAN ROAD AND PROCEED STRAIGHT INTO R500 PROCEED STRAIGHT AND PASS FOCHVILLE, TURN LEFT TO SEBOKENG ROAD UNTIL T-JUNTION, TURN RIGHT TO VANDEBIJL ROAD PROCEED TO FOUR WAY STOP AND TURN LEFT TO R54, PROCEED PASS VILIERS, TURN RIGHT TO N3, PROCEED PASS WADEN, HARRYSMITH, MOUNTROSE, ESCORT, MOOI RIVER TO HARWICK, TURN LEFT AT T-JUNTION , TURN RIGHT TO R617, PASS BULWER, UNDERBURG, SWARTBERG TO KOKSTAD, PROCEED STRAIGHT TO N2, PASS MOUNT AYLIEFF, NTABANKULU TO MOUNT FRERE TAXI RANK OFF LOAD AND LOAD. RETURN BACK THE SAME ROUTE TO CARLETONVILLE MAIN TAXI RANK.
- 7.1.1.1 CARLETONVILLE MAIN TAXI RANK (Origin), Lusikisiki Taxi Rank (Destination) -GPWRDM(CALLDTA)0206(10000M3001EN10124676)FROM CARLTONVILLE TAXI RANK LOAD, TURN RIGHT TO ANNAN ROAD AND PROCEED TO R500 PROCEED PASS FOCHVILLE, TURN LEFT TO SEBOKENG ROAD UNTIL T-JUNTION AND TURN RIGHT TO VANDEBIJL ROAD PROCEED TO FOUR WAY STOP AND TURN LEFT TO R54, PROCEED PASS VILIERS, TURN RIGHT TO N3, PROCEED PASS WADEN, HARRYSMITH, MOUNTROSE, ESCORT, MOOI RIVER TO HARWICK, TO PETERMARITZBURG, PROCEED TO SISULU STREET, TURN RIGHT TO R56 PASS RICHMOND, IXOPO, UMZIMKHULU, KORKSTAD PROCEED TO N2 AND TURN LEFT TO MAKUSHINI PROCEED INTO R61 TO BIZANA PASS FLAGSTAFF, PROCEED TO LUSIKISIKI OFF LOAD AND LOAD RANK. RETURN BACK THE SAME ROUTE.
- 7.1.1.1 CARLETONVILLE MAIN TAXI RANK (Origin), Maseru Bridge Taxi Rank(Ladybrand) (Destination) -GPWRDM(CALLDTA)0208(10000M7000VD10124784)FROM CARLETONVILLE MAIN TAXI RANK LOAD, TURN RIGHT INTO OXYN DRIVE, TURN RIGHT INTO ANNAN STREET, PROCEED AND JOIN R500, PROCEED STRAIGHT AND TURN LEFT INTO R50, PROCEED STRAIGHT AND TURN RIGHT INTO R553 PROCEED AND TURN LEFT INTO R57 TO HEILBRON, TURN LEFT INTO LANGMARK STREET, PROCEED STRAIGHT AND JOIN R57, TURN RIGHT INTO R707, PROCEED AND PASS LENDELY,ARLINGTON, PROCEED AND TURN RIGHT INTO N5, PASS THROUGH SENEKAL AND DROP OFF, PROCEED AND TURN LEFT INTO R707, PROCEED TO MAQUARD, PROCEED AND TURN LEFT INTO R708 TO CLOCOLAN, TURN RIGHT INTO R26, PROCEED TO LADYBRAND, TURN LEFT INTO N8 PROCEED STRAIGHT INTO MASERU BORDER POST TAXI RANK DROP OFF AND LOAD.

RETURN BACK SAME ROUTE TO CARLETONVILLE

MAIN TAXI RANK.

1) AOGPGP0121576 2) B NGOS 5	OWA 4804075512088	,	REET, WEDELA, CARLTONVILLE, TAXI ASSOCIATION
 4) not available New OL 6) 		5) 1 x 15 (Seating) Gazette Number:	GPGWR274(NEW APPLICATIONS) (03 Apr 2017)

7.1.) Proposed List of Routes

7.1.1.) Minibus taxi-type service

7.1.1.1. ELANDSRAND GOLD MINE TAXI RANK (Origin), KHUTSONG EXTENSION 3 MAIN TAXI RANK (NXUMALO STREET) (Destination) - GPWRDMWETA1919(1001HC10000E00050430)FROM ELANDSRAND GOLD MINE MAIN TAXI RANK, LOAD, PROCEED AND TURN LEFT INTO BLYVOOR ROAD, AND TURN RIGHT INTO DEELKRAAL /WELDVERDIEND ROAD, PROCEEED AND TURN LEFT INTO DEELKRAAL MAIN ROAD, DROP - OFF AT DEELKRAAL VILLAGE, PROCEED TO DEELKRAAL MAIN TAXI RANK, DROP OFF AND LOAD, AND RETURN BACK ONTO DEELKRAL/WELVERDIEND ROAD, PROCEED AND TURN RIGHT INTO WELVERDIEND/CARLETONVILLE ROAD AND TURN LEFT INTO SEVENTEENTH AVENUE, TURN RIGHT INTO 15TH AVENUE, TURN LEFT INTO SOMPANNE DRIVE, TURN LEFT INTO NZWANZWA DRIVE, AND PROCEED UP TO EXT 3 TAXI RANK, DROP OFF, PROCEED TO CARLTONVILLE MAIN TAXI RANK, DROP OFF AND LOAD.

RETURN ROUTE, FROM CARLTONVILLE MAIN TAXI RANK, TURN RIGHT INTO OSMIUM STREET, TURN RIGHT INTO KAOLINE STREET, PROCEED AND TURN LEFT INTO DOLLOMITE STREET, TURN RIGHT INTO R501, TURN LEFT INTO BLYVOOR ROAD, PROCEED TO NEW VILLAGE, DROP OFF AND LOAD, PROCEED TO BLYVOOR SPAR DROP OFF AND LOAD, PROCEDD TO ELLANDSRAND MINE, DROP OFF AND LOAD AT MAIN TAXI RANK, PROCEED TO WEDELA ON WEDELA/ELANDSRAND MINE ROAD. ENTER WEDELA AT SECOND AVENUE, TURN RIGHT INTO THIRD AVENUE, TURN LEFT INTO FIRST AVENUE, ENTER THE WEDELA MAIN TAXI RANK

7.1.1.2. ELANDSRAND GOLD MINE TAXI RANK (Origin), CARLETONVILLE MAIN TAXI RANK (Destination) -GPWRDMWETA1903(1001HC10000M00050431)FROM ELANDSRAND TAXI RANK, LOAD, PROCEED AND TURN RIGHT INTO BLYVOOR ROAD, DROP OFF AND LOAD AT BLYVOOR SPAR, PROCEED TO NEW VILLAGE, DROP OFF AND LOAD, PROCEED AND PASS BLYVOOR LAERSKOOL AND POST OFFICE, TURN RIGHT INTO R501 TURN LEFT INTO DOLOMITE STREET, TURN RIGHT INTO KAOLIN STREET, TURN LEFT AT OLD OK STORE, TURN RIGHT INTO ONYX DRIVE, PROCEED AND TURN RIGHT INTO CARLTONVILLE MAIN TAXI RANK, DROP OFF AND LOAD AND BACK THE SAME ROUTE.

- 7.1.1.3. WEDELA MAIN TAXI RANK (Origin), CARLETONVILLE MAIN TAXI RANK (Destination) -GPWRDMWETA1902(10000B10000M00050432)FROM WEDELA MAIN TAXI RANK, LOAD PROCEED TO ELANDSRAND, TURN RIGHT INTO BLYVOOR ROAD, DROP OFF AND LOAD, PROCEED PASS BLYVOOR MINES, TURN RIGHT INTO R501 TURN LEFT INTO DOLOMITE STREET, TURN RIGHT INTO KAOLIN STREET, TURN LEFT AT OLD OK STORE, TURN RIGHT INTO ONYX DRIVE, TURN RIGHT INTO CARLTONVILLE MAIN TAXI RANK, DROP OFF AND LOAD AND BACK THE SAME ROUTE
- 7.1.1.4. WEDELA MAIN TAXI RANK (Origin), FOCHVILLE MAIN TAXI RANK (Destination) -GPWRDMWETA1912(10000B1001HD00050433)FROM WEDELA MAIN TAXI RANK, LOAD, PROCEED PASS EXT-3, PROCEED AND TURN LEFT INTO BLYVOOR ROAD, TURN LEFT INTO N12, PROCEED AND TURN RIGHT INTO ELANDSFONTEIN, FOCHVILLE ROAD, PROCEED AND TURN RIGHT INTO KOKOSI TOWNSHIP, TURN LEFT INTO BEN SHIBURU STREET AND PROCEED TO KOKOSI TAXI RANK, DROP OFF, TURN BACK INTO ELANDSFONTEIN AND FOCHVILLE ROAD, PROCEED TO ZENEX GARAGE, DROP OFF AND LOAD, TURN RIGHT INTO STEYN STREET, TURN LEFT INTO SKOOL STREET, PROCEED INTO FOCHVILLE MAIN TAXI RANK, DROP OFF AND LOAD.RETURN THE SAME ROUTE.
- 7.1.1.5. ELANDSRAND GOLD MINE TAXI RANK (Origin), FOCHVILLE MAIN TAXI RANK (Destination) -GPWRDMWETA1913(1001HC1001HD00050429)FROM ELANDSRAND D MINE TAXI RANK, PROCEED AND TURN LEFT INTO BLYVOOR ROAD, PROCEED AND TURN LEFT INTO N12, TURN RIGHT INTO ELANDSFONTEIN/FOCHVILLE ROAD, PROCEED AND TURN RIGHT INTO KOKOSI TOWNSHIP, TURN LEFT INTO BEN SHIBURU STREET, PROCEED INTO KOKOSI TAXI RANK, DROP OFF AND LOAD, RETURN BACK INTO ELANDSFONTEIN/FOCHVILLE ROAD, PROCEED TO ZENEX GARAGE DROP OFF AND LOAD, TURN RIGHT INTO STEYN STREET, TURN LEFT INTO SKOOL STREET, PROCEED INTO FOCHVILLE MAIN TAXI RANK, DROP OFF AND LOAD AND BACK THE SAME ROUTE.
- 7.1.1.6. WEDELA MAIN TAXI RANK (Origin), CARLETONVILLE MAIN TAXI RANK (Destination) -GPWRDMWETA1914(10000B10000M00050434)FROM WEDELA MAIN TAXI RANK, LOAD, PROCEED TO SAVUKA MINE, PASS EKHAYELIHLE RESIDENCE, PROCEED AND TURN LEFT INTO R500, DROP OFF AT LESLEY WILLIAMS HOSPITAL, PROCEED INTO ANNAN ROAD, DROP OFF AT 007 SHOPPING COMPLEX, PROCEED TO CARLETON JONES HIGH SCHOOL, PROCEED AND TURN LEFT INTO ONYX DRIVE, TURN LEFT INTO CARLTONVILLE MAIN TAXI RANK, DROP OFF AND LOAD AND BACK THE SAME ROUTE ALSO ALTERNATIVE TO ROUTE: GPWRDMWETA1902
- 7.1.1.7. WEDELA MAIN TAXI RANK (Origin), WESTERN DEEP LEVEL MINE TAXI RANK (Destination) -GPWRDMWETA1904(10000B1001HE00050435)FROM WEDELA MAIN TAXI RANK, LOAD, PROCEED TO WESTERN DEEP LEVELS; MPONENG MINE AND SAVUKA MINE, DROP OFF AND LOAD, PROCEED TO EKHAYELIHLE SETTLEMENT, DROP OFF AND LOAD, PROCEED TO TAUTONA MINE DROP OFF AND LOAD.RETURN THE SAME ROUTE.

1) AOGPGP0121576	6 2) B NGOSOWA 4804075512088	,	REET, WEDELA, CARLTONVILLE,
7		2499 WEDELA	TAXI ASSOCIATION
4) not available	New OL	5) 1 x 15 (Seating))
6)		Gazette Number:	GPGWR274(NEW APPLICATIONS) (03 Apr 2017)
			· · · ·

- 7.1.) Proposed List of Routes
- 7.1.1.) Minibus taxi-type service
- 7.1.1.1. WEDELA MAIN TAXI RANK (Origin), WESTERN DEEP LEVEL MINE TAXI RANK (Destination) -GPWRDMWETA1904(10000B1001HE00050435)FROM WEDELA MAIN TAXI RANK, LOAD, PROCEED TO WESTERN DEEP LEVELS; MPONENG MINE AND SAVUKA MINE, DROP OFF AND LOAD, PROCEED TO EKHAYELIHLE SETTLEMENT, DROP OFF AND LOAD, PROCEED TO TAUTONA MINE DROP OFF AND LOAD.RETURN THE SAME ROUTE.
- 7.1.1.2. ELANDSRAND GOLD MINE TAXI RANK (Origin), FOCHVILLE MAIN TAXI RANK (Destination) -GPWRDMWETA1913(1001HC1001HD00050429)FROM ELANDSRAND D MINE TAXI RANK, PROCEED AND TURN LEFT INTO BLYVOOR ROAD, PROCEED AND TURN LEFT INTO N12, TURN RIGHT INTO ELANDSFONTEIN/FOCHVILLE ROAD, PROCEED AND TURN RIGHT INTO KOKOSI TOWNSHIP, TURN LEFT INTO BEN SHIBURU STREET, PROCEED INTO KOKOSI TAXI RANK, DROP OFF AND LOAD, RETURN BACK INTO ELANDSFONTEIN/FOCHVILLE ROAD, PROCEED TO ZENEX GARAGE DROP OFF AND LOAD, TURN RIGHT INTO

STEYN STREET, TURN LEFT INTO SKOOL STREET, PROCEED INTO FOCHVILLE MAIN TAXI RANK, DROP OFF AND LOAD AND BACK THE SAME ROUTE.

7.1.1.3. ELANDSRAND GOLD MINE TAXI RANK (Origin), KHUTSONG EXTENSION 3 MAIN TAXI RANK (NXUMALO STREET) (Destination) - GPWRDMWETA1919(1001HC10000E00050430)FROM ELANDSRAND GOLD MINE MAIN TAXI RANK, LOAD, PROCEED AND TURN LEFT INTO BLYVOOR ROAD, AND TURN RIGHT INTO DEELKRAAL /WELDVERDIEND ROAD, PROCEEED AND TURN LEFT INTO DEELKRAAL MAIN ROAD, DROP - OFF AT DEELKRAAL VILLAGE, PROCEED TO DEELKRAAL MAIN TAXI RANK, DROP OFF AND LOAD, AND RETURN BACK ONTO DEELKRAL/WELVERDIEND ROAD, PROCEED AND TURN RIGHT INTO WELVERDIEND/CARLETONVILLE ROAD AND TURN LEFT INTO SEVENTEENTH AVENUE, TURN RIGHT INTO 15TH AVENUE, TURN LEFT INTO SOMPANNE DRIVE, TURN LEFT INTO NZWANZWA DRIVE, AND PROCEED UP TO EXT 3 TAXI RANK, DROP OFF, PROCEED TO CARLTONVILLE MAIN TAXI RANK, DROP OFF AND LOAD.

RETURN ROUTE, FROM CARLTONVILLE MAIN TAXI RANK, TURN RIGHT INTO OSMIUM STREET, TURN RIGHT INTO KAOLINE STREET, PROCEED AND TURN LEFT INTO DOLLOMITE STREET, TURN RIGHT INTO R501, TURN LEFT INTO BLYVOOR ROAD, PROCEED TO NEW VILLAGE, DROP OFF AND LOAD, PROCEED TO BLYVOOR SPAR DROP OFF AND LOAD, PROCEDD TO ELLANDSRAND MINE, DROP OFF AND LOAD AT MAIN TAXI RANK, PROCEED TO WEDELA ON WEDELA/ELANDSRAND MINE ROAD. ENTER WEDELA AT SECOND AVENUE, TURN RIGHT INTO THIRD AVENUE, TURN LEFT INTO FIRST AVENUE, ENTER THE WEDELA MAIN TAXI RANK

- 7.1.1.4. WEDELA MAIN TAXI RANK (Origin), FOCHVILLE MAIN TAXI RANK (Destination) -GPWRDMWETA1912(10000B1001HD00050433)FROM WEDELA MAIN TAXI RANK, LOAD, PROCEED PASS EXT-3, PROCEED AND TURN LEFT INTO BLYVOOR ROAD, TURN LEFT INTO N12, PROCEED AND TURN RIGHT INTO ELANDSFONTEIN, FOCHVILLE ROAD, PROCEED AND TURN RIGHT INTO KOKOSI TOWNSHIP, TURN LEFT INTO BEN SHIBURU STREET AND PROCEED TO KOKOSI TAXI RANK, DROP OFF, TURN BACK INTO ELANDSFONTEIN AND FOCHVILLE ROAD, PROCEED TO ZENEX GARAGE, DROP OFF AND LOAD, TURN RIGHT INTO STEYN STREET, TURN LEFT INTO SKOOL STREET, PROCEED INTO FOCHVILLE MAIN TAXI RANK, DROP OFF AND LOAD.RETURN THE SAME ROUTE.
- 7.1.1.5. WEDELA MAIN TAXI RANK (Origin), CARLETONVILLE MAIN TAXI RANK (Destination) -GPWRDMWETA1914(10000B10000M00050434)FROM WEDELA MAIN TAXI RANK, LOAD, PROCEED TO SAVUKA MINE, PASS EKHAYELIHLE RESIDENCE, PROCEED AND TURN LEFT INTO R500, DROP OFF AT LESLEY WILLIAMS HOSPITAL, PROCEED INTO ANNAN ROAD, DROP OFF AT 007 SHOPPING COMPLEX, PROCEED TO CARLETON JONES HIGH SCHOOL, PROCEED AND TURN LEFT INTO ONYX DRIVE, TURN LEFT INTO CARLTONVILLE MAIN TAXI RANK, DROP OFF AND LOAD AND BACK THE SAME ROUTE ALSO ALTERNATIVE TO ROUTE: GPWRDMWETA1902
- 7.1.1.6. ELANDSRAND GOLD MINE TAXI RANK (Origin), CARLETONVILLE MAIN TAXI RANK (Destination) -GPWRDMWETA1903(1001HC10000M00050431)FROM ELANDSRAND TAXI RANK, LOAD, PROCEED AND TURN RIGHT INTO BLYVOOR ROAD, DROP OFF AND LOAD AT BLYVOOR SPAR, PROCEED TO NEW VILLAGE, DROP OFF AND LOAD, PROCEED AND PASS BLYVOOR LAERSKOOL AND POST OFFICE, TURN RIGHT INTO R501 TURN LEFT INTO DOLOMITE STREET, TURN RIGHT INTO KAOLIN STREET, TURN LEFT AT OLD OK STORE, TURN RIGHT INTO ONYX DRIVE, PROCEED AND TURN RIGHT INTO CARLTONVILLE MAIN TAXI RANK, DROP OFF AND LOAD AND BACK THE SAME ROUTE.
- 7.1.1.7. WEDELA MAIN TAXI RANK (Origin), CARLETONVILLE MAIN TAXI RANK (Destination) -GPWRDMWETA1902(10000B10000M00050432)FROM WEDELA MAIN TAXI RANK, LOAD PROCEED TO ELANDSRAND, TURN RIGHT INTO BLYVOOR ROAD, DROP OFF AND LOAD, PROCEED PASS BLYVOOR MINES, TURN RIGHT INTO R501 TURN LEFT INTO DOLOMITE STREET, TURN RIGHT INTO KAOLIN STREET, TURN LEFT AT OLD OK STORE, TURN RIGHT INTO ONYX DRIVE, TURN RIGHT INTO CARLTONVILLE MAIN TAXI RANK, DROP OFF AND LOAD AND BACK THE SAME ROUTE

1) AOGPGP0121577 2) B NGOSOWA 4804075512	2088 3) 3182 DUBE STREET, WEDELA, CARLTONVILLE,
0	2499 WEDELA TAXI ASSOCIATION
4) not available New OL6)	5) 1 x 15 (Seating) Gazette Number: GPGWR274(NEW APPLICATIONS) (03 Apr 2017)

7.1.) Proposed List of Routes

7.1.1.) Minibus taxi-type service

7.1.1.1. ELANDSRAND GOLD MINE TAXI RANK (Origin), FOCHVILLE MAIN TAXI RANK (Destination) -GPWRDMWETA1913(1001HC1001HD00050429)FROM ELANDSRAND D MINE TAXI RANK, PROCEED AND TURN LEFT INTO BLYVOOR ROAD, PROCEED AND TURN LEFT INTO N12, TURN RIGHT INTO ELANDSFONTEIN/FOCHVILLE ROAD, PROCEED AND TURN RIGHT INTO KOKOSI TOWNSHIP, TURN LEFT INTO BEN SHIBURU STREET, PROCEED INTO KOKOSI TAXI RANK, DROP OFF AND LOAD, RETURN BACK INTO ELANDSFONTEIN/FOCHVILLE ROAD, PROCEED TO ZENEX GARAGE DROP OFF AND LOAD, TURN RIGHT INTO STEYN STREET, TURN LEFT INTO SKOOL STREET, PROCEED INTO FOCHVILLE MAIN TAXI RANK, DROP OFF AND LOAD AND BACK THE SAME ROUTE.

7.1.1.2. ELANDSRAND GOLD MINE TAXI RANK (Origin), KHUTSONG EXTENSION 3 MAIN TAXI RANK (NXUMALO STREET) (Destination) - GPWRDMWETA1919(1001HC10000E00050430)FROM ELANDSRAND GOLD MINE MAIN TAXI RANK, LOAD, PROCEED AND TURN LEFT INTO BLYVOOR ROAD, AND TURN RIGHT INTO DEELKRAAL (WELDVERDIEND ROAD, PROCEEED AND TURN LEFT INTO DEELKRAAL MAIN ROAD, DROP - OFF AT DEELKRAAL VILLAGE, PROCEED TO DEELKRAAL MAIN TAXI RANK, DROP OFF AND LOAD, AND RETURN BACK ONTO DEELKRAL/WELVERDIEND ROAD, PROCEED AND TURN RIGHT INTO WELVERDIEND/CARLETONVILLE ROAD AND TURN LEFT INTO SEVENTEENTH AVENUE, TURN RIGHT INTO 15TH AVENUE, TURN LEFT INTO SOMPANNE DRIVE, TURN LEFT INTO NZWANZWA DRIVE, AND PROCEED UP TO EXT 3 TAXI RANK, DROP OFF, PROCEED TO CARLTONVILLE MAIN TAXI RANK, DROP OFF AND LOAD.

RETURN ROUTE, FROM CARLTONVILLE MAIN TAXI RANK, TURN RIGHT INTO OSMIUM STREET, TURN RIGHT INTO KAOLINE STREET, PROCEED AND TURN LEFT INTO DOLLOMITE STREET, TURN RIGHT INTO R501, TURN LEFT INTO BLYVOOR ROAD, PROCEED TO NEW VILLAGE, DROP OFF AND LOAD, PROCEED TO BLYVOOR SPAR DROP OFF AND LOAD, PROCEDD TO ELLANDSRAND MINE, DROP OFF AND LOAD AT MAIN TAXI RANK, PROCEED TO WEDELA ON WEDELA/ELANDSRAND MINE ROAD. ENTER WEDELA AT SECOND AVENUE, TURN RIGHT INTO THIRD AVENUE, TURN LEFT INTO FIRST AVENUE, ENTER THE WEDELA MAIN TAXI RANK

- 7.1.1.3. ELANDSRAND GOLD MINE TAXI RANK (Origin), CARLETONVILLE MAIN TAXI RANK (Destination) -GPWRDMWETA1903(1001HC10000M00050431)FROM ELANDSRAND TAXI RANK, LOAD, PROCEED AND TURN RIGHT INTO BLYVOOR ROAD, DROP OFF AND LOAD AT BLYVOOR SPAR, PROCEED TO NEW VILLAGE, DROP OFF AND LOAD, PROCEED AND PASS BLYVOOR LAERSKOOL AND POST OFFICE, TURN RIGHT INTO R501 TURN LEFT INTO DOLOMITE STREET, TURN RIGHT INTO KAOLIN STREET, TURN LEFT AT OLD OK STORE, TURN RIGHT INTO ONYX DRIVE, PROCEED AND TURN RIGHT INTO CARLTONVILLE MAIN TAXI RANK, DROP OFF AND LOAD AND BACK THE SAME ROUTE.
- 7.1.1.4. WEDELA MAIN TAXI RANK (Origin), CARLETONVILLE MAIN TAXI RANK (Destination) -GPWRDMWETA1902(10000B10000M00050432)FROM WEDELA MAIN TAXI RANK, LOAD PROCEED TO ELANDSRAND, TURN RIGHT INTO BLYVOOR ROAD, DROP OFF AND LOAD, PROCEED PASS BLYVOOR MINES, TURN RIGHT INTO R501 TURN LEFT INTO DOLOMITE STREET, TURN RIGHT INTO KAOLIN STREET, TURN LEFT AT OLD OK STORE, TURN RIGHT INTO ONYX DRIVE, TURN RIGHT INTO CARLTONVILLE MAIN TAXI RANK, DROP OFF AND LOAD AND BACK THE SAME ROUTE
- 7.1.1.5. WEDELA MAIN TAXI RANK (Origin), FOCHVILLE MAIN TAXI RANK (Destination) -GPWRDMWETA1912(10000B1001HD00050433)FROM WEDELA MAIN TAXI RANK, LOAD, PROCEED PASS EXT-3, PROCEED AND TURN LEFT INTO BLYVOOR ROAD, TURN LEFT INTO N12, PROCEED AND TURN RIGHT INTO ELANDSFONTEIN, FOCHVILLE ROAD, PROCEED AND TURN RIGHT INTO KOKOSI TOWNSHIP, TURN LEFT INTO BEN SHIBURU STREET AND PROCEED TO KOKOSI TAXI RANK, DROP OFF, TURN BACK INTO ELANDSFONTEIN AND FOCHVILLE ROAD, PROCEED TO ZENEX GARAGE, DROP OFF AND LOAD, TURN RIGHT INTO STEYN STREET, TURN LEFT INTO SKOOL STREET, PROCEED INTO FOCHVILLE MAIN TAXI RANK, DROP OFF AND LOAD.RETURN THE SAME ROUTE.
- 7.1.1.6. WEDELA MAIN TAXI RANK (Origin), CARLETONVILLE MAIN TAXI RANK (Destination) -GPWRDMWETA1914(10000B10000M00050434)FROM WEDELA MAIN TAXI RANK, LOAD, PROCEED TO SAVUKA MINE, PASS EKHAYELIHLE RESIDENCE, PROCEED AND TURN LEFT INTO R500, DROP OFF AT LESLEY WILLIAMS HOSPITAL, PROCEED INTO ANNAN ROAD, DROP OFF AT 007 SHOPPING COMPLEX, PROCEED TO CARLETON JONES HIGH SCHOOL, PROCEED AND TURN LEFT INTO ONYX DRIVE, TURN LEFT INTO CARLTONVILLE MAIN TAXI RANK, DROP OFF AND LOAD AND BACK THE SAME ROUTE ALSO ALTERNATIVE TO ROUTE: GPWRDMWETA1902
- 7.1.1.7. WEDELA MAIN TAXI RANK (Origin), WESTERN DEEP LEVEL MINE TAXI RANK (Destination) -GPWRDMWETA1904(10000B1001HE00050435)FROM WEDELA MAIN TAXI RANK, LOAD, PROCEED TO WESTERN DEEP LEVELS; MPONENG MINE AND SAVUKA MINE, DROP OFF AND LOAD, PROCEED TO EKHAYELIHLE SETTLEMENT, DROP OFF AND LOAD, PROCEED TO TAUTONA MINE DROP OFF AND LOAD.RETURN THE SAME ROUTE.

- 1) AOGPGP0121138 2) MW ZIMBA 7203265327083
- 3) PO BOX 872, MAGALIESBURG, MAGALIESBURG, 1791 Magaliesburg Rural Taxi Association

- 2 4) not available
- 4) not available New OL6)

5) 1 x 13 (Seating) Gazette Number: GPGWR274(NEW APPLICATIONS) (03 Apr 2017)

- 7.1.) Proposed List of Routes
- 7.1.1.) Minibus taxi-type service
- 7.1.1.1. MAGALIES MAIN TAXI RANK (R24) (Origin), RANDFONTEIN STATION MAIN TAXI RANK (Destination) -GPWRDM(MARUTA)1303(1000C01001G110154503)FROM MAGALIESBURG MAIN TAXI RANK, LOAD, TURN LEFT INTO FIRST STREET, TURN RIGHT INTO R509, PROCEED INTO R24, TURN RIGHT INTO ORIENT RAIL ROAD, PROCEED STRAIGHT TO BRAANDVLEI, PROCEED STRAIGHT TO BOTHA STREET, TURN LEFT INTO LAZAR AVENUE, TURN RIGHT INTO STEP STREET, TURN RIGHT INTO SUTHERLAND STREET, TURN LEFT INTO STATION STREET INTO RANDFONTEIN STATION MAIN TAXI RANK, DROP OFF AND LOAD. RETURN BACK ON SAME ROUTE
- 7.1.1.2. MAGALIESBURG MAIN TAXI RANK (Origin), KRUGERSDORP MAIN TAXI RANK (LUIPAARD STREET) (Destination) -GPWRDM(MARUTA)1304(1001GK1000CF00154505)FROM MAGALIESBURG TOWNSHIP FOURWAY STOP ON SCHOEMAN AND RELEBOGILE STREETS, LOAD, PROCEED STRAIGHT INTO SCHOEMAN STREET, TURN LEFT INTO R509, PROCEED TO MAGALIESBURG MAIN TAXI RANK DROP OFF AND LOAD, PROCEED BACK INTO R509, PROCEED TO R24, PROCEED TO ORIENT HILLS DROP OFF AND LOAD, PROCEED TO TARALTON DROP OFF ONLY, PROCEED TO WATERVAL DROP OFF ONLY, PROCEED AND TURN RIGHT INTO LUIPAARD STREET AND TURN RIGHT INTO KRUGERSDORP MAIN TAXI RANK ON LUIPAARD STREET, DROP OFF AND LOAD. RETURN BACK ON SAME ROUTE TO MAGALIESBURG FOURWAY STOP ON SCHOEMAN AND RELEBOGILE STREET
- 7.1.1.3. MAGALIESBURG MAIN TAXI RANK (Origin), Swartruggens (Swartruggens) (Destination) -GPWWRDM(MARUTA)1301(1001GK62014J10163960)FROM MAGALIESBURG TAXI RANK LOAD, TURN LEFT INTO FIRST STREET, TURN LEFT INTO R24, TURN LEFT R509, PROCEED STRAIGHT INTO BOONS DROP OFF AND LOAD, ALONG THE ROUTE, PROCEED STRAIGHT INTO DERBY, DROP OF AND LOAD, PROCED STRAIGHT INTO KOSTER, DROP OFF AND LOAD, TURN RIGHT INTO GERMISON STREET IN KOSTER, TURN LEFT INTO N4, PROCEED STRAIGHT INTO SWARTRUGGENS, TURN RIGHT INTO SWARTRUGGENS TAXI RANK DROP OFF AND LOAD AND RETURN BACK SAME ROUTE TO MAGALIESBURG MAIN TAXI RANK.

7.1.1.4. MAGALIESBURG MAIN TAXI RANK (Origin), Rustenburg Taxi Rank(Rustenburg) (Destination) -GPWRDM(MARUTA)1302(1001GK6000YJ10163962)FROM MAGALIESBURG TAXI RANK LOAD, TURN LEFT TO FIRST STREET, TURN LEFT INTO R509, TURN RIGHT INTO R24,PROCEED STRAIGHT INTO MANHARAAND DROP OFF AND LOAD,TURN LEFT INTO VAN STADEN IN RUSTENBURG,TURN RIGHT INTO THABO MBEKI STREET,TURN RIGHT INTO RUSTENBURG TAXI RANK DROP OFF AND LOAD. RETURN ROUTE:FROM THE RANK TURN LEFT INTO R560,DOORNSRUIT,PROCEED STRAIGHT TO HEKPOORT,PROCEED AND TURN RIGHT INTO R563,TURN RIGHT INTO WATERVAL BEKKERSKOOL, TURN LEFT INTO R24,TURN LEFT INTO R509,TURN RIGHT INTO FIRST STREET,INTO MAGALIESBURG TAXI RANK.

1) AOGPGP0121138 4	3 2) MW ZIMBA 7203265327083	, , ,	IAGALIESBURG, MAGALIESBURG, urg Rural Taxi Association
not available	New OL	5) 1 x 15 (Seating))
6)		Gazette Number:	GPGWR274(NEW APPLICATIONS) (03 Apr 2017)

7.1.) Proposed List of Routes

- 7.1.1.) Minibus taxi-type service
- 7.1.1.1. MAGALIES MAIN TAXI RANK (R24) (Origin), RANDFONTEIN STATION MAIN TAXI RANK (Destination) -GPWRDM(MARUTA)1303(1000C01001G110154503)FROM MAGALIESBURG MAIN TAXI RANK, LOAD, TURN LEFT INTO FIRST STREET, TURN RIGHT INTO R509, PROCEED INTO R24, TURN RIGHT INTO ORIENT RAIL ROAD, PROCEED STRAIGHT TO BRAANDVLEI, PROCEED STRAIGHT TO BOTHA STREET, TURN LEFT INTO LAZAR AVENUE, TURN RIGHT INTO STEP STREET, TURN RIGHT INTO SUTHERLAND STREET, TURN LEFT INTO STATION STREET INTO RANDFONTEIN STATION MAIN TAXI RANK, DROP OFF AND LOAD. RETURN BACK ON SAME ROUTE
- 7.1.1.2. MAGALIESBURG MAIN TAXI RANK (Origin), KRUGERSDORP MAIN TAXI RANK (LUIPAARD STREET) (Destination) -GPWRDM(MARUTA)1304(1001GK1000CF00154505)FROM MAGALIESBURG TOWNSHIP FOURWAY STOP ON SCHOEMAN AND RELEBOGILE STREETS, LOAD, PROCEED STRAIGHT INTO SCHOEMAN STREET, TURN LEFT INTO R509, PROCEED TO MAGALIESBURG MAIN TAXI RANK DROP OFF AND LOAD, PROCEED BACK INTO R509, PROCEED TO R24, PROCEED TO ORIENT HILLS DROP OFF AND LOAD, PROCEED TO TARALTON DROP OFF ONLY, PROCEED TO WATERVAL DROP OFF ONLY, PROCEED AND TURN RIGHT INTO LUIPAARD STREET AND TURN RIGHT INTO KRUGERSDORP MAIN TAXI RANK ON LUIPAARD STREET, DROP OFF AND LOAD. RETURN BACK ON SAME ROUTE TO MAGALIESBURG FOURWAY STOP ON SCHOEMAN AND RELEBOGILE

STREET

- 7.1.1.3. MAGALIESBURG MAIN TAXI RANK (Origin), Swartruggens (Swartruggens) (Destination) -GPWWRDM(MARUTA)1301(1001GK62014J10163960)FROM MAGALIESBURG TAXI RANK LOAD, TURN LEFT INTO FIRST STREET, TURN LEFT INTO R24, TURN LEFT R509, PROCEED STRAIGHT INTO BOONS DROP OFF AND LOAD, ALONG THE ROUTE, PROCEED STRAIGHT INTO DERBY, DROP OF AND LOAD, PROCED STRAIGHT INTO KOSTER, DROP OFF AND LOAD, TURN RIGHT INTO GERMISON STREET IN KOSTER, TURN LEFT INTO N4, PROCEED STRAIGHT INTO SWARTRUGGENS, TURN RIGHT INTO SWARTRUGGENS TAXI RANK DROP OFF AND LOAD AND RETURN BACK SAME ROUTE TO MAGALIESBURG MAIN TAXI RANK.
- 7.1.1.4. MAGALIESBURG MAIN TAXI RANK (Origin), Rustenburg Taxi Rank(Rustenburg) (Destination) -GPWRDM(MARUTA)1302(1001GK6000YJ10163962)FROM MAGALIESBURG TAXI RANK LOAD, TURN LEFT TO FIRST STREET, TURN LEFT INTO R509, TURN RIGHT INTO R24,PROCEED STRAIGHT INTO MANHARAAND DROP OFF AND LOAD,TURN LEFT INTO VAN STADEN IN RUSTENBURG,TURN RIGHT INTO THABO MBEKI STREET,TURN RIGHT INTO RUSTENBURG TAXI RANK DROP OFF AND LOAD. RETURN ROUTE:FROM THE RANK TURN LEFT INTO R560,DOORNSRUIT,PROCEED STRAIGHT TO HEKPOORT,PROCEED AND TURN RIGHT INTO R563,TURN RIGHT INTO WATERVAL BEKKERSKOOL, TURN LEFT INTO R24,TURN LEFT INTO R509,TURN RIGHT INTO FIRST STREET,INTO MAGALIESBURG TAXI RANK.

1) AOGPGP0121417 9	2) G.C SESINYI 7104035563082	,	D, LERATONG, WEST RAND, 2004 IGERSDORP TAXI ASSOCIATION
 4) not available 6) 	New OL	5) 1 x 15 (Seating) Gazette Number:	GPGWR274(NEW APPLICATIONS) (03 Apr 2017)

- 7.1.) Proposed List of Routes
- 7.1.1.) Minibus taxi-type service
- 7.1.1.1. Kagiso Main Taxi Rank (Kagiso) (Origin), Witpoortjie Shopping Center Temporary allocated Taxi Rank (Destination) -GPWRDMGKTA0402(1000CB1001F500050147)FROM KAGISO MAIN TAXI RANK, LOAD, TURN RIGHT INTO SEBENZISA DRIVE, TURN LEFT INTO GEBA STREET, TURN RIGHT INTO ADCOCK STREET, TURN RIGHT INTO SHANON STREET, TURN LEFT INTO BELL STREET, PROCEED AND TURN RIGHT INTO DUBLIN STREET, PROCEED AND TURN RIGHT INTO OLIVER STREET, TURN RIGHT INTO WITPOORTJIE SHOPPING CENTER TEMPORARY ALLOCATED TAXI RANK. DROP OFF AND LOAD AND RETURN BACK USING SAME ROUTE.
- 7.1.1.2. Kagiso Main Taxi Rank (Kagiso) (Origin), Vlakfontein Temporary Allocated Taxi Rank (Destination) -GPWRDMGKTA0401(1000CB1001F310050148)FROM KAGISO MAIN TAXI RANK, LOAD, TURN RIGHT INTO SEBENZISA DRIVE, TURN LEFT INTO GEBA STREET, PROCEED AND TURN RIGHT INTO JACOB STREET, TURN RIGHT INTO ADCOCK STREET, PROCEED INTO IMPALA ROAD, PROCEED TO VLAKFONTEIN TEMPORARY ALLOCATED TAXI RANK, DROP OFF AND LOAD AND RETURN USING SAME ROUTE
- 7.1.1.3. KAGISO EXT 8 TEMPORARY ALLOCATED TAXI RANK (OTLEGA STREET) (Origin), Leratong Hospital Main Taxi Rank (Destination) - GPWRDMGKTA0422(1001FG1000CO00050149)FROM KAGISO EXT 8 TEMPORARY ALLOCATED TAXI RANK, LOAD, PROCEED INTO OTLEGA STREET, TURN LEFT INTO GEBA STREET, TURN RIGHT INTO JACOB STREET, TURN RIGHT INTO ADCOCK STREET, TURN RIGHT INTO LERATONG HOSPITAL MAIN TAXI RANK, DROP OFF AND LOAD.RETURN USING THE SAME ROUTE
- 7.1.1.4. KAGISO MAIN TAXI RANK (SONOP GARAGE) (Origin), Kagiso Ext 12 Main Taxi Rank (Destination) -GPWRDMGKTA0411(1001F91001FC00050146)FROM KAGISO SONOP MAIN RANK, LOAD TURN RIGHT INTO SEBENZISA STREET, TURN RIGHT TO GEBA STREET, PROCEED PASS MAIN REEF ROAD UNTIL KAGISO EXT 12 MAIN TAXI RANK, DROP OFF AND PICK UP, TURN LEFT INTO SANPIPER STREET, PROCEED TO SWANNEVILLE AND DROP OFF ALONG THE ROUTE. RETURN TO KAGISO SONOP ON THE SAME ROUTE
- 7.1.1.5. KAGISO MAIN TAXI RANK (SONOP GARAGE) (Origin), KRUGERSDORP MAIN TAXI RANK (Pretoria Street) (Destination) - GPWRDMGKTA0409(1001F91000CD00050142)FROM KAGISO SONOP MAIN TAXI RANK, LOAD, TURN RIGHT INTO KAGISO AVENUE, PROCEED TO KAGISO 1, TURN RIGHT INTO DASTILE STREET, PROCEED AND TURN LEFT INTO AINSLIE AVENUE, PROCEED AND TURN LEFT INTO MACLEAN STREET, PROCEED AND TURN RIGHT INTO TUDOR ROAD, PROCEED AND TURN LEFT INTO STATION ROAD, PROCEED AND TURN LEFT INTO WINSOR ROAD, PROCEED AND TURN RIGHT INTO R28 PAARDEKRAAL ROAD, TURN LEFT INTO COMMISSIONER STREET, TURN RIGHT INTO FOUNTAIN STREET, PROCEED AND TURN RIGHT INTO PRETORIA STREET, PROCEED AND ENTER THE KRUGERSDORP PRETORIA STREET MAIN TAXI RANK, DROP OF AND LOAD.

ALTERNATIVE ROUTE:

FROM CNR SEBENZISA AND KAGISO DRIVE MINI RANK, TURN LEFT INTO SEBENZISA DRIVE, PROCEED AND PASS KAGISO AVENUE, PROCEED AND TURN LEFT INTO MOOROSI STREET, PROCEED AND TURN LEFT INTO THEMBA DRIVE, PROCEED AND TURN LEFT INTO KAGISO AVENUE, PROCEED AND TURN LEFT INTO OTLEGA

DRIVE, PROCEED AND TURN RIGHT INTO K13, PROCEED INTO PAARDEKRAAL DRIVE R28, PROCEED AND TURN LEFT INTO LUIPAARD STREET, PROCEED AND TURN RIGHT INTO MARKET STREET, PROCEED AND TURN LEFT INTO COMMISSIONER STREET, PROCEED AND TURN RIGHT INTO FOUNTAIN STREET, PROCEED AND TURN RIGHT INTO PRETORIA STREET, PROCEED AND ENTER THE KRUGERSDORP PRETORIA STREET MAIN TAXI RANK. RETURN USING SAME ROUTES

- 7.1.1.6. KAGISO MAIN TAXI RANK (SONOP GARAGE) (Origin), LUIPAARDSVLEI STATION MAIN TAXI RANK (Destination) -GPWRDMGKTA0408(1001F91000CV00050143)FROM KAGISO SONOP MAIN TAXI RANK, LOAD, TURN RIGHT INTO KAGISO AVENUE, PROCEED TO KAGISO 1, TURN RIGHT INTO DASTILE STREET, PROCEED AND TURN RIGHT INTO INTO AINSLIE AVENUE, PROCEED AND TURN LEFT INTO MACLEAN STREET, PROCEED AND TURN RIGHT INTO TUDOR ROAD, PROCEED AND TURN LEFT INTO STATION ROAD, PROCEED AND TURN RIGHT INTO WINSOR ROAD, PROCEED AND TURN LEFT MAIN REEF ROAD, PROCEED AND TURN RIGHT INTO BARRAT ROAD, PROCEED AND TURN RIGHT INTO THE LUIPAARDSVLEI STATION MAIN TAXI RANK, DROP OFF AND LOAD. RETURN THE SAME ROUTE DROP OFF AND PICK UP ALONG THE ROUTE.
- 7.1.1.7. KAGISO MAIN TAXI RANK (SONOP GARAGE) (Origin), Monument Shopping Center Taxi Rank (Krugersdorp) (Destination) - GPWRDMGKTA0405(1001F91000CW00050144)FROM KAGISO SONOP MAIN TAXI RANK, LOAD, TURN RIGHT INTO KAGISO AVENUE, PROCEED TO KAGISO 1, TURN RIGHT INTO DASTILE STREET, PROCEED AND TURN LEFT INTO AINSLIE AVE, PROCEED AND TURN LEFT INTO MACLEAN STREET, PROCEED AND TURN RIGHT INTO TUDOR ROAD, PROCEED AND TURN LEFT INTO STATION ROAD, PROCEED AND TURN RIGHT INTO WINSOR ROAD, PROCEED AND TURN LEFT MAIN REEF ROAD, PROCEED AND TURN RIGHT INTO WINSOR ROAD, DROCEED AND TURN LEFT MAIN REEF ROAD, PROCEED AND TURN RIGHT INTO BARRAT ROAD, TURN LEFT RESNICK STREET, PROCEED AND TURN LEFT INTO VOORTREKKER ROAD, PROCEED AND TURN RIGHT INTO ATHOS CENTER TEMPORARY ALLOCATED TAXI RANK DROP OFF AND LOAD AND RETURN BACK USING SAME ROUTE.
- 7.1.1.8. KAGISO MAIN TAXI RANK (SONOP GARAGE) (Origin), Westgate Main Taxi Rank (Roodepoort) (Destination) -GPWRDMGKTA0406(1001F91001F810050145)FROM KAGISO SONOP MAIN TAXI RANK, LOAD, TURN RIGHT INTO KAGISO AVENUE, PROCEED INTO TUDOR ROAD, PROCEED AND TURN LEFT INTO STATION STREET, TURN LEFT INTO WINDSOR ROAD, AND TURN LEFT INTO LUIPAARD ROAD, PROCEED AND TURN RIGHT INTO BARRAT ROAD, TURN RIGHT INTO ONTDEKKERS ROAD, PROCEED AND TURN RIGHT INTO BOONEY-DOONE STREET, TURN RIGHT INTO WEST GATE SHOPPING CENTRE MAIN TAXI RANK. DROP OFF AND LOAD.RETURN BACK USING SAME ROUTE DROP OFF AND LOAD AT WILRO GATE AND PRINCESS CROSSING ON FORWARD AND RETURN TRIPS.
- 7.1.1.9. Kagiso Ext 12 Main Taxi Rank (Origin), Leratong Hospital Main Taxi Rank (Destination) -GPWRDMGKTA0418(1001FC1000CO00050130)FROM KAGISO EXT 12 MAIN TAXI RANK, LOAD, TURN RIGHT INTO GEBA STREET, PROCEED AND TURN RIGHT INTO MAIN REEF ROAD, PROCEED AND TURN LEFT INTO ADCOCK STREET, TURN LEFT INTO THE LERATONG HOSPITAL MAIN TAXI RANK, DROP OFF AND LOAD.RETURN BACK USING SAME ROUTE
- 7.1.1.1 Kagiso Ext 12 Main Taxi Rank (Origin), CHAMDOR PILLANS STREET DROP OFF AND PICK UP POINT (Destination) -GPWRDMGKTA0419(1001FC1001FE00050131)FROM KAGISO EXT 12 MAIN TAXI RANK, LOAD, TURN RIGHT INTO GEBA STREET, TURN LEFT INTO JACOB STREET, PROCEED AND TURN RIGHT INTO FRANSEN STREET, TURN LEFT INTO MCLEAN STREET AND TURN LEFT INTO PILLANS STREET, DROP OFF AND LOAD, PROCEED AND TURN LEFT INTO JACOB STREET, TURN RIGHT INTO GEBA AND PROCEED TO KAGISO EXT 12 MAIN TAXI RANK.
- 7.1.1.1 KAGISO EXT 12, 13, 14 MAIN TAXI RANK AT GEBA STREET (Origin), Monument Shopping Center Taxi Rank (Krugersdorp) (Destination) - GPWRDMGKTA0417(1001FF1000CW00050132)FROM KAGISO EXT 12, 13, 14 MAIN TAXI RANK AT GEBA STREET, LOAD, TURN RIGHT INTO GEBA STREET, TURN LEFT INTO JACOB STREET, AND TURN RIGHT FRASEN STREET, TURN RIGHT INTO MCLEAN, TURN LEFT INTO ADCOCK STREET, PROCEED PASS MAIN STREET, TURN RIGHT INTO BARRAT STREET, TURN LEFT INTO VOORTREKKER ROAD, PROCEED AND TURN RIGHT INTO MONUMENT SHOPPING COMPLEX MAIN TAXI RANK, DROP OFF AND LOAD, RETURN USING THE SAME ROUTE BACK TO KAGISO EXT 12, 13 AND 14 TAXI RANK AT GEBA STREET.
- 7.1.1.1 KAGISO EXT 6 TEMPORARY ALLOCATED TAXI RANK (BOMENO STREET) (Origin), LERATONG HOSPITAL MAIN TAXI RANK (Destination) - GPWRDMGKTA0421(1001FH1001FB00050133)FROM KAGISO EXT 6 TEMPORARY ALLOCATED TAXI RANK, LOAD, PROCEED INTO BOMENO STREET, TURN LEFT INTO UTHWANONG STREET, PROCEED AND TURN RIGHT INTO GEBA STREET, TURN LEFT INTO MAIN REEF ROAD, TURN LEFT INTO ADCOCK STREET, PROCEED AND TURN LEFT INTO LERATONG HOSPITAL MAIN TAXI RANK, DROP OFF AND LOAD.RETURN USING SAME ROUTE.
- 7.1.1.1 Kagiso Ext 12 Main Taxi Rank (Origin), LUIPAARDSVLEI STATION MAIN TAXI RANK (Destination) -GPWRDMGKTA0416(1001FC1000CV00050134)FROM KAGISO EXT.12 MAIN TAXI RANK, LOAD, TURN RIGHT INTO GEBA STREET, PROCEED AND TURN LEFT INTO JACOB STREET, PROCEED AND TURN RIGHT INTO FRANSEN STREET, PROCEED AND TURN RIGHT INTO MACLEAN STREET, PROCEED AND TURN LEFT INTO ADCOCK

STREET, PROCEED PASS MAIN REEF ROAD, TURN LEFT INTO BARRAT ROAD, TURN LEFT INTO THE LUIPAARDSVLEI STATION MAIN TAXI RANK, DROP OFF AND LOAD. RETURN USING THE SAME ROUTE BACK TO KAGISO MAIN TAXI RANK

- 7.1.1.1 Kagiso Main Taxi Rank (Kagiso) (Origin), Leratong Hospital Main Taxi Rank (Destination) -GPWRDMGKTA0423(1000CB1000CO00050135)FROM KAGISO MAIN TAXI RANK, LOAD, TURN LEFT INTO KAGISO AVENUE, PROCEED TO KAGISO MALL, DROP OFF, TURN LEFT INTO MAIN REEF AND TURN LEFT NTO ADCOCK STREET, PROCEED AND TURN LEFT INTO LERATONG HOSPITAL MAIN TAXI RANK, DROP OFF AND LOAD. RETURN USING SAME ROUTE.
- 7.1.1.1 KAGISO MAIN TAXI RANK (SONOP GARAGE) (Origin), Johannesburg Temporary allocated Taxi Rank (C/o Plein and King George Street) (Destination) - GPWRDMGKTA0404(1001F91001F710050136)FROM KAGISO MAIN TAXI RANK, LOAD, TURN RIGHT INTO KAGISO AVENUE, PROCEED AND JOIN TUDOR ROAD. TURN LEFT INTO STATION STREET AND TURN RIGHT INTO WINDSOR ROAD, PROCEED AND TURN LEFT INTO LUIPAARD STREET, TURN RIGHT INTO BARRAT ROAD, PROCEED INTO ONTDEKKERS ROAD, PROCEED INTO SMITH STREET, TURN RIGHT INTO KING GEORGE STREET, TURN RIGHT INTO NOORD STREET, DROP OFF AND LOAD.
- 7.1.1.1 Kagiso Main Taxi Rank (Kagiso) (Origin), Chamdor Industrial area (* Round route back to origin) (Destination) -GPWRDMGKTA0403(1000CB1001F600050137)FROM KAGISO MAIN TAXI RANK, LOAD, TURN RIGHT INTO KAGISO AVENUE, TURN RIGHT INTO JACOB STREET, PROCEED AND TURN LEFT INTO FRANSEN STREET, PROCEED AND TURN RIGHT INTO MACLEAN STREET, TURN RIGHT INTO ADCOCK STREET IN CHAMDOR, DROP OFF AND LOAD, TURN BACK AND RETURN BACK USING SAME ROUTE TO KAGISO MAIN TAXI RANK.
- 7.1.1.1 Leratong Hospital Main Taxi Rank (Origin), WITPOORTJIE SHOPPING CENTER MAIN TAXI RANK (Destination) -GPWRDMGKTA0420(1000CO1001FI00050138)FROM LERATONG HOSPITAL MAIN TAXI RANK, LOAD, TURN LEFT INTO ADCOCK STREET, TURN RIGHT INTO SHANNON STREET, TURN LEFT INTO BELL STREET, TURN RIGHT INTO DUBLIN STREET AND TURN RIGHT INTO OLIVER STREET, PROCEED UNTIL PICK N' PAY SHOPPING CENTRE, DROP OFF AND LOAD. RETURN BACK USING SAME ROUTE
- 7.1.1.1 Leratong Hospital Main Taxi Rank (Origin), CHAMDOR DROP OFF AND PICK UP POINT AT FRANSEN STREET (Destination) - GPWRDMGKTA0412(1000CO1001FD00050139)FROM LERATONG HOSPITAL MAIN TAXI RANK, LOAD, TURN LEFT INTO ADCOCK STREET, TURN LEFT INTO MCLEAN STREET, PROCEED AND TURN LEFT INTO FRANSEN STREET, TURN LEFT INTO JACOB STREET AND TURN RIGHT INTO ADCOCK AVENUE, PROCEED AND TURN RIGHT INTO LERATONG HOSPITAL MAIN TAXI RANK.DROP OFF AND PICK UP ALONG THE ROUTE
- 7.1.1.1 KAGISO MAIN TAXI RANK (SONOP GARAGE) (Origin), LERATONG HOSPITAL MAIN TAXI RANK (Destination) -GPWRDMGKTA0410(1001F91001FB00050140)FROM KAGISO SONOP MAIN TAXI RANK, LOAD, TURN RIGHT INTO SEBENZISA STREET, TURN LEFT INTO MOOROSI, TURN LEFT INTO THEMBA STREET, AND TURN LEFT INTO KAGISO AVENUE, AND TURN RIGHT INTO SEBENZISA STREET, AND TURN LEFT INTO GEBA STREET, AND TURN RIGHT INTO JACOB STREET, AND TURN RIGHT INTO ADCOCK STREET, AND ENTER THE LERATONG HOSPITAL MAIN TAXI RANK, DROP OFF AND LOAD AND RETURN USING SAME ROUTE.
- 7.1.1.2 KAGISO MAIN TAXI RANK (SONOP GARAGE) (Origin), PRETORIA STATION MAIN TAXI RANK (BOSMAN STREET) (Destination) - GPWRDMGKTA0407(1001F91001FJ10050141)FROM KAGISO SONOP MAIN TAXI RANK, LOAD, TURN RIGHT INTO KAGISO AVENUE, TURN LEFT INTO STATION ROAD, TURN LEFT INTO WINDSOR STREET, TURN RIGHT INTO PARDEKRAAL ROAD, TURN LEFT INTO LUIPAARD STREET, TURN RIGHT INTO MARKET, PROCEED INTO R28, PROCEED AND JOIN N14, PROCEED UNTIL YOU ENTER BEN SCHOEMAN ROAD, PROCEED AND ENTER PRETORIA AT C-MAXIMUM PRISON ON POTGIETER STREET, TURN RIGHT INTO JACOB MAREE STREET, PROCEED AND ENTER BOSMAN STREET MAIN TAXI RANK, DROP OFF AND LOAD,

ALTENATIVELY,

FROM POTGIETER STREET, TURN LEFT INTO PROES STREET, TURN LEFT INTO JERUSALEM STREET AND PROCEED TO MARABASTAD TAXI RANK, OFFLOAD ONLY AND RETURN BACK TO BOSMAN STATION MAIN TAXI RANK.RETURN BACK THE SAME ROUTE TO KAGISO SONOP MAIN TAXI RANK

0

4) not available New OL

6)

 3) 8472 MOKATE STREET, KAGISO, WESTRAND, 1754 GREATER KRUGERSDORP TAXI ASSOCIATION
 5) 1 x 15 (Seating)
 Gazette Number: GPGWR274(NEW APPLICATIONS) (03 Apr 2017)

7.1.) Proposed List of Routes

7.1.1.) Minibus taxi-type service

7.1.1.1. KAGISO MAIN TAXI RANK (SONOP GARAGE) (Origin), PRETORIA STATION MAIN TAXI RANK (BOSMAN STREET) (Destination) - GPWRDMGKTA0407(1001F91001FJ10050141)FROM KAGISO SONOP MAIN TAXI RANK, LOAD,

TURN RIGHT INTO KAGISO AVENUE, TURN LEFT INTO STATION ROAD, TURN LEFT INTO WINDSOR STREET, TURN RIGHT INTO PARDEKRAAL ROAD, TURN LEFT INTO LUIPAARD STREET, TURN RIGHT INTO MARKET, PROCEED INTO R28, PROCEED AND JOIN N14, PROCEED UNTIL YOU ENTER BEN SCHOEMAN ROAD, PROCEED AND ENTER PRETORIA AT C-MAXIMUM PRISON ON POTGIETER STREET, TURN RIGHT INTO JACOB MAREE STREET, PROCEED AND ENTER BOSMAN STREET MAIN TAXI RANK, DROP OFF AND LOAD,

ALTENATIVELY,

FROM POTGIETER STREET, TURN LEFT INTO PROES STREET, TURN LEFT INTO JERUSALEM STREET AND PROCEED TO MARABASTAD TAXI RANK, OFFLOAD ONLY AND RETURN BACK TO BOSMAN STATION MAIN TAXI RANK.RETURN BACK THE SAME ROUTE TO KAGISO SONOP MAIN TAXI RANK

7.1.1.2. KAGISO MAIN TAXI RANK (SONOP GARAGE) (Origin), KRUGERSDORP MAIN TAXI RANK (Pretoria Street) (Destination) - GPWRDMGKTA0409(1001F91000CD00050142)FROM KAGISO SONOP MAIN TAXI RANK, LOAD, TURN RIGHT INTO KAGISO AVENUE, PROCEED TO KAGISO 1, TURN RIGHT INTO DASTILE STREET, PROCEED AND TURN LEFT INTO AINSLIE AVENUE, PROCEED AND TURN LEFT INTO MACLEAN STREET, PROCEED AND TURN RIGHT INTO TUDOR ROAD, PROCEED AND TURN LEFT INTO STATION ROAD, PROCEED AND TURN LEFT INTO WINSOR ROAD, PROCEED AND TURN RIGHT INTO R28 PAARDEKRAAL ROAD, TURN LEFT INTO COMMISSIONER STREET, TURN RIGHT INTO FOUNTAIN STREET, PROCEED AND TURN RIGHT INTO PRETORIA STREET, PROCEED AND ENTER THE KRUGERSDORP PRETORIA STREET MAIN TAXI RANK, DROP OF AND LOAD.

ALTERNATIVE ROUTE:

FROM CNR SEBENZISA AND KAGISO DRIVE MINI RANK, TURN LEFT INTO SEBENZISA DRIVE, PROCEED AND PASS KAGISO AVENUE, PROCEED AND TURN LEFT INTO MOOROSI STREET, PROCEED AND TURN LEFT INTO THEMBA DRIVE, PROCEED AND TURN LEFT INTO KAGISO AVENUE, PROCEED AND TURN LEFT INTO OTLEGA DRIVE, PROCEED AND TURN RIGHT INTO K13, PROCEED INTO PAARDEKRAAL DRIVE R28, PROCEED AND TURN LEFT INTO K13, PROCEED AND TURN RIGHT INTO BARDEKRAAL DRIVE R28, PROCEED AND TURN LEFT INTO K13, PROCEED AND TURN RIGHT INTO MARKET STREET, PROCEED AND TURN LEFT INTO COMMISSIONER STREET, PROCEED AND TURN RIGHT INTO FOUNTAIN STREET, PROCEED AND TURN RIGHT INTO FOUNTAIN STREET, PROCEED AND TURN RIGHT INTO FOUNTAIN STREET, PROCEED AND TURN RIGHT INTO PRETORIA STREET, PROCEED AND ENTER THE KRUGERSDORP PRETORIA STREET MAIN TAXI RANK. RETURN USING SAME ROUTES

- 7.1.1.3. Kagiso Ext 12 Main Taxi Rank (Origin), Leratong Hospital Main Taxi Rank (Destination) -GPWRDMGKTA0418(1001FC1000CO00050130)FROM KAGISO EXT 12 MAIN TAXI RANK, LOAD, TURN RIGHT INTO GEBA STREET, PROCEED AND TURN RIGHT INTO MAIN REEF ROAD, PROCEED AND TURN LEFT INTO ADCOCK STREET, TURN LEFT INTO THE LERATONG HOSPITAL MAIN TAXI RANK, DROP OFF AND LOAD.RETURN BACK USING SAME ROUTE
- 7.1.1.4. Kagiso Ext 12 Main Taxi Rank (Origin), CHAMDOR PILLANS STREET DROP OFF AND PICK UP POINT (Destination) -GPWRDMGKTA0419(1001FC1001FE00050131)FROM KAGISO EXT 12 MAIN TAXI RANK, LOAD, TURN RIGHT INTO GEBA STREET, TURN LEFT INTO JACOB STREET, PROCEED AND TURN RIGHT INTO FRANSEN STREET, TURN LEFT INTO MCLEAN STREET AND TURN LEFT INTO PILLANS STREET, DROP OFF AND LOAD, PROCEED AND TURN LEFT INTO JACOB STREET, TURN RIGHT INTO GEBA AND PROCEED TO KAGISO EXT 12 MAIN TAXI RANK.
- 7.1.1.5. KAGISO EXT 12, 13, 14 MAIN TAXI RANK AT GEBA STREET (Origin), Monument Shopping Center Taxi Rank (Krugersdorp) (Destination) - GPWRDMGKTA0417(1001FF1000CW00050132)FROM KAGISO EXT 12, 13, 14 MAIN TAXI RANK AT GEBA STREET, LOAD, TURN RIGHT INTO GEBA STREET, TURN LEFT INTO JACOB STREET, AND TURN RIGHT FRASEN STREET, TURN RIGHT INTO MCLEAN, TURN LEFT INTO ADCOCK STREET, PROCEED PASS MAIN STREET, TURN RIGHT INTO BARRAT STREET, TURN LEFT INTO VOORTREKKER ROAD, PROCEED AND TURN RIGHT INTO MONUMENT SHOPPING COMPLEX MAIN TAXI RANK, DROP OFF AND LOAD, RETURN USING THE SAME ROUTE BACK TO KAGISO EXT 12, 13 AND 14 TAXI RANK AT GEBA STREET.
- 7.1.1.6. KAGISO EXT 6 TEMPORARY ALLOCATED TAXI RANK (BOMENO STREET) (Origin), LERATONG HOSPITAL MAIN TAXI RANK (Destination) - GPWRDMGKTA0421(1001FH1001FB00050133)FROM KAGISO EXT 6 TEMPORARY ALLOCATED TAXI RANK, LOAD, PROCEED INTO BOMENO STREET, TURN LEFT INTO UTHWANONG STREET, PROCEED AND TURN RIGHT INTO GEBA STREET, TURN LEFT INTO MAIN REEF ROAD, TURN LEFT INTO ADCOCK STREET, PROCEED AND TURN LEFT INTO LERATONG HOSPITAL MAIN TAXI RANK, DROP OFF AND LOAD.RETURN USING SAME ROUTE.
- 7.1.1.7. Kagiso Ext 12 Main Taxi Rank (Origin), LUIPAARDSVLEI STATION MAIN TAXI RANK (Destination) -GPWRDMGKTA0416(1001FC1000CV00050134)FROM KAGISO EXT.12 MAIN TAXI RANK, LOAD, TURN RIGHT INTO GEBA STREET, PROCEED AND TURN LEFT INTO JACOB STREET, PROCEED AND TURN RIGHT INTO FRANSEN STREET, PROCEED AND TURN RIGHT INTO MACLEAN STREET, PROCEED AND TURN LEFT INTO ADCOCK STREET, PROCEED PASS MAIN REEF ROAD, TURN LEFT INTO BARRAT ROAD, TURN LEFT INTO THE LUIPAARDSVLEI STATION MAIN TAXI RANK, DROP OFF AND LOAD. RETURN USING THE SAME ROUTE BACK TO KAGISO MAIN TAXI RANK

- 7.1.1.8. Kagiso Main Taxi Rank (Kagiso) (Origin), Leratong Hospital Main Taxi Rank (Destination) -GPWRDMGKTA0423(1000CB1000CO00050135)FROM KAGISO MAIN TAXI RANK, LOAD, TURN LEFT INTO KAGISO AVENUE, PROCEED TO KAGISO MALL, DROP OFF, TURN LEFT INTO MAIN REEF AND TURN LEFT NTO ADCOCK STREET, PROCEED AND TURN LEFT INTO LERATONG HOSPITAL MAIN TAXI RANK, DROP OFF AND LOAD. RETURN USING SAME ROUTE.
- 7.1.1.9. KAGISO MAIN TAXI RANK (SONOP GARAGE) (Origin), Johannesburg Temporary allocated Taxi Rank (C/o Plein and King George Street) (Destination) - GPWRDMGKTA0404(1001F91001F710050136)FROM KAGISO MAIN TAXI RANK, LOAD, TURN RIGHT INTO KAGISO AVENUE, PROCEED AND JOIN TUDOR ROAD. TURN LEFT INTO STATION STREET AND TURN RIGHT INTO WINDSOR ROAD, PROCEED AND TURN LEFT INTO LUIPAARD STREET, TURN RIGHT INTO BARRAT ROAD, PROCEED INTO ONTDEKKERS ROAD, PROCEED INTO SMITH STREET, TURN RIGHT INTO KING GEORGE STREET, TURN RIGHT INTO NOORD STREET, DROP OFF AND LOAD.
- 7.1.1.1 Kagiso Main Taxi Rank (Kagiso) (Origin), Chamdor Industrial area (* Round route back to origin) (Destination) -GPWRDMGKTA0403(1000CB1001F600050137)FROM KAGISO MAIN TAXI RANK, LOAD, TURN RIGHT INTO KAGISO AVENUE, TURN RIGHT INTO JACOB STREET, PROCEED AND TURN LEFT INTO FRANSEN STREET, PROCEED AND TURN RIGHT INTO MACLEAN STREET, TURN RIGHT INTO ADCOCK STREET IN CHAMDOR, DROP OFF AND LOAD, TURN BACK AND RETURN BACK USING SAME ROUTE TO KAGISO MAIN TAXI RANK.
- 7.1.1.1 Leratong Hospital Main Taxi Rank (Origin), WITPOORTJIE SHOPPING CENTER MAIN TAXI RANK (Destination) -GPWRDMGKTA0420(1000CO1001FI00050138)FROM LERATONG HOSPITAL MAIN TAXI RANK, LOAD, TURN LEFT INTO ADCOCK STREET, TURN RIGHT INTO SHANNON STREET, TURN LEFT INTO BELL STREET, TURN RIGHT INTO DUBLIN STREET AND TURN RIGHT INTO OLIVER STREET, PROCEED UNTIL PICK N' PAY SHOPPING CENTRE, DROP OFF AND LOAD. RETURN BACK USING SAME ROUTE
- 7.1.1.1 Leratong Hospital Main Taxi Rank (Origin), CHAMDOR DROP OFF AND PICK UP POINT AT FRANSEN STREET (Destination) - GPWRDMGKTA0412(1000CO1001FD00050139)FROM LERATONG HOSPITAL MAIN TAXI RANK, LOAD, TURN LEFT INTO ADCOCK STREET, TURN LEFT INTO MCLEAN STREET, PROCEED AND TURN LEFT INTO FRANSEN STREET, TURN LEFT INTO JACOB STREET AND TURN RIGHT INTO ADCOCK AVENUE, PROCEED AND TURN RIGHT INTO LERATONG HOSPITAL MAIN TAXI RANK.DROP OFF AND PICK UP ALONG THE ROUTE
- 7.1.1.1 KAGISO MAIN TAXI RANK (SONOP GARAGE) (Origin), LERATONG HOSPITAL MAIN TAXI RANK (Destination) -GPWRDMGKTA0410(1001F91001FB00050140)FROM KAGISO SONOP MAIN TAXI RANK, LOAD, TURN RIGHT INTO SEBENZISA STREET, TURN LEFT INTO MOOROSI, TURN LEFT INTO THEMBA STREET, AND TURN LEFT INTO KAGISO AVENUE, AND TURN RIGHT INTO SEBENZISA STREET, AND TURN LEFT INTO GEBA STREET, AND TURN RIGHT INTO JACOB STREET, AND TURN RIGHT INTO ADCOCK STREET, AND ENTER THE LERATONG HOSPITAL MAIN TAXI RANK, DROP OFF AND LOAD AND RETURN USING SAME ROUTE.
- 7.1.1.1 KAGISO MAIN TAXI RANK (SONOP GARAGE) (Origin), Westgate Main Taxi Rank (Roodepoort) (Destination) -GPWRDMGKTA0406(1001F91001F810050145)FROM KAGISO SONOP MAIN TAXI RANK, LOAD, TURN RIGHT INTO KAGISO AVENUE, PROCEED INTO TUDOR ROAD, PROCEED AND TURN LEFT INTO STATION STREET, TURN LEFT INTO WINDSOR ROAD, AND TURN LEFT INTO LUIPAARD ROAD, PROCEED AND TURN RIGHT INTO BARRAT ROAD, TURN RIGHT INTO ONTDEKKERS ROAD, PROCEED AND TURN RIGHT INTO BOONEY-DOONE STREET, TURN RIGHT INTO WEST GATE SHOPPING CENTRE MAIN TAXI RANK. DROP OFF AND LOAD.RETURN BACK USING SAME ROUTE DROP OFF AND LOAD AT WILRO GATE AND PRINCESS CROSSING ON FORWARD AND RETURN TRIPS.
- 7.1.1.1 KAGISO MAIN TAXI RANK (SONOP GARAGE) (Origin), Kagiso Ext 12 Main Taxi Rank (Destination) -GPWRDMGKTA0411(1001F91001FC00050146)FROM KAGISO SONOP MAIN RANK, LOAD TURN RIGHT INTO SEBENZISA STREET, TURN RIGHT TO GEBA STREET, PROCEED PASS MAIN REEF ROAD UNTIL KAGISO EXT 12 MAIN TAXI RANK, DROP OFF AND PICK UP, TURN LEFT INTO SANPIPER STREET, PROCEED TO SWANNEVILLE AND DROP OFF ALONG THE ROUTE. RETURN TO KAGISO SONOP ON THE SAME ROUTE
- 7.1.1.1 KAGISO MAIN TAXI RANK (SONOP GARAGE) (Origin), LUIPAARDSVLEI STATION MAIN TAXI RANK (Destination) -GPWRDMGKTA0408(1001F91000CV00050143)FROM KAGISO SONOP MAIN TAXI RANK, LOAD, TURN RIGHT INTO KAGISO AVENUE, PROCEED TO KAGISO 1, TURN RIGHT INTO DASTILE STREET, PROCEED AND TURN RIGHT INTO INTO AINSLIE AVENUE, PROCEED AND TURN LEFT INTO MACLEAN STREET, PROCEED AND TURN RIGHT INTO TUDOR ROAD, PROCEED AND TURN LEFT INTO STATION ROAD, PROCEED AND TURN RIGHT INTO WINSOR ROAD, PROCEED AND TURN LEFT MAIN REEF ROAD, PROCEED AND TURN RIGHT INTO BARRAT ROAD, PROCEED AND TURN RIGHT INTO THE LUIPAARDSVLEI STATION MAIN TAXI RANK, DROP OFF AND LOAD. RETURN THE SAME ROUTE DROP OFF AND PICK UP ALONG THE ROUTE.
- 7.1.1.1 KAGISO MAIN TAXI RANK (SONOP GARAGE) (Origin), Monument Shopping Center Taxi Rank (Krugersdorp) (Destination) GPWRDMGKTA0405(1001F91000CW00050144)FROM KAGISO SONOP MAIN TAXI RANK, LOAD, TURN RIGHT INTO KAGISO AVENUE, PROCEED TO KAGISO 1, TURN RIGHT INTO DASTILE STREET, PROCEED AND TURN LEFT INTO MACLEAN STREET, PROCEED AND TURN RIGHT INTO TUDOR ROAD, PROCEED AND TURN LEFT INTO STATION ROAD, PROCEED AND TURN RIGHT INTO WINSOR ROAD, PROCEED AND TURN LEFT MAIN REEF ROAD, PROCEED AND TURN RIGHT INTO BARRAT ROAD, TURN LEFT RESNICK STREET, PROCEED AND TURN LEFT INTO VOORTREKKER ROAD, 6

This gazette is also available free online at www.gpwonline.co.za

PROCEED AND TURN RIGHT INTO ATHOS CENTER TEMPORARY ALLOCATED TAXI RANK DROP OFF AND LOAD AND RETURN BACK USING SAME ROUTE.

- 7.1.1.1 Kagiso Main Taxi Rank (Kagiso) (Origin), Witpoortjie Shopping Center Temporary allocated Taxi Rank (Destination) -GPWRDMGKTA0402(1000CB1001F500050147)FROM KAGISO MAIN TAXI RANK, LOAD, TURN RIGHT INTO SEBENZISA DRIVE, TURN LEFT INTO GEBA STREET, TURN RIGHT INTO ADCOCK STREET, TURN RIGHT INTO SHANON STREET, TURN LEFT INTO BELL STREET, PROCEED AND TURN RIGHT INTO DUBLIN STREET, PROCEED AND TURN RIGHT INTO OLIVER STREET, TURN RIGHT INTO WITPOORTJIE SHOPPING CENTER TEMPORARY ALLOCATED TAXI RANK. DROP OFF AND LOAD AND RETURN BACK USING SAME ROUTE.
- 7.1.1.1 Kagiso Main Taxi Rank (Kagiso) (Origin), Vlakfontein Temporary Allocated Taxi Rank (Destination) -GPWRDMGKTA0401(1000CB1001F310050148)FROM KAGISO MAIN TAXI RANK, LOAD, TURN RIGHT INTO SEBENZISA DRIVE, TURN LEFT INTO GEBA STREET, PROCEED AND TURN RIGHT INTO JACOB STREET, TURN RIGHT INTO ADCOCK STREET, PROCEED INTO IMPALA ROAD, PROCEED TO VLAKFONTEIN TEMPORARY ALLOCATED TAXI RANK, DROP OFF AND LOAD AND RETURN USING SAME ROUTE
- 7.1.1.2 KAGISO EXT 8 TEMPORARY ALLOCATED TAXI RANK (OTLEGA STREET) (Origin), Leratong Hospital Main Taxi Rank (Destination) - GPWRDMGKTA0422(1001FG1000CO00050149)FROM KAGISO EXT 8 TEMPORARY ALLOCATED TAXI RANK, LOAD, PROCEED INTO OTLEGA STREET, TURN LEFT INTO GEBA STREET, TURN RIGHT INTO JACOB STREET, TURN RIGHT INTO ADCOCK STREET, TURN RIGHT INTO LERATONG HOSPITAL MAIN TAXI RANK, DROP OFF AND LOAD.RETURN USING THE SAME ROUTE

5) 1 x 15 (Seating)

- 1) AOGPGP0121594 2) M SELANI 6402026722084 6
- 3) 3583 BUSHBUCK STREET, WEDELA, WESTRAND, 2499 CARLETONVILLE LOCAL AND LONG DISTANCE TAXI ASSOCIATION

Gazette Number: GPGWR274(NEW APPLICATIONS)

(03 Apr 2017)

4) not available New OL

6)

7.1.) Proposed List of Routes

7.1.1.) Minibus taxi-type service

- 7.1.1.1. CARLETONVILLE MAIN TAXI RANK (Origin), WESTERN DEEP MINE SHAFT 2,3,9 MINES (Destination) -GPWRDMCALLDTA0203(10000M1001IG00050843)CARLETONVILLE MAIN TAXI RANK, LOAD, TURN LEFT INTO OSMIUM STREET, TURN RIGHT INTO ANNAN ROAD, PROCEED TO CALTON JONES, OFFLOAD AND LOAD, PROCEED 007, OFFLOAD AND LOAD,PROCEED TO R500 TO LESLEY WILLIAM, OFFLOAD AND PICK UP, TURN RIGHT INTO WESTERN DEPP LEVEL BOOM GATE, PROCEED TO MINE SHAFTS 2,3,9 TAXI RANK, DROP OFF AND LOAD, RETURN THE SAME USING ROUTE
- 7.1.1.2. CARLETONVILLE MAIN TAXI RANK (Origin), ELANDSRAND MINE TEMPORARY TAXI RANK (Destination) -GPWRDMCALLDTA0222(10000M1001IH00050844)FROM CARLTONVILLE MAIN TAXI RANK, LOAD TURN RIGHT INTO OSMIUM STREET, TURN LEFT INTO RADIUM STREET, TURN RIGHT INTO KAOLIN STREET, ENTER DOLLOMITE STREET, PROCEED UNTIL T-JUNX, TURN RIGHT INTO POSCHEFSTROOM ROAD, PROCEED UNTILL BLYFOR MINE, PROCEED UNTIL ELANDRAND MINE BOOM GATE, PROCEED AND ENTER THE ELANDSRAND MINE TAXI RANK, DROP OFF AND LOAD, AND RETURN BACK THE SAME ROUTE.
- 7.1.1.3. KHUTSONG MAIN TAXI RANK (Origin), ELANDSRAND GOLD MINE TAXI RANK (Destination) -GPWRDMCALLDTA0223(1001II1001HC00050845)AFROM KHUTSONG TAXI RANK, LOAD, PROCEED STRAIGHT TO FOURWAY AND TURN LEFT INTO WONDERFONTEIN ROAD. AT THE T-JUNCTION, TURN RIGHT TO R500 ROAD, PROCEED OVER THE HIGH-WAY, PROCEED STRAIGHT TO ADA STREET, STRAIGHT TO CARBON STREET. AT THE ROBOT, TURN RIGHT TO ONYX DRIVE AND TURN LEFT INTO REDIUM STREET, AT T-JUNCTION, TURN RIGHT TO KAOLIN STREET, AT THE FOURWAY STOP TURN INTO DOLOMITE. PROCEED STRAIGHT TO T-JUNCTION, TURN RIGHT INTO POTCH & J-BURG ROAD, PROCEED AND TURN LEFT INTO BLYVOOR ROAD, PROCEED TO ELANDSRAND ROAD AND TURN LEFT TO ELANDSRAND GOLD MINE, DROP OFF AND LOAD, AND RETURN BACK SAME ROUTE TO KHUTSONG TAXI RANK.
- 7.1.1.4. CARLETONVILLE MAIN TAXI RANK (Origin), Matatiele Taxi Rank (Destination) -GPWRDM(CALLDTA)0202(10000M30012Z10124664)FROM CARLTONVILLE TAXI RANK LOAD,TURN RIGHT TO ANNAN ROAD AND PROCEED TO R500 PROCEED PASS FOCHVILLE, TURN LEFT TO SEBOKENG ROAD UNTIL T-JUNTION AND TURN RIGHT TO VANDEBIJL ROAD PROCEED TO FOUR WAY STOP AND TURN LEFT TO R54, PROCEED PASS VILIERS, TURN RIGHT TO N3, PROCEED PASS WADEN, HARRYSMITH, MOUNTROSE, ESCORT, MOOI RIVER TO HARWICK, TURN LEFT AT T- JUNTION ,TURN RIGHT TO R617, PASS BULWER, UNDERBURG,SWARTBERG TO KOKSTAD AND TURN RIGHT TO R56 PASS CERDAVIWME TO MATATIELE MAIN TAXI RANK OFF AND LOAD. RETURN THE SAME ROUTE TO CARLETONVILLE MAIN TAXI RANK.
- 7.1.1.5. CARLETONVILLE MAIN TAXI RANK (Origin), Butterworth AA (Mnquma Rural) (Destination) -GPWRDM(CALLDTA)0205(10000M3202OR10124665)FROM WEDELA MAIN TAXI RANK LOAD, THROUGH MPONENG MINE TURN LEFT INTO N12 PROCEED TURN RIGHT INTO R500 PASS FOCHVILLE TO PARYS TURN RIGHT INTO BREE STREET INTO R721 VREDEFORD R721 KROONSTAD TURN LEFT INTO N1 PASS VENTERSBURG PASS WINBURG PROCEED TO BLOEMFONTEIN TURN LEFT INTO N6 REDERSBURG TO SMITHFIELD THROUGH ROUXVILLE THROUGH ALIWAL NORTH THROUGH JAMES TOWN THROUGH QUEENSTOWN, TURN RIGHT TO COFIMVABA, PASS TSOMO, MQANDULI, TURN LEFT TO BUTTERWORTH MAIN TAXI RANK OFF LOAD AND LOAD. RETURN BACK SAME ROUTE REVERSED ROUTES THROUGH TOWNS AND CITIES AND ROUTE PER AGREEMENT.
- 7.1.1.6. CARLETONVILLE MAIN TAXI RANK (Origin), King Williams Town NU (Amahlati Rural) (Destination) -GPWRDM(CALLDTA)0209(10000M3204KM10124666)FROM WEDELA MAIN TAXI RANK LOAD, THROUGH MPONENG MINE TURN LEFT INTO N12 PROCEED TURN RIGHT INTO R500 PASS FOCHVILLE TO PARYS TURN RIGHT INTO BREE STREET INTO R721 VREDEFORD R721 KROONSTAD TURN LEFT INTO N1 PASS VENTERSBURG PASS WINBURG PROCEED TO BLOEMFONTEIN TURN LEFT INTO N6 REDERSBURG TO SMITHFIELD THROUGH ROUXVILLE THROUGH ALIWAL NORTH THROUGH JAMES TOWN THROUGH QUEENSTOWN DROP OFF PROCEED TO CATHCAT TO STURTERUHM AND TURN LEFT INTO R346 PROCEED TO KING WILLIAMS TOWN ENTER KING WILLIAMS TOWN MAIN TAXI RANK DROP OFF AND LOAD,

RETURN BACK THE SAME ROUTE.

7.1.1.7. CARLETONVILLE MAIN TAXI RANK (Origin), Umtata Main Rank (Destination) -

GPWRDM(CALLDTA)0207(10000M30014B10124667)FROM WEDELA MAIN TAXI RANK LOAD, TURN LEFT INTO BLYVOOR ROAD TURN RIGHT INTO N12 HIGH WAY TO POTCHESTROOM TURN LEFT INTO R501 TO VILJOENSKROON TURN RIGHT INTO R59 AND PROCEED TO BOTHAVILLE, TURN RIGHT INTO R30 VIA BOTHAVILLE, ELANDSRIDGE, ODENDAAL, WELKOM, THENUISSEN, BRANDFORT INTO N1 HIGHWAY IN BLOEMFONTEIN TURN LEFT INTO CHURCH STREET, TURN RIGHT INTO N6, PASS REDDERSBURG, SMITHFIELD, ROUXVILLE DROP OFF, ALIWAL NORTH DROP OFF, JAMESTOWN, QUEENSTOWN, TURN LEFT INTO R61, PASS QAMATA, COFIMVABA DROP OFF AND LOAD, TSOMO DROP AND LOAD, NGQAMAKWE DROP AND LOAD INTO N2 HIGH WAY THROUGH BUTTERWORTH DROP AND LOAD, IDUTYWA DROP AND LOAD, QUNU TO UMTATA MAIN TAXI RANK

ALTERNATIVELY ALIWAL NORTH TURN LEFT INTO R58 PASS LADY GREY PASS AND DROP OFF AT BARKLEY EAST AND PROCEED TO ELLIOT DROP OFF TURN RIGHT INTO R56 TURN LEFT INTO CALA ROAD TURN LEFT INTO ENGCOBO DRO OFF TURN LEFT INTO R61 THROUGH ENGCOBO PROCEED TO UMTATA MAIN TAXI RANK DROP OFF AND LOAD,

RETURN BACK THE SAME ROUTE.

- 7.1.1.8. CARLETONVILLE MAIN TAXI RANK (Origin), Ventersdorp Main Rank (Destination) -GPWRDM(CALLDTA)0212(10000M60011M10124668)FROM CARLTONVILLE TAXI RANK LOAD, PROCEED STRAIGHT TO ONYX DRIVE, TURN LEFT TO ANNAN ROAD AND ENTER R501 TO POTCHEFSTROOM ROAD. TURN RIGHT AND CROSS THE RAILWAY LINE THROUGH WELVERDIEN TO R30 ROAD PROCEEDING TO KLERKSKRAAL. AT THE T-JUNCTION, TURN LEFT TO R47 TO VENTERSDORP AND TURN RIGHT TO DE LANGE STREET, PROCEED STRAIGHT INTO VENTERSDORP TAXI RANK OFF LOAD AND LOAD AND RETURN BACK THE SAME ROUTE
- 7.1.1.9. CARLETONVILLE MAIN TAXI RANK (Origin), Umzimkhulu Taxi Rank (Destination) -GPWRDM(CALLDTA)0225(10000M20012T10124674)FROM CARLETONVILLE MAIN TAXI RANK LOAD, TURN LEFT INTO BLYVOOR ROAD PROCEED TURN LEFT INTO N12 PROCEED INTO N3 PASS VILLIERS TURN LEFT PASS HARRISMITH PASS VAN REENEN PASS ESCORT PASS MOOI RIVER PASS HOWICK PROCEED TO PIETERMARITZBURG INTO R56 TO UMZIMKHULU DROP OFF AND LOAD. AND BACK WITH R56 PROCEED TO IXOPO ENTER R612 THROUGH NYBROOK ENTER R617 TO BULWER AND BACK THE SAME ROUTE.
- 7.1.1.1 CARLETONVILLE MAIN TAXI RANK (Origin), Mount Frere (Destination) -GPEMM(CALLDTA)0201(10000M3100O310124675)FROM CARLETONVILLE TAXI RANK LOAD, TURN RIGHT TO ANNAN ROAD AND PROCEED STRAIGHT INTO R500 PROCEED STRAIGHT AND PASS FOCHVILLE, TURN LEFT TO SEBOKENG ROAD UNTIL T-JUNTION, TURN RIGHT TO VANDEBIJL ROAD PROCEED TO FOUR WAY STOP AND TURN LEFT TO R54, PROCEED PASS VILIERS, TURN RIGHT TO N3, PROCEED PASS WADEN, HARRYSMITH, MOUNTROSE, ESCORT, MOOI RIVER TO HARWICK, TURN LEFT AT T-JUNTION , TURN RIGHT TO R617, PASS BULWER, UNDERBURG, SWARTBERG TO KOKSTAD, PROCEED STRAIGHT TO N2, PASS MOUNT AYLIEFF, NTABANKULU TO MOUNT FRERE TAXI RANK OFF LOAD AND LOAD. RETURN BACK THE SAME ROUTE TO CARLETONVILLE MAIN TAXI RANK.
- 7.1.1.1 CARLETONVILLE MAIN TAXI RANK (Origin), Lusikisiki Taxi Rank (Destination) -GPWRDM(CALLDTA)0206(10000M3001EN10124676)FROM CARLTONVILLE TAXI RANK LOAD, TURN RIGHT TO ANNAN ROAD AND PROCEED TO R500 PROCEED PASS FOCHVILLE, TURN LEFT TO SEBOKENG ROAD UNTIL T-JUNTION AND TURN RIGHT TO VANDEBIJL ROAD PROCEED TO FOUR WAY STOP AND TURN LEFT TO R54, PROCEED PASS VILIERS, TURN RIGHT TO N3, PROCEED PASS WADEN, HARRYSMITH, MOUNTROSE, ESCORT,MOOI RIVER TO HARWICK, TO PETERMARITZBURG, PROCEED TO SISULU STREET, TURN RIGHT TO R56 PASS RICHMOND, IXOPO, UMZIMKHULU, KORKSTAD PROCEED TO N2 AND TURN LEFT TO MAKUSHINI PROCEED INTO R61 TO BIZANA PASS FLAGSTAFF, PROCEED TO LUSIKISIKI OFF LOAD AND LOAD RANK. RETURN BACK THE SAME ROUTE.
- 7.1.1.1 CARLETONVILLE MAIN TAXI RANK (Origin), Maseru Bridge Taxi Rank(Ladybrand) (Destination) -GPWRDM(CALLDTA)0208(10000M7000VD10124784)FROM CARLETONVILLE MAIN TAXI RANK LOAD, TURN RIGHT INTO OXYN DRIVE, TURN RIGHT INTO ANNAN STREET, PROCEED AND JOIN R500, PROCEED STRAIGHT AND TURN LEFT INTO R50, PROCEED STRAIGHT AND TURN RIGHT INTO R553 PROCEED AND TURN LEFT INTO R57 TO HEILBRON, TURN LEFT INTO LANGMARK STREET, PROCEED STRAIGHT AND JOIN R57, TURN RIGHT INTO R707, PROCEED AND PASS LENDELY, ARLINGTON, PROCEED AND TURN RIGHT INTO N5, PASS THROUGH SENEKAL AND DROP OFF, PROCEED AND TURN LEFT INTO R707, PROCEED TO MAQUARD, PROCEED AND TURN LEFT INTO R708 TO CLOCOLAN, TURN RIGHT INTO R26, PROCEED TO LADYBRAND, TURN LEFT INTO N8 PROCEED STRAIGHT INTO MASERU BORDER POST TAXI RANK DROP OFF AND LOAD.

RETURN BACK SAME ROUTE TO CARLETONVILLE

MAIN TAXI RANK.

1) AOGPGP0121595 2) N SATAKA 6006220947080 9 3) TV 201 HOLOMISA SECTION, BEKKERSDAL, WESTRAND, 1779 CARLETONVILLE LOCAL AND LONG DISTANCE TAXI ASSOCIATION

4) not available New OL

6)

5) 1 x 15 (Seating) Gazette Number: GPGWR274(NEW APPLICATIONS) (03 Apr 2017)

7.1.) Proposed List of Routes

7.1.1.) Minibus taxi-type service

7.1.1.1. CARLETONVILLE MAIN TAXI RANK (Origin), Maseru Bridge Taxi Rank(Ladybrand) (Destination) -GPWRDM(CALLDTA)0208(10000M7000VD10124784)FROM CARLETONVILLE MAIN TAXI RANK LOAD, TURN RIGHT INTO OXYN DRIVE, TURN RIGHT INTO ANNAN STREET, PROCEED AND JOIN R500, PROCEED STRAIGHT AND TURN LEFT INTO R50, PROCEED STRAIGHT AND TURN RIGHT INTO R553 PROCEED AND TURN LEFT INTO R57 TO HEILBRON, TURN LEFT INTO LANGMARK STREET, PROCEED STRAIGHT AND JOIN R57, TURN RIGHT INTO R707, PROCEED AND PASS LENDELY, ARLINGTON, PROCEED AND TURN RIGHT INTO N5, PASS THROUGH SENEKAL AND DROP OFF, PROCEED AND TURN LEFT INTO R707, PROCEED TO MAQUARD, PROCEED AND TURN LEFT INTO R708 TO CLOCOLAN, TURN RIGHT INTO R26, PROCEED TO LADYBRAND, TURN LEFT INTO N8 PROCEED STRAIGHT INTO MASERU BORDER POST TAXI RANK DROP OFF AND LOAD.

RETURN BACK SAME ROUTE TO CARLETONVILLE

MAIN TAXI RANK.

- 7.1.1.2. CARLETONVILLE MAIN TAXI RANK (Origin), Mount Frere (Destination) -GPEMM(CALLDTA)0201(10000M3100O310124675)FROM CARLETONVILLE TAXI RANK LOAD, TURN RIGHT TO ANNAN ROAD AND PROCEED STRAIGHT INTO R500 PROCEED STRAIGHT AND PASS FOCHVILLE, TURN LEFT TO SEBOKENG ROAD UNTIL T-JUNTION, TURN RIGHT TO VANDEBIJL ROAD PROCEED TO FOUR WAY STOP AND TURN LEFT TO R54, PROCEED PASS VILIERS, TURN RIGHT TO N3, PROCEED PASS WADEN, HARRYSMITH, MOUNTROSE, ESCORT, MOOI RIVER TO HARWICK, TURN LEFT AT T-JUNTION , TURN RIGHT TO R617, PASS BULWER, UNDERBURG, SWARTBERG TO KOKSTAD, PROCEED STRAIGHT TO N2, PASS MOUNT AYLIEFF, NTABANKULU TO MOUNT FRERE TAXI RANK OFF LOAD AND LOAD. RETURN BACK THE SAME ROUTE TO CARLETONVILLE MAIN TAXI RANK.
- 7.1.1.3. CARLETONVILLE MAIN TAXI RANK (Origin), Lusikisiki Taxi Rank (Destination) -GPWRDM(CALLDTA)0206(10000M3001EN10124676)FROM CARLTONVILLE TAXI RANK LOAD, TURN RIGHT TO ANNAN ROAD AND PROCEED TO R500 PROCEED PASS FOCHVILLE, TURN LEFT TO SEBOKENG ROAD UNTIL T-JUNTION AND TURN RIGHT TO VANDEBIJL ROAD PROCEED TO FOUR WAY STOP AND TURN LEFT TO R54, PROCEED PASS VILIERS, TURN RIGHT TO N3, PROCEED PASS WADEN, HARRYSMITH, MOUNTROSE, ESCORT, MOOI RIVER TO HARWICK, TO PETERMARITZBURG, PROCEED TO SISULU STREET, TURN RIGHT TO R56 PASS RICHMOND, IXOPO, UMZIMKHULU, KORKSTAD PROCEED TO N2 AND TURN LEFT TO MAKUSHINI PROCEED INTO R61 TO BIZANA PASS FLAGSTAFF, PROCEED TO LUSIKISIKI OFF LOAD AND LOAD RANK. RETURN BACK THE SAME ROUTE.
- 7.1.1.4. CARLETONVILLE MAIN TAXI RANK (Origin), Ventersdorp Main Rank (Destination) -GPWRDM(CALLDTA)0212(10000M60011M10124668)FROM CARLTONVILLE TAXI RANK LOAD, PROCEED STRAIGHT TO ONYX DRIVE, TURN LEFT TO ANNAN ROAD AND ENTER R501 TO POTCHEFSTROOM ROAD. TURN RIGHT AND CROSS THE RAILWAY LINE THROUGH WELVERDIEN TO R30 ROAD PROCEEDING TO KLERKSKRAAL. AT THE T-JUNCTION, TURN LEFT TO R47 TO VENTERSDORP AND TURN RIGHT TO DE LANGE STREET, PROCEED STRAIGHT INTO VENTERSDORP TAXI RANK OFF LOAD AND LOAD AND RETURN BACK THE SAME ROUTE
- 7.1.1.5. CARLETONVILLE MAIN TAXI RANK (Origin), Umzimkhulu Taxi Rank (Destination) -GPWRDM(CALLDTA)0225(10000M20012T10124674)FROM CARLETONVILLE MAIN TAXI RANK LOAD, TURN LEFT INTO BLYVOOR ROAD PROCEED TURN LEFT INTO N12 PROCEED INTO N3 PASS VILLIERS TURN LEFT PASS HARRISMITH PASS VAN REENEN PASS ESCORT PASS MOOI RIVER PASS HOWICK PROCEED TO PIETERMARITZBURG INTO R56 TO UMZIMKHULU DROP OFF AND LOAD. AND BACK WITH R56 PROCEED TO IXOPO ENTER R612 THROUGH NYBROOK ENTER R617 TO BULWER AND BACK THE SAME ROUTE.
- 7.1.1.6. CARLETONVILLE MAIN TAXI RANK (Origin), King Williams Town NU (Amahlati Rural) (Destination) -GPWRDM(CALLDTA)0209(10000M3204KM10124666)FROM WEDELA MAIN TAXI RANK LOAD, THROUGH MPONENG MINE TURN LEFT INTO N12 PROCEED TURN RIGHT INTO R500 PASS FOCHVILLE TO PARYS TURN RIGHT INTO BREE STREET INTO R721 VREDEFORD R721 KROONSTAD TURN LEFT INTO N1 PASS VENTERSBURG PASS WINBURG PROCEED TO BLOEMFONTEIN TURN LEFT INTO N6 REDERSBURG TO SMITHFIELD THROUGH ROUXVILLE THROUGH ALIWAL NORTH THROUGH JAMES TOWN THROUGH QUEENSTOWN DROP OFF PROCEED TO CATHCAT TO STURTERUHM AND TURN LEFT INTO R346 PROCEED TO KING WILLIAMS TOWN ENTER KING WILLIAMS TOWN MAIN TAXI RANK DROP OFF AND LOAD,

RETURN BACK THE SAME ROUTE.

7.1.1.7. CARLETONVILLE MAIN TAXI RANK (Origin), Umtata Main Rank (Destination) -GPWRDM(CALLDTA)0207(10000M30014B10124667)FROM WEDELA MAIN TAXI RANK LOAD, TURN LEFT INTO BLYVOOR ROAD TURN RIGHT INTO N12 HIGH WAY TO POTCHESTROOM TURN LEFT INTO R501 TO

VILJOENSKROON TURN RIGHT INTO R59 AND PROCEED TO BOTHAVILLE. TURN RIGHT INTO R30 VIA BOTHAVILLE, ELANDSRIDGE, ODENDAAL, WELKOM, THENUISSEN, BRANDFORT INTO N1 HIGHWAY IN BLOEMFONTEIN TURN LEFT INTO CHURCH STREET, TURN RIGHT INTO N6, PASS REDDERSBURG, SMITHFIELD, ROUXVILLE DROP OFF, ALIWAL NORTH DROP OFF, JAMESTOWN, QUEENSTOWN, TURN LEFT INTO R61, PASS QAMATA, COFIMVABA DROP OFF AND LOAD, TSOMO DROP AND LOAD, NGQAMAKWE DROP AND LOAD INTO N2 HIGH WAY THROUGH BUTTERWORTH DROP AND LOAD, IDUTYWA DROP AND LOAD, QUNU TO UMTATA MAIN TAXI RANK

ALTERNATIVELY ALIWAL NORTH TURN LEFT INTO R58 PASS LADY GREY PASS AND DROP OFF AT BARKLEY EAST AND PROCEED TO ELLIOT DROP OFF TURN RIGHT INTO R56 TURN LEFT INTO CALA ROAD TURN LEFT INTO ENGCOBO DRO OFF TURN LEFT INTO R61 THROUGH ENGCOBO PROCEED TO UMTATA MAIN TAXI RANK DROP OFF AND LOAD, RETURN BACK THE SAME ROUTE.

7.1.1.8. CARLETONVILLE MAIN TAXI RANK (Origin), Matatiele Taxi Rank (Destination) -GPWRDM(CALLDTA)0202(10000M30012Z10124664)FROM CARLTONVILLE TAXI RANK LOAD, TURN RIGHT TO ANNAN ROAD AND PROCEED TO R500 PROCEED PASS FOCHVILLE, TURN LEFT TO SEBOKENG ROAD UNTIL T-JUNTION AND TURN RIGHT TO VANDEBIJL ROAD PROCEED TO FOUR WAY STOP AND TURN LEFT TO R54, PROCEED PASS VILIERS, TURN RIGHT TO N3, PROCEED PASS WADEN, HARRYSMITH, MOUNTROSE, ESCORT, MOOI RIVER TO HARWICK, TURN LEFT AT T- JUNTION , TURN RIGHT TO R617, PASS BULWER UNDERBURG, SWARTBERG TO KOKSTAD AND TURN RIGHT TO R56 PASS CERDAVIWME TO MATATIELE MAIN TAXI RANK OFF AND LOAD.

RETURN THE SAME ROUTE TO CARLETONVILLE MAIN TAXI RANK.

- 7.1.1.9. CARLETONVILLE MAIN TAXI RANK (Origin), Butterworth AA (Mnquma Rural) (Destination) -GPWRDM(CALLDTA)0205(10000M3202OR10124665)FROM WEDELA MAIN TAXI RANK LOAD, THROUGH MPONENG MINE TURN LEFT INTO N12 PROCEED TURN RIGHT INTO R500 PASS FOCHVILLE TO PARYS TURN RIGHT INTO BREE STREET INTO R721 VREDEFORD R721 KROONSTAD TURN LEFT INTO N1 PASS VENTERSBURG PASS WINBURG PROCEED TO BLOEMFONTEIN TURN LEFT INTO N6 REDERSBURG TO SMITHFIELD THROUGH ROUXVILLE THROUGH ALIWAL NORTH THROUGH JAMES TOWN THROUGH QUEENSTOWN, TURN RIGHT TO COFIMVABA, PASS TSOMO, MQANDULI, TURN LEFT TO BUTTERWORTH MAIN TAXI RANK OFF LOAD AND LOAD. RETURN BACK SAME ROUTE REVERSED ROUTES THROUGH TOWNS AND CITIES AND ROUTE PER AGREEMENT
- 7.1.1.1 CARLETONVILLE MAIN TAXI RANK (Origin), ELANDSRAND MINE TEMPORARY TAXI RANK (Destination) -GPWRDMCALLDTA0222(10000M1001IH00050844)FROM CARLTONVILLE MAIN TAXI RANK, LOAD TURN RIGHT INTO OSMIUM STREET, TURN LEFT INTO RADIUM STREET, TURN RIGHT INTO KAOLIN STREET, ENTER DOLLOMITE STREET, PROCEED UNTIL T-JUNX, TURN RIGHT INTO POSCHEFSTROOM ROAD, PROCEED UNTILL BLYFOR MINE, PROCEED UNTIL ELANDRAND MINE BOOM GATE, PROCEED AND ENTER THE ELANDSRAND MINE TAXI RANK, DROP OFF AND LOAD, AND RETURN BACK THE SAME ROUTE.
- 7.1.1.1 KHUTSONG MAIN TAXI RANK (Origin), ELANDSRAND GOLD MINE TAXI RANK (Destination) -GPWRDMCALLDTA0223(1001II1001HC00050845)AFROM KHUTSONG TAXI RANK, LOAD, PROCEED STRAIGHT TO FOURWAY AND TURN LEFT INTO WONDERFONTEIN ROAD. AT THE T-JUNCTION, TURN RIGHT TO R500 ROAD, PROCEED OVER THE HIGH-WAY, PROCEED STRAIGHT TO ADA STREET, STRAIGHT TO CARBON STREET. AT THE ROBOT, TURN RIGHT TO ONYX DRIVE AND TURN LEFT INTO REDIUM STREET, AT T-JUNCTION, TURN RIGHT TO KAOLIN STREET, AT THE FOURWAY STOP TURN INTO DOLOMITE. PROCEED STRAIGHT TO T-JUNCTION, TURN RIGHT INTO POTCH & J-BURG ROAD, PROCEED AND TURN LEFT INTO BLYVOOR ROAD, PROCEED TO ELANDSRAND ROAD AND TURN LEFT TO ELANDSRAND GOLD MINE, DROP OFF AND LOAD, AND RETURN BACK SAME ROUTE TO KHUTSONG TAXI RANK.
- 7.1.1.1 CARLETONVILLE MAIN TAXI RANK (Origin), WESTERN DEEP MINE SHAFT 2,3.9 MINES (Destination) -GPWRDMCALLDTA0203(10000M1001IG00050843)CARLETONVILLE MAIN TAXI RANK, LOAD, TURN LEFT INTO OSMIUM STREET, TURN RIGHT INTO ANNAN ROAD, PROCEED TO CALTON JONES, OFFLOAD AND LOAD, PROCEED 007, OFFLOAD AND LOAD, PROCEED TO R500 TO LESLEY WILLIAM, OFFLOAD AND PICK UP, TURN RIGHT INTO WESTERN DEPP LEVEL BOOM GATE, PROCEED TO MINE SHAFTS 2,3,9 TAXI RANK, DROP OFF AND LOAD, RETURN THE SAME USING ROUTE

1) AOGPGP012159 5	6 2) N SATAKA 6006220947080	WESTRAND, 1	/ISA SECTION, BEKKERSDAL, 779 CARLETONVILLE LOCAL AND CE TAXI ASSOCIATION
 4) not available 6) 	New OL	5) 1 x 15 (Seating) Gazette Number:) GPGWR274(NEW APPLICATIONS)
- /			(03 Apr 2017)

7.1.) Proposed List of Routes

- 7.1.1.) Minibus taxi-type service
- 7.1.1.1. CARLETONVILLE MAIN TAXI RANK (Origin), WESTERN DEEP MINE SHAFT 2,3,9 MINES (Destination) -GPWRDMCALLDTA0203(10000M1001IG00050843)CARLETONVILLE MAIN TAXI RANK, LOAD, TURN LEFT INTO OSMIUM STREET, TURN RIGHT INTO ANNAN ROAD, PROCEED TO CALTON JONES, OFFLOAD AND LOAD, PROCEED 007, OFFLOAD AND LOAD, PROCEED TO R500 TO LESLEY WILLIAM, OFFLOAD AND PICK UP, TURN RIGHT INTO WESTERN DEPP LEVEL BOOM GATE, PROCEED TO MINE SHAFTS 2,3,9 TAXI RANK, DROP OFF AND LOAD, RETURN THE SAME USING ROUTE
- 7.1.1.2. CARLETONVILLE MAIN TAXI RANK (Origin), ELANDSRAND MINE TEMPORARY TAXI RANK (Destination) -GPWRDMCALLDTA0222(10000M1001IH00050844)FROM CARLTONVILLE MAIN TAXI RANK, LOAD TURN RIGHT INTO OSMIUM STREET, TURN LEFT INTO RADIUM STREET, TURN RIGHT INTO KAOLIN STREET, ENTER DOLLOMITE STREET, PROCEED UNTIL T-JUNX, TURN RIGHT INTO POSCHEFSTROOM ROAD, PROCEED UNTILL BLYFOR MINE, PROCEED UNTIL ELANDRAND MINE BOOM GATE, PROCEED AND ENTER THE ELANDSRAND MINE TAXI RANK, DROP OFF AND LOAD, AND RETURN BACK THE SAME ROUTE.
- 7.1.1.3. KHUTSONG MAIN TAXI RANK (Origin), ELANDSRAND GOLD MINE TAXI RANK (Destination) -GPWRDMCALLDTA0223(1001II)1001HC00050845)AFROM KHUTSONG TAXI RANK, LOAD, PROCEED STRAIGHT TO FOURWAY AND TURN LEFT INTO WONDERFONTEIN ROAD. AT THE T-JUNCTION, TURN RIGHT TO R500 ROAD, PROCEED OVER THE HIGH-WAY, PROCEED STRAIGHT TO ADA STREET, STRAIGHT TO CARBON STREET. AT THE ROBOT, TURN RIGHT TO ONYX DRIVE AND TURN LEFT INTO REDIUM STREET, AT T-JUNCTION, TURN RIGHT TO KAOLIN STREET, AT THE FOURWAY STOP TURN INTO DOLOMITE. PROCEED STRAIGHT TO T-JUNCTION, TURN RIGHT INTO POTCH & J-BURG ROAD, PROCEED AND TURN LEFT INTO BLYVOOR ROAD, PROCEED TO ELANDSRAND ROAD AND TURN LEFT TO ELANDSRAND GOLD MINE, DROP OFF AND LOAD, AND RETURN BACK SAME ROUTE TO KHUTSONG TAXI RANK.
- 7.1.1.4. CARLETONVILLE MAIN TAXI RANK (Origin), Matatiele Taxi Rank (Destination) -GPWRDM(CALLDTA)0202(10000M30012Z10124664)FROM CARLTONVILLE TAXI RANK LOAD.TURN RIGHT TO ANNAN RÒAD AND PROCEED TO R500 PROCEED PASS FOCHVILLE, TURN LEFT TO SEBOKENG ROAD UNTIL T-JUNTION AND TURN RIGHT TO VANDEBIJL ROAD PROCEED TO FOUR WAY STOP AND TURN LEFT TO R54, PROCEED PASS VILIERS, TURN RIGHT TO N3, PROCEED PASS WADEN, HARRYSMITH, MOUNTROSE. ESCORT, MOOI RIVER TO HARWICK, TURN LEFT AT T- JUNTION, TURN RIGHT TO R617, PASS BULWER, UNDERBURG, SWARTBERG TO KOKSTAD AND TURN RIGHT TO R56 PASS CERDAVIWME TO MATATIELE MAIN TAXI RANK OFF AND LOAD.

RETURN THE SAME ROUTE TO CARLETONVILLE MAIN TAXI RANK.

- 7.1.1.5. CARLETONVILLE MAIN TAXI RANK (Origin), Butterworth AA (Mnquma Rural) (Destination) -GPWRDM(CALLDTA)0205(10000M3202OR10124665)FROM WEDELA MAIN TAXI RANK LOAD, THROUGH MPONENG MINE TURN LEFT INTO N12 PROCEED TURN RIGHT INTO R500 PASS FOCHVILLE TO PARYS TURN RIGHT INTO BREE STREET INTO R721 VREDEFORD R721 KROONSTAD TURN LEFT INTO N1 PASS VENTERSBURG PASS WINBURG PROCEED TO BLOEMFONTEIN TURN LEFT INTO N6 REDERSBURG TO SMITHFIELD THROUGH ROUXVILLE THROUGH ALIWAL NORTH THROUGH JAMES TOWN THROUGH QUEENSTOWN, TURN RIGHT TO COFIMVABA, PASS TSOMO, MQANDULI, TURN LEFT TO BUTTERWORTH MAIN TAXI RANK OFF LOAD AND LOAD. RETURN BACK SAME ROUTE REVERSED ROUTES THROUGH TOWNS AND CITIES AND ROUTE PER AGREEMENT.
- 7.1.1.6. CARLETONVILLE MAIN TAXI RANK (Origin), King Williams Town NU (Amahlati Rural) (Destination) -GPWRDM(CALLDTA)0209(10000M3204KM10124666)FROM WEDELA MAIN TAXI RANK LOAD. THROUGH MPONENG MINE TURN LEFT INTO N12 PROCEED TURN RIGHT INTO R500 PASS FOCHVILLE TO PARYS TURN RIGHT INTO BREE STREET INTO R721 VREDEFORD R721 KROONSTAD TURN LEFT INTO N1 PASS VENTERSBURG PASS WINBURG PROCEED TO BLOEMFONTEIN TURN LEFT INTO N6 REDERSBURG TO SMITHFIELD THROUGH ROUXVILLE THROUGH ALIWAL NORTH THROUGH JAMES TOWN THROUGH QUEENSTOWN DROP OFF PROCEED TO CATHCAT TO STURTERUHM AND TURN LEFT INTO R346 PROCEED TO KING WILLIAMS TOWN ENTER KING WILLIAMS TOWN MAIN TAXI RANK DROP OFF AND LOAD.

RETURN BACK THE SAME ROUTE.

7.1.1.7. CARLETONVILLE MAIN TAXI RANK (Origin), Umtata Main Rank (Destination) -

GPWRDM(CALLDTA)0207(10000M30014B10124667)FROM WEDELA MAIN TAXI RANK LOAD, TURN LEFT INTO BLYVOOR ROAD TURN RIGHT INTO N12 HIGH WAY TO POTCHESTROOM TURN LEFT INTO R501 TO VILJOENSKROON TURN RIGHT INTO R59 AND PROCEED TO BOTHAVILLE, TURN RIGHT INTO R30 VIA BOTHAVILLE, ELANDSRIDGE, ODENDAAL, WELKOM, THENUISSEN, BRANDFORT INTO N1 HIGHWAY IN BLOEMFONTEIN TURN LEFT INTO CHURCH STREET, TURN RIGHT INTO N6. PASS REDDERSBURG. SMITHFIELD, ROUXVILLE DROP OFF, ALIWAL NORTH DROP OFF, JAMESTOWN, QUEENSTOWN, TURN LEFT

INTO R61, PASS QAMATA.COFIMVABA DROP OFF AND LOAD. TSOMO DROP AND LOAD. NGQAMAKWE DROP AND LOAD INTO N2 HIGH WAY THROUGH BUTTERWORTH DROP AND LOAD, IDUTYWA DROP AND LOAD, QUNU TO UMTATA MAIN TAXI RANK

ALTERNATIVELY ALIWAL NORTH TURN LEFT INTO R58 PASS LADY GREY PASS AND DROP OFF AT BARKLEY EAST AND PROCEED TO ELLIOT DROP OFF TURN RIGHT INTO R56 TURN LEFT INTO CALA ROAD TURN LEFT INTO ENGCOBO DRO OFF TURN LEFT INTO R61 THROUGH ENGCOBO PROCEED TO UMTATA MAIN TAXI RANK DROP OFF AND LOAD. RETURN BACK THE SAME ROUTE.

7.1.1.8. CARLETONVILLE MAIN TAXI RANK (Origin), Ventersdorp Main Rank (Destination) -GPWRDM(CALLDTA)0212(10000M60011M10124668)FROM CARLTONVILLE TAXI RANK LOAD, PROCEED STRAIGHT TO ONYX DRIVE, TURN LEFT TO ANNAN ROAD AND ENTER R501 TO POTCHEFSTROOM ROAD. TURN RIGHT AND CROSS THE RAILWAY LINE THROUGH WELVERDIEN TO R30 ROAD PROCEEDING TO KLERKSKRAAL. AT THE T-JUNCTION, TURN LEFT TO R47 TO VENTERSDORP AND TURN RIGHT TO DE LANGE STREET, PROCEED STRAIGHT INTO VENTERSDORP TAXI RANK OFF LOAD AND LOAD AND RETURN BACK THE

- 7.1.1.9. CARLETONVILLE MAIN TAXI RANK (Origin), Umzimkhulu Taxi Rank (Destination) -GPWRDM(CALLDTA)0225(10000M20012T10124674)FROM CARLETONVILLE MAIN TAXI RANK LOAD, TURN LEFT INTO BLYVOOR ROAD PROCEED TURN LEFT INTO N12 PROCEED INTO N3 PASS VILLIERS TURN LEFT PASS HARRISMITH PASS VAN REENEN PASS ESCORT PASS MOOI RIVER PASS HOWICK PROCEED TO PIETERMARITZBURG INTO R56 TO UMZIMKHULU DROP OFF AND LOAD. AND BACK WITH R56 PROCEED TO IXOPO ENTER R612 THROUGH NYBROOK ENTER R617 TO BULWER AND BACK THE SAME ROUTE.
- 7.1.1.1 CARLETONVILLE MAIN TAXI RANK (Origin), Mount Frere (Destination) -GPEMM(CALLDTA)0201(10000M3100O310124675)FROM CARLETONVILLE TAXI RANK LOAD, TURN RIGHT TO ANNAN ROAD AND PROCEED STRAIGHT INTO R500 PROCEED STRAIGHT AND PASS FOCHVILLE, TURN LEFT TO SEBOKENG ROAD UNTIL T-JUNTION, TURN RIGHT TO VANDEBIJL ROAD PROCEED TO FOUR WAY STOP AND TURN LEFT TO R54, PROCEED PASS VILIERS, TURN RIGHT TO N3, PROCEED PASS WADEN, HARRYSMITH, MOUNTROSE, ESCORT, MOOI RIVER TO HARWICK, TURN LEFT AT T-JUNTION, TURN RIGHT TO R617, PASS BULWER, UNDERBURG, SWARTBERG TO KOKSTAD, PROCEED STRAIGHT TO N2, PASS MOUNT AYLIEFF, NTABANKULU TO MOUNT FRERE TAXI RANK OFF LOAD AND LOAD. RETURN BACK THE SAME ROUTE TO CARLETONVILLE MAIN TAXI RANK.
- 7.1.1.1 CARLETONVILLE MAIN TAXI RANK (Origin), Lusikisiki Taxi Rank (Destination) -GPWRDM(CALLDTA)0206(10000M3001EN10124676)FROM CARLTONVILLE TAXI RANK LOAD, TURN RIGHT TO ANNAN ROAD AND PROCEED TO R500 PROCEED PASS FOCHVILLE, TURN LEFT TO SEBOKENG ROAD UNTIL T-JUNTION AND TURN RIGHT TO VANDEBIJL ROAD PROCEED TO FOUR WAY STOP AND TURN LEFT TO R54, PROCEED PASS VILIERS, TURN RIGHT TO N3, PROCEED PASS WADEN, HARRYSMITH, MOUNTROSE ESCORT, MOOI RIVER TO HARWICK, TO PETERMARITZBURG, PROCEED TO SISULU STREET, TURN RIGHT TO R56 PASS RICHMOND, IXOPO, UMZIMKHULU, KORKSTAD PROCEED TO N2 AND TURN LEFT TO MAKUSHINI PROCEED INTO R61 TO BIZANA PASS FLAGSTAFF, PROCEED TO LUSIKISIKI OFF LOAD AND LOAD RANK. RETURN BACK THE SAME ROUTE.
- 7.1.1.1 CARLETONVILLE MAIN TAXI RANK (Origin), Maseru Bridge Taxi Rank(Ladybrand) (Destination) -GPWRDM(CALLDTA)0208(10000M7000VD10124784)FROM CARLETONVILLE MAIN TAXI RANK LOAD, TURN RIGHT INTO OXYN DRIVE, TURN RIGHT INTO ANNAN STREET, PROCEED AND JOIN R500, PROCEED STRAIGHT AND TURN LEFT INTO R50, PROCEED STRAIGHT AND TURN RIGHT INTO R553 PROCEED AND TURN LEFT INTO R57 TO HEILBRON, TURN LEFT INTO LANGMARK STREET, PROCEED STRAIGHT AND JOIN R57, TURN RIGHT INTO R707, PROCEED AND PASS LENDELY, ARLINGTON, PROCEED AND TURN RIGHT INTO N5, PASS THROUGH SENEKAL AND DROP OFF, PROCEED AND TURN LEFT INTO R707, PROCEED TO MAQUARD. PROCEED AND TURN LEFT INTO R708 TO CLOCOLAN, TURN RIGHT INTO R26, PROCEED TO LADYBRAND, TURN LEFT INTO N8 PROCEED STRAIGHT INTO MASERU BORDER POST TAXI RANK DROP OFF AND LOAD.

RETURN BACK SAME ROUTE TO CARLETONVILLE

MAIN TAXI RANK.

SAME ROUTE

1) AOGPGP0121597 2) BN NDIMA 7703285404085 New OL

4) not available 6)

7.1.) Proposed List of Routes

7.1.1.) Minibus taxi-type service

3) 9867 GEBA STREET, KAGISO, WESTRAND, 1754 GREATER KRUGERSDORP TAXI ASSOCIATION 5) 1 x 14 (Seating) Gazette Number: GPGWR274(NEW APPLICATIONS) (03 Apr 2017)

- 7.1.1.1. Kagiso Ext 12 Main Taxi Rank (Origin), Leratong Hospital Main Taxi Rank (Destination) -GPWRDMGKTA0418(1001FC1000CO00050130)FROM KAGISO EXT 12 MAIN TAXI RANK, LOAD, TURN RIGHT INTO GEBA STREET, PROCEED AND TURN RIGHT INTO MAIN REEF ROAD, PROCEED AND TURN LEFT INTO ADCOCK STREET, TURN LEFT INTO THE LERATONG HOSPITAL MAIN TAXI RANK, DROP OFF AND LOAD.RETURN BACK USING SAME ROUTE
- 7.1.1.2. Kagiso Ext 12 Main Taxi Rank (Origin), CHAMDOR PILLANS STREET DROP OFF AND PICK UP POINT (Destination) -GPWRDMGKTA0419(1001FC1001FE00050131)FROM KAGISO EXT 12 MAIN TAXI RANK, LOAD, TURN RIGHT INTO GEBA STREET, TURN LEFT INTO JACOB STREET, PROCEED AND TURN RIGHT INTO FRANSEN STREET, TURN LEFT INTO MCLEAN STREET AND TURN LEFT INTO PILLANS STREET, DROP OFF AND LOAD, PROCEED AND TURN LEFT INTO JACOB STREET, TURN RIGHT INTO GEBA AND PROCEED TO KAGISO EXT 12 MAIN TAXI RANK.
- 7.1.1.3. KAGISO EXT 12, 13, 14 MAIN TAXI RANK AT GEBA STREET (Origin), Monument Shopping Center Taxi Rank (Krugersdorp) (Destination) - GPWRDMGKTA0417(1001FF1000CW00050132)FROM KAGISO EXT 12, 13, 14 MAIN TAXI RANK AT GEBA STREET, LOAD, TURN RIGHT INTO GEBA STREET, TURN LEFT INTO JACOB STREET, AND TURN RIGHT FRASEN STREET, TURN RIGHT INTO MCLEAN, TURN LEFT INTO ADCOCK STREET, PROCEED PASS MAIN STREET, TURN RIGHT INTO BARRAT STREET, TURN LEFT INTO VOORTREKKER ROAD, PROCEED AND TURN RIGHT INTO MONUMENT SHOPPING COMPLEX MAIN TAXI RANK, DROP OFF AND LOAD, RETURN USING THE SAME ROUTE BACK TO KAGISO EXT 12, 13 AND 14 TAXI RANK AT GEBA STREET.
- 7.1.1.4. KAGISO EXT 6 TEMPORARY ALLOCATED TAXI RANK (BOMENO STREET) (Origin), LERATONG HOSPITAL MAIN TAXI RANK (Destination) - GPWRDMGKTA0421(1001FH1001FB00050133)FROM KAGISO EXT 6 TEMPORARY ALLOCATED TAXI RANK, LOAD, PROCEED INTO BOMENO STREET, TURN LEFT INTO UTHWANONG STREET, PROCEED AND TURN RIGHT INTO GEBA STREET, TURN LEFT INTO MAIN REEF ROAD, TURN LEFT INTO ADCOCK STREET, PROCEED AND TURN LEFT INTO LERATONG HOSPITAL MAIN TAXI RANK, DROP OFF AND LOAD.RETURN USING SAME ROUTE.
- 7.1.1.5. Kagiso Ext 12 Main Taxi Rank (Origin), LUIPAARDSVLEI STATION MAIN TAXI RANK (Destination) -GPWRDMGKTA0416(1001FC1000CV00050134)FROM KAGISO EXT.12 MAIN TAXI RANK, LOAD, TURN RIGHT INTO GEBA STREET, PROCEED AND TURN LEFT INTO JACOB STREET, PROCEED AND TURN RIGHT INTO FRANSEN STREET, PROCEED AND TURN RIGHT INTO MACLEAN STREET, PROCEED AND TURN LEFT INTO ADCOCK STREET, PROCEED PASS MAIN REEF ROAD, TURN LEFT INTO BARRAT ROAD, TURN LEFT INTO THE LUIPAARDSVLEI STATION MAIN TAXI RANK, DROP OFF AND LOAD. RETURN USING THE SAME ROUTE BACK TO KAGISO MAIN TAXI RANK
- 7.1.1.6. Kagiso Main Taxi Rank (Kagiso) (Origin), Leratong Hospital Main Taxi Rank (Destination) -GPWRDMGKTA0423(1000CB1000CO00050135)FROM KAGISO MAIN TAXI RANK, LOAD, TURN LEFT INTO KAGISO AVENUE, PROCEED TO KAGISO MALL, DROP OFF, TURN LEFT INTO MAIN REEF AND TURN LEFT NTO ADCOCK STREET, PROCEED AND TURN LEFT INTO LERATONG HOSPITAL MAIN TAXI RANK, DROP OFF AND LOAD. RETURN USING SAME ROUTE.
- 7.1.1.7. KAGISO MAIN TAXI RANK (SONOP GARAGE) (Origin), Johannesburg Temporary allocated Taxi Rank (C/o Plein and King George Street) (Destination) GPWRDMGKTA0404(1001F91001F710050136)FROM KAGISO MAIN TAXI RANK, LOAD, TURN RIGHT INTO KAGISO AVENUE, PROCEED AND JOIN TUDOR ROAD. TURN LEFT INTO STATION STREET AND TURN RIGHT INTO WINDSOR ROAD, PROCEED AND TURN LEFT INTO LUIPAARD STREET, TURN RIGHT INTO BARRAT ROAD, PROCEED INTO ONTDEKKERS ROAD, PROCEED INTO SMITH STREET, TURN RIGHT INTO KING GEORGE STREET, TURN RIGHT INTO NOORD STREET, DROP OFF AND LOAD.
- 7.1.1.8. Kagiso Main Taxi Rank (Kagiso) (Origin), Chamdor Industrial area (* Round route back to origin) (Destination) -GPWRDMGKTA0403(1000CB1001F600050137)FROM KAGISO MAIN TAXI RANK, LOAD, TURN RIGHT INTO KAGISO AVENUE, TURN RIGHT INTO JACOB STREET, PROCEED AND TURN LEFT INTO FRANSEN STREET, PROCEED AND TURN RIGHT INTO MACLEAN STREET, TURN RIGHT INTO ADCOCK STREET IN CHAMDOR, DROP OFF AND LOAD, TURN BACK AND RETURN BACK USING SAME ROUTE TO KAGISO MAIN TAXI RANK.
- 7.1.1.9. Leratong Hospital Main Taxi Rank (Origin), WITPOORTJIE SHOPPING CENTER MAIN TAXI RANK (Destination) -GPWRDMGKTA0420(1000CO1001FI00050138)FROM LERATONG HOSPITAL MAIN TAXI RANK, LOAD, TURN LEFT INTO ADCOCK STREET, TURN RIGHT INTO SHANNON STREET, TURN LEFT INTO BELL STREET, TURN RIGHT INTO DUBLIN STREET AND TURN RIGHT INTO OLIVER STREET, PROCEED UNTIL PICK N' PAY SHOPPING CENTRE, DROP OFF AND LOAD. RETURN BACK USING SAME ROUTE
- 7.1.1.1 Leratong Hospital Main Taxi Rank (Origin), CHAMDOR DROP OFF AND PICK UP POINT AT FRANSEN STREET (Destination) - GPWRDMGKTA0412(1000CO1001FD00050139)FROM LERATONG HOSPITAL MAIN TAXI RANK, LOAD, TURN LEFT INTO ADCOCK STREET, TURN LEFT INTO MCLEAN STREET, PROCEED AND TURN LEFT INTO FRANSEN STREET, TURN LEFT INTO JACOB STREET AND TURN RIGHT INTO ADCOCK AVENUE, PROCEED AND TURN RIGHT INTO LERATONG HOSPITAL MAIN TAXI RANK.DROP OFF AND PICK UP ALONG THE ROUTE
- 7.1.1.1 KAGISO MAIN TAXI RANK (SONOP GARAGE) (Origin), LERATONG HOSPITAL MAIN TAXI RANK (Destination) -

GPWRDMGKTA0410(1001F91001FB00050140)FROM KAGISO SONOP MAIN TAXI RANK, LOAD, TURN RIGHT INTO SEBENZISA STREET, TURN LEFT INTO MOOROSI, TURN LEFT INTO THEMBA STREET, AND TURN LEFT INTO KAGISO AVENUE, AND TURN RIGHT INTO SEBENZISA STREET, AND TURN LEFT INTO GEBA STREET, AND TURN RIGHT INTO JACOB STREET, AND TURN RIGHT INTO ADCOCK STREET, AND ENTER THE LERATONG HOSPITAL MAIN TAXI RANK, DROP OFF AND LOAD AND RETURN USING SAME ROUTE.

7.1.1.1 KAGISO MAIN TAXI RANK (SONOP GARAGE) (Origin), PRETORIA STATION MAIN TAXI RANK (BOSMAN STREET) (Destination) - GPWRDMGKTA0407(1001F91001FJ10050141)FROM KAGISO SONOP MAIN TAXI RANK, LOAD, TURN RIGHT INTO KAGISO AVENUE, TURN LEFT INTO STATION ROAD, TURN LEFT INTO WINDSOR STREET, TURN RIGHT INTO PARDEKRAAL ROAD, TURN LEFT INTO LUIPAARD STREET, TURN RIGHT INTO MARKET, PROCEED INTO R28, PROCEED AND JOIN N14, PROCEED UNTIL YOU ENTER BEN SCHOEMAN ROAD, PROCEED AND ENTER PRETORIA AT C-MAXIMUM PRISON ON POTGIETER STREET, TURN RIGHT INTO JACOB MAREE STREET, PROCEED AND ENTER BOSMAN STREET MAIN TAXI RANK, DROP OFF AND LOAD,

ALTENATIVELY,

FROM POTGIETER STREET, TURN LEFT INTO PROES STREET, TURN LEFT INTO JERUSALEM STREET AND PROCEED TO MARABASTAD TAXI RANK, OFFLOAD ONLY AND RETURN BACK TO BOSMAN STATION MAIN TAXI RANK.RETURN BACK THE SAME ROUTE TO KAGISO SONOP MAIN TAXI RANK

7.1.1.1 KAGISO MAIN TAXI RANK (SONOP GARAGE) (Origin), KRUGERSDORP MAIN TAXI RANK (Pretoria Street) (Destination) - GPWRDMGKTA0409(1001F91000CD00050142)FROM KAGISO SONOP MAIN TAXI RANK, LOAD, TURN RIGHT INTO KAGISO AVENUE, PROCEED TO KAGISO 1, TURN RIGHT INTO DASTILE STREET, PROCEED AND TURN LEFT INTO AINSLIE AVENUE, PROCEED AND TURN LEFT INTO MACLEAN STREET, PROCEED AND TURN RIGHT INTO TUDOR ROAD, PROCEED AND TURN LEFT INTO STATION ROAD, PROCEED AND TURN LEFT INTO WINSOR ROAD, PROCEED AND TURN RIGHT INTO R28 PAARDEKRAAL ROAD, TURN LEFT INTO COMMISSIONER STREET, TURN RIGHT INTO FOUNTAIN STREET, PROCEED AND TURN RIGHT INTO PRETORIA STREET, PROCEED AND ENTER THE KRUGERSDORP PRETORIA STREET MAIN TAXI RANK, DROP OF AND LOAD.

ALTERNATIVE ROUTE:

FROM CNR SEBENZISA AND KAGISO DRIVE MINI RANK, TURN LEFT INTO SEBENZISA DRIVE, PROCEED AND PASS KAGISO AVENUE, PROCEED AND TURN LEFT INTO MOOROSI STREET, PROCEED AND TURN LEFT INTO THEMBA DRIVE, PROCEED AND TURN LEFT INTO KAGISO AVENUE, PROCEED AND TURN LEFT INTO OTLEGA DRIVE, PROCEED AND TURN RIGHT INTO K13, PROCEED INTO PAARDEKRAAL DRIVE R28, PROCEED AND TURN LEFT INTO LUIPAARD STREET, PROCEED AND TURN RIGHT INTO MARKET STREET, PROCEED AND TURN LEFT INTO COMMISSIONER STREET, PROCEED AND TURN RIGHT INTO FOUNTAIN STREET, PROCEED AND TURN RIGHT INTO FOUNTAIN STREET, PROCEED AND TURN RIGHT INTO PRETORIA STREET, PROCEED AND ENTER THE KRUGERSDORP PRETORIA STREET MAIN TAXI RANK.

RETURN USING SAME ROUTES

- 7.1.1.1 KAGISO MAIN TAXI RANK (SONOP GARAGE) (Origin), LUIPAARDSVLEI STATION MAIN TAXI RANK (Destination) -GPWRDMGKTA0408(1001F91000CV00050143)FROM KAGISO SONOP MAIN TAXI RANK, LOAD, TURN RIGHT INTO KAGISO AVENUE, PROCEED TO KAGISO 1, TURN RIGHT INTO DASTILE STREET, PROCEED AND TURN LEFT INTO AINSLIE AVENUE, PROCEED AND TURN LEFT INTO MACLEAN STREET, PROCEED AND TURN RIGHT INTO TUDOR ROAD, PROCEED AND TURN LEFT INTO STATION ROAD, PROCEED AND TURN RIGHT INTO WINSOR ROAD, PROCEED AND TURN LEFT MAIN REEF ROAD, PROCEED AND TURN RIGHT INTO BARRAT ROAD, PROCEED AND TURN RIGHT INTO THE LUIPAARDSVLEI STATION MAIN TAXI RANK, DROP OFF AND LOAD. RETURN THE SAME ROUTE DROP OFF AND PICK UP ALONG THE ROUTE.
- 7.1.1.1 KAGISO MAIN TAXI RANK (SONOP GARAGE) (Origin), Monument Shopping Center Taxi Rank (Krugersdorp) (Destination) GPWRDMGKTA0405(1001F91000CW00050144)FROM KAGISO SONOP MAIN TAXI RANK, LOAD, TURN RIGHT INTO KAGISO AVENUE, PROCEED TO KAGISO 1, TURN RIGHT INTO DASTILE STREET, PROCEED AND TURN LEFT INTO MACLEAN STREET, PROCEED AND TURN LEFT INTO TUDOR ROAD, PROCEED AND TURN LEFT INTO MACLEAN STREET, PROCEED AND TURN RIGHT INTO TUDOR ROAD, PROCEED AND TURN LEFT INTO STATION ROAD, PROCEED AND TURN RIGHT INTO WINSOR ROAD, PROCEED AND TURN LEFT MAIN REEF ROAD, PROCEED AND TURN RIGHT INTO BARRAT ROAD, TURN LEFT RESNICK STREET, PROCEED AND TURN LEFT INTO VOORTREKKER ROAD, PROCEED AND TURN RIGHT INTO ATHOS CENTER TEMPORARY ALLOCATED TAXI RANK DROP OFF AND LOAD AND RETURN BACK USING SAME ROUTE.
- 7.1.1.1 KAGISO MAIN TAXI RANK (SONOP GARAGE) (Origin), Westgate Main Taxi Rank (Roodepoort) (Destination) -GPWRDMGKTA0406(1001F91001F810050145)FROM KAGISO SONOP MAIN TAXI RANK, LOAD, TURN RIGHT INTO KAGISO AVENUE, PROCEED INTO TUDOR ROAD, PROCEED AND TURN LEFT INTO STATION STREET, TURN LEFT INTO WINDSOR ROAD, AND TURN LEFT INTO LUIPAARD ROAD, PROCEED AND TURN RIGHT INTO BARRAT ROAD, TURN RIGHT INTO ONTDEKKERS ROAD, PROCEED AND TURN RIGHT INTO BOONEY-DOONE STREET, TURN RIGHT INTO WEST GATE SHOPPING CENTRE MAIN TAXI RANK. DROP OFF AND LOAD.RETURN BACK USING SAME ROUTE DROP OFF AND LOAD AT WILRO GATE AND PRINCESS CROSSING ON FORWARD AND RETURN TRIPS.

- 7.1.1.1 KAGISO MAIN TAXI RANK (SONOP GARAGE) (Origin), Kagiso Ext 12 Main Taxi Rank (Destination) -GPWRDMGKTA0411(1001F91001FC00050146)FROM KAGISO SONOP MAIN RANK, LOAD TURN RIGHT INTO SEBENZISA STREET, TURN RIGHT TO GEBA STREET, PROCEED PASS MAIN REEF ROAD UNTIL KAGISO EXT 12 MAIN TAXI RANK, DROP OFF AND PICK UP, TURN LEFT INTO SANPIPER STREET, PROCEED TO SWANNEVILLE AND DROP OFF ALONG THE ROUTE. RETURN TO KAGISO SONOP ON THE SAME ROUTE
- 7.1.1.1 Kagiso Main Taxi Rank (Kagiso) (Origin), Witpoortjie Shopping Center Temporary allocated Taxi Rank (Destination) -GPWRDMGKTA0402(1000CB1001F500050147)FROM KAGISO MAIN TAXI RANK, LOAD, TURN RIGHT INTO SEBENZISA DRIVE, TURN LEFT INTO GEBA STREET, TURN RIGHT INTO ADCOCK STREET, TURN RIGHT INTO SHANON STREET, TURN LEFT INTO BELL STREET, PROCEED AND TURN RIGHT INTO DUBLIN STREET, PROCEED AND TURN RIGHT INTO OLIVER STREET, TURN RIGHT INTO WITPOORTJIE SHOPPING CENTER TEMPORARY ALLOCATED TAXI RANK. DROP OFF AND LOAD AND RETURN BACK USING SAME ROUTE.
- 7.1.1.1 Kagiso Main Taxi Rank (Kagiso) (Origin), Vlakfontein Temporary Allocated Taxi Rank (Destination) -GPWRDMGKTA0401(1000CB1001F310050148)FROM KAGISO MAIN TAXI RANK, LOAD, TURN RIGHT INTO SEBENZISA DRIVE, TURN LEFT INTO GEBA STREET, PROCEED AND TURN RIGHT INTO JACOB STREET, TURN RIGHT INTO ADCOCK STREET, PROCEED INTO IMPALA ROAD, PROCEED TO VLAKFONTEIN TEMPORARY ALLOCATED TAXI RANK, DROP OFF AND LOAD AND RETURN USING SAME ROUTE
- 7.1.1.2 KAGISO EXT 8 TEMPORARY ALLOCATED TAXI RANK (OTLEGA STREET) (Origin), Leratong Hospital Main Taxi Rank (Destination) - GPWRDMGKTA0422(1001FG1000CO00050149)FROM KAGISO EXT 8 TEMPORARY ALLOCATED TAXI RANK, LOAD, PROCEED INTO OTLEGA STREET, TURN LEFT INTO GEBA STREET, TURN RIGHT INTO JACOB STREET, TURN RIGHT INTO ADCOCK STREET, TURN RIGHT INTO LERATONG HOSPITAL MAIN TAXI RANK, DROP OFF AND LOAD.RETURN USING THE SAME ROUTE

1) AOGPGP0121600 2) MJ MOKOENA 7406046312080 4	3) 143 BEKKERSDAL HOSTEL, BEKKERSDAL, WESTONARIA, 1779 CARLETONVILLE LOCAL AND LONG DISTANCE TAXI ASSOCIATION
4) not available New OL6)	5) 1 x 15 (Seating) Gazette Number: GPGWR274(NEW APPLICATIONS) (03 Apr 2017)

- 7.1.) Proposed List of Routes
- 7.1.1.) Minibus taxi-type service
- 7.1.1.1. CARLETONVILLE MAIN TAXI RANK (Origin), WESTERN DEEP MINE SHAFT 2,3,9 MINES (Destination) -GPWRDMCALLDTA0203(10000M1001IG00050843)CARLETONVILLE MAIN TAXI RANK, LOAD, TURN LEFT INTO OSMIUM STREET, TURN RIGHT INTO ANNAN ROAD, PROCEED TO CALTON JONES, OFFLOAD AND LOAD, PROCEED 007, OFFLOAD AND LOAD,PROCEED TO R500 TO LESLEY WILLIAM, OFFLOAD AND PICK UP, TURN RIGHT INTO WESTERN DEPP LEVEL BOOM GATE, PROCEED TO MINE SHAFTS 2,3,9 TAXI RANK, DROP OFF AND LOAD, RETURN THE SAME USING ROUTE
- 7.1.1.2. CARLETONVILLE MAIN TAXI RANK (Origin), ELANDSRAND MINE TEMPORARY TAXI RANK (Destination) -GPWRDMCALLDTA0222(10000M1001IH00050844)FROM CARLTONVILLE MAIN TAXI RANK, LOAD TURN RIGHT INTO OSMIUM STREET, TURN LEFT INTO RADIUM STREET, TURN RIGHT INTO KAOLIN STREET, ENTER DOLLOMITE STREET, PROCEED UNTIL T-JUNX, TURN RIGHT INTO POSCHEFSTROOM ROAD, PROCEED UNTILL BLYFOR MINE, PROCEED UNTIL ELANDRAND MINE BOOM GATE, PROCEED AND ENTER THE ELANDSRAND MINE TAXI RANK, DROP OFF AND LOAD, AND RETURN BACK THE SAME ROUTE.
- 7.1.1.3. KHUTSONG MAIN TAXI RANK (Origin), ELANDSRAND GOLD MINE TAXI RANK (Destination) -GPWRDMCALLDTA0223(1001II1001HC00050845)AFROM KHUTSONG TAXI RANK, LOAD, PROCEED STRAIGHT TO FOURWAY AND TURN LEFT INTO WONDERFONTEIN ROAD. AT THE T-JUNCTION, TURN RIGHT TO R500 ROAD, PROCEED OVER THE HIGH-WAY, PROCEED STRAIGHT TO ADA STREET, STRAIGHT TO CARBON STREET. AT THE ROBOT, TURN RIGHT TO ONYX DRIVE AND TURN LEFT INTO REDIUM STREET, AT T-JUNCTION, TURN RIGHT TO KAOLIN STREET, AT THE FOURWAY STOP TURN INTO DOLOMITE. PROCEED STRAIGHT TO T-JUNCTION, TURN RIGHT INTO POTCH & J-BURG ROAD, PROCEED AND TURN LEFT INTO BLYVOOR ROAD, PROCEED TO ELANDSRAND ROAD AND TURN LEFT TO ELANDSRAND GOLD MINE, DROP OFF AND LOAD, AND RETURN BACK SAME ROUTE TO KHUTSONG TAXI RANK.
- 7.1.1.4. CARLETONVILLE MAIN TAXI RANK (Origin), Matatiele Taxi Rank (Destination) -GPWRDM(CALLDTA)0202(10000M30012Z10124664)FROM CARLTONVILLE TAXI RANK LOAD,TURN RIGHT TO ANNAN ROAD AND PROCEED TO R500 PROCEED PASS FOCHVILLE, TURN LEFT TO SEBOKENG ROAD UNTIL T-JUNTION AND TURN RIGHT TO VANDEBIJL ROAD PROCEED TO FOUR WAY STOP AND TURN LEFT TO R54,

PROCEED PASS VILIERS, TURN RIGHT TO N3, PROCEED PASS WADEN, HARRYSMITH, MOUNTROSE, ESCORT, MOOI RIVER TO HARWICK, TURN LEFT AT T- JUNTION ,TURN RIGHT TO R617, PASS BULWER, UNDERBURG,SWARTBERG TO KOKSTAD AND TURN RIGHT TO R56 PASS CERDAVIWME TO MATATIELE MAIN TAXI RANK OFF AND LOAD.

RETURN THE SAME ROUTE TO CARLETONVILLE MAIN TAXI RANK.

- 7.1.1.5. CARLETONVILLE MAIN TAXI RANK (Origin), Butterworth AA (Mnquma Rural) (Destination) -GPWRDM(CALLDTA)0205(10000M3202OR10124665)FROM WEDELA MAIN TAXI RANK LOAD, THROUGH MPONENG MINE TURN LEFT INTO N12 PROCEED TURN RIGHT INTO R500 PASS FOCHVILLE TO PARYS TURN RIGHT INTO BREE STREET INTO R721 VREDEFORD R721 KROONSTAD TURN LEFT INTO N1 PASS VENTERSBURG PASS WINBURG PROCEED TO BLOEMFONTEIN TURN LEFT INTO N6 REDERSBURG TO SMITHFIELD THROUGH ROUXVILLE THROUGH ALIWAL NORTH THROUGH JAMES TOWN THROUGH QUEENSTOWN, TURN RIGHT TO COFIMVABA, PASS TSOMO, MQANDULI, TURN LEFT TO BUTTERWORTH MAIN TAXI RANK OFF LOAD AND LOAD. RETURN BACK SAME ROUTE REVERSED ROUTES THROUGH TOWNS AND CITIES AND ROUTE PER
- 7.1.1.6. CARLETONVILLE MAIN TAXI RANK (Origin), King Williams Town NU (Amahlati Rural) (Destination) -GPWRDM(CALLDTA)0209(10000M3204KM10124666)FROM WEDELA MAIN TAXI RANK LOAD, THROUGH MPONENG MINE TURN LEFT INTO N12 PROCEED TURN RIGHT INTO R500 PASS FOCHVILLE TO PARYS TURN RIGHT INTO BREE STREET INTO R721 VREDEFORD R721 KROONSTAD TURN LEFT INTO N1 PASS VENTERSBURG PASS WINBURG PROCEED TO BLOEMFONTEIN TURN LEFT INTO N6 REDERSBURG TO SMITHFIELD THROUGH ROUXVILLE THROUGH ALIWAL NORTH THROUGH JAMES TOWN THROUGH QUEENSTOWN DROP OFF PROCEED TO CATHCAT TO STURTERUHM AND TURN LEFT INTO R346 PROCEED TO KING WILLIAMS TOWN ENTER KING WILLIAMS TOWN MAIN TAXI RANK DROP OFF AND LOAD,

RETURN BACK THE SAME ROUTE.

AGREEMENT.

7.1.1.7. CARLETONVILLE MAIN TAXI RANK (Origin), Umtata Main Rank (Destination) -GPWRDM(CALLDTA)0207(10000M30014B10124667)FROM WEDELA MAIN TAXI RANK LOAD, TURN LEFT INTO BLYVOOR ROAD TURN RIGHT INTO N12 HIGH WAY TO POTCHESTROOM TURN LEFT INTO R501 TO VILJOENSKROON TURN RIGHT INTO R59 AND PROCEED TO BOTHAVILLE, TURN RIGHT INTO R30 VIA BOTHAVILLE, ELANDSRIDGE, ODENDAAL, WELKOM, THENUISSEN, BRANDFORT INTO N1 HIGHWAY IN BLOEMFONTEIN TURN LEFT INTO CHURCH STREET, TURN RIGHT INTO N6, PASS REDDERSBURG, SMITHFIELD, ROUXVILLE DROP OFF, ALIWAL NORTH DROP OFF, JAMESTOWN, QUEENSTOWN, TURN LEFT INTO R61, PASS QAMATA, COFIMVABA DROP OFF AND LOAD, TSOMO DROP AND LOAD, NGQAMAKWE DROP AND LOAD INTO N2 HIGH WAY THROUGH BUTTERWORTH DROP AND LOAD, IDUTYWA DROP AND LOAD, QUNU TO UMTATA MAIN TAXI RANK

ALTERNATIVELY ALIWAL NORTH TURN LEFT INTO R58 PASS LADY GREY PASS AND DROP OFF AT BARKLEY EAST AND PROCEED TO ELLIOT DROP OFF TURN RIGHT INTO R56 TURN LEFT INTO CALA ROAD TURN LEFT INTO ENGCOBO DRO OFF TURN LEFT INTO R61 THROUGH ENGCOBO PROCEED TO UMTATA MAIN TAXI RANK DROP OFF AND LOAD,

RETURN BACK THE SAME ROUTE.

- 7.1.1.8. CARLETONVILLE MAIN TAXI RANK (Origin), Ventersdorp Main Rank (Destination) -GPWRDM(CALLDTA)0212(10000M60011M10124668)FROM CARLTONVILLE TAXI RANK LOAD, PROCEED STRAIGHT TO ONYX DRIVE, TURN LEFT TO ANNAN ROAD AND ENTER R501 TO POTCHEFSTROOM ROAD. TURN RIGHT AND CROSS THE RAILWAY LINE THROUGH WELVERDIEN TO R30 ROAD PROCEEDING TO KLERKSKRAAL. AT THE T-JUNCTION, TURN LEFT TO R47 TO VENTERSDORP AND TURN RIGHT TO DE LANGE STREET, PROCEED STRAIGHT INTO VENTERSDORP TAXI RANK OFF LOAD AND LOAD AND RETURN BACK THE SAME ROUTE
- 7.1.1.9. CARLETONVILLE MAIN TAXI RANK (Origin), Umzimkhulu Taxi Rank (Destination) -GPWRDM(CALLDTA)0225(10000M20012T10124674)FROM CARLETONVILLE MAIN TAXI RANK LOAD, TURN LEFT INTO BLYVOOR ROAD PROCEED TURN LEFT INTO N12 PROCEED INTO N3 PASS VILLIERS TURN LEFT PASS HARRISMITH PASS VAN REENEN PASS ESCORT PASS MOOI RIVER PASS HOWICK PROCEED TO PIETERMARITZBURG INTO R56 TO UMZIMKHULU DROP OFF AND LOAD. AND BACK WITH R56 PROCEED TO IXOPO ENTER R612 THROUGH NYBROOK ENTER R617 TO BULWER AND BACK THE SAME ROUTE.
- 7.1.1.1 CARLETONVILLE MAIN TAXI RANK (Origin), Mount Frere (Destination) -GPEMM(CALLDTA)0201(10000M3100O310124675)FROM CARLETONVILLE TAXI RANK LOAD, TURN RIGHT TO ANNAN ROAD AND PROCEED STRAIGHT INTO R500 PROCEED STRAIGHT AND PASS FOCHVILLE, TURN LEFT TO SEBOKENG ROAD UNTIL T-JUNTION, TURN RIGHT TO VANDEBIJL ROAD PROCEED TO FOUR WAY STOP AND TURN LEFT TO R54, PROCEED PASS VILIERS, TURN RIGHT TO N3, PROCEED PASS WADEN, HARRYSMITH, MOUNTROSE, ESCORT, MOOI RIVER TO HARWICK, TURN LEFT AT T-JUNTION , TURN RIGHT TO R617, PASS BULWER, UNDERBURG, SWARTBERG TO KOKSTAD, PROCEED STRAIGHT TO N2, PASS MOUNT AYLIEFF, NTABANKULU TO MOUNT FRERE TAXI RANK OFF LOAD AND LOAD. RETURN BACK THE SAME ROUTE TO CARLETONVILLE MAIN TAXI RANK.

- 7.1.1.1 CARLETONVILLE MAIN TAXI RANK (Origin), Lusikisiki Taxi Rank (Destination) -
 - GPWRDM(CALLDTA)0206(10000M3001EN10124676)FROM CARLTONVILLE TAXI RANK LOAD, TURN RIGHT TO ANNAN ROAD AND PROCEED TO R500 PROCEED PASS FOCHVILLE, TURN LEFT TO SEBOKENG ROAD UNTIL T-JUNTION AND TURN RIGHT TO VANDEBIJL ROAD PROCEED TO FOUR WAY STOP AND TURN LEFT TO R54, PROCEED PASS VILIERS, TURN RIGHT TO N3, PROCEED PASS WADEN, HARRYSMITH, MOUNTROSE, ESCORT,MOOI RIVER TO HARWICK, TO PETERMARITZBURG, PROCEED TO SISULU STREET, TURN RIGHT TO R56 PASS RICHMOND, IXOPO, UMZIMKHULU, KORKSTAD PROCEED TO N2 AND TURN LEFT TO MAKUSHINI PROCEED INTO R61 TO BIZANA PASS FLAGSTAFF, PROCEED TO LUSIKISIKI OFF LOAD AND LOAD RANK. RETURN BACK THE SAME ROUTE.
- 7.1.1.1 CARLETONVILLE MAIN TAXI RANK (Origin), Maseru Bridge Taxi Rank(Ladybrand) (Destination) -GPWRDM(CALLDTA)0208(10000M7000VD10124784)FROM CARLETONVILLE MAIN TAXI RANK LOAD, TURN RIGHT INTO OXYN DRIVE, TURN RIGHT INTO ANNAN STREET, PROCEED AND JOIN R500, PROCEED STRAIGHT AND TURN LEFT INTO R50, PROCEED STRAIGHT AND TURN RIGHT INTO R553 PROCEED AND TURN LEFT INTO R57 TO HEILBRON, TURN LEFT INTO LANGMARK STREET, PROCEED STRAIGHT AND JOIN R57, TURN RIGHT INTO R707, PROCEED AND PASS LENDELY, ARLINGTON, PROCEED AND TURN RIGHT INTO N5, PASS THROUGH SENEKAL AND DROP OFF, PROCEED AND TURN LEFT INTO R707, PROCEED TO MAQUARD, PROCEED AND TURN LEFT INTO R708 TO CLOCOLAN, TURN RIGHT INTO R26, PROCEED TO LADYBRAND, TURN LEFT INTO N8 PROCEED STRAIGHT INTO MASERU BORDER POST TAXI RANK DROP OFF AND LOAD.

RETURN BACK SAME ROUTE TO CARLETONVILLE

MAIN TAXI RANK.

- 1) AOGPGP0121618 2) T NGQUPHAZA 6710025798081 0
- 3) 19 BOXER STREET, BLYBANK, CARLETONVILLE, 2499 BLACK UNION OF SOUTHERN AFRICA TAXI OPERATORS

- 4) not available New OL
- 6)

5) 1 x 15 (Seating)

Gazette Number: GPGWR279(NEW APPLICATIONS) (02 May 2017)

7.1.) Proposed List of Routes

7.1.1.) Minibus taxi-type service

- 7.1.1.1. CARLETONVILLE MAIN TAXI RANK (Origin), Randfontein Station (Randfontein) (Destination) -GPWRDM(BUSATO)0101(10000M1000C110048559)FROM CARLTONVILLE MAIN TAXI RANK, LOAD, TURN RIGHT INTO ONYX DRIVE; TURN LEFT INTO ANNAN ROAD, TURN RIGHT INTO STATION STREET, EXITING INTO R501 ROAD TO RANDFONTEIN. TURN LEFT INTO MERCEDES STREET, TURN LEFT INTO FEDLER STREET, TURN LEFT INTO SECOND STREET AND TURN RIGHT INTO STATION STREET TAXI RANK, DROP OFF AND LOAD AND RETURN BACK TO CARLTONVILLE MAIN TAXI RANK THE SAME ROUTE
- 7.1.1.2. CARLETONVILLE MAIN TAXI RANK (Origin), MARABASTAD MAIN TAXI RANK (Destination) -GPWRDM(BUSATO)0106(10000M1000LO10048562)FROM CARLTONVILLE MAIN TAXI RANK, LOAD, TURN RIGHT INTO ONYX RYLAAN, TURN LEFT INTO ANNAN ROAD, PROCEED AND TURN LEFT INTO STATION STREET, TURN RIGHT INTO ADA STREET, PROCEED INTO R500, PROCEED INTO R47,TURN RIGHT INTO R24, PROCEED INTO R563,TURN LEFT INTO R47, PROCEED AND JOIN R28. TURN LEFT INTO R511, ENTER CHURCH STREET AND ENTER PRETORIA (MARABASTAD) TAXI RANK, DROP OFF AND LOAD, AND RETURN BACK THE SAME ROUTE TO CARLETONVILLE.
- 7.1.1.3. CARLETONVILLE MAIN TAXI RANK (Origin), EVATON TEMPORARY ALLOCATED TAXI RANK (Destination) -GPWRDM(BUSATO)0102(10000M1205SE10048565)FROM CARLTONVILLE MAIN TAXI RANK, LOAD TURN LEFT INTO OSMIUM STREET, TURN RIGHT INTO ANNAN ROAD, EXITING INTO R500 ROAD TO PARYS, TURN LEFT INTO RAATSAKRAAL ROAD AND TURN LEFT INTO GOLDEN HIGHWAY R553, TURN RIGHT INTO MOSHOESHOE STREET, TURN RIGHT INTO ADAMS STREET AND TURN LEFT INTO WEST STREET, ENTERING THE EVATON MAIN TAXI RANK, DROP OFF AND LOAD AND RETURN BACK TO CARLETONVILLE MAIN TAXI RANK.
- 7.1.1.4. CARLETONVILLE MAIN TAXI RANK (Origin), BLYBANK MAIN TAXI RANK (Destination) -GPWRDMBUSATO0103(10000M1001IE00050841)FROM CARLTONVILLE MAIN TAXI RANK, LOAD, TURN RIGHT INTO ONYX DRIVE, TURN LEFT INTO ANNAN ROAD, TURN RIGHT INTO STATION STREET, PROCEED AND JOIN R501, TURN RIGHT INTO SEALYHAM LAAN, TURN RIGHT INTO PELICAN STREET AND TURN RIGHT INTO QUAIL STREET, ENTER THE BLYBANK TAXI RANK ON QUAIL STREET, DROP OFF AND LOAD AND RETURN BACK TO CARLTONVILLE MAIN TAXI RANK ON THE SAME ROUTE

1) AOGPGP0121622 2) RM MASHISHI 6812070657087	3) 1810 SILA PLACE, WESTONARIA, RANDFONTEIN, 1759 KAGISO JHB BARA TRANSPORT SERVICES
4) not available New OL	5) 1 x 15 (Seating)
6)	Gazette Number: GPGWR279(NEW APPLICATIONS) (02 May 2017)

7.1.) Proposed List of Routes

7.1.1.1. LERATONG HOSPITAL MAIN TAXI RANK (Origin), JOHANNESBURG PARK CITY MAIN TAXI RANK (Destination) -GPWRDMKJBTS0601(1001H91001KS10053947)DEPART FROM LERATONG HOSPITAL MAIN TAXI RANK, TURN RIGHT INTO ADCOCK STREET, PROCEED TO THE INTERCECTION AND TURN LEFT INTO MAIN REEF ROAD, PROCEED PASS ROODEPOORT, PASS ROBERTSVILLE, PASS STORMHILL, PASS HIGH GATE SHOPPING CENTER, PROCEED WITH R41 PASS CRISIS, PAS FORDSBURG, PROCEDD PASS JHB CENTRAL POLICE STATION INTO MARKET STREET, TURN LEFT INTO SOUR STREET, PROCEED AND TURN RIGHT INTO BREE STREE, PROCEED AND TURN LEFT INTO RISSIK STREET, TURN RIGHT INTO DE VILLIERS STREET, TURN LEFT INTO WANDERES STREET, PROCEED INTO JHB PARK CITY MAIN TAXI RANK.

RETURN TRIP: TURN RIGHT INTO WONDERES STREET, TURN RIGHT INTO DE VILLIERS, TURN RIGHT INTO RISSKIK, PROCEED AND TURN LEFT INTO WOLMARANS STREET, PROCEED AND TURN RIGHT INTO MI SOUTH, TURN RIGHT INTO M2 WEST ROODEPORT, PROCEED INTO MAIN REEF ROAD AND TURN RIGHT INTO ADCOCK STREET AND TURN LEFT INTO LERATONG HOSPITAL MAIN TAXI RANK DURING THE TRIPS, BOTH TO AND FROM THERE ARE DROP OFFS AND LOADS.

7.1.1.2. KRUGERSDORP STATION MAIN TAXI RANK (Origin), JOHANNESBURG PARK CENTRAL TAXI RANK/JACK MINCER (Destination) - GPWRDMKJBTS0602(1000CE1001KS10053948)DEPART FROM KRUGERSDORP STATION MAIN TAXI RANK,TURN RIGHT INTO MARKET STREET, PROCEED AND TURN RIGHT INTO LUIPARD STREET, PROCEED INTO MAIN ROAD, PROCEED AND PASS LUIPARDSVLEI STATION, PROCEED AND TURN RIGHT INTO ONDERKKERS ROAD, PROCEED RIGHT UP TO BRAAMFONTEIN, PROCEED INTO SMITH STREET, TURN RIGHT

^{7.1.1.)} Minibus taxi-type service

INTO HARRISON, TURN LEFT INTO DEVILLIERS, TURN LEFT INTO WONDERES AND LEFT INTO JHB PARK CITY MAIN TAXI RANK. BACK THE SAME ROUTE

DURING THE TRIPS, BOTH TO AND FROM THERE ARE DROP OFFS AND PICK-UPS, UP-TO AND AFTER HENDRIEK POTGIETER.

7.1.1.3. SWANNEVILLE (LUSAKA) EXT 2&3 MAIN TAXI RANK (Origin), JOHANNESBURG PARK CITY MAIN TAXI RANK (Destination) - GPWRDMKJBTS0603(1001HF1001KS10053949)DEPART FROM SWANNEVILLE (LUSAKA) EXT 2 AND 3, TURN RIGHT INTO THIRD AVENUE, PROCEED AND TURN LEFT INTO FIRST AVENUE, PROCEED AND TURN RIGHT INTO MAIN REEF ROAD RIGHT THROUGH TO JHB, PROCEED INTO MARKET STREET AND TURN LEFT INTO SOUR STREET, TURN RIGHT INTO BREE STREET AND TURN LEFT INTO RISSIK AND LEFT INTO WANDERES, TURN LEFT INTO THE PARK CITY MAIN TAXI RANK

RETURN TRIP:

FROM JHB PARK CITY MAIN TAXI RANK, TURN RIGHT INTO WANDERERS STREET, TURN RIGHT INTO DE VILIERS, TURN RIGHT INTO RISSIK STREET, PROCEED AND TURN LEFT INTO WOLMARANS STREET, PROCEED AND TURN RIGHT INTO M1 SOUTH, PROCEED AND TURN RIGHT INTO M2 WEST, PROCEED AND TURN LEFT INTO MAIN REEF ROAD STRAIGHT RIGHT THROUGH UNTILL YOU TURN LEFT INTO FIRST AVENUE, TURN RIGHT INTO THIRD AVENUE, TURN LEFT INTO THE SWANNEVILLE (LUSAKA) MAIN TAXI RANK EXT 2 AND 3

DURING THE TRIPS, BOTH TO AND FROM THERE ARE DROP OFFS AND PICK-UPS, UP-TO AND AFTER HIGH GATE SHOPPNG CENTER.

7.1.1.4. SWANEVILLE (LUSAKA) TEMPORARY ALLOCATED TAXI RANK AT THE BEGINNING OF SAN PIPER STREET (Origin), JOHANNESBURG PARK CITY MAIN TAXI RANK (Destination) -GPWRDMKJBTS0604(1001HF1001KS10053950)DEPART FROM SWANEVILLE(LUSAKA) TEMPORARY ALLOCATED TAXI RANK AT THE BEGINNING OF SAN PIPER STREET,PROCEED AND TURN RIGHT INTO GEBA STREET, PROCEED AND TURN RIGHT INTO MAIN REEF ROAD RIGHT THROUGH TO JHB, PROCEED INTO MARKET STREET AND TURN LEFT INTO SAUER STREET, TURN RIGHT INTO BREE STREET AND TURN LEFT INTO RISSIK, TURN RIGHT INTO DE VILLIERS AND LEFT INTO WANDERES, TURN LEFT INTO THE PARK CITY MAIN TAXI RANK

RETURN TRIP :

FROM JHB PARK CITY MAIN TAXI RANK, TURN RIGHT INTO WANDERERS STREET, TURN RIGHT INTO DE VILIERS, TURN RIGHT INTO RISSIK STREET, PROCEED AND TURN LEFT INTO WOLMARANS STREET, PROCEED AND TURN RIGHT INTO M1 SOUTH, PROCEED AND TURN RIGHT INTO M2 WEST, PROCEED AND TURN LEFT INTO MAIN REEF ROAD STRAIGHT RIGHT THROUGH UNTILL YOU TURN LEFT INTO GEBA STREET, TURN LEFT INTO SAN PIPER STREET,PROCEED TO SWANEVILLE (LUSAKA) TEMPORARY ALLOCATED TAXI RANK AT THE BEGINNING OF SAN PIPER STREET.

DURING THE TRIPS, BOTH TO AND FROM THERE ARE DROP OFFS AND PICK-UPS, UP-TO HIGHGATE AND AFTER HIGHGATE ON RETURN TRIPS.

- 7.1.1.5. LERATONG HOSPITAL MAIN TAXI RANK (Origin), BARAGWANATH MAIN TAXI RANK (JOHANNESBURG) (Destination) - GPWRDMKJBTS0605(1001FB1001GE10053951)DEPART FROM LERATONG HOSPITAL MAIN TAXI RANK, TURN RIGHT INTO ADCOCK ROAD, PROCEED INTO IMPALA ROAD RIGHT THROUGH UP TO PROTEA GLEN, TURN LEFT BOULEVARD ROAD, PROCEED TO MDLALOSE ROAD, TURN RIGHT INTO NDABA STREET, TURN LEFT INTO M68, PROCEED RIGHT THROUGH UP TO BARAGWANATH HOSPTAL MAIN TAXI RANK. RETURN USING SAME ROUTE DURING THE TRIPS TO BARAGWANATH HOSPITAL MAIN TAXI RANK THERE IS ONLY OFFLOADING AND PICK-UPS ON RETURN TRIPS ONLY.
- 7.1.1.6. SWANEVILLE (LUSAKA) TEMPORARY ALLOCATED TAXI RANK AT THE BEGINNING OF SAN PIPER STREET (Origin), BARAGWANATH MAIN TAXI RANK (JOHANNESBURG) (Destination) -GPWRDMKJBTS0606(1001HF1001GE10053952)DEPART FROM SWANNEVILLE (LUSAKA) TEMPORARY ALLOCATED TAXI RANK AT THE BEGINNING OF SAN PIPER STREET, PROCEED AND TURN RIGHT INTO MAIN REEF ROAD, PRCEED AND TURN LEFT INTO IMPALA ROAD RIGHT THROUGH UP TO PROTEA GLEN, TURN LEFT INTO BOULEVARD ROAD, PROCEED TO MDLALOSE ROAD, TURN RIGHT INTO INDABA DRIVE, TURN LEFT INTO M68, PROCEED RIGHT THROUGH UP TO BARAGWANATH HOSPTAL MAIN TAXI RANK. RETURN USING SAME ROUTE DURING THE TRIPS TO BARAGWANATH HOSPITAL MAIN TAXI RANK THERE IS ONLY OFFLOADING AND

DURING THE TRIPS TO BARAGWANATH HOSPITAL MAIN TAXI RANK THERE IS ONLY OFFLOADING AND PICK-UPS ON RETURN TRIPS ONLY.

- 7.1.1.7. LERATONG HOSPITAL MAIN TAXI RANK (Origin), LENASIA STATION MAIN TAXI RANK (Destination) -GPWRDMKJBTS0607(1001FB1001HJ10053953)DEPART FROM LERATONG MAIN TAXI RANK, TURN RIGHT INTO ADCOCK ROAD, ENTER INTO IMPALA ROAD, PROCEED INTO R558, PASS GREEN VILLAGE AND PROTEA GLEN T-JUCTION, TURN LEFT INTO R559, CROSS POTCH ROAD. TURN LEFT INTO R558 TO LENZ/SYFERFONTEIN. PROCEED ON R558 LENS ROAD, CROSS OVER RAIL LINE AND TURN RIGHT INTO LENASIA DRIVE - INTO THE LENASIA STATION MAIN RANK ON THE LEFT. VARIOUS PICK-UPS AND DROP-OFFS ALONG THE ROAD TO AND FROM
- 7.1.1.8. SWANEVILLE (LUSAKA) TEMPORARY ALLOCATED TAXI RANK AT THE BEGINNING OF SAN PIPER STREET (Origin), RANDFONTEIN MAIN TAXI RANK (Destination) - GPWRDMKJBTS0608(1001HF1001G510053954)FROM SWANEVILLE MAIN TAXI RANK ROAD PASS EXT 12, ENTER GEBA STREET INTO KAGISO AVENUE, TURN LEFT INTO MAIN REEF ROAD, R41, PROCEED AND TURN RIGHT INTO M13, ALTERNATIVELY STRAIGHT THROUGHT R41 UNTIL YOU ENTER OLD MAIN REEF ROAD, ENTER AZAADVILLE, TURN LEFT INTO TAJ MAHAL, TURN RIGHT INTO AZAADVILE AVE, TURN RIGHT INTO OLD MAIN REEF ROAD, PASS PONGWENI, TURN LEFT INTO MAIN REEF R28, TURN INTO CEMETRY RD, LEFT INTO RAILWAY STREET, TURN RIGHT INTO SUTHERLAND, TURN RIGHT INTO THE STATION MAIN TAXI RANK. RETURN BACK THE SAME ROUTE.

DROP OFF IN AZAADVILLE ON FORWARD TRIP AND PICK UP ON RETURN TRIP.

7.1.1.9. SWANNEVILLE (LUSAKA) EXT 2&3 MAIN TAXI RANK (Origin), RANDFONTEIN STATION MAIN TAXI RANK (Destination) - GPWRDMKJBTS0609(1001HF1001G110053955)FORM SWANNEVILLE (LUSAKA) EXT2 & 3 MAIN TAXI RANK, TURN RIGHT INTO THIRD AVE, TURN LEFT INTO FIRST AVE, TURN LEFT INTO MAIN FEEF RD R41, PROCEED AND TURN LEFT INTO MALGHUM RD, PASS RANDFONTEIN POLICE STATION INTO SUTHERLAND AVE, TURN RIGHT INTO STATION RD INTO MAIN RANK

RETURN ROUTE: FROM THE STATION MAIN RANK TURN LEFT INTPO STATION MAIN RD, ENTER RAILWAY STREET, TURN RIGHT INTO 9TH STREET TURN LEFT INTO MAIN REEF RD R28, TURN RIGHT INTO MAIN REEF RD R41, TURN RIGHT INTO FIRST AVE, TURN RIGHT INTO THIRD AVE AND ENTER THE MAIN RANK

FROM MALGHUM RD DROP OFF ONLY ALONG THE RD ON THE FOWARD TRI, BACK TRIPS PICK-UPS ONLY AS FROM R41

7.1.1.1 SWANNEVILLE (LUSAKA) EXT 2&3 MAIN TAXI RANK (Origin), KRUGERSDORP PRETORIA STREET MAIN TAXI RANK (Destination) - GPWRDMKJBTS0610(1001HF1001GA00053956)FROM SWANNEVILLE (LUSAKA) MAIN TAXI RANK EXT 2 & 3, TURN RIGHT INTO FIRST AVENUE, PROCEED TO THE T-JUNCTION AND TURN RIGHT INTO R41, TURN LEFT INTO M13, PROCEED TO R28 AND TURN LEFT, TURN RIGHT INTO MONUMENT STREET, TURN RIGHT INTO KRUGER STREET, TURN LEFT INTO COMMISSIONER STREET, TURN RIGHT INTO FOUNTAIN STREET AND ENTER THE KRUGERSDORP PRETORIA STREET MAIN TAXI RANK.

RETURN TRIP

FROM KRUGERSDORP PRETORIA STREET MAIN TAXI RANK, TURN LEFT INTO PRETOIA STREET, TURN RIGHT INTO PARDEKRAAL AVENUE, PROCEED TO M13, TURN RIGHT INTO MAIN REEF RD R41, TURN LEFT INTO FIRST AVE, TURN RIGHT INTO THIRD AVE LEADING TO THE SWANNEVILLE (LUSAKA) MAIN TAXI RANK EXT 2 AND 3

FORWAD PICK UP ALONG THE ROUTE TO KRUGERSDORP, ON RETURN TRIP START PICK UP FROM M13.

7.1.1.1 SWANEVILLE (LUSAKA) TEMPORARY ALLOCATED TAXI RANK AT THE BEGINNING OF SAN PIPER STREET (Origin), LERATONG HOSPITAL MAIN TAXI RANK (Destination) -GPWRDMKJBTS0611(1001HF1001FB00053957)FROM SWANEVILLE (LUSAKA) TEMPORARY ALLOCATED TAXI RANKB AT THE BEGINNING OF SAN PIPER STREET , ENTER SAN PIPER, PASS EXT 12, TURN RIGHT GEBA STREET, TURN RIGHT INTO MAIN REEF RD R41, TURN LEFT INTO ADCOCK, TURN LEFT INTO THE LERATONG HOSPITAL MAIN TAXI RANK

FROM, TURN RIGHT INTO ADCOCK, TURN RIGHT INTO MAIN REEF RD R41, TURN LEFT INTO GEBA TREET, TURN LEFT INTO SAN PIPER AND ENTER THE SWANNEVILLVE (LUSAKA) TEMPORARY ALLOCATED MAIN TAXI RANK AT THE BEGINING LEFT ONTO SWANEVILLE ROAD VIA EXTENSION 12, TURN RIGHT INTO MAIN REEF ROAD R41,TURN LEFT INTO IMPALA ROAD RANK ON THE LEFT SIDE SAME IN RETURN.

PICK UP ON FORWARD TRIP AND RETURN TRIP ALONG THE ROUTE

7.1.1.1 SWANNEVILLE (LUSAKA) EXT 2&3 MAIN TAXI RANK (Origin), LERATONG HOSPITAL MAIN TAXI RANK (Destination)

- GPWRDMKJBTS0612(1001HF1001FB00053958)FROM SWANNEVILLE (LUSAKA) MAIN TAXI RANK EXT 2 & 3 , TURN RIGHT INTO 3RD, TURN LEFT INTO 1ST AVE, TURN RIGHT INTO R41 MAIN REEF RD, PASS EXT12, PROCEED TO LERATONG HOSPITAL, TURN LEFT INTO ADCOCK, TURN LEFT INTO LERATONG HOSPITAL MAIN TAXI RANK

RETURN ROUTE,

FROM THE LERATON HOSPITAL MAIN TAXI RANK, TURN RIGHT INTO ADCOCK, TURN RIGHT INTO MAIN REEF R41, PROCEED ALONG R41, TURN LEFT INTO 1ST, TURN RIGHT INTO 3RD AVE AND ENTER ENTER SWANNEVILLE (LUSAKA) MAIN TAXI RANK EXT 2 & 3

FORWARD AND RETURN TRIPS DROP OFFS AND PICK UPS ALONG THE ROUTE

7.1.1.1 SWANEVILLE (LUSAKA) TEMPORARY ALLOCATED TAXI RANK AT THE BEGINNING OF SAN PIPER STREET (Origin), ROODEPOORT AT LAPIES TEMPORARY TAXI RANK IN VAN WYK STREET (Destination) -GPWRDMKJBTS0613(1001HF1001HI10053959)FROM SWANNEVILLE TEMPORARY ALLOCATED TAXI RANK AT THE BEGINNING OF SAN PIPER STREET , PROCEED AND TURN RIGHT INTO GEBA STREET, PASS EXT 12 TURN RIGHT INTO MAIN REEF RD R41, PASS WITPOORTJIE INTO ROODEPOORT, TURN LEFT INTO DURBAN DEEP CROSSING INTO GUSTAV RD, TURN LEFT INTO GOUD, JOIN HADEL STREET, TURN RIGHT INTO PRESIDENT SQUARE STREET, JOIN VAN WYK, ENTER TEMPORARY RANK AT CONER VAN WYK AND GOVERNMENT STREETS,

RETURN,

FROM ROODEPOORT AT LAPIES TEMPORARY TAXI RAXI RANK IN VAN WYK STREET TURN RIGHT INTO GOV STREET, TURN RIGHT INTO MARE STREET, TURN LEFT INTO GUSTAV, TURN RIGHT INTO MAIN REEF RD R41, PROCEED ALONG R41, TURN LEFT INTO GEBA STREET, TURN LEFT INTO SAN PIPER AND ENTER SWANNEVILLE TEMPORARY ALLOCATED TAXI RANK AT THE BEGINNING OF SAN PIPER STREET

PICK UPS AND DROP OFFS ON BOTH FORWARD AND RETURN TRIPS ALONG THE ROUTE

7.1.1.1 TSEPISONG LOCATION EXT 1 MAIN TAXI RANK (Origin), JOHANNESBURG (FRAZER STREET) TEMPORARY ALLOCATED STREET (Destination) - GPWRDMKJBTS0616(1001HI1001RY00053963)FROM TSIPISONG LOCATION EXT 1 MAIN TAXI RANK, PROCEED TO EXT 2 MAIN RANK PICK UP POINT, PROCEED AND TURN LEFT INTO TO IMPALA RD, TURN RIGHT INTO MAIN REEF RD, PROCEED PASS ROODEPOORT, PASS ROBERTSVILLE, PASS STORMHILL, PASS HIGH GATE SHOPPING CENTER, PROCEED WITH R41 PASS CRISIS, PAS FORDSBURG, PROCEDD PASS JHB CENTRAL POLICE STATION INTO MARKET STREET, TURN LEFT INTO SOUR STREET, PROCEED AND TURN RIGHT INTO BREE STREET, TURN RIGHT INTO FRAZER STREET, ENTER TEMPORARY ALLOCATED TAXI RANK.

RETURN TRIP, TURN RIGHT INTO JEPPE, TURN RIGHT INTO SAUER STREET, STRAIGHT ALONG QUEEN ELIZABERTH BRIDGE, PROCEED AND TURN LEFT INTO WOLMARANS STREET, PROCEED AND TURN RIGHT INTO MI SOUTH, TURN RIGHT INTO M2 WEST ROODEPORT, PROCEED INTO MAIN REEF ROAD. TURN LEFT INTO IMPALA AND RIGHT INTO TSEPISONG LOCATION EXT 2 PICK UP POINT AND PROCEED TO EXT 1 MAIN TAXI RANK.

ON BACKWARD TRIP PICK UP FROM HIGHGATE, FORWARD TRIP ONLY OFFLOAD FROM HIGHGATE TO JHB

7.1.1.1 TSEPISONG LOCATION EXT 1 MAIN TAXI RANK (Origin), LENASIA MAIN TAXI RANK (Destination) -GPWRDMKJBTS0617(1001HI1001HJ00053964)FROM TSEPISONG LOCATION EXT 1 MAIN TAXI RANK, PROCEED TO EXT 2 MAIN RANK PICK UP POINT, ENTER INTO IMPALA ROAD,PROCEED INTO R558, PASS GREEN VILLAGE AND PROTEA GLEN T-JUCTION, TURN LEFT INTO R559, CROSS POTCH ROAD. TURN LEFT INTO R558 TO LENZ/SYFERFONTEIN. PROCEED ON R558 LENS ROAD, CROSS OVER RAIL LINE AND TURN RIGHT INTO LENASIA DRIVE - INTO THE LENASIA STATION MAIN RANK ON THE LEFT. RETURN BACK THE SAME ROUTE

VARIOUS PICK-UPS AND DROP-OFFS ALONG THE ROAD TO AND FROM

7.1.1.1 SWANNEVILLE (LUSAKA) EXT 2&3 MAIN TAXI RANK (Origin), KRUGERSDORP (PRETORIUS STREET) TAXI RANK (Destination) - GPWRDMKJBTS0614(1001HF1000CE00053960)FROM RIETVLEI EXT 1 VIA EXT 2 & 3, TURN RIGHT INTO MAIN REEF ROAD, LEFT INTO K13 TO KRUGERSDORP, PRETORIUS STREET TAXI RANK. SAME IN RETURN

CANCELLED REFER TO ROUTE WRDM0152

7.1.1.1 TSEPISONG LOCATION EXT 1 MAIN TAXI RANK (Origin), BARAGWANATH MAIN TAXI RANK (JOHANNESBURG) (Destination) - GPWRDMKJBTS0615(1001HI1001GE00053962)FROM TSEPISONG LOCATION EXT 1 MAIN TAXI

RANK, PROCEED TO EXT 2 MAIN RANK PICK UP POINT,

PROCEED INTO IMPALA ROAD RIGHT THROUGH UP TO PROTEA GLEN, TURN LEFT INTO BOULEVARD ROAD, PROCEED TO MDLALOSE ROAD, TURN RIGHT INTO NDABA STREET, TURN LEFT INTO M68, PROCEED RIGHT THROUGH UP TO BARAGWANATH HOSPTAL MAIN TAXI RANK. RETURN USING SAME ROUTE

DURING THE TRIPS TO BARAGWANATH HOSPITAL MAIN TAXI RANK THERE IS ONLY OFFLOADING AND PICK-UPS ON RETURN TRIPS ONLY.

1) AOGPGP0121622 2) RM MASHISHI 6812070657087	3) 1810 SILA PLACE, WESTONARIA, RANDFONTEIN,
6	1759 KAGISO JHB BARA TRANSPORT SERVICES
4) not available New OL6)	5) 1 x 15 (Seating) Gazette Number: GPGWR279(NEW APPLICATIONS) (02 May 2017)

7.1.) Proposed List of Routes

7.1.1.) Minibus taxi-type service

7.1.1.1. TSEPISONG LOCATION EXT 1 MAIN TAXI RANK (Origin), BARAGWANATH MAIN TAXI RANK (JOHANNESBURG) (Destination) - GPWRDMKJBTS0615(1001HI1001GE00053962)FROM TSEPISONG LOCATION EXT 1 MAIN TAXI RANK, PROCEED TO EXT 2 MAIN RANK PICK UP POINT, PROCEED INTO IMPALA ROAD RIGHT THROUGH UP TO PROTEA GLEN, TURN LEFT INTO BOULEVARD ROAD, PROCEED TO MDLALOSE ROAD, TURN RIGHT INTO NDABA STREET, TURN LEFT INTO M68, PROCEED RIGHT THROUGH UP TO BARAGWANATH HOSPTAL MAIN TAXI RANK. RETURN USING SAME ROUTE DURING THE TRIPS TO BARAGWANATH HOSPITAL MAIN TAXI RANK THERE IS ONLY OFFLOADING AND PICK-UPS ON RETURN TRIPS ONLY.

7.1.1.2. TSEPISONG LOCATION EXT 1 MAIN TAXI RANK (Origin), JOHANNESBURG (FRAZER STREET) TEMPORARY ALLOCATED STREET (Destination) - GPWRDMKJBTS0616(1001HI1001RY00053963)FROM TSIPISONG LOCATION EXT 1 MAIN TAXI RANK, PROCEED TO EXT 2 MAIN RANK PICK UP POINT, PROCEED AND TURN LEFT INTO TO IMPALA RD, TURN RIGHT INTO MAIN REEF RD, PROCEED PASS ROODEPOORT, PASS ROBERTSVILLE, PASS STORMHILL, PASS HIGH GATE SHOPPING CENTER, PROCEED WITH R41 PASS CRISIS, PAS FORDSBURG, PROCEDD PASS JHB CENTRAL POLICE STATION INTO MARKET STREET, TURN LEFT INTO SOUR STREET, PROCEED AND TURN RIGHT INTO BREE STREET, TURN RIGHT INTO FRAZER STREET, ENTER TEMPORARY ALLOCATED TAXI RANK.

RETURN TRIP, TURN RIGHT INTO JEPPE, TURN RIGHT INTO SAUER STREET, STRAIGHT ALONG QUEEN ELIZABERTH BRIDGE, PROCEED AND TURN LEFT INTO WOLMARANS STREET, PROCEED AND TURN RIGHT INTO MI SOUTH, TURN RIGHT INTO M2 WEST ROODEPORT, PROCEED INTO MAIN REEF ROAD. TURN LEFT INTO IMPALA AND RIGHT INTO TSEPISONG LOCATION EXT 2 PICK UP POINT AND PROCEED TO EXT 1 MAIN TAXI RANK.

ON BACKWARD TRIP PICK UP FROM HIGHGATE, FORWARD TRIP ONLY OFFLOAD FROM HIGHGATE TO JHB

7.1.1.3. SWANEVILLE (LUSAKA) TEMPORARY ALLOCATED TAXI RANK AT THE BEGINNING OF SAN PIPER STREET (Origin), BARAGWANATH MAIN TAXI RANK (JOHANNESBURG) (Destination) -GPWRDMKJBTS0606(1001HF1001GE10053952)DEPART FROM SWANNEVILLE (LUSAKA) TEMPORARY ALLOCATED TAXI RANK AT THE BEGINNING OF SAN PIPER STREET, PROCEED AND TURN RIGHT INTO MAIN REEF ROAD, PRCEED AND TURN LEFT INTO IMPALA ROAD RIGHT THROUGH UP TO PROTEA GLEN, TURN LEFT INTO BOULEVARD ROAD, PROCEED TO MDLALOSE ROAD, TURN RIGHT INTO INDABA DRIVE, TURN LEFT INTO M68, PROCEED RIGHT THROUGH UP TO BARAGWANATH HOSPTAL MAIN TAXI RANK. RETURN USING SAME ROUTE DURING THE TRIPS TO BARAGWANATH HOSPITAL MAIN TAXI RANK THERE IS ONLY OFFLOADING AND PICK-UPS ON RETURN TRIPS ONLY.

7.1.1.4. LERATONG HOSPITAL MAIN TAXI RANK (Origin), LENASIA STATION MAIN TAXI RANK (Destination) -GPWRDMKJBTS0607(1001FB1001HJ10053953)DEPART FROM LERATONG MAIN TAXI RANK, TURN RIGHT INTO ADCOCK ROAD, ENTER INTO IMPALA ROAD, PROCEED INTO R558, PASS GREEN VILLAGE AND PROTEA GLEN T-JUCTION, TURN LEFT INTO R559, CROSS POTCH ROAD. TURN LEFT INTO R558 TO LENZ/SYFERFONTEIN. PROCEED ON R558 LENS ROAD, CROSS OVER RAIL LINE AND TURN RIGHT INTO LENASIA DRIVE - INTO THE LENASIA STATION MAIN RANK ON THE LEFT. VARIOUS PICK-UPS AND DROP-OFFS ALONG THE ROAD TO AND FROM

7.1.1.5. TSEPISONG LOCATION EXT 1 MAIN TAXI RANK (Origin), LENASIA MAIN TAXI RANK (Destination) -GPWRDMKJBTS0617(1001HI1001HJ00053964)FROM TSEPISONG LOCATION EXT 1 MAIN TAXI RANK, PROCEED TO EXT 2 MAIN RANK PICK UP POINT, ENTER INTO IMPALA ROAD,PROCEED INTO R558, PASS GREEN VILLAGE AND PROTEA GLEN T-JUCTION, TURN LEFT INTO R559, CROSS POTCH ROAD. TURN LEFT INTO R558 TO LENZ/SYFERFONTEIN. PROCEED ON R558 LENS ROAD, CROSS OVER RAIL LINE AND TURN RIGHT INTO LENASIA DRIVE - INTO THE LENASIA STATION MAIN RANK ON THE LEFT. RETURN BACK THE SAME ROUTE

VARIOUS PICK-UPS AND DROP-OFFS ALONG THE ROAD TO AND FROM

7.1.1.6. SWANEVILLE (LUSAKA) TEMPORARY ALLOCATED TAXI RANK AT THE BEGINNING OF SAN PIPER STREET (Origin), ROODEPOORT AT LAPIES TEMPORARY TAXI RANK IN VAN WYK STREET (Destination) -GPWRDMKJBTS0613(1001HF1001HI10053959)FROM SWANNEVILLE TEMPORARY ALLOCATED TAXI RANK AT THE BEGINNING OF SAN PIPER STREET , PROCEED AND TURN RIGHT INTO GEBA STREET, PASS EXT 12 TURN RIGHT INTO MAIN REEF RD R41, PASS WITPOORTJIE INTO ROODEPOORT, TURN LEFT INTO DURBAN DEEP CROSSING INTO GUSTAV RD, TURN LEFT INTO GOUD, JOIN HADEL STREET, TURN RIGHT INTO PRESIDENT SQUARE STREET, JOIN VAN WYK, ENTER TEMPORARY RANK AT CONER VAN WYK AND GOVERNMENT STREETS,

RETURN,

FROM ROODEPOORT AT LAPIES TEMPORARY TAXI RAXI RANK IN VAN WYK STREET TURN RIGHT INTO GOV STREET, TURN RIGHT INTO MARE STREET, TURN LEFT INTO GUSTAV, TURN RIGHT INTO MAIN REEF RD R41, PROCEED ALONG R41, TURN LEFT INTO GEBA STREET, TURN LEFT INTO SAN PIPER AND ENTER SWANNEVILLE TEMPORARY ALLOCATED TAXI RANK AT THE BEGINNING OF SAN PIPER STREET

PICK UPS AND DROP OFFS ON BOTH FORWARD AND RETURN TRIPS ALONG THE ROUTE

7.1.1.7. SWANNEVILLE (LUSAKA) EXT 2&3 MAIN TAXI RANK (Origin), KRUGERSDORP (PRETORIUS STREET) TAXI RANK (Destination) - GPWRDMKJBTS0614(1001HF1000CE00053960)FROM RIETVLEI EXT 1 VIA EXT 2 & 3, TURN RIGHT INTO MAIN REEF ROAD, LEFT INTO K13 TO KRUGERSDORP, PRETORIUS STREET TAXI RANK. SAME IN RETURN

CANCELLED REFER TO ROUTE WRDM0152

7.1.1.8. SWANEVILLE (LUSAKA) TEMPORARY ALLOCATED TAXI RANK AT THE BEGINNING OF SAN PIPER STREET (Origin), RANDFONTEIN MAIN TAXI RANK (Destination) - GPWRDMKJBTS0608(1001HF1001G510053954)FROM SWANEVILLE MAIN TAXI RANK ROAD PASS EXT 12, ENTER GEBA STREET INTO KAGISO AVENUE, TURN LEFT INTO MAIN REEF ROAD, R41, PROCEED AND TURN RIGHT INTO M13, ALTERNATIVELY STRAIGHT THROUGHT R41 UNTIL YOU ENTER OLD MAIN REEF ROAD, ENTER AZAADVILLE, TURN LEFT INTO TAJ MAHAL, TURN RIGHT INTO AZAADVILE AVE, TURN RIGHT INTO OLD MAIN REEF ROAD, PASS PONGWENI, TURN LEFT INTO MAIN REEF R28, TURN INTO CEMETRY RD, LEFT INTO RAILWAY STREET, TURN RIGHT INTO SUTHERLAND, TURN RIGHT INTO THE STATION MAIN TAXI RANK. RETURN BACK THE SAME ROUTE.

DROP OFF IN AZAADVILLE ON FORWARD TRIP AND PICK UP ON RETURN TRIP.

7.1.1.9. SWANNEVILLE (LUSAKA) EXT 2&3 MAIN TAXI RANK (Origin), RANDFONTEIN STATION MAIN TAXI RANK (Destination) - GPWRDMKJBTS0609(1001HF1001G110053955)FORM SWANNEVILLE (LUSAKA) EXT2 & 3 MAIN TAXI RANK, TURN RIGHT INTO THIRD AVE, TURN LEFT INTO FIRST AVE, TURN LEFT INTO MAIN FEEF RD R41, PROCEED AND TURN LEFT INTO MALGHUM RD, PASS RANDFONTEIN POLICE STATION INTO SUTHERLAND AVE, TURN RIGHT INTO STATION RD INTO MAIN RANK

RETURN ROUTE: FROM THE STATION MAIN RANK TURN LEFT INTPO STATION MAIN RD, ENTER RAILWAY STREET, TURN RIGHT INTO 9TH STREET TURN LEFT INTO MAIN REEF RD R28, TURN RIGHT INTO MAIN REEF RD R41, TURN RIGHT INTO FIRST AVE, TURN RIGHT INTO THIRD AVE AND ENTER THE MAIN RANK

FROM MALGHUM RD DROP OFF ONLY ALONG THE RD ON THE FOWARD TRI, BACK TRIPS PICK-UPS ONLY AS FROM R41

7.1.1.1 SWANNEVILLE (LUSAKA) EXT 2&3 MAIN TAXI RANK (Origin), KRUGERSDORP PRETORIA STREET MAIN TAXI RANK (Destination) - GPWRDMKJBTS0610(1001HF1001GA00053956)FROM SWANNEVILLE (LUSAKA) MAIN TAXI RANK EXT 2 & 3, TURN RIGHT INTO FIRST AVENUE, PROCEED TO THE T-JUNCTION AND TURN RIGHT INTO R41, TURN LEFT INTO M13, PROCEED TO R28 AND TURN LEFT, TURN RIGHT INTO MONUMENT STREET, TURN RIGHT INTO KRUGER STREET, TURN LEFT INTO COMMISSIONER STREET, TURN RIGHT INTO FOUNTAIN

STREET AND ENTER THE KRUGERSDORP PRETORIA STREET MAIN TAXI RANK.

RETURN TRIP

FROM KRUGERSDORP PRETORIA STREET MAIN TAXI RANK, TURN LEFT INTO PRETOIA STREET, TURN RIGHT INTO PARDEKRAAL AVENUE, PROCEED TO M13, TURN RIGHT INTO MAIN REEF RD R41, TURN LEFT INTO FIRST AVE, TURN RIGHT INTO THIRD AVE LEADING TO THE SWANNEVILLE (LUSAKA) MAIN TAXI RANK EXT 2 AND 3

FORWAD PICK UP ALONG THE ROUTE TO KRUGERSDORP, ON RETURN TRIP START PICK UP FROM M13.

7.1.1.1 SWANEVILLE (LUSAKA) TEMPORARY ALLOCATED TAXI RANK AT THE BEGINNING OF SAN PIPER STREET (Origin), LERATONG HOSPITAL MAIN TAXI RANK (Destination) -GPWRDMKJBTS0611(1001HF1001FB00053957)FROM SWANEVILLE (LUSAKA) TEMPORARY ALLOCATED TAXI RANKB AT THE BEGINNING OF SAN PIPER STREET , ENTER SAN PIPER, PASS EXT 12, TURN RIGHT GEBA STREET, TURN RIGHT INTO MAIN REEF RD R41, TURN LEFT INTO ADCOCK, TURN LEFT INTO THE LERATONG HOSPITAL MAIN TAXI RANK

FROM, TURN RIGHT INTO ADCOCK, TURN RIGHT INTO MAIN REEF RD R41, TURN LEFT INTO GEBA TREET, TURN LEFT INTO SAN PIPER AND ENTER THE SWANNEVILLVE (LUSAKA) TEMPORARY ALLOCATED MAIN TAXI RANK AT THE BEGINING LEFT ONTO SWANEVILLE ROAD VIA EXTENSION 12, TURN RIGHT INTO MAIN REEF ROAD R41, TURN LEFT INTO

LEFT ONTO SWANEVILLE ROAD VIA EXTENSION 12, TURN RIGHT INTO MAIN REEF ROAD R41, TURN LEFT INTO IMPALA ROAD RANK ON THE LEFT SIDE SAME IN RETURN.

PICK UP ON FORWARD TRIP AND RETURN TRIP ALONG THE ROUTE

7.1.1.1 SWANNEVILLE (LUSAKA) EXT 2&3 MAIN TAXI RANK (Origin), LERATONG HOSPITAL MAIN TAXI RANK (Destination) - GPWRDMKJBTS0612(1001HF1001FB00053958)FROM SWANNEVILLE (LUSAKA) MAIN TAXI RANK EXT 2 & 3 , TURN RIGHT INTO 3RD, TURN LEFT INTO 1ST AVE, TURN RIGHT INTO R41 MAIN REEF RD, PASS EXT12, PROCEED TO LERATONG HOSPITAL, TURN LEFT INTO ADCOCK, TURN LEFT INTO LERATONG HOSPITAL MAIN TAXI RANK

RETURN ROUTE,

FROM THE LERATON HOSPITAL MAIN TAXI RANK, TURN RIGHT INTO ADCOCK, TURN RIGHT INTO MAIN REEF R41, PROCEED ALONG R41, TURN LEFT INTO 1ST, TURN RIGHT INTO 3RD AVE AND ENTER ENTER SWANNEVILLE (LUSAKA) MAIN TAXI RANK EXT 2 & 3

FORWARD AND RETURN TRIPS DROP OFFS AND PICK UPS ALONG THE ROUTE

7.1.1.1 KRUGERSDORP STATION MAIN TAXI RANK (Origin), JOHANNESBURG PARK CENTRAL TAXI RANK/JACK MINCER (Destination) - GPWRDMKJBTS0602(1000CE1001KS10053948)DEPART FROM KRUGERSDORP STATION MAIN TAXI RANK,TURN RIGHT INTO MARKET STREET, PROCEED AND TURN RIGHT INTO LUIPARD STREET, PROCEED INTO MAIN ROAD, PROCEED AND PASS LUIPARDSVLEI STATION, PROCEED AND TURN RIGHT INTO ONDERKKERS ROAD, PROCEED RIGHT UP TO BRAAMFONTEIN, PROCEED INTO SMITH STREET, TURN RIGHT INTO HARRISON, TURN LEFT INTO DEVILLIERS, TURN LEFT INTO WONDERES AND LEFT INTO JHB PARK CITY MAIN TAXI RANK. BACK THE SAME ROUTE

DURING THE TRIPS, BOTH TO AND FROM THERE ARE DROP OFFS AND PICK-UPS, UP-TO AND AFTER HENDRIEK POTGIETER.

7.1.1.1 SWANNEVILLE (LUSAKA) EXT 2&3 MAIN TAXI RANK (Origin), JOHANNESBURG PARK CITY MAIN TAXI RANK (Destination) - GPWRDMKJBTS0603(1001HF1001KS10053949)DEPART FROM SWANNEVILLE (LUSAKA) EXT 2 AND 3, TURN RIGHT INTO THIRD AVENUE, PROCEED AND TURN LEFT INTO FIRST AVENUE, PROCEED AND TURN RIGHT INTO MAIN REEF ROAD RIGHT THROUGH TO JHB, PROCEED INTO MARKET STREET AND TURN LEFT INTO SOUR STREET, TURN RIGHT INTO BREE STREET AND TURN LEFT INTO RISSIK AND LEFT INTO WANDERES, TURN LEFT INTO THE PARK CITY MAIN TAXI RANK

RETURN TRIP :

FROM JHB PARK CITY MAIN TAXI RANK, TURN RIGHT INTO WANDERERS STREET, TURN RIGHT INTO DE VILIERS, TURN RIGHT INTO RISSIK STREET, PROCEED AND TURN LEFT INTO WOLMARANS STREET, PROCEED AND TURN RIGHT INTO M1 SOUTH, PROCEED AND TURN RIGHT INTO M2 WEST, PROCEED AND TURN LEFT INTO MAIN REEF ROAD STRAIGHT RIGHT THROUGH UNTILL YOU TURN LEFT INTO FIRST AVENUE, TURN RIGHT INTO THIRD AVENUE, TURN LEFT INTO THE SWANNEVILLE (LUSAKA) MAIN TAXI RANK EXT 2 AND 3

DURING THE TRIPS, BOTH TO AND FROM THERE ARE DROP OFFS AND PICK-UPS, UP-TO AND AFTER HIGH GATE SHOPPNG CENTER.

7.1.1.1 SWANEVILLE (LUSAKA) TEMPORARY ALLOCATED TAXI RANK AT THE BEGINNING OF SAN PIPER STREET (Origin), JOHANNESBURG PARK CITY MAIN TAXI RANK (Destination) -GPWRDMKJBTS0604(1001HF1001KS10053950)DEPART FROM SWANEVILLE(LUSAKA) TEMPORARY ALLOCATED TAXI RANK AT THE BEGINNING OF SAN PIPER STREET,PROCEED AND TURN RIGHT INTO GEBA STREET, PROCEED AND TURN RIGHT INTO MAIN REEF ROAD RIGHT THROUGH TO JHB, PROCEED INTO MARKET STREET AND TURN LEFT INTO SAUER STREET, TURN RIGHT INTO BREE STREET AND TURN LEFT INTO RISSIK, TURN RIGHT INTO DE VILLIERS AND LEFT INTO WANDERES, TURN LEFT INTO THE PARK CITY MAIN TAXI RANK

RETURN TRIP :

FROM JHB PARK CITY MAIN TAXI RANK, TURN RIGHT INTO WANDERERS STREET, TURN RIGHT INTO DE VILIERS, TURN RIGHT INTO RISSIK STREET, PROCEED AND TURN LEFT INTO WOLMARANS STREET, PROCEED AND TURN RIGHT INTO M1 SOUTH, PROCEED AND TURN RIGHT INTO M2 WEST, PROCEED AND TURN LEFT INTO MAIN REEF ROAD STRAIGHT RIGHT THROUGH UNTILL YOU TURN LEFT INTO GEBA STREET, TURN LEFT INTO SAN PIPER STREET,PROCEED TO SWANEVILLE (LUSAKA) TEMPORARY ALLOCATED TAXI RANK AT THE BEGINNING OF SAN PIPER STREET.

DURING THE TRIPS, BOTH TO AND FROM THERE ARE DROP OFFS AND PICK-UPS, UP-TO HIGHGATE AND AFTER HIGHGATE ON RETURN TRIPS.

- 7.1.1.1 LERATONG HOSPITAL MAIN TAXI RANK (Origin), BARAGWANATH MAIN TAXI RANK (JOHANNESBURG) (Destination) - GPWRDMKJBTS0605(1001FB1001GE10053951)DEPART FROM LERATONG HOSPITAL MAIN TAXI RANK, TURN RIGHT INTO ADCOCK ROAD, PROCEED INTO IMPALA ROAD RIGHT THROUGH UP TO PROTEA GLEN, TURN LEFT BOULEVARD ROAD, PROCEED TO MDLALOSE ROAD, TURN RIGHT INTO NDABA STREET, TURN LEFT INTO M68, PROCEED RIGHT THROUGH UP TO BARAGWANATH HOSPTAL MAIN TAXI RANK. RETURN USING SAME ROUTE DURING THE TRIPS TO BARAGWANATH HOSPITAL MAIN TAXI RANK THERE IS ONLY OFFLOADING AND PICK-UPS ON RETURN TRIPS ONLY.
- 7.1.1.1 LERATONG HOSPITAL MAIN TAXI RANK (Origin), JOHANNESBURG PARK CITY MAIN TAXI RANK (Destination) -GPWRDMKJBTS0601(1001H91001KS10053947)DEPART FROM LERATONG HOSPITAL MAIN TAXI RANK, TURN RIGHT INTO ADCOCK STREET, PROCEED TO THE INTERCECTION AND TURN LEFT INTO MAIN REEF ROAD, PROCEED PASS ROODEPOORT, PASS ROBERTSVILLE, PASS STORMHILL, PASS HIGH GATE SHOPPING CENTER, PROCEED WITH R41 PASS CRISIS, PAS FORDSBURG, PROCEDD PASS JHB CENTRAL POLICE STATION INTO MARKET STREET, TURN LEFT INTO SOUR STREET, PROCEED AND TURN RIGHT INTO BREE STREE, PROCEED AND TURN LEFT INTO RISSIK STREET, TURN RIGHT INTO DE VILLIERS STREET, TURN LEFT INTO WANDERES STREET, PROCEED INTO JHB PARK CITY MAIN TAXI RANK.

RETURN TRIP: TURN RIGHT INTO WONDERES STREET, TURN RIGHT INTO DE VILLIERS, TURN RIGHT INTO RISSKIK, PROCEED AND TURN LEFT INTO WOLMARANS STREET, PROCEED AND TURN RIGHT INTO MI SOUTH, TURN RIGHT INTO M2 WEST ROODEPORT, PROCEED INTO MAIN REEF ROAD AND TURN RIGHT INTO ADCOCK STREET AND TURN LEFT INTO LERATONG HOSPITAL MAIN TAXI RANK DURING THE TRIPS, BOTH TO AND FROM THERE ARE DROP OFFS AND LOADS.

1) AOGPGP0121623 2) RM MASHISHI 6812070657087 0	3) 1810 SILA PLACE, WESTONARIA, RANDFONTEIN, 1759 KAGISO JHB BARA TRANSPORT SERVICES
4) not available New OL	5) 1 x 15 (Seating)
6)	Gazette Number: GPGWR279(NEW APPLICATIONS) (02 May 2017)

7.1.) Proposed List of Routes

7.1.1.) Minibus taxi-type service

7.1.1.1. LERATONG HOSPITAL MAIN TAXI RANK (Origin), JOHANNESBURG PARK CITY MAIN TAXI RANK (Destination) -GPWRDMKJBTS0601(1001H91001KS10053947)DEPART FROM LERATONG HOSPITAL MAIN TAXI RANK, TURN RIGHT INTO ADCOCK STREET, PROCEED TO THE INTERCECTION AND TURN LEFT INTO MAIN REEF ROAD, PROCEED PASS ROODEPOORT, PASS ROBERTSVILLE, PASS STORMHILL, PASS HIGH GATE SHOPPING CENTER, PROCEED WITH R41 PASS CRISIS, PAS FORDSBURG, PROCEDD PASS JHB CENTRAL POLICE STATION INTO MARKET STREET, TURN LEFT INTO SOUR STREET, PROCEED AND TURN RIGHT INTO BREE STREE, PROCEED AND TURN LEFT INTO RISSIK STREET, TURN RIGHT INTO DE VILLIERS STREET, TURN LEFT INTO WANDERES STREET, PROCEED INTO JHB PARK CITY MAIN TAXI RANK. RETURN TRIP: TURN RIGHT INTO WONDERES STREET, TURN RIGHT INTO DE VILLIERS, TURN RIGHT INTO RISSKIK, PROCEED AND TURN LEFT INTO WOLMARANS STREET, PROCEED AND TURN RIGHT INTO MI SOUTH, TURN RIGHT INTO M2 WEST ROODEPORT, PROCEED INTO MAIN REEF ROAD AND TURN RIGHT INTO ADCOCK STREET AND TURN LEFT INTO LERATONG HOSPITAL MAIN TAXI RANK DURING THE TRIPS, BOTH TO AND FROM THERE ARE DROP OFFS AND LOADS.

7.1.1.2. KRUGERSDORP STATION MAIN TAXI RANK (Origin), JOHANNESBURG PARK CENTRAL TAXI RANK/JACK MINCER (Destination) - GPWRDMKJBTS0602(1000CE1001KS10053948)DEPART FROM KRUGERSDORP STATION MAIN TAXI RANK,TURN RIGHT INTO MARKET STREET, PROCEED AND TURN RIGHT INTO LUIPARD STREET, PROCEED INTO MAIN ROAD, PROCEED AND PASS LUIPARDSVLEI STATION, PROCEED AND TURN RIGHT INTO ONDERKKERS ROAD, PROCEED RIGHT UP TO BRAAMFONTEIN, PROCEED INTO SMITH STREET, TURN RIGHT INTO HARRISON, TURN LEFT INTO DEVILLIERS, TURN LEFT INTO WONDERES AND LEFT INTO JHB PARK CITY MAIN TAXI RANK. BACK THE SAME ROUTE

DURING THE TRIPS, BOTH TO AND FROM THERE ARE DROP OFFS AND PICK-UPS, UP-TO AND AFTER HENDRIEK POTGIETER.

- 7.1.1.3. LERATONG HOSPITAL MAIN TAXI RANK (Origin), BARAGWANATH MAIN TAXI RANK (JOHANNESBURG) (Destination) - GPWRDMKJBTS0605(1001FB1001GE10053951)DEPART FROM LERATONG HOSPITAL MAIN TAXI RANK, TURN RIGHT INTO ADCOCK ROAD, PROCEED INTO IMPALA ROAD RIGHT THROUGH UP TO PROTEA GLEN, TURN LEFT BOULEVARD ROAD, PROCEED TO MDLALOSE ROAD, TURN RIGHT INTO NDABA STREET, TURN LEFT INTO M68, PROCEED RIGHT THROUGH UP TO BARAGWANATH HOSPTAL MAIN TAXI RANK. RETURN USING SAME ROUTE DURING THE TRIPS TO BARAGWANATH HOSPITAL MAIN TAXI RANK THERE IS ONLY OFFLOADING AND PICK-UPS ON RETURN TRIPS ONLY.
- 7.1.1.4. SWANEVILLE (LUSAKA) TEMPORARY ALLOCATED TAXI RANK AT THE BEGINNING OF SAN PIPER STREET (Origin), BARAGWANATH MAIN TAXI RANK (JOHANNESBURG) (Destination) -GPWRDMKJBTS0606(1001HF1001GE10053952)DEPART FROM SWANNEVILLE (LUSAKA) TEMPORARY ALLOCATED TAXI RANK AT THE BEGINNING OF SAN PIPER STREET, PROCEED AND TURN RIGHT INTO MAIN REEF ROAD, PRCEED AND TURN LEFT INTO IMPALA ROAD RIGHT THROUGH UP TO PROTEA GLEN, TURN LEFT INTO BOULEVARD ROAD, PROCEED TO MDLALOSE ROAD, TURN RIGHT INTO INDABA DRIVE, TURN LEFT INTO M68, PROCEED RIGHT THROUGH UP TO BARAGWANATH HOSPTAL MAIN TAXI RANK. RETURN USING SAME ROUTE DURING THE TRIPS TO BARAGWANATH HOSPITAL MAIN TAXI RANK THERE IS ONLY OFFLOADING AND PICK-UPS ON RETURN TRIPS ONLY.
- 7.1.1.5. SWANNEVILLE (LUSAKA) EXT 2&3 MAIN TAXI RANK (Origin), JOHANNESBURG PARK CITY MAIN TAXI RANK (Destination) - GPWRDMKJBTS0603(1001HF1001KS10053949)DEPART FROM SWANNEVILLE (LUSAKA) EXT 2 AND 3, TURN RIGHT INTO THIRD AVENUE, PROCEED AND TURN LEFT INTO FIRST AVENUE, PROCEED AND TURN RIGHT INTO MAIN REEF ROAD RIGHT THROUGH TO JHB, PROCEED INTO MARKET STREET AND TURN LEFT INTO SOUR STREET, TURN RIGHT INTO BREE STREET AND TURN LEFT INTO RISSIK AND LEFT INTO WANDERES, TURN LEFT INTO THE PARK CITY MAIN TAXI RANK

RETURN TRIP :

FROM JHB PARK CITY MAIN TAXI RANK, TURN RIGHT INTO WANDERERS STREET, TURN RIGHT INTO DE VILIERS, TURN RIGHT INTO RISSIK STREET, PROCEED AND TURN LEFT INTO WOLMARANS STREET, PROCEED AND TURN RIGHT INTO M1 SOUTH, PROCEED AND TURN RIGHT INTO M2 WEST, PROCEED AND TURN LEFT INTO MAIN REEF ROAD STRAIGHT RIGHT THROUGH UNTILL YOU TURN LEFT INTO FIRST AVENUE, TURN RIGHT INTO THIRD AVENUE, TURN LEFT INTO THE SWANNEVILLE (LUSAKA) MAIN TAXI RANK EXT 2 AND 3

DURING THE TRIPS, BOTH TO AND FROM THERE ARE DROP OFFS AND PICK-UPS, UP-TO AND AFTER HIGH GATE SHOPPNG CENTER.

7.1.1.6. SWANEVILLE (LUSAKA) TEMPORARY ALLOCATED TAXI RANK AT THE BEGINNING OF SAN PIPER STREET (Origin), JOHANNESBURG PARK CITY MAIN TAXI RANK (Destination) -GPWRDMKJBTS0604(1001HF1001KS10053950)DEPART FROM SWANEVILLE(LUSAKA) TEMPORARY ALLOCATED TAXI RANK AT THE BEGINNING OF SAN PIPER STREET,PROCEED AND TURN RIGHT INTO GEBA STREET, PROCEED AND TURN RIGHT INTO MAIN REEF ROAD RIGHT THROUGH TO JHB, PROCEED INTO MARKET STREET AND TURN LEFT INTO SAUER STREET, TURN RIGHT INTO BREE STREET AND TURN LEFT INTO RISSIK, TURN RIGHT INTO DE VILLIERS AND LEFT INTO WANDERES, TURN LEFT INTO THE PARK CITY MAIN

TAXI RANK

RETURN TRIP :

FROM JHB PARK CITY MAIN TAXI RANK, TURN RIGHT INTO WANDERERS STREET, TURN RIGHT INTO DE VILIERS, TURN RIGHT INTO RISSIK STREET, PROCEED AND TURN LEFT INTO WOLMARANS STREET, PROCEED AND TURN RIGHT INTO M1 SOUTH, PROCEED AND TURN RIGHT INTO M2 WEST, PROCEED AND TURN LEFT INTO MAIN REEF ROAD STRAIGHT RIGHT THROUGH UNTILL YOU TURN LEFT INTO GEBA STREET, TURN LEFT INTO SAN PIPER STREET,PROCEED TO SWANEVILLE (LUSAKA) TEMPORARY ALLOCATED TAXI RANK AT THE BEGINNING OF SAN PIPER STREET.

DURING THE TRIPS, BOTH TO AND FROM THERE ARE DROP OFFS AND PICK-UPS, UP-TO HIGHGATE AND AFTER HIGHGATE ON RETURN TRIPS.

- 7.1.1.7. LERATONG HOSPITAL MAIN TAXI RANK (Origin), LENASIA STATION MAIN TAXI RANK (Destination) -GPWRDMKJBTS0607(1001FB1001HJ10053953)DEPART FROM LERATONG MAIN TAXI RANK, TURN RIGHT INTO ADCOCK ROAD, ENTER INTO IMPALA ROAD,PROCEED INTO R558, PASS GREEN VILLAGE AND PROTEA GLEN T-JUCTION, TURN LEFT INTO R559, CROSS POTCH ROAD. TURN LEFT INTO R558 TO LENZ/SYFERFONTEIN. PROCEED ON R558 LENS ROAD, CROSS OVER RAIL LINE AND TURN RIGHT INTO LENASIA DRIVE - INTO THE LENASIA STATION MAIN RANK ON THE LEFT. VARIOUS PICK-UPS AND DROP-OFFS ALONG THE ROAD TO AND FROM
- 7.1.1.8. SWANEVILLE (LUSAKA) TEMPORARY ALLOCATED TAXI RANK AT THE BEGINNING OF SAN PIPER STREET (Origin), RANDFONTEIN MAIN TAXI RANK (Destination) - GPWRDMKJBTS0608(1001HF1001G510053954)FROM SWANEVILLE MAIN TAXI RANK ROAD PASS EXT 12, ENTER GEBA STREET INTO KAGISO AVENUE, TURN LEFT INTO MAIN REEF ROAD, R41, PROCEED AND TURN RIGHT INTO M13, ALTERNATIVELY STRAIGHT THROUGHT R41 UNTIL YOU ENTER OLD MAIN REEF ROAD, ENTER AZAADVILLE, TURN LEFT INTO TAJ MAHAL, TURN RIGHT INTO AZAADVILE AVE, TURN RIGHT INTO OLD MAIN REEF ROAD, PASS PONGWENI, TURN LEFT INTO MAIN REEF R28, TURN INTO CEMETRY RD, LEFT INTO RAILWAY STREET, TURN RIGHT INTO SUTHERLAND, TURN RIGHT INTO THE STATION MAIN TAXI RANK. RETURN BACK THE SAME ROUTE

DROP OFF IN AZAADVILLE ON FORWARD TRIP AND PICK UP ON RETURN TRIP.

7.1.1.9. SWANNEVILLE (LUSAKA) EXT 2&3 MAIN TAXI RANK (Origin), RANDFONTEIN STATION MAIN TAXI RANK (Destination) - GPWRDMKJBTS0609(1001HF1001G110053955)FORM SWANNEVILLE (LUSAKA) EXT2 & 3 MAIN TAXI RANK, TURN RIGHT INTO THIRD AVE, TURN LEFT INTO FIRST AVE, TURN LEFT INTO MAIN FEEF RD R41, PROCEED AND TURN LEFT INTO MALGHUM RD, PASS RANDFONTEIN POLICE STATION INTO SUTHERLAND AVE, TURN RIGHT INTO STATION RD INTO MAIN RANK

RETURN ROUTE: FROM THE STATION MAIN RANK TURN LEFT INTPO STATION MAIN RD, ENTER RAILWAY STREET, TURN RIGHT INTO 9TH STREET TURN LEFT INTO MAIN REEF RD R28, TURN RIGHT INTO MAIN REEF RD R41, TURN RIGHT INTO FIRST AVE, TURN RIGHT INTO THIRD AVE AND ENTER THE MAIN RANK

FROM MALGHUM RD DROP OFF ONLY ALONG THE RD ON THE FOWARD TRI, BACK TRIPS PICK-UPS ONLY AS FROM R41

7.1.1.1 SWANNEVILLE (LUSAKA) EXT 2&3 MAIN TAXI RANK (Origin), KRUGERSDORP PRETORIA STREET MAIN TAXI RANK (Destination) - GPWRDMKJBTS0610(1001HF1001GA00053956)FROM SWANNEVILLE (LUSAKA) MAIN TAXI RANK EXT 2 & 3, TURN RIGHT INTO FIRST AVENUE, PROCEED TO THE T-JUNCTION AND TURN RIGHT INTO R41, TURN LEFT INTO M13, PROCEED TO R28 AND TURN LEFT, TURN RIGHT INTO MONUMENT STREET, TURN RIGHT INTO KRUGER STREET, TURN LEFT INTO COMMISSIONER STREET, TURN RIGHT INTO FOUNTAIN STREET AND ENTER THE KRUGERSDORP PRETORIA STREET MAIN TAXI RANK.

RETURN TRIP

FROM KRUGERSDORP PRETORIA STREET MAIN TAXI RANK, TURN LEFT INTO PRETOIA STREET, TURN RIGHT INTO PARDEKRAAL AVENUE, PROCEED TO M13, TURN RIGHT INTO MAIN REEF RD R41, TURN LEFT INTO FIRST AVE, TURN RIGHT INTO THIRD AVE LEADING TO THE SWANNEVILLE (LUSAKA) MAIN TAXI RANK EXT 2 AND 3

FORWAD PICK UP ALONG THE ROUTE TO KRUGERSDORP, ON RETURN TRIP START PICK UP FROM M13.

7.1.1.1 SWANEVILLE (LUSAKA) TEMPORARY ALLOCATED TAXI RANK AT THE BEGINNING OF SAN PIPER STREET (Origin), LERATONG HOSPITAL MAIN TAXI RANK (Destination) -GPWRDMKJBTS0611(1001HF1001FB00053957)FROM SWANEVILLE (LUSAKA) TEMPORARY ALLOCATED TAXI RANKB AT THE BEGINNING OF SAN PIPER STREET , ENTER SAN PIPER, PASS EXT 12, TURN RIGHT GEBA STREET, TURN RIGHT INTO MAIN REEF RD R41, TURN LEFT INTO ADCOCK, TURN LEFT INTO THE LERATONG

HOSPITAL MAIN TAXI RANK

FROM, TURN RIGHT INTO ADCOCK, TURN RIGHT INTO MAIN REEF RD R41, TURN LEFT INTO GEBA TREET, TURN LEFT INTO SAN PIPER AND ENTER THE SWANNEVILLVE (LUSAKA) TEMPORARY ALLOCATED MAIN TAXI RANK AT THE BEGINING

LEFT ONTO SWANEVILLE ROAD VIA EXTENSION 12, TURN RIGHT INTO MAIN REEF ROAD R41, TURN LEFT INTO IMPALA ROAD RANK ON THE LEFT SIDE SAME IN RETURN.

PICK UP ON FORWARD TRIP AND RETURN TRIP ALONG THE ROUTE

7.1.1.1 SWANNEVILLE (LUSAKA) EXT 2&3 MAIN TAXI RANK (Origin), LERATONG HOSPITAL MAIN TAXI RANK (Destination) - GPWRDMKJBTS0612(1001HF1001FB00053958)FROM SWANNEVILLE (LUSAKA) MAIN TAXI RANK EXT 2 & 3 , TURN RIGHT INTO 3RD, TURN LEFT INTO 1ST AVE, TURN RIGHT INTO R41 MAIN REEF RD, PASS EXT12, PROCEED TO LERATONG HOSPITAL, TURN LEFT INTO ADCOCK, TURN LEFT INTO LERATONG HOSPITAL MAIN TAXI RANK

RETURN ROUTE,

FROM THE LERATON HOSPITAL MAIN TAXI RANK, TURN RIGHT INTO ADCOCK, TURN RIGHT INTO MAIN REEF R41, PROCEED ALONG R41, TURN LEFT INTO 1ST, TURN RIGHT INTO 3RD AVE AND ENTER ENTER SWANNEVILLE (LUSAKA) MAIN TAXI RANK EXT 2 & 3

FORWARD AND RETURN TRIPS DROP OFFS AND PICK UPS ALONG THE ROUTE

7.1.1.1 SWANEVILLE (LUSAKA) TEMPORARY ALLOCATED TAXI RANK AT THE BEGINNING OF SAN PIPER STREET (Origin), ROODEPOORT AT LAPIES TEMPORARY TAXI RANK IN VAN WYK STREET (Destination) -GPWRDMKJBTS0613(1001HF1001HI10053959)FROM SWANNEVILLE TEMPORARY ALLOCATED TAXI RANK AT THE BEGINNING OF SAN PIPER STREET, PROCEED AND TURN RIGHT INTO GEBA STREET, PASS EXT 12 TURN RIGHT INTO MAIN REEF RD R41, PASS WITPOORTJIE INTO ROODEPOORT, TURN LEFT INTO DURBAN DEEP CROSSING INTO GUSTAV RD, TURN LEFT INTO GOUD, JOIN HADEL STREET, TURN RIGHT INTO PRESIDENT SQUARE STREET, JOIN VAN WYK, ENTER TEMPORARY RANK AT CONER VAN WYK AND GOVERNMENT STREETS,

RETURN,

FROM ROODEPOORT AT LAPIES TEMPORARY TAXI RAXI RANK IN VAN WYK STREET TURN RIGHT INTO GOV STREET, TURN RIGHT INTO MARE STREET, TURN LEFT INTO GUSTAV, TURN RIGHT INTO MAIN REEF RD R41, PROCEED ALONG R41, TURN LEFT INTO GEBA STREET, TURN LEFT INTO SAN PIPER AND ENTER SWANNEVILLE TEMPORARY ALLOCATED TAXI RANK AT THE BEGINNING OF SAN PIPER STREET

PICK UPS AND DROP OFFS ON BOTH FORWARD AND RETURN TRIPS ALONG THE ROUTE

7.1.1.1 SWANNEVILLE (LUSAKA) EXT 2&3 MAIN TAXI RANK (Origin), KRUGERSDORP (PRETORIUS STREET) TAXI RANK (Destination) - GPWRDMKJBTS0614(1001HF1000CE00053960)FROM RIETVLEI EXT 1 VIA EXT 2 & 3, TURN RIGHT INTO MAIN REEF ROAD, LEFT INTO K13 TO KRUGERSDORP, PRETORIUS STREET TAXI RANK. SAME IN RETURN

CANCELLED REFER TO ROUTE WRDM0152

- 7.1.1.1 TSEPISONG LOCATION EXT 1 MAIN TAXI RANK (Origin), BARAGWANATH MAIN TAXI RANK (JOHANNESBURG) (Destination) - GPWRDMKJBTS0615(1001HI1001GE00053962)FROM TSEPISONG LOCATION EXT 1 MAIN TAXI RANK, PROCEED TO EXT 2 MAIN RANK PICK UP POINT, PROCEED INTO IMPALA ROAD RIGHT THROUGH UP TO PROTEA GLEN, TURN LEFT INTO BOULEVARD ROAD, PROCEED TO MDLALOSE ROAD, TURN RIGHT INTO NDABA STREET, TURN LEFT INTO M68, PROCEED RIGHT THROUGH UP TO BARAGWANATH HOSPTAL MAIN TAXI RANK. RETURN USING SAME ROUTE DURING THE TRIPS TO BARAGWANATH HOSPITAL MAIN TAXI RANK THERE IS ONLY OFFLOADING AND PICK-UPS ON RETURN TRIPS ONLY.
- 7.1.1.1 TSEPISONG LOCATION EXT 1 MAIN TAXI RANK (Origin), JOHANNESBURG (FRAZER STREET) TEMPORARY ALLOCATED STREET (Destination) - GPWRDMKJBTS0616(1001HI1001RY00053963)FROM TSIPISONG LOCATION EXT 1 MAIN TAXI RANK, PROCEED TO EXT 2 MAIN RANK PICK UP POINT, PROCEED AND TURN LEFT INTO TO IMPALA RD, TURN RIGHT INTO MAIN REEF RD, PROCEED PASS ROODEPOORT, PASS ROBERTSVILLE, PASS STORMHILL, PASS HIGH GATE SHOPPING CENTER, PROCEED WITH R41 PASS CRISIS, PAS FORDSBURG, PROCEDD PASS JHB CENTRAL POLICE STATION INTO MARKET STREET, TURN LEFT INTO SOUR STREET, PROCEED AND TURN RIGHT INTO BREE STREET, TURN RIGHT INTO FRAZER STREET, ENTER TEMPORARY ALLOCATED TAXI RANK.

RETURN TRIP, TURN RIGHT INTO JEPPE, TURN RIGHT INTO SAUER STREET, STRAIGHT ALONG QUEEN ELIZABERTH BRIDGE, PROCEED AND TURN LEFT INTO WOLMARANS STREET, PROCEED AND TURN RIGHT INTO MI SOUTH, TURN RIGHT INTO M2 WEST ROODEPORT, PROCEED INTO MAIN REEF ROAD. TURN LEFT INTO IMPALA AND RIGHT INTO TSEPISONG LOCATION EXT 2 PICK UP POINT AND PROCEED TO EXT 1 MAIN TAXI RANK.

ON BACKWARD TRIP PICK UP FROM HIGHGATE, FORWARD TRIP ONLY OFFLOAD FROM HIGHGATE TO JHB

7.1.1.1 TSEPISONG LOCATION EXT 1 MAIN TAXI RANK (Origin), LENASIA MAIN TAXI RANK (Destination) -GPWRDMKJBTS0617(1001HI1001HJ00053964)FROM TSEPISONG LOCATION EXT 1 MAIN TAXI RANK, PROCEED TO EXT 2 MAIN RANK PICK UP POINT, ENTER INTO IMPALA ROAD,PROCEED INTO R558, PASS GREEN VILLAGE AND PROTEA GLEN T-JUCTION, TURN LEFT INTO R559, CROSS POTCH ROAD. TURN LEFT INTO R558 TO LENZ/SYFERFONTEIN. PROCEED ON R558 LENS ROAD, CROSS OVER RAIL LINE AND TURN RIGHT INTO LENASIA DRIVE - INTO THE LENASIA STATION MAIN RANK ON THE LEFT. RETURN BACK THE SAME ROUTE

VARIOUS PICK-UPS AND DROP-OFFS ALONG THE ROAD TO AND FROM

1) AOGPGP0121623 2) E MOREMI 500 4	,	7, SOUTHDALE, JHB, 2135 KAGISO JHB NSPORT SERVICES
4) not available New OL6)	5) 1 x 13 (Seat Gazette Numbe	ing) er: GPGWR279(NEW APPLICATIONS) (02 May 2017)

7.1.) Proposed List of Routes

7.1.1.) Minibus taxi-type service

7.1.1.1. TSEPISONG LOCATION EXT 1 MAIN TAXI RANK (Origin), BARAGWANATH MAIN TAXI RANK (JOHANNESBURG) (Destination) - GPWRDMKJBTS0615(1001HI1001GE00053962)FROM TSEPISONG LOCATION EXT 1 MAIN TAXI RANK, PROCEED TO EXT 2 MAIN RANK PICK UP POINT, PROCEED INTO IMPALA ROAD RIGHT THROUGH UP TO PROTEA GLEN, TURN LEFT INTO BOULEVARD ROAD, PROCEED TO MDLALOSE ROAD, TURN RIGHT INTO NDABA STREET, TURN LEFT INTO M68, PROCEED RIGHT THROUGH UP TO BARAGWANATH HOSPTAL MAIN TAXI RANK. RETURN USING SAME ROUTE DURING THE TRIPS TO BARAGWANATH HOSPITAL MAIN TAXI RANK THERE IS ONLY OFFLOADING AND PICK-UPS ON RETURN TRIPS ONLY.

7.1.1.2. TSEPISONG LOCATION EXT 1 MAIN TAXI RANK (Origin), JOHANNESBURG (FRAZER STREET) TEMPORARY ALLOCATED STREET (Destination) - GPWRDMKJBTS0616(1001HI1001RY00053963)FROM TSIPISONG LOCATION EXT 1 MAIN TAXI RANK, PROCEED TO EXT 2 MAIN RANK PICK UP POINT, PROCEED AND TURN LEFT INTO TO IMPALA RD, TURN RIGHT INTO MAIN REEF RD, PROCEED PASS ROODEPOORT, PASS ROBERTSVILLE, PASS STORMHILL, PASS HIGH GATE SHOPPING CENTER, PROCEED WITH R41 PASS CRISIS, PAS FORDSBURG, PROCEDD PASS JHB CENTRAL POLICE STATION INTO MARKET STREET, TURN LEFT INTO SOUR STREET, PROCEED AND TURN RIGHT INTO BREE STREET, TURN RIGHT INTO FRAZER STREET, ENTER TEMPORARY ALLOCATED TAXI RANK.

RETURN TRIP, TURN RIGHT INTO JEPPE, TURN RIGHT INTO SAUER STREET, STRAIGHT ALONG QUEEN ELIZABERTH BRIDGE, PROCEED AND TURN LEFT INTO WOLMARANS STREET, PROCEED AND TURN RIGHT INTO MI SOUTH, TURN RIGHT INTO M2 WEST ROODEPORT, PROCEED INTO MAIN REEF ROAD. TURN LEFT INTO IMPALA AND RIGHT INTO TSEPISONG LOCATION EXT 2 PICK UP POINT AND PROCEED TO EXT 1 MAIN TAXI RANK.

ON BACKWARD TRIP PICK UP FROM HIGHGATE, FORWARD TRIP ONLY OFFLOAD FROM HIGHGATE TO JHB

7.1.1.3. SWANEVILLE (LUSAKA) TEMPORARY ALLOCATED TAXI RANK AT THE BEGINNING OF SAN PIPER STREET (Origin), ROODEPOORT AT LAPIES TEMPORARY TAXI RANK IN VAN WYK STREET (Destination) -GPWRDMKJBTS0613(1001HF1001HI10053959)FROM SWANNEVILLE TEMPORARY ALLOCATED TAXI RANK AT THE BEGINNING OF SAN PIPER STREET, PROCEED AND TURN RIGHT INTO GEBA STREET, PASS EXT 12 TURN RIGHT INTO MAIN REEF RD R41, PASS WITPOORTJIE INTO ROODEPOORT, TURN LEFT INTO DURBAN DEEP CROSSING INTO GUSTAV RD, TURN LEFT INTO GOUD, JOIN HADEL STREET, TURN RIGHT INTO PRESIDENT SQUARE STREET, JOIN VAN WYK, ENTER TEMPORARY RANK AT CONER VAN WYK AND GOVERNMENT STREETS,

RETURN,

FROM ROODEPOORT AT LAPIES TEMPORARY TAXI RAXI RANK IN VAN WYK STREET TURN RIGHT INTO GOV STREET, TURN RIGHT INTO MARE STREET, TURN LEFT INTO GUSTAV, TURN RIGHT INTO MAIN REEF RD R41, PROCEED ALONG R41, TURN LEFT INTO GEBA STREET, TURN LEFT INTO SAN PIPER AND ENTER SWANNEVILLE TEMPORARY ALLOCATED TAXI RANK AT THE BEGINNING OF SAN PIPER STREET

PICK UPS AND DROP OFFS ON BOTH FORWARD AND RETURN TRIPS ALONG THE ROUTE

7.1.1.4. SWANNEVILLE (LUSAKA) EXT 2&3 MAIN TAXI RANK (Origin), KRUGERSDORP (PRETORIUS STREET) TAXI RANK (Destination) - GPWRDMKJBTS0614(1001HF1000CE00053960)FROM RIETVLEI EXT 1 VIA EXT 2 & 3, TURN RIGHT INTO MAIN REEF ROAD, LEFT INTO K13 TO KRUGERSDORP, PRETORIUS STREET TAXI RANK. SAME IN RETURN

CANCELLED REFER TO ROUTE WRDM0152

7.1.1.5. SWANEVILLE (LUSAKA) TEMPORARY ALLOCATED TAXI RANK AT THE BEGINNING OF SAN PIPER STREET (Origin), LERATONG HOSPITAL MAIN TAXI RANK (Destination) -GPWRDMKJBTS0611(1001HF1001FB00053957)FROM SWANEVILLE (LUSAKA) TEMPORARY ALLOCATED TAXI RANKB AT THE BEGINNING OF SAN PIPER STREET , ENTER SAN PIPER, PASS EXT 12, TURN RIGHT GEBA STREET, TURN RIGHT INTO MAIN REEF RD R41, TURN LEFT INTO ADCOCK, TURN LEFT INTO THE LERATONG HOSPITAL MAIN TAXI RANK

FROM, TURN RIGHT INTO ADCOCK, TURN RIGHT INTO MAIN REEF RD R41, TURN LEFT INTO GEBA TREET, TURN LEFT INTO SAN PIPER AND ENTER THE SWANNEVILLVE (LUSAKA) TEMPORARY ALLOCATED MAIN TAXI RANK AT THE BEGINING

LEFT ONTO SWANEVILLE ROAD VIA EXTENSION 12, TURN RIGHT INTO MAIN REEF ROAD R41,TURN LEFT INTO IMPALA ROAD RANK ON THE LEFT SIDE SAME IN RETURN.

PICK UP ON FORWARD TRIP AND RETURN TRIP ALONG THE ROUTE

7.1.1.6. SWANNEVILLE (LUSAKA) EXT 2&3 MAIN TAXI RANK (Origin), LERATONG HOSPITAL MAIN TAXI RANK (Destination) - GPWRDMKJBTS0612(1001HF1001FB00053958)FROM SWANNEVILLE (LUSAKA) MAIN TAXI RANK EXT 2 & 3 , TURN RIGHT INTO 3RD, TURN LEFT INTO 1ST AVE, TURN RIGHT INTO R41 MAIN REEF RD, PASS EXT12, PROCEED TO LERATONG HOSPITAL, TURN LEFT INTO ADCOCK, TURN LEFT INTO LERATONG HOSPITAL MAIN TAXI RANK

RETURN ROUTE,

FROM THE LERATON HOSPITAL MAIN TAXI RANK, TURN RIGHT INTO ADCOCK, TURN RIGHT INTO MAIN REEF R41, PROCEED ALONG R41, TURN LEFT INTO 1ST, TURN RIGHT INTO 3RD AVE AND ENTER ENTER SWANNEVILLE (LUSAKA) MAIN TAXI RANK EXT 2 & 3

FORWARD AND RETURN TRIPS DROP OFFS AND PICK UPS ALONG THE ROUTE

7.1.1.7. SWANNEVILLE (LUSAKA) EXT 2&3 MAIN TAXI RANK (Origin), RANDFONTEIN STATION MAIN TAXI RANK (Destination) - GPWRDMKJBTS0609(1001HF1001G110053955)FORM SWANNEVILLE (LUSAKA) EXT2 & 3 MAIN TAXI RANK, TURN RIGHT INTO THIRD AVE, TURN LEFT INTO FIRST AVE, TURN LEFT INTO MAIN FEEF RD R41, PROCEED AND TURN LEFT INTO MALGHUM RD, PASS RANDFONTEIN POLICE STATION INTO SUTHERLAND AVE, TURN RIGHT INTO STATION RD INTO MAIN RANK

RETURN ROUTE: FROM THE STATION MAIN RANK TURN LEFT INTPO STATION MAIN RD, ENTER RAILWAY STREET, TURN RIGHT INTO 9TH STREET TURN LEFT INTO MAIN REEF RD R28, TURN RIGHT INTO MAIN REEF RD R41, TURN RIGHT INTO FIRST AVE, TURN RIGHT INTO THIRD AVE AND ENTER THE MAIN RANK

FROM MALGHUM RD DROP OFF ONLY ALONG THE RD ON THE FOWARD TRI, BACK TRIPS PICK-UPS ONLY AS FROM R41

7.1.1.8. SWANNEVILLE (LUSAKA) EXT 2&3 MAIN TAXI RANK (Origin), KRUGERSDORP PRETORIA STREET MAIN TAXI RANK (Destination) - GPWRDMKJBTS0610(1001HF1001GA00053956)FROM SWANNEVILLE (LUSAKA) MAIN TAXI RANK EXT 2 & 3, TURN RIGHT INTO FIRST AVENUE, PROCEED TO THE T-JUNCTION AND TURN RIGHT INTO R41, TURN LEFT INTO M13, PROCEED TO R28 AND TURN LEFT, TURN RIGHT INTO MONUMENT STREET, TURN RIGHT INTO KRUGER STREET, TURN LEFT INTO COMMISSIONER STREET, TURN RIGHT INTO FOUNTAIN STREET AND ENTER THE KRUGERSDORP PRETORIA STREET MAIN TAXI RANK.

RETURN TRIP

FROM KRUGERSDORP PRETORIA STREET MAIN TAXI RANK, TURN LEFT INTO PRETOIA STREET, TURN RIGHT INTO PARDEKRAAL AVENUE, PROCEED TO M13, TURN RIGHT INTO MAIN REEF RD R41, TURN LEFT INTO

FIRST AVE, TURN RIGHT INTO THIRD AVE LEADING TO THE SWANNEVILLE (LUSAKA) MAIN TAXI RANK EXT 2 AND 3

FORWAD PICK UP ALONG THE ROUTE TO KRUGERSDORP, ON RETURN TRIP START PICK UP FROM M13.

7.1.1.9. LERATONG HOSPITAL MAIN TAXI RANK (Origin), JOHANNESBURG PARK CITY MAIN TAXI RANK (Destination) -GPWRDMKJBTS0601(1001H91001KS10053947)DEPART FROM LERATONG HOSPITAL MAIN TAXI RANK, TURN RIGHT INTO ADCOCK STREET, PROCEED TO THE INTERCECTION AND TURN LEFT INTO MAIN REEF ROAD, PROCEED PASS ROODEPOORT, PASS ROBERTSVILLE, PASS STORMHILL, PASS HIGH GATE SHOPPING CENTER, PROCEED WITH R41 PASS CRISIS, PAS FORDSBURG, PROCEDD PASS JHB CENTRAL POLICE STATION INTO MARKET STREET, TURN LEFT INTO SOUR STREET, PROCEED AND TURN RIGHT INTO BREE STREE, PROCEED AND TURN LEFT INTO RISSIK STREET, TURN RIGHT INTO DE VILLIERS STREET, TURN LEFT INTO WANDERES STREET, PROCEED INTO JHB PARK CITY MAIN TAXI RANK.

RETURN TRIP: TURN RIGHT INTO WONDERES STREET, TURN RIGHT INTO DE VILLIERS, TURN RIGHT INTO RISSKIK, PROCEED AND TURN LEFT INTO WOLMARANS STREET, PROCEED AND TURN RIGHT INTO MI SOUTH, TURN RIGHT INTO M2 WEST ROODEPORT, PROCEED INTO MAIN REEF ROAD AND TURN RIGHT INTO ADCOCK STREET AND TURN LEFT INTO LERATONG HOSPITAL MAIN TAXI RANK DURING THE TRIPS, BOTH TO AND FROM THERE ARE DROP OFFS AND LOADS.

7.1.1.1 KRUGERSDORP STATION MAIN TAXI RANK (Origin), JOHANNESBURG PARK CENTRAL TAXI RANK/JACK MINCER (Destination) - GPWRDMKJBTS0602(1000CE1001KS10053948)DEPART FROM KRUGERSDORP STATION MAIN TAXI RANK,TURN RIGHT INTO MARKET STREET, PROCEED AND TURN RIGHT INTO LUIPARD STREET, PROCEED INTO MAIN ROAD, PROCEED AND PASS LUIPARDSVLEI STATION, PROCEED AND TURN RIGHT INTO ONDERKKERS ROAD, PROCEED RIGHT UP TO BRAAMFONTEIN, PROCEED INTO SMITH STREET, TURN RIGHT INTO HARRISON, TURN LEFT INTO DEVILLIERS, TURN LEFT INTO WONDERES AND LEFT INTO JHB PARK CITY MAIN TAXI RANK. BACK THE SAME ROUTE

DURING THE TRIPS, BOTH TO AND FROM THERE ARE DROP OFFS AND PICK-UPS, UP-TO AND AFTER HENDRIEK POTGIETER.

7.1.1.1 SWANNEVILLE (LUSAKA) EXT 2&3 MAIN TAXI RANK (Origin), JOHANNESBURG PARK CITY MAIN TAXI RANK (Destination) - GPWRDMKJBTS0603(1001HF1001KS10053949)DEPART FROM SWANNEVILLE (LUSAKA) EXT 2 AND 3, TURN RIGHT INTO THIRD AVENUE, PROCEED AND TURN LEFT INTO FIRST AVENUE, PROCEED AND TURN RIGHT INTO MAIN REEF ROAD RIGHT THROUGH TO JHB, PROCEED INTO MARKET STREET AND TURN LEFT INTO SOUR STREET, TURN RIGHT INTO BREE STREET AND TURN LEFT INTO RISSIK AND LEFT INTO WANDERES, TURN LEFT INTO THE PARK CITY MAIN TAXI RANK

RETURN TRIP :

FROM JHB PARK CITY MAIN TAXI RANK, TURN RIGHT INTO WANDERERS STREET, TURN RIGHT INTO DE VILIERS, TURN RIGHT INTO RISSIK STREET, PROCEED AND TURN LEFT INTO WOLMARANS STREET, PROCEED AND TURN RIGHT INTO M1 SOUTH, PROCEED AND TURN RIGHT INTO M2 WEST, PROCEED AND TURN LEFT INTO MAIN REEF ROAD STRAIGHT RIGHT THROUGH UNTILL YOU TURN LEFT INTO FIRST AVENUE, TURN RIGHT INTO THIRD AVENUE, TURN LEFT INTO THE SWANNEVILLE (LUSAKA) MAIN TAXI RANK EXT 2 AND

DURING THE TRIPS, BOTH TO AND FROM THERE ARE DROP OFFS AND PICK-UPS, UP-TO AND AFTER HIGH GATE SHOPPNG CENTER.

7.1.1.1 SWANEVILLE (LUSAKA) TEMPORARY ALLOCATED TAXI RANK AT THE BEGINNING OF SAN PIPER STREET (Origin), JOHANNESBURG PARK CITY MAIN TAXI RANK (Destination) -GPWRDMKJBTS0604(1001HF1001KS10053950)DEPART FROM SWANEVILLE(LUSAKA) TEMPORARY ALLOCATED TAXI RANK AT THE BEGINNING OF SAN PIPER STREET,PROCEED AND TURN RIGHT INTO GEBA STREET, PROCEED AND TURN RIGHT INTO MAIN REEF ROAD RIGHT THROUGH TO JHB, PROCEED INTO MARKET STREET AND TURN LEFT INTO SAUER STREET, TURN RIGHT INTO BREE STREET AND TURN LEFT INTO RISSIK, TURN RIGHT INTO DE VILLIERS AND LEFT INTO WANDERES, TURN LEFT INTO THE PARK CITY MAIN TAXI RANK

RETURN TRIP :

FROM JHB PARK CITY MAIN TAXI RANK, TURN RIGHT INTO WANDERERS STREET, TURN RIGHT INTO DE VILIERS, TURN RIGHT INTO RISSIK STREET, PROCEED AND TURN LEFT INTO WOLMARANS STREET, PROCEED AND TURN RIGHT INTO M1 SOUTH, PROCEED AND TURN RIGHT INTO M2 WEST, PROCEED AND TURN LEFT INTO MAIN REEF ROAD STRAIGHT RIGHT THROUGH UNTILL YOU TURN LEFT INTO GEBA STREET,

TURN LEFT INTO SAN PIPER STREET, PROCEED TO SWANEVILLE (LUSAKA) TEMPORARY ALLOCATED TAXI RANK AT THE BEGINNING OF SAN PIPER STREET.

DURING THE TRIPS, BOTH TO AND FROM THERE ARE DROP OFFS AND PICK-UPS, UP-TO HIGHGATE AND AFTER HIGHGATE ON RETURN TRIPS.

- 7.1.1.1 LERATONG HOSPITAL MAIN TAXI RANK (Origin), BARAGWANATH MAIN TAXI RANK (JOHANNESBURG) (Destination) - GPWRDMKJBTS0605(1001FB1001GE10053951)DEPART FROM LERATONG HOSPITAL MAIN TAXI RANK, TURN RIGHT INTO ADCOCK ROAD, PROCEED INTO IMPALA ROAD RIGHT THROUGH UP TO PROTEA GLEN, TURN LEFT BOULEVARD ROAD, PROCEED TO MDLALOSE ROAD, TURN RIGHT INTO NDABA STREET, TURN LEFT INTO M68, PROCEED RIGHT THROUGH UP TO BARAGWANATH HOSPTAL MAIN TAXI RANK. RETURN USING SAME ROUTE DURING THE TRIPS TO BARAGWANATH HOSPITAL MAIN TAXI RANK THERE IS ONLY OFFLOADING AND PICK-UPS ON RETURN TRIPS ONLY.
- 7.1.1.1 SWANEVILLE (LUSAKA) TEMPORARY ALLOCATED TAXI RANK AT THE BEGINNING OF SAN PIPER STREET (Origin), BARAGWANATH MAIN TAXI RANK (JOHANNESBURG) (Destination) -GPWRDMKJBTS0606(1001HF1001GE10053952)DEPART FROM SWANNEVILLE (LUSAKA) TEMPORARY ALLOCATED TAXI RANK AT THE BEGINNING OF SAN PIPER STREET, PROCEED AND TURN RIGHT INTO MAIN REEF ROAD, PRCEED AND TURN LEFT INTO IMPALA ROAD RIGHT THROUGH UP TO PROTEA GLEN, TURN LEFT INTO BOULEVARD ROAD, PROCEED TO MDLALOSE ROAD, TURN RIGHT INTO INDABA DRIVE, TURN LEFT INTO M68, PROCEED RIGHT THROUGH UP TO BARAGWANATH HOSPTAL MAIN TAXI RANK. RETURN USING SAME ROUTE DURING THE TRIPS TO BARAGWANATH HOSPITAL MAIN TAXI RANK THERE IS ONLY OFFLOADING AND PICK-UPS ON RETURN TRIPS ONLY.
- 7.1.1.1 LERATONG HOSPITAL MAIN TAXI RANK (Origin), LENASIA STATION MAIN TAXI RANK (Destination) -GPWRDMKJBTS0607(1001FB1001HJ10053953)DEPART FROM LERATONG MAIN TAXI RANK, TURN RIGHT INTO ADCOCK ROAD, ENTER INTO IMPALA ROAD,PROCEED INTO R558, PASS GREEN VILLAGE AND PROTEA GLEN T-JUCTION, TURN LEFT INTO R559, CROSS POTCH ROAD. TURN LEFT INTO R558 TO LENZ/SYFERFONTEIN. PROCEED ON R558 LENS ROAD, CROSS OVER RAIL LINE AND TURN RIGHT INTO LENASIA DRIVE - INTO THE LENASIA STATION MAIN RANK ON THE LEFT. VARIOUS PICK-UPS AND DROP-OFFS ALONG THE ROAD TO AND FROM
- 7.1.1.1 SWANEVILLE (LUSAKA) TEMPORARY ALLOCATED TAXI RANK AT THE BEGINNING OF SAN PIPER STREET (Origin), RANDFONTEIN MAIN TAXI RANK (Destination) - GPWRDMKJBTS0608(1001HF1001G510053954)FROM SWANEVILLE MAIN TAXI RANK ROAD PASS EXT 12, ENTER GEBA STREET INTO KAGISO AVENUE, TURN LEFT INTO MAIN REEF ROAD, R41, PROCEED AND TURN RIGHT INTO M13, ALTERNATIVELY STRAIGHT THROUGHT R41 UNTIL YOU ENTER OLD MAIN REEF ROAD, ENTER AZAADVILLE, TURN LEFT INTO TAJ MAHAL, TURN RIGHT INTO AZAADVILE AVE, TURN RIGHT INTO OLD MAIN REEF ROAD, PASS PONGWENI, TURN LEFT INTO MAIN REEF R28, TURN INTO CEMETRY RD, LEFT INTO RAILWAY STREET, TURN RIGHT INTO SUTHERLAND, TURN RIGHT INTO THE STATION MAIN TAXI RANK. RETURN BACK THE SAME ROUTE.

DROP OFF IN AZAADVILLE ON FORWARD TRIP AND PICK UP ON RETURN TRIP.

7.1.1.1 TSEPISONG LOCATION EXT 1 MAIN TAXI RANK (Origin), LENASIA MAIN TAXI RANK (Destination) -GPWRDMKJBTS0617(1001HI1001HJ00053964)FROM TSEPISONG LOCATION EXT 1 MAIN TAXI RANK, PROCEED TO EXT 2 MAIN RANK PICK UP POINT, ENTER INTO IMPALA ROAD,PROCEED INTO R558, PASS GREEN VILLAGE AND PROTEA GLEN T-JUCTION, TURN LEFT INTO R559, CROSS POTCH ROAD. TURN LEFT INTO R558 TO LENZ/SYFERFONTEIN. PROCEED ON R558 LENS ROAD, CROSS OVER RAIL LINE AND TURN RIGHT INTO LENASIA DRIVE - INTO THE LENASIA STATION MAIN RANK ON THE LEFT. RETURN BACK THE SAME ROUTE

VARIOUS PICK-UPS AND DROP-OFFS ALONG THE ROAD TO AND FROM

1) AOGPGP0121624 2) TM MJIKELO 5210130691082 5	2 3) 487 MOEKETSI STREET, BEKKERSDAL, WESTONARIA, 1779 GREATER WESTONARIA TRANSPORT SERVICES
4) not available New OL 6)	5) 1 x 15 (Seating) Gazette Number: GPGWR279(NEW APPLICATIONS) (02 May 2017)

7.1.) Proposed List of Routes

- 7.1.1.) Minibus taxi-type service
- 7.1.1.1. BEKKERSDAL MAIN TAXI RANK KHOMO-EA-HLABA (Origin), LIBANON MINE TAXI RANK (Destination) -GPWRDMGWTS0513(1001H51001GZ00050376)FROM BEKEKRSDAL MAIN RANK, LOAD, TURN LEFT INTO KHOMO-EA-HLABA STREET, PROCEED TO R28 ROAD, TURN LEFT INTO R28, TURN RIGHT INTO VANDERBIJL STREET, TURN LEFT AND PROCEED OVER THE RAIL-WAY CROSSING, THEN TURN RIGHT AND LEFT THEN PROCEED STRAIGHT AND TURN RIGHT INTO BRIDGES STREET, PROCEED STRAIGHT TO LIBANON MINE TAXI RANK, DROP OFF AND LOAD

RETURN USING SAME ROUTE BACK TO BEKKERSDAL

- 7.1.1.2. BEKKERSDAL MAIN TAXI RANK KHOMO-EA-HLABA (Origin), POORTJIE MAIN TAXI RANK (Destination) -GWRDMGWTS0539(1001H51001H000050377)FROM BEKKERSDAL KHOMO-EA-HLABA TAXI RANK, LOAD, TURN LEFT INTO KHOMO-EA-HLABA STREET, PROCEED AND TURN LEFT INTO R28, PROCEED PASS FOURWAY STOP (JHB-POTCH), PROCEED ON R28 AND ENTER POORTJIE MAIN TAXI RANK, DROP OFF AND LOAD AND BACK USING SAME ROUTE TO BEKKERSDAL VIA WESTONARIA
- 7.1.1.3. BEKKERSDAL MAIN TAXI RANK KHOMO-EA-HLABA (Origin), KLOOF MINE TAXI RANK (Destination) -GPWRDMGWTS0519(1001H51001GX00050378)FROM BEKKERSDAL MAIN RANK INTO KHOMO-EA-HLABA STREET, LOAD, TURN LEFT INTO R28, PROCEED PAST SIMUNYE SETTLEMENT INTO FOURWAY STOP, THEN TURN RIGHT INTO N12, PROCEED TILL PROTEA, DROP OFF AND LOAD ALONG THE ROAD, PROCEED TILL LIBANON PRIVATE ROAD, DROP OFF AND PICK UP ALONG THE ROAD, PROCEED AND TURN LEFT INTO GLENHARVIE PRIVATE ROAD, PROCEED AND TURN LEFT INTO BARNSKLOOF DRIVE, DROP OFF AND PICK UP NEXT TO TOTAL GARAGE, PROCEED AND DROP OFF ALONG THE ROAD TILL STOP SIGN, THEN TURN LEFT INTO WATERSKLOOF STREET, PROCEED PASSING FOUR-WAY STOP, TURN RIGHT INTO BLOMSKLOOF STREET, DROP OFF AND PICK UP AT SPAR, PROCEED AND TURN RIGHT INTO DEVILLIERS KLOOF STREET DROP OFF AND PICK UP TILL T-JUNCTION, TURN LEFT INTO PROTEA STREET, PROCEED AND DROP OFF/PICK UP TILL PINE STREET AND RETURN THE SAME ROUTE, TURN LEFT INTO GLENHARVIE/KLOOF PRIVATE ROAD, PROCEED PASS KLOOF MINE OFFICES, DROP OFF AND PICK UP ALONG THE ROAD, PROCEED TO THREE WAY STOP AND TURN LEFT INTO KLOOF MINE TAXI RANK, DROP OFF AND LOAD AND BACK THE SAME ROUTE.
- 7.1.1.4. BEKKERSDAL MAIN TAXI RANK KHOMO-EA-HLABA (Origin), ELISBURG MINE TAXI RANK (Destination) -GPWRDMGWTS0518(1000141001GW00050379)FROM BEKKERSDAL MAIN RANK INTO KHOMO-EA-HLABA STREET, LOAD; PROCEED TO R28 ROAD, TURN LEFT INTO R28, THEN PROCEED STRAIGHT AND CROSS THE FOUR WAY STOP, DROP OFF AND PICK UP, THEN TURN RIGHT INTO A ROAD WHICH PASSES HILLSHAVEN, THEN TURN LEFT INTO A ROAD LEADING TOWARD THE MINE AND TURN LEFT INTO A PRIVATE MINE ROAD LEADING TO ELISBURG MINE RANK AND RETURN THE SAME ROUTE
- 7.1.1.5. BEKKERSDAL MAIN TAXI RANK KHOMO-EA-HLABA (Origin), POORTJIE MAIN TAXI RANK (Destination) -GPWRDMGWTS0516(1000141001H000050380)FROM BEKKERSDAL MAIN RANK KHOMO-ÈA-HLABA STREET. LOAD, TURN LEFT INTO R28, PROCEED PAST SIMUNYE SETTLEMENT, PROCEED PASS FOUR WAY STOP, PROCEED ALONG R28 TO ENGEN GARAGE, DROP OFF AND PICK UP, THEN PROCEED STRAIGHT ALONG A ROAD LEADING TO VEREENIGING THEN TURN LEFT INTO A ROAD LEADING TO POORTJIE TAXI RANK, DROP OFF AND LOAD AND RETURN THE SAME ROUTE.
- 7.1.1.6. WESTONARIA MAIN TAXI RANK (DAVIES STREET) (Origin), WESTERN AREAS MINE MAIN TAXI RANK (Destination) - GPWRDMGWTS0508(1000141001GV00050381)FROM WESTONARIA DAVIES STREET RANK, LOAD, PROCEED INTO PRESIDENT STREET, PROCEED INTO VAN RIEBECK STREET, PROCEED INTO NEPTUNUS STREET, THEN TURN RIGHT INTO R28, PROCEED AND TURN LEFT INTO N12, THEN TURN RIGHT INTO A PRIVATE ROAD LEADING STRAIGHT TO WESTERN AREAS MINE TAXI RANK, DROP OFF AND LOAD AND RETURN THE SAME ROUTE
- 7.1.1.7. BEKKERSDAL MAIN TAXI RANK KHOMO-EA-HLABA (Origin), LEEUDOORN MINE TAXI RANK (Destination) -GPWRDMGWTS0533(1000141001GY00050382)FROM BEKKERSDAL MAIN RANK, LOAD, TURN LEFT INTO KHOMO-EA-HLABA STREET, PROCEED AND TURN LEFT INTO R28, THEN TURN RIGHT INTO N12, TURN LEFT INTO PRIVATE ROAD PASSING GLENHARVIE, THEN TURN RIGHT INTO LEEUDORN MINE TAXI RANK, DROP OFF AND LOAD. AND RETURN SAME ROUTE
- 7.1.1.8. BEKKERSDAL MAIN TAXI RANK KHOMO-EA-HLABA (Origin), LIBANON MINE TAXI RANK (Destination) -GPWRDMGWTS0534(1000141001GZ00050383)FROM BEKEKRSDAL MAIN RANK, LOAD, TURN LEFT INTO

KHOMO-EA-HLABA STREET, PROCEED AND TURN LEFT INTO R28, TURN RIGHT INTO VANDERBIJL STREET, TURN LEFT AND PROCEED OVER RAILWAY LINE, TURN RIGHT INTO BRIDGES STREET, THEN PROCEED STRAIGHT TO LIBANON MINE TAXI RANK, DROP OFF AND LOAD RETURN USING SAME ROUTE BACK TO BEKKERSDAL

- 7.1.1.9. BEKKERSDAL MAIN TAXI RANK KHOMO-EA-HLABA (Origin), KLOOF MINE TAXI RANK (Destination) -GWRDMGWTS0536(1000141001GX00050384)FROM BEKKERSDAL MAIN RANK, LOAD, TURN LEFT INTO KHOMO-EA-HLABA STREET, PROCEED AND TURN LEFT INTO R28, TURN RIGHT INTO N12, THEN TURN LEFT INTO ROAD PASSING GLENHARVIE, THEN TURN LEFT INTO PRIVATE ROAD LEADING STRAIGHT TO KLOOF MINE TAXI RANK, DROP OFF AND LOAD AND RETURN BACK SAME ROUTE
- 7.1.1.1 BEKKERSDAL MAIN TAXI RANK KHOMO-EA-HLABA (Origin), CARLETONVILLE MAIN TAXI RANK (Destination) -GPWRDMGWTS0535(10001410000M10050385)FROM BEKKERSDAL MAIN RANK, LOAD, TURN LEFT INTO KHOMO-EA-HLABA STREET, PROCEED AND TURN LEFT INTO R28, PROCEED TILL FOUR-WAY STOP (JHB-POTCH), TURN RIGHT INTO N12 WEST, PROCEED AND TURN RIGHT INTO R501, PROCEED UNTIL FOUR-WAY STOP, TURN RIGHT INTO ADNEW STREET, PROCEED OVER RAILWAY LINE INTO AGATE STREET, PROCEED ACROSS ANNAN ROAD, PROCEED INTO ONXY AVENUE, THEN TURN LEFT INTO CARLETONVILLE TAXI RANK, DROP OFF AND LOAD AND BACK THE SAME ROUTE
- 7.1.1.1 BEKKERSDAL MAIN TAXI RANK KHOMO-EA-HLABA (Origin), ELISBURG MINE TAXI RANK (Destination) -GPWRDMGWTS0537(1000141001GW00050386)FROM BEKKERSDAL MAIN RANK, LOAD, TURN LEFT INTO KHOMO-EA-HLABA STREET, PROCEED AND TURN LEFT INTO R28,TURN RIGHT INTO N12, PROCEED STRAIGHT UNTIL TURNING RIGHT INTO ROAD PASSING HILLSHAVEN, TURN LEFT INTO ROAD LEADING TO ELISBURG MINE TAXI RANK, DROP OFF AND LOAD AND RETURN BACK TO BEKKERSDAL PASS WESTONARIA
- 7.1.1.1 BEKKERSDAL MAIN TAXI RANK KHOMO-EA-HLABA (Origin), VENTERSPOST AND TOWNSHIP PICK UP POINT NEXT TO POST OFFICE (Destination) - GPWRDMGWTS0532(1000141001H100050387)FROM BEKKERSDAL MAIN RANK, LOAD, TURN LEFT INTO KHOMO-EA-HLABA STREET, PROCEED STRAIGHT AND PASS THE R28, TURN RIGHT INTO A ROAD LEADING TO VENTERSPOST, PROCEED AND DROP OFF AT STOP SIGN, TURN RIGHT INTO VENTERSPOST PRIVATE ROAD, PROCEED AND ENTER VENTERSPOST TOWNSHIP TEMPORARY TAXI RANK NEXT TO POST OFFICE, DROP OFF AND LOAD. RETURN BACK THE SAME ROUTE
- 7.1.1.1 BEKKERSDAL MAIN TAXI RANK KHOMO-EA-HLABA (Origin), LERATON HOSPITAL TAXI RANK (Destination) -GPWRDMGWTS0531(1000141001H910050388)FROM BEKKERSDAL MAIN RANK, LOAD, TURN LEFT INTO KHOMO-EA-HLABA STREET, TURN LEFT INTO PANYA-PANYA STREET, PROCEED TO THE NORTH WEST EXIT, TURN RIGHT INTO THE ROAD BETWEEN R28 & R558, THEN STRAIGHT AND TURN LEFT INTO R559. THEN STRAIGHT AND PASS A FOURWAY STOP, AND LEFT INTO LERATONG HOSPITAL MAIN TAXI RANK, DROP OFF AND LOAD. AND RETURN SAME ROUTE
- 7.1.1.1 BEKKERSDAL MAIN TAXI RANK KHOMO-EA-HLABA (Origin), COOKE 1, 2,3 & DOORNKOP MINE TAXI RANK (Destination) - GPWRDMGWTS0530(1000141001HA10050389)FROM BEKKERSDAL MAIN RANK, LOAD, TURN LEFT INTO KHOMO-EA-HLABA STREET, TURN LEFT INTO PANYA-PANYA STREET, THEN PROCEED TOWARDS THE NORTH-WEST, EXIT INTO THE ROAD BETWEEN R28 & R559, THEN TURN RIGHT INTO COOKE 2 MINE RANK, DROP OFF AND LOAD, PROCEED TO COOKE 3 MINE RANK, DROP OFF AND LOAD,PROCEED TO COOKE 1 MINE RANK, DROP OFF AND LOAD,RETURN BACK TO R559, PROCEED AND TURN LEFT INTO R558, PROCEED AND RETURN THE SAME ROUTE TO BEKKERSDAL
- 7.1.1.1 BEKKERSDAL MAIN TAXI RANK KHOMO-EA-HLABA (Origin), LENASIA & BARA MAIN TAXI RANK (STATRADE ROUTE MALL) (Destination) GPWRDMGWTS0521(1000141001H200050390)FROM BEKKERSDAL MAIN RANK, RIGHT INTO KHOMO-EA-HLABA STREET, LOAD, THEN TURN LEFT INTO R28, THEN TURN LEFT INTO N12 LEADING TO JOHANNESBURG, THEN TURN RIGHT INTO R558 LEADING TO LENASIA, THEN TURN LEFT AND PROCEED OVER THE RAILWAY CROSSING, PROCEED TO MAIN RANK TRADE ROUTE MALL, DROP OFF, THEN BACK TO N12 LEADING TO JOHANNESBURG, THEN TURN LEFT INTO OLD POTCHEFSTROOM ROAD, STRAIGHT, PASS PROTEA GARDENS MALL, DROP OFF, PROCEED TO MOROKA POLICE STATION, DROP OFF ALONG THE ROAD, PROCEED TO PIMVILLE, DROP OFF, PROCEED TO BARAGWANATH TAXI RANK, DROP OFF AND LOAD AND RETURN THE SAME ROUTE.
- 7.1.1.1 BEKKERSDAL MAIN TAXI RANK KHOMO-EA-HLABA (Origin), WESTERN AREAS MINE MAIN TAXI RANK (Destination) - GPWRDMGWTS0517(1000141001GV00050391)FROM BEKKERSDAL MAIN RANK KHOMO-EA-HLABA STREET, LOAD,TURN LEFT INTO R28 PROCEED, PROCEED PAST SIMUNYE SETTLEMENT, PROCEED TO FOUR

WAY STOP, DROP OFF AND LOAD THEN TURN LEFT INTO N12, THEN TURN RIGHT INTO A PRIVATE ROAD LEADING STRAIGHT TO WESTERN AREAS MINE TAXI RANK, DROP OFF AND LOAD AND RETURN THE SAME ROUTE

7.1.1.1 BEKKERSDAL MAIN TAXI RANK KHOMO-EA-HLABA (Origin), WESTONARIA MAIN TAXI RANK (EDWARD STREET) (Destination) - GPWRDMGWTS0505(1000141001GU00050392)FROM BEKKERSDAL MAIN TAXI RANK, LOAD, TURN RIGHT INTO KHOMO-EA-HLABA STREET, PROCEED AND TURN LEFT INTO R28, PROCEED AND TURN RIGHT INTO VAN DER BEIJL STREET. DROP OFF AND PICK UP, PROCEED TO GRINAKER, DROP OFF AND PICK UP, THEN TURN LEFT TO RAILWAY CROSSING, THEN TURN RIGHT INTO INDUSTRIAL AREA INTO DARFCALL STREET, PROCEED AND TURN LEFT INTO EDWARD AVENUE, PROCEED AND TURN RIGHT INTO THE WESTONARIA EDWARD STREET TAXI RANK. DROP OFF AND LOAD.

RETURN THE SAM EROUTE

ALTERNATIVELY: FROM R28, DROP OFF AT REAKAGA ROAD, PROCEED AND TURN BACK INTO EDWARD STREET, PROCEED ON EDWARD AND DROP OFF ALONG THE ROAD, PROCEED UNTIL YOU EBTER THE WESTONARION EDWARD STREET TAXI RANK

RETURN: TURN RIGHT INTO FORBES STREET, TURN LEFT INTO BOTHA STREET, TURN RIGHT INTO EDWARD STREET, AND PROCEED THROUGH THE SAME ROUTE TO BEKKERSDAL MAIN TAXI RANK.

- 7.1.1.1 BEKKERSDAL MAIN TAXI RANK KHOMO-EA-HLABA (Origin), CARLETONVILLE MAIN TAXI RANK (Destination) -GPWRDMGWTS0529(10001410000M10050393)FROM BEKKERSDAL TAXI RANK ON KHOMO-EA-HLABA STREET, LOAD, TURN LEFT INTO R28, PROCEED PAST SIMUNYE SETTLEMENT UNTIL FOURWAY STOP (JOHANNESBURG-POTCHEFSTROOM). TURN RIGHT INTO N12 WEST, PROCEED AND TURN RIGHT INTO R501, PROCEED TO COROBRICK, DROP OFF, PROCEED TO EAST-DRIEFONTEIN ROAD, DROP OFF, PROCEED TO WEST-DRIEFONTEIN ROAD, DROP OFF, PROCEED TO FOURWAY STOP, TURN RIGHT INTO AGNEW ROAD, PROCEED OVER RAILWAY LINE INTO AGATE STREET, PROCEED PASS ANNAN ROAD, THEN TURN INTO ONXY AVENUE, AND THEN TURN LEFT INTO CARLETONVILLE TAXI RANK, DROP OFF AND LOAD AND BACK THE SAME ROUTE
- 7.1.1.1 BEKKERSDAL MAIN TAXI RANK KHOMO-EA-HLABA (Origin), JOHANNESBURG WANDERES MAIN RANK (Destination) - GPWRDMGWTS0524(1000141001H600050394)FROM BEKKERSDAL TAXI RANK, LOAD, PROCEED INTO KHOMO-EA-HLABA STREET, PROCEED PASS BEKKERSDAL WEST CLINIC UNTIL STOP SIGN, TURN RIGHT INTO R28. AT THE FOUR-WAY STOP, TURN LEFT INTO N12, PROCEED PASS ZUURBEKOM GARAGE, DROP OFF AND PICK UP, PROCEED TO LENZ N12 ROBOT, DROP OFF ALONG THE ROAD, PROCEED PASS THE SOWETO TURN-OFF, PROCEED ON N12, TURN LEFT INTO M2 EAST AND THEN TURN INTO RISSIK STREET. TURN RIGHT INTO BREE STREET AND THEN TURN LEFT INTO WANDERERS STREET, PROCEED AND ENTER WANDERES TAXI RANK. DROP OFF AND LOAD AND BACK THE SAME ROUTE.
- 7.1.1.2 BEKKERSDAL MAIN TAXI RANK KHOMO-EA-HLABA (Origin), MACHAENENG TAXI RANK (Destination) -GPWRDMGWTS0547(1000141001H800050395)FROM BEKKERSDAL TAXI RANK, LOAD, TURN LEFT INTO KHOMO-EA-HLABA STREET, PROCEED AND TURN LEFT INTO R28 TO VEREENIGING, PROCEED AND PASS THE JHB-POTCH FOUR-WAY STOP. PROCEED ON R28 AND TURN LEFT INTO GOLDEN HIGHWAY, AND TURN RIGHT INTO EVATON. COLLECT HAWKERS FROM THE FOLLOWING ADDRESS – 293 AVENDAL RD, 276 BATES ROAD, 293 WEST ROAD, 380 AVONDAL ROAD, 277 AVONDAL RD BACK THE SAME ROUTE
- 7.1.1.2 WESTONARIA MAIN TAXI RANK (FORGES STREET) (Origin), RANDFONTEIN STATION MAIN TAXI RANK (Destination) - GPWRDMGWTS0501(1001GT1001G110050397)FROM WESTONARIA FORBES STREET MAIN TAXI RANK, LOAD, PROCEED INTO FORBES STREET, PROCEED INTO BOTHA STREET, PROCEED TO EDWARD STREET, PROCEED INTO R28, DROP-OFF AND LOAD NEXT TO SEGAETSHO ROAD, PROCEED TO NGQONYELA STREET, DROP -OFF AND PICK UP, PROCEED TO FOUR WAYS STOP, DROP OFF, PROCEED TO RANDFONTEIN MAIN REEF ROAD AND THEN TURN LEFT INTO TWEEDE STREET, TURN RIGHT INTO VILLAGE STREET, DROP OFF, PROCEED TO SUTHERLAND STREET, TURN RIGHT INTO RANDFONTEIN STATION MAIN TAXI RANK, DROP OFF AND LOAD. RETURN THE SAME ROUTE
- 7.1.1.2 BEKKERSDAL MAIN TAXI RANK KHOMO-EA-HLABA (Origin), RANDFONTEIN STATION MAIN TAXI RANK (Destination) - GPWRDMGWTS0525(1000141001G110050398)FROM KHOMO-EA-HLABA STREET, LOAD, TURN RIGHT INTO R28 TO RANDFONTEIN, PROCEED TO PELZVALLEY ROAD, DROP OFF AND PICK UP ALONG THE ROAD, PROCEED TO SEGAETSHO ROAD, DROP OFF AND PICK UP, PROCEED TO NGQONYELA STREET, DROP OFF AND PICK UP, PROCEED TO FOUR WAY STOP, DROP OFF, PROCEED TO RANDFONTEIN MAIN REEF ROAD, TURN LEFT INTO TWEEDE STREET, AND TURN RIGHT INTO VILLAGE STREET, DROP OFF, PROCEED TO SUTHERLAND STREET, TURN LEFT AND ENTER RANDFONTEIN STATION MAIN TAXI RANK, DROP OFF AND LOAD AND RETURN SAME ROUTE.

- 7.1.1.2 WESTONARIA MAIN TAXI RANK (DAVIES STREET) (Origin), LEEUDOORN MINE TAXI RANK (Destination) -GPWRDMGWTS0512(1000VO1001GY00050399)FROM WESTONARIA DAVIES STREET MAIN RANK, LOAD, TURN LEFT INTO PRESIDENT STEIN STREET, PROCEED AND TURN RIGHT INTO VAN BIEBEEK STREET, TURN RIGHT INTO JAN BLIGNAUT ROAD, PROCEED AND JOIN N12 LEADING TO POTCEFSTROOM, THEN TURN LEFT INTO A PRIVATE ROAD, DROP OFF AND LOAD, PROCEED PASS GLENHARVIE, THEN TURN RIGHT INTO A PRIVATE ROAD LEADING TO LEEUDORN MINE TAXI RANK, DROP OFF AND LOAD AND RETURN THE SAME ROUTE
- 7.1.1.2 WESTONARIA MAIN TAXI RANK (DAVIES STREET) (Origin), POORTJIE MAIN TAXI RANK (Destination) -GPWRDMGWTS0515(1000VO1001H000050400)FROM WESTONARIA DAVIES STREET RANK, LOAD, PROCEED INTO PRESIDENT STREET, PROCEED INTO NEPTUNUS STREET, THEN TURN RIGHT INTO R28, PROCEED PASS FOUR WAY STOP, ALONG R28 DROP OFF, PROCEED TO ENGEN GARAGE DROP OFF AND PICK UP, PROCEED TO JACHFONTEIN, DROP OFF AND PICK UP, PROCEED AND TURN LEFT INTO A ROAD LEADING TO POORTJIE MAIN RANK, DROP OFF AND LOAD AND RETURN THE SAME ROUTE
- 7.1.1.2 BEKKERSDAL MAIN TAXI RANK KHOMO-EA-HLABA (Origin), WESTERN AREAS MINE MAIN TAXI RANK (Destination) - GPWRDMGWTS0538(1000VO1001GV00050401)FROM BEKKERSDAL MAIN TAXI RANK, LOAD, TURN LEFT INTO KHOMO-EA-HLABA STREET, TURN LEFT INTO R28, PROCEED PAST SIMUNYE SETTLEMENT, TURN LEFT INTO N12, THEN TURN RIGHT INTO PRIVATE ROAD LEADING TO WESTERN AREAS MINE TAXI RANK, DROP OFF AND LOAD. AND RETURN THE SAME ROUTE
- 7.1.1.2 WESTONARIA MAIN TAXI RANK (DAVIES STREET) (Origin), ELISBURG MINE TAXI RANK (Destination) -GPWRDMGWTS0509(1000VO1001GW00050402)FROM WESTONARIA DAVIES STREET RANK, LOAD, PROCEED INTO PRESIDENT STREET, PROCEED INTO VAN RIEBEECK STREET, PROCEED INTO NEPTUNUS STREET, THEN TURN RIGHT INTO R28, PROCEED PASS FOUR WAY STOP, DROP OFF AND PICK UP ALONG R28, PROCEED INTO R28 ROAD LEADING TO VEREENIGING, THEN TURN RIGHT INTO A PRIVATE ROAD PASSING HILLSHAVEN, DROP OFF AND PICK UP, THEN PROCEED INTO D1520 ROAD, TURN LEFT INTO A PRIVATE ROAD LEADING TO ELISBURG MINE TAXI RANK. DROP OFF AND LOAD AND RETURN THE SAME ROUTE.
- 7.1.1.2 WESTONARIA MAIN TAXI RANK (DAVIES STREET) (Origin), LENASIA & BARA STATION MAIN TAXI RANK (TRADE ROUTE MALL) (Destination) GPWRDMGWTS0522(1000VO1001H300050403)FROM WESTONARIA DAVIES STREET RANK, LOAD, PROCEED INTO PRESIDENT STREET, PROCEED INTO VAN RIEBEECK STREET, PROCEED INTO NEPUTUNUS STREET, TURN RIGHT INTO R28, THEN LEFT INTO N12, PROCEED TO ZUURBEKOM GARAGE, DROP OFF AND LOAD, PROCEED INTO R558, LEADING TO LENASIA, PROCEED OVER THE RAILWAY CROSSING, PROCEED TO TRADE ROUTE MALL MAIN RANK, DROP OFF BACK, RETURN BACK TO N12 LEADING TO JOHANNESBURG, THEN TURN LEFT INTO OLD POTCHEFSTROOM ROAD, PROCEED TO PROTEA GARDEN MALL, DROP OFF, PROCEED TO MOROKA POLICE STATION, DROP OFF ALONG THE ROAD, PROCEED TO PIMVILLE, DROP OFF ALONG THE ROAD , PROCEED TO BARAGWANATH TAXI RANK, DROP OFF AND LOAD. AND RETURN THE SAME ROUTE
- 7.1.1.2 WESTONARIA MAIN TAXI RANK (DAVIES STREET) (Origin), KLOOF MINE TAXI RANK (Destination) -GPWRDMGWTS0510(1000VO1001GX00050404)FROM WESTONARIA DAVIES STREET TAXI RANK, LOAD, TURN LEFT INTO PRESIDENT STYN STREET, TURN RIGHT INTO VAN RIEBEECK STREET, TURN RIGHT INTO JAN BLIGNAUT STREET, THEN TURN RIGHT INTO N12 LEADING TO POTCHEFSTROOM, THEN TURN LEFT INTO A PRIVATE ROAD, DROP OFF AND PICK UP, TURN LEFT INTO BURNSKLOOF DRIVE, DROP OFF NEXT TO TOTAL GARAGE, PROCEED AND TURN LEFT INTO WATERKLOOF STREET, PROCEED PASS FOURWAY STOP, TURN RIGHT INTO BLOMSKLOOF DRIVE, PROCEED AND DROP OFF AND PICK UP AT SPAR, PROCEED AND TURN RIGHT INTO DE VILLIERSKLOOF STREET, DROP OFF, PROCEED AND TURN LEFT INTO DROP OFF, TURN BACK AT PINE STREET AND RETURN ALONG PROTEA AVENUE, TURN LEFT INTO GLENHARVIE ROAD, PROCEED PASS KLOOF MINE MAIN OFFICES, PROCEED AND TURN LEFT NEXT TO THE KLOOF OLD POST OFFICES, PROCEED AND TURN RIGHT INTO THE MINE MAIN GATE, PROCEED INTO THE MINE TAXI RANK, DROP OFF AND LOAD.RETURN THE SAME ROUTE
- 7.1.1.2 WESTONARIA MAIN TAXI RANK (EDWARD STREET) (Origin), COOKE 3 MINE TAXI RANK (Destination) -GPWRDMGWTS0527(1001GU1001HB10050405)FROM WESTONARIA EDWARD STREET MAIN TAXI RANK, LOAD, TURN RIGHT FORBES STREET, PROCEED AND TURN LEFT INTO VAN REEBIEK STREET, TURN LEFT INTO NEPTUNUS STREET, TURN RIGHT INTO R28, TURN LEFT INTO N12, PROCEED PASS SIMUNYE EXT 4, TURN LEFT INTO COOK SECTION PRIVATE RD, PROCEED ACROSS RAILWAY LINE, PROCEED AND ENTER COOK 3 MINE TAXI RANK, DROP OFF AND LOAD. RETURN THE SAME ROUTE

- 7.1.1.3 WESTONARIA MAIN TAXI RANK (DAVIES STREET) (Origin), VENTERSPOST AND TOWNSHIP PICK UP POINT NEXT TO POST OFFICE (Destination) - GPWRDMGWTS0520(1001GU1001H100050406)FROM WESTONARIA FORBES RANK, LOAD, TURN LEFT INTO FORBES STREET, THEN LEFT INTO CONDRINGTON STREET, THEN RIGHT OVER THE RAILWAY CROSSING, PROCEED AND TURN LEFT INTO VANDERBIJL STREET, PROCEED STRAIGHT TO VENTERPOST MINE, DROP OFF AND LOAD, THEN PROCEED TO VENTERPOST TOWNSHIP, DROP OFF AND LOAD. AND RETURN THE SAME ROUTE.
- 7.1.1.3 WESTONARIA MAIN TAXI RANK (DAVIES STREET) (Origin), RANDFONTEIN STATION MAIN TAXI RANK (Destination) - GPWRDMGWTS0526(1001GT1001G110050407)FROM FORBES STREET TAXI RANK, LOAD, PROCEED INTO FORBES STREET, PROCEED INTO BOTHA STREET, PROCEED UP TO EDWARDS STREET, TURN RIGHT INTO R28, PROCEED TO PEZVALLEY ROAD, DROP OFF, PROCEED TO SEGAETSHO ROAD DROP OFF, PROCEED TO NGQONYELA STREET, DROP OFF, PROCEED TO FOUR-WAY STOP, DROP OFF, PROCEED TO MAIN REEF ROAD IN RANDFONTEIN, TURN LEFT INTO TWEEDE STREET, TURN RIGHT INTO VILLAGE STREET, DROP OFF, PROCEED TO SUTHERLAND STREET, TURN LEFT INTO RANDFONTEIN STATION TAXI RANK, DROP OFF AND LOAD AND RETURN THE SAME ROUTE.
- 7.1.1.3 BEKKERSDAL MAIN TAXI RANK KHOMO-EA-HLABA (Origin), LEEUDOORN MINE TAXI RANK (Destination) -GPWRDMGWTS0511(1001H51001GY00051613)FROM BEKKERSDAL MAIN TAXI RANK, LOAD, TURN RIGHT INTO KHOMO-EA-HLABA STREET, PROCEED TO R28 ROAD, TURN LEFT INTO R28, THEN TURN RIGHT INTO N12, LEADING TO POTCHEFSTROOM, THEN TURN LEFT INTO A PRIVATE ROAD, DROP OFF AND LOAD, PROCEED PASS GLENHARVIE, THEN TURN RIGHT INTO A PRIVATE ROAD LEADING TO LEEUDORN MINE TAXI RANK DROP OFF AND LOAD AND RETURN THE SAME ROUTE.
- 7.1.1.3 WESTONARIA MAIN TAXI RANK (DAVIES STREET) (Origin), LIBANON MINE TAXI RANK (Destination) -GPWRDMGWTS0514(1000VO1001GZ00051614)FROM WESTONARIA DAVIES STREET TAXI RANK, LOAD, TURN LEFT INTO PRESIDENT STYN STREET, TURN RIGHT INTO BOTHA STREET WHICH JOINS BRIDGES STREET, THEN PROCEED STRAIGHT TO LIBANON MINE TAXI RANK. DROP OFF AND LOAD. AND RETURN THE SAME ROUTE
- 7.1.1.3 WESTONARIA MAIN TAXI RANK (DAVIES STREET) (Origin), CARLETONVILLE MAIN TAXI RANK (Destination) -GPWRDMGWTS0528(1000VO10000M10051617)FROM DAVIES STREET TAXI RANK, LOAD, PROCEED INTO ALLEN STREET, TURN RIGHT INTO BOTHA STREET, TURN LEFT INTO LIBANON GOLD MINE PRIVATE ROAD, THEN TURN RIGHT INTO N12 (JOHANNESBURG-POTCHEFSTROOM ROAD), THEN TURN RIGHT INTO R501, PROCEED PASS COROBRICK, DROP OFF, PROCEED TO EAST-DRIEFONTEIN ROAD, DROP OFF, PROCEED TO WEST-DRIEFONTEIN ROAD, DROP OFF, PROCEED TO FOUR WAY STOP, TURN INTO AGNEW STREET, PROCEED OVER RAILWAY LINE INTO AGATE STREET,PROCEED PASS ANNAN ROAD, THEN TURN INTO ONYX AVENUE, THEN TURN LEFT INTO CARLETONVILLE TAXI RANK, DROP OFF AND LOAD. AND BACK SAME ROUTE.

1) AOGPGP0121624 2) N MOLAI 8910271183081 7

New OL

4) not available

4) 6) WESTONARIA, 1779 GREATER WESTONARIA TRANSPORT SERVICES 5) 1 x 15 (Seating) Gazette Number: GPGWR279(NEW APPLICATIONS) (02 May 2017)

3) 2700 DIKELEDI STREET, BEKKERSDAAL,

7.1.) Proposed List of Routes

7.1.1.) Minibus taxi-type service

- 7.1.1.1. BEKKERSDAL MAIN TAXI RANK KHOMO-EA-HLABA (Origin), LIBANON MINE TAXI RANK (Destination) -GPWRDMGWTS0513(1001H51001GZ00050376)FROM BEKEKRSDAL MAIN RANK, LOAD, TURN LEFT INTO KHOMO-EA-HLABA STREET, PROCEED TO R28 ROAD,TURN LEFT INTO R28, TURN RIGHT INTO VANDERBIJL STREET, TURN LEFT AND PROCEED OVER THE RAIL-WAY CROSSING,THEN TURN RIGHT AND LEFT THEN PROCEED STRAIGHT AND TURN RIGHT INTO BRIDGES STREET, PROCEED STRAIGHT TO LIBANON MINE TAXI RANK, DROP OFF AND LOAD RETURN USING SAME ROUTE BACK TO BEKKERSDAL
- 7.1.1.2. BEKKERSDAL MAIN TAXI RANK KHOMO-EA-HLABA (Origin), POORTJIE MAIN TAXI RANK (Destination) -GWRDMGWTS0539(1001H51001H000050377)FROM BEKKERSDAL KHOMO-EA-HLABA TAXI RANK, LOAD, TURN LEFT INTO KHOMO-EA-HLABA STREET, PROCEED AND TURN LEFT INTO R28, PROCEED PASS FOURWAY STOP (JHB-POTCH), PROCEED ON R28 AND ENTER POORTJIE MAIN TAXI RANK, DROP OFF AND LOAD AND BACK USING SAME ROUTE TO BEKKERSDAL VIA WESTONARIA

- 7.1.1.3. BEKKERSDAL MAIN TAXI RANK KHOMO-EA-HLABA (Origin), KLOOF MINE TAXI RANK (Destination) -GPWRDMGWTS0519(1001H51001GX00050378)FROM BEKKERSDAL MAIN RANK INTO KHOMO-EA-HLABA STREET, LOAD, TURN LEFT INTO R28, PROCEED PAST SIMUNYE SETTLEMENT INTO FOURWAY STOP, THEN TURN RIGHT INTO N12, PROCEED TILL PROTEA, DROP OFF AND LOAD ALONG THE ROAD, PROCEED TILL LIBANON PRIVATE ROAD, DROP OFF AND PICK UP ALONG THE ROAD, PROCEED AND TURN LEFT INTO GLENHARVIE PRIVATE ROAD, PROCEED AND TURN LEFT INTO BARNSKLOOF DRIVE, DROP OFF AND PICK UP NEXT TO TOTAL GARAGE, PROCEED AND TURN LEFT INTO BARNSKLOOF DRIVE, DROP OFF AND PICK UP NEXT TO TOTAL GARAGE, PROCEED AND DROP OFF ALONG THE ROAD TILL STOP SIGN, THEN TURN LEFT INTO WATERSKLOOF STREET, PROCEED PASSING FOUR-WAY STOP, TURN RIGHT INTO BLOMSKLOOF STREET, DROP OFF AND PICK UP AT SPAR, PROCEED AND TURN RIGHT INTO DEVILLIERS KLOOF STREET, DROP OFF AND PICK UP AT SPAR, PROCEED AND TURN RIGHT INTO DEVILLIERS KLOOF STREET, DROP OFF AND PICK UP TILL T-JUNCTION, TURN LEFT INTO PROTEA STREET, PROCEED AND DROP OFF/PICK UP TILL PINE STREET AND RETURN THE SAME ROUTE, TURN LEFT INTO GLENHARVIE/KLOOF PRIVATE ROAD, PROCEED PASS KLOOF MINE OFFICES, DROP OFF AND PICK UP ALONG THE ROAD, PROCEED TO THREE WAY STOP AND TURN LEFT INTO KLOOF MINE TAXI RANK, DROP OFF AND LOAD AND BACK THE SAME ROUTE.
- 7.1.1.4. BEKKERSDAL MAIN TAXI RANK KHOMO-EA-HLABA (Origin), ELISBURG MINE TAXI RANK (Destination) -GPWRDMGWTS0518(1000141001GW00050379)FROM BEKKERSDAL MAIN RANK INTO KHOMO-EA-HLABA STREET, LOAD; PROCEED TO R28 ROAD, TURN LEFT INTO R28, THEN PROCEED STRAIGHT AND CROSS THE FOUR WAY STOP, DROP OFF AND PICK UP, THEN TURN RIGHT INTO A ROAD WHICH PASSES HILLSHAVEN, THEN TURN LEFT INTO A ROAD LEADING TOWARD THE MINE AND TURN LEFT INTO A PRIVATE MINE ROAD LEADING TO ELISBURG MINE RANK AND RETURN THE SAME ROUTE
- 7.1.1.5. BEKKERSDAL MAIN TAXI RANK KHOMO-EA-HLABA (Origin), POORTJIE MAIN TAXI RANK (Destination) -GPWRDMGWTS0516(1000141001H000050380)FROM BEKKERSDAL MAIN RANK KHOMO-EA-HLABA STREET, LOAD, TURN LEFT INTO R28, PROCEED PAST SIMUNYE SETTLEMENT, PROCEED PASS FOUR WAY STOP, PROCEED ALONG R28 TO ENGEN GARAGE, DROP OFF AND PICK UP, THEN PROCEED STRAIGHT ALONG A ROAD LEADING TO VEREENIGING THEN TURN LEFT INTO A ROAD LEADING TO POORTJIE TAXI RANK, DROP OFF AND LOAD AND RETURN THE SAME ROUTE.
- 7.1.1.6. WESTONARIA MAIN TAXI RANK (DAVIES STREET) (Origin), WESTERN AREAS MINE MAIN TAXI RANK (Destination) - GPWRDMGWTS0508(1000141001GV00050381)FROM WESTONARIA DAVIES STREET RANK, LOAD, PROCEED INTO PRESIDENT STREET, PROCEED INTO VAN RIEBECK STREET, PROCEED INTO NEPTUNUS STREET, THEN TURN RIGHT INTO R28, PROCEED AND TURN LEFT INTO N12, THEN TURN RIGHT INTO A PRIVATE ROAD LEADING STRAIGHT TO WESTERN AREAS MINE TAXI RANK, DROP OFF AND LOAD AND RETURN THE SAME ROUTE.
- 7.1.1.7. BEKKERSDAL MAIN TAXI RANK KHOMO-EA-HLABA (Origin), LEEUDOORN MINE TAXI RANK (Destination) -GPWRDMGWTS0533(1000141001GY00050382)FROM BEKKERSDAL MAIN RANK, LOAD, TURN LEFT INTO KHOMO-EA-HLABA STREET, PROCEED AND TURN LEFT INTO R28, THEN TURN RIGHT INTO N12, TURN LEFT INTO PRIVATE ROAD PASSING GLENHARVIE, THEN TURN RIGHT INTO LEEUDORN MINE TAXI RANK, DROP OFF AND LOAD. AND RETURN SAME ROUTE
- 7.1.1.8. BEKKERSDAL MAIN TAXI RANK KHOMO-EA-HLABA (Origin), LIBANON MINE TAXI RANK (Destination) -GPWRDMGWTS0534(1000141001GZ00050383)FROM BEKEKRSDAL MAIN RANK, LOAD, TURN LEFT INTO KHOMO-EA-HLABA STREET, PROCEED AND TURN LEFT INTO R28, TURN RIGHT INTO VANDERBIJL STREET, TURN LEFT AND PROCEED OVER RAILWAY LINE, TURN RIGHT INTO BRIDGES STREET, THEN PROCEED STRAIGHT TO LIBANON MINE TAXI RANK, DROP OFF AND LOAD RETURN USING SAME ROUTE BACK TO BEKKERSDAL
- 7.1.1.9. BEKKERSDAL MAIN TAXI RANK KHOMO-EA-HLABA (Origin), KLOOF MINE TAXI RANK (Destination) -GWRDMGWTS0536(1000141001GX00050384)FROM BEKKERSDAL MAIN RANK, LOAD, TURN LEFT INTO KHOMO-EA-HLABA STREET, PROCEED AND TURN LEFT INTO R28, TURN RIGHT INTO N12, THEN TURN LEFT INTO ROAD PASSING GLENHARVIE, THEN TURN LEFT INTO PRIVATE ROAD LEADING STRAIGHT TO KLOOF MINE TAXI RANK, DROP OFF AND LOAD AND RETURN BACK SAME ROUTE
- 7.1.1.1 BEKKERSDAL MAIN TAXI RANK KHOMO-EA-HLABA (Origin), CARLETONVILLE MAIN TAXI RANK (Destination) -GPWRDMGWTS0535(10001410000M10050385)FROM BEKKERSDAL MAIN RANK, LOAD, TURN LEFT INTO KHOMO-EA-HLABA STREET, PROCEED AND TURN LEFT INTO R28, PROCEED TILL FOUR-WAY STOP (JHB-POTCH), TURN RIGHT INTO N12 WEST, PROCEED AND TURN RIGHT INTO R501, PROCEED UNTIL FOUR-WAY STOP, TURN RIGHT INTO ADNEW STREET, PROCEED OVER RAILWAY LINE INTO AGATE STREET, PROCEED ACROSS ANNAN ROAD, PROCEED INTO ONXY AVENUE, THEN TURN LEFT INTO CARLETONVILLE TAXI RANK, DROP OFF AND LOAD

AND BACK THE SAME ROUTE

- 7.1.1.1 BEKKERSDAL MAIN TAXI RANK KHOMO-EA-HLABA (Origin), ELISBURG MINE TAXI RANK (Destination) -GPWRDMGWTS0537(1000141001GW00050386)FROM BEKKERSDAL MAIN RANK, LOAD, TURN LEFT INTO KHOMO-EA-HLABA STREET, PROCEED AND TURN LEFT INTO R28,TURN RIGHT INTO N12, PROCEED STRAIGHT UNTIL TURNING RIGHT INTO ROAD PASSING HILLSHAVEN, TURN LEFT INTO ROAD LEADING TO ELISBURG MINE TAXI RANK, DROP OFF AND LOAD AND RETURN BACK TO BEKKERSDAL PASS WESTONARIA
- 7.1.1.1 BEKKERSDAL MAIN TAXI RANK KHOMO-EA-HLABA (Origin), VENTERSPOST AND TOWNSHIP PICK UP POINT NEXT TO POST OFFICE (Destination) - GPWRDMGWTS0532(1000141001H100050387)FROM BEKKERSDAL MAIN RANK, LOAD, TURN LEFT INTO KHOMO-EA-HLABA STREET, PROCEED STRAIGHT AND PASS THE R28, TURN RIGHT INTO A ROAD LEADING TO VENTERSPOST, PROCEED AND DROP OFF AT STOP SIGN, TURN RIGHT INTO VENTERSPOST PRIVATE ROAD, PROCEED AND ENTER VENTERSPOST TOWNSHIP TEMPORARY TAXI RANK NEXT TO POST OFFICE, DROP OFF AND LOAD. RETURN BACK THE SAME ROUTE
- 7.1.1.1 WESTONARIA MAIN TAXI RANK (DAVIES STREET) (Origin), LIBANON MINE TAXI RANK (Destination) -GPWRDMGWTS0514(1000VO1001GZ00051614)FROM WESTONARIA DAVIES STREET TAXI RANK, LOAD, TURN LEFT INTO PRESIDENT STYN STREET, TURN RIGHT INTO BOTHA STREET WHICH JOINS BRIDGES STREET, THEN PROCEED STRAIGHT TO LIBANON MINE TAXI RANK. DROP OFF AND LOAD. AND RETURN THE SAME ROUTE
- 7.1.1.1 WESTONARIA MAIN TAXI RANK (DAVIES STREET) (Origin), CARLETONVILLE MAIN TAXI RANK (Destination) -GPWRDMGWTS0528(1000VO10000M10051617)FROM DAVIES STREET TAXI RANK, LOAD, PROCEED INTO ALLEN STREET, TURN RIGHT INTO BOTHA STREET, TURN LEFT INTO LIBANON GOLD MINE PRIVATE ROAD, THEN TURN RIGHT INTO N12 (JOHANNESBURG-POTCHEFSTROOM ROAD), THEN TURN RIGHT INTO R501, PROCEED PASS COROBRICK, DROP OFF, PROCEED TO EAST-DRIEFONTEIN ROAD, DROP OFF, PROCEED TO WEST-DRIEFONTEIN ROAD, DROP OFF, PROCEED TO FOUR WAY STOP, TURN INTO AGNEW STREET, PROCEED OVER RAILWAY LINE INTO AGATE STREET,PROCEED PASS ANNAN ROAD, THEN TURN INTO ONYX AVENUE, THEN TURN LEFT INTO CARLETONVILLE TAXI RANK, DROP OFF AND LOAD. AND BACK SAME ROUTE.
- 7.1.1.1 BEKKERSDAL MAIN TAXI RANK KHOMO-EA-HLABA (Origin), LERATON HOSPITAL TAXI RANK (Destination) -GPWRDMGWTS0531(1000141001H910050388)FROM BEKKERSDAL MAIN RANK, LOAD, TURN LEFT INTO KHOMO-EA-HLABA STREET, TURN LEFT INTO PANYA-PANYA STREET, PROCEED TO THE NORTH WEST EXIT, TURN RIGHT INTO THE ROAD BETWEEN R28 & R558, THEN STRAIGHT AND TURN LEFT INTO R559. THEN STRAIGHT AND PASS A FOURWAY STOP, AND LEFT INTO LERATONG HOSPITAL MAIN TAXI RANK, DROP OFF AND LOAD. AND RETURN SAME ROUTE
- 7.1.1.1 BEKKERSDAL MAIN TAXI RANK KHOMO-EA-HLABA (Origin), COOKE 1, 2,3 & DOORNKOP MINE TAXI RANK (Destination) - GPWRDMGWTS0530(1000141001HA10050389)FROM BEKKERSDAL MAIN RANK, LOAD, TURN LEFT INTO KHOMO-EA-HLABA STREET, TURN LEFT INTO PANYA-PANYA STREET, THEN PROCEED TOWARDS THE NORTH-WEST, EXIT INTO THE ROAD BETWEEN R28 & R559, THEN TURN RIGHT INTO COOKE 2 MINE RANK, DROP OFF AND LOAD, PROCEED TO COOKE 3 MINE RANK, DROP OFF AND LOAD,PROCEED TO COOKE 1 MINE RANK, DROP OFF AND LOAD,RETURN BACK TO R559, PROCEED AND TURN LEFT INTO R558, PROCEED AND RETURN THE SAME ROUTE TO BEKKERSDAL
- 7.1.1.1 BEKKERSDAL MAIN TAXI RANK KHOMO-EA-HLABA (Origin), LENASIA & BARA MAIN TAXI RANK (STATRADE ROUTE MALL) (Destination) - GPWRDMGWTS0521(1000141001H200050390)FROM BEKKERSDAL MAIN RANK, RIGHT INTO KHOMO-EA-HLABA STREET, LOAD, THEN TURN LEFT INTO R28, THEN TURN LEFT INTO N12 LEADING TO JOHANNESBURG, THEN TURN RIGHT INTO R558 LEADING TO LENASIA, THEN TURN LEFT AND PROCEED OVER THE RAILWAY CROSSING, PROCEED TO MAIN RANK TRADE ROUTE MALL, DROP OFF, THEN BACK TO N12 LEADING TO JOHANNESBURG, THEN TURN LEFT INTO OLD POTCHEFSTROOM ROAD, STRAIGHT, PASS PROTEA GARDENS MALL, DROP OFF, PROCEED TO MOROKA POLICE STATION, DROP OFF ALONG THE ROAD, PROCEED TO PIMVILLE, DROP OFF, PROCEED TO BARAGWANATH TAXI RANK, DROP OFF AND LOAD AND RETURN THE SAME ROUTE.
- 7.1.1.1 BEKKERSDAL MAIN TAXI RANK KHOMO-EA-HLABA (Origin), WESTERN AREAS MINE MAIN TAXI RANK (Destination) - GPWRDMGWTS0517(1000141001GV00050391)FROM BEKKERSDAL MAIN RANK KHOMO-EA-HLABA STREET, LOAD,TURN LEFT INTO R28 PROCEED, PROCEED PAST SIMUNYE SETTLEMENT, PROCEED TO FOUR WAY STOP, DROP OFF AND LOAD THEN TURN LEFT INTO N12, THEN TURN RIGHT INTO A PRIVATE ROAD LEADING STRAIGHT TO WESTERN AREAS MINE TAXI RANK, DROP OFF AND LOAD AND RETURN THE SAME ROUTE

7.1.1.1 BEKKERSDAL MAIN TAXI RANK KHOMO-EA-HLABA (Origin), WESTONARIA MAIN TAXI RANK (EDWARD STREET) (Destination) - GPWRDMGWTS0505(1000141001GU00050392)FROM BEKKERSDAL MAIN TAXI RANK, LOAD, TURN RIGHT INTO KHOMO-EA-HLABA STREET, PROCEED AND TURN LEFT INTO R28, PROCEED AND TURN RIGHT INTO VAN DER BEIJL STREET. DROP OFF AND PICK UP, PROCEED TO GRINAKER, DROP OFF AND PICK UP, THEN TURN LEFT TO RAILWAY CROSSING, THEN TURN RIGHT INTO INDUSTRIAL AREA INTO DARFCALL STREET, PROCEED AND TURN LEFT INTO EDWARD AVENUE, PROCEED AND TURN RIGHT INTO THE WESTONARIA EDWARD STREET TAXI RANK. DROP OFF AND LOAD.

RETURN THE SAM EROUTE

ALTERNATIVELY: FROM R28, DROP OFF AT REAKAGA ROAD, PROCEED AND TURN BACK INTO EDWARD STREET, PROCEED ON EDWARD AND DROP OFF ALONG THE ROAD, PROCEED UNTIL YOU EBTER THE WESTONARION EDWARD STREET TAXI RANK

RETURN: TURN RIGHT INTO FORBES STREET, TURN LEFT INTO BOTHA STREET, TURN RIGHT INTO EDWARD STREET, AND PROCEED THROUGH THE SAME ROUTE TO BEKKERSDAL MAIN TAXI RANK.

- 7.1.1.2 BEKKERSDAL MAIN TAXI RANK KHOMO-EA-HLABA (Origin), CARLETONVILLE MAIN TAXI RANK (Destination) -GPWRDMGWTS0529(10001410000M10050393)FROM BEKKERSDAL TAXI RANK ON KHOMO-EA-HLABA STREET, LOAD, TURN LEFT INTO R28, PROCEED PAST SIMUNYE SETTLEMENT UNTIL FOURWAY STOP (JOHANNESBURG-POTCHEFSTROOM). TURN RIGHT INTO N12 WEST, PROCEED AND TURN RIGHT INTO R501, PROCEED TO COROBRICK, DROP OFF, PROCEED TO EAST-DRIEFONTEIN ROAD, DROP OFF, PROCEED TO WEST-DRIEFONTEIN ROAD, DROP OFF, PROCEED TO FOURWAY STOP, TURN RIGHT INTO AGNEW ROAD, PROCEED OVER RAILWAY LINE INTO AGATE STREET, PROCEED PASS ANNAN ROAD, THEN TURN INTO ONXY AVENUE, AND THEN TURN LEFT INTO CARLETONVILLE TAXI RANK, DROP OFF AND LOAD AND BACK THE SAME ROUTE
- 7.1.1.2 BEKKERSDAL MAIN TAXI RANK KHOMO-EA-HLABA (Origin), JOHANNESBURG WANDERES MAIN RANK (Destination) - GPWRDMGWTS0524(1000141001H600050394)FROM BEKKERSDAL TAXI RANK, LOAD, PROCEED INTO KHOMO-EA-HLABA STREET, PROCEED PASS BEKKERSDAL WEST CLINIC UNTIL STOP SIGN, TURN RIGHT INTO R28. AT THE FOUR-WAY STOP, TURN LEFT INTO N12, PROCEED PASS ZUURBEKOM GARAGE, DROP OFF AND PICK UP, PROCEED TO LENZ N12 ROBOT, DROP OFF ALONG THE ROAD, PROCEED PASS THE SOWETO TURN-OFF, PROCEED ON N12, TURN LEFT INTO M2 EAST AND THEN TURN INTO RISSIK STREET. TURN RIGHT INTO BREE STREET AND THEN TURN LEFT INTO WANDERERS STREET, PROCEED AND ENTER WANDERES TAXI RANK. DROP OFF AND LOAD AND BACK THE SAME ROUTE.
- 7.1.1.2 BEKKERSDAL MAIN TAXI RANK KHOMO-EA-HLABA (Origin), MACHAENENG TAXI RANK (Destination) -GPWRDMGWTS0547(1000141001H800050395)FROM BEKKERSDAL TAXI RANK, LOAD, TURN LEFT INTO KHOMO-EA-HLABA STREET, PROCEED AND TURN LEFT INTO R28 TO VEREENIGING, PROCEED AND PASS THE JHB-POTCH FOUR-WAY STOP. PROCEED ON R28 AND TURN LEFT INTO GOLDEN HIGHWAY, AND TURN RIGHT INTO EVATON. COLLECT HAWKERS FROM THE FOLLOWING ADDRESS – 293 AVENDAL RD, 276 BATES ROAD, 293 WEST ROAD, 380 AVONDAL ROAD, 277 AVONDAL RD BACK THE SAME ROUTE
- 7.1.1.2 WESTONARIA MAIN TAXI RANK (FORGES STREET) (Origin), RANDFONTEIN STATION MAIN TAXI RANK (Destination) - GPWRDMGWTS0501(1001GT1001G110050397)FROM WESTONARIA FORBES STREET MAIN TAXI RANK, LOAD, PROCEED INTO FORBES STREET, PROCEED INTO BOTHA STREET, PROCEED TO EDWARD STREET, PROCEED INTO R28, DROP-OFF AND LOAD NEXT TO SEGAETSHO ROAD, PROCEED TO NGQONYELA STREET, DROP -OFF AND PICK UP, PROCEED TO FOUR WAYS STOP, DROP OFF, PROCEED TO RANDFONTEIN MAIN REEF ROAD AND THEN TURN LEFT INTO TWEEDE STREET, TURN RIGHT INTO VILLAGE STREET, DROP OFF, PROCEED TO SUTHERLAND STREET, TURN RIGHT INTO RANDFONTEIN STATION MAIN TAXI RANK, DROP OFF AND LOAD. RETURN THE SAME ROUTE
- 7.1.1.2 BEKKERSDAL MAIN TAXI RANK KHOMO-EA-HLABA (Origin), RANDFONTEIN STATION MAIN TAXI RANK (Destination) - GPWRDMGWTS0525(1000141001G110050398)FROM KHOMO-EA-HLABA STREET, LOAD, TURN RIGHT INTO R28 TO RANDFONTEIN, PROCEED TO PELZVALLEY ROAD, DROP OFF AND PICK UP ALONG THE ROAD, PROCEED TO SEGAETSHO ROAD, DROP OFF AND PICK UP, PROCEED TO NGQONYELA STREET, DROP OFF AND PICK UP, PROCEED TO FOUR WAY STOP, DROP OFF, PROCEED TO RANDFONTEIN MAIN REEF ROAD, TURN LEFT INTO TWEEDE STREET, AND TURN RIGHT INTO VILLAGE STREET, DROP OFF, PROCEED TO SUTHERLAND STREET, TURN LEFT AND ENTER RANDFONTEIN STATION MAIN TAXI RANK, DROP OFF AND LOAD AND RETURN SAME ROUTE.
- 7.1.1.2 WESTONARIA MAIN TAXI RANK (DAVIES STREET) (Origin), LEEUDOORN MINE TAXI RANK (Destination) -GPWRDMGWTS0512(1000VO1001GY00050399)FROM WESTONARIA DAVIES STREET MAIN RANK, LOAD, TURN

LEFT INTO PRESIDENT STEIN STREET, PROCEED AND TURN RIGHT INTO VAN BIEBEEK STREET, TURN RIGHT INTO JAN BLIGNAUT ROAD, PROCEED AND JOIN N12 LEADING TO POTCEFSTROOM, THEN TURN LEFT INTO A PRIVATE ROAD, DROP OFF AND LOAD, PROCEED PASS GLENHARVIE, THEN TURN RIGHT INTO A PRIVATE ROAD LEADING TO LEEUDORN MINE TAXI RANK, DROP OFF AND LOAD AND RETURN THE SAME ROUTE

- 7.1.1.2 WESTONARIA MAIN TAXI RANK (DAVIES STREET) (Origin), POORTJIE MAIN TAXI RANK (Destination) -GPWRDMGWTS0515(1000VO1001H000050400)FROM WESTONARIA DAVIES STREET RANK, LOAD, PROCEED INTO PRESIDENT STREET, PROCEED INTO NEPTUNUS STREET, THEN TURN RIGHT INTO R28, PROCEED PASS FOUR WAY STOP, ALONG R28 DROP OFF, PROCEED TO ENGEN GARAGE DROP OFF AND PICK UP, PROCEED TO JACHFONTEIN, DROP OFF AND PICK UP, PROCEED AND TURN LEFT INTO A ROAD LEADING TO POORTJIE MAIN RANK, DROP OFF AND LOAD AND RETURN THE SAME ROUTE
- 7.1.1.2 BEKKERSDAL MAIN TAXI RANK KHOMO-EA-HLABA (Origin), WESTERN AREAS MINE MAIN TAXI RANK (Destination) - GPWRDMGWTS0538(1000VO1001GV00050401)FROM BEKKERSDAL MAIN TAXI RANK, LOAD, TURN LEFT INTO KHOMO-EA-HLABA STREET, TURN LEFT INTO R28, PROCEED PAST SIMUNYE SETTLEMENT, TURN LEFT INTO N12, THEN TURN RIGHT INTO PRIVATE ROAD LEADING TO WESTERN AREAS MINE TAXI RANK, DROP OFF AND LOAD AND RETURN THE SAME ROUTE
- 7.1.1.2 WESTONARIA MAIN TAXI RANK (DAVIES STREET) (Origin), ELISBURG MINE TAXI RANK (Destination) -GPWRDMGWTS0509(1000VO1001GW00050402)FROM WESTONARIA DAVIES STREET RANK, LOAD, PROCEED INTO PRESIDENT STREET, PROCEED INTO VAN RIEBEECK STREET, PROCEED INTO NEPTUNUS STREET, THEN TURN RIGHT INTO R28, PROCEED PASS FOUR WAY STOP, DROP OFF AND PICK UP ALONG R28, PROCEED INTO R28 ROAD LEADING TO VEREENIGING, THEN TURN RIGHT INTO A PRIVATE ROAD PASSING HILLSHAVEN, DROP OFF AND PICK UP, THEN PROCEED INTO D1520 ROAD, TURN LEFT INTO A PRIVATE ROAD LEADING TO ELISBURG MINE TAXI RANK. DROP OFF AND LOAD AND RETURN THE SAME ROUTE.
- 7.1.1.2 WESTONARIA MAIN TAXI RANK (DAVIES STREET) (Origin), LENASIA & BARA STATION MAIN TAXI RANK (TRADE ROUTE MALL) (Destination) - GPWRDMGWTS0522(1000VO1001H300050403)FROM WESTONARIA DAVIES STREET RANK, LOAD, PROCEED INTO PRESIDENT STREET, PROCEED INTO VAN RIEBEECK STREET, PROCEED INTO NEPUTUNUS STREET, TURN RIGHT INTO R28, THEN LEFT INTO N12, PROCEED TO ZUURBEKOM GARAGE, DROP OFF AND LOAD, PROCEED INTO R558, LEADING TO LENASIA, PROCEED OVER THE RAILWAY CROSSING, PROCEED TO TRADE ROUTE MALL MAIN RANK, DROP OFF BACK, RETURN BACK TO N12 LEADING TO JOHANNESBURG, THEN TURN LEFT INTO OLD POTCHEFSTROOM ROAD, PROCEED TO PROTEA GARDEN MALL, DROP OFF, PROCEED TO MOROKA POLICE STATION, DROP OFF ALONG THE ROAD, PROCEED TO PIMVILLE, DROP OFF ALONG THE ROAD , PROCEED TO BARAGWANATH TAXI RANK, DROP OFF AND I OAD

AND RETURN THE SAME ROUTE

- 7.1.1.3 WESTONARIA MAIN TAXI RANK (DAVIES STREET) (Origin), KLOOF MINE TAXI RANK (Destination) -GPWRDMGWTS0510(1000VO1001GX00050404)FROM WESTONARIA DAVIES STREET TAXI RANK, LOAD, TURN LEFT INTO PRESIDENT STYN STREET, TURN RIGHT INTO VAN RIEBEECK STREET, TURN RIGHT INTO JAN BLIGNAUT STREET, THEN TURN RIGHT INTO N12 LEADING TO POTCHEFSTROOM, THEN TURN LEFT INTO A PRIVATE ROAD, DROP OFF AND PICK UP, TURN LEFT INTO BURNSKLOOF DRIVE, DROP OFF NEXT TO TOTAL GARAGE, PROCEED AND TURN LEFT INTO WATERKLOOF STREET, PROCEED PASS FOURWAY STOP, TURN RIGHT INTO BLOMSKLOOF DRIVE, PROCEED AND DROP OFF AND PICK UP AT SPAR, PROCEED AND TURN RIGHT INTO DE VILLIERSKLOOF STREET, DROP OFF, PROCEED AND TURN LEFT INTO PROTEA AVENUE, DROP OFF, TURN BACK AT PINE STREET AND RETURN ALONG PROTEA AVENUE, TURN LEFT INTO GLENHARVIE ROAD, PROCEED PASS KLOOF MINE MAIN OFFICES, PROCEED AND TURN LEFT NEXT TO THE KLOOF OLD POST OFFICES, PROCEED AND TURN RIGHT INTO THE MINE MAIN GATE, PROCEED INTO THE MINE TAXI RANK, DROP OFF AND LOAD.RETURN THE SAME ROUTE
- 7.1.1.3 WESTONARIA MAIN TAXI RANK (EDWARD STREET) (Origin), COOKE 3 MINE TAXI RANK (Destination) -GPWRDMGWTS0527(1001GU1001HB10050405)FROM WESTONARIA EDWARD STREET MAIN TAXI RANK, LOAD, TURN RIGHT FORBES STREET, PROCEED AND TURN LEFT INTO VAN REEBIEK STREET, TURN LEFT INTO NEPTUNUS STREET, TURN RIGHT INTO R28, TURN LEFT INTO N12, PROCEED PASS SIMUNYE EXT 4, TURN LEFT INTO COOK SECTION PRIVATE RD, PROCEED ACROSS RAILWAY LINE, PROCEED AND ENTER COOK 3 MINE TAXI RANK, DROP OFF AND LOAD. RETURN THE SAME ROUTE
- 7.1.1.3 WESTONARIA MAIN TAXI RANK (DAVIES STREET) (Origin), VENTERSPOST AND TOWNSHIP PICK UP POINT NEXT TO POST OFFICE (Destination) - GPWRDMGWTS0520(1001GU1001H100050406)FROM WESTONARIA FORBES RANK, LOAD, TURN LEFT INTO FORBES STREET, THEN LEFT INTO CONDRINGTON STREET, THEN

RIGHT OVER THE RAILWAY CROSSING, PROCEED AND TURN LEFT INTO VANDERBIJL STREET, PROCEED STRAIGHT TO VENTERPOST MINE, DROP OFF AND LOAD, THEN PROCEED TO VENTERPOST TOWNSHIP, DROP OFF AND LOAD. AND RETURN THE SAME ROUTE.

- 7.1.1.3 WESTONARIA MAIN TAXI RANK (DAVIES STREET) (Origin), RANDFONTEIN STATION MAIN TAXI RANK (Destination) - GPWRDMGWTS0526(1001GT1001G110050407)FROM FORBES STREET TAXI RANK, LOAD, PROCEED INTO FORBES STREET, PROCEED INTO BOTHA STREET, PROCEED UP TO EDWARDS STREET, TURN RIGHT INTO R28, PROCEED TO PEZVALLEY ROAD, DROP OFF, PROCEED TO SEGAETSHO ROAD DROP OFF, PROCEED TO NGQONYELA STREET, DROP OFF, PROCEED TO FOUR-WAY STOP, DROP OFF, PROCEED TO MAIN REEF ROAD IN RANDFONTEIN, TURN LEFT INTO TWEEDE STREET, TURN RIGHT INTO VILLAGE STREET, DROP OFF, PROCEED TO SUTHERLAND STREET, TURN LEFT INTO RANDFONTEIN STATION TAXI RANK, DROP OFF AND LOAD AND RETURN THE SAME ROUTE.
- 7.1.1.3 BEKKERSDAL MAIN TAXI RANK KHOMO-EA-HLABA (Origin), LEEUDOORN MINE TAXI RANK (Destination) -GPWRDMGWTS0511(1001H51001GY00051613)FROM BEKKERSDAL MAIN TAXI RANK, LOAD, TURN RIGHT INTO KHOMO-EA-HLABA STREET, PROCEED TO R28 ROAD, TURN LEFT INTO R28, THEN TURN RIGHT INTO N12, LEADING TO POTCHEFSTROOM, THEN TURN LEFT INTO A PRIVATE ROAD, DROP OFF AND LOAD, PROCEED PASS GLENHARVIE, THEN TURN RIGHT INTO A PRIVATE ROAD LEADING TO LEEUDORN MINE TAXI RANK DROP OFF AND LOAD AND RETURN THE SAME ROUTE.

1) AOGPGP0121624 2) GJ LEGAE 5402065393087 8	3) 1416 LEGWANE STR., BEKKERSDAL, WESTONARIA, 1779 GREATER WESTONARIA TRANSPORT SERVICES
4) not available New OL6)	5) 1 x 15 (Seating) Gazette Number: GPGWR279(NEW APPLICATIONS) (02 May 2017)

7.1.) Proposed List of Routes

- 7.1.1.) Minibus taxi-type service
- 7.1.1.1. BEKKERSDAL MAIN TAXI RANK KHOMO-EA-HLABA (Origin), LEEUDOORN MINE TAXI RANK (Destination) -GPWRDMGWTS0511(1001H51001GY00051613)FROM BEKKERSDAL MAIN TAXI RANK, LOAD, TURN RIGHT INTO KHOMO-EA-HLABA STREET, PROCEED TO R28 ROAD, TURN LEFT INTO R28, THEN TURN RIGHT INTO N12, LEADING TO POTCHEFSTROOM, THEN TURN LEFT INTO A PRIVATE ROAD, DROP OFF AND LOAD, PROCEED PASS GLENHARVIE, THEN TURN RIGHT INTO A PRIVATE ROAD LEADING TO LEEUDORN MINE TAXI RANK DROP OFF AND LOAD AND RETURN THE SAME ROUTE.
- 7.1.1.2. WESTONARIA MAIN TAXI RANK (DAVIES STREET) (Origin), LIBANON MINE TAXI RANK (Destination) -GPWRDMGWTS0514(1000VO1001GZ00051614)FROM WESTONARIA DAVIES STREET TAXI RANK, LOAD, TURN LEFT INTO PRESIDENT STYN STREET, TURN RIGHT INTO BOTHA STREET WHICH JOINS BRIDGES STREET, THEN PROCEED STRAIGHT TO LIBANON MINE TAXI RANK. DROP OFF AND LOAD. AND RETURN THE SAME ROUTE
- 7.1.1.3. WESTONARIA MAIN TAXI RANK (DAVIES STREET) (Origin), LENASIA & BARA STATION MAIN TAXI RANK (TRADE ROUTE MALL) (Destination) GPWRDMGWTS0522(1000VO1001H300050403)FROM WESTONARIA DAVIES STREET RANK, LOAD, PROCEED INTO PRESIDENT STREET, PROCEED INTO VAN RIEBEECK STREET, PROCEED INTO NEPUTUNUS STREET, TURN RIGHT INTO R28, THEN LEFT INTO N12, PROCEED TO ZUURBEKOM GARAGE, DROP OFF AND LOAD, PROCEED INTO R558, LEADING TO LENASIA, PROCEED OVER THE RAILWAY CROSSING, PROCEED TO TRADE ROUTE MALL MAIN RANK, DROP OFF BACK, RETURN BACK TO N12 LEADING TO JOHANNESBURG, THEN TURN LEFT INTO OLD POTCHEFSTROOM ROAD, PROCEED TO PROTEA GARDEN MALL, DROP OFF, PROCEED TO MOROKA POLICE STATION, DROP OFF ALONG THE ROAD, PROCEED TO PIMVILLE, DROP OFF ALONG THE ROAD , PROCEED TO BARAGWANATH TAXI RANK, DROP OFF AND LOAD.

AND RETURN THE SAME ROUTE

- 7.1.1.4. WESTONARIA MAIN TAXI RANK (EDWARD STREET) (Origin), COOKE 3 MINE TAXI RANK (Destination) -GPWRDMGWTS0527(1001GU1001HB10050405)FROM WESTONARIA EDWARD STREET MAIN TAXI RANK, LOAD, TURN RIGHT FORBES STREET, PROCEED AND TURN LEFT INTO VAN REEBIEK STREET, TURN LEFT INTO NEPTUNUS STREET, TURN RIGHT INTO R28, TURN LEFT INTO N12, PROCEED PASS SIMUNYE EXT 4, TURN LEFT INTO COOK SECTION PRIVATE RD, PROCEED ACROSS RAILWAY LINE, PROCEED AND ENTER COOK 3 MINE TAXI RANK, DROP OFF AND LOAD. RETURN THE SAME ROUTE
- 7.1.1.5. WESTONARIA MAIN TAXI RANK (DAVIES STREET) (Origin), RANDFONTEIN STATION MAIN TAXI RANK

(Destination) - GPWRDMGWTS0526(1001GT1001G110050407)FROM FORBES STREET TAXI RANK, LOAD, PROCEED INTO FORBES STREET, PROCEED INTO BOTHA STREET, PROCEED UP TO EDWARDS STREET, TURN RIGHT INTO R28, PROCEED TO PEZVALLEY ROAD, DROP OFF, PROCEED TO SEGAETSHO ROAD DROP OFF, PROCEED TO NGQONYELA STREET, DROP OFF, PROCEED TO FOUR-WAY STOP, DROP OFF, PROCEED TO MAIN REEF ROAD IN RANDFONTEIN, TURN LEFT INTO TWEEDE STREET, TURN RIGHT INTO VILLAGE STREET, DROP OFF, PROCEED TO SUTHERLAND STREET, TURN LEFT INTO RANDFONTEIN STATION TAXI RANK, DROP OFF AND LOAD AND RETURN THE SAME ROUTE.

- 7.1.1.6. WESTONARIA MAIN TAXI RANK (DAVIES STREET) (Origin), VENTERSPOST AND TOWNSHIP PICK UP POINT NEXT TO POST OFFICE (Destination) - GPWRDMGWTS0520(1001GU1001H100050406)FROM WESTONARIA FORBES RANK, LOAD, TURN LEFT INTO FORBES STREET, THEN LEFT INTO CONDRINGTON STREET, THEN RIGHT OVER THE RAILWAY CROSSING, PROCEED AND TURN LEFT INTO VANDERBIJL STREET, PROCEED STRAIGHT TO VENTERPOST MINE, DROP OFF AND LOAD, THEN PROCEED TO VENTERPOST TOWNSHIP, DROP OFF AND LOAD. AND RETURN THE SAME ROUTE.
- 7.1.1.7. WESTONARIA MAIN TAXI RANK (DAVIES STREET) (Origin), KLOOF MINE TAXI RANK (Destination) -GPWRDMGWTS0510(1000VO1001GX00050404)FROM WESTONARIA DAVIES STREET TAXI RANK, LOAD, TURN LEFT INTO PRESIDENT STYN STREET, TURN RIGHT INTO VAN RIEBEECK STREET, TURN RIGHT INTO JAN BLIGNAUT STREET, THEN TURN RIGHT INTO N12 LEADING TO POTCHEFSTROOM, THEN TURN LEFT INTO A PRIVATE ROAD, DROP OFF AND PICK UP, TURN LEFT INTO BURNSKLOOF DRIVE, DROP OFF NEXT TO TOTAL GARAGE, PROCEED AND TURN LEFT INTO WATERKLOOF STREET, PROCEED PASS FOURWAY STOP, TURN RIGHT INTO BLOMSKLOOF DRIVE, PROCEED AND DROP OFF AND PICK UP AT SPAR, PROCEED AND TURN RIGHT INTO DE VILLIERSKLOOF STREET, DROP OFF, PROCEED AND TURN LEFT INTO DROP OFF, TURN BACK AT PINE STREET AND RETURN ALONG PROTEA AVENUE, TURN LEFT INTO GLENHARVIE ROAD, PROCEED PASS KLOOF MINE MAIN OFFICES, PROCEED AND TURN LEFT NEXT TO THE KLOOF OLD POST OFFICES, PROCEED AND TURN RIGHT INTO THE MINE MAIN GATE, PROCEED INTO THE MINE TAXI RANK, DROP OFF AND LOAD.RETURN THE SAME ROUTE
- 7.1.1.8. WESTONARIA MAIN TAXI RANK (DAVIES STREET) (Origin), ELISBURG MINE TAXI RANK (Destination) -GPWRDMGWTS0509(1000VO1001GW00050402)FROM WESTONARIA DAVIES STREET RANK, LOAD, PROCEED INTO PRESIDENT STREET, PROCEED INTO VAN RIEBEECK STREET, PROCEED INTO NEPTUNUS STREET, THEN TURN RIGHT INTO R28, PROCEED PASS FOUR WAY STOP, DROP OFF AND PICK UP ALONG R28, PROCEED INTO R28 ROAD LEADING TO VEREENIGING, THEN TURN RIGHT INTO A PRIVATE ROAD PASSING HILLSHAVEN, DROP OFF AND PICK UP, THEN PROCEED INTO D1520 ROAD, TURN LEFT INTO A PRIVATE ROAD LEADING TO ELISBURG MINE TAXI RANK. DROP OFF AND LOAD AND RETURN THE SAME ROUTE.
- 7.1.1.9. WESTONARIA MAIN TAXI RANK (DAVIES STREET) (Origin), POORTJIE MAIN TAXI RANK (Destination) -GPWRDMGWTS0515(1000VO1001H000050400)FROM WESTONARIA DAVIES STREET RANK, LOAD, PROCEED INTO PRESIDENT STREET, PROCEED INTO NEPTUNUS STREET, THEN TURN RIGHT INTO R28, PROCEED PASS FOUR WAY STOP, ALONG R28 DROP OFF, PROCEED TO ENGEN GARAGE DROP OFF AND PICK UP, PROCEED TO JACHFONTEIN, DROP OFF AND PICK UP, PROCEED AND TURN LEFT INTO A ROAD LEADING TO POORTJIE MAIN RANK, DROP OFF AND LOAD AND RETURN THE SAME ROUTE
- 7.1.1.1 BEKKERSDAL MAIN TAXI RANK KHOMO-EA-HLABA (Origin), JOHANNESBURG WANDERES MAIN RANK (Destination) - GPWRDMGWTS0524(1000141001H600050394)FROM BEKKERSDAL TAXI RANK, LOAD, PROCEED INTO KHOMO-EA-HLABA STREET, PROCEED PASS BEKKERSDAL WEST CLINIC UNTIL STOP SIGN, TURN RIGHT INTO R28. AT THE FOUR-WAY STOP, TURN LEFT INTO N12, PROCEED PASS ZUURBEKOM GARAGE, DROP OFF AND PICK UP, PROCEED TO LENZ N12 ROBOT, DROP OFF ALONG THE ROAD, PROCEED PASS THE SOWETO TURN-OFF, PROCEED ON N12, TURN LEFT INTO M2 EAST AND THEN TURN INTO RISSIK STREET. TURN RIGHT INTO BREE STREET AND THEN TURN LEFT INTO WANDERERS STREET, PROCEED AND ENTER WANDERES TAXI RANK. DROP OFF AND LOAD AND BACK THE SAME ROUTE.
- 7.1.1.1 WESTONARIA MAIN TAXI RANK (FORGES STREET) (Origin), RANDFONTEIN STATION MAIN TAXI RANK (Destination) - GPWRDMGWTS0501(1001GT1001G110050397)FROM WESTONARIA FORBES STREET MAIN TAXI RANK, LOAD, PROCEED INTO FORBES STREET, PROCEED INTO BOTHA STREET, PROCEED TO EDWARD STREET, PROCEED INTO R28, DROP-OFF AND LOAD NEXT TO SEGAETSHO ROAD, PROCEED TO NGQONYELA STREET, DROP -OFF AND PICK UP, PROCEED TO FOUR WAYS STOP, DROP OFF, PROCEED TO RANDFONTEIN MAIN REEF ROAD AND THEN TURN LEFT INTO TWEEDE STREET, TURN RIGHT INTO VILLAGE STREET, DROP OFF, PROCEED TO SUTHERLAND STREET, TURN RIGHT INTO RANDFONTEIN STATION MAIN TAXI RANK, DROP OFF AND LOAD. RETURN THE SAME ROUTE
- 7.1.1.1 WESTONARIA MAIN TAXI RANK (DAVIES STREET) (Origin), LEEUDOORN MINE TAXI RANK (Destination) -GPWRDMGWTS0512(1000VO1001GY00050399)FROM WESTONARIA DAVIES STREET MAIN RANK, LOAD, TURN

LEFT INTO PRESIDENT STEIN STREET, PROCEED AND TURN RIGHT INTO VAN BIEBEEK STREET, TURN RIGHT INTO JAN BLIGNAUT ROAD, PROCEED AND JOIN N12 LEADING TO POTCEFSTROOM, THEN TURN LEFT INTO A PRIVATE ROAD, DROP OFF AND LOAD, PROCEED PASS GLENHARVIE, THEN TURN RIGHT INTO A PRIVATE ROAD LEADING TO LEEUDORN MINE TAXI RANK, DROP OFF AND LOAD AND RETURN THE SAME ROUTE

- 7.1.1.1 BEKKERSDAL MAIN TAXI RANK KHOMO-EA-HLABA (Origin), WESTERN AREAS MINE MAIN TAXI RANK (Destination) - GPWRDMGWTS0538(1000VO1001GV00050401)FROM BEKKERSDAL MAIN TAXI RANK, LOAD, TURN LEFT INTO KHOMO-EA-HLABA STREET, TURN LEFT INTO R28, PROCEED PAST SIMUNYE SETTLEMENT, TURN LEFT INTO N12, THEN TURN RIGHT INTO PRIVATE ROAD LEADING TO WESTERN AREAS MINE TAXI RANK, DROP OFF AND LOAD. AND RETURN THE SAME ROUTE
- 7.1.1.1 BEKKERSDAL MAIN TAXI RANK KHOMO-EA-HLABA (Origin), RANDFONTEIN STATION MAIN TAXI RANK (Destination) - GPWRDMGWTS0525(1000141001G110050398)FROM KHOMO-EA-HLABA STREET, LOAD, TURN RIGHT INTO R28 TO RANDFONTEIN, PROCEED TO PELZVALLEY ROAD, DROP OFF AND PICK UP ALONG THE ROAD, PROCEED TO SEGAETSHO ROAD, DROP OFF AND PICK UP, PROCEED TO NGQONYELA STREET, DROP OFF AND PICK UP, PROCEED TO FOUR WAY STOP, DROP OFF, PROCEED TO RANDFONTEIN MAIN REEF ROAD, TURN LEFT INTO TWEEDE STREET, AND TURN RIGHT INTO VILLAGE STREET, DROP OFF, PROCEED TO SUTHERLAND STREET, TURN LEFT AND ENTER RANDFONTEIN STATION MAIN TAXI RANK, DROP OFF AND LOAD AND RETURN SAME ROUTE.
- 7.1.1.1 BEKKERSDAL MAIN TAXI RANK KHOMO-EA-HLABA (Origin), MACHAENENG TAXI RANK (Destination) -GPWRDMGWTS0547(1000141001H800050395)FROM BEKKERSDAL TAXI RANK, LOAD, TURN LEFT INTO KHOMO-EA-HLABA STREET, PROCEED AND TURN LEFT INTO R28 TO VEREENIGING, PROCEED AND PASS THE JHB-POTCH FOUR-WAY STOP. PROCEED ON R28 AND TURN LEFT INTO GOLDEN HIGHWAY, AND TURN RIGHT INTO EVATON. COLLECT HAWKERS FROM THE FOLLOWING ADDRESS – 293 AVENDAL RD, 276 BATES ROAD, 293 WEST ROAD, 380 AVONDAL ROAD, 277 AVONDAL RD BACK THE SAME ROUTE
- 7.1.1.1 BEKKERSDAL MAIN TAXI RANK KHOMO-EA-HLABA (Origin), CARLETONVILLE MAIN TAXI RANK (Destination) -GPWRDMGWTS0529(10001410000M10050393)FROM BEKKERSDAL TAXI RANK ON KHOMO-EA-HLABA STREET, LOAD, TURN LEFT INTO R28, PROCEED PAST SIMUNYE SETTLEMENT UNTIL FOURWAY STOP (JOHANNESBURG-POTCHEFSTROOM). TURN RIGHT INTO N12 WEST, PROCEED AND TURN RIGHT INTO R501, PROCEED TO COROBRICK, DROP OFF, PROCEED TO EAST-DRIEFONTEIN ROAD, DROP OFF, PROCEED TO WEST-DRIEFONTEIN ROAD, DROP OFF, PROCEED TO FOURWAY STOP, TURN RIGHT INTO AGNEW ROAD, PROCEED OVER RAILWAY LINE INTO AGATE STREET, PROCEED PASS ANNAN ROAD, THEN TURN INTO ONXY AVENUE, AND THEN TURN LEFT INTO CARLETONVILLE TAXI RANK, DROP OFF AND LOAD AND BACK THE SAME ROUTE
- 7.1.1.1 BEKKERSDAL MAIN TAXI RANK KHOMO-EA-HLABA (Origin), ELISBURG MINE TAXI RANK (Destination) -GPWRDMGWTS0537(1000141001GW00050386)FROM BEKKERSDAL MAIN RANK, LOAD, TURN LEFT INTO KHOMO-EA-HLABA STREET, PROCEED AND TURN LEFT INTO R28,TURN RIGHT INTO N12, PROCEED STRAIGHT UNTIL TURNING RIGHT INTO ROAD PASSING HILLSHAVEN, TURN LEFT INTO ROAD LEADING TO ELISBURG MINE TAXI RANK, DROP OFF AND LOAD AND RETURN BACK TO BEKKERSDAL PASS WESTONARIA
- 7.1.1.1 BEKKERSDAL MAIN TAXI RANK KHOMO-EA-HLABA (Origin), LERATON HOSPITAL TAXI RANK (Destination) -GPWRDMGWTS0531(1000141001H910050388)FROM BEKKERSDAL MAIN RANK, LOAD, TURN LEFT INTO KHOMO-EA-HLABA STREET, TURN LEFT INTO PANYA-PANYA STREET, PROCEED TO THE NORTH WEST EXIT, TURN RIGHT INTO THE ROAD BETWEEN R28 & R558, THEN STRAIGHT AND TURN LEFT INTO R559. THEN STRAIGHT AND PASS A FOURWAY STOP, AND LEFT INTO LERATONG HOSPITAL MAIN TAXI RANK, DROP OFF AND LOAD. AND RETURN SAME ROUTE
- 7.1.1.1 BEKKERSDAL MAIN TAXI RANK KHOMO-EA-HLABA (Origin), LENASIA & BARA MAIN TAXI RANK (STATRADE ROUTE MALL) (Destination) GPWRDMGWTS0521(1000141001H200050390)FROM BEKKERSDAL MAIN RANK, RIGHT INTO KHOMO-EA-HLABA STREET, LOAD, THEN TURN LEFT INTO R28, THEN TURN LEFT INTO N12 LEADING TO JOHANNESBURG, THEN TURN RIGHT INTO R558 LEADING TO LENASIA, THEN TURN LEFT AND PROCEED OVER THE RAILWAY CROSSING, PROCEED TO MAIN RANK TRADE ROUTE MALL, DROP OFF, THEN BACK TO N12 LEADING TO JOHANNESBURG, THEN TURN LEFT INTO NLEFT INTO OLD POTCHEFSTROOM ROAD, STRAIGHT, PASS PROTEA GARDENS MALL, DROP OFF, PROCEED TO MOROKA POLICE STATION, DROP OFF ALONG THE ROAD, PROCEED TO PIMVILLE, DROP OFF, PROCEED TO BARAGWANATH TAXI RANK, DROP OFF AND LOAD AND RETURN THE SAME ROUTE.

7.1.1.2 BEKKERSDAL MAIN TAXI RANK KHOMO-EA-HLABA (Origin), WESTONARIA MAIN TAXI RANK (EDWARD STREET) (Destination) - GPWRDMGWTS0505(1000141001GU00050392)FROM BEKKERSDAL MAIN TAXI RANK, LOAD, TURN RIGHT INTO KHOMO-EA-HLABA STREET, PROCEED AND TURN LEFT INTO R28, PROCEED AND TURN RIGHT INTO VAN DER BEIJL STREET. DROP OFF AND PICK UP, PROCEED TO GRINAKER, DROP OFF AND PICK UP, THEN TURN LEFT TO RAILWAY CROSSING, THEN TURN RIGHT INTO INDUSTRIAL AREA INTO DARFCALL STREET, PROCEED AND TURN LEFT INTO EDWARD AVENUE, PROCEED AND TURN RIGHT INTO THE WESTONARIA EDWARD STREET TAXI RANK. DROP OFF AND LOAD.

RETURN THE SAM EROUTE

ALTERNATIVELY: FROM R28, DROP OFF AT REAKAGA ROAD, PROCEED AND TURN BACK INTO EDWARD STREET, PROCEED ON EDWARD AND DROP OFF ALONG THE ROAD, PROCEED UNTIL YOU EBTER THE WESTONARION EDWARD STREET TAXI RANK

RETURN: TURN RIGHT INTO FORBES STREET, TURN LEFT INTO BOTHA STREET, TURN RIGHT INTO EDWARD STREET, AND PROCEED THROUGH THE SAME ROUTE TO BEKKERSDAL MAIN TAXI RANK.

- 7.1.1.2 BEKKERSDAL MAIN TAXI RANK KHOMO-EA-HLABA (Origin), WESTERN AREAS MINE MAIN TAXI RANK (Destination) - GPWRDMGWTS0517(1000141001GV00050391)FROM BEKKERSDAL MAIN RANK KHOMO-EA-HLABA STREET, LOAD,TURN LEFT INTO R28 PROCEED, PROCEED PAST SIMUNYE SETTLEMENT, PROCEED TO FOUR WAY STOP, DROP OFF AND LOAD THEN TURN LEFT INTO N12, THEN TURN RIGHT INTO A PRIVATE ROAD LEADING STRAIGHT TO WESTERN AREAS MINE TAXI RANK, DROP OFF AND LOAD AND RETURN THE SAME ROUTE
- 7.1.1.2 BEKKERSDAL MAIN TAXI RANK KHOMO-EA-HLABA (Origin), COOKE 1, 2,3 & DOORNKOP MINE TAXI RANK (Destination) - GPWRDMGWTS0530(1000141001HA10050389)FROM BEKKERSDAL MAIN RANK, LOAD, TURN LEFT INTO KHOMO-EA-HLABA STREET, TURN LEFT INTO PANYA-PANYA STREET, THEN PROCEED TOWARDS THE NORTH-WEST, EXIT INTO THE ROAD BETWEEN R28 & R559, THEN TURN RIGHT INTO COOKE 2 MINE RANK, DROP OFF AND LOAD, PROCEED TO COOKE 3 MINE RANK, DROP OFF AND LOAD,PROCEED TO COOKE 1 MINE RANK, DROP OFF AND LOAD,RETURN BACK TO R559, PROCEED AND TURN LEFT INTO R558, PROCEED AND RETURN THE SAME ROUTE TO BEKKERSDAL
- 7.1.1.2 WESTONARIA MAIN TAXI RANK (DAVIES STREET) (Origin), CARLETONVILLE MAIN TAXI RANK (Destination) -GPWRDMGWTS0528(1000VO10000M10051617)FROM DAVIES STREET TAXI RANK, LOAD, PROCEED INTO ALLEN STREET, TURN RIGHT INTO BOTHA STREET, TURN LEFT INTO LIBANON GOLD MINE PRIVATE ROAD, THEN TURN RIGHT INTO N12 (JOHANNESBURG-POTCHEFSTROOM ROAD), THEN TURN RIGHT INTO R501, PROCEED PASS COROBRICK, DROP OFF, PROCEED TO EAST-DRIEFONTEIN ROAD, DROP OFF, PROCEED TO WEST-DRIEFONTEIN ROAD, DROP OFF, PROCEED TO FOUR WAY STOP, TURN INTO AGNEW STREET, PROCEED OVER RAILWAY LINE INTO AGATE STREET,PROCEED PASS ANNAN ROAD, THEN TURN INTO ONYX AVENUE, THEN TURN LEFT INTO CARLETONVILLE TAXI RANK, DROP OFF AND LOAD. AND BACK SAME ROUTE.
- 7.1.1.2 BEKKERSDAL MAIN TAXI RANK KHOMO-EA-HLABA (Origin), VENTERSPOST AND TOWNSHIP PICK UP POINT NEXT TO POST OFFICE (Destination) - GPWRDMGWTS0532(1000141001H100050387)FROM BEKKERSDAL MAIN RANK, LOAD, TURN LEFT INTO KHOMO-EA-HLABA STREET, PROCEED STRAIGHT AND PASS THE R28, TURN RIGHT INTO A ROAD LEADING TO VENTERSPOST, PROCEED AND DROP OFF AT STOP SIGN, TURN RIGHT INTO VENTERSPOST PRIVATE ROAD, PROCEED AND ENTER VENTERSPOST TOWNSHIP TEMPORARY TAXI RANK NEXT TO POST OFFICE, DROP OFF AND LOAD. RETURN BACK THE SAME ROUTE
- 7.1.1.2 BEKKERSDAL MAIN TAXI RANK KHOMO-EA-HLABA (Origin), CARLETONVILLE MAIN TAXI RANK (Destination) -GPWRDMGWTS0535(10001410000M10050385)FROM BEKKERSDAL MAIN RANK, LOAD, TURN LEFT INTO KHOMO-EA-HLABA STREET, PROCEED AND TURN LEFT INTO R28, PROCEED TILL FOUR-WAY STOP (JHB-POTCH), TURN RIGHT INTO N12 WEST, PROCEED AND TURN RIGHT INTO R501, PROCEED UNTIL FOUR-WAY STOP, TURN RIGHT INTO ADNEW STREET, PROCEED OVER RAILWAY LINE INTO AGATE STREET, PROCEED ACROSS ANNAN ROAD, PROCEED INTO ONXY AVENUE, THEN TURN LEFT INTO CARLETONVILLE TAXI RANK, DROP OFF AND LOAD AND BACK THE SAME ROUTE
- 7.1.1.2 BEKKERSDAL MAIN TAXI RANK KHOMO-EA-HLABA (Origin), LIBANON MINE TAXI RANK (Destination) -GPWRDMGWTS0534(1000141001GZ00050383)FROM BEKEKRSDAL MAIN RANK, LOAD, TURN LEFT INTO KHOMO-EA-HLABA STREET, PROCEED AND TURN LEFT INTO R28, TURN RIGHT INTO VANDERBIJL STREET, TURN LEFT AND PROCEED OVER RAILWAY LINE, TURN RIGHT INTO BRIDGES STREET, THEN PROCEED STRAIGHT TO LIBANON MINE TAXI RANK, DROP OFF AND LOAD RETURN USING SAME ROUTE BACK TO BEKKERSDAL

- 7.1.1.2 BEKKERSDAL MAIN TAXI RANK KHOMO-EA-HLABA (Origin), KLOOF MINE TAXI RANK (Destination) -GPWRDMGWTS0519(1001H51001GX00050378)FROM BEKKERSDAL MAIN RANK INTO KHOMO-EA-HLABA STREET, LOAD, TURN LEFT INTO R28, PROCEED PAST SIMUNYE SETTLEMENT INTO FOURWAY STOP, THEN TURN RIGHT INTO N12, PROCEED TILL PROTEA, DROP OFF AND LOAD ALONG THE ROAD, PROCEED TILL LIBANON PRIVATE ROAD, DROP OFF AND PICK UP ALONG THE ROAD, PROCEED AND TURN LEFT INTO GLENHARVIE PRIVATE ROAD, PROCEED AND TURN LEFT INTO BARNSKLOOF DRIVE, DROP OFF AND PICK UP NEXT TO TOTAL GARAGE, PROCEED AND DROP OFF ALONG THE ROAD TILL STOP SIGN, THEN TURN LEFT INTO WATERSKLOOF STREET, PROCEED PASSING FOUR-WAY STOP, TURN RIGHT INTO BLOMSKLOOF STREET, DROP OFF AND PICK UP AT SPAR, PROCEED AND TURN RIGHT INTO DEVILLIERS KLOOF STREET, DROP OFF AND PICK UP AT SPAR, PROCEED AND TURN RIGHT INTO DEVILLIERS KLOOF STREET, DROP OFF AND PICK UP AT SPAR, PROCEED AND TURN RIGHT INTO DEVILLIERS KLOOF STREET, DROP OFF AND PICK UP AT SPAR, PROCEED AND TURN RIGHT INTO DEVILLIERS KLOOF STREET, DROP OFF AND PICK UP AT SPAR, PROCEED AND TURN RIGHT INTO DEVILLIERS KLOOF STREET, DROP OFF AND PICK UP AT SPAR, PROCEED AND TURN RIGHT INTO DEVILLIERS KLOOF STREET, DROP OFF AND PICK UP TILL T-JUNCTION, TURN LEFT INTO PROTEA STREET, PROCEED AND DROP OFF/PICK UP TILL PINE STREET AND RETURN THE SAME ROUTE, TURN LEFT INTO GLENHARVIE/KLOOF PRIVATE ROAD, PROCEED PASS KLOOF MINE OFFICES, DROP OFF AND PICK UP ALONG THE ROAD, PROCEED TO THREE WAY STOP AND TURN LEFT INTO KLOOF MINE TAXI RANK, DROP OFF AND LOAD AND BACK THE SAME ROUTE.
- 7.1.1.2 BEKKERSDAL MAIN TAXI RANK KHOMO-EA-HLABA (Origin), POORTJIE MAIN TAXI RANK (Destination) -GPWRDMGWTS0516(1000141001H000050380)FROM BEKKERSDAL MAIN RANK KHOMO-EA-HLABA STREET, LOAD, TURN LEFT INTO R28, PROCEED PAST SIMUNYE SETTLEMENT, PROCEED PASS FOUR WAY STOP, PROCEED ALONG R28 TO ENGEN GARAGE, DROP OFF AND PICK UP, THEN PROCEED STRAIGHT ALONG A ROAD LEADING TO VEREENIGING THEN TURN LEFT INTO A ROAD LEADING TO POORTJIE TAXI RANK, DROP OFF AND LOAD AND RETURN THE SAME ROUTE.
- 7.1.1.2 BEKKERSDAL MAIN TAXI RANK KHOMO-EA-HLABA (Origin), LEEUDOORN MINE TAXI RANK (Destination) -GPWRDMGWTS0533(1000141001GY00050382)FROM BEKKERSDAL MAIN RANK, LOAD, TURN LEFT INTO KHOMO-EA-HLABA STREET, PROCEED AND TURN LEFT INTO R28, THEN TURN RIGHT INTO N12, TURN LEFT INTO PRIVATE ROAD PASSING GLENHARVIE, THEN TURN RIGHT INTO LEEUDORN MINE TAXI RANK, DROP OFF AND LOAD. AND RETURN SAME ROUTE
- 7.1.1.3 BEKKERSDAL MAIN TAXI RANK KHOMO-EA-HLABA (Origin), KLOOF MINE TAXI RANK (Destination) -GWRDMGWTS0536(1000141001GX00050384)FROM BEKKERSDAL MAIN RANK, LOAD, TURN LEFT INTO KHOMO-EA-HLABA STREET, PROCEED AND TURN LEFT INTO R28, TURN RIGHT INTO N12, THEN TURN LEFT INTO ROAD PASSING GLENHARVIE, THEN TURN LEFT INTO PRIVATE ROAD LEADING STRAIGHT TO KLOOF MINE TAXI RANK, DROP OFF AND LOAD AND RETURN BACK SAME ROUTE
- 7.1.1.3 WESTONARIA MAIN TAXI RANK (DAVIES STREET) (Origin), WESTERN AREAS MINE MAIN TAXI RANK (Destination) - GPWRDMGWTS0508(1000141001GV00050381)FROM WESTONARIA DAVIES STREET RANK, LOAD, PROCEED INTO PRESIDENT STREET, PROCEED INTO VAN RIEBECK STREET, PROCEED INTO NEPTUNUS STREET, THEN TURN RIGHT INTO R28, PROCEED AND TURN LEFT INTO N12, THEN TURN RIGHT INTO A PRIVATE ROAD LEADING STRAIGHT TO WESTERN AREAS MINE TAXI RANK, DROP OFF AND LOAD AND RETURN THE SAME ROUTE.
- 7.1.1.3 BEKKERSDAL MAIN TAXI RANK KHOMO-EA-HLABA (Origin), ELISBURG MINE TAXI RANK (Destination) -GPWRDMGWTS0518(1000141001GW00050379)FROM BEKKERSDAL MAIN RANK INTO KHOMO-EA-HLABA STREET, LOAD; PROCEED TO R28 ROAD, TURN LEFT INTO R28, THEN PROCEED STRAIGHT AND CROSS THE FOUR WAY STOP, DROP OFF AND PICK UP, THEN TURN RIGHT INTO A ROAD WHICH PASSES HILLSHAVEN, THEN TURN LEFT INTO A ROAD LEADING TOWARD THE MINE AND TURN LEFT INTO A PRIVATE MINE ROAD LEADING TO ELISBURG MINE RANK AND RETURN THE SAME ROUTE
- 7.1.1.3 BEKKERSDAL MAIN TAXI RANK KHOMO-EA-HLABA (Origin), POORTJIE MAIN TAXI RANK (Destination) -GWRDMGWTS0539(1001H51001H000050377)FROM BEKKERSDAL KHOMO-EA-HLABA TAXI RANK, LOAD, TURN LEFT INTO KHOMO-EA-HLABA STREET, PROCEED AND TURN LEFT INTO R28, PROCEED PASS FOURWAY STOP (JHB-POTCH), PROCEED ON R28 AND ENTER POORTJIE MAIN TAXI RANK, DROP OFF AND LOAD AND BACK USING SAME ROUTE TO BEKKERSDAL VIA WESTONARIA
- 7.1.1.3 BEKKERSDAL MAIN TAXI RANK KHOMO-EA-HLABA (Origin), LIBANON MINE TAXI RANK (Destination) -GPWRDMGWTS0513(1001H51001GZ00050376)FROM BEKEKRSDAL MAIN RANK, LOAD, TURN LEFT INTO KHOMO-EA-HLABA STREET, PROCEED TO R28 ROAD,TURN LEFT INTO R28, TURN RIGHT INTO VANDERBIJL STREET, TURN LEFT AND PROCEED OVER THE RAIL-WAY CROSSING,THEN TURN RIGHT AND LEFT THEN PROCEED STRAIGHT AND TURN RIGHT INTO BRIDGES STREET, PROCEED STRAIGHT TO LIBANON MINE TAXI RANK, DROP OFF AND LOAD RETURN USING SAME ROUTE BACK TO BEKKERSDAL

1) AOG 1	PGP0121640	2) MD MOGOLE 4005015406080	CARLETONVIL	NG, CARLETONVILLE, LE, 2499 BLACK UNION OF RICA TAXI OPERATORS
4) not av 6)	vailable	New OL	5) 1 x 15 (Seating) Gazette Number:	GPGWR279(NEW APPLICATIONS) (02 May 2017)
7.1.) Pro	oposed List o	fRoutes		
7.1.1.)	Minibus taxi-t	ype service		
7.1.1.1.	GPWRDM(E INTO ONYX ROAD TO R LEFT INTO	DRIVE; TURN LEFT INTO ANNAN ROÁD ANDFONTEIN. TURN LEFT INTO MERCE	ROM CARLTONVILI , TURN RIGHT INTO DES STREET, TUR O STATION STREE	LE MAIN TAXI RANK, LOAD, TURN RIGHT O STATION STREET, EXITING INTO R501 N LEFT INTO FEDLER STREET, TURN T TAXI RANK, DROP OFF AND LOAD AND
7.1.1.2.	GPWRDM(E INTO ONYX RIGHT INTO R563,TURN	RYLAAŃ, TURN LEFT INTO ANNAN RÓA ADA STREET, PROCEED INTO R500, PI LEFT INTO R47, PROCEED AND JOIN R2 TORIA (MARABASTAD) TAXI RANK, DRC	ROM CARLTONVILI D, PROCEED AND ROCEED INTO R47, 28. TURN LEFT INTO	LE MAIN TAXI RANK, LOAD, TURN RIGHT TURN LEFT INTO STATION STREET, TURN TURN RIGHT INTO R24, PROCEED INTO O R511, ENTER CHURCH STREET AND
7.1.1.3.	GPWRDM(E INTO OSMII INTO RAATS STREET, TU	VILLE MAIN TAXI RANK (Origin), EVATON 3USATO)0102(10000M1205SE10048565)F JM STREET, TURN RIGHT INTO ANNAN I SAKRAAL ROAD AND TURN LEFT INTO C JRN RIGHT INTO ADAMS STREET AND T RANK, DROP OFF AND LOAD AND RETU	ROM CARLTONVILI ROAD, EXITING INT GOLDEN HIGHWAY URN LEFT INTO WI	LE MAIN TAXI RANK, LOAD TURN LEFT O R500 ROAD TO PARYS, TURN LEFT R553, TURN RIGHT INTO MOSHOESHOE EST STREET, ENTERING THE EVATON
7.1.1.4.	GPWRDMB INTO ONYX R501, TURN STREET, EN		OM CARLTONVILLE , TURN RIGHT INTO IGHT INTO PELICA IL STREET, DROP	MAIN TAXI ŘANK, LOAD, TURN RIGHT STATION STREET, PROCEED AND JOIN N STREET AND TURN RIGHT INTO QUAIL
1) AOG	PGP0121641	2) MJ MABILETSA 4806015638089		ER ROAD, SWANEVILLE, RP, 1739 Lusaka United Taxi Association
4) not a	vailable	New OL	5) 1 x 15 (Seating)	
6)			Gazette Number:	GPGWR279(NEW APPLICATIONS)

7.1.) Proposed List of Routes

7.1.1.) Minibus taxi-type service

7.1.1.1. SWANNEVILLE MAIN TAXI RANK (LUSAKA) (Origin), WESTGATE COMPLEX MAIN TAXI RANK (Destination) -GPWRDMLUTA1206(1001HF1001HH00050513)FROM SWANNEVILLE (LUSAKA) MAIN TAXI RANK, LOAD, TURN RIGHT INTO SAN PIPER ROAD, PROCEED INTO KAGISO AVENUE, PROCEED AND PASS KAGISO EXTENSION 12, TURN RIGHT INTO GEBA STREET, TURN RIGHT TO MAIN REEF ROAD, TURN LEFT INTO ADCOCK STREET, PROCEED TO CHAMDOR, TURN RIGHT INTO MAIN ROAD, PROCEED TO WITPOORTJIE, OFFLOAD; PROCEED INTO MAIN ROAD TO HORIZON STATION, OFFLOAD; PROCEED ON MAIN ROAD, PROCEED TO WILGESPRUIT DRIVE, DROP OFF, PROCEED TO BONNÉ-DOONE DRIVE, DROP OFF AND PROCEED INTO WESTGATE SHOPPING COMPLEX MAIN TAXI RANK, DROP OFF AND LOAD RETURN ROUTE: SAME ROUTE BACK TO SWANNEVILLE (LUSAKA) MAIN TAXI RANK

(02 May 2017)

7.1.1.2. SWANNEVILLE MAIN TAXI RANK (LUSAKA) (Origin), LERATONG HOSPITAL MAIN TAXI RANK (Destination) -GPWRDMLUTA1203(1001HF1001FB00050487)FROM SWANNEVILLE (LUSAKA) MAIN TAXI RANK, LOAD, TURN RIGHT INTO SAN PIPER STREET, PROCEED TO KAGISO EXT 12, DROP OFF, TURN RIGHT INTO GEBA STREET, PROCEED AND TURN RIGHT INTO MAIN REEF ROAD, TURN LEFT INTO ADCOCK ROAD AND TURN LEFT INTO LERATONG HOSPITAL MAIN TAXI RANK, DROP OFF AND LOAD AND BACK THE SAME ROUTE TO SWANNEVILLE (LUSAKA) MAIN TAXI RANK. ON RETURN TRIP THE DROP POINTS ARE PICK UP POINTS.

- 7.1.1.3. SWANNEVILLE MAIN TAXI RANK (LUSAKA) (Origin), CHAMDOR TEMPORARY ALLOCATED TAXI RANK (@ JACKOB STREET) (Destination) - GPWRDMLUTA1202(1001HF1001HG00050509)FROM SWANNEVILLE MAIN TAXI RANK, LOAD TURN RIGHT INTO SAN PIPER STREET, PROCEED TO KAGISO EXT 12, DROP OFF, TURN RIGHT INTO GEBA STREET, PROCEED TO KAGISO EXTENSION 6, DROP OFF, PROCEED TO KAGISO EAST PARK, DROP OFF, PROCEED TO KAGISO TSAKANI, DROP OFF, TURN LEFT INTO JACOB STREET, TURN RIGHT INTO CHAMDOR (TEMPORARY ALLOCATED TAXI RANK) AT JACOB STREET, DROP OFF AND LOAD.BACK THE SAME ROUTE TO SWANNEVILLE MAIN TAXI RANK
- 7.1.1.4. SWANNEVILLE MAIN TAXI RANK (LUSAKA) (Origin), KRUGERSDORP MAIN TAXI RANK (Pretoria Street) (Destination) GPWRDMLUTA1201(1001HF1000CD00050510)FROM SWANNEVILLE(LUSAKA) MAIN TAXI RANK, LOAD, TURN RIGHT INTO SAN PIPER ROAD, PROCEED INTO KAGISO AVENUE, PROCEED AND PASS KAGISO EXT12, EXT14, AND EXT 9, TURN LEFT INTO OLD RANDFONTEIN ROAD, PASS KAGISO EXTENSION 6, TURN RIGHT INTO K13, PASS KAGISO EXTENSION 8, PROCEED TO PERDEKRAAL ROAD, TURN LEFT INTO COMMISSIONER STREET, DROP OFF AT BUS STOP OPPOSITE FIRE STATION IN KRUGERDORP, PROCEED INTO COMMISSIONER STREET, DROP OFF AT ACKERMANS STORE DROP OFF POINT, PROCEED INTO COMMISSIONER STREET, TURN RIGHT INTO FOUNTAIN STREET, DROP OFF AT ACKERMANS STORE DROP OFF AT DROP OFF POINT NEXT TO TRAFFIC DEPARTMENT, PROCEED INTO FOUNTAIN STREET, TURN RIGHT INTO PRETORIA STREET INTO KRUGERSDORP PRETORIA STREET MAIN TAXI RANK, DROP OFF; PROCEED INTO PRETORIA STREET, TURN LEFT INTO R28, TURN LEFT INTO KEYWEST SHOPPING MALL, DROP OFF.

RETURN TRIP TO THE KRUGERSDORP PRETORIA STREET MAIN TAXI RANK FROM KEY-WEST MALL TURN RIGHT INTO R28, TURN RIGHT INTO MARKET STREET, TURN RIGHT INTO PRETORIA STREET INTO KRUGERSDORP PRETORIA STREET MAIN TAXI RANK

RETURN TRIP TO SWANNEVILLE LUSAKA MAIN TAXI RANK: LOAD, TURN LEFT INTO PRETORIA STREET, PROCEED INTO FOUNTAIN STREET, TURN LEFT INTO COMMISSIONER STREET, TURN RIGHT INTO PERDEKRAAL STREET, PROCEED INTO K13, PASS KAGISO EXTENSION 8, TURN LEFT INTO OLD RANDFONTEIN ROAD, TURN RIGHT INTO KAGISO AVENUE, DROP OFF AT EXTENSION 9, 14, 12; PROCEED AND TURN LEFT INTO SAN PIPER STREET, TURN LEFT INTO SWANNEVILLE (LUSAKA) MAIN TAXI RANK.

7.1.1.5. SWANNEVILLE MAIN TAXI RANK (LUSAKA) (Origin), KAGISO MAIN TAXI RANK (SONOP GARAGE) (Destination) -GPWRDMLUTA1204(1001HF1001F900050511)FROM SWANNEVILLE(LUSAKA) MAIN TAXI RANK, LOAD, TURN RIGHT INTO SAN PIPER ROAD, PROCEED INTO KAGISO AVENUE, PROCEED AND PASS KAGISO EXTENSION 12, EXTENSION 14 AND EXTENSION 9, PROCEED INTO KAGISO AVENUE, PROCEED AND TURN AROUND AT NEW SHOP SUPERMARKET, PROCEED TO KAGISO AVENUE, TURN LEFT INTO KAGISO (SONOP GARAGE) MAIN TAXI RANK, DROP OFF AND LOAD. RETURN ROUTE AS FOLLOWS:

TURN RIGHT INTO KAGISO AVENUE, PROCEED TO EXTENSION 9,14,12; PROCEED TO SAN PIPER STREET, TURN LEFT INTO SWANNEVILLE (LUSAKA) MAIN TAXI RANK

ON RETURN TRIPS THEY PICK UP PASSENGERS FROM KAGISO MALL AND BEYOND.

7.1.1.6. SWANNEVILLE MAIN TAXI RANK (LUSAKA) (Origin), LUIPAARDSVLEI STATION MAIN TAXI RANK (Destination) -GPWRDMLUTA1205(1001HF1000CV00050486)FROM SWANNEVILLE (LUSAKA) MAIN TAXI RANK, LOAD, TURN RIGHT INTO SAN PIPER ROAD, PROCEED INTO KAGISO AVENUE, PROCEED AND PASS KAGISO EXTENSION 12, TURN RIGHT INTO GEBA STREET, PROCEED TO CHAMDOR AND TURN RIGHT INTO FRANSEN STREET, TURN RIGHT INTO MACLEAN STREET, TURN LEFT INTO ADCOCK ROAD, TURN LEFT INTO BARRAT ROAD, TURN LEFT AGAIN INTO LUIPARRDSVLEI STATION MAIN TAXI RANK, DROP OFF AND LOAD.RETURN ROUTE: SAME ROUTE BACK TO SWANNEVILLE (LUSAKA) MAIN TAXI RANK

1) AOGPGP0121641 6	2) MJ MABILETSA 4806015638089	/	R ROAD, SWANEVILLE, P, 1739 Lusaka United Taxi Association
 not available 6) 	New OL	5) 1 x 15 (Seating) Gazette Number:	GPGWR279(NEW APPLICATIONS) (02 May 2017)

7.1.) Proposed List of Routes

7.1.1.) Minibus taxi-type service

7.1.1.1. SWANNEVILLE MAIN TAXI RANK (LUSAKA) (Origin), LUIPAARDSVLEI STATION MAIN TAXI RANK (Destination) -GPWRDMLUTA1205(1001HF1000CV00050486)FROM SWANNEVILLE (LUSAKA) MAIN TAXI RANK, LOAD, TURN RIGHT INTO SAN PIPER ROAD, PROCEED INTO KAGISO AVENUE, PROCEED AND PASS KAGISO EXTENSION 12, TURN RIGHT INTO GEBA STREET, PROCEED TO CHAMDOR AND TURN RIGHT INTO FRANSEN STREET, TURN RIGHT INTO MACLEAN STREET, TURN LEFT INTO ADCOCK ROAD, TURN LEFT INTO BARRAT ROAD, TURN LEFT AGAIN INTO LUIPARRDSVLEI STATION MAIN TAXI RANK, DROP OFF AND LOAD.RETURN ROUTE: SAME ROUTE BACK TO SWANNEVILLE (LUSAKA) MAIN TAXI RANK

- 7.1.1.2. SWANNEVILLE MAIN TAXI RANK (LUSAKA) (Origin), LERATONG HOSPITAL MAIN TAXI RANK (Destination) -GPWRDMLUTA1203(1001HF1001FB00050487)FROM SWANNEVILLE (LUSAKA) MAIN TAXI RANK, LOAD, TURN RIGHT INTO SAN PIPER STREET, PROCEED TO KAGISO EXT 12, DROP OFF, TURN RIGHT INTO GEBA STREET, PROCEED AND TURN RIGHT INTO MAIN REEF ROAD, TURN LEFT INTO ADCOCK ROAD AND TURN LEFT INTO LERATONG HOSPITAL MAIN TAXI RANK, DROP OFF AND LOAD AND BACK THE SAME ROUTE TO SWANNEVILLE (LUSAKA) MAIN TAXI RANK. ON RETURN TRIP THE DROP POINTS ARE PICK UP POINTS.
- 7.1.1.3. SWANNEVILLE MAIN TAXI RANK (LUSAKA) (Origin), KAGISO MAIN TAXI RANK (SONOP GARAGE) (Destination) -GPWRDMLUTA1204(1001HF1001F900050511)FROM SWANNEVILLE(LUSAKA) MAIN TAXI RANK, LOAD, TURN RIGHT INTO SAN PIPER ROAD, PROCEED INTO KAGISO AVENUE, PROCEED AND PASS KAGISO EXTENSION 12, EXTENSION 14 AND EXTENSION 9, PROCEED INTO KAGISO AVENUE, PROCEED AND TURN AROUND AT NEW SHOP SUPERMARKET, PROCEED TO KAGISO AVENUE, TURN LEFT INTO KAGISO (SONOP GARAGE) MAIN TAXI RANK, DROP OFF AND LOAD. RETURN ROUTE AS FOLLOWS:

TURN RIGHT INTO KAGISO AVENUE, PROCEED TO EXTENSION 9,14,12; PROCEED TO SAN PIPER STREET, TURN LEFT INTO SWANNEVILLE (LUSAKA) MAIN TAXI RANK

ON RETURN TRIPS THEY PICK UP PASSENGERS FROM KAGISO MALL AND BEYOND.

- 7.1.1.4. SWANNEVILLE MAIN TAXI RANK (LUSAKA) (Origin), WESTGATE COMPLEX MAIN TAXI RANK (Destination) -GPWRDMLUTA1206(1001HF1001HH00050513)FROM SWANNEVILLE (LUSAKA) MAIN TAXI RANK, LOAD, TURN RIGHT INTO SAN PIPER ROAD, PROCEED INTO KAGISO AVENUE, PROCEED AND PASS KAGISO EXTENSION 12, TURN RIGHT INTO GEBA STREET, TURN RIGHT TO MAIN REEF ROAD, TURN LEFT INTO ADCOCK STREET, PROCEED TO CHAMDOR, TURN RIGHT INTO MAIN ROAD, PROCEED TO WITPOORTJIE, OFFLOAD; PROCEED INTO MAIN ROAD TO HORIZON STATION, OFFLOAD; PROCEED ON MAIN ROAD, PROCEED TO WILGESPRUIT DRIVE, DROP OFF, PROCEED TO BONNE-DOONE DRIVE, DROP OFF AND PROCEED INTO WESTGATE SHOPPING COMPLEX MAIN TAXI RANK, DROP OFF AND LOAD RETURN ROUTE: SAME ROUTE BACK TO SWANNEVILLE (LUSAKA) MAIN TAXI RANK
- 7.1.1.5. SWANNEVILLE MAIN TAXI RANK (LUSAKA) (Origin), CHAMDOR TEMPORARY ALLOCATED TAXI RANK (JACKOB STREET) (Destination) - GPWRDMLUTA1202(1001HF1001HG00050509)FROM SWANNEVILLE MAIN TAXI RANK, LOAD TURN RIGHT INTO SAN PIPER STREET, PROCEED TO KAGISO EXT 12, DROP OFF, TURN RIGHT INTO GEBA STREET, PROCEED TO KAGISO EXTENSION 6, DROP OFF, PROCEED TO KAGISO EAST PARK, DROP OFF, PROCEED TO KAGISO TSAKANI, DROP OFF, TURN LEFT INTO JACOB STREET, TURN RIGHT INTO CHAMDOR (TEMPORARY ALLOCATED TAXI RANK) AT JACOB STREET, DROP OFF AND LOAD.BACK THE SAME ROUTE TO SWANNEVILLE MAIN TAXI RANK
- 7.1.1.6. SWANNEVILLE MAIN TAXI RANK (LUSAKA) (Origin), KRUGERSDORP MAIN TAXI RANK (Pretoria Street) (Destination) - GPWRDMLUTA1201(1001HF1000CD00050510)FROM SWANNEVILLE(LUSAKA) MAIN TAXI RANK, LOAD, TURN RIGHT INTO SAN PIPER ROAD, PROCEED INTO KAGISO AVENUE, PROCEED AND PASS KAGISO EXT12, EXT14, AND EXT 9, TURN LEFT INTO OLD RANDFONTEIN ROAD, PASS KAGISO EXTENSION 6, TURN RIGHT INTO K13, PASS KAGISO EXTENSION 8, PROCEED TO PERDEKRAAL ROAD, TURN LEFT INTO COMMISSIONER STREET, DROP OFF AT BUS STOP OPPOSITE FIRE STATION IN KRUGERDORP, PROCEED INTO COMMISSIONER STREET, DROP OFF AT ACKERMANS STORE DROP OFF POINT, PROCEED INTO COMMISSIONER STREET, TURN RIGHT INTO FOUNTAIN STREET, DROP OFF AT DROP OFF POINT NEXT TO TRAFFIC DEPARTMENT, PROCEED INTO FOUNTAIN STREET, TURN RIGHT INTO PRETORIA STREET INTO KRUGERSDORP PRETORIA STREET MAIN TAXI RANK, DROP OFF; PROCEED INTO PRETORIA STREET, TURN LEFT INTO MARKET STREET, TURN LEFT INTO R28, TURN LEFT INTO KEYWEST SHOPPING MALL, DROP OFF.

RETURN TRIP TO THE KRUGERSDORP PRETORIA STREET MAIN TAXI RANK FROM KEY-WEST MALL TURN RIGHT INTO R28, TURN RIGHT INTO MARKET STREET, TURN RIGHT INTO PRETORIA STREET INTO KRUGERSDORP PRETORIA STREET MAIN TAXI RANK

RETURN TRIP TO SWANNEVILLE LUSAKA MAIN TAXI RANK: LOAD, TURN LEFT INTO PRETORIA STREET, PROCEED INTO FOUNTAIN STREET, TURN LEFT INTO COMMISSIONER STREET, TURN RIGHT INTO PERDEKRAAL STREET, PROCEED INTO K13, PASS KAGISO EXTENSION 8, TURN LEFT INTO OLD RANDFONTEIN ROAD, TURN RIGHT INTO KAGISO AVENUE, DROP OFF AT EXTENSION 9, 14, 12; PROCEED AND TURN LEFT INTO SAN PIPER STREET, TURN LEFT INTO SWANNEVILLE (LUSAKA) MAIN TAXI RANK.

1) AOGPGP0121666 2) SH MUFAMADI 6411215844088 6	3) 3146 MODISAOTSILE STREET, BEKKERSDAL, WESTONARIA, 1779 GREATER WESTONARIA TRANSPORT SERVICES
4) not available New OL6)	5) 1 x 15 (Seating) Gazette Number: GPGWR279(NEW APPLICATIONS) 32

(02 May 2017)

7.1.) Proposed List of Routes

ς,

7.1.1.) Minibus taxi-type service

- 7.1.1.1. BEKKERSDAL MAIN TAXI RANK KHOMO-EA-HLABA (Origin), LEEUDOORN MINE TAXI RANK (Destination) -GPWRDMGWTS0511(1001H51001GY00051613)FROM BEKKERSDAL MAIN TAXI RANK, LOAD, TURN RIGHT INTO KHOMO-EA-HLABA STREET, PROCEED TO R28 ROAD, TURN LEFT INTO R28, THEN TURN RIGHT INTO N12, LEADING TO POTCHEFSTROOM, THEN TURN LEFT INTO A PRIVATE ROAD, DROP OFF AND LOAD, PROCEED PASS GLENHARVIE, THEN TURN RIGHT INTO A PRIVATE ROAD LEADING TO LEEUDORN MINE TAXI RANK DROP OFF AND LOAD AND RETURN THE SAME ROUTE.
- 7.1.1.2. WESTONARIA MAIN TAXI RANK (DAVIES STREET) (Origin), VENTERSPOST AND TOWNSHIP PICK UP POINT NEXT TO POST OFFICE (Destination) - GPWRDMGWTS0520(1001GU1001H100050406)FROM WESTONARIA FORBES RANK, LOAD, TURN LEFT INTO FORBES STREET, THEN LEFT INTO CONDRINGTON STREET, THEN RIGHT OVER THE RAILWAY CROSSING, PROCEED AND TURN LEFT INTO VANDERBIJL STREET, PROCEED STRAIGHT TO VENTERPOST MINE, DROP OFF AND LOAD, THEN PROCEED TO VENTERPOST TOWNSHIP, DROP OFF AND LOAD. AND RETURN THE SAME ROUTE.
- 7.1.1.3. WESTONARIA MAIN TAXI RANK (DAVIES STREET) (Origin), RANDFONTEIN STATION MAIN TAXI RANK (Destination) - GPWRDMGWTS0526(1001GT1001G110050407)FROM FORBES STREET TAXI RANK, LOAD, PROCEED INTO FORBES STREET, PROCEED INTO BOTHA STREET, PROCEED UP TO EDWARDS STREET, TURN RIGHT INTO R28, PROCEED TO PEZVALLEY ROAD, DROP OFF, PROCEED TO SEGAETSHO ROAD DROP OFF, PROCEED TO NGQONYELA STREET, DROP OFF, PROCEED TO FOUR-WAY STOP, DROP OFF, PROCEED TO MAIN REEF ROAD IN RANDFONTEIN, TURN LEFT INTO TWEEDE STREET, TURN RIGHT INTO VILLAGE STREET, DROP OFF, PROCEED TO SUTHERLAND STREET, TURN LEFT INTO RANDFONTEIN STATION TAXI RANK, DROP OFF AND LOAD AND RETURN THE SAME ROUTE.
- 7.1.1.4. WESTONARIA MAIN TAXI RANK (DAVIES STREET) (Origin), ELISBURG MINE TAXI RANK (Destination) -GPWRDMGWTS0509(1000VO1001GW00050402)FROM WESTONARIA DAVIES STREET RANK, LOAD, PROCEED INTO PRESIDENT STREET, PROCEED INTO VAN RIEBEECK STREET, PROCEED INTO NEPTUNUS STREET, THEN TURN RIGHT INTO R28, PROCEED PASS FOUR WAY STOP, DROP OFF AND PICK UP ALONG R28, PROCEED INTO R28 ROAD LEADING TO VEREENIGING, THEN TURN RIGHT INTO A PRIVATE ROAD PASSING HILLSHAVEN, DROP OFF AND PICK UP, THEN PROCEED INTO D1520 ROAD, TURN LEFT INTO A PRIVATE ROAD LEADING TO ELISBURG MINE TAXI RANK. DROP OFF AND LOAD AND RETURN THE SAME ROUTE.
- 7.1.1.5. WESTONARIA MAIN TAXI RANK (DAVIES STREET) (Origin), LENASIA & BARA STATION MAIN TAXI RANK (TRADE ROUTE MALL) (Destination) GPWRDMGWTS0522(1000VO1001H300050403)FROM WESTONARIA DAVIES STREET RANK, LOAD, PROCEED INTO PRESIDENT STREET, PROCEED INTO VAN RIEBEECK STREET, PROCEED INTO NEPUTUNUS STREET, TURN RIGHT INTO R28, THEN LEFT INTO N12, PROCEED TO ZUURBEKOM GARAGE, DROP OFF AND LOAD, PROCEED INTO R558, LEADING TO LENASIA, PROCEED OVER THE RAILWAY CROSSING, PROCEED TO TRADE ROUTE MALL MAIN RANK, DROP OFF BACK, RETURN BACK TO N12 LEADING TO JOHANNESBURG, THEN TURN LEFT INTO OLD POTCHEFSTROOM ROAD, PROCEED TO PROTEA GARDEN MALL, DROP OFF, PROCEED TO MOROKA POLICE STATION, DROP OFF ALONG THE ROAD, PROCEED TO PIMVILLE, DROP OFF ALONG THE ROAD , PROCEED TO BARAGWANATH TAXI RANK, DROP OFF AND LOAD. AND RETURN THE SAME ROUTE
- 7.1.1.6. WESTONARIA MAIN TAXI RANK (DAVIES STREET) (Origin), KLOOF MINE TAXI RANK (Destination) -GPWRDMGWTS0510(1000VO1001GX00050404)FROM WESTONARIA DAVIES STREET TAXI RANK, LOAD, TURN LEFT INTO PRESIDENT STYN STREET, TURN RIGHT INTO VAN RIEBEECK STREET, TURN RIGHT INTO JAN BLIGNAUT STREET, THEN TURN RIGHT INTO N12 LEADING TO POTCHEFSTROOM, THEN TURN LEFT INTO A PRIVATE ROAD, DROP OFF AND PICK UP, TURN LEFT INTO BURNSKLOOF DRIVE, DROP OFF NEXT TO TOTAL GARAGE, PROCEED AND TURN LEFT INTO WATERKLOOF STREET, PROCEED PASS FOURWAY STOP, TURN RIGHT INTO BLOMSKLOOF DRIVE, PROCEED AND DROP OFF AND PICK UP AT SPAR, PROCEED AND TURN RIGHT INTO DE VILLIERSKLOOF STREET, DROP OFF, PROCEED AND TURN LEFT INTO PROTEA AVENUE, DROP OFF, TURN BACK AT PINE STREET AND RETURN ALONG PROTEA AVENUE, TURN LEFT INTO GLENHARVIE ROAD, PROCEED PASS KLOOF MINE MAIN OFFICES, PROCEED AND TURN LEFT NEXT TO THE KLOOF OLD POST OFFICES, PROCEED AND TURN RIGHT INTO THE MAIN GATE, PROCEED INTO THE MINE TAXI RANK, DROP OFF AND LOAD.RETURN THE SAME ROUTE
- 7.1.1.7. WESTONARIA MAIN TAXI RANK (EDWARD STREET) (Origin), COOKE 3 MINE TAXI RANK (Destination) -GPWRDMGWTS0527(1001GU1001HB10050405)FROM WESTONARIA EDWARD STREET MAIN TAXI RANK, LOAD, TURN RIGHT FORBES STREET, PROCEED AND TURN LEFT INTO VAN REEBIEK STREET, TURN LEFT INTO NEPTUNUS STREET, TURN RIGHT INTO R28, TURN LEFT INTO N12, PROCEED PASS SIMUNYE EXT 4, TURN

LEFT INTO COOK SECTION PRIVATE RD, PROCEED ACROSS RAILWAY LINE, PROCEED AND ENTER COOK 3 MINE TAXI RANK, DROP OFF AND LOAD. RETURN THE SAME ROUTE

- 7.1.1.8. BEKKERSDAL MAIN TAXI RANK KHOMO-EA-HLABA (Origin), COOKE 1, 2,3 & DOORNKOP MINE TAXI RANK (Destination) - GPWRDMGWTS0530(1000141001HA10050389)FROM BEKKERSDAL MAIN RANK, LOAD, TURN LEFT INTO KHOMO-EA-HLABA STREET, TURN LEFT INTO PANYA-PANYA STREET, THEN PROCEED TOWARDS THE NORTH-WEST, EXIT INTO THE ROAD BETWEEN R28 & R559, THEN TURN RIGHT INTO COOKE 2 MINE RANK, DROP OFF AND LOAD, PROCEED TO COOKE 3 MINE RANK, DROP OFF AND LOAD,PROCEED TO COOKE 1 MINE RANK, DROP OFF AND LOAD,RETURN BACK TO R559, PROCEED AND TURN LEFT INTO R558, PROCEED AND RETURN THE SAME ROUTE TO BEKKERSDAL
- 7.1.1.9. BEKKERSDAL MAIN TAXI RANK KHOMO-EA-HLABA (Origin), LENASIA & BARA MAIN TAXI RANK (STATRADE ROUTE MALL) (Destination) - GPWRDMGWTS0521(1000141001H200050390)FROM BEKKERSDAL MAIN RANK, RIGHT INTO KHOMO-EA-HLABA STREET, LOAD, THEN TURN LEFT INTO R28, THEN TURN LEFT INTO N12 LEADING TO JOHANNESBURG, THEN TURN RIGHT INTO R558 LEADING TO LENASIA, THEN TURN LEFT AND PROCEED OVER THE RAILWAY CROSSING, PROCEED TO MAIN RANK TRADE ROUTE MALL, DROP OFF, THEN BACK TO N12 LEADING TO JOHANNESBURG, THEN TURN LEFT INTO OLD POTCHEFSTROOM ROAD, STRAIGHT, PASS PROTEA GARDENS MALL, DROP OFF, PROCEED TO MOROKA POLICE STATION, DROP OFF ALONG THE ROAD, PROCEED TO PIMVILLE, DROP OFF, PROCEED TO BARAGWANATH TAXI RANK, DROP OFF AND LOAD AND RETURN THE SAME ROUTE.
- 7.1.1.1 BEKKERSDAL MAIN TAXI RANK KHOMO-EA-HLABA (Origin), WESTERN AREAS MINE MAIN TAXI RANK (Destination) - GPWRDMGWTS0517(1000141001GV00050391)FROM BEKKERSDAL MAIN RANK KHOMO-EA-HLABA STREET, LOAD,TURN LEFT INTO R28 PROCEED, PROCEED PAST SIMUNYE SETTLEMENT, PROCEED TO FOUR WAY STOP, DROP OFF AND LOAD THEN TURN LEFT INTO N12, THEN TURN RIGHT INTO A PRIVATE ROAD LEADING STRAIGHT TO WESTERN AREAS MINE TAXI RANK, DROP OFF AND LOAD AND RETURN THE SAME ROUTE
- 7.1.1.1 BEKKERSDAL MAIN TAXI RANK KHOMO-EA-HLABA (Origin), WESTONARIA MAIN TAXI RANK (EDWARD STREET) (Destination) - GPWRDMGWTS0505(1000141001GU00050392)FROM BEKKERSDAL MAIN TAXI RANK, LOAD, TURN RIGHT INTO KHOMO-EA-HLABA STREET, PROCEED AND TURN LEFT INTO R28, PROCEED AND TURN RIGHT INTO VAN DER BEIJL STREET. DROP OFF AND PICK UP, PROCEED TO GRINAKER, DROP OFF AND PICK UP, THEN TURN LEFT TO RAILWAY CROSSING, THEN TURN RIGHT INTO INDUSTRIAL AREA INTO DARFCALL STREET, PROCEED AND TURN LEFT INTO EDWARD AVENUE, PROCEED AND TURN RIGHT INTO THE WESTONARIA EDWARD STREET TAXI RANK. DROP OFF AND LOAD.

RETURN THE SAM EROUTE

ALTERNATIVELY: FROM R28, DROP OFF AT REAKAGA ROAD, PROCEED AND TURN BACK INTO EDWARD STREET, PROCEED ON EDWARD AND DROP OFF ALONG THE ROAD, PROCEED UNTIL YOU EBTER THE WESTONARION EDWARD STREET TAXI RANK

RETURN: TURN RIGHT INTO FORBES STREET, TURN LEFT INTO BOTHA STREET, TURN RIGHT INTO EDWARD STREET, AND PROCEED THROUGH THE SAME ROUTE TO BEKKERSDAL MAIN TAXI RANK.

- 7.1.1.1 BEKKERSDAL MAIN TAXI RANK KHOMO-EA-HLABA (Origin), CARLETONVILLE MAIN TAXI RANK (Destination) -GPWRDMGWTS0529(10001410000M10050393)FROM BEKKERSDAL TAXI RANK ON KHOMO-EA-HLABA STREET, LOAD, TURN LEFT INTO R28, PROCEED PAST SIMUNYE SETTLEMENT UNTIL FOURWAY STOP (JOHANNESBURG-POTCHEFSTROOM). TURN RIGHT INTO N12 WEST, PROCEED AND TURN RIGHT INTO R501, PROCEED TO COROBRICK, DROP OFF, PROCEED TO EAST-DRIEFONTEIN ROAD, DROP OFF, PROCEED TO WEST-DRIEFONTEIN ROAD, DROP OFF, PROCEED TO FOURWAY STOP, TURN RIGHT INTO AGNEW ROAD, PROCEED OVER RAILWAY LINE INTO AGATE STREET, PROCEED PASS ANNAN ROAD, THEN TURN INTO ONXY AVENUE, AND THEN TURN LEFT INTO CARLETONVILLE TAXI RANK, DROP OFF AND LOAD AND BACK THE SAME ROUTE
- 7.1.1.1 BEKKERSDAL MAIN TAXI RANK KHOMO-EA-HLABA (Origin), JOHANNESBURG WANDERES MAIN RANK (Destination) - GPWRDMGWTS0524(1000141001H600050394)FROM BEKKERSDAL TAXI RANK, LOAD, PROCEED INTO KHOMO-EA-HLABA STREET, PROCEED PASS BEKKERSDAL WEST CLINIC UNTIL STOP SIGN, TURN RIGHT INTO R28. AT THE FOUR-WAY STOP, TURN LEFT INTO N12, PROCEED PASS ZUURBEKOM GARAGE, DROP OFF AND PICK UP, PROCEED TO LENZ N12 ROBOT, DROP OFF ALONG THE ROAD, PROCEED PASS THE SOWETO TURN-OFF, PROCEED ON N12, TURN LEFT INTO M2 EAST AND THEN TURN INTO RISSIK STREET. TURN RIGHT INTO BREE STREET AND THEN TURN LEFT INTO WANDERERS STREET, PROCEED AND ENTER WANDERES TAXI RANK. DROP OFF AND LOAD AND BACK THE SAME ROUTE.

- 7.1.1.1 BEKKERSDAL MAIN TAXI RANK KHOMO-EA-HLABA (Origin), MACHAENENG TAXI RANK (Destination) -GPWRDMGWTS0547(1000141001H800050395)FROM BEKKERSDAL TAXI RANK, LOAD, TURN LEFT INTO KHOMO-EA-HLABA STREET, PROCEED AND TURN LEFT INTO R28 TO VEREENIGING, PROCEED AND PASS THE JHB-POTCH FOUR-WAY STOP. PROCEED ON R28 AND TURN LEFT INTO GOLDEN HIGHWAY, AND TURN RIGHT INTO EVATON. COLLECT HAWKERS FROM THE FOLLOWING ADDRESS – 293 AVENDAL RD, 276 BATES ROAD, 293 WEST ROAD, 380 AVONDAL ROAD, 277 AVONDAL RD BACK THE SAME ROUTE
- 7.1.1.1 WESTONARIA MAIN TAXI RANK (FORGES STREET) (Origin), RANDFONTEIN STATION MAIN TAXI RANK (Destination) - GPWRDMGWTS0501(1001GT1001G110050397)FROM WESTONARIA FORBES STREET MAIN TAXI RANK, LOAD, PROCEED INTO FORBES STREET, PROCEED INTO BOTHA STREET, PROCEED TO EDWARD STREET, PROCEED INTO R28, DROP-OFF AND LOAD NEXT TO SEGAETSHO ROAD, PROCEED TO NGQONYELA STREET, DROP -OFF AND PICK UP, PROCEED TO FOUR WAYS STOP, DROP OFF, PROCEED TO RANDFONTEIN MAIN REEF ROAD AND THEN TURN LEFT INTO TWEEDE STREET, TURN RIGHT INTO VILLAGE STREET, DROP OFF, PROCEED TO SUTHERLAND STREET, TURN RIGHT INTO RANDFONTEIN STATION MAIN TAXI RANK, DROP OFF AND LOAD. RETURN THE SAME ROUTE
- 7.1.1.1 BEKKERSDAL MAIN TAXI RANK KHOMO-EA-HLABA (Origin), RANDFONTEIN STATION MAIN TAXI RANK (Destination) - GPWRDMGWTS0525(1000141001G110050398)FROM KHOMO-EA-HLABA STREET, LOAD, TURN RIGHT INTO R28 TO RANDFONTEIN, PROCEED TO PELZVALLEY ROAD, DROP OFF AND PICK UP ALONG THE ROAD, PROCEED TO SEGAETSHO ROAD, DROP OFF AND PICK UP, PROCEED TO NGQONYELA STREET, DROP OFF AND PICK UP, PROCEED TO FOUR WAY STOP, DROP OFF, PROCEED TO RANDFONTEIN MAIN REEF ROAD, TURN LEFT INTO TWEEDE STREET, AND TURN RIGHT INTO VILLAGE STREET, DROP OFF, PROCEED TO SUTHERLAND STREET, TURN LEFT AND ENTER RANDFONTEIN STATION MAIN TAXI RANK, DROP OFF AND LOAD AND RETURN SAME ROUTE.
- 7.1.1.1 WESTONARIA MAIN TAXI RANK (DAVIES STREET) (Origin), LEEUDOORN MINE TAXI RANK (Destination) -GPWRDMGWTS0512(1000VO1001GY00050399)FROM WESTONARIA DAVIES STREET MAIN RANK, LOAD, TURN LEFT INTO PRESIDENT STEIN STREET, PROCEED AND TURN RIGHT INTO VAN BIEBEEK STREET, TURN RIGHT INTO JAN BLIGNAUT ROAD, PROCEED AND JOIN N12 LEADING TO POTCEFSTROOM, THEN TURN LEFT INTO A PRIVATE ROAD, DROP OFF AND LOAD, PROCEED PASS GLENHARVIE, THEN TURN RIGHT INTO A PRIVATE ROAD LEADING TO LEEUDORN MINE TAXI RANK, DROP OFF AND LOAD AND RETURN THE SAME ROUTE
- 7.1.1.1 WESTONARIA MAIN TAXI RANK (DAVIES STREET) (Origin), POORTJIE MAIN TAXI RANK (Destination) -GPWRDMGWTS0515(1000VO1001H000050400)FROM WESTONARIA DAVIES STREET RANK, LOAD, PROCEED INTO PRESIDENT STREET, PROCEED INTO NEPTUNUS STREET, THEN TURN RIGHT INTO R28, PROCEED PASS FOUR WAY STOP, ALONG R28 DROP OFF, PROCEED TO ENGEN GARAGE DROP OFF AND PICK UP, PROCEED TO JACHFONTEIN, DROP OFF AND PICK UP, PROCEED AND TURN LEFT INTO A ROAD LEADING TO POORTJIE MAIN RANK, DROP OFF AND LOAD AND RETURN THE SAME ROUTE
- 7.1.1.1 BEKKERSDAL MAIN TAXI RANK KHOMO-EA-HLABA (Origin), WESTERN AREAS MINE MAIN TAXI RANK (Destination) - GPWRDMGWTS0538(1000VO1001GV00050401)FROM BEKKERSDAL MAIN TAXI RANK, LOAD, TURN LEFT INTO KHOMO-EA-HLABA STREET, TURN LEFT INTO R28, PROCEED PAST SIMUNYE SETTLEMENT, TURN LEFT INTO N12, THEN TURN RIGHT INTO PRIVATE ROAD LEADING TO WESTERN AREAS MINE TAXI RANK, DROP OFF AND LOAD. AND RETURN THE SAME ROUTE
- 7.1.1.2 WESTONARIA MAIN TAXI RANK (DAVIES STREET) (Origin), LIBANON MINE TAXI RANK (Destination) -GPWRDMGWTS0514(1000VO1001GZ00051614)FROM WESTONARIA DAVIES STREET TAXI RANK, LOAD, TURN LEFT INTO PRESIDENT STYN STREET, TURN RIGHT INTO BOTHA STREET WHICH JOINS BRIDGES STREET, THEN PROCEED STRAIGHT TO LIBANON MINE TAXI RANK. DROP OFF AND LOAD. AND RETURN THE SAME ROUTE
- 7.1.1.2 WESTONARIA MAIN TAXI RANK (DAVIES STREET) (Origin), CARLETONVILLE MAIN TAXI RANK (Destination) -GPWRDMGWTS0528(1000VO10000M10051617)FROM DAVIES STREET TAXI RANK, LOAD, PROCEED INTO ALLEN STREET, TURN RIGHT INTO BOTHA STREET, TURN LEFT INTO LIBANON GOLD MINE PRIVATE ROAD, THEN TURN RIGHT INTO N12 (JOHANNESBURG-POTCHEFSTROOM ROAD), THEN TURN RIGHT INTO R501, PROCEED PASS COROBRICK, DROP OFF, PROCEED TO EAST-DRIEFONTEIN ROAD, DROP OFF, PROCEED TO WEST-DRIEFONTEIN ROAD, DROP OFF, PROCEED TO FOUR WAY STOP, TURN INTO AGNEW STREET, PROCEED OVER RAILWAY LINE INTO AGATE STREET,PROCEED PASS ANNAN ROAD, THEN TURN INTO ONYX AVENUE, THEN TURN LEFT INTO CARLETONVILLE TAXI RANK, DROP OFF AND LOAD. AND BACK SAME ROUTE.

- 7.1.1.2 BEKKERSDAL MAIN TAXI RANK KHOMO-EA-HLABA (Origin), LIBANON MINE TAXI RANK (Destination) -GPWRDMGWTS0513(1001H51001GZ00050376)FROM BEKEKRSDAL MAIN RANK, LOAD, TURN LEFT INTO KHOMO-EA-HLABA STREET, PROCEED TO R28 ROAD,TURN LEFT INTO R28, TURN RIGHT INTO VANDERBIJL STREET, TURN LEFT AND PROCEED OVER THE RAIL-WAY CROSSING,THEN TURN RIGHT AND LEFT THEN PROCEED STRAIGHT AND TURN RIGHT INTO BRIDGES STREET, PROCEED STRAIGHT TO LIBANON MINE TAXI RANK, DROP OFF AND LOAD RETURN USING SAME ROUTE BACK TO BEKKERSDAL
- 7.1.1.2 BEKKERSDAL MAIN TAXI RANK KHOMO-EA-HLABA (Origin), POORTJIE MAIN TAXI RANK (Destination) -GWRDMGWTS0539(1001H51001H000050377)FROM BEKKERSDAL KHOMO-EA-HLABA TAXI RANK, LOAD, TURN LEFT INTO KHOMO-EA-HLABA STREET, PROCEED AND TURN LEFT INTO R28, PROCEED PASS FOURWAY STOP (JHB-POTCH), PROCEED ON R28 AND ENTER POORTJIE MAIN TAXI RANK, DROP OFF AND LOAD AND BACK USING SAME ROUTE TO BEKKERSDAL VIA WESTONARIA
- 7.1.1.2 BEKKERSDAL MAIN TAXI RANK KHOMO-EA-HLABA (Origin), KLOOF MINE TAXI RANK (Destination) -GPWRDMGWTS0519(1001H51001GX00050378)FROM BEKKERSDAL MAIN RANK INTO KHOMO-EA-HLABA STREET, LOAD, TURN LEFT INTO R28, PROCEED PAST SIMUNYE SETTLEMENT INTO FOURWAY STOP, THEN TURN RIGHT INTO N12, PROCEED TILL PROTEA, DROP OFF AND LOAD ALONG THE ROAD, PROCEED TILL LIBANON PRIVATE ROAD, DROP OFF AND PICK UP ALONG THE ROAD, PROCEED AND TURN LEFT INTO GLENHARVIE PRIVATE ROAD, PROCEED AND TURN LEFT INTO BARNSKLOOF DRIVE, DROP OFF AND PICK UP NEXT TO TOTAL GARAGE, PROCEED AND DROP OFF ALONG THE ROAD TILL STOP SIGN, THEN TURN LEFT INTO WATERSKLOOF STREET, PROCEED PASSING FOUR-WAY STOP, TURN RIGHT INTO BLOMSKLOOF STREET, DROP OFF AND PICK UP AT SPAR, PROCEED AND TURN RIGHT INTO DEVILLIERS KLOOF STREET, DROP OFF AND PICK UP TILL T-JUNCTION, TURN LEFT INTO PROTEA STREET, PROCEED AND DROP OFF/PICK UP TILL PINE STREET AND RETURN THE SAME ROUTE, TURN LEFT INTO GLENHARVIE/KLOOF PRIVATE ROAD, PROCEED PASS KLOOF MINE OFFICES, DROP OFF AND PICK UP ALONG THE ROAD, PROCEED TO THREE WAY STOP AND TURN LEFT INTO KLOOF MINE TAXI RANK, DROP OFF AND LOAD AND BACK THE SAME ROUTE.
- 7.1.1.2 BEKKERSDAL MAIN TAXI RANK KHOMO-EA-HLABA (Origin), ELISBURG MINE TAXI RANK (Destination) -GPWRDMGWTS0518(1000141001GW00050379)FROM BEKKERSDAL MAIN RANK INTO KHOMO-EA-HLABA STREET, LOAD; PROCEED TO R28 ROAD, TURN LEFT INTO R28, THEN PROCEED STRAIGHT AND CROSS THE FOUR WAY STOP, DROP OFF AND PICK UP, THEN TURN RIGHT INTO A ROAD WHICH PASSES HILLSHAVEN, THEN TURN LEFT INTO A ROAD LEADING TOWARD THE MINE AND TURN LEFT INTO A PRIVATE MINE ROAD LEADING TO ELISBURG MINE RANK AND RETURN THE SAME ROUTE
- 7.1.1.2 BEKKERSDAL MAIN TAXI RANK KHOMO-EA-HLABA (Origin), POORTJIE MAIN TAXI RANK (Destination) -GPWRDMGWTS0516(1000141001H000050380)FROM BEKKERSDAL MAIN RANK KHOMO-EA-HLABA STREET, LOAD, TURN LEFT INTO R28, PROCEED PAST SIMUNYE SETTLEMENT, PROCEED PASS FOUR WAY STOP, PROCEED ALONG R28 TO ENGEN GARAGE, DROP OFF AND PICK UP, THEN PROCEED STRAIGHT ALONG A ROAD LEADING TO VEREENIGING THEN TURN LEFT INTO A ROAD LEADING TO POORTJIE TAXI RANK, DROP OFF AND LOAD AND RETURN THE SAME ROUTE.
- 7.1.1.2 WESTONARIA MAIN TAXI RANK (DAVIES STREET) (Origin), WESTERN AREAS MINE MAIN TAXI RANK (Destination) - GPWRDMGWTS0508(1000141001GV00050381)FROM WESTONARIA DAVIES STREET RANK, LOAD, PROCEED INTO PRESIDENT STREET, PROCEED INTO VAN RIEBECK STREET, PROCEED INTO NEPTUNUS STREET, THEN TURN RIGHT INTO R28, PROCEED AND TURN LEFT INTO N12, THEN TURN RIGHT INTO A PRIVATE ROAD LEADING STRAIGHT TO WESTERN AREAS MINE TAXI RANK, DROP OFF AND LOAD AND RETURN THE SAME ROUTE.
- 7.1.1.2 BEKKERSDAL MAIN TAXI RANK KHOMO-EA-HLABA (Origin), LEEUDOORN MINE TAXI RANK (Destination) -GPWRDMGWTS0533(1000141001GY00050382)FROM BEKKERSDAL MAIN RANK, LOAD, TURN LEFT INTO KHOMO-EA-HLABA STREET, PROCEED AND TURN LEFT INTO R28, THEN TURN RIGHT INTO N12, TURN LEFT INTO PRIVATE ROAD PASSING GLENHARVIE, THEN TURN RIGHT INTO LEEUDORN MINE TAXI RANK, DROP OFF AND LOAD. AND RETURN SAME ROUTE
- 7.1.1.2 BEKKERSDAL MAIN TAXI RANK KHOMO-EA-HLABA (Origin), LIBANON MINE TAXI RANK (Destination) -GPWRDMGWTS0534(1000141001GZ00050383)FROM BEKEKRSDAL MAIN RANK, LOAD, TURN LEFT INTO KHOMO-EA-HLABA STREET, PROCEED AND TURN LEFT INTO R28, TURN RIGHT INTO VANDERBIJL STREET, TURN LEFT AND PROCEED OVER RAILWAY LINE, TURN RIGHT INTO BRIDGES STREET, THEN PROCEED STRAIGHT TO LIBANON MINE TAXI RANK, DROP OFF AND LOAD RETURN USING SAME ROUTE BACK TO BEKKERSDAL

- 7.1.1.3 BEKKERSDAL MAIN TAXI RANK KHOMO-EA-HLABA (Origin), KLOOF MINE TAXI RANK (Destination) -GWRDMGWTS0536(1000141001GX00050384)FROM BEKKERSDAL MAIN RANK, LOAD, TURN LEFT INTO KHOMO-EA-HLABA STREET, PROCEED AND TURN LEFT INTO R28, TURN RIGHT INTO N12, THEN TURN LEFT INTO ROAD PASSING GLENHARVIE, THEN TURN LEFT INTO PRIVATE ROAD LEADING STRAIGHT TO KLOOF MINE TAXI RANK, DROP OFF AND LOAD AND RETURN BACK SAME ROUTE
- 7.1.1.3 BEKKERSDAL MAIN TAXI RANK KHOMO-EA-HLABA (Origin), CARLETONVILLE MAIN TAXI RANK (Destination) -GPWRDMGWTS0535(10001410000M10050385)FROM BEKKERSDAL MAIN RANK, LOAD, TURN LEFT INTO KHOMO-EA-HLABA STREET, PROCEED AND TURN LEFT INTO R28, PROCEED TILL FOUR-WAY STOP (JHB-POTCH), TURN RIGHT INTO N12 WEST, PROCEED AND TURN RIGHT INTO R501, PROCEED UNTIL FOUR-WAY STOP, TURN RIGHT INTO ADNEW STREET, PROCEED OVER RAILWAY LINE INTO AGATE STREET, PROCEED ACROSS ANNAN ROAD, PROCEED INTO ONXY AVENUE, THEN TURN LEFT INTO CARLETONVILLE TAXI RANK, DROP OFF AND LOAD AND BACK THE SAME ROUTE
- 7.1.1.3 BEKKERSDAL MAIN TAXI RANK KHOMO-EA-HLABA (Origin), ELISBURG MINE TAXI RANK (Destination) -GPWRDMGWTS0537(1000141001GW00050386)FROM BEKKERSDAL MAIN RANK, LOAD, TURN LEFT INTO KHOMO-EA-HLABA STREET, PROCEED AND TURN LEFT INTO R28,TURN RIGHT INTO N12, PROCEED STRAIGHT UNTIL TURNING RIGHT INTO ROAD PASSING HILLSHAVEN, TURN LEFT INTO ROAD LEADING TO ELISBURG MINE TAXI RANK, DROP OFF AND LOAD AND RETURN BACK TO BEKKERSDAL PASS WESTONARIA
- 7.1.1.3 BEKKERSDAL MAIN TAXI RANK KHOMO-EA-HLABA (Origin), VENTERSPOST AND TOWNSHIP PICK UP POINT NEXT TO POST OFFICE (Destination) - GPWRDMGWTS0532(1000141001H100050387)FROM BEKKERSDAL MAIN RANK, LOAD, TURN LEFT INTO KHOMO-EA-HLABA STREET, PROCEED STRAIGHT AND PASS THE R28, TURN RIGHT INTO A ROAD LEADING TO VENTERSPOST, PROCEED AND DROP OFF AT STOP SIGN, TURN RIGHT INTO VENTERSPOST PRIVATE ROAD, PROCEED AND ENTER VENTERSPOST TOWNSHIP TEMPORARY TAXI RANK NEXT TO POST OFFICE, DROP OFF AND LOAD. RETURN BACK THE SAME ROUTE
- 7.1.1.3 BEKKERSDAL MAIN TAXI RANK KHOMO-EA-HLABA (Origin), LERATON HOSPITAL TAXI RANK (Destination) -GPWRDMGWTS0531(1000141001H910050388)FROM BEKKERSDAL MAIN RANK, LOAD, TURN LEFT INTO KHOMO-EA-HLABA STREET, TURN LEFT INTO PANYA-PANYA STREET, PROCEED TO THE NORTH WEST EXIT, TURN RIGHT INTO THE ROAD BETWEEN R28 & R558, THEN STRAIGHT AND TURN LEFT INTO R559. THEN STRAIGHT AND PASS A FOURWAY STOP, AND LEFT INTO LERATONG HOSPITAL MAIN TAXI RANK, DROP OFF AND LOAD. AND RETURN SAME ROUTE

1) AOGPGP0121668 2) EB KHUMALO 7101045754081 1	3) 2558 IKUTHULENI STREET, KAGISO, WESTRAND, 1754 GREATER KRUGERSDORP TAXI ASSOCIATION
4) not available New OL	5) 1 x 14 (Seating)
6)	Gazette Number: GPGWR279(NEW APPLICATIONS) (02 May 2017)

- 7.1.) Proposed List of Routes
- 7.1.1.) Minibus taxi-type service
- 7.1.1.1. Kagiso Ext 12 Main Taxi Rank (Origin), Leratong Hospital Main Taxi Rank (Destination) -GPWRDMGKTA0418(1001FC1000CO00050130)FROM KAGISO EXT 12 MAIN TAXI RANK, LOAD, TURN RIGHT INTO GEBA STREET, PROCEED AND TURN RIGHT INTO MAIN REEF ROAD, PROCEED AND TURN LEFT INTO ADCOCK STREET, TURN LEFT INTO THE LERATONG HOSPITAL MAIN TAXI RANK, DROP OFF AND LOAD.RETURN BACK USING SAME ROUTE
- 7.1.1.2. Kagiso Ext 12 Main Taxi Rank (Origin), CHAMDOR PILLANS STREET DROP OFF AND PICK UP POINT (Destination) -GPWRDMGKTA0419(1001FC1001FE00050131)FROM KAGISO EXT 12 MAIN TAXI RANK, LOAD, TURN RIGHT INTO GEBA STREET, TURN LEFT INTO JACOB STREET, PROCEED AND TURN RIGHT INTO FRANSEN STREET, TURN LEFT INTO MCLEAN STREET AND TURN LEFT INTO PILLANS STREET, DROP OFF AND LOAD, PROCEED AND TURN LEFT INTO JACOB STREET, TURN RIGHT INTO GEBA AND PROCEED TO KAGISO EXT 12 MAIN TAXI RANK.
- 7.1.1.3. KAGISO EXT 12, 13, 14 MAIN TAXI RANK AT GEBA STREET (Origin), Monument Shopping Center Taxi Rank (Krugersdorp) (Destination) GPWRDMGKTA0417(1001FF1000CW00050132)FROM KAGISO EXT 12, 13, 14 MAIN

TAXI RANK AT GEBA STREET, LOAD, TURN RIGHT INTO GEBA STREET, TURN LEFT INTO JACOB STREET, AND TURN RIGHT FRASEN STREET, TURN RIGHT INTO MCLEAN, TURN LEFT INTO ADCOCK STREET, PROCEED PASS MAIN STREET, TURN RIGHT INTO BARRAT STREET, TURN LEFT INTO VOORTREKKER ROAD, PROCEED AND TURN RIGHT INTO MONUMENT SHOPPING COMPLEX MAIN TAXI RANK, DROP OFF AND LOAD, RETURN USING THE SAME ROUTE BACK TO KAGISO EXT 12, 13 AND 14 TAXI RANK AT GEBA STREET.

- 7.1.1.4. KAGISO EXT 6 TEMPORARY ALLOCATED TAXI RANK (BOMENO STREET) (Origin), LERATONG HOSPITAL MAIN TAXI RANK (Destination) - GPWRDMGKTA0421(1001FH1001FB00050133)FROM KAGISO EXT 6 TEMPORARY ALLOCATED TAXI RANK, LOAD, PROCEED INTO BOMENO STREET, TURN LEFT INTO UTHWANONG STREET, PROCEED AND TURN RIGHT INTO GEBA STREET, TURN LEFT INTO MAIN REEF ROAD, TURN LEFT INTO ADCOCK STREET, PROCEED AND TURN LEFT INTO LERATONG HOSPITAL MAIN TAXI RANK, DROP OFF AND LOAD.RETURN USING SAME ROUTE.
- 7.1.1.5. Kagiso Ext 12 Main Taxi Rank (Origin), LUIPAARDSVLEI STATION MAIN TAXI RANK (Destination) -GPWRDMGKTA0416(1001FC1000CV00050134)FROM KAGISO EXT.12 MAIN TAXI RANK, LOAD, TURN RIGHT INTO GEBA STREET, PROCEED AND TURN LEFT INTO JACOB STREET, PROCEED AND TURN RIGHT INTO FRANSEN STREET, PROCEED AND TURN RIGHT INTO MACLEAN STREET, PROCEED AND TURN LEFT INTO ADCOCK STREET, PROCEED PASS MAIN REEF ROAD, TURN LEFT INTO BARRAT ROAD, TURN LEFT INTO THE LUIPAARDSVLEI STATION MAIN TAXI RANK, DROP OFF AND LOAD. RETURN USING THE SAME ROUTE BACK TO KAGISO MAIN TAXI RANK
- 7.1.1.6. Kagiso Main Taxi Rank (Kagiso) (Origin), Leratong Hospital Main Taxi Rank (Destination) -GPWRDMGKTA0423(1000CB1000CO00050135)FROM KAGISO MAIN TAXI RANK, LOAD, TURN LEFT INTO KAGISO AVENUE, PROCEED TO KAGISO MALL, DROP OFF, TURN LEFT INTO MAIN REEF AND TURN LEFT NTO ADCOCK STREET, PROCEED AND TURN LEFT INTO LERATONG HOSPITAL MAIN TAXI RANK, DROP OFF AND LOAD. RETURN USING SAME ROUTE.
- 7.1.1.7. KAGISO MAIN TAXI RANK (SONOP GARAGE) (Origin), Johannesburg Temporary allocated Taxi Rank (C/o Plein and King George Street) (Destination) GPWRDMGKTA0404(1001F91001F710050136)FROM KAGISO MAIN TAXI RANK, LOAD, TURN RIGHT INTO KAGISO AVENUE, PROCEED AND JOIN TUDOR ROAD. TURN LEFT INTO STATION STREET AND TURN RIGHT INTO WINDSOR ROAD, PROCEED AND TURN LEFT INTO LUIPAARD STREET, TURN RIGHT INTO BARRAT ROAD, PROCEED INTO ONTDEKKERS ROAD, PROCEED INTO SMITH STREET, TURN RIGHT INTO KING GEORGE STREET, TURN RIGHT INTO NOORD STREET, DROP OFF AND LOAD.
- 7.1.1.8. Kagiso Main Taxi Rank (Kagiso) (Origin), Chamdor Industrial area (* Round route back to origin) (Destination) -GPWRDMGKTA0403(1000CB1001F600050137)FROM KAGISO MAIN TAXI RANK, LOAD, TURN RIGHT INTO KAGISO AVENUE, TURN RIGHT INTO JACOB STREET, PROCEED AND TURN LEFT INTO FRANSEN STREET, PROCEED AND TURN RIGHT INTO MACLEAN STREET, TURN RIGHT INTO ADCOCK STREET IN CHAMDOR, DROP OFF AND LOAD, TURN BACK AND RETURN BACK USING SAME ROUTE TO KAGISO MAIN TAXI RANK.
- 7.1.1.9. Leratong Hospital Main Taxi Rank (Origin), WITPOORTJIE SHOPPING CENTER MAIN TAXI RANK (Destination) -GPWRDMGKTA0420(1000CO1001FI00050138)FROM LERATONG HOSPITAL MAIN TAXI RANK, LOAD, TURN LEFT INTO ADCOCK STREET, TURN RIGHT INTO SHANNON STREET, TURN LEFT INTO BELL STREET, TURN RIGHT INTO DUBLIN STREET AND TURN RIGHT INTO OLIVER STREET, PROCEED UNTIL PICK N' PAY SHOPPING CENTRE, DROP OFF AND LOAD. RETURN BACK USING SAME ROUTE
- 7.1.1.1 Leratong Hospital Main Taxi Rank (Origin), CHAMDOR DROP OFF AND PICK UP POINT AT FRANSEN STREET (Destination) - GPWRDMGKTA0412(1000CO1001FD00050139)FROM LERATONG HOSPITAL MAIN TAXI RANK, LOAD, TURN LEFT INTO ADCOCK STREET, TURN LEFT INTO MCLEAN STREET, PROCEED AND TURN LEFT INTO FRANSEN STREET, TURN LEFT INTO JACOB STREET AND TURN RIGHT INTO ADCOCK AVENUE, PROCEED AND TURN RIGHT INTO LERATONG HOSPITAL MAIN TAXI RANK.DROP OFF AND PICK UP ALONG THE ROUTE
- 7.1.1.1 KAGISO MAIN TAXI RANK (SONOP GARAGE) (Origin), LERATONG HOSPITAL MAIN TAXI RANK (Destination) -GPWRDMGKTA0410(1001F91001FB00050140)FROM KAGISO SONOP MAIN TAXI RANK, LOAD, TURN RIGHT INTO SEBENZISA STREET, TURN LEFT INTO MOOROSI, TURN LEFT INTO THEMBA STREET, AND TURN LEFT INTO KAGISO AVENUE, AND TURN RIGHT INTO SEBENZISA STREET, AND TURN LEFT INTO GEBA STREET, AND TURN RIGHT INTO JACOB STREET, AND TURN RIGHT INTO ADCOCK STREET, AND ENTER THE LERATONG HOSPITAL MAIN TAXI RANK, DROP OFF AND LOAD AND RETURN USING SAME ROUTE.
- 7.1.1.1 KAGISO MAIN TAXI RANK (SONOP GARAGE) (Origin), PRETORIA STATION MAIN TAXI RANK (BOSMAN STREET) (Destination) - GPWRDMGKTA0407(1001F91001FJ10050141)FROM KAGISO SONOP MAIN TAXI RANK, LOAD, TURN RIGHT INTO KAGISO AVENUE, TURN LEFT INTO STATION ROAD, TURN LEFT INTO WINDSOR STREET, TURN RIGHT INTO PARDEKRAAL ROAD, TURN LEFT INTO LUIPAARD STREET, TURN RIGHT INTO MARKET, PROCEED INTO R28, PROCEED AND JOIN N14, PROCEED UNTIL YOU ENTER BEN SCHOEMAN ROAD, PROCEED AND ENTER PRETORIA AT C-MAXIMUM PRISON ON POTGIETER STREET, TURN RIGHT INTO JACOB MAREE STREET, PROCEED AND ENTER BOSMAN STREET MAIN TAXI RANK, DROP OFF AND LOAD,

ALTENATIVELY,

FROM POTGIETER STREET, TURN LEFT INTO PROES STREET, TURN LEFT INTO JERUSALEM STREET AND PROCEED TO MARABASTAD TAXI RANK, OFFLOAD ONLY AND RETURN BACK TO BOSMAN STATION MAIN TAXI RANK.RETURN BACK THE SAME ROUTE TO KAGISO SONOP MAIN TAXI RANK

7.1.1.1 KAGISO MAIN TAXI RANK (SONOP GARAGE) (Origin), KRUGERSDORP MAIN TAXI RANK (Pretoria Street) (Destination) - GPWRDMGKTA0409(1001F91000CD00050142)FROM KAGISO SONOP MAIN TAXI RANK, LOAD, TURN RIGHT INTO KAGISO AVENUE, PROCEED TO KAGISO 1, TURN RIGHT INTO DASTILE STREET, PROCEED AND TURN LEFT INTO AINSLIE AVENUE, PROCEED AND TURN LEFT INTO MACLEAN STREET, PROCEED AND TURN RIGHT INTO TUDOR ROAD, PROCEED AND TURN LEFT INTO STATION ROAD, PROCEED AND TURN LEFT INTO WINSOR ROAD, PROCEED AND TURN RIGHT INTO R28 PAARDEKRAAL ROAD, TURN LEFT INTO COMMISSIONER STREET, TURN RIGHT INTO FOUNTAIN STREET, PROCEED AND TURN RIGHT INTO PRETORIA STREET, PROCEED AND ENTER THE KRUGERSDORP PRETORIA STREET MAIN TAXI RANK, DROP OF AND LOAD.

ALTERNATIVE ROUTE:

FROM CNR SEBENZISA AND KAGISO DRIVE MINI RANK, TURN LEFT INTO SEBENZISA DRIVE, PROCEED AND PASS KAGISO AVENUE, PROCEED AND TURN LEFT INTO MOOROSI STREET, PROCEED AND TURN LEFT INTO THEMBA DRIVE, PROCEED AND TURN LEFT INTO KAGISO AVENUE, PROCEED AND TURN LEFT INTO OTLEGA DRIVE, PROCEED AND TURN RIGHT INTO K13, PROCEED INTO PAARDEKRAAL DRIVE R28, PROCEED AND TURN LEFT INTO LUIPAARD STREET, PROCEED AND TURN RIGHT INTO MARKET STREET, PROCEED AND TURN LEFT INTO COMMISSIONER STREET, PROCEED AND TURN RIGHT INTO FOUNTAIN STREET, PROCEED AND TURN RIGHT INTO FOUNTAIN STREET, PROCEED AND TURN RIGHT INTO PRETORIA STREET, PROCEED AND ENTER THE KRUGERSDORP PRETORIA STREET MAIN TAXI RANK.

RETURN USING SAME ROUTES

- 7.1.1.1 KAGISO MAIN TAXI RANK (SONOP GARAGE) (Origin), LUIPAARDSVLEI STATION MAIN TAXI RANK (Destination) -GPWRDMGKTA0408(1001F91000CV00050143)FROM KAGISO SONOP MAIN TAXI RANK, LOAD, TURN RIGHT INTO KAGISO AVENUE, PROCEED TO KAGISO 1, TURN RIGHT INTO DASTILE STREET, PROCEED AND TURN LEFT INTO AINSLIE AVENUE, PROCEED AND TURN LEFT INTO MACLEAN STREET, PROCEED AND TURN RIGHT INTO TUDOR ROAD, PROCEED AND TURN LEFT INTO STATION ROAD, PROCEED AND TURN RIGHT INTO WINSOR ROAD, PROCEED AND TURN LEFT MAIN REEF ROAD, PROCEED AND TURN RIGHT INTO BARRAT ROAD, PROCEED AND TURN RIGHT INTO THE LUIPAARDSVLEI STATION MAIN TAXI RANK, DROP OFF AND LOAD. RETURN THE SAME ROUTE DROP OFF AND PICK UP ALONG THE ROUTE.
- 7.1.1.1 KAGISO MAIN TAXI RANK (SONOP GARAGE) (Origin), Monument Shopping Center Taxi Rank (Krugersdorp) (Destination) - GPWRDMGKTA0405(1001F91000CW00050144)FROM KAGISO SONOP MAIN TAXI RANK, LOAD, TURN RIGHT INTO KAGISO AVENUE, PROCEED TO KAGISO 1, TURN RIGHT INTO DASTILE STREET, PROCEED AND TURN LEFT INTO AINSLIE AVE, PROCEED AND TURN LEFT INTO MACLEAN STREET, PROCEED AND TURN RIGHT INTO TUDOR ROAD, PROCEED AND TURN LEFT INTO STATION ROAD, PROCEED AND TURN RIGHT INTO WINSOR ROAD, PROCEED AND TURN LEFT MAIN REEF ROAD, PROCEED AND TURN RIGHT INTO BARRAT ROAD, TURN LEFT RESNICK STREET, PROCEED AND TURN LEFT INTO VOORTREKKER ROAD, PROCEED AND TURN RIGHT INTO ATHOS CENTER TEMPORARY ALLOCATED TAXI RANK DROP OFF AND LOAD AND RETURN BACK USING SAME ROUTE.
- 7.1.1.1 KAGISO MAIN TAXI RANK (SONOP GARAGE) (Origin), Westgate Main Taxi Rank (Roodepoort) (Destination) -GPWRDMGKTA0406(1001F91001F810050145)FROM KAGISO SONOP MAIN TAXI RANK, LOAD, TURN RIGHT INTO KAGISO AVENUE, PROCEED INTO TUDOR ROAD, PROCEED AND TURN LEFT INTO STATION STREET, TURN LEFT INTO WINDSOR ROAD, AND TURN LEFT INTO LUIPAARD ROAD, PROCEED AND TURN RIGHT INTO BARRAT ROAD, TURN RIGHT INTO ONTDEKKERS ROAD, PROCEED AND TURN RIGHT INTO BOONEY-DOONE STREET, TURN RIGHT INTO WEST GATE SHOPPING CENTRE MAIN TAXI RANK. DROP OFF AND LOAD.RETURN BACK USING SAME ROUTE DROP OFF AND LOAD AT WILRO GATE AND PRINCESS CROSSING ON FORWARD AND RETURN TRIPS.
- 7.1.1.1 KAGISO MAIN TAXI RANK (SONOP GARAGE) (Origin), Kagiso Ext 12 Main Taxi Rank (Destination) -GPWRDMGKTA0411(1001F91001FC00050146)FROM KAGISO SONOP MAIN RANK, LOAD TURN RIGHT INTO SEBENZISA STREET, TURN RIGHT TO GEBA STREET, PROCEED PASS MAIN REEF ROAD UNTIL KAGISO EXT 12 MAIN TAXI RANK, DROP OFF AND PICK UP, TURN LEFT INTO SANPIPER STREET, PROCEED TO SWANNEVILLE AND DROP OFF ALONG THE ROUTE. RETURN TO KAGISO SONOP ON THE SAME ROUTE
- 7.1.1.1 Kagiso Main Taxi Rank (Kagiso) (Origin), Witpoortjie Shopping Center Temporary allocated Taxi Rank (Destination) -GPWRDMGKTA0402(1000CB1001F500050147)FROM KAGISO MAIN TAXI RANK, LOAD, TURN RIGHT INTO SEBENZISA DRIVE, TURN LEFT INTO GEBA STREET, TURN RIGHT INTO ADCOCK STREET, TURN RIGHT INTO SHANON STREET, TURN LEFT INTO BELL STREET, PROCEED AND TURN RIGHT INTO DUBLIN STREET, PROCEED AND TURN RIGHT INTO OLIVER STREET, TURN RIGHT INTO WITPOORTJIE SHOPPING CENTER TEMPORARY ALLOCATED TAXI RANK. DROP OFF AND LOAD AND RETURN BACK USING SAME ROUTE.
- 7.1.1.1 Kagiso Main Taxi Rank (Kagiso) (Origin), Vlakfontein Temporary Allocated Taxi Rank (Destination) -

GPWRDMGKTA0401(1000CB1001F310050148)FROM KAGISO MAIN TAXI RANK, LOAD, TURN RIGHT INTO SEBENZISA DRIVE, TURN LEFT INTO GEBA STREET, PROCEED AND TURN RIGHT INTO JACOB STREET, TURN RIGHT INTO ADCOCK STREET, PROCEED INTO IMPALA ROAD, PROCEED TO VLAKFONTEIN TEMPORARY ALLOCATED TAXI RANK, DROP OFF AND LOAD AND RETURN USING SAME ROUTE

7.1.1.2 KAGISO EXT 8 TEMPORARY ALLOCATED TAXI RANK (OTLEGA STREET) (Origin), Leratong Hospital Main Taxi Rank (Destination) - GPWRDMGKTA0422(1001FG1000CO00050149)FROM KAGISO EXT 8 TEMPORARY ALLOCATED TAXI RANK, LOAD, PROCEED INTO OTLEGA STREET, TURN LEFT INTO GEBA STREET, TURN RIGHT INTO JACOB STREET, TURN RIGHT INTO ADCOCK STREET, TURN RIGHT INTO LERATONG HOSPITAL MAIN TAXI RANK, DROP OFF AND LOAD.RETURN USING THE SAME ROUTE

1) AOGPGP0121673 2) RJ MONDLANE 6511045222080 5	3) 6982 KHUTSONG EXT 3, OBERHOZER, CARLETONVILLE, 2499 CARLETONVILLE LOCAL AND LONG DISTANCE TAXI ASSOCIATION
4) not available New OL6)	5) 1 x 15 (Seating) Gazette Number: GPGWR279(NEW APPLICATIONS) (02 May 2017)

- 7.1.) Proposed List of Routes
- 7.1.1.) Minibus taxi-type service
- 7.1.1.1. CARLETONVILLE MAIN TAXI RANK (Origin), WESTERN DEEP MINE SHAFT 2,3,9 MINES (Destination) -GPWRDMCALLDTA0203(10000M1001IG00050843)CARLETONVILLE MAIN TAXI RANK, LOAD, TURN LEFT INTO OSMIUM STREET, TURN RIGHT INTO ANNAN ROAD, PROCEED TO CALTON JONES, OFFLOAD AND LOAD, PROCEED 007, OFFLOAD AND LOAD,PROCEED TO R500 TO LESLEY WILLIAM, OFFLOAD AND PICK UP, TURN RIGHT INTO WESTERN DEPP LEVEL BOOM GATE, PROCEED TO MINE SHAFTS 2,3,9 TAXI RANK, DROP OFF AND LOAD, RETURN THE SAME USING ROUTE
- 7.1.1.2. KHUTSONG MAIN TAXI RANK (Origin), ELANDSRAND GOLD MINE TAXI RANK (Destination) -GPWRDMCALLDTA0223(1001II1001HC00050845)AFROM KHUTSONG TAXI RANK, LOAD, PROCEED STRAIGHT TO FOURWAY AND TURN LEFT INTO WONDERFONTEIN ROAD. AT THE T-JUNCTION, TURN RIGHT TO R500 ROAD, PROCEED OVER THE HIGH-WAY, PROCEED STRAIGHT TO ADA STREET, STRAIGHT TO CARBON STREET. AT THE ROBOT, TURN RIGHT TO ONYX DRIVE AND TURN LEFT INTO REDIUM STREET, AT T-JUNCTION, TURN RIGHT TO KAOLIN STREET, AT THE FOURWAY STOP TURN INTO DOLOMITE. PROCEED STRAIGHT TO T-JUNCTION, TURN RIGHT INTO POTCH & J-BURG ROAD, PROCEED AND TURN LEFT INTO BLYVOOR ROAD, PROCEED TO ELANDSRAND ROAD AND TURN LEFT TO ELANDSRAND GOLD MINE, DROP OFF AND LOAD, AND RETURN BACK SAME ROUTE TO KHUTSONG TAXI RANK.
- 7.1.1.3. CARLETONVILLE MAIN TAXI RANK (Origin), ELANDSRAND MINE TEMPORARY TAXI RANK (Destination) -GPWRDMCALLDTA0222(10000M1001IH00050844)FROM CARLTONVILLE MAIN TAXI RANK, LOAD TURN RIGHT INTO OSMIUM STREET, TURN LEFT INTO RADIUM STREET, TURN RIGHT INTO KAOLIN STREET, ENTER DOLLOMITE STREET, PROCEED UNTIL T-JUNX, TURN RIGHT INTO POSCHEFSTROOM ROAD, PROCEED UNTILL BLYFOR MINE, PROCEED UNTIL ELANDRAND MINE BOOM GATE, PROCEED AND ENTER THE ELANDSRAND MINE TAXI RANK, DROP OFF AND LOAD, AND RETURN BACK THE SAME ROUTE.
- 7.1.1.4. CARLETONVILLE MAIN TAXI RANK (Origin), Matatiele Taxi Rank (Destination) -GPWRDM(CALLDTA)0202(10000M30012Z10124664)FROM CARLTONVILLE TAXI RANK LOAD,TURN RIGHT TO ANNAN ROAD AND PROCEED TO R500 PROCEED PASS FOCHVILLE, TURN LEFT TO SEBOKENG ROAD UNTIL T-JUNTION AND TURN RIGHT TO VANDEBIJL ROAD PROCEED TO FOUR WAY STOP AND TURN LEFT TO R54, PROCEED PASS VILIERS, TURN RIGHT TO N3, PROCEED PASS WADEN, HARRYSMITH, MOUNTROSE, ESCORT, MOOI RIVER TO HARWICK, TURN LEFT AT T- JUNTION ,TURN RIGHT TO R617, PASS BULWER, UNDERBURG,SWARTBERG TO KOKSTAD AND TURN RIGHT TO R56 PASS CERDAVIWME TO MATATIELE MAIN TAXI RANK OFF AND LOAD. RETURN THE SAME ROUTE TO CARLETONVILLE MAIN TAXI RANK.
- 7.1.1.5. CARLETONVILLE MAIN TAXI RANK (Origin), Butterworth AA (Mnquma Rural) (Destination) -GPWRDM(CALLDTA)0205(10000M3202OR10124665)FROM WEDELA MAIN TAXI RANK LOAD, THROUGH MPONENG MINE TURN LEFT INTO N12 PROCEED TURN RIGHT INTO R500 PASS FOCHVILLE TO PARYS TURN RIGHT INTO BREE STREET INTO R721 VREDEFORD R721 KROONSTAD TURN LEFT INTO N1 PASS VENTERSBURG PASS WINBURG PROCEED TO BLOEMFONTEIN TURN LEFT INTO N6 REDERSBURG TO SMITHFIELD THROUGH ROUXVILLE THROUGH ALIWAL NORTH THROUGH JAMES TOWN THROUGH QUEENSTOWN, TURN RIGHT TO COFIMVABA, PASS TSOMO, MQANDULI, TURN LEFT TO BUTTERWORTH MAIN

TAXI RANK OFF LOAD AND LOAD. RETURN BACK SAME ROUTE REVERSED ROUTES THROUGH TOWNS AND CITIES AND ROUTE PER

AGREEMENT.

7.1.1.6. CARLETONVILLE MAIN TAXI RANK (Origin), King Williams Town NU (Amahlati Rural) (Destination) -GPWRDM(CALLDTA)0209(10000M3204KM10124666)FROM WEDELA MAIN TAXI RANK LOAD, THROUGH MPONENG MINE TURN LEFT INTO N12 PROCEED TURN RIGHT INTO R500 PASS FOCHVILLE TO PARYS TURN RIGHT INTO BREE STREET INTO R721 VREDEFORD R721 KROONSTAD TURN LEFT INTO N1 PASS VENTERSBURG PASS WINBURG PROCEED TO BLOEMFONTEIN TURN LEFT INTO N6 REDERSBURG TO SMITHFIELD THROUGH ROUXVILLE THROUGH ALIWAL NORTH THROUGH JAMES TOWN THROUGH QUEENSTOWN DROP OFF PROCEED TO CATHCAT TO STURTERUHM AND TURN LEFT INTO R346 PROCEED TO KING WILLIAMS TOWN ENTER KING WILLIAMS TOWN MAIN TAXI RANK DROP OFF AND LOAD,

RETURN BACK THE SAME ROUTE.

7.1.1.7. CARLETONVILLE MAIN TAXI RANK (Origin), Umtata Main Rank (Destination) -

GPWRDM(CALLDTA)0207(10000M30014B10124667)FROM WEDELA MAIN TAXI RANK LOAD, TURN LEFT INTO BLYVOOR ROAD TURN RIGHT INTO N12 HIGH WAY TO POTCHESTROOM TURN LEFT INTO R501 TO VILJOENSKROON TURN RIGHT INTO R59 AND PROCEED TO BOTHAVILLE, TURN RIGHT INTO R30 VIA BOTHAVILLE, ELANDSRIDGE, ODENDAAL, WELKOM, THENUISSEN, BRANDFORT INTO N1 HIGHWAY IN BLOEMFONTEIN TURN LEFT INTO CHURCH STREET, TURN RIGHT INTO N6, PASS REDDERSBURG, SMITHFIELD, ROUXVILLE DROP OFF, ALIWAL NORTH DROP OFF, JAMESTOWN, QUEENSTOWN, TURN LEFT INTO R61, PASS QAMATA, COFINVABA DROP OFF AND LOAD, TSOMO DROP AND LOAD, NGQAMAKWE DROP AND LOAD INTO N2 HIGH WAY THROUGH BUTTERWORTH DROP AND LOAD, IDUTYWA DROP AND LOAD, QUNU TO UMTATA MAIN TAXI RANK

ALTERNATIVELY ALIWAL NORTH TURN LEFT INTO R58 PASS LADY GREY PASS AND DROP OFF AT BARKLEY EAST AND PROCEED TO ELLIOT DROP OFF TURN RIGHT INTO R56 TURN LEFT INTO CALA ROAD TURN LEFT INTO ENGCOBO DRO OFF TURN LEFT INTO R61 THROUGH ENGCOBO PROCEED TO UMTATA MAIN TAXI RANK DROP OFF AND LOAD, RETURN BACK THE SAME ROUTE.

- 7.1.1.8. CARLETONVILLE MAIN TAXI RANK (Origin), Umzimkhulu Taxi Rank (Destination) -GPWRDM(CALLDTA)0225(10000M20012T10124674)FROM CARLETONVILLE MAIN TAXI RANK LOAD, TURN LEFT INTO BLYVOOR ROAD PROCEED TURN LEFT INTO N12 PROCEED INTO N3 PASS VILLIERS TURN LEFT PASS HARRISMITH PASS VAN REENEN PASS ESCORT PASS MOOI RIVER PASS HOWICK PROCEED TO PIETERMARITZBURG INTO R56 TO UMZIMKHULU DROP OFF AND LOAD. AND BACK WITH R56 PROCEED TO IXOPO ENTER R612 THROUGH NYBROOK ENTER R617 TO BULWER AND BACK THE SAME ROUTE.
- 7.1.1.9. CARLETONVILLE MAIN TAXI RANK (Origin), Ventersdorp Main Rank (Destination) -GPWRDM(CALLDTA)0212(10000M60011M10124668)FROM CARLTONVILLE TAXI RANK LOAD, PROCEED STRAIGHT TO ONYX DRIVE, TURN LEFT TO ANNAN ROAD AND ENTER R501 TO POTCHEFSTROOM ROAD. TURN RIGHT AND CROSS THE RAILWAY LINE THROUGH WELVERDIEN TO R30 ROAD PROCEEDING TO KLERKSKRAAL. AT THE T-JUNCTION, TURN LEFT TO R47 TO VENTERSDORP AND TURN RIGHT TO DE LANGE STREET, PROCEED STRAIGHT INTO VENTERSDORP TAXI RANK OFF LOAD AND LOAD AND RETURN BACK THE SAME ROUTE
- 7.1.1.1 CARLETONVILLE MAIN TAXI RANK (Origin), Lusikisiki Taxi Rank (Destination) -GPWRDM(CALLDTA)0206(10000M3001EN10124676)FROM CARLTONVILLE TAXI RANK LOAD, TURN RIGHT TO ANNAN ROAD AND PROCEED TO R500 PROCEED PASS FOCHVILLE, TURN LEFT TO SEBOKENG ROAD UNTIL T-JUNTION AND TURN RIGHT TO VANDEBIJL ROAD PROCEED TO FOUR WAY STOP AND TURN LEFT TO R54, PROCEED PASS VILIERS, TURN RIGHT TO N3, PROCEED PASS WADEN, HARRYSMITH, MOUNTROSE, ESCORT,MOOI RIVER TO HARWICK, TO PETERMARITZBURG, PROCEED TO SISULU STREET, TURN RIGHT TO R56 PASS RICHMOND, IXOPO, UMZIMKHULU, KORKSTAD PROCEED TO N2 AND TURN LEFT TO MAKUSHINI PROCEED INTO R61 TO BIZANA PASS FLAGSTAFF, PROCEED TO LUSIKISIKI OFF LOAD AND LOAD RANK. RETURN BACK THE SAME ROUTE.
- 7.1.1.1 CARLETONVILLE MAIN TAXI RANK (Origin), Mount Frere (Destination) -GPEMM(CALLDTA)0201(10000M3100O310124675)FROM CARLETONVILLE TAXI RANK LOAD, TURN RIGHT TO ANNAN ROAD AND PROCEED STRAIGHT INTO R500 PROCEED STRAIGHT AND PASS FOCHVILLE, TURN LEFT TO SEBOKENG ROAD UNTIL T-JUNTION, TURN RIGHT TO VANDEBIJL ROAD PROCEED TO FOUR WAY STOP AND TURN LEFT TO R54, PROCEED PASS VILERS, TURN RIGHT TO N3, PROCEED PASS WADEN, HARRYSMITH, MOUNTROSE, ESCORT, MOOI RIVER TO HARWICK, TURN LEFT AT T-JUNTION , TURN RIGHT TO R617, PASS BULWER, UNDERBURG, SWARTBERG TO KOKSTAD, PROCEED STRAIGHT TO N2, PASS MOUNT AYLIEFF, NTABANKULU TO MOUNT FRERE TAXI RANK OFF LOAD AND LOAD. RETURN BACK THE SAME ROUTE TO CARLETONVILLE MAIN TAXI RANK.
- 7.1.1.1 CARLETONVILLE MAIN TAXI RANK (Origin), Maseru Bridge Taxi Rank(Ladybrand) (Destination) -GPWRDM(CALLDTA)0208(10000M7000VD10124784)FROM CARLETONVILLE MAIN TAXI RANK LOAD, TURN RIGHT INTO OXYN DRIVE, TURN RIGHT INTO ANNAN STREET, PROCEED AND JOIN R500, PROCEED STRAIGHT AND TURN LEFT INTO R50, PROCEED STRAIGHT AND TURN RIGHT INTO R553 PROCEED AND TURN LEFT INTO R57 TO HEILBRON, TURN LEFT INTO LANGMARK STREET, PROCEED STRAIGHT AND JOIN R57, TURN RIGHT

INTO R707, PROCEED AND PASS LENDELY, ARLINGTON, PROCEED AND TURN RIGHT INTO N5, PASS THROUGH SENEKAL AND DROP OFF, PROCEED AND TURN LEFT INTO R707, PROCEED TO MAQUARD, PROCEED AND TURN LEFT INTO R708 TO CLOCOLAN, TURN RIGHT INTO R26, PROCEED TO LADYBRAND, TURN LEFT INTO N8 PROCEED STRAIGHT INTO MASERU BORDER POST TAXI RANK DROP OFF AND LOAD.

RETURN BACK SAME ROUTE TO CARLETONVILLE

MAIN TAXI RANK.

1) AOGPGP0121673 2) RJ MONDLANE 6511045222080 6	3) 6982 KHUTSONG EXT 3, OBERHOZER, CARLETONVILLE, 2499 CARLETONVILLE LOCAL AND LONG DISTANCE TAXI ASSOCIATION
4) not available New OL6)	5) 1 x 15 (Seating) Gazette Number: GPGWR279(NEW APPLICATIONS) (02 May 2017)

7.1.) Proposed List of Routes

7.1.1.) Minibus taxi-type service

- 7.1.1.1. CARLETONVILLE MAIN TAXI RANK (Origin), Lusikisiki Taxi Rank (Destination) -GPWRDM(CALLDTA)0206(10000M3001EN10124676)FROM CARLTONVILLE TAXI RANK LOAD, TURN RIGHT TO ANNAN ROAD AND PROCEED TO R500 PROCEED PASS FOCHVILLE, TURN LEFT TO SEBOKENG ROAD UNTIL T-JUNTION AND TURN RIGHT TO VANDEBIJL ROAD PROCEED TO FOUR WAY STOP AND TURN LEFT TO R54, PROCEED PASS VILIERS, TURN RIGHT TO N3, PROCEED PASS WADEN, HARRYSMITH, MOUNTROSE, ESCORT, MOOI RIVER TO HARWICK, TO PETERMARITZBURG, PROCEED TO SISULU STREET, TURN RIGHT TO R56 PASS RICHMOND, IXOPO, UMZIMKHULU, KORKSTAD PROCEED TO N2 AND TURN LEFT TO MAKUSHINI PROCEED INTO R61 TO BIZANA PASS FLAGSTAFF, PROCEED TO LUSIKISIKI OFF LOAD AND LOAD RANK. RETURN BACK THE SAME ROUTE.
- 7.1.1.2. CARLETONVILLE MAIN TAXI RANK (Origin), Maseru Bridge Taxi Rank(Ladybrand) (Destination) -GPWRDM(CALLDTA)0208(10000M7000VD10124784)FROM CARLETONVILLE MAIN TAXI RANK LOAD, TURN RIGHT INTO OXYN DRIVE, TURN RIGHT INTO ANNAN STREET, PROCEED AND JOIN R500, PROCEED STRAIGHT AND TURN LEFT INTO R50, PROCEED STRAIGHT AND TURN RIGHT INTO R553 PROCEED AND TURN LEFT INTO R57 TO HEILBRON, TURN LEFT INTO LANGMARK STREET, PROCEED STRAIGHT AND JOIN R57, TURN RIGHT INTO R707, PROCEED AND PASS LENDELY, ARLINGTON, PROCEED AND TURN RIGHT INTO N5, PASS THROUGH SENEKAL AND DROP OFF, PROCEED AND TURN LEFT INTO R707, PROCEED TO MAQUARD, PROCEED AND TURN LEFT INTO R708 TO CLOCOLAN, TURN RIGHT INTO R26, PROCEED TO LADYBRAND, TURN LEFT INTO N8 PROCEED STRAIGHT INTO MASERU BORDER POST TAXI RANK DROP OFF AND LOAD.

RETURN BACK SAME ROUTE TO CARLETONVILLE

MAIN TAXI RANK.

- 7.1.1.3. CARLETONVILLE MAIN TAXI RANK (Origin), Ventersdorp Main Rank (Destination) -GPWRDM(CALLDTA)0212(10000M60011M10124668)FROM CARLTONVILLE TAXI RANK LOAD, PROCEED STRAIGHT TO ONYX DRIVE, TURN LEFT TO ANNAN ROAD AND ENTER R501 TO POTCHEFSTROOM ROAD. TURN RIGHT AND CROSS THE RAILWAY LINE THROUGH WELVERDIEN TO R30 ROAD PROCEEDING TO KLERKSKRAAL. AT THE T-JUNCTION, TURN LEFT TO R47 TO VENTERSDORP AND TURN RIGHT TO DE LANGE STREET, PROCEED STRAIGHT INTO VENTERSDORP TAXI RANK OFF LOAD AND LOAD AND RETURN BACK THE SAME ROUTE
- 7.1.1.4. CARLETONVILLE MAIN TAXI RANK (Origin), Mount Frere (Destination) -GPEMM(CALLDTA)0201(10000M31000310124675)FROM CARLETONVILLE TAXI RANK LOAD, TURN RIGHT TO ANNAN ROAD AND PROCEED STRAIGHT INTO R500 PROCEED STRAIGHT AND PASS FOCHVILLE, TURN LEFT TO SEBOKENG ROAD UNTIL T-JUNTION, TURN RIGHT TO VANDEBIJL ROAD PROCEED TO FOUR WAY STOP AND TURN LEFT TO R54, PROCEED PASS VILIERS, TURN RIGHT TO N3, PROCEED PASS WADEN, HARRYSMITH, MOUNTROSE, ESCORT, MOOI RIVER TO HARWICK, TURN LEFT AT T-JUNTION , TURN RIGHT TO R617, PASS BULWER, UNDERBURG, SWARTBERG TO KOKSTAD, PROCEED STRAIGHT TO N2, PASS MOUNT AYLIEFF, NTABANKULU TO MOUNT FRERE TAXI RANK OFF LOAD AND LOAD. RETURN BACK THE SAME ROUTE TO CARLETONVILLE MAIN TAXI RANK.
- 7.1.1.5. CARLETONVILLE MAIN TAXI RANK (Origin), Umzimkhulu Taxi Rank (Destination) -GPWRDM(CALLDTA)0225(10000M20012T10124674)FROM CARLETONVILLE MAIN TAXI RANK LOAD, TURN LEFT INTO BLYVOOR ROAD PROCEED TURN LEFT INTO N12 PROCEED INTO N3 PASS VILLIERS TURN LEFT PASS HARRISMITH PASS VAN REENEN PASS ESCORT PASS MOOI RIVER PASS HOWICK PROCEED TO PIETERMARITZBURG INTO R56 TO UMZIMKHULU DROP OFF AND LOAD. AND BACK WITH R56 PROCEED TO IXOPO ENTER R612 THROUGH NYBROOK ENTER R617 TO BULWER AND BACK THE SAME ROUTE.

7.1.1.6. CARLETONVILLE MAIN TAXI RANK (Origin), Umtata Main Rank (Destination) -

GPWRDM(CALLDTA)0207(10000M30014B10124667)FROM WEDELA MAIN TAXI RANK LOAD, TURN LEFT INTO BLYVOOR ROAD TURN RIGHT INTO N12 HIGH WAY TO POTCHESTROOM TURN LEFT INTO R501 TO VILJOENSKROON TURN RIGHT INTO R59 AND PROCEED TO BOTHAVILLE, TURN RIGHT INTO R30 VIA BOTHAVILLE, ELANDSRIDGE, ODENDAAL, WELKOM, THENUISSEN, BRANDFORT INTO N1 HIGHWAY IN BLOEMFONTEIN TURN LEFT INTO CHURCH STREET, TURN RIGHT INTO N6, PASS REDDERSBURG, SMITHFIELD, ROUXVILLE DROP OFF, ALIWAL NORTH DROP OFF, JAMESTOWN, QUEENSTOWN, TURN LEFT INTO R61, PASS QAMATA, COFINVABA DROP OFF AND LOAD, TSOMO DROP AND LOAD, NGQAMAKWE DROP AND LOAD INTO N2 HIGH WAY THROUGH BUTTERWORTH DROP AND LOAD, IDUTYWA DROP AND LOAD, QUNU TO UMTATA MAIN TAXI RANK

ALTERNATIVELY ALIWAL NORTH TURN LEFT INTO R58 PASS LADY GREY PASS AND DROP OFF AT BARKLEY EAST AND PROCEED TO ELLIOT DROP OFF TURN RIGHT INTO R56 TURN LEFT INTO CALA ROAD TURN LEFT INTO ENGCOBO DRO OFF TURN LEFT INTO R61 THROUGH ENGCOBO PROCEED TO UMTATA MAIN TAXI RANK DROP OFF AND LOAD, RETURN BACK THE SAME ROUTE.

7.1.1.7. CARLETONVILLE MAIN TAXI RANK (Origin), Matatiele Taxi Rank (Destination) -GPWRDM(CALLDTA)0202(10000M30012Z10124664)FROM CARLTONVILLE TAXI RANK LOAD, TURN RIGHT TO ANNAN ROAD AND PROCEED TO R500 PROCEED PASS FOCHVILLE, TURN LEFT TO SEBOKENG ROAD UNTIL T-JUNTION AND TURN RIGHT TO VANDEBIJL ROAD PROCEED TO FOUR WAY STOP AND TURN LEFT TO R54, PROCEED PASS VILIERS, TURN RIGHT TO N3, PROCEED PASS WADEN, HARRYSMITH, MOUNTROSE, ESCORT, MOOI RIVER TO HARWICK, TURN LEFT AT T- JUNTION ,TURN RIGHT TO R617, PASS BULWER, UNDERBURG,SWARTBERG TO KOKSTAD AND TURN RIGHT TO R56 PASS CERDAVIWME TO MATATIELE MAIN TAXI RANK OFF AND LOAD. RETURN THE SAME ROUTE TO CARLETONVILLE MAIN TAXI RANK.

7.1.1.8. CARLETONVILLE MAIN TAXI RANK (Origin), King Williams Town NU (Amahlati Rural) (Destination) -GPWRDM(CALLDTA)0209(10000M3204KM10124666)FROM WEDELA MAIN TAXI RANK LOAD, THROUGH MPONENG MINE TURN LEFT INTO N12 PROCEED TURN RIGHT INTO R500 PASS FOCHVILLE TO PARYS TURN RIGHT INTO BREE STREET INTO R721 VREDEFORD R721 KROONSTAD TURN LEFT INTO N1 PASS VENTERSBURG PASS WINBURG PROCEED TO BLOEMFONTEIN TURN LEFT INTO N6 REDERSBURG TO SMITHFIELD THROUGH ROUXVILLE THROUGH ALIWAL NORTH THROUGH JAMES TOWN THROUGH QUEENSTOWN DROP OFF PROCEED TO CATHCAT TO STURTERUHM AND TURN LEFT INTO R346 PROCEED TO KING WILLIAMS TOWN ENTER KING WILLIAMS TOWN MAIN TAXI RANK DROP OFF AND LOAD,

RETURN BACK THE SAME ROUTE.

- 7.1.1.9. CARLETONVILLE MAIN TAXI RANK (Origin), Butterworth AA (Mnquma Rural) (Destination) -GPWRDM(CALLDTA)0205(10000M3202OR10124665)FROM WEDELA MAIN TAXI RANK LOAD, THROUGH MPONENG MINE TURN LEFT INTO N12 PROCEED TURN RIGHT INTO R500 PASS FOCHVILLE TO PARYS TURN RIGHT INTO BREE STREET INTO R721 VREDEFORD R721 KROONSTAD TURN LEFT INTO N1 PASS VENTERSBURG PASS WINBURG PROCEED TO BLOEMFONTEIN TURN LEFT INTO N6 REDERSBURG TO SMITHFIELD THROUGH ROUXVILLE THROUGH ALIWAL NORTH THROUGH JAMES TOWN THROUGH QUEENSTOWN, TURN RIGHT TO COFIMVABA, PASS TSOMO, MQANDULI, TURN LEFT TO BUTTERWORTH MAIN TAXI RANK OFF LOAD AND LOAD. RETURN BACK SAME ROUTE REVERSED ROUTES THROUGH TOWNS AND CITIES AND ROUTE PER AGREEMENT.
- 7.1.1.1 KHUTSONG MAIN TAXI RANK (Origin), ELANDSRAND GOLD MINE TAXI RANK (Destination) -GPWRDMCALLDTA0223(1001II1001HC00050845)AFROM KHUTSONG TAXI RANK, LOAD, PROCEED STRAIGHT TO FOURWAY AND TURN LEFT INTO WONDERFONTEIN ROAD. AT THE T-JUNCTION, TURN RIGHT TO R500 ROAD, PROCEED OVER THE HIGH-WAY, PROCEED STRAIGHT TO ADA STREET, STRAIGHT TO CARBON STREET. AT THE ROBOT, TURN RIGHT TO ONYX DRIVE AND TURN LEFT INTO REDIUM STREET, AT T-JUNCTION, TURN RIGHT TO KAOLIN STREET, AT THE FOURWAY STOP TURN INTO DOLOMITE. PROCEED STRAIGHT TO T-JUNCTION, TURN RIGHT INTO POTCH & J-BURG ROAD, PROCEED AND TURN LEFT INTO BLYVOOR ROAD, PROCEED TO ELANDSRAND ROAD AND TURN LEFT TO ELANDSRAND GOLD MINE, DROP OFF AND LOAD, AND RETURN BACK SAME ROUTE TO KHUTSONG TAXI RANK.
- 7.1.1.1 CARLETONVILLE MAIN TAXI RANK (Origin), ELANDSRAND MINE TEMPORARY TAXI RANK (Destination) -GPWRDMCALLDTA0222(10000M1001IH00050844)FROM CARLTONVILLE MAIN TAXI RANK, LOAD TURN RIGHT INTO OSMIUM STREET, TURN LEFT INTO RADIUM STREET, TURN RIGHT INTO KAOLIN STREET, ENTER DOLLOMITE STREET, PROCEED UNTIL T-JUNX, TURN RIGHT INTO POSCHEFSTROOM ROAD, PROCEED UNTILL BLYFOR MINE, PROCEED UNTIL ELANDRAND MINE BOOM GATE, PROCEED AND ENTER THE ELANDSRAND MINE TAXI RANK, DROP OFF AND LOAD, AND RETURN BACK THE SAME ROUTE.
- 7.1.1.1 CARLETONVILLE MAIN TAXI RANK (Origin), WESTERN DEEP MINE SHAFT 2,3,9 MINES (Destination) -GPWRDMCALLDTA0203(10000M1001IG00050843)CARLETONVILLE MAIN TAXI RANK, LOAD, TURN LEFT INTO

OSMIUM STREET, TURN RIGHT INTO ANNAN ROAD, PROCEED TO CALTON JONES, OFFLOAD AND LOAD, PROCEED 007, OFFLOAD AND LOAD, PROCEED TO R500 TO LESLEY WILLIAM, OFFLOAD AND PICK UP, TURN RIGHT INTO WESTERN DEPP LEVEL BOOM GATE, PROCEED TO MINE SHAFTS 2,3,9 TAXI RANK, DROP OFF AND LOAD, RETURN THE SAME USING ROUTE

1) AOGPGP0121674 2) CJ TSHABALALA 5505225274086 1	3) 4557 NKOSANA STR, KHUTSONG, CARLTONVILLE, 2499 CARLETONVILLE LOCAL AND LONG DISTANCE TAXI ASSOCIATION
4) not available New OL	5) 1 x 15 (Seating)
6)	Gazette Number: GPGWR279(NEW APPLICATIONS) (02 May 2017)

7.1.) Proposed List of Routes

7.1.1.) Minibus taxi-type service

- 7.1.1.1. CARLETONVILLE MAIN TAXI RANK (Origin), WESTERN DEEP MINE SHAFT 2,3,9 MINES (Destination) -GPWRDMCALLDTA0203(10000M1001IG00050843)CARLETONVILLE MAIN TAXI RANK, LOAD, TURN LEFT INTO OSMIUM STREET, TURN RIGHT INTO ANNAN ROAD, PROCEED TO CALTON JONES, OFFLOAD AND LOAD, PROCEED 007, OFFLOAD AND LOAD,PROCEED TO R500 TO LESLEY WILLIAM, OFFLOAD AND PICK UP, TURN RIGHT INTO WESTERN DEPP LEVEL BOOM GATE, PROCEED TO MINE SHAFTS 2,3,9 TAXI RANK, DROP OFF AND LOAD, RETURN THE SAME USING ROUTE
- 7.1.1.2. CARLETONVILLE MAIN TAXI RANK (Origin), ELANDSRAND MINE TEMPORARY TAXI RANK (Destination) -GPWRDMCALLDTA0222(10000M1001IH00050844)FROM CARLTONVILLE MAIN TAXI RANK, LOAD TURN RIGHT INTO OSMIUM STREET, TURN LEFT INTO RADIUM STREET, TURN RIGHT INTO KAOLIN STREET, ENTER DOLLOMITE STREET, PROCEED UNTIL T-JUNX, TURN RIGHT INTO POSCHEFSTROOM ROAD, PROCEED UNTILL BLYFOR MINE, PROCEED UNTIL ELANDRAND MINE BOOM GATE, PROCEED AND ENTER THE ELANDSRAND MINE TAXI RANK, DROP OFF AND LOAD, AND RETURN BACK THE SAME ROUTE.
- 7.1.1.3. KHUTSONG MAIN TAXI RANK (Origin), ELANDSRAND GOLD MINE TAXI RANK (Destination) -GPWRDMCALLDTA0223(1001II1001HC00050845)AFROM KHUTSONG TAXI RANK, LOAD, PROCEED STRAIGHT TO FOURWAY AND TURN LEFT INTO WONDERFONTEIN ROAD. AT THE T-JUNCTION, TURN RIGHT TO R500 ROAD, PROCEED OVER THE HIGH-WAY, PROCEED STRAIGHT TO ADA STREET, STRAIGHT TO CARBON STREET. AT THE ROBOT, TURN RIGHT TO ONYX DRIVE AND TURN LEFT INTO REDIUM STREET, AT T-JUNCTION, TURN RIGHT TO KAOLIN STREET, AT THE FOURWAY STOP TURN INTO DOLOMITE. PROCEED STRAIGHT TO T-JUNCTION, TURN RIGHT INTO POTCH & J-BURG ROAD, PROCEED AND TURN LEFT INTO BLYVOOR ROAD, PROCEED TO ELANDSRAND ROAD AND TURN LEFT TO ELANDSRAND GOLD MINE, DROP OFF AND LOAD, AND RETURN BACK SAME ROUTE TO KHUTSONG TAXI RANK.
- 7.1.1.4. CARLETONVILLE MAIN TAXI RANK (Origin), Matatiele Taxi Rank (Destination) -GPWRDM(CALLDTA)0202(10000M30012Z10124664)FROM CARLTONVILLE TAXI RANK LOAD,TURN RIGHT TO ANNAN ROAD AND PROCEED TO R500 PROCEED PASS FOCHVILLE, TURN LEFT TO SEBOKENG ROAD UNTIL T-JUNTION AND TURN RIGHT TO VANDEBIJL ROAD PROCEED TO FOUR WAY STOP AND TURN LEFT TO R54, PROCEED PASS VILIERS, TURN RIGHT TO N3, PROCEED PASS WADEN, HARRYSMITH, MOUNTROSE, ESCORT, MOOI RIVER TO HARWICK, TURN LEFT AT T- JUNTION ,TURN RIGHT TO R617, PASS BULWER, UNDERBURG,SWARTBERG TO KOKSTAD AND TURN RIGHT TO R56 PASS CERDAVIWME TO MATATIELE MAIN TAXI RANK OFF AND LOAD. RETURN THE SAME ROUTE TO CARLETONVILLE MAIN TAXI RANK.
- 7.1.1.5. CARLETONVILLE MAIN TAXI RANK (Origin), Butterworth AA (Mnquma Rural) (Destination) -GPWRDM(CALLDTA)0205(10000M3202OR10124665)FROM WEDELA MAIN TAXI RANK LOAD, THROUGH MPONENG MINE TURN LEFT INTO N12 PROCEED TURN RIGHT INTO R500 PASS FOCHVILLE TO PARYS TURN RIGHT INTO BREE STREET INTO R721 VREDEFORD R721 KROONSTAD TURN LEFT INTO N1 PASS VENTERSBURG PASS WINBURG PROCEED TO BLOEMFONTEIN TURN LEFT INTO N6 REDERSBURG TO SMITHFIELD THROUGH ROUXVILLE THROUGH ALIWAL NORTH THROUGH JAMES TOWN THROUGH QUEENSTOWN, TURN RIGHT TO COFIMVABA, PASS TSOMO, MQANDULI, TURN LEFT TO BUTTERWORTH MAIN TAXI RANK OFF LOAD AND LOAD. RETURN BACK SAME ROUTE REVERSED ROUTES THROUGH TOWNS AND CITIES AND ROUTE PER AGREEMENT.
- 7.1.1.6. CARLETONVILLE MAIN TAXI RANK (Origin), King Williams Town NU (Amahlati Rural) (Destination) -GPWRDM(CALLDTA)0209(10000M3204KM10124666)FROM WEDELA MAIN TAXI RANK LOAD, THROUGH MPONENG MINE TURN LEFT INTO N12 PROCEED TURN RIGHT INTO R500 PASS FOCHVILLE TO PARYS TURN RIGHT INTO BREE STREET INTO R721 VREDEFORD R721 KROONSTAD TURN LEFT INTO N1 PASS

VENTERSBURG PASS WINBURG PROCEED TO BLOEMFONTEIN TURN LEFT INTO N6 REDERSBURG TO SMITHFIELD THROUGH ROUXVILLE THROUGH ALIWAL NORTH THROUGH JAMES TOWN THROUGH QUEENSTOWN DROP OFF PROCEED TO CATHCAT TO STURTERUHM AND TURN LEFT INTO R346 PROCEED TO KING WILLIAMS TOWN ENTER KING WILLIAMS TOWN MAIN TAXI RANK DROP OFF AND LOAD,

RETURN BACK THE SAME ROUTE.

7.1.1.7. CARLETONVILLE MAIN TAXI RANK (Origin), Umtata Main Rank (Destination) -

GPWRDM(CALLDTA)0207(10000M30014B10124667)FROM WEDELA MAIN TAXI RANK LOAD, TURN LEFT INTO BLYVOOR ROAD TURN RIGHT INTO N12 HIGH WAY TO POTCHESTROOM TURN LEFT INTO R501 TO VILJOENSKROON TURN RIGHT INTO R59 AND PROCEED TO BOTHAVILLE, TURN RIGHT INTO R30 VIA BOTHAVILLE, ELANDSRIDGE, ODENDAAL, WELKOM, THENUISSEN, BRANDFORT INTO N1 HIGHWAY IN BLOEMFONTEIN TURN LEFT INTO CHURCH STREET, TURN RIGHT INTO N6, PASS REDDERSBURG, SMITHFIELD, ROUXVILLE DROP OFF, ALIWAL NORTH DROP OFF, JAMESTOWN, QUEENSTOWN, TURN LEFT INTO R61, PASS QAMATA, COFIMVABA DROP OFF AND LOAD, TSOMO DROP AND LOAD, NGQAMAKWE DROP AND LOAD INTO N2 HIGH WAY THROUGH BUTTERWORTH DROP AND LOAD, IDUTYWA DROP AND LOAD, QUNU TO UMTATA MAIN TAXI RANK

ALTERNATIVELY ALIWAL NORTH TURN LEFT INTO R58 PASS LADY GREY PASS AND DROP OFF AT BARKLEY EAST AND PROCEED TO ELLIOT DROP OFF TURN RIGHT INTO R56 TURN LEFT INTO CALA ROAD TURN LEFT INTO ENGCOBO DRO OFF TURN LEFT INTO R61 THROUGH ENGCOBO PROCEED TO UMTATA MAIN TAXI RANK DROP OFF AND LOAD, RETURN BACK THE SAME ROUTE.

7.1.1.8. CARLETONVILLE MAIN TAXI RANK (Origin), Ventersdorp Main Rank (Destination) -GPWRDM(CALLDTA)0212(10000M60011M10124668)FROM CARLTONVILLE TAXI RANK LOAD, PROCEED STRAIGHT TO ONYX DRIVE, TURN LEFT TO ANNAN ROAD AND ENTER R501 TO POTCHEFSTROOM ROAD. TURN RIGHT AND CROSS THE RAILWAY LINE THROUGH WELVERDIEN TO R30 ROAD PROCEEDING TO KLERKSKRAAL. AT THE T-JUNCTION, TURN LEFT TO R47 TO VENTERSDORP AND TURN RIGHT TO DE LANGE STREET, PROCEED STRAIGHT INTO VENTERSDORP TAXI RANK OFF LOAD AND LOAD AND RETURN BACK THE SAME ROUTE

- 7.1.1.9. CARLETONVILLE MAIN TAXI RANK (Origin), Umzimkhulu Taxi Rank (Destination) -GPWRDM(CALLDTA)0225(10000M20012T10124674)FROM CARLETONVILLE MAIN TAXI RANK LOAD, TURN LEFT INTO BLYVOOR ROAD PROCEED TURN LEFT INTO N12 PROCEED INTO N3 PASS VILLIERS TURN LEFT PASS HARRISMITH PASS VAN REENEN PASS ESCORT PASS MOOI RIVER PASS HOWICK PROCEED TO PIETERMARITZBURG INTO R56 TO UMZIMKHULU DROP OFF AND LOAD. AND BACK WITH R56 PROCEED TO IXOPO ENTER R612 THROUGH NYBROOK ENTER R617 TO BULWER AND BACK THE SAME ROUTE.
- 7.1.1.1 CARLETONVILLE MAIN TAXI RANK (Origin), Mount Frere (Destination) -GPEMM(CALLDTA)0201(10000M3100O310124675)FROM CARLETONVILLE TAXI RANK LOAD, TURN RIGHT TO ANNAN ROAD AND PROCEED STRAIGHT INTO R500 PROCEED STRAIGHT AND PASS FOCHVILLE, TURN LEFT TO SEBOKENG ROAD UNTIL T-JUNTION, TURN RIGHT TO VANDEBIJL ROAD PROCEED TO FOUR WAY STOP AND TURN LEFT TO R54, PROCEED PASS VILIERS, TURN RIGHT TO N3, PROCEED PASS WADEN, HARRYSMITH, MOUNTROSE, ESCORT, MOOI RIVER TO HARWICK, TURN LEFT AT T-JUNTION , TURN RIGHT TO R617, PASS BULWER, UNDERBURG, SWARTBERG TO KOKSTAD, PROCEED STRAIGHT TO N2, PASS MOUNT AYLIEFF, NTABANKULU TO MOUNT FRERE TAXI RANK OFF LOAD AND LOAD. RETURN BACK THE SAME ROUTE TO CARLETONVILLE MAIN TAXI RANK.
- 7.1.1.1 CARLETONVILLE MAIN TAXI RANK (Origin), Lusikisiki Taxi Rank (Destination) -GPWRDM(CALLDTA)0206(10000M3001EN10124676)FROM CARLTONVILLE TAXI RANK LOAD, TURN RIGHT TO ANNAN ROAD AND PROCEED TO R500 PROCEED PASS FOCHVILLE, TURN LEFT TO SEBOKENG ROAD UNTIL T-JUNTION AND TURN RIGHT TO VANDEBIJL ROAD PROCEED TO FOUR WAY STOP AND TURN LEFT TO R54, PROCEED PASS VILIERS, TURN RIGHT TO N3, PROCEED PASS WADEN, HARRYSMITH, MOUNTROSE, ESCORT, MOOI RIVER TO HARWICK, TO PETERMARITZBURG, PROCEED TO SISULU STREET, TURN RIGHT TO R56 PASS RICHMOND, IXOPO, UMZIMKHULU, KORKSTAD PROCEED TO N2 AND TURN LEFT TO MAKUSHINI PROCEED INTO R61 TO BIZANA PASS FLAGSTAFF, PROCEED TO LUSIKISIKI OFF LOAD AND LOAD RANK. RETURN BACK THE SAME ROUTE.
- 7.1.1.1 CARLETONVILLE MAIN TAXI RANK (Origin), Maseru Bridge Taxi Rank(Ladybrand) (Destination) -GPWRDM(CALLDTA)0208(10000M7000VD10124784)FROM CARLETONVILLE MAIN TAXI RANK LOAD, TURN RIGHT INTO OXYN DRIVE, TURN RIGHT INTO ANNAN STREET, PROCEED AND JOIN R500, PROCEED STRAIGHT AND TURN LEFT INTO R50, PROCEED STRAIGHT AND TURN RIGHT INTO R553 PROCEED AND TURN LEFT INTO R57 TO HEILBRON, TURN LEFT INTO LANGMARK STREET, PROCEED STRAIGHT AND JOIN R57, TURN RIGHT INTO R707, PROCEED AND PASS LENDELY, ARLINGTON, PROCEED AND TURN RIGHT INTO N5, PASS THROUGH SENEKAL AND DROP OFF, PROCEED AND TURN LEFT INTO R707, PROCEED TO MAQUARD, PROCEED AND TURN LEFT INTO R708 TO CLOCOLAN, TURN RIGHT INTO R26, PROCEED TO LADYBRAND, TURN LEFT INTO N8 PROCEED STRAIGHT INTO MASERU BORDER POST TAXI RANK DROP OFF AND LOAD.

RETURN BACK SAME ROUTE TO CARLETONVILLE

MAIN TAXI RANK.

1) AOGPGP0121678 2) RM MABIYE 5801020557084 3	3) 7344 REST IN OPESCE SECTION, KHUTSONG, WESTRAND, 2499 CARLETONVILLE LOCAL AND LONG DISTANCE TAXI ASSOCIATION
4) not available New OL6)	5) 1 x 15 (Seating) Gazette Number: GPGWR279(NEW APPLICATIONS) (02 May 2017)

7.1.) Proposed List of Routes

7.1.1.) Minibus taxi-type service

7.1.1.1. CARLETONVILLE MAIN TAXI RANK (Origin), Maseru Bridge Taxi Rank(Ladybrand) (Destination) -GPWRDM(CALLDTA)0208(10000M7000VD10124784)FROM CARLETONVILLE MAIN TAXI RANK LOAD, TURN RIGHT INTO OXYN DRIVE, TURN RIGHT INTO ANNAN STREET, PROCEED AND JOIN R500, PROCEED STRAIGHT AND TURN LEFT INTO R50, PROCEED STRAIGHT AND TURN RIGHT INTO R553 PROCEED AND TURN LEFT INTO R57 TO HEILBRON, TURN LEFT INTO LANGMARK STREET, PROCEED AND TURN RIGHT AND JOIN R57, TURN RIGHT INTO R707, PROCEED AND PASS LENDELY, ARLINGTON, PROCEED AND TURN RIGHT INTO N5, PASS THROUGH SENEKAL AND DROP OFF, PROCEED AND TURN LEFT INTO R707, PROCEED TO MAQUARD, PROCEED AND TURN LEFT INTO R708 TO CLOCOLAN, TURN RIGHT INTO R26, PROCEED TO LADYBRAND, TURN LEFT INTO N8 PROCEED STRAIGHT INTO MASERU BORDER POST TAXI RANK DROP OFF AND LOAD.

RETURN BACK SAME ROUTE TO CARLETONVILLE

MAIN TAXI RANK.

- 7.1.1.2. CARLETONVILLE MAIN TAXI RANK (Origin), Mount Frere (Destination) -GPEMM(CALLDTA)0201(10000M31000310124675)FROM CARLETONVILLE TAXI RANK LOAD, TURN RIGHT TO ANNAN ROAD AND PROCEED STRAIGHT INTO R500 PROCEED STRAIGHT AND PASS FOCHVILLE, TURN LEFT TO SEBOKENG ROAD UNTIL T-JUNTION, TURN RIGHT TO VANDEBIJL ROAD PROCEED TO FOUR WAY STOP AND TURN LEFT TO R54, PROCEED PASS VILIERS, TURN RIGHT TO N3, PROCEED PASS WADEN, HARRYSMITH, MOUNTROSE, ESCORT, MOOI RIVER TO HARWICK, TURN LEFT AT T-JUNTION , TURN RIGHT TO R617, PASS BULWER, UNDERBURG, SWARTBERG TO KOKSTAD, PROCEED STRAIGHT TO N2, PASS MOUNT AYLIEFF, NTABANKULU TO MOUNT FRERE TAXI RANK OFF LOAD AND LOAD. RETURN BACK THE SAME ROUTE TO CARLETONVILLE MAIN TAXI RANK.
- 7.1.1.3. CARLETONVILLE MAIN TAXI RANK (Origin), Lusikisiki Taxi Rank (Destination) -GPWRDM(CALLDTA)0206(10000M3001EN10124676)FROM CARLTONVILLE TAXI RANK LOAD, TURN RIGHT TO ANNAN ROAD AND PROCEED TO R500 PROCEED PASS FOCHVILLE, TURN LEFT TO SEBOKENG ROAD UNTIL T-JUNTION AND TURN RIGHT TO VANDEBIJL ROAD PROCEED TO FOUR WAY STOP AND TURN LEFT TO R54, PROCEED PASS VILIERS, TURN RIGHT TO N3, PROCEED PASS WADEN, HARRYSMITH, MOUNTROSE, ESCORT,MOOI RIVER TO HARWICK, TO PETERMARITZBURG, PROCEED TO SISULU STREET, TURN RIGHT TO R56 PASS RICHMOND, IXOPO, UMZIMKHULU, KORKSTAD PROCEED TO N2 AND TURN LEFT TO MAKUSHINI PROCEED INTO R61 TO BIZANA PASS FLAGSTAFF, PROCEED TO LUSIKISIKI OFF LOAD AND LOAD RANK. RETURN BACK THE SAME ROUTE.
- 7.1.1.4. CARLETONVILLE MAIN TAXI RANK (Origin), Ventersdorp Main Rank (Destination) -GPWRDM(CALLDTA)0212(10000M60011M10124668)FROM CARLTONVILLE TAXI RANK LOAD, PROCEED STRAIGHT TO ONYX DRIVE, TURN LEFT TO ANNAN ROAD AND ENTER R501 TO POTCHEFSTROOM ROAD. TURN RIGHT AND CROSS THE RAILWAY LINE THROUGH WELVERDIEN TO R30 ROAD PROCEEDING TO KLERKSKRAAL. AT THE T-JUNCTION, TURN LEFT TO R47 TO VENTERSDORP AND TURN RIGHT TO DE LANGE STREET, PROCEED STRAIGHT INTO VENTERSDORP TAXI RANK OFF LOAD AND LOAD AND RETURN BACK THE SAME ROUTE
- 7.1.1.5. CARLETONVILLE MAIN TAXI RANK (Origin), Umzimkhulu Taxi Rank (Destination) -GPWRDM(CALLDTA)0225(10000M20012T10124674)FROM CARLETONVILLE MAIN TAXI RANK LOAD, TURN LEFT INTO BLYVOOR ROAD PROCEED TURN LEFT INTO N12 PROCEED INTO N3 PASS VILLIERS TURN LEFT PASS HARRISMITH PASS VAN REENEN PASS ESCORT PASS MOOI RIVER PASS HOWICK PROCEED TO PIETERMARITZBURG INTO R56 TO UMZIMKHULU DROP OFF AND LOAD. AND BACK WITH R56 PROCEED TO IXOPO ENTER R612 THROUGH NYBROOK ENTER R617 TO BULWER AND BACK THE SAME ROUTE.
- 7.1.1.6. CARLETONVILLE MAIN TAXI RANK (Origin), King Williams Town NU (Amahlati Rural) (Destination) -GPWRDM(CALLDTA)0209(10000M3204KM10124666)FROM WEDELA MAIN TAXI RANK LOAD, THROUGH MPONENG MINE TURN LEFT INTO N12 PROCEED TURN RIGHT INTO R500 PASS FOCHVILLE TO PARYS TURN RIGHT INTO BREE STREET INTO R721 VREDEFORD R721 KROONSTAD TURN LEFT INTO N1 PASS VENTERSBURG PASS WINBURG PROCEED TO BLOEMFONTEIN TURN LEFT INTO N6 REDERSBURG TO SMITHFIELD THROUGH ROUXVILLE THROUGH ALIWAL NORTH THROUGH JAMES TOWN THROUGH

QUEENSTOWN DROP OFF PROCEED TO CATHCAT TO STURTERUHM AND TURN LEFT INTO R346 PROCEED TO KING WILLIAMS TOWN ENTER KING WILLIAMS TOWN MAIN TAXI RANK DROP OFF AND LOAD,

RETURN BACK THE SAME ROUTE.

7.1.1.7. CARLETONVILLE MAIN TAXI RANK (Origin), Umtata Main Rank (Destination) -GPWRDM(CALLDTA)0207(10000M30014B10124667)FROM WEDELA MAIN TAXI RANK LOAD,TURN LEFT INTO BLYVOOR ROAD TURN RIGHT INTO N12 HIGH WAY TO POTCHESTROOM TURN LEFT INTO R501 TO VILJOENSKROON TURN RIGHT INTO R59 AND PROCEED TO BOTHAVILLE,TURN RIGHT INTO R30 VIA BOTHAVILLE,ELANDSRIDGE,ODENDAAL,WELKOM,THENUISSEN,BRANDFORT INTO N1 HIGHWAY IN BLOEMFONTEIN TURN LEFT INTO CHURCH STREET, TURN RIGHT INTO N6, PASS REDDERSBURG, SMITHFIELD, ROUXVILLE DROP OFF, ALIWAL NORTH DROP OFF,JAMESTOWN,QUEENSTOWN, TURN LEFT INTO R61,PASS QAMATA,COFIMVABA DROP OFF AND LOAD, TSOMO DROP AND LOAD, NGQAMAKWE DROP AND LOAD INTO N2 HIGH WAY THROUGH BUTTERWORTH DROP AND LOAD, IDUTYWA DROP AND LOAD, QUNU TO UMTATA MAIN TAXI RANK

ALTERNATIVELY ALIWAL NORTH TURN LEFT INTO R58 PASS LADY GREY PASS AND DROP OFF AT BARKLEY EAST AND PROCEED TO ELLIOT DROP OFF TURN RIGHT INTO R56 TURN LEFT INTO CALA ROAD TURN LEFT INTO ENGCOBO DRO OFF TURN LEFT INTO R61 THROUGH ENGCOBO PROCEED TO UMTATA MAIN TAXI RANK DROP OFF AND LOAD, RETURN BACK THE SAME ROUTE.

7.1.1.8. CARLETONVILLE MAIN TAXI RANK (Origin), Matatiele Taxi Rank (Destination) -GPWRDM(CALLDTA)0202(10000M30012Z10124664)FROM CARLTONVILLE TAXI RANK LOAD,TURN RIGHT TO ANNAN ROAD AND PROCEED TO R500 PROCEED PASS FOCHVILLE, TURN LEFT TO SEBOKENG ROAD UNTIL T-JUNTION AND TURN RIGHT TO VANDEBIJL ROAD PROCEED TO FOUR WAY STOP AND TURN LEFT TO R54, PROCEED PASS VILIERS, TURN RIGHT TO N3, PROCEED PASS WADEN, HARRYSMITH, MOUNTROSE, ESCORT, MOOI RIVER TO HARWICK, TURN LEFT AT T- JUNTION ,TURN RIGHT TO R617, PASS BULWER, UNDERBURG,SWARTBERG TO KOKSTAD AND TURN RIGHT TO R56 PASS CERDAVIWME TO MATATIELE MAIN TAXI RANK OFF AND LOAD. RETURN THE SAME ROUTE TO CARLETONVILLE MAIN TAXI RANK.

- 7.1.1.9. CARLETONVILLE MAIN TAXI RANK (Origin), Butterworth AA (Mnquma Rural) (Destination) -GPWRDM(CALLDTA)0205(10000M3202OR10124665)FROM WEDELA MAIN TAXI RANK LOAD, THROUGH MPONENG MINE TURN LEFT INTO N12 PROCEED TURN RIGHT INTO R500 PASS FOCHVILLE TO PARYS TURN RIGHT INTO BREE STREET INTO R721 VREDEFORD R721 KROONSTAD TURN LEFT INTO N1 PASS VENTERSBURG PASS WINBURG PROCEED TO BLOEMFONTEIN TURN LEFT INTO N6 REDERSBURG TO SMITHFIELD THROUGH ROUXVILLE THROUGH ALIWAL NORTH THROUGH JAMES TOWN THROUGH QUEENSTOWN, TURN RIGHT TO COFIMVABA, PASS TSOMO, MQANDULI, TURN LEFT TO BUTTERWORTH MAIN TAXI RANK OFF LOAD AND LOAD. RETURN BACK SAME ROUTE REVERSED ROUTES THROUGH TOWNS AND CITIES AND ROUTE PER AGREEMENT.
- 7.1.1.1 CARLETONVILLE MAIN TAXI RANK (Origin), ELANDSRAND MINE TEMPORARY TAXI RANK (Destination) -GPWRDMCALLDTA0222(10000M1001IH00050844)FROM CARLTONVILLE MAIN TAXI RANK, LOAD TURN RIGHT INTO OSMIUM STREET, TURN LEFT INTO RADIUM STREET, TURN RIGHT INTO KAOLIN STREET, ENTER DOLLOMITE STREET, PROCEED UNTIL T-JUNX, TURN RIGHT INTO POSCHEFSTROOM ROAD, PROCEED UNTILL BLYFOR MINE, PROCEED UNTIL ELANDRAND MINE BOOM GATE, PROCEED AND ENTER THE ELANDSRAND MINE TAXI RANK, DROP OFF AND LOAD, AND RETURN BACK THE SAME ROUTE.
- 7.1.1.1 KHUTSONG MAIN TAXI RANK (Origin), ELANDSRAND GOLD MINE TAXI RANK (Destination) -GPWRDMCALLDTA0223(1001II1001HC00050845)AFROM KHUTSONG TAXI RANK, LOAD, PROCEED STRAIGHT TO FOURWAY AND TURN LEFT INTO WONDERFONTEIN ROAD. AT THE T-JUNCTION, TURN RIGHT TO R500 ROAD, PROCEED OVER THE HIGH-WAY, PROCEED STRAIGHT TO ADA STREET, STRAIGHT TO CARBON STREET. AT THE ROBOT, TURN RIGHT TO ONYX DRIVE AND TURN LEFT INTO REDIUM STREET, AT T-JUNCTION, TURN RIGHT TO KAOLIN STREET, AT THE FOURWAY STOP TURN INTO DOLOMITE. PROCEED STRAIGHT TO T-JUNCTION, TURN RIGHT INTO POTCH & J-BURG ROAD, PROCEED AND TURN LEFT INTO BLYVOOR ROAD, PROCEED TO ELANDSRAND ROAD AND TURN LEFT TO ELANDSRAND GOLD MINE, DROP OFF AND LOAD, AND RETURN BACK SAME ROUTE TO KHUTSONG TAXI RANK.
- 7.1.1.1 CARLETONVILLE MAIN TAXI RANK (Origin), WESTERN DEEP MINE SHAFT 2,3,9 MINES (Destination) -GPWRDMCALLDTA0203(10000M1001IG00050843)CARLETONVILLE MAIN TAXI RANK, LOAD, TURN LEFT INTO OSMIUM STREET, TURN RIGHT INTO ANNAN ROAD, PROCEED TO CALTON JONES, OFFLOAD AND LOAD, PROCEED 007, OFFLOAD AND LOAD,PROCEED TO R500 TO LESLEY WILLIAM, OFFLOAD AND PICK UP, TURN RIGHT INTO WESTERN DEPP LEVEL BOOM GATE, PROCEED TO MINE SHAFTS 2,3,9 TAXI RANK, DROP OFF AND LOAD, RETURN THE SAME USING ROUTE

1) AOGPGP0121679 2) EH TSHEHLA 6405075813084 6	 1568 NINETEENGIRLS STREET, SWANEVILLE, KRUDERSDORP, 1739 Lusaka United Taxi Association
4) not available New OL	5) 1 x 15 (Seating)
6)	Gazette Number: GPGWR279(NEW APPLICATIONS) (02 May 2017)
7.1.) Proposed List of Routes7.1.1.) Minibus taxi-type service	

7.1.1.1. SWANNEVILLE MAIN TAXI RANK (LUSAKA) (Origin), KAGISO MAIN TAXI RANK (SONOP GARAGE) (Destination) -GPWRDMLUTA1204(1001HF1001F900050511)FROM SWANNEVILLE(LUSAKA) MAIN TAXI RANK, LOAD, TURN RIGHT INTO SAN PIPER ROAD, PROCEED INTO KAGISO AVENUE, PROCEED AND PASS KAGISO EXTENSION 12, EXTENSION 14 AND EXTENSION 9, PROCEED INTO KAGISO AVENUE, PROCEED AND TURN AROUND AT NEW SHOP SUPERMARKET, PROCEED TO KAGISO AVENUE, TURN LEFT INTO KAGISO (SONOP GARAGE) MAIN TAXI RANK, DROP OFF AND LOAD. RETURN ROUTE AS FOLLOWS:

TURN RIGHT INTO KAGISO AVENUE, PROCEED TO EXTENSION 9,14,12; PROCEED TO SAN PIPER STREET, TURN LEFT INTO SWANNEVILLE (LUSAKA) MAIN TAXI RANK

ON RETURN TRIPS THEY PICK UP PASSENGERS FROM KAGISO MALL AND BEYOND.

- 7.1.1.2. SWANNEVILLE MAIN TAXI RANK (LUSAKA) (Origin), WESTGATE COMPLEX MAIN TAXI RANK (Destination) -GPWRDMLUTA1206(1001HF1001HH00050513)FROM SWANNEVILLE (LUSAKA) MAIN TAXI RANK, LOAD, TURN RIGHT INTO SAN PIPER ROAD, PROCEED INTO KAGISO AVENUE, PROCEED AND PASS KAGISO EXTENSION 12, TURN RIGHT INTO GEBA STREET, TURN RIGHT TO MAIN REEF ROAD, TURN LEFT INTO ADCOCK STREET, PROCEED TO CHAMDOR, TURN RIGHT INTO MAIN ROAD, PROCEED TO WITPOORTJIE, OFFLOAD; PROCEED INTO MAIN ROAD TO HORIZON STATION, OFFLOAD; PROCEED ON MAIN ROAD, PROCEED TO WILGESPRUIT DRIVE, DROP OFF, PROCEED TO BONNE-DOONE DRIVE, DROP OFF AND PROCEED INTO WESTGATE SHOPPING COMPLEX MAIN TAXI RANK, DROP OFF AND LOAD RETURN ROUTE: SAME ROUTE BACK TO SWANNEVILLE (LUSAKA) MAIN TAXI RANK
- 7.1.1.3. SWANNEVILLE MAIN TAXI RANK (LUSAKA) (Origin), CHAMDOR TEMPORARY ALLOCATED TAXI RANK (@ JACKOB STREET) (Destination) - GPWRDMLUTA1202(1001HF1001HG00050509)FROM SWANNEVILLE MAIN TAXI RANK, LOAD TURN RIGHT INTO SAN PIPER STREET, PROCEED TO KAGISO EXT 12, DROP OFF, TURN RIGHT INTO GEBA STREET, PROCEED TO KAGISO EXTENSION 6, DROP OFF, PROCEED TO KAGISO EAST PARK, DROP OFF, PROCEED TO KAGISO TSAKANI, DROP OFF, TURN LEFT INTO JACOB STREET, TURN RIGHT INTO CHAMDOR (TEMPORARY ALLOCATED TAXI RANK) AT JACOB STREET, DROP OFF AND LOAD.BACK THE SAME ROUTE TO SWANNEVILLE MAIN TAXI RANK
- 7.1.1.4. SWANNEVILLE MAIN TAXI RANK (LUSAKA) (Origin), KRUGERSDORP MAIN TAXI RANK (Pretoria Street) (Destination) - GPWRDMLUTA1201(1001HF1000CD00050510)FROM SWANNEVILLE(LUSAKA) MAIN TAXI RANK, LOAD, TURN RIGHT INTO SAN PIPER ROAD, PROCEED INTO KAGISO AVENUE, PROCEED AND PASS KAGISO EXT12, EXT14, AND EXT 9, TURN LEFT INTO OLD RANDFONTEIN ROAD, PASS KAGISO EXTENSION 6, TURN RIGHT INTO K13, PASS KAGISO EXTENSION 8, PROCEED TO PERDEKRAAL ROAD, TURN LEFT INTO COMMISSIONER STREET, DROP OFF AT BUS STOP OPPOSITE FIRE STATION IN KRUGERDORP, PROCEED INTO COMMISSIONER STREET, DROP OFF AT ACKERMANS STORE DROP OFF POINT, PROCEED INTO COMMISSIONER STREET, TURN RIGHT INTO FOUNTAIN STREET, DROP OFF AT DROP OFF POINT NEXT TO TRAFFIC DEPARTMENT, PROCEED INTO FOUNTAIN STREET, TURN RIGHT INTO PRETORIA STREET INTO KRUGERSDORP PRETORIA STREET MAIN TAXI RANK, DROP OFF; PROCEED INTO PRETORIA STREET, TURN LEFT INTO MARKET STREET, TURN LEFT INTO R28, TURN LEFT INTO KEYWEST SHOPPING MALL, DROP OFF.

RETURN TRIP TO THE KRUGERSDORP PRETORIA STREET MAIN TAXI RANK FROM KEY-WEST MALL TURN RIGHT INTO R28, TURN RIGHT INTO MARKET STREET, TURN RIGHT INTO PRETORIA STREET INTO KRUGERSDORP PRETORIA STREET MAIN TAXI RANK

RETURN TRIP TO SWANNEVILLE LUSAKA MAIN TAXI RANK: LOAD, TURN LEFT INTO PRETORIA STREET, PROCEED INTO FOUNTAIN STREET, TURN LEFT INTO COMMISSIONER STREET, TURN RIGHT INTO PERDEKRAAL STREET, PROCEED INTO K13, PASS KAGISO EXTENSION 8, TURN LEFT INTO OLD RANDFONTEIN ROAD, TURN RIGHT INTO KAGISO AVENUE, DROP OFF AT EXTENSION 9, 14, 12; PROCEED AND TURN LEFT INTO SAN PIPER STREET, TURN LEFT INTO SWANNEVILLE (LUSAKA) MAIN TAXI RANK.

7.1.1.5. SWANNEVILLE MAIN TAXI RANK (LUSAKA) (Origin), LUIPAARDSVLEI STATION MAIN TAXI RANK (Destination) -GPWRDMLUTA1205(1001HF1000CV00050486)FROM SWANNEVILLE (LUSAKA) MAIN TAXI RANK, LOAD, TURN RIGHT INTO SAN PIPER ROAD, PROCEED INTO KAGISO AVENUE, PROCEED AND PASS KAGISO EXTENSION 12, TURN RIGHT INTO GEBA STREET, PROCEED TO CHAMDOR AND TURN RIGHT INTO FRANSEN STREET, TURN RIGHT INTO MACLEAN STREET, TURN LEFT INTO ADCOCK ROAD, TURN LEFT INTO BARRAT ROAD,

TURN LEFT AGAIN INTO LUIPARRDSVLEI STATION MAIN TAXI RANK, DROP OFF AND LOAD.RETURN ROUTE: SAME ROUTE BACK TO SWANNEVILLE (LUSAKA) MAIN TAXI RANK

7.1.1.6. SWANNEVILLE MAIN TAXI RANK (LUSAKA) (Origin), LERATONG HOSPITAL MAIN TAXI RANK (Destination) -GPWRDMLUTA1203(1001HF1001FB00050487)FROM SWANNEVILLE (LUSAKA) MAIN TAXI RANK, LOAD, TURN RIGHT INTO SAN PIPER STREET, PROCEED TO KAGISO EXT 12, DROP OFF, TURN RIGHT INTO GEBA STREET, PROCEED AND TURN RIGHT INTO MAIN REEF ROAD, TURN LEFT INTO ADCOCK ROAD AND TURN LEFT INTO LERATONG HOSPITAL MAIN TAXI RANK, DROP OFF AND LOAD AND BACK THE SAME ROUTE TO SWANNEVILLE (LUSAKA) MAIN TAXI RANK. ON RETURN TRIP THE DROP POINTS ARE PICK UP POINTS.

1) AOGPGP012167 9	'9 2) EH TSHEHLA 6405075813084	 1568 NINETEENGIRLS STREET, SWANEVILLE, KRUDERSDORP, 1739 Lusaka United Taxi Association 	ı
4) not available	New OL	5) 1 x 15 (Seating)	
6)		Gazette Number: GPGWR279(NEW APPLICATIONS) (02 May 2017)	

7.1.) Proposed List of Routes

7.1.1.) Minibus taxi-type service

- 7.1.1.1. SWANNEVILLE MAIN TAXI RANK (LUSAKA) (Origin), LERATONG HOSPITAL MAIN TAXI RANK (Destination) -GPWRDMLUTA1203(1001HF1001FB00050487)FROM SWANNEVILLE (LUSAKA) MAIN TAXI RANK, LOAD, TURN RIGHT INTO SAN PIPER STREET, PROCEED TO KAGISO EXT 12, DROP OFF, TURN RIGHT INTO GEBA STREET, PROCEED AND TURN RIGHT INTO MAIN REEF ROAD, TURN LEFT INTO ADCOCK ROAD AND TURN LEFT INTO LERATONG HOSPITAL MAIN TAXI RANK, DROP OFF AND LOAD AND BACK THE SAME ROUTE TO SWANNEVILLE (LUSAKA) MAIN TAXI RANK. ON RETURN TRIP THE DROP POINTS ARE PICK UP POINTS.
- 7.1.1.2. SWANNEVILLE MAIN TAXI RANK (LUSAKA) (Origin), CHAMDOR TEMPORARY ALLOCATED TAXI RANK (@ JACKOB STREET) (Destination) - GPWRDMLUTA1202(1001HF1001HG00050509)FROM SWANNEVILLE MAIN TAXI RANK, LOAD TURN RIGHT INTO SAN PIPER STREET, PROCEED TO KAGISO EXT 12, DROP OFF, TURN RIGHT INTO GEBA STREET, PROCEED TO KAGISO EXTENSION 6, DROP OFF, PROCEED TO KAGISO EAST PARK, DROP OFF, PROCEED TO KAGISO TSAKANI, DROP OFF, TURN LEFT INTO JACOB STREET, TURN RIGHT INTO CHAMDOR (TEMPORARY ALLOCATED TAXI RANK) AT JACOB STREET, DROP OFF AND LOAD.BACK THE SAME ROUTE TO SWANNEVILLE MAIN TAXI RANK
- 7.1.1.3. SWANNEVILLE MAIN TAXI RANK (LUSAKA) (Origin), KRUGERSDORP MAIN TAXI RANK (Pretoria Street) (Destination) - GPWRDMLUTA1201(1001HF1000CD00050510)FROM SWANNEVILLE(LUSAKA) MAIN TAXI RANK, LOAD, TURN RIGHT INTO SAN PIPER ROAD, PROCEED INTO KAGISO AVENUE, PROCEED AND PASS KAGISO EXT12, EXT14, AND EXT 9, TURN LEFT INTO OLD RANDFONTEIN ROAD, PASS KAGISO EXTENSION 6, TURN RIGHT INTO K13, PASS KAGISO EXTENSION 8, PROCEED TO PERDEKRAAL ROAD, TURN LEFT INTO COMMISSIONER STREET, DROP OFF AT BUS STOP OPPOSITE FIRE STATION IN KRUGERDORP, PROCEED INTO COMMISSIONER STREET, DROP OFF AT ACKERMANS STORE DROP OFF POINT, PROCEED INTO COMMISSIONER STREET, TURN RIGHT INTO FOUNTAIN STREET, DROP OFF AT DROP OFF POINT NEXT TO TRAFFIC DEPARTMENT, PROCEED INTO FOUNTAIN STREET, TURN RIGHT INTO PRETORIA STREET INTO KRUGERSDORP PRETORIA STREET MAIN TAXI RANK, DROP OFF; PROCEED INTO PRETORIA STREET, TURN LEFT INTO MARKET STREET, TURN LEFT INTO R28, TURN LEFT INTO KEYWEST SHOPPING MALL, DROP OFF.

RETURN TRIP TO THE KRUGERSDORP PRETORIA STREET MAIN TAXI RANK FROM KEY-WEST MALL TURN RIGHT INTO R28, TURN RIGHT INTO MARKET STREET, TURN RIGHT INTO PRETORIA STREET INTO KRUGERSDORP PRETORIA STREET MAIN TAXI RANK

RETURN TRIP TO SWANNEVILLE LUSAKA MAIN TAXI RANK: LOAD, TURN LEFT INTO PRETORIA STREET, PROCEED INTO FOUNTAIN STREET, TURN LEFT INTO COMMISSIONER STREET, TURN RIGHT INTO PERDEKRAAL STREET, PROCEED INTO K13, PASS KAGISO EXTENSION 8, TURN LEFT INTO OLD RANDFONTEIN ROAD, TURN RIGHT INTO KAGISO AVENUE, DROP OFF AT EXTENSION 9, 14, 12; PROCEED AND TURN LEFT INTO SAN PIPER STREET, TURN LEFT INTO SWANNEVILLE (LUSAKA) MAIN TAXI RANK.

7.1.1.4. SWANNEVILLE MAIN TAXI RANK (LUSAKA) (Origin), KAGISO MAIN TAXI RANK (SONOP GARAGE) (Destination) -GPWRDMLUTA1204(1001HF1001F900050511)FROM SWANNEVILLE(LUSAKA) MAIN TAXI RANK, LOAD, TURN RIGHT INTO SAN PIPER ROAD, PROCEED INTO KAGISO AVENUE, PROCEED AND PASS KAGISO EXTENSION 12, EXTENSION 14 AND EXTENSION 9, PROCEED INTO KAGISO AVENUE, PROCEED AND TURN AROUND AT NEW SHOP SUPERMARKET, PROCEED TO KAGISO AVENUE, TURN LEFT INTO KAGISO (SONOP GARAGE) MAIN TAXI RANK, DROP OFF AND LOAD. RETURN ROUTE AS FOLLOWS:

TURN RIGHT INTO KAGISO AVENUE, PROCEED TO EXTENSION 9,14,12; PROCEED TO SAN PIPER STREET,

TURN LEFT INTO SWANNEVILLE (LUSAKA) MAIN TAXI RANK

ON RETURN TRIPS THEY PICK UP PASSENGERS FROM KAGISO MALL AND BEYOND.

- 7.1.1.5. SWANNEVILLE MAIN TAXI RANK (LUSAKA) (Origin), LUIPAARDSVLEI STATION MAIN TAXI RANK (Destination) -GPWRDMLUTA1205(1001HF1000CV00050486)FROM SWANNEVILLE (LUSAKA) MAIN TAXI RANK, LOAD, TURN RIGHT INTO SAN PIPER ROAD, PROCEED INTO KAGISO AVENUE, PROCEED AND PASS KAGISO EXTENSION 12, TURN RIGHT INTO GEBA STREET, PROCEED TO CHAMDOR AND TURN RIGHT INTO FRANSEN STREET, TURN RIGHT INTO MACLEAN STREET, TURN LEFT INTO ADCOCK ROAD, TURN LEFT INTO BARRAT ROAD, TURN LEFT AGAIN INTO LUIPARRDSVLEI STATION MAIN TAXI RANK, DROP OFF AND LOAD.RETURN ROUTE: SAME ROUTE BACK TO SWANNEVILLE (LUSAKA) MAIN TAXI RANK
- 7.1.1.6. SWANNEVILLE MAIN TAXI RANK (LUSAKA) (Origin), WESTGATE COMPLEX MAIN TAXI RANK (Destination) -GPWRDMLUTA1206(1001HF1001HH00050513)FROM SWANNEVILLE (LUSAKA) MAIN TAXI RANK, LOAD, TURN RIGHT INTO SAN PIPER ROAD, PROCEED INTO KAGISO AVENUE, PROCEED AND PASS KAGISO EXTENSION 12, TURN RIGHT INTO GEBA STREET, TURN RIGHT TO MAIN REEF ROAD, TURN LEFT INTO ADCOCK STREET, PROCEED TO CHAMDOR, TURN RIGHT INTO MAIN ROAD, PROCEED TO WITPOORTJIE, OFFLOAD; PROCEED INTO MAIN ROAD TO HORIZON STATION, OFFLOAD; PROCEED ON MAIN ROAD, PROCEED TO WILGESPRUIT DRIVE, DROP OFF, PROCEED TO BONNE-DOONE DRIVE, DROP OFF AND PROCEED INTO WESTGATE SHOPPING COMPLEX MAIN TAXI RANK, DROP OFF AND LOAD RETURN ROUTE: SAME ROUTE BACK TO SWANNEVILLE (LUSAKA) MAIN TAXI RANK

- 1) AOGPGP0121629 2) T LESESA 8009115751086 4
- CARLETONVILLE LOCAL AND LONG DISTANCE TAXI ASSOCIATION
- 4) not availableNew OL6)

5) 1 x 15 (Seating)

Gazette Number: GPGWR279(NEW APPLICATIONS) (02 May 2017)

3) 3-42 AVENUE, BLYVOORUITSIG, CARLTONVILLE, 14

7.1.) Proposed List of Routes

7.1.1.) Minibus taxi-type service

- 7.1.1.1. CARLETONVILLE MAIN TAXI RANK (Origin), WESTERN DEEP MINE SHAFT 2,3,9 MINES (Destination) -GPWRDMCALLDTA0203(10000M1001IG00050843)CARLETONVILLE MAIN TAXI RANK, LOAD, TURN LEFT INTO OSMIUM STREET, TURN RIGHT INTO ANNAN ROAD, PROCEED TO CALTON JONES, OFFLOAD AND LOAD, PROCEED 007, OFFLOAD AND LOAD,PROCEED TO R500 TO LESLEY WILLIAM, OFFLOAD AND PICK UP, TURN RIGHT INTO WESTERN DEPP LEVEL BOOM GATE, PROCEED TO MINE SHAFTS 2,3,9 TAXI RANK, DROP OFF AND LOAD, RETURN THE SAME USING ROUTE
- 7.1.1.2. CARLETONVILLE MAIN TAXI RANK (Origin), ELANDSRAND MINE TEMPORARY TAXI RANK (Destination) -GPWRDMCALLDTA0222(10000M1001IH00050844)FROM CARLTONVILLE MAIN TAXI RANK, LOAD TURN RIGHT INTO OSMIUM STREET, TURN LEFT INTO RADIUM STREET, TURN RIGHT INTO KAOLIN STREET, ENTER DOLLOMITE STREET, PROCEED UNTIL T-JUNX, TURN RIGHT INTO POSCHEFSTROOM ROAD, PROCEED UNTILL BLYFOR MINE, PROCEED UNTIL ELANDRAND MINE BOOM GATE, PROCEED AND ENTER THE ELANDSRAND MINE TAXI RANK, DROP OFF AND LOAD, AND RETURN BACK THE SAME ROUTE.
- 7.1.1.3. KHUTSONG MAIN TAXI RANK (Origin), ELANDSRAND GOLD MINE TAXI RANK (Destination) -GPWRDMCALLDTA0223(1001II1001HC00050845)AFROM KHUTSONG TAXI RANK, LOAD, PROCEED STRAIGHT TO FOURWAY AND TURN LEFT INTO WONDERFONTEIN ROAD. AT THE T-JUNCTION, TURN RIGHT TO R500 ROAD, PROCEED OVER THE HIGH-WAY, PROCEED STRAIGHT TO ADA STREET, STRAIGHT TO CARBON STREET. AT THE ROBOT, TURN RIGHT TO ONYX DRIVE AND TURN LEFT INTO REDIUM STREET, AT T-JUNCTION, TURN RIGHT TO KAOLIN STREET, AT THE FOURWAY STOP TURN INTO DOLOMITE. PROCEED STRAIGHT TO T-JUNCTION, TURN RIGHT INTO POTCH & J-BURG ROAD, PROCEED AND TURN LEFT INTO BLYVOOR ROAD, PROCEED TO ELANDSRAND ROAD AND TURN LEFT TO ELANDSRAND GOLD MINE, DROP OFF AND LOAD, AND RETURN BACK SAME ROUTE TO KHUTSONG TAXI RANK.
- 7.1.1.4. CARLETONVILLE MAIN TAXI RANK (Origin), Matatiele Taxi Rank (Destination) -GPWRDM(CALLDTA)0202(10000M30012Z10124664)FROM CARLTONVILLE TAXI RANK LOAD,TURN RIGHT TO ANNAN ROAD AND PROCEED TO R500 PROCEED PASS FOCHVILLE, TURN LEFT TO SEBOKENG ROAD UNTIL T-JUNTION AND TURN RIGHT TO VANDEBIJL ROAD PROCEED TO FOUR WAY STOP AND TURN LEFT TO R54, PROCEED PASS VILIERS, TURN RIGHT TO N3, PROCEED PASS WADEN, HARRYSMITH, MOUNTROSE, ESCORT, MOOI RIVER TO HARWICK, TURN LEFT AT T- JUNTION ,TURN RIGHT TO R617, PASS BULWER, UNDERBURG,SWARTBERG TO KOKSTAD AND TURN RIGHT TO R56 PASS CERDAVIWME TO MATATIELE MAIN TAXI RANK OFF AND LOAD. RETURN THE SAME ROUTE TO CARLETONVILLE MAIN TAXI RANK.
- 7.1.1.5. CARLETONVILLE MAIN TAXI RANK (Origin), Butterworth AA (Mnquma Rural) (Destination) -GPWRDM(CALLDTA)0205(10000M3202OR10124665)FROM WEDELA MAIN TAXI RANK LOAD, THROUGH MPONENG MINE TURN LEFT INTO N12 PROCEED TURN RIGHT INTO R500 PASS FOCHVILLE TO PARYS TURN RIGHT INTO BREE STREET INTO R721 VREDEFORD R721 KROONSTAD TURN LEFT INTO N1 PASS VENTERSBURG PASS WINBURG PROCEED TO BLOEMFONTEIN TURN LEFT INTO N6 REDERSBURG TO SMITHFIELD THROUGH ROUXVILLE THROUGH ALIWAL NORTH THROUGH JAMES TOWN THROUGH QUEENSTOWN, TURN RIGHT TO COFIMVABA, PASS TSOMO, MQANDULI, TURN LEFT TO BUTTERWORTH MAIN TAXI RANK OFF LOAD AND LOAD. RETURN BACK SAME ROUTE REVERSED ROUTES THROUGH TOWNS AND CITIES AND ROUTE PER AGREEMENT.
- 7.1.1.6. CARLETONVILLE MAIN TAXI RANK (Origin), King Williams Town NU (Amahlati Rural) (Destination) -GPWRDM(CALLDTA)0209(10000M3204KM10124666)FROM WEDELA MAIN TAXI RANK LOAD, THROUGH MPONENG MINE TURN LEFT INTO N12 PROCEED TURN RIGHT INTO R500 PASS FOCHVILLE TO PARYS TURN RIGHT INTO BREE STREET INTO R721 VREDEFORD R721 KROONSTAD TURN LEFT INTO N1 PASS VENTERSBURG PASS WINBURG PROCEED TO BLOEMFONTEIN TURN LEFT INTO N6 REDERSBURG TO SMITHFIELD THROUGH ROUXVILLE THROUGH ALIWAL NORTH THROUGH JAMES TOWN THROUGH QUEENSTOWN DROP OFF PROCEED TO CATHCAT TO STURTERUHM AND TURN LEFT INTO R346 PROCEED TO KING WILLIAMS TOWN ENTER KING WILLIAMS TOWN MAIN TAXI RANK DROP OFF AND LOAD,

RETURN BACK THE SAME ROUTE.

7.1.1.7. CARLETONVILLE MAIN TAXI RANK (Origin), Umtata Main Rank (Destination) -

GPWRDM(CALLDTA)0207(10000M30014B10124667)FROM WEDELA MAIN TAXI RANK LOAD, TURN LEFT INTO BLYVOOR ROAD TURN RIGHT INTO N12 HIGH WAY TO POTCHESTROOM TURN LEFT INTO R501 TO VILJOENSKROON TURN RIGHT INTO R59 AND PROCEED TO BOTHAVILLE, TURN RIGHT INTO R30 VIA BOTHAVILLE, ELANDSRIDGE, ODENDAAL, WELKOM, THENUISSEN, BRANDFORT INTO N1 HIGHWAY IN BLOEMFONTEIN TURN LEFT INTO CHURCH STREET, TURN RIGHT INTO N6, PASS REDDERSBURG, SMITHFIELD, ROUXVILLE DROP OFF, ALIWAL NORTH DROP OFF, JAMESTOWN, QUEENSTOWN, TURN LEFT INTO R61, PASS QAMATA, COFIMVABA DROP OFF AND LOAD, TSOMO DROP AND LOAD, NGQAMAKWE DROP AND LOAD INTO N2 HIGH WAY THROUGH BUTTERWORTH DROP AND LOAD, IDUTYWA DROP AND LOAD, QUNU TO UMTATA MAIN TAXI RANK

ALTERNATIVELY ALIWAL NORTH TURN LEFT INTO R58 PASS LADY GREY PASS AND DROP OFF AT BARKLEY EAST AND PROCEED TO ELLIOT DROP OFF TURN RIGHT INTO R56 TURN LEFT INTO CALA ROAD TURN LEFT INTO ENGCOBO DRO OFF TURN LEFT INTO R61 THROUGH ENGCOBO PROCEED TO UMTATA MAIN TAXI RANK DROP OFF AND LOAD,

RETURN BACK THE SAME ROUTE.

- 7.1.1.8. CARLETONVILLE MAIN TAXI RANK (Origin), Ventersdorp Main Rank (Destination) -GPWRDM(CALLDTA)0212(10000M60011M10124668)FROM CARLTONVILLE TAXI RANK LOAD, PROCEED STRAIGHT TO ONYX DRIVE, TURN LEFT TO ANNAN ROAD AND ENTER R501 TO POTCHEFSTROOM ROAD. TURN RIGHT AND CROSS THE RAILWAY LINE THROUGH WELVERDIEN TO R30 ROAD PROCEEDING TO KLERKSKRAAL. AT THE T-JUNCTION, TURN LEFT TO R47 TO VENTERSDORP AND TURN RIGHT TO DE LANGE STREET, PROCEED STRAIGHT INTO VENTERSDORP TAXI RANK OFF LOAD AND LOAD AND RETURN BACK THE SAME ROUTE
- 7.1.1.9. CARLETONVILLE MAIN TAXI RANK (Origin), Umzimkhulu Taxi Rank (Destination) -GPWRDM(CALLDTA)0225(10000M20012T10124674)FROM CARLETONVILLE MAIN TAXI RANK LOAD, TURN LEFT INTO BLYVOOR ROAD PROCEED TURN LEFT INTO N12 PROCEED INTO N3 PASS VILLIERS TURN LEFT PASS HARRISMITH PASS VAN REENEN PASS ESCORT PASS MOOI RIVER PASS HOWICK PROCEED TO PIETERMARITZBURG INTO R56 TO UMZIMKHULU DROP OFF AND LOAD. AND BACK WITH R56 PROCEED TO IXOPO ENTER R612 THROUGH NYBROOK ENTER R617 TO BULWER AND BACK THE SAME ROUTE.
- 7.1.1.1 CARLETONVILLE MAIN TAXI RANK (Origin), Mount Frere (Destination) -GPEMM(CALLDTA)0201(10000M3100O310124675)FROM CARLETONVILLE TAXI RANK LOAD, TURN RIGHT TO ANNAN ROAD AND PROCEED STRAIGHT INTO R500 PROCEED STRAIGHT AND PASS FOCHVILLE, TURN LEFT TO SEBOKENG ROAD UNTIL T-JUNTION, TURN RIGHT TO VANDEBIJL ROAD PROCEED TO FOUR WAY STOP AND TURN LEFT TO R54, PROCEED PASS VILIERS, TURN RIGHT TO N3, PROCEED PASS WADEN, HARRYSMITH, MOUNTROSE, ESCORT, MOOI RIVER TO HARWICK, TURN LEFT AT T-JUNTION , TURN RIGHT TO R617, PASS BULWER, UNDERBURG, SWARTBERG TO KOKSTAD, PROCEED STRAIGHT TO N2, PASS MOUNT AYLIEFF, NTABANKULU TO MOUNT FRERE TAXI RANK OFF LOAD AND LOAD. RETURN BACK THE SAME ROUTE TO CARLETONVILLE MAIN TAXI RANK.
- 7.1.1.1 CARLETONVILLE MAIN TAXI RANK (Origin), Lusikisiki Taxi Rank (Destination) -GPWRDM(CALLDTA)0206(10000M3001EN10124676)FROM CARLTONVILLE TAXI RANK LOAD, TURN RIGHT TO ANNAN ROAD AND PROCEED TO R500 PROCEED PASS FOCHVILLE, TURN LEFT TO SEBOKENG ROAD UNTIL T-JUNTION AND TURN RIGHT TO VANDEBIJL ROAD PROCEED TO FOUR WAY STOP AND TURN LEFT TO R54, PROCEED PASS VILIERS, TURN RIGHT TO N3, PROCEED PASS WADEN, HARRYSMITH, MOUNTROSE, ESCORT, MOOI RIVER TO HARWICK, TO PETERMARITZBURG, PROCEED TO SISULU STREET, TURN RIGHT TO R56 PASS RICHMOND, IXOPO, UMZIMKHULU, KORKSTAD PROCEED TO N2 AND TURN LEFT TO MAKUSHINI PROCEED INTO R61 TO BIZANA PASS FLAGSTAFF, PROCEED TO LUSIKISIKI OFF LOAD AND LOAD RANK. RETURN BACK THE SAME ROUTE.
- 7.1.1.1 CARLETONVILLE MAIN TAXI RANK (Origin), Maseru Bridge Taxi Rank(Ladybrand) (Destination) -GPWRDM(CALLDTA)0208(10000M7000VD10124784)FROM CARLETONVILLE MAIN TAXI RANK LOAD, TURN RIGHT INTO OXYN DRIVE, TURN RIGHT INTO ANNAN STREET, PROCEED AND JOIN R500, PROCEED STRAIGHT AND TURN LEFT INTO R50, PROCEED STRAIGHT AND TURN RIGHT INTO R553 PROCEED AND TURN LEFT INTO R57 TO HEILBRON, TURN LEFT INTO LANGMARK STREET, PROCEED STRAIGHT AND JOIN R57, TURN RIGHT INTO R707, PROCEED AND PASS LENDELY, ARLINGTON, PROCEED AND TURN RIGHT INTO N5, PASS THROUGH SENEKAL AND DROP OFF, PROCEED AND TURN LEFT INTO R707, PROCEED TO MAQUARD, PROCEED AND TURN LEFT INTO R708 TO CLOCOLAN, TURN RIGHT INTO R26, PROCEED TO LADYBRAND, TURN LEFT INTO N8 PROCEED STRAIGHT INTO MASERU BORDER POST TAXI RANK DROP OFF AND LOAD.

RETURN BACK SAME ROUTE TO CARLETONVILLE

MAIN TAXI RANK.

1) AOGPGP0121629 2) T LESESA 8009115751086 6 3) 3-42 AVENUE, BLYVOORUITSIG, CARLTONVILLE, 14 CARLETONVILLE LOCAL AND LONG DISTANCE TAXI ASSOCIATION

5) 1 x 15 (Seating) Gazette Number: GPGWR279(NEW APPLICATIONS)

(02 May 2017)

No. 40855 479

6)

7.1.) Proposed List of Routes

7.1.1.) Minibus taxi-type service

7.1.1.1. CARLETONVILLE MAIN TAXI RANK (Origin), Maseru Bridge Taxi Rank(Ladybrand) (Destination) -GPWRDM(CALLDTA)0208(10000M7000VD10124784)FROM CARLETONVILLE MAIN TAXI RANK LOAD, TURN RIGHT INTO OXYN DRIVE, TURN RIGHT INTO ANNAN STREET, PROCEED AND JOIN R500, PROCEED STRAIGHT AND TURN LEFT INTO R50, PROCEED STRAIGHT AND TURN RIGHT INTO R553 PROCEED AND TURN LEFT INTO R57 TO HEILBRON, TURN LEFT INTO LANGMARK STREET, PROCEED STRAIGHT AND JOIN R57, TURN RIGHT INTO R707, PROCEED AND PASS LENDELY,ARLINGTON, PROCEED AND TURN RIGHT INTO N5, PASS THROUGH SENEKAL AND DROP OFF, PROCEED AND TURN LEFT INTO R707, PROCEED TO MAQUARD, PROCEED AND TURN LEFT INTO R708 TO CLOCOLAN, TURN RIGHT INTO R26, PROCEED TO LADYBRAND, TURN LEFT INTO N8 PROCEED STRAIGHT INTO MASERU BORDER POST TAXI RANK DROP OFF AND LOAD.

RETURN BACK SAME ROUTE TO CARLETONVILLE

MAIN TAXI RANK.

- 7.1.1.2. CARLETONVILLE MAIN TAXI RANK (Origin), Mount Frere (Destination) -GPEMM(CALLDTA)0201(10000M3100O310124675)FROM CARLETONVILLE TAXI RANK LOAD, TURN RIGHT TO ANNAN ROAD AND PROCEED STRAIGHT INTO R500 PROCEED STRAIGHT AND PASS FOCHVILLE, TURN LEFT TO SEBOKENG ROAD UNTIL T-JUNTION, TURN RIGHT TO VANDEBIJL ROAD PROCEED TO FOUR WAY STOP AND TURN LEFT TO R54, PROCEED PASS VILIERS, TURN RIGHT TO N3, PROCEED PASS WADEN, HARRYSMITH, MOUNTROSE, ESCORT, MOOI RIVER TO HARWICK, TURN LEFT AT T-JUNTION , TURN RIGHT TO R617, PASS BULWER, UNDERBURG, SWARTBERG TO KOKSTAD, PROCEED STRAIGHT TO N2, PASS MOUNT AYLIEFF, NTABANKULU TO MOUNT FRERE TAXI RANK OFF LOAD AND LOAD. RETURN BACK THE SAME ROUTE TO CARLETONVILLE MAIN TAXI RANK.
- 7.1.1.3. CARLETONVILLE MAIN TAXI RANK (Origin), Lusikisiki Taxi Rank (Destination) -GPWRDM(CALLDTA)0206(10000M3001EN10124676)FROM CARLTONVILLE TAXI RANK LOAD, TURN RIGHT TO ANNAN ROAD AND PROCEED TO R500 PROCEED PASS FOCHVILLE, TURN LEFT TO SEBOKENG ROAD UNTIL T-JUNTION AND TURN RIGHT TO VANDEBIJL ROAD PROCEED TO FOUR WAY STOP AND TURN LEFT TO R54, PROCEED PASS VILIERS, TURN RIGHT TO N3, PROCEED PASS WADEN, HARRYSMITH, MOUNTROSE, ESCORT, MOOI RIVER TO HARWICK, TO PETERMARITZBURG, PROCEED TO SISULU STREET, TURN RIGHT TO R56 PASS RICHMOND, IXOPO, UMZIMKHULU, KORKSTAD PROCEED TO N2 AND TURN LEFT TO MAKUSHINI PROCEED INTO R61 TO BIZANA PASS FLAGSTAFF, PROCEED TO LUSIKISIKI OFF LOAD AND LOAD RANK. RETURN BACK THE SAME ROUTE.
- 7.1.1.4. CARLETONVILLE MAIN TAXI RANK (Origin), Umzimkhulu Taxi Rank (Destination) -GPWRDM(CALLDTA)0225(10000M20012T10124674)FROM CARLETONVILLE MAIN TAXI RANK LOAD, TURN LEFT INTO BLYVOOR ROAD PROCEED TURN LEFT INTO N12 PROCEED INTO N3 PASS VILLIERS TURN LEFT PASS HARRISMITH PASS VAN REENEN PASS ESCORT PASS MOOI RIVER PASS HOWICK PROCEED TO PIETERMARITZBURG INTO R56 TO UMZIMKHULU DROP OFF AND LOAD. AND BACK WITH R56 PROCEED TO IXOPO ENTER R612 THROUGH NYBROOK ENTER R617 TO BULWER AND BACK THE SAME ROUTE.
- 7.1.1.5. CARLETONVILLE MAIN TAXI RANK (Origin), WESTERN DEEP MINE SHAFT 2,3,9 MINES (Destination) -GPWRDMCALLDTA0203(10000M1001IG00050843)CARLETONVILLE MAIN TAXI RANK, LOAD, TURN LEFT INTO OSMIUM STREET, TURN RIGHT INTO ANNAN ROAD, PROCEED TO CALTON JONES, OFFLOAD AND LOAD, PROCEED 007, OFFLOAD AND LOAD,PROCEED TO R500 TO LESLEY WILLIAM, OFFLOAD AND PICK UP, TURN RIGHT INTO WESTERN DEPP LEVEL BOOM GATE, PROCEED TO MINE SHAFTS 2,3,9 TAXI RANK, DROP OFF AND LOAD, RETURN THE SAME USING ROUTE
- 7.1.1.6. CARLETONVILLE MAIN TAXI RANK (Origin), ELANDSRAND MINE TEMPORARY TAXI RANK (Destination) -GPWRDMCALLDTA0222(10000M1001IH00050844)FROM CARLTONVILLE MAIN TAXI RANK, LOAD TURN RIGHT INTO OSMIUM STREET, TURN LEFT INTO RADIUM STREET, TURN RIGHT INTO KAOLIN STREET, ENTER DOLLOMITE STREET, PROCEED UNTIL T-JUNX, TURN RIGHT INTO POSCHEFSTROOM ROAD, PROCEED UNTILL BLYFOR MINE, PROCEED UNTIL ELANDRAND MINE BOOM GATE, PROCEED AND ENTER THE ELANDSRAND MINE TAXI RANK, DROP OFF AND LOAD, AND RETURN BACK THE SAME ROUTE.
- 7.1.1.7. KHUTSONG MAIN TAXI RANK (Origin), ELANDSRAND GOLD MINE TAXI RANK (Destination) -GPWRDMCALLDTA0223(1001II1001HC00050845)AFROM KHUTSONG TAXI RANK, LOAD, PROCEED STRAIGHT TO FOURWAY AND TURN LEFT INTO WONDERFONTEIN ROAD. AT THE T-JUNCTION, TURN RIGHT TO R500 ROAD, PROCEED OVER THE HIGH-WAY, PROCEED STRAIGHT TO ADA STREET, STRAIGHT TO CARBON STREET. AT THE ROBOT, TURN RIGHT TO ONYX DRIVE AND TURN LEFT INTO REDIUM STREET, AT T-JUNCTION, TURN RIGHT TO KAOLIN STREET, AT THE FOURWAY STOP TURN INTO DOLOMITE. PROCEED STRAIGHT TO T-JUNCTION, TURN RIGHT INTO POTCH & J-BURG ROAD, PROCEED AND TURN LEFT INTO

BLYVOOR ROAD, PROCEED TO ELANDSRAND ROAD AND TURN LEFT TO ELANDSRAND GOLD MINE, DROP OFF AND LOAD, AND RETURN BACK SAME ROUTE TO KHUTSONG TAXI RANK.

7.1.1.8. CARLETONVILLE MAIN TAXI RANK (Origin), Matatiele Taxi Rank (Destination) -GPWRDM(CALLDTA)0202(10000M30012Z10124664)FROM CARLTONVILLE TAXI RANK LOAD,TURN RIGHT TO ANNAN ROAD AND PROCEED TO R500 PROCEED PASS FOCHVILLE, TURN LEFT TO SEBOKENG ROAD UNTIL T-JUNTION AND TURN RIGHT TO VANDEBIJL ROAD PROCEED TO FOUR WAY STOP AND TURN LEFT TO R54, PROCEED PASS VILIERS, TURN RIGHT TO N3, PROCEED PASS WADEN, HARRYSMITH, MOUNTROSE, ESCORT, MOOI RIVER TO HARWICK, TURN LEFT AT T- JUNTION ,TURN RIGHT TO R617, PASS BULWER, UNDERBURG,SWARTBERG TO KOKSTAD AND TURN RIGHT TO R56 PASS CERDAVIWME TO MATATIELE MAIN TAXI RANK OFF AND LOAD. RETURN THE SAME ROUTE TO CARLETONVILLE MAIN TAXI RANK.

7.1.1.9. CARLETONVILLE MAIN TAXI RANK (Origin), Butterworth AA (Mnquma Rural) (Destination) -GPWRDM(CALLDTA)0205(10000M3202OR10124665)FROM WEDELA MAIN TAXI RANK LOAD, THROUGH MPONENG MINE TURN LEFT INTO N12 PROCEED TURN RIGHT INTO R500 PASS FOCHVILLE TO PARYS TURN RIGHT INTO BREE STREET INTO R721 VREDEFORD R721 KROONSTAD TURN LEFT INTO N1 PASS VENTERSBURG PASS WINBURG PROCEED TO BLOEMFONTEIN TURN LEFT INTO N6 REDERSBURG TO SMITHFIELD THROUGH ROUXVILLE THROUGH ALIWAL NORTH THROUGH JAMES TOWN THROUGH QUEENSTOWN, TURN RIGHT TO COFIMVABA, PASS TSOMO, MQANDULI, TURN LEFT TO BUTTERWORTH MAIN TAXI RANK OFF LOAD AND LOAD.

RETURN BACK SAME ROUTE REVERSED ROUTES THROUGH TOWNS AND CITIES AND ROUTE PER AGREEMENT.

7.1.1.1 CARLETONVILLE MAIN TAXI RANK (Origin), King Williams Town NU (Amahlati Rural) (Destination) -GPWRDM(CALLDTA)0209(10000M3204KM10124666)FROM WEDELA MAIN TAXI RANK LOAD, THROUGH MPONENG MINE TURN LEFT INTO N12 PROCEED TURN RIGHT INTO R500 PASS FOCHVILLE TO PARYS TURN RIGHT INTO BREE STREET INTO R721 VREDEFORD R721 KROONSTAD TURN LEFT INTO N1 PASS VENTERSBURG PASS WINBURG PROCEED TO BLOEMFONTEIN TURN LEFT INTO N6 REDERSBURG TO SMITHFIELD THROUGH ROUXVILLE THROUGH ALIWAL NORTH THROUGH JAMES TOWN THROUGH QUEENSTOWN DROP OFF PROCEED TO CATHCAT TO STURTERUHM AND TURN LEFT INTO R346 PROCEED TO KING WILLIAMS TOWN ENTER KING WILLIAMS TOWN MAIN TAXI RANK DROP OFF AND LOAD,

RETURN BACK THE SAME ROUTE.

7.1.1.1 CARLETONVILLE MAIN TAXI RANK (Origin), Umtata Main Rank (Destination) -

GPWRDM(CALLDTA)0207(10000M30014B10124667)FROM WEDELA MAIN TAXI RANK LOAD, TURN LEFT INTO BLYVOOR ROAD TURN RIGHT INTO N12 HIGH WAY TO POTCHESTROOM TURN LEFT INTO R501 TO VILJOENSKROON TURN RIGHT INTO R59 AND PROCEED TO BOTHAVILLE, TURN RIGHT INTO R30 VIA BOTHAVILLE, ELANDSRIDGE, ODENDAAL, WELKOM, THENUISSEN, BRANDFORT INTO N1 HIGHWAY IN BLOEMFONTEIN TURN LEFT INTO CHURCH STREET, TURN RIGHT INTO N6, PASS REDDERSBURG, SMITHFIELD, ROUXVILLE DROP OFF, ALIWAL NORTH DROP OFF, JAMESTOWN, QUEENSTOWN, TURN LEFT INTO R61, PASS QAMATA, COFIMVABA DROP OFF AND LOAD, TSOMO DROP AND LOAD, NGQAMAKWE DROP AND LOAD INTO N2 HIGH WAY THROUGH BUTTERWORTH DROP AND LOAD, IDUTYWA DROP AND LOAD, QUNU TO UMTATA MAIN TAXI RANK

ALTERNATIVELY ALIWAL NORTH TURN LEFT INTO R58 PASS LADY GREY PASS AND DROP OFF AT BARKLEY EAST AND PROCEED TO ELLIOT DROP OFF TURN RIGHT INTO R56 TURN LEFT INTO CALA ROAD TURN LEFT INTO ENGCOBO DRO OFF TURN LEFT INTO R61 THROUGH ENGCOBO PROCEED TO UMTATA MAIN TAXI RANK DROP OFF AND LOAD, RETURN BACK THE SAME ROUTE.

7.1.1.1 CARLETONVILLE MAIN TAXI RANK (Origin), Ventersdorp Main Rank (Destination) -GPWRDM(CALLDTA)0212(10000M60011M10124668)FROM CARLTONVILLE TAXI RANK LOAD, PROCEED STRAIGHT TO ONYX DRIVE, TURN LEFT TO ANNAN ROAD AND ENTER R501 TO POTCHEFSTROOM ROAD. TURN RIGHT AND CROSS THE RAILWAY LINE THROUGH WELVERDIEN TO R30 ROAD PROCEEDING TO KLERKSKRAAL. AT THE T-JUNCTION, TURN LEFT TO R47 TO VENTERSDORP AND TURN RIGHT TO DE LANGE STREET, PROCEED STRAIGHT INTO VENTERSDORP TAXI RANK OFF LOAD AND LOAD AND RETURN BACK THE SAME ROUTE

1) AOGPGP01216292) 7	TB MOKALANYANE 7209011186087	WESTRAND, 24	REET, CARLETONVILLE, 499 CARLETONVILLE LOCAL AND CE TAXI ASSOCIATION
4) not available Ne	ew OL	5) 1 x 15 (Seating)	•
6)		Gazette Number:	GPGWR279(NEW APPLICATIONS) (02 May 2017)
			1

7.1.) Proposed List of Routes

7.1.1.) Minibus taxi-type service

- 7.1.1.1. CARLETONVILLE MAIN TAXI RANK (Origin), WESTERN DEEP MINE SHAFT 2,3,9 MINES (Destination) -GPWRDMCALLDTA0203(10000M1001IG00050843)CARLETONVILLE MAIN TAXI RANK, LOAD, TURN LEFT INTO OSMIUM STREET, TURN RIGHT INTO ANNAN ROAD, PROCEED TO CALTON JONES, OFFLOAD AND LOAD, PROCEED 007, OFFLOAD AND LOAD,PROCEED TO R500 TO LESLEY WILLIAM, OFFLOAD AND PICK UP, TURN RIGHT INTO WESTERN DEPP LEVEL BOOM GATE, PROCEED TO MINE SHAFTS 2,3,9 TAXI RANK, DROP OFF AND LOAD, RETURN THE SAME USING ROUTE
- 7.1.1.2. CARLETONVILLE MAIN TAXI RANK (Origin), ELANDSRAND MINE TEMPORARY TAXI RANK (Destination) -GPWRDMCALLDTA0222(10000M1001IH00050844)FROM CARLTONVILLE MAIN TAXI RANK, LOAD TURN RIGHT INTO OSMIUM STREET, TURN LEFT INTO RADIUM STREET, TURN RIGHT INTO KAOLIN STREET, ENTER DOLLOMITE STREET, PROCEED UNTIL T-JUNX, TURN RIGHT INTO POSCHEFSTROOM ROAD, PROCEED UNTILL BLYFOR MINE, PROCEED UNTIL ELANDRAND MINE BOOM GATE, PROCEED AND ENTER THE ELANDSRAND MINE TAXI RANK, DROP OFF AND LOAD, AND RETURN BACK THE SAME ROUTE.
- 7.1.1.3. KHUTSONG MAIN TAXI RANK (Origin), ELANDSRAND GOLD MINE TAXI RANK (Destination) -GPWRDMCALLDTA0223(1001II1001HC00050845)AFROM KHUTSONG TAXI RANK, LOAD, PROCEED STRAIGHT TO FOURWAY AND TURN LEFT INTO WONDERFONTEIN ROAD. AT THE T-JUNCTION, TURN RIGHT TO R500 ROAD, PROCEED OVER THE HIGH-WAY, PROCEED STRAIGHT TO ADA STREET, STRAIGHT TO CARBON STREET. AT THE ROBOT, TURN RIGHT TO ONYX DRIVE AND TURN LEFT INTO REDIUM STREET, AT T-JUNCTION, TURN RIGHT TO KAOLIN STREET, AT THE FOURWAY STOP TURN INTO DOLOMITE. PROCEED STRAIGHT TO T-JUNCTION, TURN RIGHT INTO POTCH & J-BURG ROAD, PROCEED AND TURN LEFT INTO BLYVOOR ROAD, PROCEED TO ELANDSRAND ROAD AND TURN LEFT TO ELANDSRAND GOLD MINE, DROP OFF AND LOAD, AND RETURN BACK SAME ROUTE TO KHUTSONG TAXI RANK.
- 7.1.1.4. CARLETONVILLE MAIN TAXI RANK (Origin), Matatiele Taxi Rank (Destination) -GPWRDM(CALLDTA)0202(10000M30012Z10124664)FROM CARLTONVILLE TAXI RANK LOAD, TURN RIGHT TO ANNAN ROAD AND PROCEED TO R500 PROCEED PASS FOCHVILLE, TURN LEFT TO SEBOKENG ROAD UNTIL T-JUNTION AND TURN RIGHT TO VANDEBIJL ROAD PROCEED TO FOUR WAY STOP AND TURN LEFT TO R54, PROCEED PASS VILIERS, TURN RIGHT TO N3, PROCEED PASS WADEN, HARRYSMITH, MOUNTROSE, ESCORT, MOOI RIVER TO HARWICK, TURN LEFT AT T- JUNTION ,TURN RIGHT TO R617, PASS BULWER, UNDERBURG,SWARTBERG TO KOKSTAD AND TURN RIGHT TO R56 PASS CERDAVIWME TO MATATIELE MAIN TAXI RANK OFF AND LOAD. RETURN THE SAME ROUTE TO CARLETONVILLE MAIN TAXI RANK.

7.1.1.5. CARLETONVILLE MAIN TAXI RANK (Origin), Umtata Main Rank (Destination) -GPWRDM(CALLDTA)0207(10000M30014B10124667)FROM WEDELA MAIN TAXI RANK LOAD, TURN LEFT INTO BLYVOOR ROAD TURN RIGHT INTO N12 HIGH WAY TO POTCHESTROOM TURN LEFT INTO R501 TO

VILJOENSKROON TURN RIGHT INTO R59 AND PROCEED TO BOTHAVILLE, TURN RIGHT INTO R30 VIA BOTHAVILLE, ELANDSRIDGE, ODENDAAL, WELKOM, THENUISSEN, BRANDFORT INTO N1 HIGHWAY IN BLOEMFONTEIN TURN LEFT INTO CHURCH STREET, TURN RIGHT INTO N6, PASS REDDERSBURG, SMITHFIELD, ROUXVILLE DROP OFF, ALIWAL NORTH DROP OFF, JAMESTOWN, QUEENSTOWN, TURN LEFT INTO R61, PASS QAMATA, COFIMVABA DROP OFF AND LOAD, TSOMO DROP AND LOAD, NGQAMAKWE DROP AND LOAD INTO N2 HIGH WAY THROUGH BUTTERWORTH DROP AND LOAD, IDUTYWA DROP AND LOAD, QUNU TO UMTATA MAIN TAXI RANK

ALTERNATIVELY ALIWAL NORTH TURN LEFT INTO R58 PASS LADY GREY PASS AND DROP OFF AT BARKLEY EAST AND PROCEED TO ELLIOT DROP OFF TURN RIGHT INTO R56 TURN LEFT INTO CALA ROAD TURN LEFT INTO ENGCOBO DRO OFF TURN LEFT INTO R61 THROUGH ENGCOBO PROCEED TO UMTATA MAIN TAXI RANK DROP OFF AND LOAD, DETURN DROK THE CAME DOUTE

- RETURN BACK THE SAME ROUTE.
- 7.1.1.6. CARLETONVILLE MAIN TAXI RANK (Origin), Ventersdorp Main Rank (Destination) -GPWRDM(CALLDTA)0212(10000M60011M10124668)FROM CARLTONVILLE TAXI RANK LOAD, PROCEED STRAIGHT TO ONYX DRIVE, TURN LEFT TO ANNAN ROAD AND ENTER R501 TO POTCHEFSTROOM ROAD. TURN RIGHT AND CROSS THE RAILWAY LINE THROUGH WELVERDIEN TO R30 ROAD PROCEEDING TO KLERKSKRAAL. AT THE T-JUNCTION, TURN LEFT TO R47 TO VENTERSDORP AND TURN RIGHT TO DE LANGE STREET, PROCEED STRAIGHT INTO VENTERSDORP TAXI RANK OFF LOAD AND LOAD AND RETURN BACK THE SAME ROUTE
- 7.1.1.7. CARLETONVILLE MAIN TAXI RANK (Origin), Butterworth AA (Mnquma Rural) (Destination) -GPWRDM(CALLDTA)0205(10000M3202OR10124665)FROM WEDELA MAIN TAXI RANK LOAD, THROUGH MPONENG MINE TURN LEFT INTO N12 PROCEED TURN RIGHT INTO R500 PASS FOCHVILLE TO PARYS TURN RIGHT INTO BREE STREET INTO R721 VREDEFORD R721 KROONSTAD TURN LEFT INTO N1 PASS

VENTERSBURG PASS WINBURG PROCEED TO BLOEMFONTEIN TURN LEFT INTO N6 REDERSBURG TO SMITHFIELD THROUGH ROUXVILLE THROUGH ALIWAL NORTH THROUGH JAMES TOWN THROUGH QUEENSTOWN, TURN RIGHT TO COFIMVABA, PASS TSOMO, MQANDULI, TURN LEFT TO BUTTERWORTH MAIN TAXI RANK OFF LOAD AND LOAD.

RETURN BACK SAME ROUTE REVERSED ROUTES THROUGH TOWNS AND CITIES AND ROUTE PER AGREEMENT.

7.1.1.8. CARLETONVILLE MAIN TAXI RANK (Origin), King Williams Town NU (Amahlati Rural) (Destination) -GPWRDM(CALLDTA)0209(10000M3204KM10124666)FROM WEDELA MAIN TAXI RANK LOAD, THROUGH MPONENG MINE TURN LEFT INTO N12 PROCEED TURN RIGHT INTO R500 PASS FOCHVILLE TO PARYS TURN RIGHT INTO BREE STREET INTO R721 VREDEFORD R721 KROONSTAD TURN LEFT INTO N1 PASS VENTERSBURG PASS WINBURG PROCEED TO BLOEMFONTEIN TURN LEFT INTO N6 REDERSBURG TO SMITHFIELD THROUGH ROUXVILLE THROUGH ALIWAL NORTH THROUGH JAMES TOWN THROUGH QUEENSTOWN DROP OFF PROCEED TO CATHCAT TO STURTERUHM AND TURN LEFT INTO R346 PROCEED TO KING WILLIAMS TOWN ENTER KING WILLIAMS TOWN MAIN TAXI RANK DROP OFF AND LOAD,

RETURN BACK THE SAME ROUTE.

- 7.1.1.9. CARLETONVILLE MAIN TAXI RANK (Origin), Lusikisiki Taxi Rank (Destination) -GPWRDM(CALLDTA)0206(10000M3001EN10124676)FROM CARLTONVILLE TAXI RANK LOAD, TURN RIGHT TO ANNAN ROAD AND PROCEED TO R500 PROCEED PASS FOCHVILLE, TURN LEFT TO SEBOKENG ROAD UNTIL T-JUNTION AND TURN RIGHT TO VANDEBIJL ROAD PROCEED TO FOUR WAY STOP AND TURN LEFT TO R54, PROCEED PASS VILIERS, TURN RIGHT TO N3, PROCEED PASS WADEN, HARRYSMITH, MOUNTROSE, ESCORT,MOOI RIVER TO HARWICK, TO PETERMARITZBURG, PROCEED TO SISULU STREET, TURN RIGHT TO R56 PASS RICHMOND, IXOPO, UMZIMKHULU, KORKSTAD PROCEED TO N2 AND TURN LEFT TO MAKUSHINI PROCEED INTO R61 TO BIZANA PASS FLAGSTAFF, PROCEED TO LUSIKISIKI OFF LOAD AND LOAD RANK. RETURN BACK THE SAME ROUTE.
- 7.1.1.1 CARLETONVILLE MAIN TAXI RANK (Origin), Maseru Bridge Taxi Rank(Ladybrand) (Destination) -GPWRDM(CALLDTA)0208(10000M7000VD10124784)FROM CARLETONVILLE MAIN TAXI RANK LOAD, TURN RIGHT INTO OXYN DRIVE, TURN RIGHT INTO ANNAN STREET, PROCEED AND JOIN R500, PROCEED STRAIGHT AND TURN LEFT INTO R50, PROCEED STRAIGHT AND TURN RIGHT INTO R553 PROCEED AND TURN LEFT INTO R57 TO HEILBRON, TURN LEFT INTO LANGMARK STREET, PROCEED STRAIGHT AND JOIN R57, TURN RIGHT INTO R707, PROCEED AND PASS LENDELY,ARLINGTON, PROCEED AND TURN RIGHT INTO N5, PASS THROUGH SENEKAL AND DROP OFF, PROCEED AND TURN LEFT INTO R707, PROCEED TO MAQUARD, PROCEED AND TURN LEFT INTO R708 TO CLOCOLAN, TURN RIGHT INTO R26, PROCEED TO LADYBRAND, TURN LEFT INTO N8 PROCEED STRAIGHT INTO MASERU BORDER POST TAXI RANK DROP OFF AND LOAD.

RETURN BACK SAME ROUTE TO CARLETONVILLE

MAIN TAXI RANK.

- 7.1.1.1 CARLETONVILLE MAIN TAXI RANK (Origin), Umzimkhulu Taxi Rank (Destination) -GPWRDM(CALLDTA)0225(10000M20012T10124674)FROM CARLETONVILLE MAIN TAXI RANK LOAD, TURN LEFT INTO BLYVOOR ROAD PROCEED TURN LEFT INTO N12 PROCEED INTO N3 PASS VILLIERS TURN LEFT PASS HARRISMITH PASS VAN REENEN PASS ESCORT PASS MOOI RIVER PASS HOWICK PROCEED TO PIETERMARITZBURG INTO R56 TO UMZIMKHULU DROP OFF AND LOAD. AND BACK WITH R56 PROCEED TO IXOPO ENTER R612 THROUGH NYBROOK ENTER R617 TO BULWER AND BACK THE SAME ROUTE.
- 7.1.1.1 CARLETONVILLE MAIN TAXI RANK (Origin), Mount Frere (Destination) -GPEMM(CALLDTA)0201(10000M31000310124675)FROM CARLETONVILLE TAXI RANK LOAD, TURN RIGHT TO ANNAN ROAD AND PROCEED STRAIGHT INTO R500 PROCEED STRAIGHT AND PASS FOCHVILLE, TURN LEFT TO SEBOKENG ROAD UNTIL T-JUNTION, TURN RIGHT TO VANDEBIJL ROAD PROCEED TO FOUR WAY STOP AND TURN LEFT TO R54, PROCEED PASS VILIERS, TURN RIGHT TO N3, PROCEED PASS WADEN, HARRYSMITH, MOUNTROSE, ESCORT, MOOI RIVER TO HARWICK, TURN LEFT AT T-JUNTION , TURN RIGHT TO R617, PASS BULWER, UNDERBURG, SWARTBERG TO KOKSTAD, PROCEED STRAIGHT TO N2, PASS MOUNT AYLIEFF, NTABANKULU TO MOUNT FRERE TAXI RANK OFF LOAD AND LOAD. RETURN BACK THE SAME ROUTE TO CARLETONVILLE MAIN TAXI RANK.

1) AOGPGP0121629 2) TB MOKALANYANE 7209011186087 8	3) 6 SHELTON STREET, CARLETONVILLE, WESTRAND, 2499 CARLETONVILLE LOCAL AND LONG DISTANCE TAXI ASSOCIATION
4) not available New OL	5) 1 x 15 (Seating)
6)	Gazette Number: GPGWR279(NEW APPLICATIONS) (02 May 2017)
7.1.) Proposed List of Routes	

7.1.1) Minibus taxi tuna sonvior

7.1.1.) Minibus taxi-type service

7.1.1.1. CARLETONVILLE MAIN TAXI RANK (Origin), Maseru Bridge Taxi Rank(Ladybrand) (Destination) -GPWRDM(CALLDTA)0208(10000M7000VD10124784)FROM CARLETONVILLE MAIN TAXI RANK LOAD, TURN RIGHT INTO OXYN DRIVE, TURN RIGHT INTO ANNAN STREET, PROCEED AND JOIN R500, PROCEED STRAIGHT AND TURN LEFT INTO R50, PROCEED STRAIGHT AND TURN RIGHT INTO R553 PROCEED AND TURN LEFT INTO R57 TO HEILBRON, TURN LEFT INTO LANGMARK STREET, PROCEED STRAIGHT AND JOIN R57, TURN RIGHT INTO R707, PROCEED AND PASS LENDELY,ARLINGTON, PROCEED AND TURN RIGHT INTO N5, PASS THROUGH SENEKAL AND DROP OFF, PROCEED AND TURN LEFT INTO R707, PROCEED TO MAQUARD, PROCEED AND TURN LEFT INTO R708 TO CLOCOLAN, TURN RIGHT INTO R26, PROCEED TO LADYBRAND, TURN LEFT INTO N8 PROCEED STRAIGHT INTO MASERU BORDER POST TAXI RANK DROP OFF AND LOAD.

RETURN BACK SAME ROUTE TO CARLETONVILLE

MAIN TAXI RANK.

- 7.1.1.2. CARLETONVILLE MAIN TAXI RANK (Origin), Ventersdorp Main Rank (Destination) -GPWRDM(CALLDTA)0212(10000M60011M10124668)FROM CARLTONVILLE TAXI RANK LOAD, PROCEED STRAIGHT TO ONYX DRIVE, TURN LEFT TO ANNAN ROAD AND ENTER R501 TO POTCHEFSTROOM ROAD. TURN RIGHT AND CROSS THE RAILWAY LINE THROUGH WELVERDIEN TO R30 ROAD PROCEEDING TO KLERKSKRAAL. AT THE T-JUNCTION, TURN LEFT TO R47 TO VENTERSDORP AND TURN RIGHT TO DE LANGE STREET, PROCEED STRAIGHT INTO VENTERSDORP TAXI RANK OFF LOAD AND LOAD AND RETURN BACK THE SAME ROUTE
- 7.1.1.3. CARLETONVILLE MAIN TAXI RANK (Origin), Umzimkhulu Taxi Rank (Destination) -GPWRDM(CALLDTA)0225(10000M20012T10124674)FROM CARLETONVILLE MAIN TAXI RANK LOAD, TURN LEFT INTO BLYVOOR ROAD PROCEED TURN LEFT INTO N12 PROCEED INTO N3 PASS VILLIERS TURN LEFT PASS HARRISMITH PASS VAN REENEN PASS ESCORT PASS MOOI RIVER PASS HOWICK PROCEED TO PIETERMARITZBURG INTO R56 TO UMZIMKHULU DROP OFF AND LOAD. AND BACK WITH R56 PROCEED TO IXOPO ENTER R612 THROUGH NYBROOK ENTER R617 TO BULWER AND BACK THE SAME ROUTE.
- 7.1.1.4. CARLETONVILLE MAIN TAXI RANK (Origin), Mount Frere (Destination) -GPEMM(CALLDTA)0201(10000M3100O310124675)FROM CARLETONVILLE TAXI RANK LOAD, TURN RIGHT TO ANNAN ROAD AND PROCEED STRAIGHT INTO R500 PROCEED STRAIGHT AND PASS FOCHVILLE, TURN LEFT TO SEBOKENG ROAD UNTIL T-JUNTION, TURN RIGHT TO VANDEBIJL ROAD PROCEED TO FOUR WAY STOP AND TURN LEFT TO R54, PROCEED PASS VILIERS, TURN RIGHT TO N3, PROCEED PASS WADEN, HARRYSMITH, MOUNTROSE, ESCORT, MOOI RIVER TO HARWICK, TURN LEFT AT T-JUNTION , TURN RIGHT TO R617, PASS BULWER, UNDERBURG, SWARTBERG TO KOKSTAD, PROCEED STRAIGHT TO N2, PASS MOUNT AYLIEFF, NTABANKULU TO MOUNT FRERE TAXI RANK OFF LOAD AND LOAD. RETURN BACK THE SAME ROUTE TO CARLETONVILLE MAIN TAXI RANK.
- 7.1.1.5. CARLETONVILLE MAIN TAXI RANK (Origin), Lusikisiki Taxi Rank (Destination) -GPWRDM(CALLDTA)0206(10000M3001EN10124676)FROM CARLTONVILLE TAXI RANK LOAD, TURN RIGHT TO ANNAN ROAD AND PROCEED TO R500 PROCEED PASS FOCHVILLE, TURN LEFT TO SEBOKENG ROAD UNTIL T-JUNTION AND TURN RIGHT TO VANDEBIJL ROAD PROCEED TO FOUR WAY STOP AND TURN LEFT TO R54, PROCEED PASS VILIERS, TURN RIGHT TO N3, PROCEED PASS WADEN, HARRYSMITH, MOUNTROSE, ESCORT,MOOI RIVER TO HARWICK, TO PETERMARITZBURG, PROCEED TO SISULU STREET, TURN RIGHT TO R56 PASS RICHMOND, IXOPO, UMZIMKHULU, KORKSTAD PROCEED TO N2 AND TURN LEFT TO MAKUSHINI PROCEED INTO R61 TO BIZANA PASS FLAGSTAFF, PROCEED TO LUSIKISIKI OFF LOAD AND LOAD RANK. RETURN BACK THE SAME ROUTE.
- 7.1.1.6. CARLETONVILLE MAIN TAXI RANK (Origin), King Williams Town NU (Amahlati Rural) (Destination) -GPWRDM(CALLDTA)0209(10000M3204KM10124666)FROM WEDELA MAIN TAXI RANK LOAD, THROUGH MPONENG MINE TURN LEFT INTO N12 PROCEED TURN RIGHT INTO R500 PASS FOCHVILLE TO PARYS TURN RIGHT INTO BREE STREET INTO R721 VREDEFORD R721 KROONSTAD TURN LEFT INTO N1 PASS VENTERSBURG PASS WINBURG PROCEED TO BLOEMFONTEIN TURN LEFT INTO N6 REDERSBURG TO SMITHFIELD THROUGH ROUXVILLE THROUGH ALIWAL NORTH THROUGH JAMES TOWN THROUGH QUEENSTOWN DROP OFF PROCEED TO CATHCAT TO STURTERUHM AND TURN LEFT INTO R346 PROCEED TO KING WILLIAMS TOWN ENTER KING WILLIAMS TOWN MAIN TAXI RANK DROP OFF AND LOAD,

RETURN BACK THE SAME ROUTE.

7.1.1.7. CARLETONVILLE MAIN TAXI RANK (Origin), Umtata Main Rank (Destination) -

GPWRDM(CALLDTA)0207(10000M30014B10124667)FROM WEDELA MAIN TAXI RANK LOAD, TURN LEFT INTO BLYVOOR ROAD TURN RIGHT INTO N12 HIGH WAY TO POTCHESTROOM TURN LEFT INTO R501 TO VILJOENSKROON TURN RIGHT INTO R59 AND PROCEED TO BOTHAVILLE, TURN RIGHT INTO R30 VIA BOTHAVILLE, ELANDSRIDGE, ODENDAAL, WELKOM, THENUISSEN, BRANDFORT INTO N1 HIGHWAY IN BLOEMFONTEIN TURN LEFT INTO CHURCH STREET, TURN RIGHT INTO N6, PASS REDDERSBURG, SMITHFIELD, ROUXVILLE DROP OFF, ALIWAL NORTH DROP OFF, JAMESTOWN, QUEENSTOWN, TURN LEFT INTO R61, PASS QAMATA, COFIMVABA DROP OFF AND LOAD, TSOMO DROP AND LOAD, NGQAMAKWE DROP AND LOAD INTO N2 HIGH WAY THROUGH BUTTERWORTH DROP AND LOAD, IDUTYWA DROP AND LOAD, QUNU TO UMTATA MAIN TAXI RANK

ALTERNATIVELY ALIWAL NORTH TURN LEFT INTO R58 PASS LADY GREY PASS AND DROP OFF AT BARKLEY EAST AND PROCEED TO ELLIOT DROP OFF TURN RIGHT INTO R56 TURN LEFT INTO CALA ROAD TURN LEFT INTO ENGCOBO DRO OFF TURN LEFT INTO R61 THROUGH ENGCOBO PROCEED TO UMTATA MAIN TAXI RANK DROP OFF AND LOAD,

RETURN BACK THE SAME ROUTE.

- 7.1.1.8. CARLETONVILLE MAIN TAXI RANK (Origin), Matatiele Taxi Rank (Destination) -GPWRDM(CALLDTA)0202(10000M30012Z10124664)FROM CARLTONVILLE TAXI RANK LOAD,TURN RIGHT TO ANNAN ROAD AND PROCEED TO R500 PROCEED PASS FOCHVILLE, TURN LEFT TO SEBOKENG ROAD UNTIL T-JUNTION AND TURN RIGHT TO VANDEBIJL ROAD PROCEED TO FOUR WAY STOP AND TURN LEFT TO R54, PROCEED PASS VILIERS, TURN RIGHT TO NAND PROCEED TO FOUR WAY STOP AND TURN LEFT TO R54, PROCEED PASS VILIERS, TURN RIGHT TO N3, PROCEED PASS WADEN, HARRYSMITH, MOUNTROSE, ESCORT, MOOI RIVER TO HARWICK, TURN LEFT AT T- JUNTION ,TURN RIGHT TO R617, PASS BULWER, UNDERBURG,SWARTBERG TO KOKSTAD AND TURN RIGHT TO R56 PASS CERDAVIWME TO MATATIELE MAIN TAXI RANK OFF AND LOAD. RETURN THE SAME ROUTE TO CARLETONVILLE MAIN TAXI RANK.
- 7.1.1.9. CARLETONVILLE MAIN TAXI RANK (Origin), Butterworth AA (Mnquma Rural) (Destination) -GPWRDM(CALLDTA)0205(10000M3202OR10124665)FROM WEDELA MAIN TAXI RANK LOAD, THROUGH MPONENG MINE TURN LEFT INTO N12 PROCEED TURN RIGHT INTO R500 PASS FOCHVILLE TO PARYS TURN RIGHT INTO BREE STREET INTO R721 VREDEFORD R721 KROONSTAD TURN LEFT INTO N1 PASS VENTERSBURG PASS WINBURG PROCEED TO BLOEMFONTEIN TURN LEFT INTO N6 REDERSBURG TO SMITHFIELD THROUGH ROUXVILLE THROUGH ALIWAL NORTH THROUGH JAMES TOWN THROUGH QUEENSTOWN, TURN RIGHT TO COFIMVABA, PASS TSOMO, MQANDULI, TURN LEFT TO BUTTERWORTH MAIN TAXI RANK OFF LOAD AND LOAD. RETURN BACK SAME ROUTE REVERSED ROUTES THROUGH TOWNS AND CITIES AND ROUTE PER AGREEMENT.
- 7.1.1.1 CARLETONVILLE MAIN TAXI RANK (Origin), WESTERN DEEP MINE SHAFT 2,3,9 MINES (Destination) -GPWRDMCALLDTA0203(10000M1001IG00050843)CARLETONVILLE MAIN TAXI RANK, LOAD, TURN LEFT INTO OSMIUM STREET, TURN RIGHT INTO ANNAN ROAD, PROCEED TO CALTON JONES, OFFLOAD AND LOAD, PROCEED 007, OFFLOAD AND LOAD,PROCEED TO R500 TO LESLEY WILLIAM, OFFLOAD AND PICK UP, TURN RIGHT INTO WESTERN DEPP LEVEL BOOM GATE, PROCEED TO MINE SHAFTS 2,3,9 TAXI RANK, DROP OFF AND LOAD, RETURN THE SAME USING ROUTE
- 7.1.1.1 CARLETONVILLE MAIN TAXI RANK (Origin), ELANDSRAND MINE TEMPORARY TAXI RANK (Destination) -GPWRDMCALLDTA0222(10000M1001IH00050844)FROM CARLTONVILLE MAIN TAXI RANK, LOAD TURN RIGHT INTO OSMIUM STREET, TURN LEFT INTO RADIUM STREET, TURN RIGHT INTO KAOLIN STREET, ENTER DOLLOMITE STREET, PROCEED UNTIL T-JUNX, TURN RIGHT INTO POSCHEFSTROOM ROAD, PROCEED UNTILL BLYFOR MINE, PROCEED UNTIL ELANDRAND MINE BOOM GATE, PROCEED AND ENTER THE ELANDSRAND MINE TAXI RANK, DROP OFF AND LOAD, AND RETURN BACK THE SAME ROUTE.
- 7.1.1.1 KHUTSONG MAIN TAXI RANK (Origin), ELANDSRAND GOLD MINE TAXI RANK (Destination) -GPWRDMCALLDTA0223(1001II1001HC00050845)AFROM KHUTSONG TAXI RANK, LOAD, PROCEED STRAIGHT TO FOURWAY AND TURN LEFT INTO WONDERFONTEIN ROAD. AT THE T-JUNCTION, TURN RIGHT TO R500 ROAD, PROCEED OVER THE HIGH-WAY, PROCEED STRAIGHT TO ADA STREET, STRAIGHT TO CARBON STREET. AT THE ROBOT, TURN RIGHT TO ONYX DRIVE AND TURN LEFT INTO REDIUM STREET, AT T-JUNCTION, TURN RIGHT TO KAOLIN STREET, AT THE FOURWAY STOP TURN INTO DOLOMITE. PROCEED STRAIGHT TO T-JUNCTION, TURN RIGHT INTO POTCH & J-BURG ROAD, PROCEED AND TURN LEFT INTO BLYVOOR ROAD, PROCEED TO ELANDSRAND ROAD AND TURN LEFT TO ELANDSRAND GOLD MINE, DROP OFF AND LOAD, AND RETURN BACK SAME ROUTE TO KHUTSONG TAXI RANK.

1) AOGPGP0121699 2) NJ NTOYI 5608140293080 0	3) P O BOX 1739, CARLTONVILLE, CARLTONVILLE, 2500 CARLETONVILLE LOCAL AND LONG DISTANCE TAXI ASSOCIATION
4) not available New OL6)	5) 1 x 15 (Seating) Gazette Number: GPGWR279(NEW APPLICATIONS) (02 May 2017)

7.1.) Proposed List of Routes

7.1.1.) Minibus taxi-type service

7.1.1.1. CARLETONVILLE MAIN TAXI RANK (Origin), WESTERN DEEP MINE SHAFT 2,3,9 MINES (Destination) -GPWRDMCALLDTA0203(10000M1001IG00050843)CARLETONVILLE MAIN TAXI RANK, LOAD, TURN LEFT INTO

OSMIUM STREET, TURN RIGHT INTO ANNAN ROAD, PROCEED TO CALTON JONES, OFFLOAD AND LOAD, PROCEED 007, OFFLOAD AND LOAD, PROCEED TO R500 TO LESLEY WILLIAM, OFFLOAD AND PICK UP, TURN RIGHT INTO WESTERN DEPP LEVEL BOOM GATE, PROCEED TO MINE SHAFTS 2,3,9 TAXI RANK, DROP OFF AND LOAD, RETURN THE SAME USING ROUTE

- 7.1.1.2. CARLETONVILLE MAIN TAXI RANK (Origin), ELANDSRAND MINE TEMPORARY TAXI RANK (Destination) -GPWRDMCALLDTA0222(10000M1001IH00050844)FROM CARLTONVILLE MAIN TAXI RANK, LOAD TURN RIGHT INTO OSMIUM STREET, TURN LEFT INTO RADIUM STREET, TURN RIGHT INTO KAOLIN STREET, ENTER DOLLOMITE STREET, PROCEED UNTIL T-JUNX, TURN RIGHT INTO POSCHEFSTROOM ROAD, PROCEED UNTILL BLYFOR MINE, PROCEED UNTIL ELANDRAND MINE BOOM GATE, PROCEED AND ENTER THE ELANDSRAND MINE TAXI RANK, DROP OFF AND LOAD, AND RETURN BACK THE SAME ROUTE.
- 7.1.1.3. KHUTSONG MAIN TAXI RANK (Origin), ELANDSRAND GOLD MINE TAXI RANK (Destination) -GPWRDMCALLDTA0223(1001II1001HC00050845)AFROM KHUTSONG TAXI RANK, LOAD, PROCEED STRAIGHT TO FOURWAY AND TURN LEFT INTO WONDERFONTEIN ROAD. AT THE T-JUNCTION, TURN RIGHT TO R500 ROAD, PROCEED OVER THE HIGH-WAY, PROCEED STRAIGHT TO ADA STREET, STRAIGHT TO CARBON STREET. AT THE ROBOT, TURN RIGHT TO ONYX DRIVE AND TURN LEFT INTO REDIUM STREET, AT T-JUNCTION, TURN RIGHT TO KAOLIN STREET, AT THE FOURWAY STOP TURN INTO DOLOMITE. PROCEED STRAIGHT TO T-JUNCTION, TURN RIGHT INTO POTCH & J-BURG ROAD, PROCEED AND TURN LEFT INTO BLYVOOR ROAD, PROCEED TO ELANDSRAND ROAD AND TURN LEFT TO ELANDSRAND GOLD MINE, DROP OFF AND LOAD, AND RETURN BACK SAME ROUTE TO KHUTSONG TAXI RANK.
- 7.1.1.4. CARLETONVILLE MAIN TAXI RANK (Origin), Matatiele Taxi Rank (Destination) -GPWRDM(CALLDTA)0202(10000M30012Z10124664)FROM CARLTONVILLE TAXI RANK LOAD, TURN RIGHT TO ANNAN ROAD AND PROCEED TO R500 PROCEED PASS FOCHVILLE, TURN LEFT TO SEBOKENG ROAD UNTIL T-JUNTION AND TURN RIGHT TO VANDEBIJL ROAD PROCEED TO FOUR WAY STOP AND TURN LEFT TO R54, PROCEED PASS VILIERS, TURN RIGHT TO N3, PROCEED PASS WADEN, HARRYSMITH, MOUNTROSE, ESCORT, MOOI RIVER TO HARWICK, TURN LEFT AT T- JUNTION ,TURN RIGHT TO R617, PASS BULWER, UNDERBURG,SWARTBERG TO KOKSTAD AND TURN RIGHT TO R56 PASS CERDAVIWME TO MATATIELE MAIN TAXI RANK OFF AND LOAD.
 - RETURN THE SAME ROUTE TO CARLETONVILLE MAIN TAXI RANK.
- 7.1.1.5. CARLETONVILLE MAIN TAXI RANK (Origin), Butterworth AA (Mnquma Rural) (Destination) -GPWRDM(CALLDTA)0205(10000M3202OR10124665)FROM WEDELA MAIN TAXI RANK LOAD, THROUGH MPONENG MINE TURN LEFT INTO N12 PROCEED TURN RIGHT INTO R500 PASS FOCHVILLE TO PARYS TURN RIGHT INTO BREE STREET INTO R721 VREDEFORD R721 KROONSTAD TURN LEFT INTO N1 PASS VENTERSBURG PASS WINBURG PROCEED TO BLOEMFONTEIN TURN LEFT INTO N6 REDERSBURG TO SMITHFIELD THROUGH ROUXVILLE THROUGH ALIWAL NORTH THROUGH JAMES TOWN THROUGH QUEENSTOWN, TURN RIGHT TO COFIMVABA, PASS TSOMO, MQANDULI, TURN LEFT TO BUTTERWORTH MAIN TAXI RANK OFF LOAD AND LOAD. RETURN BACK SAME ROUTE REVERSED ROUTES THROUGH TOWNS AND CITIES AND ROUTE PER AGREEMENT.
- 7.1.1.6. CARLETONVILLE MAIN TAXI RANK (Origin), King Williams Town NU (Amahlati Rural) (Destination) -GPWRDM(CALLDTA)0209(10000M3204KM10124666)FROM WEDELA MAIN TAXI RANK LOAD, THROUGH MPONENG MINE TURN LEFT INTO N12 PROCEED TURN RIGHT INTO R500 PASS FOCHVILLE TO PARYS TURN RIGHT INTO BREE STREET INTO R721 VREDEFORD R721 KROONSTAD TURN LEFT INTO N1 PASS VENTERSBURG PASS WINBURG PROCEED TO BLOEMFONTEIN TURN LEFT INTO N6 REDERSBURG TO SMITHFIELD THROUGH ROUXVILLE THROUGH ALIWAL NORTH THROUGH JAMES TOWN THROUGH QUEENSTOWN DROP OFF PROCEED TO CATHCAT TO STURTERUHM AND TURN LEFT INTO R346 PROCEED TO KING WILLIAMS TOWN ENTER KING WILLIAMS TOWN MAIN TAXI RANK DROP OFF AND LOAD,

RETURN BACK THE SAME ROUTE.

7.1.1.7. CARLETONVILLE MAIN TAXI RANK (Origin), Umtata Main Rank (Destination) -GPWRDM(CALLDTA)0207(10000M30014B10124667)FROM WEDELA MAIN TAXI RANK LOAD, TURN LEFT INTO BLYVOOR ROAD TURN RIGHT INTO N12 HIGH WAY TO POTCHESTROOM TURN LEFT INTO R501 TO VILJOENSKROON TURN RIGHT INTO R59 AND PROCEED TO BOTHAVILLE, TURN RIGHT INTO R30 VIA BOTHAVILLE, ELANDSRIDGE, ODENDAAL, WELKOM, THENUISSEN, BRANDFORT INTO N1 HIGHWAY IN BLOEMFONTEIN TURN LEFT INTO CHURCH STREET, TURN RIGHT INTO N6, PASS REDDERSBURG, SMITHFIELD, ROUXVILLE DROP OFF, ALIWAL NORTH DROP OFF, JAMESTOWN, QUEENSTOWN, TURN LEFT INTO R61, PASS QAMATA, COFIMVABA DROP OFF AND LOAD, TSOMO DROP AND LOAD, NGQAMAKWE DROP AND LOAD INTO N2 HIGH WAY THROUGH BUTTERWORTH DROP AND LOAD, IDUTYWA DROP AND LOAD, QUNU TO UMTATA MAIN TAXI RANK

ALTERNATIVELY ALIWAL NORTH TURN LEFT INTO R58 PASS LADY GREY PASS AND DROP OFF AT BARKLEY EAST AND PROCEED TO ELLIOT DROP OFF TURN RIGHT INTO R56 TURN LEFT INTO CALA ROAD TURN LEFT

INTO ENGCOBO DRO OFF TURN LEFT INTO R61 THROUGH ENGCOBO PROCEED TO UMTATA MAIN TAXI RANK DROP OFF AND LOAD, RETURN BACK THE SAME ROUTE.

- 7.1.1.8. CARLETONVILLE MAIN TAXI RANK (Origin), Ventersdorp Main Rank (Destination) -GPWRDM(CALLDTA)0212(10000M60011M10124668)FROM CARLTONVILLE TAXI RANK LOAD, PROCEED STRAIGHT TO ONYX DRIVE, TURN LEFT TO ANNAN ROAD AND ENTER R501 TO POTCHEFSTROOM ROAD. TURN RIGHT AND CROSS THE RAILWAY LINE THROUGH WELVERDIEN TO R30 ROAD PROCEEDING TO KLERKSKRAAL. AT THE T-JUNCTION, TURN LEFT TO R47 TO VENTERSDORP AND TURN RIGHT TO DE LANGE STREET, PROCEED STRAIGHT INTO VENTERSDORP TAXI RANK OFF LOAD AND LOAD AND RETURN BACK THE SAME ROUTE
- 7.1.1.9. CARLETONVILLE MAIN TAXI RANK (Origin), Umzimkhulu Taxi Rank (Destination) -GPWRDM(CALLDTA)0225(10000M20012T10124674)FROM CARLETONVILLE MAIN TAXI RANK LOAD, TURN LEFT INTO BLYVOOR ROAD PROCEED TURN LEFT INTO N12 PROCEED INTO N3 PASS VILLIERS TURN LEFT PASS HARRISMITH PASS VAN REENEN PASS ESCORT PASS MOOI RIVER PASS HOWICK PROCEED TO PIETERMARITZBURG INTO R56 TO UMZIMKHULU DROP OFF AND LOAD. AND BACK WITH R56 PROCEED TO IXOPO ENTER R612 THROUGH NYBROOK ENTER R617 TO BULWER AND BACK THE SAME ROUTE.
- 7.1.1.1 CARLETONVILLE MAIN TAXI RANK (Origin), Mount Frere (Destination) -GPEMM(CALLDTA)0201(10000M3100O310124675)FROM CARLETONVILLE TAXI RANK LOAD, TURN RIGHT TO ANNAN ROAD AND PROCEED STRAIGHT INTO R500 PROCEED STRAIGHT AND PASS FOCHVILLE, TURN LEFT TO SEBOKENG ROAD UNTIL T-JUNTION, TURN RIGHT TO VANDEBIJL ROAD PROCEED TO FOUR WAY STOP AND TURN LEFT TO R54, PROCEED PASS VILIERS, TURN RIGHT TO N3, PROCEED PASS WADEN, HARRYSMITH, MOUNTROSE, ESCORT, MOOI RIVER TO HARWICK, TURN LEFT AT T-JUNTION , TURN RIGHT TO R617, PASS BULWER, UNDERBURG, SWARTBERG TO KOKSTAD, PROCEED STRAIGHT TO N2, PASS MOUNT AYLIEFF, NTABANKULU TO MOUNT FRERE TAXI RANK OFF LOAD AND LOAD. RETURN BACK THE SAME ROUTE TO CARLETONVILLE MAIN TAXI RANK.
- 7.1.1.1 CARLETONVILLE MAIN TAXI RANK (Origin), Lusikisiki Taxi Rank (Destination) -GPWRDM(CALLDTA)0206(10000M3001EN10124676)FROM CARLTONVILLE TAXI RANK LOAD, TURN RIGHT TO ANNAN ROAD AND PROCEED TO R500 PROCEED PASS FOCHVILLE, TURN LEFT TO SEBOKENG ROAD UNTIL T-JUNTION AND TURN RIGHT TO VANDEBIJL ROAD PROCEED TO FOUR WAY STOP AND TURN LEFT TO R54, PROCEED PASS VILIERS, TURN RIGHT TO N3, PROCEED PASS WADEN, HARRYSMITH, MOUNTROSE, ESCORT, MOOI RIVER TO HARWICK, TO PETERMARITZBURG, PROCEED TO SISULU STREET, TURN RIGHT TO R56 PASS RICHMOND, IXOPO, UMZIMKHULU, KORKSTAD PROCEED TO N2 AND TURN LEFT TO MAKUSHINI PROCEED INTO R61 TO BIZANA PASS FLAGSTAFF, PROCEED TO LUSIKISIKI OFF LOAD AND LOAD RANK. RETURN BACK THE SAME ROUTE.
- 7.1.1.1 CARLETONVILLE MAIN TAXI RANK (Origin), Maseru Bridge Taxi Rank(Ladybrand) (Destination) -GPWRDM(CALLDTA)0208(10000M7000VD10124784)FROM CARLETONVILLE MAIN TAXI RANK LOAD, TURN RIGHT INTO OXYN DRIVE, TURN RIGHT INTO ANNAN STREET, PROCEED AND JOIN R500, PROCEED STRAIGHT AND TURN LEFT INTO R50, PROCEED STRAIGHT AND TURN RIGHT INTO R553 PROCEED AND TURN LEFT INTO R57 TO HEILBRON, TURN LEFT INTO LANGMARK STREET, PROCEED STRAIGHT AND JOIN R57, TURN RIGHT INTO R707, PROCEED AND PASS LENDELY,ARLINGTON, PROCEED AND TURN RIGHT INTO N5, PASS THROUGH SENEKAL AND DROP OFF, PROCEED AND TURN LEFT INTO R707, PROCEED TO MAQUARD, PROCEED AND TURN LEFT INTO R708 TO CLOCOLAN, TURN RIGHT INTO R26, PROCEED TO LADYBRAND, TURN LEFT INTO N8 PROCEED STRAIGHT INTO MASERU BORDER POST TAXI RANK DROP OFF AND LOAD.

RETURN BACK SAME ROUTE TO CARLETONVILLE

MAIN TAXI RANK.

1) AOGPGP0121699 1	2) NJ NTOYI 5608140293080	2500 CARLETO	, CARLTONVILLE, CARLTONVILLE, DNVILLE LOCAL AND LONG XI ASSOCIATION
 4) not available 6) 	New OL	5) 1 x 14 (Seating) Gazette Number:) GPGWR279(NEW APPLICATIONS) (02 May 2017)

7.1.) Proposed List of Routes

7.1.1.) Minibus taxi-type service

7.1.1.1. CARLETONVILLE MAIN TAXI RANK (Origin), WESTERN DEEP MINE SHAFT 2,3,9 MINES (Destination) -GPWRDMCALLDTA0203(10000M1001IG00050843)CARLETONVILLE MAIN TAXI RANK, LOAD, TURN LEFT INTO OSMIUM STREET, TURN RIGHT INTO ANNAN ROAD, PROCEED TO CALTON JONES, OFFLOAD AND LOAD, PROCEED 007, OFFLOAD AND LOAD,PROCEED TO R500 TO LESLEY WILLIAM, OFFLOAD AND PICK UP, TURN RIGHT INTO WESTERN DEPP LEVEL BOOM GATE, PROCEED TO MINE SHAFTS 2,3,9 TAXI RANK, DROP OFF

AND LOAD, RETURN THE SAME USING ROUTE

- 7.1.1.2. CARLETONVILLE MAIN TAXI RANK (Origin), ELANDSRAND MINE TEMPORARY TAXI RANK (Destination) -GPWRDMCALLDTA0222(10000M1001IH00050844)FROM CARLTONVILLE MAIN TAXI RANK, LOAD TURN RIGHT INTO OSMIUM STREET, TURN LEFT INTO RADIUM STREET, TURN RIGHT INTO KAOLIN STREET, ENTER DOLLOMITE STREET, PROCEED UNTIL T-JUNX, TURN RIGHT INTO POSCHEFSTROOM ROAD, PROCEED UNTILL BLYFOR MINE, PROCEED UNTIL ELANDRAND MINE BOOM GATE, PROCEED AND ENTER THE ELANDSRAND MINE TAXI RANK, DROP OFF AND LOAD, AND RETURN BACK THE SAME ROUTE.
- 7.1.1.3. KHUTSONG MAIN TAXI RANK (Origin), ELANDSRAND GOLD MINE TAXI RANK (Destination) -GPWRDMCALLDTA0223(1001II1001HC00050845)AFROM KHUTSONG TAXI RANK, LOAD, PROCEED STRAIGHT TO FOURWAY AND TURN LEFT INTO WONDERFONTEIN ROAD. AT THE T-JUNCTION, TURN RIGHT TO R500 ROAD, PROCEED OVER THE HIGH-WAY, PROCEED STRAIGHT TO ADA STREET, STRAIGHT TO CARBON STREET. AT THE ROBOT, TURN RIGHT TO ONYX DRIVE AND TURN LEFT INTO REDIUM STREET, AT T-JUNCTION, TURN RIGHT TO KAOLIN STREET, AT THE FOURWAY STOP TURN INTO DOLOMITE. PROCEED STRAIGHT TO T-JUNCTION, TURN RIGHT INTO POTCH & J-BURG ROAD, PROCEED AND TURN LEFT INTO BLYVOOR ROAD, PROCEED TO ELANDSRAND ROAD AND TURN LEFT TO ELANDSRAND GOLD MINE, DROP OFF AND LOAD, AND RETURN BACK SAME ROUTE TO KHUTSONG TAXI RANK.
- 7.1.1.4. CARLETONVILLE MAIN TAXI RANK (Origin), Butterworth AA (Mnquma Rural) (Destination) -GPWRDM(CALLDTA)0205(10000M3202OR10124665)FROM WEDELA MAIN TAXI RANK LOAD, THROUGH MPONENG MINE TURN LEFT INTO N12 PROCEED TURN RIGHT INTO R500 PASS FOCHVILLE TO PARYS TURN RIGHT INTO BREE STREET INTO R721 VREDEFORD R721 KROONSTAD TURN LEFT INTO N1 PASS VENTERSBURG PASS WINBURG PROCEED TO BLOEMFONTEIN TURN LEFT INTO N6 REDERSBURG TO SMITHFIELD THROUGH ROUXVILLE THROUGH ALIWAL NORTH THROUGH JAMES TOWN THROUGH QUEENSTOWN, TURN RIGHT TO COFIMVABA, PASS TSOMO, MQANDULI, TURN LEFT TO BUTTERWORTH MAIN TAXI RANK OFF LOAD AND LOAD. RETURN BACK SAME ROUTE REVERSED ROUTES THROUGH TOWNS AND CITIES AND ROUTE PER AGREEMENT.
- 7.1.1.5. CARLETONVILLE MAIN TAXI RANK (Origin), Matatiele Taxi Rank (Destination) -GPWRDM(CALLDTA)0202(10000M30012Z10124664)FROM CARLTONVILLE TAXI RANK LOAD,TURN RIGHT TO ANNAN ROAD AND PROCEED TO R500 PROCEED PASS FOCHVILLE, TURN LEFT TO SEBOKENG ROAD UNTIL T-JUNTION AND TURN RIGHT TO VANDEBIJL ROAD PROCEED TO FOUR WAY STOP AND TURN LEFT TO R54, PROCEED PASS VILIERS, TURN RIGHT TO N3, PROCEED PASS WADEN, HARRYSMITH, MOUNTROSE, ESCORT, MOOI RIVER TO HARWICK, TURN LEFT AT T- JUNTION ,TURN RIGHT TO R617, PASS BULWER, UNDERBURG,SWARTBERG TO KOKSTAD AND TURN RIGHT TO R56 PASS CERDAVIWME TO MATATIELE MAIN TAXI RANK OFF AND LOAD. RETURN THE SAME ROUTE TO CARLETONVILLE MAIN TAXI RANK.
- 7.1.1.6. CARLETONVILLE MAIN TAXI RANK (Origin), Umtata Main Rank (Destination) -GPWRDM(CALLDTA)0207(10000M30014B10124667)FROM WEDELA MAIN TAXI RANK LOAD, TURN LEFT INTO BLYVOOR ROAD TURN RIGHT INTO N12 HIGH WAY TO POTCHESTROOM TURN LEFT INTO R501 TO VILJOENSKROON TURN RIGHT INTO R59 AND PROCEED TO BOTHAVILLE, TURN RIGHT INTO R30 VIA BOTHAVILLE, ELANDSRIDGE, ODENDAAL, WELKOM, THENUISSEN, BRANDFORT INTO N1 HIGHWAY IN BLOEMFONTEIN TURN LEFT INTO CHURCH STREET, TURN RIGHT INTO N6, PASS REDDERSBURG, SMITHFIELD, ROUXVILLE DROP OFF, ALIWAL NORTH DROP OFF, JAMESTOWN, QUEENSTOWN, TURN LEFT INTO R61, PASS QAMATA, COFIMVABA DROP OFF AND LOAD, TSOMO DROP AND LOAD, NGQAMAKWE DROP AND LOAD INTO N2 HIGH WAY THROUGH BUTTERWORTH DROP AND LOAD, IDUTYWA DROP AND LOAD, QUNU TO UMTATA MAIN TAXI RANK

ALTERNATIVELY ALIWAL NORTH TURN LEFT INTO R58 PASS LADY GREY PASS AND DROP OFF AT BARKLEY EAST AND PROCEED TO ELLIOT DROP OFF TURN RIGHT INTO R56 TURN LEFT INTO CALA ROAD TURN LEFT INTO ENGCOBO DRO OFF TURN LEFT INTO R61 THROUGH ENGCOBO PROCEED TO UMTATA MAIN TAXI RANK DROP OFF AND LOAD, RETURN BACK THE SAME ROUTE.

7.1.1.7. CARLETONVILLE MAIN TAXI RANK (Origin), King Williams Town NU (Amahlati Rural) (Destination) -GPWRDM(CALLDTA)0209(10000M3204KM10124666)FROM WEDELA MAIN TAXI RANK LOAD, THROUGH MPONENG MINE TURN LEFT INTO N12 PROCEED TURN RIGHT INTO R500 PASS FOCHVILLE TO PARYS TURN RIGHT INTO BREE STREET INTO R721 VREDEFORD R721 KROONSTAD TURN LEFT INTO N1 PASS VENTERSBURG PASS WINBURG PROCEED TO BLOEMFONTEIN TURN LEFT INTO N6 REDERSBURG TO SMITHFIELD THROUGH ROUXVILLE THROUGH ALIWAL NORTH THROUGH JAMES TOWN THROUGH QUEENSTOWN DROP OFF PROCEED TO CATHCAT TO STURTERUHM AND TURN LEFT INTO R346 PROCEED TO KING WILLIAMS TOWN ENTER KING WILLIAMS TOWN MAIN TAXI RANK DROP OFF AND LOAD,

RETURN BACK THE SAME ROUTE.

- 7.1.1.8. CARLETONVILLE MAIN TAXI RANK (Origin), Lusikisiki Taxi Rank (Destination) -
 - GPWRDM(CALLDTA)0206(10000M3001EN10124676)FROM CARLTONVILLE TAXI RANK LOAD, TURN RIGHT TO ANNAN ROAD AND PROCEED TO R500 PROCEED PASS FOCHVILLE, TURN LEFT TO SEBOKENG ROAD UNTIL T-JUNTION AND TURN RIGHT TO VANDEBIJL ROAD PROCEED TO FOUR WAY STOP AND TURN LEFT TO R54, PROCEED PASS VILIERS, TURN RIGHT TO N3, PROCEED PASS WADEN, HARRYSMITH, MOUNTROSE, ESCORT,MOOI RIVER TO HARWICK, TO PETERMARITZBURG, PROCEED TO SISULU STREET, TURN RIGHT TO R56 PASS RICHMOND, IXOPO, UMZIMKHULU, KORKSTAD PROCEED TO N2 AND TURN LEFT TO MAKUSHINI PROCEED INTO R61 TO BIZANA PASS FLAGSTAFF, PROCEED TO LUSIKISIKI OFF LOAD AND LOAD RANK. RETURN BACK THE SAME ROUTE.
- 7.1.1.9. CARLETONVILLE MAIN TAXI RANK (Origin), Maseru Bridge Taxi Rank(Ladybrand) (Destination) -GPWRDM(CALLDTA)0208(10000M7000VD10124784)FROM CARLETONVILLE MAIN TAXI RANK LOAD, TURN RIGHT INTO OXYN DRIVE, TURN RIGHT INTO ANNAN STREET, PROCEED AND JOIN R500, PROCEED STRAIGHT AND TURN LEFT INTO R50, PROCEED STRAIGHT AND TURN RIGHT INTO R553 PROCEED AND TURN LEFT INTO R57 TO HEILBRON, TURN LEFT INTO LANGMARK STREET, PROCEED STRAIGHT AND JOIN R57, TURN RIGHT INTO R707, PROCEED AND PASS LENDELY, ARLINGTON, PROCEED AND TURN RIGHT INTO N5, PASS THROUGH SENEKAL AND DROP OFF, PROCEED AND TURN LEFT INTO R707, PROCEED TO MAQUARD, PROCEED AND TURN LEFT INTO R708 TO CLOCOLAN, TURN RIGHT INTO R26, PROCEED TO LADYBRAND, TURN LEFT INTO N8 PROCEED STRAIGHT INTO MASERU BORDER POST TAXI RANK DROP OFF AND LOAD.

RETURN BACK SAME ROUTE TO CARLETONVILLE

MAIN TAXI RANK.

- 7.1.1.1 CARLETONVILLE MAIN TAXI RANK (Origin), Umzimkhulu Taxi Rank (Destination) -GPWRDM(CALLDTA)0225(10000M20012T10124674)FROM CARLETONVILLE MAIN TAXI RANK LOAD, TURN LEFT INTO BLYVOOR ROAD PROCEED TURN LEFT INTO N12 PROCEED INTO N3 PASS VILLIERS TURN LEFT PASS HARRISMITH PASS VAN REENEN PASS ESCORT PASS MOOI RIVER PASS HOWICK PROCEED TO PIETERMARITZBURG INTO R56 TO UMZIMKHULU DROP OFF AND LOAD. AND BACK WITH R56 PROCEED TO IXOPO ENTER R612 THROUGH NYBROOK ENTER R617 TO BULWER AND BACK THE SAME ROUTE.
- 7.1.1.1 CARLETONVILLE MAIN TAXI RANK (Origin), Ventersdorp Main Rank (Destination) -GPWRDM(CALLDTA)0212(10000M60011M10124668)FROM CARLTONVILLE TAXI RANK LOAD, PROCEED STRAIGHT TO ONYX DRIVE,TURN LEFT TO ANNAN ROAD AND ENTER R501 TO POTCHEFSTROOM ROAD. TURN RIGHT AND CROSS THE RAILWAY LINE THROUGH WELVERDIEN TO R30 ROAD PROCEEDING TO KLERKSKRAAL. AT THE T-JUNCTION, TURN LEFT TO R47 TO VENTERSDORP AND TURN RIGHT TO DE LANGE STREET,PROCEED STRAIGHT INTO VENTERSDORP TAXI RANK OFF LOAD AND LOAD AND RETURN BACK THE SAME ROUTE
- 7.1.1.1 CARLETONVILLE MAIN TAXI RANK (Origin), Mount Frere (Destination) -GPEMM(CALLDTA)0201(10000M3100O310124675)FROM CARLETONVILLE TAXI RANK LOAD, TURN RIGHT TO ANNAN ROAD AND PROCEED STRAIGHT INTO R500 PROCEED STRAIGHT AND PASS FOCHVILLE, TURN LEFT TO SEBOKENG ROAD UNTIL T-JUNTION, TURN RIGHT TO VANDEBIJL ROAD PROCEED TO FOUR WAY STOP AND TURN LEFT TO R54, PROCEED PASS VILIERS, TURN RIGHT TO N3, PROCEED PASS WADEN, HARRYSMITH, MOUNTROSE, ESCORT, MOOI RIVER TO HARWICK, TURN LEFT AT T-JUNTION , TURN RIGHT TO R617, PASS BULWER, UNDERBURG, SWARTBERG TO KOKSTAD, PROCEED STRAIGHT TO N2, PASS MOUNT AYLIEFF, NTABANKULU TO MOUNT FRERE TAXI RANK OFF LOAD AND LOAD. RETURN BACK THE SAME ROUTE TO CARLETONVILLE MAIN TAXI RANK.

- 1) AOGPGP0121547 2) RM LEFATA 6710055253080 9
- 3) P.O.BOX1394, WESTONARIA, WESTONARIA, 1780 Super Cab Transport Association

- 4) not available
- 6)
- New OL

- 5) 1 x 22 (Seating)
- **GPGWR279(NEW APPLICATIONS)** Gazette Number: (02 May 2017)

- 7.1.) Proposed List of Routes
- 7.1.1.) Minibus taxi-type service
- 7.1.1.1. CARLETONVILLE MAIN TAXI RANK (Origin), Maseru Bridge Taxi Rank(Ladybrand) (Destination) -GPWRDM(SCTA)1807(10000M7000VD10153177)FROM CARLTONVILLE TAXI RANK TURN RIHGT INTO ONYX DRIVE, TURN RÍGHT INTO ANNAN ROAD, PROCEED INTO R500 TURN RIHGT INTO BREE STREET AT PARYS, PROCEED AND JOIN R59 TO TO VREEDEFORD AND JOIN VOORTREKER STREET, PROCEED AND JOIN R721 TO KROONSTAD, TURN LEFT INTO N1, OFF RAMP FROM N1 INTO R76 TO STEYNSRUS, PROCEED STRAIHGT AND TURN RIHGT INTO R720, PROCEED AND TURN LEFT INTO R708, PROCEED STRAIHGT AND TURN LEFT IN TO N5, JOIN VOORTREKER STREET IN SENEKAL OFF LOAD, TURN BACK TO N5, PROCEED AND TURN LEFT INTO R707, PROCEED STRAIHGT UNTIL MARQUARD DROP OFF, PROCEED AND TURN LEFT INTO R708 TO CLOCOLAN AND TURN RIHGT INTO EERSTE STRAAT SUID AND PROCEED UNTIL SHELL GARAGE DROP OFF, TURN LEFT TO EESTE STRAAT SUID, TURN RIHGT INTO R708, TURN RIHGT INTO R26, PROCEED STRAIHGT TO LADYBRAND AND TURN RIHGT TO JOUBERT STREET, TURN LEFT INTO PIET RETIEF STREET DROP OFF. PROCEED STRAIHGT INTO R26, PROCEED AND TURN LEFT INTO N8, PROCEED STRAIHGT INTO LADYBRAND RSA BORDER TAXI DROP OFF AND LOAD RETURN BACK THE SAME ROUTE TO CARLTONVILLE TAXI RANK.
- 7.1.1.2. WESTONARIA MAIN TAXI RANK (EDWARD STREET) (Origin), Maseru Bridge Taxi Rank(Ladybrand) (Destination) -GPWRDM(SCTA)1803(1001GU7000VD10153235)FROM WESTONARIA ENGEN GARAGE TEMPORARY ALLOCATED TAXI RANK LOAD, PROCEED INTO DA GAMA STREET, TURN LEFT INTO HARLEM STREET, TURN RIHGT INTO VAN RIEBEECK STREET, TURN LEFT INTO NEPTUNUS STREET, TURN RIGHT INTO R28, TURN RIHGT INTO N12, PROCEED STRAIHGT INTO R500, TURN RIHGT INTO BREE STREET AT PARYS, PROCEED AND JOIN R59 TO TO VREEDEFORD AND JOIN VOORTREKER STREET, PROCEED AND JOIN R721 TO KROONSTART, TURN LEFT INTO N1, OFF RAMP FROM N1 INTO R76 TO STEYNSRUS, PROCEED STRAIHGT AND TURN RIHGT INTO R720, PROCEED AND TURN LEFT INTO R708, PROCEED STRAIHGT AND TURN LEFT IN TO N5, JOIN VOORTREKER STREET IN SENEKAL OFF LOAD, TURN BACK TO N5, PROCEED AND TURN LEFT INTO R707. PROCEED STRAIHGT UNTIL MARQUARD DROP OFF, PROCEED AND TURN LEFT INTO R708 TO CLOCOLAN AND TURN RIHGT INTO EERSTE STRAAT SUID AND PROCEED UNTIL SHELL GARAGE DROP OFF. TURN LEFT TO EESTE STRAAT SUID, TURN RIHGT INTO R708, TURN RIHGT INTO R26, PROCEED STRAIHGT TO LADYBRAND AND TURN RIHGT TO JOUBERT STREET, TURN LEFT INTO PIET RETIEF STREET DROP OFF PROCEED STRAIHGT INTO R26. PROCEED AND TURN LEFT INTO N8. PROCEED STRAIHGT INTO LADYBRAND RSA BORDER TAXI DROP OFF AND LOAD RETURN BACK THE SAME ROUTE TO WESTONAREA TAXI RANK.
- 7.1.1.3. CARLETONVILLE MAIN TAXI RANK (Origin), Maseru Bridge Taxi Rank(Ladybrand) (Destination) GPWRDM(SCTA) 1806(10000M7000VD10153239)FROM CARLTONVILLE TAXI RANK TURN RIHGT INTO ONYX DRIVE, TURN RIGHT INTO ANNAN ROAD, PROCEED INTO R500, TURN LEFT INTO N12 AND PROCEED STRAIHGT AND TURN RIHGT INTO R28 TO POORTJIE, PROCEED STRAIGHT AND TURN RIHGT TO N1, PROCEED STRAIHGT AND OFF RAMP TO R57 TO VANDERBIJLPARK, PROCEED TO SASOLBURG, PROCEED TO HEILBRON, TURN LEFT INTO LANDMARK STREET, PROCEED AND JOIN R57 TO PIETRUS STYN, TURN RIHGT TO R707 TO LINDLEY, PROCEED PASS ARLINGTON, PRCOCEED UNTIL T JUNTION AND TURN RIHGT TO N5, PRCOEED STRAIHGT AND JOIN VOORTREKER STREET SENEKAL DROP OFF, TURN BACK AND JOIN N5, TURN RIHGT INTO R70, PROCEED TO ROSENDAL DROP OFF, PROCEED AND TURN RIHGT INTO R26, PROCEED AND TURN LEFT INTO END STREET, PROCEED STRAIHGT INTO FICKSBURG RSA BORDER TAXI RANK DROP OFF AND LOAD, RETURN BACK THE SAME ROUTE TO CARLTONVILLE TAXI RANK.
- 7.1.1.4. WESTONARIA MAIN TAXI RANK (DAVIES STREET) (Origin), Ficksburg NU (Setsoto Rural) (Destination) -GPWRDM(SCTA)1801(1000V07204V610153240)FROM WESTONARIA ENGEN GARAGE TEMPORARY ALLOCATED TAXI RANK LOAD, PROCEED INTÓ DA GAMA STREET, TURN LEFT INTO HARLEM STREET, TURN RIHGT INTO VAN RIEBEECK STREET, TURN LEFT INTO NEPTUNUS STREET, TURN RIGHT INTO R28 TO POORTJIE, PROCEED STRAIHGT INTO R553 GOLDEN HIHGWAY TURN LEFT INTO R28, PROCEED TO VEREENING AND JOIN BOY LOUW ROAD, PROCEED AND JOIN BEACONSFIELD AVENUE, TURN RIGHT INTO UNION STREET. PROCEED AND TURN LEFT INTO R82 PROCEED STRAIGHT UNTIL AT THE FOURWAY STOP TURN LEFT INTO R57 PROCEED STRAIGHT AND TURN LEFT INTO LANGMARK STREET, PROCEED STRAIGHT ALONG R57 TO PETRUS STYEN , PROCEED STRAIGHT ON R57, TURN RIHGT AT FOURWAY STOP INTO R26, PROCEED STRAIGHT TO BETHLEHEM AND JOIN HOSPITAL ROAD, PROCEED AND JOIN EEUFEES STREET, TURN RIGHT INTO KERK STREET, TURN RIGHT INTO CAMBRIDGE STREET TEMPORARY ALLOCATED TAXI RANK IN BETHTLEM DROP OFF, PROCEED ON CAMBRIDGE AND JOIN R26 PROCEED STRAIGHT AND TURN LEFT INTO RIETZ STREET, PROCEED AND JOIN ROBERTSONS STREET PROCEED STRAIGHT INTO ROBERTONS STREET TEMPORARY ALLOCATED TAXI RANK IN FOURIESBURG DROP OFF, TURN RIGHT INTO DE-LA HAPPER STREET PROCEED STRAIGHT UNTIL FOURWAYS AND JOIN CALEDONSPOORT ROAD

PROCEED INTO CALEDONSPOORT RSA BORDER TEMPORARY ALLOCATED TAXI RANK DROP OFF AND LOAD, RETURN BACK THE SAME ROUTE TO WESTONARIA TAXI RANK.

- 7.1.1.5. WESTONARIA MAIN TAXI RANK (DAVIES STREET) (Origin), Maseru Bridge Taxi Rank(Ladybrand) (Destination) -GPWRDM(SCTA)1804(1000V07000VD10153242)FROM WESTONARIA ENGEN GARAGE TEMPORARY ALLOCATED TAXI RANK LOAD, PROCEED INTO DA GAMA STREET TURN LEFT INTO HARLEM STREET TURN RIGHT INTO VAN RIEBEECK STREET AT THE CIRCLE TURN LEFT INTO NEPTUNUS STREET TURN RIGHT INTO R28 TO POORTJIE, , PROCEED STRAIGHT UPTO R553 GOLDEN HIGHWAY. TURN RIHGT AT THE FOURWAY STOP, PROCEED STRAIGHT ON R553 GOLDEN HIGHWAY, AT THE FOURWAYS STOP TURN LEFT INTO R28 PROCEED STRAIGHT AND TURN RIGHT INTO MAREKA STREET TURN RIGHT INTO PULA GARAGE DROP OFF AND LOAD, RETURN BACK TO R28 (BOY LOUW ROAD) PROCEED AND JOIN BEACONSFIELD AVENUE, TURN RIGHT INTO UNION STREET, TURN LEFT INTO UNION STREET PROCEED AND TURN LEFT INTO R82 PROCEED STRAIGHT UNTIL AT THE FOURWAY STOP TURN LEFT INTO R57 PROCEED STRAIGHT AND TURN LEFT INTO LANGMARK STREET DROP OFF AND LOAD AT HEILBRON TAXI RANK, RETURN BACK INTO LANGMARK STREET PROCEED AND JOIN R57 PROCEED STRAIGHT ALONG R57 AT PETRUS STYEN DROP OFF AND LOAD, PROCEED STRAIGHT ON R57, TEMPORARY ALLOCATED TAXI RANK, PROCEED AND JOIN VILJOEN STREET, TURN LEFT INTO R26, PROCEED STRAIGHT AND JOIN HOSPITAL ROAD, PROCEED AND JOIN EEUFEES STREET, TURN RIGHT INTO KERK STREET, TURN RIGHT INTO CAMBRIDGE STREET TEMPORARY ALLOCATED TAXI RANK IN BETHTLEM DROP OFF AND LOAD, PROCEED ON CAMBRIDGE AND JOIN R26 PROCEED STRAIGHT AND TURN LEFT INTO RIETZ STREET, PROCEED AND JOIN ROBERTSONS STREET PROCEED STRAIGHT INTO ROBERTONS STREET TEMPORARY ALLOCATED TAXI RANK IN FOURIESBURG DROP OFF AND LOAD. TURN RIGHT INTO DE-LA HAPPER STREET PROCEED STRAIGHT UNTIL FOURWAYS AND JOIN CALEDONSPOORT ROAD PROCEED INTO CALEDONSPOORT RSA BORDER TEMPORARY ALLOCATED TAXI RANK DROP OFF AND LOAD. RETURN BACK THE SAME ROUTE UNTIL BETHLEM CAMBRIDGE STREET TEMPORARY ALLOCATED TAXI RANK, TURN RIGHT INTO COMMISSIONER STREET, RETURN BACK THE SAME ROUTE TO WESTONARIA TAXI RANK.
- 7.1.1.6. WESTONARIA MAIN TAXI RANK (DAVIES STREET) (Origin), Ficksburg Bridge Taxi Rank(Ficksburg) (Destination) -GPWRDM(SCTA)1802(1000V07000RB10153253)FROM WESTONARIA ENGEN GARAGE TEMPORARY ALLOCATED TAXI RANK LOAD, PROCEED INTO DA GAMA STREET, TURN LEFT INTO HARLEM STREET, TURN RIHGT INTO VAN RIEBEECK STREET, TURN LEFT INTO NEPTUNUS STREET, TURN RIGHT INTO R28 TO POORTJIE, PROCEED STRAIHGT INTO R553 GOLDEN HIHGWAY TURN LEFT INTO R28, PROCEED TO VEREENING AND JOIN BOY LOUW ROAD, PROCEED AND JOIN BEACONSFIELD AVENUE, TURN RIGHT INTO UNION STREET. PROCEED AND TURN LEFT INTO R82 PROCEED STRAIGHT UNTIL AT THE FOURWAY STOP TURN LEFT INTO R57 PROCEED STRAIGHT AND TURN LEFT INTO LANGMARK STREET IN HEILBRON, PROCEED STRAIGHT ALONG R57 TO PETRUS STYEN, TURN RIHGT TO R707 TO LINDLEY, PROCEED PASS ARLINGTON, PROCEED UNTIL T JUNTION AND TURN RIHGT TO N5, PROEED STRAIHGT AND JOIN VOORTREKER STREET SENEKAL DROP OFF, TURN BACK AND JOIN N5, TURN RIHGT INTO R70, PROCEED TO ROSENDAL DROP OFF, PROCEED AND TURN RIHGT INTO R26, PROCEED AND TURN LEFT INTO END STREET, PROCEED STRAIHGT INTO FICKSBURG BORDER TAXI RANK DROP OFF AND RETURN BACK THE SAME ROUTE TO WESTONARIA ENGEN GARAGE TEMPORARY ALLOCATED TAXI RANK.

JOHANNESBURG

Address to which representations must be submitted: The Secretary, Local Road Transportation Board, Private Bag X12, Johannesburg, 2000, and the respective applicant.

Adres waarheen vertoë gerig moet word: Die Sekretaris, Plaaslike Padvervoerraad, Privaat Sak X12, Johannesburg, 2000, en die betrokke applikant.

Full particulars in respect of each application are open to inspection at the Local Road Transportation Board's office.

Volle besonderhede ten opsigte van elke aansoek lê ter insae by die Plaaslike Padvervoerraad se kantoor.

GPGWR275, GPGWR276, GPGWR280

- 1) AOGPGP0121472 2) BP DLAMINI 6807065317085
- 3) ROOM 214, MOHLAKENG HOSTEL, RANFONTEIN, 1759 RANDFONTEIN TAXI OWNERS ASSOCIATION
 5) 1 x 13 (Seating)

Gazette Number: GPGWR275(TRP) (04 Apr 2017)

- 4) LGPGP01109192 Transfer of OL
- 6)
- 7.1.) Proposed List of Routes
- 7.1.1.) Minibus taxi-type service
- 7.1.1.1. RANDFONTEIN STATION MAIN TAXI RANK (Origin), RIETVLEI EXT 1 & 2 TAXI RANK (Destination) -GPWRDMRATOA1605(1001G11001G400050237)REITVLEI 1 FROM RANDFONTEIN STATION MAIN TAXI RANK, LOAD, TURN LEFT INTO RAILWAY STREET, TURN RIGHT INTO 9TH STREET, TURN LEFT INTO MAIN REEF ROAD, TURN RIGHT INTO R41 ROAD, PROCEED PASS REITVALLEI EXT 2&3, TURN RIGHT INTO SAN PIPER, PROCEED AND TURN LEFT INTO SWANNEVILL MAIN TAXI RANK, DROP OFF AND LOAD. RETURN USING THE SAME ROUTE. REITVLEI 2 FROM RANDFONTEIN STATION MAIN TAXI RANK, LOAD TURN LEFT INTO RAILWAY STREET, TURN RIGHT INTO 9TH STREET. TURN LEFT INTO MAIN REEF ROAD. TURN RIGHT INTO RAILWAY STREET, TURN RIGHT INTO 9TH STREET. TURN LEFT INTO MAIN REEF ROAD. TURN RIGHT INTO RAILWAY STREET, TURN RIGHT INTO 9TH STREET. TURN LEFT INTO MAIN REEF ROAD. TURN RIGHT INTO R41 ROAD. PROCEED AND TURN RIGHT

9TH STREET, TURN LEFT INTO MAIN REEF ROAD, TURN RIGHT INTO R41 ROAD, PROCEED AND TURN RIGHT INTO BASHAAD AVENUE, DROP OFF, TURN RIGHT INTO THIRD AVENUE, DROP OFF, PROCEED AND TURN LEFT INTO REITVALEI MAIN TAXI RANK, DROP OFF AND LOAD BACK THE SAME ROUTE.

7.1.1.2. RANDFONTEIN STATION MAIN TAXI RANK (Origin), PARK CITY MAIN TAXI RANK (Johannesburg) (Destination) -GPWRDMRATOA1604(1001G11000Z710050239)DEPARTURE FROM RANDFONTEIN STATION MAIN TAXI RANK, LOAD, TURN LEFT INTO RAILWAY STREET, PROCEED AND TURN RIGHT INTO NINETH STREET PROCEED AND TURN LEFT INTO R28 (MAIN REEF ROAD) UP TO THE ROBOTS, TURN RIGHT INTO R41, PROCEED AND PASS RIETVALLEI, PROCEED PASS LERATONG FOUR-WAY STOP, PROCEED PASS WITPOORTJIE, PROCEED PASS ROODEPOORT, PROCEED PASS ROBERTVILLE DROP OFF, PROCEED HIGHGATE DROP OFF, PROCEED PASS CRISIS STATION DROP OFF, PROCEED PASS LANGLAAGTE STATION, PROCEED PASS FORDSBURG, DROP OFF, PROCEED INTO MARKET STREET, PROCEED PASS WEST STREET DROP OFF, PROCEED PASS SOUR STREET, PROCEED PASS TO LOVEDAY STREET DROP OFF, PROCEED TO RISSIK STREET, DROP OFF, PROCEED TO KERK STREET DROP OFF, PROCEED AND TURN RIGHT INTO DE VILILERS, TURN LEFT INTO WANDERERS MAIN TAXI RANK, DROP OFF AND LOAD.

RETURN FROM PARK CITY TAXI RANK, TURN LEFT INTO WANDERERS STREET LEFT INTO WOLMARANS, PROCEED AND JOIN SMITH STREET, PROCEED AND JOIN M2 WEST, PROCEED TO MAIN REEF ROAD IN ROODEPOORT, PROCEED TO R41 UP TO RANDFONTEIN MAIN REEF ROAD, TURN LEFT INTO R28, TURN RIGHT INTO 8TH STREET TURN LEFT INTO RAILWAY STREET, TURN RIGHT INTO RANDFONTEIN MAIN TAXI RANK.

7.1.1.3. MOHLAKENG MAIN TAXI RANK (@ Four Square shopping complex) (Origin), RANDFONTEIN STATION MAIN TAXI RANK (and Village Street Taxi Rank) (Destination) - GPWRDMRATOA1601(1001FZ1001G000050240)FROM MOHLAKENG FOUR SQUARE MAIN TAXI RANK, LOAD, TURN LEFT INTO RALERATA STREET AND PROCEED THROUGH RALERATA STREET AND TURN LEFT INTO R559, AT 4-WAY STOP TURN RIGHT INTO R28, TURN RIGHT INTO FIRST STREET, PROCEED AND TURN LEFT INTO FEDLER STREET, TURN LEFT INTO RANDFONTEIN STATION MAIN TAXI RANK, DROP OFF AND LOAD. RETURN SAME ROUTE

ALTERNATIVELY AFTER R28, PROCEED AND TURN LEFT INTO SECOND STREET, TURN RIGHT INTO VILLAGE STREET, DROP OFF AND LOAD AT VILLAGE TAXI RANK, PROCEED AND TURN LEFT INTO SUTHERLAND STREET, PROCEED AND TURN RIGHT INTO FEDLER STREET AND TURN LEFT INTO THE RANDFONTEIN STATION MAIN TAXI RANK, DROP OFF AND LOAD.

AND RETURN BACK ON THE SAME ROUTE.

7.1.1.4. MOHLAKENG MAIN TAXI RANK (@ Four Square shopping complex) (Origin), KRUGERSDORP STATION MAIN TAXI RANK (Destination) - GPWRDMRATOA1627(1001FZ1001GA10050242)FROM MOHLAKENG FOUR SQUARE MAIN TAXI RANK, LOAD, TURN LEFT INTO RALERATA STREET, PROCEED AND TURN LEFT INTO R559, PROCEED TO FOURWAY STOP, TURN RIGHT INTO R28, PROCEED AND TURN LEFT INTO FIRST STREET, PROCEED TO T-JUNCTION, TURN RIGHT INTO FEDLER STREET, PROCEED INTO RAILWAY STREET, PROCEED TO DELMAS 3-WAY STOP, TURN LEFT INTO R28, PROCEED PASS UNCLE HARRY'S ROADHOUSE, PROCEED PASS ROBENSON STATION, PROCEED MILLSIDE STATION, DROP OFF AND LOAD, PROCEED TO WESTRAND MINE, DROP OFF AND LOAD, TURN LEFT INTO MONUMENT STREET, PROCEED AND TURN RIGHT INTO STATION STREET, DROP OFF AND LOAD, PROCEED AND TURN LEFT INTO KRUGERSDORP STATION MAIN TAXI RANK, PROCEED AND TURN LEFT INTO MARKET STREET, PROCEED AND TURN LEFT INTO COMMISSIONER STREET, PROCEED TO ACKERMANS STORE DROP OFF, PROCEED AND TURN LEFT INTO MONUMENT STREET, PROCEED TO KRUGERSDORP STATION MAIN TAXI RANK, DROP OFF AND LOAD.

RETURN ON SAME ROUTE

- 7.1.1.5. MOHLAKENG MAIN TAXI RANK (@ Four Square shopping complex) (Origin), GREENHILLS/ RANDGATE MAIN TAXI RANK (Destination) GPWRDMRATOA1624(1001FZ1001G900050244)FROM MOHLAKENG MAIN TAXI RANK AT FOURSQUARE SHOPPING MALL, LOAD, TURN LEFT INTO RALERATA STREET, PROCEED AND EXIT MOHLAKENG TOWNSHIP, TURN LEFT INTO R559, PROCEED AND TURN LEFT INTO R28 PROCEED AND JOIN MAIN REEF ROAD, PROCEED AND PASS RANDFONTEIN TOWN, PROCEED TO CENTRAL SHOPPING COMPLEX, DROP OFF AND LOAD, PROCEED AND TURN RIGHT INTO NOORD STREET, PROCEED OVER THE BRIDGE, PASS HOMESTEAD AVENUE, PROCEED AND TURN RIGHT INTO NOORD STREET, PROCEED OVER THE BRIDGE, PASS HOMESTEAD AVENUE, PROCEED AND TURN LEFT INTO GREENHILL AVENUE, DROP OFF AND LOAD, PROCEED TO DELMAS MILLING COMPNY LEFT INTO UNIE STREET, PROCEED TO REGENHILLS MAIN TAXI RANK, DROP OFF AND LOAD, PROCEED AND TURN RIGHT INTO STEGMAN STREET, DROP OFF AND LOAD, PROCEED AND TURN LEFT INTO GREENHILL STREET, PROCEED TO RANGRATE SPAR, DROP OFF AND LOAD, TURN LEFT INTO LAZAAR STREET, PROCEED INTO 6TH STREET, TURN RIGHT INTO TUBBS STREET, PROCEED AND TURN RIGHT INTO SUTHERLAND, PROCEED AND TURN RIGHT INTO RANDFONTEIN STATION MAIN TAXI RANK. RETURN BACK USING SAME ROUTE
- 7.1.1.6. MOHLAKENG MAIN TAXI RANK (@ Four Square shopping complex) (Origin), RANDFONTEIN STATION MAIN TAXI RANK (VIA AUREUS INDUSTRIAL AREA) (Destination) - GPWRDMRATOA1623(1001FZ1001GB00050245)FROM MOHLAKENG MAIN TAXI RANK AT FOUR SQUARE SHOPPING MALL, LOAD, TURN LEFT INTO RALERATA STREET, PROCEED PAST MUNICIPALITY OFFICES, PROCEED EXITING MOHLAKENG LOCATION, TURN LEFT INTO R559, PROCEED AND CROSS R28 FOURWAY-STOP, PROCEED TURN LEFT INTO DODGE STREET, PROCEED TURN LEFT INTO STEYER STREET, PROCEED TO AUREUS, PROCEED TO PANELBEATERS, DROP OFF AND LOAD, PROCEED INTO FEDLER STREET, DROP OFF AND LOAD, PROCEED TURN LEFT INTO THE RANDFONTEIN STATION MAIN TAXI RANK, DROP OFF AND LOAD

ALTERNATIVELY: FROM R559; PROCEED WITH R559 PASS DODGE STREET AND TURN RIGHT INTO BUSSING STREET DROP OFF AND LOAD, PROCEED TO AUREUS, PROCEED AND TURN RIGHT INTO MERCEDES STREET, PROCEED TURN LEFT INTO FEDLER, PROCEED AND TURN LEFT INTO RANDFONTEIN MAIN TAXI RANK, DROP OFF AND LOAD.BACK THE SAME ROUTE

- 7.1.1.7. MOHLAKENG MAIN TAXI RANK (@ Four Square shopping complex) (Origin), COOKE 1,2 & 3 MINE MINI TAXI RANK (Destination) - GPWRDMRATOA1622(1001FZ1001G800050248)FROM MOHLAKENG MAIN TAXI RANK AT FOURSQUARE SHOPPING MALL, LOAD, TURN RIGHT INTO RALERATA STREET, PROCEED PASS MUNICIPALITY OFFICES, PROCEED EXITING MOHLAKENG TOWNSHIP, TURN RIGHT INTO ZUURBEKOM ROAD, PROCEED PASS TOEKOMSRUS, PROCEED PASS MOHLAKENG EXTENSION SEVEN, PROCEED TURN RIGHT INTO COOKE 1 MINI TAXI RANK, DROP OFF AND LOAD, AND TURN BACK TO ZUURBEKOM ROAD, TURN RIGHT INTO ZUURBEKOM ROAD, PROCEED TURN RIGHT INTO R28 (WESTONARIA ROAD), PROCEED AND TURN LEFT INTO COOKE 2 MINI TAXI RANK, DROP OFF AND LOAD, PROCEED TO COOKE 3 MINI TAXI RANK, DROP OFF AND LOAD.BACK SAME ROUTE.
- 7.1.1.8. MOHLAKENG MINI TAXI RANK (Origin), LERATONG HOSPITAL MAIN TAXI RANK (Destination) -GPWRDMRATOA1603(1001G31001FB10050249)FROM MOHLAKENG MINI RANK AT RALERATA STREET, LOAD, PROCEED TO RALERATA STREET, TURN LEFT INTO R559 AND AT 4-WAY STOP TURN RIGHT INTO R28, PROCEED TO MAIN REEF ROAD, TURN RIGHT INTO LISTER STREET, DROP OFF AND LOAD AT SIR ALBERT HOSPITAL, PROCEED TO BHONGWENI VILLAGE, DROP OFF AND LOAD, PROCEED AND TURN RIGHT INTO OLD MAIN REEF ROAD, PROCEED TO AZAADVILLE, DROP OFF AND LOAD, PROCEED PASS POWER STATION, DROP OFF AND LOAD AT KAGISO MALL, PROCEED, PROCEED UNTILL T-JUNCTION, TURN RIGHT INTO GEBA ROAD, PROCEED TO THE ROBOTS, DROP OFF AND LOAD, TURN LEFT INTO MAIN REEF ROAD. PROCEED AND TURN LEFT INTO ADCOCK ROAD, PROCEED AND TURN LEFT INTO LERATONG HOSPITAL MAIN TAXI RANK, DROP OFF AND LOAD.

AND BACK THE SAME ROUTE

ALTERNATIVELY FROM MAIN REEF ROAD, PROCEED PASS LISTER STREET, PROCEED AND TURN RIGHT INTO OLD MAIN REEF ROAD AT UNCLE HARRY'S, PROCEED TO AZAADVILLE, DROP OFF AND LOAD, PROCEED PASS POWER STATION, DROP OFF AND LOAD AT KAGISO MALL, PROCEED, PROCEED UNTILL T-JUNCTION, TURN RIGHT INTO GEBA ROAD, PROCEED TO THE ROBOTS, DROP OFF AND LOAD, TURN LEFT INTO MAIN REEF ROAD. PROCEED AND TURN LEFT INTO ADCOCK ROAD, PROCEED AND TURN LEFT INTO LERATONG HOSPITAL MAIN TAXI RANK, DROP OFF AND LOAD. AND BACK THE SAME ROUTE

AFTER 8:30 AM: DEPARTURE COMMENSES FROM RANDFONTEIN STATION MAIN TAXI RANK AS FOLLOWS: TURN LEFT INTO RAILWAY STREET, PROCEED AND TURN LEFT INTO MAIN REEF ROAD. PROCEED AND TURN RIGHT INTO OLD MAIN REEF, PROCEED TO AZAADVILLE, DROP OFF AND LOAD, PROCEED PASS POWER STATION, DROP OFF AND LOAD AT KAGISO MALL, PROCEED, PROCEED UNTILL T-JUNCTION, TURN RIGHT INTO GEBA ROAD, PROCEED TO THE ROBOTS, DROP OFF AND LOAD, TURN LEFT INTO MAIN REEF ROAD.

PROCEED AND TURN LEFT INTO ADCOCK ROAD, PROCEED AND TURN LEFT INTO LERATONG HOSPITAL MAIN TAXI RANK, DROP OFF AND LOAD AND BACK THE SAME ROUTE

- 7.1.1.9. RANDFONTEIN STATION MAIN TAXI RANK (Origin), KRUGERSDORP STATION MAIN TAXI RANK (Destination) -GPWRDMRATOA1619(1001G11001GA10050250)FROM RANDFONTEIN STATION MAIN TAXI RANK, LOAD, TURN LEFT INTO RAILWAY STREET, PROCEED TO DELMAS 3-WAY STOP, TURN LEFT INTO R28 PASS UNCLE HARRY'S ROADHOUSE, DROP OFF AND LOAD, PROCEED TO ROBENSON STATION, DROP OFF AND LOAD, PROCEED TO MILLSIDE, DROP OFF AND LOAD, PROCEED TO WESTRAND MINE, DROP OFF AND LOAD, PROCEED AND TURN LEFT INTO MONUMENT STREET, PROCEED AND TURN RIGHT INTO STATION STREET, PROCEED TO KRUGERSDORP STATION RANK, PROCEED AND TURN LEFT INTO MARKET STREET, DROP OFF, PROCEED AND TURN LEFT INTO COMMISSIONER, PROCEED TO ACKERMANS STORE, DROP OFF, PROCEED AND TURN LEFT INTO MONUMENT STREET, PROCEED TO ACKERMANS STORE, DROP OFF, PROCEED AND TURN LEFT INTO MONUMENT STREET, PROCEED TO ACKERMANS STORE, DROP OFF, PROCEED AND TURN LEFT INTO MONUMENT STREET, PROCEED AND ENTER THE KRUGERSDORP STATION MAIN TAXI RANK, DROP OFF AND LOAD.
- 7.1.1.1 RANDFONTEIN STATION MAIN TAXI RANK (Origin), WESTGATE SHOPPING MALL MAIN TAXI RANK (Destination) -GPWRDMRATOA1602(1001G11001GC10050251)FROM RANDFONTEIN STATION MAIN TAXI RANK, LOAD, TURN LEFT INTO RAILWAY STREET, TURN LEFT INTO MAIN REEF ROAD R28 AND PROCEED UNTIL ROBOTS, PROCEED AND JOIN WINDSOR ROAD, PROCEED AND TURN RIGHT INTO MAIN REEF ROAD TO ROODEPOORT, TURN LEFT INTO WILGESPRUIT ROAD, TURN RIGHT INTO WESTGATE SHOPPING COMPLEX AND TURN RIGHT AGAIN INTO THE WESTGATE MALL MAIN TAXI RANK, DROP OFF AND LOAD.RETURN USING SAME ROUTE
- 7.1.1.1 RANDFONTEIN STATION MAIN TAXI RANK (Origin), FINSBURY TEMPORARY ALLOCATED TAXI RANK (Destination) GPWRDMRATOA1612(1001G11001G700050253)FROM RANDFONTEIN STATION MAIN TAXI RANK, LOAD, TURN RIGHT INTO STATION STREET, PROCEED AND TURN LEFT INTO 2ND STREET, PROCEED AND TURN RIGHT INTO FEDLER STREET, PROCEED AND TURN RIGHT INTO MERCEDES ROAD, PROCEED AND TURN RIGHT INTO R559, PROCEED UNTIL FOURWAY-STOP, TURN RIGHT KOPER STREET, TURN LEFT INTO AMATOLA STREET, DROP OFF AND LOAD, PROCEED AND TURN RIGHT INTO BLOUBERG STREET, DROP OFF AND LOAD, PROCEED AND TURN RIGHT INTO BLOUBERG STREET, DROP OFF AND LOAD, PROCEED AND TURN RIGHT INTO BLOUBERG STREET, DROP OFF AND LOAD, PROCEED AND TURN RIGHT INTO BLOUBERG STREET, DROP OFF AND LOAD, PROCEED TO MARK STREET PASS FINSBURY TAXI RANK, DROP OFF AND LOAD, PROCEED AND TURN LEFT INTO PEACEHEAVEN TAXI RANK, DROP OFF AND LOAD, PROCEED AND TURN LEFT INTO PEACEHEAVEN TAXI RANK, DROP OFF AND LOAD, PROCEED AND TURN RIGHT INTO STATION STREET, DROP OFF AND LOAD, TURN RIGHT AND JOIN MARK STREET, PROCEED AND TURN RIGHT INTO STATION STREET, DROP OFF AND LOAD, PROCEED AND TURN RIGHT INTO STATION STREET, DROP OFF AND LOAD, PROCEED AND TURN RIGHT INTO STATION STREET, DROP OFF AND LOAD, PROCEED TO VLEIKOP, DROP OFF AND LOAD, PROCEED PASS HIGHWAY SPAR, DROP OFF AND LOAD, PROCEED TO VLEIKOP, DROP OFF AND LOAD, PROCEED UNTILL MARTINS FUNERAL PARLOUR. RETURN BACK THE SAME ROUTE, THROUGH FINSBURY TEMPORARY ALLOCATED TAXI RANK AND BACK TO RANDFONTEIN STATION MAIN TAXI RANK.
- 7.1.1.1 RANDFONTEIN STATION MAIN TAXI RANK (Origin), WESTONARIA MAIN TAXI RANK (DAVIES STREET) (Destination) - GPWRDMRATOA1618(1001G11000VO10050255)FROM RANDFONTEIN STATION MAIN TAXI RANK, LOAD, TURN RIGHT INTO STATION STREET, PROCEED AND TURN LEFT INTO SUTHERLAND STREET, PROCEED AND TURN RIGHT INTO MAIN REEF ROAD PROCEED EXITING RANDFONTEIN TOWN, PROCEED PASS MOHLAKENG, PROCEED PASS DONALDSON DAM, PROCEED PASS BEKKERSDAL ROAD, PROCEED AND TURN RIGHT INTO EDWARD STREET, DROP OFF, PROCEED TO FOURWAY STOP, DROP OFF, PROCEED PASS FOURWAY STOP, PROCEED INTO EDWARD STREET AND ENTER WESTONARIA MAIN TAXI RANK, DROP OFF AND LOAD.

RETURN ROUTE: TURN RIGHT INTO FORBES STREET, TURN LEFT INTO BOTHA STREET, TURN RIGHT INTO EDWARDS, AND PROCEED ON SAME ROUTE AS ON FORWARD TRIP FROM HERE ONWARDS.

- 7.1.1.1 RANDFONTEIN MAIN TAXI RANK (Origin), LENASIA MAIN TAXI RANK (JOHANNESBURG) (Destination) -GPWRDMRATOA1606(1001G51001FY10050256)FROM RANDFONTEIN STATION MAIN TAXI RANK, LOAD, TURN RIGHT INTO STATION STREET, TURN LEFT INTO SUTHERLAND STREET, PROCEED AND TURN RIGHT INTO R28, PROCEED AND TURN LEFT INTO R559, PROCEED AND TURN RIGHT INTO R558, PROCEED AND TURN LEFT INTO LENASIA ROAD, PROCEED AND CROSS RAILWAY LINE, PROCEED AND TURN RIGHT INTO LENASIA DRIVE, DROP OFF, PROCEED AND TURN LEFT INTO ROSE AVENUE, DROP OFF, TURN LEFT INTO LENASIA MAIN TAXI RANK. DROP OFF AND LOAD.RETURN SAME ROUTE
- 7.1.1.1 RANDFONTEIN STATION MAIN TAXI RANK (Origin), VEREENIGING MAIN TAXI RANK (Destination) -GPWRDMRATOA1611(1001G11001GD10050257)FROM RANDFONTEIN STATION MAIN TAXI RANK, LOAD, TURN RIGHT INTO STATION STREET, TURN LEFT INTO SUTHERLAND STREET, PROCEED AND TURN RIGHT INTO R28, PROCEED PASS MOHLAKENG TOWNSHIP, PROCEED PASS WESTONARIA, PROCEED PASS POORTJIE, PROCEED UNTIL T-JUNCTION, TURN RIGHT INTO GOLDEN HIGHWAY, TURN LEFT INTO MOSHOESHOE STREET IMMEDIATELY TURN RIGHT INTO ADAM ROAD, DROP OFF AND LOAD, PROCEED STRAIGHT TO SEBOKENG ZONE 14, DROP OFF AND LOAD, PROCEED TO VEREENIGING MAIN TAXI RANK ON BASE 24, DROP

OFF AND LOAD.RETURN BACK WITH SAME ROUTE.

- 7.1.1.1 RANDFONTEIN STATION MAIN TAXI RANK (Origin), BRANDVLEI MINI TEMPORARY ALLOCATED TAXI RANK (Destination) GPWRDMRATOA1609(1001G11001G600050258)FROM RANDFONTEIN STATION MAIN TAXI RANK, LOAD, TURN RIGHT INTO STATION STREET, TURN LEFT INTO SUTHERLAND STREET, PROCEED TURN LEFT INTO POLLOCK STREET, PROCEED INTO 6TH STREET, PROCEED, TURN RIGHT INTO UNIE STREET IN RANDGATE, DROP OFF AND LOAD, PROCEED TURN LEFT INTO STEGMAN, PROCEED TURN RIGHT INTO BOTHA, PROCEED JOIN R41 PAST MASTER SHOPPING COMPLEX, DROP OFF AND LOAD, PROCEED PAST SUNGATE, DROP OFF AND LOAD, PROCEED UP TO FOURWAY STOP, PROCEED PASS BRADVLEI TEMPORARY ALLOCATED TAXI RANK AND TURN LEFT INTO N14, DROP OFF AND LOAD AT SUNRISE SUPERMARKERT, PROCEED WITH N14 PAST DENNY'S MUSHROOM, DROP OFF AND LOAD, RETURN TO BRANVLEI TEMPORARY ALLOCATED TAXI RANK, DROP OFF AND LOAD AND BACK SAME ROUTE TO RANDFONTEIN STATION MAIN TAXI RANK
- 7.1.1.1 RANDFONTEIN STATION MAIN TAXI RANK (Origin), CARLETONVILLE MAIN TAXI RANK (Destination) -GPWRDMRATOA1613(1001G110000M10050259)FROM RANDFONTEIN STATION MAIN TAXI RANK, LOAD, TURN RIGHT INTO STATION STREET, TURN LEFT INTO SUTHERLAND STREET, TURN RIGHT INTO FEDLER, PROCEED AND TURN RIGHT INTO MERCEDES ROAD, PROCEED AND TURN RIGHT INTO R559, PROCEED PASS FINSBURY, PROCEED PASS HIGHWAY SPAR, PROCEED PASS VLEIKOP, PROCEED AND TURN RIGHT INTO R501, PROCEED PASS BLYBANK, PROCEED AND JOIN RAILWAY STREET, PROCEED AND TURN LEFT INTO ANNAN ROAD, PROCEED AND TURN RIGHT AT FOURWAY STOP INTO ONYX DRIVE, TURN LEFT INTO CARLTONVILLE MAIN TAXI RANK, DROP OFF AND LOAD.RETURN USING SAME ROUTE
- 7.1.1.1 RANDFONTEIN STATION MAIN TAXI RANK (Origin), BARAGWANATH MAIN TAXI RANK (JOHANNESBURG) (Destination) - GPWRDMRATOA1620(1001G11001GE10050260)FROM RANDFONTEIN STATION MAIN TAXI RANK, LOAD, TURN RIGHT INTO STATION STREET, TURN LEFT INTO SUTHERLAND, PROCEED AND TURN RIGHT INTO R28, PROCEED AND TURN LEFT INTO R559, PROCEED AND TURN LEFT INTO ROODEPOORT ROAD, PROCEED UNTIL T-JUNCTION, TURN RIGHT INTO R558, PROCEED TO PROTEA GLEN, DROP OFF, PROCEED AND TURN LEFT INTO REDCURREN STREET, DROP OFF, PROCEED INTO NDABA ROAD, PROCEED TO T-JUNCTION, DROP OFF, TURN LEFT INTO OLD POSCHEFSTROOM ROAD, PROCEED AND TURN LEFT INTO BARAGWANATH MAIN TAXI RANK, DROP OFF AND LOAD.

RETURN BACK USING SAME ROUTE.

1) AOGPGP0121490 2) C NHLAPO 7207045425083 6

4) LGPGP0111429 Transfer of OL

2499 CARLETONVILLE UNITED TAXI ASSOCIATION 5) 1 x 13 (Seating) Gazette Number: GPGWR275(TRP) (04 Apr 2017)

3) 7191 REST IN PEACE, KHUTSONG, WESTRAND,

7.1.) Proposed List of Routes

6)

7.1.1.) Minibus taxi-type service

7.1.1.1. CARLETONVILLE MAIN TAXI RANK (Origin), KHUTSONG EXTENSION 3 MAIN TAXI RANK (NXUMALO STREET) (Destination) - GPWRDMCUTA0303(10000M10000E00049932)FROM CARLETONVILLE MAIN TAXI RANK)TURN RIGHT INTO ONYX DRIVE, PROCEED INTO AGATE STR, TURN RIGHT INTO AGNEW ROAD, TURN LEFT INTO N12 TO JOHANNESBURG, TURN RIGHT INTO R558, TURN LEFT AND PROCEED ACROSS RAILWAY LINE INTO LENASIA DRIVE, ENTER LENASIA MAIN TAXI RANK DROP OFF AND PROCEED INTO NERVANE DRIVE, TURN RIGHT INTO N12, TURN LEFT INTO SOUTH GATE SHOPPING MALL MAIN TAXI RANK, DROP OFF ONLY, RETURN TO N12, PROCEED AND TURN LEFT INTO RISSIK STREET, PROCEED AND TURN RIGHT INTO DE VILLIERS STR.. PROCEED AND TURN LEFT INTO WANDERES STREET, PROCEED AND TURN LEFT INTO PARK CITY MAIN TAXI RANK DROP OFF LOAD

AND BACK SAME ROUTE.

7.1.1.2. CARLETONVILLE MAIN TAXI RANK (Origin), Deelkraal Mine Taxi Rank (Deelkraal) (Destination) -GPWRDMCUTA0319(10000M10000700049935)FROM CARLETONVILLE MAIN TAXI RANK, TURN LEFT INTO ONYX DRIVE. PROCEED AND TURN RIGHT INTO N12/ R29, TURN LEFT INTO WELVERDIEND / EANDSRAND DRIVE, PROCEED AND TURN RIGHT INTO DEELKRAAL DRIVE, PROCEED AND TURN LEFT INTO DEELKRAAL VILLAGE, DROP OFF AND PICK UP AND PROCEED INTO DEELKRAAL MINE MAIN TAXI RANK DROP PICKUP

AND BACK SAME ROUTE.

7.1.1.3. CARLETONVILLE MAIN TAXI RANK (Origin), WELVERDIEND MAIN TAXI RANK (on 10th Avenue) (Destination) -GPWRDMCUTA0304(10000M10000100049945)FROM CARLETONVILLE MAIN TAXI RANK, TURN RIGHT INTO ONYX DRIVE, TURN LEFT INTO ANNAN ROAD, AND TURN LEFT INTO STATION STREET. PROCEED INTO OBERHOLZER MAIN TAXI RANK PICKUP ONLY, AND PROCEED PASS FRIENDLY SUPERMARKET, PROCEED INTO R501, PROCEED PASS WELVERDIEND POLICE STATION, OFFLOAD AND PICK UP, MAKE A U-TURN AT POLICE STATION AND REJOIN R501, TURN LEFT AND CROSS RAIL-LINE INTO 17TH AVENUE, TURN LEFT INTO 10TH AVENUE, TURN RIGHT INTO WELVERDIEND MAIN TAXI RANK AND

RETURN USING SAME ROUTE

7.1.1.4. CARLETONVILLE MAIN TAXI RANK (Origin), KHUTSONG EXTENSION 3 MAIN TAXI RANK (NXUMALO STREET) (Destination) - GPWRDMCUTA0331(10000M10000E00049948)FROM CARLTONVILLE MAIN TAXI RANK, LOAD, TURN RIGHT INTO ONYX DRIVE, TURN LEFT ANNAN ROAD, TURN LEFT INTO SOUTH STREET, TURN RIGHT INTO ADA STREET, PROCEED AND TURN LEFT INTO WELVERDIEND ROAD, TURN LEFT INTO KHUTSONG SOUTH MAIN TAXI RANK. DROP AND PICK UP, TURN RIGHT INTO SOMPANO STREET, PROCEED AND TURN LEFT INTO MOFOBE STREET, TURN LEFT INTO NXUMALO DRIVE, PROCEED AND TURN RIGHT INTO NZWANZWA DRIVE, TURN LEFT INTO NXUMALO DRIVE, PROCEED INTO KHUTSONG MAIN TAXI RANK ON NXUMALO STREET, DROP OFF AND LOAD,

RETURN THE SAME ROUTE

- 7.1.1.5. CARLETONVILLE MAIN TAXI RANK (Origin), Khutsong South Taxi Rank (Khutsong South) (Destination) -GPWRDMCUTA0303A(10000M10000800049949)FROM CARLTONVILLE MAIN TAXI RANK, LOAD, TURN RIGHT INTO ONYX DRIVE, TURN LEFT INTO ANNAN ROAD, PROCEED AND TURN LEFT INTO SOUTH STREET, TURN RIGHT INTO ADA STREET, PROCEED AND TURN RIGHT INTO OBERHOLZER MAIN TAXI RANK, LOAD AND PROCEED PASS TRAFFIC DEPARTMENT AND JOIN R500, TURN LEFT INTO WELVERDIEND ROAD AND PROCEED TO WATERSEDGE GARAGE, DROP OFF, PROCEED TO LIVING GOLD, DROP OFF AND LOAD, PROCEED AND TURN LEFT INTO KHUTSONG SOUTH MAIN TAXI RANK,DROP OFF AND LOAD ALTERNATE TO ROUTE GPWRDMCUTA0303
- 7.1.1.6. CARLETONVILLE MAIN TAXI RANK (Origin), DEPAN FARMS AND BRANDVLEI FARMS (Destination) -GPWRDMCUTA0329(10000M1001F100049951)FROM CARLTONVILLE MAIN TAXI RANK, TURN RIGHT ONXY DRIVE, TURN RIGHT INTO ANNAN ROAD, PROCEED INTO STATION STREET, TURN LEFT INTO VAN ZYL STREET, LOAD, TURN LEFT INTO ADA ROAD, PROCEED INTO R500, PROCEED TO DEPAN FARMS, DROP OFF AND LOAD, PROCEED PASS FOURWAY STOP, TURN RIGHT INTO KRUGERSDORP ROAD, PROCEED TO BRANDTVLEI, DROP OFF AND PICK UP AT BRANDTVLEI GARAGE, MAKE A U-TURN AND RETURN BACK THE SAME ROUTE
- 7.1.1.7. KHUTSONG EXTENSION 3 MAIN TAXI RANK (NXUMALO STREET) (Origin), WELVERDIEND MAIN TAXI RANK (on 10th Avenue) (Destination) GPWRDMCUTA0336(10000E10000100049953)FROM KHUTSONG MAIN TAXI RANK ON NXUMALO STREET, TURN LEFT INTO NZWANZWA DRIVE, PROCEED AND TURN RIGHT INTO SOMPANE DRIVE, PROCEED AND TURN RIGHT INTO WEVERDIEND ROAD, DROP OFF AND LOAD, PROCEED AND TURN LEFT INTO SEVENTEETH AVENUE, TURN RIGHT INTO TENTH AVENUE, PROCEED AND ENTER THE WELVERDIEND MAIN TAXI RANK ON 10TH AVENUE,

RETURN BACK THE SAME ROUTE

7.1.1.8. KHUTSONG EXTENSION 3 MAIN TAXI RANK (NXUMALO STREET) (Origin), Carletonville Taxi Rank (EXT 7& 9) (Destination) - GPWRDMCUTA0334(10000E1001EW00049954)FROM KHUTSONG MAIN TAXI RANK ON NXUMALO STREET, TURN LEFT INTO NZWANZWA DRIVE, PROCEED AND TURN RIGHT INTO SOMPANE DRIVE, TURN LEFT INTO WELVERDIEND ROAD, PROCEED AND TURN RIGHT INTO R500, PROCEED AND TURN LEFT AFTER THE BRIDGE INTO STATION STREET, PROCEED AND TURN LEFT INTO PAUL KRUGER STREET, TURN RIGHT INTO ONYX DRIVE, TURN RIGHT INTO CORRONATION STREET, TURN LEFT INTO BLOUBERG STREET, DROP OFF AND PICK UP ALL THE WAY

AND RETURN ALONG THE SAME ROUTE

7.1.1.9. KHUTSONG EXTENSION 3 MAIN TAXI RANK (NXUMALO STREET) (Origin), Carletonville Taxi Rank (EXT 7& 9) (Destination) - GPWRDMCUTA0335(10000E1001EW00049955)FROM KHUTSONG MAIN TAXI RANK ON NXUMALO STREET, TURN LEFT INTO NZWANZWA DRIVE, PROCEED AND TURN RIGHT INTO SOMPANE DRIVE, TURN LEFT INTO WELVERDIEND ROAD, PROCEED AND TURN RIGHT INTO R500, PROCEED AND TURN LEFT AFTER THE BRIDGE INTO STATION STREET, PROCEED AND TURN LEFT INTO PAUL KRUGER STREET, TURN RIGHT INTO ONYX DRIVE, TURN RIGHT INTO CORRONATION STREET, TURN LEFT INTO BLOUBERG STREET, DROP OFF, PICK UP ALL THE WAY

ON RETURN DROP OFF AND PICK UP AT CHECKER'S STORE

AND RETURN ALONG THE SAME ROUTE

1) AOGPGP0121035 2) NB NETSHITHUTHUNI 72093007810853) 1214 LUSAKA I, SWANEVILLE, KRUGERSDORP, 4 1744 GREATER KRUGERSDORP TAXI

4) LGPGP0199983 Transfer of OL

6)

ASSOCIATION 5) 1 x 13 (Seating)

Gazette Number: GPGWR275(TRP) (04 Apr 2017)

7.1.) Proposed List of Routes

7.1.1.) Minibus taxi-type service

- 7.1.1.1. Kagiso Ext 12 Main Taxi Rank (Origin), Leratong Hospital Main Taxi Rank (Destination) -GPWRDMGKTA0418(1001FC1000CO00050130)FROM KAGISO EXT 12 MAIN TAXI RANK, LOAD, TURN RIGHT INTO GEBA STREET, PROCEED AND TURN RIGHT INTO MAIN REEF ROAD, PROCEED AND TURN LEFT INTO ADCOCK STREET, TURN LEFT INTO THE LERATONG HOSPITAL MAIN TAXI RANK, DROP OFF AND LOAD.RETURN BACK USING SAME ROUTE
- 7.1.1.2. Kagiso Ext 12 Main Taxi Rank (Origin), CHAMDOR PILLANS STREET DROP OFF AND PICK UP POINT (Destination) -GPWRDMGKTA0419(1001FC1001FE00050131)FROM KAGISO EXT 12 MAIN TAXI RANK, LOAD, TURN RIGHT INTO GEBA STREET, TURN LEFT INTO JACOB STREET, PROCEED AND TURN RIGHT INTO FRANSEN STREET, TURN LEFT INTO MCLEAN STREET AND TURN LEFT INTO PILLANS STREET, DROP OFF AND LOAD, PROCEED AND TURN LEFT INTO JACOB STREET, TURN RIGHT INTO GEBA AND PROCEED TO KAGISO EXT 12 MAIN TAXI RANK.
- 7.1.1.3. KAGISO EXT 12, 13, 14 MAIN TAXI RANK AT GEBA STREET (Origin), Monument Shopping Center Taxi Rank (Krugersdorp) (Destination) - GPWRDMGKTA0417(1001FF1000CW00050132)FROM KAGISO EXT 12, 13, 14 MAIN TAXI RANK AT GEBA STREET, LOAD, TURN RIGHT INTO GEBA STREET, TURN LEFT INTO JACOB STREET, AND TURN RIGHT FRASEN STREET, TURN RIGHT INTO MCLEAN, TURN LEFT INTO ADCOCK STREET, PROCEED PASS MAIN STREET, TURN RIGHT INTO BARRAT STREET, TURN LEFT INTO VOORTREKKER ROAD, PROCEED AND TURN RIGHT INTO MONUMENT SHOPPING COMPLEX MAIN TAXI RANK, DROP OFF AND LOAD, RETURN USING THE SAME ROUTE BACK TO KAGISO EXT 12, 13 AND 14 TAXI RANK AT GEBA STREET.
- 7.1.1.4. KAGISO EXT 6 TEMPORARY ALLOCATED TAXI RANK (BOMENO STREET) (Origin), LERATONG HOSPITAL MAIN TAXI RANK (Destination) - GPWRDMGKTA0421(1001FH1001FB00050133)FROM KAGISO EXT 6 TEMPORARY ALLOCATED TAXI RANK, LOAD, PROCEED INTO BOMENO STREET, TURN LEFT INTO UTHWANONG STREET, PROCEED AND TURN RIGHT INTO GEBA STREET, TURN LEFT INTO MAIN REEF ROAD, TURN LEFT INTO ADCOCK STREET, PROCEED AND TURN LEFT INTO LERATONG HOSPITAL MAIN TAXI RANK, DROP OFF AND LOAD.RETURN USING SAME ROUTE.
- 7.1.1.5. Kagiso Ext 12 Main Taxi Rank (Origin), LUIPAARDSVLEI STATION MAIN TAXI RANK (Destination) -GPWRDMGKTA0416(1001FC1000CV00050134)FROM KAGISO EXT.12 MAIN TAXI RANK, LOAD, TURN RIGHT INTO GEBA STREET, PROCEED AND TURN LEFT INTO JACOB STREET, PROCEED AND TURN RIGHT INTO FRANSEN STREET, PROCEED AND TURN RIGHT INTO MACLEAN STREET, PROCEED AND TURN LEFT INTO ADCOCK STREET, PROCEED PASS MAIN REEF ROAD, TURN LEFT INTO BARRAT ROAD, TURN LEFT INTO THE LUIPAARDSVLEI STATION MAIN TAXI RANK, DROP OFF AND LOAD. RETURN USING THE SAME ROUTE BACK TO KAGISO MAIN TAXI RANK
- 7.1.1.6. Kagiso Main Taxi Rank (Kagiso) (Origin), Leratong Hospital Main Taxi Rank (Destination) -GPWRDMGKTA0423(1000CB1000CO00050135)FROM KAGISO MAIN TAXI RANK, LOAD, TURN LEFT INTO KAGISO AVENUE, PROCEED TO KAGISO MALL, DROP OFF, TURN LEFT INTO MAIN REEF AND TURN LEFT NTO ADCOCK STREET, PROCEED AND TURN LEFT INTO LERATONG HOSPITAL MAIN TAXI RANK, DROP OFF AND LOAD. RETURN USING SAME ROUTE.
- 7.1.1.7. KAGISO MAIN TAXI RANK (SONOP GARAGE) (Origin), Johannesburg Temporary allocated Taxi Rank (C/o Plein and King George Street) (Destination) - GPWRDMGKTA0404(1001F91001F710050136)FROM KAGISO MAIN TAXI RANK, LOAD, TURN RIGHT INTO KAGISO AVENUE, PROCEED AND JOIN TUDOR ROAD. TURN LEFT INTO STATION STREET AND TURN RIGHT INTO WINDSOR ROAD, PROCEED AND TURN LEFT INTO LUIPAARD STREET, TURN RIGHT INTO BARRAT ROAD, PROCEED INTO ONTDEKKERS ROAD, PROCEED INTO SMITH STREET, TURN RIGHT INTO KING GEORGE STREET, TURN RIGHT INTO NOORD STREET, DROP OFF AND LOAD.
- 7.1.1.8. Kagiso Main Taxi Rank (Kagiso) (Origin), Chamdor Industrial area (* Round route back to origin) (Destination) -GPWRDMGKTA0403(1000CB1001F600050137)FROM KAGISO MAIN TAXI RANK, LOAD, TURN RIGHT INTO KAGISO AVENUE, TURN RIGHT INTO JACOB STREET, PROCEED AND TURN LEFT INTO FRANSEN STREET, PROCEED AND TURN RIGHT INTO MACLEAN STREET, TURN RIGHT INTO ADCOCK STREET IN CHAMDOR, DROP OFF AND LOAD, TURN BACK AND RETURN BACK USING SAME ROUTE TO KAGISO MAIN TAXI RANK.
- 7.1.1.9. Leratong Hospital Main Taxi Rank (Origin), WITPOORTJIE SHOPPING CENTER MAIN TAXI RANK (Destination) -GPWRDMGKTA0420(1000CO1001FI00050138)FROM LERATONG HOSPITAL MAIN TAXI RANK, LOAD, TURN LEFT INTO ADCOCK STREET, TURN RIGHT INTO SHANNON STREET, TURN LEFT INTO BELL STREET, TURN RIGHT INTO DUBLIN STREET AND TURN RIGHT INTO OLIVER STREET, PROCEED UNTIL PICK N' PAY SHOPPING CENTRE, DROP OFF AND LOAD. RETURN BACK USING SAME ROUTE

- 7.1.1.1 Leratong Hospital Main Taxi Rank (Origin), CHAMDOR DROP OFF AND PICK UP POINT AT FRANSEN STREET (Destination) - GPWRDMGKTA0412(1000CO1001FD00050139)FROM LERATONG HOSPITAL MAIN TAXI RANK, LOAD, TURN LEFT INTO ADCOCK STREET, TURN LEFT INTO MCLEAN STREET, PROCEED AND TURN LEFT INTO FRANSEN STREET, TURN LEFT INTO JACOB STREET AND TURN RIGHT INTO ADCOCK AVENUE, PROCEED AND TURN RIGHT INTO LERATONG HOSPITAL MAIN TAXI RANK.DROP OFF AND PICK UP ALONG THE ROUTE
- 7.1.1.1 KAGISO MAIN TAXI RANK (SONOP GARAGE) (Origin), LERATONG HOSPITAL MAIN TAXI RANK (Destination) -GPWRDMGKTA0410(1001F91001FB00050140)FROM KAGISO SONOP MAIN TAXI RANK, LOAD, TURN RIGHT INTO SEBENZISA STREET, TURN LEFT INTO MOOROSI, TURN LEFT INTO THEMBA STREET, AND TURN LEFT INTO KAGISO AVENUE, AND TURN RIGHT INTO SEBENZISA STREET, AND TURN LEFT INTO GEBA STREET, AND TURN RIGHT INTO JACOB STREET, AND TURN RIGHT INTO ADCOCK STREET, AND ENTER THE LERATONG HOSPITAL MAIN TAXI RANK, DROP OFF AND LOAD AND RETURN USING SAME ROUTE.
- 7.1.1.1 KAGISO MAIN TAXI RANK (SONOP GARAGE) (Origin), PRETORIA STATION MAIN TAXI RANK (BOSMAN STREET) (Destination) - GPWRDMGKTA0407(1001F91001FJ10050141)FROM KAGISO SONOP MAIN TAXI RANK, LOAD, TURN RIGHT INTO KAGISO AVENUE, TURN LEFT INTO STATION ROAD, TURN LEFT INTO WINDSOR STREET, TURN RIGHT INTO PARDEKRAAL ROAD, TURN LEFT INTO LUIPAARD STREET, TURN RIGHT INTO MARKET, PROCEED INTO R28, PROCEED AND JOIN N14, PROCEED UNTIL YOU ENTER BEN SCHOEMAN ROAD, PROCEED AND ENTER PRETORIA AT C-MAXIMUM PRISON ON POTGIETER STREET, TURN RIGHT INTO JACOB MAREE STREET, PROCEED AND ENTER BOSMAN STREET MAIN TAXI RANK, DROP OFF AND LOAD,

ALTENATIVELY,

FROM POTGIETER STREET, TURN LEFT INTO PROES STREET, TURN LEFT INTO JERUSALEM STREET AND PROCEED TO MARABASTAD TAXI RANK, OFFLOAD ONLY AND RETURN BACK TO BOSMAN STATION MAIN TAXI RANK.RETURN BACK THE SAME ROUTE TO KAGISO SONOP MAIN TAXI RANK

7.1.1.1 KAGISO MAIN TAXI RANK (SONOP GARAGE) (Origin), KRUGERSDORP MAIN TAXI RANK (Pretoria Street) (Destination) - GPWRDMGKTA0409(1001F91000CD00050142)FROM KAGISO SONOP MAIN TAXI RANK, LOAD, TURN RIGHT INTO KAGISO AVENUE, PROCEED TO KAGISO 1, TURN RIGHT INTO DASTILE STREET, PROCEED AND TURN LEFT INTO AINSLIE AVENUE, PROCEED AND TURN LEFT INTO MACLEAN STREET, PROCEED AND TURN RIGHT INTO TUDOR ROAD, PROCEED AND TURN LEFT INTO STATION ROAD, PROCEED AND TURN LEFT INTO WINSOR ROAD, PROCEED AND TURN RIGHT INTO R28 PAARDEKRAAL ROAD, TURN LEFT INTO COMMISSIONER STREET, TURN RIGHT INTO FOUNTAIN STREET, PROCEED AND TURN RIGHT INTO PRETORIA STREET, PROCEED AND ENTER THE KRUGERSDORP PRETORIA STREET MAIN TAXI RANK, DROP OF AND LOAD.

ALTERNATIVE ROUTE:

FROM CNR SEBENZISA AND KAGISO DRIVE MINI RANK, TURN LEFT INTO SEBENZISA DRIVE, PROCEED AND PASS KAGISO AVENUE, PROCEED AND TURN LEFT INTO MOOROSI STREET, PROCEED AND TURN LEFT INTO THEMBA DRIVE, PROCEED AND TURN LEFT INTO KAGISO AVENUE, PROCEED AND TURN LEFT INTO OTLEGA DRIVE, PROCEED AND TURN RIGHT INTO K13, PROCEED INTO PAARDEKRAAL DRIVE R28, PROCEED AND TURN LEFT INTO LUIPAARD STREET, PROCEED AND TURN RIGHT INTO MARKET STREET, PROCEED AND TURN LEFT INTO COMMISSIONER STREET, PROCEED AND TURN RIGHT INTO FOUNTAIN STREET, PROCEED AND TURN RIGHT INTO FOUNTAIN STREET, PROCEED AND TURN RIGHT INTO PRETORIA STREET, PROCEED AND ENTER THE KRUGERSDORP PRETORIA STREET MAIN TAXI RANK.

RETURN USING SAME ROUTES

- 7.1.1.1 KAGISO MAIN TAXI RANK (SONOP GARAGE) (Origin), LUIPAARDSVLEI STATION MAIN TAXI RANK (Destination) -GPWRDMGKTA0408(1001F91000CV00050143)FROM KAGISO SONOP MAIN TAXI RANK, LOAD, TURN RIGHT INTO KAGISO AVENUE, PROCEED TO KAGISO 1, TURN RIGHT INTO DASTILE STREET, PROCEED AND TURN RIGHT INTO INTO AINSLIE AVENUE, PROCEED AND TURN LEFT INTO MACLEAN STREET, PROCEED AND TURN RIGHT INTO TUDOR ROAD, PROCEED AND TURN LEFT INTO STATION ROAD, PROCEED AND TURN RIGHT INTO WINSOR ROAD, PROCEED AND TURN LEFT MAIN REEF ROAD, PROCEED AND TURN RIGHT INTO BARRAT ROAD, PROCEED AND TURN RIGHT INTO THE LUIPAARDSVLEI STATION MAIN TAXI RANK, DROP OFF AND LOAD. RETURN THE SAME ROUTE DROP OFF AND PICK UP ALONG THE ROUTE.
- 7.1.1.1 KAGISO MAIN TAXI RANK (SONOP GARAGE) (Origin), Monument Shopping Center Taxi Rank (Krugersdorp) (Destination) - GPWRDMGKTA0405(1001F91000CW00050144)FROM KAGISO SONOP MAIN TAXI RANK, LOAD, TURN RIGHT INTO KAGISO AVENUE, PROCEED TO KAGISO 1, TURN RIGHT INTO DASTILE STREET, PROCEED AND TURN LEFT INTO AINSLIE AVE, PROCEED AND TURN LEFT INTO MACLEAN STREET, PROCEED AND TURN RIGHT INTO TUDOR ROAD, PROCEED AND TURN LEFT INTO STATION ROAD, PROCEED AND TURN RIGHT INTO WINSOR ROAD, PROCEED AND TURN LEFT MAIN REEF ROAD, PROCEED AND TURN RIGHT INTO WINSOR ROAD, DROCEED AND TURN LEFT MAIN REEF ROAD, PROCEED AND TURN RIGHT INTO BARRAT ROAD, TURN LEFT RESNICK STREET, PROCEED AND TURN LEFT INTO VOORTREKKER ROAD, PROCEED AND TURN RIGHT INTO ATHOS CENTER TEMPORARY ALLOCATED TAXI RANK DROP OFF AND LOAD AND RETURN BACK USING SAME ROUTE.

- 7.1.1.1 KAGISO MAIN TAXI RANK (SONOP GARAGE) (Origin), Westgate Main Taxi Rank (Roodepoort) (Destination) -GPWRDMGKTA0406(1001F91001F810050145)FROM KAGISO SONOP MAIN TAXI RANK, LOAD, TURN RIGHT INTO KAGISO AVENUE, PROCEED INTO TUDOR ROAD, PROCEED AND TURN LEFT INTO STATION STREET, TURN LEFT INTO WINDSOR ROAD, AND TURN LEFT INTO LUIPAARD ROAD, PROCEED AND TURN RIGHT INTO BARRAT ROAD, TURN RIGHT INTO ONTDEKKERS ROAD, PROCEED AND TURN RIGHT INTO BOONEY-DOONE STREET, TURN RIGHT INTO WEST GATE SHOPPING CENTRE MAIN TAXI RANK. DROP OFF AND LOAD.RETURN BACK USING SAME ROUTE DROP OFF AND LOAD AT WILRO GATE AND PRINCESS CROSSING ON FORWARD AND RETURN TRIPS.
- 7.1.1.1 KAGISO MAIN TAXI RANK (SONOP GARAGE) (Origin), Kagiso Ext 12 Main Taxi Rank (Destination) -GPWRDMGKTA0411(1001F91001FC00050146)FROM KAGISO SONOP MAIN RANK, LOAD TURN RIGHT INTO SEBENZISA STREET, TURN RIGHT TO GEBA STREET, PROCEED PASS MAIN REEF ROAD UNTIL KAGISO EXT 12 MAIN TAXI RANK, DROP OFF AND PICK UP, TURN LEFT INTO SANPIPER STREET, PROCEED TO SWANNEVILLE AND DROP OFF ALONG THE ROUTE. RETURN TO KAGISO SONOP ON THE SAME ROUTE
- 7.1.1.1 Kagiso Main Taxi Rank (Kagiso) (Origin), Witpoortjie Shopping Center Temporary allocated Taxi Rank (Destination) -GPWRDMGKTA0402(1000CB1001F500050147)FROM KAGISO MAIN TAXI RANK, LOAD, TURN RIGHT INTO SEBENZISA DRIVE, TURN LEFT INTO GEBA STREET, TURN RIGHT INTO ADCOCK STREET, TURN RIGHT INTO SHANON STREET, TURN LEFT INTO BELL STREET, PROCEED AND TURN RIGHT INTO DUBLIN STREET, PROCEED AND TURN RIGHT INTO OLIVER STREET, TURN RIGHT INTO WITPOORTJIE SHOPPING CENTER TEMPORARY ALLOCATED TAXI RANK. DROP OFF AND LOAD AND RETURN BACK USING SAME ROUTE.
- 7.1.1.1 Kagiso Main Taxi Rank (Kagiso) (Origin), Vlakfontein Temporary Allocated Taxi Rank (Destination) -GPWRDMGKTA0401(1000CB1001F310050148)FROM KAGISO MAIN TAXI RANK, LOAD, TURN RIGHT INTO SEBENZISA DRIVE, TURN LEFT INTO GEBA STREET, PROCEED AND TURN RIGHT INTO JACOB STREET, TURN RIGHT INTO ADCOCK STREET, PROCEED INTO IMPALA ROAD, PROCEED TO VLAKFONTEIN TEMPORARY ALLOCATED TAXI RANK, DROP OFF AND LOAD AND RETURN USING SAME ROUTE
- 7.1.1.2 KAGISO EXT 8 TEMPORARY ALLOCATED TAXI RANK (OTLEGA STREET) (Origin), Leratong Hospital Main Taxi Rank (Destination) - GPWRDMGKTA0422(1001FG1000CO00050149)FROM KAGISO EXT 8 TEMPORARY ALLOCATED TAXI RANK, LOAD, PROCEED INTO OTLEGA STREET, TURN LEFT INTO GEBA STREET, TURN RIGHT INTO JACOB STREET, TURN RIGHT INTO ADCOCK STREET, TURN RIGHT INTO LERATONG HOSPITAL MAIN TAXI RANK, DROP OFF AND LOAD.RETURN USING THE SAME ROUTE

1) AOGPGP0121040 2) JRS MARIBE 7408265310084 3	 95 MOHAPI STR, MOHLAKENG, RANDFONTEIN, 1759 RANDFONTEIN TAXI OWNERS ASSOCIATION
4) LGPGP01112390 Transfer of OL	5) 1 x 15 (Seating)
6)	Gazette Number: GPGWR275(TRP) (04 Apr 2017)
7.1.) Proposed List of Routes	
, i	
7.1.1.) Minibus taxi-type service	

7.1.1.1. RANDFONTEIN STATION MAIN TAXI RANK (Origin), RIETVLEI EXT 1 & 2 TAXI RANK (Destination) -GPWRDMRATOA1605(1001G11001G400050237)REITVLEI 1 FROM RANDFONTEIN STATION MAIN TAXI RANK, LOAD, TURN LEFT INTO RAILWAY STREET, TURN RIGHT INTO 9TH STREET, TURN LEFT INTO MAIN REEF ROAD, TURN RIGHT INTO R41 ROAD, PROCEED PASS REITVALLEI EXT 2&3, TURN RIGHT INTO SAN PIPER, PROCEED AND TURN LEFT INTO SWANNEVILL MAIN TAXI RANK, DROP OFF AND LOAD. RETURN USING THE SAME ROUTE. REITVLEI 2 FROM RANDFONTEIN STATION MAIN TAXI RANK, LOAD TURN LEFT INTO RAILWAY STREET, TURN RIGHT INTO 9TH STREET, TURN LEFT INTO MAIN REEF ROAD, TURN RIGHT INTO RAILWAY STREET, TURN RIGHT INTO 9TH STREET, TURN LEFT INTO MAIN REEF ROAD, TURN RIGHT INTO R41 ROAD, PROCEED AND TURN RIGHT INTO BASHAAD AVENUE, DROP OFF, TURN RIGHT INTO THIRD AVENUE, DROP OFF, PROCEED AND TURN LEFT INTO REITVALEI MAIN TAXI RANK, DROP OFF AND LOAD BACK THE SAME ROUTE.

7.1.1.2. RANDFONTEIN STATION MAIN TAXI RANK (Origin), PARK CITY MAIN TAXI RANK (Johannesburg) (Destination) -GPWRDMRATOA1604(1001G11000Z710050239)DEPARTURE FROM RANDFONTEIN STATION MAIN TAXI RANK, LOAD, TURN LEFT INTO RAILWAY STREET, PROCEED AND TURN RIGHT INTO NINETH STREET PROCEED AND TURN LEFT INTO R28 (MAIN REEF ROAD) UP TO THE ROBOTS, TURN RIGHT INTO R41, PROCEED AND PASS RIETVALLEI, PROCEED PASS LERATONG FOUR-WAY STOP, PROCEED PASS WITPOORTJIE, PROCEED PASS ROODEPOORT, PROCEED PASS ROBERTVILLE DROP OFF, PROCEED HIGHGATE DROP OFF, PROCEED PASS CRISIS STATION DROP OFF, PROCEED PASS LANGLAAGTE STATION, PROCEED PASS FORDSBURG, DROP OFF, PROCEED INTO MARKET STREET, PROCEED PASS WEST STREET DROP OFF, PROCEED PASS SOUR STREET, PROCEED PASS TO LOVEDAY STREET DROP OFF, PROCEED TO RISSIK STREET, DROP OFF,

PROCEED TO KERK STREET DROP OFF, PROCEED AND TURN RIGHT INTO DE VILILERS, TURN LEFT INTO WANDERERS MAIN TAXI RANK, DROP OFF AND LOAD.

RETURN FROM PARK CITY TAXI RANK, TURN LEFT INTO WANDERERS STREET LEFT INTO WOLMARANS, PROCEED AND JOIN SMITH STREET, PROCEED AND JOIN M2 WEST, PROCEED TO MAIN REEF ROAD IN ROODEPOORT, PROCEED TO R41 UP TO RANDFONTEIN MAIN REEF ROAD, TURN LEFT INTO R28, TURN RIGHT INTO 8TH STREET TURN LEFT INTO RAILWAY STREET, TURN RIGHT INTO RANDFONTEIN MAIN TAXI RANK.

7.1.1.3. MOHLAKENG MAIN TAXI RANK (@ Four Square shopping complex) (Origin), RANDFONTEIN STATION MAIN TAXI RANK (and Village Street Taxi Rank) (Destination) - GPWRDMRATOA1601(1001FZ1001G000050240)FROM MOHLAKENG FOUR SQUARE MAIN TAXI RANK, LOAD, TURN LEFT INTO RALERATA STREET AND PROCEED THROUGH RALERATA STREET AND TURN LEFT INTO R559, AT 4-WAY STOP TURN RIGHT INTO R28, TURN RIGHT INTO FIRST STREET, PROCEED AND TURN LEFT INTO FEDLER STREET, TURN LEFT INTO RANDFONTEIN STATION MAIN TAXI RANK, DROP OFF AND LOAD. RETURN SAME ROUTE

ALTERNATIVELY AFTER R28, PROCEED AND TURN LEFT INTO SECOND STREET, TURN RIGHT INTO VILLAGE STREET, DROP OFF AND LOAD AT VILLAGE TAXI RANK, PROCEED AND TURN LEFT INTO SUTHERLAND STREET, PROCEED AND TURN RIGHT INTO FEDLER STREET AND TURN LEFT INTO THE RANDFONTEIN STATION MAIN TAXI RANK, DROP OFF AND LOAD.

AND RETURN BACK ON THE SAME ROUTE.

7.1.1.4. MOHLAKENG MAIN TAXI RANK (@ Four Square shopping complex) (Origin), KRUGERSDORP STATION MAIN TAXI RANK (Destination) - GPWRDMRATOA1627(1001FZ1001GA10050242)FROM MOHLAKENG FOUR SQUARE MAIN TAXI RANK, LOAD, TURN LEFT INTO RALERATA STREET, PROCEED AND TURN LEFT INTO R559, PROCEED TO FOURWAY STOP, TURN RIGHT INTO R28, PROCEED AND TURN LEFT INTO FIRST STREET, PROCEED TO T-JUNCTION, TURN RIGHT INTO FEDLER STREET, PROCEED INTO RAILWAY STREET, PROCEED TO DELMAS 3-WAY STOP, TURN LEFT INTO R28, PROCEED PASS UNCLE HARRY'S ROADHOUSE, PROCEED PASS ROBENSON STATION, PROCEED MILLSIDE STATION, DROP OFF AND LOAD, PROCEED TO WESTRAND MINE, DROP OFF AND LOAD, TURN LEFT INTO MONUMENT STREET, PROCEED AND TURN RIGHT INTO STATION STREET, DROP OFF AND LOAD, PROCEED AND TURN LEFT INTO KRUGERSDORP STATION MAIN TAXI RANK, PROCEED AND TURN LEFT INTO MARKET STREET, PROCEED AND TURN LEFT INTO COMMISSIONER STREET, PROCEED TO ACKERMANS STORE DROP OFF, PROCEED AND TURN LEFT INTO MONUMENT STREET, PROCEED TO KRUGERSDORP STATION MAIN TAXI RANK, DROP OFF AND LOAD.

RETURN ON SAME ROUTE

- 7.1.1.5. MOHLAKENG MAIN TAXI RANK (@ Four Square shopping complex) (Origin), GREENHILLS/ RANDGATE MAIN TAXI RANK (Destination) GPWRDMRATOA1624(1001FZ1001G900050244)FROM MOHLAKENG MAIN TAXI RANK AT FOURSQUARE SHOPPING MALL, LOAD, TURN LEFT INTO RALERATA STREET, PROCEED AND EXIT MOHLAKENG TOWNSHIP, TURN LEFT INTO R559, PROCEED AND TURN LEFT INTO R28 PROCEED AND JOIN MAIN REEF ROAD, PROCEED AND PASS RANDFONTEIN TOWN, PROCEED TO CENTRAL SHOPPING COMPLEX, DROP OFF AND LOAD, PROCEED AND TURN RIGHT INTO NOORD STREET, PROCEED OVER THE BRIDGE, PASS HOMESTEAD AVENUE, PROCEED AND TURN LEFT INTO GREENHILL AVENUE, DROP OFF AND LOAD, PROCEED AND TURN LEFT INTO GREENHILL AVENUE, DROP OFF AND LOAD, PROCEED AND TURN LEFT INTO GREENHILL AVENUE, DROP OFF AND LOAD, PROCEED TO GREENHILLS MAIN TAXI RANK, DROP OFF AND LOAD, PROCEED AND TURN RIGHT INTO STEGMAN STREET, DROP OFF AND LOAD, PROCEED AND TURN LEFT INTO LAZAR STREET, PROCEED INTO 6TH STREET, TURN RIGHT INTO TUBBS STREET, PROCEED AND TURN LEFT INTO MAIN TAXI RANK, DROP OFF AND LOAD, PROCEED AND TURN RIGHT INTO STEGMAN STREET, DROP OFF AND LOAD, TURN LEFT INTO LAZAAR STREET, PROCEED INTO 6TH STREET, TURN RIGHT INTO TUBBS STREET, PROCEED AND TURN RIGHT INTO SUTHERLAND, PROCEED AND TURN RIGHT INTO RANDFONTEIN STATION MAIN TAXI RANK. RETURN BACK USING SAME ROUTE
- 7.1.1.6. MOHLAKENG MAIN TAXI RANK (@ Four Square shopping complex) (Origin), RANDFONTEIN STATION MAIN TAXI RANK (VIA AUREUS INDUSTRIAL AREA) (Destination) - GPWRDMRATOA1623(1001FZ1001GB00050245)FROM MOHLAKENG MAIN TAXI RANK AT FOUR SQUARE SHOPPING MALL, LOAD, TURN LEFT INTO RALERATA STREET, PROCEED PAST MUNICIPALITY OFFICES, PROCEED EXITING MOHLAKENG LOCATION, TURN LEFT INTO R559, PROCEED AND CROSS R28 FOURWAY-STOP, PROCEED TURN LEFT INTO DODGE STREET, PROCEED TURN LEFT INTO STEYER STREET, PROCEED TO AUREUS, PROCEED TO PANELBEATERS, DROP OFF AND LOAD, PROCEED INTO FEDLER STREET, DROP OFF AND LOAD, PROCEED TURN LEFT INTO THE RANDFONTEIN STATION MAIN TAXI RANK, DROP OFF AND LOAD

ALTERNATIVELY: FROM R559; PROCEED WITH R559 PASS DODGE STREET AND TURN RIGHT INTO BUSSING STREET DROP OFF AND LOAD, PROCEED TO AUREUS, PROCEED AND TURN RIGHT INTO MERCEDES STREET, PROCEED TURN LEFT INTO FEDLER, PROCEED AND TURN LEFT INTO RANDFONTEIN MAIN TAXI RANK, DROP OFF AND LOAD.BACK THE SAME ROUTE

- 7.1.1.7. MOHLAKENG MAIN TAXI RANK (@ Four Square shopping complex) (Origin), COOKE 1,2 & 3 MINE MINI TAXI RANK (Destination) - GPWRDMRATOA1622(1001FZ1001G800050248)FROM MOHLAKENG MAIN TAXI RANK AT FOURSQUARE SHOPPING MALL, LOAD, TURN RIGHT INTO RALERATA STREET, PROCEED PASS MUNICIPALITY OFFICES, PROCEED EXITING MOHLAKENG TOWNSHIP, TURN RIGHT INTO ZUURBEKOM ROAD, PROCEED PASS TOEKOMSRUS, PROCEED PASS MOHLAKENG EXTENSION SEVEN, PROCEED TURN RIGHT INTO COOKE 1 MINI TAXI RANK, DROP OFF AND LOAD, AND TURN BACK TO ZUURBEKOM ROAD, TURN RIGHT INTO ZUURBEKOM ROAD, PROCEED TURN RIGHT INTO R28 (WESTONARIA ROAD), PROCEED AND TURN LEFT INTO COOKE 2 MINI TAXI RANK, DROP OFF AND LOAD, PROCEED TO COOKE 3 MINI TAXI RANK, DROP OFF AND LOAD.BACK SAME ROUTE.
- 7.1.1.8. MOHLAKENG MINI TAXI RANK (Origin), LERATONG HOSPITAL MAIN TAXI RANK (Destination) -GPWRDMRATOA1603(1001G31001FB10050249)FROM MOHLAKENG MINI RANK AT RALERATA STREET, LOAD, PROCEED TO RALERATA STREET, TURN LEFT INTO R559 AND AT 4-WAY STOP TURN RIGHT INTO R28, PROCEED TO MAIN REEF ROAD, TURN RIGHT INTO LISTER STREET, DROP OFF AND LOAD AT SIR ALBERT HOSPITAL, PROCEED TO BHONGWENI VILLAGE, DROP OFF AND LOAD, PROCEED AND TURN RIGHT INTO OLD MAIN REEF ROAD, PROCEED TO AZAADVILLE, DROP OFF AND LOAD, PROCEED PASS POWER STATION, DROP OFF AND LOAD AT KAGISO MALL, PROCEED, PROCEED UNTILL T-JUNCTION, TURN RIGHT INTO GEBA ROAD, PROCEED TO THE ROBOTS, DROP OFF AND LOAD, TURN LEFT INTO MAIN REEF ROAD. PROCEED AND TURN LEFT INTO ADCOCK ROAD, PROCEED AND TURN LEFT INTO LERATONG HOSPITAL MAIN TAXI RANK, DROP OFF AND LOAD.

AND BACK THE SAME ROUTE

ALTERNATIVELY FROM MAIN REEF ROAD, PROCEED PASS LISTER STREET, PROCEED AND TURN RIGHT INTO OLD MAIN REEF ROAD AT UNCLE HARRY'S, PROCEED TO AZAADVILLE, DROP OFF AND LOAD, PROCEED PASS POWER STATION, DROP OFF AND LOAD AT KAGISO MALL, PROCEED, PROCEED UNTILL T-JUNCTION, TURN RIGHT INTO GEBA ROAD, PROCEED TO THE ROBOTS, DROP OFF AND LOAD, TURN LEFT INTO MAIN REEF ROAD. PROCEED AND TURN LEFT INTO ADCOCK ROAD, PROCEED AND TURN LEFT INTO LERATONG HOSPITAL MAIN TAXI RANK, DROP OFF AND LOAD. AND BACK THE SAME ROUTE

AFTER 8:30 AM: DEPARTURE COMMENSES FROM RANDFONTEIN STATION MAIN TAXI RANK AS FOLLOWS: TURN LEFT INTO RAILWAY STREET, PROCEED AND TURN LEFT INTO MAIN REEF ROAD. PROCEED AND TURN RIGHT INTO OLD MAIN REEF, PROCEED TO AZAADVILLE, DROP OFF AND LOAD, PROCEED PASS POWER STATION, DROP OFF AND LOAD AT KAGISO MALL, PROCEED, PROCEED UNTILL T-JUNCTION, TURN RIGHT INTO GEBA ROAD, PROCEED TO THE ROBOTS, DROP OFF AND LOAD, TURN LEFT INTO MAIN REEF ROAD. PROCEED AND TURN LEFT INTO ADCOCK ROAD, PROCEED AND TURN LEFT INTO LERATONG HOSPITAL MAIN TAXI RANK, DROP OFF AND LOAD AND BACK THE SAME ROUTE

- 7.1.1.9. RANDFONTEIN STATION MAIN TAXI RANK (Origin), KRUGERSDORP STATION MAIN TAXI RANK (Destination) -GPWRDMRATOA1619(1001G11001GA10050250)FROM RANDFONTEIN STATION MAIN TAXI RANK, LOAD, TURN LEFT INTO RAILWAY STREET, PROCEED TO DELMAS 3-WAY STOP, TURN LEFT INTO R28 PASS UNCLE HARRY'S ROADHOUSE, DROP OFF AND LOAD, PROCEED TO ROBENSON STATION, DROP OFF AND LOAD, PROCEED TO MILLSIDE, DROP OFF AND LOAD, PROCEED TO WESTRAND MINE, DROP OFF AND LOAD, PROCEED AND TURN LEFT INTO MONUMENT STREET, PROCEED AND TURN RIGHT INTO STATION STREET, PROCEED TO KRUGERSDORP STATION RANK, PROCEED AND TURN LEFT INTO MARKET STREET, DROP OFF, PROCEED AND TURN LEFT INTO COMMISSIONER, PROCEED TO ACKERMANS STORE, DROP OFF, PROCEED AND TURN LEFT INTO MONUMENT STREET, PROCEED TO ACKERMANS STORE, DROP OFF, PROCEED AND TURN LEFT INTO MONUMENT STREET, PROCEED TO ACKERMANS STORE, DROP OFF, PROCEED AND TURN LEFT INTO MONUMENT STREET, PROCEED AND ENTER THE KRUGERSDORP STATION MAIN TAXI RANK, DROP OFF AND LOAD. BACK THE SAME ROUTE
- 7.1.1.1 RANDFONTEIN STATION MAIN TAXI RANK (Origin), WESTGATE SHOPPING MALL MAIN TAXI RANK (Destination) -GPWRDMRATOA1602(1001G11001GC10050251)FROM RANDFONTEIN STATION MAIN TAXI RANK, LOAD, TURN LEFT INTO RAILWAY STREET, TURN LEFT INTO MAIN REEF ROAD R28 AND PROCEED UNTIL ROBOTS, PROCEED AND JOIN WINDSOR ROAD, PROCEED AND TURN RIGHT INTO MAIN REEF ROAD TO ROODEPOORT, TURN LEFT INTO WILGESPRUIT ROAD, TURN RIGHT INTO WESTGATE SHOPPING COMPLEX AND TURN RIGHT AGAIN INTO THE WESTGATE MALL MAIN TAXI RANK, DROP OFF AND LOAD.RETURN USING SAME ROUTE
- 7.1.1.1 RANDFONTEIN STATION MAIN TAXI RANK (Origin), FINSBURY TEMPORARY ALLOCATED TAXI RANK (Destination) - GPWRDMRATOA1612(1001G11001G700050253)FROM RANDFONTEIN STATION MAIN TAXI RANK, LOAD, TURN RIGHT INTO STATION STREET, PROCEED AND TURN LEFT INTO 2ND STREET, PROCEED AND TURN RIGHT INTO FEDLER STREET, PROCEED AND TURN RIGHT INTO MERCEDES ROAD, PROCEED AND TURN RIGHT INTO R559, PROCEED UNTIL FOURWAY-STOP, TURN RIGHT KOPER STREET, TURN LEFT INTO AMATOLA STREET, DROP OFF AND LOAD, PROCEED AND TURN RIGHT INTO BLOUBERG STREET, DROP OFF AND LOAD, PROCEED AND TURN LEFT INTO HEXRIVIER, DROP OFF AND LOAD, PROCEED AND TURN RIGHT INTO

DRAKENSBURG STREET, DROP OFF AND LOAD, PROCEED TO MARK STREET PASS FINSBURY TAXI RANK, DROP OFF AND LOAD, PROCEED AND TURN LEFT INTO PEACEHEAVEN TAXI RANK, DROP OFF AND LOAD, TURN RIGHT AND JOIN MARK STREET, PROCEED AND TURN RIGHT INTO STATION STREET, DROP OFF AND LOAD, PROCEED AND TURN LEFT INTO R559, PROCEED PASS HIGHWAY SPAR, DROP OFF AND LOAD, PROCEED TO VLEIKOP, DROP OFF AND LOAD, PROCEED UNTILL MARTINS FUNERAL PARLOUR. RETURN BACK THE SAME ROUTE, THROUGH FINSBURY TEMPORARY ALLOCATED TAXI RANK AND BACK TO RANDFONTEIN STATION MAIN TAXI RANK.

7.1.1.1 RANDFONTEIN STATION MAIN TAXI RANK (Origin), WESTONARIA MAIN TAXI RANK (DAVIES STREET) (Destination) - GPWRDMRATOA1618(1001G11000VO10050255)FROM RANDFONTEIN STATION MAIN TAXI RANK, LOAD, TURN RIGHT INTO STATION STREET, PROCEED AND TURN LEFT INTO SUTHERLAND STREET, PROCEED AND TURN RIGHT INTO MAIN REEF ROAD PROCEED EXITING RANDFONTEIN TOWN, PROCEED PASS MOHLAKENG, PROCEED PASS DONALDSON DAM, PROCEED PASS BEKKERSDAL ROAD, PROCEED AND TURN RIGHT INTO EDWARD STREET, DROP OFF, PROCEED TO FOURWAY STOP, DROP OFF, PROCEED PASS FOURWAY STOP, PROCEED INTO EDWARD STREET AND ENTER WESTONARIA MAIN TAXI RANK, DROP OFF AND LOAD.

RETURN ROUTE:

TURN RIGHT INTO FORBES STREET, TURN LEFT INTO BOTHA STREET, TURN RIGHT INTO EDWARDS, AND PROCEED ON SAME ROUTE AS ON FORWARD TRIP FROM HERE ONWARDS.

- 7.1.1.1 RANDFONTEIN MAIN TAXI RANK (Origin), LENASIA MAIN TAXI RANK (JOHANNESBURG) (Destination) -GPWRDMRATOA1606(1001G51001FY10050256)FROM RANDFONTEIN STATION MAIN TAXI RANK, LOAD, TURN RIGHT INTO STATION STREET, TURN LEFT INTO SUTHERLAND STREET, PROCEED AND TURN RIGHT INTO R28, PROCEED AND TURN LEFT INTO R559, PROCEED AND TURN RIGHT INTO R558, PROCEED AND TURN LEFT INTO LENASIA ROAD, PROCEED AND CROSS RAILWAY LINE, PROCEED AND TURN RIGHT INTO LENASIA DRIVE, DROP OFF, PROCEED AND TURN LEFT INTO ROSE AVENUE, DROP OFF, TURN LEFT INTO LENASIA MAIN TAXI RANK. DROP OFF AND LOAD.RETURN SAME ROUTE
- 7.1.1.1 RANDFONTEIN STATION MAIN TAXI RANK (Origin), VEREENIGING MAIN TAXI RANK (Destination) -GPWRDMRATOA1611(1001G11001GD10050257)FROM RANDFONTEIN STATION MAIN TAXI RANK, LOAD, TURN RIGHT INTO STATION STREET, TURN LEFT INTO SUTHERLAND STREET, PROCEED AND TURN RIGHT INTO R28, PROCEED PASS MOHLAKENG TOWNSHIP, PROCEED PASS WESTONARIA, PROCEED PASS POORTJIE, PROCEED UNTIL T-JUNCTION, TURN RIGHT INTO GOLDEN HIGHWAY, TURN LEFT INTO MOSHOESHOE STREET IMMEDIATELY TURN RIGHT INTO ADAM ROAD, DROP OFF AND LOAD, PROCEED STRAIGHT TO SEBOKENG ZONE 14, DROP OFF AND LOAD, PROCEED TO VEREENIGING MAIN TAXI RANK ON BASE 24, DROP OFF AND LOAD.RETURN BACK WITH SAME ROUTE.
- 7.1.1.1 RANDFONTEIN STATION MAIN TAXI RANK (Origin), BRANDVLEI MINI TEMPORARY ALLOCATED TAXI RANK (Destination) GPWRDMRATOA1609(1001G11001G600050258)FROM RANDFONTEIN STATION MAIN TAXI RANK, LOAD, TURN RIGHT INTO STATION STREET, TURN LEFT INTO SUTHERLAND STREET, PROCEED TURN LEFT INTO POLLOCK STREET, PROCEED INTO 6TH STREET, PROCEED, TURN RIGHT INTO UNIE STREET IN RANDGATE, DROP OFF AND LOAD, PROCEED TURN LEFT INTO STEGMAN, PROCEED TURN RIGHT INTO BOTHA, PROCEED JOIN R41 PAST MASTER SHOPPING COMPLEX, DROP OFF AND LOAD, PROCEED PAST SUNGATE, DROP OFF AND LOAD, PROCEED UP TO FOURWAY STOP, PROCEED PASS BRADVLEI TEMPORARY ALLOCATED TAXI RANK AND TURN LEFT INTO N14, DROP OFF AND LOAD AT SUNRISE SUPERMARKERT, PROCEED WITH N14 PAST DENNY'S MUSHROOM, DROP OFF AND LOAD, RETURN TO BRANVLEI TEMPORARY ALLOCATED TAXI RANK, DROP OFF AND LOAD AND BACK SAME ROUTE TO RANDFONTEIN STATION MAIN TAXI RANK
- 7.1.1.1 RANDFONTEIN STATION MAIN TAXI RANK (Origin), CARLETONVILLE MAIN TAXI RANK (Destination) -GPWRDMRATOA1613(1001G110000M10050259)FROM RANDFONTEIN STATION MAIN TAXI RANK, LOAD, TURN RIGHT INTO STATION STREET, TURN LEFT INTO SUTHERLAND STREET, TURN RIGHT INTO FEDLER, PROCEED AND TURN RIGHT INTO MERCEDES ROAD, PROCEED AND TURN RIGHT INTO R559, PROCEED PASS FINSBURY, PROCEED PASS HIGHWAY SPAR, PROCEED PASS VLEIKOP, PROCEED AND TURN RIGHT INTO R501, PROCEED PASS BLYBANK, PROCEED AND JOIN RAILWAY STREET, PROCEED AND TURN LEFT INTO ANNAN ROAD, PROCEED AND TURN RIGHT AT FOURWAY STOP INTO ONYX DRIVE, TURN LEFT INTO CARLTONVILLE MAIN TAXI RANK, DROP OFF AND LOAD.RETURN USING SAME ROUTE
- 7.1.1.1 RANDFONTEIN STATION MAIN TAXI RANK (Origin), BARAGWANATH MAIN TAXI RANK (JOHANNESBURG) (Destination) - GPWRDMRATOA1620(1001G11001GE10050260)FROM RANDFONTEIN STATION MAIN TAXI RANK, LOAD, TURN RIGHT INTO STATION STREET, TURN LEFT INTO SUTHERLAND, PROCEED AND TURN RIGHT INTO R28, PROCEED AND TURN LEFT INTO R559, PROCEED AND TURN LEFT INTO ROODEPOORT ROAD, PROCEED

UNTIL T-JUNCTION, TURN RIGHT INTO R558, PROCEED TO PROTEA GLEN, DROP OFF, PROCEED AND TURN LEFT INTO REDCURREN STREET, DROP OFF, PROCEED INTO NDABA ROAD, PROCEED TO T-JUNCTION, DROP OFF, TURN LEFT INTO OLD POSCHEFSTROOM ROAD, PROCEED AND TURN LEFT INTO BARAGWANATH MAIN TAXI RANK, DROP OFF AND LOAD.

RETURN BACK USING SAME ROUTE.

1) AOGPGP0121177 2) NI MATI 7008051059083 5

4) LGPGP0161688 Transfer of OL

6)

 8 BERYL STREET, CARLETONNVILLE, WESTRAND, 2499 CARLETONVILLE UNITED TAXI ASSOCIATION
 1 x 15 (Seating)
 Gazette Number: GPGWR275(TRP) (04 Apr 2017)

7.1.) Proposed List of Routes

7.1.1.) Minibus taxi-type service

7.1.1.1. CARLETONVILLE MAIN TAXI RANK (Origin), KHUTSONG EXTENSION 3 MAIN TAXI RANK (NXUMALO STREET) (Destination) - GPWRDMCUTA0303(10000M10000E00049932)FROM CARLETONVILLE MAIN TAXI RANK)TURN RIGHT INTO ONYX DRIVE, PROCEED INTO AGATE STR, TURN RIGHT INTO AGNEW ROAD, TURN LEFT INTO N12 TO JOHANNESBURG, TURN RIGHT INTO R558, TURN LEFT AND PROCEED ACROSS RAILWAY LINE INTO LENASIA DRIVE, ENTER LENASIA MAIN TAXI RANK DROP OFF AND PROCEED INTO NERVANE DRIVE, TURN RIGHT INTO N12, TURN LEFT INTO SOUTH GATE SHOPPING MALL MAIN TAXI RANK, DROP OFF ONLY, RETURN TO N12, PROCEED AND TURN LEFT INTO RISSIK STREET, PROCEED AND TURN RIGHT INTO DE VILLIERS STR.. PROCEED AND TURN LEFT INTO WANDERES STREET, PROCEED AND TURN LEFT INTO PARK CITY MAIN TAXI RANK DROP OFF LOAD

AND BACK SAME ROUTE.

7.1.1.2. CARLETONVILLE MAIN TAXI RANK (Origin), WELVERDIEND MAIN TAXI RANK (on 10th Avenue) (Destination) -GPWRDMCUTA0304(10000M10000100049945)FROM CARLETONVILLE MAIN TAXI RANK, TURN RIGHT INTO ONYX DRIVE, TURN LEFT INTO ANNAN ROAD, AND TURN LEFT INTO STATION STREET. PROCEED INTO OBERHOLZER MAIN TAXI RANK PICKUP ONLY, AND PROCEED PASS FRIENDLY SUPERMARKET, PROCEED INTO R501, PROCEED PASS WELVERDIEND POLICE STATION, OFFLOAD AND PICK UP, MAKE A U-TURN AT POLICE STATION AND REJOIN R501, TURN LEFT AND CROSS RAIL-LINE INTO 17TH AVENUE, TURN LEFT INTO 10TH AVENUE, TURN RIGHT INTO WELVERDIEND MAIN TAXI RANK AND

RETURN USING SAME ROUTE

- 7.1.1.3. CARLETONVILLE MAIN TAXI RANK (Origin), Khutsong South Taxi Rank (Khutsong South) (Destination) -GPWRDMCUTA0303A(10000M10000800049949)FROM CARLTONVILLE MAIN TAXI RANK, LOAD, TURN RIGHT INTO ONYX DRIVE, TURN LEFT INTO ANNAN ROAD, PROCEED AND TURN LEFT INTO SOUTH STREET, TURN RIGHT INTO ADA STREET, PROCEED AND TURN RIGHT INTO OBERHOLZER MAIN TAXI RANK, LOAD AND PROCEED PASS TRAFFIC DEPARTMENT AND JOIN R500, TURN LEFT INTO WELVERDIEND ROAD AND PROCEED TO WATERSEDGE GARAGE, DROP OFF, PROCEED TO LIVING GOLD, DROP OFF AND LOAD, PROCEED AND TURN LEFT INTO KHUTSONG SOUTH MAIN TAXI RANK,DROP OFF AND LOAD ALTERNATE TO ROUTE GPWRDMCUTA0303
- 7.1.1.4. CARLETONVILLE MAIN TAXI RANK (Origin), MPONENG MINE TAXI RANK (Western Deep levels South) (Destination) -GPWRDMCUTA0324(10000M1001EZ00049950)FROM CARLTONVILLE MAIN TAXI RANK, TURN RIGHT INTO ONYX DRIVE, TURN RIGHT INTO ANNAN ROAD, PROCEED INTO R500, PROCEED TO WALMASERU SETTLEMENT, DROP OFF AND PICK UP, TURN RIGHT INTO PRIVATE ROAD AND PROCEED TO MPONENG MINE TAXI RANK AND

RETURN THE SAME ROUTE

1) AOGPGP0121184 2) L SHABANGU 8104125400087 8

4) LGPGP0159933 Transfer of OL

6)

3) 1978 TSWANA SECTION, KHUTSONG, CARLTONVILLE, 2499 CARLETONVILLE UNITED TAXI ASSOCIATION
5) 1 x 15 (Seating) Gazette Number: GPGWR275(TRP) (04 Apr 2017)

7.1.) Proposed List of Routes

7.1.1.) Minibus taxi-type service

7.1.1.1. CARLETONVILLE MAIN TAXI RANK (Origin), DEPAN FARMS AND BRANDVLEI FARMS (Destination) -GPWRDMCUTA0329(10000M1001F100049951)FROM CARLTONVILLE MAIN TAXI RANK, TURN RIGHT ONXY

DRIVE, TURN RIGHT INTO ANNAN ROAD, PROCEED INTO STATION STREET, TURN LEFT INTO VAN ZYL STREET, LOAD, TURN LEFT INTO ADA ROAD, PROCEED INTO R500, PROCEED TO DEPAN FARMS, DROP OFF AND LOAD, PROCEED PASS FOURWAY STOP, TURN RIGHT INTO KRUGERSDORP ROAD, PROCEED TO BRANDTVLEI, DROP OFF AND PICK UP AT BRANDTVLEI GARAGE, MAKE A U-TURN AND RETURN BACK THE SAME ROUTE

7.1.1.2. CARLETONVILLE MAIN TAXI RANK (Origin), NEW INDUSTRIAL (HAWLAGE STREET TAXI RANK) (Destination) -GPWRDMCUTA0333(10000M1001EX00049952)FROM CARLTONVILLE MAIN TAXI RANK,TURN RIGHT INTO ONYX DRIVE, PROCEED INTO ARGATE STREET, TURN RIGHT INTO AGNEW ROAD, PROCEED ACROSS RAILWAY LINE, TURN LEFT INTO HAWLAGE STREET, PROCEED AND ENTER INTO INDUSTRIA AREA HAWLAGE STREET TAXI RANK,

RETURN THE SAME ROUTE

7.1.1.3. KHUTSONG EXTENSION 3 MAIN TAXI RANK (NXUMALO STREET) (Origin), WELVERDIEND MAIN TAXI RANK (on 10th Avenue) (Destination) - GPWRDMCUTA0336(10000E10000100049953)FROM KHUTSONG MAIN TAXI RANK ON NXUMALO STREET, TURN LEFT INTO NZWANZWA DRIVE, PROCEED AND TURN RIGHT INTO SOMPANE DRIVE, PROCEED AND TURN RIGHT INTO WEVERDIEND ROAD, DROP OFF AND LOAD, PROCEED AND TURN LEFT INTO SEVENTEETH AVENUE, TURN RIGHT INTO TENTH AVENUE, PROCEED AND ENTER THE WELVERDIEND MAIN TAXI RANK ON 10TH AVENUE,

RETURN BACK THE SAME ROUTE

7.1.1.4. KHUTSONG EXTENSION 3 MAIN TAXI RANK (NXUMALO STREET) (Origin), Carletonville Taxi Rank (EXT 7& 9) (Destination) - GPWRDMCUTA0334(10000E1001EW00049954)FROM KHUTSONG MAIN TAXI RANK ON NXUMALO STREET, TURN LEFT INTO NZWANZWA DRIVE, PROCEED AND TURN RIGHT INTO SOMPANE DRIVE, TURN LEFT INTO WELVERDIEND ROAD, PROCEED AND TURN RIGHT INTO R500, PROCEED AND TURN LEFT AFTER THE BRIDGE INTO STATION STREET, PROCEED AND TURN LEFT INTO PAUL KRUGER STREET, TURN RIGHT INTO ONYX DRIVE, TURN RIGHT INTO CORRONATION STREET, TURN LEFT INTO BLOUBERG STREET, DROP OFF AND PICK UP ALL THE WAY

AND RETURN ALONG THE SAME ROUTE

7.1.1.5. KHUTSONG EXTENSION 3 MAIN TAXI RANK (NXUMALO STREET) (Origin), Carletonville Taxi Rank (EXT 7& 9) (Destination) - GPWRDMCUTA0335(10000E1001EW00049955)FROM KHUTSONG MAIN TAXI RANK ON NXUMALO STREET, TURN LEFT INTO NZWANZWA DRIVE, PROCEED AND TURN RIGHT INTO SOMPANE DRIVE, TURN LEFT INTO WELVERDIEND ROAD, PROCEED AND TURN RIGHT INTO R500, PROCEED AND TURN LEFT AFTER THE BRIDGE INTO STATION STREET, PROCEED AND TURN LEFT INTO PAUL KRUGER STREET, TURN RIGHT INTO ONYX DRIVE, TURN RIGHT INTO CORRONATION STREET, TURN LEFT INTO BLOUBERG STREET, DROP OFF, PICK UP ALL THE WAY

ON RETURN DROP OFF AND PICK UP AT CHECKER'S STORE

AND RETURN ALONG THE SAME ROUTE

7.1.1.6. CARLETONVILLE MAIN TAXI RANK (Origin), HARMONY GOLD MINE TAXI RANK (Destination) -GPWRDMCUTA0337(10000M1001EY00049956)FROM THE CARLETONVILLE MAIN TAXI RANK, TURN LEFT INTO ONYX DRIVE. PROCEED TO CHECKERS, DROP OFF AND LOAD, PROCEED AND TURN RIGHT INTO N12 / R29, PROCEED AND TURN LEFT INTO HARMONEY DRIVE, PROCEED INTO HARMONY MINE NO.1 TAXI RANK, DROP OFF AND PICK UP, RETURN TO HARMONY DRIVE AND PROCEED TO HARMONY MINE NO. 3 TAXI RANK DROP AND PICK UP,

RETURN THE SAME ROUTE

7.1.1.7. CARLETONVILLE MAIN TAXI RANK (Origin), JOHANNESBURG PARK CITY MAIN TAXI RANK (Destination) -GPWRDM(CUTA)0313(10000M1001S010119737)FROM CARLETONVILLE MAIN TAXI RANK)TURN RIGHT INTO ONYX DRIVE, PROCEED INTO AGATE STR, TURN RIGHT INTO AGNEW ROAD, TURN LEFT INTO N12 TO JOHANNESBURG, TURN RIGHT INTO R558, TURN LEFT AND PROCEED ACROSS RAILWAY LINE INTO LENASIA DRIVE, ENTER LENASIA MAIN TAXI RANK DROP OFF AND PROCEED INTO NERVANE DRIVE, TURN RIGHT INTO N12, TURN LEFT INTO SOUTH GATE SHOPPING MALL MAIN TAXI RANK, DROP OFF ONLY, RETURN TO N12, PROCEED AND TURN LEFT INTO RISSIK STREET, PROCEED AND TURN RIGHT INTO DE VILLIERS STR.. PROCEED AND TURN LEFT INTO WANDERES STREET, PROCEED AND TURN LEFT INTO PARK CITY MAIN TAXI RANK DROP OFF LOAD

AND BACK SAME ROUTE.

7.1.1.8. CARLETONVILLE MAIN TAXI RANK (Origin), MPONENG MINE TAXI RANK (Western Deep levels South) (Destination) -GPWRDMCUTA0324(10000M1001EZ00049950)FROM CARLTONVILLE MAIN TAXI RANK, TURN RIGHT INTO ONYX DRIVE, TURN RIGHT INTO ANNAN ROAD, PROCEED INTO R500, PROCEED TO WALMASERU SETTLEMENT, DROP OFF AND PICK UP, TURN RIGHT INTO PRIVATE ROAD AND PROCEED TO MPONENG MINE TAXI RANK AND

RETURN THE SAME ROUTE

7.1.1.9. CARLETONVILLE MAIN TAXI RANK (Origin), KHUTSONG EXTENSION 3 MAIN TAXI RANK (NXUMALO STREET) (Destination) - GPWRDMCUTA0303(10000M10000E00049932)FROM CARLETONVILLE MAIN TAXI RANK)TURN RIGHT INTO ONYX DRIVE, PROCEED INTO AGATE STR, TURN RIGHT INTO AGNEW ROAD, TURN LEFT INTO N12 TO JOHANNESBURG, TURN RIGHT INTO R558, TURN LEFT AND PROCEED ACROSS RAILWAY LINE INTO LENASIA DRIVE, ENTER LENASIA MAIN TAXI RANK DROP OFF AND PROCEED INTO NERVANE DRIVE, TURN RIGHT INTO N12, TURN LEFT INTO SOUTH GATE SHOPPING MALL MAIN TAXI RANK, DROP OFF ONLY, RETURN TO N12, PROCEED AND TURN LEFT INTO RISSIK STREET, PROCEED AND TURN RIGHT INTO DE VILLIERS STR.. PROCEED AND TURN LEFT INTO WANDERES STREET, PROCEED AND TURN LEFT INTO PARK CITY MAIN TAXI RANK DROP OFF LOAD

AND BACK SAME ROUTE.

7.1.1.1 CARLETONVILLE MAIN TAXI RANK (Origin), Deelkraal Mine Taxi Rank (Deelkraal) (Destination) -GPWRDMCUTA0319(10000M10000700049935)FROM CARLETONVILLE MAIN TAXI RANK, TURN LEFT INTO ONYX DRIVE. PROCEED AND TURN RIGHT INTO N12/ R29, TURN LEFT INTO WELVERDIEND / EANDSRAND DRIVE, PROCEED AND TURN RIGHT INTO DEELKRAAL DRIVE, PROCEED AND TURN LEFT INTO DEELKRAAL VILLAGE, DROP OFF AND PICK UP AND PROCEED INTO DEELKRAAL MINE MAIN TAXI RANK DROP PICKUP

AND BACK SAME ROUTE.

7.1.1.1 CARLETONVILLE MAIN TAXI RANK (Origin), Blyvoor Mine Taxi Rank (Blyvoor Rank) (Destination) -GPWRDMCUTA0305(10000M10000C00049937)FROM CARLETONVILLE MAIN TAXI RANK, TURN LEFT, INTO ONYX DRIVE, PROCEED, TURN LEFT INTO DOLOMITE DRIVE, PROCEED AND TURN RIGHT INTO N12 / R 29, TURN LEFT INTO BLYVOOR DRIVE, TURN LEFT INTO BLYVOOR VILLAGE MAIN TAXI RANK, DROP OFF AND PICKUP, PROCEED TO NEW VILLAGE SETTLEMENT, TURN RIGHT INTO VALHALLA STREET DROP OFF AND PICK UP, PROCEED INTO 40TH AVE, PROCEED AND CURVE INTO 35TH AVENUE, PROCEED INTO NO. 2 AND NO. 3 MINE TAXI RANK DROP OFF PICKUP

AND BACK SAME ROUTE.

7.1.1.1 CARLETONVILLE MAIN TAXI RANK (Origin), Tshwane Main Taxi Rank (Bloed Street) (Destination) -GPWRDMCUTA0345(10000M1001EV10049938)FROM CARLETONVILLE MAIN TAXI RANK, TURN RIGHT INTO ONYX DRIVE, TURN LEFT INTO ANNAN ROAD, TURN LEFT INTO STATION STREET, TURN LEFT INTO TARLTON, PROCEED INTO R500 PASS TRAFFIC DEPARTMENT, PASS DE PAN SETTLEMENT, TURN RIGHT INTO N14, TURN RIGHT AT THE T-JUNCTION INTO HEKPOORT/KRUGERSDORP ROAD, TURN LEFT TO REJOIN N14, TURN LEFT AT 4 WAY- STOP AT MULDERSDRIFT GARAGE, DROP OFF ONLY PROCEED AND TURN LEFT INTO CENTURION MAIN TAXI RANK, DROP OFF ONLY, PROCEED INTO R28 AND ENTER BOSMAN STREET TURN RIGHT INTO SOUTHPANSBERG STREET AND ENTER BLOED STREET MAIN TAXI RANK DROP OFF,

RETURN: TURN LEFT INTO SCHUBBAT STREET, PROCEED TO R28, PROCEED AND RETURN BACK THE SAME ROUTE

7.1.1.1 CARLETONVILLE MAIN TAXI RANK (Origin), Baragwanath Hospital Main Taxi Rank (old Potchefstroom Road) (Destination) - GPWRDMCUTA0312(10000M10008210049939)FROM CARLETONVILLE MAIN TAXI RANK, TURN RIGHT INTO ONYX DRIVE, PROCEED INTO AGATE STREET, TURN RIGHT INTO AGNEW ROAD, TURN LEFT INTO N12 TO JOHANNESBURG, TURN LEFT INTO R68, TURN RIGHT INTO OLD POTCH RD (SOWETO), PROCEED PASS MOROKA POLICE STATION INTO BARAGWANATH HOSPITAL MAIN TAXI RANK, DROP OFF AND LOAD

AND BACK SAME ROUTE.

7.1.1.1 CARLETONVILLE MAIN TAXI RANK (Origin), Leratong Hospital Main Taxi Rank (Destination) -GPWRDMCUTA0315(10000M1000CO10049941)FROM CARLETONVILLE MAIN TAXI RANK, TURN RIGHT INTO ONYX DRIVE. PROCEED INTO AGATE STREET. TURN RIGHT INTO AGNEW ROAD, TURN LEFT INTO N12 TO JOHANNESBURG, TURN LEFT INTO R28, PROCEED PASS RANDFONTEIN INTO MAIN REEF ROAD TO KRUGERSDORP, TURN LEFT INTO MONUMENT ROAD, PROCEED INTO KRUGER STREET, TURN LEFT INTO LUIPAARD MAIN TAXI RANK DROP OFF ONLY AND PROCEED LEFT INTO PRETORIA STREET, PROCEED INTO KRUGERSDORP MAIN TAXI RANK, DROP OFF ONLY, PROCEED AND TURN RIGHT INTO R558, PROCEED INTO ADCOCK ROAD, PROCEED INTO LERATONG HOSPITAL MAIN TAXI RANK DROP AND LOAD,

BACK THE SAME ROUTE

- No. 40855 507
- 7.1.1.1 CARLETONVILLE MAIN TAXI RANK (Origin), WESTONARIA MAIN TAXI RANK (DAVIES STREET) (Destination) -GPWRDMCUTA0338(10000M1000VO10049942)FROM CARLETONVILLE MAIN TAXI RANK, TURN RIGHT INTO ONYX DRIVE, PROCEED INTO AGATE STREET. TURN RIGHT INTO AGNEW ROAD, TURN LEFT INTO N12, PROCEED AND TURN RIGHT INTO BLIGNAUT LAAN, PROCEED INTO VAN REEBECK STREET, TURN LEFT INTO DAVIE STREET, PROCEED AND ENTER THE WESTONARIA MAIN TAXI RANK,

RETURN THE SAME ROUTE

7.1.1.1 CARLETONVILLE MAIN TAXI RANK (Origin), COROBRICKOR MAIN TAXI RANK (Destination) -GPWRDMCUTA0328(10000M1001F000049944)FROM CARLETONVILLE MAIN TAXI RANK, TURN RIGHT INTO ONYX DRIVE, PROCEED INTO AGATE STREET. TURN RIGHT INTO AGNEW ROAD, TURN LEFT INTO N12, PROCEED TO CEMENTATION, DROP OFF ONLY, PROCEED AND TURN RIGHT INTO LEEUWPOORT DRIVE, PROCEED TO LEEUWPOORT SQUATERS CAMP, PROCEED TO LEEUWPOORT MAIN TAXI RANK, DROP-PICKUP, AND REJOIN LEEUWPOORT DR. TURN RIGHT INTO N12, TURN LEFT INTO COROBRICKOR MAIN TAXI RANK

AND BACK THE SAME ROUTE

7.1.1.1 CARLETONVILLE MAIN TAXI RANK (Origin), WELVERDIEND MAIN TAXI RANK (on 10th Avenue) (Destination) -GPWRDMCUTA0304(10000M10000100049945)FROM CARLETONVILLE MAIN TAXI RANK, TURN RIGHT INTO ONYX DRIVE, TURN LEFT INTO ANNAN ROAD, AND TURN LEFT INTO STATION STREET. PROCEED INTO OBERHOLZER MAIN TAXI RANK PICKUP ONLY, AND PROCEED PASS FRIENDLY SUPERMARKET, PROCEED INTO R501, PROCEED PASS WELVERDIEND POLICE STATION, OFFLOAD AND PICK UP, MAKE A U-TURN AT POLICE STATION AND REJOIN R501, TURN LEFT AND CROSS RAIL-LINE INTO 17TH AVENUE, TURN LEFT INTO 10TH AVENUE, TURN RIGHT INTO WELVERDIEND MAIN TAXI RANK AND

RETURN USING SAME ROUTE

7.1.1.1 CARLETONVILLE MAIN TAXI RANK (Origin), EAST DRIEFONTEIN MINE TAXI RANK (Driefontein) (Destination) -GPWRDMCUTA0321(10000M10000P00049946)FROM CARLETONVILLE MAIN TAXI RANK,TURN RIGHT INTO ONYX DRIVE, PROCEED INTO AGATE STREET, TURN RIGHT INTO AGNEW ROAD, TURN LEFT INTO N12, PROCEED TO CEMENTATION, DROP OFF, PROCEED AND TURN RIGHT INTO LEEUWPOORT DRIVE, TURN RIGHT INTO EAST DRIEFONTEIN MINE TAXI RANK AND

BACK THE SAME ROUTE.

- 7.1.1.1 CARLETONVILLE MAIN TAXI RANK (Origin), WESTDRIEFONTEIN MINE TAXI RANK (Westdriefontein) (Destination) -GPWRDMCUTA0322(10000M10000Q00049947)FROM CARLETONVILLE MAIN TAXI RANK, TURN RIGHT INTO ONYX DRIVE, PROCEED INTO AGATE STREET, TURN RIGHT INTO AGNEW ROAD, TURN LEFT INTO N12, TURN RIGHT INTO PRIVATE ROAD, DROP OFF AT MARRIED COUTERS, PROCEED TO NO. 4 MINE TAXI RANK, DROP OFF AND PICK UP, RETURN THE SAME ROUTE
- 7.1.1.2 CARLETONVILLE MAIN TAXI RANK (Origin), KHUTSONG EXTENSION 3 MAIN TAXI RANK (NXUMALO STREET) (Destination) - GPWRDMCUTA0331(10000M10000E00049948)FROM CARLTONVILLE MAIN TAXI RANK, LOAD, TURN RIGHT INTO ONYX DRIVE, TURN LEFT ANNAN ROAD,TURN LEFT INTO SOUTH STREET, TURN RIGHT INTO ADA STREET, PROCEED AND TURN LEFT INTO WELVERDIEND ROAD, TURN LEFT INTO KHUTSONG SOUTH MAIN TAXI RANK. DROP AND PICK UP, TURN RIGHT INTO SOMPANO STREET, PROCEED AND TURN LEFT INTO MOFOBE STREET, TURN LEFT INTO NXUMALO DRIVE, PROCEED AND TURN RIGHT INTO NZWANZWA DRIVE, TURN LEFT INTO NXUMALO DRIVE, PROCEED INTO KHUTSONG MAIN TAXI RANK ON NXUMALO STREET, DROP OFF AND LOAD,

RETURN THE SAME ROUTE

7.1.1.2 CARLETONVILLE MAIN TAXI RANK (Origin), Khutsong South Taxi Rank (Khutsong South) (Destination) -GPWRDMCUTA0303A(10000M10000800049949)FROM CARLTONVILLE MAIN TAXI RANK, LOAD, TURN RIGHT INTO ONYX DRIVE, TURN LEFT INTO ANNAN ROAD, PROCEED AND TURN LEFT INTO SOUTH STREET, TURN RIGHT INTO ADA STREET, PROCEED AND TURN RIGHT INTO OBERHOLZER MAIN TAXI RANK, LOAD AND PROCEED PASS TRAFFIC DEPARTMENT AND JOIN R500, TURN LEFT INTO WELVERDIEND ROAD AND PROCEED TO WATERSEDGE GARAGE, DROP OFF, PROCEED TO LIVING GOLD, DROP OFF AND LOAD, PROCEED AND TURN LEFT INTO KHUTSONG SOUTH MAIN TAXI RANK,DROP OFF AND LOAD ALTERNATE TO ROUTE GPWRDMCUTA0303

1) AOGPGP0121185 2) RS MOLOTSI 7502155390089 0	3) 101 MANALA STREET, MUNSIEVILLE, KRUGERSDORP, 1740 MUNSIEVILLE TAXI ASSOCIATION
4) LGPGP0124195 Transfer of OL 6)	5) 1 x 13 (Seating) Gazette Number: GPGWR275(TRP) (04 Apr 2017)
•)	

- 7.1.) Proposed List of Routes
- 7.1.1.) Minibus taxi-type service
- 7.1.1.1. KRUGERSDORP STATION MAIN TAXI RANK (Origin), RANDFONTEIN STATION MAIN TAXI RANK (Destination) -GPWRDMMTA1402(1000CE1001G110050515)FROM KRUGERDORP STATION MAIN TAXI RANK, LOAD, TURN LEFT INTO GEORGE NORTON STREET, TURN RIGHT INTO MONUMENT STREET, TURN RIGHT INTO MAIN REEF ROAD, PROCEED AND TURN RIGHT INTO STATION STREET AT HOMELAKE STATION, PROCEED ALONG STATION STREET UNTIL YOU TURN RIGHT INTO SUTHERLAND STREET. PROCEED TO RANDFONTEIN STATION MAIN TAXI RANK, DROP OFF AND LOAD. RETURN THE SAME ROUTE FIRST PICK UP FROM EXCEL GARAGE ALONG THE R28 ON FORWARD TRIP, ON RETURN TRIP FIRST PICK FROM ROAD HOUSE ON MAIN REEF ROAD.
- 7.1.1.2. KRUGERSDORP STATION MAIN TAXI RANK (Origin), LENASIA STATION MAIN TAXI RANK (Destination) -GPWRDMMTA1406(1000CE1001HJ10050516)FROM KRUGERSDORP MAIN STATION TAXI RANK, LOAD, TURN RIGHT INTO MARKET STREET, PROCEED AND TURN RIGHT INTO LUIPARD STREET, TURN RIGHT INTO K14, TURN LEFT INTO M14, PROCEED AND TURN RIGHT INTO R558, PROCEED AND TURN RIGHT INTO IMPALA ROAD, PROCEED AND CROSS THE RAILWAY LINE, TURN RIGHT INTO LENASIA DRIVE, TURN LEFT INTO RAIWAY STREET, TURN LEFT INTO ROSE STREET AND ENTER LENASIA STATION MAIN TAXI RANK, DROP OFF AND LOAD.

RETURN THE SAME ROUTE. NO PICK-UPS AND DROP-OFFS

7.1.1.3. KRUGERSDORP STATION MAIN TAXI RANK (Origin), PARK CITY MAIN TAXI RANK (Johannesburg) (Destination) -GPWRDMMTA1404(1001GA1000Z710050517)FROM KRUGERSDORP STATION MAIN TAXI RANK, LOAD, TURN RIGHT INTO GEORGE NORTON STREET, TURN RIGHT INTO MARKET STREET, TURN RIGHT INTO LUIPAARD STREET, PROCEED TO COMMISSIONER STREET, TURN LEFT INTO BARRAT ROAD, TURN RIGHT INTO ONDEKKERS ROAD, PROCEED AND JOIN SMITH STREET IN BRAAMFONTEIN, TURN RIGHT INTO HARRISON STREET, TURN LEFT INTO DEVILLIERS STREET PROCEED AND TURN LEFT INTO WANDERERS STREET AND TURN LEFT AGAIN INTO JOHANNESBURG PARK CITY MAIN TAXI RANK, DROP OFF AND LOAD. RETURN: EPOM PARK CITY PANK TURN RIGHT INTO RISSIK. TURN LEFT INTO WOL MARANS. PROCEED AND JOIN

FROM PARK CITY RANK TURN RIGHT INTO RISSIK, TURN LEFT INTO WOLMARANS, PROCEED AND JOIN ODERKKERS AND FROM THERE JOIN THE SAME ROUTE AS FOLLOWED TO JHB, BACK TO KRUGERSDORP MAIN STATION.

PICK UP ONLY AFTER CROSSING NORTON STREET IN ROODEPOORT. NO PICK-UPS ON FORWARD TRIP.

7.1.1.4. KRUGERSDORP STATION MAIN TAXI RANK (Origin), WESTGATE SHOPPING MALL MAIN TAXI RANK (Destination) - GPWRDMMTA1412(1000CE1001GC10050518)FROM KRUGERSDORP STATION MAIN TAXI RANK, LOAD, TURN RIGHT INTO GEORGE NORTON STREET, TURN RIGHT INTO MARKET STREET, TURN RIGHT INTO LUIPAARD STREET, PROCEED TO COMMISSIONER STREET, TURN LEFT INTO BARRAT ROAD, TURN RIGHT INTO ONDEKKERS ROAD, PROCEED AND TURN RIGHT INTO BONNY-DOONE STREET, PROCEED ALONG RAILWAY LINE, TURN LEFT INTO THE WESTGATE MALL MAIN TAXI RANK, DROP OFF AND LOAD.

RETURN USING SAME ROUTE BACK TO KRUGERSDORP.

7.1.1.5. KRUGERSDORP STATION MAIN TAXI RANK (Origin), BOSMONT STATION TAXI RANK IN PRETORIA (Destination) -GPWRDMMTS1401(1000CE1001HP00050519)FROM KRUGERSDORP STATION MAIN TAXI RANK, LOAD, TURN RIGHT AND ENTER MARKET STREET, PROCEED AND TURN LEFT INTO PARDEKRAAL ROAD, PROCEED INTO R28, PROCEED AND JOIN N14, PROCEED UNTIL YOU ENTER BEN SCHOEMAN STREET, ENTER PRETORIA AT C-MAXIMUM PRISON ON POTGIETER STREET, TURN RIGHT INTO JACOB MAREE STREET, ENTER BOSMAN STREET MAIN TAXI RANK, DROP OFF AND LOAD.

ALTENATIVELY, FROM POTGIETER STREET, TURN LEFT INTO PROES STREET, TURN LEFT INTO JERUSALEM STREET AND PROCEED TO MARABASTAD TAXI RANK, OFFLOAD ONLY AND RETURN BACK TO BOSMONT STATION MAIN TAXI RANK. LOAD

RETURN BACK THE SAME ROUTE TO KRUGERSDORP STATION MAIN TAXI RANK

7.1.1.6. MUNSIEVILLE POLICE STATION MAIN TAXI RANK (Origin), KRUGERSDORP STATION MAIN TAXI RANK (Destination) - GPWRDMMTA1409(1001HK1000CE00050524)FROM MUNSINVILLE POLICE STATION MAIN TAXI RANK, TURN LEFT INTO MOKGATLE STREET, TURN LEFT INTO GOPANE STREET, TURN LEFT INTO ROBERTBROOM DRIVE, TURN RIGHT INTO STERKFONTEIN ROAD, TURN LEFT INTO FOUNTEIN STREET, TURN LEFT INTO PRETORIA STREET MAIN RANK, DROP OFF, PROCEED AND TURN RIGHT INTO KRUGER STREET, PROCEED TO KRUGERSDORP STATION TAXI RANK, DROP OFF AND LOAD.

ALTENATIVELY: TURN RIGHT INTO VAN RIEBEEK STREET, TURN LEFT INTO COMMISSIONER STREET, TURN RIGHT INTO MUNSIE AVENUE, TURN LEFT INTO LUIPARD STREET, TURN RIGHT INTO KRUGER STREET AND PROCEED TO KRUGERSDORP STATION MAIN TAXI RANK, DROP OFF AND LOAD

RETURN ON THE SAME ROUTE PICK UP AND DROP OFF ALL THE WAY.

1) AOGPGP0121186 2) NJ SIZANE 4801035196085 8	 22 AVENUE, 110 WELVERDIEND, WELVERDIEND, 2499 CARLETONVILLE UNITED TAXI ASSOCIATION
4) LGPGP015512 Amendment of Route6)	5) 1 x 13 (Seating) Gazette Number: GPGWR275(TRP) (04 Apr 2017)

7.1.) Proposed List of Routes

7.1.1.) Minibus taxi-type service

- 7.1.1.1. CARLETONVILLE MAIN TAXI RANK (Origin), Khutsong South Taxi Rank (Khutsong South) (Destination) -GPWRDMCUTA0303A(10000M10000800049949)FROM CARLTONVILLE MAIN TAXI RANK, LOAD, TURN RIGHT INTO ONYX DRIVE, TURN LEFT INTO ANNAN ROAD, PROCEED AND TURN LEFT INTO SOUTH STREET, TURN RIGHT INTO ADA STREET, PROCEED AND TURN RIGHT INTO OBERHOLZER MAIN TAXI RANK, LOAD AND PROCEED PASS TRAFFIC DEPARTMENT AND JOIN R500, TURN LEFT INTO WELVERDIEND ROAD AND PROCEED TO WATERSEDGE GARAGE, DROP OFF, PROCEED TO LIVING GOLD, DROP OFF AND LOAD, PROCEED AND TURN LEFT INTO KHUTSONG SOUTH MAIN TAXI RANK,DROP OFF AND LOAD ALTERNATE TO ROUTE GPWRDMCUTA0303
- 7.1.1.2. CARLETONVILLE MAIN TAXI RANK (Origin), MPONENG MINE TAXI RANK (Western Deep levels South) (Destination) -GPWRDMCUTA0324(10000M1001EZ00049950)FROM CARLTONVILLE MAIN TAXI RANK, TURN RIGHT INTO ONYX DRIVE, TURN RIGHT INTO ANNAN ROAD, PROCEED INTO R500, PROCEED TO WALMASERU SETTLEMENT, DROP OFF AND PICK UP, TURN RIGHT INTO PRIVATE ROAD AND PROCEED TO MPONENG MINE TAXI RANK AND

RETURN THE SAME ROUTE

- 7.1.1.3. CARLETONVILLE MAIN TAXI RANK (Origin), WESTDRIEFONTEIN MINE TAXI RANK (Westdriefontein) (Destination) -GPWRDMCUTA0322(10000M10000Q00049947)FROM CARLETONVILLE MAIN TAXI RANK, TURN RIGHT INTO ONYX DRIVE, PROCEED INTO AGATE STREET, TURN RIGHT INTO AGNEW ROAD, TURN LEFT INTO N12, TURN RIGHT INTO PRIVATE ROAD, DROP OFF AT MARRIED COUTERS, PROCEED TO NO. 4 MINE TAXI RANK, DROP OFF AND PICK UP, RETURN THE SAME ROUTE
- 7.1.1.4. CARLETONVILLE MAIN TAXI RANK (Origin), KHUTSONG EXTENSION 3 MAIN TAXI RANK (NXUMALO STREET) (Destination) - GPWRDMCUTA0331(10000M10000E00049948)FROM CARLTONVILLE MAIN TAXI RANK, LOAD, TURN RIGHT INTO ONYX DRIVE, TURN LEFT ANNAN ROAD,TURN LEFT INTO SOUTH STREET, TURN RIGHT INTO ADA STREET, PROCEED AND TURN LEFT INTO WELVERDIEND ROAD, TURN LEFT INTO KHUTSONG SOUTH MAIN TAXI RANK. DROP AND PICK UP, TURN RIGHT INTO SOMPANO STREET, PROCEED AND TURN LEFT INTO MOFOBE STREET, TURN LEFT INTO NXUMALO DRIVE, PROCEED AND TURN RIGHT INTO NZWANZWA DRIVE, TURN LEFT INTO NXUMALO DRIVE, PROCEED INTO KHUTSONG MAIN TAXI RANK ON NXUMALO STREET, DROP OFF AND LOAD,

RETURN THE SAME ROUTE

7.1.1.5. CARLETONVILLE MAIN TAXI RANK (Origin), WELVERDIEND MAIN TAXI RANK (on 10th Avenue) (Destination) -GPWRDMCUTA0304(10000M10000100049945)FROM CARLETONVILLE MAIN TAXI RANK, TURN RIGHT INTO ONYX DRIVE, TURN LEFT INTO ANNAN ROAD, AND TURN LEFT INTO STATION STREET. PROCEED INTO OBERHOLZER MAIN TAXI RANK PICKUP ONLY, AND PROCEED PASS FRIENDLY SUPERMARKET, PROCEED INTO R501, PROCEED PASS WELVERDIEND POLICE STATION, OFFLOAD AND PICK UP, MAKE A U-TURN AT POLICE STATION AND REJOIN R501, TURN LEFT AND CROSS RAIL-LINE INTO 17TH AVENUE, TURN LEFT INTO 10TH AVENUE, TURN RIGHT INTO WELVERDIEND MAIN TAXI RANK AND

RETURN USING SAME ROUTE

7.1.1.6. CARLETONVILLE MAIN TAXI RANK (Origin), EAST DRIEFONTEIN MINE TAXI RANK (Driefontein) (Destination) -GPWRDMCUTA0321(10000M10000P00049946)FROM CARLETONVILLE MAIN TAXI RANK,TURN RIGHT INTO ONYX DRIVE, PROCEED INTO AGATE STREET, TURN RIGHT INTO AGNEW ROAD, TURN LEFT INTO N12, PROCEED TO CEMENTATION, DROP OFF, PROCEED AND TURN RIGHT INTO LEEUWPOORT DRIVE, TURN RIGHT INTO EAST DRIEFONTEIN MINE TAXI RANK AND

BACK THE SAME ROUTE.

7.1.1.7. CARLETONVILLE MAIN TAXI RANK (Origin), WESTONARIA MAIN TAXI RANK (DAVIES STREET) (Destination) -GPWRDMCUTA0338(10000M1000VO10049942)FROM CARLETONVILLE MAIN TAXI RANK, TURN RIGHT INTO ONYX DRIVE, PROCEED INTO AGATE STREET. TURN RIGHT INTO AGNEW ROAD, TURN LEFT INTO N12, PROCEED AND TURN RIGHT INTO BLIGNAUT LAAN, PROCEED INTO VAN REEBECK STREET, TURN LEFT INTO DAVIE STREET, PROCEED AND ENTER THE WESTONARIA MAIN TAXI RANK,

RETURN THE SAME ROUTE

7.1.1.8. CARLETONVILLE MAIN TAXI RANK (Origin), Baragwanath Hospital Main Taxi Rank (old Potchefstroom Road) (Destination) - GPWRDMCUTA0312(10000M10008210049939)FROM CARLETONVILLE MAIN TAXI RANK, TURN RIGHT INTO ONYX DRIVE, PROCEED INTO AGATE STREET, TURN RIGHT INTO AGNEW ROAD, TURN LEFT INTO N12 TO JOHANNESBURG, TURN LEFT INTO R68, TURN RIGHT INTO OLD POTCH RD (SOWETO), PROCEED PASS MOROKA POLICE STATION INTO BARAGWANATH HOSPITAL MAIN TAXI RANK, DROP OFF AND LOAD

AND BACK SAME ROUTE.

7.1.1.9. CARLETONVILLE MAIN TAXI RANK (Origin), Deelkraal Mine Taxi Rank (Deelkraal) (Destination) -GPWRDMCUTA0319(10000M10000700049935)FROM CARLETONVILLE MAIN TAXI RANK, TURN LEFT INTO ONYX DRIVE. PROCEED AND TURN RIGHT INTO N12/ R29, TURN LEFT INTO WELVERDIEND / EANDSRAND DRIVE, PROCEED AND TURN RIGHT INTO DEELKRAAL DRIVE, PROCEED AND TURN LEFT INTO DEELKRAAL VILLAGE, DROP OFF AND PICK UP AND PROCEED INTO DEELKRAAL MINE MAIN TAXI RANK DROP PICKUP

AND BACK SAME ROUTE.

7.1.1.1 CARLETONVILLE MAIN TAXI RANK (Origin), Tshwane Main Taxi Rank (Bloed Street) (Destination) -GPWRDMCUTA0345(10000M1001EV10049938)FROM CARLETONVILLE MAIN TAXI RANK, TURN RIGHT INTO ONYX DRIVE, TURN LEFT INTO ANNAN ROAD, TURN LEFT INTO STATION STREET, TURN LEFT INTO TARLTON, PROCEED INTO R500 PASS TRAFFIC DEPARTMENT, PASS DE PAN SETTLEMENT, TURN RIGHT INTO N14, TURN RIGHT AT THE T-JUNCTION INTO HEKPOORT/KRUGERSDORP ROAD, TURN LEFT TO REJOIN N14, TURN LEFT AT 4 WAY- STOP AT MULDERSDRIFT GARAGE, DROP OFF ONLY PROCEED AND TURN LEFT INTO CENTURION MAIN TAXI RANK, DROP OFF ONLY, PROCEED INTO R28 AND ENTER BOSMAN STREET TURN RIGHT INTO SOUTHPANSBERG STREET AND ENTER BLOED STREET MAIN TAXI RANK DROP OFF,

RETURN: TURN LEFT INTO SCHUBBAT STREET, PROCEED TO R28, PROCEED AND RETURN BACK THE SAME ROUTE

7.1.1.1 CARLETONVILLE MAIN TAXI RANK (Origin), Blyvoor Mine Taxi Rank (Blyvoor Rank) (Destination) -GPWRDMCUTA0305(10000M10000C00049937)FROM CARLETONVILLE MAIN TAXI RANK, TURN LEFT, INTO ONYX DRIVE, PROCEED, TURN LEFT INTO DOLOMITE DRIVE, PROCEED AND TURN RIGHT INTO N12 / R 29, TURN LEFT INTO BLYVOOR DRIVE, TURN LEFT INTO BLYVOOR VILLAGE MAIN TAXI RANK, DROP OFF AND PICKUP, PROCEED TO NEW VILLAGE SETTLEMENT, TURN RIGHT INTO VALHALLA STREET DROP OFF AND PICK UP, PROCEED INTO 40TH AVE, PROCEED AND CURVE INTO 35TH AVENUE, PROCEED INTO NO. 2 AND NO. 3 MINE TAXI RANK DROP OFF PICKUP

AND BACK SAME ROUTE.

7.1.1.1 CARLETONVILLE MAIN TAXI RANK (Origin), KHUTSONG EXTENSION 3 MAIN TAXI RANK (NXUMALO STREET) (Destination) - GPWRDMCUTA0303(10000M10000E00049932)FROM CARLETONVILLE MAIN TAXI RANK)TURN RIGHT INTO ONYX DRIVE, PROCEED INTO AGATE STR, TURN RIGHT INTO AGNEW ROAD, TURN LEFT INTO N12 TO JOHANNESBURG, TURN RIGHT INTO R558, TURN LEFT AND PROCEED ACROSS RAILWAY LINE INTO LENASIA DRIVE, ENTER LENASIA MAIN TAXI RANK DROP OFF AND PROCEED INTO NERVANE DRIVE, TURN RIGHT INTO N12, TURN LEFT INTO SOUTH GATE SHOPPING MALL MAIN TAXI RANK, DROP OFF ONLY, RETURN TO N12, PROCEED AND TURN LEFT INTO RISSIK STREET, PROCEED AND TURN RIGHT INTO DE VILLIERS STR.. PROCEED AND TURN LEFT INTO WANDERES STREET, PROCEED AND TURN LEFT INTO PARK CITY MAIN TAXI RANK DROP OFF LOAD

AND BACK SAME ROUTE.

7.1.1.1 CARLETONVILLE MAIN TAXI RANK (Origin), Leratong Hospital Main Taxi Rank (Destination) -GPWRDMCUTA0315(10000M1000C010049941)FROM CARLETONVILLE MAIN TAXI RANK, TURN RIGHT INTO ONYX DRIVE. PROCEED INTO AGATE STREET. TURN RIGHT INTO AGNEW ROAD, TURN LEFT INTO N12 TO JOHANNESBURG, TURN LEFT INTO R28, PROCEED PASS RANDFONTEIN INTO MAIN REEF ROAD TO KRUGERSDORP, TURN LEFT INTO MONUMENT ROAD, PROCEED INTO KRUGER STREET, TURN LEFT INTO LUIPAARD MAIN TAXI RANK DROP OFF ONLY AND PROCEED LEFT INTO PRETORIA STREET, PROCEED INTO KRUGERSDORP MAIN TAXI RANK, DROP OFF ONLY, PROCEED AND TURN RIGHT INTO R558, PROCEED INTO ADCOCK ROAD, PROCEED INTO LERATONG HOSPITAL MAIN TAXI RANK DROP AND LOAD, BACK THE SAME ROUTE

7.1.1.1 CARLETONVILLE MAIN TAXI RANK (Origin), COROBRICKOR MAIN TAXI RANK (Destination) -GPWRDMCUTA0328(10000M1001F000049944)FROM CARLETONVILLE MAIN TAXI RANK, TURN RIGHT INTO ONYX DRIVE, PROCEED INTO AGATE STREET. TURN RIGHT INTO AGNEW ROAD, TURN LEFT INTO N12, PROCEED TO CEMENTATION, DROP OFF ONLY, PROCEED AND TURN RIGHT INTO LEEUWPOORT DRIVE, PROCEED TO LEEUWPOORT SQUATERS CAMP, PROCEED TO LEEUWPOORT MAIN TAXI RANK, DROP-PICKUP, AND REJOIN LEEUWPOORT DR. TURN RIGHT INTO N12, TURN LEFT INTO COROBRICKOR MAIN TAXI RANK

AND BACK THE SAME ROUTE

7.1.1.1 CARLETONVILLE MAIN TAXI RANK (Origin), JOHANNESBURG PARK CITY MAIN TAXI RANK (Destination) -GPWRDM(CUTA)0313(10000M1001S010119737)FROM CARLETONVILLE MAIN TAXI RANK)TURN RIGHT INTO ONYX DRIVE, PROCEED INTO AGATE STR, TURN RIGHT INTO AGNEW ROAD, TURN LEFT INTO N12 TO JOHANNESBURG, TURN RIGHT INTO R558, TURN LEFT AND PROCEED ACROSS RAILWAY LINE INTO LENASIA DRIVE, ENTER LENASIA MAIN TAXI RANK DROP OFF AND PROCEED INTO NERVANE DRIVE, TURN RIGHT INTO N12, TURN LEFT INTO SOUTH GATE SHOPPING MALL MAIN TAXI RANK, DROP OFF ONLY, RETURN TO N12, PROCEED AND TURN LEFT INTO RISSIK STREET, PROCEED AND TURN RIGHT INTO DE VILLIERS STR... PROCEED AND TURN LEFT INTO WANDERES STREET, PROCEED AND TURN LEFT INTO PARK CITY MAIN TAXI RANK DROP OFF LOAD

AND BACK SAME ROUTE.

7.1.1.1 KHUTSONG EXTENSION 3 MAIN TAXI RANK (NXUMALO STREET) (Origin), Carletonville Taxi Rank (EXT 7& 9) (Destination) - GPWRDMCUTA0335(10000E1001EW00049955)FROM KHUTSONG MAIN TAXI RANK ON NXUMALO STREET, TURN LEFT INTO NZWANZWA DRIVE, PROCEED AND TURN RIGHT INTO SOMPANE DRIVE, TURN LEFT INTO WELVERDIEND ROAD, PROCEED AND TURN RIGHT INTO R500, PROCEED AND TURN LEFT AFTER THE BRIDGE INTO STATION STREET, PROCEED AND TURN LEFT INTO PAUL KRUGER STREET, TURN RIGHT INTO ONYX DRIVE, TURN RIGHT INTO CORRONATION STREET, TURN LEFT INTO BLOUBERG STREET, DROP OFF, PICK UP ALL THE WAY

ON RETURN DROP OFF AND PICK UP AT CHECKER'S STORE

AND RETURN ALONG THE SAME ROUTE

7.1.1.1 CARLETONVILLE MAIN TAXI RANK (Origin), HARMONY GOLD MINE TAXI RANK (Destination) -GPWRDMCUTA0337(10000M1001EY00049956)FROM THE CARLETONVILLE MAIN TAXI RANK, TURN LEFT INTO ONYX DRIVE. PROCEED TO CHECKERS, DROP OFF AND LOAD, PROCEED AND TURN RIGHT INTO N12 / R29, PROCEED AND TURN LEFT INTO HARMONEY DRIVE, PROCEED INTO HARMONY MINE NO.1 TAXI RANK, DROP OFF AND PICK UP, RETURN TO HARMONY DRIVE AND PROCEED TO HARMONY MINE NO. 3 TAXI RANK DROP AND PICK UP.

RETURN THE SAME ROUTE

7.1.1.1 KHUTSONG EXTENSION 3 MAIN TAXI RANK (NXUMALO STREET) (Origin), WELVERDIEND MAIN TAXI RANK (on 10th Avenue) (Destination) - GPWRDMCUTA0336(10000E10000100049953)FROM KHUTSONG MAIN TAXI RANK ON NXUMALO STREET, TURN LEFT INTO NZWANZWA DRIVE, PROCEED AND TURN RIGHT INTO SOMPANE DRIVE, PROCEED AND TURN RIGHT INTO WEVERDIEND ROAD, DROP OFF AND LOAD, PROCEED AND TURN LEFT INTO SEVENTEETH AVENUE, TURN RIGHT INTO TENTH AVENUE, PROCEED AND ENTER THE WELVERDIEND MAIN TAXI RANK ON 10TH AVENUE,

RETURN BACK THE SAME ROUTE


7.1.1.1 KHUTSONG EXTENSION 3 MAIN TAXI RANK (NXUMALO STREET) (Origin), Carletonville Taxi Rank (EXT 7& 9) (Destination) - GPWRDMCUTA0334(10000E1001EW00049954)FROM KHUTSONG MAIN TAXI RANK ON NXUMALO STREET, TURN LEFT INTO NZWANZWA DRIVE, PROCEED AND TURN RIGHT INTO SOMPANE DRIVE, TURN LEFT INTO WELVERDIEND ROAD, PROCEED AND TURN RIGHT INTO R500, PROCEED AND TURN LEFT AFTER THE BRIDGE INTO STATION STREET, PROCEED AND TURN LEFT INTO PAUL KRUGER STREET, TURN RIGHT INTO ONYX DRIVE, TURN RIGHT INTO CORRONATION STREET, TURN LEFT INTO BLOUBERG STREET, DROP OFF AND PICK UP ALL THE WAY

AND RETURN ALONG THE SAME ROUTE

7.1.1.2 CARLETONVILLE MAIN TAXI RANK (Origin), DEPAN FARMS AND BRANDVLEI FARMS (Destination) -GPWRDMCUTA0329(10000M1001F100049951)FROM CARLTONVILLE MAIN TAXI RANK, TURN RIGHT ONXY DRIVE, TURN RIGHT INTO ANNAN ROAD, PROCEED INTO STATION STREET, TURN LEFT INTO VAN ZYL STREET, LOAD, TURN LEFT INTO ADA ROAD, PROCEED INTO R500, PROCEED TO DEPAN FARMS, DROP OFF AND LOAD, PROCEED PASS FOURWAY STOP, TURN RIGHT INTO KRUGERSDORP ROAD, PROCEED TO

CONTINUES ON PAGE 514 - PART 5

This gazette is also available free online at www.gpwonline.co.za



BRANDTVLEI, DROP OFF AND PICK UP AT BRANDTVLEI GARAGE, MAKE A U-TURN AND RETURN BACK THE SAME ROUTE

7.1.1.2 CARLETONVILLE MAIN TAXI RANK (Origin), NEW INDUSTRIAL (HAWLAGE STREET TAXI RANK) (Destination) -GPWRDMCUTA0333(10000M1001EX00049952)FROM CARLTONVILLE MAIN TAXI RANK,TURN RIGHT INTO ONYX DRIVE, PROCEED INTO ARGATE STREET, TURN RIGHT INTO AGNEW ROAD, PROCEED ACROSS RAILWAY LINE, TURN LEFT INTO HAWLAGE STREET, PROCEED AND ENTER INTO INDUSTRIA AREA HAWLAGE STREET TAXI RANK,

RETURN THE SAME ROUTE

- 7.2.) Current List of Routes
- 7.2.1.) Minibus taxi-type service
- 7.2.1.1. CARLETONVILLE MAIN TAXI RANK (Origin), Leratong Hospital Main Taxi Rank (Destination) -GPWRDMCUTA0315(10000M1000CO10049941)FROM CARLETONVILLE MAIN TAXI RANK, TURN RIGHT INTO ONYX DRIVE. PROCEED INTO AGATE STREET. TURN RIGHT INTO AGNEW ROAD, TURN LEFT INTO N12 TO JOHANNESBURG, TURN LEFT INTO R28, PROCEED PASS RANDFONTEIN INTO MAIN REEF ROAD TO KRUGERSDORP, TURN LEFT INTO MONUMENT ROAD, PROCEED INTO KRUGER STREET, TURN LEFT INTO LUIPAARD MAIN TAXI RANK DROP OFF ONLY AND PROCEED LEFT INTO PRETORIA STREET, PROCEED INTO KRUGERSDORP MAIN TAXI RANK, DROP OFF ONLY, PROCEED AND TURN RIGHT INTO R558, PROCEED INTO ADCOCK ROAD, PROCEED INTO LERATONG HOSPITAL MAIN TAXI RANK DROP AND LOAD,

BACK THE SAME ROUTE

7.2.1.2. CARLETONVILLE MAIN TAXI RANK (Origin), Tshwane Main Taxi Rank (Bloed Street) (Destination) -GPWRDMCUTA0345(10000M1001EV10049938)FROM CARLETONVILLE MAIN TAXI RANK, TURN RIGHT INTO ONYX DRIVE, TURN LEFT INTO ANNAN ROAD, TURN LEFT INTO STATION STREET, TURN LEFT INTO TARLTON, PROCEED INTO R500 PASS TRAFFIC DEPARTMENT, PASS DE PAN SETTLEMENT, TURN RIGHT INTO N14, TURN RIGHT AT THE T-JUNCTION INTO HEKPOORT/KRUGERSDORP ROAD, TURN LEFT TO REJOIN N14, TURN LEFT AT 4 WAY- STOP AT MULDERSDRIFT GARAGE, DROP OFF ONLY PROCEED AND TURN LEFT INTO CENTURION MAIN TAXI RANK, DROP OFF ONLY, PROCEED INTO R28 AND ENTER BOSMAN STREET TURN RIGHT INTO SOUTHPANSBERG STREET AND ENTER BLOED STREET MAIN TAXI RANK DROP OFF,

RETURN: TURN LEFT INTO SCHUBBAT STREET, PROCEED TO R28, PROCEED AND RETURN BACK THE SAME ROUTE

7.2.1.3. CARLETONVILLE MAIN TAXI RANK (Origin), Baragwanath Hospital Main Taxi Rank (old Potchefstroom Road) (Destination) - GPWRDMCUTA0312(10000M10008210049939)FROM CARLETONVILLE MAIN TAXI RANK, TURN RIGHT INTO ONYX DRIVE, PROCEED INTO AGATE STREET, TURN RIGHT INTO AGNEW ROAD, TURN LEFT INTO N12 TO JOHANNESBURG, TURN LEFT INTO R68, TURN RIGHT INTO OLD POTCH RD (SOWETO), PROCEED PASS MOROKA POLICE STATION INTO BARAGWANATH HOSPITAL MAIN TAXI RANK, DROP OFF AND LOAD

AND BACK SAME ROUTE.

7.2.1.4. CARLETONVILLE MAIN TAXI RANK (Origin), WESTONARIA MAIN TAXI RANK (DAVIES STREET) (Destination) -GPWRDMCUTA0338(10000M1000VO10049942)FROM CARLETONVILLE MAIN TAXI RANK, TURN RIGHT INTO ONYX DRIVE, PROCEED INTO AGATE STREET. TURN RIGHT INTO AGNEW ROAD, TURN LEFT INTO N12, PROCEED AND TURN RIGHT INTO BLIGNAUT LAAN, PROCEED INTO VAN REEBECK STREET, TURN LEFT INTO DAVIE STREET, PROCEED AND ENTER THE WESTONARIA MAIN TAXI RANK,

RETURN THE SAME ROUTE

 AOGPGP0121218 2) DP MBELE 7312205591086	 3898 GOLELA STREET, SEBOKENG, SEDIBENG,
2 LGPGP0112722 Transfer of OL 6)	1982 Civic Centre Taxi Association 1 x 13 (Seating) Gazette Number: GPGWR275(TRP) (04 Apr 2017)

7.1.) Proposed List of Routes

7.1.1.) Minibus taxi-type service

7.1.1.1. RESIDENSIA TEMPORARY ALLOCATED TAXI RANK (Origin), VANDERBIJLPARK BOIPATONG TJHABATSATSI

TAXI RANK (Destination) - GPSDMCCTA0101A6(1001HT1001IT00051593)FROM RESIDENSIA TEMPORARY ALLOCATED TAXI RANK LOAD TURN RIGHT INTO UNION ROAD PROCEED AND TURN RIGHT INTO UNION ROAD DROP OFF AND LOAD TURN LEFT INTO ADAMS ROAD DROP OFF AND LOAD ALONG THE ROUTE DROP OFF AND LOAD TURN LEFT INTO MOSHOESHOE ROAD DROP OFF AND LOAD AT KENANA PROCEEDING ALONG THIS ROUTE DROP OFF AND LOAD AT FOLLOWING POINTS: ZONE 12, 11, 10, MASOHENG POST OFFICE, SEBOKENG HOSTEL, SEBOKENG HOSPITAL, HOUTHEUWEL SOCIAL WELFARE DEPARTMENT AND AT CLINIX PROCEED STRAIGHT ON FRIKKIE MEYER EXTENSION JOIN FRIKKIE MEYER BLVD ALONG THE ROUTE DROP OFF AND LOAD UNTIL BOIPATONG FACTORIES DROP OFF AND LOAD PROCEED PASS TRAFFIC TESTING GROUND CORNER DELFOS & FRIKKIE MEYER DROP OFF AND LOAD AT LICENCE DEPARTMENT DROP OFF AND LOAD TURN LEFT INTO KLASSIE HAVENGA/LIVING STONE STREET AT LIBRARY BUS STOP DROP OFF AND LOAD TURN RIGHT INTO HANS STRYDOM AND TURN RIGHT INTO ERIC LOUW TURN RIGHT INTO VANDERBIJLPARK PARK SQUARE CIVIC CENTRE TAXI RANK DROP OFF AND LOAD RETURN BACK THE SAME ROUTE TO RESIDENSIA TEMPORARY ALLOCATED TAXI RANK.

- 7.1.1.2. RESIDENSIA TEMPORARY ALLOCATED TAXI RANK (Origin), VANDERBIJLPARK BOIPATONG TJHABATSATSI TAXI RANK (Destination) - GPSDMCCTA0101(1001HT1001IT00051594)FROM RESIDENSIA TEMPORARY ALLOCATED TAXI RANK LOAD TURN RIGHT INTO UNION ROAD PROCEED AND TURN RIGHT INTO UNION ROAD DROP OFF AND LOAD TURN LEFT INTO ADAMS ROAD DROP OFF AND LOAD ALONG THE ROUTE DROP OFF AND LOAD TURN LEFT INTO MOSHOESHOE ROAD DROP OFF AND LOAD AT KANANA PROCEEDING ALONG THIS ROUTE DROP OFF AND LOAD AT FOLLOWING POINTS: ZONE 12, 11, 10, MASOHENG POST OFFICE, SEBOKENG HOSTEL, SEBOKENG HOSPITAL, HOUTHEUWEL SOCIAL WELFARE DEPARTMENT AND AT CLINIX PROCEED STRAIGHT ON FRIKKIE MEYER EXTENSION JOIN FRIKKIE MEYER BLVD ALONG THE ROUTE DROP OFF AND LOAD UNTIL BOIPATONG FACTORIES DROP OFF AND LOAD TURN LEFT INTO NOBLE BLVD DROP OFF AND LOAD AND PROCEED STRAIGHT TO BOIPATONG TJHABATSATSI TAXI RANK AND RETURN BACK THE SAME ROUTE TO RESIDESIA TEMPORARY ALLOCATED TAXI RANK.
- 7.1.1.3. RESIDENSIA TEMPORARY ALLOCATED TAXI RANK (Origin), VANDERBIJLPARK PARK SQUARE CIVIC CENTRE TAXI RANK (Destination) - GPSDMCCTA0103A4(1001HT1001IT00051595)FROM RESIDENSIA TEMPORARY ALLOCATED TAXI RANK LOAD JOIN SEBE STREET TURN RIGHT INTO JOHAN VAN DER MERWE STREET TURN LEFT INTO VILAKAZI STREET AND LOADING ALONG THE FOLLOWING ZONES: 6, 7, 8 JOIN WESSILS MMOTA STREET AND LOAD ALONG ZONE 10,11 AND 12 DROP OFF AND LOAD TURN LEFT INTO MOSHOESHOE ROAD DROP OFF AND LOAD TURN RIGHT INTO LEROTHODI STREET AT THE CLINIC TURN LEFT INTO ZONE 13 AND JOIN MONNAFELA STREET PROCEED STRAIGHT AND TURN RIGHT AND LEFT INTO ZONE 14 TURN RIGHT PASS BOTEBOTSEBO HIGH SCHOOL ALONG THE ROUTE DROP OFF AND LOAD AT THE FOURWAYS STOP TURN LEFT AND PROCEED TURN LEFT AND PROCEED STRAIGHT DROP OFF AND LOAD AT ZONE 16 AND 17 PROCEED PASS COMMUNITY HALL UNTIL MOSHOESHOE ROAD FOURWAYS STOP AT MASOHENG POST OFFICE TURN RIGHT, SEBOKENG HOSTEL, SEBOKENG HOSPITAL, HOUTHEUWEL SOCIAL WELFARE DEPARTMENT AND AT CLINIX PROCEED STRAIGHT ON FRIKKIE MEYER EXTENSION JOIN FRIKKIE MEYER BLVD ALONG THE ROUTE DROP OFF AND LOAD UNTIL BOIPATONG FACTORIES DROP OFF AND LOAD PROCEED PASS TRAFFIC TESTING GROUND CORNER DELFOS & FRIKKIE MEYER DROP OFF AND LOAD AT LICENCE DEPARTMENT DROP OFF AND LOAD TURN LEFT INTO KLASSIE HAVENGA/LIVING STONE STREET AT LIBRARY BUS STOP DROP OFF AND LOAD TURN RIGHT INTO HANS STRYDOM AND TURN RIGHT INTO ERIC LOUW TURN RIGHT INTO VANDERBIJLPARK PARK SQUARE CIVIC CENTRE TAXI RANK DROP OFF AND LOAD RETURN BACK THE SAME ROUTE TO RESIDENSIA TEMPORARY ALLOCATED TAXI RANK.
- 7.1.1.4. RESIDENSIA TEMPORARY ALLOCATED TAXI RANK (Origin), VANDERBIJLPARK PARK SQUARE CIVIC CENTRE TAXI RANK (Destination) - GPSDMCCTA0103A2(1001HT1001IT00051596)FROM RESIDENSIA TEMPORARY ALLOCATED TAXI RANK LOAD JOIN SEBE STREET TURN RIGHT INTO JOHAN VAN DER MERWE STREET TURN LEFT INTO VILAKAZI STREET AND LOADING ALONG THE FOLLOWING ZONES: 6, 7, 8 JOIN WESSILS MMOTA STREET AND LOAD ALONG ZONE 10.11 AND 12 DROP OFF AND LOAD TURN LEFT INTO MOSHOESHOE ROAD DROP OFF AND LOAD TURN RIGHT INTO LEROTHODI STREET AT THE CLINIC TURN LEFT INTO ZONE 13 PROCEED STRAIGHT AND TURN RIGHT AND LEFT INTO ZONE 14 TURN LEFT AT ZONE 14 SHOPPING COMPLEX ALONG THE ROUTE DROP OFF AND LOAD TURN RIGHT INTO MOSHOESHOE ROAD DROP OFF AND LOAD AT MASOHENG POST OFFICE, SEBOKENG HOSTEL, SEBOKENG HOSPITAL, HOUTHEUWEL SOCIAL WELFARE DEPARTMENT AND AT CLINIX PROCEED STRAIGHT ON FRIKKIE MEYER EXTENSION JOIN FRIKKIE MEYER BLVD ALONG THE ROUTE DROP OFF AND LOAD UNTIL BOIPATONG FACTORIES DROP OFF AND LOAD PROCEED PASS TRAFFIC TESTING GROUND CORNER DELFOS & FRIKKIE MEYER DROP OFF AND LOAD AT LICENCE DEPARTMENT DROP OFF AND LOAD TURN LEFT INTO KLASSIE HAVENGA/LIVING STONE STREET AT LIBRARY BUS STOP DROP OFF AND LOAD TURN RIGHT INTO HANS STRYDOM AND TURN RIGHT INTO ERIC LOUW TURN RIGHT INTO VANDERBIJLPARK PARK SQUARE CIVIC CENTRE TAXI RANK DROP OFF AND LOAD RETURN BACK THE SAME ROUTE TO RESIDENSIA TEMPORARY ALLOCATED TAXI RANK.
- 7.1.1.5. RESIDENSIA TEMPORARY ALLOCATED TAXI RANK (Origin), VANDERBIJLPARK PARK SQUARE CIVIC CENTRE TAXI RANK (Destination) - GPSDMCCTA0103(1001HT1001IT00051597)FROM RESIDENSIA TEMPORARY ALLOCATED TAXI RANK LOAD JOIN SEBE STREET TURN RIGHT INTO JOHAN VAN DER MERWE STREET TURN LEFT INTO VILAKAZI STREET AND LOADING ALONG THE FOLLOWING ZONES: 6, 7, 8 JOIN WESSILS MMOTA

STREET AND LOAD ALONG ZONE 10,11 AND 12 DROP OFF AND LOAD TURN LEFT INTO MOSHOESHOE ROAD DROP OFF AND LOAD PROCEEDING ALONG THIS ROUTE DROP OFF AND LOAD AT FOLLOWING POINTS: ZONE 11, 10, MASOHENG POST OFFICE, SEBOKENG HOSTEL, SEBOKENG HOSPITAL, HOUTHEUWEL SOCIAL WELFARE DEPARTMENT AND AT CLINIX PROCEED STRAIGHT ON FRIKKIE MEYER EXTENSION JOIN FRIKKIE MEYER BLVD ALONG THE ROUTE DROP OFF AND LOAD UNTIL BOIPATONG FACTORIES DROP OFF AND LOAD PROCEED PASS TRAFFIC TESTING GROUND CORNER DELFOS & FRIKKIE MEYER DROP OFF AND LOAD AT LICENCE DEPARTMENT DROP OFF AND LOAD TURN LEFT INTO KLASSIE HAVENGA/LIVING STONE STREET AT LIBRARY BUS STOP DROP OFF AND LOAD TURN RIGHT INTO HANS STRYDOM AND TURN RIGHT INTO ERIC LOUW TURN RIGHT INTO VANDERBIJLPARK PARK SQUARE CIVIC CENTRE TAXI RANK DROP OFF AND LOAD RETURN BACK THE SAME ROUTE TO RESIDENSIA TEMPORARY ALLOCATED TAXI RANK.

- 7.1.1.6. RESIDENSIA TEMPORARY ALLOCATED TAXI RANK (Origin), VANDERBIJLPARK BOIPATONG TJHABATSATSI TAXI RANK (Destination) - GPSDMCCTA0101A5(1001HT1001IT00051598)FROM RESIDENSIA TEMPORARY ALLOCATED TAXI RANK LOAD JOIN SEBE STREET TURN RIGHT INTO JOHAN VAN DER MERWE STREET TURN LEFT INTO VILAKAZI STREET AND LOADING ALONG THE FOLLOWING ZONES: 6, 7, 8 JOIN WESSILS MMOTA STREET AND LOAD ALONG ZONE 10,11 AND 12 DROP OFF AND LOAD TURN LEFT INTO MOSHOESHOE ROAD DROP OFF AND LOAD TURN RIGHT INTO LEROTHODI STREET AT THE CLINIC TURN LEFT INTO ZONE 13 AND JOIN MONNAFELA STREET PROCEED STRAIGHT AND TURN RIGHT AND LEFT INTO ZONE 14 TURN RIGHT PASS BOTEBOTSEBO HIGH SCHOOL ALONG THE ROUTE DROP OFF AND LOAD AT THE FOURWAYS STOP TURN LEFT AND PROCEED TURN LEFT AND PROCEED STRAIGHT DROP OFF AND LOAD AT ZONE 16 AND 17 PROCEED PASS COMMUNITY HALL UNTIL MOSHOESHOE ROAD FOURWAYS STOP AT MASOHENG POST OFFICE TURN RIGHT, SEBOKENG HOSTEL, SEBOKENG HOSPITAL, HOUTHEUWEL SOCIAL WELFARE DEPARTMENT AND AT CLINIX PROCEED STRAIGHT ON FRIKKIE MEYER EXTENSION JOIN FRIKKIE MEYER BLVD ALONG THE ROUTE DROP OFF AND LOAD UNTIL BOIPATONG FACTORIES DROP OFF AND LOAD TURN LEFT INTO NOBLE BLVD DROP OFF AND LOAD AND PROCEED STRAIGHT TO VANDERBIJLPARK BOIPATONG TJHABATSATSI TAXI RANK DROP OFF AND LOAD PICKING UP AT ZONE 4 PICKING UP AND FEEDING TJHABATSATSI TAXI RANK AND RETURN BACK THE SAME ROUTE TO RESIDESIA TEMPORARY ALLOCATED TAXI RANK.
- 7.1.1.7. RESIDENSIA TEMPORARY ALLOCATED TAXI RANK (Origin), VANDERBIJLPARK PARK SQUARE CIVIC CENTRE TAXI RANK (Destination) - GPSDMCCTA0103A3(1001HT1001IT00051599)FROM RESIDENSIA TEMPORARY ALLOCATED TAXI RANK LOAD JOIN SEBE STREET PROCEED STRAIGHT SELBOURNE ROAD ALONG THE ROUTE DROP OFF AND LOAD PASS ZONE 7 CLINIC INTO SMALL FARM EVATON (ZONE 8) PROCEED STRAIGHT AND TURN LEFT INTO BOUNDARY ROAD PASS MAKGALEMELE SHOPPING CENTRE TILL JOIN MOSHOESHOE ROAD TURN LEFT INTO MOSHOESHOE ROAD DROP OFF AND LOAD PROCEEDING ALONG THIS ROUTE DROP OFF AND LOAD AT FOLLOWING POINTS: ZONE 12, 11, 10, MASOHENG POST OFFICE, SEBOKENG HOSTEL, SEBOKENG HOSPITAL, HOUTHEUWEL SOCIAL WELFARE DEPARTMENT AND AT CLINIX PROCEED STRAIGHT ON FRIKKIE MEYER EXTENSION JOIN FRIKKIE MEYER BLVD ALONG THE ROUTE DROP OFF AND LOAD UNTIL BOIPATONG FACTORIES DROP OFF AND LOAD PROCEED PASS TRAFFIC TESTING GROUND CORNER DELFOS & FRIKKIE MEYER DROP OFF AND LOAD AT LICENCE DEPARTMENT DROP OFF AND LOAD TURN LEFT INTO KLASSIE HAVENGA/LIVING STONE STREET AT LIBRARY BUS STOP DROP OFF AND LOAD TURN RIGHT INTO HANS STRYDOM AND TURN RIGHT INTO ERIC LOUW TURN RIGHT INTO VANDERBIJLPARK PARK SQUARE CIVIC CENTRE TAXI RANK DROP OFF AND LOAD RETURN BACK THE SAME ROUTE TO RESIDENSIA TEMPORARY ALLOCATED TAXI RANK.
- 7.1.1.8. RESIDENSIA TEMPORARY ALLOCATED TAXI RANK (Origin), VANDERBIJLPARK BOIPATONG TJHABATSATSI TAXI RANK (Destination) GPSDMCCTA0101A1(1001HT1001IT00051600)FROM RESIDENSIA TEMPORARY ALLOCATED TAXI RANK LOAD JOIN SEBE STREET TURN RIGHT INTO JOHAN VAN DER MERWE STREET TURN LEFT INTO VILAKAZI STREET AND LOADING ALONG THE FOLLOWING ZONES: 6, 7, 8 JOIN WESSILS MMOTA STREET AND LOAD ALONG ZONE 10,11 AND 12 DROP OFF AND LOAD TURN LEFT INTO MOSHOESHOE ROAD DROP OFF AND LOAD PROCEEDING ALONG THIS ROUTE DROP OFF AND LOAD AT FOLLOWING POINTS: ZONE 11, 10, MASOHENG POST OFFICE, SEBOKENG HOSTEL, SEBOKENG HOSPITAL, HOUTHEUWEL SOCIAL WELFARE DEPARTMENT AND AT CLINIX PROCEED STRAIGHT ON FRIKKIE MEYER EXTENSION JOIN FRIKKIE MEYER BLVD ALONG THE ROUTE DROP OFF AND LOAD UNTIL BOIPATONG FACTORIES DROP OFF AND LOAD TURN LEFT INTO NOBLE BLVD DROP OFF AND LOAD AND PROCEED STRAIGHT TO BOIPATONG TJHABATSATSI TAXI RANK AND RETURN BACK THE SAME ROUTE TO RESIDESIA TEMPORARY ALLOCATED TAXI RANK.
- 7.1.1.9. RESIDENSIA TEMPORARY ALLOCATED TAXI RANK (Origin), VANDERBIJLPARK BOIPATONG TJHABATSATSI TAXI RANK (Destination) - GPSDMCCTA0101A4(1001HT1001IT00051601)FROM RESIDENSIA TEMPORARY ALLOCATED TAXI RANK LOAD JOIN SEBE STREET PROCEED STRAIGHT SELBOURNE ROAD ALONG THE ROUTE DROP OFF AND LOAD PASS ZONE 7 CLINIC INTO SMALL FARM EVATON (ZONE 8) PROCEED STRAIGHT AND TURN LEFT INTO BOUNDARY ROAD PASS MAKGALEMELE SHOPPING CENTRE TILL JOIN MOSHOESHOE ROAD TURN LEFT INTO MOSHOESHOE ROAD DROP OFF AND LOAD PROCEEDING ALONG THIS ROUTE DROP OFF AND LOAD AT FOLLOWING POINTS: ZONE 12, 11, 10, MASOHENG POST OFFICE, SEBOKENG HOSTEL,

SEBOKENG HOSPITAL, HOUTHEUWEL SOCIAL WELFARE DEPARTMENT AND AT CLINIX PROCEED STRAIGHT ON FRIKKIE MEYER EXTENSION JOIN FRIKKIE MEYER BLVD ALONG THE ROUTE DROP OFF AND LOAD UNTIL BOIPATONG FACTORIES DROP OFF AND LOAD TURN LEFT INTO NOBLE BLVD DROP OFF AND LOAD AND PROCEED STRAIGHT TO BOIPATONG TJHABATSATSI TAXI RANK DROP OFF AND LOAD PICKING UP AT ZONE 4 PICKING UP AND FEEDING TJHABATSATSI TAXI RANK AND RETURN BACK THE SAME ROUTE TO RESIDESIA TEMPORARY ALLOCATED TAXI RANK.

- 7.1.1.1 RESIDENSIA TEMPORARY ALLOCATED TAXI RANK (Origin), VANDERBIJLPARK PARK SQUARE CIVIC CENTRE TAXI RANK (Destination) - GPSDMCCTA0103A1(1001HT1001IT00051602)FROM RESIDENSIA TEMPORARY ALLOCATED TAXI LOAD RANK JOIN SEBE STREET PROCEED STRIAGHT INTO EASTERN BY-PASS LOADING ALONG THE ROUTE JOIN LEBOHANG MAHATA STREET PASS EARTONSIDE STATION PROCEED TO KWAGASTROOM STATION PROCEED TO CORNER LEBOHANG MAHATA AND HOUTKOP WEG TURN LEFT INTO HOUTKOP WEG TURN RIGHT INTO HOUTKOP WEG AND TURN LEFT INTO MOSHOESHOE ROAD ALONG THE ROUTE DROP OFF AND LOAD AT MASOHENG POST OFFICE, SEBOKENG HOSTEL, SEBOKENG HOSPITAL, HOUTHEUWEL SOCIAL WELFARE DEPARTMENT AND AT CLINIX PROCEED STRAIGHT ON FRIKKIE MEYER EXTENSION JOIN FRIKKIE MEYER BLVD ALONG THE ROUTE DROP OFF AND LOAD UNTIL BOIPATONG FACTORIES DROP OFF AND LOAD PROCEED PASS TRAFFIC TESTING GROUND CORNER DELFOS & FRIKKIE MEYER DROP OFF AND LOAD AT LICENCE DEPARTMENT DROP OFF AND LOAD TURN LEFT INTO KLASSIE HAVENGA/LIVING STONE STREET AT LIBRARY BUS STOP DROP OFF AND LOAD TURN RIGHT INTO HANS STRYDOM AND TURN RIGHT INTO ERIC LOUW TURN RIGHT INTO VANDERBIJLPARK PARK SQUARE CIVIC CENTRE TAXI RANK DROP OFF AND LOAD RETURN BACK THE SAME ROUTE TO RESIDENSIA TEMPORARY ALLOCATED TAXI RANK.
- 7.1.1.1 RESIDENSIA TEMPORARY ALLOCATED TAXI RANK (Origin), VANDERBIJLPARK CIVIC CENTRE TAXI RANK (Destination) GPSDMCCTA0101A2(1001HT1001IT00051603)FROM RESIDENSIA TEMPORARY ALLOCATED TAXI LOAD RANK JOIN SEBE STREET PROCEED STRIAGHT INTO EASTERN BY-PASS LOADING ALONG THE ROUTE JOIN LEBOHANG MAHATA STREET PASS EARTONSIDE STATION PROCEED TO KWAGASTROOM STATION PROCEED TO CORNER LEBOHANG MAHATA AND HOUTKOP WEG TURN LEFT INTO HOUTKOP WEG TURN RIGHT INTO HOUTKOP WEG AND TURN LEFT INTO MOSHOESHOE ROAD ALONG THE ROUTE DROP OFF AND LOAD AT MASOHENG POST OFFICE, SEBOKENG HOSTEL, SEBOKENG HOSPITAL, HOUTHEUWEL SOCIAL WELFARE DEPARTMENT AND AT CLINIX PROCEED STRAIGHT ON FRIKKIE MEYER EXTENSION JOIN FRIKKIE MEYER BLVD ALONG THE ROUTE DROP OFF AND LOAD UNTIL BOIPATONG FACTORIES DROP OFF AND LOAD TURN LEFT INTO NOBLE BLVD DROP OFF AND LOAD AND PROCEED STRAIGHT TO BOIPATONG TJHABATSATSI TAXI RANK AND RETURN BACK THE SAME ROUTE TO RESIDESIA TEMPORARY ALLOCATED TAXI RANK.
- 7.1.1.1 PALM SPRINGS TEMPORARY ALLOCATED TAXI RANK (Origin), VANDERBIJLPARK BOIPATONG TJHABATSATSI TAXI RANK (Destination) - GPSDMCCTA0102(1001J81001IT00051604)FROM PALM SPRINGS TEMPORARY ALLOCATED TAXI RANK LOAD TURN RIGHT INTO WELGEVONDEN ROAD DROP OFF AND LOAD AT LAKESIDE ESTATE DROP OFF AND LOAD TURN RIGHT INTO 53RD ROAD DROP OFF AND LOAD JOIN SEBE STREET PROCEED STRIAGHT INTO EASTERN BY-PASS LOADING ALONG THE ROUTE JOIN LEBOHANG MAHATA STREET PASS EARTONSIDE STATION PROCEED TO KWAGASTROOM STATION PROCEED TO CORNER LEBOHANG MAHATA AND HOUTKOP WEG TURN LEFT INTO HOUTKOP WEG TURN RIGHT INTO HOUTKOP WEG AND TURN LEFT INTO MOSHOESHOE ROAD ALONG THE ROUTE DROP OFF AND LOAD AT MASOHENG POST OFFICE, SEBOKENG HOSTEL, SEBOKENG HOSPITAL, HOUTHEUWEL SOCIAL WELFARE DEPARTMENT AND AT CLINIX PROCEED STRAIGHT ON FRIKKIE MEYER EXTENSION JOIN FRIKKIE MEYER BLVD ALONG THE ROUTE DROP OFF AND LOAD UNTIL BOIPATONG FACTORIES DROP OFF AND LOAD TURN LEFT INTO NOBLE BLVD DROP OFF AND LOAD AND PROCEED STRAIGHT TO BOIPATONG TJHABATSATSI TAXI RANK DROP OFF AND LOAD PICKING UP AT ZONE 4 PICKING UP AND FEEDING TJHABATSATSI TAXI RANK AND RETURN BACK THE SAME ROUTE TO PALM SPRINGS TEMPORARY ALLOCATED TAXI RANK.
- 7.1.1.1 PALM SPRINGS TEMPORARY ALLOCATED TAXI RANK (Origin), VANDERBIJLPARK BOIPATONG TJHABATSATSI TAXI RANK (Destination) GPSDMCCTA0102A1(1001J81001IT00051605)FROM PALM SPRINGS TEMPORARY ALLOCATED TAXI RANK LOAD TURN LEFT INTO WOLGEVONDEN STREET TURN LEFT INTO R553 GOLDEN HIGHWAY ALONG THE ROUTE DROP OFF AND LOAD CORNER R553 & EASTERN ROAD DROP OFF AND LOAD CORNER SABELO PHAMA & R553 DROP OFF AND LOAD CORNER FOCHVILLE ROAD & R553 DROP OFF AND LOAD CORNER SABELO PHAMA & R553 DROP OFF AND LOAD CORNER FOCHVILLE ROAD & R553 DROP OFF AND LOAD PROCEED STRAIGHT TO CORNER MAKHULUNG & R553 DROP OFF AND LOAD PROCEED CORNER R28 & R553 TURN LEFT PROCEED AND TURN RIGHT INTO FRIKKIE MEYER BLVD ALONG THE ROUTE DROP OFF AND LOAD UNTIL BOIPATONG FACTORIES DROP OFF AND LOAD TURN LEFT INTO NOBLE BLVD DROP OFF AND LOAD AND PROCEED STRAIGHT TO BOIPATONG TJHABATSATSI TAXI RANK DROP OFF AND LOAD PICKING UP AT ZONE 4 PICKING UP AND FEEDING TJHABATSATSI TAXI RANK AND RETURN BACK THE SAME ROUTE TO PALM SPRINGS TEMPORARY ALLOCATED TAXI RANK.
- 7.1.1.1 EXTENSION 11 TEMPORARY ALLOCATED TAXI RANK (Origin), BOIPATONG TEMPORARY ALLOCATED TAXI

RANK (Destination) - GPSDMCCTA0104(10001V1001IU00051606)FROM EXTENSION 11 TEMPORARY ALLOCATED TAXI RANK LOAD, TURN RIGHT INTO GOLDEN HIGHWAY(R553),PROCEED STRAIGHT AND PASS BEVERLEY HILLS DROP OFF AND LOAD,PROCEED STRAIGHT INTO BOITUMELO FOURWAY STOP DROP OFF AND LOAD,PROCEED STRAIGHT INTO WESTSIDE PARK DROP OFF AND LOAD ,PROCEED STREAIGHT INTO POLOKONG DROP OFF AND LOAD,PROCEED STRAIGHT INTO POTCHEFSTROOM ROAD,R26,TURN RIGHT INTO FRIKKIE MEYER BOULEVARD DROP OFF AND LOAD, PASSING THE FIRST ROBOT DROP OFF AND LOAD,TURN RIGHT INTO YSCOR DROP OFF AND LOAD,RETURN BACK TO FRIKKIE MEYER,TURN LEFT ON THE SECOND ROBOT TO NOBLE BOULEVARD DROP OFF AND LOAD,PROCEED STRAIGHT INTO TJHABATSATSI TAXI RANK DROP OFF AND LOAD,PROCEED STREAIGHT INTO BOIPATONG TEMPORARY ALLOCATED TAXI RANK DROP OFF AND LOAD AND RETURN BACK SAME ROUTE TO EXTENSION 11 TEMPORARY ALLOCATED TAXI RANK.

- 7.1.1.1 EXTENSION 15 TEMPORARY ALLOCATED TAXI RANK (Origin), BOPHELONG TEMPORARY ALLOCATED TAXI RANK (Destination) - GPSDMCCTA0109(10001V1001IZ00051607)FROM EXTENSION 15 TEMPORARY ALLOCATED TAXI RANK LOAD, TURN RIGHT INTO R28, PROCEED STRAIGHT AND TURN RIGHT INTO GOLDEN HIGHWAY DROP OFF AND LOAD, PROCEED STRAIGHT INTO BOITUMELO FOURWAY STOP DROP OFF AND LOAD, PROCEED STRAIGHT INTO WESTSIDE PARK DROP OFF AND LOAD, PROCEED STRAIGHT INTO POLOKONG DROP OFF AND LOAD, PROCEED STRAIGHT INTO BOPHELONG FACTORIES DROP OFF AND LOAD, PROCEED STRAIGHT INTO BOPHELONG EXTENSION TEMPORARY ALLOCATED TAXI RANK DROP OFF AND LOAD AND RETURN BACK SAME ROUTE TO EXTENSION 15 TEMPORARY ALLOCATED TAXI RANK .
- 7.1.1.1 EXTENSION 11 TEMPORARY ALLOCATED TAXI RANK (Origin), BOPHELONG EXTENSION TEMPORARY ALLOCATED TAXI RANK (Destination) - GPSDMCCTA0108(10001V1001IZ00051608)FROM EXTENSION 11 TEMPORARY ALLOCATED TAXI RANK LOAD, TURN RIGHT INTO GOLDEN HIGHWAY(R553),PROCEED STRAIGHT AND PASS BEVERLEY HILLS DROP OFF AND LOAD,PROCEED STRAIGHT INTO BOITUMELO FOURWAY STOP DROP OFF AND LOAD,PROCEED STRAIGHT INTO WESTSIDE PARK DROP OFF AND LOAD ,PROCEED STRAIGHT INTO POLOKONG DROP OFF AND LOAD,PROCEED STRAIGHT INTO R26,PROCEED STRAIGHT INTO BOPHELONG FACTORIES DROP OFF AND LOAD,PROCEEED STRAIGHT INTO BOPHELONG EXTENSION TEMPORARY ALLOCATE DTAXI RANK DROP OFF AND LOAD AND RETURN BACK SAME ROUTE TO EXTENSION 11 TEMPORARY ALLOCATED TAXI RANK .
- 7.1.1.1 PALM SPRINGS TEMPORARY ALLOCATED TAXI RANK (Origin), PARK SQUARE TEMPORARY ALLOCATED TAXI RANK (Destination) - GPSDMCCTA0106(1001J81001IJ00051609)FROM PALM SPRINGS TEMPORARY ALLOCATED TAXI RANK LOAD, TURN RIGHT INTO WELGEVONDEN ROAD, PROCEED STRAIGHT AND TURN RIGHT INTO LEBOHANG MAHATA DRIVE, PROCEED STRAIGHT INTO RESIDENSIA TEMPORARY ALLOCATED TAXI RANK DROP OFF AND LOAD, PROCEED STRAIGHT AND PASS EATONSIDE RAILWAY STATION DROP OFF AND LOAD, PROCEED STRAIGHT INTO KWAGGASTROOM DROP OFF AND LOAD, PROCEED STRAIGHT AND TURN RIGHT INTO FOURWAY STOP, TURN LEFT INTO MOSHOESHOE STREET, DROP OFF AND LOAD, PROCEED STRAIGHT INTO PARK SQUARE TEMPORARY ALLOCATED TAXI RANK DROP OFF AND LOAD AND RETURN BACK SAME ROUTE TO PALM SPRINGS TEMPORARY ALLOCATED TAXI RANK .
- 7.1.1.1 EXTENSION 15 TEMPORARY ALLOCATED TAXI RANK (Origin), BOIPATONG TEMPORARY ALLOCATED TAXI RANK (Destination) - GPSDMCCTA0105(10001V1001IU00051610)FROM EXTENSION 15 TEMPORARY ALLOCATED TAXI RANK LOAD,TURN RIGHT INTO R28,PROCEED STRAIGHT AND TURN RIGHT INTO GOLDEN HIGHWAY DROP OFF AND LOAD, PROCEED STRAIGHT INTO BOITUMELO FOURWAY STOP DROP OFF AND LOAD,PROCEED STRAIGHT INTO WESTSIDE PARK DROP OFF AND LOAD, PROCEED STRAIGHT INTO POLOKONG DROP OFF AND LOAD,PROCEED STRAIGHT INTO POTCHEFSTROOM ROAD,R26,TURN RIGHT INTO FRIKKIE MEYER BOULEVARD DROP OFF AND LOAD, PASSING THE FIRST ROBOT DROP OFF AND LOAD,TURN RIGHT INTO YSCOR DROP OFF AND LOAD,RETURN BACK TO FRIKKIE MEYER,TURN LEFT ON THE SECOND ROBOT TO NOBLE BOULEVARD DROP OFF AND LOAD,PROCEED STRAIGHT INTO TJHABATSATSI TAXI RANK DROP OFF AND LOAD,PROCEED STREAIGHT INTO BOIPATONG TEMPORARY ALLOCATED TAXI RANK DROP OFF AND LOAD AND RETURN BACK SAME ROUTE TO EXTENSION 15 TEMPORARY ALLOCATED TAXI RANK.
- 7.1.1.1 EXTENSION 15 TEMPORARY ALLOCATED TAXI RANK (Origin), PARK SQUARE TEMPORARY ALLOCATED TAXI RANK (Destination) GPSDMCCTA0107(10001V1001IJ00051611)FROM EXTENSION 15 TEMPORARY ALLOCATED TAXI RANK LOAD, TURN RIGHT INTO R28, PROCEED STRAIGHT AND TURN RIGHT INTO GOLDEN HIGHWAY DROP OFF AND LOAD, PROCEED STRAIGHT INTO BOITUMELO FOURWAY STOP DROP OFF AND LOAD, PROCEED STRAIGHT INTO WESTSIDE PARK DROP OFF AND LOAD, PROCEED STRAIGHT INTO POLOKONG DROP OFF AND LOAD, TURN LEFT INTO POTCHEFSTROOM ROAD,R26, TURN RIGHT INTO FRIKKIE MEYER BOULEVARD DROP OFF AND LOAD, PASS THE FIRST ROBOT DROP OFF AND LOAD, PROCEED STRAIGHT INTO FRIKKIE MEYER BOULEVARD DROP OFF AND LOAD, PASS THE FIRST ROBOT DROP OFF AND LOAD, PROCEED STRAIGHT AND PASS TRAFFIC TESTING GROUND CORNER DELFOS & FRIKKIE MEYER DROP OFF AND LOAD AD, AT LICENCE DEPARTMENT DROP OFF AND LOAD TURN LEFT INTO HANS STRYDOM, TURN RIGHT INTO ERIC LOUW, TURN RIGHT INTO PARK SQUARE TEMPORARY ALLOCATED TAXI RANK DROP OFF AND LOAD AND RETURN BACK THE SAME ROUTE TO EXTENSION 11 TEMPORARY ALLOCATED TAXI RANK.

7.1.1.2 RESIDENSIA TEMPORARY ALLOCATED TAXI RANK (Origin), VANDERBIJLPARK BOIPATONG TJHABATSATSI TAXI RANK (Destination) - GPSDMCCTA0101A3(1001HT1001IT00051612)FROM RESIDENSIA TEMPORARY ALLOCATED TAXI RANK LOAD JOIN SEBE STREET TURN RIGHT INTO JOHAN VAN DER MERWE STREET TURN LEFT INTO VILAKAZI STREET AND LOADING ALONG THE FOLLOWING ZONES: 6, 7, 8 JOIN WESSILS MMOTA STREET AND LOAD ALONG ZONE 10,11 AND 12 DROP OFF AND LOAD TURN LEFT INTO MOSHOESHOE ROAD DROP OFF AND LOAD TURN RIGHT INTO LEROTHODI STREET AT THE CLINIC TURN LEFT INTO ZONE 13 PROCEED STRAIGHT AND TURN RIGHT AND LEFT INTO ZONE 14 TURN LEFT AT ZONE 14 SHOPPING COMPLEX ALONG THE ROUTE DROP OFF AND LOAD TURN RIGHT INTO MOSHOESHOE ROAD DROP OFF AND LOAD AT MASOHENG POST OFFICE, SEBOKENG HOSTEL, SEBOKENG HOSPITAL, HOUTHEUWEL SOCIAL WELFARE DEPARTMENT AND AT CLINIX PROCEED STRAIGHT ON FRIKKIE MEYER EXTENSION JOIN FRIKKIE MEYER BLVD ALONG THE ROUTE DROP OFF AND LOAD UNTIL BOIPATONG FACTORIES DROP OFF AND LOAD TURN LEFT INTO NOBLE BLVD DROP OFF AND LOAD AND PROCEED STRAIGHT TO BOIPATONG TJHABATSATSI TAXI RANK DROP OFF AND LOAD PICKING UP AT ZONE 4 PICKING UP AND FEEDING TJHABATSATSI TAXI RANK AND RETURN BACK THE SAME ROUTE TO RESIDESIA TEMPORARY ALLOCATED TAXI RANK.

1) AOGPGP0121260 2) TJ MAETSO 5612255307081 7	3) 41 WEST PARK DRIV E, TREEFONTEIN, CARLETONVILLE, 2499 CARLETONVILLE UNITED TAXI ASSOCIATION
4) LGPGP0185644 Transfer of OL6)	5) 1 x 13 (Seating) Gazette Number: GPGWR275(TRP) (04 Apr 2017)

- 7.1.) Proposed List of Routes
- 7.1.1.) Minibus taxi-type service
- 7.1.1.1. CARLETONVILLE MAIN TAXI RANK (Origin), WESTONARIA MAIN TAXI RANK (DAVIES STREET) (Destination) -GPWRDMCUTA0338(10000M1000VO10049942)FROM CARLETONVILLE MAIN TAXI RANK, TURN RIGHT INTO ONYX DRIVE, PROCEED INTO AGATE STREET. TURN RIGHT INTO AGNEW ROAD, TURN LEFT INTO N12, PROCEED AND TURN RIGHT INTO BLIGNAUT LAAN, PROCEED INTO VAN REEBECK STREET, TURN LEFT INTO DAVIE STREET, PROCEED AND ENTER THE WESTONARIA MAIN TAXI RANK,

RETURN THE SAME ROUTE

7.1.1.2. CARLETONVILLE MAIN TAXI RANK (Origin), Baragwanath Hospital Main Taxi Rank (old Potchefstroom Road) (Destination) - GPWRDMCUTA0312(10000M10008210049939)FROM CARLETONVILLE MAIN TAXI RANK, TURN RIGHT INTO ONYX DRIVE, PROCEED INTO AGATE STREET, TURN RIGHT INTO AGNEW ROAD, TURN LEFT INTO N12 TO JOHANNESBURG, TURN LEFT INTO R68, TURN RIGHT INTO OLD POTCH RD (SOWETO), PROCEED PASS MOROKA POLICE STATION INTO BARAGWANATH HOSPITAL MAIN TAXI RANK, DROP OFF AND LOAD

AND BACK SAME ROUTE.

7.1.1.3. CARLETONVILLE MAIN TAXI RANK (Origin), Leratong Hospital Main Taxi Rank (Destination) -GPWRDMCUTA0315(10000M1000CO10049941)FROM CARLETONVILLE MAIN TAXI RANK, TURN RIGHT INTO ONYX DRIVE. PROCEED INTO AGATE STREET. TURN RIGHT INTO AGNEW ROAD, TURN LEFT INTO N12 TO JOHANNESBURG, TURN LEFT INTO R28, PROCEED PASS RANDFONTEIN INTO MAIN REEF ROAD TO KRUGERSDORP, TURN LEFT INTO MONUMENT ROAD, PROCEED INTO KRUGER STREET, TURN LEFT INTO LUIPAARD MAIN TAXI RANK DROP OFF ONLY AND PROCEED LEFT INTO PRETORIA STREET, PROCEED INTO KRUGERSDORP MAIN TAXI RANK, DROP OFF ONLY, PROCEED AND TURN RIGHT INTO R558, PROCEED INTO ADCOCK ROAD, PROCEED INTO LERATONG HOSPITAL MAIN TAXI RANK DROP AND LOAD,

BACK THE SAME ROUTE

7.1.1.4. CARLETONVILLE MAIN TAXI RANK (Origin), KHUTSONG EXTENSION 3 MAIN TAXI RANK (NXUMALO STREET) (Destination) - GPWRDMCUTA0303(10000M10000E00049932)FROM CARLETONVILLE MAIN TAXI RANK)TURN RIGHT INTO ONYX DRIVE, PROCEED INTO AGATE STR, TURN RIGHT INTO AGNEW ROAD, TURN LEFT INTO N12 TO JOHANNESBURG, TURN RIGHT INTO R558, TURN LEFT AND PROCEED ACROSS RAILWAY LINE INTO LENASIA DRIVE, ENTER LENASIA MAIN TAXI RANK DROP OFF AND PROCEED INTO NERVANE DRIVE, TURN RIGHT INTO N12, TURN LEFT INTO SOUTH GATE SHOPPING MALL MAIN TAXI RANK, DROP OFF ONLY, RETURN TO N12, PROCEED AND TURN LEFT INTO RISSIK STREET, PROCEED AND TURN RIGHT INTO DE VILLIERS STR.. PROCEED AND TURN LEFT INTO WANDERES STREET, PROCEED AND TURN LEFT INTO PARK CITY MAIN TAXI RANK DROP OFF LOAD

AND BACK SAME ROUTE.

7.1.1.5. CARLETONVILLE MAIN TAXI RANK (Origin), Deelkraal Mine Taxi Rank (Deelkraal) (Destination) -

GPWRDMCUTA0319(10000M10000700049935)FROM CARLETONVILLE MAIN TAXI RANK, TURN LEFT INTO ONYX DRIVE. PROCEED AND TURN RIGHT INTO N12/ R29, TURN LEFT INTO WELVERDIEND / EANDSRAND DRIVE,PROCEED AND TURN RIGHT INTO DEELKRAAL DRIVE, PROCEED AND TURN LEFT INTO DEELKRAAL VILLAGE, DROP OFF AND PICK UP AND PROCEED INTO DEELKRAAL MINE MAIN TAXI RANK DROP PICKUP

AND BACK SAME ROUTE.

7.1.1.6. CARLETONVILLE MAIN TAXI RANK (Origin), Blyvoor Mine Taxi Rank (Blyvoor Rank) (Destination) -GPWRDMCUTA0305(10000M10000C00049937)FROM CARLETONVILLE MAIN TAXI RANK, TURN LEFT, INTO ONYX DRIVE, PROCEED, TURN LEFT INTO DOLOMITE DRIVE, PROCEED AND TURN RIGHT INTO N12 / R 29, TURN LEFT INTO BLYVOOR DRIVE, TURN LEFT INTO BLYVOOR VILLAGE MAIN TAXI RANK, DROP OFF AND PICKUP, PROCEED TO NEW VILLAGE SETTLEMENT, TURN RIGHT INTO VALHALLA STREET DROP OFF AND PICK UP, PROCEED INTO 40TH AVE, PROCEED AND CURVE INTO 35TH AVENUE, PROCEED INTO NO. 2 AND NO. 3 MINE TAXI RANK DROP OFF PICKUP

AND BACK SAME ROUTE.

7.1.1.7. CARLETONVILLE MAIN TAXI RANK (Origin), Tshwane Main Taxi Rank (Bloed Street) (Destination) -GPWRDMCUTA0345(10000M1001EV10049938)FROM CARLETONVILLE MAIN TAXI RANK, TURN RIGHT INTO ONYX DRIVE, TURN LEFT INTO ANNAN ROAD, TURN LEFT INTO STATION STREET, TURN LEFT INTO TARLTON, PROCEED INTO R500 PASS TRAFFIC DEPARTMENT, PASS DE PAN SETTLEMENT, TURN RIGHT INTO N14, TURN RIGHT AT THE T-JUNCTION INTO HEKPOORT/KRUGERSDORP ROAD, TURN LEFT TO REJOIN N14, TURN LEFT AT 4 WAY- STOP AT MULDERSDRIFT GARAGE, DROP OFF ONLY PROCEED AND TURN LEFT INTO CENTURION MAIN TAXI RANK, DROP OFF ONLY, PROCEED INTO R28 AND ENTER BOSMAN STREET TURN RIGHT INTO SOUTHPANSBERG STREET AND ENTER BLOED STREET MAIN TAXI RANK DROP OFF,

RETURN: TURN LEFT INTO SCHUBBAT STREET, PROCEED TO R28, PROCEED AND RETURN BACK THE SAME ROUTE

7.1.1.8. CARLETONVILLE MAIN TAXI RANK (Origin), COROBRICKOR MAIN TAXI RANK (Destination) -GPWRDMCUTA0328(10000M1001F000049944)FROM CARLETONVILLE MAIN TAXI RANK, TURN RIGHT INTO ONYX DRIVE, PROCEED INTO AGATE STREET. TURN RIGHT INTO AGNEW ROAD, TURN LEFT INTO N12, PROCEED TO CEMENTATION, DROP OFF ONLY, PROCEED AND TURN RIGHT INTO LEEUWPOORT DRIVE, PROCEED TO LEEUWPOORT SQUATERS CAMP, PROCEED TO LEEUWPOORT MAIN TAXI RANK, DROP-PICKUP, AND REJOIN LEEUWPOORT DR. TURN RIGHT INTO N12, TURN LEFT INTO COROBRICKOR MAIN TAXI RANK

AND BACK THE SAME ROUTE

7.1.1.9. CARLETONVILLE MAIN TAXI RANK (Origin), WELVERDIEND MAIN TAXI RANK (on 10th Avenue) (Destination) -GPWRDMCUTA0304(10000M10000100049945)FROM CARLETONVILLE MAIN TAXI RANK, TURN RIGHT INTO ONYX DRIVE, TURN LEFT INTO ANNAN ROAD, AND TURN LEFT INTO STATION STREET. PROCEED INTO OBERHOLZER MAIN TAXI RANK PICKUP ONLY, AND PROCEED PASS FRIENDLY SUPERMARKET, PROCEED INTO R501, PROCEED PASS WELVERDIEND POLICE STATION, OFFLOAD AND PICK UP, MAKE A U-TURN AT POLICE STATION AND REJOIN R501, TURN LEFT AND CROSS RAIL-LINE INTO 17TH AVENUE, TURN LEFT INTO 10TH AVENUE, TURN RIGHT INTO WELVERDIEND MAIN TAXI RANK AND

RETURN USING SAME ROUTE

7.1.1.1 CARLETONVILLE MAIN TAXI RANK (Origin), EAST DRIEFONTEIN MINE TAXI RANK (Driefontein) (Destination) -GPWRDMCUTA0321(10000M10000P00049946)FROM CARLETONVILLE MAIN TAXI RANK,TURN RIGHT INTO ONYX DRIVE, PROCEED INTO AGATE STREET, TURN RIGHT INTO AGNEW ROAD, TURN LEFT INTO N12, PROCEED TO CEMENTATION, DROP OFF, PROCEED AND TURN RIGHT INTO LEEUWPOORT DRIVE, TURN RIGHT INTO EAST DRIEFONTEIN MINE TAXI RANK AND

BACK THE SAME ROUTE.

- 7.1.1.1 CARLETONVILLE MAIN TAXI RANK (Origin), WESTDRIEFONTEIN MINE TAXI RANK (Westdriefontein) (Destination) -GPWRDMCUTA0322(10000M10000Q00049947)FROM CARLETONVILLE MAIN TAXI RANK, TURN RIGHT INTO ONYX DRIVE, PROCEED INTO AGATE STREET, TURN RIGHT INTO AGNEW ROAD, TURN LEFT INTO N12, TURN RIGHT INTO PRIVATE ROAD, DROP OFF AT MARRIED COUTERS, PROCEED TO NO. 4 MINE TAXI RANK, DROP OFF AND PICK UP, RETURN THE SAME ROUTE
- 7.1.1.1 CARLETONVILLE MAIN TAXI RANK (Origin), KHUTSONG EXTENSION 3 MAIN TAXI RANK (NXUMALO STREET) (Destination) - GPWRDMCUTA0331(10000M10000E00049948)FROM CARLTONVILLE MAIN TAXI RANK, LOAD, TURN RIGHT INTO ONYX DRIVE, TURN LEFT ANNAN ROAD,TURN LEFT INTO SOUTH STREET, TURN RIGHT INTO ADA STREET, PROCEED AND TURN LEFT INTO WELVERDIEND ROAD, TURN LEFT INTO KHUTSONG SOUTH MAIN TAXI RANK. DROP AND PICK UP, TURN RIGHT INTO SOMPANO STREET, PROCEED AND TURN LEFT INTO MOFOBE STREET, TURN LEFT INTO NXUMALO DRIVE, PROCEED AND TURN RIGHT INTO NZWANZWA DRIVE, TURN LEFT INTO NXUMALO DRIVE, PROCEED INTO KHUTSONG MAIN TAXI RANK ON

NXUMALO STREET, DROP OFF AND LOAD,

RETURN THE SAME ROUTE

- 7.1.1.1 CARLETONVILLE MAIN TAXI RANK (Origin), Khutsong South Taxi Rank (Khutsong South) (Destination) -GPWRDMCUTA0303A(10000M1000800049949)FROM CARLTONVILLE MAIN TAXI RANK, LOAD, TURN RIGHT INTO ONYX DRIVE, TURN LEFT INTO ANNAN ROAD, PROCEED AND TURN LEFT INTO SOUTH STREET, TURN RIGHT INTO ADA STREET, PROCEED AND TURN RIGHT INTO OBERHOLZER MAIN TAXI RANK, LOAD AND PROCEED PASS TRAFFIC DEPARTMENT AND JOIN R500, TURN LEFT INTO WELVERDIEND ROAD AND PROCEED TO WATERSEDGE GARAGE, DROP OFF, PROCEED TO LIVING GOLD, DROP OFF AND LOAD, PROCEED AND TURN LEFT INTO KHUTSONG SOUTH MAIN TAXI RANK,DROP OFF AND LOAD ALTERNATE TO ROUTE GPWRDMCUTA0303
- 7.1.1.1 CARLETONVILLE MAIN TAXI RANK (Origin), MPONENG MINE TAXI RANK (Western Deep levels South) (Destination) -GPWRDMCUTA0324(10000M1001EZ00049950)FROM CARLTONVILLE MAIN TAXI RANK, TURN RIGHT INTO ONYX DRIVE, TURN RIGHT INTO ANNAN ROAD, PROCEED INTO R500, PROCEED TO WALMASERU SETTLEMENT, DROP OFF AND PICK UP, TURN RIGHT INTO PRIVATE ROAD AND PROCEED TO MPONENG MINE TAXI RANK AND

RETURN THE SAME ROUTE

- 7.1.1.1 CARLETONVILLE MAIN TAXI RANK (Origin), DEPAN FARMS AND BRANDVLEI FARMS (Destination) -GPWRDMCUTA0329(10000M1001F100049951)FROM CARLTONVILLE MAIN TAXI RANK, TURN RIGHT ONXY DRIVE, TURN RIGHT INTO ANNAN ROAD, PROCEED INTO STATION STREET, TURN LEFT INTO VAN ZYL STREET, LOAD, TURN LEFT INTO ADA ROAD, PROCEED INTO R500, PROCEED TO DEPAN FARMS, DROP OFF AND LOAD, PROCEED PASS FOURWAY STOP, TURN RIGHT INTO KRUGERSDORP ROAD, PROCEED TO BRANDTVLEI, DROP OFF AND PICK UP AT BRANDTVLEI GARAGE, MAKE A U-TURN AND RETURN BACK THE SAME ROUTE
- 7.1.1.1 CARLETONVILLE MAIN TAXI RANK (Origin), NEW INDUSTRIAL (HAWLAGE STREET TAXI RANK) (Destination) -GPWRDMCUTA0333(10000M1001EX00049952)FROM CARLTONVILLE MAIN TAXI RANK,TURN RIGHT INTO ONYX DRIVE, PROCEED INTO ARGATE STREET, TURN RIGHT INTO AGNEW ROAD, PROCEED ACROSS RAILWAY LINE, TURN LEFT INTO HAWLAGE STREET, PROCEED AND ENTER INTO INDUSTRIA AREA HAWLAGE STREET TAXI RANK,

RETURN THE SAME ROUTE

7.1.1.1 KHUTSONG EXTENSION 3 MAIN TAXI RANK (NXUMALO STREET) (Origin), WELVERDIEND MAIN TAXI RANK (on 10th Avenue) (Destination) - GPWRDMCUTA0336(10000E10000100049953)FROM KHUTSONG MAIN TAXI RANK ON NXUMALO STREET, TURN LEFT INTO NZWANZWA DRIVE, PROCEED AND TURN RIGHT INTO SOMPANE DRIVE, PROCEED AND TURN RIGHT INTO WEVERDIEND ROAD, DROP OFF AND LOAD, PROCEED AND TURN LEFT INTO SEVENTEETH AVENUE, TURN RIGHT INTO TENTH AVENUE, PROCEED AND ENTER THE WELVERDIEND MAIN TAXI RANK ON 10TH AVENUE,

RETURN BACK THE SAME ROUTE

7.1.1.1 KHUTSONG EXTENSION 3 MAIN TAXI RANK (NXUMALO STREET) (Origin), Carletonville Taxi Rank (EXT 7& 9) (Destination) - GPWRDMCUTA0334(10000E1001EW00049954)FROM KHUTSONG MAIN TAXI RANK ON NXUMALO STREET, TURN LEFT INTO NZWANZWA DRIVE, PROCEED AND TURN RIGHT INTO SOMPANE DRIVE, TURN LEFT INTO WELVERDIEND ROAD, PROCEED AND TURN RIGHT INTO R500, PROCEED AND TURN LEFT AFTER THE BRIDGE INTO STATION STREET, PROCEED AND TURN LEFT INTO PAUL KRUGER STREET, TURN RIGHT INTO ONYX DRIVE, TURN RIGHT INTO CORRONATION STREET, TURN LEFT INTO BLOUBERG STREET, DROP OFF AND PICK UP ALL THE WAY

AND RETURN ALONG THE SAME ROUTE

7.1.1.1 KHUTSONG EXTENSION 3 MAIN TAXI RANK (NXUMALO STREET) (Origin), Carletonville Taxi Rank (EXT 7& 9) (Destination) - GPWRDMCUTA0335(10000E1001EW00049955)FROM KHUTSONG MAIN TAXI RANK ON NXUMALO STREET, TURN LEFT INTO NZWANZWA DRIVE, PROCEED AND TURN RIGHT INTO SOMPANE DRIVE, TURN LEFT INTO WELVERDIEND ROAD, PROCEED AND TURN RIGHT INTO R500, PROCEED AND TURN LEFT AFTER THE BRIDGE INTO STATION STREET, PROCEED AND TURN LEFT INTO PAUL KRUGER STREET, TURN RIGHT INTO CORRONATION STREET, TURN LEFT INTO BLOUBERG STREET, DROP OFF, PICK UP ALL THE WAY

ON RETURN DROP OFF AND PICK UP AT CHECKER'S STORE

AND RETURN ALONG THE SAME ROUTE

7.1.1.2 CARLETONVILLE MAIN TAXI RANK (Origin), HARMONY GOLD MINE TAXI RANK (Destination) -GPWRDMCUTA0337(10000M1001EY00049956)FROM THE CARLETONVILLE MAIN TAXI RANK, TURN LEFT INTO ONYX DRIVE. PROCEED TO CHECKERS, DROP OFF AND LOAD, PROCEED AND TURN RIGHT INTO N12 / R29, PROCEED AND TURN LEFT INTO HARMONEY DRIVE, PROCEED INTO HARMONY MINE NO.1 TAXI RANK, DROP OFF AND PICK UP, RETURN TO HARMONY DRIVE AND PROCEED TO HARMONY MINE NO. 3 TAXI RANK DROP AND PICK UP,

RETURN THE SAME ROUTE

7.1.1.2 CARLETONVILLE MAIN TAXI RANK (Origin), JOHANNESBURG PARK CITY MAIN TAXI RANK (Destination) -GPWRDM(CUTA)0313(10000M1001S010119737)FROM CARLETONVILLE MAIN TAXI RANK)TURN RIGHT INTO ONYX DRIVE, PROCEED INTO AGATE STR, TURN RIGHT INTO AGNEW ROAD, TURN LEFT INTO N12 TO JOHANNESBURG, TURN RIGHT INTO R558, TURN LEFT AND PROCEED ACROSS RAILWAY LINE INTO LENASIA DRIVE, ENTER LENASIA MAIN TAXI RANK DROP OFF AND PROCEED INTO NERVANE DRIVE, TURN RIGHT INTO N12, TURN LEFT INTO SOUTH GATE SHOPPING MALL MAIN TAXI RANK, DROP OFF ONLY, RETURN TO N12, PROCEED AND TURN LEFT INTO RISSIK STREET, PROCEED AND TURN RIGHT INTO DE VILLIERS STR.. PROCEED AND TURN LEFT INTO WANDERES STREET, PROCEED AND TURN LEFT INTO PARK CITY MAIN TAXI RANK DROP OFF LOAD

AND BACK SAME ROUTE.

1) AOGPGP0121262 2) DP MBELE 7312205591086 0

6)

 3) 3898 GOLELA STREET, SEBOKENG, SEDIBENG, 1982 Civic Centre Taxi Association
 5) 1 x 13 (Seating)
 Gazette Number: GPGWR275(TRP) (04 Apr 2017)

- 7.1.) Proposed List of Routes
- 7.1.1.) Minibus taxi-type service
- 7.1.1.1. RESIDENSIA TEMPORARY ALLOCATED TAXI RANK (Origin), VANDERBIJLPARK BOIPATONG TJHABATSATSI TAXI RANK (Destination) - GPSDMCCTA0101A6(1001HT1001IT00051593)FROM RESIDENSIA TEMPORARY ALLOCATED TAXI RANK LOAD TURN RIGHT INTO UNION ROAD PROCEED AND TURN RIGHT INTO UNION ROAD DROP OFF AND LOAD TURN LEFT INTO ADAMS ROAD DROP OFF AND LOAD ALONG THE ROUTE DROP OFF AND LOAD TURN LEFT INTO MOSHOESHOE ROAD DROP OFF AND LOAD AT KENANA PROCEEDING ALONG THIS ROUTE DROP OFF AND LOAD AT FOLLOWING POINTS: ZONE 12, 11, 10, MASOHENG POST OFFICE, SEBOKENG HOSTEL, SEBOKENG HOSPITAL, HOUTHEUWEL SOCIAL WELFARE DEPARTMENT AND AT CLINIX PROCEED STRAIGHT ON FRIKKIE MEYER EXTENSION JOIN FRIKKIE MEYER BLVD ALONG THE ROUTE DROP OFF AND LOAD UNTIL BOIPATONG FACTORIES DROP OFF AND LOAD PROCEED PASS TRAFFIC TESTING GROUND CORNER DELFOS & FRIKKIE MEYER DROP OFF AND LOAD AT LICENCE DEPARTMENT DROP OFF AND LOAD TURN LEFT INTO KLASSIE HAVENGA/LIVING STONE STREET AT LIBRARY BUS STOP DROP OFF AND LOAD TURN RIGHT INTO HANS STRYDOM AND TURN RIGHT INTO ERIC LOUW TURN RIGHT INTO VANDERBIJLPARK PARK SQUARE CIVIC CENTRE TAXI RANK DROP OFF AND LOAD RETURN BACK THE SAME ROUTE TO RESIDENSIA TEMPORARY ALLOCATED TAXI RANK.
- 7.1.1.2. RESIDENSIA TEMPORARY ALLOCATED TAXI RANK (Origin), VANDERBIJLPARK BOIPATONG TJHABATSATSI TAXI RANK (Destination) GPSDMCCTA0101(1001HT1001IT00051594)FROM RESIDENSIA TEMPORARY ALLOCATED TAXI RANK LOAD TURN RIGHT INTO UNION ROAD PROCEED AND TURN RIGHT INTO UNION ROAD DROP OFF AND LOAD TURN LEFT INTO ADAMS ROAD DROP OFF AND LOAD ALONG THE ROUTE DROP OFF AND LOAD TURN LEFT INTO MOSHOESHOE ROAD DROP OFF AND LOAD AT KANANA PROCEEDING ALONG THIS ROUTE DROP OFF AND LOAD AT FOLLOWING POINTS: ZONE 12, 11, 10, MASOHENG POST OFFICE, SEBOKENG HOSTEL, SEBOKENG HOSPITAL, HOUTHEUWEL SOCIAL WELFARE DEPARTMENT AND AT CLINIX PROCEED STRAIGHT ON FRIKKIE MEYER EXTENSION JOIN FRIKKIE MEYER BLVD ALONG THE ROUTE DROP OFF AND LOAD AND PROCEED STRAIGHT TO BOIPATONG TJHABATSATSI TAXI RANK AND RETURN BACK THE SAME ROUTE TO RESIDESIA TEMPORARY ALLOCATED TAXI RANK.
- 7.1.1.3. RESIDENSIA TEMPORARY ALLOCATED TAXI RANK (Origin), VANDERBIJLPARK PARK SQUARE CIVIC CENTRE TAXI RANK (Destination) - GPSDMCCTA0103A4(1001HT1001IT00051595)FROM RESIDENSIA TEMPORARY ALLOCATED TAXI RANK LOAD JOIN SEBE STREET TURN RIGHT INTO JOHAN VAN DER MERWE STREET TURN LEFT INTO VILAKAZI STREET AND LOADING ALONG THE FOLLOWING ZONES: 6, 7, 8 JOIN WESSILS MMOTA STREET AND LOAD ALONG ZONE 10,11 AND 12 DROP OFF AND LOAD TURN LEFT INTO MOSHOESHOE ROAD DROP OFF AND LOAD TURN RIGHT INTO LEROTHODI STREET AT THE CLINIC TURN LEFT INTO ZONE 13 AND JOIN MONNAFELA STREET PROCEED STRAIGHT AND TURN RIGHT AND LEFT INTO ZONE 14 TURN RIGHT PASS BOTEBOTSEBO HIGH SCHOOL ALONG THE ROUTE DROP OFF AND LOAD AT THE FOURWAYS STOP

⁴⁾ LGPGP0112725 Transfer of OL

TURN LEFT AND PROCEED TURN LEFT AND PROCEED STRAIGHT DROP OFF AND LOAD AT ZONE 16 AND 17 PROCEED PASS COMMUNITY HALL UNTIL MOSHOESHOE ROAD FOURWAYS STOP AT MASOHENG POST OFFICE TURN RIGHT, SEBOKENG HOSTEL, SEBOKENG HOSPITAL, HOUTHEUWEL SOCIAL WELFARE DEPARTMENT AND AT CLINIX PROCEED STRAIGHT ON FRIKKIE MEYER EXTENSION JOIN FRIKKIE MEYER BLVD ALONG THE ROUTE DROP OFF AND LOAD UNTIL BOIPATONG FACTORIES DROP OFF AND LOAD PROCEED PASS TRAFFIC TESTING GROUND CORNER DELFOS & FRIKKIE MEYER DROP OFF AND LOAD AT LICENCE DEPARTMENT DROP OFF AND LOAD TURN LEFT INTO KLASSIE HAVENGA/LIVING STONE STREET AT LIBRARY BUS STOP DROP OFF AND LOAD TURN RIGHT INTO HANS STRYDOM AND TURN RIGHT INTO ERIC LOUW TURN RIGHT INTO VANDERBIJLPARK PARK SQUARE CIVIC CENTRE TAXI RANK DROP OFF AND LOAD RETURN BACK THE SAME ROUTE TO RESIDENSIA TEMPORARY ALLOCATED TAXI RANK.

- 7.1.1.4. RESIDENSIA TEMPORARY ALLOCATED TAXI RANK (Origin), VANDERBIJLPARK PARK SQUARE CIVIC CENTRE TAXI RANK (Destination) - GPSDMCCTA0103A2(1001HT1001IT00051596)FROM RESIDENSIA TEMPORARY ALLOCATED TAXI RANK LOAD JOIN SEBE STREET TURN RIGHT INTO JOHAN VAN DER MERWE STREET TURN LEFT INTO VILAKAZI STREET AND LOADING ALONG THE FOLLOWING ZONES: 6, 7, 8 JOIN WESSILS MMOTA STREET AND LOAD ALONG ZONE 10,11 AND 12 DROP OFF AND LOAD TURN LEFT INTO MOSHOESHOE ROAD DROP OFF AND LOAD TURN RIGHT INTO LEROTHODI STREET AT THE CLINIC TURN LEFT INTO ZONE 13 PROCEED STRAIGHT AND TURN RIGHT AND LEFT INTO ZONE 14 TURN LEFT AT ZONE 14 SHOPPING COMPLEX ALONG THE ROUTE DROP OFF AND LOAD TURN RIGHT INTO MOSHOESHOE ROAD DROP OFF AND LOAD AT MASOHENG POST OFFICE, SEBOKENG HOSTEL, SEBOKENG HOSPITAL, HOUTHEUWEL SOCIAL WELFARE DEPARTMENT AND AT CLINIX PROCEED STRAIGHT ON FRIKKIE MEYER EXTENSION JOIN FRIKKIE MEYER BLVD ALONG THE ROUTE DROP OFF AND LOAD UNTIL BOIPATONG FACTORIES DROP OFF AND LOAD PROCEED PASS TRAFFIC TESTING GROUND CORNER DELFOS & FRIKKIE MEYER DROP OFF AND LOAD AT LICENCE DEPARTMENT DROP OFF AND LOAD TURN LEFT INTO KLASSIE HAVENGA/LIVING STONE STREET AT LIBRARY BUS STOP DROP OFF AND LOAD TURN RIGHT INTO HANS STRYDOM AND TURN RIGHT INTO ERIC LOUW TURN RIGHT INTO VANDERBIJLPARK PARK SQUARE CIVIC CENTRE TAXI RANK DROP OFF AND LOAD RETURN BACK THE SAME ROUTE TO RESIDENSIA TEMPORARY ALLOCATED TAXI RANK.
- 7.1.1.5. RESIDENSIA TEMPORARY ALLOCATED TAXI RANK (Origin), VANDERBIJLPARK PARK SQUARE CIVIC CENTRE TAXI RANK (Destination) - GPSDMCCTA0103(1001HT1001IT00051597)FROM RESIDENSIA TEMPORARY ALLOCATED TAXI RANK LOAD JOIN SEBE STREET TURN RIGHT INTO JOHAN VAN DER MERWE STREET TURN LEFT INTO VILAKAZI STREET AND LOADING ALONG THE FOLLOWING ZONES: 6, 7, 8 JOIN WESSILS MMOTA STREET AND LOAD ALONG ZONE 10,11 AND 12 DROP OFF AND LOAD TURN LEFT INTO MOSHOESHOE ROAD DROP OFF AND LOAD PROCEEDING ALONG THIS ROUTE DROP OFF AND LOAD AT FOLLOWING POINTS: ZONE 11, 10, MASOHENG POST OFFICE, SEBOKENG HOSTEL, SEBOKENG HOSPITAL, HOUTHEUWEL SOCIAL WELFARE DEPARTMENT AND AT CLINIX PROCEED STRAIGHT ON FRIKKIE MEYER EXTENSION JOIN FRIKKIE MEYER BLVD ALONG THE ROUTE DROP OFF AND LOAD UNTIL BOIPATONG FACTORIES DROP OFF AND LOAD AT LICENCE DEPARTMENT DROP OFF AND LOAD TURN LEFT INTO KLASSIE HAVENGA/LIVING STONE STREET AT LIBRARY BUS STOP DROP OFF AND LOAD TURN RIGHT INTO HANS STRYDOM AND TURN RIGHT INTO ERIC LOUW TURN RIGHT INTO VANDERBIJLPARK PARK SQUARE CIVIC CENTRE TAXI RANK DROP OFF AND LOAD RETURN BACK THE SAME ROUTE TO RESIDENSIA TEMPORARY ALLOCATED TAXI RANK.
- 7.1.1.6. RESIDENSIA TEMPORARY ALLOCATED TAXI RANK (Origin), VANDERBIJLPARK BOIPATONG TJHABATSATSI TAXI RANK (Destination) - GPSDMCCTA0101A5(1001HT1001IT00051598)FROM RESIDENSIA TEMPORARY ALLOCATED TAXI RANK LOAD JOIN SEBE STREET TURN RIGHT INTO JOHAN VAN DER MERWE STREET TURN LEFT INTO VILAKAZI STREET AND LOADING ALONG THE FOLLOWING ZONES: 6, 7, 8 JOIN WESSILS MMOTA STREET AND LOAD ALONG ZONE 10,11 AND 12 DROP OFF AND LOAD TURN LEFT INTO MOSHOESHOE ROAD DROP OFF AND LOAD TURN RIGHT INTO LEROTHODI STREET AT THE CLINIC TURN LEFT INTO ZONE 13 AND JOIN MONNAFELA STREET PROCEED STRAIGHT AND TURN RIGHT AND LEFT INTO ZONE 14 TURN RIGHT PASS BOTEBOTSEBO HIGH SCHOOL ALONG THE ROUTE DROP OFF AND LOAD AT THE FOURWAYS STOP TURN LEFT AND PROCEED TURN LEFT AND PROCEED STRAIGHT DROP OFF AND LOAD AT ZONE 16 AND 17 PROCEED PASS COMMUNITY HALL UNTIL MOSHOESHOE ROAD FOURWAYS STOP AT MASOHENG POST OFFICE TURN RIGHT, SEBOKENG HOSTEL, SEBOKENG HOSPITAL, HOUTHEUWEL SOCIAL WELFARE DEPARTMENT AND AT CLINIX PROCEED STRAIGHT ON FRIKKIE MEYER EXTENSION JOIN FRIKKIE MEYER BLVD ALONG THE ROUTE DROP OFF AND LOAD UNTIL BOIPATONG FACTORIES DROP OFF AND LOAD TURN LEFT INTO NOBLE BLVD DROP OFF AND LOAD AND PROCEED STRAIGHT TO VANDERBIJLPARK BOIPATONG TJHABATSATSI TAXI RANK DROP OFF AND LOAD PICKING UP AT ZONE 4 PICKING UP AND FEEDING TJHABATSATSI TAXI RANK AND RETURN BACK THE SAME ROUTE TO RESIDESIA TEMPORARY ALLOCATED TAXI RANK
- 7.1.1.7. RESIDENSIA TEMPORARY ALLOCATED TAXI RANK (Origin), VANDERBIJLPARK PARK SQUARE CIVIC CENTRE TAXI RANK (Destination) - GPSDMCCTA0103A3(1001HT1001IT00051599)FROM RESIDENSIA TEMPORARY ALLOCATED TAXI RANK LOAD JOIN SEBE STREET PROCEED STRAIGHT SELBOURNE ROAD ALONG THE ROUTE DROP OFF AND LOAD PASS ZONE 7 CLINIC INTO SMALL FARM EVATON (ZONE 8) PROCEED STRAIGHT AND TURN LEFT INTO BOUNDARY ROAD PASS MAKGALEMELE SHOPPING CENTRE TILL JOIN MOSHOESHOE

ROAD TURN LEFT INTO MOSHOESHOE ROAD DROP OFF AND LOAD PROCEEDING ALONG THIS ROUTE DROP OFF AND LOAD AT FOLLOWING POINTS: ZONE 12, 11, 10, MASOHENG POST OFFICE, SEBOKENG HOSTEL, SEBOKENG HOSPITAL, HOUTHEUWEL SOCIAL WELFARE DEPARTMENT AND AT CLINIX PROCEED STRAIGHT ON FRIKKIE MEYER EXTENSION JOIN FRIKKIE MEYER BLVD ALONG THE ROUTE DROP OFF AND LOAD UNTIL BOIPATONG FACTORIES DROP OFF AND LOAD PROCEED PASS TRAFFIC TESTING GROUND CORNER DELFOS & FRIKKIE MEYER DROP OFF AND LOAD AT LICENCE DEPARTMENT DROP OFF AND LOAD TURN LEFT INTO KLASSIE HAVENGA/LIVING STONE STREET AT LIBRARY BUS STOP DROP OFF AND LOAD TURN RIGHT INTO HANS STRYDOM AND TURN RIGHT INTO ERIC LOUW TURN RIGHT INTO VANDERBIJLPARK PARK SQUARE CIVIC CENTRE TAXI RANK DROP OFF AND LOAD RETURN BACK THE SAME ROUTE TO RESIDENSIA TEMPORARY ALLOCATED TAXI RANK.

- 7.1.1.8. RESIDENSIA TEMPORARY ALLOCATED TAXI RANK (Origin), VANDERBIJLPARK BOIPATONG TJHABATSATSI TAXI RANK (Destination) GPSDMCCTA0101A1(1001HT1001IT00051600)FROM RESIDENSIA TEMPORARY ALLOCATED TAXI RANK LOAD JOIN SEBE STREET TURN RIGHT INTO JOHAN VAN DER MERWE STREET TURN LEFT INTO VILAKAZI STREET AND LOADING ALONG THE FOLLOWING ZONES: 6, 7, 8 JOIN WESSILS MMOTA STREET AND LOAD ALONG ZONE 10,11 AND 12 DROP OFF AND LOAD TURN LEFT INTO MOSHOESHOE ROAD DROP OFF AND LOAD PROCEEDING ALONG THIS ROUTE DROP OFF AND LOAD AT FOLLOWING POINTS: ZONE 11, 10, MASOHENG POST OFFICE, SEBOKENG HOSTEL, SEBOKENG HOSPITAL, HOUTHEUWEL SOCIAL WELFARE DEPARTMENT AND AT CLINIX PROCEED STRAIGHT ON FRIKKIE MEYER EXTENSION JOIN FRIKKIE MEYER BLVD ALONG THE ROUTE DROP OFF AND LOAD UNTIL BOIPATONG FACTORIES DROP OFF AND LOAD TURN LEFT INTO NOBLE BLVD DROP OFF AND LOAD AND PROCEED STRAIGHT TO BOIPATONG TJHABATSATSI TAXI RANK AND RETURN BACK THE SAME ROUTE TO RESIDESIA TEMPORARY ALLOCATED TAXI RANK.
- 7.1.1.9. RESIDENSIA TEMPORARY ALLOCATED TAXI RANK (Origin), VANDERBIJLPARK BOIPATONG TJHABATSATSI TAXI RANK (Destination) GPSDMCCTA0101A4(1001HT1001IT00051601)FROM RESIDENSIA TEMPORARY ALLOCATED TAXI RANK LOAD JOIN SEBE STREET PROCEED STRAIGHT SELBOURNE ROAD ALONG THE ROUTE DROP OFF AND LOAD PASS ZONE 7 CLINIC INTO SMALL FARM EVATON (ZONE 8) PROCEED STRAIGHT AND TURN LEFT INTO BOUNDARY ROAD PASS MAKGALEMELE SHOPPING CENTRE TILL JOIN MOSHOESHOE ROAD TURN LEFT INTO MOSHOESHOE ROAD DROP OFF AND LOAD PROCEEDING ALONG THIS ROUTE DROP OFF AND LOAD AT FOLLOWING POINTS: ZONE 12, 11, 10, MASOHENG POST OFFICE, SEBOKENG HOSTEL, SEBOKENG HOSPITAL, HOUTHEUWEL SOCIAL WELFARE DEPARTMENT AND AT CLINIX PROCEED STRAIGHT ON FRIKKIE MEYER EXTENSION JOIN FRIKKIE MEYER BLVD ALONG THE ROUTE DROP OFF AND LOAD UNTIL BOIPATONG FACTORIES DROP OFF AND LOAD TURN LEFT INTO NOBLE BLVD DROP OFF AND LOAD AND PROCEED STRAIGHT TO BOIPATONG TJHABATSATSI TAXI RANK AND RETURN BACK THE SAME ROUTE TO RESIDESIA TEMPORARY ALLOCATED TAXI RANK.
- 7.1.1.1 RESIDENSIA TEMPORARY ALLOCATED TAXI RANK (Origin), VANDERBIJLPARK PARK SQUARE CIVIC CENTRE TAXI RANK (Destination) GPSDMCCTA0103A1(1001HT1001IT00051602)FROM RESIDENSIA TEMPORARY ALLOCATED TAXI LOAD RANK JOIN SEBE STREET PROCEED STRIAGHT INTO EASTERN BY-PASS LOADING ALONG THE ROUTE JOIN LEBOHANG MAHATA STREET PASS EARTONSIDE STATION PROCEED TO KWAGASTROOM STATION PROCEED TO CORNER LEBOHANG MAHATA AND HOUTKOP WEG TURN LEFT INTO HOUTKOP WEG TURN RIGHT INTO HOUTKOP WEG AND TURN LEFT INTO MOSHOESHOE ROAD ALONG THE ROUTE DROP OFF AND LOAD AT MASOHENG POST OFFICE, SEBOKENG HOSTEL, SEBOKENG HOSPITAL, HOUTHEUWEL SOCIAL WELFARE DEPARTMENT AND AT CLINIX PROCEED STRAIGHT ON FRIKKIE MEYER EXTENSION JOIN FRIKKIE MEYER BLVD ALONG THE ROUTE DROP OFF AND LOAD UNTIL BOIPATONG FACTORIES DROP OFF AND LOAD PROCEED PASS TRAFFIC TESTING GROUND CORNER DELFOS & FRIKKIE MEYER DROP OFF AND LOAD AT LICENCE DEPARTMENT DROP OFF AND LOAD TURN LEFT INTO KLASSIE HAVENGA/LIVING STONE STREET AT LIBRARY BUS STOP DROP OFF AND LOAD TURN RIGHT INTO HANS STRYDOM AND TURN RIGHT INTO ERIC LOUW TURN RIGHT INTO VANDERBIJLPARK PARK SQUARE CIVIC CENTRE TAXI RANK DROP OFF AND LOAD RETURN BACK THE SAME ROUTE TO RESIDENSIA TEMPORARY ALLOCATED TAXI RANK.
- 7.1.1.1 RESIDENSIA TEMPORARY ALLOCATED TAXI RANK (Origin), VANDERBIJLPARK CIVIC CENTRE TAXI RANK (Destination) - GPSDMCCTA0101A2(1001HT1001IT00051603)FROM RESIDENSIA TEMPORARY ALLOCATED TAXI LOAD RANK JOIN SEBE STREET PROCEED STRIAGHT INTO EASTERN BY-PASS LOADING ALONG THE ROUTE JOIN LEBOHANG MAHATA STREET PASS EARTONSIDE STATION PROCEED TO KWAGASTROOM STATION PROCEED TO CORNER LEBOHANG MAHATA AND HOUTKOP WEG TURN LEFT INTO HOUTKOP WEG TURN RIGHT INTO HOUTKOP WEG AND TURN LEFT INTO MOSHOESHOE ROAD ALONG THE ROUTE DROP OFF AND LOAD AT MASOHENG POST OFFICE, SEBOKENG HOSTEL, SEBOKENG HOSPITAL, HOUTHEUWEL SOCIAL WELFARE DEPARTMENT AND AT CLINIX PROCEED STRAIGHT ON FRIKKIE MEYER EXTENSION JOIN FRIKKIE MEYER BLVD ALONG THE ROUTE DROP OFF AND LOAD UNTIL BOIPATONG FACTORIES DROP OFF AND LOAD TURN LEFT INTO NOBLE BLVD DROP OFF AND LOAD AND PROCEED STRAIGHT TO BOIPATONG TJHABATSATSI TAXI RANK DROP OFF AND LOAD PICKING UP AT ZONE 4 PICKING UP AND FEEDING

TJHABATSATSI TAXI RANK AND RETURN BACK THE SAME ROUTE TO RESIDESIA TEMPORARY ALLOCATED TAXI RANK.

- 7.1.1.1 PALM SPRINGS TEMPORARY ALLOCATED TAXI RANK (Origin), VANDERBIJLPARK BOIPATONG TJHABATSATSI TAXI RANK (Destination) GPSDMCCTA0102(1001J81001IT00051604)FROM PALM SPRINGS TEMPORARY ALLOCATED TAXI RANK LOAD TURN RIGHT INTO WELGEVONDEN ROAD DROP OFF AND LOAD AT LAKESIDE ESTATE DROP OFF AND LOAD TURN RIGHT INTO 53RD ROAD DROP OFF AND LOAD JOIN SEBE STREET PROCEED STRIAGHT INTO EASTERN BY-PASS LOADING ALONG THE ROUTE JOIN LEBOHANG MAHATA STREET PASS EARTONSIDE STATION PROCEED TO KWAGASTROOM STATION PROCEED TO CORNER LEBOHANG MAHATA AND HOUTKOP WEG TURN LEFT INTO HOUTKOP WEG TURN RIGHT INTO HOUTKOP WEG AND TURN LEFT INTO MOSHOESHOE ROAD ALONG THE ROUTE DROP OFF AND LOAD AT MASOHENG POST OFFICE, SEBOKENG HOSTEL, SEBOKENG HOSPITAL, HOUTHEUWEL SOCIAL WELFARE DEPARTMENT AND AT CLINIX PROCEED STRAIGHT ON FRIKKIE MEYER EXTENSION JOIN FRIKKIE MEYER BLVD ALONG THE ROUTE DROP OFF AND LOAD UNTIL BOIPATONG FACTORIES DROP OFF AND LOAD TURN LEFT INTO NOBLE BLVD DROP OFF AND LOAD AND PROCEED STRAIGHT TO BOIPATONG TJHABATSATSI TAXI RANK DROP OFF AND LOAD AND PROCEED STRAIGHT TO BOIPATONG TJHABATSATSI TAXI RANK AND RETURN BACK THE SAME ROUTE TO PALM SPRINGS TEMPORARY ALLOCATED TAXI RANK.
- 7.1.1.1 PALM SPRINGS TEMPORARY ALLOCATED TAXI RANK (Origin), VANDERBIJLPARK BOIPATONG TJHABATSATSI TAXI RANK (Destination) GPSDMCCTA0102A1(1001J81001IT00051605)FROM PALM SPRINGS TEMPORARY ALLOCATED TAXI RANK LOAD TURN LEFT INTO WOLGEVONDEN STREET TURN LEFT INTO R553 GOLDEN HIGHWAY ALONG THE ROUTE DROP OFF AND LOAD CORNER R553 & EASTERN ROAD DROP OFF AND LOAD CORNER SABELO PHAMA & R553 DROP OFF AND LOAD CORNER FOCHVILLE ROAD & R553 DROP OFF AND LOAD CORNER SABELO PHAMA & R553 DROP OFF AND LOAD CORNER FOCHVILLE ROAD & R553 DROP OFF AND LOAD CORNER S533 TURN LEFT PROCEED AND TURN RIGHT INTO FRIKKIE MEYER BLVD ALONG THE ROUTE DROP OFF AND LOAD UNTIL BOIPATONG FACTORIES DROP OFF AND LOAD TURN LEFT INTO NOBLE BLVD DROP OFF AND LOAD AND PROCEED STRAIGHT TO BOIPATONG TJHABATSATSI TAXI RANK DROP OFF AND LOAD PICKING UP AT ZONE 4 PICKING UP AND FEEDING TJHABATSATSI TAXI RANK AND RETURN BACK THE SAME ROUTE TO PALM SPRINGS TEMPORARY ALLOCATED TAXI RANK.
- 7.1.1.1 EXTENSION 11 TEMPORARY ALLOCATED TAXI RANK (Origin), BOIPATONG TEMPORARY ALLOCATED TAXI RANK (Destination) - GPSDMCCTA0104(10001V1001IU00051606)FROM EXTENSION 11 TEMPORARY ALLOCATED TAXI RANK LOAD, TURN RIGHT INTO GOLDEN HIGHWAY(R553),PROCEED STRAIGHT AND PASS BEVERLEY HILLS DROP OFF AND LOAD,PROCEED STRAIGHT INTO BOITUMELO FOURWAY STOP DROP OFF AND LOAD,PROCEED STRAIGHT INTO WESTSIDE PARK DROP OFF AND LOAD ,PROCEED STREAIGHT INTO POLOKONG DROP OFF AND LOAD,PROCEED STRAIGHT INTO POTCHEFSTROOM ROAD,R26,TURN RIGHT INTO FRIKKIE MEYER BOULEVARD DROP OFF AND LOAD, PASSING THE FIRST ROBOT DROP OFF AND LOAD,TURN RIGHT INTO YSCOR DROP OFF AND LOAD, RETURN BACK TO FRIKKIE MEYER,TURN LEFT ON THE SECOND ROBOT TO NOBLE BOULEVARD DROP OFF AND LOAD,PROCEED STRAIGHT INTO TJHABATSATSI TAXI RANK DROP OFF AND LOAD,PROCEED STREAIGHT INTO BOIPATONG TEMPORARY ALLOCATED TAXI RANK DROP OFF AND LOAD,PROCEED STREAIGHT INTO BOIPATONG TEMPORARY ALLOCATED TAXI RANK DROP OFF AND LOAD AND RETURN BACK SAME ROUTE TO EXTENSION 11 TEMPORARY ALLOCATED TAXI RANK.
- 7.1.1.1 EXTENSION 15 TEMPORARY ALLOCATED TAXI RANK (Origin), BOPHELONG TEMPORARY ALLOCATED TAXI RANK (Destination) - GPSDMCCTA0109(10001V1001IZ00051607)FROM EXTENSION 15 TEMPORARY ALLOCATED TAXI RANK LOAD,TURN RIGHT INTO R28,PROCEED STRAIGHT AND TURN RIGHT INTO GOLDEN HIGHWAY DROP OFF AND LOAD, PROCEED STRAIGHT INTO BOITUMELO FOURWAY STOP DROP OFF AND LOAD,PROCEED STRAIGHT INTO WESTSIDE PARK DROP OFF AND LOAD,PROCEED STRAIGHT INTO POLOKONG DROP OFF AND LOAD,PROCEED STRAIGHT INTO BOPHELONG FACTORIES DROP OFF AND LOAD,PROCEED STRAIGHT INTO BOPHELONG EXTENSION TEMPORARY ALLOCATED TAXI RANK DROP OFF AND LOAD AND RETURN BACK SAME ROUTE TO EXTENSION 15 TEMPORARY ALLOCATED TAXI RANK.
- 7.1.1.1 EXTENSION 11 TEMPORARY ALLOCATED TAXI RANK (Origin), BOPHELONG EXTENSION TEMPORARY ALLOCATED TAXI RANK (Destination) - GPSDMCCTA0108(10001V1001IZ00051608)FROM EXTENSION 11 TEMPORARY ALLOCATED TAXI RANK LOAD, TURN RIGHT INTO GOLDEN HIGHWAY(R553),PROCEED STRAIGHT AND PASS BEVERLEY HILLS DROP OFF AND LOAD,PROCEED STRAIGHT INTO BOITUMELO FOURWAY STOP DROP OFF AND LOAD,PROCEED STRAIGHT INTO WESTSIDE PARK DROP OFF AND LOAD ,PROCEED STRAIGHT INTO POLOKONG DROP OFF AND LOAD,PROCEED STRAIGHT INTO R26,PROCEED STRAIGHT INTO BOPHELONG FACTORIES DROP OFF AND LOAD,PROCEEED STRAIGHT INTO BOPHELONG EXTENSION TEMPORARY ALLOCATE DTAXI RANK DROP OFF AND LOAD AND RETURN BACK SAME ROUTE TO EXTENSION 11 TEMPORARY ALLOCATED TAXI RANK .
- 7.1.1.1 PALM SPRINGS TEMPORARY ALLOCATED TAXI RANK (Origin), PARK SQUARE TEMPORARY ALLOCATED TAXI RANK (Destination) GPSDMCCTA0106(1001J81001IJ00051609)FROM PALM SPRINGS TEMPORARY ALLOCATED

TAXI RANK LOAD, TURN RIGHT INTO WELGEVONDEN ROAD, PROCEED STRAIGHT AND TURN RIGHT INTO LEBOHANG MAHATA DRIVE, PROCEED STRAIGHT INTO RESIDENSIA TEMPORARY ALLOCATED TAXI RANK DROP OFF AND LOAD, PROCEED STRAIGHT AND PASS EATONSIDE RAILWAY STATION DROP OFF AND LOAD, PROCEED STRAIGHT INTO KWAGGASTROOM DROP OFF AND LOAD, PROCEED STRAIGHT AND TURN RIGHT INTO FOURWAY STOP, TURN LEFT INTO MOSHOESHOE STREET, DROP OFF AND LOAD, PROCEED STRAIGHT INTO PARK SQUARE TEMPORARY ALLOCATED TAXI RANK DROP OFF AND LOAD AND RETURN BACK SAME ROUTE TO PALM SPRINGS TEMPORARY ALLOCATED TAXI RANK .

- 7.1.1.1 EXTENSION 15 TEMPORARY ALLOCATED TAXI RANK (Origin), BOIPATONG TEMPORARY ALLOCATED TAXI RANK (Destination) - GPSDMCCTA0105(10001V1001IU00051610)FROM EXTENSION 15 TEMPORARY ALLOCATED TAXI RANK LOAD, TURN RIGHT INTO R28, PROCEED STRAIGHT AND TURN RIGHT INTO GOLDEN HIGHWAY DROP OFF AND LOAD, PROCEED STRAIGHT INTO BOITUMELO FOURWAY STOP DROP OFF AND LOAD, PROCEED STRAIGHT INTO WESTSIDE PARK DROP OFF AND LOAD, PROCEED STRAIGHT INTO POLOKONG DROP OFF AND LOAD, PROCEED STRAIGHT INTO POTCHEFSTROOM ROAD, R26, TURN RIGHT INTO FRIKKIE MEYER BOULEVARD DROP OFF AND LOAD, PASSING THE FIRST ROBOT DROP OFF AND LOAD, TURN RIGHT INTO YSCOR DROP OFF AND LOAD, RETURN BACK TO FRIKKIE MEYER, TURN LEFT ON THE SECOND ROBOT TO NOBLE BOULEVARD DROP OFF AND LOAD, PROCEED STRAIGHT INTO TJHABATSATSI TAXI RANK DROP OFF AND LOAD, PROCEED STREAIGHT INTO BOIPATONG TEMPORARY ALLOCATED TAXI RANK DROP OFF AND LOAD AND RETURN BACK SAME ROUTE TO EXTENSION 15 TEMPORARY ALLOCATED TAXI RANK.
- 7.1.1.1 EXTENSION 15 TEMPORARY ALLOCATED TAXI RANK (Origin), PARK SQUARE TEMPORARY ALLOCATED TAXI RANK (Destination) - GPSDMCCTA0107(10001V1001IJ00051611)FROM EXTENSION 15 TEMPORARY ALLOCATED TAXI RANK LOAD, TURN RIGHT INTO R28, PROCEED STRAIGHT AND TURN RIGHT INTO GOLDEN HIGHWAY DROP OFF AND LOAD, PROCEED STRAIGHT INTO BOITUMELO FOURWAY STOP DROP OFF AND LOAD, PROCEED STRAIGHT INTO WESTSIDE PARK DROP OFF AND LOAD, PROCEED STRAIGHT INTO POLOKONG DROP OFF AND LOAD, TURN LEFT INTO POTCHEFSTROOM ROAD, R26, TURN RIGHT INTO FRIKKIE MEYER BOULEVARD DROP OFF AND LOAD, PASS THE FIRST ROBOT DROP OFF AND LOAD, PROCEED STRAIGHT AND PASS TRAFFIC TESTING GROUND CORNER DELFOS & FRIKKIE MEYER DROP OFF AND LOAD AT LICENCE DEPARTMENT DROP OFF AND LOAD TURN LEFT INTO HANS STRYDOM, TURN RIGHT INTO ERIC LOUW, TURN RIGHT INTO PARK SQUARE TEMPORARY ALLOCATED TAXI RANK DROP OFF AND LOAD AND RETURN BACK THE SAME ROUTE TO EXTENSION 11 TEMPORARY ALLOCATED TAXI RANK.
- 7.1.1.2 RESIDENSIA TEMPORARY ALLOCATED TAXI RANK (Origin), VANDERBIJLPARK BOIPATONG TJHABATSATSI TAXI RANK (Destination) - GPSDMCCTA0101A3(1001HT1001IT00051612)FROM RESIDENSIA TEMPORARY ALLOCATED TAXI RANK LOAD JOIN SEBE STREET TURN RIGHT INTO JOHAN VAN DER MERWE STREET TURN LEFT INTO VILAKAZI STREET AND LOADING ALONG THE FOLLOWING ZONES: 6, 7, 8 JOIN WESSILS MMOTA STREET AND LOAD ALONG ZONE 10,11 AND 12 DROP OFF AND LOAD TURN LEFT INTO MOSHOESHOE ROAD DROP OFF AND LOAD TURN RIGHT INTO LEROTHODI STREET AT THE CLINIC TURN LEFT INTO ZONE 13 PROCEED STRAIGHT AND TURN RIGHT AND LEFT INTO ZONE 14 TURN LEFT AT ZONE 14 SHOPPING COMPLEX ALONG THE ROUTE DROP OFF AND LOAD TURN RIGHT INTO MOSHOESHOE ROAD DROP OFF AND LOAD AT MASOHENG POST OFFICE, SEBOKENG HOSTEL, SEBOKENG HOSPITAL, HOUTHEUWEL SOCIAL WELFARE DEPARTMENT AND AT CLINIX PROCEED STRAIGHT ON FRIKKIE MEYER EXTENSION JOIN FRIKKIE MEYER BLVD ALONG THE ROUTE DROP OFF AND LOAD UNTIL BOIPATONG FACTORIES DROP OFF AND LOAD TURN LEFT INTO NOBLE BLVD DROP OFF AND LOAD AND PROCEED STRAIGHT TO BOIPATONG TJHABATSATSI TAXI RANK DROP OFF AND LOAD PICKING UP AT ZONE 4 PICKING UP AND FEEDING TJHABATSATSI TAXI RANK AND RETURN BACK THE SAME ROUTE TO RESIDESIA TEMPORARY ALLOCATED TAXI RANK.

1) AOGPGP0121269 2) D MNQAYI 4603095212087 0	3) 5539 KHUTSONG LOCATION, KHUTSONG, CARLETONVILLE, 2005 CARLETONVILLE UNITED TAXI ASSOCIATION
4) LGPGP015815 Change of Particulars6)	5) 1 x 13 (Seating) Gazette Number: GPGWR275(TRP) (04 Apr 2017)

7.1.) Proposed List of Routes

7.1.1.) Minibus taxi-type service

7.1.1.1. KHUTSONG EXTENSION 3 MAIN TAXI RANK (NXUMALO STREET) (Origin), Carletonville Taxi Rank (EXT 7& 9) (Destination) - GPWRDMCUTA0335(10000E1001EW00049955)FROM KHUTSONG MAIN TAXI RANK ON NXUMALO STREET, TURN LEFT INTO NZWANZWA DRIVE, PROCEED AND TURN RIGHT INTO SOMPANE DRIVE, TURN LEFT INTO WELVERDIEND ROAD, PROCEED AND TURN RIGHT INTO R500, PROCEED AND TURN LEFT AFTER THE BRIDGE INTO STATION STREET, PROCEED AND TURN LEFT INTO PAUL KRUGER STREET, TURN RIGHT INTO ONYX DRIVE, TURN RIGHT INTO CORRONATION STREET, TURN LEFT INTO BLOUBERG STREET, DROP OFF, PICK UP ALL THE WAY ON RETURN DROP OFF AND PICK UP AT CHECKER'S STORE

AND RETURN ALONG THE SAME ROUTE

7.1.1.2. KHUTSONG EXTENSION 3 MAIN TAXI RANK (NXUMALO STREET) (Origin), WELVERDIEND MAIN TAXI RANK (on 10th Avenue) (Destination) - GPWRDMCUTA0336(10000E10000100049953)FROM KHUTSONG MAIN TAXI RANK ON NXUMALO STREET, TURN LEFT INTO NZWANZWA DRIVE, PROCEED AND TURN RIGHT INTO SOMPANE DRIVE, PROCEED AND TURN RIGHT INTO WEVERDIEND ROAD, DROP OFF AND LOAD, PROCEED AND TURN LEFT INTO SEVENTEETH AVENUE, TURN RIGHT INTO TENTH AVENUE, PROCEED AND ENTER THE WELVERDIEND MAIN TAXI RANK ON 10TH AVENUE,

RETURN BACK THE SAME ROUTE

- 7.1.1.3. CARLETONVILLE MAIN TAXI RANK (Origin), DEPAN FARMS AND BRANDVLEI FARMS (Destination) -GPWRDMCUTA0329(10000M1001F100049951)FROM CARLTONVILLE MAIN TAXI RANK, TURN RIGHT ONXY DRIVE, TURN RIGHT INTO ANNAN ROAD, PROCEED INTO STATION STREET, TURN LEFT INTO VAN ZYL STREET, LOAD, TURN LEFT INTO ADA ROAD, PROCEED INTO R500, PROCEED TO DEPAN FARMS, DROP OFF AND LOAD, PROCEED PASS FOURWAY STOP, TURN RIGHT INTO KRUGERSDORP ROAD, PROCEED TO BRANDTVLEI, DROP OFF AND PICK UP AT BRANDTVLEI GARAGE, MAKE A U-TURN AND RETURN BACK THE SAME ROUTE
- 7.1.1.4. CARLETONVILLE MAIN TAXI RANK (Origin), Khutsong South Taxi Rank (Khutsong South) (Destination) -GPWRDMCUTA0303A(10000M10000800049949)FROM CARLTONVILLE MAIN TAXI RANK, LOAD, TURN RIGHT INTO ONYX DRIVE, TURN LEFT INTO ANNAN ROAD, PROCEED AND TURN LEFT INTO SOUTH STREET, TURN RIGHT INTO ADA STREET, PROCEED AND TURN RIGHT INTO OBERHOLZER MAIN TAXI RANK, LOAD AND PROCEED PASS TRAFFIC DEPARTMENT AND JOIN R500, TURN LEFT INTO WELVERDIEND ROAD AND PROCEED TO WATERSEDGE GARAGE, DROP OFF, PROCEED TO LIVING GOLD, DROP OFF AND LOAD, PROCEED AND TURN LEFT INTO KHUTSONG SOUTH MAIN TAXI RANK,DROP OFF AND LOAD ALTERNATE TO ROUTE GPWRDMCUTA0303

3) 19 DANGER GROVE, KLIPSRUIT WEST, SOWETO, 1812 JOHANNESBURG SOUTHERN SUBURBS

Gazette Number: GPGWR275(TRP) (04 Apr 2017)

TRANSPORT SERVICES

5) 1 x 13 (Seating)

- 1) AOGPGP0121269 2) M.M. HOODS 7412265220087 8
- 4) LGPGP01107116 Transfer of OL
- 6)
- 7.1.) Proposed List of Routes
- 7.1.1.) Minibus taxi-type service
- 7.1.1.1. ELDORADO PARK EXT 9 TAXI RANK / KLIPTOWN TAXI RANK (Origin), JOHANNESBURG DOORNFONTEIN TAXI RANK (Destination) - GPCOJ(JSSTA)4001(10021E10021F00056752)FROM ELDORADO PARK EXTENSION 9 TAXI RANK, LOAD, PROCEED INTO ST.VINCENT STREET, TURN LET INTO EAST ROAD, PROCEED INTO BOUNDARY ROAD, TURN RIGHT INTO UNION AVENUE, TURN RIGHT INTO BUCKINGHAM AVENUE, TURN LEFT INTO ANYESBURY AVENUE, TURN RIGHT INTO SYD MOLENA STREET, TURN LEFT INTO GEORGE ELLIOT AVENUE, PROCEED AND TURN LEFT INTO CAVENDISH STREET, TURN RIGHT INTO UNION AVENUE, TURN RIGHT INTO MILNERTON STREET, TURN LEFT INTO MAPELABERG ROAD, TUN LEFT INTO WITTEBERG AVENUE, TURN RIGHT INTO UNION AVENUE, TURN LEFT INTO GOLDEN HIGHWAY, TURN RIGHT INTO MAIN ROAD, TURN RIGHT INTO COLUMBINE AVENUE, TURN LEFT INTO M1 NORTH, PROCEED AND RETURN LEFT INTO CROWNWOOD ROAD, TURN RIGHT INTO NORTHERN PARKWAY ROAD, PROCEED INTO ALEMEIN ROAD, TURN LEFT INTO LANDBROUGH STREET, TURN RIGHT INTO BOOYSENS ROAD, PROCEED INTO SAUER STREET, TURN RIGHT INTO BREE STREET, TURN RIGHT INTO BOOYSENS ROAD, PROCEED INTO SAUER STREET, TURN RIGHT INTO BREE STREET, TURN RIGHT INTO BOOYSENS ROAD, PROCEED INTO SAUER STREET, TURN RIGHT INTO BREE STREET, TURN RIGHT INTO STAIB STREET, PROCEED AND ENTER DOORNFONTEIN TAXI RANK, (CNR. STAIB AND ANGLE STREET)

RETURN ROUTE:

FROM DOORNFONTEIN TAXI RANK, LOAD PROCEED INTO ANGLE STREET, TURN RIGHT INTO VAN BEEK STREET, TURN LEFT INTO ERROR STREET, TURN LEFT INTO HEIDELBERG STREET, PROCEED AND JOIN M2 WEST, PROCEED AND JOIN GOLDEN HIHGWAY, TURN RIGHT INTO UNION AVENUE, TURN LEFT INTO WITTEBERG AVENUE, TURN RIGHT INTO MAPELBERG ROAD, TURN RIGHT INTO MILNERTON STREET, TURN LEFT INTO UNION AVENUE, TURN LEFT INTO BOUNDARY ROAD, PROCEED INTO EAST ROAD, TURN RIGHT INTO ST. VINCENT STREET, PROCEED AND ENTER ELDORADO PARK EXT 9 TAXI RANK, DROP OFF AND LOAD.

7.1.1.2. KLIPTOWN (WALTER SISULU SQUARE TAXI RANK) / ELDORADO PARK (Origin), ORANGE FARM BLUE TAXI RANK (Destination) - GPCOJ(JSSTA)4002(10021G10021H00056753)FROM KLPTOWN WALTER SISULU SQUARE TAXI RANK, LOAD, PROCEED INTO MAIN ROAD, TURN RIGHT INTO BRIDGE ROAD, TURN LEFT INTO FUSCHIA ROAD, TURN RIGHT INTO KLIPSPRUIT VALLEY ROAD, PROCEED INTO R558, TURN LEFT INTO R557, TURN RIGHT INTO GOLDEN HIGHWAY, TURN LEFT INTO UNKNOWN STREET, PROCEED AND ENTER ORANGE FARM BLUE TAXI

RANK, DROP OFF AND LOAD.

RETURNING USING SAME ROUTE:

7.1.1.3. KLIPTOWN (WALTER SISULU SQUARE TAXI RANK) / ELDORADO PARK (Origin), LENASIA TAXI RANK (Destination) - GPCOJ(JSSTA)4003(10021G10021P00056754)FROM KLIPTON WALTER SISULU SQUARE TAXI RANK, LOAD, PROCEED INTO MAIN ROAD, TURN RIGHT INTO BRIDGE ROAD, TURN LEFT INTO FUSCIA ROAD, TURN RIGHT INTO KLIPSPRUIT VALLEY ROAD, TURN RIGHT INTO NIRVANA DRIVE, TURN LEFT INTO LENASIA DRIVE, TURN LEFT INTO ROSE AVENUE, TURN RIGHT INTO ELAND STREET, TURN RIGHT INTO ANEMONE AVENUE, PROCEED AND ENTER LENASIA TAXI RANK, (CNR ANEMONE AVENUE AND GEMSBOK STREET), DROP OFF AND LOAD.

RETURN USING SAME ROUTE

7.1.1.4. SOUTHGATE MALL TAXI RANK (Origin), ELDORADO PARK EXTENSION 5 TAXI RANK / KLIPTOWN TAXI RANK / NATURENA (Destination) - GPCOJ(JSSTA)4004(1001YK10021I00056756)FROM SOUTHGATE MALL TAXI RANK, LOAD, PROCEED AND TURN RIGHT INTO COLUMBINE AVENUE, TURN LEFT INTO MAIN ROAD, TURN LEFT INTO FLORA STREET, TURN RIGHT INTO JAN DE NECKER AVENUE, TURN LEFT INTO MALTA ROAD, TURN RIGHT INTO HEFER STREET, TURN LEFT INTO NICOL AVENUE, TURN RIGHT INTO HEFER STREET, PROCEED AND TURN LEFT INTO NICOL AVENUE, TURN RIGHT INTO HEFER STREET, PROCEED AND TURN LEFT INTO ROAD FROM VEREENIGING, TURN LEFT INTO JAN DE NECKER AVENUE, PROCEED INTO HOOF ROAD, PROCEED AND ENTER ELDORADO PARK EXT. 5 TAXI RANK, DROP OFF AND LOAD.

RETURN USING SAME ROUTE

7.1.1.5. SOUTHGATE MALL TAXI RANK (Origin), ELDORADO PARK EXTENSION 5 TAXI RANK / KLIPTOWN TAXI RANK / NATURENA (Destination) - GPOCJ(JSSTA)4004.A1(1001YK10021I00056757)FROM SOUTHGATE MALL TAXI RANK, LOAD, PROCEED AND TURN RIGHT INTO COLUMBINE AVENUE, PROCEED AND LEFT INTO GOLDEN HIGHWAY, TURN RIGHT INTO HOOF ROAD, PROCEED AND ENTER ELDORADO PARK EXT. 5 TAXI RANK, DROP OFF AND LOAD.

RETURN BACK USING SAME ROUTE

7.1.1.6. SOUTHGATE MALL TAXI RANK (Origin), ENNERDALE 1ST AGAAT TAXI RANK (Destination) -GPOCJ(JSSTA)4005(1001YK10021J00056760)FROM SOUTHGATE MALL TAXI RANK, LOAD, TURN LEFT INTO RIFLE RANGE ROAD, PROCEED AND TURN RIGHT INTO COLUMBINE AVENUE, TURN LEFT INTO GOLDEN HIGHWAY, TURN RIGHT INTO R557, TURN RIGHT INTO JAMES STREET, TURN LEFT INTO CARINA ROAD, TURN LEFT INTO POSEIDON STREET, PROCEED AND TURN LEFT INTO PERCY STREET, TURN RIGHT INTO SEVENTH AVENUE, TURN LEFT INTO UNKNOWN STREET, PROCEED INTO OLIVEN STREET, PROCEED INTO GEORGE STREET, TURN LEFT INTO MIMETIET STREET, PROCEED AND ENTER AGAAT ROAD ENNERDALE TAXI RANK, DROP OFF AND LOAD.

RETURN USING SAME ROUTE

7.1.1.7. KLIPTOWN STATION TAXI RANK (Origin), KLIPTOWN INDUSTRY TAXI RANK (Destination) -GPOCJ(JSSTA)4006(10021K10021L00056762)FROM KLIPTOWN STATION TAXI RANK, LOAD, PROCEED INTO STOCKWELL AVENUE, TURN LEFT INTO EAST ROAD, TURN LEFT INTO KIMBERLEY AVENUE, TURN LEFT INTO CAVENDISH ROAD, TURN RIGHT INTO STOCKWELL AVENUE, DROP OFF AND LOAD,

RETURN BACK USING SAME ROUTE

7.1.1.8. KLIPSPRUIT WEST SHOPPING CENTER TAXI RANK (Origin), JOHANNESBURG/ NATURENA / DOORNFONTEIN/ SOUTHGATE (Destination) - GPOCJ(JSSTA)4007(10021M10021N00056763)FROM KLIPSPRUIT WEST SHOPPING CENTER TAXI RANK, LOAD, PROCEED INTO ST. ETIENNE STREET, TURN LEFT INTO KLIPSPRUIT VALLEY ROAD, PROCEED INTO MAIN ROAD, PROCEED INTO HOOF ROAD, PROCEED INTO JAN DE NECKER DRIVE, TURN RIGHT INTO ROAD FROM VEREENIGING, TURN RIGHT INTO UNKNOWN STREET, PROCEED INTO HEFER STREET, TURN LEFT INTO NICOL AVENUE, TURN RIGHT INTO HEFER STREET, TURN LEFT INTO MALTER STREET, TURN RIGHT INTO JAN DE NECKER AVENUE, TURN LEFT INTO FLORA STREET, TURN RIGHT INTO MAIN ROAD, PROCEED INTO RIFLE RANGE ROAD, TURN LEFT INTO SHAKESPEARE AVENUE, TURN RIGHT INTO ALWEN WEST ROAD, PROCEED INTO DORADO ROAD, TURN RIGHT INTO NORTHERN PARKWAY ROAD, PROCEED INTO ALAMEIN ROAD, TURN LEFT INTO LANDSBOROUGH STREET, TURN RIGHT INTO BOOYSENS ROAD, PROCEED INTO SUAER STREET, PROCEED AND ENTER JOHANNESBURG METRO MALL TAXI RANK, DROP OFF AND LOAD.

RETURN USING SAME ROUTE

7.1.1.9. KLIPSPRUIT WEST SHOPPING CENTER TAXI RANK (Origin), JOHANNESBURG METRO MALL TAXI RANK (Destination) - GPOCJ(JSSTA)4007.A1(10021M1001RW00056764)FROM KLIPSPRUIT WEST SHOPPING CENTER TAXI RANK, LOAD, PROCEED INTO ST. ETIENNE STREET, TURN LEFT INTO KLIPSPRUIT VALLEY ROAD, TURN LEFT INTO FUSCIA ROAD, TURN RIGHT INTO BRIDGE ROAD, TURN LEFT INTO MAIN ROAD, TURN RIGHT INTO UNION AVENUE, PROCEED AND TURN LEFT INTO GOLDEN HIGHWAY, PROCEED AND JOIN N1 NORTH, PROCEED AND JOIN N12 EAST, PROCEED AND JOIN M1 NORTH, PROCEED AND TURN LEFT INTO SAUER STREET, PROCEED AND ENTER JOHANNESBURG METRO MALL TAXI RANK, DROP OFF AND LOAD.

RETURN USING SAME ROUTE

7.1.1.1 FREEDOM PARK (SHOPRITE) TAXI RANK (Origin), LENASIA TAXI RANK (Destination) -GPOCJ(JSSTA)4008(10021010021P00056765)FREEDOM PARK SHOPRITE TAXI RANK, LOAD, PROCEED INTO JAN DE NECKER DRIVE, PROCEED INTO HOOF ROAD, TURN LEFT INTO CONCORDE ROAD, PROCEED INTO CAVENDISH ROAD, TURN RIGHT INTO KIMBERLEY AVENUE, TURN RIGHT INTO EAST ROAD, TURN LEFT INTO MAIN ROAD, PROCEED INTO KLIPSPRUIT VALLEY ROAD, TIRN RIGHT INTO NIRVANA DRIVE, TURN LEFT INTO LENASIA DRIVE, TURN LEFT INTO ROSE AVENUE, TURN RIGHT INTO ELAND STREET, TURN LEFT INTO ANEMONE AVENUE, PROCEED AND ENTER LENASIA TAXI RANK. (CNR ANEMONE AVENUE AND GEMSBOK STREET)

RETURN USING SAME ROUTE

7.1.1.1 SOUTHGATE MALL TAXI RANK (Origin), JOHANNESBURG DOORNFONTEIN TAXI RANK/ BRAAMFONTEIN/ COMMISSIONER STREET TAXI RANK (Destination) - GPOCJ(JSSTA)4009(1001YK10021T00056766)FROM SOUTHGATE MALL TAXI RANK, LOAD, TURN RIGHT INTO RIFLE RANGE ROAD, TURN LEFT INTO SHAKESPEARE AV EVENUE, TURN RIGHT INTO ALWEN WEST ROAD, PROCEED INTO DORADO AVENUE, TURN RIGHT INTO NORTHERN PARK WAY, PROCEED INTO ALAMEIN ROAD, TURN LEFT INTO LANDSBOROUGH STREET, TURN RIGHT INTO BOOYSENS ROAD, PROCEED INTO SAUER STREET, TURN RIGHT INTO BOOYSENS ROAD, PROCEED INTO SAUER STREET, TURN RIGHT INTO BOOYSENS ROAD, PROCEED INTO ROCKY STREET, PROCEED INTO BREE STREET, TURN LEFT INTO END STREET, TURN RIGHT INTO ROCKY STREET, PROCEED INTO ERROR STREET, TURN RIGHT INTO STAIB STREET, PROCEED AND ENTER DOORNFONTEIN TAXI RANK, (CNR STAIB STREET AND ANGLE STREET), DROP OFF AND LOAD.

RETURN USING SAME ROUTE

7.1.1.1 ZAKARIA PARK TAXI RANK (Origin), JOHANNESBURG METRO MALL TAXI RANK (Destination) -GPOCJ(JSSTA)4010(10021U1001RW00056767)FROM ZAKARIA PARK TAXI RANK, LOAD, PROCEED INTO TUMERIC AVENUE, PROCEED INTO CHILLE STREET, TURN RIGHT INTO GOLDEN HIGHWAY, TURN RIGHT INTO JAN DE NECKER DRIVE, PROCEED INTO OLD VEREENIGING ROAD, TURN RIGHT INTO GOLDEN HIGHWAY, TURN RIGHT INTO COLUMBINE AVENUE, TURN LEFT INTO M1 NORTH, PROCEED AND TURN LEFT INTO BOOYSENS ROAD, PROCEED INTO SAUER STREET, PROCEED AND ENTER JOHANNESBURG METRO MALL TAXI RANK, DROP OFF AND LOAD

RETURN USING SAME ROUTE

7.1.1.1 FREEDOM PARK TAXI RANK (Origin), ORANGE FARM BLUE TAXI RANK (Destination) -GPOCJ(JSSTA)4011(10021V10021H00056768)FREEDOM PARK SHOPRITE TAXI RANK, LOAD, PROCEED INTO JAN DE NECKER DRIVE, PROCEED INTO HOOF ROAD, TURN LEFT INTO CONCORDE ROAD, PROCEED INTO CAVENDISH ROAD, PROCEED AND TURN RIGHT INTO GOLDEN HIGHWAY, TURN LEFT INTO UNKNOWN STREET, PROCEED AND ENTER ORANGE FARM BLUE TAXI RANK. DROP OFF AND LOAD

RETURN ROUTE

FROM ORANGE FARM BLUE TAXI RANK, LOAD, TURN RIGHT INTO UNKNOWN STREET, TURN RIGHT INTO GOLDEN HIGHWAY, TURN LEFT INTO UNKNOWN ROAD, PROCEED INTO CAVENDISH ROAD, PROCEED AND TURN RIGHT INTO HOOF ROAD, PROCEED INTO JAN DE NECKER DRIVE, PROCEED AND ENTER FREEDOM PARK TAXI RANK, DROP OFF AND LOAD.

7.1.1.1 KLIPTOWN POST OFFICE WALTER SISULU SQUARE TAXI RANK / ELDORADO PARK (Origin), FREEDOM PARK KLIPTOWN TAXI RANK / NATURENA (Destination) - GPOCJ(JSSTA)4012(10021W10021X00056769)FROM KLIPTOWN WALTER SISULU SQUARE TAXI RANK, LOAD, PROCEED INTO UNION AVENUE, TURN RIGHT INTO MILNERTON STREET, TURN LEFT INTO MAPELABERG ROAD, TURN LEFT INTO WITTERBERG AVENUE, TURN RIGHT INTO UNION AVENUE, TURN LEFT INTO GOLDEN HIGHWAY, TURN LEFT INTO JAN DE NECKER DRIVE, TURN LEFT INTO PARKWAY DRIVE, PROCEED INTO CONVENYOR ROAD, TURN RIGHT INTO FURNACE STREET, TURN RIGHT INTO FOUNDRY STREET, TURN RIGHT INTO FURNACE STREET, TURN RIGHT INTO CONVERYOR ROAD, PROCEED INTO PARKWAY DRIVE, TURN RIGHT INTO JAN DE NECKER DRIVE, TURN RIGHT INTO FURNACE STREET, TURN RIGHT INTO CONVERYOR ROAD, PROCEED INTO PARKWAY DRIVE, TURN RIGHT INTO JAN DE NECKER DRIVE, PROCEED INTO HOOF ROAD, TURN LEFT INTO CONCORDE ROAD, PROCEED INTO

CAVENDISH ROAD, TURN RIGHT INTO KIMBERLEY AVENUE, TURN RIGHT INTO EAST ROAD, PROCEED INTO BOUNDARY ROAD, PROCEED AND ENTER FREEDOM PARK KLIPTOWN TAXI RANK, DROP OFF AND LOAD.

RETURN USING SAME ROUTE

7.1.1.1 SLOVO PARK TAXI RANK / ELDORADO PARK (Origin), JOHANNESBURG METRO MALL TAXI RANK / BRAAMFONTEIN (Destination) - GPCOJ(JSSTA)4013(10021Y10021Z00056770)FROM SLOVO PARK TAXI RANK, LOAD, PROCEED INTO STOCKWELL AVENUE, TURN LEFT INTO CONCORDE TURN RIGHT INTO HOOF ROAD, GOLDEN HIGHWAY, PROCEED AND JOIN M1 NORTH, PROCEED AND TURN LEFT INTO BOOYSENS ROAD, PROCEED STRAIGHT INTO SAUER STREET, PROCEED AND ENTER JOHANNESBURG METRO MALL TAXI RANK, DROP OFF AND LOAD

RETURN ROUTE

FROM JOHANNESBURG METRO MALL TAXI RANK, LOAD, PROCEED AND TURN RIGHT INTO PIM STREET, TURN RIGHT INTO SIMMONDS STREET, TURN RIGHT INTO ANDERSON STREET, TURN LEFT INTO SAUER STREET, PROCEED INTO BOOYSENS ROAD, PROCEED INTO KIMBERLEY ROAD, PROCEED INTO M1 NORTH, PROCEED INTO GOLDEN HIGHWAY, TURN RIGHT INTO HOOF ROAD, TURN LEFT INTO CONCORDE ROAD, TURN RIGHT INTO STOCKWELL AVENUE, PROCEED AND ENTER SLOVO PARK TAXI RANK, DROP OFF AND LOAD.

7.1.1.1 KLIPTOWN TAXI RANK / ELDORADO PARK (Origin), TO NASREC FNB SOCCER STADIUM/ ORMONDE VIEW / AEROTON (Destination) - GPCOJ(JSSTA)4014(10022010022100056771)FROM KLIPTOWN/ ELDORADO PARK TAXI RANK, LOAD, PROCEED ON TO UNION ROAD. TURN LEFT INTO THE GOLDEN HIGHWAY AND PROCEED ON THE R553 JOINING ADCOCK INGHAM AND TURN RIGHT JOINING NASREC ROAD. PROCEED LEFT DOWN NASREC ROAD PASSING THE EXIBITION CENTRE AND TURN LEFT INTO NASREC.

RETURN ON SAME ROUTE

7.1.1.1 KLIPTOWN TAXI RANK / ELDORADO PARK (Origin), TO EDGARDALE TAXI RANK (Destination) -GPCOJ(JSSTA)4015(10022010022200056772)PROCEED ON THE N1 NORTH TAKE ROODEPOORT TURN OFF LEFT AND JOINS IN TO MAIN REEF ROAD TURN INTO PRESS STREET JOIN UP WITH LOKOMOTIVE STREET TURN LEFT FROM LOKOMOTIVE STREET TURN LEFT INTO HOOP STREET LEADING UP TO EDGARDALE.

RETURN ON SAME ROUTE.

7.1.1.1 KLIPTOWN TAXI RANK / ELDORADO PARK (Origin), TO VLAKFONTEIN TAXI RANK (Destination) -GPCOJ(JSSTA)4016(10022010022300056773)FROM KLIPTOWN TAXI RANK PROCEED TO UNION ROAD AT KLIPTOWN POST OFFICE. AT POST OFFICE TURN RIGHT INTO BOUNDRY ROAD PROCEED DOWN TO NANCEFIELD INDUSTRIAL AREA JOINING THE GOLDEN HIGHWAY. AT GOLDEN HIGHWAY TURN RIGHT AND PROCEED TO EIKENHOF FOURWAY STOP. AT FOURWAY STOP AT EIKENHOF PROCEED ON THE GOLDEN HIGHWAY UP TO ZACHARIA PARK. AT ZACHARIA PARK FILLING STATION (CALTEX) TURN LEFT OFF THE GOLDEN HIGHWAY ONTO TUMARIC DRIVE. DRIVE STRAIGHT AND TURN RIGHT ONTO CLOVE DRIVE PROCEED STRAIGHT AND TURN RIGHT IN BORAGE STREET. DRIVES ALONG THE ROAD UNTIL BY THE T-JUNCTION TURN LEFT INTO VLAKFONTEIN. NEXT TO JUNCTION TURN LEFT INTO THE NEXT INTERSECTION AT THE TERMINAL.

RETURN TRIP THE SAME

- 7.1.1.1 KLIPSPRUIT WEST TAXI RANK (Origin), BRAAMFONTEIN INFORMAL TAXI RANK (Destination) -GPCOJ(JSSTA)4017(10022410022500056774)FROM KLIPSPRUIT WEST SHOPPING CENTER TAXI RANK, LOAD, PROCEED INTO ST.ETTIENNE STREET, TURN LEFT INTO KLIPSPRUIT VALLEY ROAD, PROCEED INTO MAIN ROAD, PROCEED INTO HOOF ROAD, PROCEED INTO JAN DE NECKER DRIVE, TURN RIGHT INTO ROAD FROM VEREENIGING, TURN RIGHT INTO UNKNOWN STREET, PROCEED INTO HEFER STREET, TURN LEFT INTO NICOL AVENUE, TURN RIGHT INTO HEFER STREET, TURN LEFT INOT MALTA STREET, TURN LEFT INTO DER NECKER AVENUE, TURN LEFT INTO FLORA STREET, TURN RIGHT INTO ALWEN WEST STREET, PROCEED INTO DORADO, TURN LEFT INTO SHAKESPEARE AVENUE, TURN RIGHT INTO ALWEN WEST STREET, PROCEED INTO DORADO ROAD, TURN RIGHT INTO NORTHERN PARKWAY ROAD, PROCEED INTO ALEMIEN ROAD, TURN RIGHT INTO LANDSBROUGH STREET, TURN RIGHT INTO BE RISSIK STREET, LEFT TO BRAAMFONTEIN AND LEFT INTO DE KORTE UNTIL STATION ROAD, TURNING LEFT AT STATION ROAD AND RIGHT INTO WOLMARANS AND RIGHT ONTO THE M1 SOUTH ON RAMP RETURN TRIP.
- 7.1.1.2 FREEDOM PARK TAXI RANK (Origin), DOORNFONTEIN INFORMAL TAXI RANK (Destination) -GPCOJ(JSSTA)4018(10021V10022600056775)FROM FREEDOM PARK OLD VEREENIN\GING ROAD INTO GOLDEN

HIGHWAY PASS (SUNCITY) DIEPLKOOF PRISON VIA MEREDALE MAIN ROAD INTO SOUTHGATE VIA RIFLE RANGE , LEFT INTO SHAKESPEARE, INTO ALWEN WEST PASS WITPOS AND GOLD REEF CITY, SOUTHDALE SHOPPING CENTRE, BOOYSENS ROAD VIA SELBY INTO SAUER STREET, RIGHT INTO BREE STREET, PROCEED TO DOORNFONTEIN.

ALTERNATIVELY FROM BREE STREET, TURN LEFT INTO RISSIK STREET, TURN LEFT INTO DE KORTE STREET, PROCEED TO BRAAMFONTEIN, DROP OFF AND LOAD.

- 7.1.1.2 SOUTHGATE SHOPPING CENTER TAXI RANK (Origin), ELDORADO PARK/ KLIPTOWN TAXI RANK (Destination) -GPCOJ(JSSTA)4019(10022710022800056776)FROM SOUTHGATE VIA NATURENA ONTO MAIN ROAD TO 2 ALTERNATIVE TURNS. STRAIGHT WITH MAIN ROAD OR RIGHT INTO COLUMBINE, LEFT ONTO GOLDEN HIGHWAY, DOWN MAIN ROAD, LEFT AT FLORA STREET, INTO NATURENA, THROUGH TO OLD VEREENIGING ROAD, TO FREEDOM PARK ACROSS GOLDEN HIGHWAY, INTO MAIN ROAD, INTO EXTENSION AND KLIPSPRUIT WEST, GOLDEN HIGHWAY, PAS DEVLAND, TURN RIGHT AT UNION ROAD TO ELDORADO EXTENSION 2, 6, 7, PROCEED TO KLIPTOWN AND KLIPSPRUIT WEST, DROP OFF AND LOAD.
- 7.1.1.2 KLIPSPRUIT WEST TAXI RANK (Origin), SOUTHGATE SHOPPING CENTER TAXI RANK (Destination) -GPCOJ(JSSTA)4020(10022410022700056778)FROM KLIPSPRUIT WEST SHOPPING CENTRE VIA UNION ROAD, ST. ETTIENE STREET VIA FUSCHIA ROAD, INTO BRIDGE STREET VIA KLIPTOWN POST OFFICE, UNION ROAD ONTO GOLDEN HIGHWAY TURN LEFT INTO GOLDEN HIGHWAY, PASS DEVELAND, DIEPKLOOF PRISON, PROCEED TO SOUTHGATE MALL, DROP OFF AND LOAD.
- 7.1.1.2 ELDORADO PARK/ KLIPTOWN TAXI RANK (Origin), JOHANNESBURG / DOORNFONTEIN/ BRAAMFONTEIN (Destination) - GPCOJ(JSSTA)4021(10022810022900056779)FROM EXTENSION 9 KLIPSPRUIT WEST, EXECTRA INTO MAIN ROAD, CROSSING GOLDEN HIGHWAY INTO FREEDOM PARK ALONG OLD VEREENIGING ROAD. RIGHT INTO NATURENA EXTENSION VIA FLORA STREET, STRIAGHT INTO SUNCITY DIEPKLOOF PRISON, INTO MAIN ROAD TO SOUTHGATE SHOPPING CENTRE, INTO RIFLE RANGE ROAD, LEFT INTO SHAKSPEARE VIA WITSPOS, GOLD REEF CITY INTO SOUTHDALE SHOPPING CENTRE, LEFT INTO LANDSBOROUGH STREET, INTO BOOYSENS ROAD, TO SELBY INTO SAUER STREET, RIGHT INTO BREE STREET, PROCEED TO DOORNFONTEIN.

ALTERNATIVELY FROM BREE STREET, TURN LEFT INTO RISSIK STREET, TURN LEFT INTO DE KORTE STREET, PROCEED TO BRAAMFONTEIN, DROP OFF AND LOAD.

7.1.1.2 SOUTHGATE SHOPPING CENTER TAXI RANK (Origin), CORRONATIONVILLE TAXI RANK (Destination) -GPCOJ(JSSTA)4022(10022710022A00056780)EXIT SOUTHGATE ONTO RIFLE RANGE ROAD TURNING RIGHT, PROCEED TURNING LEFT ONTO NASREC ROAD, PROCEED PAST FNB STADIUM, PROCEED STRIGHT UP TO MAIN REEF ROAD, TURN LEFT ON MAIN REEF ROAD, TURN RIGHT AT LINK ROAD, PROCEED TO NEWCLARE ROAD, PROCEEDING ON PRICE STREET, TURN RIGHT INTO FUEL ROAD, TURN RIGHT INTO OUDSHORING STREET AT THE TAXI RANK.

RETURN TRIP THE SAME.

- 7.1.1.2 BUSHKOPPIES ELDORADO PARK (Origin), JOHANNESBURG BRAAMFONTEIN (Destination) -GPCOJ(JSSTA)4023(10022B10022C00056782)FROM BUSHKOPPIES TAXI RANK ON THE CORNER OF STOCKWELL AND PALMERSTON STREET, PROCEED ON STEVE WEG, THROUGH BUSHKOPPIES ESTATES, TURNING LEFT INTO MALBOROUGH STREET, JOINING CONCORDE ROAD, TURNING RIGHT ONTO CONCORDE ROAD, JOINING MAIN ROAD, TURN RIGHT, PROCEED UP TO GOLDEN HIGHWAY PROCEED AND JOIN N1 NORTH, PROCEED AND JOIN N12 EAST, PROCEED AND JOIN M1 NORTH, PROCEED AND TURN LEFT INTO BOOYSENS ROAD, PROCEED INTO SAUER STREET, PROCEED AND ENTER JOHANNESBURG METRO MALL TAXI RANK, DROP OFF AND LOAD.
- 7.1.1.2 NATURENA TAXI RANK/ SUNCITY (Origin), DOORNFONTEIN INFORMAL TAXI RANK (Destination) -GPCOJ(JSSTA)4024(10022D10022600056784)FROM NATURENA TAXI RANK, LOAD, TURN RIGHT INTO JAN DE NECKER STREET, RIGHT INTO MAIN RAOD, PROCEED ONTO RIFLE RANGE ROAD, TURN LEFT ONTO SHAKEPEARE ROAD, PROCEED ONTO NORTHERN PARKWAY ROAD PROCEED PASS GOLD REEF CITY , PROCEED ONTO ALEMEIN STREET, TURN LEFT ONTO LANDSBROUGH ROAD, TURN RIGHT ONTO BOOYSENS ROAD, PROCEED ONTO SAUER STREET, TURN RIGHT ONTO BREE STREET UNTIL DOORNFONTEIN TAXI RANK

RETURN TRIP THE SAME

7.1.1.2 VLAKFONTEIN TAXI RANK (Origin), SOUTHGATE MALL TAXI RANK (Destination) -GPCOJ(JSSTA)4025(10020R1001YK00058553)FROM VLAKFONTEIN TAXI RANK, LOAD, TURN RIGHT INTO

GOLDEN HIGHWAY, PROCEED AND PASS ELDORADO PARK, DEVLAND, VIKING AND TURN RIGHT INTO COLUMBINE AVENUE, TURN LEFT INTO SOUTHGATE MALL TAXI RANK, DROP OFF AND LOAD.

RETURN USING SAME ROUTE

FROM VLAKFONTEIN TURN RIGHT INTO GOLDEN HIGHWAY, PROCEED INTO JAN DE NECKER, TURN RIGHT INTO HEFER ROAD, PROCEED INTO NATURENA, TURN LEFT INTO MALTA ROAD,TURN RIGHT INTO JAN DE NECKER ROAD, TURN LEFT INTO FLORA STREET, TURN RIGHT INTO MAIN ROAD, TURN RIGHT INTO COLUMBINE ROAD, TURN LEFT INTO SOUTHGATE.

1) AOGPGP0121276 2) AC BOUWER 7410235268087 2	 420 DIAMOND STREET, TOEKOMSRUS, TOEKOMSRUS, 1756 Randfontein Toekomsrus Taxi Association
4) LGPGP019373 Transfer of OL6)	5) 1 x 13 (Seating) Gazette Number: GPGWR275(TRP) (04 Apr 2017)

7.1.) Proposed List of Routes

7.1.1.) Minibus taxi-type service

7.1.1.1. TOEKOMSRUS TEMPORARY ALLOCATED TAXI RANK (DIAMANT STREET) (Origin), RANDFONTEIN STATION MAIN TAXI RANK (Destination) - GPWRDMRTTA1701(1001HQ1001G100050572)FROM TOEKOMSRUS DIAMANT STREET TAXI RANK, LOAD, TURN RIGHT INTO RETIEF SRTEET, TURN RIGHT INTO MAIN REEF ROAD, TURN LEFT INTO SECOND STREET, TURN RIGHT INTO VILLAGE STREET, DROP OFF, PROCEED AND TURN LEFT INTO SUTHERLAND AVENUE, DROP OFF AT STUBB STREET, TURN LEFT INTO RAILWAY STREET, ENTER INTO THE RANDFONTEIN STATION MAIN TAXI RANK, DROP OFF AND LOAD. RETURN. AS FOLLOWS: ENTER RAILWAY STREET, TURN LEFT INTO SECOND STREET, TURN RIGHT INTO FEDLER STREET, TURN LEFT INTO FIRST STREET, TURN RIGHT INTO MAIN REEF ROAD, TURN LEFT INTO RETIEF STREET, TURN LEFT INTO TOEKOMSRUS DIAMANT STREET TAXI RANK.

ALTERNATE ROUTE: FROM DAIMANT STREET, TURN RIGHT INTO RETIEF STREET, PROCEED INTO MAIN REEF ROAD, TURN RIGHT AND PROCEED TO CBD VILLAGE STREET TAXI RANK, DROP OFF AND LOAD. RETURN THE SAME ROUTE

- 7.1.1.2. TOEKOMSRUS TEMPORARY ALLOCATED TAXI RANK (DIAMANT STREET) (Origin), KRUGERSDORP TEMPORARY ALLOCATED TAXI RANK (COMMISSIONER STREET) (Destination) -GPWRDMRTTA1703(1001HQ1001HS10050574)FROM TOEKOMSRUS DIAMANT STREET TAXI RANK, LOAD, TURN RIGHT INTO RETIEF STREET, TURN RIGHT INTO MAIN REEF ROAD, PROCEED ONTO THE R28, TURN LEFT INTO MILLS STREET, PROCEED AND TURN LEFT INTO KRUGER STREET, DROP OFF, PROCEED ACROSS LUIPAARD STREET. DROP OFF, PROCEED ACROSS OCKER STREET, DROP OFF, PROCEED AND TURN RIGHT INTO KRUGERSDORP COMMISSIONER STREET TEMPORARY ALLOCATED TAXI RANK, DROP OFF AND LOAD. AND RETURN SAME ROUTE.
- 7.1.1.3. TOEKOMSRUS TEMPORARY ALLOCATED TAXI RANK (DIAMANT STREET) (Origin), RANDFONTEIN STATION MAIN TAXI RANK (VIA AUREUS INDUSTRIAL AREA) (Destination) -GPWRDMRTTA1702(1001HQ1001GB00051207)FROM TOEKOMSRUS DIAMANT STREET TAXI RANK, LOAD, TURN RIGHT INTO RETIEF STREET, PROCEED INTO AUREUS INDUSTRIAL AREA ON VOLVO STREET. PROCEED TO CHRYSLER STREET, TURN RIGHT INTO FIAT STREET, TURN LEFT INTO HONDA STREET TURN RIGHT INTO FEDLER STREET, AND TURN LEFT INTO SECOND STREET, TURN RIGHT INTO RAILWAY STREET AND ENTER RANDFONTEIN STATION TAXI RANK, DROP OFF AND LOAD.

RETURN:

PROCEED INTO STATION STREET, TURN RIGHT INTO SEVENTH STREET, PROCEED TO VILLAGE SQUARE, TURN RIGHT INTO PARK STREET, TURN LEFT INTO FEDLER STREET, TURN RIGHT INTO MAIN REEF ROAD, TURN LEFT INTO RETIEF STREET, TURN LEFT INTO TOEKOMSRUS DIAMANT STREET TAXI RANK, DROP OFF AND LOAD.

7.1.1.4. MOHLAKENG MAIN TAXI RANK (@ Four Square shopping complex) (Origin), HARMONY GOLD MINE TAXI RANK (Destination) - GPWRDMRTTA1705(1001FZ135GO000051209)FROM MOHLAKENG MAIN TAXI RANK AT FOURSQUARE SHOPPING MALL, LOAD, TURN RIGHT INTO RALERATO STREET, PROCEED PASS MUNICIPALITY OFFICES, PROCEED AND EXIT MOHLAKENG TOWNSHIP, TURN RIGHT INTO ZUURBEKOM ROAD, PROCEED PASS TOEKOMSRUS, PROCEED PASS MOHLAKENG EXTENSION SEVEN, PROCEED AND TURN RIGHT INTO COOKE 1 MINE TAXI RANK, DROP OFF AND LOAD, AND TURN BACK TO ZUURBEKOM ROAD, PROCEED AND TURN RIGHT INTO COOKE 2 MINE TAXI RANK, DROP OFF AND LOAD, PROCEED TO COOKE 3 MINE TAXI RANK, DROP OFF AND LOAD, PROCEED TO COOKE 3 MINE TAXI RANK, DROP OFF AND LOAD, PROCEED TO COOKE 3 MINE TAXI RANK, DROP OFF AND LOAD, PROCEED TO COOKE 3 MINE TAXI RANK, DROP OFF AND LOAD, PROCEED TO COOKE 3 MINE TAXI RANK, DROP OFF AND LOAD, PROCEED TO COOKE 3 MINE TAXI RANK, DROP OFF AND LOAD, PROCEED TO COOKE 3 MINE TAXI RANK, DROP OFF AND LOAD, PROCEED TO COOKE 3 MINE TAXI RANK, DROP OFF AND LOAD, PROCEED TO COOKE 3 MINE TAXI RANK, DROP OFF AND LOAD, PROCEED TO COOKE 3 MINE TAXI RANK, DROP OFF AND LOAD, PROCEED TO COOKE 3 MINE TAXI RANK, DROP OFF AND LOAD, PROCEED TO COOKE 3 MINE TAXI RANK, DROP OFF AND LOAD, PROCEED TO COOKE 3 MINE TAXI RANK, DROP OFF AND LOAD, PROCEED TO COOKE 3 MINE TAXI RANK, DROP OFF AND LOAD, PROCEED TO COOKE 3 MINE TAXI RANK, DROP OFF AND LOAD, PROCEED TO COOKE 3 MINE TAXI RANK, DROP OFF AND LOAD, PROCEED TO COOKE 3 MINE TAXI RANK, DROP OFF AND LOAD, PROCEED TO COOKE 3 MINE TAXI RANK, DROP OFF AND LOAD.

- 7.1.1.5. RANDFONTEIN STATION MAIN TAXI RANK (Origin), LERATON HOSPITAL TAXI RANK (Destination) -GPWRDMRTTA1706(1001G11001G500051210)FROM RANDFONTEIN STATION MAIN TAXI RANK, LOAD, TURN LEFT INTO RAILWAY STREET, PROCEED AND TURN LEFT INTO MAIN REEF ROAD. PROCEED AND TURN RIGHT INTO OLD MAIN REEF, PROCEED TO AZAADVILLE, DROP OFF AND LOAD, PROCEED PASS POWER STATION, DROP OFF AND LOAD AT KAGISO MALL, PROCEED, PROCEED UNTILL T-JUNCTION, TURN RIGHT INTO GEBA ROAD, PROCEED TO THE ROBOTS, DROP OFF AND LOAD, TURN LEFT INTO MAIN REEF ROAD. PROCEED AND TURN LEFT INTO ADCOCK ROAD, PROCEED AND TURN LEFT INTO LERATONG HOSPITAL MAIN TAXI RANK, DROP OFF AND LOAD BACK THE SAME ROUTE
- 7.1.1.6. TOEKOMSRUS TEMPORARY ALLOCATED TAXI RANK (DIAMANT STREET) (Origin), DEVLAND INDUSTRIAL AREA @ METRO SHOPPING MALL (Destination) - GPWRDMRTTA1707(1001HQ1001HR00051212)FROM TOEKOMSRUS TEMPORARY ALLOCATED TAXI RANK AT DIAMONT STREET, LOAD, TURN LEFT INTO GOLD STREET, PROCEED AND TURN LEFT INTO R559, TURN RIGHT INTO R558, TURN LEFT INTO N12, PROCEED ONTO MAIN ROAD, DROP OFF, TURN LEFT INTO GOLDEN HIGHWAY, TURN LEFT INTO THE DEVLAND INDUSTRIAL AREA AT METRO SHOPPING CENTER, DROP OFF AND LOAD. RETURN USING SAME ROUTE
- 7.1.1.7. RANDFONTEIN STATION MAIN TAXI RANK (Origin), CARLETONVILLE MAIN TAXI RANK (Destination) -GPWRDMRTTA1711(1001G110000M10051214)FROM RANDFONTEIN STATION MAIN TAXI RANK, LOAD, TURN RIGHT INTO STATION STREET, TURN LEFT INTO SUTHERLAND STREET, TURN RIGHT INTO FEDLER STREET, PROCEED AND TURN RIGHT INTO MERCEDES ROAD, PROCEED AND TURN RIGHT INTO R559, PROCEED PASS FINSBURY, PROCEED PASS HIGHWAY SPAR, PROCEED PASS VLEIKOP, PROCEED AND TURN RIGHT INTO R501, PROCEED PASS BLYBANK, PROCEED AND JOIN RAILWAY STREET, PROCEED AND TURN LEFT INTO ANNAN ROAD, PROCEED AND TURN RIGHT AT FOURWAY STOP INTO ONYX DRIVE, TURN LEFT INTO CARLTONVILLE MAIN TAXI RANK, DROP OFF AND LOAD. RETURN USING SAME ROUTE
- 1) AOGPGP0121280 2) W LAKE 5601255535080
- 8
- 4) LGPGP0111481 Transfer of OL

 3) 5688 EXTENSION 2, KHUTSONG, CARLETONVILLE, 2500 CARLETONVILLE UNITED TAXI ASSOCIATION
 5) 1 x 13 (Seating)
 Gazette Number: GPGWR275(TRP) (04 Apr 2017)

- 6)
- 7.1.) Proposed List of Routes
- 7.1.1.) Minibus taxi-type service
- 7.1.1.1. CARLETONVILLE MAIN TAXI RANK (Origin), EAST DRIEFONTEIN MINE TAXI RANK (Driefontein) (Destination) -GPWRDMCUTA0321(10000M10000P00049946)FROM CARLETONVILLE MAIN TAXI RANK,TURN RIGHT INTO ONYX DRIVE, PROCEED INTO AGATE STREET, TURN RIGHT INTO AGNEW ROAD, TURN LEFT INTO N12, PROCEED TO CEMENTATION, DROP OFF, PROCEED AND TURN RIGHT INTO LEEUWPOORT DRIVE, TURN RIGHT INTO EAST DRIEFONTEIN MINE TAXI RANK AND

BACK THE SAME ROUTE.

- 7.1.1.2. CARLETONVILLE MAIN TAXI RANK (Origin), WESTDRIEFONTEIN MINE TAXI RANK (Westdriefontein) (Destination) -GPWRDMCUTA0322(10000M10000Q00049947)FROM CARLETONVILLE MAIN TAXI RANK, TURN RIGHT INTO ONYX DRIVE, PROCEED INTO AGATE STREET, TURN RIGHT INTO AGNEW ROAD, TURN LEFT INTO N12, TURN RIGHT INTO PRIVATE ROAD, DROP OFF AT MARRIED COUTERS, PROCEED TO NO. 4 MINE TAXI RANK, DROP OFF AND PICK UP, RETURN THE SAME ROUTE
- 7.1.1.3. CARLETONVILLE MAIN TAXI RANK (Origin), KHUTSONG EXTENSION 3 MAIN TAXI RANK (NXUMALO STREET) (Destination) - GPWRDMCUTA0303(10000M10000E00049932)FROM CARLETONVILLE MAIN TAXI RANK)TURN RIGHT INTO ONYX DRIVE, PROCEED INTO AGATE STR, TURN RIGHT INTO AGNEW ROAD, TURN LEFT INTO N12 TO JOHANNESBURG, TURN RIGHT INTO R558, TURN LEFT AND PROCEED ACROSS RAILWAY LINE INTO LENASIA DRIVE, ENTER LENASIA MAIN TAXI RANK DROP OFF AND PROCEED INTO NERVANE DRIVE, TURN RIGHT INTO N12, TURN LEFT INTO SOUTH GATE SHOPPING MALL MAIN TAXI RANK, DROP OFF ONLY, RETURN TO N12, PROCEED AND TURN LEFT INTO RISSIK STREET, PROCEED AND TURN RIGHT INTO DE VILLIERS STR... PROCEED AND TURN LEFT INTO WANDERES STREET, PROCEED AND TURN LEFT INTO PARK CITY MAIN TAXI RANK DROP OFF LOAD

AND BACK SAME ROUTE.

1) AOGPGP0121281 2) NM MNGOMEZULU 7507271253087 3) 6936 EXT3, KHUTSONG, CARLETONVILLE, 2499

9	BLACK UNION OF SOUTHERN AFRICA TAXI OPERATORS
4) LGPGP01116366 Transfer of OL	5) 1 x 13 (Seating)
6)	Gazette Number: GPGWR275(TRP) (04 Apr 2017)

7.1.) Proposed List of Routes

7.1.1.) Minibus taxi-type service

- 7.1.1.1. CARLETONVILLE MAIN TAXI RANK (Origin), Randfontein Station (Randfontein) (Destination) -GPWRDM(BUSATO)0101(10000M1000C110048559)FROM CARLTONVILLE MAIN TAXI RANK, LOAD, TURN RIGHT INTO ONYX DRIVE; TURN LEFT INTO ANNAN ROAD, TURN RIGHT INTO STATION STREET, EXITING INTO R501 ROAD TO RANDFONTEIN. TURN LEFT INTO MERCEDES STREET, TURN LEFT INTO FEDLER STREET, TURN LEFT INTO SECOND STREET AND TURN RIGHT INTO STATION STREET TAXI RANK, DROP OFF AND LOAD AND RETURN BACK TO CARLTONVILLE MAIN TAXI RANK THE SAME ROUTE
- 7.1.1.2. CARLETONVILLE MAIN TAXI RANK (Origin), MARABASTAD MAIN TAXI RANK (Destination) -GPWRDM(BUSATO)0106(10000M1000LO10048562)FROM CARLTONVILLE MAIN TAXI RANK, LOAD, TURN RIGHT INTO ONYX RYLAAN, TURN LEFT INTO ANNAN ROAD, PROCEED AND TURN LEFT INTO STATION STREET, TURN RIGHT INTO ADA STREET, PROCEED INTO R500, PROCEED INTO R47,TURN RIGHT INTO R24, PROCEED INTO R563,TURN LEFT INTO R47, PROCEED AND JOIN R28. TURN LEFT INTO R511, ENTER CHURCH STREET AND ENTER PRETORIA (MARABASTAD) TAXI RANK, DROP OFF AND LOAD, AND RETURN BACK THE SAME ROUTE TO CARLETONVILLE.
- 7.1.1.3. CARLETONVILLE MAIN TAXI RANK (Origin), EVATON TEMPORARY ALLOCATED TAXI RANK (Destination) -GPWRDM(BUSATO)0102(10000M1205SE10048565)FROM CARLTONVILLE MAIN TAXI RANK, LOAD TURN LEFT INTO OSMIUM STREET, TURN RIGHT INTO ANNAN ROAD, EXITING INTO R500 ROAD TO PARYS, TURN LEFT INTO RAATSAKRAAL ROAD AND TURN LEFT INTO GOLDEN HIGHWAY R553, TURN RIGHT INTO MOSHOESHOE STREET, TURN RIGHT INTO ADAMS STREET AND TURN LEFT INTO WEST STREET, ENTERING THE EVATON MAIN TAXI RANK, DROP OFF AND LOAD AND RETURN BACK TO CARLETONVILLE MAIN TAXI RANK.
- 7.1.1.4. CARLETONVILLE MAIN TAXI RANK (Origin), BLYBANK MAIN TAXI RANK (Destination) -GPWRDMBUSATO0103(10000M1001IE00050841)FROM CARLTONVILLE MAIN TAXI RANK, LOAD, TURN RIGHT INTO ONYX DRIVE, TURN LEFT INTO ANNAN ROAD, TURN RIGHT INTO STATION STREET, PROCEED AND JOIN R501, TURN RIGHT INTO SEALYHAM LAAN, TURN RIGHT INTO PELICAN STREET AND TURN RIGHT INTO QUAIL STREET, ENTER THE BLYBANK TAXI RANK ON QUAIL STREET, DROP OFF AND LOAD AND RETURN BACK TO CARLTONVILLE MAIN TAXI RANK ON THE SAME ROUTE

1) AOGPGP0121316 2) L. TEMANE 6602155747089	3) 04 IDA STREET, CARLTONVILLE, WEST RAND, 2502
9	CARLETONVILLE UNITED TAXI ASSOCIATION
4) LGPGP0174351 Transfer of OL6)	5) 1 x 15 (Seating) Gazette Number: GPGWR275(TRP) (04 Apr 2017)

7.1.) Proposed List of Routes

7.1.1.) Minibus taxi-type service

7.1.1.1. CARLETONVILLE MAIN TAXI RANK (Origin), KHUTSONG EXTENSION 3 MAIN TAXI RANK (NXUMALO STREET) (Destination) - GPWRDMCUTA0303(10000M10000E00049932)FROM CARLETONVILLE MAIN TAXI RANK)TURN RIGHT INTO ONYX DRIVE, PROCEED INTO AGATE STR, TURN RIGHT INTO AGNEW ROAD, TURN LEFT INTO N12 TO JOHANNESBURG, TURN RIGHT INTO R558, TURN LEFT AND PROCEED ACROSS RAILWAY LINE INTO LENASIA DRIVE, ENTER LENASIA MAIN TAXI RANK DROP OFF AND PROCEED INTO NERVANE DRIVE, TURN RIGHT INTO N12, TURN LEFT INTO SOUTH GATE SHOPPING MALL MAIN TAXI RANK, DROP OFF ONLY, RETURN TO N12, PROCEED AND TURN LEFT INTO RISSIK STREET, PROCEED AND TURN RIGHT INTO DE VILLIERS STR.. PROCEED AND TURN LEFT INTO WANDERES STREET, PROCEED AND TURN LEFT INTO PARK CITY MAIN TAXI RANK DROP OFF LOAD

AND BACK SAME ROUTE.

7.1.1.2. CARLETONVILLE MAIN TAXI RANK (Origin), Deelkraal Mine Taxi Rank (Deelkraal) (Destination) -GPWRDMCUTA0319(10000M10000700049935)FROM CARLETONVILLE MAIN TAXI RANK, TURN LEFT INTO ONYX DRIVE. PROCEED AND TURN RIGHT INTO N12/ R29, TURN LEFT INTO WELVERDIEND / EANDSRAND DRIVE, PROCEED AND TURN RIGHT INTO DEELKRAAL DRIVE, PROCEED AND TURN LEFT INTO DEELKRAAL VILLAGE, DROP OFF AND PICK UP AND PROCEED INTO DEELKRAAL MINE MAIN TAXI RANK DROP PICKUP

AND BACK SAME ROUTE.

7.1.1.3. CARLETONVILLE MAIN TAXI RANK (Origin), Blyvoor Mine Taxi Rank (Blyvoor Rank) (Destination) -GPWRDMCUTA0305(10000M10000C00049937)FROM CARLETONVILLE MAIN TAXI RANK, TURN LEFT, INTO ONYX DRIVE, PROCEED, TURN LEFT INTO DOLOMITE DRIVE, PROCEED AND TURN RIGHT INTO N12 / R 29, TURN

LEFT INTO BLYVOOR DRIVE, TURN LEFT INTO BLYVOOR VILLAGE MAIN TAXI RANK, DROP OFF AND PICKUP, PROCEED TO NEW VILLAGE SETTLEMENT, TURN RIGHT INTO VALHALLA STREET DROP OFF AND PICK UP, PROCEED INTO 40TH AVE, PROCEED AND CURVE INTO 35TH AVENUE, PROCEED INTO NO. 2 AND NO. 3 MINE TAXI RANK DROP OFF PICKUP

AND BACK SAME ROUTE.

7.1.1.4. CARLETONVILLE MAIN TAXI RANK (Origin), Tshwane Main Taxi Rank (Bloed Street) (Destination) -GPWRDMCUTA0345(10000M1001EV10049938)FROM CARLETONVILLE MAIN TAXI RANK, TURN RIGHT INTO ONYX DRIVE, TURN LEFT INTO ANNAN ROAD, TURN LEFT INTO STATION STREET, TURN LEFT INTO TARLTON, PROCEED INTO R500 PASS TRAFFIC DEPARTMENT, PASS DE PAN SETTLEMENT, TURN RIGHT INTO N14, TURN RIGHT AT THE T-JUNCTION INTO HEKPOORT/KRUGERSDORP ROAD, TURN LEFT TO REJOIN N14, TURN LEFT AT 4 WAY- STOP AT MULDERSDRIFT GARAGE, DROP OFF ONLY PROCEED AND TURN LEFT INTO CENTURION MAIN TAXI RANK, DROP OFF ONLY, PROCEED INTO R28 AND ENTER BOSMAN STREET TURN RIGHT INTO SOUTHPANSBERG STREET AND ENTER BLOED STREET MAIN TAXI RANK DROP OFF,

RETURN: TURN LEFT INTO SCHUBBAT STREET, PROCEED TO R28, PROCEED AND RETURN BACK THE SAME ROUTE

7.1.1.5. CARLETONVILLE MAIN TAXI RANK (Origin), Baragwanath Hospital Main Taxi Rank (old Potchefstroom Road) (Destination) - GPWRDMCUTA0312(10000M10008210049939)FROM CARLETONVILLE MAIN TAXI RANK, TURN RIGHT INTO ONYX DRIVE, PROCEED INTO AGATE STREET, TURN RIGHT INTO AGNEW ROAD, TURN LEFT INTO N12 TO JOHANNESBURG, TURN LEFT INTO R68, TURN RIGHT INTO OLD POTCH RD (SOWETO), PROCEED PASS MOROKA POLICE STATION INTO BARAGWANATH HOSPITAL MAIN TAXI RANK, DROP OFF AND LOAD

AND BACK SAME ROUTE.

7.1.1.6. CARLETONVILLE MAIN TAXI RANK (Origin), Leratong Hospital Main Taxi Rank (Destination) -GPWRDMCUTA0315(10000M1000C010049941)FROM CARLETONVILLE MAIN TAXI RANK, TURN RIGHT INTO ONYX DRIVE. PROCEED INTO AGATE STREET. TURN RIGHT INTO AGNEW ROAD, TURN LEFT INTO N12 TO JOHANNESBURG, TURN LEFT INTO R28, PROCEED PASS RANDFONTEIN INTO MAIN REEF ROAD TO KRUGERSDORP, TURN LEFT INTO MONUMENT ROAD, PROCEED INTO KRUGER STREET, TURN LEFT INTO LUIPAARD MAIN TAXI RANK DROP OFF ONLY AND PROCEED LEFT INTO PRETORIA STREET, PROCEED INTO KRUGERSDORP MAIN TAXI RANK, DROP OFF ONLY, PROCEED AND TURN RIGHT INTO R558, PROCEED INTO ADCOCK ROAD, PROCEED INTO LERATONG HOSPITAL MAIN TAXI RANK DROP AND LOAD,

BACK THE SAME ROUTE

7.1.1.7. CARLETONVILLE MAIN TAXI RANK (Origin), WESTONARIA MAIN TAXI RANK (DAVIES STREET) (Destination) -GPWRDMCUTA0338(10000M1000VO10049942)FROM CARLETONVILLE MAIN TAXI RANK, TURN RIGHT INTO ONYX DRIVE, PROCEED INTO AGATE STREET. TURN RIGHT INTO AGNEW ROAD, TURN LEFT INTO N12, PROCEED AND TURN RIGHT INTO BLIGNAUT LAAN, PROCEED INTO VAN REEBECK STREET, TURN LEFT INTO DAVIE STREET, PROCEED AND ENTER THE WESTONARIA MAIN TAXI RANK,

RETURN THE SAME ROUTE

7.1.1.8. CARLETONVILLE MAIN TAXI RANK (Origin), COROBRICKOR MAIN TAXI RANK (Destination) -GPWRDMCUTA0328(10000M1001F000049944)FROM CARLETONVILLE MAIN TAXI RANK, TURN RIGHT INTO ONYX DRIVE, PROCEED INTO AGATE STREET. TURN RIGHT INTO AGNEW ROAD, TURN LEFT INTO N12, PROCEED TO CEMENTATION, DROP OFF ONLY, PROCEED AND TURN RIGHT INTO LEEUWPOORT DRIVE, PROCEED TO LEEUWPOORT SQUATERS CAMP, PROCEED TO LEEUWPOORT MAIN TAXI RANK, DROP-PICKUP, AND REJOIN LEEUWPOORT DR. TURN RIGHT INTO N12, TURN LEFT INTO COROBRICKOR MAIN TAXI RANK

AND BACK THE SAME ROUTE

7.1.1.9. CARLETONVILLE MAIN TAXI RANK (Origin), WELVERDIEND MAIN TAXI RANK (on 10th Avenue) (Destination) -GPWRDMCUTA0304(10000M10000100049945)FROM CARLETONVILLE MAIN TAXI RANK, TURN RIGHT INTO ONYX DRIVE, TURN LEFT INTO ANNAN ROAD, AND TURN LEFT INTO STATION STREET. PROCEED INTO OBERHOLZER MAIN TAXI RANK PICKUP ONLY, AND PROCEED PASS FRIENDLY SUPERMARKET, PROCEED INTO R501, PROCEED PASS WELVERDIEND POLICE STATION, OFFLOAD AND PICK UP, MAKE A U-TURN AT POLICE STATION AND REJOIN R501, TURN LEFT AND CROSS RAIL-LINE INTO 17TH AVENUE, TURN LEFT INTO 10TH AVENUE, TURN RIGHT INTO WELVERDIEND MAIN TAXI RANK AND

RETURN USING SAME ROUTE

7.1.1.1 CARLETONVILLE MAIN TAXI RANK (Origin), EAST DRIEFONTEIN MINE TAXI RANK (Driefontein) (Destination) -GPWRDMCUTA0321(10000M10000P00049946)FROM CARLETONVILLE MAIN TAXI RANK,TURN RIGHT INTO ONYX DRIVE, PROCEED INTO AGATE STREET, TURN RIGHT INTO AGNEW ROAD, TURN LEFT INTO N12, PROCEED TO

CEMENTATION, DROP OFF, PROCEED AND TURN RIGHT INTO LEEUWPOORT DRIVE, TURN RIGHT INTO EAST DRIEFONTEIN MINE TAXI RANK AND

BACK THE SAME ROUTE.

- 7.1.1.1 CARLETONVILLE MAIN TAXI RANK (Origin), WESTDRIEFONTEIN MINE TAXI RANK (Westdriefontein) (Destination) -GPWRDMCUTA0322(10000M10000Q00049947)FROM CARLETONVILLE MAIN TAXI RANK, TURN RIGHT INTO ONYX DRIVE, PROCEED INTO AGATE STREET, TURN RIGHT INTO AGNEW ROAD, TURN LEFT INTO N12, TURN RIGHT INTO PRIVATE ROAD, DROP OFF AT MARRIED COUTERS, PROCEED TO NO. 4 MINE TAXI RANK, DROP OFF AND PICK UP, RETURN THE SAME ROUTE
- 7.1.1.1 CARLETONVILLE MAIN TAXI RANK (Origin), KHUTSONG EXTENSION 3 MAIN TAXI RANK (NXUMALO STREET) (Destination) - GPWRDMCUTA0331(10000M10000E00049948)FROM CARLTONVILLE MAIN TAXI RANK, LOAD, TURN RIGHT INTO ONYX DRIVE, TURN LEFT ANNAN ROAD,TURN LEFT INTO SOUTH STREET, TURN RIGHT INTO ADA STREET, PROCEED AND TURN LEFT INTO WELVERDIEND ROAD, TURN LEFT INTO KHUTSONG SOUTH MAIN TAXI RANK. DROP AND PICK UP, TURN RIGHT INTO SOMPANO STREET, PROCEED AND TURN LEFT INTO MOFOBE STREET, TURN LEFT INTO NXUMALO DRIVE, PROCEED AND TURN RIGHT INTO NZWANZWA DRIVE, TURN LEFT INTO NXUMALO DRIVE, PROCEED INTO KHUTSONG MAIN TAXI RANK ON NXUMALO STREET, DROP OFF AND LOAD,

RETURN THE SAME ROUTE

- 7.1.1.1 CARLETONVILLE MAIN TAXI RANK (Origin), Khutsong South Taxi Rank (Khutsong South) (Destination) -GPWRDMCUTA0303A(10000M10000800049949)FROM CARLTONVILLE MAIN TAXI RANK, LOAD, TURN RIGHT INTO ONYX DRIVE, TURN LEFT INTO ANNAN ROAD, PROCEED AND TURN LEFT INTO SOUTH STREET, TURN RIGHT INTO ADA STREET, PROCEED AND TURN RIGHT INTO OBERHOLZER MAIN TAXI RANK, LOAD AND PROCEED PASS TRAFFIC DEPARTMENT AND JOIN R500, TURN LEFT INTO WELVERDIEND ROAD AND PROCEED TO WATERSEDGE GARAGE, DROP OFF, PROCEED TO LIVING GOLD, DROP OFF AND LOAD, PROCEED AND TURN LEFT INTO KHUTSONG SOUTH MAIN TAXI RANK,DROP OFF AND LOAD ALTERNATE TO ROUTE GPWRDMCUTA0303
- 7.1.1.1 CARLETONVILLE MAIN TAXI RANK (Origin), MPONENG MINE TAXI RANK (Western Deep levels South) (Destination) -GPWRDMCUTA0324(10000M1001EZ00049950)FROM CARLTONVILLE MAIN TAXI RANK, TURN RIGHT INTO ONYX DRIVE, TURN RIGHT INTO ANNAN ROAD, PROCEED INTO R500, PROCEED TO WALMASERU SETTLEMENT, DROP OFF AND PICK UP, TURN RIGHT INTO PRIVATE ROAD AND PROCEED TO MPONENG MINE TAXI RANK AND

RETURN THE SAME ROUTE

- 7.1.1.1 CARLETONVILLE MAIN TAXI RANK (Origin), DEPAN FARMS AND BRANDVLEI FARMS (Destination) -GPWRDMCUTA0329(10000M1001F100049951)FROM CARLTONVILLE MAIN TAXI RANK, TURN RIGHT ONXY DRIVE, TURN RIGHT INTO ANNAN ROAD, PROCEED INTO STATION STREET, TURN LEFT INTO VAN ZYL STREET, LOAD, TURN LEFT INTO ADA ROAD, PROCEED INTO R500, PROCEED TO DEPAN FARMS, DROP OFF AND LOAD, PROCEED PASS FOURWAY STOP, TURN RIGHT INTO KRUGERSDORP ROAD, PROCEED TO BRANDTVLEI, DROP OFF AND PICK UP AT BRANDTVLEI GARAGE, MAKE A U-TURN AND RETURN BACK THE SAME ROUTE
- 7.1.1.1 KHUTSONG EXTENSION 3 MAIN TAXI RANK (NXUMALO STREET) (Origin), WELVERDIEND MAIN TAXI RANK (on 10th Avenue) (Destination) GPWRDMCUTA0336(10000E10000100049953)FROM KHUTSONG MAIN TAXI RANK ON NXUMALO STREET, TURN LEFT INTO NZWANZWA DRIVE, PROCEED AND TURN RIGHT INTO SOMPANE DRIVE, PROCEED AND TURN RIGHT INTO WEVERDIEND ROAD, DROP OFF AND LOAD, PROCEED AND TURN LEFT INTO SEVENTEETH AVENUE, TURN RIGHT INTO TENTH AVENUE, PROCEED AND ENTER THE WELVERDIEND MAIN TAXI RANK ON 10TH AVENUE,

RETURN BACK THE SAME ROUTE

7.1.1.1 CARLETONVILLE MAIN TAXI RANK (Origin), NEW INDUSTRIAL (HAWLAGE STREET TAXI RANK) (Destination) -GPWRDMCUTA0333(10000M1001EX00049952)FROM CARLTONVILLE MAIN TAXI RANK,TURN RIGHT INTO ONYX DRIVE, PROCEED INTO ARGATE STREET, TURN RIGHT INTO AGNEW ROAD, PROCEED ACROSS RAILWAY LINE, TURN LEFT INTO HAWLAGE STREET, PROCEED AND ENTER INTO INDUSTRIA AREA HAWLAGE STREET TAXI RANK,

RETURN THE SAME ROUTE

7.1.1.1 KHUTSONG EXTENSION 3 MAIN TAXI RANK (NXUMALO STREET) (Origin), Carletonville Taxi Rank (EXT 7& 9) (Destination) - GPWRDMCUTA0334(10000E1001EW00049954)FROM KHUTSONG MAIN TAXI RANK ON NXUMALO STREET, TURN LEFT INTO NZWANZWA DRIVE, PROCEED AND TURN RIGHT INTO SOMPANE DRIVE, TURN LEFT INTO WELVERDIEND ROAD, PROCEED AND TURN RIGHT INTO R500, PROCEED AND TURN LEFT AFTER THE BRIDGE INTO STATION STREET, PROCEED AND TURN LEFT INTO PAUL KRUGER STREET, TURN RIGHT INTO ONYX DRIVE, TURN RIGHT INTO CORRONATION STREET, TURN LEFT INTO BLOUBERG STREET, DROP OFF AND PICK UP ALL THE WAY

AND RETURN ALONG THE SAME ROUTE

7.1.1.1 KHUTSONG EXTENSION 3 MAIN TAXI RANK (NXUMALO STREET) (Origin), Carletonville Taxi Rank (EXT 7& 9) (Destination) - GPWRDMCUTA0335(10000E1001EW00049955)FROM KHUTSONG MAIN TAXI RANK ON NXUMALO STREET, TURN LEFT INTO NZWANZWA DRIVE, PROCEED AND TURN RIGHT INTO SOMPANE DRIVE, TURN LEFT INTO WELVERDIEND ROAD, PROCEED AND TURN RIGHT INTO R500, PROCEED AND TURN LEFT AFTER THE BRIDGE INTO STATION STREET, PROCEED AND TURN LEFT INTO PAUL KRUGER STREET, TURN RIGHT INTO CORRONATION STREET, TURN LEFT INTO BLOUBERG STREET, DROP OFF, PICK UP ALL THE WAY

ON RETURN DROP OFF AND PICK UP AT CHECKER'S STORE

AND RETURN ALONG THE SAME ROUTE

7.1.1.2 CARLETONVILLE MAIN TAXI RANK (Origin), JOHANNESBURG PARK CITY MAIN TAXI RANK (Destination) -GPWRDM(CUTA)0313(10000M1001S010119737)FROM CARLETONVILLE MAIN TAXI RANK)TURN RIGHT INTO ONYX DRIVE, PROCEED INTO AGATE STR, TURN RIGHT INTO AGNEW ROAD, TURN LEFT INTO N12 TO JOHANNESBURG, TURN RIGHT INTO R558, TURN LEFT AND PROCEED ACROSS RAILWAY LINE INTO LENASIA DRIVE, ENTER LENASIA MAIN TAXI RANK DROP OFF AND PROCEED INTO NERVANE DRIVE, TURN RIGHT INTO N12, TURN LEFT INTO SOUTH GATE SHOPPING MALL MAIN TAXI RANK, DROP OFF ONLY, RETURN TO N12, PROCEED AND TURN LEFT INTO RISSIK STREET, PROCEED AND TURN RIGHT INTO DE VILLIERS STR.. PROCEED AND TURN LEFT INTO WANDERES STREET, PROCEED AND TURN LEFT INTO PARK CITY MAIN TAXI RANK DROP OFF LOAD

AND BACK SAME ROUTE.

7.1.1.2 CARLETONVILLE MAIN TAXI RANK (Origin), HARMONY GOLD MINE TAXI RANK (Destination) -GPWRDMCUTA0337(10000M1001EY00049956)FROM THE CARLETONVILLE MAIN TAXI RANK, TURN LEFT INTO ONYX DRIVE. PROCEED TO CHECKERS, DROP OFF AND LOAD, PROCEED AND TURN RIGHT INTO N12 / R29, PROCEED AND TURN LEFT INTO HARMONEY DRIVE, PROCEED INTO HARMONY MINE NO.1 TAXI RANK, DROP OFF AND PICK UP, RETURN TO HARMONY DRIVE AND PROCEED TO HARMONY MINE NO. 3 TAXI RANK DROP AND PICK UP,

RETURN THE SAME ROUTE

1) AOGPGP0121336 2) WA ROWE 7506015176083	3) 6 YSTER CRESC ENT, ELDORADO PARK, JOHANNESBURG, 1812 JOHANNESBURG
0	SOUTHERN SUBURBS TRANSPORT SERVICES
4) LGPGP0121121 Transfer of OL	5) 1 x 15 (Seating)
6)	Gazette Number: GPGWR275(TRP) (04 Apr 2017)

7.1.) Proposed List of Routes

7.1.1.) Minibus taxi-type service

7.1.1.1. KLIPTOWN TAXI RANK / ELDORADO PARK (Origin), TO NASREC FNB SOCCER STADIUM/ ORMONDE VIEW / AEROTON (Destination) - GPCOJ(JSSTA)4014(10022010022100056771)FROM KLIPTOWN/ ELDORADO PARK TAXI RANK, LOAD, PROCEED ON TO UNION ROAD. TURN LEFT INTO THE GOLDEN HIGHWAY AND PROCEED ON THE R553 JOINING ADCOCK INGHAM AND TURN RIGHT JOINING NASREC ROAD. PROCEED LEFT DOWN NASREC ROAD PASSING THE EXIBITION CENTRE AND TURN LEFT INTO NASREC.

RETURN ON SAME ROUTE

7.1.1.2. KLIPTOWN TAXI RANK / ELDORADO PARK (Origin), TO EDGARDALE TAXI RANK (Destination) -GPCOJ(JSSTA)4015(10022010022200056772)PROCEED ON THE N1 NORTH TAKE ROODEPOORT TURN OFF LEFT AND JOINS IN TO MAIN REEF ROAD TURN INTO PRESS STREET JOIN UP WITH LOKOMOTIVE STREET TURN LEFT FROM LOKOMOTIVE STREET TURN LEFT INTO HOOP STREET LEADING UP TO EDGARDALE.

RETURN ON SAME ROUTE.

7.1.1.3. NATURENA TAXI RANK/ SUNCITY (Origin), DOORNFONTEIN INFORMAL TAXI RANK (Destination) -

GPCOJ(JSSTA)4024(10022D10022600056784)FROM NATURENA TAXI RANK, LOAD, TURN RIGHT INTO JAN DE NECKER STREET, RIGHT INTO MAIN RAOD, PROCEED ONTO RIFLE RANGE ROAD, TURN LEFT ONTO SHAKEPEARE ROAD, PROCEED ONTO NORTHERN PARKWAY ROAD PROCEED PASS GOLD REEF CITY, PROCEED ONTO ALEMEIN STREET, TURN LEFT ONTO LANDSBROUGH ROAD, TURN RIGHT ONTO BOOYSENS ROAD, PROCEED ONTO SAUER STREET, TURN RIGHT ONTO BREE STREET UNTIL DOORNFONTEIN TAXI RANK

RETURN TRIP THE SAME

7.1.1.4. VLAKFONTEIN TAXI RANK (Origin), SOUTHGATE MALL TAXI RANK (Destination) -GPCOJ(JSSTA)4025(10020R1001YK00058553)FROM VLAKFONTEIN TAXI RANK, LOAD, TURN RIGHT INTO GOLDEN HIGHWAY, PROCEED AND PASS ELDORADO PARK, DEVLAND, VIKING AND TURN RIGHT INTO COLUMBINE AVENUE, TURN LEFT INTO SOUTHGATE MALL TAXI RANK, DROP OFF AND LOAD.

RETURN USING SAME ROUTE

FROM VLAKFONTEIN TURN RIGHT INTO GOLDEN HIGHWAY, PROCEED INTO JAN DE NECKER, TURN RIGHT INTO HEFER ROAD, PROCEED INTO NATURENA, TURN LEFT INTO MALTA ROAD,TURN RIGHT INTO JAN DE NECKER ROAD, TURN LEFT INTO FLORA STREET, TURN RIGHT INTO MAIN ROAD, TURN RIGHT INTO COLUMBINE ROAD, TURN LEFT INTO SOUTHGATE.

7.1.1.5. SOUTHGATE SHOPPING CENTER TAXI RANK (Origin), CORRONATIONVILLE TAXI RANK (Destination) -GPCOJ(JSSTA)4022(10022710022A00056780)EXIT SOUTHGATE ONTO RIFLE RANGE ROAD TURNING RIGHT, PROCEED TURNING LEFT ONTO NASREC ROAD, PROCEED PAST FNB STADIUM, PROCEED STRIGHT UP TO MAIN REEF ROAD, TURN LEFT ON MAIN REEF ROAD, TURN RIGHT AT LINK ROAD, PROCEED TO NEWCLARE ROAD, PROCEEDING ON PRICE STREET, TURN RIGHT INTO FUEL ROAD, TURN RIGHT INTO OUDSHORING STREET AT THE TAXI RANK.

RETURN TRIP THE SAME.

- 7.1.1.6. BUSHKOPPIES ELDORADO PARK (Origin), JOHANNESBURG BRAAMFONTEIN (Destination) -GPCOJ(JSSTA)4023(10022B10022C00056782)FROM BUSHKOPPIES TAXI RANK ON THE CORNER OF STOCKWELL AND PALMERSTON STREET, PROCEED ON STEVE WEG, THROUGH BUSHKOPPIES ESTATES, TURNING LEFT INTO MALBOROUGH STREET, JOINING CONCORDE ROAD, TURNING RIGHT ONTO CONCORDE ROAD, JOINING MAIN ROAD, TURN RIGHT, PROCEED UP TO GOLDEN HIGHWAY PROCEED AND JOIN N1 NORTH, PROCEED AND JOIN N12 EAST, PROCEED AND JOIN M1 NORTH, PROCEED AND TURN LEFT INTO BOOYSENS ROAD, PROCEED INTO SAUER STREET, PROCEED AND ENTER JOHANNESBURG METRO MALL TAXI RANK, DROP OFF AND LOAD.
- 7.1.1.7. KLIPSPRUIT WEST TAXI RANK (Origin), SOUTHGATE SHOPPING CENTER TAXI RANK (Destination) -GPCOJ(JSSTA)4020(10022410022700056778)FROM KLIPSPRUIT WEST SHOPPING CENTRE VIA UNION ROAD, ST. ETTIENE STREET VIA FUSCHIA ROAD, INTO BRIDGE STREET VIA KLIPTOWN POST OFFICE, UNION ROAD ONTO GOLDEN HIGHWAY TURN LEFT INTO GOLDEN HIGHWAY, PASS DEVELAND, DIEPKLOOF PRISON, PROCEED TO SOUTHGATE MALL, DROP OFF AND LOAD.
- 7.1.1.8. ELDORADO PARK/ KLIPTOWN TAXI RANK (Origin), JOHANNESBURG / DOORNFONTEIN/ BRAAMFONTEIN (Destination) - GPCOJ(JSSTA)4021(10022810022900056779)FROM EXTENSION 9 KLIPSPRUIT WEST, EXECTRA INTO MAIN ROAD, CROSSING GOLDEN HIGHWAY INTO FREEDOM PARK ALONG OLD VEREENIGING ROAD. RIGHT INTO NATURENA EXTENSION VIA FLORA STREET, STRIAGHT INTO SUNCITY DIEPKLOOF PRISON, INTO MAIN ROAD TO SOUTHGATE SHOPPING CENTRE, INTO RIFLE RANGE ROAD, LEFT INTO SHAKSPEARE VIA WITSPOS, GOLD REEF CITY INTO SOUTHDALE SHOPPING CENTRE, LEFT INTO LANDSBOROUGH STREET, INTO BOOYSENS ROAD, TO SELBY INTO SAUER STREET, RIGHT INTO BREE STREET, PROCEED TO DOORNFONTEIN.

ALTERNATIVELY FROM BREE STREET, TURN LEFT INTO RISSIK STREET, TURN LEFT INTO DE KORTE STREET, PROCEED TO BRAAMFONTEIN, DROP OFF AND LOAD.

7.1.1.9. FREEDOM PARK TAXI RANK (Origin), DOORNFONTEIN INFORMAL TAXI RANK (Destination) -GPCOJ(JSSTA)4018(10021V10022600056775)FROM FREEDOM PARK OLD VEREENIN\GING ROAD INTO GOLDEN HIGHWAY PASS (SUNCITY) DIEPLKOOF PRISON VIA MEREDALE MAIN ROAD INTO SOUTHGATE VIA RIFLE RANGE, LEFT INTO SHAKESPEARE, INTO ALWEN WEST PASS WITPOS AND GOLD REEF CITY, SOUTHDALE SHOPPING CENTRE, BOOYSENS ROAD VIA SELBY INTO SAUER STREET, RIGHT INTO BREE STREET, PROCEED TO DOORNFONTEIN.

ALTERNATIVELY FROM BREE STREET, TURN LEFT INTO RISSIK STREET, TURN LEFT INTO DE KORTE STREET, PROCEED TO BRAAMFONTEIN, DROP OFF AND LOAD.

- 7.1.1.1 SOUTHGATE SHOPPING CENTER TAXI RANK (Origin), ELDORADO PARK/ KLIPTOWN TAXI RANK (Destination) -GPCOJ(JSSTA)4019(10022710022800056776)FROM SOUTHGATE VIA NATURENA ONTO MAIN ROAD TO 2 ALTERNATIVE TURNS. STRAIGHT WITH MAIN ROAD OR RIGHT INTO COLUMBINE, LEFT ONTO GOLDEN HIGHWAY, DOWN MAIN ROAD, LEFT AT FLORA STREET, INTO NATURENA, THROUGH TO OLD VEREENIGING ROAD, TO FREEDOM PARK ACROSS GOLDEN HIGHWAY, INTO MAIN ROAD, INTO EXTENSION AND KLIPSPRUIT WEST, GOLDEN HIGHWAY, PAS DEVLAND, TURN RIGHT AT UNION ROAD TO ELDORADO EXTENSION 2, 6, 7, PROCEED TO KLIPTOWN AND KLIPSPRUIT WEST, DROP OFF AND LOAD.
- 7.1.1.1 KLIPTOWN TAXI RANK / ELDORADO PARK (Origin), TO VLAKFONTEIN TAXI RANK (Destination) -GPCOJ(JSSTA)4016(10022010022300056773)FROM KLIPTOWN TAXI RANK PROCEED TO UNION ROAD AT KLIPTOWN POST OFFICE. AT POST OFFICE TURN RIGHT INTO BOUNDRY ROAD PROCEED DOWN TO NANCEFIELD INDUSTRIAL AREA JOINING THE GOLDEN HIGHWAY. AT GOLDEN HIGHWAY TURN RIGHT AND PROCEED TO EIKENHOF FOURWAY STOP. AT FOURWAY STOP AT EIKENHOF PROCEED ON THE GOLDEN HIGHWAY UP TO ZACHARIA PARK. AT ZACHARIA PARK FILLING STATION (CALTEX) TURN LEFT OFF THE GOLDEN HIGHWAY ONTO TUMARIC DRIVE. DRIVE STRAIGHT AND TURN RIGHT ONTO CLOVE DRIVE PROCEED STRAIGHT AND TURN RIGHT IN BORAGE STREET. DRIVES ALONG THE ROAD UNTIL BY THE T-JUNCTION TURN LEFT INTO VLAKFONTEIN. NEXT TO JUNCTION TURN LEFT INTO THE NEXT INTERSECTION AT THE TERMINAL.

RETURN TRIP THE SAME

- 7.1.1.1 KLIPSPRUIT WEST TAXI RANK (Origin), BRAAMFONTEIN INFORMAL TAXI RANK (Destination) -GPCOJ(JSSTA)4017(10022410022500056774)FROM KLIPSPRUIT WEST SHOPPING CENTER TAXI RANK, LOAD, PROCEED INTO ST.ETTIENNE STREET, TURN LEFT INTO KLIPSPRUIT VALLEY ROAD, PROCEED INTO MAIN ROAD, PROCEED INTO HOOF ROAD, PROCEED INTO JAN DE NECKER DRIVE, TURN RIGHT INTO ROAD FROM VEREENIGING, TURN RIGHT INTO UNKNOWN STREET, PROCEED INTO HEFER STREET, TURN LEFT INTO NICOL AVENUE, TURN RIGHT INTO HEFER STREET, TURN LEFT INOT MALTA STREET, TURN RIGHT INTO JAN DER NECKER AVENUE, TURN LEFT INTO FLORA STREET, TURN RIGHT INTO ALWEN WEST STREET, PROCEED INTO DORADO, TURN LEFT INTO SHAKESPEARE AVENUE, TURN RIGHT INTO ALWEN WEST STREET, PROCEED INTO DORADO ROAD, TURN RIGHT INTO NORTHERN PARKWAY ROAD, PROCEED INTO ALEMIEN ROAD, TURN RIGHT INTO LANDSBROUGH STREET, TURN RIGHT INTO BOOYSENS ROAD, PROCEED INTO SAUER STREET RIGHT INTO DE KORTE UNTIL STATION ROAD, TURNING LEFT AT STATION ROAD AND RIGHT INTO WOLMARANS AND RIGHT ONTO THE M1 SOUTH ON RAMP RETURN TRIP.
- 7.1.1.1 KLIPTOWN POST OFFICE WALTER SISULU SQUARE TAXI RANK / ELDORADO PARK (Origin), FREEDOM PARK KLIPTOWN TAXI RANK / NATURENA (Destination) GPOCJ(JSSTA)4012(10021W10021X00056769)FROM KLIPTOWN WALTER SISULU SQUARE TAXI RANK, LOAD, PROCEED INTO UNION AVENUE, TURN RIGHT INTO MILNERTON STREET, TURN LEFT INTO MAPELABERG ROAD, TURN LEFT INTO WITTERBERG AVENUE, TURN RIGHT INTO UNION AVENUE, TURN LEFT INTO GOLDEN HIGHWAY, TURN LEFT INTO JAN DE NECKER DRIVE, TURN LEFT INTO PARKWAY DRIVE, PROCEED INTO CONVENYOR ROAD, TURN RIGHT INTO FURNACE STREET, TURN RIGHT INTO FOUNDRY STREET, TURN RIGHT INTO FURNACE STREET, TURN RIGHT INTO FOUNDRY STREET, TURN RIGHT INTO FORMAY DRIVE, TURN RIGHT INTO FOUNDRY STREET, TURN RIGHT INTO AAMBEELD STREET, TURN RIGHT INTO FOUNDRY STREET, TURN RIGHT INTO AAMBEELD STREET, TURN RIGHT INTO JAN DE NECKER DRIVE, PROCEED INTO HOOF ROAD, PROCEED INTO PARKWAY DRIVE, TURN RIGHT INTO GAUD, PROCEED INTO FOUNDRY STREET, TURN RIGHT INTO CONCORDE ROAD, PROCEED INTO AAMBEELD STREET, TURN RIGHT INTO CONVERYOR ROAD, PROCEED INTO PARKWAY DRIVE, TURN RIGHT INTO SOUNDARY ROAD, PROCEED INTO HOOF ROAD, TURN LEFT INTO CONCORDE ROAD, PROCEED INTO CAVENDISH ROAD, PROCEED INTO HOOF ROAD, TURN LEFT INTO CONCORDE ROAD, PROCEED INTO CAVENDISH ROAD, PROCEED INTO KIMBERLEY AVENUE, TURN RIGHT INTO EAST ROAD, PROCEED INTO BOUNDARY ROAD, PROCEED AND ENTER FREEDOM PARK KLIPTOWN TAXI RANK, DROP OFF AND LOAD.

RETURN USING SAME ROUTE

7.1.1.1 SLOVO PARK TAXI RANK / ELDORADO PARK (Origin), JOHANNESBURG METRO MALL TAXI RANK / BRAAMFONTEIN (Destination) - GPCOJ(JSSTA)4013(10021Y10021Z00056770)FROM SLOVO PARK TAXI RANK, LOAD, PROCEED INTO STOCKWELL AVENUE, TURN LEFT INTO CONCORDE TURN RIGHT INTO HOOF ROAD, GOLDEN HIGHWAY, PROCEED AND JOIN M1 NORTH, PROCEED AND TURN LEFT INTO BOOYSENS ROAD, PROCEED STRAIGHT INTO SAUER STREET, PROCEED AND ENTER JOHANNESBURG METRO MALL TAXI RANK, DROP OFF AND LOAD

RETURN ROUTE

FROM JOHANNESBURG METRO MALL TAXI RANK, LOAD, PROCEED AND TURN RIGHT INTO PIM STREET, TURN RIGHT INTO SIMMONDS STREET, TURN RIGHT INTO ANDERSON STREET, TURN LEFT INTO SAUER STREET, PROCEED INTO BOOYSENS ROAD, PROCEED INTO KIMBERLEY ROAD, PROCEED INTO M1 NORTH, PROCEED INTO GOLDEN HIGHWAY, TURN RIGHT INTO HOOF ROAD, TURN LEFT INTO CONCORDE ROAD, TURN RIGHT INTO STOCKWELL AVENUE, PROCEED AND ENTER SLOVO PARK TAXI RANK, DROP OFF AND LOAD.

7.1.1.1 ZAKARIA PARK TAXI RANK (Origin), JOHANNESBURG METRO MALL TAXI RANK (Destination) -GPOCJ(JSSTA)4010(10021U1001RW00056767)FROM ZAKARIA PARK TAXI RANK, LOAD, PROCEED INTO TUMERIC AVENUE, PROCEED INTO CHILLE STREET, TURN RIGHT INTO GOLDEN HIGHWAY, TURN RIGHT INTO JAN DE NECKER DRIVE, PROCEED INTO OLD VEREENIGING ROAD, TURN RIGHT INTO GOLDEN HIGHWAY, TURN RIGHT INTO COLUMBINE AVENUE, TURN LEFT INTO M1 NORTH, PROCEED AND TURN LEFT INTO BOOYSENS ROAD, PROCEED INTO SAUER STREET, PROCEED AND ENTER JOHANNESBURG METRO MALL TAXI RANK, DROP OFF AND LOAD

RETURN USING SAME ROUTE

7.1.1.1 FREEDOM PARK TAXI RANK (Origin), ORANGE FARM BLUE TAXI RANK (Destination) -GPOCJ(JSSTA)4011(10021V10021H00056768)FREEDOM PARK SHOPRITE TAXI RANK, LOAD, PROCEED INTO JAN DE NECKER DRIVE, PROCEED INTO HOOF ROAD, TURN LEFT INTO CONCORDE ROAD, PROCEED INTO CAVENDISH ROAD, PROCEED AND TURN RIGHT INTO GOLDEN HIGHWAY, TURN LEFT INTO UNKNOWN STREET, PROCEED AND ENTER ORANGE FARM BLUE TAXI RANK. DROP OFF AND LOAD

RETURN ROUTE

FROM ORANGE FARM BLUE TAXI RANK, LOAD, TURN RIGHT INTO UNKNOWN STREET, TURN RIGHT INTO GOLDEN HIGHWAY, TURN LEFT INTO UNKNOWN ROAD, PROCEED INTO CAVENDISH ROAD, PROCEED AND TURN RIGHT INTO HOOF ROAD, PROCEED INTO JAN DE NECKER DRIVE, PROCEED AND ENTER FREEDOM PARK TAXI RANK, DROP OFF AND LOAD.

7.1.1.1 FREEDOM PARK (SHOPRITE) TAXI RANK (Origin), LENASIA TAXI RANK (Destination) -GPOCJ(JSSTA)4008(10021010021P00056765)FREEDOM PARK SHOPRITE TAXI RANK, LOAD, PROCEED INTO JAN DE NECKER DRIVE, PROCEED INTO HOOF ROAD, TURN LEFT INTO CONCORDE ROAD, PROCEED INTO CAVENDISH ROAD, TURN RIGHT INTO KIMBERLEY AVENUE, TURN RIGHT INTO EAST ROAD, TURN LEFT INTO MAIN ROAD, PROCEED INTO KLIPSPRUIT VALLEY ROAD, TIRN RIGHT INTO NIRVANA DRIVE, TURN LEFT INTO LENASIA DRIVE, TURN LEFT INTO ROSE AVENUE, TURN RIGHT INTO ELAND STREET, TURN LEFT INTO ANEMONE AVENUE, PROCEED AND ENTER LENASIA TAXI RANK. (CNR ANEMONE AVENUE AND GEMSBOK STREET)

RETURN USING SAME ROUTE

7.1.1.1 SOUTHGATE MALL TAXI RANK (Origin), JOHANNESBURG DOORNFONTEIN TAXI RANK/ BRAAMFONTEIN/ COMMISSIONER STREET TAXI RANK (Destination) - GPOCJ(JSSTA)4009(1001YK10021T00056766)FROM SOUTHGATE MALL TAXI RANK, LOAD, TURN RIGHT INTO RIFLE RANGE ROAD, TURN LEFT INTO SHAKESPEARE AV EVENUE, TURN RIGHT INTO ALWEN WEST ROAD, PROCEED INTO DORADO AVENUE, TURN RIGHT INTO NORTHERN PARK WAY, PROCEED INTO ALAMEIN ROAD, TURN LEFT INTO LANDSBOROUGH STREET, TURN RIGHT INTO BOOYSENS ROAD, PROCEED INTO SAUER STREET, TURN RIGHT INTO BOOYSENS ROAD, PROCEED INTO SAUER STREET, TURN RIGHT INTO BOOYSENS ROAD, PROCEED INTO ROCKY STREET, PROCEED INTO BREE STREET, TURN LEFT INTO END STREET, TURN RIGHT INTO ROCKY STREET, PROCEED INTO ERROR STREET, TURN RIGHT INTO STAIB STREET, PROCEED AND ENTER DOORNFONTEIN TAXI RANK, (CNR STAIB STREET AND ANGLE STREET), DROP OFF AND LOAD.

RETURN USING SAME ROUTE

7.1.1.1 KLIPSPRUIT WEST SHOPPING CENTER TAXI RANK (Origin), JOHANNESBURG/ NATURENA / DOORNFONTEIN/ SOUTHGATE (Destination) - GPOCJ(JSSTA)4007(10021M10021N00056763)FROM KLIPSPRUIT WEST SHOPPING CENTER TAXI RANK, LOAD, PROCEED INTO ST. ETIENNE STREET, TURN LEFT INTO KLIPSPRUIT VALLEY ROAD, PROCEED INTO MAIN ROAD, PROCEED INTO HOOF ROAD, PROCEED INTO JAN DE NECKER DRIVE, TURN RIGHT INTO ROAD FROM VEREENIGING, TURN RIGHT INTO UNKNOWN STREET, PROCEED INTO HEFER STREET, TURN LEFT INTO NICOL AVENUE, TURN RIGHT INTO UNKNOWN STREET, PROCEED INTO HEFER STREET, TURN RIGHT INTO JAN DE NECKER AVENUE, TURN LEFT INTO FLORA STREET, TURN RIGHT INTO MAIN ROAD, PROCEED INTO RIFLE RANGE ROAD, TURN LEFT INTO SHAKESPEARE AVENUE, TURN RIGHT INTO ALWEN WEST ROAD, PROCEED INTO DORADO ROAD, TURN RIGHT INTO NORTHERN PARKWAY ROAD, PROCEED INTO ALAMEIN ROAD, TURN LEFT INTO LANDSBOROUGH STREET, TURN RIGHT INTO BOOYSENS ROAD, PROCEED INTO SUAER STREET, PROCEED AND ENTER JOHANNESBURG METRO MALL TAXI RANK, DROP OFF AND LOAD.

RETURN USING SAME ROUTE

7.1.1.2 KLIPSPRUIT WEST SHOPPING CENTER TAXI RANK (Origin), JOHANNESBURG METRO MALL TAXI RANK (Destination) - GPOCJ(JSSTA)4007.A1(10021M1001RW00056764)FROM KLIPSPRUIT WEST SHOPPING CENTER TAXI RANK, LOAD, PROCEED INTO ST. ETIENNE STREET, TURN LEFT INTO KLIPSPRUIT VALLEY ROAD, TURN LEFT INTO FUSCIA ROAD, TURN RIGHT INTO BRIDGE ROAD, TURN LEFT INTO MAIN ROAD, TURN RIGHT INTO UNION AVENUE, PROCEED AND TURN LEFT INTO GOLDEN HIGHWAY, PROCEED AND JOIN N1 NORTH,

PROCEED AND JOIN N12 EAST, PROCEED AND JOIN M1 NORTH, PROCEED AND TURN LEFT INTO BOOYSENS ROAD, PROCEED INTO SAUER STREET, PROCEED AND ENTER JOHANNESBURG METRO MALL TAXI RANK, DROP OFF AND LOAD.

RETURN USING SAME ROUTE

7.1.1.2 SOUTHGATE MALL TAXI RANK (Origin), ENNERDALE 1ST AGAAT TAXI RANK (Destination) -GPOCJ(JSSTA)4005(1001YK10021J00056760)FROM SOUTHGATE MALL TAXI RANK, LOAD,TURN LEFT INTO RIFLE RANGE ROAD, PROCEED AND TURN RIGHT INTO COLUMBINE AVENUE, TURN LEFT INTO GOLDEN HIGHWAY, TURN RIGHT INTO R557, TURN RIGHT INTO JAMES STREET, TURN LEFT INTO CARINA ROAD, TURN LEFT INTO POSEIDON STREET, PROCEED AND TURN LEFT INTO PERCY STREET, TURN RIGHT INTO SEVENTH AVENUE, TURN LEFT INTO UNKNOWN STREET, PROCEED INTO OLIVEN STREET, PROCEED INTO GEORGE STREET, TURN LEFT INTO MIMETIET STREET, PROCEED AND ENTER AGAAT ROAD ENNERDALE TAXI RANK, DROP OFF AND LOAD.

RETURN USING SAME ROUTE

7.1.1.2 KLIPTOWN STATION TAXI RANK (Origin), KLIPTOWN INDUSTRY TAXI RANK (Destination) -GPOCJ(JSSTA)4006(10021K10021L00056762)FROM KLIPTOWN STATION TAXI RANK, LOAD, PROCEED INTO STOCKWELL AVENUE, TURN LEFT INTO EAST ROAD, TURN LEFT INTO KIMBERLEY AVENUE, TURN LEFT INTO CAVENDISH ROAD, TURN RIGHT INTO STOCKWELL AVENUE, DROP OFF AND LOAD,

RETURN BACK USING SAME ROUTE

7.1.1.2 SOUTHGATE MALL TAXI RANK (Origin), ELDORADO PARK EXTENSION 5 TAXI RANK / KLIPTOWN TAXI RANK / NATURENA (Destination) - GPCOJ(JSSTA)4004(1001YK10021I00056756)FROM SOUTHGATE MALL TAXI RANK, LOAD, PROCEED AND TURN RIGHT INTO COLUMBINE AVENUE, TURN LEFT INTO MAIN ROAD, TURN LEFT INTO FLORA STREET, TURN RIGHT INTO JAN DE NECKER AVENUE, TURN LEFT INTO MALTA ROAD, TURN RIGHT INTO HEFER STREET, TURN LEFT INTO NICOL AVENUE, TURN RIGHT INTO HEFER STREET, PROCEED AND TURN LEFT INTO NICOL AVENUE, TURN RIGHT INTO HEFER STREET, PROCEED AND TURN LEFT INTO ROAD FROM VEREENIGING, TURN LEFT INTO JAN DE NECKER AVENUE, PROCEED INTO HOOF ROAD, PROCEED AND ENTER ELDORADO PARK EXT. 5 TAXI RANK, DROP OFF AND LOAD.

RETURN USING SAME ROUTE

7.1.1.2 SOUTHGATE MALL TAXI RANK (Origin), ELDORADO PARK EXTENSION 5 TAXI RANK / KLIPTOWN TAXI RANK / NATURENA (Destination) - GPOCJ(JSSTA)4004.A1(1001YK10021I00056757)FROM SOUTHGATE MALL TAXI RANK, LOAD, PROCEED AND TURN RIGHT INTO COLUMBINE AVENUE, PROCEED AND LEFT INTO GOLDEN HIGHWAY, TURN RIGHT INTO HOOF ROAD, PROCEED AND ENTER ELDORADO PARK EXT. 5 TAXI RANK, DROP OFF AND LOAD.

RETURN BACK USING SAME ROUTE

7.1.1.2 KLIPTOWN (WALTER SISULU SQUARE TAXI RANK) / ELDORADO PARK (Origin), ORANGE FARM BLUE TAXI RANK (Destination) - GPCOJ(JSSTA)4002(10021G10021H00056753)FROM KLPTOWN WALTER SISULU SQUARE TAXI RANK, LOAD, PROCEED INTO MAIN ROAD, TURN RIGHT INTO BRIDGE ROAD, TURN LEFT INTO FUSCHIA ROAD, TURN RIGHT INTO KLIPSPRUIT VALLEY ROAD, PROCEED INTO R558, TURN LEFT INTO R557, TURN RIGHT INTO GOLDEN HIGHWAY, TURN LEFT INTO UNKNOWN STREET, PROCEED AND ENTER ORANGE FARM BLUE TAXI RANK, DROP OFF AND LOAD.

RETURNING USING SAME ROUTE:

7.1.1.2 KLIPTOWN (WALTER SISULU SQUARE TAXI RANK) / ELDORADO PARK (Origin), LENASIA TAXI RANK (Destination) - GPCOJ(JSSTA)4003(10021G10021P00056754)FROM KLIPTON WALTER SISULU SQUARE TAXI RANK, LOAD, PROCEED INTO MAIN ROAD, TURN RIGHT INTO BRIDGE ROAD, TURN LEFT INTO FUSCIA ROAD, TURN RIGHT INTO KLIPSPRUIT VALLEY ROAD, TURN RIGHT INTO NIRVANA DRIVE, TURN LEFT INTO LENASIA DRIVE, TURN LEFT INTO ROSE AVENUE, TURN RIGHT INTO ELAND STREET, TURN RIGHT INTO ANEMONE AVENUE, PROCEED AND ENTER LENASIA TAXI RANK, (CNR ANEMONE AVENUE AND GEMSBOK STREET), DROP OFF AND LOAD.

RETURN USING SAME ROUTE

7.1.1.2 ELDORADO PARK EXT 9 TAXI RANK / KLIPTOWN TAXI RANK (Origin), JOHANNESBURG DOORNFONTEIN TAXI RANK (Destination) - GPCOJ(JSSTA)4001(10021E10021F00056752)FROM ELDORADO PARK EXTENSION 9 TAXI RANK, LOAD, PROCEED INTO ST.VINCENT STREET, TURN LET INTO EAST ROAD, PROCEED INTO BOUNDARY

ROAD, TURN RIGHT INTO UNION AVENUE, TURN RIGHT INTO BUCKINGHAM AVENUE, TURN LEFT INTO ANYESBURY AVENUE, TURN RIGHT INTO SYD MOLENA STREET, TURN LEFT INTO GEORGE ELLIOT AVENUE, PROCEED AND TURN LEFT INTO CAVENDISH STREET, TURN RIGHT INTO UNION AVENUE, TURN RIGHT INTO MILNERTON STREET, TURN LEFT INTO MAPELABERG ROAD, TUN LEFT INTO WITTEBERG AVENUE, TURN RIGHT INTO UNION AVENUE, TURN LEFT INTO GOLDEN HIGHWAY, TURN RIGHT INTO MAIN ROAD, TURN RIGHT INTO COLUMBINE AVENUE, TURN LEFT INTO MINORTH, PROCEED AND RETURN LEFT INTO CROWNWOOD ROAD, TURN RIGHT INTO NORTHERN PARKWAY ROAD, PROCEED INTO ALEMEIN ROAD, TURN LEFT INTO LANDBROUGH STREET, TURN RIGHT INTO BOOYSENS ROAD, PROCEED INTO SAUER STREET, TURN RIGHT INTO BREE STREET, TURN LEFT INTO END STREET, TURN RIGHT INTO ROCKY STREET, PROCEED INTO ERROR STREET, TURN RIGHT INTO STAIB STREET, PROCEED AND ENTER DOORNFONTEIN TAXI RANK, (CNR. STAIB AND ANGLE STREET)

RETURN ROUTE:

FROM DOORNFONTEIN TAXI RANK, LOAD PROCEED INTO ANGLE STREET, TURN RIGHT INTO VAN BEEK STREET, TURN LEFT INTO ERROR STREET, TURN LEFT INTO HEIDELBERG STREET, PROCEED AND JOIN M2 WEST, PROCEED AND JOIN GOLDEN HIHGWAY, TURN RIGHT INTO UNION AVENUE, TURN LEFT INTO WITTEBERG AVENUE, TURN RIGHT INTO MAPELBERG ROAD, TURN RIGHT INTO MILNERTON STREET, TURN LEFT INTO UNION AVENUE, TURN LEFT INTO BOUNDARY ROAD, PROCEED INTO EAST ROAD, TURN RIGHT INTO ST. VINCENT STREET, PROCEED AND ENTER ELDORADO PARK EXT 9 TAXI RANK, DROP OFF AND LOAD.

1) AOGPGP0121338 2) XPL TINISE 7101020319082 3	3) 9395 EAST PARK, KAGISO, WESTRAND, 1754 KAGISO JHB BARA TRANSPORT SERVICES
4) LGPGP0115835 Transfer of OL	5) 1 x 13 (Seating)
6)	Gazette Number: GPGWR275(TRP) (04 Apr 2017)

7.1.) Proposed List of Routes

- 7.1.1.) Minibus taxi-type service
- 7.1.1.1. TSEPISONG LOCATION EXT 1 MAIN TAXI RANK (Origin), JOHANNESBURG (FRAZER STREET) TEMPORARY ALLOCATED STREET (Destination) - GPWRDMKJBTS0616(1001HI1001RY00053963)FROM TSIPISONG LOCATION EXT 1 MAIN TAXI RANK, PROCEED TO EXT 2 MAIN RANK PICK UP POINT, PROCEED AND TURN LEFT INTO TO IMPALA RD, TURN RIGHT INTO MAIN REEF RD, PROCEED PASS ROODEPOORT, PASS ROBERTSVILLE, PASS STORMHILL, PASS HIGH GATE SHOPPING CENTER, PROCEED WITH R41 PASS CRISIS, PAS FORDSBURG, PROCEDD PASS JHB CENTRAL POLICE STATION INTO MARKET STREET, TURN LEFT INTO SOUR STREET, PROCEED AND TURN RIGHT INTO BREE STREET, TURN RIGHT INTO FRAZER STREET, ENTER TEMPORARY ALLOCATED TAXI RANK.

RETURN TRIP, TURN RIGHT INTO JEPPE, TURN RIGHT INTO SAUER STREET, STRAIGHT ALONG QUEEN ELIZABERTH BRIDGE, PROCEED AND TURN LEFT INTO WOLMARANS STREET, PROCEED AND TURN RIGHT INTO MI SOUTH, TURN RIGHT INTO M2 WEST ROODEPORT, PROCEED INTO MAIN REEF ROAD. TURN LEFT INTO IMPALA AND RIGHT INTO TSEPISONG LOCATION EXT 2 PICK UP POINT AND PROCEED TO EXT 1 MAIN TAXI RANK.

ON BACKWARD TRIP PICK UP FROM HIGHGATE, FORWARD TRIP ONLY OFFLOAD FROM HIGHGATE TO JHB

7.1.1.2. TSEPISONG LOCATION EXT 1 MAIN TAXI RANK (Origin), LENASIA MAIN TAXI RANK (Destination) -GPWRDMKJBTS0617(1001HI1001HJ00053964)FROM TSEPISONG LOCATION EXT 1 MAIN TAXI RANK, PROCEED TO EXT 2 MAIN RANK PICK UP POINT, ENTER INTO IMPALA ROAD,PROCEED INTO R558, PASS GREEN VILLAGE AND PROTEA GLEN T-JUCTION, TURN LEFT INTO R559, CROSS POTCH ROAD. TURN LEFT INTO R558 TO LENZ/SYFERFONTEIN. PROCEED ON R558 LENS ROAD, CROSS OVER RAIL LINE AND TURN RIGHT INTO LENASIA DRIVE - INTO THE LENASIA STATION MAIN RANK ON THE LEFT. RETURN BACK THE SAME ROUTE

VARIOUS PICK-UPS AND DROP-OFFS ALONG THE ROAD TO AND FROM

7.1.1.3. LERATONG HOSPITAL MAIN TAXI RANK (Origin), JOHANNESBURG PARK CITY MAIN TAXI RANK (Destination) -GPWRDMKJBTS0601(1001H91001KS10053947)DEPART FROM LERATONG HOSPITAL MAIN TAXI RANK, TURN RIGHT INTO ADCOCK STREET, PROCEED TO THE INTERCECTION AND TURN LEFT INTO MAIN REEF ROAD, PROCEED PASS ROODEPOORT, PASS ROBERTSVILLE, PASS STORMHILL, PASS HIGH GATE SHOPPING CENTER, PROCEED WITH R41 PASS CRISIS, PAS FORDSBURG, PROCEDD PASS JHB CENTRAL POLICE STATION INTO MARKET STREET, TURN LEFT INTO SOUR STREET, PROCEED AND TURN RIGHT INTO BREE STREE, PROCEED AND TURN LEFT INTO RISSIK STREET, TURN RIGHT INTO DE VILLIERS STREET, TURN LEFT INTO WANDERES STREET, PROCEED INTO JHB PARK CITY MAIN TAXI RANK.

RETURN TRIP: TURN RIGHT INTO WONDERES STREET, TURN RIGHT INTO DE VILLIERS, TURN RIGHT INTO RISSKIK, PROCEED AND TURN LEFT INTO WOLMARANS STREET, PROCEED AND TURN RIGHT INTO MI SOUTH,

TURN RIGHT INTO M2 WEST ROODEPORT, PROCEED INTO MAIN REEF ROAD AND TURN RIGHT INTO ADCOCK STREET AND TURN LEFT INTO LERATONG HOSPITAL MAIN TAXI RANK DURING THE TRIPS, BOTH TO AND FROM THERE ARE DROP OFFS AND LOADS.

7.1.1.4. KRUGERSDORP STATION MAIN TAXI RANK (Origin), JOHANNESBURG PARK CENTRAL TAXI RANK/JACK MINCER (Destination) - GPWRDMKJBTS0602(1000CE1001KS10053948)DEPART FROM KRUGERSDORP STATION MAIN TAXI RANK,TURN RIGHT INTO MARKET STREET, PROCEED AND TURN RIGHT INTO LUIPARD STREET, PROCEED INTO MAIN ROAD, PROCEED AND PASS LUIPARDSVLEI STATION, PROCEED AND TURN RIGHT INTO ONDERKKERS ROAD, PROCEED RIGHT UP TO BRAAMFONTEIN, PROCEED INTO SMITH STREET, TURN RIGHT INTO HARRISON, TURN LEFT INTO DEVILLIERS, TURN LEFT INTO WONDERES AND LEFT INTO JHB PARK CITY MAIN TAXI RANK. BACK THE SAME ROUTE

DURING THE TRIPS, BOTH TO AND FROM THERE ARE DROP OFFS AND PICK-UPS, UP-TO AND AFTER HENDRIEK POTGIETER.

- 7.1.1.5. LERATONG HOSPITAL MAIN TAXI RANK (Origin), BARAGWANATH MAIN TAXI RANK (JOHANNESBURG) (Destination) - GPWRDMKJBTS0605(1001FB1001GE10053951)DEPART FROM LERATONG HOSPITAL MAIN TAXI RANK, TURN RIGHT INTO ADCOCK ROAD, PROCEED INTO IMPALA ROAD RIGHT THROUGH UP TO PROTEA GLEN, TURN LEFT BOULEVARD ROAD, PROCEED TO MDLALOSE ROAD, TURN RIGHT INTO NDABA STREET, TURN LEFT INTO M68, PROCEED RIGHT THROUGH UP TO BARAGWANATH HOSPTAL MAIN TAXI RANK. RETURN USING SAME ROUTE DURING THE TRIPS TO BARAGWANATH HOSPITAL MAIN TAXI RANK THERE IS ONLY OFFLOADING AND PICK-UPS ON RETURN TRIPS ONLY.
- 7.1.1.6. LERATONG HOSPITAL MAIN TAXI RANK (Origin), LENASIA STATION MAIN TAXI RANK (Destination) -GPWRDMKJBTS0607(1001FB1001HJ10053953)DEPART FROM LERATONG MAIN TAXI RANK, TURN RIGHT INTO ADCOCK ROAD, ENTER INTO IMPALA ROAD,PROCEED INTO R558, PASS GREEN VILLAGE AND PROTEA GLEN T-JUCTION, TURN LEFT INTO R559, CROSS POTCH ROAD. TURN LEFT INTO R558 TO LENZ/SYFERFONTEIN. PROCEED ON R558 LENS ROAD, CROSS OVER RAIL LINE AND TURN RIGHT INTO LENASIA DRIVE - INTO THE LENASIA STATION MAIN RANK ON THE LEFT. VARIOUS PICK-UPS AND DROP-OFFS ALONG THE ROAD TO AND FROM
- 7.1.1.7. SWANNEVILLE (LUSAKA) EXT 2&3 MAIN TAXI RANK (Origin), KRUGERSDORP PRETORIA STREET MAIN TAXI RANK (Destination) - GPWRDMKJBTS0610(1001HF1001GA00053956)FROM SWANNEVILLE (LUSAKA) MAIN TAXI RANK EXT 2 & 3, TURN RIGHT INTO FIRST AVENUE, PROCEED TO THE T-JUNCTION AND TURN RIGHT INTO R41, TURN LEFT INTO M13, PROCEED TO R28 AND TURN LEFT, TURN RIGHT INTO MONUMENT STREET, TURN RIGHT INTO KRUGER STREET, TURN LEFT INTO COMMISSIONER STREET, TURN RIGHT INTO FOUNTAIN STREET AND ENTER THE KRUGERSDORP PRETORIA STREET MAIN TAXI RANK.

RETURN TRIP

FROM KRUGERSDORP PRETORIA STREET MAIN TAXI RANK, TURN LEFT INTO PRETOIA STREET, TURN RIGHT INTO PARDEKRAAL AVENUE, PROCEED TO M13, TURN RIGHT INTO MAIN REEF RD R41, TURN LEFT INTO FIRST AVE, TURN RIGHT INTO THIRD AVE LEADING TO THE SWANNEVILLE (LUSAKA) MAIN TAXI RANK EXT 2 AND 3

FORWAD PICK UP ALONG THE ROUTE TO KRUGERSDORP, ON RETURN TRIP START PICK UP FROM M13.

7.1.1.8. SWANNEVILLE (LUSAKA) EXT 2&3 MAIN TAXI RANK (Origin), KRUGERSDORP (PRETORIUS STREET) TAXI RANK (Destination) - GPWRDMKJBTS0614(1001HF1000CE00053960)FROM RIETVLEI EXT 1 VIA EXT 2 & 3, TURN RIGHT INTO MAIN REEF ROAD, LEFT INTO K13 TO KRUGERSDORP, PRETORIUS STREET TAXI RANK. SAME IN RETURN

CANCELLED REFER TO ROUTE WRDM0152

1) AOGPGP0121339 2) GRAZELDA JOLEEN FOSTER 9 7406200170084	3) P O BOX 6505, MEYERSDAL, MEYERSDAL, 1442 JOHANNESBURG SOUTHERN SUBURBS TRANSPORT SERVICES
4) LGPGP0171056 Transfer of OL6)	5) 1 x 15 (Seating) Gazette Number: GPGWR275(TRP) (04 Apr 2017)
7.1.) Proposed List of Routes7.1.1.) Minibus taxi-type service	

7.1.1.1. ELDORADO PARK EXT 9 TAXI RANK / KLIPTOWN TAXI RANK (Origin), JOHANNESBURG DOORNFONTEIN TAXI

RANK (Destination) - GPCOJ(JSSTA)4001(10021E10021F00056752)FROM ELDORADO PARK EXTENSION 9 TAXI RANK, LOAD, PROCEED INTO ST.VINCENT STREET, TURN LET INTO EAST ROAD, PROCEED INTO BOUNDARY ROAD, TURN RIGHT INTO UNION AVENUE, TURN RIGHT INTO BUCKINGHAM AVENUE, TURN LEFT INTO ANYESBURY AVENUE, TURN RIGHT INTO SYD MOLENA STREET, TURN LEFT INTO GEORGE ELLIOT AVENUE, PROCEED AND TURN LEFT INTO CAVENDISH STREET, TURN RIGHT INTO UNION AVENUE, TURN RIGHT INTO MILNERTON STREET, TURN LEFT INTO MAPELABERG ROAD, TUN LEFT INTO WITTEBERG AVENUE, TURN RIGHT INTO UNION AVENUE, TURN LEFT INTO GOLDEN HIGHWAY, TURN RIGHT INTO MAIN ROAD, TURN RIGHT INTO COLUMBINE AVENUE, TURN LEFT INTO GOLDEN HIGHWAY, TURN RIGHT INTO MAIN ROAD, TURN RIGHT INTO COLUMBINE AVENUE, TURN LEFT INTO MORTH, PROCEED AND RETURN LEFT INTO CROWNWOOD ROAD, TURN RIGHT INTO NORTHERN PARKWAY ROAD, PROCEED INTO ALEMEIN ROAD, TURN LEFT INTO LANDBROUGH STREET, TURN RIGHT INTO BOOYSENS ROAD, PROCEED INTO SAUER STREET, TURN RIGHT INTO BREE STREET, TURN LEFT INTO END STREET, TURN RIGHT INTO ROCKY STREET, PROCEED INTO ERROR STREET, TURN RIGHT INTO STAIB STREET, PROCEED AND ENTER DOORNFONTEIN TAXI RANK, (CNR. STAIB AND ANGLE STREET)

RETURN ROUTE:

FROM DOORNFONTEIN TAXI RANK, LOAD PROCEED INTO ANGLE STREET, TURN RIGHT INTO VAN BEEK STREET, TURN LEFT INTO ERROR STREET, TURN LEFT INTO HEIDELBERG STREET, PROCEED AND JOIN M2 WEST, PROCEED AND JOIN GOLDEN HIHGWAY, TURN RIGHT INTO UNION AVENUE, TURN LEFT INTO WITTEBERG AVENUE, TURN RIGHT INTO MAPELBERG ROAD, TURN RIGHT INTO MILNERTON STREET, TURN LEFT INTO UNION AVENUE, TURN LEFT INTO BOUNDARY ROAD, PROCEED INTO EAST ROAD, TURN RIGHT INTO ST. VINCENT STREET, PROCEED AND ENTER ELDORADO PARK EXT 9 TAXI RANK, DROP OFF AND LOAD.

7.1.1.2. KLIPTOWN (WALTER SISULU SQUARE TAXI RANK) / ELDORADO PARK (Origin), ORANGE FARM BLUE TAXI RANK (Destination) - GPCOJ(JSSTA)4002(10021G10021H00056753)FROM KLPTOWN WALTER SISULU SQUARE TAXI RANK, LOAD, PROCEED INTO MAIN ROAD, TURN RIGHT INTO BRIDGE ROAD, TURN LEFT INTO FUSCHIA ROAD, TURN RIGHT INTO KLIPSPRUIT VALLEY ROAD, PROCEED INTO R558, TURN LEFT INTO R557, TURN RIGHT INTO GOLDEN HIGHWAY, TURN LEFT INTO UNKNOWN STREET, PROCEED AND ENTER ORANGE FARM BLUE TAXI RANK, DROP OFF AND LOAD.

RETURNING USING SAME ROUTE:

7.1.1.3. KLIPTOWN (WALTER SISULU SQUARE TAXI RANK) / ELDORADO PARK (Origin), LENASIA TAXI RANK (Destination) - GPCOJ(JSSTA)4003(10021G10021P00056754)FROM KLIPTON WALTER SISULU SQUARE TAXI RANK, LOAD, PROCEED INTO MAIN ROAD, TURN RIGHT INTO BRIDGE ROAD, TURN LEFT INTO FUSCIA ROAD, TURN RIGHT INTO KLIPSPRUIT VALLEY ROAD, TURN RIGHT INTO NIRVANA DRIVE, TURN LEFT INTO LENASIA DRIVE, TURN LEFT INTO ROSE AVENUE, TURN RIGHT INTO ELAND STREET, TURN RIGHT INTO ANEMONE AVENUE, PROCEED AND ENTER LENASIA TAXI RANK, (CNR ANEMONE AVENUE AND GEMSBOK STREET), DROP OFF AND LOAD.

RETURN USING SAME ROUTE

7.1.1.4. SOUTHGATE MALL TAXI RANK (Origin), ELDORADO PARK EXTENSION 5 TAXI RANK / KLIPTOWN TAXI RANK / NATURENA (Destination) - GPCOJ(JSSTA)4004(1001YK10021I00056756)FROM SOUTHGATE MALL TAXI RANK, LOAD, PROCEED AND TURN RIGHT INTO COLUMBINE AVENUE, TURN LEFT INTO MAIN ROAD, TURN LEFT INTO FLORA STREET, TURN RIGHT INTO JAN DE NECKER AVENUE, TURN LEFT INTO MALTA ROAD, TURN RIGHT INTO HEFER STREET, TURN LEFT INTO NICOL AVENUE, TURN RIGHT INTO HEFER STREET, PROCEED AND TURN LEFT INTO NICOL AVENUE, TURN RIGHT INTO HEFER STREET, PROCEED AND TURN LEFT INTO ROAD FROM VEREENIGING, TURN LEFT INTO JAN DE NECKER AVENUE, PROCEED INTO HOOF ROAD, PROCEED AND ENTER ELDORADO PARK EXT. 5 TAXI RANK, DROP OFF AND LOAD.

RETURN USING SAME ROUTE

7.1.1.5. SOUTHGATE MALL TAXI RANK (Origin), ELDORADO PARK EXTENSION 5 TAXI RANK / KLIPTOWN TAXI RANK / NATURENA (Destination) - GPOCJ(JSSTA)4004.A1(1001YK10021I00056757)FROM SOUTHGATE MALL TAXI RANK, LOAD, PROCEED AND TURN RIGHT INTO COLUMBINE AVENUE, PROCEED AND LEFT INTO GOLDEN HIGHWAY, TURN RIGHT INTO HOOF ROAD, PROCEED AND ENTER ELDORADO PARK EXT. 5 TAXI RANK, DROP OFF AND LOAD.

RETURN BACK USING SAME ROUTE

7.1.1.6. SOUTHGATE MALL TAXI RANK (Origin), ENNERDALE 1ST AGAAT TAXI RANK (Destination) -GPOCJ(JSSTA)4005(1001YK10021J00056760)FROM SOUTHGATE MALL TAXI RANK, LOAD, TURN LEFT INTO RIFLE RANGE ROAD, PROCEED AND TURN RIGHT INTO COLUMBINE AVENUE, TURN LEFT INTO GOLDEN HIGHWAY, TURN RIGHT INTO R557, TURN RIGHT INTO JAMES STREET, TURN LEFT INTO CARINA ROAD, TURN LEFT INTO POSEIDON STREET, PROCEED AND TURN LEFT INTO PERCY STREET, TURN RIGHT INTO SEVENTH AVENUE, TURN LEFT INTO UNKNOWN STREET, PROCEED INTO OLIVEN STREET, PROCEED INTO GEORGE STREET, TURN LEFT INTO MIMETIET STREET, PROCEED AND ENTER AGAAT ROAD ENNERDALE TAXI RANK, DROP OFF AND LOAD.

RETURN USING SAME ROUTE

7.1.1.7. KLIPTOWN STATION TAXI RANK (Origin), KLIPTOWN INDUSTRY TAXI RANK (Destination) -GPOCJ(JSSTA)4006(10021K10021L00056762)FROM KLIPTOWN STATION TAXI RANK, LOAD, PROCEED INTO STOCKWELL AVENUE, TURN LEFT INTO EAST ROAD, TURN LEFT INTO KIMBERLEY AVENUE, TURN LEFT INTO CAVENDISH ROAD, TURN RIGHT INTO STOCKWELL AVENUE, DROP OFF AND LOAD,

RETURN BACK USING SAME ROUTE

7.1.1.8. KLIPSPRUIT WEST SHOPPING CENTER TAXI RANK (Origin), JOHANNESBURG/ NATURENA / DOORNFONTEIN/ SOUTHGATE (Destination) - GPOCJ(JSSTA)4007(10021M10021N00056763)FROM KLIPSPRUIT WEST SHOPPING CENTER TAXI RANK, LOAD, PROCEED INTO ST. ETIENNE STREET, TURN LEFT INTO KLIPSPRUIT VALLEY ROAD, PROCEED INTO MAIN ROAD, PROCEED INTO HOOF ROAD, PROCEED INTO JAN DE NECKER DRIVE, TURN RIGHT INTO ROAD FROM VEREENIGING, TURN RIGHT INTO UNKNOWN STREET, PROCEED INTO HEFER STREET, TURN LEFT INTO NICOL AVENUE, TURN RIGHT INTO HEFER STREET, TURN LEFT INTO MALTER STREET, TURN RIGHT INTO JAN DE NECKER AVENUE, TURN LEFT INTO FLORA STREET, TURN RIGHT INTO MAIN ROAD, PROCEED INTO RIFLE RANGE ROAD, TURN LEFT INTO SHAKESPEARE AVENUE, TURN RIGHT INTO ALWEN WEST ROAD, PROCEED INTO DORADO ROAD, TURN RIGHT INTO NORTHERN PARKWAY ROAD, PROCEED INTO ALAMEIN ROAD, TURN LEFT INTO LANDSBOROUGH STREET, TURN RIGHT INTO BOOYSENS ROAD, PROCEED INTO SUAER STREET, PROCEED AND ENTER JOHANNESBURG METRO MALL TAXI RANK, DROP OFF AND LOAD.

RETURN USING SAME ROUTE

7.1.1.9. KLIPSPRUIT WEST SHOPPING CENTER TAXI RANK (Origin), JOHANNESBURG METRO MALL TAXI RANK (Destination) - GPOCJ(JSSTA)4007.A1(10021M1001RW00056764)FROM KLIPSPRUIT WEST SHOPPING CENTER TAXI RANK, LOAD, PROCEED INTO ST. ETIENNE STREET, TURN LEFT INTO KLIPSPRUIT VALLEY ROAD, TURN LEFT INTO FUSCIA ROAD, TURN RIGHT INTO BRIDGE ROAD, TURN LEFT INTO MAIN ROAD, TURN RIGHT INTO UNION AVENUE, PROCEED AND TURN LEFT INTO GOLDEN HIGHWAY, PROCEED AND JOIN N1 NORTH, PROCEED AND JOIN N12 EAST, PROCEED AND JOIN M1 NORTH, PROCEED AND TURN LEFT INTO SAUER STREET, PROCEED AND ENTER JOHANNESBURG METRO MALL TAXI RANK, DROP OFF AND LOAD.

RETURN USING SAME ROUTE

7.1.1.1 FREEDOM PARK (SHOPRITE) TAXI RANK (Origin), LENASIA TAXI RANK (Destination) -GPOCJ(JSSTA)4008(10021010021P00056765)FREEDOM PARK SHOPRITE TAXI RANK, LOAD, PROCEED INTO JAN DE NECKER DRIVE, PROCEED INTO HOOF ROAD, TURN LEFT INTO CONCORDE ROAD, PROCEED INTO CAVENDISH ROAD, TURN RIGHT INTO KIMBERLEY AVENUE, TURN RIGHT INTO EAST ROAD, TURN LEFT INTO MAIN ROAD, PROCEED INTO KLIPSPRUIT VALLEY ROAD, TIRN RIGHT INTO NIRVANA DRIVE, TURN LEFT INTO LENASIA DRIVE, TURN LEFT INTO ROSE AVENUE, TURN RIGHT INTO ELAND STREET, TURN LEFT INTO ANEMONE AVENUE, PROCEED AND ENTER LENASIA TAXI RANK. (CNR ANEMONE AVENUE AND GEMSBOK STREET)

RETURN USING SAME ROUTE

7.1.1.1 SOUTHGATE MALL TAXI RANK (Origin), JOHANNESBURG DOORNFONTEIN TAXI RANK/ BRAAMFONTEIN/ COMMISSIONER STREET TAXI RANK (Destination) - GPOCJ(JSSTA)4009(1001YK10021T00056766)FROM SOUTHGATE MALL TAXI RANK, LOAD, TURN RIGHT INTO RIFLE RANGE ROAD, TURN LEFT INTO SHAKESPEARE AV EVENUE, TURN RIGHT INTO ALWEN WEST ROAD, PROCEED INTO DORADO AVENUE, TURN RIGHT INTO NORTHERN PARK WAY, PROCEED INTO ALAMEIN ROAD, TURN LEFT INTO LANDSBOROUGH STREET, TURN RIGHT INTO BOOYSENS ROAD, PROCEED INTO SAUER STREET, TURN RIGHT INTO BOOYSENS ROAD, PROCEED INTO SAUER STREET, TURN RIGHT INTO BOOYSENS ROAD, PROCEED INTO ROCKY STREET, PROCEED INTO BREE STREET, TURN LEFT INTO END STREET, TURN RIGHT INTO ROCKY STREET, PROCEED INTO ERROR STREET, TURN RIGHT INTO STAIB STREET, PROCEED AND ENTER DOORNFONTEIN TAXI RANK, (CNR STAIB STREET AND ANGLE STREET), DROP OFF AND LOAD.

RETURN USING SAME ROUTE

7.1.1.1 ZAKARIA PARK TAXI RANK (Origin), JOHANNESBURG METRO MALL TAXI RANK (Destination) -GPOCJ(JSSTA)4010(10021U1001RW00056767)FROM ZAKARIA PARK TAXI RANK, LOAD, PROCEED INTO TUMERIC AVENUE, PROCEED INTO CHILLE STREET, TURN RIGHT INTO GOLDEN HIGHWAY, TURN RIGHT INTO JAN DE NECKER DRIVE, PROCEED INTO OLD VEREENIGING ROAD, TURN RIGHT INTO GOLDEN HIGHWAY, TURN RIGHT INTO COLUMBINE AVENUE, TURN LEFT INTO M1 NORTH, PROCEED AND TURN LEFT INTO BOOYSENS ROAD, PROCEED INTO SAUER STREET, PROCEED AND ENTER JOHANNESBURG METRO MALL TAXI RANK, DROP OFF AND LOAD

RETURN USING SAME ROUTE

7.1.1.1 FREEDOM PARK TAXI RANK (Origin), ORANGE FARM BLUE TAXI RANK (Destination) -GPOCJ(JSSTA)4011(10021V10021H00056768)FREEDOM PARK SHOPRITE TAXI RANK, LOAD, PROCEED INTO JAN DE NECKER DRIVE, PROCEED INTO HOOF ROAD, TURN LEFT INTO CONCORDE ROAD, PROCEED INTO CAVENDISH ROAD, PROCEED AND TURN RIGHT INTO GOLDEN HIGHWAY, TURN LEFT INTO UNKNOWN STREET, PROCEED AND ENTER ORANGE FARM BLUE TAXI RANK. DROP OFF AND LOAD

RETURN ROUTE

FROM ORANGE FARM BLUE TAXI RANK, LOAD, TURN RIGHT INTO UNKNOWN STREET, TURN RIGHT INTO GOLDEN HIGHWAY, TURN LEFT INTO UNKNOWN ROAD, PROCEED INTO CAVENDISH ROAD, PROCEED AND TURN RIGHT INTO HOOF ROAD, PROCEED INTO JAN DE NECKER DRIVE, PROCEED AND ENTER FREEDOM PARK TAXI RANK, DROP OFF AND LOAD.

7.1.1.1 KLIPTOWN POST OFFICE WALTER SISULU SQUARE TAXI RANK / ELDORADO PARK (Origin), FREEDOM PARK KLIPTOWN TAXI RANK / NATURENA (Destination) - GPOCJ(JSSTA)4012(10021W10021X00056769)FROM KLIPTOWN WALTER SISULU SQUARE TAXI RANK, LOAD, PROCEED INTO UNION AVENUE, TURN RIGHT INTO MILNERTON STREET, TURN LEFT INTO MAPELABERG ROAD, TURN LEFT INTO WITTERBERG AVENUE, TURN RIGHT INTO UNION AVENUE, TURN LEFT INTO GOLDEN HIGHWAY, TURN LEFT INTO JAN DE NECKER DRIVE, TURN LEFT INTO PARKWAY DRIVE, PROCEED INTO CONVENYOR ROAD, TURN RIGHT INTO FURNACE STREET, TURN RIGHT INTO FOUNDRY STREET, TURN RIGHT INTO FURNACE, TURN RIGHT INTO FOUNDRY STREET, TURN RIGHT INTO FURNACE STREET, TURN RIGHT INTO CONVERYOR ROAD, PROCEED INTO PARKWAY DRIVE, PROCEED INTO AVENUE NOTO PARKWAY DRIVE, TURN RIGHT INTO FURNACE STREET, TURN RIGHT INTO FOUNDRY STREET, TURN RIGHT INTO PARKWAY DRIVE, TURN RIGHT INTO CONVERYOR ROAD, PROCEED INTO PARKWAY DRIVE, TURN RIGHT INTO CONVERYOR ROAD, PROCEED INTO PARKWAY DRIVE, TURN RIGHT INTO GAUD, PROCEED INTO CAVENDISH ROAD, TURN RIGHT INTO KIMBERLEY AVENUE, TURN RIGHT INTO EAST ROAD, PROCEED INTO CAVENDISH ROAD, PROCEED AND ENTER FREEDOM PARK KLIPTOWN TAXI RANK, DROP OFF AND LOAD.

RETURN USING SAME ROUTE

7.1.1.1 SLOVO PARK TAXI RANK / ELDORADO PARK (Origin), JOHANNESBURG METRO MALL TAXI RANK / BRAAMFONTEIN (Destination) - GPCOJ(JSSTA)4013(10021Y10021Z00056770)FROM SLOVO PARK TAXI RANK, LOAD, PROCEED INTO STOCKWELL AVENUE, TURN LEFT INTO CONCORDE TURN RIGHT INTO HOOF ROAD, GOLDEN HIGHWAY, PROCEED AND JOIN M1 NORTH, PROCEED AND TURN LEFT INTO BOOYSENS ROAD, PROCEED STRAIGHT INTO SAUER STREET, PROCEED AND ENTER JOHANNESBURG METRO MALL TAXI RANK, DROP OFF AND LOAD

RETURN ROUTE

FROM JOHANNESBURG METRO MALL TAXI RANK, LOAD, PROCEED AND TURN RIGHT INTO PIM STREET, TURN RIGHT INTO SIMMONDS STREET, TURN RIGHT INTO ANDERSON STREET, TURN LEFT INTO SAUER STREET, PROCEED INTO BOOYSENS ROAD, PROCEED INTO KIMBERLEY ROAD, PROCEED INTO M1 NORTH, PROCEED INTO GOLDEN HIGHWAY, TURN RIGHT INTO HOOF ROAD, TURN LEFT INTO CONCORDE ROAD, TURN RIGHT INTO STOCKWELL AVENUE, PROCEED AND ENTER SLOVO PARK TAXI RANK, DROP OFF AND LOAD.

7.1.1.1 KLIPTOWN TAXI RANK / ELDORADO PARK (Origin), TO NASREC FNB SOCCER STADIUM/ ORMONDE VIEW / AEROTON (Destination) - GPCOJ(JSSTA)4014(10022010022100056771)FROM KLIPTOWN/ ELDORADO PARK TAXI RANK, LOAD, PROCEED ON TO UNION ROAD. TURN LEFT INTO THE GOLDEN HIGHWAY AND PROCEED ON THE R553 JOINING ADCOCK INGHAM AND TURN RIGHT JOINING NASREC ROAD. PROCEED LEFT DOWN NASREC ROAD PASSING THE EXIBITION CENTRE AND TURN LEFT INTO NASREC.

RETURN ON SAME ROUTE

7.1.1.1 KLIPTOWN TAXI RANK / ELDORADO PARK (Origin), TO EDGARDALE TAXI RANK (Destination) -GPCOJ(JSSTA)4015(10022010022200056772)PROCEED ON THE N1 NORTH TAKE ROODEPOORT TURN OFF LEFT AND JOINS IN TO MAIN REEF ROAD TURN INTO PRESS STREET JOIN UP WITH LOKOMOTIVE STREET TURN LEFT FROM LOKOMOTIVE STREET TURN LEFT INTO HOOP STREET LEADING UP TO EDGARDALE.

RETURN ON SAME ROUTE.

7.1.1.1 KLIPTOWN TAXI RANK / ELDORADO PARK (Origin), TO VLAKFONTEIN TAXI RANK (Destination) -GPCOJ(JSSTA)4016(10022010022300056773)FROM KLIPTOWN TAXI RANK PROCEED TO UNION ROAD AT KLIPTOWN POST OFFICE. AT POST OFFICE TURN RIGHT INTO BOUNDRY ROAD PROCEED DOWN TO NANCEFIELD INDUSTRIAL AREA JOINING THE GOLDEN HIGHWAY. AT GOLDEN HIGHWAY TURN RIGHT AND

PROCEED TO EIKENHOF FOURWAY STOP. AT FOURWAY STOP AT EIKENHOF PROCEED ON THE GOLDEN HIGHWAY UP TO ZACHARIA PARK. AT ZACHARIA PARK FILLING STATION (CALTEX) TURN LEFT OFF THE GOLDEN HIGHWAY ONTO TUMARIC DRIVE. DRIVE STRAIGHT AND TURN RIGHT ONTO CLOVE DRIVE PROCEED STRAIGHT AND TURN RIGHT IN BORAGE STREET. DRIVES ALONG THE ROAD UNTIL BY THE T-JUNCTION TURN LEFT INTO VLAKFONTEIN. NEXT TO JUNCTION TURN LEFT INTO THE NEXT INTERSECTION AT THE TERMINAL.

RETURN TRIP THE SAME

7.1.1.1 NATURENA TAXI RANK/ SUNCITY (Origin), DOORNFONTEIN INFORMAL TAXI RANK (Destination) -GPCOJ(JSSTA)4024(10022D10022600056784)FROM NATURENA TAXI RANK, LOAD, TURN RIGHT INTO JAN DE NECKER STREET, RIGHT INTO MAIN RAOD, PROCEED ONTO RIFLE RANGE ROAD, TURN LEFT ONTO SHAKEPEARE ROAD, PROCEED ONTO NORTHERN PARKWAY ROAD PROCEED PASS GOLD REEF CITY , PROCEED ONTO ALEMEIN STREET, TURN LEFT ONTO LANDSBROUGH ROAD, TURN RIGHT ONTO BOOYSENS ROAD, PROCEED ONTO SAUER STREET, TURN RIGHT ONTO BREE STREET UNTIL DOORNFONTEIN TAXI RANK

RETURN TRIP THE SAME

7.1.1.2 VLAKFONTEIN TAXI RANK (Origin), SOUTHGATE MALL TAXI RANK (Destination) -GPCOJ(JSSTA)4025(10020R1001YK00058553)FROM VLAKFONTEIN TAXI RANK, LOAD, TURN RIGHT INTO GOLDEN HIGHWAY, PROCEED AND PASS ELDORADO PARK, DEVLAND, VIKING AND TURN RIGHT INTO COLUMBINE AVENUE, TURN LEFT INTO SOUTHGATE MALL TAXI RANK, DROP OFF AND LOAD.

RETURN USING SAME ROUTE

FROM VLAKFONTEIN TURN RIGHT INTO GOLDEN HIGHWAY, PROCEED INTO JAN DE NECKER, TURN RIGHT INTO HEFER ROAD, PROCEED INTO NATURENA, TURN LEFT INTO MALTA ROAD,TURN RIGHT INTO JAN DE NECKER ROAD, TURN LEFT INTO FLORA STREET, TURN RIGHT INTO MAIN ROAD, TURN RIGHT INTO COLUMBINE ROAD, TURN LEFT INTO SOUTHGATE.

- 7.1.1.2 KLIPSPRUIT WEST TAXI RANK (Origin), BRAAMFONTEIN INFORMAL TAXI RANK (Destination) -GPCOJ(JSSTA)4017(10022410022500056774)FROM KLIPSPRUIT WEST SHOPPING CENTER TAXI RANK, LOAD, PROCEED INTO ST.ETTIENNE STREET, TURN LEFT INTO KLIPSPRUIT VALLEY ROAD, PROCEED INTO MAIN ROAD, PROCEED INTO HOOF ROAD, PROCEED INTO JAN DE NECKER DRIVE, TURN RIGHT INTO ROAD FROM VEREENIGING, TURN RIGHT INTO UNKNOWN STREET, PROCEED INTO HEFER STREET, TURN LEFT INTO NICOL AVENUE, TURN RIGHT INTO HEFER STREET, TURN LEFT INOT MALTA STREET, TURN RIGHT INTO JAN DER NECKER AVENUE, TURN LEFT INTO FLORA STREET, TURN RIGHT INTO ALWEN WEST STREET, PROCEED INTO DORADO, TURN LEFT INTO SHAKESPEARE AVENUE, TURN RIGHT INTO ALWEN WEST STREET, PROCEED INTO DORADO ROAD, TURN RIGHT INTO NORTHERN PARKWAY ROAD, PROCEED INTO ALEMIEN ROAD, TURN RIGHT INTO LANDSBROUGH STREET, TURN RIGHT INTO BOOYSENS ROAD, PROCEED INTO SAUER STREET RIGHT INTO DE KORTE UNTIL STATION ROAD, TURNING LEFT AT STATION ROAD AND RIGHT INTO WOLMARANS AND RIGHT ONTO THE M1 SOUTH ON RAMP RETURN TRIP.
- 7.1.1.2 FREEDOM PARK TAXI RANK (Origin), DOORNFONTEIN INFORMAL TAXI RANK (Destination) -GPCOJ(JSSTA)4018(10021V10022600056775)FROM FREEDOM PARK OLD VEREENIN\GING ROAD INTO GOLDEN HIGHWAY PASS (SUNCITY) DIEPLKOOF PRISON VIA MEREDALE MAIN ROAD INTO SOUTHGATE VIA RIFLE RANGE, LEFT INTO SHAKESPEARE, INTO ALWEN WEST PASS WITPOS AND GOLD REEF CITY, SOUTHDALE SHOPPING CENTRE, BOOYSENS ROAD VIA SELBY INTO SAUER STREET, RIGHT INTO BREE STREET, PROCEED TO DOORNFONTEIN.

ALTERNATIVELY FROM BREE STREET, TURN LEFT INTO RISSIK STREET, TURN LEFT INTO DE KORTE STREET, PROCEED TO BRAAMFONTEIN, DROP OFF AND LOAD.

- 7.1.1.2 SOUTHGATE SHOPPING CENTER TAXI RANK (Origin), ELDORADO PARK/ KLIPTOWN TAXI RANK (Destination) -GPCOJ(JSSTA)4019(10022710022800056776)FROM SOUTHGATE VIA NATURENA ONTO MAIN ROAD TO 2 ALTERNATIVE TURNS. STRAIGHT WITH MAIN ROAD OR RIGHT INTO COLUMBINE, LEFT ONTO GOLDEN HIGHWAY, DOWN MAIN ROAD, LEFT AT FLORA STREET, INTO NATURENA, THROUGH TO OLD VEREENIGING ROAD, TO FREEDOM PARK ACROSS GOLDEN HIGHWAY, INTO MAIN ROAD, INTO EXTENSION AND KLIPSPRUIT WEST, GOLDEN HIGHWAY, PAS DEVLAND, TURN RIGHT AT UNION ROAD TO ELDORADO EXTENSION 2, 6, 7, PROCEED TO KLIPTOWN AND KLIPSPRUIT WEST, DROP OFF AND LOAD.
- 7.1.1.2 KLIPSPRUIT WEST TAXI RANK (Origin), SOUTHGATE SHOPPING CENTER TAXI RANK (Destination) -GPCOJ(JSSTA)4020(10022410022700056778)FROM KLIPSPRUIT WEST SHOPPING CENTRE VIA UNION ROAD, ST. ETTIENE STREET VIA FUSCHIA ROAD, INTO BRIDGE STREET VIA KLIPTOWN POST OFFICE, UNION ROAD

ONTO GOLDEN HIGHWAY TURN LEFT INTO GOLDEN HIGHWAY, PASS DEVELAND, DIEPKLOOF PRISON, PROCEED TO SOUTHGATE MALL, DROP OFF AND LOAD.

7.1.1.2 ELDORADO PARK/ KLIPTOWN TAXI RANK (Origin), JOHANNESBURG / DOORNFONTEIN/ BRAAMFONTEIN (Destination) - GPCOJ(JSSTA)4021(10022810022900056779)FROM EXTENSION 9 KLIPSPRUIT WEST, EXECTRA INTO MAIN ROAD, CROSSING GOLDEN HIGHWAY INTO FREEDOM PARK ALONG OLD VEREENIGING ROAD. RIGHT INTO NATURENA EXTENSION VIA FLORA STREET, STRIAGHT INTO SUNCITY DIEPKLOOF PRISON, INTO MAIN ROAD TO SOUTHGATE SHOPPING CENTRE, INTO RIFLE RANGE ROAD, LEFT INTO SHAKSPEARE VIA WITSPOS, GOLD REEF CITY INTO SOUTHDALE SHOPPING CENTRE, LEFT INTO LANDSBOROUGH STREET, INTO BOOYSENS ROAD, TO SELBY INTO SAUER STREET, RIGHT INTO BREE STREET, PROCEED TO DOORNFONTEIN.

ALTERNATIVELY FROM BREE STREET, TURN LEFT INTO RISSIK STREET, TURN LEFT INTO DE KORTE STREET, PROCEED TO BRAAMFONTEIN, DROP OFF AND LOAD.

7.1.1.2 SOUTHGATE SHOPPING CENTER TAXI RANK (Origin), CORRONATIONVILLE TAXI RANK (Destination) -GPCOJ(JSSTA)4022(10022710022A00056780)EXIT SOUTHGATE ONTO RIFLE RANGE ROAD TURNING RIGHT, PROCEED TURNING LEFT ONTO NASREC ROAD, PROCEED PAST FNB STADIUM, PROCEED STRIGHT UP TO MAIN REEF ROAD, TURN LEFT ON MAIN REEF ROAD, TURN RIGHT AT LINK ROAD, PROCEED TO NEWCLARE ROAD, PROCEEDING ON PRICE STREET, TURN RIGHT INTO FUEL ROAD, TURN RIGHT INTO OUDSHORING STREET AT THE TAXI RANK.

RETURN TRIP THE SAME.

7.1.1.2 BUSHKOPPIES ELDORADO PARK (Origin), JOHANNESBURG BRAAMFONTEIN (Destination) -GPCOJ(JSSTA)4023(10022B10022C00056782)FROM BUSHKOPPIES TAXI RANK ON THE CORNER OF STOCKWELL AND PALMERSTON STREET, PROCEED ON STEVE WEG, THROUGH BUSHKOPPIES ESTATES, TURNING LEFT INTO MALBOROUGH STREET, JOINING CONCORDE ROAD, TURNING RIGHT ONTO CONCORDE ROAD, JOINING MAIN ROAD, TURN RIGHT, PROCEED UP TO GOLDEN HIGHWAY PROCEED AND JOIN N1 NORTH, PROCEED AND JOIN N12 EAST, PROCEED AND JOIN M1 NORTH, PROCEED AND TURN LEFT INTO BOOYSENS ROAD, PROCEED INTO SAUER STREET, PROCEED AND ENTER JOHANNESBURG METRO MALL TAXI RANK, DROP OFF AND LOAD.

1) AOGPGP0121340 2) GRAZELDA JOLEEN FOSTER 2 7406200170084	3) P O BOX 6505, MEYERSDAL, MEYERSDAL, 1442 JOHANNESBURG SOUTHERN SUBURBS TRANSPORT SERVICES
4) LGPGP0173839 Transfer of OL6)	5) 1 x 15 (Seating) Gazette Number: GPGWR275(TRP) (04 Apr 2017)

7.1.) Proposed List of Routes

7.1.1.) Minibus taxi-type service

7.1.1.1. SOUTHGATE SHOPPING CENTER TAXI RANK (Origin), CORRONATIONVILLE TAXI RANK (Destination) -GPCOJ(JSSTA)4022(10022710022A00056780)EXIT SOUTHGATE ONTO RIFLE RANGE ROAD TURNING RIGHT, PROCEED TURNING LEFT ONTO NASREC ROAD, PROCEED PAST FNB STADIUM, PROCEED STRIGHT UP TO MAIN REEF ROAD, TURN LEFT ON MAIN REEF ROAD, TURN RIGHT AT LINK ROAD, PROCEED TO NEWCLARE ROAD, PROCEEDING ON PRICE STREET, TURN RIGHT INTO FUEL ROAD, TURN RIGHT INTO OUDSHORING STREET AT THE TAXI RANK.

RETURN TRIP THE SAME.

- 7.1.1.2. BUSHKOPPIES ELDORADO PARK (Origin), JOHANNESBURG BRAAMFONTEIN (Destination) -GPCOJ(JSSTA)4023(10022B10022C00056782)FROM BUSHKOPPIES TAXI RANK ON THE CORNER OF STOCKWELL AND PALMERSTON STREET, PROCEED ON STEVE WEG, THROUGH BUSHKOPPIES ESTATES, TURNING LEFT INTO MALBOROUGH STREET, JOINING CONCORDE ROAD, TURNING RIGHT ONTO CONCORDE ROAD, JOINING MAIN ROAD, TURN RIGHT, PROCEED UP TO GOLDEN HIGHWAY PROCEED AND JOIN N1 NORTH, PROCEED AND JOIN N12 EAST, PROCEED AND JOIN M1 NORTH, PROCEED AND TURN LEFT INTO BOOYSENS ROAD, PROCEED INTO SAUER STREET, PROCEED AND ENTER JOHANNESBURG METRO MALL TAXI RANK, DROP OFF AND LOAD.
- 7.1.1.3. KLIPSPRUIT WEST TAXI RANK (Origin), SOUTHGATE SHOPPING CENTER TAXI RANK (Destination) -GPCOJ(JSSTA)4020(10022410022700056778)FROM KLIPSPRUIT WEST SHOPPING CENTRE VIA UNION ROAD,

ST. ETTIENE STREET VIA FUSCHIA ROAD, INTO BRIDGE STREET VIA KLIPTOWN POST OFFICE, UNION ROAD ONTO GOLDEN HIGHWAY TURN LEFT INTO GOLDEN HIGHWAY, PASS DEVELAND, DIEPKLOOF PRISON, PROCEED TO SOUTHGATE MALL, DROP OFF AND LOAD.

7.1.1.4. ELDORADO PARK/ KLIPTOWN TAXI RANK (Origin), JOHANNESBURG / DOORNFONTEIN/ BRAAMFONTEIN (Destination) - GPCOJ(JSSTA)4021(10022810022900056779)FROM EXTENSION 9 KLIPSPRUIT WEST, EXECTRA INTO MAIN ROAD, CROSSING GOLDEN HIGHWAY INTO FREEDOM PARK ALONG OLD VEREENIGING ROAD. RIGHT INTO NATURENA EXTENSION VIA FLORA STREET, STRIAGHT INTO SUNCITY DIEPKLOOF PRISON, INTO MAIN ROAD TO SOUTHGATE SHOPPING CENTRE, INTO RIFLE RANGE ROAD, LEFT INTO SHAKSPEARE VIA WITSPOS, GOLD REEF CITY INTO SOUTHDALE SHOPPING CENTRE, LEFT INTO LANDSBOROUGH STREET, INTO BOOYSENS ROAD, TO SELBY INTO SAUER STREET, RIGHT INTO BREE STREET, PROCEED TO DOORNFONTEIN.

ALTERNATIVELY FROM BREE STREET, TURN LEFT INTO RISSIK STREET, TURN LEFT INTO DE KORTE STREET, PROCEED TO BRAAMFONTEIN, DROP OFF AND LOAD.

7.1.1.5. FREEDOM PARK TAXI RANK (Origin), DOORNFONTEIN INFORMAL TAXI RANK (Destination) -GPCOJ(JSSTA)4018(10021V10022600056775)FROM FREEDOM PARK OLD VEREENIN\GING ROAD INTO GOLDEN HIGHWAY PASS (SUNCITY) DIEPLKOOF PRISON VIA MEREDALE MAIN ROAD INTO SOUTHGATE VIA RIFLE RANGE, LEFT INTO SHAKESPEARE, INTO ALWEN WEST PASS WITPOS AND GOLD REEF CITY, SOUTHDALE SHOPPING CENTRE, BOOYSENS ROAD VIA SELBY INTO SAUER STREET, RIGHT INTO BREE STREET, PROCEED TO DOORNFONTEIN.

ALTERNATIVELY FROM BREE STREET, TURN LEFT INTO RISSIK STREET, TURN LEFT INTO DE KORTE STREET, PROCEED TO BRAAMFONTEIN, DROP OFF AND LOAD.

- 7.1.1.6. SOUTHGATE SHOPPING CENTER TAXI RANK (Origin), ELDORADO PARK/ KLIPTOWN TAXI RANK (Destination) -GPCOJ(JSSTA)4019(10022710022800056776)FROM SOUTHGATE VIA NATURENA ONTO MAIN ROAD TO 2 ALTERNATIVE TURNS. STRAIGHT WITH MAIN ROAD OR RIGHT INTO COLUMBINE, LEFT ONTO GOLDEN HIGHWAY, DOWN MAIN ROAD, LEFT AT FLORA STREET, INTO NATURENA, THROUGH TO OLD VEREENIGING ROAD, TO FREEDOM PARK ACROSS GOLDEN HIGHWAY, INTO MAIN ROAD, INTO EXTENSION AND KLIPSPRUIT WEST, GOLDEN HIGHWAY, PAS DEVLAND, TURN RIGHT AT UNION ROAD TO ELDORADO EXTENSION 2, 6, 7, PROCEED TO KLIPTOWN AND KLIPSPRUIT WEST, DROP OFF AND LOAD.
- 7.1.1.7. KLIPTOWN TAXI RANK / ELDORADO PARK (Origin), TO VLAKFONTEIN TAXI RANK (Destination) -GPCOJ(JSSTA)4016(10022010022300056773)FROM KLIPTOWN TAXI RANK PROCEED TO UNION ROAD AT KLIPTOWN POST OFFICE. AT POST OFFICE TURN RIGHT INTO BOUNDRY ROAD PROCEED DOWN TO NANCEFIELD INDUSTRIAL AREA JOINING THE GOLDEN HIGHWAY. AT GOLDEN HIGHWAY TURN RIGHT AND PROCEED TO EIKENHOF FOURWAY STOP. AT FOURWAY STOP AT EIKENHOF PROCEED ON THE GOLDEN HIGHWAY UP TO ZACHARIA PARK. AT ZACHARIA PARK FILLING STATION (CALTEX) TURN LEFT OFF THE GOLDEN HIGHWAY ONTO TUMARIC DRIVE. DRIVE STRAIGHT AND TURN RIGHT ONTO CLOVE DRIVE PROCEED STRAIGHT AND TURN RIGHT IN BORAGE STREET. DRIVES ALONG THE ROAD UNTIL BY THE T-JUNCTION TURN LEFT INTO VLAKFONTEIN. NEXT TO JUNCTION TURN LEFT INTO THE NEXT INTERSECTION AT THE TERMINAL.

RETURN TRIP THE SAME

- 7.1.1.8. KLIPSPRUIT WEST TAXI RANK (Origin), BRAAMFONTEIN INFORMAL TAXI RANK (Destination) -GPCOJ(JSSTA)4017(10022410022500056774)FROM KLIPSPRUIT WEST SHOPPING CENTER TAXI RANK, LOAD, PROCEED INTO ST.ETTIENNE STREET, TURN LEFT INTO KLIPSPRUIT VALLEY ROAD, PROCEED INTO MAIN ROAD, PROCEED INTO HOOF ROAD, PROCEED INTO JAN DE NECKER DRIVE, TURN RIGHT INTO ROAD FROM VEREENIGING, TURN RIGHT INTO UNKNOWN STREET, PROCEED INTO HEFER STREET, TURN LEFT INTO NICOL AVENUE, TURN RIGHT INTO HEFER STREET, TURN LEFT INOT MALTA STREET, TURN RIGHT INTO JAN DER NECKER AVENUE, TURN LEFT INTO FLORA STREET, TURN RIGHT INTO ALWEN WEST STREET, PROCEED INTO DORADO, TURN LEFT INTO SHAKESPEARE AVENUE, TURN RIGHT INTO ALWEN WEST STREET, PROCEED INTO DORADO ROAD, TURN RIGHT INTO NORTHERN PARKWAY ROAD, PROCEED INTO ALEMIEN ROAD, TURN RIGHT INTO LANDSBROUGH STREET, TURN RIGHT INTO BOOYSENS ROAD, PROCEED INTO SAUER STREET RIGHT INTO DE KORTE UNTIL STATION ROAD, TURNING LEFT AT STATION ROAD AND RIGHT INTO WOLMARANS AND RIGHT ONTO THE M1 SOUTH ON RAMP RETURN TRIP.
- 7.1.1.9. NATURENA TAXI RANK/ SUNCITY (Origin), DOORNFONTEIN INFORMAL TAXI RANK (Destination) -GPCOJ(JSSTA)4024(10022D10022600056784)FROM NATURENA TAXI RANK, LOAD, TURN RIGHT INTO JAN DE NECKER STREET, RIGHT INTO MAIN RAOD, PROCEED ONTO RIFLE RANGE ROAD, TURN LEFT ONTO

SHAKEPEARE ROAD, PROCEED ONTO NORTHERN PARKWAY ROAD PROCEED PASS GOLD REEF CITY , PROCEED ONTO ALEMEIN STREET, TURN LEFT ONTO LANDSBROUGH ROAD, TURN RIGHT ONTO BOOYSENS ROAD, PROCEED ONTO SAUER STREET, TURN RIGHT ONTO BREE STREET UNTIL DOORNFONTEIN TAXI RANK

RETURN TRIP THE SAME

7.1.1.1 VLAKFONTEIN TAXI RANK (Origin), SOUTHGATE MALL TAXI RANK (Destination) -GPCOJ(JSSTA)4025(10020R1001YK00058553)FROM VLAKFONTEIN TAXI RANK, LOAD, TURN RIGHT INTO GOLDEN HIGHWAY, PROCEED AND PASS ELDORADO PARK, DEVLAND, VIKING AND TURN RIGHT INTO COLUMBINE AVENUE, TURN LEFT INTO SOUTHGATE MALL TAXI RANK, DROP OFF AND LOAD.

RETURN USING SAME ROUTE

FROM VLAKFONTEIN TURN RIGHT INTO GOLDEN HIGHWAY, PROCEED INTO JAN DE NECKER, TURN RIGHT INTO HEFER ROAD, PROCEED INTO NATURENA, TURN LEFT INTO MALTA ROAD, TURN RIGHT INTO JAN DE NECKER ROAD, TURN LEFT INTO FLORA STREET, TURN RIGHT INTO MAIN ROAD, TURN RIGHT INTO COLUMBINE ROAD, TURN LEFT INTO SOUTHGATE.

7.1.1.1 ELDORADO PARK EXT 9 TAXI RANK / KLIPTOWN TAXI RANK (Origin), JOHANNESBURG DOORNFONTEIN TAXI RANK (Destination) - GPCOJ(JSSTA)4001(10021E10021F00056752)FROM ELDORADO PARK EXTENSION 9 TAXI RANK, LOAD, PROCEED INTO ST.VINCENT STREET, TURN LET INTO EAST ROAD, PROCEED INTO BOUNDARY ROAD, TURN RIGHT INTO UNION AVENUE, TURN RIGHT INTO BUCKINGHAM AVENUE, TURN LEFT INTO ANYESBURY AVENUE, TURN RIGHT INTO SYD MOLENA STREET, TURN LEFT INTO GEORGE ELLIOT AVENUE, PROCEED AND TURN LEFT INTO CAVENDISH STREET, TURN RIGHT INTO UNION AVENUE, TURN RIGHT INTO MILNERTON STREET, TURN LEFT INTO MAPELABERG ROAD, TUN LEFT INTO WITTEBERG AVENUE, TURN RIGHT INTO UNION AVENUE, TURN LEFT INTO GOLDEN HIGHWAY, TURN RIGHT INTO MAIN ROAD, TURN RIGHT INTO COLUMBINE AVENUE, TURN LEFT INTO MNRTH, PROCEED AND RETURN LEFT INTO CROWNWOOD ROAD, TURN RIGHT INTO NORTHERN PARKWAY ROAD, PROCEED INTO ALEMEIN ROAD, TURN LEFT INTO LANDBROUGH STREET, TURN RIGHT INTO BOOYSENS ROAD, PROCEED INTO SAUER STREET, TURN RIGHT INTO BREE STREET, TURN LEFT INTO END STREET, TURN RIGHT INTO SAUER STREET, TURN RIGHT INTO BREE STREET, TURN RIGHT INTO STAIB STREET, PROCEED AND ENTER DOORNFONTEIN TAXI RANK, (CNR. STAIB AND ANGLE STREET)

RETURN ROUTE:

FROM DOORNFONTEIN TAXI RANK, LOAD PROCEED INTO ANGLE STREET, TURN RIGHT INTO VAN BEEK STREET, TURN LEFT INTO ERROR STREET, TURN LEFT INTO HEIDELBERG STREET, PROCEED AND JOIN M2 WEST, PROCEED AND JOIN GOLDEN HIHGWAY, TURN RIGHT INTO UNION AVENUE, TURN LEFT INTO WITTEBERG AVENUE, TURN RIGHT INTO MAPELBERG ROAD, TURN RIGHT INTO MILNERTON STREET, TURN LEFT INTO UNION AVENUE, TURN LEFT INTO BOUNDARY ROAD, PROCEED INTO EAST ROAD, TURN RIGHT INTO ST. VINCENT STREET, PROCEED AND ENTER ELDORADO PARK EXT 9 TAXI RANK, DROP OFF AND LOAD.

7.1.1.1 KLIPTOWN (WALTER SISULU SQUARE TAXI RANK) / ELDORADO PARK (Origin), ORANGE FARM BLUE TAXI RANK (Destination) - GPCOJ(JSSTA)4002(10021G10021H00056753)FROM KLPTOWN WALTER SISULU SQUARE TAXI RANK, LOAD, PROCEED INTO MAIN ROAD, TURN RIGHT INTO BRIDGE ROAD, TURN LEFT INTO FUSCHIA ROAD, TURN RIGHT INTO KLIPSPRUIT VALLEY ROAD, PROCEED INTO R558, TURN LEFT INTO R557, TURN RIGHT INTO GOLDEN HIGHWAY, TURN LEFT INTO UNKNOWN STREET, PROCEED AND ENTER ORANGE FARM BLUE TAXI RANK, DROP OFF AND LOAD.

RETURNING USING SAME ROUTE:

7.1.1.1 KLIPTOWN (WALTER SISULU SQUARE TAXI RANK) / ELDORADO PARK (Origin), LENASIA TAXI RANK (Destination) - GPCOJ(JSSTA)4003(10021G10021P00056754)FROM KLIPTON WALTER SISULU SQUARE TAXI RANK, LOAD, PROCEED INTO MAIN ROAD, TURN RIGHT INTO BRIDGE ROAD, TURN LEFT INTO FUSCIA ROAD, TURN RIGHT INTO KLIPSPRUIT VALLEY ROAD, TURN RIGHT INTO NIRVANA DRIVE, TURN LEFT INTO LENASIA DRIVE, TURN LEFT INTO ROSE AVENUE, TURN RIGHT INTO ELAND STREET, TURN RIGHT INTO ANEMONE AVENUE, PROCEED AND ENTER LENASIA TAXI RANK, (CNR ANEMONE AVENUE AND GEMSBOK STREET), DROP OFF AND LOAD.

RETURN USING SAME ROUTE

7.1.1.1 SOUTHGATE MALL TAXI RANK (Origin), ELDORADO PARK EXTENSION 5 TAXI RANK / KLIPTOWN TAXI RANK / NATURENA (Destination) - GPCOJ(JSSTA)4004(1001YK10021I00056756)FROM SOUTHGATE MALL TAXI RANK, LOAD, PROCEED AND TURN RIGHT INTO COLUMBINE AVENUE, TURN LEFT INTO MAIN ROAD, TURN LEFT INTO FLORA STREET, TURN RIGHT INTO JAN DE NECKER AVENUE, TURN LEFT INTO MALTA ROAD, TURN RIGHT INTO HEFER STREET, TURN LEFT INTO NICOL AVENUE, TURN RIGHT INTO HEFER STREET, PROCEED AND TURN LEFT INTO NICOL AVENUE, TURN RIGHT INTO HEFER STREET, PROCEED AND TURN LEFT INTO ROAD FROM VEREENIGING, TURN LEFT INTO JAN DE NECKER AVENUE, PROCEED INTO HOOF ROAD, PROCEED AND ENTER ELDORADO PARK EXT. 5 TAXI RANK, DROP OFF AND LOAD.

RETURN USING SAME ROUTE

7.1.1.1 SOUTHGATE MALL TAXI RANK (Origin), ELDORADO PARK EXTENSION 5 TAXI RANK / KLIPTOWN TAXI RANK / NATURENA (Destination) - GPOCJ(JSSTA)4004.A1(1001YK10021I00056757)FROM SOUTHGATE MALL TAXI RANK, LOAD, PROCEED AND TURN RIGHT INTO COLUMBINE AVENUE, PROCEED AND LEFT INTO GOLDEN HIGHWAY, TURN RIGHT INTO HOOF ROAD, PROCEED AND ENTER ELDORADO PARK EXT. 5 TAXI RANK, DROP OFF AND LOAD.

RETURN BACK USING SAME ROUTE

7.1.1.1 SOUTHGATE MALL TAXI RANK (Origin), ENNERDALE 1ST AGAAT TAXI RANK (Destination) -GPOCJ(JSSTA)4005(1001YK10021J00056760)FROM SOUTHGATE MALL TAXI RANK, LOAD,TURN LEFT INTO RIFLE RANGE ROAD, PROCEED AND TURN RIGHT INTO COLUMBINE AVENUE, TURN LEFT INTO GOLDEN HIGHWAY, TURN RIGHT INTO R557, TURN RIGHT INTO JAMES STREET, TURN LEFT INTO CARINA ROAD, TURN LEFT INTO POSEIDON STREET, PROCEED AND TURN LEFT INTO PERCY STREET, TURN RIGHT INTO SEVENTH AVENUE, TURN LEFT INTO UNKNOWN STREET, PROCEED INTO OLIVEN STREET, PROCEED INTO GEORGE STREET, TURN LEFT INTO MIMETIET STREET, PROCEED AND ENTER AGAAT ROAD ENNERDALE TAXI RANK, DROP OFF AND LOAD.

RETURN USING SAME ROUTE

7.1.1.1 KLIPTOWN STATION TAXI RANK (Origin), KLIPTOWN INDUSTRY TAXI RANK (Destination) -GPOCJ(JSSTA)4006(10021K10021L00056762)FROM KLIPTOWN STATION TAXI RANK, LOAD, PROCEED INTO STOCKWELL AVENUE, TURN LEFT INTO EAST ROAD, TURN LEFT INTO KIMBERLEY AVENUE, TURN LEFT INTO CAVENDISH ROAD, TURN RIGHT INTO STOCKWELL AVENUE, DROP OFF AND LOAD,

RETURN BACK USING SAME ROUTE

7.1.1.1 KLIPSPRUIT WEST SHOPPING CENTER TAXI RANK (Origin), JOHANNESBURG/ NATURENA / DOORNFONTEIN/ SOUTHGATE (Destination) - GPOCJ(JSSTA)4007(10021M10021N00056763)FROM KLIPSPRUIT WEST SHOPPING CENTER TAXI RANK, LOAD, PROCEED INTO ST. ETIENNE STREET, TURN LEFT INTO KLIPSPRUIT VALLEY ROAD, PROCEED INTO MAIN ROAD, PROCEED INTO HOOF ROAD, PROCEED INTO JAN DE NECKER DRIVE, TURN RIGHT INTO ROAD FROM VEREENIGING, TURN RIGHT INTO UNKNOWN STREET, PROCEED INTO HEFER STREET, TURN LEFT INTO NICOL AVENUE, TURN RIGHT INTO HEFER STREET, TURN LEFT INTO MALTER STREET, TURN RIGHT INTO JAN DE NECKER AVENUE, TURN LEFT INTO FLORA STREET, TURN RIGHT INTO MAIN ROAD, PROCEED INTO RIFLE RANGE ROAD, TURN LEFT INTO SHAKESPEARE AVENUE, TURN RIGHT INTO ALWEN WEST ROAD, PROCEED INTO DORADO ROAD, TURN RIGHT INTO NORTHERN PARKWAY ROAD, PROCEED INTO ALAMEIN ROAD, TURN LEFT INTO LANDSBOROUGH STREET, TURN RIGHT INTO BOOYSENS ROAD, PROCEED INTO SUAER STREET, PROCEED AND ENTER JOHANNESBURG METRO MALL TAXI RANK, DROP OFF AND LOAD.

RETURN USING SAME ROUTE

7.1.1.1 KLIPSPRUIT WEST SHOPPING CENTER TAXI RANK (Origin), JOHANNESBURG METRO MALL TAXI RANK (Destination) - GPOCJ(JSSTA)4007.A1(10021M1001RW00056764)FROM KLIPSPRUIT WEST SHOPPING CENTER TAXI RANK, LOAD, PROCEED INTO ST. ETIENNE STREET, TURN LEFT INTO KLIPSPRUIT VALLEY ROAD, TURN LEFT INTO FUSCIA ROAD, TURN RIGHT INTO BRIDGE ROAD, TURN LEFT INTO MAIN ROAD, TURN RIGHT INTO UNION AVENUE, PROCEED AND TURN LEFT INTO GOLDEN HIGHWAY, PROCEED AND JOIN N1 NORTH, PROCEED AND JOIN N12 EAST, PROCEED AND JOIN M1 NORTH, PROCEED AND TURN LEFT INTO SAUER STREET, PROCEED AND ENTER JOHANNESBURG METRO MALL TAXI RANK, DROP OFF AND LOAD.

RETURN USING SAME ROUTE

7.1.1.2 FREEDOM PARK (SHOPRITE) TAXI RANK (Origin), LENASIA TAXI RANK (Destination) -

GPOCJ(JSSTA)4008(10021010021P00056765)FREEDOM PARK SHOPRITE TAXI RANK, LOAD, PROCEED INTO JAN DE NECKER DRIVE, PROCEED INTO HOOF ROAD, TURN LEFT INTO CONCORDE ROAD, PROCEED INTO CAVENDISH ROAD, TURN RIGHT INTO KIMBERLEY AVENUE, TURN RIGHT INTO EAST ROAD, TURN LEFT INTO MAIN ROAD, PROCEED INTO KLIPSPRUIT VALLEY ROAD, TIRN RIGHT INTO NIRVANA DRIVE, TURN LEFT INTO LENASIA DRIVE, TURN LEFT INTO ROSE AVENUE, TURN RIGHT INTO ELAND STREET, TURN LEFT INTO ANEMONE AVENUE, PROCEED AND ENTER LENASIA TAXI RANK. (CNR ANEMONE AVENUE AND GEMSBOK STREET)

RETURN USING SAME ROUTE

7.1.1.2 SOUTHGATE MALL TAXI RANK (Origin), JOHANNESBURG DOORNFONTEIN TAXI RANK/ BRAAMFONTEIN/ COMMISSIONER STREET TAXI RANK (Destination) - GPOCJ(JSSTA)4009(1001YK10021T00056766)FROM SOUTHGATE MALL TAXI RANK, LOAD, TURN RIGHT INTO RIFLE RANGE ROAD, TURN LEFT INTO SHAKESPEARE AV EVENUE, TURN RIGHT INTO ALWEN WEST ROAD, PROCEED INTO DORADO AVENUE, TURN RIGHT INTO NORTHERN PARK WAY, PROCEED INTO ALAMEIN ROAD, TURN LEFT INTO LANDSBOROUGH STREET, TURN RIGHT INTO BOOYSENS ROAD, PROCEED INTO SAUER STREET, TURN RIGHT INTO BREE STREET, TURN LEFT INTO END STREET, TURN RIGHT INTO ROCKY STREET, PROCEED INTO ERROR STREET, TURN RIGHT INTO STAIB STREET, PROCEED AND ENTER DOORNFONTEIN TAXI RANK, (CNR STAIB STREET AND ANGLE STREET), DROP OFF AND LOAD.

RETURN USING SAME ROUTE

7.1.1.2 ZAKARIA PARK TAXI RANK (Origin), JOHANNESBURG METRO MALL TAXI RANK (Destination) -GPOCJ(JSSTA)4010(10021U1001RW00056767)FROM ZAKARIA PARK TAXI RANK, LOAD, PROCEED INTO TUMERIC AVENUE, PROCEED INTO CHILLE STREET, TURN RIGHT INTO GOLDEN HIGHWAY, TURN RIGHT INTO JAN DE NECKER DRIVE, PROCEED INTO OLD VEREENIGING ROAD, TURN RIGHT INTO GOLDEN HIGHWAY, TURN RIGHT INTO COLUMBINE AVENUE, TURN LEFT INTO M1 NORTH, PROCEED AND TURN LEFT INTO BOOYSENS ROAD, PROCEED INTO SAUER STREET, PROCEED AND ENTER JOHANNESBURG METRO MALL TAXI RANK, DROP OFF AND LOAD

RETURN USING SAME ROUTE

7.1.1.2 FREEDOM PARK TAXI RANK (Origin), ORANGE FARM BLUE TAXI RANK (Destination) -GPOCJ(JSSTA)4011(10021V10021H00056768)FREEDOM PARK SHOPRITE TAXI RANK, LOAD, PROCEED INTO JAN DE NECKER DRIVE, PROCEED INTO HOOF ROAD, TURN LEFT INTO CONCORDE ROAD, PROCEED INTO CAVENDISH ROAD, PROCEED AND TURN RIGHT INTO GOLDEN HIGHWAY, TURN LEFT INTO UNKNOWN STREET, PROCEED AND ENTER ORANGE FARM BLUE TAXI RANK. DROP OFF AND LOAD

RETURN ROUTE

FROM ORANGE FARM BLUE TAXI RANK, LOAD, TURN RIGHT INTO UNKNOWN STREET, TURN RIGHT INTO GOLDEN HIGHWAY, TURN LEFT INTO UNKNOWN ROAD, PROCEED INTO CAVENDISH ROAD, PROCEED AND TURN RIGHT INTO HOOF ROAD, PROCEED INTO JAN DE NECKER DRIVE, PROCEED AND ENTER FREEDOM PARK TAXI RANK, DROP OFF AND LOAD.

7.1.1.2 KLIPTOWN POST OFFICE WALTER SISULU SQUARE TAXI RANK / ELDORADO PARK (Origin), FREEDOM PARK KLIPTOWN TAXI RANK / NATURENA (Destination) - GPOCJ(JSSTA)4012(10021W10021X00056769)FROM KLIPTOWN WALTER SISULU SQUARE TAXI RANK, LOAD, PROCEED INTO UNION AVENUE, TURN RIGHT INTO MILNERTON STREET, TURN LEFT INTO MAPELABERG ROAD, TURN LEFT INTO WITTERBERG AVENUE, TURN RIGHT INTO UNION AVENUE, TURN LEFT INTO GOLDEN HIGHWAY, TURN LEFT INTO JAN DE NECKER DRIVE, TURN LEFT INTO PARKWAY DRIVE, PROCEED INTO CONVENYOR ROAD, TURN RIGHT INTO FURNACE STREET, TURN RIGHT INTO FOUNDRY STREET, TURN RIGHT INTO FURNACE STREET, TURN RIGHT INTO FOUNDRY STREET, TURN RIGHT INTO FORMACE NTO FOSIE STREET, TURN RIGHT INTO CONVERYOR ROAD, PROCEED INTO PARKWAY DRIVE, TURN RIGHT INTO FOUNDRY STREET, TURN RIGHT INTO PARKWAY DRIVE, TURN RIGHT INTO FOUNDRY STREET, TURN RIGHT INTO PARKWAY DRIVE, TURN RIGHT INTO FOUNDRY STREET, TURN RIGHT INTO PARKWAY DRIVE, TURN RIGHT INTO FOUNDRY STREET, TURN RIGHT INTO PARKWAY DRIVE, TURN RIGHT INTO FOUNDRY STREET, TURN RIGHT INTO PARKWAY DRIVE, TURN RIGHT INTO CONVERYOR ROAD, PROCEED INTO PARKWAY DRIVE, TURN RIGHT INTO CONCORDE ROAD, PROCEED INTO CAVENDISH ROAD, TURN RIGHT INTO KIMBERLEY AVENUE, TURN RIGHT INTO EAST ROAD, PROCEED INTO BOUNDARY ROAD, PROCEED AND ENTER FREEDOM PARK KLIPTOWN TAXI RANK, DROP OFF AND LOAD.

RETURN USING SAME ROUTE

7.1.1.2 SLOVO PARK TAXI RANK / ELDORADO PARK (Origin), JOHANNESBURG METRO MALL TAXI RANK / BRAAMFONTEIN (Destination) - GPCOJ(JSSTA)4013(10021Y10021Z00056770)FROM SLOVO PARK TAXI RANK, LOAD, PROCEED INTO STOCKWELL AVENUE, TURN LEFT INTO CONCORDE TURN RIGHT INTO HOOF ROAD, GOLDEN HIGHWAY, PROCEED AND JOIN M1 NORTH, PROCEED AND TURN LEFT INTO BOOYSENS ROAD, PROCEED STRAIGHT INTO SAUER STREET, PROCEED AND ENTER JOHANNESBURG METRO MALL TAXI RANK, DROP OFF AND LOAD

RETURN ROUTE

FROM JOHANNESBURG METRO MALL TAXI RANK, LOAD, PROCEED AND TURN RIGHT INTO PIM STREET, TURN RIGHT INTO SIMMONDS STREET, TURN RIGHT INTO ANDERSON STREET, TURN LEFT INTO SAUER STREET, PROCEED INTO BOOYSENS ROAD, PROCEED INTO KIMBERLEY ROAD, PROCEED INTO M1 NORTH, PROCEED INTO GOLDEN HIGHWAY, TURN RIGHT INTO HOOF ROAD, TURN LEFT INTO CONCORDE ROAD, TURN RIGHT INTO STOCKWELL AVENUE, PROCEED AND ENTER SLOVO PARK TAXI RANK, DROP OFF AND LOAD.

7.1.1.2 KLIPTOWN TAXI RANK / ELDORADO PARK (Origin), TO NASREC FNB SOCCER STADIUM/ ORMONDE VIEW /

AEROTON (Destination) - GPCOJ(JSSTA)4014(10022010022100056771)FROM KLIPTOWN/ ELDORADO PARK TAXI RANK, LOAD, PROCEED ON TO UNION ROAD. TURN LEFT INTO THE GOLDEN HIGHWAY AND PROCEED ON THE R553 JOINING ADCOCK INGHAM AND TURN RIGHT JOINING NASREC ROAD. PROCEED LEFT DOWN NASREC ROAD PASSING THE EXIBITION CENTRE AND TURN LEFT INTO NASREC.

RETURN ON SAME ROUTE

7.1.1.2 KLIPTOWN TAXI RANK / ELDORADO PARK (Origin), TO EDGARDALE TAXI RANK (Destination) -GPCOJ(JSSTA)4015(10022010022200056772)PROCEED ON THE N1 NORTH TAKE ROODEPOORT TURN OFF LEFT AND JOINS IN TO MAIN REEF ROAD TURN INTO PRESS STREET JOIN UP WITH LOKOMOTIVE STREET TURN LEFT FROM LOKOMOTIVE STREET TURN LEFT INTO HOOP STREET LEADING UP TO EDGARDALE.

RETURN ON SAME ROUTE.

1) AOGPGP0121346 2) M.L MACUACUA 4307015103083 1	3) 6302 EXT3, KHUTSONG, CARLETONVILLE, 2499 CARLETONVILLE UNITED TAXI ASSOCIATION
4) LGPGP015827 Transfer of OL	5) 1 x 13 (Seating)
6)	Gazette Number: GPGWR275(TRP) (04 Apr 2017)

- 7.1.) Proposed List of Routes
- 7.1.1.) Minibus taxi-type service
- 7.1.1.1. KHUTSONG EXTENSION 3 MAIN TAXI RANK (NXUMALO STREET) (Origin), Carletonville Taxi Rank (EXT 7& 9) (Destination) - GPWRDMCUTA0335(10000E1001EW00049955)FROM KHUTSONG MAIN TAXI RANK ON NXUMALO STREET, TURN LEFT INTO NZWANZWA DRIVE, PROCEED AND TURN RIGHT INTO SOMPANE DRIVE, TURN LEFT INTO WELVERDIEND ROAD, PROCEED AND TURN RIGHT INTO R500, PROCEED AND TURN LEFT AFTER THE BRIDGE INTO STATION STREET, PROCEED AND TURN LEFT INTO PAUL KRUGER STREET, TURN RIGHT INTO ONYX DRIVE, TURN RIGHT INTO CORRONATION STREET, TURN LEFT INTO BLOUBERG STREET, DROP OFF, PICK UP ALL THE WAY

ON RETURN DROP OFF AND PICK UP AT CHECKER'S STORE

AND RETURN ALONG THE SAME ROUTE

7.1.1.2. KHUTSONG EXTENSION 3 MAIN TAXI RANK (NXUMALO STREET) (Origin), WELVERDIEND MAIN TAXI RANK (on 10th Avenue) (Destination) - GPWRDMCUTA0336(10000E10000100049953)FROM KHUTSONG MAIN TAXI RANK ON NXUMALO STREET, TURN LEFT INTO NZWANZWA DRIVE, PROCEED AND TURN RIGHT INTO SOMPANE DRIVE, PROCEED AND TURN RIGHT INTO WEVERDIEND ROAD, DROP OFF AND LOAD, PROCEED AND TURN LEFT INTO SEVENTEETH AVENUE, TURN RIGHT INTO TENTH AVENUE, PROCEED AND ENTER THE WELVERDIEND MAIN TAXI RANK ON 10TH AVENUE,

RETURN BACK THE SAME ROUTE

7.1.1.3. KHUTSONG EXTENSION 3 MAIN TAXI RANK (NXUMALO STREET) (Origin), Carletonville Taxi Rank (EXT 7& 9) (Destination) - GPWRDMCUTA0334(10000E1001EW00049954)FROM KHUTSONG MAIN TAXI RANK ON NXUMALO STREET, TURN LEFT INTO NZWANZWA DRIVE, PROCEED AND TURN RIGHT INTO SOMPANE DRIVE, TURN LEFT INTO WELVERDIEND ROAD, PROCEED AND TURN RIGHT INTO R500, PROCEED AND TURN LEFT AFTER THE BRIDGE INTO STATION STREET, PROCEED AND TURN LEFT INTO PAUL KRUGER STREET, TURN RIGHT INTO ONYX DRIVE, TURN RIGHT INTO CORRONATION STREET, TURN LEFT INTO BLOUBERG STREET, DROP OFF AND PICK UP ALL THE WAY

AND RETURN ALONG THE SAME ROUTE

- 7.1.1.4. CARLETONVILLE MAIN TAXI RANK (Origin), DEPAN FARMS AND BRANDVLEI FARMS (Destination) -GPWRDMCUTA0329(10000M1001F100049951)FROM CARLTONVILLE MAIN TAXI RANK, TURN RIGHT ONXY DRIVE, TURN RIGHT INTO ANNAN ROAD, PROCEED INTO STATION STREET, TURN LEFT INTO VAN ZYL STREET, LOAD, TURN LEFT INTO ADA ROAD, PROCEED INTO R500, PROCEED TO DEPAN FARMS, DROP OFF AND LOAD, PROCEED PASS FOURWAY STOP, TURN RIGHT INTO KRUGERSDORP ROAD, PROCEED TO BRANDTVLEI, DROP OFF AND PICK UP AT BRANDTVLEI GARAGE, MAKE A U-TURN AND RETURN BACK THE SAME ROUTE
- 7.1.1.5. CARLETONVILLE MAIN TAXI RANK (Origin), KHUTSONG EXTENSION 3 MAIN TAXI RANK (NXUMALO STREET) (Destination) - GPWRDMCUTA0331(10000M10000E00049948)FROM CARLTONVILLE MAIN TAXI RANK, LOAD, TURN RIGHT INTO ONYX DRIVE, TURN LEFT ANNAN ROAD,TURN LEFT INTO SOUTH STREET, TURN RIGHT INTO ADA STREET, PROCEED AND TURN LEFT INTO WELVERDIEND ROAD, TURN LEFT INTO KHUTSONG

SOUTH MAIN TAXI RANK. DROP AND PICK UP, TURN RIGHT INTO SOMPANO STREET, PROCEED AND TURN LEFT INTO MOFOBE STREET, TURN LEFT INTO NXUMALO DRIVE, PROCEED AND TURN RIGHT INTO NZWANZWA DRIVE, TURN LEFT INTO NXUMALO DRIVE, PROCEED INTO KHUTSONG MAIN TAXI RANK ON NXUMALO STREET, DROP OFF AND LOAD,

RETURN THE SAME ROUTE

- 7.1.1.6. CARLETONVILLE MAIN TAXI RANK (Origin), Khutsong South Taxi Rank (Khutsong South) (Destination) -GPWRDMCUTA0303A(10000M10000800049949)FROM CARLTONVILLE MAIN TAXI RANK, LOAD, TURN RIGHT INTO ONYX DRIVE, TURN LEFT INTO ANNAN ROAD, PROCEED AND TURN LEFT INTO SOUTH STREET, TURN RIGHT INTO ADA STREET, PROCEED AND TURN RIGHT INTO OBERHOLZER MAIN TAXI RANK, LOAD AND PROCEED PASS TRAFFIC DEPARTMENT AND JOIN R500, TURN LEFT INTO WELVERDIEND ROAD AND PROCEED TO WATERSEDGE GARAGE, DROP OFF, PROCEED TO LIVING GOLD, DROP OFF AND LOAD, PROCEED AND TURN LEFT INTO KHUTSONG SOUTH MAIN TAXI RANK,DROP OFF AND LOAD ALTERNATE TO ROUTE GPWRDMCUTA0303
- 7.1.1.7. CARLETONVILLE MAIN TAXI RANK (Origin), WELVERDIEND MAIN TAXI RANK (on 10th Avenue) (Destination) -GPWRDMCUTA0304(10000M10000100049945)FROM CARLETONVILLE MAIN TAXI RANK, TURN RIGHT INTO ONYX DRIVE, TURN LEFT INTO ANNAN ROAD, AND TURN LEFT INTO STATION STREET. PROCEED INTO OBERHOLZER MAIN TAXI RANK PICKUP ONLY, AND PROCEED PASS FRIENDLY SUPERMARKET, PROCEED INTO R501, PROCEED PASS WELVERDIEND POLICE STATION, OFFLOAD AND PICK UP, MAKE A U-TURN AT POLICE STATION AND REJOIN R501, TURN LEFT AND CROSS RAIL-LINE INTO 17TH AVENUE, TURN LEFT INTO 10TH AVENUE, TURN RIGHT INTO WELVERDIEND MAIN TAXI RANK AND

RETURN USING SAME ROUTE

7.1.1.8. CARLETONVILLE MAIN TAXI RANK (Origin), KHUTSONG EXTENSION 3 MAIN TAXI RANK (NXUMALO STREET) (Destination) - GPWRDMCUTA0303(10000M10000E00049932)FROM CARLETONVILLE MAIN TAXI RANK)TURN RIGHT INTO ONYX DRIVE, PROCEED INTO AGATE STR, TURN RIGHT INTO AGNEW ROAD, TURN LEFT INTO N12 TO JOHANNESBURG, TURN RIGHT INTO R558, TURN LEFT AND PROCEED ACROSS RAILWAY LINE INTO LENASIA DRIVE, ENTER LENASIA MAIN TAXI RANK DROP OFF AND PROCEED INTO NERVANE DRIVE, TURN RIGHT INTO N12, TURN LEFT INTO SOUTH GATE SHOPPING MALL MAIN TAXI RANK, DROP OFF ONLY, RETURN TO N12, PROCEED AND TURN LEFT INTO RISSIK STREET, PROCEED AND TURN RIGHT INTO DE VILLIERS STR... PROCEED AND TURN LEFT INTO WANDERES STREET, PROCEED AND TURN LEFT INTO PARK CITY MAIN TAXI RANK DROP OFF LOAD

AND BACK SAME ROUTE.

1) AOGPGP0121347 2) DELTON LAWRENCE ZIKODE 1 6603035096085	3) 68 VINCENT STREET, ELDORADOPARK, JHB, 1811 JOHANNESBURG SOUTHERN SUBURBS TRANSPORT SERVICES
4) LGPGP0189815 Transfer of OL6)	5) 1 x 15 (Seating) Gazette Number: GPGWR275(TRP) (04 Apr 2017)

7.1.) Proposed List of Routes

7.1.1.1. KLIPTOWN TAXI RANK / ELDORADO PARK (Origin), TO EDGARDALE TAXI RANK (Destination) -GPCOJ(JSSTA)4015(10022010022200056772)PROCEED ON THE N1 NORTH TAKE ROODEPOORT TURN OFF LEFT AND JOINS IN TO MAIN REEF ROAD TURN INTO PRESS STREET JOIN UP WITH LOKOMOTIVE STREET TURN LEFT FROM LOKOMOTIVE STREET TURN LEFT INTO HOOP STREET LEADING UP TO EDGARDALE.

RETURN ON SAME ROUTE.

7.1.1.2. KLIPTOWN TAXI RANK / ELDORADO PARK (Origin), TO VLAKFONTEIN TAXI RANK (Destination) -GPCOJ(JSSTA)4016(10022010022300056773)FROM KLIPTOWN TAXI RANK PROCEED TO UNION ROAD AT KLIPTOWN POST OFFICE. AT POST OFFICE TURN RIGHT INTO BOUNDRY ROAD PROCEED DOWN TO NANCEFIELD INDUSTRIAL AREA JOINING THE GOLDEN HIGHWAY. AT GOLDEN HIGHWAY TURN RIGHT AND PROCEED TO EIKENHOF FOURWAY STOP. AT FOURWAY STOP AT EIKENHOF PROCEED ON THE GOLDEN HIGHWAY UP TO ZACHARIA PARK. AT ZACHARIA PARK FILLING STATION (CALTEX) TURN LEFT OFF THE GOLDEN HIGHWAY ONTO TUMARIC DRIVE. DRIVE STRAIGHT AND TURN RIGHT ONTO CLOVE DRIVE PROCEED STRAIGHT AND TURN RIGHT IN BORAGE STREET. DRIVES ALONG THE ROAD UNTIL BY THE T-JUNCTION TURN LEFT INTO VLAKFONTEIN. NEXT TO JUNCTION TURN LEFT INTO THE NEXT INTERSECTION AT THE TERMINAL.

RETURN TRIP THE SAME

^{7.1.1.)} Minibus taxi-type service

7.1.1.3. SLOVO PARK TAXI RANK / ELDORADO PARK (Origin), JOHANNESBURG METRO MALL TAXI RANK / BRAAMFONTEIN (Destination) - GPCOJ(JSSTA)4013(10021Y10021Z00056770)FROM SLOVO PARK TAXI RANK, LOAD, PROCEED INTO STOCKWELL AVENUE, TURN LEFT INTO CONCORDE TURN RIGHT INTO HOOF ROAD, GOLDEN HIGHWAY, PROCEED AND JOIN M1 NORTH, PROCEED AND TURN LEFT INTO BOOYSENS ROAD, PROCEED STRAIGHT INTO SAUER STREET, PROCEED AND ENTER JOHANNESBURG METRO MALL TAXI RANK, DROP OFF AND LOAD

RETURN ROUTE

FROM JOHANNESBURG METRO MALL TAXI RANK, LOAD, PROCEED AND TURN RIGHT INTO PIM STREET, TURN RIGHT INTO SIMMONDS STREET, TURN RIGHT INTO ANDERSON STREET, TURN LEFT INTO SAUER STREET, PROCEED INTO BOOYSENS ROAD, PROCEED INTO KIMBERLEY ROAD, PROCEED INTO M1 NORTH, PROCEED INTO GOLDEN HIGHWAY, TURN RIGHT INTO HOOF ROAD, TURN LEFT INTO CONCORDE ROAD, TURN RIGHT INTO STOCKWELL AVENUE, PROCEED AND ENTER SLOVO PARK TAXI RANK, DROP OFF AND LOAD.

7.1.1.4. KLIPTOWN TAXI RANK / ELDORADO PARK (Origin), TO NASREC FNB SOCCER STADIUM/ ORMONDE VIEW / AEROTON (Destination) - GPCOJ(JSSTA)4014(10022010022100056771)FROM KLIPTOWN/ ELDORADO PARK TAXI RANK, LOAD, PROCEED ON TO UNION ROAD. TURN LEFT INTO THE GOLDEN HIGHWAY AND PROCEED ON THE R553 JOINING ADCOCK INGHAM AND TURN RIGHT JOINING NASREC ROAD. PROCEED LEFT DOWN NASREC ROAD PASSING THE EXIBITION CENTRE AND TURN LEFT INTO NASREC.

RETURN ON SAME ROUTE

7.1.1.5. FREEDOM PARK TAXI RANK (Origin), ORANGE FARM BLUE TAXI RANK (Destination) -GPOCJ(JSSTA)4011(10021V10021H00056768)FREEDOM PARK SHOPRITE TAXI RANK, LOAD, PROCEED INTO JAN DE NECKER DRIVE, PROCEED INTO HOOF ROAD, TURN LEFT INTO CONCORDE ROAD, PROCEED INTO CAVENDISH ROAD, PROCEED AND TURN RIGHT INTO GOLDEN HIGHWAY, TURN LEFT INTO UNKNOWN STREET, PROCEED AND ENTER ORANGE FARM BLUE TAXI RANK. DROP OFF AND LOAD

RETURN ROUTE

FROM ORANGE FARM BLUE TAXI RANK, LOAD, TURN RIGHT INTO UNKNOWN STREET, TURN RIGHT INTO GOLDEN HIGHWAY, TURN LEFT INTO UNKNOWN ROAD, PROCEED INTO CAVENDISH ROAD, PROCEED AND TURN RIGHT INTO HOOF ROAD, PROCEED INTO JAN DE NECKER DRIVE, PROCEED AND ENTER FREEDOM PARK TAXI RANK, DROP OFF AND LOAD.

7.1.1.6. KLIPTOWN POST OFFICE WALTER SISULU SQUARE TAXI RANK / ELDORADO PARK (Origin), FREEDOM PARK KLIPTOWN TAXI RANK / NATURENA (Destination) - GPOCJ(JSSTA)4012(10021W10021X00056769)FROM KLIPTOWN WALTER SISULU SQUARE TAXI RANK, LOAD, PROCEED INTO UNION AVENUE, TURN RIGHT INTO MILNERTON STREET, TURN LEFT INTO MAPELABERG ROAD, TURN LEFT INTO WITTERBERG AVENUE, TURN RIGHT INTO UNION AVENUE, TURN LEFT INTO GOLDEN HIGHWAY, TURN LEFT INTO JAN DE NECKER DRIVE, TURN LEFT INTO PARKWAY DRIVE, PROCEED INTO CONVENYOR ROAD, TURN RIGHT INTO FURNACE STREET, TURN RIGHT INTO FOUNDRY STREET, TURN RIGHT INTO FOUNDRY STREET, TURN RIGHT INTO FOUNDRY DRIVE, TURN RIGHT INTO FOUNDRY STREET, TURN RIGHT INTO FOUNDRY DRIVE, PROCEED INTO AMBEELD STREET, TURN RIGHT INTO FOUNDRY STREET, TURN RIGHT INTO FOUNDRY DRIVE, PROCEED INTO PARKWAY DRIVE, TURN RIGHT INTO FOUNDRY STREET, TURN RIGHT INTO FOUNDRY DRIVE, TURN RIGHT INTO FOUNDRY STREET, TURN RIGHT INTO FOUNDRY DRIVE, TURN RIGHT INTO FOUNDRY STREET, TURN RIGHT INTO FOUNDRY DRIVE, TURN RIGHT INTO FOUNDRY DRIVE, PROCEED INTO PARKWAY DRIVE, TURN RIGHT INTO GONVERYOR ROAD, PROCEED INTO PARKWAY DRIVE, TURN RIGHT INTO CONVENYOR ROAD, PROCEED INTO CAVENDISH ROAD, TURN RIGHT INTO KIMBERLEY AVENUE, TURN RIGHT INTO EAST ROAD, PROCEED INTO BOUNDARY ROAD, PROCEED AND ENTER FREEDOM PARK KLIPTOWN TAXI RANK, DROP OFF AND LOAD.

RETURN USING SAME ROUTE

7.1.1.7. SOUTHGATE MALL TAXI RANK (Origin), JOHANNESBURG DOORNFONTEIN TAXI RANK/ BRAAMFONTEIN/ COMMISSIONER STREET TAXI RANK (Destination) - GPOCJ(JSSTA)4009(1001YK10021T00056766)FROM SOUTHGATE MALL TAXI RANK, LOAD, TURN RIGHT INTO RIFLE RANGE ROAD, TURN LEFT INTO SHAKESPEARE AV EVENUE, TURN RIGHT INTO ALWEN WEST ROAD, PROCEED INTO DORADO AVENUE, TURN RIGHT INTO NORTHERN PARK WAY, PROCEED INTO ALAMEIN ROAD, TURN LEFT INTO LANDSBOROUGH STREET, TURN RIGHT INTO BOOYSENS ROAD, PROCEED INTO SAUER STREET, TURN RIGHT INTO BODYSENS ROAD, PROCEED INTO ROCKY STREET, PROCEED INTO BREE STREET, TURN LEFT INTO END STREET, TURN RIGHT INTO ROCKY STREET, PROCEED INTO ERROR STREET, TURN RIGHT INTO STAIB STREET, PROCEED AND ENTER DOORNFONTEIN TAXI RANK, (CNR STAIB STREET AND ANGLE STREET), DROP OFF AND LOAD.

RETURN USING SAME ROUTE

7.1.1.8. ZAKARIA PARK TAXI RANK (Origin), JOHANNESBURG METRO MALL TAXI RANK (Destination) -GPOCJ(JSSTA)4010(10021U1001RW00056767)FROM ZAKARIA PARK TAXI RANK, LOAD, PROCEED INTO TUMERIC AVENUE, PROCEED INTO CHILLE STREET, TURN RIGHT INTO GOLDEN HIGHWAY, TURN RIGHT INTO

JAN DE NECKER DRIVE, PROCEED INTO OLD VEREENIGING ROAD, TURN RIGHT INTO GOLDEN HIGHWAY, TURN RIGHT INTO COLUMBINE AVENUE, TURN LEFT INTO M1 NORTH, PROCEED AND TURN LEFT INTO BOOYSENS ROAD, PROCEED INTO SAUER STREET, PROCEED AND ENTER JOHANNESBURG METRO MALL TAXI RANK, DROP OFF AND LOAD

RETURN USING SAME ROUTE

7.1.1.9. KLIPSPRUIT WEST SHOPPING CENTER TAXI RANK (Origin), JOHANNESBURG METRO MALL TAXI RANK (Destination) - GPOCJ(JSSTA)4007.A1(10021M1001RW00056764)FROM KLIPSPRUIT WEST SHOPPING CENTER TAXI RANK, LOAD, PROCEED INTO ST. ETIENNE STREET, TURN LEFT INTO KLIPSPRUIT VALLEY ROAD, TURN LEFT INTO FUSCIA ROAD, TURN RIGHT INTO BRIDGE ROAD, TURN LEFT INTO MAIN ROAD, TURN RIGHT INTO UNION AVENUE, PROCEED AND TURN LEFT INTO GOLDEN HIGHWAY, PROCEED AND JOIN N1 NORTH, PROCEED AND JOIN N12 EAST, PROCEED AND JOIN M1 NORTH, PROCEED AND TURN LEFT INTO BOOYSENS ROAD, PROCEED INTO SAUER STREET, PROCEED AND ENTER JOHANNESBURG METRO MALL TAXI RANK, DROP OFF AND LOAD.

RETURN USING SAME ROUTE

7.1.1.1 FREEDOM PARK (SHOPRITE) TAXI RANK (Origin), LENASIA TAXI RANK (Destination) -GPOCJ(JSSTA)4008(10021010021P00056765)FREEDOM PARK SHOPRITE TAXI RANK, LOAD, PROCEED INTO JAN DE NECKER DRIVE, PROCEED INTO HOOF ROAD, TURN LEFT INTO CONCORDE ROAD, PROCEED INTO CAVENDISH ROAD, TURN RIGHT INTO KIMBERLEY AVENUE, TURN RIGHT INTO EAST ROAD, TURN LEFT INTO MAIN ROAD, PROCEED INTO KLIPSPRUIT VALLEY ROAD, TIRN RIGHT INTO NIRVANA DRIVE, TURN LEFT INTO LENASIA DRIVE, TURN LEFT INTO ROSE AVENUE, TURN RIGHT INTO ELAND STREET, TURN LEFT INTO ANEMONE AVENUE, PROCEED AND ENTER LENASIA TAXI RANK. (CNR ANEMONE AVENUE AND GEMSBOK STREET)

RETURN USING SAME ROUTE

7.1.1.1 KLIPTOWN STATION TAXI RANK (Origin), KLIPTOWN INDUSTRY TAXI RANK (Destination) -GPOCJ(JSSTA)4006(10021K10021L00056762)FROM KLIPTOWN STATION TAXI RANK, LOAD, PROCEED INTO STOCKWELL AVENUE, TURN LEFT INTO EAST ROAD, TURN LEFT INTO KIMBERLEY AVENUE, TURN LEFT INTO CAVENDISH ROAD, TURN RIGHT INTO STOCKWELL AVENUE, DROP OFF AND LOAD,

RETURN BACK USING SAME ROUTE

7.1.1.1 KLIPSPRUIT WEST SHOPPING CENTER TAXI RANK (Origin), JOHANNESBURG/ NATURENA / DOORNFONTEIN/ SOUTHGATE (Destination) - GPOCJ(JSSTA)4007(10021M10021N00056763)FROM KLIPSPRUIT WEST SHOPPING CENTER TAXI RANK, LOAD, PROCEED INTO ST. ETIENNE STREET, TURN LEFT INTO KLIPSPRUIT VALLEY ROAD, PROCEED INTO MAIN ROAD, PROCEED INTO HOOF ROAD, PROCEED INTO JAN DE NECKER DRIVE, TURN RIGHT INTO ROAD FROM VEREENIGING, TURN RIGHT INTO UNKNOWN STREET, PROCEED INTO HEFER STREET, TURN LEFT INTO NICOL AVENUE, TURN RIGHT INTO HEFER STREET, TURN LEFT INTO MALTER STREET, TURN RIGHT INTO JAN DE NECKER AVENUE, TURN LEFT INTO FLORA STREET, TURN RIGHT INTO MAIN ROAD, PROCEED INTO RIFLE RANGE ROAD, TURN LEFT INTO SHAKESPEARE AVENUE, TURN RIGHT INTO ALWEN WEST ROAD, PROCEED INTO DORADO ROAD, TURN RIGHT INTO NORTHERN PARKWAY ROAD, PROCEED INTO ALAMEIN ROAD, TURN LEFT INTO LANDSBOROUGH STREET, TURN RIGHT INTO BOOYSENS ROAD, PROCEED INTO SUAER STREET, PROCEED AND ENTER JOHANNESBURG METRO MALL TAXI RANK, DROP OFF AND LOAD.

RETURN USING SAME ROUTE

7.1.1.1 SOUTHGATE MALL TAXI RANK (Origin), ELDORADO PARK EXTENSION 5 TAXI RANK / KLIPTOWN TAXI RANK / NATURENA (Destination) - GPOCJ(JSSTA)4004.A1(1001YK10021I00056757)FROM SOUTHGATE MALL TAXI RANK, LOAD, PROCEED AND TURN RIGHT INTO COLUMBINE AVENUE, PROCEED AND LEFT INTO GOLDEN HIGHWAY, TURN RIGHT INTO HOOF ROAD, PROCEED AND ENTER ELDORADO PARK EXT. 5 TAXI RANK, DROP OFF AND LOAD.

RETURN BACK USING SAME ROUTE

7.1.1.1 SOUTHGATE MALL TAXI RANK (Origin), ENNERDALE 1ST AGAAT TAXI RANK (Destination) -GPOCJ(JSSTA)4005(1001YK10021J00056760)FROM SOUTHGATE MALL TAXI RANK, LOAD,TURN LEFT INTO RIFLE RANGE ROAD, PROCEED AND TURN RIGHT INTO COLUMBINE AVENUE, TURN LEFT INTO GOLDEN HIGHWAY, TURN RIGHT INTO R557, TURN RIGHT INTO JAMES STREET, TURN LEFT INTO CARINA ROAD, TURN LEFT INTO POSEIDON STREET, PROCEED AND TURN LEFT INTO PERCY STREET, TURN RIGHT INTO SEVENTH AVENUE, TURN LEFT INTO UNKNOWN STREET, PROCEED INTO OLIVEN STREET, PROCEED INTO GEORGE

STREET, TURN LEFT INTO MIMETIET STREET, PROCEED AND ENTER AGAAT ROAD ENNERDALE TAXI RANK, DROP OFF AND LOAD.

RETURN USING SAME ROUTE

7.1.1.1 KLIPTOWN (WALTER SISULU SQUARE TAXI RANK) / ELDORADO PARK (Origin), LENASIA TAXI RANK (Destination) - GPCOJ(JSSTA)4003(10021G10021P00056754)FROM KLIPTON WALTER SISULU SQUARE TAXI RANK, LOAD, PROCEED INTO MAIN ROAD, TURN RIGHT INTO BRIDGE ROAD, TURN LEFT INTO FUSCIA ROAD, TURN RIGHT INTO KLIPSPRUIT VALLEY ROAD, TURN RIGHT INTO NIRVANA DRIVE, TURN LEFT INTO LENASIA DRIVE, TURN LEFT INTO ROSE AVENUE, TURN RIGHT INTO ELAND STREET, TURN RIGHT INTO ANEMONE AVENUE, PROCEED AND ENTER LENASIA TAXI RANK, (CNR ANEMONE AVENUE AND GEMSBOK STREET), DROP OFF AND LOAD.

RETURN USING SAME ROUTE

7.1.1.1 SOUTHGATE MALL TAXI RANK (Origin), ELDORADO PARK EXTENSION 5 TAXI RANK / KLIPTOWN TAXI RANK / NATURENA (Destination) - GPCOJ(JSSTA)4004(1001YK10021I00056756)FROM SOUTHGATE MALL TAXI RANK, LOAD, PROCEED AND TURN RIGHT INTO COLUMBINE AVENUE, TURN LEFT INTO MAIN ROAD, TURN LEFT INTO FLORA STREET, TURN RIGHT INTO JAN DE NECKER AVENUE, TURN LEFT INTO MALTA ROAD, TURN RIGHT INTO HEFER STREET, TURN LEFT INTO NICOL AVENUE, TURN RIGHT INTO HEFER STREET, PROCEED AND TURN LEFT INTO NICOL AVENUE, TURN RIGHT INTO HEFER STREET, PROCEED AND TURN LEFT INTO ROAD FROM VEREENIGING, TURN LEFT INTO JAN DE NECKER AVENUE, PROCEED INTO HOOF ROAD, PROCEED AND ENTER ELDORADO PARK EXT. 5 TAXI RANK, DROP OFF AND LOAD.

RETURN USING SAME ROUTE

7.1.1.1 ELDORADO PARK EXT 9 TAXI RANK / KLIPTOWN TAXI RANK (Origin), JOHANNESBURG DOORNFONTEIN TAXI RANK (Destination) - GPCOJ(JSSTA)4001(10021E10021F00056752)FROM ELDORADO PARK EXTENSION 9 TAXI RANK, LOAD, PROCEED INTO ST.VINCENT STREET, TURN LET INTO EAST ROAD, PROCEED INTO BOUNDARY ROAD, TURN RIGHT INTO UNION AVENUE, TURN RIGHT INTO BUCKINGHAM AVENUE, TURN LEFT INTO ANYESBURY AVENUE, TURN RIGHT INTO SYD MOLENA STREET, TURN LEFT INTO GEORGE ELLIOT AVENUE, PROCEED AND TURN LEFT INTO CAVENDISH STREET, TURN RIGHT INTO UNION AVENUE, TURN RIGHT INTO MILNERTON STREET, TURN LEFT INTO MAPELABERG ROAD, TUN LEFT INTO WITTEBERG AVENUE, TURN RIGHT INTO UNION AVENUE, TURN LEFT INTO GOLDEN HIGHWAY, TURN RIGHT INTO MAIN ROAD, TURN RIGHT INTO COLUMBINE AVENUE, TURN LEFT INTO M1 NORTH, PROCEED AND RETURN LEFT INTO CROWNWOOD ROAD, TURN RIGHT INTO NORTHERN PARKWAY ROAD, PROCEED INTO ALEMEIN ROAD, TURN LEFT INTO LANDBROUGH STREET, TURN RIGHT INTO BOOYSENS ROAD, PROCEED INTO SAUER STREET, TURN RIGHT INTO BREE STREET, TURN RIGHT INTO BOOYSENS ROAD, PROCEED INTO SAUER STREET, TURN RIGHT INTO BREE STREET, TURN RIGHT INTO STAIB STREET, PROCEED AND ENTER DOORNFONTEIN TAXI RANK, (CNR. STAIB AND ANGLE STREET)

RETURN ROUTE:

FROM DOORNFONTEIN TAXI RANK, LOAD PROCEED INTO ANGLE STREET, TURN RIGHT INTO VAN BEEK STREET, TURN LEFT INTO ERROR STREET, TURN LEFT INTO HEIDELBERG STREET, PROCEED AND JOIN M2 WEST, PROCEED AND JOIN GOLDEN HIHGWAY, TURN RIGHT INTO UNION AVENUE, TURN LEFT INTO WITTEBERG AVENUE, TURN RIGHT INTO MAPELBERG ROAD, TURN RIGHT INTO MILNERTON STREET, TURN LEFT INTO UNION AVENUE, TURN LEFT INTO BOUNDARY ROAD, PROCEED INTO EAST ROAD, TURN RIGHT INTO ST. VINCENT STREET, PROCEED AND ENTER ELDORADO PARK EXT 9 TAXI RANK, DROP OFF AND LOAD.

7.1.1.1 KLIPTOWN (WALTER SISULU SQUARE TAXI RANK) / ELDORADO PARK (Origin), ORANGE FARM BLUE TAXI RANK (Destination) - GPCOJ(JSSTA)4002(10021G10021H00056753)FROM KLPTOWN WALTER SISULU SQUARE TAXI RANK, LOAD, PROCEED INTO MAIN ROAD, TURN RIGHT INTO BRIDGE ROAD, TURN LEFT INTO FUSCHIA ROAD, TURN RIGHT INTO KLIPSPRUIT VALLEY ROAD, PROCEED INTO R558, TURN LEFT INTO R557, TURN RIGHT INTO GOLDEN HIGHWAY, TURN LEFT INTO UNKNOWN STREET, PROCEED AND ENTER ORANGE FARM BLUE TAXI RANK, DROP OFF AND LOAD.

RETURNING USING SAME ROUTE:

7.1.1.1 VLAKFONTEIN TAXI RANK (Origin), SOUTHGATE MALL TAXI RANK (Destination) -

GPCOJ(JSSTA)4025(10020R1001ÝK00058553)FROM VLAKFONTEIN TAXI RANK, LOAD, TURN RIGHT INTO GOLDEN HIGHWAY, PROCEED AND PASS ELDORADO PARK, DEVLAND, VIKING AND TURN RIGHT INTO COLUMBINE AVENUE, TURN LEFT INTO SOUTHGATE MALL TAXI RANK, DROP OFF AND LOAD.

RETURN USING SAME ROUTE

FROM VLAKFONTEIN TURN RIGHT INTO GOLDEN HIGHWAY, PROCEED INTO JAN DE NECKER, TURN RIGHT INTO HEFER ROAD, PROCEED INTO NATURENA, TURN LEFT INTO MALTA ROAD, TURN RIGHT INTO JAN DE NECKER ROAD, TURN LEFT INTO FLORA STREET, TURN RIGHT INTO MAIN ROAD, TURN RIGHT INTO COLUMBINE ROAD, TURN LEFT INTO SOUTHGATE.

- 7.1.1.2 BUSHKOPPIES ELDORADO PARK (Origin), JOHANNESBURG BRAAMFONTEIN (Destination) -GPCOJ(JSSTA)4023(10022B10022C00056782)FROM BUSHKOPPIES TAXI RANK ON THE CORNER OF STOCKWELL AND PALMERSTON STREET, PROCEED ON STEVE WEG, THROUGH BUSHKOPPIES ESTATES. TURNING LEFT INTO MALBOROUGH STREET, JOINING CONCORDE ROAD, TURNING RIGHT ONTO CONCORDE ROAD, JOINING MAIN ROAD, TURN RIGHT, PROCEED UP TO GOLDEN HIGHWAY PROCEED AND JOIN N1 NORTH, PROCEED AND JOIN N12 EAST, PROCEED AND JOIN M1 NORTH, PROCEED AND TURN LEFT INTO BOOYSENS ROAD, PROCEED INTO SAUER STREET, PROCEED AND ENTER JOHANNESBURG METRO MALL TAXI RANK, DROP OFF AND LOAD.
- 7.1.1.2 NATURENA TAXI RANK/ SUNCITY (Origin), DOORNFONTEIN INFORMAL TAXI RANK (Destination) -GPCOJ(JSSTA)4024(10022D10022600056784)FROM NATURENA TAXI RANK, LOAD, TURN RIGHT INTO JAN DE NECKER STREET, RIGHT INTO MAIN RAOD, PROCEED ONTO RIFLE RANGE ROAD, TURN LEFT ONTO SHAKEPEARE ROAD, PROCEED ONTO NORTHERN PARKWAY ROAD PROCEED PASS GOLD REEF CITY PROCEED ONTO ALEMEIN STREET, TURN LEFT ONTO LANDSBROUGH ROAD, TURN RIGHT ONTO BOOYSENS ROAD, PROCEED ONTO SAUER STREET, TURN RIGHT ONTO BREE STREET UNTIL DOORNFONTEIN TAXI RANK

RETURN TRIP THE SAME

- 7.1.1.2 KLIPSPRUIT WEST TAXI RANK (Origin), BRAAMFONTEIN INFORMAL TAXI RANK (Destination) -GPCOJ(JSSTA)4017(10022410022500056774)FROM KLIPSPRUIT WEST SHOPPING CENTER TAXI RANK, LOAD, PROCEED INTO ST. ETTIENNE STREET, TURN LEFT INTO KLIPSPRUIT VALLEY ROAD, PROCEED INTO MAIN ROAD, PROCEED INTO HOOF ROAD, PROCEED INTO JAN DE NECKER DRIVE, TURN RIGHT INTO ROAD FROM VEREENIGING, TURN RIGHT INTO UNKNOWN STREET, PROCEED INTO HEFER STREET, TURN LEFT INTO NICOL AVENUE, TURN RIGHT INTO HEFER STREET, TURN LEFT INOT MALTA STREET, TURN RIGHT INTO JAN DER NECKER AVENUE, TURN LEFT INTO FLORA STREET, TURN RIGHT INTO MAIN ROAD, PROCEED INTO RIFLE RANGE ROAD, TURN LEFT INTO SHAKESPEARE AVENUE, TURN RIGHT INTO ALWEN WEST STREET, PROCEED INTO DORADO ROAD, TURN RIGHT INTO NORTHERN PARKWAY ROAD, PROCEED INTO ALEMIEN ROAD, TURN RIGHT INTO LANDSBROUGH STREET, TURN RIGHT INTO BOOYSENS ROAD, PROCEED INTO SAUER STREET RIGHT INTO BREE STREET- IN BREE STREET TURN RIGHT INTO BE RISSIK STREET, LEFT TO BRAAMFONTEIN AND LEFT INTO DE KORTE UNTIL STATION ROAD. TURNING LEFT AT STATION ROAD AND RIGHT INTO WOLMARANS AND RIGHT ONTO THE M1 SOUTH ON RAMP RETURN TRIP.
- 7.1.1.2 FREEDOM PARK TAXI RANK (Origin), DOORNFONTEIN INFORMAL TAXI RANK (Destination) -GPCOJ(JSSTA)4018(10021V10022600056775)FROM FREEDOM PARK OLD VEREENIN\GING ROAD INTO GOLDEN HIGHWAY PASS (SUNCITY) DIEPLKOOF PRISON VIA MEREDALE MAIN ROAD INTO SOUTHGATE VIA RIFLE RANGE, LEFT INTO SHAKESPEARE, INTO ALWEN WEST PASS WITPOS AND GOLD REEF CITY, SOUTHDALE SHOPPING CENTRE, BOOYSENS ROAD VIA SELBY INTO SAUER STREET, RIGHT INTO BREE STREET, PROCEED TO DOORNEONTEIN

ALTERNATIVELY FROM BREE STREET, TURN LEFT INTO RISSIK STREET, TURN LEFT INTO DE KORTE STREET, PROCEED TO BRAAMFONTEIN, DROP OFF AND LOAD.

- 7.1.1.2 SOUTHGATE SHOPPING CENTER TAXI RANK (Origin), ELDORADO PARK/ KLIPTOWN TAXI RANK (Destination) -GPCOJ(JSSTA)4019(10022710022800056776)FROM SOUTHGATE VIA NATURENA ONTO MAIN ROAD TO 2 ALTERNATIVE TURNS. STRAIGHT WITH MAIN ROAD OR RIGHT INTO COLUMBINE, LEFT ONTO GOLDEN HIGHWAY, DOWN MAIN ROAD, LEFT AT FLORA STREET, INTO NATURENA, THROUGH TO OLD VEREENIGING ROAD, TO FREEDOM PARK ACROSS GOLDEN HIGHWAY, INTO MAIN ROAD, INTO EXTENSION AND KLIPSPRUIT WEST, GOLDEN HIGHWAY, PAS DEVLAND, TURN RIGHT AT UNION ROAD TO ELDORADO EXTENSION 2, 6, 7, PROCEED TO KLIPTOWN AND KLIPSPRUIT WEST, DROP OFF AND LOAD.
- 7.1.1.2 KLIPSPRUIT WEST TAXI RANK (Origin), SOUTHGATE SHOPPING CENTER TAXI RANK (Destination) -GPCOJ(JSSTA)4020(10022410022700056778)FROM KLIPSPRUIT WEST SHOPPING CENTRE VIA UNION ROAD, ST. ETTIENE STREET VIA FUSCHIA ROAD, INTO BRIDGE STREET VIA KLIPTOWN POST OFFICE, UNION ROAD ONTO GOLDEN HIGHWAY TURN LEFT INTO GOLDEN HIGHWAY, PASS DEVELAND, DIEPKLOOF PRISON, PROCEED TO SOUTHGATE MALL, DROP OFF AND LOAD.
- 7.1.1.2 ELDORADO PARK/ KLIPTOWN TAXI RANK (Origin), JOHANNESBURG / DOORNFONTEIN/ BRAAMFONTEIN (Destination) - GPCOJ(JSSTA)4021(10022810022900056779)FROM EXTENSION 9 KLIPSPRUIT WEST, EXECTRA ÌNTO MAIN ROAD, CROSSING GOLDEN HIGHWAY INTO FREEDOM PARK ALONG OLD VEREENIGING ROAD. RIGHT INTO NATURENA EXTENSION VIA FLORA STREET, STRIAGHT INTO SUNCITY DIEPKLOOF PRISON, INTO MAIN ROAD TO SOUTHGATE SHOPPING CENTRE, INTO RIFLE RANGE ROAD, LEFT INTO SHAKSPEARE VIA 59

WITSPOS, GOLD REEF CITY INTO SOUTHDALE SHOPPING CENTRE, LEFT INTO LANDSBOROUGH STREET, INTO BOOYSENS ROAD, TO SELBY INTO SAUER STREET, RIGHT INTO BREE STREET, PROCEED TO DOORNFONTEIN.

ALTERNATIVELY FROM BREE STREET, TURN LEFT INTO RISSIK STREET, TURN LEFT INTO DE KORTE STREET, PROCEED TO BRAAMFONTEIN, DROP OFF AND LOAD.

7.1.1.2 SOUTHGATE SHOPPING CENTER TAXI RANK (Origin), CORRONATIONVILLE TAXI RANK (Destination) -GPCOJ(JSSTA)4022(10022710022A00056780)EXIT SOUTHGATE ONTO RIFLE RANGE ROAD TURNING RIGHT, PROCEED TURNING LEFT ONTO NASREC ROAD, PROCEED PAST FNB STADIUM, PROCEED STRIGHT UP TO MAIN REEF ROAD, TURN LEFT ON MAIN REEF ROAD, TURN RIGHT AT LINK ROAD, PROCEED TO NEWCLARE ROAD, PROCEEDING ON PRICE STREET, TURN RIGHT INTO FUEL ROAD, TURN RIGHT INTO OUDSHORING STREET AT THE TAXI RANK.

RETURN TRIP THE SAME.

1) AOGPGP0121353 2) AM RAMAWA 5106160157087	3) 4010 SEME STREET, MOHLAKENG, WESTRAND,
2	1760 RANDFONTEIN TAXI OWNERS ASSOCIATION
4) LGPGP0113119 Transfer of OL6)	5) 1 x 13 (Seating) Gazette Number: GPGWR275(TRP) (04 Apr 2017)

- 7.1.) Proposed List of Routes
- 7.1.1.) Minibus taxi-type service
- 7.1.1.1. RANDFONTEIN STATION MAIN TAXI RANK (Origin), BRANDVLEI MINI TEMPORARY ALLOCATED TAXI RANK (Destination) GPWRDMRATOA1609(1001G11001G600050258)FROM RANDFONTEIN STATION MAIN TAXI RANK, LOAD, TURN RIGHT INTO STATION STREET, TURN LEFT INTO SUTHERLAND STREET, PROCEED TURN LEFT INTO POLLOCK STREET, PROCEED INTO 6TH STREET, PROCEED, TURN RIGHT INTO UNIE STREET IN RANDGATE, DROP OFF AND LOAD, PROCEED TURN LEFT INTO STEGMAN, PROCEED TURN RIGHT INTO BOTHA, PROCEED JOIN R41 PAST MASTER SHOPPING COMPLEX, DROP OFF AND LOAD, PROCEED PAST SUNGATE, DROP OFF AND LOAD, PROCEED PAST ELANDSVLEI DROP OFF AND LOAD, PROCEED PAST RAND RIDGE DROP OFF AND LOAD, PROCEED UP TO FOURWAY STOP, PROCEED PASS BRADVLEI TEMPORARY ALLOCATED TAXI RANK AND TURN LEFT INTO N14, DROP OFF AND LOAD AT SUNRISE SUPERMARKERT, PROCEED WITH N14 PAST DENNY'S MUSHROOM, DROP OFF AND LOAD, RETURN TO BRANVLEI TEMPORARY ALLOCATED TAXI RANK, DROP OFF AND LOAD AND BACK SAME ROUTE TO RANDFONTEIN STATION MAIN TAXI RANK

 1) AOGPGP0121363 2) VERNON GERARD STRAIGHTFILL	3) 04 DIENS AVENUE, ELDORADO PARK,
7 7809105099086	JOHANNESBURG, 1813 JOHANNESBURG
4) LGPGP0118919 Transfer of OL	SOUTHERN SUBURBS TRANSPORT SERVICES 5) 1 x 13 (Seating)
6)	Gazette Number: GPGWR275(TRP) (04 Apr 2017)

7.1.) Proposed List of Routes

- 7.1.1.) Minibus taxi-type service
- 7.1.1.1. ELDORADO PARK EXT 9 TAXI RANK / KLIPTOWN TAXI RANK (Origin), JOHANNESBURG DOORNFONTEIN TAXI RANK (Destination) - GPCOJ(JSSTA)4001(10021E10021F00056752)FROM ELDORADO PARK EXTENSION 9 TAXI RANK, LOAD, PROCEED INTO ST.VINCENT STREET, TURN LET INTO EAST ROAD, PROCEED INTO BOUNDARY ROAD, TURN RIGHT INTO UNION AVENUE, TURN RIGHT INTO BUCKINGHAM AVENUE, TURN LEFT INTO ANYESBURY AVENUE, TURN RIGHT INTO SYD MOLENA STREET, TURN LEFT INTO GEORGE ELLIOT AVENUE, PROCEED AND TURN LEFT INTO CAVENDISH STREET, TURN RIGHT INTO UNION AVENUE, TURN RIGHT INTO MILNERTON STREET, TURN LEFT INTO MAPELABERG ROAD, TUN LEFT INTO WITTEBERG AVENUE, TURN RIGHT INTO UNION AVENUE, TURN LEFT INTO GOLDEN HIGHWAY, TURN RIGHT INTO MAIN ROAD, TURN RIGHT INTO COLUMBINE AVENUE, TURN LEFT INTO MORTH, PROCEED AND RETURN LEFT INTO CROWNWOOD ROAD, TURN RIGHT INTO NORTHERN PARKWAY ROAD, PROCEED INTO ALEMEIN ROAD, TURN LEFT INTO LANDBROUGH STREET, TURN RIGHT INTO BOOYSENS ROAD, PROCEED INTO ALEMEIN ROAD, TURN LEFT INTO LANDBROUGH STREET, TURN RIGHT INTO BOOYSENS ROAD, PROCEED INTO SAUER STREET, TURN RIGHT INTO BREE STREET, TURN RIGHT INTO END STREET, TURN RIGHT INTO ROCKY STREET, PROCEED INTO ERROR STREET, TURN RIGHT INTO STAIB STREET, PROCEED AND ENTER DOORNFONTEIN TAXI RANK, (CNR. STAIB AND ANGLE STREET)

RETURN ROUTE: FROM DOORNFONTEIN TAXI RANK, LOAD PROCEED INTO ANGLE STREET, TURN RIGHT INTO VAN BEEK

STREET, TURN LEFT INTO ERROR STREET, TURN LEFT INTO HEIDELBERG STREET, PROCEED AND JOIN M2 WEST, PROCEED AND JOIN GOLDEN HIHGWAY, TURN RIGHT INTO UNION AVENUE, TURN LEFT INTO WITTEBERG AVENUE, TURN RIGHT INTO MAPELBERG ROAD, TURN RIGHT INTO MILNERTON STREET, TURN LEFT INTO UNION AVENUE, TURN LEFT INTO BOUNDARY ROAD, PROCEED INTO EAST ROAD, TURN RIGHT INTO ST. VINCENT STREET, PROCEED AND ENTER ELDORADO PARK EXT 9 TAXI RANK, DROP OFF AND LOAD.

7.1.1.2. KLIPTOWN (WALTER SISULU SQUARE TAXI RANK) / ELDORADO PARK (Origin), ORANGE FARM BLUE TAXI RANK (Destination) - GPCOJ(JSSTA)4002(10021G10021H00056753)FROM KLPTOWN WALTER SISULU SQUARE TAXI RANK, LOAD, PROCEED INTO MAIN ROAD, TURN RIGHT INTO BRIDGE ROAD, TURN LEFT INTO FUSCHIA ROAD, TURN RIGHT INTO KLIPSPRUIT VALLEY ROAD, PROCEED INTO R558, TURN LEFT INTO R557, TURN RIGHT INTO GOLDEN HIGHWAY, TURN LEFT INTO UNKNOWN STREET, PROCEED AND ENTER ORANGE FARM BLUE TAXI RANK, DROP OFF AND LOAD.

RETURNING USING SAME ROUTE:

7.1.1.3. KLIPTOWN (WALTER SISULU SQUARE TAXI RANK) / ELDORADO PARK (Origin), LENASIA TAXI RANK (Destination) - GPCOJ(JSSTA)4003(10021G10021P00056754)FROM KLIPTON WALTER SISULU SQUARE TAXI RANK, LOAD, PROCEED INTO MAIN ROAD, TURN RIGHT INTO BRIDGE ROAD, TURN LEFT INTO FUSCIA ROAD, TURN RIGHT INTO KLIPSPRUIT VALLEY ROAD, TURN RIGHT INTO NIRVANA DRIVE, TURN LEFT INTO LENASIA DRIVE, TURN LEFT INTO ROSE AVENUE, TURN RIGHT INTO ELAND STREET, TURN RIGHT INTO ANEMONE AVENUE, PROCEED AND ENTER LENASIA TAXI RANK, (CNR ANEMONE AVENUE AND GEMSBOK STREET), DROP OFF AND LOAD.

RETURN USING SAME ROUTE

7.1.1.4. SOUTHGATE MALL TAXI RANK (Origin), ELDORADO PARK EXTENSION 5 TAXI RANK / KLIPTOWN TAXI RANK / NATURENA (Destination) - GPCOJ(JSSTA)4004(1001YK10021I00056756)FROM SOUTHGATE MALL TAXI RANK, LOAD, PROCEED AND TURN RIGHT INTO COLUMBINE AVENUE, TURN LEFT INTO MAIN ROAD, TURN LEFT INTO FLORA STREET, TURN RIGHT INTO JAN DE NECKER AVENUE, TURN LEFT INTO MALTA ROAD, TURN RIGHT INTO HEFER STREET, TURN LEFT INTO NICOL AVENUE, TURN RIGHT INTO HEFER STREET, PROCEED AND TURN LEFT INTO NICOL AVENUE, TURN RIGHT INTO HEFER STREET, PROCEED AND TURN LEFT INTO ROAD FROM VEREENIGING, TURN LEFT INTO JAN DE NECKER AVENUE, PROCEED INTO HOOF ROAD, PROCEED AND ENTER ELDORADO PARK EXT. 5 TAXI RANK, DROP OFF AND LOAD.

RETURN USING SAME ROUTE

7.1.1.5. SOUTHGATE MALL TAXI RANK (Origin), ELDORADO PARK EXTENSION 5 TAXI RANK / KLIPTOWN TAXI RANK / NATURENA (Destination) - GPOCJ(JSSTA)4004.A1(1001YK10021I00056757)FROM SOUTHGATE MALL TAXI RANK, LOAD, PROCEED AND TURN RIGHT INTO COLUMBINE AVENUE, PROCEED AND LEFT INTO GOLDEN HIGHWAY, TURN RIGHT INTO HOOF ROAD, PROCEED AND ENTER ELDORADO PARK EXT. 5 TAXI RANK, DROP OFF AND LOAD.

RETURN BACK USING SAME ROUTE

7.1.1.6. SOUTHGATE MALL TAXI RANK (Origin), ENNERDALE 1ST AGAAT TAXI RANK (Destination) -GPOCJ(JSSTA)4005(1001YK10021J00056760)FROM SOUTHGATE MALL TAXI RANK, LOAD,TURN LEFT INTO RIFLE RANGE ROAD, PROCEED AND TURN RIGHT INTO COLUMBINE AVENUE, TURN LEFT INTO GOLDEN HIGHWAY, TURN RIGHT INTO R557, TURN RIGHT INTO JAMES STREET, TURN LEFT INTO CARINA ROAD, TURN LEFT INTO POSEIDON STREET, PROCEED AND TURN LEFT INTO PERCY STREET, TURN RIGHT INTO SEVENTH AVENUE, TURN LEFT INTO UNKNOWN STREET, PROCEED INTO OLIVEN STREET, PROCEED INTO GEORGE STREET, TURN LEFT INTO MIMETIET STREET, PROCEED AND ENTER AGAAT ROAD ENNERDALE TAXI RANK, DROP OFF AND LOAD.

RETURN USING SAME ROUTE

7.1.1.7. KLIPTOWN STATION TAXI RANK (Origin), KLIPTOWN INDUSTRY TAXI RANK (Destination) -GPOCJ(JSSTA)4006(10021K10021L00056762)FROM KLIPTOWN STATION TAXI RANK, LOAD, PROCEED INTO STOCKWELL AVENUE, TURN LEFT INTO EAST ROAD, TURN LEFT INTO KIMBERLEY AVENUE, TURN LEFT INTO CAVENDISH ROAD, TURN RIGHT INTO STOCKWELL AVENUE, DROP OFF AND LOAD,

RETURN BACK USING SAME ROUTE

7.1.1.8. KLIPSPRUIT WEST SHOPPING CENTER TAXI RANK (Origin), JOHANNESBURG/ NATURENA / DOORNFONTEIN/ SOUTHGATE (Destination) - GPOCJ(JSSTA)4007(10021M10021N00056763)FROM KLIPSPRUIT WEST SHOPPING CENTER TAXI RANK, LOAD, PROCEED INTO ST. ETIENNE STREET, TURN LEFT INTO KLIPSPRUIT VALLEY ROAD, PROCEED INTO MAIN ROAD, PROCEED INTO HOOF ROAD, PROCEED INTO JAN DE NECKER DRIVE,

TURN RIGHT INTO ROAD FROM VEREENIGING, TURN RIGHT INTO UNKNOWN STREET, PROCEED INTO HEFER STREET, TURN LEFT INTO NICOL AVENUE, TURN RIGHT INTO HEFER STREET, TURN LEFT INTO MALTER STREET, TURN RIGHT INTO JAN DE NECKER AVENUE, TURN LEFT INTO FLORA STREET, TURN RIGHT INTO MAIN ROAD, PROCEED INTO RIFLE RANGE ROAD, TURN LEFT INTO SHAKESPEARE AVENUE, TURN RIGHT INTO ALWEN WEST ROAD, PROCEED INTO DORADO ROAD, TURN RIGHT INTO NORTHERN PARKWAY ROAD, PROCEED INTO ALAMEIN ROAD, TURN LEFT INTO LANDSBOROUGH STREET, TURN RIGHT INTO BOOYSENS ROAD, PROCEED INTO SUAER STREET, PROCEED AND ENTER JOHANNESBURG METRO MALL TAXI RANK, DROP OFF AND LOAD.

RETURN USING SAME ROUTE

7.1.1.9. KLIPSPRUIT WEST SHOPPING CENTER TAXI RANK (Origin), JOHANNESBURG METRO MALL TAXI RANK (Destination) - GPOCJ(JSSTA)4007.A1(10021M1001RW00056764)FROM KLIPSPRUIT WEST SHOPPING CENTER TAXI RANK, LOAD, PROCEED INTO ST. ETIENNE STREET, TURN LEFT INTO KLIPSPRUIT VALLEY ROAD, TURN LEFT INTO FUSCIA ROAD, TURN RIGHT INTO BRIDGE ROAD, TURN LEFT INTO MAIN ROAD, TURN RIGHT INTO UNION AVENUE, PROCEED AND TURN LEFT INTO GOLDEN HIGHWAY, PROCEED AND JOIN N1 NORTH, PROCEED AND JOIN N12 EAST, PROCEED AND JOIN M1 NORTH, PROCEED AND TURN LEFT INTO SAUER STREET, PROCEED AND ENTER JOHANNESBURG METRO MALL TAXI RANK, DROP OFF AND LOAD.

RETURN USING SAME ROUTE

7.1.1.1 FREEDOM PARK (SHOPRITE) TAXI RANK (Origin), LENASIA TAXI RANK (Destination) -GPOCJ(JSSTA)4008(10021010021P00056765)FREEDOM PARK SHOPRITE TAXI RANK, LOAD, PROCEED INTO JAN DE NECKER DRIVE, PROCEED INTO HOOF ROAD, TURN LEFT INTO CONCORDE ROAD, PROCEED INTO CAVENDISH ROAD, TURN RIGHT INTO KIMBERLEY AVENUE, TURN RIGHT INTO EAST ROAD, TURN LEFT INTO MAIN ROAD, PROCEED INTO KLIPSPRUIT VALLEY ROAD, TIRN RIGHT INTO NIRVANA DRIVE, TURN LEFT INTO LENASIA DRIVE, TURN LEFT INTO ROSE AVENUE, TURN RIGHT INTO ELAND STREET, TURN LEFT INTO ANEMONE AVENUE, PROCEED AND ENTER LENASIA TAXI RANK. (CNR ANEMONE AVENUE AND GEMSBOK STREET)

RETURN USING SAME ROUTE

7.1.1.1 SOUTHGATE MALL TAXI RANK (Origin), JOHANNESBURG DOORNFONTEIN TAXI RANK/ BRAAMFONTEIN/ COMMISSIONER STREET TAXI RANK (Destination) - GPOCJ(JSSTA)4009(1001YK10021T00056766)FROM SOUTHGATE MALL TAXI RANK, LOAD, TURN RIGHT INTO RIFLE RANGE ROAD, TURN LEFT INTO SHAKESPEARE AV EVENUE, TURN RIGHT INTO ALWEN WEST ROAD, PROCEED INTO DORADO AVENUE, TURN RIGHT INTO NORTHERN PARK WAY, PROCEED INTO ALAMEIN ROAD, TURN LEFT INTO LANDSBOROUGH STREET, TURN RIGHT INTO BOOYSENS ROAD, PROCEED INTO SAUER STREET, TURN RIGHT INTO BODYSENS ROAD, PROCEED INTO SAUER STREET, TURN RIGHT INTO BOD STREET, TURN RIGHT INTO ROCKY STREET, PROCEED INTO ERROR STREET, TURN RIGHT INTO STAIB STREET, PROCEED AND ENTER DOORNFONTEIN TAXI RANK, (CNR STAIB STREET AND ANGLE STREET), DROP OFF AND LOAD.

RETURN USING SAME ROUTE

7.1.1.1 ZAKARIA PARK TAXI RANK (Origin), JOHANNESBURG METRO MALL TAXI RANK (Destination) -GPOCJ(JSSTA)4010(10021U1001RW00056767)FROM ZAKARIA PARK TAXI RANK, LOAD, PROCEED INTO TUMERIC AVENUE, PROCEED INTO CHILLE STREET, TURN RIGHT INTO GOLDEN HIGHWAY, TURN RIGHT INTO JAN DE NECKER DRIVE, PROCEED INTO OLD VEREENIGING ROAD, TURN RIGHT INTO GOLDEN HIGHWAY, TURN RIGHT INTO COLUMBINE AVENUE, TURN LEFT INTO M1 NORTH, PROCEED AND TURN LEFT INTO BOOYSENS ROAD, PROCEED INTO SAUER STREET, PROCEED AND ENTER JOHANNESBURG METRO MALL TAXI RANK, DROP OFF AND LOAD

RETURN USING SAME ROUTE

7.1.1.1 FREEDOM PARK TAXI RANK (Origin), ORANGE FARM BLUE TAXI RANK (Destination) -GPOCJ(JSSTA)4011(10021V10021H00056768)FREEDOM PARK SHOPRITE TAXI RANK, LOAD, PROCEED INTO JAN DE NECKER DRIVE, PROCEED INTO HOOF ROAD, TURN LEFT INTO CONCORDE ROAD, PROCEED INTO CAVENDISH ROAD, PROCEED AND TURN RIGHT INTO GOLDEN HIGHWAY, TURN LEFT INTO UNKNOWN STREET, PROCEED AND ENTER ORANGE FARM BLUE TAXI RANK. DROP OFF AND LOAD

RETURN ROUTE

FROM ORANGE FARM BLUE TAXI RANK, LOAD, TURN RIGHT INTO UNKNOWN STREET, TURN RIGHT INTO GOLDEN HIGHWAY, TURN LEFT INTO UNKNOWN ROAD, PROCEED INTO CAVENDISH ROAD, PROCEED AND TURN RIGHT INTO HOOF ROAD, PROCEED INTO JAN DE NECKER DRIVE, PROCEED AND ENTER FREEDOM PARK TAXI RANK, DROP OFF AND LOAD.

7.1.1.1 KLIPTOWN POST OFFICE WALTER SISULU SQUARE TAXI RANK / ELDORADO PARK (Origin), FREEDOM PARK KLIPTOWN TAXI RANK / NATURENA (Destination) - GPOCJ(JSSTA)4012(10021W10021X00056769)FROM KLIPTOWN WALTER SISULU SQUARE TAXI RANK, LOAD, PROCEED INTO UNION AVENUE, TURN RIGHT INTO MILNERTON STREET, TURN LEFT INTO MAPELABERG ROAD, TURN LEFT INTO WITTERBERG AVENUE, TURN RIGHT INTO UNION AVENUE, TURN LEFT INTO GOLDEN HIGHWAY, TURN LEFT INTO JAN DE NECKER DRIVE, TURN LEFT INTO PARKWAY DRIVE, PROCEED INTO CONVENYOR ROAD, TURN RIGHT INTO FURNACE STREET, TURN RIGHT INTO FOUNDRY STREET, TURN RIGHT INTO FORMACE STREET, TURN RIGHT INTO FOUNDRY STREET, TURN RIGHT INTO AMBEELD STREET, TURN RIGHT INTO FOUNDRY STREET, TURN RIGHT INTO ARMBEELD STREET, TURN RIGHT INTO GONVERYOR ROAD, PROCEED INTO PARKWAY DRIVE, TURN RIGHT INTO GONVERYOR ROAD, PROCEED INTO PARKWAY DRIVE, TURN RIGHT INTO GONVERYOR ROAD, PROCEED INTO AMBEELD STREET, TURN RIGHT INTO GONVERYOR ROAD, PROCEED INTO AMBEELD STREET, TURN RIGHT INTO FOUNDRY STREET, TURN RIGHT INTO ARMBEELD STREET, TURN RIGHT INTO FOUNDRY STREET, TURN RIGHT INTO ARMOND DE NECKER DRIVE, PROCEED INTO HOOF ROAD, PROCEED INTO PARKWAY DRIVE, TURN RIGHT INTO GONVERYOR ROAD, PROCEED INTO AMBEELD STREET, TURN RIGHT INTO FOUNDRY STREET, TURN RIGHT INTO CONCORDE ROAD, PROCEED INTO AVENDISH ROAD, PROCEED INTO HOOF ROAD, TURN LEFT INTO CONCORDE ROAD, PROCEED INTO CAVENDISH ROAD, TURN RIGHT INTO KIMBERLEY AVENUE, TURN RIGHT INTO EAST ROAD, PROCEED INTO BOUNDARY ROAD, PROCEED AND ENTER FREEDOM PARK KLIPTOWN TAXI RANK, DROP OFF AND LOAD.

RETURN USING SAME ROUTE

7.1.1.1 SLOVO PARK TAXI RANK / ELDORADO PARK (Origin), JOHANNESBURG METRO MALL TAXI RANK / BRAAMFONTEIN (Destination) - GPCOJ(JSSTA)4013(10021Y10021Z00056770)FROM SLOVO PARK TAXI RANK, LOAD, PROCEED INTO STOCKWELL AVENUE, TURN LEFT INTO CONCORDE TURN RIGHT INTO HOOF ROAD, GOLDEN HIGHWAY, PROCEED AND JOIN M1 NORTH, PROCEED AND TURN LEFT INTO BOOYSENS ROAD, PROCEED STRAIGHT INTO SAUER STREET, PROCEED AND ENTER JOHANNESBURG METRO MALL TAXI RANK, DROP OFF AND LOAD

RETURN ROUTE

FROM JOHANNESBURG METRO MALL TAXI RANK, LOAD, PROCEED AND TURN RIGHT INTO PIM STREET, TURN RIGHT INTO SIMMONDS STREET, TURN RIGHT INTO ANDERSON STREET, TURN LEFT INTO SAUER STREET, PROCEED INTO BOOYSENS ROAD, PROCEED INTO KIMBERLEY ROAD, PROCEED INTO M1 NORTH, PROCEED INTO GOLDEN HIGHWAY, TURN RIGHT INTO HOOF ROAD, TURN LEFT INTO CONCORDE ROAD, TURN RIGHT INTO STOCKWELL AVENUE, PROCEED AND ENTER SLOVO PARK TAXI RANK, DROP OFF AND LOAD.

7.1.1.1 KLIPTOWN TAXI RANK / ELDORADO PARK (Origin), TO VLAKFONTEIN TAXI RANK (Destination) -GPCOJ(JSSTA)4016(10022010022300056773)FROM KLIPTOWN TAXI RANK PROCEED TO UNION ROAD AT KLIPTOWN POST OFFICE. AT POST OFFICE TURN RIGHT INTO BOUNDRY ROAD PROCEED DOWN TO NANCEFIELD INDUSTRIAL AREA JOINING THE GOLDEN HIGHWAY. AT GOLDEN HIGHWAY TURN RIGHT AND PROCEED TO EIKENHOF FOURWAY STOP. AT FOURWAY STOP AT EIKENHOF PROCEED ON THE GOLDEN HIGHWAY UP TO ZACHARIA PARK. AT ZACHARIA PARK FILLING STATION (CALTEX) TURN LEFT OFF THE GOLDEN HIGHWAY ONTO TUMARIC DRIVE. DRIVE STRAIGHT AND TURN RIGHT ONTO CLOVE DRIVE PROCEED STRAIGHT AND TURN RIGHT IN BORAGE STREET. DRIVES ALONG THE ROAD UNTIL BY THE T-JUNCTION TURN LEFT INTO VLAKFONTEIN. NEXT TO JUNCTION TURN LEFT INTO THE NEXT INTERSECTION AT THE TERMINAL.

RETURN TRIP THE SAME

7.1.1.1 KLIPTOWN TAXI RANK / ELDORADO PARK (Origin), TO NASREC FNB SOCCER STADIUM/ ORMONDE VIEW / AEROTON (Destination) - GPCOJ(JSSTA)4014(10022010022100056771)FROM KLIPTOWN/ ELDORADO PARK TAXI RANK, LOAD, PROCEED ON TO UNION ROAD. TURN LEFT INTO THE GOLDEN HIGHWAY AND PROCEED ON THE R553 JOINING ADCOCK INGHAM AND TURN RIGHT JOINING NASREC ROAD. PROCEED LEFT DOWN NASREC ROAD PASSING THE EXIBITION CENTRE AND TURN LEFT INTO NASREC.

RETURN ON SAME ROUTE

7.1.1.1 KLIPTOWN TAXI RANK / ELDORADO PARK (Origin), TO EDGARDALE TAXI RANK (Destination) -GPCOJ(JSSTA)4015(10022010022200056772)PROCEED ON THE N1 NORTH TAKE ROODEPOORT TURN OFF LEFT AND JOINS IN TO MAIN REEF ROAD TURN INTO PRESS STREET JOIN UP WITH LOKOMOTIVE STREET TURN LEFT FROM LOKOMOTIVE STREET TURN LEFT INTO HOOP STREET LEADING UP TO EDGARDALE.

RETURN ON SAME ROUTE.

7.1.1.1 ELDORADO PARK/ KLIPTOWN TAXI RANK (Origin), JOHANNESBURG / DOORNFONTEIN/ BRAAMFONTEIN (Destination) - GPCOJ(JSSTA)4021(10022810022900056779)FROM EXTENSION 9 KLIPSPRUIT WEST, EXECTRA INTO MAIN ROAD, CROSSING GOLDEN HIGHWAY INTO FREEDOM PARK ALONG OLD VEREENIGING ROAD. RIGHT INTO NATURENA EXTENSION VIA FLORA STREET, STRIAGHT INTO SUNCITY DIEPKLOOF PRISON, INTO MAIN ROAD TO SOUTHGATE SHOPPING CENTRE, INTO RIFLE RANGE ROAD, LEFT INTO SHAKSPEARE VIA WITSPOS, GOLD REEF CITY INTO SOUTHDALE SHOPPING CENTRE, LEFT INTO LANDSBOROUGH STREET,

INTO BOOYSENS ROAD, TO SELBY INTO SAUER STREET, RIGHT INTO BREE STREET, PROCEED TO DOORNFONTEIN.

ALTERNATIVELY FROM BREE STREET, TURN LEFT INTO RISSIK STREET, TURN LEFT INTO DE KORTE STREET, PROCEED TO BRAAMFONTEIN, DROP OFF AND LOAD.

- 7.1.1.2 KLIPSPRUIT WEST TAXI RANK (Origin), SOUTHGATE SHOPPING CENTER TAXI RANK (Destination) -GPCOJ(JSSTA)4020(10022410022700056778)FROM KLIPSPRUIT WEST SHOPPING CENTRE VIA UNION ROAD, ST. ETTIENE STREET VIA FUSCHIA ROAD, INTO BRIDGE STREET VIA KLIPTOWN POST OFFICE, UNION ROAD ONTO GOLDEN HIGHWAY TURN LEFT INTO GOLDEN HIGHWAY, PASS DEVELAND, DIEPKLOOF PRISON, PROCEED TO SOUTHGATE MALL, DROP OFF AND LOAD.
- 7.1.1.2 BUSHKOPPIES ELDORADO PARK (Origin), JOHANNESBURG BRAAMFONTEIN (Destination) -GPCOJ(JSSTA)4023(10022B10022C00056782)FROM BUSHKOPPIES TAXI RANK ON THE CORNER OF STOCKWELL AND PALMERSTON STREET, PROCEED ON STEVE WEG, THROUGH BUSHKOPPIES ESTATES, TURNING LEFT INTO MALBOROUGH STREET, JOINING CONCORDE ROAD, TURNING RIGHT ONTO CONCORDE ROAD, JOINING MAIN ROAD, TURN RIGHT, PROCEED UP TO GOLDEN HIGHWAY PROCEED AND JOIN N1 NORTH, PROCEED AND JOIN N12 EAST, PROCEED AND JOIN M1 NORTH, PROCEED AND TURN LEFT INTO BOOYSENS ROAD, PROCEED INTO SAUER STREET, PROCEED AND ENTER JOHANNESBURG METRO MALL TAXI RANK, DROP OFF AND LOAD.
- 7.1.1.2 SOUTHGATE SHOPPING CENTER TAXI RANK (Origin), CORRONATIONVILLE TAXI RANK (Destination) -GPCOJ(JSSTA)4022(10022710022A00056780)EXIT SOUTHGATE ONTO RIFLE RANGE ROAD TURNING RIGHT, PROCEED TURNING LEFT ONTO NASREC ROAD, PROCEED PAST FNB STADIUM, PROCEED STRIGHT UP TO MAIN REEF ROAD, TURN LEFT ON MAIN REEF ROAD, TURN RIGHT AT LINK ROAD, PROCEED TO NEWCLARE ROAD, PROCEEDING ON PRICE STREET, TURN RIGHT INTO FUEL ROAD, TURN RIGHT INTO OUDSHORING STREET AT THE TAXI RANK.

RETURN TRIP THE SAME.

- 7.1.1.2 SOUTHGATE SHOPPING CENTER TAXI RANK (Origin), ELDORADO PARK/ KLIPTOWN TAXI RANK (Destination) -GPCOJ(JSSTA)4019(10022710022800056776)FROM SOUTHGATE VIA NATURENA ONTO MAIN ROAD TO 2 ALTERNATIVE TURNS. STRAIGHT WITH MAIN ROAD OR RIGHT INTO COLUMBINE, LEFT ONTO GOLDEN HIGHWAY, DOWN MAIN ROAD, LEFT AT FLORA STREET, INTO NATURENA, THROUGH TO OLD VEREENIGING ROAD, TO FREEDOM PARK ACROSS GOLDEN HIGHWAY, INTO MAIN ROAD, INTO EXTENSION AND KLIPSPRUIT WEST, GOLDEN HIGHWAY, PAS DEVLAND, TURN RIGHT AT UNION ROAD TO ELDORADO EXTENSION 2, 6, 7, PROCEED TO KLIPTOWN AND KLIPSPRUIT WEST, DROP OFF AND LOAD.
- 7.1.1.2 FREEDOM PARK TAXI RANK (Origin), DOORNFONTEIN INFORMAL TAXI RANK (Destination) -GPCOJ(JSSTA)4018(10021V10022600056775)FROM FREEDOM PARK OLD VEREENIN\GING ROAD INTO GOLDEN HIGHWAY PASS (SUNCITY) DIEPLKOOF PRISON VIA MEREDALE MAIN ROAD INTO SOUTHGATE VIA RIFLE RANGE, LEFT INTO SHAKESPEARE, INTO ALWEN WEST PASS WITPOS AND GOLD REEF CITY, SOUTHDALE SHOPPING CENTRE, BOOYSENS ROAD VIA SELBY INTO SAUER STREET, RIGHT INTO BREE STREET, PROCEED TO DOORNFONTEIN.

ALTERNATIVELY FROM BREE STREET, TURN LEFT INTO RISSIK STREET, TURN LEFT INTO DE KORTE STREET, PROCEED TO BRAAMFONTEIN, DROP OFF AND LOAD.

- 7.1.1.2 KLIPSPRUIT WEST TAXI RANK (Origin), BRAAMFONTEIN INFORMAL TAXI RANK (Destination) -GPCOJ(JSSTA)4017(10022410022500056774)FROM KLIPSPRUIT WEST SHOPPING CENTER TAXI RANK, LOAD, PROCEED INTO ST.ETTIENNE STREET, TURN LEFT INTO KLIPSPRUIT VALLEY ROAD, PROCEED INTO MAIN ROAD, PROCEED INTO HOOF ROAD, PROCEED INTO JAN DE NECKER DRIVE, TURN RIGHT INTO ROAD FROM VEREENIGING, TURN RIGHT INTO UNKNOWN STREET, PROCEED INTO HEFER STREET, TURN LEFT INTO NICOL AVENUE, TURN RIGHT INTO HEFER STREET, TURN LEFT INOT MALTA STREET, TURN RIGHT INTO JAN DER NECKER AVENUE, TURN LEFT INTO FLORA STREET, TURN RIGHT INTO ALWEN WEST STREET, PROCEED INTO DORADO, TURN LEFT INTO SHAKESPEARE AVENUE, TURN RIGHT INTO ALWEN WEST STREET, PROCEED INTO DORADO ROAD, TURN RIGHT INTO NORTHERN PARKWAY ROAD, PROCEED INTO ALEMIEN ROAD, TURN RIGHT INTO LANDSBROUGH STREET, TURN RIGHT INTO BOOYSENS ROAD, PROCEED INTO SAUER STREET RIGHT INTO DREE STREET – IN BREE STREET TURN RIGHT INTO BE RISSIK STREET, LEFT TO BRAAMFONTEIN AND LEFT INTO DE KORTE UNTIL STATION ROAD, TURNING LEFT AT STATION ROAD AND RIGHT INTO WOLMARANS AND RIGHT ONTO THE M1 SOUTH ON RAMP RETURN TRIP.
- 7.1.1.2 NATURENA TAXI RANK/ SUNCITY (Origin), DOORNFONTEIN INFORMAL TAXI RANK (Destination) -

GPCOJ(JSSTA)4024(10022D10022600056784)FROM NATURENA TAXI RANK, LOAD, TURN RIGHT INTO JAN DE NECKER STREET, RIGHT INTO MAIN RAOD, PROCEED ONTO RIFLE RANGE ROAD, TURN LEFT ONTO SHAKEPEARE ROAD, PROCEED ONTO NORTHERN PARKWAY ROAD PROCEED PASS GOLD REEF CITY , PROCEED ONTO ALEMEIN STREET, TURN LEFT ONTO LANDSBROUGH ROAD, TURN RIGHT ONTO BOOYSENS ROAD, PROCEED ONTO SAUER STREET, TURN RIGHT ONTO BREE STREET UNTIL DOORNFONTEIN TAXI RANK

RETURN TRIP THE SAME

7.1.1.2 VLAKFONTEIN TAXI RANK (Origin), SOUTHGATE MALL TAXI RANK (Destination) -GPCOJ(JSSTA)4025(10020R1001YK00058553)FROM VLAKFONTEIN TAXI RANK, LOAD, TURN RIGHT INTO GOLDEN HIGHWAY, PROCEED AND PASS ELDORADO PARK, DEVLAND, VIKING AND TURN RIGHT INTO COLUMBINE AVENUE, TURN LEFT INTO SOUTHGATE MALL TAXI RANK, DROP OFF AND LOAD.

RETURN USING SAME ROUTE FROM VLAKFONTEIN TURN RIGHT INTO GOLDEN HIGHWAY, PROCEED INTO JAN DE NECKER, TURN RIGHT INTO HEFER ROAD, PROCEED INTO NATURENA, TURN LEFT INTO MALTA ROAD, TURN RIGHT INTO JAN DE NECKER ROAD, TURN LEFT INTO FLORA STREET, TURN RIGHT INTO MAIN ROAD, TURN RIGHT INTO COLUMBINE ROAD, TURN LEFT INTO SOUTHGATE.

1) AOGPGP0121398 2) ZP PHIRI 8302140753080	3) 7099 EXT 03, KHUTSONG, WESTRAND, 2499
2	CARLETONVILLE UNITED TAXI ASSOCIATION
4) LGPGP0114804 Transfer of OL6)	5) 1 x 15 (Seating) Gazette Number: GPGWR275(TRP) (04 Apr 2017)

- 7.1.) Proposed List of Routes
- 7.1.1.) Minibus taxi-type service
- 7.1.1.1. KHUTSONG EXTENSION 3 MAIN TAXI RANK (NXUMALO STREET) (Origin), Carletonville Taxi Rank (EXT 7& 9) (Destination) - GPWRDMCUTA0335(10000E1001EW00049955)FROM KHUTSONG MAIN TAXI RANK ON NXUMALO STREET, TURN LEFT INTO NZWANZWA DRIVE, PROCEED AND TURN RIGHT INTO SOMPANE DRIVE, TURN LEFT INTO WELVERDIEND ROAD, PROCEED AND TURN RIGHT INTO R500, PROCEED AND TURN LEFT AFTER THE BRIDGE INTO STATION STREET, PROCEED AND TURN LEFT INTO PAUL KRUGER STREET, TURN RIGHT INTO ONYX DRIVE, TURN RIGHT INTO CORRONATION STREET, TURN LEFT INTO BLOUBERG STREET, DROP OFF, PICK UP ALL THE WAY

ON RETURN DROP OFF AND PICK UP AT CHECKER'S STORE

AND RETURN ALONG THE SAME ROUTE

7.1.1.2. KHUTSONG EXTENSION 3 MAIN TAXI RANK (NXUMALO STREET) (Origin), WELVERDIEND MAIN TAXI RANK (on 10th Avenue) (Destination) - GPWRDMCUTA0336(10000E10000100049953)FROM KHUTSONG MAIN TAXI RANK ON NXUMALO STREET, TURN LEFT INTO NZWANZWA DRIVE, PROCEED AND TURN RIGHT INTO SOMPANE DRIVE, PROCEED AND TURN RIGHT INTO WEVERDIEND ROAD, DROP OFF AND LOAD, PROCEED AND TURN LEFT INTO SEVENTEETH AVENUE, TURN RIGHT INTO TENTH AVENUE, PROCEED AND ENTER THE WELVERDIEND MAIN TAXI RANK ON 10TH AVENUE,

RETURN BACK THE SAME ROUTE

7.1.1.3. KHUTSONG EXTENSION 3 MAIN TAXI RANK (NXUMALO STREET) (Origin), Carletonville Taxi Rank (EXT 7& 9) (Destination) - GPWRDMCUTA0334(10000E1001EW00049954)FROM KHUTSONG MAIN TAXI RANK ON NXUMALO STREET, TURN LEFT INTO NZWANZWA DRIVE, PROCEED AND TURN RIGHT INTO SOMPANE DRIVE, TURN LEFT INTO WELVERDIEND ROAD, PROCEED AND TURN RIGHT INTO R500, PROCEED AND TURN LEFT AFTER THE BRIDGE INTO STATION STREET, PROCEED AND TURN LEFT INTO PAUL KRUGER STREET, TURN RIGHT INTO ONYX DRIVE, TURN RIGHT INTO CORRONATION STREET, TURN LEFT INTO BLOUBERG STREET, DROP OFF AND PICK UP ALL THE WAY

AND RETURN ALONG THE SAME ROUTE

7.1.1.4. CARLETONVILLE MAIN TAXI RANK (Origin), KHUTSONG EXTENSION 3 MAIN TAXI RANK (NXUMALO STREET) (Destination) - GPWRDMCUTA0303(10000M10000E00049932)FROM CARLETONVILLE MAIN TAXI RANK)TURN RIGHT INTO ONYX DRIVE, PROCEED INTO AGATE STR, TURN RIGHT INTO AGNEW ROAD, TURN LEFT INTO N12 TO JOHANNESBURG, TURN RIGHT INTO R558, TURN LEFT AND PROCEED ACROSS RAILWAY LINE INTO LENASIA DRIVE, ENTER LENASIA MAIN TAXI RANK DROP OFF AND PROCEED INTO NERVANE DRIVE, TURN RIGHT INTO N12, TURN LEFT INTO SOUTH GATE SHOPPING MALL MAIN TAXI RANK, DROP OFF ONLY, RETURN TO N12, PROCEED AND TURN LEFT INTO RISSIK STREET, PROCEED AND TURN RIGHT INTO DE VILLIERS STR.. PROCEED AND TURN LEFT INTO WANDERES STREET, PROCEED AND TURN LEFT INTO PARK CITY MAIN TAXI

RANK DROP OFF LOAD

AND BACK SAME ROUTE.

7.1.1.5. CARLETONVILLE MAIN TAXI RANK (Origin), Deelkraal Mine Taxi Rank (Deelkraal) (Destination) -GPWRDMCUTA0319(10000M10000700049935)FROM CARLETONVILLE MAIN TAXI RANK, TURN LEFT INTO ONYX DRIVE. PROCEED AND TURN RIGHT INTO N12/ R29, TURN LEFT INTO WELVERDIEND / EANDSRAND DRIVE, PROCEED AND TURN RIGHT INTO DEELKRAAL DRIVE, PROCEED AND TURN LEFT INTO DEELKRAAL VILLAGE, DROP OFF AND PICK UP AND PROCEED INTO DEELKRAAL MINE MAIN TAXI RANK DROP PICKUP

AND BACK SAME ROUTE.

7.1.1.6. CARLETONVILLE MAIN TAXI RANK (Origin), WELVERDIEND MAIN TAXI RANK (on 10th Avenue) (Destination) -GPWRDMCUTA0304(10000M10000100049945)FROM CARLETONVILLE MAIN TAXI RANK, TURN RIGHT INTO ONYX DRIVE, TURN LEFT INTO ANNAN ROAD, AND TURN LEFT INTO STATION STREET. PROCEED INTO OBERHOLZER MAIN TAXI RANK PICKUP ONLY, AND PROCEED PASS FRIENDLY SUPERMARKET, PROCEED INTO R501, PROCEED PASS WELVERDIEND POLICE STATION, OFFLOAD AND PICK UP, MAKE A U-TURN AT POLICE STATION AND REJOIN R501, TURN LEFT AND CROSS RAIL-LINE INTO 17TH AVENUE, TURN LEFT INTO 10TH AVENUE, TURN RIGHT INTO WELVERDIEND MAIN TAXI RANK AND

RETURN USING SAME ROUTE

7.1.1.7. CARLETONVILLE MAIN TAXI RANK (Origin), KHUTSONG EXTENSION 3 MAIN TAXI RANK (NXUMALO STREET) (Destination) - GPWRDMCUTA0331(10000M10000E00049948)FROM CARLTONVILLE MAIN TAXI RANK, LOAD, TURN RIGHT INTO ONYX DRIVE, TURN LEFT ANNAN ROAD, TURN LEFT INTO SOUTH STREET, TURN RIGHT INTO ADA STREET, PROCEED AND TURN LEFT INTO WELVERDIEND ROAD, TURN LEFT INTO KHUTSONG SOUTH MAIN TAXI RANK. DROP AND PICK UP, TURN RIGHT INTO SOMPANO STREET, PROCEED AND TURN LEFT INTO MOFOBE STREET, TURN LEFT INTO NXUMALO DRIVE, PROCEED AND TURN RIGHT INTO NZWANZWA DRIVE, TURN LEFT INTO NXUMALO DRIVE, PROCEED INTO KHUTSONG MAIN TAXI RANK ON NXUMALO STREET, DROP OFF AND LOAD,

RETURN THE SAME ROUTE

- 7.1.1.8. CARLETONVILLE MAIN TAXI RANK (Origin), Khutsong South Taxi Rank (Khutsong South) (Destination) -GPWRDMCUTA0303A(10000M10000800049949)FROM CARLTONVILLE MAIN TAXI RANK, LOAD, TURN RIGHT INTO ONYX DRIVE, TURN LEFT INTO ANNAN ROAD, PROCEED AND TURN LEFT INTO SOUTH STREET, TURN RIGHT INTO ADA STREET, PROCEED AND TURN RIGHT INTO OBERHOLZER MAIN TAXI RANK, LOAD AND PROCEED PASS TRAFFIC DEPARTMENT AND JOIN R500, TURN LEFT INTO WELVERDIEND ROAD AND PROCEED TO WATERSEDGE GARAGE, DROP OFF, PROCEED TO LIVING GOLD, DROP OFF AND LOAD, PROCEED AND TURN LEFT INTO KHUTSONG SOUTH MAIN TAXI RANK,DROP OFF AND LOAD ALTERNATE TO ROUTE GPWRDMCUTA0303
- 7.1.1.9. CARLETONVILLE MAIN TAXI RANK (Origin), DEPAN FARMS AND BRANDVLEI FARMS (Destination) -GPWRDMCUTA0329(10000M1001F100049951)FROM CARLTONVILLE MAIN TAXI RANK, TURN RIGHT ONXY DRIVE, TURN RIGHT INTO ANNAN ROAD, PROCEED INTO STATION STREET, TURN LEFT INTO VAN ZYL STREET, LOAD, TURN LEFT INTO ADA ROAD, PROCEED INTO R500, PROCEED TO DEPAN FARMS, DROP OFF AND LOAD, PROCEED PASS FOURWAY STOP, TURN RIGHT INTO KRUGERSDORP ROAD, PROCEED TO BRANDTVLEI, DROP OFF AND PICK UP AT BRANDTVLEI GARAGE, MAKE A U-TURN AND RETURN BACK THE SAME ROUTE

1) AOGPGP0121398 2) ZP PHIRI 8302140753080	3) 7099 EXT 03, KHUTSONG, WESTRAND, 2499
5 4) LGPGP016122 Transfer of OL	CARLETONVILLE UNITED TAXI ASSOCIATION 5) 1 x 15 (Seating)
4) LGFGF010122 Hallslei 01 OL	5) TX T5 (Sealing)
6)	Gazette Number: GPGWR275(TRP) (04 Apr 2017)

^{7.1.)} Proposed List of Routes

7.1.1.1. CARLETONVILLE MAIN TAXI RANK (Origin), Khutsong South Taxi Rank (Khutsong South) (Destination) -GPWRDMCUTA0303A(10000M10000800049949)FROM CARLTONVILLE MAIN TAXI RANK, LOAD, TURN RIGHT INTO ONYX DRIVE, TURN LEFT INTO ANNAN ROAD, PROCEED AND TURN LEFT INTO SOUTH STREET, TURN RIGHT INTO ADA STREET, PROCEED AND TURN RIGHT INTO OBERHOLZER MAIN TAXI RANK, LOAD AND PROCEED PASS TRAFFIC DEPARTMENT AND JOIN R500, TURN LEFT INTO WELVERDIEND ROAD AND PROCEED TO WATERSEDGE GARAGE, DROP OFF, PROCEED TO LIVING GOLD, DROP OFF AND LOAD, PROCEED AND TURN LEFT INTO KHUTSONG SOUTH MAIN TAXI RANK,DROP OFF AND LOAD ALTERNATE TO ROUTE GPWRDMCUTA0303

^{7.1.1.)} Minibus taxi-type service

- 7.1.1.2. CARLETONVILLE MAIN TAXI RANK (Origin), DEPAN FARMS AND BRANDVLEI FARMS (Destination) -GPWRDMCUTA0329(10000M1001F100049951)FROM CARLTONVILLE MAIN TAXI RANK, TURN RIGHT ONXY DRIVE, TURN RIGHT INTO ANNAN ROAD, PROCEED INTO STATION STREET, TURN LEFT INTO VAN ZYL STREET, LOAD, TURN LEFT INTO ADA ROAD, PROCEED INTO R500, PROCEED TO DEPAN FARMS, DROP OFF AND LOAD, PROCEED PASS FOURWAY STOP, TURN RIGHT INTO KRUGERSDORP ROAD, PROCEED TO BRANDTVLEI, DROP OFF AND PICK UP AT BRANDTVLEI GARAGE, MAKE A U-TURN AND RETURN BACK THE SAME ROUTE
- 7.1.1.3. CARLETONVILLE MAIN TAXI RANK (Origin), KHUTSONG EXTENSION 3 MAIN TAXI RANK (NXUMALO STREET) (Destination) - GPWRDMCUTA0331(10000M10000E00049948)FROM CARLTONVILLE MAIN TAXI RANK, LOAD, TURN RIGHT INTO ONYX DRIVE, TURN LEFT ANNAN ROAD, TURN LEFT INTO SOUTH STREET, TURN RIGHT INTO ADA STREET, PROCEED AND TURN LEFT INTO WELVERDIEND ROAD, TURN LEFT INTO KHUTSONG SOUTH MAIN TAXI RANK. DROP AND PICK UP, TURN RIGHT INTO SOMPANO STREET, PROCEED AND TURN LEFT INTO MOFOBE STREET, TURN LEFT INTO NXUMALO DRIVE, PROCEED AND TURN RIGHT INTO NZWANZWA DRIVE, TURN LEFT INTO NXUMALO DRIVE, PROCEED INTO KHUTSONG MAIN TAXI RANK ON NXUMALO STREET, DROP OFF AND LOAD,

RETURN THE SAME ROUTE

7.1.1.4. CARLETONVILLE MAIN TAXI RANK (Origin), WELVERDIEND MAIN TAXI RANK (on 10th Avenue) (Destination) -GPWRDMCUTA0304(10000M10000100049945)FROM CARLETONVILLE MAIN TAXI RANK, TURN RIGHT INTO ONYX DRIVE, TURN LEFT INTO ANNAN ROAD, AND TURN LEFT INTO STATION STREET. PROCEED INTO OBERHOLZER MAIN TAXI RANK PICKUP ONLY, AND PROCEED PASS FRIENDLY SUPERMARKET, PROCEED INTO R501, PROCEED PASS WELVERDIEND POLICE STATION, OFFLOAD AND PICK UP, MAKE A U-TURN AT POLICE STATION AND REJOIN R501, TURN LEFT AND CROSS RAIL-LINE INTO 17TH AVENUE, TURN LEFT INTO 10TH AVENUE, TURN RIGHT INTO WELVERDIEND MAIN TAXI RANK AND

RETURN USING SAME ROUTE

7.1.1.5. KHUTSONG EXTENSION 3 MAIN TAXI RANK (NXUMALO STREET) (Origin), WELVERDIEND MAIN TAXI RANK (on 10th Avenue) (Destination) - GPWRDMCUTA0336(10000E10000100049953)FROM KHUTSONG MAIN TAXI RANK ON NXUMALO STREET, TURN LEFT INTO NZWANZWA DRIVE, PROCEED AND TURN RIGHT INTO SOMPANE DRIVE, PROCEED AND TURN RIGHT INTO WEVERDIEND ROAD, DROP OFF AND LOAD, PROCEED AND TURN LEFT INTO SEVENTEETH AVENUE, TURN RIGHT INTO TENTH AVENUE, PROCEED AND ENTER THE WELVERDIEND MAIN TAXI RANK ON 10TH AVENUE,

RETURN BACK THE SAME ROUTE

7.1.1.6. KHUTSONG EXTENSION 3 MAIN TAXI RANK (NXUMALO STREET) (Origin), Carletonville Taxi Rank (EXT 7& 9) (Destination) - GPWRDMCUTA0334(10000E1001EW00049954)FROM KHUTSONG MAIN TAXI RANK ON NXUMALO STREET, TURN LEFT INTO NZWANZWA DRIVE, PROCEED AND TURN RIGHT INTO SOMPANE DRIVE, TURN LEFT INTO WELVERDIEND ROAD, PROCEED AND TURN RIGHT INTO R500, PROCEED AND TURN LEFT AFTER THE BRIDGE INTO STATION STREET, PROCEED AND TURN LEFT INTO PAUL KRUGER STREET, TURN RIGHT INTO ONYX DRIVE, TURN RIGHT INTO CORRONATION STREET, TURN LEFT INTO BLOUBERG STREET, DROP OFF AND PICK UP ALL THE WAY

AND RETURN ALONG THE SAME ROUTE

7.1.1.7. KHUTSONG EXTENSION 3 MAIN TAXI RANK (NXUMALO STREET) (Origin), Carletonville Taxi Rank (EXT 7& 9) (Destination) - GPWRDMCUTA0335(10000E1001EW00049955)FROM KHUTSONG MAIN TAXI RANK ON NXUMALO STREET, TURN LEFT INTO NZWANZWA DRIVE, PROCEED AND TURN RIGHT INTO SOMPANE DRIVE, TURN LEFT INTO WELVERDIEND ROAD, PROCEED AND TURN RIGHT INTO R500, PROCEED AND TURN LEFT AFTER THE BRIDGE INTO STATION STREET, PROCEED AND TURN LEFT INTO PAUL KRUGER STREET, TURN RIGHT INTO ONYX DRIVE, TURN RIGHT INTO CORRONATION STREET, TURN LEFT INTO BLOUBERG STREET, DROP OFF, PICK UP ALL THE WAY

ON RETURN DROP OFF AND PICK UP AT CHECKER'S STORE

AND RETURN ALONG THE SAME ROUTE

7.1.1.8. CARLETONVILLE MAIN TAXI RANK (Origin), KHUTSONG EXTENSION 3 MAIN TAXI RANK (NXUMALO STREET) (Destination) - GPWRDMCUTA0303(10000M10000E00049932)FROM CARLETONVILLE MAIN TAXI RANK)TURN RIGHT INTO ONYX DRIVE, PROCEED INTO AGATE STR, TURN RIGHT INTO AGNEW ROAD, TURN LEFT INTO N12 TO JOHANNESBURG, TURN RIGHT INTO R558, TURN LEFT AND PROCEED ACROSS RAILWAY LINE INTO LENASIA DRIVE, ENTER LENASIA MAIN TAXI RANK DROP OFF AND PROCEED INTO NERVANE DRIVE, TURN RIGHT INTO N12, TURN LEFT INTO SOUTH GATE SHOPPING MALL MAIN TAXI RANK, DROP OFF ONLY, RETURN TO N12, PROCEED AND TURN LEFT INTO RISSIK STREET, PROCEED AND TURN RIGHT INTO DE VILLIERS STR... PROCEED AND TURN LEFT INTO WANDERES STREET, PROCEED AND TURN LEFT INTO PARK CITY MAIN TAXI RANK DROP OFF LOAD 5) 1 x 13 (Seating)

3) 7099 EXT 03, KHUTSONG, WESTRAND, 2499 CARLETONVILLE UNITED TAXI ASSOCIATION

Gazette Number: GPGWR275(TRP) (04 Apr 2017)

AND BACK SAME ROUTE.

1) AOGPGP0121398 2) ZP PHIRI 8302140753080

9 4) LGPGP0163360 Transfer of OL

6)

7.1.) Proposed List of Routes

- 7.1.1.) Minibus taxi-type service
- 7.1.1.1. KHUTSONG EXTENSION 3 MAIN TAXI RANK (NXUMALO STREET) (Origin), Carletonville Taxi Rank (EXT 7& 9) (Destination) - GPWRDMCUTA0334(10000E1001EW00049954)FROM KHUTSONG MAIN TAXI RANK ON NXUMALO STREET, TURN LEFT INTO NZWANZWA DRIVE, PROCEED AND TURN RIGHT INTO SOMPANE DRIVE, TURN LEFT INTO WELVERDIEND ROAD, PROCEED AND TURN RIGHT INTO R500, PROCEED AND TURN LEFT AFTER THE BRIDGE INTO STATION STREET, PROCEED AND TURN LEFT INTO PAUL KRUGER STREET, TURN RIGHT INTO ONYX DRIVE, TURN RIGHT INTO CORRONATION STREET, TURN LEFT INTO BLOUBERG STREET, DROP OFF AND PICK UP ALL THE WAY

AND RETURN ALONG THE SAME ROUTE

7.1.1.2. KHUTSONG EXTENSION 3 MAIN TAXI RANK (NXUMALO STREET) (Origin), Carletonville Taxi Rank (EXT 7& 9) (Destination) - GPWRDMCUTA0335(10000E1001EW00049955)FROM KHUTSONG MAIN TAXI RANK ON NXUMALO STREET, TURN LEFT INTO NZWANZWA DRIVE, PROCEED AND TURN RIGHT INTO SOMPANE DRIVE, TURN LEFT INTO WELVERDIEND ROAD, PROCEED AND TURN RIGHT INTO R500, PROCEED AND TURN LEFT AFTER THE BRIDGE INTO STATION STREET, PROCEED AND TURN LEFT INTO PAUL KRUGER STREET, TURN RIGHT INTO ONYX DRIVE, TURN RIGHT INTO CORRONATION STREET, TURN LEFT INTO BLOUBERG STREET, DROP OFF, PICK UP ALL THE WAY ON RETURN DROP OFF AND PICK UP AT CHECKER'S STORE

AND RETURN ALONG THE SAME ROUTE

7.1.1.3. CARLETONVILLE MAIN TAXI RANK (Origin), WELVERDIEND MAIN TAXI RANK (on 10th Avenue) (Destination) -GPWRDMCUTA0304(10000M10000100049945)FROM CARLETONVILLE MAIN TAXI RANK, TURN RIGHT INTO ONYX DRIVE, TURN LEFT INTO ANNAN ROAD, AND TURN LEFT INTO STATION STREET. PROCEED INTO OBERHOLZER MAIN TAXI RANK PICKUP ONLY, AND PROCEED PASS FRIENDLY SUPERMARKET, PROCEED INTO R501, PROCEED PASS WELVERDIEND POLICE STATION, OFFLOAD AND PICK UP, MAKE A U-TURN AT POLICE STATION AND REJOIN R501, TURN LEFT AND CROSS RAIL-LINE INTO 17TH AVENUE, TURN LEFT INTO 10TH AVENUE, TURN RIGHT INTO WELVERDIEND MAIN TAXI RANK AND

RETURN USING SAME ROUTE

7.1.1.4. CARLETONVILLE MAIN TAXI RANK (Origin), KHUTSONG EXTENSION 3 MAIN TAXI RANK (NXUMALO STREET) (Destination) - GPWRDMCUTA0303(10000M10000E00049932)FROM CARLETONVILLE MAIN TAXI RANK)TURN RIGHT INTO ONYX DRIVE, PROCEED INTO AGATE STR, TURN RIGHT INTO AGNEW ROAD, TURN LEFT INTO N12 TO JOHANNESBURG, TURN RIGHT INTO R558, TURN LEFT AND PROCEED ACROSS RAILWAY LINE INTO LENASIA DRIVE, ENTER LENASIA MAIN TAXI RANK DROP OFF AND PROCEED INTO NERVANE DRIVE, TURN RIGHT INTO N12, TURN LEFT INTO SOUTH GATE SHOPPING MALL MAIN TAXI RANK, DROP OFF ONLY, RETURN TO N12, PROCEED AND TURN LEFT INTO RISSIK STREET, PROCEED AND TURN RIGHT INTO DE VILLIERS STR.. PROCEED AND TURN LEFT INTO WANDERES STREET, PROCEED AND TURN LEFT INTO PARK CITY MAIN TAXI RANK DROP OFF LOAD

AND BACK SAME ROUTE.

7.1.1.5. CARLETONVILLE MAIN TAXI RANK (Origin), KHUTSONG EXTENSION 3 MAIN TAXI RANK (NXUMALO STREET) (Destination) - GPWRDMCUTA0331(10000M10000E00049948)FROM CARLTONVILLE MAIN TAXI RANK, LOAD, TURN RIGHT INTO ONYX DRIVE, TURN LEFT ANNAN ROAD,TURN LEFT INTO SOUTH STREET, TURN RIGHT INTO ADA STREET, PROCEED AND TURN LEFT INTO WELVERDIEND ROAD, TURN LEFT INTO KHUTSONG SOUTH MAIN TAXI RANK. DROP AND PICK UP, TURN RIGHT INTO SOMPANO STREET, PROCEED AND TURN LEFT INTO MOFOBE STREET, TURN LEFT INTO NXUMALO DRIVE, PROCEED AND TURN RIGHT INTO NZWANZWA DRIVE, TURN LEFT INTO NXUMALO DRIVE, PROCEED INTO KHUTSONG MAIN TAXI RANK ON NXUMALO STREET, DROP OFF AND LOAD,

RETURN THE SAME ROUTE

7.1.1.6. CARLETONVILLE MAIN TAXI RANK (Origin), NEW INDUSTRIAL (HAWLAGE STREET TAXI RANK) (Destination) -GPWRDMCUTA0333(10000M1001EX00049952)FROM CARLTONVILLE MAIN TAXI RANK,TURN RIGHT INTO ONYX

DRIVE, PROCEED INTO ARGATE STREET, TURN RIGHT INTO AGNEW ROAD, PROCEED ACROSS RAILWAY LINE, TURN LEFT INTO HAWLAGE STREET, PROCEED AND ENTER INTO INDUSTRIA AREA HAWLAGE STREET TAXI RANK,

RETURN THE SAME ROUTE

7.1.1.7. KHUTSONG EXTENSION 3 MAIN TAXI RANK (NXUMALO STREET) (Origin), WELVERDIEND MAIN TAXI RANK (on 10th Avenue) (Destination) - GPWRDMCUTA0336(10000E10000100049953)FROM KHUTSONG MAIN TAXI RANK ON NXUMALO STREET, TURN LEFT INTO NZWANZWA DRIVE, PROCEED AND TURN RIGHT INTO SOMPANE DRIVE, PROCEED AND TURN RIGHT INTO WEVERDIEND ROAD, DROP OFF AND LOAD, PROCEED AND TURN LEFT INTO SEVENTEETH AVENUE, TURN RIGHT INTO TENTH AVENUE, PROCEED AND ENTER THE WELVERDIEND MAIN TAXI RANK ON 10TH AVENUE,

RETURN BACK THE SAME ROUTE

- 7.1.1.8. CARLETONVILLE MAIN TAXI RANK (Origin), Khutsong South Taxi Rank (Khutsong South) (Destination) -GPWRDMCUTA0303A(10000M10000800049949)FROM CARLTONVILLE MAIN TAXI RANK, LOAD, TURN RIGHT INTO ONYX DRIVE, TURN LEFT INTO ANNAN ROAD, PROCEED AND TURN LEFT INTO SOUTH STREET, TURN RIGHT INTO ADA STREET, PROCEED AND TURN RIGHT INTO OBERHOLZER MAIN TAXI RANK, LOAD AND PROCEED PASS TRAFFIC DEPARTMENT AND JOIN R500, TURN LEFT INTO WELVERDIEND ROAD AND PROCEED TO WATERSEDGE GARAGE, DROP OFF, PROCEED TO LIVING GOLD, DROP OFF AND LOAD, PROCEED AND TURN LEFT INTO KHUTSONG SOUTH MAIN TAXI RANK,DROP OFF AND LOAD ALTERNATE TO ROUTE GPWRDMCUTA0303
- 7.1.1.9. CARLETONVILLE MAIN TAXI RANK (Origin), DEPAN FARMS AND BRANDVLEI FARMS (Destination) -GPWRDMCUTA0329(10000M1001F100049951)FROM CARLTONVILLE MAIN TAXI RANK, TURN RIGHT ONXY DRIVE, TURN RIGHT INTO ANNAN ROAD, PROCEED INTO STATION STREET, TURN LEFT INTO VAN ZYL STREET, LOAD, TURN LEFT INTO ADA ROAD, PROCEED INTO R500, PROCEED TO DEPAN FARMS, DROP OFF AND LOAD, PROCEED PASS FOURWAY STOP, TURN RIGHT INTO KRUGERSDORP ROAD, PROCEED TO BRANDTVLEI, DROP OFF AND PICK UP AT BRANDTVLEI GARAGE, MAKE A U-TURN AND RETURN BACK THE SAME ROUTE
- 1) AOGPGP0121399 2) ZP PHIRI 8302140753080 1

 3) 7099 EXT 03, KHUTSONG, WESTRAND, 2499 CARLETONVILLE UNITED TAXI ASSOCIATION
 5) 1 x 15 (Seating)
 Gazette Number: GPGWR275(TRP) (04 Apr 2017)

- 4) LGPGP0112103 Transfer of OL
 6)
- 7.1.) Proposed List of Routes
- 7.1.1.) Minibus taxi-type service
- 7.1.1.1. CARLETONVILLE MAIN TAXI RANK (Origin), DEPAN FARMS AND BRANDVLEI FARMS (Destination) -GPWRDMCUTA0329(10000M1001F100049951)FROM CARLTONVILLE MAIN TAXI RANK, TURN RIGHT ONXY DRIVE, TURN RIGHT INTO ANNAN ROAD, PROCEED INTO STATION STREET, TURN LEFT INTO VAN ZYL STREET, LOAD, TURN LEFT INTO ADA ROAD, PROCEED INTO R500, PROCEED TO DEPAN FARMS, DROP OFF AND LOAD, PROCEED PASS FOURWAY STOP, TURN RIGHT INTO KRUGERSDORP ROAD, PROCEED TO BRANDTVLEI, DROP OFF AND PICK UP AT BRANDTVLEI GARAGE, MAKE A U-TURN AND RETURN BACK THE SAME ROUTE
- 7.1.1.2. CARLETONVILLE MAIN TAXI RANK (Origin), KHUTSONG EXTENSION 3 MAIN TAXI RANK (NXUMALO STREET) (Destination) - GPWRDMCUTA0331(10000M10000E00049948)FROM CARLTONVILLE MAIN TAXI RANK, LOAD, TURN RIGHT INTO ONYX DRIVE, TURN LEFT ANNAN ROAD,TURN LEFT INTO SOUTH STREET, TURN RIGHT INTO ADA STREET, PROCEED AND TURN LEFT INTO WELVERDIEND ROAD, TURN LEFT INTO KHUTSONG SOUTH MAIN TAXI RANK. DROP AND PICK UP, TURN RIGHT INTO SOMPANO STREET, PROCEED AND TURN LEFT INTO MOFOBE STREET, TURN LEFT INTO NXUMALO DRIVE, PROCEED AND TURN RIGHT INTO NZWANZWA DRIVE, TURN LEFT INTO NXUMALO DRIVE, PROCEED INTO KHUTSONG MAIN TAXI RANK ON NXUMALO STREET, DROP OFF AND LOAD,

RETURN THE SAME ROUTE

7.1.1.3. CARLETONVILLE MAIN TAXI RANK (Origin), Khutsong South Taxi Rank (Khutsong South) (Destination) -GPWRDMCUTA0303A(10000M10000800049949)FROM CARLTONVILLE MAIN TAXI RANK, LOAD, TURN RIGHT INTO ONYX DRIVE, TURN LEFT INTO ANNAN ROAD, PROCEED AND TURN LEFT INTO SOUTH STREET, TURN RIGHT INTO ADA STREET, PROCEED AND TURN RIGHT INTO OBERHOLZER MAIN TAXI RANK, LOAD AND PROCEED PASS TRAFFIC DEPARTMENT AND JOIN R500, TURN LEFT INTO WELVERDIEND ROAD AND PROCEED TO WATERSEDGE GARAGE, DROP OFF, PROCEED TO LIVING GOLD, DROP OFF AND LOAD,

PROCEED AND TURN LEFT INTO KHUTSONG SOUTH MAIN TAXI RANK, DROP OFF AND LOAD ALTERNATE TO ROUTE GPWRDMCUTA0303

7.1.1.4. CARLETONVILLE MAIN TAXI RANK (Origin), Deelkraal Mine Taxi Rank (Deelkraal) (Destination) -GPWRDMCUTA0319(10000M10000700049935)FROM CARLETONVILLE MAIN TAXI RANK, TURN LEFT INTO ONYX DRIVE. PROCEED AND TURN RIGHT INTO N12/ R29, TURN LEFT INTO WELVERDIEND / EANDSRAND DRIVE, PROCEED AND TURN RIGHT INTO DEELKRAAL DRIVE, PROCEED AND TURN LEFT INTO DEELKRAAL VILLAGE, DROP OFF AND PICK UP AND PROCEED INTO DEELKRAAL MINE MAIN TAXI RANK DROP PICKUP

AND BACK SAME ROUTE.

7.1.1.5. CARLETONVILLE MAIN TAXI RANK (Origin), WELVERDIEND MAIN TAXI RANK (on 10th Avenue) (Destination) -GPWRDMCUTA0304(10000M10000100049945)FROM CARLETONVILLE MAIN TAXI RANK, TURN RIGHT INTO ONYX DRIVE, TURN LEFT INTO ANNAN ROAD, AND TURN LEFT INTO STATION STREET. PROCEED INTO OBERHOLZER MAIN TAXI RANK PICKUP ONLY, AND PROCEED PASS FRIENDLY SUPERMARKET, PROCEED INTO R501, PROCEED PASS WELVERDIEND POLICE STATION, OFFLOAD AND PICK UP, MAKE A U-TURN AT POLICE STATION AND REJOIN R501, TURN LEFT AND CROSS RAIL-LINE INTO 17TH AVENUE, TURN LEFT INTO 10TH AVENUE, TURN RIGHT INTO WELVERDIEND MAIN TAXI RANK AND

RETURN USING SAME ROUTE

7.1.1.6. CARLETONVILLE MAIN TAXI RANK (Origin), KHUTSONG EXTENSION 3 MAIN TAXI RANK (NXUMALO STREET) (Destination) - GPWRDMCUTA0303(10000M10000E00049932)FROM CARLETONVILLE MAIN TAXI RANK)TURN RIGHT INTO ONYX DRIVE, PROCEED INTO AGATE STR, TURN RIGHT INTO AGNEW ROAD, TURN LEFT INTO N12 TO JOHANNESBURG, TURN RIGHT INTO R558, TURN LEFT AND PROCEED ACROSS RAILWAY LINE INTO LENASIA DRIVE, ENTER LENASIA MAIN TAXI RANK DROP OFF AND PROCEED INTO NERVANE DRIVE, TURN RIGHT INTO N12, TURN LEFT INTO SOUTH GATE SHOPPING MALL MAIN TAXI RANK, DROP OFF ONLY, RETURN TO N12, PROCEED AND TURN LEFT INTO RISSIK STREET, PROCEED AND TURN RIGHT INTO DE VILLIERS STR.. PROCEED AND TURN LEFT INTO WANDERES STREET, PROCEED AND TURN LEFT INTO PARK CITY MAIN TAXI RANK DROP OFF LOAD

AND BACK SAME ROUTE.

7.1.1.7. KHUTSONG EXTENSION 3 MAIN TAXI RANK (NXUMALO STREET) (Origin), Carletonville Taxi Rank (EXT 7& 9) (Destination) - GPWRDMCUTA0335(10000E1001EW00049955)FROM KHUTSONG MAIN TAXI RANK ON NXUMALO STREET, TURN LEFT INTO NZWANZWA DRIVE, PROCEED AND TURN RIGHT INTO SOMPANE DRIVE, TURN LEFT INTO WELVERDIEND ROAD, PROCEED AND TURN RIGHT INTO R500, PROCEED AND TURN LEFT AFTER THE BRIDGE INTO STATION STREET, PROCEED AND TURN LEFT INTO PAUL KRUGER STREET, TURN RIGHT INTO ONYX DRIVE, TURN RIGHT INTO CORRONATION STREET, TURN LEFT INTO BLOUBERG STREET, DROP OFF, PICK UP ALL THE WAY

ON RETURN DROP OFF AND PICK UP AT CHECKER'S STORE

AND RETURN ALONG THE SAME ROUTE

7.1.1.8. KHUTSONG EXTENSION 3 MAIN TAXI RANK (NXUMALO STREET) (Origin), WELVERDIEND MAIN TAXI RANK (on 10th Avenue) (Destination) - GPWRDMCUTA0336(10000E10000100049953)FROM KHUTSONG MAIN TAXI RANK ON NXUMALO STREET, TURN LEFT INTO NZWANZWA DRIVE, PROCEED AND TURN RIGHT INTO SOMPANE DRIVE, PROCEED AND TURN RIGHT INTO WEVERDIEND ROAD, DROP OFF AND LOAD, PROCEED AND TURN LEFT INTO SEVENTEETH AVENUE, TURN RIGHT INTO TENTH AVENUE, PROCEED AND ENTER THE WELVERDIEND MAIN TAXI RANK ON 10TH AVENUE,

RETURN BACK THE SAME ROUTE

7.1.1.9. KHUTSONG EXTENSION 3 MAIN TAXI RANK (NXUMALO STREET) (Origin), Carletonville Taxi Rank (EXT 7& 9) (Destination) - GPWRDMCUTA0334(10000E1001EW00049954)FROM KHUTSONG MAIN TAXI RANK ON NXUMALO STREET, TURN LEFT INTO NZWANZWA DRIVE, PROCEED AND TURN RIGHT INTO SOMPANE DRIVE, TURN LEFT INTO WELVERDIEND ROAD, PROCEED AND TURN RIGHT INTO R500, PROCEED AND TURN LEFT AFTER THE BRIDGE INTO STATION STREET, PROCEED AND TURN LEFT INTO PAUL KRUGER STREET, TURN RIGHT INTO ONYX DRIVE, TURN RIGHT INTO CORRONATION STREET, TURN LEFT INTO BLOUBERG STREET, DROP OFF AND PICK UP ALL THE WAY

AND RETURN ALONG THE SAME ROUTE

1) AOGPGP0121409 2) AE ABDULLAH 6611135171088	3) 12 GEORGIA AVENUE, ELDORADO PARK EXT 7,
1	JOHANNESBURG, 1811 JOHANNESBURG
	SOUTHERN SUBURBS TRANSPORT SERVICES
4) LGPGP0162844 Transfer of OL	5) 1 x 15 (Seating)

Gazette Number: GPGWR275(TRP) (04 Apr 2017)

6)

7.1.) Proposed List of Routes

- 7.1.1.) Minibus taxi-type service
- 7.1.1.1. ELDORADO PARK EXT 9 TAXI RANK / KLIPTOWN TAXI RANK (Origin), JOHANNESBURG DOORNFONTEIN TAXI RANK (Destination) - GPCOJ(JSSTA)4001(10021E10021F00056752)FROM ELDORADO PARK EXTENSION 9 TAXI RANK, LOAD, PROCEED INTO ST.VINCENT STREET, TURN LET INTO EAST ROAD, PROCEED INTO BOUNDARY ROAD, TURN RIGHT INTO UNION AVENUE, TURN RIGHT INTO BUCKINGHAM AVENUE, TURN LEFT INTO ANYESBURY AVENUE, TURN RIGHT INTO SYD MOLENA STREET, TURN LEFT INTO GEORGE ELLIOT AVENUE, PROCEED AND TURN LEFT INTO CAVENDISH STREET, TURN RIGHT INTO UNION AVENUE, TURN RIGHT INTO MILNERTON STREET, TURN LEFT INTO MAPELABERG ROAD, TUN LEFT INTO WITTEBERG AVENUE, TURN RIGHT INTO UNION AVENUE, TURN LEFT INTO GOLDEN HIGHWAY, TURN RIGHT INTO MAIN ROAD, TURN RIGHT INTO COLUMBINE AVENUE, TURN LEFT INTO MN NORTH, PROCEED AND RETURN LEFT INTO CROWNWOOD ROAD, TURN RIGHT INTO NORTHERN PARKWAY ROAD, PROCEED INTO ALEMEIN ROAD, TURN LEFT INTO LANDBROUGH STREET, TURN RIGHT INTO BOOYSENS ROAD, PROCEED INTO SAUER STREET, TURN RIGHT INTO BREE STREET, TURN RIGHT INTO BOOYSENS ROAD, PROCEED INTO SAUER STREET, TURN RIGHT INTO BREE STREET, TURN RIGHT INTO END STREET, TURN RIGHT INTO ROCKY STREET, PROCEED INTO ERROR STREET, TURN RIGHT INTO STAIB STREET, PROCEED AND ENTER DOORNFONTEIN TAXI RANK, (CNR. STAIB AND ANGLE STREET)

RETURN ROUTE:

FROM DOORNFONTEIN TAXI RANK, LOAD PROCEED INTO ANGLE STREET, TURN RIGHT INTO VAN BEEK STREET, TURN LEFT INTO ERROR STREET, TURN LEFT INTO HEIDELBERG STREET, PROCEED AND JOIN M2 WEST, PROCEED AND JOIN GOLDEN HIHGWAY, TURN RIGHT INTO UNION AVENUE, TURN LEFT INTO WITTEBERG AVENUE, TURN RIGHT INTO MAPELBERG ROAD, TURN RIGHT INTO MILNERTON STREET, TURN LEFT INTO UNION AVENUE, TURN LEFT INTO BOUNDARY ROAD, PROCEED INTO EAST ROAD, TURN RIGHT INTO ST. VINCENT STREET, PROCEED AND ENTER ELDORADO PARK EXT 9 TAXI RANK, DROP OFF AND LOAD.

7.1.1.2. KLIPTOWN (WALTER SISULU SQUARE TAXI RANK) / ELDORADO PARK (Origin), ORANGE FARM BLUE TAXI RANK (Destination) - GPCOJ(JSSTA)4002(10021G10021H00056753)FROM KLPTOWN WALTER SISULU SQUARE TAXI RANK, LOAD, PROCEED INTO MAIN ROAD, TURN RIGHT INTO BRIDGE ROAD, TURN LEFT INTO FUSCHIA ROAD, TURN RIGHT INTO KLIPSPRUIT VALLEY ROAD, PROCEED INTO R558, TURN LEFT INTO R557, TURN RIGHT INTO GOLDEN HIGHWAY, TURN LEFT INTO UNKNOWN STREET, PROCEED AND ENTER ORANGE FARM BLUE TAXI RANK, DROP OFF AND LOAD.

RETURNING USING SAME ROUTE:

7.1.1.3. SOUTHGATE MALL TAXI RANK (Origin), ELDORADO PARK EXTENSION 5 TAXI RANK / KLIPTOWN TAXI RANK / NATURENA (Destination) - GPCOJ(JSSTA)4004(1001YK10021I00056756)FROM SOUTHGATE MALL TAXI RANK, LOAD, PROCEED AND TURN RIGHT INTO COLUMBINE AVENUE, TURN LEFT INTO MAIN ROAD, TURN LEFT INTO FLORA STREET, TURN RIGHT INTO JAN DE NECKER AVENUE, TURN LEFT INTO MALTA ROAD, TURN RIGHT INTO HEFER STREET, TURN LEFT INTO NICOL AVENUE, TURN RIGHT INTO HEFER STREET, PROCEED AND TURN LEFT INTO NICOL AVENUE, TURN RIGHT INTO HEFER STREET, PROCEED AND TURN LEFT INTO ROAD FROM VEREENIGING, TURN LEFT INTO JAN DE NECKER AVENUE, PROCEED INTO HOOF ROAD, PROCEED AND ENTER ELDORADO PARK EXT. 5 TAXI RANK, DROP OFF AND LOAD.

RETURN USING SAME ROUTE

7.1.1.4. KLIPTOWN (WALTER SISULU SQUARE TAXI RANK) / ELDORADO PARK (Origin), LENASIA TAXI RANK (Destination) - GPCOJ(JSSTA)4003(10021G10021P00056754)FROM KLIPTON WALTER SISULU SQUARE TAXI RANK, LOAD, PROCEED INTO MAIN ROAD, TURN RIGHT INTO BRIDGE ROAD, TURN LEFT INTO FUSCIA ROAD, TURN RIGHT INTO KLIPSPRUIT VALLEY ROAD, TURN RIGHT INTO NIRVANA DRIVE, TURN LEFT INTO LENASIA DRIVE, TURN LEFT INTO ROSE AVENUE, TURN RIGHT INTO ELAND STREET, TURN RIGHT INTO ANEMONE AVENUE, PROCEED AND ENTER LENASIA TAXI RANK, (CNR ANEMONE AVENUE AND GEMSBOK STREET), DROP OFF AND LOAD.

RETURN USING SAME ROUTE

7.1.1.5. KLIPSPRUIT WEST SHOPPING CENTER TAXI RANK (Origin), JOHANNESBURG METRO MALL TAXI RANK (Destination) - GPOCJ(JSSTA)4007.A1(10021M1001RW00056764)FROM KLIPSPRUIT WEST SHOPPING CENTER TAXI RANK, LOAD, PROCEED INTO ST. ETIENNE STREET, TURN LEFT INTO KLIPSPRUIT VALLEY ROAD, TURN LEFT INTO FUSCIA ROAD, TURN RIGHT INTO BRIDGE ROAD, TURN LEFT INTO MAIN ROAD, TURN RIGHT INTO UNION AVENUE, PROCEED AND TURN LEFT INTO GOLDEN HIGHWAY, PROCEED AND JOIN N1 NORTH, PROCEED AND JOIN N12 EAST, PROCEED AND JOIN M1 NORTH, PROCEED AND TURN LEFT INTO SAUER STREET, PROCEED AND ENTER JOHANNESBURG METRO MALL TAXI RANK, DROP OFF AND LOAD.

RETURN USING SAME ROUTE

7.1.1.6. SOUTHGATE MALL TAXI RANK (Origin), ENNERDALE 1ST AGAAT TAXI RANK (Destination) -GPOCJ(JSSTA)4005(1001YK10021J00056760)FROM SOUTHGATE MALL TAXI RANK, LOAD, TURN LEFT INTO RIFLE RANGE ROAD, PROCEED AND TURN RIGHT INTO COLUMBINE AVENUE, TURN LEFT INTO GOLDEN HIGHWAY, TURN RIGHT INTO R557, TURN RIGHT INTO JAMES STREET, TURN LEFT INTO CARINA ROAD, TURN LEFT INTO POSEIDON STREET, PROCEED AND TURN LEFT INTO PERCY STREET, TURN RIGHT INTO SEVENTH AVENUE, TURN LEFT INTO UNKNOWN STREET, PROCEED INTO OLIVEN STREET, PROCEED INTO GEORGE STREET, TURN LEFT INTO MIMETIET STREET, PROCEED AND ENTER AGAAT ROAD ENNERDALE TAXI RANK, DROP OFF AND LOAD.

RETURN USING SAME ROUTE

7.1.1.7. KLIPSPRUIT WEST SHOPPING CENTER TAXI RANK (Origin), JOHANNESBURG/ NATURENA / DOORNFONTEIN/ SOUTHGATE (Destination) - GPOCJ(JSSTA)4007(10021M10021N00056763)FROM KLIPSPRUIT WEST SHOPPING CENTER TAXI RANK, LOAD, PROCEED INTO ST. ETIENNE STREET, TURN LEFT INTO KLIPSPRUIT VALLEY ROAD, PROCEED INTO MAIN ROAD, PROCEED INTO HOOF ROAD, PROCEED INTO JAN DE NECKER DRIVE, TURN RIGHT INTO ROAD FROM VEREENIGING, TURN RIGHT INTO UNKNOWN STREET, PROCEED INTO HEFER STREET, TURN LEFT INTO NICOL AVENUE, TURN RIGHT INTO HEFER STREET, TURN LEFT INTO MALTER STREET, TURN RIGHT INTO JAN DE NECKER AVENUE, TURN LEFT INTO FLORA STREET, TURN RIGHT INTO MAIN ROAD, PROCEED INTO RIFLE RANGE ROAD, TURN LEFT INTO SHAKESPEARE AVENUE, TURN RIGHT INTO ALWEN WEST ROAD, PROCEED INTO DORADO ROAD, TURN RIGHT INTO NORTHERN PARKWAY ROAD, PROCEED INTO ALAMEIN ROAD, TURN LEFT INTO LANDSBOROUGH STREET, TURN RIGHT INTO BOOYSENS ROAD, PROCEED INTO SUAER STREET, PROCEED AND ENTER JOHANNESBURG METRO MALL TAXI RANK, DROP OFF AND LOAD.

RETURN USING SAME ROUTE

7.1.1.8. KLIPTOWN STATION TAXI RANK (Origin), KLIPTOWN INDUSTRY TAXI RANK (Destination) -GPOCJ(JSSTA)4006(10021K10021L00056762)FROM KLIPTOWN STATION TAXI RANK, LOAD, PROCEED INTO STOCKWELL AVENUE, TURN LEFT INTO EAST ROAD, TURN LEFT INTO KIMBERLEY AVENUE, TURN LEFT INTO CAVENDISH ROAD, TURN RIGHT INTO STOCKWELL AVENUE, DROP OFF AND LOAD,

RETURN BACK USING SAME ROUTE

7.1.1.9. SOUTHGATE MALL TAXI RANK (Origin), ELDORADO PARK EXTENSION 5 TAXI RANK / KLIPTOWN TAXI RANK / NATURENA (Destination) - GPOCJ(JSSTA)4004.A1(1001YK10021I00056757)FROM SOUTHGATE MALL TAXI RANK, LOAD, PROCEED AND TURN RIGHT INTO COLUMBINE AVENUE, PROCEED AND LEFT INTO GOLDEN HIGHWAY, TURN RIGHT INTO HOOF ROAD, PROCEED AND ENTER ELDORADO PARK EXT. 5 TAXI RANK, DROP OFF AND LOAD.

RETURN BACK USING SAME ROUTE

7.1.1.1 KLIPTOWN TAXI RANK / ELDORADO PARK (Origin), TO EDGARDALE TAXI RANK (Destination) -GPCOJ(JSSTA)4015(10022010022200056772)PROCEED ON THE N1 NORTH TAKE ROODEPOORT TURN OFF LEFT AND JOINS IN TO MAIN REEF ROAD TURN INTO PRESS STREET JOIN UP WITH LOKOMOTIVE STREET TURN LEFT FROM LOKOMOTIVE STREET TURN LEFT INTO HOOP STREET LEADING UP TO EDGARDALE.

RETURN ON SAME ROUTE.

7.1.1.1 SLOVO PARK TAXI RANK / ELDORADO PARK (Origin), JOHANNESBURG METRO MALL TAXI RANK / BRAAMFONTEIN (Destination) - GPCOJ(JSSTA)4013(10021Y10021Z00056770)FROM SLOVO PARK TAXI RANK, LOAD, PROCEED INTO STOCKWELL AVENUE, TURN LEFT INTO CONCORDE TURN RIGHT INTO HOOF ROAD, GOLDEN HIGHWAY, PROCEED AND JOIN M1 NORTH, PROCEED AND TURN LEFT INTO BOOYSENS ROAD, PROCEED STRAIGHT INTO SAUER STREET, PROCEED AND ENTER JOHANNESBURG METRO MALL TAXI RANK, DROP OFF AND LOAD

RETURN ROUTE

FROM JOHANNESBURG METRO MALL TAXI RANK, LOAD, PROCEED AND TURN RIGHT INTO PIM STREET, TURN RIGHT INTO SIMMONDS STREET, TURN RIGHT INTO ANDERSON STREET, TURN LEFT INTO SAUER STREET, PROCEED INTO BOOYSENS ROAD, PROCEED INTO KIMBERLEY ROAD, PROCEED INTO M1 NORTH, PROCEED INTO GOLDEN HIGHWAY, TURN RIGHT INTO HOOF ROAD, TURN LEFT INTO CONCORDE ROAD, TURN RIGHT INTO STOCKWELL AVENUE, PROCEED AND ENTER SLOVO PARK TAXI RANK, DROP OFF AND LOAD.

7.1.1.1 KLIPTOWN POST OFFICE WALTER SISULU SQUARE TAXI RANK / ELDORADO PARK (Origin), FREEDOM PARK

KLIPTOWN TAXI RANK / NATURENA (Destination) - GPOCJ(JSSTA)4012(10021W10021X00056769)FROM KLIPTOWN WALTER SISULU SQUARE TAXI RANK, LOAD, PROCEED INTO UNION AVENUE, TURN RIGHT INTO MILNERTON STREET, TURN LEFT INTO MAPELABERG ROAD, TURN LEFT INTO WITTERBERG AVENUE, TURN RIGHT INTO UNION AVENUE, TURN LEFT INTO GOLDEN HIGHWAY, TURN LEFT INTO JAN DE NECKER DRIVE, TURN LEFT INTO PARKWAY DRIVE, PROCEED INTO CONVENYOR ROAD, TURN RIGHT INTO FURNACE STREET, TURN RIGHT INTO FOUNDRY STREET, TURN RIGHT INTO AAMBEELD STREET, TURN RIGHT INTO FUSIE STREET, TURN RIGHT INTO CONVERYOR ROAD, PROCEED INTO CONCORDE ROAD, PROCEED INTO JAN DE NECKER DRIVE, PROCEED INTO HOOF ROAD, TURN LEFT INTO CONCORDE ROAD, PROCEED INTO CAVENDISH ROAD, TURN RIGHT INTO KIMBERLEY AVENUE, TURN RIGHT INTO EAST ROAD, PROCEED INTO BOUNDARY ROAD, PROCEED AND ENTER FREEDOM PARK KLIPTOWN TAXI RANK, DROP OFF AND LOAD.

RETURN USING SAME ROUTE

7.1.1.1 KLIPTOWN TAXI RANK / ELDORADO PARK (Origin), TO NASREC FNB SOCCER STADIUM/ ORMONDE VIEW / AEROTON (Destination) - GPCOJ(JSSTA)4014(10022010022100056771)FROM KLIPTOWN/ ELDORADO PARK TAXI RANK, LOAD, PROCEED ON TO UNION ROAD. TURN LEFT INTO THE GOLDEN HIGHWAY AND PROCEED ON THE R553 JOINING ADCOCK INGHAM AND TURN RIGHT JOINING NASREC ROAD. PROCEED LEFT DOWN NASREC ROAD PASSING THE EXIBITION CENTRE AND TURN LEFT INTO NASREC.

RETURN ON SAME ROUTE

7.1.1.1 FREEDOM PARK (SHOPRITE) TAXI RANK (Origin), LENASIA TAXI RANK (Destination) -GPOCJ(JSSTA)4008(10021010021P00056765)FREEDOM PARK SHOPRITE TAXI RANK, LOAD, PROCEED INTO JAN DE NECKER DRIVE, PROCEED INTO HOOF ROAD, TURN LEFT INTO CONCORDE ROAD, PROCEED INTO CAVENDISH ROAD, TURN RIGHT INTO KIMBERLEY AVENUE, TURN RIGHT INTO EAST ROAD, TURN LEFT INTO MAIN ROAD, PROCEED INTO KLIPSPRUIT VALLEY ROAD, TIRN RIGHT INTO NIRVANA DRIVE, TURN LEFT INTO LENASIA DRIVE, TURN LEFT INTO ROSE AVENUE, TURN RIGHT INTO ELAND STREET, TURN LEFT INTO ANEMONE AVENUE, PROCEED AND ENTER LENASIA TAXI RANK. (CNR ANEMONE AVENUE AND GEMSBOK STREET)

RETURN USING SAME ROUTE

7.1.1.1 ZAKARIA PARK TAXI RANK (Origin), JOHANNESBURG METRO MALL TAXI RANK (Destination) -GPOCJ(JSSTA)4010(10021U1001RW00056767)FROM ZAKARIA PARK TAXI RANK, LOAD, PROCEED INTO TUMERIC AVENUE, PROCEED INTO CHILLE STREET, TURN RIGHT INTO GOLDEN HIGHWAY, TURN RIGHT INTO JAN DE NECKER DRIVE, PROCEED INTO OLD VEREENIGING ROAD, TURN RIGHT INTO GOLDEN HIGHWAY, TURN RIGHT INTO COLUMBINE AVENUE, TURN LEFT INTO M1 NORTH, PROCEED AND TURN LEFT INTO BOOYSENS ROAD, PROCEED INTO SAUER STREET, PROCEED AND ENTER JOHANNESBURG METRO MALL TAXI RANK, DROP OFF AND LOAD

RETURN USING SAME ROUTE

7.1.1.1 FREEDOM PARK TAXI RANK (Origin), ORANGE FARM BLUE TAXI RANK (Destination) -GPOCJ(JSSTA)4011(10021V10021H00056768)FREEDOM PARK SHOPRITE TAXI RANK, LOAD, PROCEED INTO JAN DE NECKER DRIVE, PROCEED INTO HOOF ROAD, TURN LEFT INTO CONCORDE ROAD, PROCEED INTO CAVENDISH ROAD, PROCEED AND TURN RIGHT INTO GOLDEN HIGHWAY, TURN LEFT INTO UNKNOWN STREET, PROCEED AND ENTER ORANGE FARM BLUE TAXI RANK. DROP OFF AND LOAD

RETURN ROUTE

FROM ORANGE FARM BLUE TAXI RANK, LOAD, TURN RIGHT INTO UNKNOWN STREET, TURN RIGHT INTO GOLDEN HIGHWAY, TURN LEFT INTO UNKNOWN ROAD, PROCEED INTO CAVENDISH ROAD, PROCEED AND TURN RIGHT INTO HOOF ROAD, PROCEED INTO JAN DE NECKER DRIVE, PROCEED AND ENTER FREEDOM PARK TAXI RANK, DROP OFF AND LOAD.

7.1.1.1 SOUTHGATE MALL TAXI RANK (Origin), JOHANNESBURG DOORNFONTEIN TAXI RANK/ BRAAMFONTEIN/ COMMISSIONER STREET TAXI RANK (Destination) - GPOCJ(JSSTA)4009(1001YK10021T00056766)FROM SOUTHGATE MALL TAXI RANK, LOAD, TURN RIGHT INTO RIFLE RANGE ROAD, TURN LEFT INTO SHAKESPEARE AV EVENUE, TURN RIGHT INTO ALWEN WEST ROAD, PROCEED INTO DORADO AVENUE, TURN RIGHT INTO NORTHERN PARK WAY, PROCEED INTO ALAMEIN ROAD, TURN LEFT INTO LANDSBOROUGH STREET, TURN RIGHT INTO BOOYSENS ROAD, PROCEED INTO SAUER STREET, TURN RIGHT INTO BREE STREET, TURN LEFT INTO END STREET, TURN RIGHT INTO ROCKY STREET, PROCEED INTO ERROR STREET, TURN RIGHT INTO STABE STREET, PROCEED AND ENTER DOORNFONTEIN TAXI RANK, (CNR STAIB STREET AND ANGLE STREET), DROP OFF AND LOAD.

RETURN USING SAME ROUTE

7.1.1.1 VLAKFONTEIN TAXI RANK (Origin), SOUTHGATE MALL TAXI RANK (Destination) -GPCOJ(JSSTA)4025(10020R1001YK00058553)FROM VLAKFONTEIN TAXI RANK, LOAD, TURN RIGHT INTO GOLDEN HIGHWAY, PROCEED AND PASS ELDORADO PARK, DEVLAND, VIKING AND TURN RIGHT INTO COLUMBINE AVENUE, TURN LEFT INTO SOUTHGATE MALL TAXI RANK, DROP OFF AND LOAD.

RETURN USING SAME ROUTE

FROM VLAKFONTEIN TURN RIGHT INTO GOLDEN HIGHWAY, PROCEED INTO JAN DE NECKER, TURN RIGHT INTO HEFER ROAD, PROCEED INTO NATURENA, TURN LEFT INTO MALTA ROAD, TURN RIGHT INTO JAN DE NECKER ROAD, TURN LEFT INTO FLORA STREET, TURN RIGHT INTO MAIN ROAD, TURN RIGHT INTO COLUMBINE ROAD, TURN LEFT INTO SOUTHGATE.

7.1.1.1 NATURENA TAXI RANK/ SUNCITY (Origin), DOORNFONTEIN INFORMAL TAXI RANK (Destination) -GPCOJ(JSSTA)4024(10022D10022600056784)FROM NATURENA TAXI RANK, LOAD, TURN RIGHT INTO JAN DE NECKER STREET, RIGHT INTO MAIN RAOD, PROCEED ONTO RIFLE RANGE ROAD, TURN LEFT ONTO SHAKEPEARE ROAD, PROCEED ONTO NORTHERN PARKWAY ROAD PROCEED PASS GOLD REEF CITY , PROCEED ONTO ALEMEIN STREET, TURN LEFT ONTO LANDSBROUGH ROAD, TURN RIGHT ONTO BOOYSENS ROAD, PROCEED ONTO SAUER STREET, TURN RIGHT ONTO BREE STREET UNTIL DOORNFONTEIN TAXI RANK

RETURN TRIP THE SAME

- 7.1.1.2 KLIPSPRUIT WEST TAXI RANK (Origin), BRAAMFONTEIN INFORMAL TAXI RANK (Destination) -GPCOJ(JSSTA)4017(10022410022500056774)FROM KLIPSPRUIT WEST SHOPPING CENTER TAXI RANK, LOAD, PROCEED INTO ST.ETTIENNE STREET, TURN LEFT INTO KLIPSPRUIT VALLEY ROAD, PROCEED INTO MAIN ROAD, PROCEED INTO HOOF ROAD, PROCEED INTO JAN DE NECKER DRIVE, TURN RIGHT INTO ROAD FROM VEREENIGING, TURN RIGHT INTO UNKNOWN STREET, PROCEED INTO HEFER STREET, TURN LEFT INTO NICOL AVENUE, TURN RIGHT INTO HEFER STREET, TURN LEFT INOT MALTA STREET, TURN RIGHT INTO JAN DER NECKER AVENUE, TURN LEFT INTO FLORA STREET, TURN RIGHT INTO MAIN ROAD, PROCEED INTO RIFLE RANGE ROAD, TURN LEFT INTO FLORA STREET, TURN RIGHT INTO ALWEN WEST STREET, PROCEED INTO DORADO ROAD, TURN RIGHT INTO NORTHERN PARKWAY ROAD, PROCEED INTO ALEMIEN ROAD, TURN RIGHT INTO LANDSBROUGH STREET, TURN RIGHT INTO BOOYSENS ROAD, PROCEED INTO SAUER STREET RIGHT INTO BREE STREET – IN BREE STREET TURN RIGHT INTO BE RISSIK STREET, LEFT TO BRAAMFONTEIN AND LEFT INTO DE KORTE UNTIL STATION ROAD, TURNING LEFT AT STATION ROAD AND RIGHT INTO WOLMARANS AND RIGHT ONTO THE M1 SOUTH ON RAMP RETURN TRIP.
- 7.1.1.2 KLIPTOWN TAXI RANK / ELDORADO PARK (Origin), TO VLAKFONTEIN TAXI RANK (Destination) -GPCOJ(JSSTA)4016(10022010022300056773)FROM KLIPTOWN TAXI RANK PROCEED TO UNION ROAD AT KLIPTOWN POST OFFICE. AT POST OFFICE TURN RIGHT INTO BOUNDRY ROAD PROCEED DOWN TO NANCEFIELD INDUSTRIAL AREA JOINING THE GOLDEN HIGHWAY. AT GOLDEN HIGHWAY TURN RIGHT AND PROCEED TO EIKENHOF FOURWAY STOP. AT FOURWAY STOP AT EIKENHOF PROCEED ON THE GOLDEN HIGHWAY UP TO ZACHARIA PARK. AT ZACHARIA PARK FILLING STATION (CALTEX) TURN LEFT OFF THE GOLDEN HIGHWAY ONTO TUMARIC DRIVE. DRIVE STRAIGHT AND TURN RIGHT ONTO CLOVE DRIVE PROCEED STRAIGHT AND TURN RIGHT IN BORAGE STREET. DRIVES ALONG THE ROAD UNTIL BY THE T-JUNCTION TURN LEFT INTO VLAKFONTEIN. NEXT TO JUNCTION TURN LEFT INTO THE NEXT INTERSECTION AT THE TERMINAL.

RETURN TRIP THE SAME

7.1.1.2 FREEDOM PARK TAXI RANK (Origin), DOORNFONTEIN INFORMAL TAXI RANK (Destination) -GPCOJ(JSSTA)4018(10021V10022600056775)FROM FREEDOM PARK OLD VEREENIN\GING ROAD INTO GOLDEN HIGHWAY PASS (SUNCITY) DIEPLKOOF PRISON VIA MEREDALE MAIN ROAD INTO SOUTHGATE VIA RIFLE RANGE, LEFT INTO SHAKESPEARE, INTO ALWEN WEST PASS WITPOS AND GOLD REEF CITY, SOUTHDALE SHOPPING CENTRE, BOOYSENS ROAD VIA SELBY INTO SAUER STREET, RIGHT INTO BREE STREET, PROCEED TO DOORNFONTEIN.

ALTERNATIVELY FROM BREE STREET, TURN LEFT INTO RISSIK STREET, TURN LEFT INTO DE KORTE STREET, PROCEED TO BRAAMFONTEIN, DROP OFF AND LOAD.

7.1.1.2 SOUTHGATE SHOPPING CENTER TAXI RANK (Origin), ELDORADO PARK/ KLIPTOWN TAXI RANK (Destination) -GPCOJ(JSSTA)4019(10022710022800056776)FROM SOUTHGATE VIA NATURENA ONTO MAIN ROAD TO 2 ALTERNATIVE TURNS. STRAIGHT WITH MAIN ROAD OR RIGHT INTO COLUMBINE, LEFT ONTO GOLDEN HIGHWAY, DOWN MAIN ROAD, LEFT AT FLORA STREET, INTO NATURENA, THROUGH TO OLD VEREENIGING ROAD, TO FREEDOM PARK ACROSS GOLDEN HIGHWAY, INTO MAIN ROAD, INTO EXTENSION AND KLIPSPRUIT WEST, GOLDEN HIGHWAY, PAS DEVLAND, TURN RIGHT AT UNION ROAD TO ELDORADO EXTENSION 2, 6, 7, PROCEED TO KLIPTOWN AND KLIPSPRUIT WEST, DROP OFF AND LOAD.

- 7.1.1.2 KLIPSPRUIT WEST TAXI RANK (Origin), SOUTHGATE SHOPPING CENTER TAXI RANK (Destination) -GPCOJ(JSSTA)4020(10022410022700056778)FROM KLIPSPRUIT WEST SHOPPING CENTRE VIA UNION ROAD, ST. ETTIENE STREET VIA FUSCHIA ROAD, INTO BRIDGE STREET VIA KLIPTOWN POST OFFICE, UNION ROAD ONTO GOLDEN HIGHWAY TURN LEFT INTO GOLDEN HIGHWAY, PASS DEVELAND, DIEPKLOOF PRISON, PROCEED TO SOUTHGATE MALL, DROP OFF AND LOAD.
- 7.1.1.2 SOUTHGATE SHOPPING CENTER TAXI RANK (Origin), CORRONATIONVILLE TAXI RANK (Destination) -GPCOJ(JSSTA)4022(10022710022A00056780)EXIT SOUTHGATE ONTO RIFLE RANGE ROAD TURNING RIGHT, PROCEED TURNING LEFT ONTO NASREC ROAD, PROCEED PAST FNB STADIUM, PROCEED STRIGHT UP TO MAIN REEF ROAD, TURN LEFT ON MAIN REEF ROAD, TURN RIGHT AT LINK ROAD, PROCEED TO NEWCLARE ROAD, PROCEEDING ON PRICE STREET, TURN RIGHT INTO FUEL ROAD, TURN RIGHT INTO OUDSHORING STREET AT THE TAXI RANK.

RETURN TRIP THE SAME.

- 7.1.1.2 BUSHKOPPIES ELDORADO PARK (Origin), JOHANNESBURG BRAAMFONTEIN (Destination) -GPCOJ(JSSTA)4023(10022B10022C00056782)FROM BUSHKOPPIES TAXI RANK ON THE CORNER OF STOCKWELL AND PALMERSTON STREET, PROCEED ON STEVE WEG, THROUGH BUSHKOPPIES ESTATES, TURNING LEFT INTO MALBOROUGH STREET, JOINING CONCORDE ROAD, TURNING RIGHT ONTO CONCORDE ROAD, JOINING MAIN ROAD, TURN RIGHT, PROCEED UP TO GOLDEN HIGHWAY PROCEED AND JOIN N1 NORTH, PROCEED AND JOIN N12 EAST, PROCEED AND JOIN M1 NORTH, PROCEED AND TURN LEFT INTO BOOYSENS ROAD, PROCEED INTO SAUER STREET, PROCEED AND ENTER JOHANNESBURG METRO MALL TAXI RANK, DROP OFF AND LOAD.
- 7.1.1.2 ELDORADO PARK/ KLIPTOWN TAXI RANK (Origin), JOHANNESBURG / DOORNFONTEIN/ BRAAMFONTEIN (Destination) - GPCOJ(JSSTA)4021(10022810022900056779)FROM EXTENSION 9 KLIPSPRUIT WEST, EXECTRA INTO MAIN ROAD, CROSSING GOLDEN HIGHWAY INTO FREEDOM PARK ALONG OLD VEREENIGING ROAD. RIGHT INTO NATURENA EXTENSION VIA FLORA STREET, STRIAGHT INTO SUNCITY DIEPKLOOF PRISON, INTO MAIN ROAD TO SOUTHGATE SHOPPING CENTRE, INTO RIFLE RANGE ROAD, LEFT INTO SHAKSPEARE VIA WITSPOS, GOLD REEF CITY INTO SOUTHDALE SHOPPING CENTRE, LEFT INTO LANDSBOROUGH STREET, INTO BOOYSENS ROAD, TO SELBY INTO SAUER STREET, RIGHT INTO BREE STREET, PROCEED TO DOORNFONTEIN.

ALTERNATIVELY FROM BREE STREET, TURN LEFT INTO RISSIK STREET, TURN LEFT INTO DE KORTE STREET, PROCEED TO BRAAMFONTEIN, DROP OFF AND LOAD.

1) AOGPGP0121409 2) AE ABDULLAH 6611135171088 4	3) 12 GEORGIA AVENUE, ELDORADO PARK EXT 7, JOHANNESBURG, 1811 JOHANNESBURG SOUTHERN SUBURBS TRANSPORT SERVICES
4) LGPGP0138733 Transfer of OL6)	5) 1 x 15 (Seating) Gazette Number: GPGWR275(TRP) (04 Apr 2017)

7.1.) Proposed List of Routes

7.1.1.) Minibus taxi-type service

7.1.1.1. ELDORADO PARK/ KLIPTOWN TAXI RANK (Origin), JOHANNESBURG / DOORNFONTEIN/ BRAAMFONTEIN (Destination) - GPCOJ(JSSTA)4021(10022810022900056779)FROM EXTENSION 9 KLIPSPRUIT WEST, EXECTRA INTO MAIN ROAD, CROSSING GOLDEN HIGHWAY INTO FREEDOM PARK ALONG OLD VEREENIGING ROAD. RIGHT INTO NATURENA EXTENSION VIA FLORA STREET, STRIAGHT INTO SUNCITY DIEPKLOOF PRISON, INTO MAIN ROAD TO SOUTHGATE SHOPPING CENTRE, INTO RIFLE RANGE ROAD, LEFT INTO SHAKSPEARE VIA WITSPOS, GOLD REEF CITY INTO SOUTHDALE SHOPPING CENTRE, LEFT INTO LANDSBOROUGH STREET, INTO BOOYSENS ROAD, TO SELBY INTO SAUER STREET, RIGHT INTO BREE STREET, PROCEED TO DOORNFONTEIN.

ALTERNATIVELY FROM BREE STREET, TURN LEFT INTO RISSIK STREET, TURN LEFT INTO DE KORTE STREET, PROCEED TO BRAAMFONTEIN, DROP OFF AND LOAD.

7.1.1.2. SOUTHGATE SHOPPING CENTER TAXI RANK (Origin), CORRONATIONVILLE TAXI RANK (Destination) -GPCOJ(JSSTA)4022(10022710022A00056780)EXIT SOUTHGATE ONTO RIFLE RANGE ROAD TURNING RIGHT, PROCEED TURNING LEFT ONTO NASREC ROAD, PROCEED PAST FNB STADIUM, PROCEED STRIGHT UP TO

MAIN REEF ROAD, TURN LEFT ON MAIN REEF ROAD, TURN RIGHT AT LINK ROAD, PROCEED TO NEWCLARE ROAD, PROCEEDING ON PRICE STREET, TURN RIGHT INTO FUEL ROAD, TURN RIGHT INTO OUDSHORING STREET AT THE TAXI RANK.

RETURN TRIP THE SAME.

- 7.1.1.3. BUSHKOPPIES ELDORADO PARK (Origin), JOHANNESBURG BRAAMFONTEIN (Destination) -GPCOJ(JSSTA)4023(10022B10022C00056782)FROM BUSHKOPPIES TAXI RANK ON THE CORNER OF STOCKWELL AND PALMERSTON STREET, PROCEED ON STEVE WEG, THROUGH BUSHKOPPIES ESTATES, TURNING LEFT INTO MALBOROUGH STREET, JOINING CONCORDE ROAD, TURNING RIGHT ONTO CONCORDE ROAD, JOINING MAIN ROAD, TURN RIGHT, PROCEED UP TO GOLDEN HIGHWAY PROCEED AND JOIN N1 NORTH, PROCEED AND JOIN N12 EAST, PROCEED AND JOIN M1 NORTH, PROCEED AND TURN LEFT INTO BOOYSENS ROAD, PROCEED INTO SAUER STREET, PROCEED AND ENTER JOHANNESBURG METRO MALL TAXI RANK, DROP OFF AND LOAD.
- 7.1.1.4. SOUTHGATE SHOPPING CENTER TAXI RANK (Origin), ELDORADO PARK/ KLIPTOWN TAXI RANK (Destination) -GPCOJ(JSSTA)4019(10022710022800056776)FROM SOUTHGATE VIA NATURENA ONTO MAIN ROAD TO 2 ALTERNATIVE TURNS. STRAIGHT WITH MAIN ROAD OR RIGHT INTO COLUMBINE, LEFT ONTO GOLDEN HIGHWAY, DOWN MAIN ROAD, LEFT AT FLORA STREET, INTO NATURENA, THROUGH TO OLD VEREENIGING ROAD, TO FREEDOM PARK ACROSS GOLDEN HIGHWAY, INTO MAIN ROAD, INTO EXTENSION AND KLIPSPRUIT WEST, GOLDEN HIGHWAY, PAS DEVLAND, TURN RIGHT AT UNION ROAD TO ELDORADO EXTENSION 2, 6, 7, PROCEED TO KLIPTOWN AND KLIPSPRUIT WEST, DROP OFF AND LOAD.
- 7.1.1.5. KLIPSPRUIT WEST TAXI RANK (Origin), SOUTHGATE SHOPPING CENTER TAXI RANK (Destination) -GPCOJ(JSSTA)4020(10022410022700056778)FROM KLIPSPRUIT WEST SHOPPING CENTRE VIA UNION ROAD, ST. ETTIENE STREET VIA FUSCHIA ROAD, INTO BRIDGE STREET VIA KLIPTOWN POST OFFICE, UNION ROAD ONTO GOLDEN HIGHWAY TURN LEFT INTO GOLDEN HIGHWAY, PASS DEVELAND, DIEPKLOOF PRISON, PROCEED TO SOUTHGATE MALL, DROP OFF AND LOAD.
- 7.1.1.6. FREEDOM PARK TAXI RANK (Origin), DOORNFONTEIN INFORMAL TAXI RANK (Destination) -GPCOJ(JSSTA)4018(10021V10022600056775)FROM FREEDOM PARK OLD VEREENIN\GING ROAD INTO GOLDEN HIGHWAY PASS (SUNCITY) DIEPLKOOF PRISON VIA MEREDALE MAIN ROAD INTO SOUTHGATE VIA RIFLE RANGE, LEFT INTO SHAKESPEARE, INTO ALWEN WEST PASS WITPOS AND GOLD REEF CITY, SOUTHDALE SHOPPING CENTRE, BOOYSENS ROAD VIA SELBY INTO SAUER STREET, RIGHT INTO BREE STREET, PROCEED TO DOORNFONTEIN.

ALTERNATIVELY FROM BREE STREET, TURN LEFT INTO RISSIK STREET, TURN LEFT INTO DE KORTE STREET, PROCEED TO BRAAMFONTEIN, DROP OFF AND LOAD.

- 7.1.1.7. KLIPSPRUIT WEST TAXI RANK (Origin), BRAAMFONTEIN INFORMAL TAXI RANK (Destination) -GPCOJ(JSSTA)4017(10022410022500056774)FROM KLIPSPRUIT WEST SHOPPING CENTER TAXI RANK, LOAD, PROCEED INTO ST.ETTIENNE STREET, TURN LEFT INTO KLIPSPRUIT VALLEY ROAD, PROCEED INTO MAIN ROAD, PROCEED INTO HOOF ROAD, PROCEED INTO JAN DE NECKER DRIVE, TURN RIGHT INTO ROAD FROM VEREENIGING, TURN RIGHT INTO UNKNOWN STREET, PROCEED INTO HEFER STREET, TURN LEFT INTO NICOL AVENUE, TURN RIGHT INTO HEFER STREET, TURN LEFT INOT MALTA STREET, TURN RIGHT INTO JAN DER NECKER AVENUE, TURN LEFT INTO FLORA STREET, TURN RIGHT INTO ALWEN WEST STREET, PROCEED INTO DORADO, TURN LEFT INTO SHAKESPEARE AVENUE, TURN RIGHT INTO ALWEN WEST STREET, PROCEED INTO DORADO ROAD, TURN RIGHT INTO NORTHERN PARKWAY ROAD, PROCEED INTO ALEMIEN ROAD, TURN RIGHT INTO LANDSBROUGH STREET, TURN RIGHT INTO BOOYSENS ROAD, PROCEED INTO SAUER STREET RIGHT INTO DE KORTE UNTIL STATION ROAD, TURNING LEFT AT STATION ROAD AND RIGHT INTO WOLMARANS AND RIGHT ONTO THE M1 SOUTH ON RAMP RETURN TRIP.
- 7.1.1.8. VLAKFONTEIN TAXI RANK (Origin), SOUTHGATE MALL TAXI RANK (Destination) -GPCOJ(JSSTA)4025(10020R1001YK00058553)FROM VLAKFONTEIN TAXI RANK, LOAD, TURN RIGHT INTO GOLDEN HIGHWAY, PROCEED AND PASS ELDORADO PARK, DEVLAND, VIKING AND TURN RIGHT INTO COLUMBINE AVENUE, TURN LEFT INTO SOUTHGATE MALL TAXI RANK, DROP OFF AND LOAD.

RETURN USING SAME ROUTE

FROM VLAKFONTEIN TURN RIGHT INTO GOLDEN HIGHWAY, PROCEED INTO JAN DE NECKER, TURN RIGHT INTO HEFER ROAD, PROCEED INTO NATURENA, TURN LEFT INTO MALTA ROAD,TURN RIGHT INTO JAN DE NECKER ROAD, TURN LEFT INTO FLORA STREET, TURN RIGHT INTO MAIN ROAD, TURN RIGHT INTO COLUMBINE ROAD, TURN LEFT INTO SOUTHGATE.

7.1.1.9. NATURENA TAXI RANK/ SUNCITY (Origin), DOORNFONTEIN INFORMAL TAXI RANK (Destination) -GPCOJ(JSSTA)4024(10022D10022600056784)FROM NATURENA TAXI RANK, LOAD, TURN RIGHT INTO JAN DE NECKER STREET, RIGHT INTO MAIN RAOD, PROCEED ONTO RIFLE RANGE ROAD, TURN LEFT ONTO SHAKEPEARE ROAD, PROCEED ONTO NORTHERN PARKWAY ROAD PROCEED PASS GOLD REEF CITY , PROCEED ONTO ALEMEIN STREET, TURN LEFT ONTO LANDSBROUGH ROAD, TURN RIGHT ONTO BOOYSENS ROAD, PROCEED ONTO SAUER STREET, TURN RIGHT ONTO BREE STREET UNTIL DOORNFONTEIN TAXI RANK

RETURN TRIP THE SAME

7.1.1.1 SOUTHGATE MALL TAXI RANK (Origin), JOHANNESBURG DOORNFONTEIN TAXI RANK/ BRAAMFONTEIN/ COMMISSIONER STREET TAXI RANK (Destination) - GPOCJ(JSSTA)4009(1001YK10021T00056766)FROM SOUTHGATE MALL TAXI RANK, LOAD, TURN RIGHT INTO RIFLE RANGE ROAD, TURN LEFT INTO SHAKESPEARE AV EVENUE, TURN RIGHT INTO ALWEN WEST ROAD, PROCEED INTO DORADO AVENUE, TURN RIGHT INTO NORTHERN PARK WAY, PROCEED INTO ALAMEIN ROAD, TURN LEFT INTO LANDSBOROUGH STREET, TURN RIGHT INTO BOOYSENS ROAD, PROCEED INTO SAUER STREET, TURN RIGHT INTO BREE STREET, TURN LEFT INTO END STREET, TURN RIGHT INTO ROCKY STREET, PROCEED INTO ERROR STREET, TURN RIGHT INTO STAIB STREET, PROCEED AND ENTER DOORNFONTEIN TAXI RANK, (CNR STAIB STREET AND ANGLE STREET), DROP OFF AND LOAD.

RETURN USING SAME ROUTE

7.1.1.1 ZAKARIA PARK TAXI RANK (Origin), JOHANNESBURG METRO MALL TAXI RANK (Destination) -GPOCJ(JSSTA)4010(10021U1001RW00056767)FROM ZAKARIA PARK TAXI RANK, LOAD, PROCEED INTO TUMERIC AVENUE, PROCEED INTO CHILLE STREET, TURN RIGHT INTO GOLDEN HIGHWAY, TURN RIGHT INTO JAN DE NECKER DRIVE, PROCEED INTO OLD VEREENIGING ROAD, TURN RIGHT INTO GOLDEN HIGHWAY, TURN RIGHT INTO COLUMBINE AVENUE, TURN LEFT INTO M1 NORTH, PROCEED AND TURN LEFT INTO BOOYSENS ROAD, PROCEED INTO SAUER STREET, PROCEED AND ENTER JOHANNESBURG METRO MALL TAXI RANK, DROP OFF AND LOAD

RETURN USING SAME ROUTE

7.1.1.1 FREEDOM PARK (SHOPRITE) TAXI RANK (Origin), LENASIA TAXI RANK (Destination) -GPOCJ(JSSTA)4008(10021O10021P00056765)FREEDOM PARK SHOPRITE TAXI RANK, LOAD, PROCEED INTO JAN DE NECKER DRIVE, PROCEED INTO HOOF ROAD, TURN LEFT INTO CONCORDE ROAD, PROCEED INTO CAVENDISH ROAD, TURN RIGHT INTO KIMBERLEY AVENUE, TURN RIGHT INTO EAST ROAD, TURN LEFT INTO MAIN ROAD, PROCEED INTO KLIPSPRUIT VALLEY ROAD, TIRN RIGHT INTO NIRVANA DRIVE, TURN LEFT INTO LENASIA DRIVE, TURN LEFT INTO ROSE AVENUE, TURN RIGHT INTO ELAND STREET, TURN LEFT INTO ANEMONE AVENUE, PROCEED AND ENTER LENASIA TAXI RANK. (CNR ANEMONE AVENUE AND GEMSBOK STREET)

RETURN USING SAME ROUTE

7.1.1.1 FREEDOM PARK TAXI RANK (Origin), ORANGE FARM BLUE TAXI RANK (Destination) -GPOCJ(JSSTA)4011(10021V10021H00056768)FREEDOM PARK SHOPRITE TAXI RANK, LOAD, PROCEED INTO JAN DE NECKER DRIVE, PROCEED INTO HOOF ROAD, TURN LEFT INTO CONCORDE ROAD, PROCEED INTO CAVENDISH ROAD, PROCEED AND TURN RIGHT INTO GOLDEN HIGHWAY, TURN LEFT INTO UNKNOWN STREET, PROCEED AND ENTER ORANGE FARM BLUE TAXI RANK. DROP OFF AND LOAD

RETURN ROUTE

FROM ORANGE FARM BLUE TAXI RANK, LOAD, TURN RIGHT INTO UNKNOWN STREET, TURN RIGHT INTO GOLDEN HIGHWAY, TURN LEFT INTO UNKNOWN ROAD, PROCEED INTO CAVENDISH ROAD, PROCEED AND TURN RIGHT INTO HOOF ROAD, PROCEED INTO JAN DE NECKER DRIVE, PROCEED AND ENTER FREEDOM PARK TAXI RANK, DROP OFF AND LOAD.

7.1.1.1 KLIPTOWN POST OFFICE WALTER SISULU SQUARE TAXI RANK / ELDORADO PARK (Origin), FREEDOM PARK KLIPTOWN TAXI RANK / NATURENA (Destination) - GPOCJ(JSSTA)4012(10021W10021X00056769)FROM KLIPTOWN WALTER SISULU SQUARE TAXI RANK, LOAD, PROCEED INTO UNION AVENUE, TURN RIGHT INTO MILNERTON STREET, TURN LEFT INTO MAPELABERG ROAD, TURN LEFT INTO WITTERBERG AVENUE, TURN RIGHT INTO UNION AVENUE, TURN LEFT INTO GOLDEN HIGHWAY, TURN LEFT INTO JAN DE NECKER DRIVE, TURN LEFT INTO PARKWAY DRIVE, PROCEED INTO CONVENYOR ROAD, TURN RIGHT INTO FURNACE STREET, TURN RIGHT INTO FOUNDRY STREET, TURN RIGHT INTO FURNACE STREET, TURN RIGHT INTO CONVERYOR ROAD, PROCEED INTO PARKWAY DRIVE, TURN RIGHT INTO FUSIE STREET, TURN RIGHT INTO CONVERYOR ROAD, PROCEED INTO PARKWAY DRIVE, TURN RIGHT INTO CONVERYOR ROAD, PROCEED INTO PARKWAY DRIVE, TURN RIGHT INTO SAMBEELD STREET, TURN RIGHT INTO CONVERYOR ROAD, PROCEED INTO PARKWAY DRIVE, TURN RIGHT INTO FUSIE STREET, TURN RIGHT INTO CONVERYOR ROAD, TURN LEFT INTO CONCORDE ROAD, PROCEED INTO CAVENDISH ROAD, TURN RIGHT INTO KIMBERLEY AVENUE, TURN RIGHT INTO EAST ROAD, PROCEED INTO CAVENDISH ROAD, TURN RIGHT INTO KIMBERLEY AVENUE, TURN RIGHT INTO EAST ROAD, PROCEED INTO

BOUNDARY ROAD, PROCEED AND ENTER FREEDOM PARK KLIPTOWN TAXI RANK, DROP OFF AND LOAD.

RETURN USING SAME ROUTE

7.1.1.1 KLIPTOWN TAXI RANK / ELDORADO PARK (Origin), TO NASREC FNB SOCCER STADIUM/ ORMONDE VIEW / AEROTON (Destination) - GPCOJ(JSSTA)4014(10022010022100056771)FROM KLIPTOWN/ ELDORADO PARK TAXI RANK, LOAD, PROCEED ON TO UNION ROAD. TURN LEFT INTO THE GOLDEN HIGHWAY AND PROCEED ON THE R553 JOINING ADCOCK INGHAM AND TURN RIGHT JOINING NASREC ROAD. PROCEED LEFT DOWN NASREC ROAD PASSING THE EXIBITION CENTRE AND TURN LEFT INTO NASREC.

RETURN ON SAME ROUTE

7.1.1.1 SLOVO PARK TAXI RANK / ELDORADO PARK (Origin), JOHANNESBURG METRO MALL TAXI RANK / BRAAMFONTEIN (Destination) - GPCOJ(JSSTA)4013(10021Y10021Z00056770)FROM SLOVO PARK TAXI RANK, LOAD, PROCEED INTO STOCKWELL AVENUE, TURN LEFT INTO CONCORDE TURN RIGHT INTO HOOF ROAD, GOLDEN HIGHWAY, PROCEED AND JOIN M1 NORTH, PROCEED AND TURN LEFT INTO BOOYSENS ROAD, PROCEED STRAIGHT INTO SAUER STREET, PROCEED AND ENTER JOHANNESBURG METRO MALL TAXI RANK, DROP OFF AND LOAD

RETURN ROUTE

FROM JOHANNESBURG METRO MALL TAXI RANK, LOAD, PROCEED AND TURN RIGHT INTO PIM STREET, TURN RIGHT INTO SIMMONDS STREET, TURN RIGHT INTO ANDERSON STREET, TURN LEFT INTO SAUER STREET, PROCEED INTO BOOYSENS ROAD, PROCEED INTO KIMBERLEY ROAD, PROCEED INTO M1 NORTH, PROCEED INTO GOLDEN HIGHWAY, TURN RIGHT INTO HOOF ROAD, TURN LEFT INTO CONCORDE ROAD, TURN RIGHT INTO STOCKWELL AVENUE, PROCEED AND ENTER SLOVO PARK TAXI RANK, DROP OFF AND LOAD.

7.1.1.1 KLIPTOWN TAXI RANK / ELDORADO PARK (Origin), TO EDGARDALE TAXI RANK (Destination) -GPCOJ(JSSTA)4015(10022010022200056772)PROCEED ON THE N1 NORTH TAKE ROODEPOORT TURN OFF LEFT AND JOINS IN TO MAIN REEF ROAD TURN INTO PRESS STREET JOIN UP WITH LOKOMOTIVE STREET TURN LEFT FROM LOKOMOTIVE STREET TURN LEFT INTO HOOP STREET LEADING UP TO EDGARDALE.

RETURN ON SAME ROUTE.

7.1.1.1 KLIPTOWN TAXI RANK / ELDORADO PARK (Origin), TO VLAKFONTEIN TAXI RANK (Destination) -GPCOJ(JSSTA)4016(10022010022300056773)FROM KLIPTOWN TAXI RANK PROCEED TO UNION ROAD AT KLIPTOWN POST OFFICE. AT POST OFFICE TURN RIGHT INTO BOUNDRY ROAD PROCEED DOWN TO NANCEFIELD INDUSTRIAL AREA JOINING THE GOLDEN HIGHWAY. AT GOLDEN HIGHWAY TURN RIGHT AND PROCEED TO EIKENHOF FOURWAY STOP. AT FOURWAY STOP AT EIKENHOF PROCEED ON THE GOLDEN HIGHWAY UP TO ZACHARIA PARK. AT ZACHARIA PARK FILLING STATION (CALTEX) TURN LEFT OFF THE GOLDEN HIGHWAY ONTO TUMARIC DRIVE. DRIVE STRAIGHT AND TURN RIGHT ONTO CLOVE DRIVE PROCEED STRAIGHT AND TURN RIGHT IN BORAGE STREET. DRIVES ALONG THE ROAD UNTIL BY THE T-JUNCTION TURN LEFT INTO VLAKFONTEIN. NEXT TO JUNCTION TURN LEFT INTO THE NEXT INTERSECTION AT THE TERMINAL.

RETURN TRIP THE SAME

7.1.1.1 SOUTHGATE MALL TAXI RANK (Origin), ELDORADO PARK EXTENSION 5 TAXI RANK / KLIPTOWN TAXI RANK / NATURENA (Destination) - GPOCJ(JSSTA)4004.A1(1001YK10021I00056757)FROM SOUTHGATE MALL TAXI RANK, LOAD, PROCEED AND TURN RIGHT INTO COLUMBINE AVENUE, PROCEED AND LEFT INTO GOLDEN HIGHWAY, TURN RIGHT INTO HOOF ROAD, PROCEED AND ENTER ELDORADO PARK EXT. 5 TAXI RANK, DROP OFF AND LOAD.

RETURN BACK USING SAME ROUTE

7.1.1.2 SOUTHGATE MALL TAXI RANK (Origin), ENNERDALE 1ST AGAAT TAXI RANK (Destination) -GPOCJ(JSSTA)4005(1001YK10021J00056760)FROM SOUTHGATE MALL TAXI RANK, LOAD, TURN LEFT INTO RIFLE RANGE ROAD, PROCEED AND TURN RIGHT INTO COLUMBINE AVENUE, TURN LEFT INTO GOLDEN HIGHWAY, TURN RIGHT INTO R557, TURN RIGHT INTO JAMES STREET, TURN LEFT INTO CARINA ROAD, TURN LEFT INTO POSEIDON STREET, PROCEED AND TURN LEFT INTO PERCY STREET, TURN RIGHT INTO SEVENTH AVENUE, TURN LEFT INTO UNKNOWN STREET, PROCEED INTO OLIVEN STREET, PROCEED INTO GEORGE STREET, TURN LEFT INTO MIMETIET STREET, PROCEED AND ENTER AGAAT ROAD ENNERDALE TAXI RANK, DROP OFF AND LOAD. RETURN USING SAME ROUTE

7.1.1.2 KLIPTOWN STATION TAXI RANK (Origin), KLIPTOWN INDUSTRY TAXI RANK (Destination) -GPOCJ(JSSTA)4006(10021K10021L00056762)FROM KLIPTOWN STATION TAXI RANK, LOAD, PROCEED INTO STOCKWELL AVENUE, TURN LEFT INTO EAST ROAD, TURN LEFT INTO KIMBERLEY AVENUE, TURN LEFT INTO CAVENDISH ROAD, TURN RIGHT INTO STOCKWELL AVENUE, DROP OFF AND LOAD,

RETURN BACK USING SAME ROUTE

7.1.1.2 KLIPSPRUIT WEST SHOPPING CENTER TAXI RANK (Origin), JOHANNESBURG/ NATURENA / DOORNFONTEIN/ SOUTHGATE (Destination) - GPOCJ(JSSTA)4007(10021M10021N00056763)FROM KLIPSPRUIT WEST SHOPPING CENTER TAXI RANK, LOAD, PROCEED INTO ST. ETIENNE STREET, TURN LEFT INTO KLIPSPRUIT VALLEY ROAD, PROCEED INTO MAIN ROAD, PROCEED INTO HOOF ROAD, PROCEED INTO JAN DE NECKER DRIVE, TURN RIGHT INTO ROAD FROM VEREENIGING, TURN RIGHT INTO UNKNOWN STREET, PROCEED INTO HEFER STREET, TURN LEFT INTO NICOL AVENUE, TURN RIGHT INTO HEFER STREET, TURN LEFT INTO MALTER STREET, TURN RIGHT INTO JAN DE NECKER AVENUE, TURN LEFT INTO FLORA STREET, TURN RIGHT INTO MAIN ROAD, PROCEED INTO RIFLE RANGE ROAD, TURN LEFT INTO SHAKESPEARE AVENUE, TURN RIGHT INTO ALWEN WEST ROAD, PROCEED INTO DORADO ROAD, TURN RIGHT INTO NORTHERN PARKWAY ROAD, PROCEED INTO ALAMEIN ROAD, TURN LEFT INTO LANDSBOROUGH STREET, TURN RIGHT INTO BOOYSENS ROAD, PROCEED INTO SUAER STREET, PROCEED AND ENTER JOHANNESBURG METRO MALL TAXI RANK, DROP OFF AND LOAD.

RETURN USING SAME ROUTE

7.1.1.2 KLIPSPRUIT WEST SHOPPING CENTER TAXI RANK (Origin), JOHANNESBURG METRO MALL TAXI RANK (Destination) - GPOCJ(JSSTA)4007.A1(10021M1001RW00056764)FROM KLIPSPRUIT WEST SHOPPING CENTER TAXI RANK, LOAD, PROCEED INTO ST. ETIENNE STREET, TURN LEFT INTO KLIPSPRUIT VALLEY ROAD, TURN LEFT INTO FUSCIA ROAD, TURN RIGHT INTO BRIDGE ROAD, TURN LEFT INTO MAIN ROAD, TURN RIGHT INTO UNION AVENUE, PROCEED AND TURN LEFT INTO GOLDEN HIGHWAY, PROCEED AND JOIN N1 NORTH, PROCEED AND JOIN N12 EAST, PROCEED AND JOIN M1 NORTH, PROCEED AND TURN LEFT INTO SAUER STREET, PROCEED AND ENTER JOHANNESBURG METRO MALL TAXI RANK, DROP OFF AND LOAD.

RETURN USING SAME ROUTE

7.1.1.2 KLIPTOWN (WALTER SISULU SQUARE TAXI RANK) / ELDORADO PARK (Origin), LENASIA TAXI RANK (Destination) - GPCOJ(JSSTA)4003(10021G10021P00056754)FROM KLIPTON WALTER SISULU SQUARE TAXI RANK, LOAD, PROCEED INTO MAIN ROAD, TURN RIGHT INTO BRIDGE ROAD, TURN LEFT INTO FUSCIA ROAD, TURN RIGHT INTO KLIPSPRUIT VALLEY ROAD, TURN RIGHT INTO NIRVANA DRIVE, TURN LEFT INTO LENASIA DRIVE, TURN LEFT INTO ROSE AVENUE, TURN RIGHT INTO ELAND STREET, TURN RIGHT INTO ANEMONE AVENUE, PROCEED AND ENTER LENASIA TAXI RANK, (CNR ANEMONE AVENUE AND GEMSBOK STREET), DROP OFF AND LOAD.

RETURN USING SAME ROUTE

7.1.1.2 SOUTHGATE MALL TAXI RANK (Origin), ELDORADO PARK EXTENSION 5 TAXI RANK / KLIPTOWN TAXI RANK / NATURENA (Destination) - GPCOJ(JSSTA)4004(1001YK10021I00056756)FROM SOUTHGATE MALL TAXI RANK, LOAD, PROCEED AND TURN RIGHT INTO COLUMBINE AVENUE, TURN LEFT INTO MAIN ROAD, TURN LEFT INTO FLORA STREET, TURN RIGHT INTO JAN DE NECKER AVENUE, TURN LEFT INTO MALTA ROAD, TURN RIGHT INTO HEFER STREET, TURN LEFT INTO NICOL AVENUE, TURN RIGHT INTO HEFER STREET, PROCEED AND TURN LEFT INTO NICOL AVENUE, TURN RIGHT INTO HEFER STREET, PROCEED AND TURN LEFT INTO ROAD FROM VEREENIGING, TURN LEFT INTO JAN DE NECKER AVENUE, PROCEED INTO HOOF ROAD, PROCEED AND ENTER ELDORADO PARK EXT. 5 TAXI RANK, DROP OFF AND LOAD.

RETURN USING SAME ROUTE

7.1.1.2 ELDORADO PARK EXT 9 TAXI RANK / KLIPTOWN TAXI RANK (Origin), JOHANNESBURG DOORNFONTEIN TAXI RANK (Destination) - GPCOJ(JSSTA)4001(10021E10021F00056752)FROM ELDORADO PARK EXTENSION 9 TAXI RANK, LOAD, PROCEED INTO ST.VINCENT STREET, TURN LET INTO EAST ROAD, PROCEED INTO BOUNDARY ROAD, TURN RIGHT INTO UNION AVENUE, TURN RIGHT INTO BUCKINGHAM AVENUE, TURN LEFT INTO ANYESBURY AVENUE, TURN RIGHT INTO SYD MOLENA STREET, TURN LEFT INTO GEORGE ELLIOT AVENUE, PROCEED AND TURN LEFT INTO CAVENDISH STREET, TURN RIGHT INTO UNION AVENUE, TURN RIGHT INTO MILNERTON STREET, TURN LEFT INTO MAPELABERG ROAD, TUN LEFT INTO WITTEBERG AVENUE, TURN RIGHT INTO UNION AVENUE, TURN LEFT INTO GOLDEN HIGHWAY, TURN RIGHT INTO MAIN ROAD, TURN RIGHT INTO COLUMBINE AVENUE, TURN LEFT INTO M1 NORTH, PROCEED AND RETURN LEFT INTO CROWNWOOD ROAD, TURN RIGHT INTO NORTHERN PARKWAY ROAD, PROCEED INTO ALEMEIN ROAD, TURN

LEFT INTO LANDBROUGH STREET, TURN RIGHT INTO BOOYSENS ROAD, PROCEED INTO SAUER STREET, TURN RIGHT INTO BREE STREET, TURN LEFT INTO END STREET, TURN RIGHT INTO ROCKY STREET, PROCEED INTO ERROR STREET, TURN RIGHT INTO STAIB STREET, PROCEED AND ENTER DOORNFONTEIN TAXI RANK, (CNR. STAIB AND ANGLE STREEET)

RETURN ROUTE:

FROM DOORNFONTEIN TAXI RANK, LOAD PROCEED INTO ANGLE STREET, TURN RIGHT INTO VAN BEEK STREET, TURN LEFT INTO ERROR STREET, TURN LEFT INTO HEIDELBERG STREET, PROCEED AND JOIN M2 WEST, PROCEED AND JOIN GOLDEN HIHGWAY, TURN RIGHT INTO UNION AVENUE, TURN LEFT INTO WITTEBERG AVENUE, TURN RIGHT INTO MAPELBERG ROAD, TURN RIGHT INTO MILNERTON STREET, TURN LEFT INTO UNION AVENUE, TURN LEFT INTO BOUNDARY ROAD, PROCEED INTO EAST ROAD, TURN RIGHT INTO ST. VINCENT STREET, PROCEED AND ENTER ELDORADO PARK EXT 9 TAXI RANK, DROP OFF AND LOAD.

7.1.1.2 KLIPTOWN (WALTER SISULU SQUARE TAXI RANK) / ELDORADO PARK (Origin), ORANGE FARM BLUE TAXI RANK (Destination) - GPCOJ(JSSTA)4002(10021G10021H00056753)FROM KLPTOWN WALTER SISULU SQUARE TAXI RANK, LOAD, PROCEED INTO MAIN ROAD, TURN RIGHT INTO BRIDGE ROAD, TURN LEFT INTO FUSCHIA ROAD, TURN RIGHT INTO KLIPSPRUIT VALLEY ROAD, PROCEED INTO R558, TURN LEFT INTO R557, TURN RIGHT INTO GOLDEN HIGHWAY, TURN LEFT INTO UNKNOWN STREET, PROCEED AND ENTER ORANGE FARM BLUE TAXI RANK, DROP OFF AND LOAD.

RETURNING USING SAME ROUTE:

5) 1 x 15 (Seating)

- 1) AOGPGP0121324 2) BZ ZAKWE 7202090802088 2
- KAGISO HOSTEL BLOCK 2, KAGISO, WESTRAND, 1754 Leratong Randfontein Baragwanath Taxi Association

Gazette Number: GPGWR275(TRP) (04 Apr 2017)

4) LGPGP0177053 Transfer of OL

6)

- 7.1.) Proposed List of Routes
- 7.1.1.) Minibus taxi-type service
- 7.1.1.1. LERATON HOSPITAL TAXI RANK (Origin), RANDFONTEIN MAIN TAXI RANK (Destination) -GPWRDMLERABATA1101A(1001H91001G510050831)FROM LERATONG HOSPITAL MAIN TAXI RANK, LOAD, TURN RIGHT INTO ADCOCK RAOD, TURN RIGHT AT ROBOT INTO MAIN REEF ROAD, PICK UP AT THE ROBOTS, PROCEED TO EXT 12 AND DROP OFF AND LOAD AT THE ROBOTS, PROCEED TO EXT 14, TURN RIGHT INTO OLD RANDFONTEIN ROAD, DROP OFF AND LOAD, PROCEED TO EXTENSION 9, DROP OFF AND LOAD, PROCEED TO FOURWAY STOP AT KAGISO MALL DROP OFF AND LOAD, PROCEED AND PASS NEXT TO AZAADVILLE TOWNSHIP, DROP OFF AND LOAD, PROCEED ACROSS THE RAILWAY LINE, TURN LEFT INTO BONGWENI ROAD, PROCEED STRAIGHT TO ROADHOUSE AND TURN LEFT INTO MAIN REEF ROAD ENTER RANDFONTEIN, PROCEED AND TURN RIGHT INTO SUTHERLAND STREET, PROCEED AND TURN RIGHT INTO STATION STREET AND TURN LEFT INTO RANDFONTEIN STATION MAIN RANK, DROP OFF AND LOAD

RETURN SAME ROUTE

7.1.1.2. LERATONG HOSPITAL MAIN TAXI RANK (Origin), MOHLAKENG MAIN TAXI RANK (@ RALIRATA STREET) (Destination) - GPWRDMLERABATA1102(1001FB1001IB10050837)FROM LERATONG HOSPITAL MAIN TAXI RANK, LOAD, TURN RIGHT INTO ADCOCK ROAD, PROCEED STRAIGHT TO FOURWAY STOP, TURN RIGHT INTO MAIN REEF ROAD, PROCEED STRAIGHT ON MAIN REEF ROAD TO NEW MAIN REEF ROAD TO RANDFONTEIN, TURN LEFT AT THE TOTAL GARAGE INTO CECIL STREET, TURN LEFT INTO MAIN REEF ROAD, PASS LICENSING DEP, TURN RIGHT INTO PIET UYS STREET, DROP OFF, PROCEED STRAIGHT UNTILL THE ROBOTS, JOIN RALIRATA STREET, PASS MUNICEPAL OFFICES, TURN LEFT INTO INGONYELA STREET. PROCEED STRAIGHT UNTILL FOURWAY STOP, TURN RIGHT INTO MAGALIFA STREET, PROCEED ON MAGALIFA STREET UNTIL THREEWAY STOP, AND TURN RIGHT INTO SELOPE THEMA, PROCEED TO THREE WAY STOP AND TURN LEFT AND JOIN RALIRATA, PORCEED UNTILL FOURWAY STOP AND TURN RIGHT INTO LEBOSA STREET, PROCEED AND TURN RIGHT INTO TURBANAL STREET, PROCEED UNTILL FOURWAY STOP, TURN DUTIL FOURWAY STOP, TURN RIGHT INTO SELOPE THEMA, PROCEED TO THREE WAY STOP, AND TURN RIGHT INTO SELOPE THEMA, PROCEED TO THREE WAY STOP AND TURN LEFT AND JOIN RALIRATA, PORCEED UNTILL FOURWAY STOP AND TURN RIGHT INTO LEBOSA STREET, PROCEED AND TURN RIGHT INTO TURBANAL STREET, PROCEED UNTILL FOURWAY STOP, TURN LEFT INTO NHLAPO STREET, PROCEED ON NHLAPO UNTIL ROBOTS, TURN RIGHT INTO LEMBEDE STREET, PROCEED UNTILL THREE WAY STOP, TURN LEFT INTO TURBENAL STREET, PROCEED AND JOIN RALIRATA STREET, ENTER MOHLAKENG TAXI RANK ON RALIRATA. STREET, DROP OFF AND LOAD.

RETURN THROUGH RALIRATA, TURN LEFT INTO R559, TURN RIGHT INTO R28, PASS CITY CENTER UNTILL DELMAS, ALTERNATIVELY INTO LISTER ROAD OR OLD RANDFONTEIN ROAD, PROCEED ACROSS THE RAILWAY LINE, DROP AND PICK UP NEXT TO AZAADVILLE, PROCEED AND PASS KAGISO EXT 6, DROP OFF AND LOAD AT KAGISO MALL, PASS EXT14 AND 12, DROP OFF AND LOAD, TURN LEFT INTO NEW MAIN REEF ROAD, PROCEED ACROSS EXT 12 ROBOTS, DROP OFF AND LOAD, UNTILL ADCOCK ROBOTS, TURN LEFT AND PROCEED UNTIL LERATONG MAIN TAXI RANK.

- 7.1.1.3. LERATONG HOSPITAL MAIN TAXI RANK (Origin), RANDFONTEIN STATION MAIN TAXI RANK (Destination) -GPWRDMLERABATA1101(1001FB1001G110050838)FROM LERATONG HOSPITAL MAIN TAXI RANK, LOAD, TURN RIGHT INTO ADCOCK ROAD, TURN RIGHT AT ROBOT INTO MAIN REEF ROAD, PICK UP AT THE ROBOTS, PROCEED TO EXT 12, DROP OFF AND LOAD AT THE ROBOTS, PROCEED TO EXT 14, TURN RIGHT INTO OLD RANDFONTEIN ROAD, DROP OFF AND LOAD, PROCEED TO EXTENSION 9, DROP OFF AND LOAD, PROCEED TO FOURWAY STOP AT KAGISO MALL DROP OFF AND LOAD, PROCEED AND PASS NEXT TO AZAADVILLE TOWNSHIP, DROP OFF AND LOAD, PROCEED ACROSS THE RAILWAY LINE, TURN LEFT INTO BONGWENI ROAD, DROP OFF AND LOAD, PROCEED TO SIR ALBERT HOSPITAL, DROP OFF AND LOAD, PROCEED AND TURN LEFT AT THE T-JUNCTION INTO MAIN REEF ROAD, ENTER RANDFONTEIN, PROCEED AND TURN LEFT AT THE T-JUNCTION INTO MAIN REEF ROAD, ENTER RANDFONTEIN, PROCEED AND TURN LEFT AT THE T-JUNCTION MAIN TAXI RANK, DROP OFF AND LOAD. RETURN BACK USING SAME ROUTE
- 7.1.1.4. RANDFONTEIN STATION MAIN TAXI RANK (Origin), BARAGWANATH MAIN TAXI RANK (JOHANNESBURG) (Destination) - GPWRDMLERABATA1103(1001G11001GE10050839)FROM RANDFONTEIN MAIN STATION RANK, LOAD, TURN LEFT INTO SUTHERLAND ROAD, PROCEED TO THE ROBOT, TURN RIGHT INTO MAIN REEF ROAD, PROCEED STRAIGHT PASS RANDFONTEIN LICENSING DEPARTMENT, TURN LEFT AT FOURWAY STOP, TURN LEFT INTO ZULBER ROAD, PROCEED PASS KOOKWAAN MINE, TURN LEFT INTO DOBSONVILLE ROAD, PROCEED UNTILL T-JUNCTIONN, TURN RIGHT INTO ADCOCK R558, PROCEED AND ENTER PROTEA GLEN, DROP OFF, PROCEED PASS THE ROBOT, TURN LEFT INTO RED CURRENT ROAD, PROCEED STRAIGHT UNTIL THREE WAY STOP, TURN RIGHT AND JOIN NDABA ROAD, PROCEED STRAIGHT UNTILL THE ROBOT, TURN LEFT INTO THE OLD POTCHEFSTROOM ROAD AT PROTEA SOUTH, DROP OFF ON DEDICATED STOPS ON THE

ROAD, PROCEED TO BARAGWANATH MAIN TAXI RANK, DROP OFF AND LOAD. RETURN USING THE SAME ROUTE.

7.1.1.5. RANDFONTEIN STATION MAIN TAXI RANK (Origin), PHUMLANI MAIN TAXI RANK (Destination) -GPWRDMLERABATA1104(1001G11001IC00050840)FROM RANDFONTEIN TAXI RANK, LOAD, TURN LEFT INTO SEVENTH AVENUE, PROCEED AND TURN LEFT INTO MAIN REEF ROAD, PROCEED TO DELMAS MILLING COMPANY, DROP OFF, TURN RIGHT INTO LISTER STREET, PROCEED TO SIR ALBERT HOSPITAL, DROP OFF AND LOAD, PROCEED STRAIGHT TO BONGWENI VILLAGE, DROP OFF AND LOAD ALTERNATIVELY: FROM BONGWENI VILLAGE, ENTER PHUMLANI MAIN TAXI RANK, DROP OFF AND LOAD, TURN LEFT INTO MAIN REEF ROAD, PROCEED BACK TO THE RANDFONTEIN TAXI RANK, DROP OFF AND LOAD.

1) AOGPGP0121442 2) PS TAUNYANE 9104100421081 5	3) 1948 TSWANA SECTION, CARLETONVILLE, WESTRAND, 2499 CARLETONVILLE UNITED TAXI ASSOCIATION
4) LGPGP0159927 Transfer of OL6)	5) 1 x 13 (Seating) Gazette Number: GPGWR275(TRP) (04 Apr 2017)

7.1.) Proposed List of Routes

7.1.1.) Minibus taxi-type service

7.1.1.1. CARLETONVILLE MAIN TAXI RANK (Origin), KHUTSONG EXTENSION 3 MAIN TAXI RANK (NXUMALO STREET) (Destination) - GPWRDMCUTA0303(10000M10000E00049932)FROM CARLETONVILLE MAIN TAXI RANK)TURN RIGHT INTO ONYX DRIVE, PROCEED INTO AGATE STR, TURN RIGHT INTO AGNEW ROAD, TURN LEFT INTO N12 TO JOHANNESBURG, TURN RIGHT INTO R558, TURN LEFT AND PROCEED ACROSS RAILWAY LINE INTO LENASIA DRIVE, ENTER LENASIA MAIN TAXI RANK DROP OFF AND PROCEED INTO NERVANE DRIVE, TURN RIGHT INTO N12, TURN LEFT INTO SOUTH GATE SHOPPING MALL MAIN TAXI RANK, DROP OFF ONLY, RETURN TO N12, PROCEED AND TURN LEFT INTO RISSIK STREET, PROCEED AND TURN RIGHT INTO DE VILLIERS STR.. PROCEED AND TURN LEFT INTO WANDERES STREET, PROCEED AND TURN LEFT INTO PARK CITY MAIN TAXI RANK DROP OFF LOAD

AND BACK SAME ROUTE.

7.1.1.2. CARLETONVILLE MAIN TAXI RANK (Origin), Deelkraal Mine Taxi Rank (Deelkraal) (Destination) -GPWRDMCUTA0319(10000M10000700049935)FROM CARLETONVILLE MAIN TAXI RANK, TURN LEFT INTO ONYX DRIVE. PROCEED AND TURN RIGHT INTO N12/ R29, TURN LEFT INTO WELVERDIEND / EANDSRAND DRIVE, PROCEED AND TURN RIGHT INTO DEELKRAAL DRIVE, PROCEED AND TURN LEFT INTO DEELKRAAL VILLAGE, DROP OFF AND PICK UP AND PROCEED INTO DEELKRAAL MINE MAIN TAXI RANK DROP PICKUP

AND BACK SAME ROUTE.

7.1.1.3. CARLETONVILLE MAIN TAXI RANK (Origin), Blyvoor Mine Taxi Rank (Blyvoor Rank) (Destination) -GPWRDMCUTA0305(10000M10000C00049937)FROM CARLETONVILLE MAIN TAXI RANK, TURN LEFT, INTO ONYX DRIVE, PROCEED, TURN LEFT INTO DOLOMITE DRIVE, PROCEED AND TURN RIGHT INTO N12 / R 29, TURN LEFT INTO BLYVOOR DRIVE, TURN LEFT INTO BLYVOOR VILLAGE MAIN TAXI RANK, DROP OFF AND PICKUP, PROCEED TO NEW VILLAGE SETTLEMENT, TURN RIGHT INTO VALHALLA STREET DROP OFF AND PICK UP, PROCEED INTO 40TH AVE, PROCEED AND CURVE INTO 35TH AVENUE, PROCEED INTO NO. 2 AND NO. 3 MINE TAXI RANK DROP OFF PICKUP

AND BACK SAME ROUTE.

7.1.1.4. CARLETONVILLE MAIN TAXI RANK (Origin), Tshwane Main Taxi Rank (Bloed Street) (Destination) -GPWRDMCUTA0345(10000M1001EV10049938)FROM CARLETONVILLE MAIN TAXI RANK, TURN RIGHT INTO ONYX DRIVE, TURN LEFT INTO ANNAN ROAD, TURN LEFT INTO STATION STREET, TURN LEFT INTO TARLTON, PROCEED INTO R500 PASS TRAFFIC DEPARTMENT, PASS DE PAN SETTLEMENT, TURN RIGHT INTO N14, TURN RIGHT AT THE T-JUNCTION INTO HEKPOORT/KRUGERSDORP ROAD, TURN LEFT TO REJOIN N14, TURN LEFT AT 4 WAY- STOP AT MULDERSDRIFT GARAGE, DROP OFF ONLY PROCEED AND TURN LEFT INTO CENTURION MAIN TAXI RANK, DROP OFF ONLY, PROCEED INTO R28 AND ENTER BOSMAN STREET TURN RIGHT INTO SOUTHPANSBERG STREET AND ENTER BLOED STREET MAIN TAXI RANK DROP OFF.

RETURN: TURN LEFT INTO SCHUBBAT STREET, PROCEED TO R28, PROCEED AND RETURN BACK THE SAME ROUTE

7.1.1.5. CARLETONVILLE MAIN TAXI RANK (Origin), Baragwanath Hospital Main Taxi Rank (old Potchefstroom Road) (Destination) - GPWRDMCUTA0312(10000M10008210049939)FROM CARLETONVILLE MAIN TAXI RANK, TURN

RIGHT INTO ONYX DRIVE, PROCEED INTO AGATE STREET, TURN RIGHT INTO AGNEW ROAD, TURN LEFT INTO N12 TO JOHANNESBURG, TURN LEFT INTO R68, TURN RIGHT INTO OLD POTCH RD (SOWETO), PROCEED PASS MOROKA POLICE STATION INTO BARAGWANATH HOSPITAL MAIN TAXI RANK, DROP OFF AND LOAD

AND BACK SAME ROUTE.

7.1.1.6. CARLETONVILLE MAIN TAXI RANK (Origin), Leratong Hospital Main Taxi Rank (Destination) -GPWRDMCUTA0315(10000M1000CO10049941)FROM CARLETONVILLE MAIN TAXI RANK, TURN RIGHT INTO ONYX DRIVE. PROCEED INTO AGATE STREET. TURN RIGHT INTO AGNEW ROAD, TURN LEFT INTO N12 TO JOHANNESBURG, TURN LEFT INTO R28, PROCEED PASS RANDFONTEIN INTO MAIN REEF ROAD TO KRUGERSDORP, TURN LEFT INTO MONUMENT ROAD, PROCEED INTO KRUGER STREET, TURN LEFT INTO LUIPAARD MAIN TAXI RANK DROP OFF ONLY AND PROCEED LEFT INTO PRETORIA STREET, PROCEED INTO KRUGERSDORP MAIN TAXI RANK, DROP OFF ONLY, PROCEED AND TURN RIGHT INTO R558, PROCEED INTO ADCOCK ROAD, PROCEED INTO LERATONG HOSPITAL MAIN TAXI RANK DROP AND LOAD,

BACK THE SAME ROUTE

7.1.1.7. CARLETONVILLE MAIN TAXI RANK (Origin), WESTONARIA MAIN TAXI RANK (DAVIES STREET) (Destination) -GPWRDMCUTA0338(10000M1000VO10049942)FROM CARLETONVILLE MAIN TAXI RANK, TURN RIGHT INTO ONYX DRIVE, PROCEED INTO AGATE STREET. TURN RIGHT INTO AGNEW ROAD, TURN LEFT INTO N12, PROCEED AND TURN RIGHT INTO BLIGNAUT LAAN, PROCEED INTO VAN REEBECK STREET, TURN LEFT INTO DAVIE STREET, PROCEED AND ENTER THE WESTONARIA MAIN TAXI RANK,

RETURN THE SAME ROUTE

7.1.1.8. CARLETONVILLE MAIN TAXI RANK (Origin), COROBRICKOR MAIN TAXI RANK (Destination) -GPWRDMCUTA0328(10000M1001F000049944)FROM CARLETONVILLE MAIN TAXI RANK, TURN RIGHT INTO ONYX DRIVE, PROCEED INTO AGATE STREET. TURN RIGHT INTO AGNEW ROAD, TURN LEFT INTO N12, PROCEED TO CEMENTATION, DROP OFF ONLY, PROCEED AND TURN RIGHT INTO LEEUWPOORT DRIVE, PROCEED TO LEEUWPOORT SQUATERS CAMP, PROCEED TO LEEUWPOORT MAIN TAXI RANK, DROP-PICKUP, AND REJOIN LEEUWPOORT DR. TURN RIGHT INTO N12, TURN LEFT INTO COROBRICKOR MAIN TAXI RANK

AND BACK THE SAME ROUTE

7.1.1.9. CARLETONVILLE MAIN TAXI RANK (Origin), WELVERDIEND MAIN TAXI RANK (on 10th Avenue) (Destination) -GPWRDMCUTA0304(10000M10000100049945)FROM CARLETONVILLE MAIN TAXI RANK, TURN RIGHT INTO ONYX DRIVE, TURN LEFT INTO ANNAN ROAD, AND TURN LEFT INTO STATION STREET. PROCEED INTO OBERHOLZER MAIN TAXI RANK PICKUP ONLY, AND PROCEED PASS FRIENDLY SUPERMARKET, PROCEED INTO R501, PROCEED PASS WELVERDIEND POLICE STATION, OFFLOAD AND PICK UP, MAKE A U-TURN AT POLICE STATION AND REJOIN R501, TURN LEFT AND CROSS RAIL-LINE INTO 17TH AVENUE, TURN LEFT INTO 10TH AVENUE, TURN RIGHT INTO WELVERDIEND MAIN TAXI RANK AND

RETURN USING SAME ROUTE

7.1.1.1 CARLETONVILLE MAIN TAXI RANK (Origin), EAST DRIEFONTEIN MINE TAXI RANK (Driefontein) (Destination) -GPWRDMCUTA0321(10000M10000P00049946)FROM CARLETONVILLE MAIN TAXI RANK,TURN RIGHT INTO ONYX DRIVE, PROCEED INTO AGATE STREET, TURN RIGHT INTO AGNEW ROAD, TURN LEFT INTO N12, PROCEED TO CEMENTATION, DROP OFF, PROCEED AND TURN RIGHT INTO LEEUWPOORT DRIVE, TURN RIGHT INTO EAST DRIEFONTEIN MINE TAXI RANK AND

BACK THE SAME ROUTE.

- 7.1.1.1 CARLETONVILLE MAIN TAXI RANK (Origin), WESTDRIEFONTEIN MINE TAXI RANK (Westdriefontein) (Destination) -GPWRDMCUTA0322(10000M10000Q00049947)FROM CARLETONVILLE MAIN TAXI RANK, TURN RIGHT INTO ONYX DRIVE, PROCEED INTO AGATE STREET, TURN RIGHT INTO AGNEW ROAD, TURN LEFT INTO N12, TURN RIGHT INTO PRIVATE ROAD, DROP OFF AT MARRIED COUTERS, PROCEED TO NO. 4 MINE TAXI RANK, DROP OFF AND PICK UP, RETURN THE SAME ROUTE
- 7.1.1.1 CARLETONVILLE MAIN TAXI RANK (Origin), KHUTSONG EXTENSION 3 MAIN TAXI RANK (NXUMALO STREET) (Destination) - GPWRDMCUTA0331(10000M10000E00049948)FROM CARLTONVILLE MAIN TAXI RANK, LOAD, TURN RIGHT INTO ONYX DRIVE, TURN LEFT ANNAN ROAD,TURN LEFT INTO SOUTH STREET, TURN RIGHT INTO ADA STREET, PROCEED AND TURN LEFT INTO WELVERDIEND ROAD, TURN LEFT INTO KHUTSONG SOUTH MAIN TAXI RANK. DROP AND PICK UP, TURN RIGHT INTO SOMPANO STREET, PROCEED AND TURN LEFT INTO MOFOBE STREET, TURN LEFT INTO NXUMALO DRIVE, PROCEED AND TURN RIGHT INTO NZWANZWA DRIVE, TURN LEFT INTO NXUMALO DRIVE, PROCEED INTO KHUTSONG MAIN TAXI RANK ON NXUMALO STREET, DROP OFF AND LOAD,

RETURN THE SAME ROUTE

- 7.1.1.1 CARLETONVILLE MAIN TAXI RANK (Origin), Khutsong South Taxi Rank (Khutsong South) (Destination) -GPWRDMCUTA0303A(10000M10000800049949)FROM CARLTONVILLE MAIN TAXI RANK, LOAD, TURN RIGHT INTO ONYX DRIVE, TURN LEFT INTO ANNAN ROAD, PROCEED AND TURN LEFT INTO SOUTH STREET, TURN RIGHT INTO ADA STREET, PROCEED AND TURN RIGHT INTO OBERHOLZER MAIN TAXI RANK, LOAD AND PROCEED PASS TRAFFIC DEPARTMENT AND JOIN R500, TURN LEFT INTO WELVERDIEND ROAD AND PROCEED TO WATERSEDGE GARAGE, DROP OFF, PROCEED TO LIVING GOLD, DROP OFF AND LOAD, PROCEED AND TURN LEFT INTO KHUTSONG SOUTH MAIN TAXI RANK,DROP OFF AND LOAD ALTERNATE TO ROUTE GPWRDMCUTA0303
- 7.1.1.1 CARLETONVILLE MAIN TAXI RANK (Origin), MPONENG MINE TAXI RANK (Western Deep levels South) (Destination) -GPWRDMCUTA0324(10000M1001EZ00049950)FROM CARLTONVILLE MAIN TAXI RANK, TURN RIGHT INTO ONYX DRIVE, TURN RIGHT INTO ANNAN ROAD, PROCEED INTO R500, PROCEED TO WALMASERU SETTLEMENT, DROP OFF AND PICK UP, TURN RIGHT INTO PRIVATE ROAD AND PROCEED TO MPONENG MINE TAXI RANK AND

RETURN THE SAME ROUTE

- 7.1.1.1 CARLETONVILLE MAIN TAXI RANK (Origin), DEPAN FARMS AND BRANDVLEI FARMS (Destination) -GPWRDMCUTA0329(10000M1001F100049951)FROM CARLTONVILLE MAIN TAXI RANK, TURN RIGHT ONXY DRIVE, TURN RIGHT INTO ANNAN ROAD, PROCEED INTO STATION STREET, TURN LEFT INTO VAN ZYL STREET, LOAD, TURN LEFT INTO ADA ROAD, PROCEED INTO R500, PROCEED TO DEPAN FARMS, DROP OFF AND LOAD, PROCEED PASS FOURWAY STOP, TURN RIGHT INTO KRUGERSDORP ROAD, PROCEED TO BRANDTVLEI, DROP OFF AND PICK UP AT BRANDTVLEI GARAGE, MAKE A U-TURN AND RETURN BACK THE SAME ROUTE
- 7.1.1.1 CARLETONVILLE MAIN TAXI RANK (Origin), NEW INDUSTRIAL (HAWLAGE STREET TAXI RANK) (Destination) -GPWRDMCUTA0333(10000M1001EX00049952)FROM CARLTONVILLE MAIN TAXI RANK,TURN RIGHT INTO ONYX DRIVE, PROCEED INTO ARGATE STREET, TURN RIGHT INTO AGNEW ROAD, PROCEED ACROSS RAILWAY LINE, TURN LEFT INTO HAWLAGE STREET, PROCEED AND ENTER INTO INDUSTRIA AREA HAWLAGE STREET TAXI RANK,

RETURN THE SAME ROUTE

7.1.1.1 KHUTSONG EXTENSION 3 MAIN TAXI RANK (NXUMALO STREET) (Origin), WELVERDIEND MAIN TAXI RANK (on 10th Avenue) (Destination) - GPWRDMCUTA0336(10000E10000100049953)FROM KHUTSONG MAIN TAXI RANK ON NXUMALO STREET, TURN LEFT INTO NZWANZWA DRIVE, PROCEED AND TURN RIGHT INTO SOMPANE DRIVE, PROCEED AND TURN RIGHT INTO WEVERDIEND ROAD, DROP OFF AND LOAD, PROCEED AND TURN LEFT INTO SEVENTEETH AVENUE, TURN RIGHT INTO TENTH AVENUE, PROCEED AND ENTER THE WELVERDIEND MAIN TAXI RANK ON 10TH AVENUE,

RETURN BACK THE SAME ROUTE

7.1.1.1 KHUTSONG EXTENSION 3 MAIN TAXI RANK (NXUMALO STREET) (Origin), Carletonville Taxi Rank (EXT 7& 9) (Destination) - GPWRDMCUTA0334(10000E1001EW00049954)FROM KHUTSONG MAIN TAXI RANK ON NXUMALO STREET, TURN LEFT INTO NZWANZWA DRIVE, PROCEED AND TURN RIGHT INTO SOMPANE DRIVE, TURN LEFT INTO WELVERDIEND ROAD, PROCEED AND TURN RIGHT INTO R500, PROCEED AND TURN LEFT AFTER THE BRIDGE INTO STATION STREET, PROCEED AND TURN LEFT INTO PAUL KRUGER STREET, TURN RIGHT INTO ONYX DRIVE, TURN RIGHT INTO CORRONATION STREET, TURN LEFT INTO BLOUBERG STREET, DROP OFF AND PICK UP ALL THE WAY

AND RETURN ALONG THE SAME ROUTE

7.1.1.1 KHUTSONG EXTENSION 3 MAIN TAXI RANK (NXUMALO STREET) (Origin), Carletonville Taxi Rank (EXT 7& 9) (Destination) - GPWRDMCUTA0335(10000E1001EW00049955)FROM KHUTSONG MAIN TAXI RANK ON NXUMALO STREET, TURN LEFT INTO NZWANZWA DRIVE, PROCEED AND TURN RIGHT INTO SOMPANE DRIVE, TURN LEFT INTO WELVERDIEND ROAD, PROCEED AND TURN RIGHT INTO R500, PROCEED AND TURN LEFT AFTER THE BRIDGE INTO STATION STREET, PROCEED AND TURN LEFT INTO PAUL KRUGER STREET, TURN RIGHT INTO ONYX DRIVE, TURN RIGHT INTO CORRONATION STREET, TURN LEFT INTO BLOUBERG STREET, DROP OFF, PICK UP ALL THE WAY

ON RETURN DROP OFF AND PICK UP AT CHECKER'S STORE

AND RETURN ALONG THE SAME ROUTE

7.1.1.2 CARLETONVILLE MAIN TAXI RANK (Origin), HARMONY GOLD MINE TAXI RANK (Destination) -GPWRDMCUTA0337(10000M1001EY00049956)FROM THE CARLETONVILLE MAIN TAXI RANK, TURN LEFT INTO ONYX DRIVE. PROCEED TO CHECKERS, DROP OFF AND LOAD, PROCEED AND TURN RIGHT INTO N12 / R29, PROCEED AND TURN LEFT INTO HARMONEY DRIVE, PROCEED INTO HARMONY MINE NO.1 TAXI RANK, DROP

OFF AND PICK UP, RETURN TO HARMONY DRIVE AND PROCEED TO HARMONY MINE NO. 3 TAXI RANK DROP AND PICK UP,

RETURN THE SAME ROUTE

7.1.1.2 CARLETONVILLE MAIN TAXI RANK (Origin), JOHANNESBURG PARK CITY MAIN TAXI RANK (Destination) -GPWRDM(CUTA)0313(10000M1001S010119737)FROM CARLETONVILLE MAIN TAXI RANK)TURN RIGHT INTO ONYX DRIVE, PROCEED INTO AGATE STR, TURN RIGHT INTO AGNEW ROAD, TURN LEFT INTO N12 TO JOHANNESBURG, TURN RIGHT INTO R558, TURN LEFT AND PROCEED ACROSS RAILWAY LINE INTO LENASIA DRIVE, ENTER LENASIA MAIN TAXI RANK DROP OFF AND PROCEED INTO NERVANE DRIVE, TURN RIGHT INTO N12, TURN LEFT INTO SOUTH GATE SHOPPING MALL MAIN TAXI RANK, DROP OFF ONLY, RETURN TO N12, PROCEED AND TURN LEFT INTO RISSIK STREET, PROCEED AND TURN RIGHT INTO DE VILLIERS STR.. PROCEED AND TURN LEFT INTO WANDERES STREET, PROCEED AND TURN LEFT INTO PARK CITY MAIN TAXI RANK DROP OFF LOAD

AND BACK SAME ROUTE.

- 1) AOGPGP0121513 2) L MAPONDLA 6205295838089 9
- 4) LGPGP0187429 Transfer of OL
- 6)

- WEDELA TAXI ASSOCIATION 5) 1 x 13 (Seating)
 - Gazette Number: GPGWR275(TRP) (04 Apr 2017)

3) 5378/228 EXT 3. WEDELA, CARLETONVILLE, 2499

- 7.1.) Proposed List of Routes
- 7.1.1.) Minibus taxi-type service
- 7.1.1.1. ELANDSRAND GOLD MINE TAXI RANK (Origin), FOCHVILLE MAIN TAXI RANK (Destination) -GPWRDMWETA1913(1001HC1001HD00050429)FROM ELANDSRAND D MINE TAXI RANK, PROCEED AND TURN LEFT INTO BLYVOOR ROAD, PROCEED AND TURN LEFT INTO N12, TURN RIGHT INTO ELANDSFONTEIN/FOCHVILLE ROAD, PROCEED AND TURN RIGHT INTO KOKOSI TOWNSHIP, TURN LEFT INTO BEN SHIBURU STREET, PROCEED INTO KOKOSI TAXI RANK, DROP OFF AND LOAD, RETURN BACK INTO ELANDSFONTEIN/FOCHVILLE ROAD, PROCEED TO ZENEX GARAGE DROP OFF AND LOAD, TURN RIGHT INTO STEYN STREET, TURN LEFT INTO SKOOL STREET, PROCEED INTO FOCHVILLE MAIN TAXI RANK, DROP OFF AND LOAD AND BACK THE SAME ROUTE.
- 7.1.1.2. ELANDSRAND GOLD MINE TAXI RANK (Origin), KHUTSONG EXTENSION 3 MAIN TAXI RANK (NXUMALO STREET) (Destination) - GPWRDMWETA1919(1001HC10000E00050430)FROM ELANDSRAND GOLD MINE MAIN TAXI RANK, LOAD, PROCEED AND TURN LEFT INTO BLYVOOR ROAD, AND TURN RIGHT INTO DEELKRAAL /WELDVERDIEND ROAD, PROCEEED AND TURN LEFT INTO DEELKRAAL MAIN ROAD, DROP - OFF AT DEELKRAAL VILLAGE, PROCEED TO DEELKRAAL MAIN TAXI RANK, DROP OFF AND LOAD, AND RETURN BACK ONTO DEELKRAL/WELVERDIEND ROAD, PROCEED AND TURN RIGHT INTO WELVERDIEND/CARLETONVILLE ROAD AND TURN LEFT INTO SEVENTEENTH AVENUE, TURN RIGHT INTO 15TH AVENUE, TURN LEFT INTO SOMPANNE DRIVE, TURN LEFT INTO NZWANZWA DRIVE, AND PROCEED UP TO EXT 3 TAXI RANK, DROP OFF, PROCEED TO CARLTONVILLE MAIN TAXI RANK, DROP OFF AND LOAD.

RETURN ROUTE, FROM CARLTONVILLE MAIN TAXI RANK, TURN RIGHT INTO OSMIUM STREET, TURN RIGHT INTO KAOLINE STREET, PROCEED AND TURN LEFT INTO DOLLOMITE STREET, TURN RIGHT INTO R501, TURN LEFT INTO BLYVOOR ROAD, PROCEED TO NEW VILLAGE, DROP OFF AND LOAD, PROCEED TO BLYVOOR SPAR DROP OFF AND LOAD, PROCEDD TO ELLANDSRAND MINE, DROP OFF AND LOAD AT MAIN TAXI RANK, PROCEED TO WEDELA ON WEDELA/ELANDSRAND MINE ROAD. ENTER WEDELA AT SECOND AVENUE, TURN RIGHT INTO THIRD AVENUE, TURN LEFT INTO FIRST AVENUE, ENTER THE WEDELA MAIN TAXI RANK

- 7.1.1.3. ELANDSRAND GOLD MINE TAXI RANK (Origin), CARLETONVILLE MAIN TAXI RANK (Destination) -GPWRDMWETA1903(1001HC10000M00050431)FROM ELANDSRAND TAXI RANK, LOAD, PROCEED AND TURN RIGHT INTO BLYVOOR ROAD, DROP OFF AND LOAD AT BLYVOOR SPAR, PROCEED TO NEW VILLAGE, DROP OFF AND LOAD, PROCEED AND PASS BLYVOOR LAERSKOOL AND POST OFFICE, TURN RIGHT INTO R501 TURN LEFT INTO DOLOMITE STREET, TURN RIGHT INTO KAOLIN STREET, TURN LEFT AT OLD OK STORE, TURN RIGHT INTO ONYX DRIVE, PROCEED AND TURN RIGHT INTO CARLTONVILLE MAIN TAXI RANK, DROP OFF AND LOAD AND BACK THE SAME ROUTE.
- 7.1.1.4. WEDELA MAIN TAXI RANK (Origin), CARLETONVILLE MAIN TAXI RANK (Destination) -GPWRDMWETA1902(10000B10000M00050432)FROM WEDELA MAIN TAXI RANK, LOAD PROCEED TO ELANDSRAND, TURN RIGHT INTO BLYVOOR ROAD, DROP OFF AND LOAD, PROCEED PASS BLYVOOR MINES, TURN RIGHT INTO R501 TURN LEFT INTO DOLOMITE STREET, TURN RIGHT INTO KAOLIN STREET, TURN LEFT AT OLD OK STORE, TURN RIGHT INTO ONYX DRIVE, TURN RIGHT INTO CARLTONVILLE MAIN TAXI RANK, DROP OFF AND LOAD AND BACK THE SAME ROUTE
- 7.1.1.5. WEDELA MAIN TAXI RANK (Origin), FOCHVILLE MAIN TAXI RANK (Destination) -GPWRDMWETA1912(10000B1001HD00050433)FROM WEDELA MAIN TAXI RANK, LOAD, PROCEED PASS EXT-3, PROCEED AND TURN LEFT INTO BLYVOOR ROAD, TURN LEFT INTO N12, PROCEED AND TURN RIGHT INTO ELANDSFONTEIN, FOCHVILLE ROAD, PROCEED AND TURN RIGHT INTO KOKOSI TOWNSHIP, TURN LEFT INTO BEN SHIBURU STREET AND PROCEED TO KOKOSI TAXI RANK, DROP OFF, TURN BACK INTO ELANDSFONTEIN AND FOCHVILLE ROAD, PROCEED TO ZENEX GARAGE, DROP OFF AND LOAD, TURN RIGHT INTO STEYN STREET, TURN LEFT INTO SKOOL STREET, PROCEED INTO FOCHVILLE MAIN TAXI RANK, DROP OFF AND LOAD.RETURN THE SAME ROUTE.
- 7.1.1.6. WEDELA MAIN TAXI RANK (Origin), CARLETONVILLE MAIN TAXI RANK (Destination) -GPWRDMWETA1914(10000B10000M00050434)FROM WEDELA MAIN TAXI RANK, LOAD, PROCEED TO SAVUKA MINE, PASS EKHAYELIHLE RESIDENCE, PROCEED AND TURN LEFT INTO R500, DROP OFF AT LESLEY WILLIAMS HOSPITAL, PROCEED INTO ANNAN ROAD, DROP OFF AT 007 SHOPPING COMPLEX, PROCEED TO CARLETON JONES HIGH SCHOOL, PROCEED AND TURN LEFT INTO ONYX DRIVE, TURN LEFT INTO CARLTONVILLE MAIN TAXI RANK, DROP OFF AND LOAD AND BACK THE SAME ROUTE ALSO ALTERNATIVE TO ROUTE: GPWRDMWETA1902
- 7.1.1.7. WEDELA MAIN TAXI RANK (Origin), WESTERN DEEP LEVEL MINE TAXI RANK (Destination) -GPWRDMWETA1904(10000B1001HE00050435)FROM WEDELA MAIN TAXI RANK, LOAD, PROCEED TO WESTERN DEEP LEVELS; MPONENG MINE AND SAVUKA MINE, DROP OFF AND LOAD, PROCEED TO EKHAYELIHLE SETTLEMENT, DROP OFF AND LOAD, PROCEED TO TAUTONA MINE DROP OFF AND LOAD.RETURN THE SAME

ROUTE.

- 1) AOGPGP0121531 2) S D GAREGAE 5409215328087 4
- 3) 2433 MOSIDI STREET, BEKKERSAL, BEKKERSDAL, 1779 GREATER WESTONARIA TRANSPORT SERVICES

4) LGPGP016733 Transfer of OL

5) 1 x 15 (Seating)

Gazette Number: GPGWR275(TRP) (04 Apr 2017)

6)

7.1.) Proposed List of Routes7.1.1.) Minibus taxi-type service

- 7.1.1.1. BEKKERSDAL MAIN TAXI RANK KHOMO-EA-HLABA (Origin), LIBANON MINE TAXI RANK (Destination) -GPWRDMGWTS0513(1001H51001GZ00050376)FROM BEKEKRSDAL MAIN RANK, LOAD, TURN LEFT INTO KHOMO-EA-HLABA STREET, PROCEED TO R28 ROAD,TURN LEFT INTO R28, TURN RIGHT INTO VANDERBIJL STREET, TURN LEFT AND PROCEED OVER THE RAIL-WAY CROSSING,THEN TURN RIGHT AND LEFT THEN PROCEED STRAIGHT AND TURN RIGHT INTO BRIDGES STREET, PROCEED STRAIGHT TO LIBANON MINE TAXI RANK, DROP OFF AND LOAD RETURN USING SAME ROUTE BACK TO BEKKERSDAL
- 7.1.1.2. BEKKERSDAL MAIN TAXI RANK KHOMO-EA-HLABA (Origin), KLOOF MINE TAXI RANK (Destination) -GPWRDMGWTS0519(1001H51001GX00050378)FROM BEKKERSDAL MAIN RANK INTO KHOMO-EA-HLABA STREET, LOAD, TURN LEFT INTO R28, PROCEED PAST SIMUNYE SETTLEMENT INTO FOURWAY STOP, THEN TURN RIGHT INTO N12, PROCEED TILL PROTEA, DROP OFF AND LOAD ALONG THE ROAD, PROCEED TILL LIBANON PRIVATE ROAD, DROP OFF AND PICK UP ALONG THE ROAD, PROCEED AND TURN LEFT INTO GLENHARVIE PRIVATE ROAD, PROCEED AND TURN LEFT INTO BARNSKLOOF DRIVE, DROP OFF AND PICK UP NEXT TO TOTAL GARAGE, PROCEED AND DROP OFF ALONG THE ROAD TILL STOP SIGN, THEN TURN LEFT INTO WATERSKLOOF STREET, PROCEED PASSING FOUR-WAY STOP, TURN RIGHT INTO BLOMSKLOOF STREET, DROP OFF AND PICK UP AT SPAR, PROCEED AND TURN RIGHT INTO DEVILLIERS KLOOF STREET, DROP OFF AND PICK UP AT SPAR, PROCEED AND TURN RIGHT INTO DEVILLIERS KLOOF STREET, DROP OFF AND PICK UP AT SPAR, PROCEED AND TURN RIGHT INTO DEVILLIERS KLOOF STREET, DROP OFF AND PICK UP AT SPAR, PROCEED AND TURN RIGHT INTO DEVILLIERS KLOOF STREET, DROP OFF AND PICK UP AT SPAR, PROCEED AND TURN RIGHT INTO DEVILLIERS KLOOF STREET, DROP OFF AND PICK UP AT SPAR, PROCEED AND TURN RIGHT INTO DEVILLIERS KLOOF STREET, DROP OFF AND PICK UP TILL T-JUNCTION, TURN LEFT INTO PROTEA STREET, PROCEED AND DROP OFF/PICK UP TILL PINE STREET AND RETURN THE SAME ROUTE, TURN LEFT INTO GLENHARVIE/KLOOF PRIVATE ROAD, PROCEED PASS KLOOF MINE OFFICES, DROP OFF AND PICK UP ALONG THE ROAD, PROCEED TO THREE WAY STOP AND TURN LEFT INTO KLOOF MINE TAXI RANK, DROP OFF AND LOAD AND BACK THE SAME ROUTE.
- 7.1.1.3. BEKKERSDAL MAIN TAXI RANK KHOMO-EA-HLABA (Origin), ELISBURG MINE TAXI RANK (Destination) -GPWRDMGWTS0518(1000141001GW00050379)FROM BEKKERSDAL MAIN RANK INTO KHOMO-EA-HLABA STREET, LOAD; PROCEED TO R28 ROAD, TURN LEFT INTO R28, THEN PROCEED STRAIGHT AND CROSS THE FOUR WAY STOP, DROP OFF AND PICK UP, THEN TURN RIGHT INTO A ROAD WHICH PASSES HILLSHAVEN, THEN TURN LEFT INTO A ROAD LEADING TOWARD THE MINE AND TURN LEFT INTO A PRIVATE MINE ROAD LEADING TO ELISBURG MINE RANK AND RETURN THE SAME ROUTE
- 7.1.1.4. BEKKERSDAL MAIN TAXI RANK KHOMO-EA-HLABA (Origin), POORTJIE MAIN TAXI RANK (Destination) -GPWRDMGWTS0516(1000141001H000050380)FROM BEKKERSDAL MAIN RANK KHOMO-EA-HLABA STREET, LOAD, TURN LEFT INTO R28, PROCEED PAST SIMUNYE SETTLEMENT, PROCEED PASS FOUR WAY STOP, PROCEED ALONG R28 TO ENGEN GARAGE, DROP OFF AND PICK UP, THEN PROCEED STRAIGHT ALONG A ROAD LEADING TO VEREENIGING THEN TURN LEFT INTO A ROAD LEADING TO POORTJIE TAXI RANK, DROP OFF AND LOAD AND RETURN THE SAME ROUTE.
- 7.1.1.5. WESTONARIA MAIN TAXI RANK (DAVIES STREET) (Origin), WESTERN AREAS MINE MAIN TAXI RANK (Destination) - GPWRDMGWTS0508(1000141001GV00050381)FROM WESTONARIA DAVIES STREET RANK, LOAD, PROCEED INTO PRESIDENT STREET, PROCEED INTO VAN RIEBECK STREET, PROCEED INTO NEPTUNUS STREET, THEN TURN RIGHT INTO R28, PROCEED AND TURN LEFT INTO N12, THEN TURN RIGHT INTO A PRIVATE ROAD LEADING STRAIGHT TO WESTERN AREAS MINE TAXI RANK, DROP OFF AND LOAD AND RETURN THE SAME ROUTE.
- 7.1.1.6. BEKKERSDAL MAIN TAXI RANK KHOMO-EA-HLABA (Origin), LEEUDOORN MINE TAXI RANK (Destination) -GPWRDMGWTS0533(1000141001GY00050382)FROM BEKKERSDAL MAIN RANK, LOAD, TURN LEFT INTO KHOMO-EA-HLABA STREET, PROCEED AND TURN LEFT INTO R28, THEN TURN RIGHT INTO N12, TURN LEFT INTO PRIVATE ROAD PASSING GLENHARVIE, THEN TURN RIGHT INTO LEEUDORN MINE TAXI RANK, DROP OFF AND LOAD. AND RETURN SAME ROUTE
- 7.1.1.7. BEKKERSDAL MAIN TAXI RANK KHOMO-EA-HLABA (Origin), LIBANON MINE TAXI RANK (Destination) -GPWRDMGWTS0534(1000141001GZ00050383)FROM BEKEKRSDAL MAIN RANK, LOAD, TURN LEFT INTO KHOMO-EA-HLABA STREET, PROCEED AND TURN LEFT INTO R28, TURN RIGHT INTO VANDERBIJL STREET, TURN LEFT AND PROCEED OVER RAILWAY LINE, TURN RIGHT INTO BRIDGES STREET, THEN PROCEED

STRAIGHT TO LIBANON MINE TAXI RANK, DROP OFF AND LOAD RETURN USING SAME ROUTE BACK TO BEKKERSDAL

- 7.1.1.8. BEKKERSDAL MAIN TAXI RANK KHOMO-EA-HLABA (Origin), CARLETONVILLE MAIN TAXI RANK (Destination) -GPWRDMGWTS0535(10001410000M10050385)FROM BEKKERSDAL MAIN RANK, LOAD, TURN LEFT INTO KHOMO-EA-HLABA STREET, PROCEED AND TURN LEFT INTO R28, PROCEED TILL FOUR-WAY STOP (JHB-POTCH), TURN RIGHT INTO N12 WEST, PROCEED AND TURN RIGHT INTO R501, PROCEED UNTIL FOUR-WAY STOP, TURN RIGHT INTO ADNEW STREET, PROCEED OVER RAILWAY LINE INTO AGATE STREET, PROCEED ACROSS ANNAN ROAD, PROCEED INTO ONXY AVENUE, THEN TURN LEFT INTO CARLETONVILLE TAXI RANK, DROP OFF AND LOAD AND BACK THE SAME ROUTE
- 7.1.1.9. BEKKERSDAL MAIN TAXI RANK KHOMO-EA-HLABA (Origin), ELISBURG MINE TAXI RANK (Destination) -GPWRDMGWTS0537(1000141001GW00050386)FROM BEKKERSDAL MAIN RANK, LOAD, TURN LEFT INTO KHOMO-EA-HLABA STREET, PROCEED AND TURN LEFT INTO R28,TURN RIGHT INTO N12, PROCEED STRAIGHT UNTIL TURNING RIGHT INTO ROAD PASSING HILLSHAVEN, TURN LEFT INTO ROAD LEADING TO ELISBURG MINE TAXI RANK, DROP OFF AND LOAD AND RETURN BACK TO BEKKERSDAL PASS WESTONARIA
- 7.1.1.1 BEKKERSDAL MAIN TAXI RANK KHOMO-EA-HLABA (Origin), VENTERSPOST AND TOWNSHIP PICK UP POINT NEXT TO POST OFFICE (Destination) - GPWRDMGWTS0532(1000141001H100050387)FROM BEKKERSDAL MAIN RANK, LOAD, TURN LEFT INTO KHOMO-EA-HLABA STREET, PROCEED STRAIGHT AND PASS THE R28, TURN RIGHT INTO A ROAD LEADING TO VENTERSPOST, PROCEED AND DROP OFF AT STOP SIGN, TURN RIGHT INTO VENTERSPOST PRIVATE ROAD, PROCEED AND ENTER VENTERSPOST TOWNSHIP TEMPORARY TAXI RANK NEXT TO POST OFFICE, DROP OFF AND LOAD. RETURN BACK THE SAME ROUTE
- 7.1.1.1 BEKKERSDAL MAIN TAXI RANK KHOMO-EA-HLABA (Origin), LERATON HOSPITAL TAXI RANK (Destination) -GPWRDMGWTS0531(1000141001H910050388)FROM BEKKERSDAL MAIN RANK, LOAD, TURN LEFT INTO KHOMO-EA-HLABA STREET, TURN LEFT INTO PANYA-PANYA STREET, PROCEED TO THE NORTH WEST EXIT, TURN RIGHT INTO THE ROAD BETWEEN R28 & R558, THEN STRAIGHT AND TURN LEFT INTO R559. THEN STRAIGHT AND PASS A FOURWAY STOP, AND LEFT INTO LERATONG HOSPITAL MAIN TAXI RANK, DROP OFF AND LOAD. AND RETURN SAME ROUTE
- 7.1.1.1 BEKKERSDAL MAIN TAXI RANK KHOMO-EA-HLABA (Origin), COOKE 1, 2,3 & DOORNKOP MINE TAXI RANK (Destination) - GPWRDMGWTS0530(1000141001HA10050389)FROM BEKKERSDAL MAIN RANK, LOAD, TURN LEFT INTO KHOMO-EA-HLABA STREET, TURN LEFT INTO PANYA-PANYA STREET, THEN PROCEED TOWARDS THE NORTH-WEST, EXIT INTO THE ROAD BETWEEN R28 & R559, THEN TURN RIGHT INTO COOKE 2 MINE RANK, DROP OFF AND LOAD, PROCEED TO COOKE 3 MINE RANK, DROP OFF AND LOAD,PROCEED TO COOKE 1 MINE RANK, DROP OFF AND LOAD,RETURN BACK TO R559, PROCEED AND TURN LEFT INTO R558, PROCEED AND RETURN THE SAME ROUTE TO BEKKERSDAL
- 7.1.1.1 BEKKERSDAL MAIN TAXI RANK KHOMO-EA-HLABA (Origin), LENASIA & BARA MAIN TAXI RANK (STATRADE ROUTE MALL) (Destination) - GPWRDMGWTS0521(1000141001H200050390)FROM BEKKERSDAL MAIN RANK, RIGHT INTO KHOMO-EA-HLABA STREET, LOAD, THEN TURN LEFT INTO R28, THEN TURN LEFT INTO N12 LEADING TO JOHANNESBURG, THEN TURN RIGHT INTO R558 LEADING TO LENASIA, THEN TURN LEFT AND PROCEED OVER THE RAILWAY CROSSING, PROCEED TO MAIN RANK TRADE ROUTE MALL, DROP OFF, THEN BACK TO N12 LEADING TO JOHANNESBURG, THEN TURN LEFT INTO OLD POTCHEFSTROOM ROAD, STRAIGHT, PASS PROTEA GARDENS MALL, DROP OFF, PROCEED TO MOROKA POLICE STATION, DROP OFF ALONG THE ROAD, PROCEED TO PIMVILLE, DROP OFF, PROCEED TO BARAGWANATH TAXI RANK, DROP OFF AND LOAD AND RETURN THE SAME ROUTE.
- 7.1.1.1 BEKKERSDAL MAIN TAXI RANK KHOMO-EA-HLABA (Origin), WESTERN AREAS MINE MAIN TAXI RANK (Destination) - GPWRDMGWTS0517(1000141001GV00050391)FROM BEKKERSDAL MAIN RANK KHOMO-EA-HLABA STREET, LOAD,TURN LEFT INTO R28 PROCEED, PROCEED PAST SIMUNYE SETTLEMENT, PROCEED TO FOUR WAY STOP, DROP OFF AND LOAD THEN TURN LEFT INTO N12, THEN TURN RIGHT INTO A PRIVATE ROAD LEADING STRAIGHT TO WESTERN AREAS MINE TAXI RANK, DROP OFF AND LOAD AND RETURN THE SAME ROUTE
- 7.1.1.1 BEKKERSDAL MAIN TAXI RANK KHOMO-EA-HLABA (Origin), WESTONARIA MAIN TAXI RANK (EDWARD STREET) (Destination) - GPWRDMGWTS0505(1000141001GU00050392)FROM BEKKERSDAL MAIN TAXI RANK, LOAD, TURN RIGHT INTO KHOMO-EA-HLABA STREET, PROCEED AND TURN LEFT INTO R28, PROCEED AND TURN RIGHT INTO VAN DER BEIJL STREET. DROP OFF AND PICK UP, PROCEED TO GRINAKER, DROP OFF AND PICK UP,

THEN TURN LEFT TO RAILWAY CROSSING, THEN TURN RIGHT INTO INDUSTRIAL AREA INTO DARFCALL STREET, PROCEED AND TURN LEFT INTO EDWARD AVENUE, PROCEED AND TURN RIGHT INTO THE WESTONARIA EDWARD STREET TAXI RANK. DROP OFF AND LOAD.

RETURN THE SAM EROUTE

ALTERNATIVELY: FROM R28, DROP OFF AT REAKAGA ROAD, PROCEED AND TURN BACK INTO EDWARD STREET, PROCEED ON EDWARD AND DROP OFF ALONG THE ROAD, PROCEED UNTIL YOU EBTER THE WESTONARION EDWARD STREET TAXI RANK

RETURN: TURN RIGHT INTO FORBES STREET, TURN LEFT INTO BOTHA STREET, TURN RIGHT INTO EDWARD STREET, AND PROCEED THROUGH THE SAME ROUTE TO BEKKERSDAL MAIN TAXI RANK.

- 7.1.1.1 BEKKERSDAL MAIN TAXI RANK KHOMO-EA-HLABA (Origin), CARLETONVILLE MAIN TAXI RANK (Destination) -GPWRDMGWTS0529(10001410000M10050393)FROM BEKKERSDAL TAXI RANK ON KHOMO-EA-HLABA STREET, LOAD, TURN LEFT INTO R28, PROCEED PAST SIMUNYE SETTLEMENT UNTIL FOURWAY STOP (JOHANNESBURG-POTCHEFSTROOM). TURN RIGHT INTO N12 WEST, PROCEED AND TURN RIGHT INTO R501, PROCEED TO COROBRICK, DROP OFF, PROCEED TO EAST-DRIEFONTEIN ROAD, DROP OFF, PROCEED TO WEST-DRIEFONTEIN ROAD, DROP OFF, PROCEED TO FOURWAY STOP, TURN RIGHT INTO AGNEW ROAD, PROCEED OVER RAILWAY LINE INTO AGATE STREET, PROCEED PASS ANNAN ROAD, THEN TURN INTO ONXY AVENUE, AND THEN TURN LEFT INTO CARLETONVILLE TAXI RANK, DROP OFF AND LOAD AND BACK THE SAME ROUTE
- 7.1.1.1 BEKKERSDAL MAIN TAXI RANK KHOMO-EA-HLABA (Origin), JOHANNESBURG WANDERES MAIN RANK (Destination) - GPWRDMGWTS0524(1000141001H600050394)FROM BEKKERSDAL TAXI RANK, LOAD, PROCEED INTO KHOMO-EA-HLABA STREET, PROCEED PASS BEKKERSDAL WEST CLINIC UNTIL STOP SIGN, TURN RIGHT INTO R28. AT THE FOUR-WAY STOP, TURN LEFT INTO N12, PROCEED PASS ZUURBEKOM GARAGE, DROP OFF AND PICK UP, PROCEED TO LENZ N12 ROBOT, DROP OFF ALONG THE ROAD, PROCEED PASS THE SOWETO TURN-OFF, PROCEED ON N12, TURN LEFT INTO M2 EAST AND THEN TURN INTO RISSIK STREET. TURN RIGHT INTO BREE STREET AND THEN TURN LEFT INTO WANDERERS STREET, PROCEED AND ENTER WANDERES TAXI RANK. DROP OFF AND LOAD AND BACK THE SAME ROUTE.
- 7.1.1.1 BEKKERSDAL MAIN TAXI RANK KHOMO-EA-HLABA (Origin), MACHAENENG TAXI RANK (Destination) -GPWRDMGWTS0547(1000141001H800050395)FROM BEKKERSDAL TAXI RANK, LOAD, TURN LEFT INTO KHOMO-EA-HLABA STREET, PROCEED AND TURN LEFT INTO R28 TO VEREENIGING, PROCEED AND PASS THE JHB-POTCH FOUR-WAY STOP. PROCEED ON R28 AND TURN LEFT INTO GOLDEN HIGHWAY, AND TURN RIGHT INTO EVATON. COLLECT HAWKERS FROM THE FOLLOWING ADDRESS – 293 AVENDAL RD, 276 BATES ROAD, 293 WEST ROAD, 380 AVONDAL ROAD, 277 AVONDAL RD BACK THE SAME ROUTE
- 7.1.1.1 WESTONARIA MAIN TAXI RANK (FORGES STREET) (Origin), RANDFONTEIN STATION MAIN TAXI RANK (Destination) - GPWRDMGWTS0501(1001GT1001G110050397)FROM WESTONARIA FORBES STREET MAIN TAXI RANK, LOAD, PROCEED INTO FORBES STREET, PROCEED INTO BOTHA STREET, PROCEED TO EDWARD STREET, PROCEED INTO R28, DROP-OFF AND LOAD NEXT TO SEGAETSHO ROAD, PROCEED TO NGQONYELA STREET, DROP -OFF AND PICK UP, PROCEED TO FOUR WAYS STOP, DROP OFF, PROCEED TO RANDFONTEIN MAIN REEF ROAD AND THEN TURN LEFT INTO TWEEDE STREET, TURN RIGHT INTO VILLAGE STREET, DROP OFF, PROCEED TO SUTHERLAND STREET, TURN RIGHT INTO RANDFONTEIN STATION MAIN TAXI RANK, DROP OFF AND LOAD. RETURN THE SAME ROUTE
- 7.1.1.2 BEKKERSDAL MAIN TAXI RANK KHOMO-EA-HLABA (Origin), RANDFONTEIN STATION MAIN TAXI RANK (Destination) - GPWRDMGWTS0525(1000141001G110050398)FROM KHOMO-EA-HLABA STREET, LOAD, TURN RIGHT INTO R28 TO RANDFONTEIN, PROCEED TO PELZVALLEY ROAD, DROP OFF AND PICK UP ALONG THE ROAD, PROCEED TO SEGAETSHO ROAD, DROP OFF AND PICK UP, PROCEED TO NGQONYELA STREET, DROP OFF AND PICK UP, PROCEED TO FOUR WAY STOP, DROP OFF, PROCEED TO RANDFONTEIN MAIN REEF ROAD, TURN LEFT INTO TWEEDE STREET, AND TURN RIGHT INTO VILLAGE STREET, DROP OFF, PROCEED TO SUTHERLAND STREET, TURN LEFT AND ENTER RANDFONTEIN STATION MAIN TAXI RANK, DROP OFF AND LOAD AND RETURN SAME ROUTE.
- 7.1.1.2 WESTONARIA MAIN TAXI RANK (DAVIES STREET) (Origin), LEEUDOORN MINE TAXI RANK (Destination) -GPWRDMGWTS0512(1000VO1001GY00050399)FROM WESTONARIA DAVIES STREET MAIN RANK, LOAD, TURN LEFT INTO PRESIDENT STEIN STREET, PROCEED AND TURN RIGHT INTO VAN BIEBEEK STREET, TURN RIGHT INTO JAN BLIGNAUT ROAD, PROCEED AND JOIN N12 LEADING TO POTCEFSTROOM, THEN TURN LEFT INTO A PRIVATE ROAD, DROP OFF AND LOAD, PROCEED PASS GLENHARVIE, THEN TURN RIGHT INTO A PRIVATE ROAD LEADING TO LEEUDORN MINE TAXI RANK, DROP OFF AND LOAD AND RETURN THE SAME ROUTE

- 7.1.1.2 WESTONARIA MAIN TAXI RANK (DAVIES STREET) (Origin), POORTJIE MAIN TAXI RANK (Destination) -GPWRDMGWTS0515(1000VO1001H000050400)FROM WESTONARIA DAVIES STREET RANK, LOAD, PROCEED INTO PRESIDENT STREET, PROCEED INTO NEPTUNUS STREET, THEN TURN RIGHT INTO R28, PROCEED PASS FOUR WAY STOP, ALONG R28 DROP OFF, PROCEED TO ENGEN GARAGE DROP OFF AND PICK UP, PROCEED TO JACHFONTEIN, DROP OFF AND PICK UP, PROCEED AND TURN LEFT INTO A ROAD LEADING TO POORTJIE MAIN RANK, DROP OFF AND LOAD AND RETURN THE SAME ROUTE
- 7.1.1.2 BEKKERSDAL MAIN TAXI RANK KHOMO-EA-HLABA (Origin), WESTERN AREAS MINE MAIN TAXI RANK (Destination) - GPWRDMGWTS0538(1000VO1001GV00050401)FROM BEKKERSDAL MAIN TAXI RANK, LOAD, TURN LEFT INTO KHOMO-EA-HLABA STREET, TURN LEFT INTO R28, PROCEED PAST SIMUNYE SETTLEMENT, TURN LEFT INTO N12, THEN TURN RIGHT INTO PRIVATE ROAD LEADING TO WESTERN AREAS MINE TAXI RANK, DROP OFF AND LOAD. AND RETURN THE SAME ROUTE
- 7.1.1.2 WESTONARIA MAIN TAXI RANK (DAVIES STREET) (Origin), ELISBURG MINE TAXI RANK (Destination) -GPWRDMGWTS0509(1000VO1001GW00050402)FROM WESTONARIA DAVIES STREET RANK, LOAD, PROCEED INTO PRESIDENT STREET, PROCEED INTO VAN RIEBEECK STREET, PROCEED INTO NEPTUNUS STREET, THEN TURN RIGHT INTO R28, PROCEED PASS FOUR WAY STOP, DROP OFF AND PICK UP ALONG R28, PROCEED INTO R28 ROAD LEADING TO VEREENIGING, THEN TURN RIGHT INTO A PRIVATE ROAD PASSING HILLSHAVEN, DROP OFF AND PICK UP, THEN PROCEED INTO D1520 ROAD, TURN LEFT INTO A PRIVATE ROAD LEADING TO ELISBURG MINE TAXI RANK. DROP OFF AND LOAD AND RETURN THE SAME ROUTE.
- 7.1.1.2 WESTONARIA MAIN TAXI RANK (DAVIES STREET) (Origin), LENASIA & BARA STATION MAIN TAXI RANK (TRADE ROUTE MALL) (Destination) GPWRDMGWTS0522(1000VO1001H300050403)FROM WESTONARIA DAVIES STREET RANK, LOAD, PROCEED INTO PRESIDENT STREET, PROCEED INTO VAN RIEBEECK STREET, PROCEED INTO NEPUTUNUS STREET, TURN RIGHT INTO R28, THEN LEFT INTO N12, PROCEED TO ZUURBEKOM GARAGE, DROP OFF AND LOAD, PROCEED INTO R558, LEADING TO LENASIA, PROCEED OVER THE RAILWAY CROSSING, PROCEED TO TRADE ROUTE MALL MAIN RANK, DROP OFF BACK, RETURN BACK TO N12 LEADING TO JOHANNESBURG, THEN TURN LEFT INTO OLD POTCHEFSTROOM ROAD, PROCEED TO PROTEA GARDEN MALL, DROP OFF, PROCEED TO MOROKA POLICE STATION, DROP OFF ALONG THE ROAD, PROCEED TO PIMVILLE, DROP OFF ALONG THE ROAD , PROCEED TO BARAGWANATH TAXI RANK, DROP OFF AND LOAD. AND RETURN THE SAME ROUTE
- 7.1.1.2 WESTONARIA MAIN TAXI RANK (DAVIES STREET) (Origin), KLOOF MINE TAXI RANK (Destination) -GPWRDMGWTS0510(1000VO1001GX00050404)FROM WESTONARIA DAVIES STREET TAXI RANK, LOAD, TURN LEFT INTO PRESIDENT STYN STREET, TURN RIGHT INTO VAN RIEBEECK STREET, TURN RIGHT INTO JAN BLIGNAUT STREET, THEN TURN RIGHT INTO N12 LEADING TO POTCHEFSTROOM, THEN TURN LEFT INTO A PRIVATE ROAD, DROP OFF AND PICK UP, TURN LEFT INTO BURNSKLOOF DRIVE, DROP OFF NEXT TO TOTAL GARAGE, PROCEED AND TURN LEFT INTO WATERKLOOF STREET, PROCEED PASS FOURWAY STOP, TURN RIGHT INTO BLOMSKLOOF DRIVE, PROCEED AND DROP OFF AND PICK UP AT SPAR, PROCEED AND TURN RIGHT INTO DE VILLIERSKLOOF STREET, DROP OFF, PROCEED AND TURN LEFT INTO PROTEA AVENUE, DROP OFF, TURN BACK AT PINE STREET AND RETURN ALONG PROTEA AVENUE, TURN LEFT INTO GLENHARVIE ROAD, PROCEED PASS KLOOF MINE MAIN OFFICES, PROCEED AND TURN LEFT NEXT TO THE KLOOF OLD POST OFFICES, PROCEED AND TURN RIGHT INTO THE MINE MAIN GATE, PROCEED INTO THE MINE TAXI RANK, DROP OFF AND LOAD.RETURN THE SAME ROUTE
- 7.1.1.2 WESTONARIA MAIN TAXI RANK (EDWARD STREET) (Origin), COOKE 3 MINE TAXI RANK (Destination) -GPWRDMGWTS0527(1001GU1001HB10050405)FROM WESTONARIA EDWARD STREET MAIN TAXI RANK, LOAD, TURN RIGHT FORBES STREET, PROCEED AND TURN LEFT INTO VAN REEBIEK STREET, TURN LEFT INTO NEPTUNUS STREET, TURN RIGHT INTO R28, TURN LEFT INTO N12, PROCEED PASS SIMUNYE EXT 4, TURN LEFT INTO COOK SECTION PRIVATE RD, PROCEED ACROSS RAILWAY LINE, PROCEED AND ENTER COOK 3 MINE TAXI RANK, DROP OFF AND LOAD. RETURN THE SAME ROUTE
- 7.1.1.2 WESTONARIA MAIN TAXI RANK (DAVIES STREET) (Origin), RANDFONTEIN STATION MAIN TAXI RANK (Destination) - GPWRDMGWTS0526(1001GT1001G110050407)FROM FORBES STREET TAXI RANK, LOAD, PROCEED INTO FORBES STREET, PROCEED INTO BOTHA STREET, PROCEED UP TO EDWARDS STREET, TURN RIGHT INTO R28, PROCEED TO PEZVALLEY ROAD, DROP OFF, PROCEED TO SEGAETSHO ROAD DROP OFF, PROCEED TO NGQONYELA STREET, DROP OFF, PROCEED TO FOUR-WAY STOP, DROP OFF, PROCEED TO MAIN REEF ROAD IN RANDFONTEIN, TURN LEFT INTO TWEEDE STREET, TURN RIGHT INTO VILLAGE STREET, DROP OFF, PROCEED TO SUTHERLAND STREET, TURN LEFT INTO RANDFONTEIN STATION TAXI RANK, DROP OFF AND LOAD AND RETURN THE SAME ROUTE.

- 7.1.1.2 BEKKERSDAL MAIN TAXI RANK KHOMO-EA-HLABA (Origin), LEEUDOORN MINE TAXI RANK (Destination) -GPWRDMGWTS0511(1001H51001GY00051613)FROM BEKKERSDAL MAIN TAXI RANK, LOAD, TURN RIGHT INTO KHOMO-EA-HLABA STREET, PROCEED TO R28 ROAD, TURN LEFT INTO R28, THEN TURN RIGHT INTO N12, LEADING TO POTCHEFSTROOM, THEN TURN LEFT INTO A PRIVATE ROAD, DROP OFF AND LOAD, PROCEED PASS GLENHARVIE, THEN TURN RIGHT INTO A PRIVATE ROAD LEADING TO LEEUDORN MINE TAXI RANK DROP OFF AND LOAD AND RETURN THE SAME ROUTE.
- 7.1.1.3 WESTONARIA MAIN TAXI RANK (DAVIES STREET) (Origin), LIBANON MINE TAXI RANK (Destination) -GPWRDMGWTS0514(1000VO1001GZ00051614)FROM WESTONARIA DAVIES STREET TAXI RANK, LOAD, TURN LEFT INTO PRESIDENT STYN STREET, TURN RIGHT INTO BOTHA STREET WHICH JOINS BRIDGES STREET, THEN PROCEED STRAIGHT TO LIBANON MINE TAXI RANK. DROP OFF AND LOAD. AND RETURN THE SAME ROUTE
- 7.1.1.3 WESTONARIA MAIN TAXI RANK (DAVIES STREET) (Origin), CARLETONVILLE MAIN TAXI RANK (Destination) -GPWRDMGWTS0528(1000VO10000M10051617)FROM DAVIES STREET TAXI RANK, LOAD, PROCEED INTO ALLEN STREET, TURN RIGHT INTO BOTHA STREET, TURN LEFT INTO LIBANON GOLD MINE PRIVATE ROAD, THEN TURN RIGHT INTO N12 (JOHANNESBURG-POTCHEFSTROOM ROAD), THEN TURN RIGHT INTO R501, PROCEED PASS COROBRICK, DROP OFF, PROCEED TO EAST-DRIEFONTEIN ROAD, DROP OFF, PROCEED TO WEST-DRIEFONTEIN ROAD, DROP OFF, PROCEED TO FOUR WAY STOP, TURN INTO AGNEW STREET, PROCEED OVER RAILWAY LINE INTO AGATE STREET,PROCEED PASS ANNAN ROAD, THEN TURN INTO ONYX AVENUE, THEN TURN LEFT INTO CARLETONVILLE TAXI RANK, DROP OFF AND LOAD. AND BACK SAME ROUTE.

5) 1 x 15 (Seating)

3) 35 EXTENSION 6. KAGISO, WESTRAND, 1754

KAGISO JHB BARA TRANSPORT SERVICES

Gazette Number: GPGWR275(TRP) (04 Apr 2017)

- 1) AOGPGP0121571 2) KAGISO JOHANNESBURG BARA 3 TRANSPORT SERVICES PRIMARY CO-OPERATICE LIMITED 2012/007661/24
- 4) LGPGP01114217 Transfer of OL
- 6)
- 7.1.) Proposed List of Routes
- 7.1.1.) Minibus taxi-type service
- 7.1.1.1. LERATONG HOSPITAL MAIN TAXI RANK (Origin), JOHANNESBURG PARK CITY MAIN TAXI RANK (Destination) -GPWRDMKJBTS0601(1001H91001KS10053947)DEPART FROM LERATONG HOSPITAL MAIN TAXI RANK, TURN RIGHT INTO ADCOCK STREET, PROCEED TO THE INTERCECTION AND TURN LEFT INTO MAIN REEF ROAD, PROCEED PASS ROODEPOORT, PASS ROBERTSVILLE, PASS STORMHILL, PASS HIGH GATE SHOPPING CENTER, PROCEED WITH R41 PASS CRISIS, PAS FORDSBURG, PROCEDD PASS JHB CENTRAL POLICE STATION INTO MARKET STREET, TURN LEFT INTO SOUR STREET, PROCEED AND TURN RIGHT INTO BREE STREE, PROCEED AND TURN LEFT INTO RISSIK STREET, TURN RIGHT INTO DE VILLIERS STREET,TURN LEFT INTO WANDERES STREET, PROCEED INTO JHB PARK CITY MAIN TAXI RANK.

RETURN TRIP: TURN RIGHT INTO WONDERES STREET, TURN RIGHT INTO DE VILLIERS, TURN RIGHT INTO RISSKIK, PROCEED AND TURN LEFT INTO WOLMARANS STREET, PROCEED AND TURN RIGHT INTO MI SOUTH, TURN RIGHT INTO M2 WEST ROODEPORT, PROCEED INTO MAIN REEF ROAD AND TURN RIGHT INTO ADCOCK STREET AND TURN LEFT INTO LERATONG HOSPITAL MAIN TAXI RANK DURING THE TRIPS, BOTH TO AND FROM THERE ARE DROP OFFS AND LOADS.

7.1.1.2. KRUGERSDORP STATION MAIN TAXI RANK (Origin), JOHANNESBURG PARK CENTRAL TAXI RANK/JACK MINCER (Destination) - GPWRDMKJBTS0602(1000CE1001KS10053948)DEPART FROM KRUGERSDORP STATION MAIN TAXI RANK,TURN RIGHT INTO MARKET STREET, PROCEED AND TURN RIGHT INTO LUIPARD STREET, PROCEED INTO MAIN ROAD, PROCEED AND PASS LUIPARDSVLEI STATION, PROCEED AND TURN RIGHT INTO ONDERKKERS ROAD, PROCEED RIGHT UP TO BRAAMFONTEIN, PROCEED INTO SMITH STREET, TURN RIGHT INTO HARRISON, TURN LEFT INTO DEVILLIERS, TURN LEFT INTO WONDERES AND LEFT INTO JHB PARK CITY MAIN TAXI RANK. BACK THE SAME ROUTE

DURING THE TRIPS, BOTH TO AND FROM THERE ARE DROP OFFS AND PICK-UPS, UP-TO AND AFTER HENDRIEK POTGIETER.

7.1.1.3. SWANNEVILLE (LUSAKA) EXT 2&3 MAIN TAXI RANK (Origin), JOHANNESBURG PARK CITY MAIN TAXI RANK (Destination) - GPWRDMKJBTS0603(1001HF1001KS10053949)DEPART FROM SWANNEVILLE (LUSAKA) EXT 2 AND 3, TURN RIGHT INTO THIRD AVENUE, PROCEED AND TURN LEFT INTO FIRST AVENUE, PROCEED AND TURN RIGHT INTO MAIN REEF ROAD RIGHT THROUGH TO JHB, PROCEED INTO MARKET STREET AND TURN LEFT INTO SOUR STREET, TURN RIGHT INTO BREE STREET AND TURN LEFT INTO RISSIK AND LEFT INTO WANDERES, TURN LEFT INTO THE PARK CITY MAIN TAXI RANK

RETURN TRIP :

FROM JHB PARK CITY MAIN TAXI RANK, TURN RIGHT INTO WANDERERS STREET, TURN RIGHT INTO DE VILIERS, TURN RIGHT INTO RISSIK STREET, PROCEED AND TURN LEFT INTO WOLMARANS STREET, PROCEED AND TURN RIGHT INTO M1 SOUTH, PROCEED AND TURN RIGHT INTO M2 WEST, PROCEED AND TURN LEFT INTO MAIN REEF ROAD STRAIGHT RIGHT THROUGH UNTILL YOU TURN LEFT INTO FIRST AVENUE, TURN RIGHT INTO THIRD AVENUE, TURN LEFT INTO THE SWANNEVILLE (LUSAKA) MAIN TAXI RANK EXT 2 AND 3

DURING THE TRIPS, BOTH TO AND FROM THERE ARE DROP OFFS AND PICK-UPS, UP-TO AND AFTER HIGH GATE SHOPPNG CENTER.

7.1.1.4. SWANEVILLE (LUSAKA) TEMPORARY ALLOCATED TAXI RANK AT THE BEGINNING OF SAN PIPER STREET (Origin), JOHANNESBURG PARK CITY MAIN TAXI RANK (Destination) -GPWRDMKJBTS0604(1001HF1001KS10053950)DEPART FROM SWANEVILLE(LUSAKA) TEMPORARY ALLOCATED TAXI RANK AT THE BEGINNING OF SAN PIPER STREET,PROCEED AND TURN RIGHT INTO GEBA STREET, PROCEED AND TURN RIGHT INTO MAIN REEF ROAD RIGHT THROUGH TO JHB, PROCEED INTO MARKET STREET AND TURN LEFT INTO SAUER STREET, TURN RIGHT INTO BREE STREET AND TURN LEFT INTO RISSIK, TURN RIGHT INTO DE VILLIERS AND LEFT INTO WANDERES, TURN LEFT INTO THE PARK CITY MAIN TAXI RANK

RETURN TRIP:

FROM JHB PARK CITY MAIN TAXI RANK, TURN RIGHT INTO WANDERERS STREET, TURN RIGHT INTO DE VILIERS, TURN RIGHT INTO RISSIK STREET, PROCEED AND TURN LEFT INTO WOLMARANS STREET, PROCEED AND TURN RIGHT INTO M1 SOUTH, PROCEED AND TURN RIGHT INTO M2 WEST, PROCEED AND TURN LEFT INTO MAIN REEF ROAD STRAIGHT RIGHT THROUGH UNTILL YOU TURN LEFT INTO GEBA STREET, TURN LEFT INTO SAN PIPER STREET,PROCEED TO SWANEVILLE (LUSAKA) TEMPORARY ALLOCATED TAXI RANK AT THE BEGINNING OF SAN PIPER STREET.

DURING THE TRIPS, BOTH TO AND FROM THERE ARE DROP OFFS AND PICK-UPS, UP-TO HIGHGATE AND AFTER HIGHGATE ON RETURN TRIPS.

7.1.1.5. LERATONG HOSPITAL MAIN TAXI RANK (Origin), BARAGWANATH MAIN TAXI RANK (JOHANNESBURG) (Destination) - GPWRDMKJBTS0605(1001FB1001GE10053951)DEPART FROM LERATONG HOSPITAL MAIN TAXI RANK, TURN RIGHT INTO ADCOCK ROAD, PROCEED INTO IMPALA ROAD RIGHT THROUGH UP TO PROTEA GLEN, TURN LEFT BOULEVARD ROAD, PROCEED TO MDLALOSE ROAD, TURN RIGHT INTO NDABA STREET, TURN LEFT INTO M68, PROCEED RIGHT THROUGH UP TO BARAGWANATH HOSPTAL MAIN TAXI RANK. RETURN USING SAME ROUTE DURING THE TRIPS TO BARAGWANATH HOSPITAL MAIN TAXI RANK THERE IS ONLY OFFLOADING AND PICK-UPS ON RETURN TRIPS ONLY.

7.1.1.6. SWANEVILLE (LUSAKA) TEMPORARY ALLOCATED TAXI RANK AT THE BEGINNING OF SAN PIPER STREET (Origin), BARAGWANATH MAIN TAXI RANK (JOHANNESBURG) (Destination) -GPWRDMKJBTS0606(1001HF1001GE10053952)DEPART FROM SWANNEVILLE (LUSAKA) TEMPORARY ALLOCATED TAXI RANK AT THE BEGINNING OF SAN PIPER STREET, PROCEED AND TURN RIGHT INTO MAIN REEF ROAD, PRCEED AND TURN LEFT INTO IMPALA ROAD RIGHT THROUGH UP TO PROTEA GLEN, TURN LEFT INTO BOULEVARD ROAD, PROCEED TO MDLALOSE ROAD, TURN RIGHT INTO INDABA DRIVE, TURN LEFT INTO M68, PROCEED RIGHT THROUGH UP TO BARAGWANATH HOSPTAL MAIN TAXI RANK. RETURN USING SAME ROUTE DURING THE TRIPS TO BARAGWANATH HOSPITAL MAIN TAXI RANK THERE IS ONLY OFFLOADING AND PICK-UPS ON RETURN TRIPS ONLY.

- 7.1.1.7. LERATONG HOSPITAL MAIN TAXI RANK (Origin), LENASIA STATION MAIN TAXI RANK (Destination) -GPWRDMKJBTS0607(1001FB1001HJ10053953)DEPART FROM LERATONG MAIN TAXI RANK, TURN RIGHT INTO ADCOCK ROAD, ENTER INTO IMPALA ROAD,PROCEED INTO R558, PASS GREEN VILLAGE AND PROTEA GLEN T-JUCTION, TURN LEFT INTO R559, CROSS POTCH ROAD. TURN LEFT INTO R558 TO LENZ/SYFERFONTEIN. PROCEED ON R558 LENS ROAD, CROSS OVER RAIL LINE AND TURN RIGHT INTO LENASIA DRIVE - INTO THE LENASIA STATION MAIN RANK ON THE LEFT. VARIOUS PICK-UPS AND DROP-OFFS ALONG THE ROAD TO AND FROM
- 7.1.1.8. SWANEVILLE (LUSAKA) TEMPORARY ALLOCATED TAXI RANK AT THE BEGINNING OF SAN PIPER STREET (Origin), RANDFONTEIN MAIN TAXI RANK (Destination) - GPWRDMKJBTS0608(1001HF1001G510053954)FROM SWANEVILLE MAIN TAXI RANK ROAD PASS EXT 12, ENTER GEBA STREET INTO KAGISO AVENUE, TURN LEFT INTO MAIN REEF ROAD, R41, PROCEED AND TURN RIGHT INTO M13, ALTERNATIVELY STRAIGHT THROUGHT R41 UNTIL YOU ENTER OLD MAIN REEF ROAD, ENTER AZAADVILLE, TURN LEFT INTO TAJ MAHAL, TURN RIGHT INTO AZAADVILE AVE, TURN RIGHT INTO OLD MAIN REEF ROAD, PASS PONGWENI, TURN LEFT INTO MAIN REEF R28, TURN INTO CEMETRY RD, LEFT INTO RAILWAY STREET, TURN RIGHT INTO SUTHERLAND, TURN RIGHT INTO THE STATION MAIN TAXI RANK. RETURN BACK THE SAME ROUTE.

DROP OFF IN AZAADVILLE ON FORWARD TRIP AND PICK UP ON RETURN TRIP.

7.1.1.9. SWANNEVILLE (LUSAKA) EXT 2&3 MAIN TAXI RANK (Origin), RANDFONTEIN STATION MAIN TAXI RANK (Destination) - GPWRDMKJBTS0609(1001HF1001G110053955)FORM SWANNEVILLE (LUSAKA) EXT2 & 3 MAIN TAXI RANK, TURN RIGHT INTO THIRD AVE, TURN LEFT INTO FIRST AVE, TURN LEFT INTO MAIN FEEF RD R41, PROCEED AND TURN LEFT INTO MALGHUM RD, PASS RANDFONTEIN POLICE STATION INTO SUTHERLAND AVE, TURN RIGHT INTO STATION RD INTO MAIN RANK

RETURN ROUTE: FROM THE STATION MAIN RANK TURN LEFT INTPO STATION MAIN RD, ENTER RAILWAY STREET, TURN RIGHT INTO 9TH STREET TURN LEFT INTO MAIN REEF RD R28, TURN RIGHT INTO MAIN REEF RD R41, TURN RIGHT INTO FIRST AVE, TURN RIGHT INTO THIRD AVE AND ENTER THE MAIN RANK

FROM MALGHUM RD DROP OFF ONLY ALONG THE RD ON THE FOWARD TRI, BACK TRIPS PICK-UPS ONLY AS FROM R41

7.1.1.1 SWANNEVILLE (LUSAKA) EXT 2&3 MAIN TAXI RANK (Origin), KRUGERSDORP PRETORIA STREET MAIN TAXI RANK (Destination) - GPWRDMKJBTS0610(1001HF1001GA00053956)FROM SWANNEVILLE (LUSAKA) MAIN TAXI

RANK EXT 2 & 3, TURN RIGHT INTO FIRST AVENUE, PROCEED TO THE T-JUNCTION AND TURN RIGHT INTO R41, TURN LEFT INTO M13, PROCEED TO R28 AND TURN LEFT, TURN RIGHT INTO MONUMENT STREET, TURN RIGHT INTO KRUGER STREET, TURN LEFT INTO COMMISSIONER STREET, TURN RIGHT INTO FOUNTAIN STREET AND ENTER THE KRUGERSDORP PRETORIA STREET MAIN TAXI RANK.

RETURN TRIP

FROM KRUGERSDORP PRETORIA STREET MAIN TAXI RANK, TURN LEFT INTO PRETOIA STREET, TURN RIGHT INTO PARDEKRAAL AVENUE, PROCEED TO M13, TURN RIGHT INTO MAIN REEF RD R41, TURN LEFT INTO FIRST AVE, TURN RIGHT INTO THIRD AVE LEADING TO THE SWANNEVILLE (LUSAKA) MAIN TAXI RANK EXT 2 AND 3

FORWAD PICK UP ALONG THE ROUTE TO KRUGERSDORP, ON RETURN TRIP START PICK UP FROM M13.

7.1.1.1 SWANEVILLE (LUSAKA) TEMPORARY ALLOCATED TAXI RANK AT THE BEGINNING OF SAN PIPER STREET (Origin), LERATONG HOSPITAL MAIN TAXI RANK (Destination) -GPWRDMKJBTS0611(1001HF1001FB00053957)FROM SWANEVILLE (LUSAKA) TEMPORARY ALLOCATED TAXI RANKB AT THE BEGINNING OF SAN PIPER STREET, ENTER SAN PIPER, PASS EXT 12, TURN RIGHT GEBA STREET, TURN RIGHT INTO MAIN REEF RD R41, TURN LEFT INTO ADCOCK, TURN LEFT INTO THE LERATONG HOSPITAL MAIN TAXI RANK

FROM, TURN RIGHT INTO ADCOCK, TURN RIGHT INTO MAIN REEF RD R41, TURN LEFT INTO GEBA TREET, TURN LEFT INTO SAN PIPER AND ENTER THE SWANNEVILLVE (LUSAKA) TEMPORARY ALLOCATED MAIN TAXI RANK AT THE BEGINING

LEFT ONTO SWANEVILLE ROAD VIA EXTENSION 12, TURN RIGHT INTO MAIN REEF ROAD R41, TURN LEFT INTO IMPALA ROAD RANK ON THE LEFT SIDE SAME IN RETURN.

PICK UP ON FORWARD TRIP AND RETURN TRIP ALONG THE ROUTE

 7.1.1.1 SWANNEVILLE (LUSAKA) EXT 2&3 MAIN TAXI RANK (Origin), LERATONG HOSPITAL MAIN TAXI RANK (Destination)

 GPWRDMKJBTS0612(1001HF1001FB00053958)FROM SWANNEVILLE (LUSAKA) MAIN TAXI RANK EXT 2 & 3 , TURN RIGHT INTO 3RD, TURN LEFT INTO 1ST AVE, TURN RIGHT INTO R41 MAIN REEF RD, PASS EXT12, PROCEED TO LERATONG HOSPITAL, TURN LEFT INTO ADCOCK, TURN LEFT INTO LERATONG HOSPITAL MAIN TAXI RANK

RETURN ROUTE, FROM THE LERATON HOSPITAL MAIN TAXI RANK, TURN RIGHT INTO ADCOCK, TURN RIGHT INTO MAIN REEF R41, PROCEED ALONG R41, TURN LEFT INTO 1ST, TURN RIGHT INTO 3RD AVE AND ENTER ENTER SWANNEVILLE (LUSAKA) MAIN TAXI RANK EXT 2 & 3

FORWARD AND RETURN TRIPS DROP OFFS AND PICK UPS ALONG THE ROUTE

7.1.1.1 SWANEVILLE (LUSAKA) TEMPORARY ALLOCATED TAXI RANK AT THE BEGINNING OF SAN PIPER STREET (Origin), ROODEPOORT AT LAPIES TEMPORARY TAXI RANK IN VAN WYK STREET (Destination) -GPWRDMKJBTS0613(1001HF1001HI10053959)FROM SWANNEVILLE TEMPORARY ALLOCATED TAXI RANK AT THE BEGINNING OF SAN PIPER STREET, PROCEED AND TURN RIGHT INTO GEBA STREET, PASS EXT 12 TURN RIGHT INTO MAIN REEF RD R41, PASS WITPOORTJIE INTO ROODEPOORT, TURN LEFT INTO DURBAN DEEP CROSSING INTO GUSTAV RD, TURN LEFT INTO GOUD, JOIN HADEL STREET, TURN RIGHT INTO PRESIDENT SQUARE STREET, JOIN VAN WYK, ENTER TEMPORARY RANK AT CONER VAN WYK AND GOVERNMENT STREETS,

RETURN,

FROM ROODEPOORT AT LAPIES TEMPORARY TAXI RAXI RANK IN VAN WYK STREET TURN RIGHT INTO GOV STREET, TURN RIGHT INTO MARE STREET, TURN LEFT INTO GUSTAV, TURN RIGHT INTO MAIN REEF RD R41, PROCEED ALONG R41, TURN LEFT INTO GEBA STREET, TURN LEFT INTO SAN PIPER AND ENTER SWANNEVILLE TEMPORARY ALLOCATED TAXI RANK AT THE BEGINNING OF SAN PIPER STREET

PICK UPS AND DROP OFFS ON BOTH FORWARD AND RETURN TRIPS ALONG THE ROUTE

7.1.1.1 SWANNEVILLE (LUSAKA) EXT 2&3 MAIN TAXI RANK (Origin), KRUGERSDORP (PRETORIUS STREET) TAXI RANK (Destination) - GPWRDMKJBTS0614(1001HF1000CE00053960)FROM RIETVLEI EXT 1 VIA EXT 2 & 3, TURN RIGHT INTO MAIN REEF ROAD, LEFT INTO K13 TO KRUGERSDORP, PRETORIUS STREET TAXI RANK. SAME IN RETURN

CANCELLED REFER TO ROUTE WRDM0152

7.1.1.1 TSEPISONG LOCATION EXT 1 MAIN TAXI RANK (Origin), BARAGWANATH MAIN TAXI RANK (JOHANNESBURG) (Destination) - GPWRDMKJBTS0615(1001HI1001GE00053962)FROM TSEPISONG LOCATION EXT 1 MAIN TAXI RANK, PROCEED TO EXT 2 MAIN RANK PICK UP POINT,

PROCEED INTO IMPALA ROAD RIGHT THROUGH UP TO PROTEA GLEN, TURN LEFT INTO BOULEVARD ROAD, PROCEED TO MDLALOSE ROAD, TURN RIGHT INTO NDABA STREET, TURN LEFT INTO M68, PROCEED RIGHT THROUGH UP TO BARAGWANATH HOSPTAL MAIN TAXI RANK.

RETURN USING SAME ROUTE

DURING THE TRIPS TO BARAGWANATH HOSPITAL MAIN TAXI RANK THERE IS ONLY OFFLOADING AND PICK-UPS ON RETURN TRIPS ONLY.

7.1.1.1 TSEPISONG LOCATION EXT 1 MAIN TAXI RANK (Origin), JOHANNESBURG (FRAZER STREET) TEMPORARY ALLOCATED STREET (Destination) - GPWRDMKJBTS0616(1001HI1001RY00053963)FROM TSIPISONG LOCATION EXT 1 MAIN TAXI RANK, PROCEED TO EXT 2 MAIN RANK PICK UP POINT, PROCEED AND TURN LEFT INTO TO IMPALA RD, TURN RIGHT INTO MAIN REEF RD, PROCEED PASS ROODEPOORT, PASS ROBERTSVILLE, PASS STORMHILL, PASS HIGH GATE SHOPPING CENTER, PROCEED WITH R41 PASS CRISIS, PAS FORDSBURG, PROCEDD PASS JHB CENTRAL POLICE STATION INTO MARKET STREET, TURN LEFT INTO SOUR STREET, PROCEED AND TURN RIGHT INTO BREE STREET, TURN RIGHT INTO FRAZER STREET, ENTER TEMPORARY ALLOCATED TAXI RANK.

RETURN TRIP, TURN RIGHT INTO JEPPE, TURN RIGHT INTO SAUER STREET, STRAIGHT ALONG QUEEN ELIZABERTH BRIDGE, PROCEED AND TURN LEFT INTO WOLMARANS STREET, PROCEED AND TURN RIGHT INTO MI SOUTH, TURN RIGHT INTO M2 WEST ROODEPORT, PROCEED INTO MAIN REEF ROAD. TURN LEFT INTO IMPALA AND RIGHT INTO TSEPISONG LOCATION EXT 2 PICK UP POINT AND PROCEED TO EXT 1 MAIN TAXI RANK.

ON BACKWARD TRIP PICK UP FROM HIGHGATE, FORWARD TRIP ONLY OFFLOAD FROM HIGHGATE TO JHB

7.1.1.1 TSEPISONG LOCATION EXT 1 MAIN TAXI RANK (Origin), LENASIA MAIN TAXI RANK (Destination) -GPWRDMKJBTS0617(1001HI1001HJ00053964)FROM TSEPISONG LOCATION EXT 1 MAIN TAXI RANK, PROCEED TO EXT 2 MAIN RANK PICK UP POINT, ENTER INTO IMPALA ROAD,PROCEED INTO R558, PASS GREEN VILLAGE AND PROTEA GLEN T-JUCTION, TURN LEFT INTO R559, CROSS POTCH ROAD. TURN LEFT INTO R558 TO LENZ/SYFERFONTEIN. PROCEED ON R558 LENS ROAD, CROSS OVER RAIL LINE AND TURN RIGHT INTO LENASIA DRIVE - INTO THE LENASIA STATION MAIN RANK ON THE LEFT. RETURN BACK THE SAME ROUTE

VARIOUS PICK-UPS AND DROP-OFFS ALONG THE ROAD TO AND FROM

1) AOGPGP0121571 2) JRS MARIBE 7408265310084	3) 95 MOHAPI STR, MOHLAKENG, RANDFONTEIN,
4	1759 RANDFONTEIN TAXI OWNERS ASSOCIATION
4) LGPGP0121367 Transfer of OL6)	5) 1 x 15 (Seating) Gazette Number: GPGWR275(TRP) (04 Apr 2017)

7.1.) Proposed List of Routes

7.1.1.) Minibus taxi-type service

- 7.1.1.1. RANDFONTEIN STATION MAIN TAXI RANK (Origin), RIETVLEI EXT 1 & 2 TAXI RANK (Destination) -GPWRDMRATOA1605(1001G11001G400050237)REITVLEI 1 FROM RANDFONTEIN STATION MAIN TAXI RANK, LOAD, TURN LEFT INTO RAILWAY STREET, TURN RIGHT INTO 9TH STREET, TURN LEFT INTO MAIN REEF ROAD, TURN RIGHT INTO R41 ROAD, PROCEED PASS REITVALLEI EXT 2&3, TURN RIGHT INTO SAN PIPER, PROCEED AND TURN LEFT INTO SWANNEVILL MAIN TAXI RANK, DROP OFF AND LOAD. RETURN USING THE SAME ROUTE. REITVLEI 2 FROM RANDFONTEIN STATION MAIN TAXI RANK, LOAD TURN LEFT INTO RAILWAY STREET, TURN RIGHT INTO 9TH STREET, TURN LEFT INTO MAIN REEF ROAD, TURN RIGHT INTO RAILWAY STREET, TURN RIGHT INTO 9TH STREET, TURN LEFT INTO MAIN REEF ROAD, TURN RIGHT INTO R41 ROAD, PROCEED AND TURN RIGHT INTO BASHAAD AVENUE, DROP OFF, TURN RIGHT INTO THIRD AVENUE, DROP OFF, PROCEED AND TURN LEFT INTO REITVALEI MAIN TAXI RANK, DROP OFF AND LOAD BACK THE SAME ROUTE.
- 7.1.1.2. RANDFONTEIN STATION MAIN TAXI RANK (Origin), PARK CITY MAIN TAXI RANK (Johannesburg) (Destination) -GPWRDMRATOA1604(1001G11000Z710050239)DEPARTURE FROM RANDFONTEIN STATION MAIN TAXI RANK, LOAD, TURN LEFT INTO RAILWAY STREET, PROCEED AND TURN RIGHT INTO NINETH STREET PROCEED AND TURN LEFT INTO R28 (MAIN REEF ROAD) UP TO THE ROBOTS, TURN RIGHT INTO R41, PROCEED AND PASS RIETVALLEI, PROCEED PASS LERATONG FOUR-WAY STOP, PROCEED PASS WITPOORTJIE, PROCEED PASS

ROODEPOORT, PROCEED PASS ROBERTVILLE DROP OFF, PROCEED HIGHGATE DROP OFF, PROCEED PASS CRISIS STATION DROP OFF, PROCEED PASS LANGLAAGTE STATION, PROCEED PASS FORDSBURG, DROP OFF, PROCEED INTO MARKET STREET, PROCEED PASS WEST STREET DROP OFF, PROCEED PASS SOUR STREET, PROCEED PASS TO LOVEDAY STREET DROP OFF, PROCEED TO RISSIK STREET, DROP OFF, PROCEED TO KERK STREET DROP OFF, PROCEED AND TURN RIGHT INTO DE VILILERS, TURN LEFT INTO WANDERERS MAIN TAXI RANK, DROP OFF AND LOAD.

RETURN FROM PARK CITY TAXI RANK, TURN LEFT INTO WANDERERS STREET LEFT INTO WOLMARANS, PROCEED AND JOIN SMITH STREET, PROCEED AND JOIN M2 WEST, PROCEED TO MAIN REEF ROAD IN ROODEPOORT, PROCEED TO R41 UP TO RANDFONTEIN MAIN REEF ROAD, TURN LEFT INTO R28, TURN RIGHT INTO 8TH STREET TURN LEFT INTO RAILWAY STREET, TURN RIGHT INTO RANDFONTEIN MAIN TAXI RANK.

7.1.1.3. MOHLAKENG MAIN TAXI RANK (@ Four Square shopping complex) (Origin), RANDFONTEIN STATION MAIN TAXI RANK (and Village Street Taxi Rank) (Destination) - GPWRDMRATOA1601(1001FZ1001G000050240)FROM MOHLAKENG FOUR SQUARE MAIN TAXI RANK, LOAD, TURN LEFT INTO RALERATA STREET AND PROCEED THROUGH RALERATA STREET AND TURN LEFT INTO R559, AT 4-WAY STOP TURN RIGHT INTO R28, TURN RIGHT INTO FIRST STREET, PROCEED AND TURN LEFT INTO FEDLER STREET, TURN LEFT INTO RANDFONTEIN STATION MAIN TAXI RANK, DROP OFF AND LOAD. RETURN SAME ROUTE

ALTERNATIVELY AFTER R28, PROCEED AND TURN LEFT INTO SECOND STREET, TURN RIGHT INTO VILLAGE STREET, DROP OFF AND LOAD AT VILLAGE TAXI RANK, PROCEED AND TURN LEFT INTO SUTHERLAND STREET, PROCEED AND TURN RIGHT INTO FEDLER STREET AND TURN LEFT INTO THE RANDFONTEIN STATION MAIN TAXI RANK, DROP OFF AND LOAD.

AND RETURN BACK ON THE SAME ROUTE.

7.1.1.4. MOHLAKENG MAIN TAXI RANK (@ Four Square shopping complex) (Origin), KRUGERSDORP STATION MAIN TAXI RANK (Destination) - GPWRDMRATOA1627(1001FZ1001GA10050242)FROM MOHLAKENG FOUR SQUARE MAIN TAXI RANK, LOAD, TURN LEFT INTO RALERATA STREET, PROCEED AND TURN LEFT INTO R559, PROCEED TO FOURWAY STOP, TURN RIGHT INTO R28, PROCEED AND TURN LEFT INTO FIRST STREET, PROCEED TO T-JUNCTION, TURN RIGHT INTO FEDLER STREET, PROCEED INTO RAILWAY STREET, PROCEED TO DELMAS 3-WAY STOP, TURN LEFT INTO R28, PROCEED PASS UNCLE HARRY'S ROADHOUSE, PROCEED TO DELMAS 3-WAY STOP, TURN LEFT INTO R28, PROCEED PASS UNCLE HARRY'S ROADHOUSE, PROCEED PASS ROBENSON STATION, PROCEED MILLSIDE STATION, DROP OFF AND LOAD, PROCEED PASS ROBENSON STATION, PROCEED MILLSIDE STATION, DROP OFF AND LOAD, PROCEED TO WESTRAND MINE, DROP OFF AND LOAD, TURN LEFT INTO MONUMENT STREET, PROCEED AND TURN RIGHT INTO STATION STREET, DROP OFF AND LOAD, PROCEED AND TURN LEFT INTO KRUGERSDORP STATION MAIN TAXI RANK, PROCEED AND TURN LEFT INTO MARKET STREET, PROCEED AND TURN LEFT INTO COMMISSIONER STREET, PROCEED TO ACKERMANS STORE DROP OFF, PROCEED AND TURN LEFT INTO MONUMENT STREET, PROCEED TO KRUGERSDORP STATION MAIN TAXI RANK, DROP OFF AND LOAD.

RETURN ON SAME ROUTE

- 7.1.1.5. MOHLAKENG MAIN TAXI RANK (@ Four Square shopping complex) (Origin), GREENHILLS/ RANDGATE MAIN TAXI RANK (Destination) GPWRDMRATOA1624(1001FZ1001G900050244)FROM MOHLAKENG MAIN TAXI RANK AT FOURSQUARE SHOPPING MALL, LOAD, TURN LEFT INTO RALERATA STREET, PROCEED AND EXIT MOHLAKENG TOWNSHIP, TURN LEFT INTO R559, PROCEED AND TURN LEFT INTO R28 PROCEED AND JOIN MAIN REEF ROAD, PROCEED AND PASS RANDFONTEIN TOWN, PROCEED TO CENTRAL SHOPPING COMPLEX, DROP OFF AND LOAD, PROCEED AND TURN RIGHT INTO NOORD STREET, PROCEED OVER THE BRIDGE, PASS HOMESTEAD AVENUE, PROCEED AND TURN RIGHT INTO NOORD STREET, PROCEED OVER THE BRIDGE, PASS HOMESTEAD AVENUE, PROCEED AND TURN LEFT INTO GREENHILL AVENUE, DROP OFF AND LOAD, PROCEED TO GREENHILLS MAIN TAXI RANK, DROP OFF AND LOAD, PROCEED AND TURN RIGHT INTO STEGMAN STREET, DROP OFF AND LOAD, PROCEED AND TURN LEFT INTO LAZAR STREET, PROCEED INTO 6TH STREET, TURN RIGHT INTO TUBBS STREET, PROCEED AND TURN LEFT INTO MAIN RIGHT INTO STEGMAN STREET, TURN LEFT INTO CALARAR STREET, PROCEED INTO 6TH STREET, TURN RIGHT INTO TUBBS STREET, PROCEED AND TURN RIGHT INTO STEGMAN STREET, TURN LEFT INTO RANDFONTEIN STATION MAIN TAXI RANK.
- 7.1.1.6. MOHLAKENG MAIN TAXI RANK (@ Four Square shopping complex) (Origin), RANDFONTEIN STATION MAIN TAXI RANK (VIA AUREUS INDUSTRIAL AREA) (Destination) - GPWRDMRATOA1623(1001FZ1001GB00050245)FROM MOHLAKENG MAIN TAXI RANK AT FOUR SQUARE SHOPPING MALL, LOAD, TURN LEFT INTO RALERATA STREET, PROCEED PAST MUNICIPALITY OFFICES, PROCEED EXITING MOHLAKENG LOCATION, TURN LEFT INTO R559, PROCEED AND CROSS R28 FOURWAY-STOP, PROCEED TURN LEFT INTO DODGE STREET, PROCEED TURN LEFT INTO STEYER STREET, PROCEED TO AUREUS, PROCEED TO PANELBEATERS, DROP OFF AND LOAD, PROCEED INTO FEDLER STREET, DROP OFF AND LOAD, PROCEED TURN LEFT INTO THE RANDFONTEIN STATION MAIN TAXI RANK, DROP OFF AND LOAD

ALTERNATIVELY: FROM R559; PROCEED WITH R559 PASS DODGE STREET AND TURN RIGHT INTO BUSSING STREET DROP OFF AND LOAD, PROCEED TO AUREUS, PROCEED AND TURN RIGHT INTO MERCEDES STREET, PROCEED TURN LEFT INTO FEDLER, PROCEED AND TURN LEFT INTO RANDFONTEIN MAIN TAXI RANK, DROP OFF AND LOAD.BACK THE SAME ROUTE

- 7.1.1.7. MOHLAKENG MAIN TAXI RANK (@ Four Square shopping complex) (Origin), COOKE 1,2 & 3 MINE MINI TAXI RANK (Destination) GPWRDMRATOA1622(1001FZ1001G800050248)FROM MOHLAKENG MAIN TAXI RANK AT FOURSQUARE SHOPPING MALL, LOAD, TURN RIGHT INTO RALERATA STREET, PROCEED PASS MUNICIPALITY OFFICES, PROCEED EXITING MOHLAKENG TOWNSHIP, TURN RIGHT INTO ZUURBEKOM ROAD, PROCEED PASS TOEKOMSRUS, PROCEED PASS MOHLAKENG EXTENSION SEVEN, PROCEED TURN RIGHT INTO COOKE 1 MINI TAXI RANK, DROP OFF AND LOAD, AND TURN BACK TO ZUURBEKOM ROAD, TURN RIGHT INTO ZUURBEKOM ROAD, PROCEED TURN RIGHT INTO COOKE 2 MINI TAXI RANK, DROP OFF AND LOAD, PROCEED TO COOKE 3 MINI TAXI RANK, DROP OFF AND LOAD, PROCEED TO COOKE 3 MINI TAXI RANK, DROP OFF AND LOAD, PROCEED TO COOKE 3 MINI TAXI RANK, DROP OFF AND LOAD, PROCEED TO COOKE 3 MINI TAXI RANK, DROP OFF AND LOAD, PROCEED TO COOKE 3 MINI TAXI RANK, DROP OFF AND LOAD, PROCEED TO COOKE 3 MINI TAXI RANK, DROP OFF AND LOAD, PROCEED TO COOKE 3 MINI TAXI RANK, DROP OFF AND LOAD, PROCEED TO COOKE 3 MINI TAXI RANK, DROP OFF AND LOAD, PROCEED TO COOKE 3 MINI TAXI RANK, DROP OFF AND LOAD, PROCEED TO COOKE 3 MINI TAXI RANK, DROP OFF AND LOAD.BACK SAME ROUTE.
- 7.1.1.8. MOHLAKENG MINI TAXI RANK (Origin), LERATONG HOSPITAL MAIN TAXI RANK (Destination) -GPWRDMRATOA1603(1001G31001FB10050249)FROM MOHLAKENG MINI RANK AT RALERATA STREET, LOAD, PROCEED TO RALERATA STREET, TURN LEFT INTO R559 AND AT 4-WAY STOP TURN RIGHT INTO R28, PROCEED TO MAIN REEF ROAD, TURN RIGHT INTO LISTER STREET, DROP OFF AND LOAD AT SIR ALBERT HOSPITAL, PROCEED TO BHONGWENI VILLAGE, DROP OFF AND LOAD, PROCEED AND TURN RIGHT INTO OLD MAIN REEF ROAD, PROCEED TO AZAADVILLE, DROP OFF AND LOAD, PROCEED PASS POWER STATION, DROP OFF AND LOAD AT KAGISO MALL, PROCEED, PROCEED UNTILL T-JUNCTION, TURN RIGHT INTO GEBA ROAD, PROCEED TO THE ROBOTS, DROP OFF AND LOAD, TURN LEFT INTO MAIN REEF ROAD. PROCEED AND TURN LEFT INTO ADCOCK ROAD, PROCEED AND TURN LEFT INTO LERATONG HOSPITAL MAIN TAXI RANK, DROP OFF AND LOAD. AND BACK THE SAME ROUTE

ALTERNATIVELY FROM MAIN REEF ROAD, PROCEED PASS LISTER STREET, PROCEED AND TURN RIGHT INTO OLD MAIN REEF ROAD AT UNCLE HARRY'S, PROCEED TO AZAADVILLE, DROP OFF AND LOAD, PROCEED PASS POWER STATION, DROP OFF AND LOAD AT KAGISO MALL, PROCEED, PROCEED UNTILL T-JUNCTION, TURN RIGHT INTO GEBA ROAD, PROCEED TO THE ROBOTS, DROP OFF AND LOAD, TURN LEFT INTO MAIN REEF ROAD. PROCEED AND TURN LEFT INTO ADCOCK ROAD, PROCEED AND TURN LEFT INTO LERATONG HOSPITAL MAIN TAXI RANK, DROP OFF AND LOAD. AND BACK THE SAME ROUTE

AFTER 8:30 AM: DEPARTURE COMMENSES FROM RANDFONTEIN STATION MAIN TAXI RANK AS FOLLOWS: TURN LEFT INTO RAILWAY STREET, PROCEED AND TURN LEFT INTO MAIN REEF ROAD. PROCEED AND TURN RIGHT INTO OLD MAIN REEF, PROCEED TO AZAADVILLE, DROP OFF AND LOAD, PROCEED PASS POWER STATION, DROP OFF AND LOAD AT KAGISO MALL, PROCEED, PROCEED UNTILL T-JUNCTION, TURN RIGHT INTO GEBA ROAD, PROCEED TO THE ROBOTS, DROP OFF AND LOAD, TURN LEFT INTO MAIN REEF ROAD. PROCEED AND TURN LEFT INTO ADCOCK ROAD, PROCEED AND TURN LEFT INTO LERATONG HOSPITAL MAIN TAXI RANK, DROP OFF AND LOAD AND BACK THE SAME ROUTE

- 7.1.1.9. RANDFONTEIN STATION MAIN TAXI RANK (Origin), KRUGERSDORP STATION MAIN TAXI RANK (Destination) -GPWRDMRATOA1619(1001G11001GA10050250)FROM RANDFONTEIN STATION MAIN TAXI RANK, LOAD, TURN LEFT INTO RAILWAY STREET, PROCEED TO DELMAS 3-WAY STOP, TURN LEFT INTO R28 PASS UNCLE HARRY'S ROADHOUSE, DROP OFF AND LOAD, PROCEED TO ROBENSON STATION, DROP OFF AND LOAD, PROCEED TO MILLSIDE, DROP OFF AND LOAD, PROCEED TO WESTRAND MINE, DROP OFF AND LOAD, PROCEED AND TURN LEFT INTO MONUMENT STREET, PROCEED AND TURN RIGHT INTO STATION STREET, PROCEED TO KRUGERSDORP STATION RANK, PROCEED AND TURN LEFT INTO MARKET STREET, DROP OFF, PROCEED AND TURN LEFT INTO COMMISSIONER, PROCEED TO ACKERMANS STORE, DROP OFF, PROCEED AND TURN LEFT INTO MONUMENT STREET, PROCEED TO ACKERMANS STORE, DROP OFF, PROCEED AND TURN LEFT INTO MONUMENT STREET, PROCEED TO ACKERMANS STORE, DROP OFF, PROCEED AND TURN LEFT INTO MONUMENT STREET, PROCEED TO ACKERMANS STORE, DROP OFF, PROCEED AND TURN LEFT INTO MONUMENT STREET, PROCEED AND ENTER THE KRUGERSDORP STATION MAIN TAXI RANK, DROP OFF AND LOAD. BACK THE SAME ROUTE
- 7.1.1.1 RANDFONTEIN STATION MAIN TAXI RANK (Origin), WESTGATE SHOPPING MALL MAIN TAXI RANK (Destination) -GPWRDMRATOA1602(1001G11001GC10050251)FROM RANDFONTEIN STATION MAIN TAXI RANK, LOAD, TURN LEFT INTO RAILWAY STREET, TURN LEFT INTO MAIN REEF ROAD R28 AND PROCEED UNTIL ROBOTS, PROCEED AND JOIN WINDSOR ROAD, PROCEED AND TURN RIGHT INTO MAIN REEF ROAD TO ROODEPOORT, TURN LEFT INTO WILGESPRUIT ROAD, TURN RIGHT INTO WESTGATE SHOPPING COMPLEX AND TURN RIGHT AGAIN INTO THE WESTGATE MALL MAIN TAXI RANK, DROP OFF AND LOAD.RETURN USING SAME ROUTE
- 7.1.1.1 RANDFONTEIN STATION MAIN TAXI RANK (Origin), FINSBURY TEMPORARY ALLOCATED TAXI RANK (Destination) - GPWRDMRATOA1612(1001G11001G700050253)FROM RANDFONTEIN STATION MAIN TAXI RANK, LOAD, TURN RIGHT INTO STATION STREET, PROCEED AND TURN LEFT INTO 2ND STREET, PROCEED AND TURN RIGHT

INTO FEDLER STREET, PROCEED AND TURN RIGHT INTO MERCEDES ROAD, PROCEED AND TURN RIGHT INTO R559, PROCEED UNTIL FOURWAY-STOP, TURN RIGHT KOPER STREET, TURN LEFT INTO AMATOLA STREET, DROP OFF AND LOAD, PROCEED AND TURN RIGHT INTO BLOUBERG STREET, DROP OFF AND LOAD, PROCEED AND TURN LEFT INTO HEXRIVIER, DROP OFF AND LOAD, PROCEED AND TURN RIGHT INTO DRAKENSBURG STREET, DROP OFF AND LOAD, PROCEED TO MARK STREET PASS FINSBURY TAXI RANK, DROP OFF AND LOAD, PROCEED AND TURN LEFT INTO PEACEHEAVEN TAXI RANK, DROP OFF AND LOAD, TURN RIGHT AND JOIN MARK STREET, PROCEED AND TURN RIGHT INTO STATION STREET, DROP OFF AND LOAD, PROCEED AND TURN LEFT INTO R559, PROCEED PASS HIGHWAY SPAR, DROP OFF AND LOAD, PROCEED TO VLEIKOP, DROP OFF AND LOAD, PROCEED UNTILL MARTINS FUNERAL PARLOUR. RETURN BACK THE SAME ROUTE, THROUGH FINSBURY TEMPORARY ALLOCATED TAXI RANK AND BACK TO RANDFONTEIN STATION MAIN TAXI RANK.

7.1.1.1 RANDFONTEIN STATION MAIN TAXI RANK (Origin), WESTONARIA MAIN TAXI RANK (DAVIES STREET) (Destination) - GPWRDMRATOA1618(1001G11000VO10050255)FROM RANDFONTEIN STATION MAIN TAXI RANK, LOAD, TURN RIGHT INTO STATION STREET, PROCEED AND TURN LEFT INTO SUTHERLAND STREET, PROCEED AND TURN RIGHT INTO MAIN REEF ROAD PROCEED EXITING RANDFONTEIN TOWN, PROCEED PASS MOHLAKENG, PROCEED PASS DONALDSON DAM, PROCEED PASS BEKKERSDAL ROAD, PROCEED AND TURN RIGHT INTO EDWARD STREET, DROP OFF, PROCEED TO FOURWAY STOP, DROP OFF, PROCEED PASS FOURWAY STOP, PROCEED INTO EDWARD STREET AND ENTER WESTONARIA MAIN TAXI RANK, DROP OFF AND LOAD.

RETURN ROUTE: TURN RIGHT INTO FORBES STREET, TURN LEFT INTO BOTHA STREET, TURN RIGHT INTO EDWARDS, AND PROCEED ON SAME ROUTE AS ON FORWARD TRIP FROM HERE ONWARDS.

- 7.1.1.1 RANDFONTEIN MAIN TAXI RANK (Origin), LENASIA MAIN TAXI RANK (JOHANNESBURG) (Destination) -GPWRDMRATOA1606(1001G51001FY10050256)FROM RANDFONTEIN STATION MAIN TAXI RANK, LOAD, TURN RIGHT INTO STATION STREET, TURN LEFT INTO SUTHERLAND STREET, PROCEED AND TURN RIGHT INTO R28, PROCEED AND TURN LEFT INTO R559, PROCEED AND TURN RIGHT INTO R558, PROCEED AND TURN LEFT INTO LENASIA ROAD, PROCEED AND CROSS RAILWAY LINE, PROCEED AND TURN RIGHT INTO LENASIA DRIVE, DROP OFF, PROCEED AND TURN LEFT INTO ROSE AVENUE, DROP OFF, TURN LEFT INTO LENASIA MAIN TAXI RANK. DROP OFF AND LOAD.RETURN SAME ROUTE
- 7.1.1.1 RANDFONTEIN STATION MAIN TAXI RANK (Origin), BARAGWANATH MAIN TAXI RANK (JOHANNESBURG) (Destination) - GPWRDMRATOA1620(1001G11001GE10050260)FROM RANDFONTEIN STATION MAIN TAXI RANK, LOAD, TURN RIGHT INTO STATION STREET, TURN LEFT INTO SUTHERLAND, PROCEED AND TURN RIGHT INTO R28, PROCEED AND TURN LEFT INTO R559, PROCEED AND TURN LEFT INTO ROODEPOORT ROAD, PROCEED UNTIL T-JUNCTION, TURN RIGHT INTO R558, PROCEED TO PROTEA GLEN, DROP OFF, PROCEED AND TURN LEFT INTO REDCURREN STREET, DROP OFF, PROCEED INTO NDABA ROAD, PROCEED TO T-JUNCTION, DROP OFF, TURN LEFT INTO OLD POSCHEFSTROOM ROAD, PROCEED AND TURN LEFT INTO BARAGWANATH MAIN TAXI RANK, DROP OFF AND LOAD.

RETURN BACK USING SAME ROUTE.

- 7.1.1.1 RANDFONTEIN STATION MAIN TAXI RANK (Origin), VEREENIGING MAIN TAXI RANK (Destination) -GPWRDMRATOA1611(1001G11001GD10050257)FROM RANDFONTEIN STATION MAIN TAXI RANK, LOAD, TURN RIGHT INTO STATION STREET, TURN LEFT INTO SUTHERLAND STREET, PROCEED AND TURN RIGHT INTO R28, PROCEED PASS MOHLAKENG TOWNSHIP, PROCEED PASS WESTONARIA, PROCEED PASS POORTJIE, PROCEED UNTIL T-JUNCTION, TURN RIGHT INTO GOLDEN HIGHWAY, TURN LEFT INTO MOSHOESHOE STREET IMMEDIATELY TURN RIGHT INTO ADAM ROAD, DROP OFF AND LOAD, PROCEED STRAIGHT TO SEBOKENG ZONE 14, DROP OFF AND LOAD, PROCEED TO VEREENIGING MAIN TAXI RANK ON BASE 24, DROP OFF AND LOAD.RETURN BACK WITH SAME ROUTE.
- 7.1.1.1 RANDFONTEIN STATION MAIN TAXI RANK (Origin), BRANDVLEI MINI TEMPORARY ALLOCATED TAXI RANK (Destination) GPWRDMRATOA1609(1001G11001G600050258)FROM RANDFONTEIN STATION MAIN TAXI RANK, LOAD, TURN RIGHT INTO STATION STREET, TURN LEFT INTO SUTHERLAND STREET, PROCEED TURN LEFT INTO POLLOCK STREET, PROCEED INTO 6TH STREET, PROCEED, TURN RIGHT INTO UNIE STREET IN RANDGATE, DROP OFF AND LOAD, PROCEED TURN LEFT INTO STEGMAN, PROCEED TURN RIGHT INTO BOTHA, PROCEED JOIN R41 PAST MASTER SHOPPING COMPLEX, DROP OFF AND LOAD, PROCEED PAST SUNGATE, DROP OFF AND LOAD, PROCEED UP TO FOURWAY STOP, PROCEED PASS BRADVLEI TEMPORARY ALLOCATED TAXI RANK AND TURN LEFT INTO N14, DROP OFF AND LOAD AT SUNRISE SUPERMARKERT, PROCEED WITH N14 PAST DENNY'S MUSHROOM, DROP OFF AND LOAD, RETURN LEFT TO VOLSTRUISE R41, PROCEED PAST BOTHA FARM DROP OFF AND LOAD, RETURN TO BRANVLEI TEMPORARY ALLOCATED TAXI RANK, DROP OFF AND LOAD AND BACK SAME ROUTE TO RANDFONTEIN STATION MAIN TAXI RANK

7.1.1.1 RANDFONTEIN STATION MAIN TAXI RANK (Origin), CARLETONVILLE MAIN TAXI RANK (Destination) -GPWRDMRATOA1613(1001G110000M10050259)FROM RANDFONTEIN STATION MAIN TAXI RANK, LOAD, TURN RIGHT INTO STATION STREET, TURN LEFT INTO SUTHERLAND STREET, TURN RIGHT INTO FEDLER, PROCEED AND TURN RIGHT INTO MERCEDES ROAD, PROCEED AND TURN RIGHT INTO R559, PROCEED PASS FINSBURY, PROCEED PASS HIGHWAY SPAR, PROCEED PASS VLEIKOP, PROCEED AND TURN RIGHT INTO R501, PROCEED PASS BLYBANK, PROCEED AND JOIN RAILWAY STREET, PROCEED AND TURN LEFT INTO ANNAN ROAD, PROCEED AND TURN RIGHT AT FOURWAY STOP INTO ONYX DRIVE, TURN LEFT INTO CARLTONVILLE MAIN TAXI RANK, DROP OFF AND LOAD.RETURN USING SAME ROUTE

1) AOGPGP0121571 2) JRS MARIBE 7408265310084	3) 95 MOHAPI STR, MOHLAKENG, RANDFONTEIN,
5	1759 RANDFONTEIN TAXI OWNERS ASSOCIATION
4) LGPGP01119104 Transfer of OL6)	5) 1 x 21 (Seating) Gazette Number: GPGWR275(TRP) (04 Apr 2017)

7.1.) Proposed List of Routes

- 7.1.1.) Minibus taxi-type service
- 7.1.1.1. RANDFONTEIN MAIN TAXI RANK (Origin), Mafikeng Taxi Rank (Destination) GPWRDM(RATOA) 1621 INP(1001H76000YX10193387)FROM RANDFONTEIN MAIN TAXI RANK LOAD, TURN RIGHT INTO STATION STREET, TURN LEFT INTO SUTHERLAND STREET, TURN LEFT INTO POLLOCK STREET, PROCEED STRAIGHT INTO 6TH STREET,PROCEED INTO LAZAAR STREET, PROCEED AND TURN RIGHT INTOM POTTER STTREET,PROCEED STRAIGHT INTO R41,ELANGSVLEI,PROCEED STRAIGHT UNTIL BRANDVLEI FOURWAY STOP TURN LEFT INTO N14, PROCEED UNTIL VENTERDORP FOURWAYSTOP PROCEED STRAIGHT INTO VENTERSDORP, PASS COLLIGNY, TURN LEFT INTO DE LANGE ,TURN RIGHT INTO BUITE STREET,PROCEED AN DTURN LEFT INTO N14, PROCEED STRAIGHT INTO NELSON MANDEL ADRIVE, TURN LEFT INTO AOCHASRD STREET, PROCEED STRAIGHT INTO MAFIKENG MAIN TAXI RANK.

RETURN BACK SAME ROUTE .

- 7.1.1.2. RANDFONTEIN MAIN TAXI RANK (Origin), Delareyville Taxi Rank(Delareyville) (Destination) GPWRDM(RATOA 1617 INP(1001H76000YW10193388)FROM RANDFONTEIN MAIN TAXI RANK LOAD, TURN RIGHT INTO STATION STREET, TURN LEFT INTO SUTHERLAND STREET, TURN LEFT INTO POLLOCK STREET, PROCEED STRAIGHT INTO 6TH STREET,PROCEED INTO LAZAAR STREET, PROCEED AND TURN RIGHT INTOM POTTER STTREET,PROCEED STRAIGHT INTO R41,ELANGSVLEI,PROCEED STRAIGHT UNTIL BRANDVLEI FOURWAY STOP TURN LEFT INTO N14, PROCEED UNTIL VENTERDORP FOURWAYSTOP, PROCEED STRAIGHT INTO COLLEN . TURN LEFT INTO BESIESVLEI PASS SUNNYSHOF,GENERAL STREET INTO DELAREYVLLE,PROCEED AND TURN RIGHT INTO DUTOIT STREET, TURN LEFT INTO VENTER STREET AMND TURN RIGHT INTO DELAREYVILLE TAXI RANKDROP OFF AND LOAD.
- 7.1.1.3. RANDFONTEIN MAIN TAXI RANK (Origin), Vryburg Town Rank(Vryburg) (Destination) GPWRDM(RATOA)1616 INP(1001H76000Z510193383)FROM RANDFONTEIN MAIN TAXI RANK LOAD, TURN RIGHT INTO STATION STREET, TURN LEFT INTO SUTHERLAND STREET, TURN LEFT INTO POLLOCK STREET, PROCEED STRAIGHT INTO 6TH STREET,PROCEED INTO LAZAAR STREET, PROCEED AND TURN RIGHT INTOM POTTER STTREET,PROCEED STRAIGHT INTO R41,ELANGSVLEI,PROCEED STRAIGHT UNTIL BRANDVLEI FOURWAY STOP TURN LEFT INTO N14, PROCEED UNTIL VENTERDORP FOURWAYSTOP, PROCEED STRAIGHT INTO COLLEN . TURN LEFT INTO BESIESVLEI PASS SUNNYSHOF,GENERAL STREET INTO DELAREYVLLE,PROCEED AND TURN RIGHT INTO N14,PROCED AND TURN RIGHT INTO MARKET STREE, TURN LEFT INTO MOLOPO STREET, TURN RIGHT INTO VRYBURG MAIN TAXI RANK DROP OFF AND LOAD. RETURN BACK SAME ROUTE.
- 7.1.1.4. RANDFONTEIN MAIN TAXI RANK (Origin), Taung Taxi Rank (Destination) GPWRDM(RATOA)1615 INP(1001H76000RK10193384)FROM RANDFONTEIN MAIN TAXI RANK LOAD, TURN RIGHT INTO STATION STREET, PROCEED AND TURN LEFT INTO SECOND STREET, TURN RIGHT INTO FEDLER STREET, TURN RIGHT INTO MERCEDES ROAD, PROCEED AND TURN RIGHT INTO R559,PROCEED AND PASS FINSBURY, PROCEED STRAIGHT AND PASS VLEIKOP,PROCEED STRAIGHT AND PASS CARLETONVILLE,PASS WELFONTEIN,PROCEED STRAIGHT INTO R501, PROCEED AN DPASS BOSKOP,PROCEED AINTO KERK STREET,TURN RIGHT INTO VANDERT WALT STREET, TURN LEFT INTO KRUGER STRREET ,TURN RIGHT INTO POTGIETER STREET, PROCEED INTO N12,PROCEED AND PASS STLLFONTEIN,PROCEED INTO JOE SLOVO, PROCEED STRAIGHT INTO R29 INTO WOLMARANSTAD,PROCEED AINOT BARDEN STREET, PROCEED AND TURN RIGHT INTO KRUGER STREET PROCEED INTO A504,TO SCHWEIZERENEK,PPROCEES AND ENTER INTO SSCHWEIZER STREET,TIURN LEFT INTO OLIVIE3R STREET,PROCEED AND TURN RIGHT INTO R506 TO CHRISTIA,PROCEED STRAIGHT AND TUTRN RIGHT INTO MATSHENG ROAD R 372,PROCFEED AND PASS MATSHING, PASS MANTHE,TAUNG COMMUNITY HALL PROCEED STRAIGHT INTO TAUNG MAIN TAXI RANK DROP OFF AND LOAD.

RETURN BACK SAME ROUTE.

- 7.1.1.5. RANDFONTEIN MAIN TAXI RANK (Origin), Rustenburg Taxi Rank(Rustenburg) (Destination) GPWRDM(RATOA)1614 INP(1001H76000YJ10193385)FROM RANDFONTEIN MAIN TAXI RANK LOAD, TURN RIGHT INTO STATION STREET, TURN LEFT INTO SUTHERLAND STREET, TURN LEFT INTO POLLOCK STREET, PROCEED STRAIGHT INTO 6TH STREET,PROCEED INTO LAZAAR STREET, PROCEED AND TURN RIGHT INTO POTTER STREET,PROCEED STRAIGHT INTO R41,ELANGSVLEI,PROCEED STRAIGHT UNTIL BRANDVLEI FOURWAY STOP,PROCEED STRAIGHT AND PASS GOLDEN HARVEST,PROCEED AND TURN LEFT TO R24, PROCEED TO TARLTON, PASS MAGALIESBURG VIA MANHARRAND, PROCEED ON R24, TURN LEFT INTO VAN STADEN STREET, PROCEED AND TURN RIGHT INTO PLEIN STREET, PROCEED AND TURN LEFT INTO TO RUSTENBURG MAIN TAXI RANK, DROP OFF AND LOAD AND RETURN BACK SAME ROUTE.
- 7.1.1.6. RANDFONTEIN MAIN TAXI RANK (Origin), Klerksdorp Taxi Rank(Klerksdorp) (Destination) GPWRDM(RATOA)1607 INP(1001H76000XZ10193386)FROM RANDFONTEIN MAIN TAXI RANK LOAD, TURN RIGHT INTO STATION STREET , PROCEED AND TURN LEFT INTO SECOND STREET, TURN RIGHT INTO FEDLER STREET, TURN RIGHT INTO MERCEDES ROAD, PROCEED AND TURN RIGHT INTO R559,PROCEED AND PASS FINSBURY, PROCEED STRAIGHT AND PASS VLEIKOP,PROCEED STRAIGHT AND PASS CARLETONVILLE,PASS WELFONTEIN,PROCEED STRAIGHT INTO R501, PROCEED AND PASS BOSKOP,PROCEED INTO KERK STREET,TURN RIGHT INTO VANDER WALT STREET, TURN LEFT INTO KRUGER STRREET ,TURN RIGHT INTO POTGIETER STREET, PROCEED INTO N12,PROCEED AND PASS STLLFONTEIN,PROCEED INTO JOE SLOVO,TURN LEFT INTO DESMOND TUTU DRIVE,AND TURN LEFT INTO KLERKSFORP MAIN TAXI RANK.

RETURN BACK SAME ROUTE.

1) AOGPGP0121571 2) JRS MARIBE 7408265310084
63) 95 MOHAPI STR, MOHLAKENG, RANDFONTEIN,
1759 RANDFONTEIN TAXI OWNERS ASSOCIATION4) LGPGP0121370Transfer of OL5) 1 x 15 (Seating)6)Gazette Number:GPGWR275(TRP) (04 Apr 2017)

7.1.) Proposed List of Routes

- 7.1.1.) Minibus taxi-type service
- 7.1.1.1. RANDFONTEIN STATION MAIN TAXI RANK (Origin), PARK CITY MAIN TAXI RANK (Johannesburg) (Destination) -GPWRDMRATOA1604(1001G11000Z710050239)DEPARTURE FROM RANDFONTEIN STATION MAIN TAXI RANK, LOAD, TURN LEFT INTO RAILWAY STREET, PROCEED AND TURN RIGHT INTO NINETH STREET PROCEED AND TURN LEFT INTO R28 (MAIN REEF ROAD) UP TO THE ROBOTS, TURN RIGHT INTO R41, PROCEED AND PASS RIETVALLEI, PROCEED PASS LERATONG FOUR-WAY STOP, PROCEED PASS WITPOORTJIE, PROCEED PASS ROODEPOORT, PROCEED PASS ROBERTVILLE DROP OFF, PROCEED HIGHGATE DROP OFF, PROCEED PASS CRISIS STATION DROP OFF, PROCEED PASS LANGLAAGTE STATION, PROCEED PASS FORDSBURG, DROP OFF, PROCEED INTO MARKET STREET, PROCEED PASS WEST STREET DROP OFF, PROCEED PASS SOUR STREET, PROCEED PASS TO LOVEDAY STREET DROP OFF, PROCEED TO RISSIK STREET, DROP OFF, PROCEED TO KERK STREET DROP OFF, PROCEED AND TURN RIGHT INTO DE VILILERS, TURN LEFT INTO WANDERERS MAIN TAXI RANK, DROP OFF AND LOAD.

RETURN FROM PARK CITY TAXI RANK, TURN LEFT INTO WANDERERS STREET LEFT INTO WOLMARANS, PROCEED AND JOIN SMITH STREET, PROCEED AND JOIN M2 WEST, PROCEED TO MAIN REEF ROAD IN ROODEPOORT, PROCEED TO R41 UP TO RANDFONTEIN MAIN REEF ROAD, TURN LEFT INTO R28, TURN RIGHT INTO 8TH STREET TURN LEFT INTO RAILWAY STREET, TURN RIGHT INTO RANDFONTEIN MAIN TAXI RANK.

7.1.1.2. MOHLAKENG MAIN TAXI RANK (@ Four Square shopping complex) (Origin), RANDFONTEIN STATION MAIN TAXI RANK (and Village Street Taxi Rank) (Destination) - GPWRDMRATOA1601(1001FZ1001G000050240)FROM MOHLAKENG FOUR SQUARE MAIN TAXI RANK, LOAD, TURN LEFT INTO RALERATA STREET AND PROCEED THROUGH RALERATA STREET AND TURN LEFT INTO R559, AT 4-WAY STOP TURN RIGHT INTO R28, TURN RIGHT INTO FIRST STREET, PROCEED AND TURN LEFT INTO FEDLER STREET, TURN LEFT INTO RANDFONTEIN STATION MAIN TAXI RANK, DROP OFF AND LOAD. RETURN SAME ROUTE

ALTERNATIVELY AFTER R28, PROCEED AND TURN LEFT INTO SECOND STREET, TURN RIGHT INTO VILLAGE STREET, DROP OFF AND LOAD AT VILLAGE TAXI RANK, PROCEED AND TURN LEFT INTO SUTHERLAND STREET, PROCEED AND TURN RIGHT INTO FEDLER STREET AND TURN LEFT INTO THE RANDFONTEIN STATION MAIN TAXI RANK, DROP OFF AND LOAD.

AND RETURN BACK ON THE SAME ROUTE.

- 7.1.1.3. RANDFONTEIN STATION MAIN TAXI RANK (Origin), RIETVLEI EXT 1 & 2 TAXI RANK (Destination) -GPWRDMRATOA1605(1001G11001G400050237)REITVLEI 1 FROM RANDFONTEIN STATION MAIN TAXI RANK, LOAD, TURN LEFT INTO RAILWAY STREET, TURN RIGHT INTO 9TH STREET, TURN LEFT INTO MAIN REEF ROAD, TURN RIGHT INTO R41 ROAD, PROCEED PASS REITVALLEI EXT 2&3, TURN RIGHT INTO SAN PIPER, PROCEED AND TURN LEFT INTO SWANNEVILL MAIN TAXI RANK, DROP OFF AND LOAD. RETURN USING THE SAME ROUTE. REITVLEI 2 FROM RANDFONTEIN STATION MAIN TAXI RANK, LOAD TURN LEFT INTO RAILWAY STREET, TURN RIGHT INTO 9TH STREET, TURN LEFT INTO MAIN REEF ROAD, TURN RIGHT INTO RAILWAY STREET, TURN RIGHT INTO 9TH STREET, TURN LEFT INTO MAIN REEF ROAD, TURN RIGHT INTO R41 ROAD, PROCEED AND TURN RIGHT INTO BASHAAD AVENUE, DROP OFF, TURN RIGHT INTO THIRD AVENUE, DROP OFF, PROCEED AND TURN LEFT INTO REITVALEI MAIN TAXI RANK, DROP OFF AND LOAD
- 7.1.1.4. MOHLAKENG MAIN TAXI RANK (@ Four Square shopping complex) (Origin), KRUGERSDORP STATION MAIN TAXI RANK (Destination) - GPWRDMRATOA1627(1001FZ1001GA10050242)FROM MOHLAKENG FOUR SQUARE MAIN TAXI RANK, LOAD, TURN LEFT INTO RALERATA STREET, PROCEED AND TURN LEFT INTO R559, PROCEED TO FOURWAY STOP, TURN RIGHT INTO R28, PROCEED AND TURN LEFT INTO FIRST STREET, PROCEED TO T-JUNCTION, TURN RIGHT INTO FEDLER STREET, PROCEED INTO RAILWAY STREET, PROCEED TO DELMAS 3-WAY STOP, TURN LEFT INTO R28, PROCEED PASS UNCLE HARRY'S ROADHOUSE, PROCEED PASS ROBENSON STATION, PROCEED MILLSIDE STATION, DROP OFF AND LOAD, PROCEED TO WESTRAND MINE, DROP OFF AND LOAD, TURN LEFT INTO MONUMENT STREET, PROCEED AND TURN RIGHT INTO STATION STREET, DROP OFF AND LOAD, PROCEED AND TURN LEFT INTO KUGGERSDORP STATION MAIN TAXI RANK, PROCEED AND TURN LEFT INTO MARKET STREET, PROCEED AND TURN LEFT INTO COMMISSIONER STREET, PROCEED TO ACKERMANS STORE DROP OFF, PROCEED AND TURN LEFT INTO MONUMENT STREET, PROCEED TO ACKERMANS STORE DROP OFF, PROCEED AND TURN LEFT INTO MONUMENT STREET, PROCEED TO KRUGERSDORP STATION MAIN TAXI RANK, DROP OFF AND LOAD.

RETURN ON SAME ROUTE

BACK THE SAME ROUTE.

- 7.1.1.5. MOHLAKENG MAIN TAXI RANK (@ Four Square shopping complex) (Origin), GREENHILLS/ RANDGATE MAIN TAXI RANK (Destination) GPWRDMRATOA1624(1001FZ1001G900050244)FROM MOHLAKENG MAIN TAXI RANK AT FOURSQUARE SHOPPING MALL, LOAD, TURN LEFT INTO RALERATA STREET, PROCEED AND EXIT MOHLAKENG TOWNSHIP, TURN LEFT INTO R559, PROCEED AND TURN LEFT INTO R28 PROCEED AND JOIN MAIN REEF ROAD, PROCEED AND PASS RANDFONTEIN TOWN, PROCEED TO CENTRAL SHOPPING COMPLEX, DROP OFF AND LOAD, PROCEED AND TURN RIGHT INTO NOORD STREET, PROCEED OVER THE BRIDGE, PASS HOMESTEAD AVENUE, PROCEED AND TURN LEFT INTO GREENHILL AVENUE, DROP OFF AND LOAD, PROCEED AND TURN LEFT INTO GREENHILL AVENUE, DROP OFF AND LOAD, PROCEED AND TURN RIGHT INTO NOORD STREET, PROCEED AND TURN RIGHT INTO STEGMAN STREET, DROP OFF AND LOAD, PROCEED AND TURN LEFT INTO GREENHILL STREET, PROCEED TO RANGRATE SPAR, DROP OFF AND LOAD, TURN LEFT INTO LAZARA STREET, PROCEED INTO 6TH STREET, TURN RIGHT INTO TUBBS STREET, PROCEED AND TURN RIGHT INTO SUTHERLAND, PROCEED AND TURN RIGHT INTO RANDFONTEIN STATION MAIN TAXI RANK.
- 7.1.1.6. MOHLAKENG MAIN TAXI RANK (@ Four Square shopping complex) (Origin), RANDFONTEIN STATION MAIN TAXI RANK (VIA AUREUS INDUSTRIAL AREA) (Destination) - GPWRDMRATOA1623(1001FZ1001GB00050245)FROM MOHLAKENG MAIN TAXI RANK AT FOUR SQUARE SHOPPING MALL, LOAD, TURN LEFT INTO RALERATA STREET, PROCEED PAST MUNICIPALITY OFFICES, PROCEED EXITING MOHLAKENG LOCATION, TURN LEFT INTO R559, PROCEED AND CROSS R28 FOURWAY-STOP, PROCEED TURN LEFT INTO DODGE STREET, PROCEED TURN LEFT INTO STEYER STREET, PROCEED TO AUREUS, PROCEED TO PANELBEATERS, DROP OFF AND LOAD, PROCEED INTO FEDLER STREET, DROP OFF AND LOAD, PROCEED TURN LEFT INTO THE RANDFONTEIN STATION MAIN TAXI RANK, DROP OFF AND LOAD

ALTERNATIVELY: FROM R559; PROCEED WITH R559 PASS DODGE STREET AND TURN RIGHT INTO BUSSING STREET DROP OFF AND LOAD, PROCEED TO AUREUS, PROCEED AND TURN RIGHT INTO MERCEDES STREET, PROCEED TURN LEFT INTO FEDLER, PROCEED AND TURN LEFT INTO RANDFONTEIN MAIN TAXI RANK, DROP OFF AND LOAD.BACK THE SAME ROUTE

7.1.1.7. MOHLAKENG MAIN TAXI RANK (@ Four Square shopping complex) (Origin), COOKE 1,2 & 3 MINE MINI TAXI RANK (Destination) - GPWRDMRATOA1622(1001FZ1001G800050248)FROM MOHLAKENG MAIN TAXI RANK AT FOURSQUARE SHOPPING MALL, LOAD, TURN RIGHT INTO RALERATA STREET, PROCEED PASS MUNICIPALITY OFFICES, PROCEED EXITING MOHLAKENG TOWNSHIP, TURN RIGHT INTO ZUURBEKOM ROAD, PROCEED PASS TOEKOMSRUS, PROCEED PASS MOHLAKENG EXTENSION SEVEN, PROCEED TURN RIGHT INTO COOKE 1 MINI TAXI RANK, DROP OFF AND LOAD, AND TURN BACK TO ZUURBEKOM ROAD, TURN RIGHT INTO ZUURBEKOM ROAD, PROCEED TURN RIGHT INTO R28 (WESTONARIA ROAD), PROCEED AND TURN LEFT INTO COOKE 2 MINI TAXI RANK, DROP OFF AND LOAD, PROCEED TO COOKE 3 MINI TAXI RANK, DROP OFF AND LOAD.BACK SAME ROUTE.

7.1.1.8. MOHLAKENG MINI TAXI RANK (Origin), LERATONG HOSPITAL MAIN TAXI RANK (Destination) -GPWRDMRATOA1603(1001G31001FB10050249)FROM MOHLAKENG MINI RANK AT RALERATA STREET, LOAD, PROCEED TO RALERATA STREET, TURN LEFT INTO R559 AND AT 4-WAY STOP TURN RIGHT INTO R28, PROCEED TO MAIN REEF ROAD, TURN RIGHT INTO LISTER STREET, DROP OFF AND LOAD AT SIR ALBERT HOSPITAL, PROCEED TO BHONGWENI VILLAGE, DROP OFF AND LOAD, PROCEED AND TURN RIGHT INTO OLD MAIN REEF ROAD, PROCEED TO AZAADVILLE, DROP OFF AND LOAD, PROCEED PASS POWER STATION, DROP OFF AND LOAD AT KAGISO MALL, PROCEED, PROCEED UNTILL T-JUNCTION, TURN RIGHT INTO GEBA ROAD, PROCEED TO THE ROBOTS, DROP OFF AND LOAD, TURN LEFT INTO MAIN REEF ROAD. PROCEED AND TURN LEFT INTO ADCOCK ROAD, PROCEED AND TURN LEFT INTO LERATONG HOSPITAL MAIN TAXI RANK, DROP OFF AND LOAD. AND BACK THE SAME ROUTE

ALTERNATIVELY FROM MAIN REEF ROAD, PROCEED PASS LISTER STREET, PROCEED AND TURN RIGHT INTO OLD MAIN REEF ROAD AT UNCLE HARRY'S, PROCEED TO AZAADVILLE, DROP OFF AND LOAD, PROCEED PASS POWER STATION, DROP OFF AND LOAD AT KAGISO MALL, PROCEED, PROCEED UNTILL T-JUNCTION, TURN RIGHT INTO GEBA ROAD, PROCEED TO THE ROBOTS, DROP OFF AND LOAD, TURN LEFT INTO MAIN REEF ROAD. PROCEED AND TURN LEFT INTO ADCOCK ROAD, PROCEED AND TURN LEFT INTO LERATONG HOSPITAL MAIN TAXI RANK, DROP OFF AND LOAD. AND BACK THE SAME ROUTE

AFTER 8:30 AM: DEPARTURE COMMENSES FROM RANDFONTEIN STATION MAIN TAXI RANK AS FOLLOWS: TURN LEFT INTO RAILWAY STREET, PROCEED AND TURN LEFT INTO MAIN REEF ROAD. PROCEED AND TURN RIGHT INTO OLD MAIN REEF, PROCEED TO AZAADVILLE, DROP OFF AND LOAD, PROCEED PASS POWER STATION, DROP OFF AND LOAD AT KAGISO MALL, PROCEED, PROCEED UNTILL T-JUNCTION, TURN RIGHT INTO GEBA ROAD, PROCEED TO THE ROBOTS, DROP OFF AND LOAD, TURN LEFT INTO MAIN REEF ROAD. PROCEED AND TURN LEFT INTO ADCOCK ROAD, PROCEED AND TURN LEFT INTO LERATONG HOSPITAL MAIN TAXI RANK, DROP OFF AND LOAD AND BACK THE SAME ROUTE

- 7.1.1.9. RANDFONTEIN STATION MAIN TAXI RANK (Origin), KRUGERSDORP STATION MAIN TAXI RANK (Destination) -GPWRDMRATOA1619(1001G11001GA10050250)FROM RANDFONTEIN STATION MAIN TAXI RANK, LOAD, TURN LEFT INTO RAILWAY STREET, PROCEED TO DELMAS 3-WAY STOP, TURN LEFT INTO R28 PASS UNCLE HARRY'S ROADHOUSE, DROP OFF AND LOAD, PROCEED TO ROBENSON STATION, DROP OFF AND LOAD, PROCEED TO MILLSIDE, DROP OFF AND LOAD, PROCEED TO WESTRAND MINE, DROP OFF AND LOAD, PROCEED AND TURN LEFT INTO MONUMENT STREET, PROCEED AND TURN RIGHT INTO STATION STREET, PROCEED TO KRUGERSDORP STATION RANK, PROCEED AND TURN LEFT INTO MARKET STREET, DROP OFF, PROCEED AND TURN LEFT INTO COMMISSIONER, PROCEED TO ACKERMANS STORE, DROP OFF, PROCEED AND TURN LEFT INTO MONUMENT STREET, PROCEED TO ACKERMANS STORE, DROP OFF, PROCEED AND TURN LEFT INTO MONUMENT STREET, PROCEED TO ACKERMANS STORE, DROP OFF, PROCEED AND TURN LEFT INTO MONUMENT STREET, PROCEED AND ENTER THE KRUGERSDORP STATION MAIN TAXI RANK, DROP OFF AND LOAD. BACK THE SAME ROUTE
- 7.1.1.1 RANDFONTEIN STATION MAIN TAXI RANK (Origin), WESTGATE SHOPPING MALL MAIN TAXI RANK (Destination) -GPWRDMRATOA1602(1001G11001GC10050251)FROM RANDFONTEIN STATION MAIN TAXI RANK, LOAD, TURN LEFT INTO RAILWAY STREET, TURN LEFT INTO MAIN REEF ROAD R28 AND PROCEED UNTIL ROBOTS, PROCEED AND JOIN WINDSOR ROAD, PROCEED AND TURN RIGHT INTO MAIN REEF ROAD TO ROODEPOORT, TURN LEFT INTO WILGESPRUIT ROAD, TURN RIGHT INTO WESTGATE SHOPPING COMPLEX AND TURN RIGHT AGAIN INTO THE WESTGATE MALL MAIN TAXI RANK, DROP OFF AND LOAD.RETURN USING SAME ROUTE
- 7.1.1.1 RANDFONTEIN STATION MAIN TAXI RANK (Origin), FINSBURY TEMPORARY ALLOCATED TAXI RANK (Destination) GPWRDMRATOA1612(1001G11001G700050253)FROM RANDFONTEIN STATION MAIN TAXI RANK, LOAD, TURN RIGHT INTO STATION STREET, PROCEED AND TURN LEFT INTO 2ND STREET, PROCEED AND TURN RIGHT INTO FEDLER STREET, PROCEED AND TURN RIGHT INTO MERCEDES ROAD, PROCEED AND TURN RIGHT INTO R559, PROCEED UNTIL FOURWAY-STOP, TURN RIGHT KOPER STREET, TURN LEFT INTO AMATOLA STREET, DROP OFF AND LOAD, PROCEED AND TURN RIGHT INTO BLOUBERG STREET, DROP OFF AND LOAD, PROCEED AND TURN RIGHT INTO BLOUBERG STREET, DROP OFF AND LOAD, PROCEED AND TURN RIGHT INTO BLOUBERG STREET, DROP OFF AND LOAD, PROCEED AND TURN LEFT INTO HEXRIVIER, DROP OFF AND LOAD, PROCEED AND TURN RIGHT INTO DRAKENSBURG STREET, DROP OFF AND LOAD, PROCEED TO MARK STREET PASS FINSBURY TAXI RANK, DROP OFF AND LOAD, PROCEED AND TURN LEFT INTO PEACEHEAVEN TAXI RANK, DROP OFF AND LOAD, PROCEED AND TURN RIGHT INTO STATION STREET, DROP OFF AND LOAD, TURN RIGHT AND JOIN MARK STREET, PROCEED AND TURN RIGHT INTO STATION STREET, DROP OFF AND LOAD, PROCEED AND TURN RIGHT INTO STATION STREET, DROP OFF AND LOAD, PROCEED AND TURN RIGHT INTO STATION STREET, DROP OFF AND LOAD, PROCEED TO WERK, DROP OFF AND LOAD, PROCEED AND TURN RIGHT INTO STATION STREET, DROP OFF AND LOAD, PROCEED AND TURN RIGHT INTO STATION STREET, DROP OFF AND LOAD, PROCEED TO VLEIKOP, DROP OFF AND LOAD, PROCEED PASS HIGHWAY SPAR, DROP OFF AND LOAD, PROCEED TO VLEIKOP, DROP OFF AND LOAD, PROCEED UNTILL MARTINS FUNERAL PARLOUR. RETURN BACK THE SAME ROUTE, THROUGH FINSBURY TEMPORARY ALLOCATED TAXI RANK AND BACK TO RANDFONTEIN STATION MAIN TAXI RANK.

7.1.1.1 RANDFONTEIN STATION MAIN TAXI RANK (Origin), WESTONARIA MAIN TAXI RANK (DAVIES STREET) (Destination) - GPWRDMRATOA1618(1001G11000VO10050255)FROM RANDFONTEIN STATION MAIN TAXI RANK, LOAD, TURN RIGHT INTO STATION STREET, PROCEED AND TURN LEFT INTO SUTHERLAND STREET, PROCEED AND TURN RIGHT INTO MAIN REEF ROAD PROCEED EXITING RANDFONTEIN TOWN, PROCEED PASS MOHLAKENG, PROCEED PASS DONALDSON DAM, PROCEED PASS BEKKERSDAL ROAD, PROCEED AND TURN RIGHT INTO EDWARD STREET, DROP OFF, PROCEED TO FOURWAY STOP, DROP OFF, PROCEED PASS FOURWAY STOP, PROCEED INTO EDWARD STREET AND ENTER WESTONARIA MAIN TAXI RANK, DROP OFF AND LOAD.

RETURN ROUTE: TURN RIGHT INTO FORBES STREET, TURN LEFT INTO BOTHA STREET, TURN RIGHT INTO EDWARDS, AND PROCEED ON SAME ROUTE AS ON FORWARD TRIP FROM HERE ONWARDS.

- 7.1.1.1 RANDFONTEIN MAIN TAXI RANK (Origin), LENASIA MAIN TAXI RANK (JOHANNESBURG) (Destination) -GPWRDMRATOA1606(1001G51001FY10050256)FROM RANDFONTEIN STATION MAIN TAXI RANK, LOAD, TURN RIGHT INTO STATION STREET, TURN LEFT INTO SUTHERLAND STREET, PROCEED AND TURN RIGHT INTO R28, PROCEED AND TURN LEFT INTO R559, PROCEED AND TURN RIGHT INTO R558, PROCEED AND TURN LEFT INTO LENASIA ROAD, PROCEED AND CROSS RAILWAY LINE, PROCEED AND TURN RIGHT INTO LENASIA DRIVE, DROP OFF, PROCEED AND TURN LEFT INTO ROSE AVENUE, DROP OFF, TURN LEFT INTO LENASIA MAIN TAXI RANK. DROP OFF AND LOAD.RETURN SAME ROUTE
- 7.1.1.1 RANDFONTEIN STATION MAIN TAXI RANK (Origin), VEREENIGING MAIN TAXI RANK (Destination) -GPWRDMRATOA1611(1001G11001GD10050257)FROM RANDFONTEIN STATION MAIN TAXI RANK, LOAD, TURN RIGHT INTO STATION STREET, TURN LEFT INTO SUTHERLAND STREET, PROCEED AND TURN RIGHT INTO R28, PROCEED PASS MOHLAKENG TOWNSHIP, PROCEED PASS WESTONARIA, PROCEED PASS POORTJIE, PROCEED UNTIL T-JUNCTION, TURN RIGHT INTO GOLDEN HIGHWAY, TURN LEFT INTO MOSHOESHOE STREET IMMEDIATELY TURN RIGHT INTO ADAM ROAD, DROP OFF AND LOAD, PROCEED STRAIGHT TO SEBOKENG ZONE 14, DROP OFF AND LOAD, PROCEED TO VEREENIGING MAIN TAXI RANK ON BASE 24, DROP OFF AND LOAD.RETURN BACK WITH SAME ROUTE.
- 7.1.1.1 RANDFONTEIN STATION MAIN TAXI RANK (Origin), BRANDVLEI MINI TEMPORARY ALLOCATED TAXI RANK (Destination) GPWRDMRATOA1609(1001G11001G600050258)FROM RANDFONTEIN STATION MAIN TAXI RANK, LOAD, TURN RIGHT INTO STATION STREET, TURN LEFT INTO SUTHERLAND STREET, PROCEED TURN LEFT INTO POLLOCK STREET, PROCEED INTO 6TH STREET, PROCEED, TURN RIGHT INTO UNIE STREET IN RANDGATE, DROP OFF AND LOAD, PROCEED TURN LEFT INTO STEGMAN, PROCEED TURN RIGHT INTO BOTHA, PROCEED JOIN R41 PAST MASTER SHOPPING COMPLEX, DROP OFF AND LOAD, PROCEED PAST SUNGATE, DROP OFF AND LOAD, PROCEED UP TO FOURWAY STOP, PROCEED PASS BRADVLEI TEMPORARY ALLOCATED TAXI RANK AND TURN LEFT INTO N14, DROP OFF AND LOAD AT SUNRISE SUPERMARKERT, PROCEED WITH N14 PAST DENNY'S MUSHROOM, DROP OFF AND LOAD, RETURN TO BRANVLEI TEMPORARY ALLOCATED TAXI RANK, DROP OFF AND LOAD AND BACK SAME ROUTE TO RANDFONTEIN STATION MAIN TAXI RANK
- 7.1.1.1 RANDFONTEIN STATION MAIN TAXI RANK (Origin), CARLETONVILLE MAIN TAXI RANK (Destination) -GPWRDMRATOA1613(1001G110000M10050259)FROM RANDFONTEIN STATION MAIN TAXI RANK, LOAD, TURN RIGHT INTO STATION STREET, TURN LEFT INTO SUTHERLAND STREET, TURN RIGHT INTO FEDLER, PROCEED AND TURN RIGHT INTO MERCEDES ROAD, PROCEED AND TURN RIGHT INTO R559, PROCEED PASS FINSBURY, PROCEED PASS HIGHWAY SPAR, PROCEED PASS VLEIKOP, PROCEED AND TURN RIGHT INTO R501, PROCEED PASS BLYBANK, PROCEED AND JOIN RAILWAY STREET, PROCEED AND TURN LEFT INTO ANNAN ROAD, PROCEED AND TURN RIGHT AT FOURWAY STOP INTO ONYX DRIVE, TURN LEFT INTO CARLTONVILLE MAIN TAXI RANK, DROP OFF AND LOAD.RETURN USING SAME ROUTE
- 7.1.1.1 RANDFONTEIN STATION MAIN TAXI RANK (Origin), BARAGWANATH MAIN TAXI RANK (JOHANNESBURG) (Destination) - GPWRDMRATOA1620(1001G11001GE10050260)FROM RANDFONTEIN STATION MAIN TAXI RANK, LOAD, TURN RIGHT INTO STATION STREET, TURN LEFT INTO SUTHERLAND, PROCEED AND TURN RIGHT INTO R28, PROCEED AND TURN LEFT INTO R559, PROCEED AND TURN LEFT INTO ROODEPOORT ROAD, PROCEED UNTIL T-JUNCTION, TURN RIGHT INTO R558, PROCEED TO PROTEA GLEN, DROP OFF, PROCEED AND TURN LEFT INTO REDCURREN STREET, DROP OFF, PROCEED INTO NDABA ROAD, PROCEED TO T-JUNCTION, DROP OFF, TURN LEFT INTO OLD POSCHEFSTROOM ROAD, PROCEED AND TURN LEFT INTO BARAGWANATH MAIN TAXI RANK, DROP OFF AND LOAD.

RETURN BACK USING SAME ROUTE.

- 1) AOGPGP0121576 2) PP MATHEBULA 5601065445082
03) 834 RALERATA STREET, MOHLAKENG EXT 2,
RANDFONTEIN, 1760 RANDFONTEIN TAXI OWNERS
ASSOCIATION4) LGPGP0166505Transfer of OL5) 1 x 13 (Seating)
Gazette Number:6)GPGWR275(TRP) (04 Apr 2017)
- 7.1.) Proposed List of Routes

7.1.1.) Minibus taxi-type service

7.1.1.1. RANDFONTEIN STATION MAIN TAXI RANK (Origin), BARAGWANATH MAIN TAXI RANK (JOHANNESBURG) (Destination) - GPWRDMRATOA1620(1001G11001GE10050260)FROM RANDFONTEIN STATION MAIN TAXI RANK, LOAD, TURN RIGHT INTO STATION STREET, TURN LEFT INTO SUTHERLAND, PROCEED AND TURN RIGHT INTO R28, PROCEED AND TURN LEFT INTO R559, PROCEED AND TURN LEFT INTO ROODEPOORT ROAD, PROCEED UNTIL T-JUNCTION, TURN RIGHT INTO R558, PROCEED TO PROTEA GLEN, DROP OFF, PROCEED AND TURN LEFT INTO REDCURREN STREET, DROP OFF, PROCEED INTO NDABA ROAD, PROCEED TO T-JUNCTION, DROP OFF, TURN LEFT INTO OLD POSCHEFSTROOM ROAD, PROCEED AND TURN LEFT INTO BARAGWANATH MAIN TAXI RANK, DROP OFF AND LOAD.

RETURN BACK USING SAME ROUTE.

- 7.1.1.2. MOHLAKENG MAIN TAXI RANK (@ Four Square shopping complex) (Origin), COOKE 1,2 & 3 MINE MINI TAXI RANK (Destination) - GPWRDMRATOA1622(1001FZ1001G800050248)FROM MOHLAKENG MAIN TAXI RANK AT FOURSQUARE SHOPPING MALL, LOAD, TURN RIGHT INTO RALERATA STREET, PROCEED PASS MUNICIPALITY OFFICES, PROCEED EXITING MOHLAKENG TOWNSHIP, TURN RIGHT INTO ZUURBEKOM ROAD, PROCEED PASS TOEKOMSRUS, PROCEED PASS MOHLAKENG EXTENSION SEVEN, PROCEED TURN RIGHT INTO COOKE 1 MINI TAXI RANK, DROP OFF AND LOAD, AND TURN BACK TO ZUURBEKOM ROAD, TURN RIGHT INTO ZUURBEKOM ROAD, PROCEED TURN RIGHT INTO R28 (WESTONARIA ROAD), PROCEED AND TURN LEFT INTO COOKE 2 MINI TAXI RANK, DROP OFF AND LOAD, PROCEED TO COOKE 3 MINI TAXI RANK, DROP OFF AND LOAD.BACK SAME ROUTE.
- 7.1.1.3. MOHLAKENG MINI TAXI RANK (Origin), LERATONG HOSPITAL MAIN TAXI RANK (Destination) -GPWRDMRATOA1603(1001G31001FB10050249)FROM MOHLAKENG MINI RANK AT RALERATA STREET, LOAD, PROCEED TO RALERATA STREET, TURN LEFT INTO R559 AND AT 4-WAY STOP TURN RIGHT INTO R28, PROCEED TO MAIN REEF ROAD, TURN RIGHT INTO LISTER STREET, DROP OFF AND LOAD AT SIR ALBERT HOSPITAL, PROCEED TO BHONGWENI VILLAGE, DROP OFF AND LOAD, PROCEED AND TURN RIGHT INTO OLD MAIN REEF ROAD, PROCEED TO AZAADVILLE, DROP OFF AND LOAD, PROCEED PASS POWER STATION, DROP OFF AND LOAD AT KAGISO MALL, PROCEED, PROCEED UNTILL T-JUNCTION, TURN RIGHT INTO GEBA ROAD, PROCEED TO THE ROBOTS, DROP OFF AND LOAD, TURN LEFT INTO MAIN REEF ROAD. PROCEED AND TURN LEFT INTO ADCOCK ROAD, PROCEED AND TURN LEFT INTO LERATONG HOSPITAL MAIN TAXI RANK, DROP OFF AND LOAD.

AND BACK THE SAME ROUTE

ALTERNATIVELY FROM MAIN REEF ROAD, PROCEED PASS LISTER STREET, PROCEED AND TURN RIGHT INTO OLD MAIN REEF ROAD AT UNCLE HARRY'S, PROCEED TO AZAADVILLE, DROP OFF AND LOAD, PROCEED PASS POWER STATION, DROP OFF AND LOAD AT KAGISO MALL, PROCEED, PROCEED UNTILL T-JUNCTION, TURN RIGHT INTO GEBA ROAD, PROCEED TO THE ROBOTS, DROP OFF AND LOAD, TURN LEFT INTO MAIN REEF ROAD. PROCEED AND TURN LEFT INTO ADCOCK ROAD, PROCEED AND TURN LEFT INTO LERATONG HOSPITAL MAIN TAXI RANK, DROP OFF AND LOAD. AND BACK THE SAME ROUTE

AFTER 8:30 AM: DEPARTURE COMMENSES FROM RANDFONTEIN STATION MAIN TAXI RANK AS FOLLOWS: TURN LEFT INTO RAILWAY STREET, PROCEED AND TURN LEFT INTO MAIN REEF ROAD. PROCEED AND TURN RIGHT INTO OLD MAIN REEF, PROCEED TO AZAADVILLE, DROP OFF AND LOAD, PROCEED PASS POWER STATION, DROP OFF AND LOAD AT KAGISO MALL, PROCEED, PROCEED UNTILL T-JUNCTION, TURN RIGHT INTO GEBA ROAD, PROCEED TO THE ROBOTS, DROP OFF AND LOAD, TURN LEFT INTO MAIN REEF ROAD. PROCEED AND TURN LEFT INTO ADCOCK ROAD, PROCEED AND TURN LEFT INTO LERATONG HOSPITAL MAIN TAXI RANK, DROP OFF AND LOAD AND BACK THE SAME ROUTE

7.1.1.4. MOHLAKENG MAIN TAXI RANK (@ Four Square shopping complex) (Origin), GREENHILLS/ RANDGATE MAIN TAXI RANK (Destination) - GPWRDMRATOA1624(1001FZ1001G900050244)FROM MOHLAKENG MAIN TAXI RANK AT FOURSQUARE SHOPPING MALL, LOAD, TURN LEFT INTO RALERATA STREET, PROCEED AND EXIT MOHLAKENG TOWNSHIP, TURN LEFT INTO R559, PROCEED AND TURN LEFT INTO R28 PROCEED AND JOIN MAIN REEF ROAD, PROCEED AND PASS RANDFONTEIN TOWN, PROCEED TO CENTRAL SHOPPING COMPLEX, DROP OFF AND LOAD, PROCEED TO DELMAS MILLING COMPNY, DROP OFF AND LOAD, TURN LEFT INTO CEMETARY ROAD, PROCEED AND TURN RIGHT INTO NOORD STREET, PROCEED OVER THE BRIDGE, PASS

HOMESTEAD AVENUE, PROCEED AND TURN LEFT INTO GREENHILL AVENUE, DROP OFF AND LOAD, PROCEED TO GREENHILLS MAIN TAXI RANK, DROP OFF AND LOAD, PROCEED AND TURN RIGHT INTO STEGMAN STREET, DROP OFF AND LOAD, PROCEED AND TURN LEFT INTO UNIE STREET, PROCEED TO RANGRATE SPAR, DROP OFF AND LOAD, TURN LEFT INTO LAZAAR STREET, PROCEED INTO 6TH STREET, TURN RIGHT INTO TUBBS STREET, PROCEED AND TURN RIGHT INTO SUTHERLAND, PROCEED AND TURN RIGHT FEDLER STREET, TURN LEFT INTO RANDFONTEIN STATION MAIN TAXI RANK. RETURN BACK USING SAME ROUTE

7.1.1.5. MOHLAKENG MAIN TAXI RANK (@ Four Square shopping complex) (Origin), RANDFONTEIN STATION MAIN TAXI RANK (VIA AUREUS INDUSTRIAL AREA) (Destination) - GPWRDMRATOA1623(1001FZ1001GB00050245)FROM MOHLAKENG MAIN TAXI RANK AT FOUR SQUARE SHOPPING MALL, LOAD, TURN LEFT INTO RALERATA STREET, PROCEED PAST MUNICIPALITY OFFICES, PROCEED EXITING MOHLAKENG LOCATION, TURN LEFT INTO R559, PROCEED AND CROSS R28 FOURWAY-STOP, PROCEED TURN LEFT INTO DODGE STREET, PROCEED TURN LEFT INTO STEYER STREET, PROCEED TO AUREUS, PROCEED TO PANELBEATERS, DROP OFF AND LOAD, PROCEED INTO FEDLER STREET, DROP OFF AND LOAD, PROCEED TURN LEFT INTO THE RANDFONTEIN STATION MAIN TAXI RANK, DROP OFF AND LOAD

ALTERNATIVELY: FROM R559; PROCEED WITH R559 PASS DODGE STREET AND TURN RIGHT INTO BUSSING STREET DROP OFF AND LOAD, PROCEED TO AUREUS, PROCEED AND TURN RIGHT INTO MERCEDES STREET, PROCEED TURN LEFT INTO FEDLER, PROCEED AND TURN LEFT INTO RANDFONTEIN MAIN TAXI RANK, DROP OFF AND LOAD.BACK THE SAME ROUTE

7.1.1.6. RANDFONTEIN STATION MAIN TAXI RANK (Origin), RIETVLEI EXT 1 & 2 TAXI RANK (Destination) -GPWRDMRATOA1605(1001G11001G400050237)REITVLEI 1 FROM RANDFONTEIN STATION MAIN TAXI RANK, LOAD, TURN LEFT INTO RAILWAY STREET, TURN RIGHT INTO 9TH STREET, TURN LEFT INTO MAIN REEF ROAD, TURN RIGHT INTO R41 ROAD, PROCEED PASS REITVALLEI EXT 2&3, TURN RIGHT INTO SAN PIPER, PROCEED AND TURN LEFT INTO SWANNEVILL MAIN TAXI RANK, DROP OFF AND LOAD. RETURN USING THE SAME ROUTE. REITVLEI 2 FROM RANDFONTEIN STATION MAIN TAXI RANK, LOAD TURN LEFT INTO RAILWAY STREET, TURN RIGHT INTO 9TH STREET, TURN LEFT INTO MAIN REEF ROAD, TURN RIGHT INTO RAILWAY STREET, TURN RIGHT INTO 9TH STREET, TURN LEFT INTO MAIN REEF ROAD, TURN RIGHT INTO R41 ROAD, PROCEED AND TURN RIGHT INTO BASHAAD AVENUE, DROP OFF, TURN RIGHT INTO THIRD AVENUE, DROP OFF, PROCEED AND TURN LEFT INTO REITVALEI MAIN TAXI RANK, DROP OFF AND LOAD BACK THE SAME ROUTE.

7.1.1.7. MOHLAKENG MAIN TAXI RANK (@ Four Square shopping complex) (Origin), RANDFONTEIN STATION MAIN TAXI RANK (and Village Street Taxi Rank) (Destination) - GPWRDMRATOA1601(1001FZ1001G000050240)FROM MOHLAKENG FOUR SQUARE MAIN TAXI RANK, LOAD, TURN LEFT INTO RALERATA STREET AND PROCEED THROUGH RALERATA STREET AND TURN LEFT INTO R559, AT 4-WAY STOP TURN RIGHT INTO R28, TURN RIGHT INTO FIRST STREET, PROCEED AND TURN LEFT INTO FEDLER STREET, TURN LEFT INTO RANDFONTEIN STATION MAIN TAXI RANK, DROP OFF AND LOAD. RETURN SAME ROUTE

ALTERNATIVELY AFTER R28, PROCEED AND TURN LEFT INTO SECOND STREET, TURN RIGHT INTO VILLAGE STREET, DROP OFF AND LOAD AT VILLAGE TAXI RANK, PROCEED AND TURN LEFT INTO SUTHERLAND STREET, PROCEED AND TURN RIGHT INTO FEDLER STREET AND TURN LEFT INTO THE RANDFONTEIN STATION MAIN TAXI RANK, DROP OFF AND LOAD.

AND RETURN BACK ON THE SAME ROUTE.

1) AOGPGP0121576 2) PP MATHEBULA 5601065445082 2	3) 834 RALERATA STREET, MOHLAKENG EXT 2, RANDFONTEIN, 1760 RANDFONTEIN TAXI OWNERS ASSOCIATION
4) LGPGP016327 Transfer of OL6)	5) 1 x 13 (Seating) Gazette Number: GPGWR275(TRP) (04 Apr 2017)

7.1.) Proposed List of Routes

7.1.1.) Minibus taxi-type service

7.1.1.1. RANDFONTEIN STATION MAIN TAXI RANK (Origin), CARLETONVILLE MAIN TAXI RANK (Destination) -GPWRDMRATOA1613(1001G110000M10050259)FROM RANDFONTEIN STATION MAIN TAXI RANK, LOAD, TURN RIGHT INTO STATION STREET, TURN LEFT INTO SUTHERLAND STREET, TURN RIGHT INTO FEDLER, PROCEED AND TURN RIGHT INTO MERCEDES ROAD, PROCEED AND TURN RIGHT INTO R559, PROCEED PASS FINSBURY, PROCEED PASS HIGHWAY SPAR, PROCEED PASS VLEIKOP, PROCEED AND TURN RIGHT INTO

R501, PROCEED PASS BLYBANK, PROCEED AND JOIN RAILWAY STREET, PROCEED AND TURN LEFT INTO ANNAN ROAD, PROCEED AND TURN RIGHT AT FOURWAY STOP INTO ONYX DRIVE, TURN LEFT INTO CARLTONVILLE MAIN TAXI RANK, DROP OFF AND LOAD.RETURN USING SAME ROUTE

7.1.1.2. MOHLAKENG MAIN TAXI RANK (@ Four Square shopping complex) (Origin), RANDFONTEIN STATION MAIN TAXI RANK (and Village Street Taxi Rank) (Destination) - GPWRDMRATOA1601(1001FZ1001G000050240)FROM MOHLAKENG FOUR SQUARE MAIN TAXI RANK, LOAD, TURN LEFT INTO RALERATA STREET AND PROCEED THROUGH RALERATA STREET AND TURN LEFT INTO R559, AT 4-WAY STOP TURN RIGHT INTO R28, TURN RIGHT INTO FIRST STREET, PROCEED AND TURN LEFT INTO FEDLER STREET, TURN LEFT INTO RANDFONTEIN STATION MAIN TAXI RANK, DROP OFF AND LOAD. RETURN SAME ROUTE

ALTERNATIVELY AFTER R28, PROCEED AND TURN LEFT INTO SECOND STREET, TURN RIGHT INTO VILLAGE STREET, DROP OFF AND LOAD AT VILLAGE TAXI RANK, PROCEED AND TURN LEFT INTO SUTHERLAND STREET, PROCEED AND TURN RIGHT INTO FEDLER STREET AND TURN LEFT INTO THE RANDFONTEIN STATION MAIN TAXI RANK, DROP OFF AND LOAD.

AND RETURN BACK ON THE SAME ROUTE.

7.1.1.3. RANDFONTEIN MAIN TAXI RANK (Origin), LENASIA MAIN TAXI RANK (JOHANNESBURG) (Destination) -GPWRDMRATOA1606(1001G51001FY10050256)FROM RANDFONTEIN STATION MAIN TAXI RANK, LOAD, TURN RIGHT INTO STATION STREET, TURN LEFT INTO SUTHERLAND STREET, PROCEED AND TURN RIGHT INTO R28, PROCEED AND TURN LEFT INTO R559, PROCEED AND TURN RIGHT INTO R558, PROCEED AND TURN LEFT INTO LENASIA ROAD, PROCEED AND CROSS RAILWAY LINE, PROCEED AND TURN RIGHT INTO LENASIA DRIVE, DROP OFF, PROCEED AND TURN LEFT INTO ROSE AVENUE, DROP OFF, TURN LEFT INTO LENASIA MAIN TAXI RANK. DROP OFF AND LOAD.RETURN SAME ROUTE

1) AOGPGP0121581 2) T CEKISO 8002225598083 2	3) 3071 DLAMINI STREET, BEKKESDAAL, WESTRAND, 1179 GREATER WESTONARIA TRANSPORT SERVICES
4) LGPGP0125591 Change of Particulars6)	5) 1 x 15 (Seating) Gazette Number: GPGWR275(TRP) (04 Apr 2017)

7.1.) Proposed List of Routes

- 7.1.1.) Minibus taxi-type service
- 7.1.1.1. BEKKERSDAL MAIN TAXI RANK KHOMO-EA-HLABA (Origin), KLOOF MINE TAXI RANK (Destination) -GPWRDMGWTS0519(1001H51001GX00050378)FROM BEKKERSDAL MAIN RANK INTO KHOMO-EA-HLABA STREET, LOAD, TURN LEFT INTO R28, PROCEED PAST SIMUNYE SETTLEMENT INTO FOURWAY STOP, THEN TURN RIGHT INTO N12, PROCEED TILL PROTEA, DROP OFF AND LOAD ALONG THE ROAD, PROCEED TILL LIBANON PRIVATE ROAD, DROP OFF AND PICK UP ALONG THE ROAD, PROCEED AND TURN LEFT INTO GLENHARVIE PRIVATE ROAD, PROCEED AND TURN LEFT INTO BARNSKLOOF DRIVE, DROP OFF AND PICK UP NEXT TO TOTAL GARAGE, PROCEED AND DROP OFF ALONG THE ROAD TILL STOP SIGN, THEN TURN LEFT INTO WATERSKLOOF STREET, PROCEED PASSING FOUR-WAY STOP, TURN RIGHT INTO BLOMSKLOOF STREET, DROP OFF AND PICK UP AT SPAR, PROCEED AND TURN RIGHT INTO DEVILLIERS KLOOF STREET, DROP OFF AND PICK UP AT SPAR, PROCEED AND TURN LEFT INTO GLENHARVIE/KLOOF PRIVATE ROAD, PROCEED PASS KLOOF MINE OFFICES, DROP OFF AND PICK UP ALONG THE ROAD, PROCEED AND DROP OFF/PICK WAY STOP AND TURN LEFT INTO KLOOF MINE TAXI RANK, DROP OFF AND LOAD AND BACK THE SAME ROUTE.
- 7.1.1.2. WESTONARIA MAIN TAXI RANK (DAVIES STREET) (Origin), LEEUDOORN MINE TAXI RANK (Destination) -GPWRDMGWTS0512(1000VO1001GY00050399)FROM WESTONARIA DAVIES STREET MAIN RANK, LOAD, TURN LEFT INTO PRESIDENT STEIN STREET, PROCEED AND TURN RIGHT INTO VAN BIEBEEK STREET, TURN RIGHT INTO JAN BLIGNAUT ROAD, PROCEED AND JOIN N12 LEADING TO POTCEFSTROOM, THEN TURN LEFT INTO A PRIVATE ROAD, DROP OFF AND LOAD, PROCEED PASS GLENHARVIE, THEN TURN RIGHT INTO A PRIVATE ROAD LEADING TO LEEUDORN MINE TAXI RANK, DROP OFF AND LOAD AND RETURN THE SAME ROUTE
- 7.1.1.3. WESTONARIA MAIN TAXI RANK (DAVIES STREET) (Origin), KLOOF MINE TAXI RANK (Destination) -GPWRDMGWTS0510(1000VO1001GX00050404)FROM WESTONARIA DAVIES STREET TAXI RANK, LOAD, TURN LEFT INTO PRESIDENT STYN STREET, TURN RIGHT INTO VAN RIEBEECK STREET, TURN RIGHT INTO JAN BLIGNAUT STREET, THEN TURN RIGHT INTO N12 LEADING TO POTCHEFSTROOM, THEN TURN LEFT INTO A PRIVATE ROAD, DROP OFF AND PICK UP, TURN LEFT INTO BURNSKLOOF DRIVE, DROP OFF NEXT TO TOTAL GARAGE, PROCEED AND TURN LEFT INTO WATERKLOOF STREET, PROCEED PASS FOURWAY STOP, TURN

RIGHT INTO BLOMSKLOOF DRIVE, PROCEED AND DROP OFF AND PICK UP AT SPAR, PROCEED AND TURN RIGHT INTO DE VILLIERSKLOOF STREET, DROP OFF, PROCEED AND TURN LEFT INTO PROTEA AVENUE, DROP OFF, TURN BACK AT PINE STREET AND RETURN ALONG PROTEA AVENUE, TURN LEFT INTO GLENHARVIE ROAD, PROCEED PASS KLOOF MINE MAIN OFFICES, PROCEED AND TURN LEFT NEXT TO THE KLOOF OLD POST OFFICES, PROCEED AND TURN RIGHT INTO THE MINE MAIN GATE, PROCEED INTO THE MINE TAXI RANK, DROP OFF AND LOAD.RETURN THE SAME ROUTE

7.1.1.4. BEKKERSDAL MAIN TAXI RANK KHOMO-EA-HLABA (Origin), LEEUDOORN MINE TAXI RANK (Destination) -GPWRDMGWTS0511(1001H51001GY00051613)FROM BEKKERSDAL MAIN TAXI RANK, LOAD, TURN RIGHT INTO KHOMO-EA-HLABA STREET, PROCEED TO R28 ROAD, TURN LEFT INTO R28, THEN TURN RIGHT INTO N12, LEADING TO POTCHEFSTROOM, THEN TURN LEFT INTO A PRIVATE ROAD, DROP OFF AND LOAD, PROCEED PASS GLENHARVIE, THEN TURN RIGHT INTO A PRIVATE ROAD LEADING TO LEEUDORN MINE TAXI RANK DROP OFF AND LOAD AND RETURN THE SAME ROUTE.

1) AOGPGP0121582 2) SE NTJANE 4512315265082	3) 17694 ZONE 14, SEBOKENG, VEREENIGING, 1983
6	VAAL WEST TAXI ASSOCIATION
4) LGPGP0123253 Transfer of OL6)	5) 1 x 15 (Seating) Gazette Number: GPGWR275(TRP) (04 Apr 2017)

- 7.1.) Proposed List of Routes
- 7.1.1.) Minibus taxi-type service
- 7.1.1.1. RESIDENSIA TEMPORARY ALLOCATED TAXI RANK (Origin), VEREENIGING TAXIDO JUCTION PLATFORM 16, 17 & 18 (Destination) - GPSDMVWTA1701A3(1001HT1001J500050999)FROM RESIDENSIA TEMPORARY ALLOCATED TAXI RANK LOAD JOIN SEBE STREET PROCEED STRAIGHT TURN RIGHT AND JOIN JOHAN VAN DER MERWE STREET JOIN SELBORN ROAD ALONG THE ROUTE DROP OFF AND LOAD PASS ZONE 7 CLINIC INTO SMALL FARM EVATON (ZONE 8) PROCEED STRAIGHT AND TURN LEFT INTO BOUNDARY ROAD PASS MAKGALEMELE SHOPPING CENTRE TILL JOIN MOSHOESHOE ROAD TURN LEFT INTO MOSHOESHOE ROAD DROP OFF AND LOAD PROCEEDING ALONG THIS ROUTE DROP OFF AND LOAD AT FOLLOWING POINTS: ZONE 12, 11, 10, MASOHENG POST OFFICE, SEBOKENG HOSTEL, SEBOKENG HOSPITAL, HOUTKOPHEUWEL SOCIAL WELFARE DEPARTMENT AND AT CLINIX PROCEED STRAIGHT ON FRIKKIE MEYER EXTENSION TURN LEFT INTO R28 JOIN BOY LOUW ROAD JOIN BEACONSFIELD AVENUE AT CORNER VAN RIEBECK AND BEACONSFIELD AVENUE DROP OFF PROCEED CORNER JOUBERT STREET AND BEACONSFIELD DROP OFF PROCEED CORNER LESLIE AND BEACONSDFIELD DROP OFF IN VEREENIGING DROP OFF AT CORNER BEACONSFIELD AND VOORTREKKER PROCEED STRAIGHT UP TO VEREENIGING TAXIDO JUNCTION PLATFORM 16, 17 & 18 TAXI RANK DROP OFF AND LOAD TURN LEFT INTO UNION ROAD TURN RIGHT INTO SENATOR MARKS AVENUE TURN RIGHT INTO BOTHA AVENUE TURN LEFT INTO BEACONSFIELD AVENUE RETURN BACK THE SAME ROUTE TO RESIDENSIA TEMPORARY ALLOCATED TAXI RANK.
- 7.1.1.2. RESIDENSIA TEMPORARY ALLOCATED TAXI RANK (Origin), VEREENIGING TAXIDO JUCTION TAXI RANK (PLATFORM 19, 20 & 21) (Destination) - GPSDMVWTA1701A1(1001HT1001HU00051001)FROM RESIDENSIA TEMPORARY ALLOCATED TAXI RANK LOAD JOIN SEBE STREET PROCEED STRIAGHT INTO EASTERN BY-PASS LOADING ALONG THE ROUTE, JOIN LEBOHANG MAHATA STREET DROP OFF AND LOAD AT EATONSIDE STATION, PROCEED TO KWAGGASTROOM STATION DROP OFF AND LOAD, PROCEED TO CORNER LEBOHANG MAHATA AND HOUTKOP WEG TURN LEFT DROP OFF AND LOAD PROCEED INTO HOUTKOP WEG ALONG THE ROUTE DROP OFF AND LOAD PROCEED, TURN LEFT INTO HOUTKOP WEG ALONG THE ROUTE DROP OFF AND LOAD TURN RIGHT INTO VAN RIEBECK STREET ALONG THE ROUTE DROP OFF AND LOAD AND TURN LEFT INTO DE VILLIERS AVENUE DROP OFF AND LOAD AND TURN RIGHT INTO LESLIE STREET DROP OFF AND LOAD TURN LEFT INTO BEACONSFIELD AVENUE DROP OFF AND LOAD CORNER BEACONSFIELD AND VOORTREKKER DROP OFF AND LOAD PROCEED STRAIGHT TO VEREENIGING TAXIDO JUNCTION TAXI RANK PLATFORM 19, 20 & 21 DROP OFF AND LOAD TURN RIGHT INTO VAN RIEBECK AVENUE RIGHT INTO VOORTREKKER STREET LEFT INTO JAN SMUTS AVENUE RIGHT INTO VAN RIEBECK AVENUE RIGHT INTO HOUTKOP WEG AND RETURN BACK THE SAME ROUTE TO RESIDENSIA TEMPORARY ALLOCATED TAXI RANK.
- 7.1.1.3. RESIDENSIA TEMPORARY ALLOCATED TAXI RANK (Origin), VEREENIGING TAXIDO JUCTION TAXI RANK (PLATFORM 19, 20 & 21) (Destination) - GPSDMVWTA1701A2(1001HT1001HU00051003)FROM RESIDENSIA TEMPORARY ALLOCATED TAXI RANK LOAD JOIN SEBE STREET TURN RIGHT INTO JOHAN VAN DER MERWE STREET TURN LEFT INTO VILAKAZI STREET AND LOADING ALONG THE FOLLOWING ZONES: ZONE 6, 7, 8, 10,11 AND 12 DROP OFF AND LOAD PROCEED ALONG JOIN WESSELS MOTA PROCEED AND TURN LEFT INTO MOSHOESHOE ROAD TURN RIGHT INTO LEROTHODI STREET, AT THE CLINIC TURN LEFT INTO ZONE 13, PROCEED STRAIGHT AND TURN RIGHT AND LEFT INTO ZONE 14 TURN LEFT AT ZONE 14 SHOPPING COMPLEX ALONG THE ROUTE DROP OFF AND LOAD TURN RIGHT INTO MOSHOESHOE ROAD, LOADING AT MASOHENG POST OFFICE, SEBOKENG HOSTEL, SEBOKENG HOSPITAL, HOUTHEUWEL SOCIAL WELFARE DEPARTMENT AND AT CLINIX PROCEED STRAIGHT ON FRIKKIE MEYER EXTENSION PROCEED STRAIGHT AND TURN LEFT INTO R28 JOIN BOY LOUW ROAD JOIN BEACONSFIELD AVENUE AT CORNER VAN RIEBECK AND

BEACONSFIELD AVENUE DROP OFF PROCEED CORNER JOUBERT STREET AND BEACONSFIELD DROP OFF PROCEED CORNER LESLIE AND BEACONSDFIELD DROP OFF IN VEREENIGING DROP OFF AT CORNER BEACONSFIELD AND VOORTREKKER PROCEED STRAIGHT UP TO VEREENIGING TAXIDO JUNCTION TAXI RANK PLATFORM 19, 20 & 21 DROP OFF AND LOAD TURN LEFT INTO UNION ROAD TURN RIGHT INTO SENATOR MARKS AVENUE TURN RIGHT INTO BOTHA AVENUE TURN LEFT INTO BEACONSFIELD AVENUE RETURN BACK THE SAME ROUTE TO RESIDENSIA TEMPORARY ALLOCATED TAXI RANK.

- 7.1.1.4. RESIDENSIA TEMPORARY ALLOCATED TAXI RANK (Origin), VEREENIGING TAXIDO JUCTION TAXI RANK (PLATFORM 19, 20 & 21) (Destination) - GPSDMVWTA1701(1001HT1001HU00051008)FROM RESIDENSIA TEMPORARY ALLOCATED TAXI RANK LOAD TURN RIGHT INTO UNION ROAD PROCEED AND TURN RIGHT INTO UNION ROAD DROP OFF AND LOAD TURN LEFT INTO ADAMS ROAD DROP OFF AND LOAD ALONG THE ROUTE DROP OFF AND LOAD TURN LEFT INTO MOSHOESHOE ROAD DROP OFF AND LOAD ALONG THE ROUTE DROP OFF AND LOAD TURN LEFT INTO MOSHOESHOE ROAD DROP OFF AND LOAD AT KANANA PROCEEDING ALONG THIS ROUTE DROP OFF AND LOAD AT FOLLOWING POINTS: ZONE 12, 11, 10, MASOHENG POST OFFICE, SEBOKENG HOSTEL, SEBOKENG HOSPITAL, HOUTHEUWEL SOCIAL WELFARE DEPARTMENT AND AT CLINIX PROCEED STRAIGHT ON FRIKKIE MEYER EXTENSION PROCEED STRAIGHT AND TURN LEFT INTO R28 JOIN BOY LOUW ROAD TURN RIGHT INTO GAVENDISH ROAD TURN LEFT INTO GORVEN MBEKI DROP OFF AND LOAD JOIN RAMOKGOASE STREET TURN LEFT INTO SEISO STREET DROP OFF JOIN DUBULA DRIVE DROP OFF PROCEED STRAIGHT TO SHARPVILLE VUKA TAXI RANK DROP OFF AND LOAD RETURN BACK THE SAME ROUTE TO RESIDENSIA TEMPORARY ALLOCATED TAXI RANK.
- 7.1.1.5. SEBOKENG ZONE 14 TEMPORARY ALLOCATED TAXI RANK (Origin), VEREENIGING TAXIDO JUCTION TAXI RANK (PLATFORM 30, 31 & 33) (Destination) GPSDMVWTA1702(1001HV1001HW00051010)FROM SEBOKENG ZONE 14 TEMPORARY ALLOCATED TAXI RANK LOAD TURN LEFT AND PASS BOTEBO TSEBO HIGH SCHOOL TURN LEFT AND PROCEED STRAIGHT ALONG THE ROUTE DROP OFF AND LOAD TURN LEFT TOWARDS GOBIZ TWALA PROCEED STRAIGHT DROP OFF AND LOAD PASS ZONE 14 COMMUNITY HALL, TURN RIGHT INTO MOSHOESHOE ROAD LOAD AT MASOHENG POST OFFICE, SEBOKENG HOSTEL, SEBOKENG HOSPITAL, HOUTHEUWEL SOCIAL WELFARE DEPARTMENT AND AT CLINIX PROCEED STRAIGHT ON FRIKKIE MEYER EXTENSION PROCEED STRAIGHT AND TURN LEFT INTO R28 JOIN BOY LOUW ROAD JOIN BEACONSFIELD AVENUE AT CORNER VAN RIEBECK AND BEACONSFIELD AVENUE DROP OFF PROCEED CORNER JOUBERT STREET AND BEACONSFIELD DROP OFF PROCEED CORNER LESLIE AND BEACONSDIELD DROP OFF IN VEREENIGING DROP OFF AT CORNER BEACONSFIELD AND VOORTREKKER PROCEED STRAIGHT UP TO VEREENIGING TAXIDO JUNCTION TAXI RANK PLATFORM 30, 31 & 33 DROP OFF AND LOAD TURN LEFT INTO UNION ROAD TURN RIGHT INTO SENATOR MARKS AVENUE TURN RIGHT INTO BOTHA AVENUE TURN LEFT INTO BEACONSFIELD AVENUE RETURN BACK THE SAME ROUTE TO SEBOKENG ZONE 14 TEMPORARY ALLOCATED TAXI RANK.
- 7.1.1.6. SEBOKENG ZONE 21 TEMPORARY ALLOCATED TAXI RANK (Origin), VEREENIGING TAXIDO JUCTION TAXI RANK (PLATFORM 30, 31 & 33) (Destination) GPSDMVWTA1705(1001HX1001HW00051011)FROM SEBOKENG ZONE 21 TEMPORARY ALLOCATED TAXI RANK LOAD PROCEED STRAIGHT AND TURN RIGHT INTO K176 DROP OFF AND LOAD AT WESTSIDE PARK RETURN AND TURN RIGHT INTO R553 PROCEED STRAIGHT DROP OFF AND LOAD AT POLOKONG PROCEED AND TURN LEFT INTO R28 JOIN BOY LOUW ROAD, JOIN BEACONSFIELD AVENUE AT CORNER VAN RIEBECK AND BEACONSFIELD AVENUE DROP OFF PROCEED CORNER JOUBERT STREET AND BEACONSFIELD DROP OFF PROCEED CORNER LESLIE AND BEACONSFIELD DROP OFF IN VEREENIGING DROP OFF AT CORNER BEACONSFIELD AND VOORTREKKER PROCEED STRAIGHT UP TO VEREENIGING TAXIDO JUNCTION TAXI RANK PLATFORM 30, 31 & 33 DROP OFF AND LOAD TURN LEFT INTO UNION ROAD TURN RIGHT INTO SENATOR MARKS AVENUE TURN RIGHT INTO BOTHA AVENUE TURN LEFT INTO BEACONSFIELD AVENUE RETURN BACK THE SAME ROUTE TO SEBOKENG ZONE 21 TEMPORARY ALLOCATED TAXI RANK
- 7.1.1.7. VEREENIGING TAXIDO JUCTION TAXI RANK (PLATFORM 30, 31 & 33) (Origin), SONLAND PARK BUS/ TAXIRANK (Destination) GPSDMVWTA1704(1001HW1001HZ00051012)FROM VEREENIGING TAXIDO JUNCTION TAXI RANK PLATFORM 30, 31 & 33 LOAD TURN RIGHT INTO UNION ROAD PROCEED AND TURN LEFT INTO DE VILLIERS STREET TURN RIGHT INTO VOORTREKKER ROAD PROCEED STRAIGHT PROCEED ON R82 TURN LEFT INTO JIMMY SENCLAIR JOIN LANGRAND STREET TURN RIGHT INTO REYNOLDS STREET ALONG THE ROUTE DROP OFF AND LOAD PROCEED STRAIGHT AND U-TURN INTO REYNOLDS STREET AT FALCORNERIDGE BUS/TAXI RANK DROP OFF AND LOAD PROCEED STRAIGHT AND TURN RIGHT INTO LANGRAND STREET TURN LEFT INTO SKIPPIE BOTHA U-TURN AT WATERBERG ALONG THE ROUTE DROP OFF AND LOAD BACK TO SONLAND PARK BUS/TAXI RANK DROP OFF AND LOAD RETURN BACK THE SAME ROUTE TO VEREENIGING TAXIDO JUNCTION TAXI RANK PLATFORM 30, 31 & 33.
- 7.1.1.8. VEREENIGING TAXIDO JUCTION TAXI RANK (PLATFORM 30, 31 & 33) (Origin), STEELPARK TEMPORARY ALLOCATED TAXI RANK (Destination) - GPSDMVWTA1703(1001HW12057K00051013)FROM VEREENIGING TAXIDO JUNCTION TAXI RANK PLATFORM 30, 31 & 33, LOAD TURN LEFT INTO UNION ROAD TURN RIGHT INTO SENATOR MARKS AVENUE TURN RIGHT INTO BOTHA AVENUE TURN LEFT INTO BEACONSFIELD AVENUE JOIN BOY LOUW ROAD TURN RIGHT INTO ANTON STEGMAN STREET TURN LEFT INTO PIERRE DE VILLIERS STREET TURN LEFT INTO BUCHAN AVENUE RIGHT INTO JOCK-OOSTERLAK STREET, JOIN FERRUM ROAD TURN RIGHT INTO IRIDIUM STREET TURN RIGHT INTO PHOSPHORUS STREET TURN LEFT INTO TUNGSTEN

ROAD TURN LEFT INTO LITHIUM ROAD JOIN URANIUM STREET TURN RIGHT INTO NICKEL STREET TURN LEFT INTO CARBON ROAD TO STEELPARK TEMPORARY ALLOCATED TAXI RANK DROP OFF AND LOAD, RETURN BACK THE SAME ROUTE TO VEREENIGING TAXIDO JUNCTION TAXI RANK PLATFORM 30, 31 & 33.

7.1.1.9. RESIDENSIA TEMPORARY ALLOCATED TAXI RANK (Origin), SHARPVILLE (VUKA TAXI RANK) (Destination) -GPSDMVWTA1706A(1001HT1001I000051519)FROM RESIDENSIA TEMPORARY ALLOCATED TAXI RANK TURN RIGHT INTO UNION ROAD PROCEED AND TURN RIGHT INTO UNION ROAD DROP OFF AND LOAD TURN LEFT INTO ADAMS ROAD DROP OFF AND LOAD ALONG THE ROUTE DROP OFF AND LOAD TURN LEFT INTO MOSHOESHOE ROADD ROP OFF AND LOAD AT KANANA PROCEEDING ALONG THIS ROUTE DROP OFF AND LOAD AT FOLLOWING POINTS: ZONE 12, 11, 10, MASOHENG POST OFFICE, SEBOKENG HOSTEL, SEBOKENG HOSPITAL, HOUTHEUWEL SOCIAL WELFARE DEPARTMENT AND AT CLINIX PROCEED STRAIGHT ON FRIKKIE MEYER EXTENSION PROCEED STRAIGHT AND TURN LEFT INTO R28 JOIN BOY LOUW ROAD TURN RIGHT INTO GAVENDISH ROAD TURN LEFT INTO GORVEN MBEKI DROP OFF AND LOAD JOIN RAMOKGOASE STREET TURN LEFT INTO SEISO STREET DROP OFF JOIN DUBULA DRIVE DROP OFF PROCEED STRAIGHT TO SHARPVILLE VUKA TAXI RANK DROP OFF AND LOAD RETURN BACK THE SAME ROUTE TO RESIDENSIA TEMPORARY ALLOCATED TAXI RANK.

- 1) AOGPGP0118713 2) RC HADEBE 7406260742087
- 1

4) LGPGP0111422 Transfer of OL

6)

3) 182 CHURCH STREET, JHB, JHB, 2190 KAGISO JHB BARA TRANSPORT SERVICES

5) 1 x 15 (Seating) Gazette Number: GPGWR275(TRP) (04 Apr 2017)

7.1.) Proposed List of Routes

7.1.1.) Minibus taxi-type service

7.1.1.1. LERATONG HOSPITAL MAIN TAXI RANK (Origin), JOHANNESBURG PARK CITY MAIN TAXI RANK (Destination) GPWRDMKJBTS0601(1001H91001KS10053947)DEPART FROM LERATONG HOSPITAL MAIN TAXI RANK, TURN RIGHT INTO ADCOCK STREET, PROCEED TO THE INTERCECTION AND TURN LEFT INTO MAIN REEF ROAD, PROCEED PASS ROODEPOORT, PASS ROBERTSVILLE, PASS STORMHILL, PASS HIGH GATE SHOPPING CENTER, PROCEED WITH R41 PASS CRISIS, PAS FORDSBURG, PROCEDD PASS JHB CENTRAL POLICE STATION INTO MARKET STREET, TURN LEFT INTO SOUR STREET, PROCEED AND TURN RIGHT INTO BREE STREE, PROCEED AND TURN LEFT INTO RISSIK STREET, TURN RIGHT INTO DE VILLIERS STREET, TURN LEFT INTO WANDERES STREET, PROCEED INTO JHB PARK CITY MAIN TAXI RANK.

RETURN TRIP: TURN RIGHT INTO WONDERES STREET, TURN RIGHT INTO DE VILLIERS, TURN RIGHT INTO RISSKIK. PROCEED AND TURN LEFT INTO WOLMARANS STREET. PROCEED AND TURN RIGHT INTO MI SOUTH. TURN RIGHT INTO M2 WEST ROODEPORT, PROCEED INTO MAIN REEF ROAD AND TURN RIGHT INTO ADCOCK STREET AND TURN LEFT INTO LERATONG HOSPITAL MAIN TAXI RANK DURING THE TRIPS. BOTH TO AND FROM THERE ARE DROP OFFS AND LOADS.

7.1.1.2. KRUGERSDORP STATION MAIN TAXI RANK (Origin), JOHANNESBURG PARK CENTRAL TAXI RANK/JACK MINCER (Destination) - GPWRDMKJBTS0602(1000CE1001KS10053948)DEPART FROM KRUGERSDORP STATION MAIN TAXI RANK, TURN RIGHT INTO MARKET STREET, PROCEED AND TURN RIGHT INTO LUIPARD STREET, PROCEED INTO MAIN ROAD. PROCEED AND PASS LUIPARDSVLEI STATION. PROCEED AND TURN RIGHT INTO ONDERKKERS ROAD, PROCEED RIGHT UP TO BRAAMFONTEIN, PROCEED INTO SMITH STREET, TURN RIGHT INTO HARRISON, TURN LEFT INTO DEVILLIERS, TURN LEFT INTO WONDERES AND LEFT INTO JHB PARK CITY MAIN TAXI RANK. BACK THE SAME ROUTE

DURING THE TRIPS, BOTH TO AND FROM THERE ARE DROP OFFS AND PICK-UPS, UP-TO AND AFTER HENDRIEK POTGIETER.

7.1.1.3. SWANNEVILLE (LUSAKA) EXT 2&3 MAIN TAXI RANK (Origin), JOHANNESBURG PARK CITY MAIN TAXI RANK (Destination) - GPWRDMKJBTS0603(1001HF1001KS10053949)DEPART FROM SWANNEVILLE (LUSAKA) EXT 2 AND 3, TURN RIGHT INTO THIRD AVENUE, PROCEED AND TURN LEFT INTO FIRST AVENUE, PROCEED AND TURN RIGHT INTO MAIN REEF ROAD RIGHT THROUGH TO JHB, PROCEED INTO MARKET STREET AND TURN LEFT INTO SOUR STREET, TURN RIGHT INTO BREE STREET AND TURN LEFT INTO RISSIK AND LEFT INTO WANDERES, TURN LEFT INTO THE PARK CITY MAIN TAXI RANK

RETURN TRIP :

FROM JHB PARK CITY MAIN TAXI RANK, TURN RIGHT INTO WANDERERS STREET, TURN RIGHT INTO DE VILIERS, TURN RIGHT INTO RISSIK STREET, PROCEED AND TURN LEFT INTO WOLMARANS STREET. PROCEED AND TURN RIGHT INTO M1 SOUTH, PROCEED AND TURN RIGHT INTO M2 WEST, PROCEED AND TURN LEFT INTO MAIN REEF ROAD STRAIGHT RIGHT THROUGH UNTILL YOU TURN LEFT INTO FIRST AVENUE. TURN RIGHT INTO THIRD AVENUE, TURN LEFT INTO THE SWANNEVILLE (LUSAKA) MAIN TAXI RANK EXT 2 AND 3

DURING THE TRIPS, BOTH TO AND FROM THERE ARE DROP OFFS AND PICK-UPS, UP-TO AND AFTER HIGH GATE SHOPPNG CENTER.

7.1.1.4. SWANEVILLE (LUSAKA) TEMPORARY ALLOCATED TAXI RANK AT THE BEGINNING OF SAN PIPER STREET (Origin), JOHANNESBURG PARK CITY MAIN TAXI RANK (Destination) -GPWRDMKJBTS0604(1001HF1001KS10053950)DEPART FROM SWANEVILLE(LUSAKA) TEMPORARY ALLOCATED TAXI RANK AT THE BEGINNING OF SAN PIPER STREET, PROCEED AND TURN RIGHT INTO GEBA STREET, PROCEED AND TURN RIGHT INTO MAIN REEF ROAD RIGHT THROUGH TO JHB, PROCEED INTO MARKET STREET AND TURN LEFT INTO SAUER STREET, TURN RIGHT INTO BREE STREET AND TURN LEFT INTO RISSIK, TURN RIGHT INTO DE VILLIERS AND LEFT INTO WANDERES, TURN LEFT INTO THE PARK CITY MAIN TAXI RANK

RETURN TRIP:

FROM JHB PARK CITY MAIN TAXI RANK, TURN RIGHT INTO WANDERERS STREET, TURN RIGHT INTO DE VILIERS, TURN RIGHT INTO RISSIK STREET, PROCEED AND TURN LEFT INTO WOLMARANS STREET,

PROCEED AND TURN RIGHT INTO M1 SOUTH, PROCEED AND TURN RIGHT INTO M2 WEST, PROCEED AND TURN LEFT INTO MAIN REEF ROAD STRAIGHT RIGHT THROUGH UNTILL YOU TURN LEFT INTO GEBA STREET, TURN LEFT INTO SAN PIPER STREET, PROCEED TO SWANEVILLE (LUSAKA) TEMPORARY ALLOCATED TAXI RANK AT THE BEGINNING OF SAN PIPER STREET.

DURING THE TRIPS, BOTH TO AND FROM THERE ARE DROP OFFS AND PICK-UPS, UP-TO HIGHGATE AND AFTER HIGHGATE ON RETURN TRIPS.

- 7.1.1.5. LERATONG HOSPITAL MAIN TAXI RANK (Origin), BARAGWANATH MAIN TAXI RANK (JOHANNESBURG) (Destination) - GPWRDMKJBTS0605(1001FB1001GE10053951)DEPART FROM LERATONG HOSPITAL MAIN TAXI RANK, TURN RIGHT INTO ADCOCK ROAD, PROCEED INTO IMPALA ROAD RIGHT THROUGH UP TO PROTEA GLEN, TURN LEFT BOULEVARD ROAD, PROCEED TO MDLALOSE ROAD, TURN RIGHT INTO NDABA STREET, TURN LEFT INTO M68, PROCEED RIGHT THROUGH UP TO BARAGWANATH HOSPTAL MAIN TAXI RANK. RETURN USING SAME ROUTE DURING THE TRIPS TO BARAGWANATH HOSPITAL MAIN TAXI RANK THERE IS ONLY OFFLOADING AND PICK-UPS ON RETURN TRIPS ONLY.
- 7.1.1.6. SWANEVILLE (LUSAKA) TEMPORARY ALLOCATED TAXI RANK AT THE BEGINNING OF SAN PIPER STREET (Origin), BARAGWANATH MAIN TAXI RANK (JOHANNESBURG) (Destination) -GPWRDMKJBTS0606(1001HF1001GE10053952)DEPART FROM SWANNEVILLE (LUSAKA) TEMPORARY ALLOCATED TAXI RANK AT THE BEGINNING OF SAN PIPER STREET, PROCEED AND TURN RIGHT INTO MAIN REEF ROAD, PRCEED AND TURN LEFT INTO IMPALA ROAD RIGHT THROUGH UP TO PROTEA GLEN, TURN LEFT INTO BOULEVARD ROAD, PROCEED TO MDLALOSE ROAD, TURN RIGHT INTO INDABA DRIVE, TURN LEFT INTO M68, PROCEED RIGHT THROUGH UP TO BARAGWANATH HOSPTAL MAIN TAXI RANK. RETURN USING SAME ROUTE DURING THE TRIPS TO BARAGWANATH HOSPITAL MAIN TAXI RANK THERE IS ONLY OFFLOADING AND PICK-UPS ON RETURN TRIPS ONLY.
- 7.1.1.7. LERATONG HOSPITAL MAIN TAXI RANK (Origin), LENASIA STATION MAIN TAXI RANK (Destination) -GPWRDMKJBTS0607(1001FB1001HJ10053953)DEPART FROM LERATONG MAIN TAXI RANK, TURN RIGHT INTO ADCOCK ROAD, ENTER INTO IMPALA ROAD,PROCEED INTO R558, PASS GREEN VILLAGE AND PROTEA GLEN T-JUCTION, TURN LEFT INTO R559, CROSS POTCH ROAD. TURN LEFT INTO R558 TO LENZ/SYFERFONTEIN. PROCEED ON R558 LENS ROAD, CROSS OVER RAIL LINE AND TURN RIGHT INTO LENASIA DRIVE - INTO THE LENASIA STATION MAIN RANK ON THE LEFT. VARIOUS PICK-UPS AND DROP-OFFS ALONG THE ROAD TO AND FROM
- 7.1.1.8. SWANEVILLE (LUSAKA) TEMPORARY ALLOCATED TAXI RANK AT THE BEGINNING OF SAN PIPER STREET (Origin), RANDFONTEIN MAIN TAXI RANK (Destination) - GPWRDMKJBTS0608(1001HF1001G510053954)FROM SWANEVILLE MAIN TAXI RANK ROAD PASS EXT 12, ENTER GEBA STREET INTO KAGISO AVENUE, TURN LEFT INTO MAIN REEF ROAD, R41, PROCEED AND TURN RIGHT INTO M13, ALTERNATIVELY STRAIGHT THROUGHT R41 UNTIL YOU ENTER OLD MAIN REEF ROAD, ENTER AZAADVILLE, TURN LEFT INTO TAJ MAHAL, TURN RIGHT INTO AZAADVILE AVE, TURN RIGHT INTO OLD MAIN REEF ROAD, PASS PONGWENI, TURN LEFT INTO MAIN REEF R28, TURN INTO CEMETRY RD, LEFT INTO RAILWAY STREET, TURN RIGHT INTO SUTHERLAND, TURN RIGHT INTO THE STATION MAIN TAXI RANK. RETURN BACK THE SAME ROUTE.

DROP OFF IN AZAADVILLE ON FORWARD TRIP AND PICK UP ON RETURN TRIP.

7.1.1.9. SWANNEVILLE (LUSAKA) EXT 2&3 MAIN TAXI RANK (Origin), RANDFONTEIN STATION MAIN TAXI RANK (Destination) - GPWRDMKJBTS0609(1001HF1001G110053955)FORM SWANNEVILLE (LUSAKA) EXT2 & 3 MAIN TAXI RANK, TURN RIGHT INTO THIRD AVE, TURN LEFT INTO FIRST AVE, TURN LEFT INTO MAIN FEEF RD R41, PROCEED AND TURN LEFT INTO MALGHUM RD, PASS RANDFONTEIN POLICE STATION INTO SUTHERLAND AVE, TURN RIGHT INTO STATION RD INTO MAIN RANK

RETURN ROUTE: FROM THE STATION MAIN RANK TURN LEFT INTPO STATION MAIN RD, ENTER RAILWAY STREET, TURN RIGHT INTO 9TH STREET TURN LEFT INTO MAIN REEF RD R28, TURN RIGHT INTO MAIN REEF RD R41, TURN RIGHT INTO FIRST AVE, TURN RIGHT INTO THIRD AVE AND ENTER THE MAIN RANK

FROM MALGHUM RD DROP OFF ONLY ALONG THE RD ON THE FOWARD TRI, BACK TRIPS PICK-UPS ONLY AS FROM R41

7.1.1.1 SWANNEVILLE (LUSAKA) EXT 2&3 MAIN TAXI RANK (Origin), KRUGERSDORP PRETORIA STREET MAIN TAXI RANK (Destination) - GPWRDMKJBTS0610(1001HF1001GA00053956)FROM SWANNEVILLE (LUSAKA) MAIN TAXI RANK EXT 2 & 3, TURN RIGHT INTO FIRST AVENUE, PROCEED TO THE T-JUNCTION AND TURN RIGHT INTO R41, TURN LEFT INTO M13, PROCEED TO R28 AND TURN LEFT, TURN RIGHT INTO MONUMENT STREET, TURN

RIGHT INTO KRUGER STREET, TURN LEFT INTO COMMISSIONER STREET, TURN RIGHT INTO FOUNTAIN STREET AND ENTER THE KRUGERSDORP PRETORIA STREET MAIN TAXI RANK.

RETURN TRIP

FROM KRUGERSDORP PRETORIA STREET MAIN TAXI RANK, TURN LEFT INTO PRETOIA STREET, TURN RIGHT INTO PARDEKRAAL AVENUE, PROCEED TO M13, TURN RIGHT INTO MAIN REEF RD R41, TURN LEFT INTO FIRST AVE, TURN RIGHT INTO THIRD AVE LEADING TO THE SWANNEVILLE (LUSAKA) MAIN TAXI RANK EXT 2 AND 3

FORWAD PICK UP ALONG THE ROUTE TO KRUGERSDORP, ON RETURN TRIP START PICK UP FROM M13.

- 7.1.1.1 TSEPISONG LOCATION EXT 1 MAIN TAXI RANK (Origin), BARAGWANATH MAIN TAXI RANK (JOHANNESBURG) (Destination) - GPWRDMKJBTS0615(1001HI1001GE00053962)FROM TSEPISONG LOCATION EXT 1 MAIN TAXI RANK, PROCEED TO EXT 2 MAIN RANK PICK UP POINT, PROCEED INTO IMPALA ROAD RIGHT THROUGH UP TO PROTEA GLEN, TURN LEFT INTO BOULEVARD ROAD, PROCEED TO MDLALOSE ROAD, TURN RIGHT INTO NDABA STREET, TURN LEFT INTO M68, PROCEED RIGHT THROUGH UP TO BARAGWANATH HOSPTAL MAIN TAXI RANK. RETURN USING SAME ROUTE DURING THE TRIPS TO BARAGWANATH HOSPITAL MAIN TAXI RANK THERE IS ONLY OFFLOADING AND PICK-UPS ON RETURN TRIPS ONLY.
- 7.1.1.1 TSEPISONG LOCATION EXT 1 MAIN TAXI RANK (Origin), JOHANNESBURG (FRAZER STREET) TEMPORARY ALLOCATED STREET (Destination) - GPWRDMKJBTS0616(1001HI1001RY00053963)FROM TSIPISONG LOCATION EXT 1 MAIN TAXI RANK, PROCEED TO EXT 2 MAIN RANK PICK UP POINT, PROCEED AND TURN LEFT INTO TO IMPALA RD, TURN RIGHT INTO MAIN REEF RD, PROCEED PASS ROODEPOORT, PASS ROBERTSVILLE, PASS STORMHILL, PASS HIGH GATE SHOPPING CENTER, PROCEED WITH R41 PASS CRISIS, PAS FORDSBURG, PROCEDD PASS JHB CENTRAL POLICE STATION INTO MARKET STREET, TURN LEFT INTO SOUR STREET, PROCEED AND TURN RIGHT INTO BREE STREET, TURN RIGHT INTO FRAZER STREET, ENTER TEMPORARY ALLOCATED TAXI RANK.

RETURN TRIP, TURN RIGHT INTO JEPPE, TURN RIGHT INTO SAUER STREET, STRAIGHT ALONG QUEEN ELIZABERTH BRIDGE, PROCEED AND TURN LEFT INTO WOLMARANS STREET, PROCEED AND TURN RIGHT INTO MI SOUTH, TURN RIGHT INTO M2 WEST ROODEPORT, PROCEED INTO MAIN REEF ROAD. TURN LEFT INTO IMPALA AND RIGHT INTO TSEPISONG LOCATION EXT 2 PICK UP POINT AND PROCEED TO EXT 1 MAIN TAXI RANK.

ON BACKWARD TRIP PICK UP FROM HIGHGATE, FORWARD TRIP ONLY OFFLOAD FROM HIGHGATE TO JHB

7.1.1.1 TSEPISONG LOCATION EXT 1 MAIN TAXI RANK (Origin), LENASIA MAIN TAXI RANK (Destination) -GPWRDMKJBTS0617(1001HI1001HJ00053964)FROM TSEPISONG LOCATION EXT 1 MAIN TAXI RANK, PROCEED TO EXT 2 MAIN RANK PICK UP POINT, ENTER INTO IMPALA ROAD,PROCEED INTO R558, PASS GREEN VILLAGE AND PROTEA GLEN T-JUCTION, TURN LEFT INTO R559, CROSS POTCH ROAD. TURN LEFT INTO R558 TO LENZ/SYFERFONTEIN. PROCEED ON R558 LENS ROAD, CROSS OVER RAIL LINE AND TURN RIGHT INTO LENASIA DRIVE - INTO THE LENASIA STATION MAIN RANK ON THE LEFT. RETURN BACK THE SAME ROUTE

VARIOUS PICK-UPS AND DROP-OFFS ALONG THE ROAD TO AND FROM

- 1) AOGPGP0121618 2) T NGQUPHAZA 6710025798081 0
- 3) 19 BOXER STREET, BLYBANK, CARLETONVILLE, 2499 BLACK UNION OF SOUTHERN AFRICA TAXI OPERATORS

- 4) not available New OL
- 6)

5) 1 x 15 (Seating)

Gazette Number: GPGWR279(NEW APPLICATIONS) (02 May 2017)

7.1.) Proposed List of Routes

7.1.1.) Minibus taxi-type service

- 7.1.1.1. CARLETONVILLE MAIN TAXI RANK (Origin), Randfontein Station (Randfontein) (Destination) -GPWRDM(BUSATO)0101(10000M1000C110048559)FROM CARLTONVILLE MAIN TAXI RANK, LOAD, TURN RIGHT INTO ONYX DRIVE; TURN LEFT INTO ANNAN ROAD, TURN RIGHT INTO STATION STREET, EXITING INTO R501 ROAD TO RANDFONTEIN. TURN LEFT INTO MERCEDES STREET, TURN LEFT INTO FEDLER STREET, TURN LEFT INTO SECOND STREET AND TURN RIGHT INTO STATION STREET TAXI RANK, DROP OFF AND LOAD AND RETURN BACK TO CARLTONVILLE MAIN TAXI RANK THE SAME ROUTE
- 7.1.1.2. CARLETONVILLE MAIN TAXI RANK (Origin), MARABASTAD MAIN TAXI RANK (Destination) -GPWRDM(BUSATO)0106(10000M1000LO10048562)FROM CARLTONVILLE MAIN TAXI RANK, LOAD, TURN RIGHT INTO ONYX RYLAAN, TURN LEFT INTO ANNAN ROAD, PROCEED AND TURN LEFT INTO STATION STREET, TURN RIGHT INTO ADA STREET, PROCEED INTO R500, PROCEED INTO R47,TURN RIGHT INTO R24, PROCEED INTO R563,TURN LEFT INTO R47, PROCEED AND JOIN R28. TURN LEFT INTO R511, ENTER CHURCH STREET AND ENTER PRETORIA (MARABASTAD) TAXI RANK, DROP OFF AND LOAD, AND RETURN BACK THE SAME ROUTE TO CARLETONVILLE.
- 7.1.1.3. CARLETONVILLE MAIN TAXI RANK (Origin), EVATON TEMPORARY ALLOCATED TAXI RANK (Destination) -GPWRDM(BUSATO)0102(10000M1205SE10048565)FROM CARLTONVILLE MAIN TAXI RANK, LOAD TURN LEFT INTO OSMIUM STREET, TURN RIGHT INTO ANNAN ROAD, EXITING INTO R500 ROAD TO PARYS, TURN LEFT INTO RAATSAKRAAL ROAD AND TURN LEFT INTO GOLDEN HIGHWAY R553, TURN RIGHT INTO MOSHOESHOE STREET, TURN RIGHT INTO ADAMS STREET AND TURN LEFT INTO WEST STREET, ENTERING THE EVATON MAIN TAXI RANK, DROP OFF AND LOAD AND RETURN BACK TO CARLETONVILLE MAIN TAXI RANK.
- 7.1.1.4. CARLETONVILLE MAIN TAXI RANK (Origin), BLYBANK MAIN TAXI RANK (Destination) -GPWRDMBUSATO0103(10000M1001IE00050841)FROM CARLTONVILLE MAIN TAXI RANK, LOAD, TURN RIGHT INTO ONYX DRIVE, TURN LEFT INTO ANNAN ROAD, TURN RIGHT INTO STATION STREET, PROCEED AND JOIN R501, TURN RIGHT INTO SEALYHAM LAAN, TURN RIGHT INTO PELICAN STREET AND TURN RIGHT INTO QUAIL STREET, ENTER THE BLYBANK TAXI RANK ON QUAIL STREET, DROP OFF AND LOAD AND RETURN BACK TO CARLTONVILLE MAIN TAXI RANK ON THE SAME ROUTE

1) AOGPGP0121622 2) RM MASHISHI 6812070657087	3) 1810 SILA PLACE, WESTONARIA, RANDFONTEIN, 1759 KAGISO JHB BARA TRANSPORT SERVICES
4) not available New OL	5) 1 x 15 (Seating)
6)	Gazette Number: GPGWR279(NEW APPLICATIONS) (02 May 2017)

7.1.) Proposed List of Routes

7.1.1.) Minibus taxi-type service

7.1.1.1. LERATONG HOSPITAL MAIN TAXI RANK (Origin), JOHANNESBURG PARK CITY MAIN TAXI RANK (Destination) -GPWRDMKJBTS0601(1001H91001KS10053947)DEPART FROM LERATONG HOSPITAL MAIN TAXI RANK, TURN RIGHT INTO ADCOCK STREET, PROCEED TO THE INTERCECTION AND TURN LEFT INTO MAIN REEF ROAD, PROCEED PASS ROODEPOORT, PASS ROBERTSVILLE, PASS STORMHILL, PASS HIGH GATE SHOPPING CENTER, PROCEED WITH R41 PASS CRISIS, PAS FORDSBURG, PROCEDD PASS JHB CENTRAL POLICE STATION INTO MARKET STREET, TURN LEFT INTO SOUR STREET, PROCEED AND TURN RIGHT INTO BREE STREE, PROCEED AND TURN LEFT INTO RISSIK STREET, TURN RIGHT INTO DE VILLIERS STREET, TURN LEFT INTO WANDERES STREET, PROCEED INTO JHB PARK CITY MAIN TAXI RANK.

RETURN TRIP: TURN RIGHT INTO WONDERES STREET, TURN RIGHT INTO DE VILLIERS, TURN RIGHT INTO RISSKIK, PROCEED AND TURN LEFT INTO WOLMARANS STREET, PROCEED AND TURN RIGHT INTO MI SOUTH, TURN RIGHT INTO M2 WEST ROODEPORT, PROCEED INTO MAIN REEF ROAD AND TURN RIGHT INTO ADCOCK STREET AND TURN LEFT INTO LERATONG HOSPITAL MAIN TAXI RANK DURING THE TRIPS, BOTH TO AND FROM THERE ARE DROP OFFS AND LOADS.

7.1.1.2. KRUGERSDORP STATION MAIN TAXI RANK (Origin), JOHANNESBURG PARK CENTRAL TAXI RANK/JACK MINCER (Destination) - GPWRDMKJBTS0602(1000CE1001KS10053948)DEPART FROM KRUGERSDORP STATION MAIN TAXI RANK,TURN RIGHT INTO MARKET STREET, PROCEED AND TURN RIGHT INTO LUIPARD STREET, PROCEED INTO MAIN ROAD, PROCEED AND PASS LUIPARDSVLEI STATION, PROCEED AND TURN RIGHT INTO ONDERKKERS ROAD, PROCEED RIGHT UP TO BRAAMFONTEIN, PROCEED INTO SMITH STREET, TURN RIGHT

INTO HARRISON, TURN LEFT INTO DEVILLIERS, TURN LEFT INTO WONDERES AND LEFT INTO JHB PARK CITY MAIN TAXI RANK. BACK THE SAME ROUTE

DURING THE TRIPS, BOTH TO AND FROM THERE ARE DROP OFFS AND PICK-UPS, UP-TO AND AFTER HENDRIEK POTGIETER.

7.1.1.3. SWANNEVILLE (LUSAKA) EXT 2&3 MAIN TAXI RANK (Origin), JOHANNESBURG PARK CITY MAIN TAXI RANK (Destination) - GPWRDMKJBTS0603(1001HF1001KS10053949)DEPART FROM SWANNEVILLE (LUSAKA) EXT 2 AND 3, TURN RIGHT INTO THIRD AVENUE, PROCEED AND TURN LEFT INTO FIRST AVENUE, PROCEED AND TURN RIGHT INTO MAIN REEF ROAD RIGHT THROUGH TO JHB, PROCEED INTO MARKET STREET AND TURN LEFT INTO SOUR STREET, TURN RIGHT INTO BREE STREET AND TURN LEFT INTO RISSIK AND LEFT INTO WANDERES, TURN LEFT INTO THE PARK CITY MAIN TAXI RANK

RETURN TRIP:

FROM JHB PARK CITY MAIN TAXI RANK, TURN RIGHT INTO WANDERERS STREET, TURN RIGHT INTO DE VILIERS, TURN RIGHT INTO RISSIK STREET, PROCEED AND TURN LEFT INTO WOLMARANS STREET, PROCEED AND TURN RIGHT INTO M1 SOUTH, PROCEED AND TURN RIGHT INTO M2 WEST, PROCEED AND TURN LEFT INTO MAIN REEF ROAD STRAIGHT RIGHT THROUGH UNTILL YOU TURN LEFT INTO FIRST AVENUE, TURN RIGHT INTO THIRD AVENUE, TURN LEFT INTO THE SWANNEVILLE (LUSAKA) MAIN TAXI RANK EXT 2 AND 3

DURING THE TRIPS, BOTH TO AND FROM THERE ARE DROP OFFS AND PICK-UPS, UP-TO AND AFTER HIGH GATE SHOPPNG CENTER.

7.1.1.4. SWANEVILLE (LUSAKA) TEMPORARY ALLOCATED TAXI RANK AT THE BEGINNING OF SAN PIPER STREET (Origin), JOHANNESBURG PARK CITY MAIN TAXI RANK (Destination) -GPWRDMKJBTS0604(1001HF1001KS10053950)DEPART FROM SWANEVILLE(LUSAKA) TEMPORARY ALLOCATED TAXI RANK AT THE BEGINNING OF SAN PIPER STREET,PROCEED AND TURN RIGHT INTO GEBA STREET, PROCEED AND TURN RIGHT INTO MAIN REEF ROAD RIGHT THROUGH TO JHB, PROCEED INTO MARKET STREET AND TURN LEFT INTO SAUER STREET, TURN RIGHT INTO BREE STREET AND TURN LEFT INTO RISSIK, TURN RIGHT INTO DE VILLIERS AND LEFT INTO WANDERES, TURN LEFT INTO THE PARK CITY MAIN TAXI RANK

RETURN TRIP :

FROM JHB PARK CITY MAIN TAXI RANK, TURN RIGHT INTO WANDERERS STREET, TURN RIGHT INTO DE VILIERS, TURN RIGHT INTO RISSIK STREET, PROCEED AND TURN LEFT INTO WOLMARANS STREET, PROCEED AND TURN RIGHT INTO M1 SOUTH, PROCEED AND TURN RIGHT INTO M2 WEST, PROCEED AND TURN LEFT INTO MAIN REEF ROAD STRAIGHT RIGHT THROUGH UNTILL YOU TURN LEFT INTO GEBA STREET, TURN LEFT INTO SAN PIPER STREET,PROCEED TO SWANEVILLE (LUSAKA) TEMPORARY ALLOCATED TAXI RANK AT THE BEGINNING OF SAN PIPER STREET.

DURING THE TRIPS, BOTH TO AND FROM THERE ARE DROP OFFS AND PICK-UPS, UP-TO HIGHGATE AND AFTER HIGHGATE ON RETURN TRIPS.

- 7.1.1.5. LERATONG HOSPITAL MAIN TAXI RANK (Origin), BARAGWANATH MAIN TAXI RANK (JOHANNESBURG) (Destination) - GPWRDMKJBTS0605(1001FB1001GE10053951)DEPART FROM LERATONG HOSPITAL MAIN TAXI RANK, TURN RIGHT INTO ADCOCK ROAD, PROCEED INTO IMPALA ROAD RIGHT THROUGH UP TO PROTEA GLEN, TURN LEFT BOULEVARD ROAD, PROCEED TO MDLALOSE ROAD, TURN RIGHT INTO NDABA STREET, TURN LEFT INTO M68, PROCEED RIGHT THROUGH UP TO BARAGWANATH HOSPTAL MAIN TAXI RANK. RETURN USING SAME ROUTE DURING THE TRIPS TO BARAGWANATH HOSPITAL MAIN TAXI RANK THERE IS ONLY OFFLOADING AND PICK-UPS ON RETURN TRIPS ONLY.
- 7.1.1.6. SWANEVILLE (LUSAKA) TEMPORARY ALLOCATED TAXI RANK AT THE BEGINNING OF SAN PIPER STREET (Origin), BARAGWANATH MAIN TAXI RANK (JOHANNESBURG) (Destination) -GPWRDMKJBTS0606(1001HF1001GE10053952)DEPART FROM SWANNEVILLE (LUSAKA) TEMPORARY ALLOCATED TAXI RANK AT THE BEGINNING OF SAN PIPER STREET, PROCEED AND TURN RIGHT INTO MAIN REEF ROAD, PRCEED AND TURN LEFT INTO IMPALA ROAD RIGHT THROUGH UP TO PROTEA GLEN, TURN LEFT INTO BOULEVARD ROAD, PROCEED TO MDLALOSE ROAD, TURN RIGHT INTO INDABA DRIVE, TURN LEFT INTO M68, PROCEED RIGHT THROUGH UP TO BARAGWANATH HOSPTAL MAIN TAXI RANK. RETURN USING SAME ROUTE DURING THE TRIPS TO BARAGWANATH HOSPITAL MAIN TAXI RANK THERE IS ONLY OFFLOADING AND

DURING THE TRIPS TO BARAGWANATH HOSPITAL MAIN TAXI RANK THERE IS ONLY OFFLOADING AND PICK-UPS ON RETURN TRIPS ONLY.

- 7.1.1.7. LERATONG HOSPITAL MAIN TAXI RANK (Origin), LENASIA STATION MAIN TAXI RANK (Destination) -GPWRDMKJBTS0607(1001FB1001HJ10053953)DEPART FROM LERATONG MAIN TAXI RANK, TURN RIGHT INTO ADCOCK ROAD, ENTER INTO IMPALA ROAD, PROCEED INTO R558, PASS GREEN VILLAGE AND PROTEA GLEN T-JUCTION, TURN LEFT INTO R559, CROSS POTCH ROAD. TURN LEFT INTO R558 TO LENZ/SYFERFONTEIN. PROCEED ON R558 LENS ROAD, CROSS OVER RAIL LINE AND TURN RIGHT INTO LENASIA DRIVE - INTO THE LENASIA STATION MAIN RANK ON THE LEFT. VARIOUS PICK-UPS AND DROP-OFFS ALONG THE ROAD TO AND FROM
- 7.1.1.8. SWANEVILLE (LUSAKA) TEMPORARY ALLOCATED TAXI RANK AT THE BEGINNING OF SAN PIPER STREET (Origin), RANDFONTEIN MAIN TAXI RANK (Destination) - GPWRDMKJBTS0608(1001HF1001G510053954)FROM SWANEVILLE MAIN TAXI RANK ROAD PASS EXT 12, ENTER GEBA STREET INTO KAGISO AVENUE, TURN LEFT INTO MAIN REEF ROAD, R41, PROCEED AND TURN RIGHT INTO M13, ALTERNATIVELY STRAIGHT THROUGHT R41 UNTIL YOU ENTER OLD MAIN REEF ROAD, ENTER AZAADVILLE, TURN LEFT INTO TAJ MAHAL, TURN RIGHT INTO AZAADVILE AVE, TURN RIGHT INTO OLD MAIN REEF ROAD, PASS PONGWENI, TURN LEFT INTO MAIN REEF R28, TURN INTO CEMETRY RD, LEFT INTO RAILWAY STREET, TURN RIGHT INTO SUTHERLAND, TURN RIGHT INTO THE STATION MAIN TAXI RANK. RETURN BACK THE SAME ROUTE

DROP OFF IN AZAADVILLE ON FORWARD TRIP AND PICK UP ON RETURN TRIP.

7.1.1.9. SWANNEVILLE (LUSAKA) EXT 2&3 MAIN TAXI RANK (Origin), RANDFONTEIN STATION MAIN TAXI RANK (Destination) - GPWRDMKJBTS0609(1001HF1001G110053955)FORM SWANNEVILLE (LUSAKA) EXT2 & 3 MAIN TAXI RANK, TURN RIGHT INTO THIRD AVE, TURN LEFT INTO FIRST AVE, TURN LEFT INTO MAIN FEEF RD R41, PROCEED AND TURN LEFT INTO MALGHUM RD, PASS RANDFONTEIN POLICE STATION INTO SUTHERLAND AVE, TURN RIGHT INTO STATION RD INTO MAIN RANK

RETURN ROUTE: FROM THE STATION MAIN RANK TURN LEFT INTPO STATION MAIN RD, ENTER RAILWAY STREET, TURN RIGHT INTO 9TH STREET TURN LEFT INTO MAIN REEF RD R28, TURN RIGHT INTO MAIN REEF RD R41, TURN RIGHT INTO FIRST AVE, TURN RIGHT INTO THIRD AVE AND ENTER THE MAIN RANK

FROM MALGHUM RD DROP OFF ONLY ALONG THE RD ON THE FOWARD TRI, BACK TRIPS PICK-UPS ONLY AS FROM R41

7.1.1.1 SWANNEVILLE (LUSAKA) EXT 2&3 MAIN TAXI RANK (Origin), KRUGERSDORP PRETORIA STREET MAIN TAXI RANK (Destination) - GPWRDMKJBTS0610(1001HF1001GA00053956)FROM SWANNEVILLE (LUSAKA) MAIN TAXI RANK EXT 2 & 3, TURN RIGHT INTO FIRST AVENUE, PROCEED TO THE T-JUNCTION AND TURN RIGHT INTO R41, TURN LEFT INTO M13, PROCEED TO R28 AND TURN LEFT, TURN RIGHT INTO MONUMENT STREET, TURN RIGHT INTO KRUGER STREET, TURN LEFT INTO COMMISSIONER STREET, TURN RIGHT INTO FOUNTAIN STREET AND ENTER THE KRUGERSDORP PRETORIA STREET MAIN TAXI RANK.

RETURN TRIP

FROM KRUGERSDORP PRETORIA STREET MAIN TAXI RANK, TURN LEFT INTO PRETOIA STREET, TURN RIGHT INTO PARDEKRAAL AVENUE, PROCEED TO M13, TURN RIGHT INTO MAIN REEF RD R41, TURN LEFT INTO FIRST AVE, TURN RIGHT INTO THIRD AVE LEADING TO THE SWANNEVILLE (LUSAKA) MAIN TAXI RANK EXT 2 AND 3

FORWAD PICK UP ALONG THE ROUTE TO KRUGERSDORP, ON RETURN TRIP START PICK UP FROM M13.

7.1.1.1 SWANEVILLE (LUSAKA) TEMPORARY ALLOCATED TAXI RANK AT THE BEGINNING OF SAN PIPER STREET (Origin), LERATONG HOSPITAL MAIN TAXI RANK (Destination) -GPWRDMKJBTS0611(1001HF1001FB00053957)FROM SWANEVILLE (LUSAKA) TEMPORARY ALLOCATED TAXI RANKB AT THE BEGINNING OF SAN PIPER STREET , ENTER SAN PIPER, PASS EXT 12, TURN RIGHT GEBA STREET, TURN RIGHT INTO MAIN REEF RD R41, TURN LEFT INTO ADCOCK, TURN LEFT INTO THE LERATONG HOSPITAL MAIN TAXI RANK

FROM, TURN RIGHT INTO ADCOCK, TURN RIGHT INTO MAIN REEF RD R41, TURN LEFT INTO GEBA TREET, TURN LEFT INTO SAN PIPER AND ENTER THE SWANNEVILLVE (LUSAKA) TEMPORARY ALLOCATED MAIN TAXI RANK AT THE BEGINING LEFT ONTO SWANEVILLE ROAD VIA EXTENSION 12, TURN RIGHT INTO MAIN REEF ROAD R41,TURN LEFT INTO IMPALA ROAD RANK ON THE LEFT SIDE SAME IN RETURN.

PICK UP ON FORWARD TRIP AND RETURN TRIP ALONG THE ROUTE

7.1.1.1 SWANNEVILLE (LUSAKA) EXT 2&3 MAIN TAXI RANK (Origin), LERATONG HOSPITAL MAIN TAXI RANK (Destination)

- GPWRDMKJBTS0612(1001HF1001FB00053958)FROM SWANNEVILLE (LUSAKA) MAIN TAXI RANK EXT 2 & 3 , TURN RIGHT INTO 3RD, TURN LEFT INTO 1ST AVE, TURN RIGHT INTO R41 MAIN REEF RD, PASS EXT12, PROCEED TO LERATONG HOSPITAL, TURN LEFT INTO ADCOCK, TURN LEFT INTO LERATONG HOSPITAL MAIN TAXI RANK

RETURN ROUTE,

FROM THE LERATON HOSPITAL MAIN TAXI RANK, TURN RIGHT INTO ADCOCK, TURN RIGHT INTO MAIN REEF R41, PROCEED ALONG R41, TURN LEFT INTO 1ST, TURN RIGHT INTO 3RD AVE AND ENTER ENTER SWANNEVILLE (LUSAKA) MAIN TAXI RANK EXT 2 & 3

FORWARD AND RETURN TRIPS DROP OFFS AND PICK UPS ALONG THE ROUTE

7.1.1.1 SWANEVILLE (LUSAKA) TEMPORARY ALLOCATED TAXI RANK AT THE BEGINNING OF SAN PIPER STREET (Origin), ROODEPOORT AT LAPIES TEMPORARY TAXI RANK IN VAN WYK STREET (Destination) -GPWRDMKJBTS0613(1001HF1001HI10053959)FROM SWANNEVILLE TEMPORARY ALLOCATED TAXI RANK AT THE BEGINNING OF SAN PIPER STREET, PROCEED AND TURN RIGHT INTO GEBA STREET, PASS EXT 12 TURN RIGHT INTO MAIN REEF RD R41, PASS WITPOORTJIE INTO ROODEPOORT, TURN LEFT INTO DURBAN DEEP CROSSING INTO GUSTAV RD, TURN LEFT INTO GOUD, JOIN HADEL STREET, TURN RIGHT INTO PRESIDENT SQUARE STREET, JOIN VAN WYK, ENTER TEMPORARY RANK AT CONER VAN WYK AND GOVERNMENT STREETS,

RETURN,

FROM ROODEPOORT AT LAPIES TEMPORARY TAXI RAXI RANK IN VAN WYK STREET TURN RIGHT INTO GOV STREET, TURN RIGHT INTO MARE STREET, TURN LEFT INTO GUSTAV, TURN RIGHT INTO MAIN REEF RD R41, PROCEED ALONG R41, TURN LEFT INTO GEBA STREET, TURN LEFT INTO SAN PIPER AND ENTER SWANNEVILLE TEMPORARY ALLOCATED TAXI RANK AT THE BEGINNING OF SAN PIPER STREET

PICK UPS AND DROP OFFS ON BOTH FORWARD AND RETURN TRIPS ALONG THE ROUTE

7.1.1.1 TSEPISONG LOCATION EXT 1 MAIN TAXI RANK (Origin), JOHANNESBURG (FRAZER STREET) TEMPORARY ALLOCATED STREET (Destination) - GPWRDMKJBTS0616(1001HI1001RY00053963)FROM TSIPISONG LOCATION EXT 1 MAIN TAXI RANK, PROCEED TO EXT 2 MAIN RANK PICK UP POINT, PROCEED AND TURN LEFT INTO TO IMPALA RD, TURN RIGHT INTO MAIN REEF RD, PROCEED PASS ROODEPOORT, PASS ROBERTSVILLE, PASS STORMHILL, PASS HIGH GATE SHOPPING CENTER, PROCEED WITH R41 PASS CRISIS, PAS FORDSBURG, PROCEDD PASS JHB CENTRAL POLICE STATION INTO MARKET STREET, TURN LEFT INTO SOUR STREET, PROCEED AND TURN RIGHT INTO BREE STREET, TURN RIGHT INTO FRAZER STREET, ENTER TEMPORARY ALLOCATED TAXI RANK.

RETURN TRIP, TURN RIGHT INTO JEPPE, TURN RIGHT INTO SAUER STREET, STRAIGHT ALONG QUEEN ELIZABERTH BRIDGE, PROCEED AND TURN LEFT INTO WOLMARANS STREET, PROCEED AND TURN RIGHT INTO MI SOUTH, TURN RIGHT INTO M2 WEST ROODEPORT, PROCEED INTO MAIN REEF ROAD. TURN LEFT INTO IMPALA AND RIGHT INTO TSEPISONG LOCATION EXT 2 PICK UP POINT AND PROCEED TO EXT 1 MAIN TAXI RANK.

ON BACKWARD TRIP PICK UP FROM HIGHGATE, FORWARD TRIP ONLY OFFLOAD FROM HIGHGATE TO JHB

7.1.1.1 TSEPISONG LOCATION EXT 1 MAIN TAXI RANK (Origin), LENASIA MAIN TAXI RANK (Destination) -GPWRDMKJBTS0617(1001HI1001HJ00053964)FROM TSEPISONG LOCATION EXT 1 MAIN TAXI RANK, PROCEED TO EXT 2 MAIN RANK PICK UP POINT, ENTER INTO IMPALA ROAD,PROCEED INTO R558, PASS GREEN VILLAGE AND PROTEA GLEN T-JUCTION, TURN LEFT INTO R559, CROSS POTCH ROAD. TURN LEFT INTO R558 TO LENZ/SYFERFONTEIN. PROCEED ON R558 LENS ROAD, CROSS OVER RAIL LINE AND TURN RIGHT INTO LENASIA DRIVE - INTO THE LENASIA STATION MAIN RANK ON THE LEFT. RETURN BACK THE SAME ROUTE

VARIOUS PICK-UPS AND DROP-OFFS ALONG THE ROAD TO AND FROM

7.1.1.1 SWANNEVILLE (LUSAKA) EXT 2&3 MAIN TAXI RANK (Origin), KRUGERSDORP (PRETORIUS STREET) TAXI RANK (Destination) - GPWRDMKJBTS0614(1001HF1000CE00053960)FROM RIETVLEI EXT 1 VIA EXT 2 & 3, TURN RIGHT INTO MAIN REEF ROAD, LEFT INTO K13 TO KRUGERSDORP, PRETORIUS STREET TAXI RANK. SAME IN RETURN

CANCELLED REFER TO ROUTE WRDM0152

7.1.1.1 TSEPISONG LOCATION EXT 1 MAIN TAXI RANK (Origin), BARAGWANATH MAIN TAXI RANK (JOHANNESBURG) (Destination) - GPWRDMKJBTS0615(1001HI1001GE00053962)FROM TSEPISONG LOCATION EXT 1 MAIN TAXI

RANK, PROCEED TO EXT 2 MAIN RANK PICK UP POINT,

PROCEED INTO IMPALA ROAD RIGHT THROUGH UP TO PROTEA GLEN, TURN LEFT INTO BOULEVARD ROAD, PROCEED TO MDLALOSE ROAD, TURN RIGHT INTO NDABA STREET, TURN LEFT INTO M68, PROCEED RIGHT THROUGH UP TO BARAGWANATH HOSPTAL MAIN TAXI RANK. RETURN USING SAME ROUTE

DURING THE TRIPS TO BARAGWANATH HOSPITAL MAIN TAXI RANK THERE IS ONLY OFFLOADING AND PICK-UPS ON RETURN TRIPS ONLY.

1) AOGPGP0121622 2) RM MASHISHI 6812070657087	3) 1810 SILA PLACE, WESTONARIA, RANDFONTEIN,
6	1759 KAGISO JHB BARA TRANSPORT SERVICES
4) not available New OL6)	5) 1 x 15 (Seating) Gazette Number: GPGWR279(NEW APPLICATIONS) (02 May 2017)

7.1.) Proposed List of Routes

7.1.1.) Minibus taxi-type service

7.1.1.1. TSEPISONG LOCATION EXT 1 MAIN TAXI RANK (Origin), BARAGWANATH MAIN TAXI RANK (JOHANNESBURG) (Destination) - GPWRDMKJBTS0615(1001HI1001GE00053962)FROM TSEPISONG LOCATION EXT 1 MAIN TAXI RANK, PROCEED TO EXT 2 MAIN RANK PICK UP POINT, PROCEED INTO IMPALA ROAD RIGHT THROUGH UP TO PROTEA GLEN, TURN LEFT INTO BOULEVARD ROAD, PROCEED TO MDLALOSE ROAD, TURN RIGHT INTO NDABA STREET, TURN LEFT INTO M68, PROCEED RIGHT THROUGH UP TO BARAGWANATH HOSPTAL MAIN TAXI RANK. RETURN USING SAME ROUTE DURING THE TRIPS TO BARAGWANATH HOSPITAL MAIN TAXI RANK THERE IS ONLY OFFLOADING AND PICK-UPS ON RETURN TRIPS ONLY.

7.1.1.2. TSEPISONG LOCATION EXT 1 MAIN TAXI RANK (Origin), JOHANNESBURG (FRAZER STREET) TEMPORARY ALLOCATED STREET (Destination) - GPWRDMKJBTS0616(1001HI1001RY00053963)FROM TSIPISONG LOCATION EXT 1 MAIN TAXI RANK, PROCEED TO EXT 2 MAIN RANK PICK UP POINT, PROCEED AND TURN LEFT INTO TO IMPALA RD, TURN RIGHT INTO MAIN REEF RD, PROCEED PASS ROODEPOORT, PASS ROBERTSVILLE, PASS STORMHILL, PASS HIGH GATE SHOPPING CENTER, PROCEED WITH R41 PASS CRISIS, PAS FORDSBURG, PROCEDD PASS JHB CENTRAL POLICE STATION INTO MARKET STREET, TURN LEFT INTO SOUR STREET, PROCEED AND TURN RIGHT INTO BREE STREET, TURN RIGHT INTO FRAZER STREET, ENTER TEMPORARY ALLOCATED TAXI RANK.

RETURN TRIP, TURN RIGHT INTO JEPPE, TURN RIGHT INTO SAUER STREET, STRAIGHT ALONG QUEEN ELIZABERTH BRIDGE, PROCEED AND TURN LEFT INTO WOLMARANS STREET, PROCEED AND TURN RIGHT INTO MI SOUTH, TURN RIGHT INTO M2 WEST ROODEPORT, PROCEED INTO MAIN REEF ROAD. TURN LEFT INTO IMPALA AND RIGHT INTO TSEPISONG LOCATION EXT 2 PICK UP POINT AND PROCEED TO EXT 1 MAIN TAXI RANK.

ON BACKWARD TRIP PICK UP FROM HIGHGATE, FORWARD TRIP ONLY OFFLOAD FROM HIGHGATE TO JHB

7.1.1.3. SWANEVILLE (LUSAKA) TEMPORARY ALLOCATED TAXI RANK AT THE BEGINNING OF SAN PIPER STREET (Origin), BARAGWANATH MAIN TAXI RANK (JOHANNESBURG) (Destination) -GPWRDMKJBTS0606(1001HF1001GE10053952)DEPART FROM SWANNEVILLE (LUSAKA) TEMPORARY ALLOCATED TAXI RANK AT THE BEGINNING OF SAN PIPER STREET, PROCEED AND TURN RIGHT INTO MAIN REEF ROAD, PRCEED AND TURN LEFT INTO IMPALA ROAD RIGHT THROUGH UP TO PROTEA GLEN, TURN LEFT INTO BOULEVARD ROAD, PROCEED TO MDLALOSE ROAD, TURN RIGHT INTO INDABA DRIVE, TURN LEFT INTO M68, PROCEED RIGHT THROUGH UP TO BARAGWANATH HOSPTAL MAIN TAXI RANK. RETURN USING SAME ROUTE DURING THE TRIPS TO BARAGWANATH HOSPITAL MAIN TAXI RANK THERE IS ONLY OFFLOADING AND PICK-UPS ON RETURN TRIPS ONLY.

7.1.1.4. LERATONG HOSPITAL MAIN TAXI RANK (Origin), LENASIA STATION MAIN TAXI RANK (Destination) -GPWRDMKJBTS0607(1001FB1001HJ10053953)DEPART FROM LERATONG MAIN TAXI RANK, TURN RIGHT INTO ADCOCK ROAD, ENTER INTO IMPALA ROAD, PROCEED INTO R558, PASS GREEN VILLAGE AND PROTEA GLEN T-JUCTION, TURN LEFT INTO R559, CROSS POTCH ROAD. TURN LEFT INTO R558 TO LENZ/SYFERFONTEIN. PROCEED ON R558 LENS ROAD, CROSS OVER RAIL LINE AND TURN RIGHT INTO LENASIA DRIVE - INTO THE LENASIA STATION MAIN RANK ON THE LEFT. VARIOUS PICK-UPS AND DROP-OFFS ALONG THE ROAD TO AND FROM

7.1.1.5. TSEPISONG LOCATION EXT 1 MAIN TAXI RANK (Origin), LENASIA MAIN TAXI RANK (Destination) -GPWRDMKJBTS0617(1001HI1001HJ00053964)FROM TSEPISONG LOCATION EXT 1 MAIN TAXI RANK, PROCEED TO EXT 2 MAIN RANK PICK UP POINT, ENTER INTO IMPALA ROAD,PROCEED INTO R558, PASS GREEN VILLAGE AND PROTEA GLEN T-JUCTION, TURN LEFT INTO R559, CROSS POTCH ROAD. TURN LEFT INTO R558 TO LENZ/SYFERFONTEIN. PROCEED ON R558 LENS ROAD, CROSS OVER RAIL LINE AND TURN RIGHT INTO LENASIA DRIVE - INTO THE LENASIA STATION MAIN RANK ON THE LEFT. RETURN BACK THE SAME ROUTE

VARIOUS PICK-UPS AND DROP-OFFS ALONG THE ROAD TO AND FROM

7.1.1.6. SWANEVILLE (LUSAKA) TEMPORARY ALLOCATED TAXI RANK AT THE BEGINNING OF SAN PIPER STREET (Origin), ROODEPOORT AT LAPIES TEMPORARY TAXI RANK IN VAN WYK STREET (Destination) -GPWRDMKJBTS0613(1001HF1001HI10053959)FROM SWANNEVILLE TEMPORARY ALLOCATED TAXI RANK AT THE BEGINNING OF SAN PIPER STREET , PROCEED AND TURN RIGHT INTO GEBA STREET, PASS EXT 12 TURN RIGHT INTO MAIN REEF RD R41, PASS WITPOORTJIE INTO ROODEPOORT, TURN LEFT INTO DURBAN DEEP CROSSING INTO GUSTAV RD, TURN LEFT INTO GOUD, JOIN HADEL STREET, TURN RIGHT INTO PRESIDENT SQUARE STREET, JOIN VAN WYK, ENTER TEMPORARY RANK AT CONER VAN WYK AND GOVERNMENT STREETS,

RETURN,

FROM ROODEPOORT AT LAPIES TEMPORARY TAXI RAXI RANK IN VAN WYK STREET TURN RIGHT INTO GOV STREET, TURN RIGHT INTO MARE STREET, TURN LEFT INTO GUSTAV, TURN RIGHT INTO MAIN REEF RD R41, PROCEED ALONG R41, TURN LEFT INTO GEBA STREET, TURN LEFT INTO SAN PIPER AND ENTER SWANNEVILLE TEMPORARY ALLOCATED TAXI RANK AT THE BEGINNING OF SAN PIPER STREET

PICK UPS AND DROP OFFS ON BOTH FORWARD AND RETURN TRIPS ALONG THE ROUTE

7.1.1.7. SWANNEVILLE (LUSAKA) EXT 2&3 MAIN TAXI RANK (Origin), KRUGERSDORP (PRETORIUS STREET) TAXI RANK (Destination) - GPWRDMKJBTS0614(1001HF1000CE00053960)FROM RIETVLEI EXT 1 VIA EXT 2 & 3, TURN RIGHT INTO MAIN REEF ROAD, LEFT INTO K13 TO KRUGERSDORP, PRETORIUS STREET TAXI RANK. SAME IN RETURN

CANCELLED REFER TO ROUTE WRDM0152

7.1.1.8. SWANEVILLE (LUSAKA) TEMPORARY ALLOCATED TAXI RANK AT THE BEGINNING OF SAN PIPER STREET (Origin), RANDFONTEIN MAIN TAXI RANK (Destination) - GPWRDMKJBTS0608(1001HF1001G510053954)FROM SWANEVILLE MAIN TAXI RANK ROAD PASS EXT 12, ENTER GEBA STREET INTO KAGISO AVENUE, TURN LEFT INTO MAIN REEF ROAD, R41, PROCEED AND TURN RIGHT INTO M13, ALTERNATIVELY STRAIGHT THROUGHT R41 UNTIL YOU ENTER OLD MAIN REEF ROAD, ENTER AZAADVILLE, TURN LEFT INTO TAJ MAHAL, TURN RIGHT INTO AZAADVILE AVE, TURN RIGHT INTO OLD MAIN REEF ROAD, PASS PONGWENI, TURN LEFT INTO MAIN REEF R28, TURN INTO CEMETRY RD, LEFT INTO RAILWAY STREET, TURN RIGHT INTO SUTHERLAND, TURN RIGHT INTO THE STATION MAIN TAXI RANK. RETURN BACK THE SAME ROUTE.

DROP OFF IN AZAADVILLE ON FORWARD TRIP AND PICK UP ON RETURN TRIP.

7.1.1.9. SWANNEVILLE (LUSAKA) EXT 2&3 MAIN TAXI RANK (Origin), RANDFONTEIN STATION MAIN TAXI RANK (Destination) - GPWRDMKJBTS0609(1001HF1001G110053955)FORM SWANNEVILLE (LUSAKA) EXT2 & 3 MAIN TAXI RANK, TURN RIGHT INTO THIRD AVE, TURN LEFT INTO FIRST AVE, TURN LEFT INTO MAIN FEEF RD R41, PROCEED AND TURN LEFT INTO MALGHUM RD, PASS RANDFONTEIN POLICE STATION INTO SUTHERLAND AVE, TURN RIGHT INTO STATION RD INTO MAIN RANK

RETURN ROUTE: FROM THE STATION MAIN RANK TURN LEFT INTPO STATION MAIN RD, ENTER RAILWAY STREET, TURN RIGHT INTO 9TH STREET TURN LEFT INTO MAIN REEF RD R28, TURN RIGHT INTO MAIN REEF RD R41, TURN RIGHT INTO FIRST AVE, TURN RIGHT INTO THIRD AVE AND ENTER THE MAIN RANK

FROM MALGHUM RD DROP OFF ONLY ALONG THE RD ON THE FOWARD TRI, BACK TRIPS PICK-UPS ONLY AS FROM R41

7.1.1.1 SWANNEVILLE (LUSAKA) EXT 2&3 MAIN TAXI RANK (Origin), KRUGERSDORP PRETORIA STREET MAIN TAXI RANK (Destination) - GPWRDMKJBTS0610(1001HF1001GA00053956)FROM SWANNEVILLE (LUSAKA) MAIN TAXI RANK EXT 2 & 3, TURN RIGHT INTO FIRST AVENUE, PROCEED TO THE T-JUNCTION AND TURN RIGHT INTO R41, TURN LEFT INTO M13, PROCEED TO R28 AND TURN LEFT, TURN RIGHT INTO MONUMENT STREET, TURN RIGHT INTO KRUGER STREET, TURN LEFT INTO COMMISSIONER STREET, TURN RIGHT INTO FOUNTAIN

STREET AND ENTER THE KRUGERSDORP PRETORIA STREET MAIN TAXI RANK.

RETURN TRIP

FROM KRUGERSDORP PRETORIA STREET MAIN TAXI RANK, TURN LEFT INTO PRETOIA STREET, TURN RIGHT INTO PARDEKRAAL AVENUE, PROCEED TO M13, TURN RIGHT INTO MAIN REEF RD R41, TURN LEFT INTO FIRST AVE, TURN RIGHT INTO THIRD AVE LEADING TO THE SWANNEVILLE (LUSAKA) MAIN TAXI RANK EXT 2 AND 3

FORWAD PICK UP ALONG THE ROUTE TO KRUGERSDORP, ON RETURN TRIP START PICK UP FROM M13.

7.1.1.1 SWANEVILLE (LUSAKA) TEMPORARY ALLOCATED TAXI RANK AT THE BEGINNING OF SAN PIPER STREET (Origin), LERATONG HOSPITAL MAIN TAXI RANK (Destination) -GPWRDMKJBTS0611(1001HF1001FB00053957)FROM SWANEVILLE (LUSAKA) TEMPORARY ALLOCATED TAXI RANKB AT THE BEGINNING OF SAN PIPER STREET , ENTER SAN PIPER, PASS EXT 12, TURN RIGHT GEBA STREET, TURN RIGHT INTO MAIN REEF RD R41, TURN LEFT INTO ADCOCK, TURN LEFT INTO THE LERATONG HOSPITAL MAIN TAXI RANK

FROM, TURN RIGHT INTO ADCOCK, TURN RIGHT INTO MAIN REEF RD R41, TURN LEFT INTO GEBA TREET, TURN LEFT INTO SAN PIPER AND ENTER THE SWANNEVILLVE (LUSAKA) TEMPORARY ALLOCATED MAIN TAXI RANK AT THE BEGINING LEFT ONTO SWANEVILLE ROAD VIA EXTENSION 12, TURN RIGHT INTO MAIN REEF ROAD R41, TURN LEFT INTO

LEFT ONTO SWANEVILLE ROAD VIA EXTENSION 12, TURN RIGHT INTO MAIN REEF ROAD R41, TURN LEFT INTO IMPALA ROAD RANK ON THE LEFT SIDE SAME IN RETURN.

PICK UP ON FORWARD TRIP AND RETURN TRIP ALONG THE ROUTE

7.1.1.1 SWANNEVILLE (LUSAKA) EXT 2&3 MAIN TAXI RANK (Origin), LERATONG HOSPITAL MAIN TAXI RANK (Destination) - GPWRDMKJBTS0612(1001HF1001FB00053958)FROM SWANNEVILLE (LUSAKA) MAIN TAXI RANK EXT 2 & 3 , TURN RIGHT INTO 3RD, TURN LEFT INTO 1ST AVE, TURN RIGHT INTO R41 MAIN REEF RD, PASS EXT12, PROCEED TO LERATONG HOSPITAL, TURN LEFT INTO ADCOCK, TURN LEFT INTO LERATONG HOSPITAL MAIN TAXI RANK

RETURN ROUTE,

FROM THE LERATON HOSPITAL MAIN TAXI RANK, TURN RIGHT INTO ADCOCK, TURN RIGHT INTO MAIN REEF R41, PROCEED ALONG R41, TURN LEFT INTO 1ST, TURN RIGHT INTO 3RD AVE AND ENTER ENTER SWANNEVILLE (LUSAKA) MAIN TAXI RANK EXT 2 & 3

FORWARD AND RETURN TRIPS DROP OFFS AND PICK UPS ALONG THE ROUTE

7.1.1.1 KRUGERSDORP STATION MAIN TAXI RANK (Origin), JOHANNESBURG PARK CENTRAL TAXI RANK/JACK MINCER (Destination) - GPWRDMKJBTS0602(1000CE1001KS10053948)DEPART FROM KRUGERSDORP STATION MAIN TAXI RANK,TURN RIGHT INTO MARKET STREET, PROCEED AND TURN RIGHT INTO LUIPARD STREET, PROCEED INTO MAIN ROAD, PROCEED AND PASS LUIPARDSVLEI STATION, PROCEED AND TURN RIGHT INTO ONDERKKERS ROAD, PROCEED RIGHT UP TO BRAAMFONTEIN, PROCEED INTO SMITH STREET, TURN RIGHT INTO HARRISON, TURN LEFT INTO DEVILLIERS, TURN LEFT INTO WONDERES AND LEFT INTO JHB PARK CITY MAIN TAXI RANK. BACK THE SAME ROUTE

DURING THE TRIPS, BOTH TO AND FROM THERE ARE DROP OFFS AND PICK-UPS, UP-TO AND AFTER HENDRIEK POTGIETER.

7.1.1.1 SWANNEVILLE (LUSAKA) EXT 2&3 MAIN TAXI RANK (Origin), JOHANNESBURG PARK CITY MAIN TAXI RANK (Destination) - GPWRDMKJBTS0603(1001HF1001KS10053949)DEPART FROM SWANNEVILLE (LUSAKA) EXT 2 AND 3, TURN RIGHT INTO THIRD AVENUE, PROCEED AND TURN LEFT INTO FIRST AVENUE, PROCEED AND TURN RIGHT INTO MAIN REEF ROAD RIGHT THROUGH TO JHB, PROCEED INTO MARKET STREET AND TURN LEFT INTO SOUR STREET, TURN RIGHT INTO BREE STREET AND TURN LEFT INTO RISSIK AND LEFT INTO WANDERES, TURN LEFT INTO THE PARK CITY MAIN TAXI RANK

RETURN TRIP :

FROM JHB PARK CITY MAIN TAXI RANK, TURN RIGHT INTO WANDERERS STREET, TURN RIGHT INTO DE VILIERS, TURN RIGHT INTO RISSIK STREET, PROCEED AND TURN LEFT INTO WOLMARANS STREET, PROCEED AND TURN RIGHT INTO M1 SOUTH, PROCEED AND TURN RIGHT INTO M2 WEST, PROCEED AND TURN LEFT INTO MAIN REEF ROAD STRAIGHT RIGHT THROUGH UNTILL YOU TURN LEFT INTO FIRST AVENUE, TURN RIGHT INTO THIRD AVENUE, TURN LEFT INTO THE SWANNEVILLE (LUSAKA) MAIN TAXI RANK EXT 2 AND 3

DURING THE TRIPS, BOTH TO AND FROM THERE ARE DROP OFFS AND PICK-UPS, UP-TO AND AFTER HIGH GATE SHOPPNG CENTER.

7.1.1.1 SWANEVILLE (LUSAKA) TEMPORARY ALLOCATED TAXI RANK AT THE BEGINNING OF SAN PIPER STREET (Origin), JOHANNESBURG PARK CITY MAIN TAXI RANK (Destination) -GPWRDMKJBTS0604(1001HF1001KS10053950)DEPART FROM SWANEVILLE(LUSAKA) TEMPORARY ALLOCATED TAXI RANK AT THE BEGINNING OF SAN PIPER STREET,PROCEED AND TURN RIGHT INTO GEBA STREET, PROCEED AND TURN RIGHT INTO MAIN REEF ROAD RIGHT THROUGH TO JHB, PROCEED INTO MARKET STREET AND TURN LEFT INTO SAUER STREET, TURN RIGHT INTO BREE STREET AND TURN LEFT INTO RISSIK, TURN RIGHT INTO DE VILLIERS AND LEFT INTO WANDERES, TURN LEFT INTO THE PARK CITY MAIN TAXI RANK

RETURN TRIP :

FROM JHB PARK CITY MAIN TAXI RANK, TURN RIGHT INTO WANDERERS STREET, TURN RIGHT INTO DE VILIERS, TURN RIGHT INTO RISSIK STREET, PROCEED AND TURN LEFT INTO WOLMARANS STREET, PROCEED AND TURN RIGHT INTO M1 SOUTH, PROCEED AND TURN RIGHT INTO M2 WEST, PROCEED AND TURN LEFT INTO MAIN REEF ROAD STRAIGHT RIGHT THROUGH UNTILL YOU TURN LEFT INTO GEBA STREET, TURN LEFT INTO SAN PIPER STREET,PROCEED TO SWANEVILLE (LUSAKA) TEMPORARY ALLOCATED TAXI RANK AT THE BEGINNING OF SAN PIPER STREET.

DURING THE TRIPS, BOTH TO AND FROM THERE ARE DROP OFFS AND PICK-UPS, UP-TO HIGHGATE AND AFTER HIGHGATE ON RETURN TRIPS.

- 7.1.1.1 LERATONG HOSPITAL MAIN TAXI RANK (Origin), BARAGWANATH MAIN TAXI RANK (JOHANNESBURG) (Destination) - GPWRDMKJBTS0605(1001FB1001GE10053951)DEPART FROM LERATONG HOSPITAL MAIN TAXI RANK, TURN RIGHT INTO ADCOCK ROAD, PROCEED INTO IMPALA ROAD RIGHT THROUGH UP TO PROTEA GLEN, TURN LEFT BOULEVARD ROAD, PROCEED TO MDLALOSE ROAD, TURN RIGHT INTO NDABA STREET, TURN LEFT INTO M68, PROCEED RIGHT THROUGH UP TO BARAGWANATH HOSPTAL MAIN TAXI RANK. RETURN USING SAME ROUTE DURING THE TRIPS TO BARAGWANATH HOSPITAL MAIN TAXI RANK THERE IS ONLY OFFLOADING AND PICK-UPS ON RETURN TRIPS ONLY.
- 7.1.1.1 LERATONG HOSPITAL MAIN TAXI RANK (Origin), JOHANNESBURG PARK CITY MAIN TAXI RANK (Destination) -GPWRDMKJBTS0601(1001H91001KS10053947)DEPART FROM LERATONG HOSPITAL MAIN TAXI RANK, TURN RIGHT INTO ADCOCK STREET, PROCEED TO THE INTERCECTION AND TURN LEFT INTO MAIN REEF ROAD, PROCEED PASS ROODEPOORT, PASS ROBERTSVILLE, PASS STORMHILL, PASS HIGH GATE SHOPPING CENTER, PROCEED WITH R41 PASS CRISIS, PAS FORDSBURG, PROCEDD PASS JHB CENTRAL POLICE STATION INTO MARKET STREET, TURN LEFT INTO SOUR STREET, PROCEED AND TURN RIGHT INTO BREE STREE, PROCEED AND TURN LEFT INTO RISSIK STREET, TURN RIGHT INTO DE VILLIERS STREET, TURN LEFT INTO WANDERES STREET, PROCEED INTO JHB PARK CITY MAIN TAXI RANK.

RETURN TRIP: TURN RIGHT INTO WONDERES STREET, TURN RIGHT INTO DE VILLIERS, TURN RIGHT INTO RISSKIK, PROCEED AND TURN LEFT INTO WOLMARANS STREET, PROCEED AND TURN RIGHT INTO MI SOUTH, TURN RIGHT INTO M2 WEST ROODEPORT, PROCEED INTO MAIN REEF ROAD AND TURN RIGHT INTO ADCOCK STREET AND TURN LEFT INTO LERATONG HOSPITAL MAIN TAXI RANK DURING THE TRIPS, BOTH TO AND FROM THERE ARE DROP OFFS AND LOADS.

1) AOGPGP0121623 2) RM MASHISHI 6812070657087 0	3) 1810 SILA PLACE, WESTONARIA, RANDFONTEIN, 1759 KAGISO JHB BARA TRANSPORT SERVICES
4) not available New OL	5) 1 x 15 (Seating)
6)	Gazette Number: GPGWR279(NEW APPLICATIONS) (02 May 2017)

7.1.) Proposed List of Routes

7.1.1.) Minibus taxi-type service

7.1.1.1. LERATONG HOSPITAL MAIN TAXI RANK (Origin), JOHANNESBURG PARK CITY MAIN TAXI RANK (Destination) -GPWRDMKJBTS0601(1001H91001KS10053947)DEPART FROM LERATONG HOSPITAL MAIN TAXI RANK, TURN RIGHT INTO ADCOCK STREET, PROCEED TO THE INTERCECTION AND TURN LEFT INTO MAIN REEF ROAD, PROCEED PASS ROODEPOORT, PASS ROBERTSVILLE, PASS STORMHILL, PASS HIGH GATE SHOPPING CENTER, PROCEED WITH R41 PASS CRISIS, PAS FORDSBURG, PROCEDD PASS JHB CENTRAL POLICE STATION INTO MARKET STREET, TURN LEFT INTO SOUR STREET, PROCEED AND TURN RIGHT INTO BREE STREE, PROCEED AND TURN LEFT INTO RISSIK STREET, TURN RIGHT INTO DE VILLIERS STREET, TURN LEFT INTO WANDERES STREET, PROCEED INTO JHB PARK CITY MAIN TAXI RANK. RETURN TRIP: TURN RIGHT INTO WONDERES STREET, TURN RIGHT INTO DE VILLIERS, TURN RIGHT INTO RISSKIK, PROCEED AND TURN LEFT INTO WOLMARANS STREET, PROCEED AND TURN RIGHT INTO MI SOUTH, TURN RIGHT INTO M2 WEST ROODEPORT, PROCEED INTO MAIN REEF ROAD AND TURN RIGHT INTO ADCOCK STREET AND TURN LEFT INTO LERATONG HOSPITAL MAIN TAXI RANK DURING THE TRIPS, BOTH TO AND FROM THERE ARE DROP OFFS AND LOADS.

7.1.1.2. KRUGERSDORP STATION MAIN TAXI RANK (Origin), JOHANNESBURG PARK CENTRAL TAXI RANK/JACK MINCER (Destination) - GPWRDMKJBTS0602(1000CE1001KS10053948)DEPART FROM KRUGERSDORP STATION MAIN TAXI RANK,TURN RIGHT INTO MARKET STREET, PROCEED AND TURN RIGHT INTO LUIPARD STREET, PROCEED INTO MAIN ROAD, PROCEED AND PASS LUIPARDSVLEI STATION, PROCEED AND TURN RIGHT INTO ONDERKKERS ROAD, PROCEED RIGHT UP TO BRAAMFONTEIN, PROCEED INTO SMITH STREET, TURN RIGHT INTO HARRISON, TURN LEFT INTO DEVILLIERS, TURN LEFT INTO WONDERES AND LEFT INTO JHB PARK CITY MAIN TAXI RANK. BACK THE SAME ROUTE

DURING THE TRIPS, BOTH TO AND FROM THERE ARE DROP OFFS AND PICK-UPS, UP-TO AND AFTER HENDRIEK POTGIETER.

- 7.1.1.3. LERATONG HOSPITAL MAIN TAXI RANK (Origin), BARAGWANATH MAIN TAXI RANK (JOHANNESBURG) (Destination) - GPWRDMKJBTS0605(1001FB1001GE10053951)DEPART FROM LERATONG HOSPITAL MAIN TAXI RANK, TURN RIGHT INTO ADCOCK ROAD, PROCEED INTO IMPALA ROAD RIGHT THROUGH UP TO PROTEA GLEN, TURN LEFT BOULEVARD ROAD, PROCEED TO MDLALOSE ROAD, TURN RIGHT INTO NDABA STREET, TURN LEFT INTO M68, PROCEED RIGHT THROUGH UP TO BARAGWANATH HOSPTAL MAIN TAXI RANK. RETURN USING SAME ROUTE DURING THE TRIPS TO BARAGWANATH HOSPITAL MAIN TAXI RANK THERE IS ONLY OFFLOADING AND PICK-UPS ON RETURN TRIPS ONLY.
- 7.1.1.4. SWANEVILLE (LUSAKA) TEMPORARY ALLOCATED TAXI RANK AT THE BEGINNING OF SAN PIPER STREET (Origin), BARAGWANATH MAIN TAXI RANK (JOHANNESBURG) (Destination) -GPWRDMKJBTS0606(1001HF1001GE10053952)DEPART FROM SWANNEVILLE (LUSAKA) TEMPORARY ALLOCATED TAXI RANK AT THE BEGINNING OF SAN PIPER STREET, PROCEED AND TURN RIGHT INTO MAIN REEF ROAD, PRCEED AND TURN LEFT INTO IMPALA ROAD RIGHT THROUGH UP TO PROTEA GLEN, TURN LEFT INTO BOULEVARD ROAD, PROCEED TO MDLALOSE ROAD, TURN RIGHT INTO INDABA DRIVE, TURN LEFT INTO M68, PROCEED RIGHT THROUGH UP TO BARAGWANATH HOSPTAL MAIN TAXI RANK. RETURN USING SAME ROUTE DURING THE TRIPS TO BARAGWANATH HOSPITAL MAIN TAXI RANK THERE IS ONLY OFFLOADING AND PICK-UPS ON RETURN TRIPS ONLY.
- 7.1.1.5. SWANNEVILLE (LUSAKA) EXT 2&3 MAIN TAXI RANK (Origin), JOHANNESBURG PARK CITY MAIN TAXI RANK (Destination) - GPWRDMKJBTS0603(1001HF1001KS10053949)DEPART FROM SWANNEVILLE (LUSAKA) EXT 2 AND 3, TURN RIGHT INTO THIRD AVENUE, PROCEED AND TURN LEFT INTO FIRST AVENUE, PROCEED AND TURN RIGHT INTO MAIN REEF ROAD RIGHT THROUGH TO JHB, PROCEED INTO MARKET STREET AND TURN LEFT INTO SOUR STREET, TURN RIGHT INTO BREE STREET AND TURN LEFT INTO RISSIK AND LEFT INTO WANDERES, TURN LEFT INTO THE PARK CITY MAIN TAXI RANK

RETURN TRIP :

FROM JHB PARK CITY MAIN TAXI RANK, TURN RIGHT INTO WANDERERS STREET, TURN RIGHT INTO DE VILIERS, TURN RIGHT INTO RISSIK STREET, PROCEED AND TURN LEFT INTO WOLMARANS STREET, PROCEED AND TURN RIGHT INTO M1 SOUTH, PROCEED AND TURN RIGHT INTO M2 WEST, PROCEED AND TURN LEFT INTO MAIN REEF ROAD STRAIGHT RIGHT THROUGH UNTILL YOU TURN LEFT INTO FIRST AVENUE, TURN RIGHT INTO THIRD AVENUE, TURN LEFT INTO THE SWANNEVILLE (LUSAKA) MAIN TAXI RANK EXT 2 AND 3

DURING THE TRIPS, BOTH TO AND FROM THERE ARE DROP OFFS AND PICK-UPS, UP-TO AND AFTER HIGH GATE SHOPPNG CENTER.

7.1.1.6. SWANEVILLE (LUSAKA) TEMPORARY ALLOCATED TAXI RANK AT THE BEGINNING OF SAN PIPER STREET (Origin), JOHANNESBURG PARK CITY MAIN TAXI RANK (Destination) -GPWRDMKJBTS0604(1001HF1001KS10053950)DEPART FROM SWANEVILLE(LUSAKA) TEMPORARY ALLOCATED TAXI RANK AT THE BEGINNING OF SAN PIPER STREET,PROCEED AND TURN RIGHT INTO GEBA STREET, PROCEED AND TURN RIGHT INTO MAIN REEF ROAD RIGHT THROUGH TO JHB, PROCEED INTO MARKET STREET AND TURN LEFT INTO SAUER STREET, TURN RIGHT INTO BREE STREET AND TURN LEFT INTO RISSIK, TURN RIGHT INTO DE VILLIERS AND LEFT INTO WANDERES, TURN LEFT INTO THE PARK CITY MAIN

TAXI RANK

RETURN TRIP :

FROM JHB PARK CITY MAIN TAXI RANK, TURN RIGHT INTO WANDERERS STREET, TURN RIGHT INTO DE VILIERS, TURN RIGHT INTO RISSIK STREET, PROCEED AND TURN LEFT INTO WOLMARANS STREET, PROCEED AND TURN RIGHT INTO M1 SOUTH, PROCEED AND TURN RIGHT INTO M2 WEST, PROCEED AND TURN LEFT INTO MAIN REEF ROAD STRAIGHT RIGHT THROUGH UNTILL YOU TURN LEFT INTO GEBA STREET, TURN LEFT INTO SAN PIPER STREET,PROCEED TO SWANEVILLE (LUSAKA) TEMPORARY ALLOCATED TAXI RANK AT THE BEGINNING OF SAN PIPER STREET.

DURING THE TRIPS, BOTH TO AND FROM THERE ARE DROP OFFS AND PICK-UPS, UP-TO HIGHGATE AND AFTER HIGHGATE ON RETURN TRIPS.

- 7.1.1.7. LERATONG HOSPITAL MAIN TAXI RANK (Origin), LENASIA STATION MAIN TAXI RANK (Destination) -GPWRDMKJBTS0607(1001FB1001HJ10053953)DEPART FROM LERATONG MAIN TAXI RANK, TURN RIGHT INTO ADCOCK ROAD, ENTER INTO IMPALA ROAD,PROCEED INTO R558, PASS GREEN VILLAGE AND PROTEA GLEN T-JUCTION, TURN LEFT INTO R559, CROSS POTCH ROAD. TURN LEFT INTO R558 TO LENZ/SYFERFONTEIN. PROCEED ON R558 LENS ROAD, CROSS OVER RAIL LINE AND TURN RIGHT INTO LENASIA DRIVE - INTO THE LENASIA STATION MAIN RANK ON THE LEFT. VARIOUS PICK-UPS AND DROP-OFFS ALONG THE ROAD TO AND FROM
- 7.1.1.8. SWANEVILLE (LUSAKA) TEMPORARY ALLOCATED TAXI RANK AT THE BEGINNING OF SAN PIPER STREET (Origin), RANDFONTEIN MAIN TAXI RANK (Destination) - GPWRDMKJBTS0608(1001HF1001G510053954)FROM SWANEVILLE MAIN TAXI RANK ROAD PASS EXT 12, ENTER GEBA STREET INTO KAGISO AVENUE, TURN LEFT INTO MAIN REEF ROAD, R41, PROCEED AND TURN RIGHT INTO M13, ALTERNATIVELY STRAIGHT THROUGHT R41 UNTIL YOU ENTER OLD MAIN REEF ROAD, ENTER AZAADVILLE, TURN LEFT INTO TAJ MAHAL, TURN RIGHT INTO AZAADVILE AVE, TURN RIGHT INTO OLD MAIN REEF ROAD, PASS PONGWENI, TURN LEFT INTO MAIN REEF R28, TURN INTO CEMETRY RD, LEFT INTO RAILWAY STREET, TURN RIGHT INTO SUTHERLAND, TURN RIGHT INTO THE STATION MAIN TAXI RANK. RETURN BACK THE SAME ROUTE

DROP OFF IN AZAADVILLE ON FORWARD TRIP AND PICK UP ON RETURN TRIP.

7.1.1.9. SWANNEVILLE (LUSAKA) EXT 2&3 MAIN TAXI RANK (Origin), RANDFONTEIN STATION MAIN TAXI RANK (Destination) - GPWRDMKJBTS0609(1001HF1001G110053955)FORM SWANNEVILLE (LUSAKA) EXT2 & 3 MAIN TAXI RANK, TURN RIGHT INTO THIRD AVE, TURN LEFT INTO FIRST AVE, TURN LEFT INTO MAIN FEEF RD R41, PROCEED AND TURN LEFT INTO MALGHUM RD, PASS RANDFONTEIN POLICE STATION INTO SUTHERLAND AVE, TURN RIGHT INTO STATION RD INTO MAIN RANK

RETURN ROUTE: FROM THE STATION MAIN RANK TURN LEFT INTPO STATION MAIN RD, ENTER RAILWAY STREET, TURN RIGHT INTO 9TH STREET TURN LEFT INTO MAIN REEF RD R28, TURN RIGHT INTO MAIN REEF RD R41, TURN RIGHT INTO FIRST AVE, TURN RIGHT INTO THIRD AVE AND ENTER THE MAIN RANK

FROM MALGHUM RD DROP OFF ONLY ALONG THE RD ON THE FOWARD TRI, BACK TRIPS PICK-UPS ONLY AS FROM R41

7.1.1.1 SWANNEVILLE (LUSAKA) EXT 2&3 MAIN TAXI RANK (Origin), KRUGERSDORP PRETORIA STREET MAIN TAXI RANK (Destination) - GPWRDMKJBTS0610(1001HF1001GA00053956)FROM SWANNEVILLE (LUSAKA) MAIN TAXI RANK EXT 2 & 3, TURN RIGHT INTO FIRST AVENUE, PROCEED TO THE T-JUNCTION AND TURN RIGHT INTO R41, TURN LEFT INTO M13, PROCEED TO R28 AND TURN LEFT, TURN RIGHT INTO MONUMENT STREET, TURN RIGHT INTO KRUGER STREET, TURN LEFT INTO COMMISSIONER STREET, TURN RIGHT INTO FOUNTAIN STREET AND ENTER THE KRUGERSDORP PRETORIA STREET MAIN TAXI RANK.

RETURN TRIP

FROM KRUGERSDORP PRETORIA STREET MAIN TAXI RANK, TURN LEFT INTO PRETOIA STREET, TURN RIGHT INTO PARDEKRAAL AVENUE, PROCEED TO M13, TURN RIGHT INTO MAIN REEF RD R41, TURN LEFT INTO FIRST AVE, TURN RIGHT INTO THIRD AVE LEADING TO THE SWANNEVILLE (LUSAKA) MAIN TAXI RANK EXT 2 AND 3

FORWAD PICK UP ALONG THE ROUTE TO KRUGERSDORP, ON RETURN TRIP START PICK UP FROM M13.

7.1.1.1 SWANEVILLE (LUSAKA) TEMPORARY ALLOCATED TAXI RANK AT THE BEGINNING OF SAN PIPER STREET (Origin), LERATONG HOSPITAL MAIN TAXI RANK (Destination) -GPWRDMKJBTS0611(1001HF1001FB00053957)FROM SWANEVILLE (LUSAKA) TEMPORARY ALLOCATED TAXI RANKB AT THE BEGINNING OF SAN PIPER STREET , ENTER SAN PIPER, PASS EXT 12, TURN RIGHT GEBA STREET, TURN RIGHT INTO MAIN REEF RD R41, TURN LEFT INTO ADCOCK, TURN LEFT INTO THE LERATONG

HOSPITAL MAIN TAXI RANK

FROM, TURN RIGHT INTO ADCOCK, TURN RIGHT INTO MAIN REEF RD R41, TURN LEFT INTO GEBA TREET, TURN LEFT INTO SAN PIPER AND ENTER THE SWANNEVILLVE (LUSAKA) TEMPORARY ALLOCATED MAIN TAXI RANK AT THE BEGINING

LEFT ONTO SWANEVILLE ROAD VIA EXTENSION 12, TURN RIGHT INTO MAIN REEF ROAD R41, TURN LEFT INTO IMPALA ROAD RANK ON THE LEFT SIDE SAME IN RETURN.

PICK UP ON FORWARD TRIP AND RETURN TRIP ALONG THE ROUTE

7.1.1.1 SWANNEVILLE (LUSAKA) EXT 2&3 MAIN TAXI RANK (Origin), LERATONG HOSPITAL MAIN TAXI RANK (Destination) - GPWRDMKJBTS0612(1001HF1001FB00053958)FROM SWANNEVILLE (LUSAKA) MAIN TAXI RANK EXT 2 & 3 , TURN RIGHT INTO 3RD, TURN LEFT INTO 1ST AVE, TURN RIGHT INTO R41 MAIN REEF RD, PASS EXT12, PROCEED TO LERATONG HOSPITAL, TURN LEFT INTO ADCOCK, TURN LEFT INTO LERATONG HOSPITAL MAIN TAXI RANK

RETURN ROUTE,

FROM THE LERATON HOSPITAL MAIN TAXI RANK, TURN RIGHT INTO ADCOCK, TURN RIGHT INTO MAIN REEF R41, PROCEED ALONG R41, TURN LEFT INTO 1ST, TURN RIGHT INTO 3RD AVE AND ENTER ENTER SWANNEVILLE (LUSAKA) MAIN TAXI RANK EXT 2 & 3

FORWARD AND RETURN TRIPS DROP OFFS AND PICK UPS ALONG THE ROUTE

7.1.1.1 SWANEVILLE (LUSAKA) TEMPORARY ALLOCATED TAXI RANK AT THE BEGINNING OF SAN PIPER STREET (Origin), ROODEPOORT AT LAPIES TEMPORARY TAXI RANK IN VAN WYK STREET (Destination) -GPWRDMKJBTS0613(1001HF1001HI10053959)FROM SWANNEVILLE TEMPORARY ALLOCATED TAXI RANK AT THE BEGINNING OF SAN PIPER STREET, PROCEED AND TURN RIGHT INTO GEBA STREET, PASS EXT 12 TURN RIGHT INTO MAIN REEF RD R41, PASS WITPOORTJIE INTO ROODEPOORT, TURN LEFT INTO DURBAN DEEP CROSSING INTO GUSTAV RD, TURN LEFT INTO GOUD, JOIN HADEL STREET, TURN RIGHT INTO PRESIDENT SQUARE STREET, JOIN VAN WYK, ENTER TEMPORARY RANK AT CONER VAN WYK AND GOVERNMENT STREETS,

RETURN,

FROM ROODEPOORT AT LAPIES TEMPORARY TAXI RAXI RANK IN VAN WYK STREET TURN RIGHT INTO GOV STREET, TURN RIGHT INTO MARE STREET, TURN LEFT INTO GUSTAV, TURN RIGHT INTO MAIN REEF RD R41, PROCEED ALONG R41, TURN LEFT INTO GEBA STREET, TURN LEFT INTO SAN PIPER AND ENTER SWANNEVILLE TEMPORARY ALLOCATED TAXI RANK AT THE BEGINNING OF SAN PIPER STREET

PICK UPS AND DROP OFFS ON BOTH FORWARD AND RETURN TRIPS ALONG THE ROUTE

7.1.1.1 SWANNEVILLE (LUSAKA) EXT 2&3 MAIN TAXI RANK (Origin), KRUGERSDORP (PRETORIUS STREET) TAXI RANK (Destination) - GPWRDMKJBTS0614(1001HF1000CE00053960)FROM RIETVLEI EXT 1 VIA EXT 2 & 3, TURN RIGHT INTO MAIN REEF ROAD, LEFT INTO K13 TO KRUGERSDORP, PRETORIUS STREET TAXI RANK. SAME IN RETURN

CANCELLED REFER TO ROUTE WRDM0152

- 7.1.1.1 TSEPISONG LOCATION EXT 1 MAIN TAXI RANK (Origin), BARAGWANATH MAIN TAXI RANK (JOHANNESBURG) (Destination) - GPWRDMKJBTS0615(1001HI1001GE00053962)FROM TSEPISONG LOCATION EXT 1 MAIN TAXI RANK, PROCEED TO EXT 2 MAIN RANK PICK UP POINT, PROCEED INTO IMPALA ROAD RIGHT THROUGH UP TO PROTEA GLEN, TURN LEFT INTO BOULEVARD ROAD, PROCEED TO MDLALOSE ROAD, TURN RIGHT INTO NDABA STREET, TURN LEFT INTO M68, PROCEED RIGHT THROUGH UP TO BARAGWANATH HOSPTAL MAIN TAXI RANK. RETURN USING SAME ROUTE DURING THE TRIPS TO BARAGWANATH HOSPITAL MAIN TAXI RANK THERE IS ONLY OFFLOADING AND PICK-UPS ON RETURN TRIPS ONLY.
- 7.1.1.1 TSEPISONG LOCATION EXT 1 MAIN TAXI RANK (Origin), JOHANNESBURG (FRAZER STREET) TEMPORARY ALLOCATED STREET (Destination) - GPWRDMKJBTS0616(1001HI1001RY00053963)FROM TSIPISONG LOCATION EXT 1 MAIN TAXI RANK, PROCEED TO EXT 2 MAIN RANK PICK UP POINT, PROCEED AND TURN LEFT INTO TO IMPALA RD, TURN RIGHT INTO MAIN REEF RD, PROCEED PASS ROODEPOORT, PASS ROBERTSVILLE, PASS STORMHILL, PASS HIGH GATE SHOPPING CENTER, PROCEED WITH R41 PASS CRISIS, PAS FORDSBURG, PROCEDD PASS JHB CENTRAL POLICE STATION INTO MARKET STREET, TURN LEFT INTO SOUR STREET, PROCEED AND TURN RIGHT INTO BREE STREET, TURN RIGHT INTO FRAZER STREET, ENTER TEMPORARY ALLOCATED TAXI RANK.

RETURN TRIP, TURN RIGHT INTO JEPPE, TURN RIGHT INTO SAUER STREET, STRAIGHT ALONG QUEEN ELIZABERTH BRIDGE, PROCEED AND TURN LEFT INTO WOLMARANS STREET, PROCEED AND TURN RIGHT INTO MI SOUTH, TURN RIGHT INTO M2 WEST ROODEPORT, PROCEED INTO MAIN REEF ROAD. TURN LEFT INTO IMPALA AND RIGHT INTO TSEPISONG LOCATION EXT 2 PICK UP POINT AND PROCEED TO EXT 1 MAIN TAXI RANK.

ON BACKWARD TRIP PICK UP FROM HIGHGATE, FORWARD TRIP ONLY OFFLOAD FROM HIGHGATE TO JHB

7.1.1.1 TSEPISONG LOCATION EXT 1 MAIN TAXI RANK (Origin), LENASIA MAIN TAXI RANK (Destination) -GPWRDMKJBTS0617(1001HI1001HJ00053964)FROM TSEPISONG LOCATION EXT 1 MAIN TAXI RANK, PROCEED TO EXT 2 MAIN RANK PICK UP POINT, ENTER INTO IMPALA ROAD,PROCEED INTO R558, PASS GREEN VILLAGE AND PROTEA GLEN T-JUCTION, TURN LEFT INTO R559, CROSS POTCH ROAD. TURN LEFT INTO R558 TO LENZ/SYFERFONTEIN. PROCEED ON R558 LENS ROAD, CROSS OVER RAIL LINE AND TURN RIGHT INTO LENASIA DRIVE - INTO THE LENASIA STATION MAIN RANK ON THE LEFT. RETURN BACK THE SAME ROUTE

VARIOUS PICK-UPS AND DROP-OFFS ALONG THE ROAD TO AND FROM

1) AOGPGP0121623 2) E MOREMI 500 4	,	7, SOUTHDALE, JHB, 2135 KAGISO JHB NSPORT SERVICES
4) not available New OL6)	5) 1 x 13 (Seat Gazette Numbe	ing) er: GPGWR279(NEW APPLICATIONS) (02 May 2017)

7.1.) Proposed List of Routes

7.1.1.) Minibus taxi-type service

7.1.1.1. TSEPISONG LOCATION EXT 1 MAIN TAXI RANK (Origin), BARAGWANATH MAIN TAXI RANK (JOHANNESBURG) (Destination) - GPWRDMKJBTS0615(1001HI1001GE00053962)FROM TSEPISONG LOCATION EXT 1 MAIN TAXI RANK, PROCEED TO EXT 2 MAIN RANK PICK UP POINT, PROCEED INTO IMPALA ROAD RIGHT THROUGH UP TO PROTEA GLEN, TURN LEFT INTO BOULEVARD ROAD, PROCEED TO MDLALOSE ROAD, TURN RIGHT INTO NDABA STREET, TURN LEFT INTO M68, PROCEED RIGHT THROUGH UP TO BARAGWANATH HOSPTAL MAIN TAXI RANK. RETURN USING SAME ROUTE DURING THE TRIPS TO BARAGWANATH HOSPITAL MAIN TAXI RANK THERE IS ONLY OFFLOADING AND PICK-UPS ON RETURN TRIPS ONLY.

7.1.1.2. TSEPISONG LOCATION EXT 1 MAIN TAXI RANK (Origin), JOHANNESBURG (FRAZER STREET) TEMPORARY ALLOCATED STREET (Destination) - GPWRDMKJBTS0616(1001HI1001RY00053963)FROM TSIPISONG LOCATION EXT 1 MAIN TAXI RANK, PROCEED TO EXT 2 MAIN RANK PICK UP POINT, PROCEED AND TURN LEFT INTO TO IMPALA RD, TURN RIGHT INTO MAIN REEF RD, PROCEED PASS ROODEPOORT, PASS ROBERTSVILLE, PASS STORMHILL, PASS HIGH GATE SHOPPING CENTER, PROCEED WITH R41 PASS CRISIS, PAS FORDSBURG, PROCEDD PASS JHB CENTRAL POLICE STATION INTO MARKET STREET, TURN LEFT INTO SOUR STREET, PROCEED AND TURN RIGHT INTO BREE STREET, TURN RIGHT INTO FRAZER STREET, ENTER TEMPORARY ALLOCATED TAXI RANK.

RETURN TRIP, TURN RIGHT INTO JEPPE, TURN RIGHT INTO SAUER STREET, STRAIGHT ALONG QUEEN ELIZABERTH BRIDGE, PROCEED AND TURN LEFT INTO WOLMARANS STREET, PROCEED AND TURN RIGHT INTO MI SOUTH, TURN RIGHT INTO M2 WEST ROODEPORT, PROCEED INTO MAIN REEF ROAD. TURN LEFT INTO IMPALA AND RIGHT INTO TSEPISONG LOCATION EXT 2 PICK UP POINT AND PROCEED TO EXT 1 MAIN TAXI RANK.

ON BACKWARD TRIP PICK UP FROM HIGHGATE, FORWARD TRIP ONLY OFFLOAD FROM HIGHGATE TO JHB

7.1.1.3. SWANEVILLE (LUSAKA) TEMPORARY ALLOCATED TAXI RANK AT THE BEGINNING OF SAN PIPER STREET (Origin), ROODEPOORT AT LAPIES TEMPORARY TAXI RANK IN VAN WYK STREET (Destination) -GPWRDMKJBTS0613(1001HF1001HI10053959)FROM SWANNEVILLE TEMPORARY ALLOCATED TAXI RANK AT THE BEGINNING OF SAN PIPER STREET, PROCEED AND TURN RIGHT INTO GEBA STREET, PASS EXT 12 TURN RIGHT INTO MAIN REEF RD R41, PASS WITPOORTJIE INTO ROODEPOORT, TURN LEFT INTO DURBAN DEEP CROSSING INTO GUSTAV RD, TURN LEFT INTO GOUD, JOIN HADEL STREET, TURN RIGHT INTO PRESIDENT SQUARE STREET, JOIN VAN WYK, ENTER TEMPORARY RANK AT CONER VAN WYK AND GOVERNMENT STREETS,

RETURN,

FROM ROODEPOORT AT LAPIES TEMPORARY TAXI RAXI RANK IN VAN WYK STREET TURN RIGHT INTO GOV STREET, TURN RIGHT INTO MARE STREET, TURN LEFT INTO GUSTAV, TURN RIGHT INTO MAIN REEF RD R41, PROCEED ALONG R41, TURN LEFT INTO GEBA STREET, TURN LEFT INTO SAN PIPER AND ENTER SWANNEVILLE TEMPORARY ALLOCATED TAXI RANK AT THE BEGINNING OF SAN PIPER STREET

PICK UPS AND DROP OFFS ON BOTH FORWARD AND RETURN TRIPS ALONG THE ROUTE

7.1.1.4. SWANNEVILLE (LUSAKA) EXT 2&3 MAIN TAXI RANK (Origin), KRUGERSDORP (PRETORIUS STREET) TAXI RANK (Destination) - GPWRDMKJBTS0614(1001HF1000CE00053960)FROM RIETVLEI EXT 1 VIA EXT 2 & 3, TURN RIGHT INTO MAIN REEF ROAD, LEFT INTO K13 TO KRUGERSDORP, PRETORIUS STREET TAXI RANK. SAME IN RETURN

CANCELLED REFER TO ROUTE WRDM0152

7.1.1.5. SWANEVILLE (LUSAKA) TEMPORARY ALLOCATED TAXI RANK AT THE BEGINNING OF SAN PIPER STREET (Origin), LERATONG HOSPITAL MAIN TAXI RANK (Destination) -GPWRDMKJBTS0611(1001HF1001FB00053957)FROM SWANEVILLE (LUSAKA) TEMPORARY ALLOCATED TAXI RANKB AT THE BEGINNING OF SAN PIPER STREET , ENTER SAN PIPER, PASS EXT 12, TURN RIGHT GEBA STREET, TURN RIGHT INTO MAIN REEF RD R41, TURN LEFT INTO ADCOCK, TURN LEFT INTO THE LERATONG HOSPITAL MAIN TAXI RANK

FROM, TURN RIGHT INTO ADCOCK, TURN RIGHT INTO MAIN REEF RD R41, TURN LEFT INTO GEBA TREET, TURN LEFT INTO SAN PIPER AND ENTER THE SWANNEVILLVE (LUSAKA) TEMPORARY ALLOCATED MAIN TAXI RANK AT THE BEGINING

LEFT ONTO SWANEVILLE ROAD VIA EXTENSION 12, TURN RIGHT INTO MAIN REEF ROAD R41, TURN LEFT INTO IMPALA ROAD RANK ON THE LEFT SIDE SAME IN RETURN.

PICK UP ON FORWARD TRIP AND RETURN TRIP ALONG THE ROUTE

7.1.1.6. SWANNEVILLE (LUSAKA) EXT 2&3 MAIN TAXI RANK (Origin), LERATONG HOSPITAL MAIN TAXI RANK (Destination) - GPWRDMKJBTS0612(1001HF1001FB00053958)FROM SWANNEVILLE (LUSAKA) MAIN TAXI RANK EXT 2 & 3 , TURN RIGHT INTO 3RD, TURN LEFT INTO 1ST AVE, TURN RIGHT INTO R41 MAIN REEF RD, PASS EXT12, PROCEED TO LERATONG HOSPITAL, TURN LEFT INTO ADCOCK, TURN LEFT INTO LERATONG HOSPITAL MAIN TAXI RANK

RETURN ROUTE,

FROM THE LERATON HOSPITAL MAIN TAXI RANK, TURN RIGHT INTO ADCOCK, TURN RIGHT INTO MAIN REEF R41, PROCEED ALONG R41, TURN LEFT INTO 1ST, TURN RIGHT INTO 3RD AVE AND ENTER ENTER SWANNEVILLE (LUSAKA) MAIN TAXI RANK EXT 2 & 3

FORWARD AND RETURN TRIPS DROP OFFS AND PICK UPS ALONG THE ROUTE

7.1.1.7. SWANNEVILLE (LUSAKA) EXT 2&3 MAIN TAXI RANK (Origin), RANDFONTEIN STATION MAIN TAXI RANK (Destination) - GPWRDMKJBTS0609(1001HF1001G110053955)FORM SWANNEVILLE (LUSAKA) EXT2 & 3 MAIN TAXI RANK, TURN RIGHT INTO THIRD AVE, TURN LEFT INTO FIRST AVE, TURN LEFT INTO MAIN FEEF RD R41, PROCEED AND TURN LEFT INTO MALGHUM RD, PASS RANDFONTEIN POLICE STATION INTO SUTHERLAND AVE, TURN RIGHT INTO STATION RD INTO MAIN RANK

RETURN ROUTE: FROM THE STATION MAIN RANK TURN LEFT INTPO STATION MAIN RD, ENTER RAILWAY STREET, TURN RIGHT INTO 9TH STREET TURN LEFT INTO MAIN REEF RD R28, TURN RIGHT INTO MAIN REEF RD R41, TURN RIGHT INTO FIRST AVE, TURN RIGHT INTO THIRD AVE AND ENTER THE MAIN RANK

FROM MALGHUM RD DROP OFF ONLY ALONG THE RD ON THE FOWARD TRI, BACK TRIPS PICK-UPS ONLY AS FROM R41

7.1.1.8. SWANNEVILLE (LUSAKA) EXT 2&3 MAIN TAXI RANK (Origin), KRUGERSDORP PRETORIA STREET MAIN TAXI RANK (Destination) - GPWRDMKJBTS0610(1001HF1001GA00053956)FROM SWANNEVILLE (LUSAKA) MAIN TAXI RANK EXT 2 & 3, TURN RIGHT INTO FIRST AVENUE, PROCEED TO THE T-JUNCTION AND TURN RIGHT INTO R41, TURN LEFT INTO M13, PROCEED TO R28 AND TURN LEFT, TURN RIGHT INTO MONUMENT STREET, TURN RIGHT INTO KRUGER STREET, TURN LEFT INTO COMMISSIONER STREET, TURN RIGHT INTO FOUNTAIN STREET AND ENTER THE KRUGERSDORP PRETORIA STREET MAIN TAXI RANK.

RETURN TRIP

FROM KRUGERSDORP PRETORIA STREET MAIN TAXI RANK, TURN LEFT INTO PRETOIA STREET, TURN RIGHT INTO PARDEKRAAL AVENUE, PROCEED TO M13, TURN RIGHT INTO MAIN REEF RD R41, TURN LEFT INTO

FIRST AVE, TURN RIGHT INTO THIRD AVE LEADING TO THE SWANNEVILLE (LUSAKA) MAIN TAXI RANK EXT 2 AND 3

FORWAD PICK UP ALONG THE ROUTE TO KRUGERSDORP, ON RETURN TRIP START PICK UP FROM M13.

7.1.1.9. LERATONG HOSPITAL MAIN TAXI RANK (Origin), JOHANNESBURG PARK CITY MAIN TAXI RANK (Destination) -GPWRDMKJBTS0601(1001H91001KS10053947)DEPART FROM LERATONG HOSPITAL MAIN TAXI RANK, TURN RIGHT INTO ADCOCK STREET, PROCEED TO THE INTERCECTION AND TURN LEFT INTO MAIN REEF ROAD, PROCEED PASS ROODEPOORT, PASS ROBERTSVILLE, PASS STORMHILL, PASS HIGH GATE SHOPPING CENTER, PROCEED WITH R41 PASS CRISIS, PAS FORDSBURG, PROCEDD PASS JHB CENTRAL POLICE STATION INTO MARKET STREET, TURN LEFT INTO SOUR STREET, PROCEED AND TURN RIGHT INTO BREE STREE, PROCEED AND TURN LEFT INTO RISSIK STREET, TURN RIGHT INTO DE VILLIERS STREET, TURN LEFT INTO WANDERES STREET, PROCEED INTO JHB PARK CITY MAIN TAXI RANK.

RETURN TRIP: TURN RIGHT INTO WONDERES STREET, TURN RIGHT INTO DE VILLIERS, TURN RIGHT INTO RISSKIK, PROCEED AND TURN LEFT INTO WOLMARANS STREET, PROCEED AND TURN RIGHT INTO MI SOUTH, TURN RIGHT INTO M2 WEST ROODEPORT, PROCEED INTO MAIN REEF ROAD AND TURN RIGHT INTO ADCOCK STREET AND TURN LEFT INTO LERATONG HOSPITAL MAIN TAXI RANK DURING THE TRIPS, BOTH TO AND FROM THERE ARE DROP OFFS AND LOADS.

7.1.1.1 KRUGERSDORP STATION MAIN TAXI RANK (Origin), JOHANNESBURG PARK CENTRAL TAXI RANK/JACK MINCER (Destination) - GPWRDMKJBTS0602(1000CE1001KS10053948)DEPART FROM KRUGERSDORP STATION MAIN TAXI RANK,TURN RIGHT INTO MARKET STREET, PROCEED AND TURN RIGHT INTO LUIPARD STREET, PROCEED INTO MAIN ROAD, PROCEED AND PASS LUIPARDSVLEI STATION, PROCEED AND TURN RIGHT INTO ONDERKKERS ROAD, PROCEED RIGHT UP TO BRAAMFONTEIN, PROCEED INTO SMITH STREET, TURN RIGHT INTO HARRISON, TURN LEFT INTO DEVILLIERS, TURN LEFT INTO WONDERES AND LEFT INTO JHB PARK CITY MAIN TAXI RANK. BACK THE SAME ROUTE

DURING THE TRIPS, BOTH TO AND FROM THERE ARE DROP OFFS AND PICK-UPS, UP-TO AND AFTER HENDRIEK POTGIETER.

7.1.1.1 SWANNEVILLE (LUSAKA) EXT 2&3 MAIN TAXI RANK (Origin), JOHANNESBURG PARK CITY MAIN TAXI RANK (Destination) - GPWRDMKJBTS0603(1001HF1001KS10053949)DEPART FROM SWANNEVILLE (LUSAKA) EXT 2 AND 3, TURN RIGHT INTO THIRD AVENUE, PROCEED AND TURN LEFT INTO FIRST AVENUE, PROCEED AND TURN RIGHT INTO MAIN REEF ROAD RIGHT THROUGH TO JHB, PROCEED INTO MARKET STREET AND TURN LEFT INTO SOUR STREET, TURN RIGHT INTO BREE STREET AND TURN LEFT INTO RISSIK AND LEFT INTO WANDERES, TURN LEFT INTO THE PARK CITY MAIN TAXI RANK

RETURN TRIP :

FROM JHB PARK CITY MAIN TAXI RANK, TURN RIGHT INTO WANDERERS STREET, TURN RIGHT INTO DE VILIERS, TURN RIGHT INTO RISSIK STREET, PROCEED AND TURN LEFT INTO WOLMARANS STREET, PROCEED AND TURN RIGHT INTO M1 SOUTH, PROCEED AND TURN RIGHT INTO M2 WEST, PROCEED AND TURN LEFT INTO MAIN REEF ROAD STRAIGHT RIGHT THROUGH UNTILL YOU TURN LEFT INTO FIRST AVENUE, TURN RIGHT INTO THIRD AVENUE, TURN LEFT INTO THE SWANNEVILLE (LUSAKA) MAIN TAXI RANK EXT 2 AND

DURING THE TRIPS, BOTH TO AND FROM THERE ARE DROP OFFS AND PICK-UPS, UP-TO AND AFTER HIGH GATE SHOPPNG CENTER.

7.1.1.1 SWANEVILLE (LUSAKA) TEMPORARY ALLOCATED TAXI RANK AT THE BEGINNING OF SAN PIPER STREET (Origin), JOHANNESBURG PARK CITY MAIN TAXI RANK (Destination) -GPWRDMKJBTS0604(1001HF1001KS10053950)DEPART FROM SWANEVILLE(LUSAKA) TEMPORARY ALLOCATED TAXI RANK AT THE BEGINNING OF SAN PIPER STREET,PROCEED AND TURN RIGHT INTO GEBA STREET, PROCEED AND TURN RIGHT INTO MAIN REEF ROAD RIGHT THROUGH TO JHB, PROCEED INTO MARKET STREET AND TURN LEFT INTO SAUER STREET, TURN RIGHT INTO BREE STREET AND TURN LEFT INTO RISSIK, TURN RIGHT INTO DE VILLIERS AND LEFT INTO WANDERES, TURN LEFT INTO THE PARK CITY MAIN TAXI RANK

RETURN TRIP :

FROM JHB PARK CITY MAIN TAXI RANK, TURN RIGHT INTO WANDERERS STREET, TURN RIGHT INTO DE VILIERS, TURN RIGHT INTO RISSIK STREET, PROCEED AND TURN LEFT INTO WOLMARANS STREET, PROCEED AND TURN RIGHT INTO M1 SOUTH, PROCEED AND TURN RIGHT INTO M2 WEST, PROCEED AND TURN LEFT INTO MAIN REEF ROAD STRAIGHT RIGHT THROUGH UNTILL YOU TURN LEFT INTO GEBA STREET,

TURN LEFT INTO SAN PIPER STREET, PROCEED TO SWANEVILLE (LUSAKA) TEMPORARY ALLOCATED TAXI RANK AT THE BEGINNING OF SAN PIPER STREET.

DURING THE TRIPS, BOTH TO AND FROM THERE ARE DROP OFFS AND PICK-UPS, UP-TO HIGHGATE AND AFTER HIGHGATE ON RETURN TRIPS.

- 7.1.1.1 LERATONG HOSPITAL MAIN TAXI RANK (Origin), BARAGWANATH MAIN TAXI RANK (JOHANNESBURG) (Destination) - GPWRDMKJBTS0605(1001FB1001GE10053951)DEPART FROM LERATONG HOSPITAL MAIN TAXI RANK, TURN RIGHT INTO ADCOCK ROAD, PROCEED INTO IMPALA ROAD RIGHT THROUGH UP TO PROTEA GLEN, TURN LEFT BOULEVARD ROAD, PROCEED TO MDLALOSE ROAD, TURN RIGHT INTO NDABA STREET, TURN LEFT INTO M68, PROCEED RIGHT THROUGH UP TO BARAGWANATH HOSPTAL MAIN TAXI RANK. RETURN USING SAME ROUTE DURING THE TRIPS TO BARAGWANATH HOSPITAL MAIN TAXI RANK THERE IS ONLY OFFLOADING AND PICK-UPS ON RETURN TRIPS ONLY.
- 7.1.1.1 SWANEVILLE (LUSAKA) TEMPORARY ALLOCATED TAXI RANK AT THE BEGINNING OF SAN PIPER STREET (Origin), BARAGWANATH MAIN TAXI RANK (JOHANNESBURG) (Destination) -GPWRDMKJBTS0606(1001HF1001GE10053952)DEPART FROM SWANNEVILLE (LUSAKA) TEMPORARY ALLOCATED TAXI RANK AT THE BEGINNING OF SAN PIPER STREET, PROCEED AND TURN RIGHT INTO MAIN REEF ROAD, PRCEED AND TURN LEFT INTO IMPALA ROAD RIGHT THROUGH UP TO PROTEA GLEN, TURN LEFT INTO BOULEVARD ROAD, PROCEED TO MDLALOSE ROAD, TURN RIGHT INTO INDABA DRIVE, TURN LEFT INTO M68, PROCEED RIGHT THROUGH UP TO BARAGWANATH HOSPTAL MAIN TAXI RANK. RETURN USING SAME ROUTE DURING THE TRIPS TO BARAGWANATH HOSPITAL MAIN TAXI RANK THERE IS ONLY OFFLOADING AND PICK-UPS ON RETURN TRIPS ONLY.
- 7.1.1.1 LERATONG HOSPITAL MAIN TAXI RANK (Origin), LENASIA STATION MAIN TAXI RANK (Destination) -GPWRDMKJBTS0607(1001FB1001HJ10053953)DEPART FROM LERATONG MAIN TAXI RANK, TURN RIGHT INTO ADCOCK ROAD, ENTER INTO IMPALA ROAD,PROCEED INTO R558, PASS GREEN VILLAGE AND PROTEA GLEN T-JUCTION, TURN LEFT INTO R559, CROSS POTCH ROAD. TURN LEFT INTO R558 TO LENZ/SYFERFONTEIN. PROCEED ON R558 LENS ROAD, CROSS OVER RAIL LINE AND TURN RIGHT INTO LENASIA DRIVE - INTO THE LENASIA STATION MAIN RANK ON THE LEFT. VARIOUS PICK-UPS AND DROP-OFFS ALONG THE ROAD TO AND FROM
- 7.1.1.1 SWANEVILLE (LUSAKA) TEMPORARY ALLOCATED TAXI RANK AT THE BEGINNING OF SAN PIPER STREET (Origin), RANDFONTEIN MAIN TAXI RANK (Destination) - GPWRDMKJBTS0608(1001HF1001G510053954)FROM SWANEVILLE MAIN TAXI RANK ROAD PASS EXT 12, ENTER GEBA STREET INTO KAGISO AVENUE, TURN LEFT INTO MAIN REEF ROAD, R41, PROCEED AND TURN RIGHT INTO M13, ALTERNATIVELY STRAIGHT THROUGHT R41 UNTIL YOU ENTER OLD MAIN REEF ROAD, ENTER AZAADVILLE, TURN LEFT INTO TAJ MAHAL, TURN RIGHT INTO AZAADVILE AVE, TURN RIGHT INTO OLD MAIN REEF ROAD, PASS PONGWENI, TURN LEFT INTO MAIN REEF R28, TURN INTO CEMETRY RD, LEFT INTO RAILWAY STREET, TURN RIGHT INTO SUTHERLAND, TURN RIGHT INTO THE STATION MAIN TAXI RANK. RETURN BACK THE SAME ROUTE.

DROP OFF IN AZAADVILLE ON FORWARD TRIP AND PICK UP ON RETURN TRIP.

7.1.1.1 TSEPISONG LOCATION EXT 1 MAIN TAXI RANK (Origin), LENASIA MAIN TAXI RANK (Destination) -GPWRDMKJBTS0617(1001HI1001HJ00053964)FROM TSEPISONG LOCATION EXT 1 MAIN TAXI RANK, PROCEED TO EXT 2 MAIN RANK PICK UP POINT, ENTER INTO IMPALA ROAD,PROCEED INTO R558, PASS GREEN VILLAGE AND PROTEA GLEN T-JUCTION, TURN LEFT INTO R559, CROSS POTCH ROAD. TURN LEFT INTO R558 TO LENZ/SYFERFONTEIN. PROCEED ON R558 LENS ROAD, CROSS OVER RAIL LINE AND TURN RIGHT INTO LENASIA DRIVE - INTO THE LENASIA STATION MAIN RANK ON THE LEFT. RETURN BACK THE SAME ROUTE

VARIOUS PICK-UPS AND DROP-OFFS ALONG THE ROAD TO AND FROM

1) AOGPGP0121624 2) TM MJIKELO 5210130691082 5	3) 487 MOEKETSI STREET, BEKKERSDAL, WESTONARIA, 1779 GREATER WESTONARIA TRANSPORT SERVICES
4) not available New OL 6)	5) 1 x 15 (Seating) Gazette Number: GPGWR279(NEW APPLICATIONS) (02 Mav 2017)

7.1.) Proposed List of Routes

- 7.1.1.) Minibus taxi-type service
- 7.1.1.1. BEKKERSDAL MAIN TAXI RANK KHOMO-EA-HLABA (Origin), LIBANON MINE TAXI RANK (Destination) -GPWRDMGWTS0513(1001H51001GZ00050376)FROM BEKEKRSDAL MAIN RANK, LOAD, TURN LEFT INTO KHOMO-EA-HLABA STREET, PROCEED TO R28 ROAD,TURN LEFT INTO R28, TURN RIGHT INTO VANDERBIJL STREET, TURN LEFT AND PROCEED OVER THE RAIL-WAY CROSSING,THEN TURN RIGHT AND LEFT THEN PROCEED STRAIGHT AND TURN RIGHT INTO BRIDGES STREET, PROCEED STRAIGHT TO LIBANON MINE TAXI RANK, DROP OFF AND LOAD RETURN USING SAME ROUTE BACK TO BEKKERSDAL

STOP (JHB-POTCH), PROCEED ON R28 AND ENTER POORTJIE MAIN TAXI RANK, DROP OFF AND LOAD AND

7.1.1.2. BEKKERSDAL MAIN TAXI RANK KHOMO-EA-HLABA (Origin), POORTJIE MAIN TAXI RANK (Destination) -GWRDMGWTS0539(1001H51001H000050377)FROM BEKKERSDAL KHOMO-EA-HLABA TAXI RANK, LOAD, TURN LEFT INTO KHOMO-EA-HLABA STREET, PROCEED AND TURN LEFT INTO R28, PROCEED PASS FOURWAY

BACK USING SAME ROUTE TO BEKKERSDAL VIA WESTONARIA

- 7.1.1.3. BEKKERSDAL MAIN TAXI RANK KHOMO-EA-HLABA (Origin), KLOOF MINE TAXI RANK (Destination) -GPWRDMGWTS0519(1001H51001GX00050378)FROM BEKKERSDAL MAIN RANK INTO KHOMO-EA-HLABA STREET, LOAD, TURN LEFT INTO R28, PROCEED PAST SIMUNYE SETTLEMENT INTO FOURWAY STOP, THEN TURN RIGHT INTO N12, PROCEED TILL PROTEA, DROP OFF AND LOAD ALONG THE ROAD, PROCEED TILL LIBANON PRIVATE ROAD, DROP OFF AND PICK UP ALONG THE ROAD, PROCEED AND TURN LEFT INTO GLENHARVIE PRIVATE ROAD, PROCEED AND TURN LEFT INTO BARNSKLOOF DRIVE, DROP OFF AND PICK UP NEXT TO TOTAL GARAGE, PROCEED AND DROP OFF ALONG THE ROAD TILL STOP SIGN, THEN TURN LEFT INTO WATERSKLOOF STREET, PROCEED PASSING FOUR-WAY STOP, TURN RIGHT INTO BLOMSKLOOF STREET, DROP OFF AND PICK UP AT SPAR, PROCEED AND TURN RIGHT INTO DEVILLIERS KLOOF STREET, DROP OFF AND PICK UP AT SPAR, PROCEED AND TURN LEFT INTO GLENHARVIE/KLOOF PRIVATE ROAD, PROCEED PASS KLOOF MINE OFFICES, DROP OFF AND PICK UP ALONG THE ROAD, PROCEED AND DROP OFF/PICK WAY STOP AND TURN LEFT INTO KLOOF MINE TAXI RANK, DROP OFF AND LOAD AND BACK THE SAME ROUTE.
- 7.1.1.4. BEKKERSDAL MAIN TAXI RANK KHOMO-EA-HLABA (Origin), ELISBURG MINE TAXI RANK (Destination) -GPWRDMGWTS0518(1000141001GW00050379)FROM BEKKERSDAL MAIN RANK INTO KHOMO-EA-HLABA STREET, LOAD; PROCEED TO R28 ROAD, TURN LEFT INTO R28, THEN PROCEED STRAIGHT AND CROSS THE FOUR WAY STOP, DROP OFF AND PICK UP, THEN TURN RIGHT INTO A ROAD WHICH PASSES HILLSHAVEN, THEN TURN LEFT INTO A ROAD LEADING TOWARD THE MINE AND TURN LEFT INTO A PRIVATE MINE ROAD LEADING TO ELISBURG MINE RANK AND RETURN THE SAME ROUTE
- 7.1.1.5. BEKKERSDAL MAIN TAXI RANK KHOMO-EA-HLABA (Origin), POORTJIE MAIN TAXI RANK (Destination) -GPWRDMGWTS0516(1000141001H000050380)FROM BEKKERSDAL MAIN RANK KHOMO-EA-HLABA STREET, LOAD, TURN LEFT INTO R28, PROCEED PAST SIMUNYE SETTLEMENT, PROCEED PASS FOUR WAY STOP, PROCEED ALONG R28 TO ENGEN GARAGE, DROP OFF AND PICK UP, THEN PROCEED STRAIGHT ALONG A ROAD LEADING TO VEREENIGING THEN TURN LEFT INTO A ROAD LEADING TO POORTJIE TAXI RANK, DROP OFF AND LOAD AND RETURN THE SAME ROUTE.
- 7.1.1.6. WESTONARIA MAIN TAXI RANK (DAVIES STREET) (Origin), WESTERN AREAS MINE MAIN TAXI RANK (Destination) - GPWRDMGWTS0508(1000141001GV00050381)FROM WESTONARIA DAVIES STREET RANK, LOAD, PROCEED INTO PRESIDENT STREET, PROCEED INTO VAN RIEBECK STREET, PROCEED INTO NEPTUNUS STREET, THEN TURN RIGHT INTO R28, PROCEED AND TURN LEFT INTO N12, THEN TURN RIGHT INTO A PRIVATE ROAD LEADING STRAIGHT TO WESTERN AREAS MINE TAXI RANK, DROP OFF AND LOAD AND RETURN THE SAME ROUTE.
- 7.1.1.7. BEKKERSDAL MAIN TAXI RANK KHOMO-EA-HLABA (Origin), LEEUDOORN MINE TAXI RANK (Destination) -GPWRDMGWTS0533(1000141001GY00050382)FROM BEKKERSDAL MAIN RANK, LOAD, TURN LEFT INTO KHOMO-EA-HLABA STREET, PROCEED AND TURN LEFT INTO R28, THEN TURN RIGHT INTO N12, TURN LEFT INTO PRIVATE ROAD PASSING GLENHARVIE, THEN TURN RIGHT INTO LEEUDORN MINE TAXI RANK, DROP OFF AND LOAD. AND RETURN SAME ROUTE
- 7.1.1.8. BEKKERSDAL MAIN TAXI RANK KHOMO-EA-HLABA (Origin), LIBANON MINE TAXI RANK (Destination) -GPWRDMGWTS0534(1000141001GZ00050383)FROM BEKEKRSDAL MAIN RANK, LOAD, TURN LEFT INTO

KHOMO-EA-HLABA STREET, PROCEED AND TURN LEFT INTO R28, TURN RIGHT INTO VANDERBIJL STREET, TURN LEFT AND PROCEED OVER RAILWAY LINE, TURN RIGHT INTO BRIDGES STREET, THEN PROCEED STRAIGHT TO LIBANON MINE TAXI RANK, DROP OFF AND LOAD RETURN USING SAME ROUTE BACK TO BEKKERSDAL

- 7.1.1.9. BEKKERSDAL MAIN TAXI RANK KHOMO-EA-HLABA (Origin), KLOOF MINE TAXI RANK (Destination) -GWRDMGWTS0536(1000141001GX00050384)FROM BEKKERSDAL MAIN RANK, LOAD, TURN LEFT INTO KHOMO-EA-HLABA STREET, PROCEED AND TURN LEFT INTO R28, TURN RIGHT INTO N12, THEN TURN LEFT INTO ROAD PASSING GLENHARVIE, THEN TURN LEFT INTO PRIVATE ROAD LEADING STRAIGHT TO KLOOF MINE TAXI RANK, DROP OFF AND LOAD AND RETURN BACK SAME ROUTE
- 7.1.1.1 BEKKERSDAL MAIN TAXI RANK KHOMO-EA-HLABA (Origin), CARLETONVILLE MAIN TAXI RANK (Destination) -GPWRDMGWTS0535(10001410000M10050385)FROM BEKKERSDAL MAIN RANK, LOAD, TURN LEFT INTO KHOMO-EA-HLABA STREET, PROCEED AND TURN LEFT INTO R28, PROCEED TILL FOUR-WAY STOP (JHB-POTCH), TURN RIGHT INTO N12 WEST, PROCEED AND TURN RIGHT INTO R501, PROCEED UNTIL FOUR-WAY STOP, TURN RIGHT INTO ADNEW STREET, PROCEED OVER RAILWAY LINE INTO AGATE STREET, PROCEED ACROSS ANNAN ROAD, PROCEED INTO ONXY AVENUE, THEN TURN LEFT INTO CARLETONVILLE TAXI RANK, DROP OFF AND LOAD AND BACK THE SAME ROUTE
- 7.1.1.1 BEKKERSDAL MAIN TAXI RANK KHOMO-EA-HLABA (Origin), ELISBURG MINE TAXI RANK (Destination) -GPWRDMGWTS0537(1000141001GW00050386)FROM BEKKERSDAL MAIN RANK, LOAD, TURN LEFT INTO KHOMO-EA-HLABA STREET, PROCEED AND TURN LEFT INTO R28,TURN RIGHT INTO N12, PROCEED STRAIGHT UNTIL TURNING RIGHT INTO ROAD PASSING HILLSHAVEN, TURN LEFT INTO ROAD LEADING TO ELISBURG MINE TAXI RANK, DROP OFF AND LOAD AND RETURN BACK TO BEKKERSDAL PASS WESTONARIA
- 7.1.1.1 BEKKERSDAL MAIN TAXI RANK KHOMO-EA-HLABA (Origin), VENTERSPOST AND TOWNSHIP PICK UP POINT NEXT TO POST OFFICE (Destination) - GPWRDMGWTS0532(1000141001H100050387)FROM BEKKERSDAL MAIN RANK, LOAD, TURN LEFT INTO KHOMO-EA-HLABA STREET, PROCEED STRAIGHT AND PASS THE R28, TURN RIGHT INTO A ROAD LEADING TO VENTERSPOST, PROCEED AND DROP OFF AT STOP SIGN, TURN RIGHT INTO VENTERSPOST PRIVATE ROAD, PROCEED AND ENTER VENTERSPOST TOWNSHIP TEMPORARY TAXI RANK NEXT TO POST OFFICE, DROP OFF AND LOAD. RETURN BACK THE SAME ROUTE
- 7.1.1.1 BEKKERSDAL MAIN TAXI RANK KHOMO-EA-HLABA (Origin), LERATON HOSPITAL TAXI RANK (Destination) -GPWRDMGWTS0531(1000141001H910050388)FROM BEKKERSDAL MAIN RANK, LOAD, TURN LEFT INTO KHOMO-EA-HLABA STREET, TURN LEFT INTO PANYA-PANYA STREET, PROCEED TO THE NORTH WEST EXIT, TURN RIGHT INTO THE ROAD BETWEEN R28 & R558, THEN STRAIGHT AND TURN LEFT INTO R559. THEN STRAIGHT AND PASS A FOURWAY STOP, AND LEFT INTO LERATONG HOSPITAL MAIN TAXI RANK, DROP OFF AND LOAD. AND RETURN SAME ROUTE
- 7.1.1.1 BEKKERSDAL MAIN TAXI RANK KHOMO-EA-HLABA (Origin), COOKE 1, 2,3 & DOORNKOP MINE TAXI RANK (Destination) - GPWRDMGWTS0530(1000141001HA10050389)FROM BEKKERSDAL MAIN RANK, LOAD, TURN LEFT INTO KHOMO-EA-HLABA STREET, TURN LEFT INTO PANYA-PANYA STREET, THEN PROCEED TOWARDS THE NORTH-WEST, EXIT INTO THE ROAD BETWEEN R28 & R559, THEN TURN RIGHT INTO COOKE 2 MINE RANK, DROP OFF AND LOAD, PROCEED TO COOKE 3 MINE RANK, DROP OFF AND LOAD,PROCEED TO COOKE 1 MINE RANK, DROP OFF AND LOAD,RETURN BACK TO R559, PROCEED AND TURN LEFT INTO R558, PROCEED AND RETURN THE SAME ROUTE TO BEKKERSDAL
- 7.1.1.1 BEKKERSDAL MAIN TAXI RANK KHOMO-EA-HLABA (Origin), LENASIA & BARA MAIN TAXI RANK (STATRADE ROUTE MALL) (Destination) GPWRDMGWTS0521(1000141001H200050390)FROM BEKKERSDAL MAIN RANK, RIGHT INTO KHOMO-EA-HLABA STREET, LOAD, THEN TURN LEFT INTO R28, THEN TURN LEFT INTO N12 LEADING TO JOHANNESBURG, THEN TURN RIGHT INTO R558 LEADING TO LENASIA, THEN TURN LEFT AND PROCEED OVER THE RAILWAY CROSSING, PROCEED TO MAIN RANK TRADE ROUTE MALL, DROP OFF, THEN BACK TO N12 LEADING TO JOHANNESBURG, THEN TURN LEFT INTO OLD POTCHEFSTROOM ROAD, STRAIGHT, PASS PROTEA GARDENS MALL, DROP OFF, PROCEED TO MARAGWANATH TAXI RANK, DROP OFF ALONG THE ROAD, PROCEED TO PIMVILLE, DROP OFF, PROCEED TO BARAGWANATH TAXI RANK, DROP OFF AND LOAD AND RETURN THE SAME ROUTE.
- 7.1.1.1 BEKKERSDAL MAIN TAXI RANK KHOMO-EA-HLABA (Origin), WESTERN AREAS MINE MAIN TAXI RANK (Destination) - GPWRDMGWTS0517(1000141001GV00050391)FROM BEKKERSDAL MAIN RANK KHOMO-EA-HLABA STREET, LOAD,TURN LEFT INTO R28 PROCEED, PROCEED PAST SIMUNYE SETTLEMENT, PROCEED TO FOUR

WAY STOP, DROP OFF AND LOAD THEN TURN LEFT INTO N12, THEN TURN RIGHT INTO A PRIVATE ROAD LEADING STRAIGHT TO WESTERN AREAS MINE TAXI RANK, DROP OFF AND LOAD AND RETURN THE SAME ROUTE

7.1.1.1 BEKKERSDAL MAIN TAXI RANK KHOMO-EA-HLABA (Origin), WESTONARIA MAIN TAXI RANK (EDWARD STREET) (Destination) - GPWRDMGWTS0505(1000141001GU00050392)FROM BEKKERSDAL MAIN TAXI RANK, LOAD, TURN RIGHT INTO KHOMO-EA-HLABA STREET, PROCEED AND TURN LEFT INTO R28, PROCEED AND TURN RIGHT INTO VAN DER BEIJL STREET. DROP OFF AND PICK UP, PROCEED TO GRINAKER, DROP OFF AND PICK UP, THEN TURN LEFT TO RAILWAY CROSSING, THEN TURN RIGHT INTO INDUSTRIAL AREA INTO DARFCALL STREET, PROCEED AND TURN LEFT INTO EDWARD AVENUE, PROCEED AND TURN RIGHT INTO THE WESTONARIA EDWARD STREET TAXI RANK. DROP OFF AND LOAD.

RETURN THE SAM EROUTE

ALTERNATIVELY: FROM R28, DROP OFF AT REAKAGA ROAD, PROCEED AND TURN BACK INTO EDWARD STREET, PROCEED ON EDWARD AND DROP OFF ALONG THE ROAD, PROCEED UNTIL YOU EBTER THE WESTONARION EDWARD STREET TAXI RANK

RETURN: TURN RIGHT INTO FORBES STREET, TURN LEFT INTO BOTHA STREET, TURN RIGHT INTO EDWARD STREET, AND PROCEED THROUGH THE SAME ROUTE TO BEKKERSDAL MAIN TAXI RANK.

- 7.1.1.1 BEKKERSDAL MAIN TAXI RANK KHOMO-EA-HLABA (Origin), CARLETONVILLE MAIN TAXI RANK (Destination) -GPWRDMGWTS0529(10001410000M10050393)FROM BEKKERSDAL TAXI RANK ON KHOMO-EA-HLABA STREET, LOAD, TURN LEFT INTO R28, PROCEED PAST SIMUNYE SETTLEMENT UNTIL FOURWAY STOP (JOHANNESBURG-POTCHEFSTROOM). TURN RIGHT INTO N12 WEST, PROCEED AND TURN RIGHT INTO R501, PROCEED TO COROBRICK, DROP OFF, PROCEED TO EAST-DRIEFONTEIN ROAD, DROP OFF, PROCEED TO WEST-DRIEFONTEIN ROAD, DROP OFF, PROCEED TO FOURWAY STOP, TURN RIGHT INTO AGNEW ROAD, PROCEED OVER RAILWAY LINE INTO AGATE STREET, PROCEED PASS ANNAN ROAD, THEN TURN INTO ONXY AVENUE, AND THEN TURN LEFT INTO CARLETONVILLE TAXI RANK, DROP OFF AND LOAD AND BACK THE SAME ROUTE
- 7.1.1.1 BEKKERSDAL MAIN TAXI RANK KHOMO-EA-HLABA (Origin), JOHANNESBURG WANDERES MAIN RANK (Destination) - GPWRDMGWTS0524(1000141001H600050394)FROM BEKKERSDAL TAXI RANK, LOAD, PROCEED INTO KHOMO-EA-HLABA STREET, PROCEED PASS BEKKERSDAL WEST CLINIC UNTIL STOP SIGN, TURN RIGHT INTO R28. AT THE FOUR-WAY STOP, TURN LEFT INTO N12, PROCEED PASS ZUURBEKOM GARAGE, DROP OFF AND PICK UP, PROCEED TO LENZ N12 ROBOT, DROP OFF ALONG THE ROAD, PROCEED PASS THE SOWETO TURN-OFF, PROCEED ON N12, TURN LEFT INTO M2 EAST AND THEN TURN INTO RISSIK STREET. TURN RIGHT INTO BREE STREET AND THEN TURN LEFT INTO WANDERERS STREET, PROCEED AND ENTER WANDERES TAXI RANK. DROP OFF AND LOAD AND BACK THE SAME ROUTE.
- 7.1.1.2 BEKKERSDAL MAIN TAXI RANK KHOMO-EA-HLABA (Origin), MACHAENENG TAXI RANK (Destination) -GPWRDMGWTS0547(1000141001H800050395)FROM BEKKERSDAL TAXI RANK, LOAD, TURN LEFT INTO KHOMO-EA-HLABA STREET, PROCEED AND TURN LEFT INTO R28 TO VEREENIGING, PROCEED AND PASS THE JHB-POTCH FOUR-WAY STOP. PROCEED ON R28 AND TURN LEFT INTO GOLDEN HIGHWAY, AND TURN RIGHT INTO EVATON. COLLECT HAWKERS FROM THE FOLLOWING ADDRESS – 293 AVENDAL RD, 276 BATES ROAD, 293 WEST ROAD, 380 AVONDAL ROAD, 277 AVONDAL RD BACK THE SAME ROUTE
- 7.1.1.2 WESTONARIA MAIN TAXI RANK (FORGES STREET) (Origin), RANDFONTEIN STATION MAIN TAXI RANK (Destination) - GPWRDMGWTS0501(1001GT1001G110050397)FROM WESTONARIA FORBES STREET MAIN TAXI RANK, LOAD, PROCEED INTO FORBES STREET, PROCEED INTO BOTHA STREET, PROCEED TO EDWARD STREET, PROCEED INTO R28, DROP-OFF AND LOAD NEXT TO SEGAETSHO ROAD, PROCEED TO NGQONYELA STREET, DROP -OFF AND PICK UP, PROCEED TO FOUR WAYS STOP, DROP OFF, PROCEED TO RANDFONTEIN MAIN REEF ROAD AND THEN TURN LEFT INTO TWEEDE STREET, TURN RIGHT INTO VILLAGE STREET, DROP OFF, PROCEED TO SUTHERLAND STREET, TURN RIGHT INTO RANDFONTEIN STATION MAIN TAXI RANK, DROP OFF AND LOAD. RETURN THE SAME ROUTE
- 7.1.1.2 BEKKERSDAL MAIN TAXI RANK KHOMO-EA-HLABA (Origin), RANDFONTEIN STATION MAIN TAXI RANK (Destination) - GPWRDMGWTS0525(1000141001G110050398)FROM KHOMO-EA-HLABA STREET, LOAD, TURN RIGHT INTO R28 TO RANDFONTEIN, PROCEED TO PELZVALLEY ROAD, DROP OFF AND PICK UP ALONG THE ROAD, PROCEED TO SEGAETSHO ROAD, DROP OFF AND PICK UP, PROCEED TO NGQONYELA STREET, DROP OFF AND PICK UP, PROCEED TO FOUR WAY STOP, DROP OFF, PROCEED TO RANDFONTEIN MAIN REEF ROAD, TURN LEFT INTO TWEEDE STREET, AND TURN RIGHT INTO VILLAGE STREET, DROP OFF, PROCEED TO SUTHERLAND STREET, TURN LEFT AND ENTER RANDFONTEIN STATION MAIN TAXI RANK, DROP OFF AND LOAD AND RETURN SAME ROUTE.

- 7.1.1.2 WESTONARIA MAIN TAXI RANK (DAVIES STREET) (Origin), LEEUDOORN MINE TAXI RANK (Destination) -GPWRDMGWTS0512(1000VO1001GY00050399)FROM WESTONARIA DAVIES STREET MAIN RANK, LOAD, TURN LEFT INTO PRESIDENT STEIN STREET, PROCEED AND TURN RIGHT INTO VAN BIEBEEK STREET, TURN RIGHT INTO JAN BLIGNAUT ROAD, PROCEED AND JOIN N12 LEADING TO POTCEFSTROOM, THEN TURN LEFT INTO A PRIVATE ROAD, DROP OFF AND LOAD, PROCEED PASS GLENHARVIE, THEN TURN RIGHT INTO A PRIVATE ROAD LEADING TO LEEUDORN MINE TAXI RANK, DROP OFF AND LOAD AND RETURN THE SAME ROUTE
- 7.1.1.2 WESTONARIA MAIN TAXI RANK (DAVIES STREET) (Origin), POORTJIE MAIN TAXI RANK (Destination) -GPWRDMGWTS0515(1000VO1001H000050400)FROM WESTONARIA DAVIES STREET RANK, LOAD, PROCEED INTO PRESIDENT STREET, PROCEED INTO NEPTUNUS STREET, THEN TURN RIGHT INTO R28, PROCEED PASS FOUR WAY STOP, ALONG R28 DROP OFF, PROCEED TO ENGEN GARAGE DROP OFF AND PICK UP, PROCEED TO JACHFONTEIN, DROP OFF AND PICK UP, PROCEED AND TURN LEFT INTO A ROAD LEADING TO POORTJIE MAIN RANK, DROP OFF AND LOAD AND RETURN THE SAME ROUTE
- 7.1.1.2 BEKKERSDAL MAIN TAXI RANK KHOMO-EA-HLABA (Origin), WESTERN AREAS MINE MAIN TAXI RANK (Destination) - GPWRDMGWTS0538(1000VO1001GV00050401)FROM BEKKERSDAL MAIN TAXI RANK, LOAD, TURN LEFT INTO KHOMO-EA-HLABA STREET, TURN LEFT INTO R28, PROCEED PAST SIMUNYE SETTLEMENT, TURN LEFT INTO N12, THEN TURN RIGHT INTO PRIVATE ROAD LEADING TO WESTERN AREAS MINE TAXI RANK, DROP OFF AND LOAD. AND RETURN THE SAME ROUTE
- 7.1.1.2 WESTONARIA MAIN TAXI RANK (DAVIES STREET) (Origin), ELISBURG MINE TAXI RANK (Destination) -GPWRDMGWTS0509(1000VO1001GW00050402)FROM WESTONARIA DAVIES STREET RANK, LOAD, PROCEED INTO PRESIDENT STREET, PROCEED INTO VAN RIEBEECK STREET, PROCEED INTO NEPTUNUS STREET, THEN TURN RIGHT INTO R28, PROCEED PASS FOUR WAY STOP, DROP OFF AND PICK UP ALONG R28, PROCEED INTO R28 ROAD LEADING TO VEREENIGING, THEN TURN RIGHT INTO A PRIVATE ROAD PASSING HILLSHAVEN, DROP OFF AND PICK UP, THEN PROCEED INTO D1520 ROAD, TURN LEFT INTO A PRIVATE ROAD LEADING TO ELISBURG MINE TAXI RANK. DROP OFF AND LOAD AND RETURN THE SAME ROUTE.
- 7.1.1.2 WESTONARIA MAIN TAXI RANK (DAVIES STREET) (Origin), LENASIA & BARA STATION MAIN TAXI RANK (TRADE ROUTE MALL) (Destination) GPWRDMGWTS0522(1000VO1001H300050403)FROM WESTONARIA DAVIES STREET RANK, LOAD, PROCEED INTO PRESIDENT STREET, PROCEED INTO VAN RIEBEECK STREET, PROCEED INTO NEPUTUNUS STREET, TURN RIGHT INTO R28, THEN LEFT INTO N12, PROCEED TO ZUURBEKOM GARAGE, DROP OFF AND LOAD, PROCEED INTO R558, LEADING TO LENASIA, PROCEED OVER THE RAILWAY CROSSING, PROCEED TO TRADE ROUTE MALL MAIN RANK, DROP OFF BACK, RETURN BACK TO N12 LEADING TO JOHANNESBURG, THEN TURN LEFT INTO OLD POTCHEFSTROOM ROAD, PROCEED TO PROTEA GARDEN MALL, DROP OFF, PROCEED TO MOROKA POLICE STATION, DROP OFF ALONG THE ROAD, PROCEED TO PIMVILLE, DROP OFF ALONG THE ROAD , PROCEED TO BARAGWANATH TAXI RANK, DROP OFF AND LOAD. AND RETURN THE SAME ROUTE
- 7.1.1.2 WESTONARIA MAIN TAXI RANK (DAVIES STREET) (Origin), KLOOF MINE TAXI RANK (Destination) -GPWRDMGWTS0510(1000VO1001GX00050404)FROM WESTONARIA DAVIES STREET TAXI RANK, LOAD, TURN LEFT INTO PRESIDENT STYN STREET, TURN RIGHT INTO VAN RIEBEECK STREET, TURN RIGHT INTO JAN BLIGNAUT STREET, THEN TURN RIGHT INTO N12 LEADING TO POTCHEFSTROOM, THEN TURN LEFT INTO A PRIVATE ROAD, DROP OFF AND PICK UP, TURN LEFT INTO BURNSKLOOF DRIVE, DROP OFF NEXT TO TOTAL GARAGE, PROCEED AND TURN LEFT INTO WATERKLOOF STREET, PROCEED PASS FOURWAY STOP, TURN RIGHT INTO BLOMSKLOOF DRIVE, PROCEED AND DROP OFF AND PICK UP AT SPAR, PROCEED AND TURN RIGHT INTO DE VILLIERSKLOOF STREET, DROP OFF, PROCEED AND TURN LEFT INTO PROTEA AVENUE, DROP OFF, TURN BACK AT PINE STREET AND RETURN ALONG PROTEA AVENUE, TURN LEFT INTO GLENHARVIE ROAD, PROCEED PASS KLOOF MINE MAIN OFFICES, PROCEED AND TURN LEFT NEXT TO THE KLOOF OLD POST OFFICES, PROCEED AND TURN RIGHT INTO THE MAIN GATE, PROCEED INTO THE MINE TAXI RANK, DROP OFF AND LOAD.RETURN THE SAME ROUTE
- 7.1.1.2 WESTONARIA MAIN TAXI RANK (EDWARD STREET) (Origin), COOKE 3 MINE TAXI RANK (Destination) -GPWRDMGWTS0527(1001GU1001HB10050405)FROM WESTONARIA EDWARD STREET MAIN TAXI RANK, LOAD, TURN RIGHT FORBES STREET, PROCEED AND TURN LEFT INTO VAN REEBIEK STREET, TURN LEFT INTO NEPTUNUS STREET, TURN RIGHT INTO R28, TURN LEFT INTO N12, PROCEED PASS SIMUNYE EXT 4, TURN LEFT INTO COOK SECTION PRIVATE RD, PROCEED ACROSS RAILWAY LINE, PROCEED AND ENTER COOK 3 MINE TAXI RANK, DROP OFF AND LOAD. RETURN THE SAME ROUTE

- 7.1.1.3 WESTONARIA MAIN TAXI RANK (DAVIES STREET) (Origin), VENTERSPOST AND TOWNSHIP PICK UP POINT NEXT TO POST OFFICE (Destination) - GPWRDMGWTS0520(1001GU1001H100050406)FROM WESTONARIA FORBES RANK, LOAD, TURN LEFT INTO FORBES STREET, THEN LEFT INTO CONDRINGTON STREET, THEN RIGHT OVER THE RAILWAY CROSSING, PROCEED AND TURN LEFT INTO VANDERBIJL STREET, PROCEED STRAIGHT TO VENTERPOST MINE, DROP OFF AND LOAD, THEN PROCEED TO VENTERPOST TOWNSHIP, DROP OFF AND LOAD. AND RETURN THE SAME ROUTE.
- 7.1.1.3 WESTONARIA MAIN TAXI RANK (DAVIES STREET) (Origin), RANDFONTEIN STATION MAIN TAXI RANK (Destination) - GPWRDMGWTS0526(1001GT1001G110050407)FROM FORBES STREET TAXI RANK, LOAD, PROCEED INTO FORBES STREET, PROCEED INTO BOTHA STREET, PROCEED UP TO EDWARDS STREET, TURN RIGHT INTO R28, PROCEED TO PEZVALLEY ROAD, DROP OFF, PROCEED TO SEGAETSHO ROAD DROP OFF, PROCEED TO NGQONYELA STREET, DROP OFF, PROCEED TO FOUR-WAY STOP, DROP OFF, PROCEED TO MAIN REEF ROAD IN RANDFONTEIN, TURN LEFT INTO TWEEDE STREET, TURN RIGHT INTO VILLAGE STREET, DROP OFF, PROCEED TO SUTHERLAND STREET, TURN LEFT INTO RANDFONTEIN STATION TAXI RANK, DROP OFF AND LOAD AND RETURN THE SAME ROUTE.
- 7.1.1.3 BEKKERSDAL MAIN TAXI RANK KHOMO-EA-HLABA (Origin), LEEUDOORN MINE TAXI RANK (Destination) -GPWRDMGWTS0511(1001H51001GY00051613)FROM BEKKERSDAL MAIN TAXI RANK, LOAD, TURN RIGHT INTO KHOMO-EA-HLABA STREET, PROCEED TO R28 ROAD, TURN LEFT INTO R28, THEN TURN RIGHT INTO N12, LEADING TO POTCHEFSTROOM, THEN TURN LEFT INTO A PRIVATE ROAD, DROP OFF AND LOAD, PROCEED PASS GLENHARVIE, THEN TURN RIGHT INTO A PRIVATE ROAD LEADING TO LEEUDORN MINE TAXI RANK DROP OFF AND LOAD AND RETURN THE SAME ROUTE.
- 7.1.1.3 WESTONARIA MAIN TAXI RANK (DAVIES STREET) (Origin), LIBANON MINE TAXI RANK (Destination) -GPWRDMGWTS0514(1000VO1001GZ00051614)FROM WESTONARIA DAVIES STREET TAXI RANK, LOAD, TURN LEFT INTO PRESIDENT STYN STREET, TURN RIGHT INTO BOTHA STREET WHICH JOINS BRIDGES STREET, THEN PROCEED STRAIGHT TO LIBANON MINE TAXI RANK. DROP OFF AND LOAD. AND RETURN THE SAME ROUTE
- 7.1.1.3 WESTONARIA MAIN TAXI RANK (DAVIES STREET) (Origin), CARLETONVILLE MAIN TAXI RANK (Destination) -GPWRDMGWTS0528(1000VO10000M10051617)FROM DAVIES STREET TAXI RANK, LOAD, PROCEED INTO ALLEN STREET, TURN RIGHT INTO BOTHA STREET, TURN LEFT INTO LIBANON GOLD MINE PRIVATE ROAD, THEN TURN RIGHT INTO N12 (JOHANNESBURG-POTCHEFSTROOM ROAD), THEN TURN RIGHT INTO R501, PROCEED PASS COROBRICK, DROP OFF, PROCEED TO EAST-DRIEFONTEIN ROAD, DROP OFF, PROCEED TO WEST-DRIEFONTEIN ROAD, DROP OFF, PROCEED TO FOUR WAY STOP, TURN INTO AGNEW STREET, PROCEED OVER RAILWAY LINE INTO AGATE STREET,PROCEED PASS ANNAN ROAD, THEN TURN INTO ONYX AVENUE, THEN TURN LEFT INTO CARLETONVILLE TAXI RANK, DROP OFF AND LOAD. AND BACK SAME ROUTE.

3) 2700 DIKELEDI STREET, BEKKERSDAAL, WESTONARIA, 1779 GREATER WESTONARIA

(02 May 2017)

GPGWR279(NEW APPLICATIONS)

TRANSPORT SERVICES

5) 1 x 15 (Seating)

Gazette Number:

1) AOGPGP0121624 2) N MOLAI 8910271183081 7

New OL

4) not available

6

6)

7.1.) Proposed List of Routes

7.1.1.) Minibus taxi-type service

- 7.1.1.1. BEKKERSDAL MAIN TAXI RANK KHOMO-EA-HLABA (Origin), LIBANON MINE TAXI RANK (Destination) -GPWRDMGWTS0513(1001H51001GZ00050376)FROM BEKEKRSDAL MAIN RANK, LOAD, TURN LEFT INTO KHOMO-EA-HLABA STREET, PROCEED TO R28 ROAD,TURN LEFT INTO R28, TURN RIGHT INTO VANDERBIJL STREET, TURN LEFT AND PROCEED OVER THE RAIL-WAY CROSSING,THEN TURN RIGHT AND LEFT THEN PROCEED STRAIGHT AND TURN RIGHT INTO BRIDGES STREET, PROCEED STRAIGHT TO LIBANON MINE TAXI RANK, DROP OFF AND LOAD RETURN USING SAME ROUTE BACK TO BEKKERSDAL
- 7.1.1.2. BEKKERSDAL MAIN TAXI RANK KHOMO-EA-HLABA (Origin), POORTJIE MAIN TAXI RANK (Destination) -GWRDMGWTS0539(1001H51001H000050377)FROM BEKKERSDAL KHOMO-EA-HLABA TAXI RANK, LOAD, TURN LEFT INTO KHOMO-EA-HLABA STREET, PROCEED AND TURN LEFT INTO R28, PROCEED PASS FOURWAY STOP (JHB-POTCH), PROCEED ON R28 AND ENTER POORTJIE MAIN TAXI RANK, DROP OFF AND LOAD AND BACK USING SAME ROUTE TO BEKKERSDAL VIA WESTONARIA

- 7.1.1.3. BEKKERSDAL MAIN TAXI RANK KHOMO-EA-HLABA (Origin), KLOOF MINE TAXI RANK (Destination) -GPWRDMGWTS0519(1001H51001GX00050378)FROM BEKKERSDAL MAIN RANK INTO KHOMO-EA-HLABA STREET, LOAD, TURN LEFT INTO R28, PROCEED PAST SIMUNYE SETTLEMENT INTO FOURWAY STOP, THEN TURN RIGHT INTO N12, PROCEED TILL PROTEA, DROP OFF AND LOAD ALONG THE ROAD, PROCEED TILL LIBANON PRIVATE ROAD, DROP OFF AND PICK UP ALONG THE ROAD, PROCEED AND TURN LEFT INTO GLENHARVIE PRIVATE ROAD, PROCEED AND TURN LEFT INTO BARNSKLOOF DRIVE, DROP OFF AND PICK UP NEXT TO TOTAL GARAGE, PROCEED AND TURN LEFT INTO BARNSKLOOF DRIVE, DROP OFF AND PICK UP NEXT TO TOTAL GARAGE, PROCEED AND DROP OFF ALONG THE ROAD TILL STOP SIGN, THEN TURN LEFT INTO WATERSKLOOF STREET, PROCEED PASSING FOUR-WAY STOP, TURN RIGHT INTO BLOMSKLOOF STREET, DROP OFF AND PICK UP AT SPAR, PROCEED AND TURN RIGHT INTO DEVILLIERS KLOOF STREET, DROP OFF AND PICK UP AT SPAR, PROCEED AND TURN RIGHT INTO DEVILLIERS KLOOF STREET, DROP OFF AND PICK UP TILL T-JUNCTION, TURN LEFT INTO PROTEA STREET, PROCEED AND DROP OFF/PICK UP TILL PINE STREET AND RETURN THE SAME ROUTE, TURN LEFT INTO GLENHARVIE/KLOOF PRIVATE ROAD, PROCEED PASS KLOOF MINE OFFICES, DROP OFF AND PICK UP ALONG THE ROAD, PROCEED TO THREE WAY STOP AND TURN LEFT INTO KLOOF MINE TAXI RANK, DROP OFF AND LOAD AND BACK THE SAME ROUTE.
- 7.1.1.4. BEKKERSDAL MAIN TAXI RANK KHOMO-EA-HLABA (Origin), ELISBURG MINE TAXI RANK (Destination) -GPWRDMGWTS0518(1000141001GW00050379)FROM BEKKERSDAL MAIN RANK INTO KHOMO-EA-HLABA STREET, LOAD; PROCEED TO R28 ROAD, TURN LEFT INTO R28, THEN PROCEED STRAIGHT AND CROSS THE FOUR WAY STOP, DROP OFF AND PICK UP, THEN TURN RIGHT INTO A ROAD WHICH PASSES HILLSHAVEN, THEN TURN LEFT INTO A ROAD LEADING TOWARD THE MINE AND TURN LEFT INTO A PRIVATE MINE ROAD LEADING TO ELISBURG MINE RANK AND RETURN THE SAME ROUTE
- 7.1.1.5. BEKKERSDAL MAIN TAXI RANK KHOMO-EA-HLABA (Origin), POORTJIE MAIN TAXI RANK (Destination) -GPWRDMGWTS0516(1000141001H000050380)FROM BEKKERSDAL MAIN RANK KHOMO-EA-HLABA STREET, LOAD, TURN LEFT INTO R28, PROCEED PAST SIMUNYE SETTLEMENT, PROCEED PASS FOUR WAY STOP, PROCEED ALONG R28 TO ENGEN GARAGE, DROP OFF AND PICK UP, THEN PROCEED STRAIGHT ALONG A ROAD LEADING TO VEREENIGING THEN TURN LEFT INTO A ROAD LEADING TO POORTJIE TAXI RANK, DROP OFF AND LOAD AND RETURN THE SAME ROUTE.
- 7.1.1.6. WESTONARIA MAIN TAXI RANK (DAVIES STREET) (Origin), WESTERN AREAS MINE MAIN TAXI RANK (Destination) - GPWRDMGWTS0508(1000141001GV00050381)FROM WESTONARIA DAVIES STREET RANK, LOAD, PROCEED INTO PRESIDENT STREET, PROCEED INTO VAN RIEBECK STREET, PROCEED INTO NEPTUNUS STREET, THEN TURN RIGHT INTO R28, PROCEED AND TURN LEFT INTO N12, THEN TURN RIGHT INTO A PRIVATE ROAD LEADING STRAIGHT TO WESTERN AREAS MINE TAXI RANK, DROP OFF AND LOAD AND RETURN THE SAME ROUTE.
- 7.1.1.7. BEKKERSDAL MAIN TAXI RANK KHOMO-EA-HLABA (Origin), LEEUDOORN MINE TAXI RANK (Destination) -GPWRDMGWTS0533(1000141001GY00050382)FROM BEKKERSDAL MAIN RANK, LOAD, TURN LEFT INTO KHOMO-EA-HLABA STREET, PROCEED AND TURN LEFT INTO R28, THEN TURN RIGHT INTO N12, TURN LEFT INTO PRIVATE ROAD PASSING GLENHARVIE, THEN TURN RIGHT INTO LEEUDORN MINE TAXI RANK, DROP OFF AND LOAD. AND RETURN SAME ROUTE
- 7.1.1.8. BEKKERSDAL MAIN TAXI RANK KHOMO-EA-HLABA (Origin), LIBANON MINE TAXI RANK (Destination) -GPWRDMGWTS0534(1000141001GZ00050383)FROM BEKEKRSDAL MAIN RANK, LOAD, TURN LEFT INTO KHOMO-EA-HLABA STREET, PROCEED AND TURN LEFT INTO R28, TURN RIGHT INTO VANDERBIJL STREET, TURN LEFT AND PROCEED OVER RAILWAY LINE, TURN RIGHT INTO BRIDGES STREET, THEN PROCEED STRAIGHT TO LIBANON MINE TAXI RANK, DROP OFF AND LOAD RETURN USING SAME ROUTE BACK TO BEKKERSDAL
- 7.1.1.9. BEKKERSDAL MAIN TAXI RANK KHOMO-EA-HLABA (Origin), KLOOF MINE TAXI RANK (Destination) -GWRDMGWTS0536(1000141001GX00050384)FROM BEKKERSDAL MAIN RANK, LOAD, TURN LEFT INTO KHOMO-EA-HLABA STREET, PROCEED AND TURN LEFT INTO R28, TURN RIGHT INTO N12, THEN TURN LEFT INTO ROAD PASSING GLENHARVIE, THEN TURN LEFT INTO PRIVATE ROAD LEADING STRAIGHT TO KLOOF MINE TAXI RANK, DROP OFF AND LOAD AND RETURN BACK SAME ROUTE
- 7.1.1.1 BEKKERSDAL MAIN TAXI RANK KHOMO-EA-HLABA (Origin), CARLETONVILLE MAIN TAXI RANK (Destination) -GPWRDMGWTS0535(10001410000M10050385)FROM BEKKERSDAL MAIN RANK, LOAD, TURN LEFT INTO KHOMO-EA-HLABA STREET, PROCEED AND TURN LEFT INTO R28, PROCEED TILL FOUR-WAY STOP (JHB-POTCH), TURN RIGHT INTO N12 WEST, PROCEED AND TURN RIGHT INTO R501, PROCEED UNTIL FOUR-WAY STOP, TURN RIGHT INTO ADNEW STREET, PROCEED OVER RAILWAY LINE INTO AGATE STREET, PROCEED ACROSS ANNAN ROAD, PROCEED INTO ONXY AVENUE, THEN TURN LEFT INTO CARLETONVILLE TAXI RANK, DROP OFF AND LOAD

AND BACK THE SAME ROUTE

- 7.1.1.1 BEKKERSDAL MAIN TAXI RANK KHOMO-EA-HLABA (Origin), ELISBURG MINE TAXI RANK (Destination) -GPWRDMGWTS0537(1000141001GW00050386)FROM BEKKERSDAL MAIN RANK, LOAD, TURN LEFT INTO KHOMO-EA-HLABA STREET, PROCEED AND TURN LEFT INTO R28,TURN RIGHT INTO N12, PROCEED STRAIGHT UNTIL TURNING RIGHT INTO ROAD PASSING HILLSHAVEN, TURN LEFT INTO ROAD LEADING TO ELISBURG MINE TAXI RANK, DROP OFF AND LOAD AND RETURN BACK TO BEKKERSDAL PASS WESTONARIA
- 7.1.1.1 BEKKERSDAL MAIN TAXI RANK KHOMO-EA-HLABA (Origin), VENTERSPOST AND TOWNSHIP PICK UP POINT NEXT TO POST OFFICE (Destination) - GPWRDMGWTS0532(1000141001H100050387)FROM BEKKERSDAL MAIN RANK, LOAD, TURN LEFT INTO KHOMO-EA-HLABA STREET, PROCEED STRAIGHT AND PASS THE R28, TURN RIGHT INTO A ROAD LEADING TO VENTERSPOST, PROCEED AND DROP OFF AT STOP SIGN, TURN RIGHT INTO VENTERSPOST PRIVATE ROAD, PROCEED AND ENTER VENTERSPOST TOWNSHIP TEMPORARY TAXI RANK NEXT TO POST OFFICE, DROP OFF AND LOAD. RETURN BACK THE SAME ROUTE
- 7.1.1.1 WESTONARIA MAIN TAXI RANK (DAVIES STREET) (Origin), LIBANON MINE TAXI RANK (Destination) -GPWRDMGWTS0514(1000VO1001GZ00051614)FROM WESTONARIA DAVIES STREET TAXI RANK, LOAD, TURN LEFT INTO PRESIDENT STYN STREET, TURN RIGHT INTO BOTHA STREET WHICH JOINS BRIDGES STREET, THEN PROCEED STRAIGHT TO LIBANON MINE TAXI RANK. DROP OFF AND LOAD. AND RETURN THE SAME ROUTE
- 7.1.1.1 WESTONARIA MAIN TAXI RANK (DAVIES STREET) (Origin), CARLETONVILLE MAIN TAXI RANK (Destination) -GPWRDMGWTS0528(1000VO10000M10051617)FROM DAVIES STREET TAXI RANK, LOAD, PROCEED INTO ALLEN STREET, TURN RIGHT INTO BOTHA STREET, TURN LEFT INTO LIBANON GOLD MINE PRIVATE ROAD, THEN TURN RIGHT INTO N12 (JOHANNESBURG-POTCHEFSTROOM ROAD), THEN TURN RIGHT INTO R501, PROCEED PASS COROBRICK, DROP OFF, PROCEED TO EAST-DRIEFONTEIN ROAD, DROP OFF, PROCEED TO WEST-DRIEFONTEIN ROAD, DROP OFF, PROCEED TO FOUR WAY STOP, TURN INTO AGNEW STREET, PROCEED OVER RAILWAY LINE INTO AGATE STREET,PROCEED PASS ANNAN ROAD, THEN TURN INTO ONYX AVENUE, THEN TURN LEFT INTO CARLETONVILLE TAXI RANK, DROP OFF AND LOAD. AND BACK SAME ROUTE.
- 7.1.1.1 BEKKERSDAL MAIN TAXI RANK KHOMO-EA-HLABA (Origin), LERATON HOSPITAL TAXI RANK (Destination) -GPWRDMGWTS0531(1000141001H910050388)FROM BEKKERSDAL MAIN RANK, LOAD, TURN LEFT INTO KHOMO-EA-HLABA STREET, TURN LEFT INTO PANYA-PANYA STREET, PROCEED TO THE NORTH WEST EXIT, TURN RIGHT INTO THE ROAD BETWEEN R28 & R558, THEN STRAIGHT AND TURN LEFT INTO R559. THEN STRAIGHT AND PASS A FOURWAY STOP, AND LEFT INTO LERATONG HOSPITAL MAIN TAXI RANK, DROP OFF AND LOAD. AND RETURN SAME ROUTE
- 7.1.1.1 BEKKERSDAL MAIN TAXI RANK KHOMO-EA-HLABA (Origin), COOKE 1, 2,3 & DOORNKOP MINE TAXI RANK (Destination) - GPWRDMGWTS0530(1000141001HA10050389)FROM BEKKERSDAL MAIN RANK, LOAD, TURN LEFT INTO KHOMO-EA-HLABA STREET, TURN LEFT INTO PANYA-PANYA STREET, THEN PROCEED TOWARDS THE NORTH-WEST, EXIT INTO THE ROAD BETWEEN R28 & R559, THEN TURN RIGHT INTO COOKE 2 MINE RANK, DROP OFF AND LOAD, PROCEED TO COOKE 3 MINE RANK, DROP OFF AND LOAD,PROCEED TO COOKE 1 MINE RANK, DROP OFF AND LOAD,RETURN BACK TO R559, PROCEED AND TURN LEFT INTO R558, PROCEED AND RETURN THE SAME ROUTE TO BEKKERSDAL
- 7.1.1.1 BEKKERSDAL MAIN TAXI RANK KHOMO-EA-HLABA (Origin), LENASIA & BARA MAIN TAXI RANK (STATRADE ROUTE MALL) (Destination) - GPWRDMGWTS0521(1000141001H200050390)FROM BEKKERSDAL MAIN RANK, RIGHT INTO KHOMO-EA-HLABA STREET, LOAD, THEN TURN LEFT INTO R28, THEN TURN LEFT INTO N12 LEADING TO JOHANNESBURG, THEN TURN RIGHT INTO R558 LEADING TO LENASIA, THEN TURN LEFT AND PROCEED OVER THE RAILWAY CROSSING, PROCEED TO MAIN RANK TRADE ROUTE MALL, DROP OFF, THEN BACK TO N12 LEADING TO JOHANNESBURG, THEN TURN LEFT INTO OLD POTCHEFSTROOM ROAD, STRAIGHT, PASS PROTEA GARDENS MALL, DROP OFF, PROCEED TO MOROKA POLICE STATION, DROP OFF ALONG THE ROAD, PROCEED TO PIMVILLE, DROP OFF, PROCEED TO BARAGWANATH TAXI RANK, DROP OFF AND LOAD AND RETURN THE SAME ROUTE.
- 7.1.1.1 BEKKERSDAL MAIN TAXI RANK KHOMO-EA-HLABA (Origin), WESTERN AREAS MINE MAIN TAXI RANK (Destination) - GPWRDMGWTS0517(1000141001GV00050391)FROM BEKKERSDAL MAIN RANK KHOMO-EA-HLABA STREET, LOAD,TURN LEFT INTO R28 PROCEED, PROCEED PAST SIMUNYE SETTLEMENT, PROCEED TO FOUR WAY STOP, DROP OFF AND LOAD THEN TURN LEFT INTO N12, THEN TURN RIGHT INTO A PRIVATE ROAD LEADING STRAIGHT TO WESTERN AREAS MINE TAXI RANK, DROP OFF AND LOAD AND RETURN THE SAME ROUTE

7.1.1.1 BEKKERSDAL MAIN TAXI RANK KHOMO-EA-HLABA (Origin), WESTONARIA MAIN TAXI RANK (EDWARD STREET) (Destination) - GPWRDMGWTS0505(1000141001GU00050392)FROM BEKKERSDAL MAIN TAXI RANK, LOAD, TURN RIGHT INTO KHOMO-EA-HLABA STREET, PROCEED AND TURN LEFT INTO R28, PROCEED AND TURN RIGHT INTO VAN DER BEIJL STREET. DROP OFF AND PICK UP, PROCEED TO GRINAKER, DROP OFF AND PICK UP, THEN TURN LEFT TO RAILWAY CROSSING, THEN TURN RIGHT INTO INDUSTRIAL AREA INTO DARFCALL STREET, PROCEED AND TURN LEFT INTO EDWARD AVENUE, PROCEED AND TURN RIGHT INTO THE WESTONARIA EDWARD STREET TAXI RANK. DROP OFF AND LOAD.

RETURN THE SAM EROUTE

ALTERNATIVELY: FROM R28, DROP OFF AT REAKAGA ROAD, PROCEED AND TURN BACK INTO EDWARD STREET, PROCEED ON EDWARD AND DROP OFF ALONG THE ROAD, PROCEED UNTIL YOU EBTER THE WESTONARION EDWARD STREET TAXI RANK

RETURN: TURN RIGHT INTO FORBES STREET, TURN LEFT INTO BOTHA STREET, TURN RIGHT INTO EDWARD STREET, AND PROCEED THROUGH THE SAME ROUTE TO BEKKERSDAL MAIN TAXI RANK.

- 7.1.1.2 BEKKERSDAL MAIN TAXI RANK KHOMO-EA-HLABA (Origin), CARLETONVILLE MAIN TAXI RANK (Destination) -GPWRDMGWTS0529(10001410000M10050393)FROM BEKKERSDAL TAXI RANK ON KHOMO-EA-HLABA STREET, LOAD, TURN LEFT INTO R28, PROCEED PAST SIMUNYE SETTLEMENT UNTIL FOURWAY STOP (JOHANNESBURG-POTCHEFSTROOM). TURN RIGHT INTO N12 WEST, PROCEED AND TURN RIGHT INTO R501, PROCEED TO COROBRICK, DROP OFF, PROCEED TO EAST-DRIEFONTEIN ROAD, DROP OFF, PROCEED TO WEST-DRIEFONTEIN ROAD, DROP OFF, PROCEED TO FOURWAY STOP, TURN RIGHT INTO AGNEW ROAD, PROCEED OVER RAILWAY LINE INTO AGATE STREET, PROCEED PASS ANNAN ROAD, THEN TURN INTO ONXY AVENUE, AND THEN TURN LEFT INTO CARLETONVILLE TAXI RANK, DROP OFF AND LOAD AND BACK THE SAME ROUTE
- 7.1.1.2 BEKKERSDAL MAIN TAXI RANK KHOMO-EA-HLABA (Origin), JOHANNESBURG WANDERES MAIN RANK (Destination) - GPWRDMGWTS0524(1000141001H600050394)FROM BEKKERSDAL TAXI RANK, LOAD, PROCEED INTO KHOMO-EA-HLABA STREET, PROCEED PASS BEKKERSDAL WEST CLINIC UNTIL STOP SIGN, TURN RIGHT INTO R28. AT THE FOUR-WAY STOP, TURN LEFT INTO N12, PROCEED PASS ZUURBEKOM GARAGE, DROP OFF AND PICK UP, PROCEED TO LENZ N12 ROBOT, DROP OFF ALONG THE ROAD, PROCEED PASS THE SOWETO TURN-OFF, PROCEED ON N12, TURN LEFT INTO M2 EAST AND THEN TURN INTO RISSIK STREET. TURN RIGHT INTO BREE STREET AND THEN TURN LEFT INTO WANDERERS STREET, PROCEED AND ENTER WANDERES TAXI RANK. DROP OFF AND LOAD AND BACK THE SAME ROUTE.
- 7.1.1.2 BEKKERSDAL MAIN TAXI RANK KHOMO-EA-HLABA (Origin), MACHAENENG TAXI RANK (Destination) -GPWRDMGWTS0547(1000141001H800050395)FROM BEKKERSDAL TAXI RANK, LOAD, TURN LEFT INTO KHOMO-EA-HLABA STREET, PROCEED AND TURN LEFT INTO R28 TO VEREENIGING, PROCEED AND PASS THE JHB-POTCH FOUR-WAY STOP. PROCEED ON R28 AND TURN LEFT INTO GOLDEN HIGHWAY, AND TURN RIGHT INTO EVATON. COLLECT HAWKERS FROM THE FOLLOWING ADDRESS – 293 AVENDAL RD, 276 BATES ROAD, 293 WEST ROAD, 380 AVONDAL ROAD, 277 AVONDAL RD BACK THE SAME ROUTE
- 7.1.1.2 WESTONARIA MAIN TAXI RANK (FORGES STREET) (Origin), RANDFONTEIN STATION MAIN TAXI RANK (Destination) - GPWRDMGWTS0501(1001GT1001G110050397)FROM WESTONARIA FORBES STREET MAIN TAXI RANK, LOAD, PROCEED INTO FORBES STREET, PROCEED INTO BOTHA STREET, PROCEED TO EDWARD STREET, PROCEED INTO R28, DROP-OFF AND LOAD NEXT TO SEGAETSHO ROAD, PROCEED TO NGQONYELA STREET, DROP -OFF AND PICK UP, PROCEED TO FOUR WAYS STOP, DROP OFF, PROCEED TO RANDFONTEIN MAIN REEF ROAD AND THEN TURN LEFT INTO TWEEDE STREET, TURN RIGHT INTO VILLAGE STREET, DROP OFF, PROCEED TO SUTHERLAND STREET, TURN RIGHT INTO RANDFONTEIN STATION MAIN TAXI RANK, DROP OFF AND LOAD. RETURN THE SAME ROUTE
- 7.1.1.2 BEKKERSDAL MAIN TAXI RANK KHOMO-EA-HLABA (Origin), RANDFONTEIN STATION MAIN TAXI RANK (Destination) - GPWRDMGWTS0525(1000141001G110050398)FROM KHOMO-EA-HLABA STREET, LOAD, TURN RIGHT INTO R28 TO RANDFONTEIN, PROCEED TO PELZVALLEY ROAD, DROP OFF AND PICK UP ALONG THE ROAD, PROCEED TO SEGAETSHO ROAD, DROP OFF AND PICK UP, PROCEED TO NGQONYELA STREET, DROP OFF AND PICK UP, PROCEED TO FOUR WAY STOP, DROP OFF, PROCEED TO RANDFONTEIN MAIN REEF ROAD, TURN LEFT INTO TWEEDE STREET, AND TURN RIGHT INTO VILLAGE STREET, DROP OFF, PROCEED TO SUTHERLAND STREET, TURN LEFT AND ENTER RANDFONTEIN STATION MAIN TAXI RANK, DROP OFF AND LOAD AND RETURN SAME ROUTE.
- 7.1.1.2 WESTONARIA MAIN TAXI RANK (DAVIES STREET) (Origin), LEEUDOORN MINE TAXI RANK (Destination) -GPWRDMGWTS0512(1000VO1001GY00050399)FROM WESTONARIA DAVIES STREET MAIN RANK, LOAD, TURN

LEFT INTO PRESIDENT STEIN STREET, PROCEED AND TURN RIGHT INTO VAN BIEBEEK STREET, TURN RIGHT INTO JAN BLIGNAUT ROAD, PROCEED AND JOIN N12 LEADING TO POTCEFSTROOM, THEN TURN LEFT INTO A PRIVATE ROAD, DROP OFF AND LOAD, PROCEED PASS GLENHARVIE, THEN TURN RIGHT INTO A PRIVATE ROAD LEADING TO LEEUDORN MINE TAXI RANK, DROP OFF AND LOAD AND RETURN THE SAME ROUTE

- 7.1.1.2 WESTONARIA MAIN TAXI RANK (DAVIES STREET) (Origin), POORTJIE MAIN TAXI RANK (Destination) -GPWRDMGWTS0515(1000VO1001H000050400)FROM WESTONARIA DAVIES STREET RANK, LOAD, PROCEED INTO PRESIDENT STREET, PROCEED INTO NEPTUNUS STREET, THEN TURN RIGHT INTO R28, PROCEED PASS FOUR WAY STOP, ALONG R28 DROP OFF, PROCEED TO ENGEN GARAGE DROP OFF AND PICK UP, PROCEED TO JACHFONTEIN, DROP OFF AND PICK UP, PROCEED AND TURN LEFT INTO A ROAD LEADING TO POORTJIE MAIN RANK, DROP OFF AND LOAD AND RETURN THE SAME ROUTE
- 7.1.1.2 BEKKERSDAL MAIN TAXI RANK KHOMO-EA-HLABA (Origin), WESTERN AREAS MINE MAIN TAXI RANK (Destination) - GPWRDMGWTS0538(1000VO1001GV00050401)FROM BEKKERSDAL MAIN TAXI RANK, LOAD, TURN LEFT INTO KHOMO-EA-HLABA STREET, TURN LEFT INTO R28, PROCEED PAST SIMUNYE SETTLEMENT, TURN LEFT INTO N12, THEN TURN RIGHT INTO PRIVATE ROAD LEADING TO WESTERN AREAS MINE TAXI RANK, DROP OFF AND LOAD AND RETURN THE SAME ROUTE
- 7.1.1.2 WESTONARIA MAIN TAXI RANK (DAVIES STREET) (Origin), ELISBURG MINE TAXI RANK (Destination) -GPWRDMGWTS0509(1000VO1001GW00050402)FROM WESTONARIA DAVIES STREET RANK, LOAD, PROCEED INTO PRESIDENT STREET, PROCEED INTO VAN RIEBEECK STREET, PROCEED INTO NEPTUNUS STREET, THEN TURN RIGHT INTO R28, PROCEED PASS FOUR WAY STOP, DROP OFF AND PICK UP ALONG R28, PROCEED INTO R28 ROAD LEADING TO VEREENIGING, THEN TURN RIGHT INTO A PRIVATE ROAD PASSING HILLSHAVEN, DROP OFF AND PICK UP, THEN PROCEED INTO D1520 ROAD, TURN LEFT INTO A PRIVATE ROAD LEADING TO ELISBURG MINE TAXI RANK. DROP OFF AND LOAD AND RETURN THE SAME ROUTE.
- 7.1.1.2 WESTONARIA MAIN TAXI RANK (DAVIES STREET) (Origin), LENASIA & BARA STATION MAIN TAXI RANK (TRADE ROUTE MALL) (Destination) - GPWRDMGWTS0522(1000VO1001H300050403)FROM WESTONARIA DAVIES STREET RANK, LOAD, PROCEED INTO PRESIDENT STREET, PROCEED INTO VAN RIEBEECK STREET, PROCEED INTO NEPUTUNUS STREET, TURN RIGHT INTO R28, THEN LEFT INTO N12, PROCEED TO ZUURBEKOM GARAGE, DROP OFF AND LOAD, PROCEED INTO R558, LEADING TO LENASIA, PROCEED OVER THE RAILWAY CROSSING, PROCEED TO TRADE ROUTE MALL MAIN RANK, DROP OFF BACK, RETURN BACK TO N12 LEADING TO JOHANNESBURG, THEN TURN LEFT INTO OLD POTCHEFSTROOM ROAD, PROCEED TO PROTEA GARDEN MALL, DROP OFF, PROCEED TO MOROKA POLICE STATION, DROP OFF ALONG THE ROAD, PROCEED TO PIMVILLE, DROP OFF ALONG THE ROAD , PROCEED TO BARAGWANATH TAXI RANK, DROP OFF AND I OAD

AND RETURN THE SAME ROUTE

- 7.1.1.3 WESTONARIA MAIN TAXI RANK (DAVIES STREET) (Origin), KLOOF MINE TAXI RANK (Destination) -GPWRDMGWTS0510(1000VO1001GX00050404)FROM WESTONARIA DAVIES STREET TAXI RANK, LOAD, TURN LEFT INTO PRESIDENT STYN STREET, TURN RIGHT INTO VAN RIEBEECK STREET, TURN RIGHT INTO JAN BLIGNAUT STREET, THEN TURN RIGHT INTO N12 LEADING TO POTCHEFSTROOM, THEN TURN LEFT INTO A PRIVATE ROAD, DROP OFF AND PICK UP, TURN LEFT INTO BURNSKLOOF DRIVE, DROP OFF NEXT TO TOTAL GARAGE, PROCEED AND TURN LEFT INTO WATERKLOOF STREET, PROCEED PASS FOURWAY STOP, TURN RIGHT INTO BLOMSKLOOF DRIVE, PROCEED AND DROP OFF AND PICK UP AT SPAR, PROCEED AND TURN RIGHT INTO DE VILLIERSKLOOF STREET, DROP OFF, PROCEED AND TURN LEFT INTO PROTEA AVENUE, DROP OFF, TURN BACK AT PINE STREET AND RETURN ALONG PROTEA AVENUE, TURN LEFT INTO GLENHARVIE ROAD, PROCEED PASS KLOOF MINE MAIN OFFICES, PROCEED AND TURN LEFT NEXT TO THE KLOOF OLD POST OFFICES, PROCEED AND TURN RIGHT INTO THE MINE MAIN GATE, PROCEED INTO THE MINE TAXI RANK, DROP OFF AND LOAD.RETURN THE SAME ROUTE
- 7.1.1.3 WESTONARIA MAIN TAXI RANK (EDWARD STREET) (Origin), COOKE 3 MINE TAXI RANK (Destination) -GPWRDMGWTS0527(1001GU1001HB10050405)FROM WESTONARIA EDWARD STREET MAIN TAXI RANK, LOAD, TURN RIGHT FORBES STREET, PROCEED AND TURN LEFT INTO VAN REEBIEK STREET, TURN LEFT INTO NEPTUNUS STREET, TURN RIGHT INTO R28, TURN LEFT INTO N12, PROCEED PASS SIMUNYE EXT 4, TURN LEFT INTO COOK SECTION PRIVATE RD, PROCEED ACROSS RAILWAY LINE, PROCEED AND ENTER COOK 3 MINE TAXI RANK, DROP OFF AND LOAD. RETURN THE SAME ROUTE
- 7.1.1.3 WESTONARIA MAIN TAXI RANK (DAVIES STREET) (Origin), VENTERSPOST AND TOWNSHIP PICK UP POINT NEXT TO POST OFFICE (Destination) - GPWRDMGWTS0520(1001GU1001H100050406)FROM WESTONARIA FORBES RANK, LOAD, TURN LEFT INTO FORBES STREET, THEN LEFT INTO CONDRINGTON STREET, THEN

RIGHT OVER THE RAILWAY CROSSING, PROCEED AND TURN LEFT INTO VANDERBIJL STREET, PROCEED STRAIGHT TO VENTERPOST MINE, DROP OFF AND LOAD, THEN PROCEED TO VENTERPOST TOWNSHIP, DROP OFF AND LOAD. AND RETURN THE SAME ROUTE.

- 7.1.1.3 WESTONARIA MAIN TAXI RANK (DAVIES STREET) (Origin), RANDFONTEIN STATION MAIN TAXI RANK (Destination) - GPWRDMGWTS0526(1001GT1001G110050407)FROM FORBES STREET TAXI RANK, LOAD, PROCEED INTO FORBES STREET, PROCEED INTO BOTHA STREET, PROCEED UP TO EDWARDS STREET, TURN RIGHT INTO R28, PROCEED TO PEZVALLEY ROAD, DROP OFF, PROCEED TO SEGAETSHO ROAD DROP OFF, PROCEED TO NGQONYELA STREET, DROP OFF, PROCEED TO FOUR-WAY STOP, DROP OFF, PROCEED TO MAIN REEF ROAD IN RANDFONTEIN, TURN LEFT INTO TWEEDE STREET, TURN RIGHT INTO VILLAGE STREET, DROP OFF, PROCEED TO SUTHERLAND STREET, TURN LEFT INTO RANDFONTEIN STATION TAXI RANK, DROP OFF AND LOAD AND RETURN THE SAME ROUTE.
- 7.1.1.3 BEKKERSDAL MAIN TAXI RANK KHOMO-EA-HLABA (Origin), LEEUDOORN MINE TAXI RANK (Destination) -GPWRDMGWTS0511(1001H51001GY00051613)FROM BEKKERSDAL MAIN TAXI RANK, LOAD, TURN RIGHT INTO KHOMO-EA-HLABA STREET, PROCEED TO R28 ROAD, TURN LEFT INTO R28, THEN TURN RIGHT INTO N12, LEADING TO POTCHEFSTROOM, THEN TURN LEFT INTO A PRIVATE ROAD, DROP OFF AND LOAD, PROCEED PASS GLENHARVIE, THEN TURN RIGHT INTO A PRIVATE ROAD LEADING TO LEEUDORN MINE TAXI RANK DROP OFF AND LOAD AND RETURN THE SAME ROUTE.

1) AOGPGP0121624 2) GJ LEGAE 5402065393087 8	3) 1416 LEGWANE STR., BEKKERSDAL, WESTONARIA, 1779 GREATER WESTONARIA TRANSPORT SERVICES
4) not available New OL6)	5) 1 x 15 (Seating) Gazette Number: GPGWR279(NEW APPLICATIONS) (02 May 2017)

7.1.) Proposed List of Routes

7.1.1.) Minibus taxi-type service

- 7.1.1.1. BEKKERSDAL MAIN TAXI RANK KHOMO-EA-HLABA (Origin), LEEUDOORN MINE TAXI RANK (Destination) -GPWRDMGWTS0511(1001H51001GY00051613)FROM BEKKERSDAL MAIN TAXI RANK, LOAD, TURN RIGHT INTO KHOMO-EA-HLABA STREET, PROCEED TO R28 ROAD, TURN LEFT INTO R28, THEN TURN RIGHT INTO N12, LEADING TO POTCHEFSTROOM, THEN TURN LEFT INTO A PRIVATE ROAD, DROP OFF AND LOAD, PROCEED PASS GLENHARVIE, THEN TURN RIGHT INTO A PRIVATE ROAD LEADING TO LEEUDORN MINE TAXI RANK DROP OFF AND LOAD AND RETURN THE SAME ROUTE.
- 7.1.1.2. WESTONARIA MAIN TAXI RANK (DAVIES STREET) (Origin), LIBANON MINE TAXI RANK (Destination) -GPWRDMGWTS0514(1000VO1001GZ00051614)FROM WESTONARIA DAVIES STREET TAXI RANK, LOAD, TURN LEFT INTO PRESIDENT STYN STREET, TURN RIGHT INTO BOTHA STREET WHICH JOINS BRIDGES STREET, THEN PROCEED STRAIGHT TO LIBANON MINE TAXI RANK. DROP OFF AND LOAD. AND RETURN THE SAME ROUTE
- 7.1.1.3. WESTONARIA MAIN TAXI RANK (DAVIES STREET) (Origin), LENASIA & BARA STATION MAIN TAXI RANK (TRADE ROUTE MALL) (Destination) GPWRDMGWTS0522(1000VO1001H300050403)FROM WESTONARIA DAVIES STREET RANK, LOAD, PROCEED INTO PRESIDENT STREET, PROCEED INTO VAN RIEBEECK STREET, PROCEED INTO NEPUTUNUS STREET, TURN RIGHT INTO R28, THEN LEFT INTO N12, PROCEED TO ZUURBEKOM GARAGE, DROP OFF AND LOAD, PROCEED INTO R558, LEADING TO LENASIA, PROCEED OVER THE RAILWAY CROSSING, PROCEED TO TRADE ROUTE MALL MAIN RANK, DROP OFF BACK, RETURN BACK TO N12 LEADING TO JOHANNESBURG, THEN TURN LEFT INTO OLD POTCHEFSTROOM ROAD, PROCEED TO PROTEA GARDEN MALL, DROP OFF, PROCEED TO MOROKA POLICE STATION, DROP OFF ALONG THE ROAD, PROCEED TO PIMVILLE, DROP OFF ALONG THE ROAD , PROCEED TO BARAGWANATH TAXI RANK, DROP OFF AND LOAD.

AND RETURN THE SAME ROUTE

- 7.1.1.4. WESTONARIA MAIN TAXI RANK (EDWARD STREET) (Origin), COOKE 3 MINE TAXI RANK (Destination) -GPWRDMGWTS0527(1001GU1001HB10050405)FROM WESTONARIA EDWARD STREET MAIN TAXI RANK, LOAD, TURN RIGHT FORBES STREET, PROCEED AND TURN LEFT INTO VAN REEBIEK STREET, TURN LEFT INTO NEPTUNUS STREET, TURN RIGHT INTO R28, TURN LEFT INTO N12, PROCEED PASS SIMUNYE EXT 4, TURN LEFT INTO COOK SECTION PRIVATE RD, PROCEED ACROSS RAILWAY LINE, PROCEED AND ENTER COOK 3 MINE TAXI RANK, DROP OFF AND LOAD. RETURN THE SAME ROUTE
- 7.1.1.5. WESTONARIA MAIN TAXI RANK (DAVIES STREET) (Origin), RANDFONTEIN STATION MAIN TAXI RANK

(Destination) - GPWRDMGWTS0526(1001GT1001G110050407)FROM FORBES STREET TAXI RANK, LOAD, PROCEED INTO FORBES STREET, PROCEED INTO BOTHA STREET, PROCEED UP TO EDWARDS STREET, TURN RIGHT INTO R28, PROCEED TO PEZVALLEY ROAD, DROP OFF, PROCEED TO SEGAETSHO ROAD DROP OFF, PROCEED TO NGQONYELA STREET, DROP OFF, PROCEED TO FOUR-WAY STOP, DROP OFF, PROCEED TO MAIN REEF ROAD IN RANDFONTEIN, TURN LEFT INTO TWEEDE STREET, TURN RIGHT INTO VILLAGE STREET, DROP OFF, PROCEED TO SUTHERLAND STREET, TURN LEFT INTO RANDFONTEIN STATION TAXI RANK, DROP OFF AND LOAD AND RETURN THE SAME ROUTE.


- 7.1.1.6. WESTONARIA MAIN TAXI RANK (DAVIES STREET) (Origin), VENTERSPOST AND TOWNSHIP PICK UP POINT NEXT TO POST OFFICE (Destination) - GPWRDMGWTS0520(1001GU1001H100050406)FROM WESTONARIA FORBES RANK, LOAD, TURN LEFT INTO FORBES STREET, THEN LEFT INTO CONDRINGTON STREET, THEN RIGHT OVER THE RAILWAY CROSSING, PROCEED AND TURN LEFT INTO VANDERBIJL STREET, PROCEED STRAIGHT TO VENTERPOST MINE, DROP OFF AND LOAD, THEN PROCEED TO VENTERPOST TOWNSHIP, DROP OFF AND LOAD. AND RETURN THE SAME ROUTE.
- 7.1.1.7. WESTONARIA MAIN TAXI RANK (DAVIES STREET) (Origin), KLOOF MINE TAXI RANK (Destination) -GPWRDMGWTS0510(1000VO1001GX00050404)FROM WESTONARIA DAVIES STREET TAXI RANK, LOAD, TURN LEFT INTO PRESIDENT STYN STREET, TURN RIGHT INTO VAN RIEBEECK STREET, TURN RIGHT INTO JAN BLIGNAUT STREET, THEN TURN RIGHT INTO N12 LEADING TO POTCHEFSTROOM, THEN TURN LEFT INTO A PRIVATE ROAD, DROP OFF AND PICK UP, TURN LEFT INTO BURNSKLOOF DRIVE, DROP OFF NEXT TO TOTAL GARAGE, PROCEED AND TURN LEFT INTO WATERKLOOF STREET, PROCEED PASS FOURWAY STOP, TURN RIGHT INTO BLOMSKLOOF DRIVE, PROCEED AND DROP OFF AND PICK UP AT SPAR, PROCEED AND TURN RIGHT INTO DE VILLIERSKLOOF STREET, DROP OFF, PROCEED AND TURN LEFT INTO PROTEA AVENUE, DROP OFF, TURN BACK AT PINE STREET AND RETURN ALONG PROTEA AVENUE, TURN LEFT INTO GLENHARVIE ROAD, PROCEED PASS KLOOF MINE MAIN OFFICES, PROCEED AND TURN LEFT NEXT TO THE KLOOF OLD POST OFFICES, PROCEED AND TURN RIGHT INTO THE MINE MAIN GATE, PROCEED INTO THE MINE TAXI RANK, DROP OFF AND LOAD.RETURN THE SAME ROUTE
- 7.1.1.8. WESTONARIA MAIN TAXI RANK (DAVIES STREET) (Origin), ELISBURG MINE TAXI RANK (Destination) -GPWRDMGWTS0509(1000VO1001GW00050402)FROM WESTONARIA DAVIES STREET RANK, LOAD, PROCEED INTO PRESIDENT STREET, PROCEED INTO VAN RIEBEECK STREET, PROCEED INTO NEPTUNUS STREET, THEN TURN RIGHT INTO R28, PROCEED PASS FOUR WAY STOP, DROP OFF AND PICK UP ALONG R28, PROCEED INTO R28 ROAD LEADING TO VEREENIGING, THEN TURN RIGHT INTO A PRIVATE ROAD PASSING HILLSHAVEN, DROP OFF AND PICK UP, THEN PROCEED INTO D1520 ROAD, TURN LEFT INTO A PRIVATE ROAD LEADING TO ELISBURG MINE TAXI RANK. DROP OFF AND LOAD AND RETURN THE SAME ROUTE.
- 7.1.1.9. WESTONARIA MAIN TAXI RANK (DAVIES STREET) (Origin), POORTJIE MAIN TAXI RANK (Destination) -GPWRDMGWTS0515(1000VO1001H000050400)FROM WESTONARIA DAVIES STREET RANK, LOAD, PROCEED INTO PRESIDENT STREET, PROCEED INTO NEPTUNUS STREET, THEN TURN RIGHT INTO R28, PROCEED PASS FOUR WAY STOP, ALONG R28 DROP OFF, PROCEED TO ENGEN GARAGE DROP OFF AND PICK UP, PROCEED TO JACHFONTEIN, DROP OFF AND PICK UP, PROCEED AND TURN LEFT INTO A ROAD LEADING TO POORTJIE MAIN RANK, DROP OFF AND LOAD AND RETURN THE SAME ROUTE
- 7.1.1.1 BEKKERSDAL MAIN TAXI RANK KHOMO-EA-HLABA (Origin), JOHANNESBURG WANDERES MAIN RANK (Destination) - GPWRDMGWTS0524(1000141001H600050394)FROM BEKKERSDAL TAXI RANK, LOAD, PROCEED INTO KHOMO-EA-HLABA STREET, PROCEED PASS BEKKERSDAL WEST CLINIC UNTIL STOP SIGN, TURN RIGHT INTO R28. AT THE FOUR-WAY STOP, TURN LEFT INTO N12, PROCEED PASS ZUURBEKOM GARAGE, DROP OFF AND PICK UP, PROCEED TO LENZ N12 ROBOT, DROP OFF ALONG THE ROAD, PROCEED PASS THE SOWETO TURN-OFF, PROCEED ON N12, TURN LEFT INTO M2 EAST AND THEN TURN INTO RISSIK STREET. TURN RIGHT INTO BREE STREET AND THEN TURN LEFT INTO WANDERERS STREET, PROCEED AND ENTER WANDERES TAXI RANK. DROP OFF AND LOAD AND BACK THE SAME ROUTE.
- 7.1.1.1 WESTONARIA MAIN TAXI RANK (FORGES STREET) (Origin), RANDFONTEIN STATION MAIN TAXI RANK (Destination) - GPWRDMGWTS0501(1001GT1001G110050397)FROM WESTONARIA FORBES STREET MAIN TAXI RANK, LOAD, PROCEED INTO FORBES STREET, PROCEED INTO BOTHA STREET, PROCEED TO EDWARD STREET, PROCEED INTO R28, DROP-OFF AND LOAD NEXT TO SEGAETSHO ROAD, PROCEED TO NGQONYELA STREET, DROP -OFF AND PICK UP, PROCEED TO FOUR WAYS STOP, DROP OFF, PROCEED TO RANDFONTEIN MAIN REEF ROAD AND THEN TURN LEFT INTO TWEEDE STREET, TURN RIGHT INTO VILLAGE STREET, DROP OFF, PROCEED TO SUTHERLAND STREET, TURN RIGHT INTO RANDFONTEIN STATION MAIN TAXI RANK, DROP OFF AND LOAD. RETURN THE SAME ROUTE
- 7.1.1.1 WESTONARIA MAIN TAXI RANK (DAVIES STREET) (Origin), LEEUDOORN MINE TAXI RANK (Destination) -GPWRDMGWTS0512(1000VO1001GY00050399)FROM WESTONARIA DAVIES STREET MAIN RANK, LOAD, TURN

LEFT INTO PRESIDENT STEIN STREET, PROCEED AND TURN RIGHT INTO VAN BIEBEEK STREET, TURN RIGHT INTO JAN BLIGNAUT ROAD, PROCEED AND JOIN N12 LEADING TO POTCEFSTROOM, THEN TURN LEFT INTO A PRIVATE ROAD, DROP OFF AND LOAD, PROCEED PASS GLENHARVIE, THEN TURN RIGHT INTO A PRIVATE ROAD LEADING TO LEEUDORN MINE TAXI RANK, DROP OFF AND LOAD AND RETURN THE SAME ROUTE

- 7.1.1.1 BEKKERSDAL MAIN TAXI RANK KHOMO-EA-HLABA (Origin), WESTERN AREAS MINE MAIN TAXI RANK (Destination) - GPWRDMGWTS0538(1000VO1001GV00050401)FROM BEKKERSDAL MAIN TAXI RANK, LOAD, TURN LEFT INTO KHOMO-EA-HLABA STREET, TURN LEFT INTO R28, PROCEED PAST SIMUNYE SETTLEMENT, TURN LEFT INTO N12, THEN TURN RIGHT INTO PRIVATE ROAD LEADING TO WESTERN AREAS MINE TAXI RANK, DROP OFF AND LOAD. AND RETURN THE SAME ROUTE
- 7.1.1.1 BEKKERSDAL MAIN TAXI RANK KHOMO-EA-HLABA (Origin), RANDFONTEIN STATION MAIN TAXI RANK (Destination) - GPWRDMGWTS0525(1000141001G110050398)FROM KHOMO-EA-HLABA STREET, LOAD, TURN RIGHT INTO R28 TO RANDFONTEIN, PROCEED TO PELZVALLEY ROAD, DROP OFF AND PICK UP ALONG THE ROAD, PROCEED TO SEGAETSHO ROAD, DROP OFF AND PICK UP, PROCEED TO NGQONYELA STREET, DROP OFF AND PICK UP, PROCEED TO FOUR WAY STOP, DROP OFF, PROCEED TO RANDFONTEIN MAIN REEF ROAD, TURN LEFT INTO TWEEDE STREET, AND TURN RIGHT INTO VILLAGE STREET, DROP OFF, PROCEED TO SUTHERLAND STREET, TURN LEFT AND ENTER RANDFONTEIN STATION MAIN TAXI RANK, DROP OFF AND LOAD AND RETURN SAME ROUTE.
- 7.1.1.1 BEKKERSDAL MAIN TAXI RANK KHOMO-EA-HLABA (Origin), MACHAENENG TAXI RANK (Destination) -GPWRDMGWTS0547(1000141001H800050395)FROM BEKKERSDAL TAXI RANK, LOAD, TURN LEFT INTO KHOMO-EA-HLABA STREET, PROCEED AND TURN LEFT INTO R28 TO VEREENIGING, PROCEED AND PASS THE JHB-POTCH FOUR-WAY STOP. PROCEED ON R28 AND TURN LEFT INTO GOLDEN HIGHWAY, AND TURN RIGHT INTO EVATON. COLLECT HAWKERS FROM THE FOLLOWING ADDRESS – 293 AVENDAL RD, 276 BATES ROAD, 293 WEST ROAD, 380 AVONDAL ROAD, 277 AVONDAL RD BACK THE SAME ROUTE
- 7.1.1.1 BEKKERSDAL MAIN TAXI RANK KHOMO-EA-HLABA (Origin), CARLETONVILLE MAIN TAXI RANK (Destination) -GPWRDMGWTS0529(10001410000M10050393)FROM BEKKERSDAL TAXI RANK ON KHOMO-EA-HLABA STREET, LOAD, TURN LEFT INTO R28, PROCEED PAST SIMUNYE SETTLEMENT UNTIL FOURWAY STOP (JOHANNESBURG-POTCHEFSTROOM). TURN RIGHT INTO N12 WEST, PROCEED AND TURN RIGHT INTO R501, PROCEED TO COROBRICK, DROP OFF, PROCEED TO EAST-DRIEFONTEIN ROAD, DROP OFF, PROCEED TO WEST-DRIEFONTEIN ROAD, DROP OFF, PROCEED TO FOURWAY STOP, TURN RIGHT INTO AGNEW ROAD, PROCEED OVER RAILWAY LINE INTO AGATE STREET, PROCEED PASS ANNAN ROAD, THEN TURN INTO ONXY AVENUE, AND THEN TURN LEFT INTO CARLETONVILLE TAXI RANK, DROP OFF AND LOAD AND BACK THE SAME ROUTE
- 7.1.1.1 BEKKERSDAL MAIN TAXI RANK KHOMO-EA-HLABA (Origin), ELISBURG MINE TAXI RANK (Destination) -GPWRDMGWTS0537(1000141001GW00050386)FROM BEKKERSDAL MAIN RANK, LOAD, TURN LEFT INTO KHOMO-EA-HLABA STREET, PROCEED AND TURN LEFT INTO R28,TURN RIGHT INTO N12, PROCEED STRAIGHT UNTIL TURNING RIGHT INTO ROAD PASSING HILLSHAVEN, TURN LEFT INTO ROAD LEADING TO ELISBURG MINE TAXI RANK, DROP OFF AND LOAD AND RETURN BACK TO BEKKERSDAL PASS WESTONARIA
- 7.1.1.1 BEKKERSDAL MAIN TAXI RANK KHOMO-EA-HLABA (Origin), LERATON HOSPITAL TAXI RANK (Destination) -GPWRDMGWTS0531(1000141001H910050388)FROM BEKKERSDAL MAIN RANK, LOAD, TURN LEFT INTO KHOMO-EA-HLABA STREET, TURN LEFT INTO PANYA-PANYA STREET, PROCEED TO THE NORTH WEST EXIT, TURN RIGHT INTO THE ROAD BETWEEN R28 & R558, THEN STRAIGHT AND TURN LEFT INTO R559. THEN STRAIGHT AND PASS A FOURWAY STOP, AND LEFT INTO LERATONG HOSPITAL MAIN TAXI RANK, DROP OFF AND LOAD. AND RETURN SAME ROUTE
- 7.1.1.1 BEKKERSDAL MAIN TAXI RANK KHOMO-EA-HLABA (Origin), LENASIA & BARA MAIN TAXI RANK (STATRADE ROUTE MALL) (Destination) GPWRDMGWTS0521(1000141001H200050390)FROM BEKKERSDAL MAIN RANK, RIGHT INTO KHOMO-EA-HLABA STREET, LOAD, THEN TURN LEFT INTO R28, THEN TURN LEFT INTO N12 LEADING TO JOHANNESBURG, THEN TURN RIGHT INTO R558 LEADING TO LENASIA, THEN TURN LEFT AND PROCEED OVER THE RAILWAY CROSSING, PROCEED TO MAIN RANK TRADE ROUTE MALL, DROP OFF, THEN BACK TO N12 LEADING TO JOHANNESBURG, THEN TURN LEFT INTO OLD POTCHEFSTROOM ROAD, STRAIGHT, PASS PROTEA GARDENS MALL, DROP OFF, PROCEED TO MOROKA POLICE STATION, DROP OFF ALONG THE ROAD, PROCEED TO PIMVILLE, DROP OFF, PROCEED TO BARAGWANATH TAXI RANK, DROP OFF AND LOAD AND RETURN THE SAME ROUTE.

CONTINUES ON PAGE 642 - PART 6

This gazette is also available free online at www.gpwonline.co.za



7.1.1.2 BEKKERSDAL MAIN TAXI RANK KHOMO-EA-HLABA (Origin), WESTONARIA MAIN TAXI RANK (EDWARD STREET) (Destination) - GPWRDMGWTS0505(1000141001GU00050392)FROM BEKKERSDAL MAIN TAXI RANK, LOAD, TURN RIGHT INTO KHOMO-EA-HLABA STREET, PROCEED AND TURN LEFT INTO R28, PROCEED AND TURN RIGHT INTO VAN DER BEIJL STREET. DROP OFF AND PICK UP, PROCEED TO GRINAKER, DROP OFF AND PICK UP, THEN TURN LEFT TO RAILWAY CROSSING, THEN TURN RIGHT INTO INDUSTRIAL AREA INTO DARFCALL STREET, PROCEED AND TURN LEFT INTO EDWARD AVENUE, PROCEED AND TURN RIGHT INTO THE WESTONARIA EDWARD STREET TAXI RANK. DROP OFF AND LOAD.

RETURN THE SAM EROUTE

ALTERNATIVELY: FROM R28, DROP OFF AT REAKAGA ROAD, PROCEED AND TURN BACK INTO EDWARD STREET, PROCEED ON EDWARD AND DROP OFF ALONG THE ROAD, PROCEED UNTIL YOU EBTER THE WESTONARION EDWARD STREET TAXI RANK

RETURN: TURN RIGHT INTO FORBES STREET, TURN LEFT INTO BOTHA STREET, TURN RIGHT INTO EDWARD STREET, AND PROCEED THROUGH THE SAME ROUTE TO BEKKERSDAL MAIN TAXI RANK.

- 7.1.1.2 BEKKERSDAL MAIN TAXI RANK KHOMO-EA-HLABA (Origin), WESTERN AREAS MINE MAIN TAXI RANK (Destination) - GPWRDMGWTS0517(1000141001GV00050391)FROM BEKKERSDAL MAIN RANK KHOMO-EA-HLABA STREET, LOAD,TURN LEFT INTO R28 PROCEED, PROCEED PAST SIMUNYE SETTLEMENT, PROCEED TO FOUR WAY STOP, DROP OFF AND LOAD THEN TURN LEFT INTO N12, THEN TURN RIGHT INTO A PRIVATE ROAD LEADING STRAIGHT TO WESTERN AREAS MINE TAXI RANK, DROP OFF AND LOAD AND RETURN THE SAME ROUTE
- 7.1.1.2 BEKKERSDAL MAIN TAXI RANK KHOMO-EA-HLABA (Origin), COOKE 1, 2,3 & DOORNKOP MINE TAXI RANK (Destination) - GPWRDMGWTS0530(1000141001HA10050389)FROM BEKKERSDAL MAIN RANK, LOAD, TURN LEFT INTO KHOMO-EA-HLABA STREET, TURN LEFT INTO PANYA-PANYA STREET, THEN PROCEED TOWARDS THE NORTH-WEST, EXIT INTO THE ROAD BETWEEN R28 & R559, THEN TURN RIGHT INTO COOKE 2 MINE RANK, DROP OFF AND LOAD, PROCEED TO COOKE 3 MINE RANK, DROP OFF AND LOAD,PROCEED TO COOKE 1 MINE RANK, DROP OFF AND LOAD,RETURN BACK TO R559, PROCEED AND TURN LEFT INTO R558, PROCEED AND RETURN THE SAME ROUTE TO BEKKERSDAL
- 7.1.1.2 WESTONARIA MAIN TAXI RANK (DAVIES STREET) (Origin), CARLETONVILLE MAIN TAXI RANK (Destination) -GPWRDMGWTS0528(1000VO10000M10051617)FROM DAVIES STREET TAXI RANK, LOAD, PROCEED INTO ALLEN STREET, TURN RIGHT INTO BOTHA STREET, TURN LEFT INTO LIBANON GOLD MINE PRIVATE ROAD, THEN TURN RIGHT INTO N12 (JOHANNESBURG-POTCHEFSTROOM ROAD), THEN TURN RIGHT INTO R501, PROCEED PASS COROBRICK, DROP OFF, PROCEED TO EAST-DRIEFONTEIN ROAD, DROP OFF, PROCEED TO WEST-DRIEFONTEIN ROAD, DROP OFF, PROCEED TO FOUR WAY STOP, TURN INTO AGNEW STREET, PROCEED OVER RAILWAY LINE INTO AGATE STREET,PROCEED PASS ANNAN ROAD, THEN TURN INTO ONYX AVENUE, THEN TURN LEFT INTO CARLETONVILLE TAXI RANK, DROP OFF AND LOAD. AND BACK SAME ROUTE.
- 7.1.1.2 BEKKERSDAL MAIN TAXI RANK KHOMO-EA-HLABA (Origin), VENTERSPOST AND TOWNSHIP PICK UP POINT NEXT TO POST OFFICE (Destination) - GPWRDMGWTS0532(1000141001H100050387)FROM BEKKERSDAL MAIN RANK, LOAD, TURN LEFT INTO KHOMO-EA-HLABA STREET, PROCEED STRAIGHT AND PASS THE R28, TURN RIGHT INTO A ROAD LEADING TO VENTERSPOST, PROCEED AND DROP OFF AT STOP SIGN, TURN RIGHT INTO VENTERSPOST PRIVATE ROAD, PROCEED AND ENTER VENTERSPOST TOWNSHIP TEMPORARY TAXI RANK NEXT TO POST OFFICE, DROP OFF AND LOAD. RETURN BACK THE SAME ROUTE
- 7.1.1.2 BEKKERSDAL MAIN TAXI RANK KHOMO-EA-HLABA (Origin), CARLETONVILLE MAIN TAXI RANK (Destination) -GPWRDMGWTS0535(10001410000M10050385)FROM BEKKERSDAL MAIN RANK, LOAD, TURN LEFT INTO KHOMO-EA-HLABA STREET, PROCEED AND TURN LEFT INTO R28, PROCEED TILL FOUR-WAY STOP (JHB-POTCH), TURN RIGHT INTO N12 WEST, PROCEED AND TURN RIGHT INTO R501, PROCEED UNTIL FOUR-WAY STOP, TURN RIGHT INTO ADNEW STREET, PROCEED OVER RAILWAY LINE INTO AGATE STREET, PROCEED ACROSS ANNAN ROAD, PROCEED INTO ONXY AVENUE, THEN TURN LEFT INTO CARLETONVILLE TAXI RANK, DROP OFF AND LOAD AND BACK THE SAME ROUTE
- 7.1.1.2 BEKKERSDAL MAIN TAXI RANK KHOMO-EA-HLABA (Origin), LIBANON MINE TAXI RANK (Destination) -GPWRDMGWTS0534(1000141001GZ00050383)FROM BEKEKRSDAL MAIN RANK, LOAD, TURN LEFT INTO KHOMO-EA-HLABA STREET, PROCEED AND TURN LEFT INTO R28, TURN RIGHT INTO VANDERBIJL STREET, TURN LEFT AND PROCEED OVER RAILWAY LINE, TURN RIGHT INTO BRIDGES STREET, THEN PROCEED STRAIGHT TO LIBANON MINE TAXI RANK, DROP OFF AND LOAD RETURN USING SAME ROUTE BACK TO BEKKERSDAL

- 7.1.1.2 BEKKERSDAL MAIN TAXI RANK KHOMO-EA-HLABA (Origin), KLOOF MINE TAXI RANK (Destination) -GPWRDMGWTS0519(1001H51001GX00050378)FROM BEKKERSDAL MAIN RANK INTO KHOMO-EA-HLABA STREET, LOAD, TURN LEFT INTO R28, PROCEED PAST SIMUNYE SETTLEMENT INTO FOURWAY STOP, THEN TURN RIGHT INTO N12, PROCEED TILL PROTEA, DROP OFF AND LOAD ALONG THE ROAD, PROCEED TILL LIBANON PRIVATE ROAD, DROP OFF AND PICK UP ALONG THE ROAD, PROCEED AND TURN LEFT INTO GLENHARVIE PRIVATE ROAD, PROCEED AND TURN LEFT INTO BARNSKLOOF DRIVE, DROP OFF AND PICK UP NEXT TO TOTAL GARAGE, PROCEED AND DROP OFF ALONG THE ROAD TILL STOP SIGN, THEN TURN LEFT INTO WATERSKLOOF STREET, PROCEED PASSING FOUR-WAY STOP, TURN RIGHT INTO BLOMSKLOOF STREET, DROP OFF AND PICK UP AT SPAR, PROCEED AND TURN RIGHT INTO DEVILLIERS KLOOF STREET, DROP OFF AND PICK UP AT SPAR, PROCEED AND TURN RIGHT INTO DEVILLIERS KLOOF STREET, DROP OFF AND PICK UP AT SPAR, PROCEED AND TURN RIGHT INTO DEVILLIERS KLOOF STREET, DROP OFF AND PICK UP AT SPAR, PROCEED AND TURN RIGHT INTO DEVILLIERS KLOOF STREET, DROP OFF AND PICK UP AT SPAR, PROCEED AND TURN RIGHT INTO DEVILLIERS KLOOF STREET, DROP OFF AND PICK UP AT SPAR, PROCEED AND TURN RIGHT INTO DEVILLIERS KLOOF STREET, DROP OFF AND PICK UP TILL T-JUNCTION, TURN LEFT INTO PROTEA STREET, PROCEED AND DROP OFF/PICK UP TILL PINE STREET AND RETURN THE SAME ROUTE, TURN LEFT INTO GLENHARVIE/KLOOF PRIVATE ROAD, PROCEED PASS KLOOF MINE OFFICES, DROP OFF AND PICK UP ALONG THE ROAD, PROCEED TO THREE WAY STOP AND TURN LEFT INTO KLOOF MINE TAXI RANK, DROP OFF AND LOAD AND BACK THE SAME ROUTE.
- 7.1.1.2 BEKKERSDAL MAIN TAXI RANK KHOMO-EA-HLABA (Origin), POORTJIE MAIN TAXI RANK (Destination) -GPWRDMGWTS0516(1000141001H000050380)FROM BEKKERSDAL MAIN RANK KHOMO-EA-HLABA STREET, LOAD, TURN LEFT INTO R28, PROCEED PAST SIMUNYE SETTLEMENT, PROCEED PASS FOUR WAY STOP, PROCEED ALONG R28 TO ENGEN GARAGE, DROP OFF AND PICK UP, THEN PROCEED STRAIGHT ALONG A ROAD LEADING TO VEREENIGING THEN TURN LEFT INTO A ROAD LEADING TO POORTJIE TAXI RANK, DROP OFF AND LOAD AND RETURN THE SAME ROUTE.
- 7.1.1.2 BEKKERSDAL MAIN TAXI RANK KHOMO-EA-HLABA (Origin), LEEUDOORN MINE TAXI RANK (Destination) -GPWRDMGWTS0533(1000141001GY00050382)FROM BEKKERSDAL MAIN RANK, LOAD, TURN LEFT INTO KHOMO-EA-HLABA STREET, PROCEED AND TURN LEFT INTO R28, THEN TURN RIGHT INTO N12, TURN LEFT INTO PRIVATE ROAD PASSING GLENHARVIE, THEN TURN RIGHT INTO LEEUDORN MINE TAXI RANK, DROP OFF AND LOAD. AND RETURN SAME ROUTE
- 7.1.1.3 BEKKERSDAL MAIN TAXI RANK KHOMO-EA-HLABA (Origin), KLOOF MINE TAXI RANK (Destination) -GWRDMGWTS0536(1000141001GX00050384)FROM BEKKERSDAL MAIN RANK, LOAD, TURN LEFT INTO KHOMO-EA-HLABA STREET, PROCEED AND TURN LEFT INTO R28, TURN RIGHT INTO N12, THEN TURN LEFT INTO ROAD PASSING GLENHARVIE, THEN TURN LEFT INTO PRIVATE ROAD LEADING STRAIGHT TO KLOOF MINE TAXI RANK, DROP OFF AND LOAD AND RETURN BACK SAME ROUTE
- 7.1.1.3 WESTONARIA MAIN TAXI RANK (DAVIES STREET) (Origin), WESTERN AREAS MINE MAIN TAXI RANK (Destination) - GPWRDMGWTS0508(1000141001GV00050381)FROM WESTONARIA DAVIES STREET RANK, LOAD, PROCEED INTO PRESIDENT STREET, PROCEED INTO VAN RIEBECK STREET, PROCEED INTO NEPTUNUS STREET, THEN TURN RIGHT INTO R28, PROCEED AND TURN LEFT INTO N12, THEN TURN RIGHT INTO A PRIVATE ROAD LEADING STRAIGHT TO WESTERN AREAS MINE TAXI RANK, DROP OFF AND LOAD AND RETURN THE SAME ROUTE.
- 7.1.1.3 BEKKERSDAL MAIN TAXI RANK KHOMO-EA-HLABA (Origin), ELISBURG MINE TAXI RANK (Destination) -GPWRDMGWTS0518(1000141001GW00050379)FROM BEKKERSDAL MAIN RANK INTO KHOMO-EA-HLABA STREET, LOAD; PROCEED TO R28 ROAD, TURN LEFT INTO R28, THEN PROCEED STRAIGHT AND CROSS THE FOUR WAY STOP, DROP OFF AND PICK UP, THEN TURN RIGHT INTO A ROAD WHICH PASSES HILLSHAVEN, THEN TURN LEFT INTO A ROAD LEADING TOWARD THE MINE AND TURN LEFT INTO A PRIVATE MINE ROAD LEADING TO ELISBURG MINE RANK AND RETURN THE SAME ROUTE
- 7.1.1.3 BEKKERSDAL MAIN TAXI RANK KHOMO-EA-HLABA (Origin), POORTJIE MAIN TAXI RANK (Destination) -GWRDMGWTS0539(1001H51001H000050377)FROM BEKKERSDAL KHOMO-EA-HLABA TAXI RANK, LOAD, TURN LEFT INTO KHOMO-EA-HLABA STREET, PROCEED AND TURN LEFT INTO R28, PROCEED PASS FOURWAY STOP (JHB-POTCH), PROCEED ON R28 AND ENTER POORTJIE MAIN TAXI RANK, DROP OFF AND LOAD AND BACK USING SAME ROUTE TO BEKKERSDAL VIA WESTONARIA
- 7.1.1.3 BEKKERSDAL MAIN TAXI RANK KHOMO-EA-HLABA (Origin), LIBANON MINE TAXI RANK (Destination) -GPWRDMGWTS0513(1001H51001GZ00050376)FROM BEKEKRSDAL MAIN RANK, LOAD, TURN LEFT INTO KHOMO-EA-HLABA STREET, PROCEED TO R28 ROAD,TURN LEFT INTO R28, TURN RIGHT INTO VANDERBIJL STREET, TURN LEFT AND PROCEED OVER THE RAIL-WAY CROSSING,THEN TURN RIGHT AND LEFT THEN PROCEED STRAIGHT AND TURN RIGHT INTO BRIDGES STREET, PROCEED STRAIGHT TO LIBANON MINE TAXI RANK, DROP OFF AND LOAD RETURN USING SAME ROUTE BACK TO BEKKERSDAL

1) AOG 1	PGP0121640	2) MD MOGOLE 4005015406080	CARLETONVIL	NG, CARLETONVILLE, LE, 2499 BLACK UNION OF RICA TAXI OPERATORS
4) not av 6)	vailable	New OL	5) 1 x 15 (Seating) Gazette Number:	GPGWR279(NEW APPLICATIONS) (02 May 2017)
7.1.) Pro	oposed List o	f Routes		
7.1.1.)	Minibus taxi-t	ype service		
7.1.1.1.	GPWRDM(E INTO ONYX ROAD TO R LEFT INTO	DRIVE; TURN LEFT INTO ANNAN ROÁD ANDFONTEIN. TURN LEFT INTO MERCE	ROM CARLTONVILI , TURN RIGHT INTO DES STREET, TUR O STATION STREE	LE MAIN TAXI RANK, LOAD, TURN RIGHT O STATION STREET, EXITING INTO R501 N LEFT INTO FEDLER STREET, TURN T TAXI RANK, DROP OFF AND LOAD AND
7.1.1.2.	GPWRDM(E INTO ONYX RIGHT INTO R563,TURN	RYLAAŃ, TURN LEFT INTO ANNAN RÓA ADA STREET, PROCEED INTO R500, PI LEFT INTO R47, PROCEED AND JOIN R2 TORIA (MARABASTAD) TAXI RANK, DRC	ROM CARLTONVILI D, PROCEED AND ROCEED INTO R47, 28. TURN LEFT INTO	LE MAIN TAXI RANK, LOAD, TURN RIGHT TURN LEFT INTO STATION STREET, TURN TURN RIGHT INTO R24, PROCEED INTO O R511, ENTER CHURCH STREET AND
7.1.1.3.	GPWRDM(E INTO OSMII INTO RAATS STREET, TU	VILLE MAIN TAXI RANK (Origin), EVATON 3USATO)0102(10000M1205SE10048565)F JM STREET, TURN RIGHT INTO ANNAN I SAKRAAL ROAD AND TURN LEFT INTO C JRN RIGHT INTO ADAMS STREET AND T RANK, DROP OFF AND LOAD AND RETU	ROM CARLTONVILI ROAD, EXITING INT GOLDEN HIGHWAY URN LEFT INTO WI	LE MAIN TAXI RANK, LOAD TURN LEFT O R500 ROAD TO PARYS, TURN LEFT R553, TURN RIGHT INTO MOSHOESHOE EST STREET, ENTERING THE EVATON
7.1.1.4.	GPWRDMB INTO ONYX R501, TURN STREET, EN		OM CARLTONVILLE , TURN RIGHT INTO IGHT INTO PELICA IL STREET, DROP	MAIN TAXI ŘANK, LOAD, TURN RIGHT STATION STREET, PROCEED AND JOIN N STREET AND TURN RIGHT INTO QUAIL
1) AOG	PGP0121641	2) MJ MABILETSA 4806015638089		ER ROAD, SWANEVILLE, RP, 1739 Lusaka United Taxi Association
4) not a	vailable	New OL	5) 1 x 15 (Seating)	
6)			Gazette Number:	GPGWR279(NEW APPLICATIONS)

7.1.) Proposed List of Routes

7.1.1.) Minibus taxi-type service

7.1.1.1. SWANNEVILLE MAIN TAXI RANK (LUSAKA) (Origin), WESTGATE COMPLEX MAIN TAXI RANK (Destination) -GPWRDMLUTA1206(1001HF1001HH00050513)FROM SWANNEVILLE (LUSAKA) MAIN TAXI RANK, LOAD, TURN RIGHT INTO SAN PIPER ROAD, PROCEED INTO KAGISO AVENUE, PROCEED AND PASS KAGISO EXTENSION 12, TURN RIGHT INTO GEBA STREET, TURN RIGHT TO MAIN REEF ROAD, TURN LEFT INTO ADCOCK STREET, PROCEED TO CHAMDOR, TURN RIGHT INTO MAIN ROAD, PROCEED TO WITPOORTJIE, OFFLOAD; PROCEED INTO MAIN ROAD TO HORIZON STATION, OFFLOAD; PROCEED ON MAIN ROAD, PROCEED TO WILGESPRUIT DRIVE, DROP OFF, PROCEED TO BONNÉ-DOONE DRIVE, DROP OFF AND PROCEED INTO WESTGATE SHOPPING COMPLEX MAIN TAXI RANK, DROP OFF AND LOAD RETURN ROUTE: SAME ROUTE BACK TO SWANNEVILLE (LUSAKA) MAIN TAXI RANK

(02 May 2017)

7.1.1.2. SWANNEVILLE MAIN TAXI RANK (LUSAKA) (Origin), LERATONG HOSPITAL MAIN TAXI RANK (Destination) -GPWRDMLUTA1203(1001HF1001FB00050487)FROM SWANNEVILLE (LUSAKA) MAIN TAXI RANK, LOAD, TURN RIGHT INTO SAN PIPER STREET, PROCEED TO KAGISO EXT 12, DROP OFF, TURN RIGHT INTO GEBA STREET, PROCEED AND TURN RIGHT INTO MAIN REEF ROAD, TURN LEFT INTO ADCOCK ROAD AND TURN LEFT INTO LERATONG HOSPITAL MAIN TAXI RANK, DROP OFF AND LOAD AND BACK THE SAME ROUTE TO SWANNEVILLE (LUSAKA) MAIN TAXI RANK. ON RETURN TRIP THE DROP POINTS ARE PICK UP POINTS.

- 7.1.1.3. SWANNEVILLE MAIN TAXI RANK (LUSAKA) (Origin), CHAMDOR TEMPORARY ALLOCATED TAXI RANK (@ JACKOB STREET) (Destination) - GPWRDMLUTA1202(1001HF1001HG00050509)FROM SWANNEVILLE MAIN TAXI RANK, LOAD TURN RIGHT INTO SAN PIPER STREET, PROCEED TO KAGISO EXT 12, DROP OFF, TURN RIGHT INTO GEBA STREET, PROCEED TO KAGISO EXTENSION 6, DROP OFF, PROCEED TO KAGISO EAST PARK, DROP OFF, PROCEED TO KAGISO TSAKANI, DROP OFF, TURN LEFT INTO JACOB STREET, TURN RIGHT INTO CHAMDOR (TEMPORARY ALLOCATED TAXI RANK) AT JACOB STREET, DROP OFF AND LOAD.BACK THE SAME ROUTE TO SWANNEVILLE MAIN TAXI RANK
- 7.1.1.4. SWANNEVILLE MAIN TAXI RANK (LUSAKA) (Origin), KRUGERSDORP MAIN TAXI RANK (Pretoria Street) (Destination) GPWRDMLUTA1201(1001HF1000CD00050510)FROM SWANNEVILLE(LUSAKA) MAIN TAXI RANK, LOAD, TURN RIGHT INTO SAN PIPER ROAD, PROCEED INTO KAGISO AVENUE, PROCEED AND PASS KAGISO EXT12, EXT14, AND EXT 9, TURN LEFT INTO OLD RANDFONTEIN ROAD, PASS KAGISO EXTENSION 6, TURN RIGHT INTO K13, PASS KAGISO EXTENSION 8, PROCEED TO PERDEKRAAL ROAD, TURN LEFT INTO COMMISSIONER STREET, DROP OFF AT BUS STOP OPPOSITE FIRE STATION IN KRUGERDORP, PROCEED INTO COMMISSIONER STREET, DROP OFF AT ACKERMANS STORE DROP OFF POINT, PROCEED INTO COMMISSIONER STREET, TURN RIGHT INTO FOUNTAIN STREET, DROP OFF AT ACKERMANS STORE DROP OFF AT DROP OFF POINT NEXT TO TRAFFIC DEPARTMENT, PROCEED INTO FOUNTAIN STREET, TURN RIGHT INTO PRETORIA STREET INTO KRUGERSDORP PRETORIA STREET MAIN TAXI RANK, DROP OFF; PROCEED INTO PRETORIA STREET, TURN LEFT INTO R28, TURN LEFT INTO KEYWEST SHOPPING MALL, DROP OFF.

RETURN TRIP TO THE KRUGERSDORP PRETORIA STREET MAIN TAXI RANK FROM KEY-WEST MALL TURN RIGHT INTO R28, TURN RIGHT INTO MARKET STREET, TURN RIGHT INTO PRETORIA STREET INTO KRUGERSDORP PRETORIA STREET MAIN TAXI RANK

RETURN TRIP TO SWANNEVILLE LUSAKA MAIN TAXI RANK: LOAD, TURN LEFT INTO PRETORIA STREET, PROCEED INTO FOUNTAIN STREET, TURN LEFT INTO COMMISSIONER STREET, TURN RIGHT INTO PERDEKRAAL STREET, PROCEED INTO K13, PASS KAGISO EXTENSION 8, TURN LEFT INTO OLD RANDFONTEIN ROAD, TURN RIGHT INTO KAGISO AVENUE, DROP OFF AT EXTENSION 9, 14, 12; PROCEED AND TURN LEFT INTO SAN PIPER STREET, TURN LEFT INTO SWANNEVILLE (LUSAKA) MAIN TAXI RANK.

7.1.1.5. SWANNEVILLE MAIN TAXI RANK (LUSAKA) (Origin), KAGISO MAIN TAXI RANK (SONOP GARAGE) (Destination) -GPWRDMLUTA1204(1001HF1001F900050511)FROM SWANNEVILLE(LUSAKA) MAIN TAXI RANK, LOAD, TURN RIGHT INTO SAN PIPER ROAD, PROCEED INTO KAGISO AVENUE, PROCEED AND PASS KAGISO EXTENSION 12, EXTENSION 14 AND EXTENSION 9, PROCEED INTO KAGISO AVENUE, PROCEED AND TURN AROUND AT NEW SHOP SUPERMARKET, PROCEED TO KAGISO AVENUE, TURN LEFT INTO KAGISO (SONOP GARAGE) MAIN TAXI RANK, DROP OFF AND LOAD. RETURN ROUTE AS FOLLOWS:

TURN RIGHT INTO KAGISO AVENUE, PROCEED TO EXTENSION 9,14,12; PROCEED TO SAN PIPER STREET, TURN LEFT INTO SWANNEVILLE (LUSAKA) MAIN TAXI RANK

ON RETURN TRIPS THEY PICK UP PASSENGERS FROM KAGISO MALL AND BEYOND.

7.1.1.6. SWANNEVILLE MAIN TAXI RANK (LUSAKA) (Origin), LUIPAARDSVLEI STATION MAIN TAXI RANK (Destination) -GPWRDMLUTA1205(1001HF1000CV00050486)FROM SWANNEVILLE (LUSAKA) MAIN TAXI RANK, LOAD, TURN RIGHT INTO SAN PIPER ROAD, PROCEED INTO KAGISO AVENUE, PROCEED AND PASS KAGISO EXTENSION 12, TURN RIGHT INTO GEBA STREET, PROCEED TO CHAMDOR AND TURN RIGHT INTO FRANSEN STREET, TURN RIGHT INTO MACLEAN STREET, TURN LEFT INTO ADCOCK ROAD, TURN LEFT INTO BARRAT ROAD, TURN LEFT AGAIN INTO LUIPARRDSVLEI STATION MAIN TAXI RANK, DROP OFF AND LOAD.RETURN ROUTE: SAME ROUTE BACK TO SWANNEVILLE (LUSAKA) MAIN TAXI RANK

1) AOGPGP0121641 6	2) MJ MABILETSA 4806015638089	/	R ROAD, SWANEVILLE, P, 1739 Lusaka United Taxi Association
 not available 6) 	New OL	5) 1 x 15 (Seating) Gazette Number:	GPGWR279(NEW APPLICATIONS) (02 May 2017)

7.1.) Proposed List of Routes

7.1.1.) Minibus taxi-type service

7.1.1.1. SWANNEVILLE MAIN TAXI RANK (LUSAKA) (Origin), LUIPAARDSVLEI STATION MAIN TAXI RANK (Destination) -GPWRDMLUTA1205(1001HF1000CV00050486)FROM SWANNEVILLE (LUSAKA) MAIN TAXI RANK, LOAD, TURN RIGHT INTO SAN PIPER ROAD, PROCEED INTO KAGISO AVENUE, PROCEED AND PASS KAGISO EXTENSION 12, TURN RIGHT INTO GEBA STREET, PROCEED TO CHAMDOR AND TURN RIGHT INTO FRANSEN STREET, TURN RIGHT INTO MACLEAN STREET, TURN LEFT INTO ADCOCK ROAD, TURN LEFT INTO BARRAT ROAD, TURN LEFT AGAIN INTO LUIPARRDSVLEI STATION MAIN TAXI RANK, DROP OFF AND LOAD.RETURN ROUTE: SAME ROUTE BACK TO SWANNEVILLE (LUSAKA) MAIN TAXI RANK

- 7.1.1.2. SWANNEVILLE MAIN TAXI RANK (LUSAKA) (Origin), LERATONG HOSPITAL MAIN TAXI RANK (Destination) -GPWRDMLUTA1203(1001HF1001FB00050487)FROM SWANNEVILLE (LUSAKA) MAIN TAXI RANK, LOAD, TURN RIGHT INTO SAN PIPER STREET, PROCEED TO KAGISO EXT 12, DROP OFF, TURN RIGHT INTO GEBA STREET, PROCEED AND TURN RIGHT INTO MAIN REEF ROAD, TURN LEFT INTO ADCOCK ROAD AND TURN LEFT INTO LERATONG HOSPITAL MAIN TAXI RANK, DROP OFF AND LOAD AND BACK THE SAME ROUTE TO SWANNEVILLE (LUSAKA) MAIN TAXI RANK. ON RETURN TRIP THE DROP POINTS ARE PICK UP POINTS.
- 7.1.1.3. SWANNEVILLE MAIN TAXI RANK (LUSAKA) (Origin), KAGISO MAIN TAXI RANK (SONOP GARAGE) (Destination) -GPWRDMLUTA1204(1001HF1001F900050511)FROM SWANNEVILLE(LUSAKA) MAIN TAXI RANK, LOAD, TURN RIGHT INTO SAN PIPER ROAD, PROCEED INTO KAGISO AVENUE, PROCEED AND PASS KAGISO EXTENSION 12, EXTENSION 14 AND EXTENSION 9, PROCEED INTO KAGISO AVENUE, PROCEED AND TURN AROUND AT NEW SHOP SUPERMARKET, PROCEED TO KAGISO AVENUE, TURN LEFT INTO KAGISO (SONOP GARAGE) MAIN TAXI RANK, DROP OFF AND LOAD. RETURN ROUTE AS FOLLOWS:

TURN RIGHT INTO KAGISO AVENUE, PROCEED TO EXTENSION 9,14,12; PROCEED TO SAN PIPER STREET, TURN LEFT INTO SWANNEVILLE (LUSAKA) MAIN TAXI RANK

ON RETURN TRIPS THEY PICK UP PASSENGERS FROM KAGISO MALL AND BEYOND.

- 7.1.1.4. SWANNEVILLE MAIN TAXI RANK (LUSAKA) (Origin), WESTGATE COMPLEX MAIN TAXI RANK (Destination) -GPWRDMLUTA1206(1001HF1001HH00050513)FROM SWANNEVILLE (LUSAKA) MAIN TAXI RANK, LOAD, TURN RIGHT INTO SAN PIPER ROAD, PROCEED INTO KAGISO AVENUE, PROCEED AND PASS KAGISO EXTENSION 12, TURN RIGHT INTO GEBA STREET, TURN RIGHT TO MAIN REEF ROAD, TURN LEFT INTO ADCOCK STREET, PROCEED TO CHAMDOR, TURN RIGHT INTO MAIN ROAD, PROCEED TO WITPOORTJIE, OFFLOAD; PROCEED INTO MAIN ROAD TO HORIZON STATION, OFFLOAD; PROCEED ON MAIN ROAD, PROCEED TO WILGESPRUIT DRIVE, DROP OFF, PROCEED TO BONNE-DOONE DRIVE, DROP OFF AND PROCEED INTO WESTGATE SHOPPING COMPLEX MAIN TAXI RANK, DROP OFF AND LOAD RETURN ROUTE: SAME ROUTE BACK TO SWANNEVILLE (LUSAKA) MAIN TAXI RANK
- 7.1.1.5. SWANNEVILLE MAIN TAXI RANK (LUSAKA) (Origin), CHAMDOR TEMPORARY ALLOCATED TAXI RANK (@ JACKOB STREET) (Destination) - GPWRDMLUTA1202(1001HF1001HG00050509)FROM SWANNEVILLE MAIN TAXI RANK, LOAD TURN RIGHT INTO SAN PIPER STREET, PROCEED TO KAGISO EXT 12, DROP OFF, TURN RIGHT INTO GEBA STREET, PROCEED TO KAGISO EXTENSION 6, DROP OFF, PROCEED TO KAGISO EAST PARK, DROP OFF, PROCEED TO KAGISO TSAKANI, DROP OFF, TURN LEFT INTO JACOB STREET, TURN RIGHT INTO CHAMDOR (TEMPORARY ALLOCATED TAXI RANK) AT JACOB STREET, DROP OFF AND LOAD.BACK THE SAME ROUTE TO SWANNEVILLE MAIN TAXI RANK
- 7.1.1.6. SWANNEVILLE MAIN TAXI RANK (LUSAKA) (Origin), KRUGERSDORP MAIN TAXI RANK (Pretoria Street) (Destination) - GPWRDMLUTA1201(1001HF1000CD00050510)FROM SWANNEVILLE(LUSAKA) MAIN TAXI RANK, LOAD, TURN RIGHT INTO SAN PIPER ROAD, PROCEED INTO KAGISO AVENUE, PROCEED AND PASS KAGISO EXT12, EXT14, AND EXT 9, TURN LEFT INTO OLD RANDFONTEIN ROAD, PASS KAGISO EXTENSION 6, TURN RIGHT INTO K13, PASS KAGISO EXTENSION 8, PROCEED TO PERDEKRAAL ROAD, TURN LEFT INTO COMMISSIONER STREET, DROP OFF AT BUS STOP OPPOSITE FIRE STATION IN KRUGERDORP, PROCEED INTO COMMISSIONER STREET, DROP OFF AT ACKERMANS STORE DROP OFF POINT, PROCEED INTO COMMISSIONER STREET, TURN RIGHT INTO FOUNTAIN STREET, DROP OFF AT DROP OFF POINT NEXT TO TRAFFIC DEPARTMENT, PROCEED INTO FOUNTAIN STREET, TURN RIGHT INTO PRETORIA STREET INTO KRUGERSDORP PRETORIA STREET MAIN TAXI RANK, DROP OFF; PROCEED INTO PRETORIA STREET, TURN LEFT INTO MARKET STREET, TURN LEFT INTO R28, TURN LEFT INTO KEYWEST SHOPPING MALL, DROP OFF.

RETURN TRIP TO THE KRUGERSDORP PRETORIA STREET MAIN TAXI RANK FROM KEY-WEST MALL TURN RIGHT INTO R28, TURN RIGHT INTO MARKET STREET, TURN RIGHT INTO PRETORIA STREET INTO KRUGERSDORP PRETORIA STREET MAIN TAXI RANK

RETURN TRIP TO SWANNEVILLE LUSAKA MAIN TAXI RANK: LOAD, TURN LEFT INTO PRETORIA STREET, PROCEED INTO FOUNTAIN STREET, TURN LEFT INTO COMMISSIONER STREET, TURN RIGHT INTO PERDEKRAAL STREET, PROCEED INTO K13, PASS KAGISO EXTENSION 8, TURN LEFT INTO OLD RANDFONTEIN ROAD, TURN RIGHT INTO KAGISO AVENUE, DROP OFF AT EXTENSION 9, 14, 12; PROCEED AND TURN LEFT INTO SAN PIPER STREET, TURN LEFT INTO SWANNEVILLE (LUSAKA) MAIN TAXI RANK.

1) AOGPGP0121666 2) SH MUFAMADI 6411215844088 6	3) 3146 MODISAOTSILE STREET, BEKKERSDAL, WESTONARIA, 1779 GREATER WESTONARIA TRANSPORT SERVICES
4) not available New OL6)	5) 1 x 15 (Seating) Gazette Number: GPGWR279(NEW APPLICATIONS) 32

(02 May 2017)

7.1.) Proposed List of Routes

ς,

7.1.1.) Minibus taxi-type service

- 7.1.1.1. BEKKERSDAL MAIN TAXI RANK KHOMO-EA-HLABA (Origin), LEEUDOORN MINE TAXI RANK (Destination) -GPWRDMGWTS0511(1001H51001GY00051613)FROM BEKKERSDAL MAIN TAXI RANK, LOAD, TURN RIGHT INTO KHOMO-EA-HLABA STREET, PROCEED TO R28 ROAD, TURN LEFT INTO R28, THEN TURN RIGHT INTO N12, LEADING TO POTCHEFSTROOM, THEN TURN LEFT INTO A PRIVATE ROAD, DROP OFF AND LOAD, PROCEED PASS GLENHARVIE, THEN TURN RIGHT INTO A PRIVATE ROAD LEADING TO LEEUDORN MINE TAXI RANK DROP OFF AND LOAD AND RETURN THE SAME ROUTE.
- 7.1.1.2. WESTONARIA MAIN TAXI RANK (DAVIES STREET) (Origin), VENTERSPOST AND TOWNSHIP PICK UP POINT NEXT TO POST OFFICE (Destination) - GPWRDMGWTS0520(1001GU1001H100050406)FROM WESTONARIA FORBES RANK, LOAD, TURN LEFT INTO FORBES STREET, THEN LEFT INTO CONDRINGTON STREET, THEN RIGHT OVER THE RAILWAY CROSSING, PROCEED AND TURN LEFT INTO VANDERBIJL STREET, PROCEED STRAIGHT TO VENTERPOST MINE, DROP OFF AND LOAD, THEN PROCEED TO VENTERPOST TOWNSHIP, DROP OFF AND LOAD. AND RETURN THE SAME ROUTE.
- 7.1.1.3. WESTONARIA MAIN TAXI RANK (DAVIES STREET) (Origin), RANDFONTEIN STATION MAIN TAXI RANK (Destination) - GPWRDMGWTS0526(1001GT1001G110050407)FROM FORBES STREET TAXI RANK, LOAD, PROCEED INTO FORBES STREET, PROCEED INTO BOTHA STREET, PROCEED UP TO EDWARDS STREET, TURN RIGHT INTO R28, PROCEED TO PEZVALLEY ROAD, DROP OFF, PROCEED TO SEGAETSHO ROAD DROP OFF, PROCEED TO NGQONYELA STREET, DROP OFF, PROCEED TO FOUR-WAY STOP, DROP OFF, PROCEED TO MAIN REEF ROAD IN RANDFONTEIN, TURN LEFT INTO TWEEDE STREET, TURN RIGHT INTO VILLAGE STREET, DROP OFF, PROCEED TO SUTHERLAND STREET, TURN LEFT INTO RANDFONTEIN STATION TAXI RANK, DROP OFF AND LOAD AND RETURN THE SAME ROUTE.
- 7.1.1.4. WESTONARIA MAIN TAXI RANK (DAVIES STREET) (Origin), ELISBURG MINE TAXI RANK (Destination) -GPWRDMGWTS0509(1000VO1001GW00050402)FROM WESTONARIA DAVIES STREET RANK, LOAD, PROCEED INTO PRESIDENT STREET, PROCEED INTO VAN RIEBEECK STREET, PROCEED INTO NEPTUNUS STREET, THEN TURN RIGHT INTO R28, PROCEED PASS FOUR WAY STOP, DROP OFF AND PICK UP ALONG R28, PROCEED INTO R28 ROAD LEADING TO VEREENIGING, THEN TURN RIGHT INTO A PRIVATE ROAD PASSING HILLSHAVEN, DROP OFF AND PICK UP, THEN PROCEED INTO D1520 ROAD, TURN LEFT INTO A PRIVATE ROAD LEADING TO ELISBURG MINE TAXI RANK. DROP OFF AND LOAD AND RETURN THE SAME ROUTE.
- 7.1.1.5. WESTONARIA MAIN TAXI RANK (DAVIES STREET) (Origin), LENASIA & BARA STATION MAIN TAXI RANK (TRADE ROUTE MALL) (Destination) GPWRDMGWTS0522(1000VO1001H300050403)FROM WESTONARIA DAVIES STREET RANK, LOAD, PROCEED INTO PRESIDENT STREET, PROCEED INTO VAN RIEBEECK STREET, PROCEED INTO NEPUTUNUS STREET, TURN RIGHT INTO R28, THEN LEFT INTO N12, PROCEED TO ZUURBEKOM GARAGE, DROP OFF AND LOAD, PROCEED INTO R558, LEADING TO LENASIA, PROCEED OVER THE RAILWAY CROSSING, PROCEED TO TRADE ROUTE MALL MAIN RANK, DROP OFF BACK, RETURN BACK TO N12 LEADING TO JOHANNESBURG, THEN TURN LEFT INTO OLD POTCHEFSTROOM ROAD, PROCEED TO PROTEA GARDEN MALL, DROP OFF, PROCEED TO MOROKA POLICE STATION, DROP OFF ALONG THE ROAD, PROCEED TO PIMVILLE, DROP OFF ALONG THE ROAD , PROCEED TO BARAGWANATH TAXI RANK, DROP OFF AND LOAD.
 - AND RETURN THE SAME ROUTE
- 7.1.1.6. WESTONARIA MAIN TAXI RANK (DAVIES STREET) (Origin), KLOOF MINE TAXI RANK (Destination) -GPWRDMGWTS0510(1000VO1001GX00050404)FROM WESTONARIA DAVIES STREET TAXI RANK, LOAD, TURN LEFT INTO PRESIDENT STYN STREET, TURN RIGHT INTO VAN RIEBEECK STREET, TURN RIGHT INTO JAN BLIGNAUT STREET, THEN TURN RIGHT INTO N12 LEADING TO POTCHEFSTROOM, THEN TURN LEFT INTO A PRIVATE ROAD, DROP OFF AND PICK UP, TURN LEFT INTO BURNSKLOOF DRIVE, DROP OFF NEXT TO TOTAL GARAGE, PROCEED AND TURN LEFT INTO WATERKLOOF STREET, PROCEED PASS FOURWAY STOP, TURN RIGHT INTO BLOMSKLOOF DRIVE, PROCEED AND DROP OFF AND PICK UP AT SPAR, PROCEED AND TURN RIGHT INTO DE VILLIERSKLOOF STREET, DROP OFF, PROCEED AND TURN LEFT INTO PROTEA AVENUE, DROP OFF, TURN BACK AT PINE STREET AND RETURN ALONG PROTEA AVENUE, TURN LEFT INTO GLENHARVIE ROAD, PROCEED PASS KLOOF MINE MAIN OFFICES, PROCEED AND TURN LEFT NEXT TO THE KLOOF OLD POST OFFICES, PROCEED AND TURN RIGHT INTO THE MAIN GATE, PROCEED INTO THE MINE TAXI RANK, DROP OFF AND LOAD.RETURN THE SAME ROUTE
- 7.1.1.7. WESTONARIA MAIN TAXI RANK (EDWARD STREET) (Origin), COOKE 3 MINE TAXI RANK (Destination) -GPWRDMGWTS0527(1001GU1001HB10050405)FROM WESTONARIA EDWARD STREET MAIN TAXI RANK, LOAD, TURN RIGHT FORBES STREET, PROCEED AND TURN LEFT INTO VAN REEBIEK STREET, TURN LEFT INTO NEPTUNUS STREET, TURN RIGHT INTO R28, TURN LEFT INTO N12, PROCEED PASS SIMUNYE EXT 4, TURN

LEFT INTO COOK SECTION PRIVATE RD, PROCEED ACROSS RAILWAY LINE, PROCEED AND ENTER COOK 3 MINE TAXI RANK, DROP OFF AND LOAD. RETURN THE SAME ROUTE

- 7.1.1.8. BEKKERSDAL MAIN TAXI RANK KHOMO-EA-HLABA (Origin), COOKE 1, 2,3 & DOORNKOP MINE TAXI RANK (Destination) - GPWRDMGWTS0530(1000141001HA10050389)FROM BEKKERSDAL MAIN RANK, LOAD, TURN LEFT INTO KHOMO-EA-HLABA STREET, TURN LEFT INTO PANYA-PANYA STREET, THEN PROCEED TOWARDS THE NORTH-WEST, EXIT INTO THE ROAD BETWEEN R28 & R559, THEN TURN RIGHT INTO COOKE 2 MINE RANK, DROP OFF AND LOAD, PROCEED TO COOKE 3 MINE RANK, DROP OFF AND LOAD,PROCEED TO COOKE 1 MINE RANK, DROP OFF AND LOAD,RETURN BACK TO R559, PROCEED AND TURN LEFT INTO R558, PROCEED AND RETURN THE SAME ROUTE TO BEKKERSDAL
- 7.1.1.9. BEKKERSDAL MAIN TAXI RANK KHOMO-EA-HLABA (Origin), LENASIA & BARA MAIN TAXI RANK (STATRADE ROUTE MALL) (Destination) - GPWRDMGWTS0521(1000141001H200050390)FROM BEKKERSDAL MAIN RANK, RIGHT INTO KHOMO-EA-HLABA STREET, LOAD, THEN TURN LEFT INTO R28, THEN TURN LEFT INTO N12 LEADING TO JOHANNESBURG, THEN TURN RIGHT INTO R558 LEADING TO LENASIA, THEN TURN LEFT AND PROCEED OVER THE RAILWAY CROSSING, PROCEED TO MAIN RANK TRADE ROUTE MALL, DROP OFF, THEN BACK TO N12 LEADING TO JOHANNESBURG, THEN TURN LEFT INTO OLD POTCHEFSTROOM ROAD, STRAIGHT, PASS PROTEA GARDENS MALL, DROP OFF, PROCEED TO MOROKA POLICE STATION, DROP OFF ALONG THE ROAD, PROCEED TO PIMVILLE, DROP OFF, PROCEED TO BARAGWANATH TAXI RANK, DROP OFF AND LOAD AND RETURN THE SAME ROUTE.
- 7.1.1.1 BEKKERSDAL MAIN TAXI RANK KHOMO-EA-HLABA (Origin), WESTERN AREAS MINE MAIN TAXI RANK (Destination) - GPWRDMGWTS0517(1000141001GV00050391)FROM BEKKERSDAL MAIN RANK KHOMO-EA-HLABA STREET, LOAD,TURN LEFT INTO R28 PROCEED, PROCEED PAST SIMUNYE SETTLEMENT, PROCEED TO FOUR WAY STOP, DROP OFF AND LOAD THEN TURN LEFT INTO N12, THEN TURN RIGHT INTO A PRIVATE ROAD LEADING STRAIGHT TO WESTERN AREAS MINE TAXI RANK, DROP OFF AND LOAD AND RETURN THE SAME ROUTE
- 7.1.1.1 BEKKERSDAL MAIN TAXI RANK KHOMO-EA-HLABA (Origin), WESTONARIA MAIN TAXI RANK (EDWARD STREET) (Destination) - GPWRDMGWTS0505(1000141001GU00050392)FROM BEKKERSDAL MAIN TAXI RANK, LOAD, TURN RIGHT INTO KHOMO-EA-HLABA STREET, PROCEED AND TURN LEFT INTO R28, PROCEED AND TURN RIGHT INTO VAN DER BEIJL STREET. DROP OFF AND PICK UP, PROCEED TO GRINAKER, DROP OFF AND PICK UP, THEN TURN LEFT TO RAILWAY CROSSING, THEN TURN RIGHT INTO INDUSTRIAL AREA INTO DARFCALL STREET, PROCEED AND TURN LEFT INTO EDWARD AVENUE, PROCEED AND TURN RIGHT INTO THE WESTONARIA EDWARD STREET TAXI RANK. DROP OFF AND LOAD.

RETURN THE SAM EROUTE

ALTERNATIVELY: FROM R28, DROP OFF AT REAKAGA ROAD, PROCEED AND TURN BACK INTO EDWARD STREET, PROCEED ON EDWARD AND DROP OFF ALONG THE ROAD, PROCEED UNTIL YOU EBTER THE WESTONARION EDWARD STREET TAXI RANK

RETURN: TURN RIGHT INTO FORBES STREET, TURN LEFT INTO BOTHA STREET, TURN RIGHT INTO EDWARD STREET, AND PROCEED THROUGH THE SAME ROUTE TO BEKKERSDAL MAIN TAXI RANK.

- 7.1.1.1 BEKKERSDAL MAIN TAXI RANK KHOMO-EA-HLABA (Origin), CARLETONVILLE MAIN TAXI RANK (Destination) -GPWRDMGWTS0529(10001410000M10050393)FROM BEKKERSDAL TAXI RANK ON KHOMO-EA-HLABA STREET, LOAD, TURN LEFT INTO R28, PROCEED PAST SIMUNYE SETTLEMENT UNTIL FOURWAY STOP (JOHANNESBURG-POTCHEFSTROOM). TURN RIGHT INTO N12 WEST, PROCEED AND TURN RIGHT INTO R501, PROCEED TO COROBRICK, DROP OFF, PROCEED TO EAST-DRIEFONTEIN ROAD, DROP OFF, PROCEED TO WEST-DRIEFONTEIN ROAD, DROP OFF, PROCEED TO FOURWAY STOP, TURN RIGHT INTO AGNEW ROAD, PROCEED OVER RAILWAY LINE INTO AGATE STREET, PROCEED PASS ANNAN ROAD, THEN TURN INTO ONXY AVENUE, AND THEN TURN LEFT INTO CARLETONVILLE TAXI RANK, DROP OFF AND LOAD AND BACK THE SAME ROUTE
- 7.1.1.1 BEKKERSDAL MAIN TAXI RANK KHOMO-EA-HLABA (Origin), JOHANNESBURG WANDERES MAIN RANK (Destination) - GPWRDMGWTS0524(1000141001H600050394)FROM BEKKERSDAL TAXI RANK, LOAD, PROCEED INTO KHOMO-EA-HLABA STREET, PROCEED PASS BEKKERSDAL WEST CLINIC UNTIL STOP SIGN, TURN RIGHT INTO R28. AT THE FOUR-WAY STOP, TURN LEFT INTO N12, PROCEED PASS ZUURBEKOM GARAGE, DROP OFF AND PICK UP, PROCEED TO LENZ N12 ROBOT, DROP OFF ALONG THE ROAD, PROCEED PASS THE SOWETO TURN-OFF, PROCEED ON N12, TURN LEFT INTO M2 EAST AND THEN TURN INTO RISSIK STREET. TURN RIGHT INTO BREE STREET AND THEN TURN LEFT INTO WANDERERS STREET, PROCEED AND ENTER WANDERES TAXI RANK. DROP OFF AND LOAD AND BACK THE SAME ROUTE.

- 7.1.1.1 BEKKERSDAL MAIN TAXI RANK KHOMO-EA-HLABA (Origin), MACHAENENG TAXI RANK (Destination) -GPWRDMGWTS0547(1000141001H800050395)FROM BEKKERSDAL TAXI RANK, LOAD, TURN LEFT INTO KHOMO-EA-HLABA STREET, PROCEED AND TURN LEFT INTO R28 TO VEREENIGING, PROCEED AND PASS THE JHB-POTCH FOUR-WAY STOP. PROCEED ON R28 AND TURN LEFT INTO GOLDEN HIGHWAY, AND TURN RIGHT INTO EVATON. COLLECT HAWKERS FROM THE FOLLOWING ADDRESS – 293 AVENDAL RD, 276 BATES ROAD, 293 WEST ROAD, 380 AVONDAL ROAD, 277 AVONDAL RD BACK THE SAME ROUTE
- 7.1.1.1 WESTONARIA MAIN TAXI RANK (FORGES STREET) (Origin), RANDFONTEIN STATION MAIN TAXI RANK (Destination) - GPWRDMGWTS0501(1001GT1001G110050397)FROM WESTONARIA FORBES STREET MAIN TAXI RANK, LOAD, PROCEED INTO FORBES STREET, PROCEED INTO BOTHA STREET, PROCEED TO EDWARD STREET, PROCEED INTO R28, DROP-OFF AND LOAD NEXT TO SEGAETSHO ROAD, PROCEED TO NGQONYELA STREET, DROP -OFF AND PICK UP, PROCEED TO FOUR WAYS STOP, DROP OFF, PROCEED TO RANDFONTEIN MAIN REEF ROAD AND THEN TURN LEFT INTO TWEEDE STREET, TURN RIGHT INTO VILLAGE STREET, DROP OFF, PROCEED TO SUTHERLAND STREET, TURN RIGHT INTO RANDFONTEIN STATION MAIN TAXI RANK, DROP OFF AND LOAD. RETURN THE SAME ROUTE
- 7.1.1.1 BEKKERSDAL MAIN TAXI RANK KHOMO-EA-HLABA (Origin), RANDFONTEIN STATION MAIN TAXI RANK (Destination) - GPWRDMGWTS0525(1000141001G110050398)FROM KHOMO-EA-HLABA STREET, LOAD, TURN RIGHT INTO R28 TO RANDFONTEIN, PROCEED TO PELZVALLEY ROAD, DROP OFF AND PICK UP ALONG THE ROAD, PROCEED TO SEGAETSHO ROAD, DROP OFF AND PICK UP, PROCEED TO NGQONYELA STREET, DROP OFF AND PICK UP, PROCEED TO FOUR WAY STOP, DROP OFF, PROCEED TO RANDFONTEIN MAIN REEF ROAD, TURN LEFT INTO TWEEDE STREET, AND TURN RIGHT INTO VILLAGE STREET, DROP OFF, PROCEED TO SUTHERLAND STREET, TURN LEFT AND ENTER RANDFONTEIN STATION MAIN TAXI RANK, DROP OFF AND LOAD AND RETURN SAME ROUTE.
- 7.1.1.1 WESTONARIA MAIN TAXI RANK (DAVIES STREET) (Origin), LEEUDOORN MINE TAXI RANK (Destination) -GPWRDMGWTS0512(1000VO1001GY00050399)FROM WESTONARIA DAVIES STREET MAIN RANK, LOAD, TURN LEFT INTO PRESIDENT STEIN STREET, PROCEED AND TURN RIGHT INTO VAN BIEBEEK STREET, TURN RIGHT INTO JAN BLIGNAUT ROAD, PROCEED AND JOIN N12 LEADING TO POTCEFSTROOM, THEN TURN LEFT INTO A PRIVATE ROAD, DROP OFF AND LOAD, PROCEED PASS GLENHARVIE, THEN TURN RIGHT INTO A PRIVATE ROAD LEADING TO LEEUDORN MINE TAXI RANK, DROP OFF AND LOAD AND RETURN THE SAME ROUTE
- 7.1.1.1 WESTONARIA MAIN TAXI RANK (DAVIES STREET) (Origin), POORTJIE MAIN TAXI RANK (Destination) -GPWRDMGWTS0515(1000VO1001H000050400)FROM WESTONARIA DAVIES STREET RANK, LOAD, PROCEED INTO PRESIDENT STREET, PROCEED INTO NEPTUNUS STREET, THEN TURN RIGHT INTO R28, PROCEED PASS FOUR WAY STOP, ALONG R28 DROP OFF, PROCEED TO ENGEN GARAGE DROP OFF AND PICK UP, PROCEED TO JACHFONTEIN, DROP OFF AND PICK UP, PROCEED AND TURN LEFT INTO A ROAD LEADING TO POORTJIE MAIN RANK, DROP OFF AND LOAD AND RETURN THE SAME ROUTE
- 7.1.1.1 BEKKERSDAL MAIN TAXI RANK KHOMO-EA-HLABA (Origin), WESTERN AREAS MINE MAIN TAXI RANK (Destination) - GPWRDMGWTS0538(1000VO1001GV00050401)FROM BEKKERSDAL MAIN TAXI RANK, LOAD, TURN LEFT INTO KHOMO-EA-HLABA STREET, TURN LEFT INTO R28, PROCEED PAST SIMUNYE SETTLEMENT, TURN LEFT INTO N12, THEN TURN RIGHT INTO PRIVATE ROAD LEADING TO WESTERN AREAS MINE TAXI RANK, DROP OFF AND LOAD. AND RETURN THE SAME ROUTE
- 7.1.1.2 WESTONARIA MAIN TAXI RANK (DAVIES STREET) (Origin), LIBANON MINE TAXI RANK (Destination) -GPWRDMGWTS0514(1000VO1001GZ00051614)FROM WESTONARIA DAVIES STREET TAXI RANK, LOAD, TURN LEFT INTO PRESIDENT STYN STREET, TURN RIGHT INTO BOTHA STREET WHICH JOINS BRIDGES STREET, THEN PROCEED STRAIGHT TO LIBANON MINE TAXI RANK. DROP OFF AND LOAD. AND RETURN THE SAME ROUTE
- 7.1.1.2 WESTONARIA MAIN TAXI RANK (DAVIES STREET) (Origin), CARLETONVILLE MAIN TAXI RANK (Destination) -GPWRDMGWTS0528(1000VO10000M10051617)FROM DAVIES STREET TAXI RANK, LOAD, PROCEED INTO ALLEN STREET, TURN RIGHT INTO BOTHA STREET, TURN LEFT INTO LIBANON GOLD MINE PRIVATE ROAD, THEN TURN RIGHT INTO N12 (JOHANNESBURG-POTCHEFSTROOM ROAD), THEN TURN RIGHT INTO R501, PROCEED PASS COROBRICK, DROP OFF, PROCEED TO EAST-DRIEFONTEIN ROAD, DROP OFF, PROCEED TO WEST-DRIEFONTEIN ROAD, DROP OFF, PROCEED TO FOUR WAY STOP, TURN INTO AGNEW STREET, PROCEED OVER RAILWAY LINE INTO AGATE STREET,PROCEED PASS ANNAN ROAD, THEN TURN INTO ONYX AVENUE, THEN TURN LEFT INTO CARLETONVILLE TAXI RANK, DROP OFF AND LOAD. AND BACK SAME ROUTE.

- 7.1.1.2 BEKKERSDAL MAIN TAXI RANK KHOMO-EA-HLABA (Origin), LIBANON MINE TAXI RANK (Destination) -GPWRDMGWTS0513(1001H51001GZ00050376)FROM BEKEKRSDAL MAIN RANK, LOAD, TURN LEFT INTO KHOMO-EA-HLABA STREET, PROCEED TO R28 ROAD,TURN LEFT INTO R28, TURN RIGHT INTO VANDERBIJL STREET, TURN LEFT AND PROCEED OVER THE RAIL-WAY CROSSING,THEN TURN RIGHT AND LEFT THEN PROCEED STRAIGHT AND TURN RIGHT INTO BRIDGES STREET, PROCEED STRAIGHT TO LIBANON MINE TAXI RANK, DROP OFF AND LOAD RETURN USING SAME ROUTE BACK TO BEKKERSDAL
- 7.1.1.2 BEKKERSDAL MAIN TAXI RANK KHOMO-EA-HLABA (Origin), POORTJIE MAIN TAXI RANK (Destination) -GWRDMGWTS0539(1001H51001H000050377)FROM BEKKERSDAL KHOMO-EA-HLABA TAXI RANK, LOAD, TURN LEFT INTO KHOMO-EA-HLABA STREET, PROCEED AND TURN LEFT INTO R28, PROCEED PASS FOURWAY STOP (JHB-POTCH), PROCEED ON R28 AND ENTER POORTJIE MAIN TAXI RANK, DROP OFF AND LOAD AND BACK USING SAME ROUTE TO BEKKERSDAL VIA WESTONARIA
- 7.1.1.2 BEKKERSDAL MAIN TAXI RANK KHOMO-EA-HLABA (Origin), KLOOF MINE TAXI RANK (Destination) -GPWRDMGWTS0519(1001H51001GX00050378)FROM BEKKERSDAL MAIN RANK INTO KHOMO-EA-HLABA STREET, LOAD, TURN LEFT INTO R28, PROCEED PAST SIMUNYE SETTLEMENT INTO FOURWAY STOP, THEN TURN RIGHT INTO N12, PROCEED TILL PROTEA, DROP OFF AND LOAD ALONG THE ROAD, PROCEED TILL LIBANON PRIVATE ROAD, DROP OFF AND PICK UP ALONG THE ROAD, PROCEED AND TURN LEFT INTO GLENHARVIE PRIVATE ROAD, PROCEED AND TURN LEFT INTO BARNSKLOOF DRIVE, DROP OFF AND PICK UP NEXT TO TOTAL GARAGE, PROCEED AND TURN LEFT INTO BARNSKLOOF DRIVE, DROP OFF AND PICK UP NEXT TO TOTAL GARAGE, PROCEED AND DROP OFF ALONG THE ROAD TILL STOP SIGN, THEN TURN LEFT INTO WATERSKLOOF STREET, PROCEED PASSING FOUR-WAY STOP, TURN RIGHT INTO BLOMSKLOOF STREET, DROP OFF AND PICK UP AT SPAR, PROCEED AND TURN RIGHT INTO DEVILLIERS KLOOF STREET, DROP OFF AND PICK UP AT SPAR, PROCEED AND TURN LEFT INTO GLENHARVIE/KLOOF PRIVATE ROAD, PROCEED PASS KLOOF MINE OFFICES, DROP OFF AND PICK UP ALONG THE ROAD, PROCEED AND DROP OFF/PICK WAY STOP AND TURN LEFT INTO KLOOF MINE TAXI RANK, DROP OFF AND LOAD AND BACK THE SAME ROUTE.
- 7.1.1.2 BEKKERSDAL MAIN TAXI RANK KHOMO-EA-HLABA (Origin), ELISBURG MINE TAXI RANK (Destination) -GPWRDMGWTS0518(1000141001GW00050379)FROM BEKKERSDAL MAIN RANK INTO KHOMO-EA-HLABA STREET, LOAD; PROCEED TO R28 ROAD, TURN LEFT INTO R28, THEN PROCEED STRAIGHT AND CROSS THE FOUR WAY STOP, DROP OFF AND PICK UP, THEN TURN RIGHT INTO A ROAD WHICH PASSES HILLSHAVEN, THEN TURN LEFT INTO A ROAD LEADING TOWARD THE MINE AND TURN LEFT INTO A PRIVATE MINE ROAD LEADING TO ELISBURG MINE RANK AND RETURN THE SAME ROUTE
- 7.1.1.2 BEKKERSDAL MAIN TAXI RANK KHOMO-EA-HLABA (Origin), POORTJIE MAIN TAXI RANK (Destination) -GPWRDMGWTS0516(1000141001H000050380)FROM BEKKERSDAL MAIN RANK KHOMO-EA-HLABA STREET, LOAD, TURN LEFT INTO R28, PROCEED PAST SIMUNYE SETTLEMENT, PROCEED PASS FOUR WAY STOP, PROCEED ALONG R28 TO ENGEN GARAGE, DROP OFF AND PICK UP, THEN PROCEED STRAIGHT ALONG A ROAD LEADING TO VEREENIGING THEN TURN LEFT INTO A ROAD LEADING TO POORTJIE TAXI RANK, DROP OFF AND LOAD AND RETURN THE SAME ROUTE.
- 7.1.1.2 WESTONARIA MAIN TAXI RANK (DAVIES STREET) (Origin), WESTERN AREAS MINE MAIN TAXI RANK (Destination) - GPWRDMGWTS0508(1000141001GV00050381)FROM WESTONARIA DAVIES STREET RANK, LOAD, PROCEED INTO PRESIDENT STREET, PROCEED INTO VAN RIEBECK STREET, PROCEED INTO NEPTUNUS STREET, THEN TURN RIGHT INTO R28, PROCEED AND TURN LEFT INTO N12, THEN TURN RIGHT INTO A PRIVATE ROAD LEADING STRAIGHT TO WESTERN AREAS MINE TAXI RANK, DROP OFF AND LOAD AND RETURN THE SAME ROUTE.
- 7.1.1.2 BEKKERSDAL MAIN TAXI RANK KHOMO-EA-HLABA (Origin), LEEUDOORN MINE TAXI RANK (Destination) -GPWRDMGWTS0533(1000141001GY00050382)FROM BEKKERSDAL MAIN RANK, LOAD, TURN LEFT INTO KHOMO-EA-HLABA STREET, PROCEED AND TURN LEFT INTO R28, THEN TURN RIGHT INTO N12, TURN LEFT INTO PRIVATE ROAD PASSING GLENHARVIE, THEN TURN RIGHT INTO LEEUDORN MINE TAXI RANK, DROP OFF AND LOAD. AND RETURN SAME ROUTE
- 7.1.1.2 BEKKERSDAL MAIN TAXI RANK KHOMO-EA-HLABA (Origin), LIBANON MINE TAXI RANK (Destination) -GPWRDMGWTS0534(1000141001GZ00050383)FROM BEKEKRSDAL MAIN RANK, LOAD, TURN LEFT INTO KHOMO-EA-HLABA STREET, PROCEED AND TURN LEFT INTO R28, TURN RIGHT INTO VANDERBIJL STREET, TURN LEFT AND PROCEED OVER RAILWAY LINE, TURN RIGHT INTO BRIDGES STREET, THEN PROCEED STRAIGHT TO LIBANON MINE TAXI RANK, DROP OFF AND LOAD RETURN USING SAME ROUTE BACK TO BEKKERSDAL

- 7.1.1.3 BEKKERSDAL MAIN TAXI RANK KHOMO-EA-HLABA (Origin), KLOOF MINE TAXI RANK (Destination) -GWRDMGWTS0536(1000141001GX00050384)FROM BEKKERSDAL MAIN RANK, LOAD, TURN LEFT INTO KHOMO-EA-HLABA STREET, PROCEED AND TURN LEFT INTO R28, TURN RIGHT INTO N12, THEN TURN LEFT INTO ROAD PASSING GLENHARVIE, THEN TURN LEFT INTO PRIVATE ROAD LEADING STRAIGHT TO KLOOF MINE TAXI RANK, DROP OFF AND LOAD AND RETURN BACK SAME ROUTE
- 7.1.1.3 BEKKERSDAL MAIN TAXI RANK KHOMO-EA-HLABA (Origin), CARLETONVILLE MAIN TAXI RANK (Destination) -GPWRDMGWTS0535(10001410000M10050385)FROM BEKKERSDAL MAIN RANK, LOAD, TURN LEFT INTO KHOMO-EA-HLABA STREET, PROCEED AND TURN LEFT INTO R28, PROCEED TILL FOUR-WAY STOP (JHB-POTCH), TURN RIGHT INTO N12 WEST, PROCEED AND TURN RIGHT INTO R501, PROCEED UNTIL FOUR-WAY STOP, TURN RIGHT INTO ADNEW STREET, PROCEED OVER RAILWAY LINE INTO AGATE STREET, PROCEED ACROSS ANNAN ROAD, PROCEED INTO ONXY AVENUE, THEN TURN LEFT INTO CARLETONVILLE TAXI RANK, DROP OFF AND LOAD AND BACK THE SAME ROUTE
- 7.1.1.3 BEKKERSDAL MAIN TAXI RANK KHOMO-EA-HLABA (Origin), ELISBURG MINE TAXI RANK (Destination) -GPWRDMGWTS0537(1000141001GW00050386)FROM BEKKERSDAL MAIN RANK, LOAD, TURN LEFT INTO KHOMO-EA-HLABA STREET, PROCEED AND TURN LEFT INTO R28,TURN RIGHT INTO N12, PROCEED STRAIGHT UNTIL TURNING RIGHT INTO ROAD PASSING HILLSHAVEN, TURN LEFT INTO ROAD LEADING TO ELISBURG MINE TAXI RANK, DROP OFF AND LOAD AND RETURN BACK TO BEKKERSDAL PASS WESTONARIA
- 7.1.1.3 BEKKERSDAL MAIN TAXI RANK KHOMO-EA-HLABA (Origin), VENTERSPOST AND TOWNSHIP PICK UP POINT NEXT TO POST OFFICE (Destination) - GPWRDMGWTS0532(1000141001H100050387)FROM BEKKERSDAL MAIN RANK, LOAD, TURN LEFT INTO KHOMO-EA-HLABA STREET, PROCEED STRAIGHT AND PASS THE R28, TURN RIGHT INTO A ROAD LEADING TO VENTERSPOST, PROCEED AND DROP OFF AT STOP SIGN, TURN RIGHT INTO VENTERSPOST PRIVATE ROAD, PROCEED AND ENTER VENTERSPOST TOWNSHIP TEMPORARY TAXI RANK NEXT TO POST OFFICE, DROP OFF AND LOAD. RETURN BACK THE SAME ROUTE
- 7.1.1.3 BEKKERSDAL MAIN TAXI RANK KHOMO-EA-HLABA (Origin), LERATON HOSPITAL TAXI RANK (Destination) -GPWRDMGWTS0531(1000141001H910050388)FROM BEKKERSDAL MAIN RANK, LOAD, TURN LEFT INTO KHOMO-EA-HLABA STREET, TURN LEFT INTO PANYA-PANYA STREET, PROCEED TO THE NORTH WEST EXIT, TURN RIGHT INTO THE ROAD BETWEEN R28 & R558, THEN STRAIGHT AND TURN LEFT INTO R559. THEN STRAIGHT AND PASS A FOURWAY STOP, AND LEFT INTO LERATONG HOSPITAL MAIN TAXI RANK, DROP OFF AND LOAD. AND RETURN SAME ROUTE

1) AOGPGP0121668 2) EB KHUMALO 7101045754081 1	3) 2558 IKUTHULENI STREET, KAGISO, WESTRAND, 1754 GREATER KRUGERSDORP TAXI ASSOCIATION
4) not available New OL	5) 1 x 14 (Seating) Gazette Number: GPGWR279(NEW APPLICATIONS)
0)	(02 May 2017)

- 7.1.) Proposed List of Routes
- 7.1.1.) Minibus taxi-type service
- 7.1.1.1. Kagiso Ext 12 Main Taxi Rank (Origin), Leratong Hospital Main Taxi Rank (Destination) -GPWRDMGKTA0418(1001FC1000CO00050130)FROM KAGISO EXT 12 MAIN TAXI RANK, LOAD, TURN RIGHT INTO GEBA STREET, PROCEED AND TURN RIGHT INTO MAIN REEF ROAD, PROCEED AND TURN LEFT INTO ADCOCK STREET, TURN LEFT INTO THE LERATONG HOSPITAL MAIN TAXI RANK, DROP OFF AND LOAD.RETURN BACK USING SAME ROUTE
- 7.1.1.2. Kagiso Ext 12 Main Taxi Rank (Origin), CHAMDOR PILLANS STREET DROP OFF AND PICK UP POINT (Destination) -GPWRDMGKTA0419(1001FC1001FE00050131)FROM KAGISO EXT 12 MAIN TAXI RANK, LOAD, TURN RIGHT INTO GEBA STREET, TURN LEFT INTO JACOB STREET, PROCEED AND TURN RIGHT INTO FRANSEN STREET, TURN LEFT INTO MCLEAN STREET AND TURN LEFT INTO PILLANS STREET, DROP OFF AND LOAD, PROCEED AND TURN LEFT INTO JACOB STREET, TURN RIGHT INTO GEBA AND PROCEED TO KAGISO EXT 12 MAIN TAXI RANK.
- 7.1.1.3. KAGISO EXT 12, 13, 14 MAIN TAXI RANK AT GEBA STREET (Origin), Monument Shopping Center Taxi Rank (Krugersdorp) (Destination) GPWRDMGKTA0417(1001FF1000CW00050132)FROM KAGISO EXT 12, 13, 14 MAIN

TAXI RANK AT GEBA STREET, LOAD, TURN RIGHT INTO GEBA STREET, TURN LEFT INTO JACOB STREET, AND TURN RIGHT FRASEN STREET, TURN RIGHT INTO MCLEAN, TURN LEFT INTO ADCOCK STREET, PROCEED PASS MAIN STREET, TURN RIGHT INTO BARRAT STREET, TURN LEFT INTO VOORTREKKER ROAD, PROCEED AND TURN RIGHT INTO MONUMENT SHOPPING COMPLEX MAIN TAXI RANK, DROP OFF AND LOAD, RETURN USING THE SAME ROUTE BACK TO KAGISO EXT 12, 13 AND 14 TAXI RANK AT GEBA STREET.

- 7.1.1.4. KAGISO EXT 6 TEMPORARY ALLOCATED TAXI RANK (BOMENO STREET) (Origin), LERATONG HOSPITAL MAIN TAXI RANK (Destination) - GPWRDMGKTA0421(1001FH1001FB00050133)FROM KAGISO EXT 6 TEMPORARY ALLOCATED TAXI RANK, LOAD, PROCEED INTO BOMENO STREET, TURN LEFT INTO UTHWANONG STREET, PROCEED AND TURN RIGHT INTO GEBA STREET, TURN LEFT INTO MAIN REEF ROAD, TURN LEFT INTO ADCOCK STREET, PROCEED AND TURN LEFT INTO LERATONG HOSPITAL MAIN TAXI RANK, DROP OFF AND LOAD.RETURN USING SAME ROUTE.
- 7.1.1.5. Kagiso Ext 12 Main Taxi Rank (Origin), LUIPAARDSVLEI STATION MAIN TAXI RANK (Destination) -GPWRDMGKTA0416(1001FC1000CV00050134)FROM KAGISO EXT.12 MAIN TAXI RANK, LOAD, TURN RIGHT INTO GEBA STREET, PROCEED AND TURN LEFT INTO JACOB STREET, PROCEED AND TURN RIGHT INTO FRANSEN STREET, PROCEED AND TURN RIGHT INTO MACLEAN STREET, PROCEED AND TURN LEFT INTO ADCOCK STREET, PROCEED PASS MAIN REEF ROAD, TURN LEFT INTO BARRAT ROAD, TURN LEFT INTO THE LUIPAARDSVLEI STATION MAIN TAXI RANK, DROP OFF AND LOAD. RETURN USING THE SAME ROUTE BACK TO KAGISO MAIN TAXI RANK
- 7.1.1.6. Kagiso Main Taxi Rank (Kagiso) (Origin), Leratong Hospital Main Taxi Rank (Destination) -GPWRDMGKTA0423(1000CB1000CO00050135)FROM KAGISO MAIN TAXI RANK, LOAD, TURN LEFT INTO KAGISO AVENUE, PROCEED TO KAGISO MALL, DROP OFF, TURN LEFT INTO MAIN REEF AND TURN LEFT NTO ADCOCK STREET, PROCEED AND TURN LEFT INTO LERATONG HOSPITAL MAIN TAXI RANK, DROP OFF AND LOAD. RETURN USING SAME ROUTE.
- 7.1.1.7. KAGISO MAIN TAXI RANK (SONOP GARAGE) (Origin), Johannesburg Temporary allocated Taxi Rank (C/o Plein and King George Street) (Destination) GPWRDMGKTA0404(1001F91001F710050136)FROM KAGISO MAIN TAXI RANK, LOAD, TURN RIGHT INTO KAGISO AVENUE, PROCEED AND JOIN TUDOR ROAD. TURN LEFT INTO STATION STREET AND TURN RIGHT INTO WINDSOR ROAD, PROCEED AND TURN LEFT INTO LUIPAARD STREET, TURN RIGHT INTO BARRAT ROAD, PROCEED INTO ONTDEKKERS ROAD, PROCEED INTO SMITH STREET, TURN RIGHT INTO KING GEORGE STREET, TURN RIGHT INTO NOORD STREET, DROP OFF AND LOAD.
- 7.1.1.8. Kagiso Main Taxi Rank (Kagiso) (Origin), Chamdor Industrial area (* Round route back to origin) (Destination) -GPWRDMGKTA0403(1000CB1001F600050137)FROM KAGISO MAIN TAXI RANK, LOAD, TURN RIGHT INTO KAGISO AVENUE, TURN RIGHT INTO JACOB STREET, PROCEED AND TURN LEFT INTO FRANSEN STREET, PROCEED AND TURN RIGHT INTO MACLEAN STREET, TURN RIGHT INTO ADCOCK STREET IN CHAMDOR, DROP OFF AND LOAD, TURN BACK AND RETURN BACK USING SAME ROUTE TO KAGISO MAIN TAXI RANK.
- 7.1.1.9. Leratong Hospital Main Taxi Rank (Origin), WITPOORTJIE SHOPPING CENTER MAIN TAXI RANK (Destination) -GPWRDMGKTA0420(1000CO1001FI00050138)FROM LERATONG HOSPITAL MAIN TAXI RANK, LOAD, TURN LEFT INTO ADCOCK STREET, TURN RIGHT INTO SHANNON STREET, TURN LEFT INTO BELL STREET, TURN RIGHT INTO DUBLIN STREET AND TURN RIGHT INTO OLIVER STREET, PROCEED UNTIL PICK N' PAY SHOPPING CENTRE, DROP OFF AND LOAD. RETURN BACK USING SAME ROUTE
- 7.1.1.1 Leratong Hospital Main Taxi Rank (Origin), CHAMDOR DROP OFF AND PICK UP POINT AT FRANSEN STREET (Destination) - GPWRDMGKTA0412(1000CO1001FD00050139)FROM LERATONG HOSPITAL MAIN TAXI RANK, LOAD, TURN LEFT INTO ADCOCK STREET, TURN LEFT INTO MCLEAN STREET, PROCEED AND TURN LEFT INTO FRANSEN STREET, TURN LEFT INTO JACOB STREET AND TURN RIGHT INTO ADCOCK AVENUE, PROCEED AND TURN RIGHT INTO LERATONG HOSPITAL MAIN TAXI RANK.DROP OFF AND PICK UP ALONG THE ROUTE
- 7.1.1.1 KAGISO MAIN TAXI RANK (SONOP GARAGE) (Origin), LERATONG HOSPITAL MAIN TAXI RANK (Destination) -GPWRDMGKTA0410(1001F91001FB00050140)FROM KAGISO SONOP MAIN TAXI RANK, LOAD, TURN RIGHT INTO SEBENZISA STREET, TURN LEFT INTO MOOROSI, TURN LEFT INTO THEMBA STREET, AND TURN LEFT INTO KAGISO AVENUE, AND TURN RIGHT INTO SEBENZISA STREET, AND TURN LEFT INTO GEBA STREET, AND TURN RIGHT INTO JACOB STREET, AND TURN RIGHT INTO ADCOCK STREET, AND ENTER THE LERATONG HOSPITAL MAIN TAXI RANK, DROP OFF AND LOAD AND RETURN USING SAME ROUTE.
- 7.1.1.1 KAGISO MAIN TAXI RANK (SONOP GARAGE) (Origin), PRETORIA STATION MAIN TAXI RANK (BOSMAN STREET) (Destination) - GPWRDMGKTA0407(1001F91001FJ10050141)FROM KAGISO SONOP MAIN TAXI RANK, LOAD, TURN RIGHT INTO KAGISO AVENUE, TURN LEFT INTO STATION ROAD, TURN LEFT INTO WINDSOR STREET, TURN RIGHT INTO PARDEKRAAL ROAD, TURN LEFT INTO LUIPAARD STREET, TURN RIGHT INTO MARKET, PROCEED INTO R28, PROCEED AND JOIN N14, PROCEED UNTIL YOU ENTER BEN SCHOEMAN ROAD, PROCEED AND ENTER PRETORIA AT C-MAXIMUM PRISON ON POTGIETER STREET, TURN RIGHT INTO JACOB MAREE STREET, PROCEED AND ENTER BOSMAN STREET MAIN TAXI RANK, DROP OFF AND LOAD,

ALTENATIVELY,

FROM POTGIETER STREET, TURN LEFT INTO PROES STREET, TURN LEFT INTO JERUSALEM STREET AND PROCEED TO MARABASTAD TAXI RANK, OFFLOAD ONLY AND RETURN BACK TO BOSMAN STATION MAIN TAXI RANK.RETURN BACK THE SAME ROUTE TO KAGISO SONOP MAIN TAXI RANK

7.1.1.1 KAGISO MAIN TAXI RANK (SONOP GARAGE) (Origin), KRUGERSDORP MAIN TAXI RANK (Pretoria Street) (Destination) - GPWRDMGKTA0409(1001F91000CD00050142)FROM KAGISO SONOP MAIN TAXI RANK, LOAD, TURN RIGHT INTO KAGISO AVENUE, PROCEED TO KAGISO 1, TURN RIGHT INTO DASTILE STREET, PROCEED AND TURN LEFT INTO AINSLIE AVENUE, PROCEED AND TURN LEFT INTO MACLEAN STREET, PROCEED AND TURN RIGHT INTO TUDOR ROAD, PROCEED AND TURN LEFT INTO STATION ROAD, PROCEED AND TURN LEFT INTO WINSOR ROAD, PROCEED AND TURN RIGHT INTO R28 PAARDEKRAAL ROAD, TURN LEFT INTO COMMISSIONER STREET, TURN RIGHT INTO FOUNTAIN STREET, PROCEED AND TURN RIGHT INTO PRETORIA STREET, PROCEED AND ENTER THE KRUGERSDORP PRETORIA STREET MAIN TAXI RANK, DROP OF AND LOAD.

ALTERNATIVE ROUTE:

FROM CNR SEBENZISA AND KAGISO DRIVE MINI RANK, TURN LEFT INTO SEBENZISA DRIVE, PROCEED AND PASS KAGISO AVENUE, PROCEED AND TURN LEFT INTO MOOROSI STREET, PROCEED AND TURN LEFT INTO THEMBA DRIVE, PROCEED AND TURN LEFT INTO KAGISO AVENUE, PROCEED AND TURN LEFT INTO OTLEGA DRIVE, PROCEED AND TURN RIGHT INTO K13, PROCEED INTO PAARDEKRAAL DRIVE R28, PROCEED AND TURN LEFT INTO LUIPAARD STREET, PROCEED AND TURN RIGHT INTO MARKET STREET, PROCEED AND TURN LEFT INTO COMMISSIONER STREET, PROCEED AND TURN RIGHT INTO FOUNTAIN STREET, PROCEED AND TURN RIGHT INTO FOUNTAIN STREET, PROCEED AND TURN RIGHT INTO PRETORIA STREET, PROCEED AND ENTER THE KRUGERSDORP PRETORIA STREET MAIN TAXI RANK.

RETURN USING SAME ROUTES

- 7.1.1.1 KAGISO MAIN TAXI RANK (SONOP GARAGE) (Origin), LUIPAARDSVLEI STATION MAIN TAXI RANK (Destination) -GPWRDMGKTA0408(1001F91000CV00050143)FROM KAGISO SONOP MAIN TAXI RANK, LOAD, TURN RIGHT INTO KAGISO AVENUE, PROCEED TO KAGISO 1, TURN RIGHT INTO DASTILE STREET, PROCEED AND TURN LEFT INTO AINSLIE AVENUE, PROCEED AND TURN LEFT INTO MACLEAN STREET, PROCEED AND TURN RIGHT INTO TUDOR ROAD, PROCEED AND TURN LEFT INTO STATION ROAD, PROCEED AND TURN RIGHT INTO WINSOR ROAD, PROCEED AND TURN LEFT MAIN REEF ROAD, PROCEED AND TURN RIGHT INTO BARRAT ROAD, PROCEED AND TURN RIGHT INTO THE LUIPAARDSVLEI STATION MAIN TAXI RANK, DROP OFF AND LOAD. RETURN THE SAME ROUTE DROP OFF AND PICK UP ALONG THE ROUTE.
- 7.1.1.1 KAGISO MAIN TAXI RANK (SONOP GARAGE) (Origin), Monument Shopping Center Taxi Rank (Krugersdorp) (Destination) - GPWRDMGKTA0405(1001F91000CW00050144)FROM KAGISO SONOP MAIN TAXI RANK, LOAD, TURN RIGHT INTO KAGISO AVENUE, PROCEED TO KAGISO 1, TURN RIGHT INTO DASTILE STREET, PROCEED AND TURN LEFT INTO AINSLIE AVE, PROCEED AND TURN LEFT INTO MACLEAN STREET, PROCEED AND TURN RIGHT INTO TUDOR ROAD, PROCEED AND TURN LEFT INTO STATION ROAD, PROCEED AND TURN RIGHT INTO WINSOR ROAD, PROCEED AND TURN LEFT MAIN REEF ROAD, PROCEED AND TURN RIGHT INTO BARRAT ROAD, TURN LEFT RESNICK STREET, PROCEED AND TURN LEFT INTO VOORTREKKER ROAD, PROCEED AND TURN RIGHT INTO ATHOS CENTER TEMPORARY ALLOCATED TAXI RANK DROP OFF AND LOAD AND RETURN BACK USING SAME ROUTE.
- 7.1.1.1 KAGISO MAIN TAXI RANK (SONOP GARAGE) (Origin), Westgate Main Taxi Rank (Roodepoort) (Destination) -GPWRDMGKTA0406(1001F91001F810050145)FROM KAGISO SONOP MAIN TAXI RANK, LOAD, TURN RIGHT INTO KAGISO AVENUE, PROCEED INTO TUDOR ROAD, PROCEED AND TURN LEFT INTO STATION STREET, TURN LEFT INTO WINDSOR ROAD, AND TURN LEFT INTO LUIPAARD ROAD, PROCEED AND TURN RIGHT INTO BARRAT ROAD, TURN RIGHT INTO ONTDEKKERS ROAD, PROCEED AND TURN RIGHT INTO BOONEY-DOONE STREET, TURN RIGHT INTO WEST GATE SHOPPING CENTRE MAIN TAXI RANK. DROP OFF AND LOAD.RETURN BACK USING SAME ROUTE DROP OFF AND LOAD AT WILRO GATE AND PRINCESS CROSSING ON FORWARD AND RETURN TRIPS.
- 7.1.1.1 KAGISO MAIN TAXI RANK (SONOP GARAGE) (Origin), Kagiso Ext 12 Main Taxi Rank (Destination) -GPWRDMGKTA0411(1001F91001FC00050146)FROM KAGISO SONOP MAIN RANK, LOAD TURN RIGHT INTO SEBENZISA STREET, TURN RIGHT TO GEBA STREET, PROCEED PASS MAIN REEF ROAD UNTIL KAGISO EXT 12 MAIN TAXI RANK, DROP OFF AND PICK UP, TURN LEFT INTO SANPIPER STREET, PROCEED TO SWANNEVILLE AND DROP OFF ALONG THE ROUTE. RETURN TO KAGISO SONOP ON THE SAME ROUTE
- 7.1.1.1 Kagiso Main Taxi Rank (Kagiso) (Origin), Witpoortjie Shopping Center Temporary allocated Taxi Rank (Destination) -GPWRDMGKTA0402(1000CB1001F500050147)FROM KAGISO MAIN TAXI RANK, LOAD, TURN RIGHT INTO SEBENZISA DRIVE, TURN LEFT INTO GEBA STREET, TURN RIGHT INTO ADCOCK STREET, TURN RIGHT INTO SHANON STREET, TURN LEFT INTO BELL STREET, PROCEED AND TURN RIGHT INTO DUBLIN STREET, PROCEED AND TURN RIGHT INTO OLIVER STREET, TURN RIGHT INTO WITPOORTJIE SHOPPING CENTER TEMPORARY ALLOCATED TAXI RANK. DROP OFF AND LOAD AND RETURN BACK USING SAME ROUTE.
- 7.1.1.1 Kagiso Main Taxi Rank (Kagiso) (Origin), Vlakfontein Temporary Allocated Taxi Rank (Destination) -

GPWRDMGKTA0401(1000CB1001F310050148)FROM KAGISO MAIN TAXI RANK, LOAD, TURN RIGHT INTO SEBENZISA DRIVE, TURN LEFT INTO GEBA STREET, PROCEED AND TURN RIGHT INTO JACOB STREET, TURN RIGHT INTO ADCOCK STREET, PROCEED INTO IMPALA ROAD, PROCEED TO VLAKFONTEIN TEMPORARY ALLOCATED TAXI RANK, DROP OFF AND LOAD AND RETURN USING SAME ROUTE

7.1.1.2 KAGISO EXT 8 TEMPORARY ALLOCATED TAXI RANK (OTLEGA STREET) (Origin), Leratong Hospital Main Taxi Rank (Destination) - GPWRDMGKTA0422(1001FG1000CO00050149)FROM KAGISO EXT 8 TEMPORARY ALLOCATED TAXI RANK, LOAD, PROCEED INTO OTLEGA STREET, TURN LEFT INTO GEBA STREET, TURN RIGHT INTO JACOB STREET, TURN RIGHT INTO ADCOCK STREET, TURN RIGHT INTO LERATONG HOSPITAL MAIN TAXI RANK, DROP OFF AND LOAD.RETURN USING THE SAME ROUTE

1) AOGPGP0121673 2) RJ MONDLANE 6511045222080 5	3) 6982 KHUTSONG EXT 3, OBERHOZER, CARLETONVILLE, 2499 CARLETONVILLE LOCAL AND LONG DISTANCE TAXI ASSOCIATION
4) not available New OL6)	5) 1 x 15 (Seating) Gazette Number: GPGWR279(NEW APPLICATIONS) (02 May 2017)

- 7.1.) Proposed List of Routes
- 7.1.1.) Minibus taxi-type service
- 7.1.1.1. CARLETONVILLE MAIN TAXI RANK (Origin), WESTERN DEEP MINE SHAFT 2,3,9 MINES (Destination) -GPWRDMCALLDTA0203(10000M1001IG00050843)CARLETONVILLE MAIN TAXI RANK, LOAD, TURN LEFT INTO OSMIUM STREET, TURN RIGHT INTO ANNAN ROAD, PROCEED TO CALTON JONES, OFFLOAD AND LOAD, PROCEED 007, OFFLOAD AND LOAD,PROCEED TO R500 TO LESLEY WILLIAM, OFFLOAD AND PICK UP, TURN RIGHT INTO WESTERN DEPP LEVEL BOOM GATE, PROCEED TO MINE SHAFTS 2,3,9 TAXI RANK, DROP OFF AND LOAD, RETURN THE SAME USING ROUTE
- 7.1.1.2. KHUTSONG MAIN TAXI RANK (Origin), ELANDSRAND GOLD MINE TAXI RANK (Destination) -GPWRDMCALLDTA0223(1001II1001HC00050845)AFROM KHUTSONG TAXI RANK, LOAD, PROCEED STRAIGHT TO FOURWAY AND TURN LEFT INTO WONDERFONTEIN ROAD. AT THE T-JUNCTION, TURN RIGHT TO R500 ROAD, PROCEED OVER THE HIGH-WAY, PROCEED STRAIGHT TO ADA STREET, STRAIGHT TO CARBON STREET. AT THE ROBOT, TURN RIGHT TO ONYX DRIVE AND TURN LEFT INTO REDIUM STREET, AT T-JUNCTION, TURN RIGHT TO KAOLIN STREET, AT THE FOURWAY STOP TURN INTO DOLOMITE. PROCEED STRAIGHT TO T-JUNCTION, TURN RIGHT INTO POTCH & J-BURG ROAD, PROCEED AND TURN LEFT INTO BLYVOOR ROAD, PROCEED TO ELANDSRAND ROAD AND TURN LEFT TO ELANDSRAND GOLD MINE, DROP OFF AND LOAD, AND RETURN BACK SAME ROUTE TO KHUTSONG TAXI RANK.
- 7.1.1.3. CARLETONVILLE MAIN TAXI RANK (Origin), ELANDSRAND MINE TEMPORARY TAXI RANK (Destination) -GPWRDMCALLDTA0222(10000M1001IH00050844)FROM CARLTONVILLE MAIN TAXI RANK, LOAD TURN RIGHT INTO OSMIUM STREET, TURN LEFT INTO RADIUM STREET, TURN RIGHT INTO KAOLIN STREET, ENTER DOLLOMITE STREET, PROCEED UNTIL T-JUNX, TURN RIGHT INTO POSCHEFSTROOM ROAD, PROCEED UNTILL BLYFOR MINE, PROCEED UNTIL ELANDRAND MINE BOOM GATE, PROCEED AND ENTER THE ELANDSRAND MINE TAXI RANK, DROP OFF AND LOAD, AND RETURN BACK THE SAME ROUTE.
- 7.1.1.4. CARLETONVILLE MAIN TAXI RANK (Origin), Matatiele Taxi Rank (Destination) -GPWRDM(CALLDTA)0202(10000M30012Z10124664)FROM CARLTONVILLE TAXI RANK LOAD,TURN RIGHT TO ANNAN ROAD AND PROCEED TO R500 PROCEED PASS FOCHVILLE, TURN LEFT TO SEBOKENG ROAD UNTIL T-JUNTION AND TURN RIGHT TO VANDEBIJL ROAD PROCEED TO FOUR WAY STOP AND TURN LEFT TO R54, PROCEED PASS VILIERS, TURN RIGHT TO N3, PROCEED PASS WADEN, HARRYSMITH, MOUNTROSE, ESCORT, MOOI RIVER TO HARWICK, TURN LEFT AT T- JUNTION ,TURN RIGHT TO R617, PASS BULWER, UNDERBURG,SWARTBERG TO KOKSTAD AND TURN RIGHT TO R56 PASS CERDAVIWME TO MATATIELE MAIN TAXI RANK OFF AND LOAD. RETURN THE SAME ROUTE TO CARLETONVILLE MAIN TAXI RANK.
- 7.1.1.5. CARLETONVILLE MAIN TAXI RANK (Origin), Butterworth AA (Mnquma Rural) (Destination) -GPWRDM(CALLDTA)0205(10000M3202OR10124665)FROM WEDELA MAIN TAXI RANK LOAD, THROUGH MPONENG MINE TURN LEFT INTO N12 PROCEED TURN RIGHT INTO R500 PASS FOCHVILLE TO PARYS TURN RIGHT INTO BREE STREET INTO R721 VREDEFORD R721 KROONSTAD TURN LEFT INTO N1 PASS VENTERSBURG PASS WINBURG PROCEED TO BLOEMFONTEIN TURN LEFT INTO N6 REDERSBURG TO SMITHFIELD THROUGH ROUXVILLE THROUGH ALIWAL NORTH THROUGH JAMES TOWN THROUGH QUEENSTOWN, TURN RIGHT TO COFIMVABA, PASS TSOMO, MQANDULI, TURN LEFT TO BUTTERWORTH MAIN

TAXI RANK OFF LOAD AND LOAD. RETURN BACK SAME ROUTE REVERSED ROUTES THROUGH TOWNS AND CITIES AND ROUTE PER

AGREEMENT.

7.1.1.6. CARLETONVILLE MAIN TAXI RANK (Origin), King Williams Town NU (Amahlati Rural) (Destination) -GPWRDM(CALLDTA)0209(10000M3204KM10124666)FROM WEDELA MAIN TAXI RANK LOAD, THROUGH MPONENG MINE TURN LEFT INTO N12 PROCEED TURN RIGHT INTO R500 PASS FOCHVILLE TO PARYS TURN RIGHT INTO BREE STREET INTO R721 VREDEFORD R721 KROONSTAD TURN LEFT INTO N1 PASS VENTERSBURG PASS WINBURG PROCEED TO BLOEMFONTEIN TURN LEFT INTO N6 REDERSBURG TO SMITHFIELD THROUGH ROUXVILLE THROUGH ALIWAL NORTH THROUGH JAMES TOWN THROUGH QUEENSTOWN DROP OFF PROCEED TO CATHCAT TO STURTERUHM AND TURN LEFT INTO R346 PROCEED TO KING WILLIAMS TOWN ENTER KING WILLIAMS TOWN MAIN TAXI RANK DROP OFF AND LOAD,

RETURN BACK THE SAME ROUTE.

7.1.1.7. CARLETONVILLE MAIN TAXI RANK (Origin), Umtata Main Rank (Destination) -

GPWRDM(CALLDTA)0207(10000M30014B10124667)FROM WEDELA MAIN TAXI RANK LOAD, TURN LEFT INTO BLYVOOR ROAD TURN RIGHT INTO N12 HIGH WAY TO POTCHESTROOM TURN LEFT INTO R501 TO VILJOENSKROON TURN RIGHT INTO R59 AND PROCEED TO BOTHAVILLE, TURN RIGHT INTO R30 VIA BOTHAVILLE, ELANDSRIDGE, ODENDAAL, WELKOM, THENUISSEN, BRANDFORT INTO N1 HIGHWAY IN BLOEMFONTEIN TURN LEFT INTO CHURCH STREET, TURN RIGHT INTO N6, PASS REDDERSBURG, SMITHFIELD, ROUXVILLE DROP OFF, ALIWAL NORTH DROP OFF, JAMESTOWN, QUEENSTOWN, TURN LEFT INTO R61, PASS QAMATA, COFINVABA DROP OFF AND LOAD, TSOMO DROP AND LOAD, NGQAMAKWE DROP AND LOAD INTO N2 HIGH WAY THROUGH BUTTERWORTH DROP AND LOAD, IDUTYWA DROP AND LOAD, QUNU TO UMTATA MAIN TAXI RANK

ALTERNATIVELY ALIWAL NORTH TURN LEFT INTO R58 PASS LADY GREY PASS AND DROP OFF AT BARKLEY EAST AND PROCEED TO ELLIOT DROP OFF TURN RIGHT INTO R56 TURN LEFT INTO CALA ROAD TURN LEFT INTO ENGCOBO DRO OFF TURN LEFT INTO R61 THROUGH ENGCOBO PROCEED TO UMTATA MAIN TAXI RANK DROP OFF AND LOAD, RETURN BACK THE SAME ROUTE.

- 7.1.1.8. CARLETONVILLE MAIN TAXI RANK (Origin), Umzimkhulu Taxi Rank (Destination) -GPWRDM(CALLDTA)0225(10000M20012T10124674)FROM CARLETONVILLE MAIN TAXI RANK LOAD, TURN LEFT INTO BLYVOOR ROAD PROCEED TURN LEFT INTO N12 PROCEED INTO N3 PASS VILLIERS TURN LEFT PASS HARRISMITH PASS VAN REENEN PASS ESCORT PASS MOOI RIVER PASS HOWICK PROCEED TO PIETERMARITZBURG INTO R56 TO UMZIMKHULU DROP OFF AND LOAD. AND BACK WITH R56 PROCEED TO IXOPO ENTER R612 THROUGH NYBROOK ENTER R617 TO BULWER AND BACK THE SAME ROUTE.
- 7.1.1.9. CARLETONVILLE MAIN TAXI RANK (Origin), Ventersdorp Main Rank (Destination) -GPWRDM(CALLDTA)0212(10000M60011M10124668)FROM CARLTONVILLE TAXI RANK LOAD, PROCEED STRAIGHT TO ONYX DRIVE, TURN LEFT TO ANNAN ROAD AND ENTER R501 TO POTCHEFSTROOM ROAD. TURN RIGHT AND CROSS THE RAILWAY LINE THROUGH WELVERDIEN TO R30 ROAD PROCEEDING TO KLERKSKRAAL. AT THE T-JUNCTION, TURN LEFT TO R47 TO VENTERSDORP AND TURN RIGHT TO DE LANGE STREET, PROCEED STRAIGHT INTO VENTERSDORP TAXI RANK OFF LOAD AND LOAD AND RETURN BACK THE SAME ROUTE
- 7.1.1.1 CARLETONVILLE MAIN TAXI RANK (Origin), Lusikisiki Taxi Rank (Destination) -GPWRDM(CALLDTA)0206(10000M3001EN10124676)FROM CARLTONVILLE TAXI RANK LOAD, TURN RIGHT TO ANNAN ROAD AND PROCEED TO R500 PROCEED PASS FOCHVILLE, TURN LEFT TO SEBOKENG ROAD UNTIL T-JUNTION AND TURN RIGHT TO VANDEBIJL ROAD PROCEED TO FOUR WAY STOP AND TURN LEFT TO R54, PROCEED PASS VILIERS, TURN RIGHT TO N3, PROCEED PASS WADEN, HARRYSMITH, MOUNTROSE, ESCORT,MOOI RIVER TO HARWICK, TO PETERMARITZBURG, PROCEED TO SISULU STREET, TURN RIGHT TO R56 PASS RICHMOND, IXOPO, UMZIMKHULU, KORKSTAD PROCEED TO N2 AND TURN LEFT TO MAKUSHINI PROCEED INTO R61 TO BIZANA PASS FLAGSTAFF, PROCEED TO LUSIKISIKI OFF LOAD AND LOAD RANK. RETURN BACK THE SAME ROUTE.
- 7.1.1.1 CARLETONVILLE MAIN TAXI RANK (Origin), Mount Frere (Destination) -GPEMM(CALLDTA)0201(10000M3100O310124675)FROM CARLETONVILLE TAXI RANK LOAD, TURN RIGHT TO ANNAN ROAD AND PROCEED STRAIGHT INTO R500 PROCEED STRAIGHT AND PASS FOCHVILLE, TURN LEFT TO SEBOKENG ROAD UNTIL T-JUNTION, TURN RIGHT TO VANDEBIJL ROAD PROCEED TO FOUR WAY STOP AND TURN LEFT TO R54, PROCEED PASS VILERS, TURN RIGHT TO N3, PROCEED PASS WADEN, HARRYSMITH, MOUNTROSE, ESCORT, MOOI RIVER TO HARWICK, TURN LEFT AT T-JUNTION , TURN RIGHT TO R617, PASS BULWER, UNDERBURG, SWARTBERG TO KOKSTAD, PROCEED STRAIGHT TO N2, PASS MOUNT AYLIEFF, NTABANKULU TO MOUNT FRERE TAXI RANK OFF LOAD AND LOAD. RETURN BACK THE SAME ROUTE TO CARLETONVILLE MAIN TAXI RANK.
- 7.1.1.1 CARLETONVILLE MAIN TAXI RANK (Origin), Maseru Bridge Taxi Rank(Ladybrand) (Destination) -GPWRDM(CALLDTA)0208(10000M7000VD10124784)FROM CARLETONVILLE MAIN TAXI RANK LOAD, TURN RIGHT INTO OXYN DRIVE, TURN RIGHT INTO ANNAN STREET, PROCEED AND JOIN R500, PROCEED STRAIGHT AND TURN LEFT INTO R50, PROCEED STRAIGHT AND TURN RIGHT INTO R553 PROCEED AND TURN LEFT INTO R57 TO HEILBRON, TURN LEFT INTO LANGMARK STREET, PROCEED STRAIGHT AND JOIN R57, TURN RIGHT

INTO R707, PROCEED AND PASS LENDELY, ARLINGTON, PROCEED AND TURN RIGHT INTO N5, PASS THROUGH SENEKAL AND DROP OFF, PROCEED AND TURN LEFT INTO R707, PROCEED TO MAQUARD, PROCEED AND TURN LEFT INTO R708 TO CLOCOLAN, TURN RIGHT INTO R26, PROCEED TO LADYBRAND, TURN LEFT INTO N8 PROCEED STRAIGHT INTO MASERU BORDER POST TAXI RANK DROP OFF AND LOAD.

RETURN BACK SAME ROUTE TO CARLETONVILLE

MAIN TAXI RANK.

1) AOGPGP0121673 2) RJ MONDLANE 6511045222080 6	3) 6982 KHUTSONG EXT 3, OBERHOZER, CARLETONVILLE, 2499 CARLETONVILLE LOCAL AND LONG DISTANCE TAXI ASSOCIATION
4) not available New OL6)	5) 1 x 15 (Seating) Gazette Number: GPGWR279(NEW APPLICATIONS) (02 May 2017)

7.1.) Proposed List of Routes

7.1.1.) Minibus taxi-type service

- 7.1.1.1. CARLETONVILLE MAIN TAXI RANK (Origin), Lusikisiki Taxi Rank (Destination) -GPWRDM(CALLDTA)0206(10000M3001EN10124676)FROM CARLTONVILLE TAXI RANK LOAD, TURN RIGHT TO ANNAN ROAD AND PROCEED TO R500 PROCEED PASS FOCHVILLE, TURN LEFT TO SEBOKENG ROAD UNTIL T-JUNTION AND TURN RIGHT TO VANDEBIJL ROAD PROCEED TO FOUR WAY STOP AND TURN LEFT TO R54, PROCEED PASS VILIERS, TURN RIGHT TO N3, PROCEED PASS WADEN, HARRYSMITH, MOUNTROSE, ESCORT,MOOI RIVER TO HARWICK, TO PETERMARITZBURG, PROCEED TO SISULU STREET, TURN RIGHT TO R56 PASS RICHMOND, IXOPO, UMZIMKHULU, KORKSTAD PROCEED TO N2 AND TURN LEFT TO MAKUSHINI PROCEED INTO R61 TO BIZANA PASS FLAGSTAFF, PROCEED TO LUSIKISIKI OFF LOAD AND LOAD RANK. RETURN BACK THE SAME ROUTE.
- 7.1.1.2. CARLETONVILLE MAIN TAXI RANK (Origin), Maseru Bridge Taxi Rank(Ladybrand) (Destination) -GPWRDM(CALLDTA)0208(10000M7000VD10124784)FROM CARLETONVILLE MAIN TAXI RANK LOAD, TURN RIGHT INTO OXYN DRIVE, TURN RIGHT INTO ANNAN STREET, PROCEED AND JOIN R500, PROCEED STRAIGHT AND TURN LEFT INTO R50, PROCEED STRAIGHT AND TURN RIGHT INTO R553 PROCEED AND TURN LEFT INTO R57 TO HEILBRON, TURN LEFT INTO LANGMARK STREET, PROCEED STRAIGHT AND JOIN R57, TURN RIGHT INTO R707, PROCEED AND PASS LENDELY, ARLINGTON, PROCEED AND TURN RIGHT INTO N5, PASS THROUGH SENEKAL AND DROP OFF, PROCEED AND TURN LEFT INTO R707, PROCEED TO MAQUARD, PROCEED AND TURN LEFT INTO R708 TO CLOCOLAN, TURN RIGHT INTO R26, PROCEED TO LADYBRAND, TURN LEFT INTO N8 PROCEED STRAIGHT INTO MASERU BORDER POST TAXI RANK DROP OFF AND LOAD.

RETURN BACK SAME ROUTE TO CARLETONVILLE

MAIN TAXI RANK.

- 7.1.1.3. CARLETONVILLE MAIN TAXI RANK (Origin), Ventersdorp Main Rank (Destination) -GPWRDM(CALLDTA)0212(10000M60011M10124668)FROM CARLTONVILLE TAXI RANK LOAD, PROCEED STRAIGHT TO ONYX DRIVE, TURN LEFT TO ANNAN ROAD AND ENTER R501 TO POTCHEFSTROOM ROAD. TURN RIGHT AND CROSS THE RAILWAY LINE THROUGH WELVERDIEN TO R30 ROAD PROCEEDING TO KLERKSKRAAL. AT THE T-JUNCTION, TURN LEFT TO R47 TO VENTERSDORP AND TURN RIGHT TO DE LANGE STREET, PROCEED STRAIGHT INTO VENTERSDORP TAXI RANK OFF LOAD AND LOAD AND RETURN BACK THE SAME ROUTE
- 7.1.1.4. CARLETONVILLE MAIN TAXI RANK (Origin), Mount Frere (Destination) -GPEMM(CALLDTA)0201(10000M31000310124675)FROM CARLETONVILLE TAXI RANK LOAD, TURN RIGHT TO ANNAN ROAD AND PROCEED STRAIGHT INTO R500 PROCEED STRAIGHT AND PASS FOCHVILLE, TURN LEFT TO SEBOKENG ROAD UNTIL T-JUNTION, TURN RIGHT TO VANDEBIJL ROAD PROCEED TO FOUR WAY STOP AND TURN LEFT TO R54, PROCEED PASS VILIERS, TURN RIGHT TO N3, PROCEED PASS WADEN, HARRYSMITH, MOUNTROSE, ESCORT, MOOI RIVER TO HARWICK, TURN LEFT AT T-JUNTION , TURN RIGHT TO R617, PASS BULWER, UNDERBURG, SWARTBERG TO KOKSTAD, PROCEED STRAIGHT TO N2, PASS MOUNT AYLIEFF, NTABANKULU TO MOUNT FRERE TAXI RANK OFF LOAD AND LOAD. RETURN BACK THE SAME ROUTE TO CARLETONVILLE MAIN TAXI RANK.
- 7.1.1.5. CARLETONVILLE MAIN TAXI RANK (Origin), Umzimkhulu Taxi Rank (Destination) -GPWRDM(CALLDTA)0225(10000M20012T10124674)FROM CARLETONVILLE MAIN TAXI RANK LOAD, TURN LEFT INTO BLYVOOR ROAD PROCEED TURN LEFT INTO N12 PROCEED INTO N3 PASS VILLIERS TURN LEFT PASS HARRISMITH PASS VAN REENEN PASS ESCORT PASS MOOI RIVER PASS HOWICK PROCEED TO PIETERMARITZBURG INTO R56 TO UMZIMKHULU DROP OFF AND LOAD. AND BACK WITH R56 PROCEED TO IXOPO ENTER R612 THROUGH NYBROOK ENTER R617 TO BULWER AND BACK THE SAME ROUTE.

7.1.1.6. CARLETONVILLE MAIN TAXI RANK (Origin), Umtata Main Rank (Destination) -

GPWRDM(CALLDTA)0207(10000M30014B10124667)FROM WEDELA MAIN TAXI RANK LOAD, TURN LEFT INTO BLYVOOR ROAD TURN RIGHT INTO N12 HIGH WAY TO POTCHESTROOM TURN LEFT INTO R501 TO VILJOENSKROON TURN RIGHT INTO R59 AND PROCEED TO BOTHAVILLE, TURN RIGHT INTO R30 VIA BOTHAVILLE, ELANDSRIDGE, ODENDAAL, WELKOM, THENUISSEN, BRANDFORT INTO N1 HIGHWAY IN BLOEMFONTEIN TURN LEFT INTO CHURCH STREET, TURN RIGHT INTO N6, PASS REDDERSBURG, SMITHFIELD, ROUXVILLE DROP OFF, ALIWAL NORTH DROP OFF, JAMESTOWN, QUEENSTOWN, TURN LEFT INTO R61, PASS QAMATA, COFINVABA DROP OFF AND LOAD, TSOMO DROP AND LOAD, NGQAMAKWE DROP AND LOAD INTO N2 HIGH WAY THROUGH BUTTERWORTH DROP AND LOAD, IDUTYWA DROP AND LOAD, QUNU TO UMTATA MAIN TAXI RANK

ALTERNATIVELY ALIWAL NORTH TURN LEFT INTO R58 PASS LADY GREY PASS AND DROP OFF AT BARKLEY EAST AND PROCEED TO ELLIOT DROP OFF TURN RIGHT INTO R56 TURN LEFT INTO CALA ROAD TURN LEFT INTO ENGCOBO DRO OFF TURN LEFT INTO R61 THROUGH ENGCOBO PROCEED TO UMTATA MAIN TAXI RANK DROP OFF AND LOAD, RETURN BACK THE SAME ROUTE.

7.1.1.7. CARLETONVILLE MAIN TAXI RANK (Origin), Matatiele Taxi Rank (Destination) -GPWRDM(CALLDTA)0202(10000M30012Z10124664)FROM CARLTONVILLE TAXI RANK LOAD, TURN RIGHT TO ANNAN ROAD AND PROCEED TO R500 PROCEED PASS FOCHVILLE, TURN LEFT TO SEBOKENG ROAD UNTIL T-JUNTION AND TURN RIGHT TO VANDEBIJL ROAD PROCEED TO FOUR WAY STOP AND TURN LEFT TO R54, PROCEED PASS VILIERS, TURN RIGHT TO N3, PROCEED PASS WADEN, HARRYSMITH, MOUNTROSE, ESCORT, MOOI RIVER TO HARWICK, TURN LEFT AT T- JUNTION ,TURN RIGHT TO R617, PASS BULWER, UNDERBURG,SWARTBERG TO KOKSTAD AND TURN RIGHT TO R56 PASS CERDAVIWME TO MATATIELE MAIN TAXI RANK OFF AND LOAD. RETURN THE SAME ROUTE TO CARLETONVILLE MAIN TAXI RANK.

7.1.1.8. CARLETONVILLE MAIN TAXI RANK (Origin), King Williams Town NU (Amahlati Rural) (Destination) -GPWRDM(CALLDTA)0209(10000M3204KM10124666)FROM WEDELA MAIN TAXI RANK LOAD, THROUGH MPONENG MINE TURN LEFT INTO N12 PROCEED TURN RIGHT INTO R500 PASS FOCHVILLE TO PARYS TURN RIGHT INTO BREE STREET INTO R721 VREDEFORD R721 KROONSTAD TURN LEFT INTO N1 PASS VENTERSBURG PASS WINBURG PROCEED TO BLOEMFONTEIN TURN LEFT INTO N6 REDERSBURG TO SMITHFIELD THROUGH ROUXVILLE THROUGH ALIWAL NORTH THROUGH JAMES TOWN THROUGH QUEENSTOWN DROP OFF PROCEED TO CATHCAT TO STURTERUHM AND TURN LEFT INTO R346 PROCEED TO KING WILLIAMS TOWN ENTER KING WILLIAMS TOWN MAIN TAXI RANK DROP OFF AND LOAD,

RETURN BACK THE SAME ROUTE.

- 7.1.1.9. CARLETONVILLE MAIN TAXI RANK (Origin), Butterworth AA (Mnquma Rural) (Destination) -GPWRDM(CALLDTA)0205(10000M3202OR10124665)FROM WEDELA MAIN TAXI RANK LOAD, THROUGH MPONENG MINE TURN LEFT INTO N12 PROCEED TURN RIGHT INTO R500 PASS FOCHVILLE TO PARYS TURN RIGHT INTO BREE STREET INTO R721 VREDEFORD R721 KROONSTAD TURN LEFT INTO N1 PASS VENTERSBURG PASS WINBURG PROCEED TO BLOEMFONTEIN TURN LEFT INTO N6 REDERSBURG TO SMITHFIELD THROUGH ROUXVILLE THROUGH ALIWAL NORTH THROUGH JAMES TOWN THROUGH QUEENSTOWN, TURN RIGHT TO COFIMVABA, PASS TSOMO, MQANDULI, TURN LEFT TO BUTTERWORTH MAIN TAXI RANK OFF LOAD AND LOAD. RETURN BACK SAME ROUTE REVERSED ROUTES THROUGH TOWNS AND CITIES AND ROUTE PER AGREEMENT.
- 7.1.1.1 KHUTSONG MAIN TAXI RANK (Origin), ELANDSRAND GOLD MINE TAXI RANK (Destination) -GPWRDMCALLDTA0223(1001II1001HC00050845)AFROM KHUTSONG TAXI RANK, LOAD, PROCEED STRAIGHT TO FOURWAY AND TURN LEFT INTO WONDERFONTEIN ROAD. AT THE T-JUNCTION, TURN RIGHT TO R500 ROAD, PROCEED OVER THE HIGH-WAY, PROCEED STRAIGHT TO ADA STREET, STRAIGHT TO CARBON STREET. AT THE ROBOT, TURN RIGHT TO ONYX DRIVE AND TURN LEFT INTO REDIUM STREET, AT T-JUNCTION, TURN RIGHT TO KAOLIN STREET, AT THE FOURWAY STOP TURN INTO DOLOMITE. PROCEED STRAIGHT TO T-JUNCTION, TURN RIGHT INTO POTCH & J-BURG ROAD, PROCEED AND TURN LEFT INTO BLYVOOR ROAD, PROCEED TO ELANDSRAND ROAD AND TURN LEFT TO ELANDSRAND GOLD MINE, DROP OFF AND LOAD, AND RETURN BACK SAME ROUTE TO KHUTSONG TAXI RANK.
- 7.1.1.1 CARLETONVILLE MAIN TAXI RANK (Origin), ELANDSRAND MINE TEMPORARY TAXI RANK (Destination) -GPWRDMCALLDTA0222(10000M1001IH00050844)FROM CARLTONVILLE MAIN TAXI RANK, LOAD TURN RIGHT INTO OSMIUM STREET, TURN LEFT INTO RADIUM STREET, TURN RIGHT INTO KAOLIN STREET, ENTER DOLLOMITE STREET, PROCEED UNTIL T-JUNX, TURN RIGHT INTO POSCHEFSTROOM ROAD, PROCEED UNTILL BLYFOR MINE, PROCEED UNTIL ELANDRAND MINE BOOM GATE, PROCEED AND ENTER THE ELANDSRAND MINE TAXI RANK, DROP OFF AND LOAD, AND RETURN BACK THE SAME ROUTE.
- 7.1.1.1 CARLETONVILLE MAIN TAXI RANK (Origin), WESTERN DEEP MINE SHAFT 2,3,9 MINES (Destination) -GPWRDMCALLDTA0203(10000M1001IG00050843)CARLETONVILLE MAIN TAXI RANK, LOAD, TURN LEFT INTO

OSMIUM STREET, TURN RIGHT INTO ANNAN ROAD, PROCEED TO CALTON JONES, OFFLOAD AND LOAD, PROCEED 007, OFFLOAD AND LOAD, PROCEED TO R500 TO LESLEY WILLIAM, OFFLOAD AND PICK UP, TURN RIGHT INTO WESTERN DEPP LEVEL BOOM GATE, PROCEED TO MINE SHAFTS 2,3,9 TAXI RANK, DROP OFF AND LOAD, RETURN THE SAME USING ROUTE

1) AOGPGP0121674 2) CJ TSHABALALA 5505225274086 1	3) 4557 NKOSANA STR, KHUTSONG, CARLTONVILLE, 2499 CARLETONVILLE LOCAL AND LONG DISTANCE TAXI ASSOCIATION
4) not available New OL6)	5) 1 x 15 (Seating) Gazette Number: GPGWR279(NEW APPLICATIONS) (02 May 2017)
	(02

7.1.) Proposed List of Routes

7.1.1.) Minibus taxi-type service

- 7.1.1.1. CARLETONVILLE MAIN TAXI RANK (Origin), WESTERN DEEP MINE SHAFT 2,3,9 MINES (Destination) -GPWRDMCALLDTA0203(10000M1001IG00050843)CARLETONVILLE MAIN TAXI RANK, LOAD, TURN LEFT INTO OSMIUM STREET, TURN RIGHT INTO ANNAN ROAD, PROCEED TO CALTON JONES, OFFLOAD AND LOAD, PROCEED 007, OFFLOAD AND LOAD,PROCEED TO R500 TO LESLEY WILLIAM, OFFLOAD AND PICK UP, TURN RIGHT INTO WESTERN DEPP LEVEL BOOM GATE, PROCEED TO MINE SHAFTS 2,3,9 TAXI RANK, DROP OFF AND LOAD, RETURN THE SAME USING ROUTE
- 7.1.1.2. CARLETONVILLE MAIN TAXI RANK (Origin), ELANDSRAND MINE TEMPORARY TAXI RANK (Destination) -GPWRDMCALLDTA0222(10000M1001IH00050844)FROM CARLTONVILLE MAIN TAXI RANK, LOAD TURN RIGHT INTO OSMIUM STREET, TURN LEFT INTO RADIUM STREET, TURN RIGHT INTO KAOLIN STREET, ENTER DOLLOMITE STREET, PROCEED UNTIL T-JUNX, TURN RIGHT INTO POSCHEFSTROOM ROAD, PROCEED UNTILL BLYFOR MINE, PROCEED UNTIL ELANDRAND MINE BOOM GATE, PROCEED AND ENTER THE ELANDSRAND MINE TAXI RANK, DROP OFF AND LOAD, AND RETURN BACK THE SAME ROUTE.
- 7.1.1.3. KHUTSONG MAIN TAXI RANK (Origin), ELANDSRAND GOLD MINE TAXI RANK (Destination) -GPWRDMCALLDTA0223(1001II1001HC00050845)AFROM KHUTSONG TAXI RANK, LOAD, PROCEED STRAIGHT TO FOURWAY AND TURN LEFT INTO WONDERFONTEIN ROAD. AT THE T-JUNCTION, TURN RIGHT TO R500 ROAD, PROCEED OVER THE HIGH-WAY, PROCEED STRAIGHT TO ADA STREET, STRAIGHT TO CARBON STREET. AT THE ROBOT, TURN RIGHT TO ONYX DRIVE AND TURN LEFT INTO REDIUM STREET, AT T-JUNCTION, TURN RIGHT TO KAOLIN STREET, AT THE FOURWAY STOP TURN INTO DOLOMITE. PROCEED STRAIGHT TO T-JUNCTION, TURN RIGHT INTO POTCH & J-BURG ROAD, PROCEED AND TURN LEFT INTO BLYVOOR ROAD, PROCEED TO ELANDSRAND ROAD AND TURN LEFT TO ELANDSRAND GOLD MINE, DROP OFF AND LOAD, AND RETURN BACK SAME ROUTE TO KHUTSONG TAXI RANK.
- 7.1.1.4. CARLETONVILLE MAIN TAXI RANK (Origin), Matatiele Taxi Rank (Destination) -GPWRDM(CALLDTA)0202(10000M30012Z10124664)FROM CARLTONVILLE TAXI RANK LOAD,TURN RIGHT TO ANNAN ROAD AND PROCEED TO R500 PROCEED PASS FOCHVILLE, TURN LEFT TO SEBOKENG ROAD UNTIL T-JUNTION AND TURN RIGHT TO VANDEBIJL ROAD PROCEED TO FOUR WAY STOP AND TURN LEFT TO R54, PROCEED PASS VILIERS, TURN RIGHT TO N3, PROCEED PASS WADEN, HARRYSMITH, MOUNTROSE, ESCORT, MOOI RIVER TO HARWICK, TURN LEFT AT T- JUNTION ,TURN RIGHT TO R617, PASS BULWER, UNDERBURG,SWARTBERG TO KOKSTAD AND TURN RIGHT TO R56 PASS CERDAVIWME TO MATATIELE MAIN TAXI RANK OFF AND LOAD. RETURN THE SAME ROUTE TO CARLETONVILLE MAIN TAXI RANK.
- 7.1.1.5. CARLETONVILLE MAIN TAXI RANK (Origin), Butterworth AA (Mnquma Rural) (Destination) -GPWRDM(CALLDTA)0205(10000M3202OR10124665)FROM WEDELA MAIN TAXI RANK LOAD, THROUGH MPONENG MINE TURN LEFT INTO N12 PROCEED TURN RIGHT INTO R500 PASS FOCHVILLE TO PARYS TURN RIGHT INTO BREE STREET INTO R721 VREDEFORD R721 KROONSTAD TURN LEFT INTO N1 PASS VENTERSBURG PASS WINBURG PROCEED TO BLOEMFONTEIN TURN LEFT INTO N6 REDERSBURG TO SMITHFIELD THROUGH ROUXVILLE THROUGH ALIWAL NORTH THROUGH JAMES TOWN THROUGH QUEENSTOWN, TURN RIGHT TO COFIMVABA, PASS TSOMO, MQANDULI, TURN LEFT TO BUTTERWORTH MAIN TAXI RANK OFF LOAD AND LOAD. RETURN BACK SAME ROUTE REVERSED ROUTES THROUGH TOWNS AND CITIES AND ROUTE PER AGREEMENT.
- 7.1.1.6. CARLETONVILLE MAIN TAXI RANK (Origin), King Williams Town NU (Amahlati Rural) (Destination) -GPWRDM(CALLDTA)0209(10000M3204KM10124666)FROM WEDELA MAIN TAXI RANK LOAD, THROUGH MPONENG MINE TURN LEFT INTO N12 PROCEED TURN RIGHT INTO R500 PASS FOCHVILLE TO PARYS TURN RIGHT INTO BREE STREET INTO R721 VREDEFORD R721 KROONSTAD TURN LEFT INTO N1 PASS

VENTERSBURG PASS WINBURG PROCEED TO BLOEMFONTEIN TURN LEFT INTO N6 REDERSBURG TO SMITHFIELD THROUGH ROUXVILLE THROUGH ALIWAL NORTH THROUGH JAMES TOWN THROUGH QUEENSTOWN DROP OFF PROCEED TO CATHCAT TO STURTERUHM AND TURN LEFT INTO R346 PROCEED TO KING WILLIAMS TOWN ENTER KING WILLIAMS TOWN MAIN TAXI RANK DROP OFF AND LOAD,

RETURN BACK THE SAME ROUTE.

7.1.1.7. CARLETONVILLE MAIN TAXI RANK (Origin), Umtata Main Rank (Destination) -

GPWRDM(CALLDTA)0207(10000M30014B10124667)FROM WEDELA MAIN TAXI RANK LOAD, TURN LEFT INTO BLYVOOR ROAD TURN RIGHT INTO N12 HIGH WAY TO POTCHESTROOM TURN LEFT INTO R501 TO VILJOENSKROON TURN RIGHT INTO R59 AND PROCEED TO BOTHAVILLE, TURN RIGHT INTO R30 VIA BOTHAVILLE, ELANDSRIDGE, ODENDAAL, WELKOM, THENUISSEN, BRANDFORT INTO N1 HIGHWAY IN BLOEMFONTEIN TURN LEFT INTO CHURCH STREET, TURN RIGHT INTO N6, PASS REDDERSBURG, SMITHFIELD, ROUXVILLE DROP OFF, ALIWAL NORTH DROP OFF, JAMESTOWN, QUEENSTOWN, TURN LEFT INTO R61, PASS QAMATA, COFIMVABA DROP OFF AND LOAD, TSOMO DROP AND LOAD, NGQAMAKWE DROP AND LOAD INTO N2 HIGH WAY THROUGH BUTTERWORTH DROP AND LOAD, IDUTYWA DROP AND LOAD, QUNU TO UMTATA MAIN TAXI RANK

ALTERNATIVELY ALIWAL NORTH TURN LEFT INTO R58 PASS LADY GREY PASS AND DROP OFF AT BARKLEY EAST AND PROCEED TO ELLIOT DROP OFF TURN RIGHT INTO R56 TURN LEFT INTO CALA ROAD TURN LEFT INTO ENGCOBO DRO OFF TURN LEFT INTO R61 THROUGH ENGCOBO PROCEED TO UMTATA MAIN TAXI RANK DROP OFF AND LOAD, RETURN BACK THE SAME ROUTE.

7.1.1.8. CARLETONVILLE MAIN TAXI RANK (Origin), Ventersdorp Main Rank (Destination) -GPWRDM(CALLDTA)0212(10000M60011M10124668)FROM CARLTONVILLE TAXI RANK LOAD, PROCEED STRAIGHT TO ONYX DRIVE, TURN LEFT TO ANNAN ROAD AND ENTER R501 TO POTCHEFSTROOM ROAD. TURN RIGHT AND CROSS THE RAILWAY LINE THROUGH WELVERDIEN TO R30 ROAD PROCEEDING TO KLERKSKRAAL. AT THE T-JUNCTION, TURN LEFT TO R47 TO VENTERSDORP AND TURN RIGHT TO DE LANGE STREET, PROCEED STRAIGHT INTO VENTERSDORP TAXI RANK OFF LOAD AND LOAD AND RETURN BACK THE SAME ROUTE

- 7.1.1.9. CARLETONVILLE MAIN TAXI RANK (Origin), Umzimkhulu Taxi Rank (Destination) -GPWRDM(CALLDTA)0225(10000M20012T10124674)FROM CARLETONVILLE MAIN TAXI RANK LOAD, TURN LEFT INTO BLYVOOR ROAD PROCEED TURN LEFT INTO N12 PROCEED INTO N3 PASS VILLIERS TURN LEFT PASS HARRISMITH PASS VAN REENEN PASS ESCORT PASS MOOI RIVER PASS HOWICK PROCEED TO PIETERMARITZBURG INTO R56 TO UMZIMKHULU DROP OFF AND LOAD. AND BACK WITH R56 PROCEED TO IXOPO ENTER R612 THROUGH NYBROOK ENTER R617 TO BULWER AND BACK THE SAME ROUTE.
- 7.1.1.1 CARLETONVILLE MAIN TAXI RANK (Origin), Mount Frere (Destination) -GPEMM(CALLDTA)0201(10000M3100O310124675)FROM CARLETONVILLE TAXI RANK LOAD, TURN RIGHT TO ANNAN ROAD AND PROCEED STRAIGHT INTO R500 PROCEED STRAIGHT AND PASS FOCHVILLE, TURN LEFT TO SEBOKENG ROAD UNTIL T-JUNTION, TURN RIGHT TO VANDEBIJL ROAD PROCEED TO FOUR WAY STOP AND TURN LEFT TO R54, PROCEED PASS VILIERS, TURN RIGHT TO N3, PROCEED PASS WADEN, HARRYSMITH, MOUNTROSE, ESCORT, MOOI RIVER TO HARWICK, TURN LEFT AT T-JUNTION , TURN RIGHT TO R617, PASS BULWER, UNDERBURG, SWARTBERG TO KOKSTAD, PROCEED STRAIGHT TO N2, PASS MOUNT AYLIEFF, NTABANKULU TO MOUNT FRERE TAXI RANK OFF LOAD AND LOAD. RETURN BACK THE SAME ROUTE TO CARLETONVILLE MAIN TAXI RANK.
- 7.1.1.1 CARLETONVILLE MAIN TAXI RANK (Origin), Lusikisiki Taxi Rank (Destination) -GPWRDM(CALLDTA)0206(10000M3001EN10124676)FROM CARLTONVILLE TAXI RANK LOAD, TURN RIGHT TO ANNAN ROAD AND PROCEED TO R500 PROCEED PASS FOCHVILLE, TURN LEFT TO SEBOKENG ROAD UNTIL T-JUNTION AND TURN RIGHT TO VANDEBIJL ROAD PROCEED TO FOUR WAY STOP AND TURN LEFT TO R54, PROCEED PASS VILIERS, TURN RIGHT TO N3, PROCEED PASS WADEN, HARRYSMITH, MOUNTROSE, ESCORT, MOOI RIVER TO HARWICK, TO PETERMARITZBURG, PROCEED TO SISULU STREET, TURN RIGHT TO R56 PASS RICHMOND, IXOPO, UMZIMKHULU, KORKSTAD PROCEED TO N2 AND TURN LEFT TO MAKUSHINI PROCEED INTO R61 TO BIZANA PASS FLAGSTAFF, PROCEED TO LUSIKISIKI OFF LOAD AND LOAD RANK. RETURN BACK THE SAME ROUTE.
- 7.1.1.1 CARLETONVILLE MAIN TAXI RANK (Origin), Maseru Bridge Taxi Rank(Ladybrand) (Destination) -GPWRDM(CALLDTA)0208(10000M7000VD10124784)FROM CARLETONVILLE MAIN TAXI RANK LOAD, TURN RIGHT INTO OXYN DRIVE, TURN RIGHT INTO ANNAN STREET, PROCEED AND JOIN R500, PROCEED STRAIGHT AND TURN LEFT INTO R50, PROCEED STRAIGHT AND TURN RIGHT INTO R553 PROCEED AND TURN LEFT INTO R57 TO HEILBRON, TURN LEFT INTO LANGMARK STREET, PROCEED STRAIGHT AND JOIN R57, TURN RIGHT INTO R707, PROCEED AND PASS LENDELY, ARLINGTON, PROCEED AND TURN RIGHT INTO N5, PASS THROUGH SENEKAL AND DROP OFF, PROCEED AND TURN LEFT INTO R707, PROCEED TO MAQUARD, PROCEED AND TURN LEFT INTO R708 TO CLOCOLAN, TURN RIGHT INTO R26, PROCEED TO LADYBRAND, TURN LEFT INTO N8 PROCEED STRAIGHT INTO MASERU BORDER POST TAXI RANK DROP OFF AND LOAD.

RETURN BACK SAME ROUTE TO CARLETONVILLE

MAIN TAXI RANK.

1) AOGPGP0121678 2) RM MABIYE 5801020557084 3	3) 7344 REST IN OPESCE SECTION, KHUTSONG, WESTRAND, 2499 CARLETONVILLE LOCAL AND LONG DISTANCE TAXI ASSOCIATION
4) not available New OL6)	5) 1 x 15 (Seating) Gazette Number: GPGWR279(NEW APPLICATIONS) (02 May 2017)

7.1.) Proposed List of Routes

7.1.1.) Minibus taxi-type service

7.1.1.1. CARLETONVILLE MAIN TAXI RANK (Origin), Maseru Bridge Taxi Rank(Ladybrand) (Destination) -GPWRDM(CALLDTA)0208(10000M7000VD10124784)FROM CARLETONVILLE MAIN TAXI RANK LOAD, TURN RIGHT INTO OXYN DRIVE, TURN RIGHT INTO ANNAN STREET, PROCEED AND JOIN R500, PROCEED STRAIGHT AND TURN LEFT INTO R50, PROCEED STRAIGHT AND TURN RIGHT INTO R553 PROCEED AND TURN LEFT INTO R57 TO HEILBRON, TURN LEFT INTO LANGMARK STREET, PROCEED AND TURN RIGHT AND JOIN R57, TURN RIGHT INTO R707, PROCEED AND PASS LENDELY, ARLINGTON, PROCEED AND TURN RIGHT INTO N5, PASS THROUGH SENEKAL AND DROP OFF, PROCEED AND TURN LEFT INTO R707, PROCEED TO MAQUARD, PROCEED AND TURN LEFT INTO R708 TO CLOCOLAN, TURN RIGHT INTO R26, PROCEED TO LADYBRAND, TURN LEFT INTO N8 PROCEED STRAIGHT INTO MASERU BORDER POST TAXI RANK DROP OFF AND LOAD.

RETURN BACK SAME ROUTE TO CARLETONVILLE

MAIN TAXI RANK.

- 7.1.1.2. CARLETONVILLE MAIN TAXI RANK (Origin), Mount Frere (Destination) -GPEMM(CALLDTA)0201(10000M31000310124675)FROM CARLETONVILLE TAXI RANK LOAD, TURN RIGHT TO ANNAN ROAD AND PROCEED STRAIGHT INTO R500 PROCEED STRAIGHT AND PASS FOCHVILLE, TURN LEFT TO SEBOKENG ROAD UNTIL T-JUNTION, TURN RIGHT TO VANDEBIJL ROAD PROCEED TO FOUR WAY STOP AND TURN LEFT TO R54, PROCEED PASS VILIERS, TURN RIGHT TO N3, PROCEED PASS WADEN, HARRYSMITH, MOUNTROSE, ESCORT, MOOI RIVER TO HARWICK, TURN LEFT AT T-JUNTION , TURN RIGHT TO R617, PASS BULWER, UNDERBURG, SWARTBERG TO KOKSTAD, PROCEED STRAIGHT TO N2, PASS MOUNT AYLIEFF, NTABANKULU TO MOUNT FRERE TAXI RANK OFF LOAD AND LOAD. RETURN BACK THE SAME ROUTE TO CARLETONVILLE MAIN TAXI RANK.
- 7.1.1.3. CARLETONVILLE MAIN TAXI RANK (Origin), Lusikisiki Taxi Rank (Destination) -GPWRDM(CALLDTA)0206(10000M3001EN10124676)FROM CARLTONVILLE TAXI RANK LOAD, TURN RIGHT TO ANNAN ROAD AND PROCEED TO R500 PROCEED PASS FOCHVILLE, TURN LEFT TO SEBOKENG ROAD UNTIL T-JUNTION AND TURN RIGHT TO VANDEBIJL ROAD PROCEED TO FOUR WAY STOP AND TURN LEFT TO R54, PROCEED PASS VILIERS, TURN RIGHT TO N3, PROCEED PASS WADEN, HARRYSMITH, MOUNTROSE, ESCORT, MOOI RIVER TO HARWICK, TO PETERMARITZBURG, PROCEED TO SISULU STREET, TURN RIGHT TO R56 PASS RICHMOND, IXOPO, UMZIMKHULU, KORKSTAD PROCEED TO N2 AND TURN LEFT TO MAKUSHINI PROCEED INTO R61 TO BIZANA PASS FLAGSTAFF, PROCEED TO LUSIKISIKI OFF LOAD AND LOAD RANK. RETURN BACK THE SAME ROUTE.
- 7.1.1.4. CARLETONVILLE MAIN TAXI RANK (Origin), Ventersdorp Main Rank (Destination) -GPWRDM(CALLDTA)0212(10000M60011M10124668)FROM CARLTONVILLE TAXI RANK LOAD, PROCEED STRAIGHT TO ONYX DRIVE, TURN LEFT TO ANNAN ROAD AND ENTER R501 TO POTCHEFSTROOM ROAD. TURN RIGHT AND CROSS THE RAILWAY LINE THROUGH WELVERDIEN TO R30 ROAD PROCEEDING TO KLERKSKRAAL. AT THE T-JUNCTION, TURN LEFT TO R47 TO VENTERSDORP AND TURN RIGHT TO DE LANGE STREET, PROCEED STRAIGHT INTO VENTERSDORP TAXI RANK OFF LOAD AND LOAD AND RETURN BACK THE SAME ROUTE
- 7.1.1.5. CARLETONVILLE MAIN TAXI RANK (Origin), Umzimkhulu Taxi Rank (Destination) -GPWRDM(CALLDTA)0225(10000M20012T10124674)FROM CARLETONVILLE MAIN TAXI RANK LOAD, TURN LEFT INTO BLYVOOR ROAD PROCEED TURN LEFT INTO N12 PROCEED INTO N3 PASS VILLIERS TURN LEFT PASS HARRISMITH PASS VAN REENEN PASS ESCORT PASS MOOI RIVER PASS HOWICK PROCEED TO PIETERMARITZBURG INTO R56 TO UMZIMKHULU DROP OFF AND LOAD. AND BACK WITH R56 PROCEED TO IXOPO ENTER R612 THROUGH NYBROOK ENTER R617 TO BULWER AND BACK THE SAME ROUTE.
- 7.1.1.6. CARLETONVILLE MAIN TAXI RANK (Origin), King Williams Town NU (Amahlati Rural) (Destination) -GPWRDM(CALLDTA)0209(10000M3204KM10124666)FROM WEDELA MAIN TAXI RANK LOAD, THROUGH MPONENG MINE TURN LEFT INTO N12 PROCEED TURN RIGHT INTO R500 PASS FOCHVILLE TO PARYS TURN RIGHT INTO BREE STREET INTO R721 VREDEFORD R721 KROONSTAD TURN LEFT INTO N1 PASS VENTERSBURG PASS WINBURG PROCEED TO BLOEMFONTEIN TURN LEFT INTO N6 REDERSBURG TO SMITHFIELD THROUGH ROUXVILLE THROUGH ALIWAL NORTH THROUGH JAMES TOWN THROUGH

QUEENSTOWN DROP OFF PROCEED TO CATHCAT TO STURTERUHM AND TURN LEFT INTO R346 PROCEED TO KING WILLIAMS TOWN ENTER KING WILLIAMS TOWN MAIN TAXI RANK DROP OFF AND LOAD,

RETURN BACK THE SAME ROUTE.

7.1.1.7. CARLETONVILLE MAIN TAXI RANK (Origin), Umtata Main Rank (Destination) -GPWRDM(CALLDTA)0207(10000M30014B10124667)FROM WEDELA MAIN TAXI RANK LOAD,TURN LEFT INTO BLYVOOR ROAD TURN RIGHT INTO N12 HIGH WAY TO POTCHESTROOM TURN LEFT INTO R501 TO VILJOENSKROON TURN RIGHT INTO R59 AND PROCEED TO BOTHAVILLE,TURN RIGHT INTO R30 VIA BOTHAVILLE,ELANDSRIDGE,ODENDAAL,WELKOM,THENUISSEN,BRANDFORT INTO N1 HIGHWAY IN BLOEMFONTEIN TURN LEFT INTO CHURCH STREET, TURN RIGHT INTO N6, PASS REDDERSBURG, SMITHFIELD, ROUXVILLE DROP OFF, ALIWAL NORTH DROP OFF,JAMESTOWN,QUEENSTOWN, TURN LEFT INTO R61,PASS QAMATA,COFIMVABA DROP OFF AND LOAD, TSOMO DROP AND LOAD, NGQAMAKWE DROP AND LOAD INTO N2 HIGH WAY THROUGH BUTTERWORTH DROP AND LOAD, IDUTYWA DROP AND LOAD, QUNU TO UMTATA MAIN TAXI RANK

ALTERNATIVELY ALIWAL NORTH TURN LEFT INTO R58 PASS LADY GREY PASS AND DROP OFF AT BARKLEY EAST AND PROCEED TO ELLIOT DROP OFF TURN RIGHT INTO R56 TURN LEFT INTO CALA ROAD TURN LEFT INTO ENGCOBO DRO OFF TURN LEFT INTO R61 THROUGH ENGCOBO PROCEED TO UMTATA MAIN TAXI RANK DROP OFF AND LOAD, RETURN BACK THE SAME ROUTE.

7.1.1.8. CARLETONVILLE MAIN TAXI RANK (Origin), Matatiele Taxi Rank (Destination) -GPWRDM(CALLDTA)0202(10000M30012Z10124664)FROM CARLTONVILLE TAXI RANK LOAD,TURN RIGHT TO ANNAN ROAD AND PROCEED TO R500 PROCEED PASS FOCHVILLE, TURN LEFT TO SEBOKENG ROAD UNTIL T-JUNTION AND TURN RIGHT TO VANDEBIJL ROAD PROCEED TO FOUR WAY STOP AND TURN LEFT TO R54, PROCEED PASS VILIERS, TURN RIGHT TO N3, PROCEED PASS WADEN, HARRYSMITH, MOUNTROSE, ESCORT, MOOI RIVER TO HARWICK, TURN LEFT AT T- JUNTION ,TURN RIGHT TO R617, PASS BULWER, UNDERBURG,SWARTBERG TO KOKSTAD AND TURN RIGHT TO R56 PASS CERDAVIWME TO MATATIELE MAIN TAXI RANK OFF AND LOAD. RETURN THE SAME ROUTE TO CARLETONVILLE MAIN TAXI RANK.

- 7.1.1.9. CARLETONVILLE MAIN TAXI RANK (Origin), Butterworth AA (Mnquma Rural) (Destination) -GPWRDM(CALLDTA)0205(10000M3202OR10124665)FROM WEDELA MAIN TAXI RANK LOAD, THROUGH MPONENG MINE TURN LEFT INTO N12 PROCEED TURN RIGHT INTO R500 PASS FOCHVILLE TO PARYS TURN RIGHT INTO BREE STREET INTO R721 VREDEFORD R721 KROONSTAD TURN LEFT INTO N1 PASS VENTERSBURG PASS WINBURG PROCEED TO BLOEMFONTEIN TURN LEFT INTO N6 REDERSBURG TO SMITHFIELD THROUGH ROUXVILLE THROUGH ALIWAL NORTH THROUGH JAMES TOWN THROUGH QUEENSTOWN, TURN RIGHT TO COFIMVABA, PASS TSOMO, MQANDULI, TURN LEFT TO BUTTERWORTH MAIN TAXI RANK OFF LOAD AND LOAD. RETURN BACK SAME ROUTE REVERSED ROUTES THROUGH TOWNS AND CITIES AND ROUTE PER AGREEMENT.
- 7.1.1.1 CARLETONVILLE MAIN TAXI RANK (Origin), ELANDSRAND MINE TEMPORARY TAXI RANK (Destination) -GPWRDMCALLDTA0222(10000M1001IH00050844)FROM CARLTONVILLE MAIN TAXI RANK, LOAD TURN RIGHT INTO OSMIUM STREET, TURN LEFT INTO RADIUM STREET, TURN RIGHT INTO KAOLIN STREET, ENTER DOLLOMITE STREET, PROCEED UNTIL T-JUNX, TURN RIGHT INTO POSCHEFSTROOM ROAD, PROCEED UNTILL BLYFOR MINE, PROCEED UNTIL ELANDRAND MINE BOOM GATE, PROCEED AND ENTER THE ELANDSRAND MINE TAXI RANK, DROP OFF AND LOAD, AND RETURN BACK THE SAME ROUTE.
- 7.1.1.1 KHUTSONG MAIN TAXI RANK (Origin), ELANDSRAND GOLD MINE TAXI RANK (Destination) -GPWRDMCALLDTA0223(1001II1001HC00050845)AFROM KHUTSONG TAXI RANK, LOAD, PROCEED STRAIGHT TO FOURWAY AND TURN LEFT INTO WONDERFONTEIN ROAD. AT THE T-JUNCTION, TURN RIGHT TO R500 ROAD, PROCEED OVER THE HIGH-WAY, PROCEED STRAIGHT TO ADA STREET, STRAIGHT TO CARBON STREET. AT THE ROBOT, TURN RIGHT TO ONYX DRIVE AND TURN LEFT INTO REDIUM STREET, AT T-JUNCTION, TURN RIGHT TO KAOLIN STREET, AT THE FOURWAY STOP TURN INTO DOLOMITE. PROCEED STRAIGHT TO T-JUNCTION, TURN RIGHT INTO POTCH & J-BURG ROAD, PROCEED AND TURN LEFT INTO BLYVOOR ROAD, PROCEED TO ELANDSRAND ROAD AND TURN LEFT TO ELANDSRAND GOLD MINE, DROP OFF AND LOAD, AND RETURN BACK SAME ROUTE TO KHUTSONG TAXI RANK.
- 7.1.1.1 CARLETONVILLE MAIN TAXI RANK (Origin), WESTERN DEEP MINE SHAFT 2,3,9 MINES (Destination) -GPWRDMCALLDTA0203(10000M1001IG00050843)CARLETONVILLE MAIN TAXI RANK, LOAD, TURN LEFT INTO OSMIUM STREET, TURN RIGHT INTO ANNAN ROAD, PROCEED TO CALTON JONES, OFFLOAD AND LOAD, PROCEED 007, OFFLOAD AND LOAD,PROCEED TO R500 TO LESLEY WILLIAM, OFFLOAD AND PICK UP, TURN RIGHT INTO WESTERN DEPP LEVEL BOOM GATE, PROCEED TO MINE SHAFTS 2,3,9 TAXI RANK, DROP OFF AND LOAD, RETURN THE SAME USING ROUTE

1) AOGPGP0121679 2) EH TSHEHLA 6405075813084 6	 1568 NINETEENGIRLS STREET, SWANEVILLE, KRUDERSDORP, 1739 Lusaka United Taxi Association
4) not available New OL	5) 1 x 15 (Seating)
6)	Gazette Number: GPGWR279(NEW APPLICATIONS) (02 May 2017)
7.1.) Proposed List of Routes	
7.1.1.) Minibus taxi-type service	

7.1.1.1. SWANNEVILLE MAIN TAXI RANK (LUSAKA) (Origin), KAGISO MAIN TAXI RANK (SONOP GARAGE) (Destination) -GPWRDMLUTA1204(1001HF1001F900050511)FROM SWANNEVILLE(LUSAKA) MAIN TAXI RANK, LOAD, TURN RIGHT INTO SAN PIPER ROAD, PROCEED INTO KAGISO AVENUE, PROCEED AND PASS KAGISO EXTENSION 12, EXTENSION 14 AND EXTENSION 9, PROCEED INTO KAGISO AVENUE, PROCEED AND TURN AROUND AT NEW SHOP SUPERMARKET, PROCEED TO KAGISO AVENUE, TURN LEFT INTO KAGISO (SONOP GARAGE) MAIN TAXI RANK, DROP OFF AND LOAD. RETURN ROUTE AS FOLLOWS:

TURN RIGHT INTO KAGISO AVENUE, PROCEED TO EXTENSION 9,14,12; PROCEED TO SAN PIPER STREET, TURN LEFT INTO SWANNEVILLE (LUSAKA) MAIN TAXI RANK

ON RETURN TRIPS THEY PICK UP PASSENGERS FROM KAGISO MALL AND BEYOND.

- 7.1.1.2. SWANNEVILLE MAIN TAXI RANK (LUSAKA) (Origin), WESTGATE COMPLEX MAIN TAXI RANK (Destination) -GPWRDMLUTA1206(1001HF1001HH00050513)FROM SWANNEVILLE (LUSAKA) MAIN TAXI RANK, LOAD, TURN RIGHT INTO SAN PIPER ROAD, PROCEED INTO KAGISO AVENUE, PROCEED AND PASS KAGISO EXTENSION 12, TURN RIGHT INTO GEBA STREET, TURN RIGHT TO MAIN REEF ROAD, TURN LEFT INTO ADCOCK STREET, PROCEED TO CHAMDOR, TURN RIGHT INTO MAIN ROAD, PROCEED TO WITPOORTJIE, OFFLOAD; PROCEED INTO MAIN ROAD TO HORIZON STATION, OFFLOAD; PROCEED ON MAIN ROAD, PROCEED TO WILGESPRUIT DRIVE, DROP OFF, PROCEED TO BONNE-DOONE DRIVE, DROP OFF AND PROCEED INTO WESTGATE SHOPPING COMPLEX MAIN TAXI RANK, DROP OFF AND LOAD RETURN ROUTE: SAME ROUTE BACK TO SWANNEVILLE (LUSAKA) MAIN TAXI RANK
- 7.1.1.3. SWANNEVILLE MAIN TAXI RANK (LUSAKA) (Origin), CHAMDOR TEMPORARY ALLOCATED TAXI RANK (@ JACKOB STREET) (Destination) - GPWRDMLUTA1202(1001HF1001HG00050509)FROM SWANNEVILLE MAIN TAXI RANK, LOAD TURN RIGHT INTO SAN PIPER STREET, PROCEED TO KAGISO EXT 12, DROP OFF, TURN RIGHT INTO GEBA STREET, PROCEED TO KAGISO EXTENSION 6, DROP OFF, PROCEED TO KAGISO EAST PARK, DROP OFF, PROCEED TO KAGISO TSAKANI, DROP OFF, TURN LEFT INTO JACOB STREET, TURN RIGHT INTO CHAMDOR (TEMPORARY ALLOCATED TAXI RANK) AT JACOB STREET, DROP OFF AND LOAD.BACK THE SAME ROUTE TO SWANNEVILLE MAIN TAXI RANK
- 7.1.1.4. SWANNEVILLE MAIN TAXI RANK (LUSAKA) (Origin), KRUGERSDORP MAIN TAXI RANK (Pretoria Street) (Destination) - GPWRDMLUTA1201(1001HF1000CD00050510)FROM SWANNEVILLE(LUSAKA) MAIN TAXI RANK, LOAD, TURN RIGHT INTO SAN PIPER ROAD, PROCEED INTO KAGISO AVENUE, PROCEED AND PASS KAGISO EXT12, EXT14, AND EXT 9, TURN LEFT INTO OLD RANDFONTEIN ROAD, PASS KAGISO EXTENSION 6, TURN RIGHT INTO K13, PASS KAGISO EXTENSION 8, PROCEED TO PERDEKRAAL ROAD, TURN LEFT INTO COMMISSIONER STREET, DROP OFF AT BUS STOP OPPOSITE FIRE STATION IN KRUGERDORP, PROCEED INTO COMMISSIONER STREET, DROP OFF AT ACKERMANS STORE DROP OFF POINT, PROCEED INTO COMMISSIONER STREET, TURN RIGHT INTO FOUNTAIN STREET, DROP OFF AT DROP OFF POINT NEXT TO TRAFFIC DEPARTMENT, PROCEED INTO FOUNTAIN STREET, TURN RIGHT INTO PRETORIA STREET INTO KRUGERSDORP PRETORIA STREET MAIN TAXI RANK, DROP OFF; PROCEED INTO PRETORIA STREET, TURN LEFT INTO MARKET STREET, TURN LEFT INTO R28, TURN LEFT INTO KEYWEST SHOPPING MALL, DROP OFF.

RETURN TRIP TO THE KRUGERSDORP PRETORIA STREET MAIN TAXI RANK FROM KEY-WEST MALL TURN RIGHT INTO R28, TURN RIGHT INTO MARKET STREET, TURN RIGHT INTO PRETORIA STREET INTO KRUGERSDORP PRETORIA STREET MAIN TAXI RANK

RETURN TRIP TO SWANNEVILLE LUSAKA MAIN TAXI RANK: LOAD, TURN LEFT INTO PRETORIA STREET, PROCEED INTO FOUNTAIN STREET, TURN LEFT INTO COMMISSIONER STREET, TURN RIGHT INTO PERDEKRAAL STREET, PROCEED INTO K13, PASS KAGISO EXTENSION 8, TURN LEFT INTO OLD RANDFONTEIN ROAD, TURN RIGHT INTO KAGISO AVENUE, DROP OFF AT EXTENSION 9, 14, 12; PROCEED AND TURN LEFT INTO SAN PIPER STREET, TURN LEFT INTO SWANNEVILLE (LUSAKA) MAIN TAXI RANK.

7.1.1.5. SWANNEVILLE MAIN TAXI RANK (LUSAKA) (Origin), LUIPAARDSVLEI STATION MAIN TAXI RANK (Destination) -GPWRDMLUTA1205(1001HF1000CV00050486)FROM SWANNEVILLE (LUSAKA) MAIN TAXI RANK, LOAD, TURN RIGHT INTO SAN PIPER ROAD, PROCEED INTO KAGISO AVENUE, PROCEED AND PASS KAGISO EXTENSION 12, TURN RIGHT INTO GEBA STREET, PROCEED TO CHAMDOR AND TURN RIGHT INTO FRANSEN STREET, TURN RIGHT INTO MACLEAN STREET, TURN LEFT INTO ADCOCK ROAD, TURN LEFT INTO BARRAT ROAD,

TURN LEFT AGAIN INTO LUIPARRDSVLEI STATION MAIN TAXI RANK, DROP OFF AND LOAD.RETURN ROUTE: SAME ROUTE BACK TO SWANNEVILLE (LUSAKA) MAIN TAXI RANK

7.1.1.6. SWANNEVILLE MAIN TAXI RANK (LUSAKA) (Origin), LERATONG HOSPITAL MAIN TAXI RANK (Destination) -GPWRDMLUTA1203(1001HF1001FB00050487)FROM SWANNEVILLE (LUSAKA) MAIN TAXI RANK, LOAD, TURN RIGHT INTO SAN PIPER STREET, PROCEED TO KAGISO EXT 12, DROP OFF, TURN RIGHT INTO GEBA STREET, PROCEED AND TURN RIGHT INTO MAIN REEF ROAD, TURN LEFT INTO ADCOCK ROAD AND TURN LEFT INTO LERATONG HOSPITAL MAIN TAXI RANK, DROP OFF AND LOAD AND BACK THE SAME ROUTE TO SWANNEVILLE (LUSAKA) MAIN TAXI RANK. ON RETURN TRIP THE DROP POINTS ARE PICK UP POINTS.

1) AOGPGP012167 9	9 2) EH TSHEHLA 6405075813084	 1568 NINETEENGIRLS STREET, SWANEVILLE, KRUDERSDORP, 1739 Lusaka United Taxi Association 	n
4) not available	New OL	5) 1 x 15 (Seating)	
6)		Gazette Number: GPGWR279(NEW APPLICATIONS) (02 May 2017)	

7.1.) Proposed List of Routes

7.1.1.) Minibus taxi-type service

- 7.1.1.1. SWANNEVILLE MAIN TAXI RANK (LUSAKA) (Origin), LERATONG HOSPITAL MAIN TAXI RANK (Destination) -GPWRDMLUTA1203(1001HF1001FB00050487)FROM SWANNEVILLE (LUSAKA) MAIN TAXI RANK, LOAD, TURN RIGHT INTO SAN PIPER STREET, PROCEED TO KAGISO EXT 12, DROP OFF, TURN RIGHT INTO GEBA STREET, PROCEED AND TURN RIGHT INTO MAIN REEF ROAD, TURN LEFT INTO ADCOCK ROAD AND TURN LEFT INTO LERATONG HOSPITAL MAIN TAXI RANK, DROP OFF AND LOAD AND BACK THE SAME ROUTE TO SWANNEVILLE (LUSAKA) MAIN TAXI RANK. ON RETURN TRIP THE DROP POINTS ARE PICK UP POINTS.
- 7.1.1.2. SWANNEVILLE MAIN TAXI RANK (LUSAKA) (Origin), CHAMDOR TEMPORARY ALLOCATED TAXI RANK (@ JACKOB STREET) (Destination) - GPWRDMLUTA1202(1001HF1001HG00050509)FROM SWANNEVILLE MAIN TAXI RANK, LOAD TURN RIGHT INTO SAN PIPER STREET, PROCEED TO KAGISO EXT 12, DROP OFF, TURN RIGHT INTO GEBA STREET, PROCEED TO KAGISO EXTENSION 6, DROP OFF, PROCEED TO KAGISO EAST PARK, DROP OFF, PROCEED TO KAGISO TSAKANI, DROP OFF, TURN LEFT INTO JACOB STREET, TURN RIGHT INTO CHAMDOR (TEMPORARY ALLOCATED TAXI RANK) AT JACOB STREET, DROP OFF AND LOAD.BACK THE SAME ROUTE TO SWANNEVILLE MAIN TAXI RANK
- 7.1.1.3. SWANNEVILLE MAIN TAXI RANK (LUSAKA) (Origin), KRUGERSDORP MAIN TAXI RANK (Pretoria Street) (Destination) - GPWRDMLUTA1201(1001HF1000CD00050510)FROM SWANNEVILLE(LUSAKA) MAIN TAXI RANK, LOAD, TURN RIGHT INTO SAN PIPER ROAD, PROCEED INTO KAGISO AVENUE, PROCEED AND PASS KAGISO EXT12, EXT14, AND EXT 9, TURN LEFT INTO OLD RANDFONTEIN ROAD, PASS KAGISO EXTENSION 6, TURN RIGHT INTO K13, PASS KAGISO EXTENSION 8, PROCEED TO PERDEKRAAL ROAD, TURN LEFT INTO COMMISSIONER STREET, DROP OFF AT BUS STOP OPPOSITE FIRE STATION IN KRUGERDORP, PROCEED INTO COMMISSIONER STREET, DROP OFF AT ACKERMANS STORE DROP OFF POINT, PROCEED INTO COMMISSIONER STREET, TURN RIGHT INTO FOUNTAIN STREET, DROP OFF AT DROP OFF POINT NEXT TO TRAFFIC DEPARTMENT, PROCEED INTO FOUNTAIN STREET, TURN RIGHT INTO PRETORIA STREET INTO KRUGERSDORP PRETORIA STREET MAIN TAXI RANK, DROP OFF; PROCEED INTO PRETORIA STREET, TURN LEFT INTO MARKET STREET, TURN LEFT INTO R28, TURN LEFT INTO KEYWEST SHOPPING MALL, DROP OFF.

RETURN TRIP TO THE KRUGERSDORP PRETORIA STREET MAIN TAXI RANK FROM KEY-WEST MALL TURN RIGHT INTO R28, TURN RIGHT INTO MARKET STREET, TURN RIGHT INTO PRETORIA STREET INTO KRUGERSDORP PRETORIA STREET MAIN TAXI RANK

RETURN TRIP TO SWANNEVILLE LUSAKA MAIN TAXI RANK: LOAD, TURN LEFT INTO PRETORIA STREET, PROCEED INTO FOUNTAIN STREET, TURN LEFT INTO COMMISSIONER STREET, TURN RIGHT INTO PERDEKRAAL STREET, PROCEED INTO K13, PASS KAGISO EXTENSION 8, TURN LEFT INTO OLD RANDFONTEIN ROAD, TURN RIGHT INTO KAGISO AVENUE, DROP OFF AT EXTENSION 9, 14, 12; PROCEED AND TURN LEFT INTO SAN PIPER STREET, TURN LEFT INTO SWANNEVILLE (LUSAKA) MAIN TAXI RANK.

7.1.1.4. SWANNEVILLE MAIN TAXI RANK (LUSAKA) (Origin), KAGISO MAIN TAXI RANK (SONOP GARAGE) (Destination) -GPWRDMLUTA1204(1001HF1001F900050511)FROM SWANNEVILLE(LUSAKA) MAIN TAXI RANK, LOAD, TURN RIGHT INTO SAN PIPER ROAD, PROCEED INTO KAGISO AVENUE, PROCEED AND PASS KAGISO EXTENSION 12, EXTENSION 14 AND EXTENSION 9, PROCEED INTO KAGISO AVENUE, PROCEED AND TURN AROUND AT NEW SHOP SUPERMARKET, PROCEED TO KAGISO AVENUE, TURN LEFT INTO KAGISO (SONOP GARAGE) MAIN TAXI RANK, DROP OFF AND LOAD. RETURN ROUTE AS FOLLOWS:

TURN RIGHT INTO KAGISO AVENUE, PROCEED TO EXTENSION 9,14,12; PROCEED TO SAN PIPER STREET,

TURN LEFT INTO SWANNEVILLE (LUSAKA) MAIN TAXI RANK

ON RETURN TRIPS THEY PICK UP PASSENGERS FROM KAGISO MALL AND BEYOND.

- 7.1.1.5. SWANNEVILLE MAIN TAXI RANK (LUSAKA) (Origin), LUIPAARDSVLEI STATION MAIN TAXI RANK (Destination) -GPWRDMLUTA1205(1001HF1000CV00050486)FROM SWANNEVILLE (LUSAKA) MAIN TAXI RANK, LOAD, TURN RIGHT INTO SAN PIPER ROAD, PROCEED INTO KAGISO AVENUE, PROCEED AND PASS KAGISO EXTENSION 12, TURN RIGHT INTO GEBA STREET, PROCEED TO CHAMDOR AND TURN RIGHT INTO FRANSEN STREET, TURN RIGHT INTO MACLEAN STREET, TURN LEFT INTO ADCOCK ROAD, TURN LEFT INTO BARRAT ROAD, TURN LEFT AGAIN INTO LUIPARRDSVLEI STATION MAIN TAXI RANK, DROP OFF AND LOAD.RETURN ROUTE: SAME ROUTE BACK TO SWANNEVILLE (LUSAKA) MAIN TAXI RANK
- 7.1.1.6. SWANNEVILLE MAIN TAXI RANK (LUSAKA) (Origin), WESTGATE COMPLEX MAIN TAXI RANK (Destination) -GPWRDMLUTA1206(1001HF1001HH00050513)FROM SWANNEVILLE (LUSAKA) MAIN TAXI RANK, LOAD, TURN RIGHT INTO SAN PIPER ROAD, PROCEED INTO KAGISO AVENUE, PROCEED AND PASS KAGISO EXTENSION 12, TURN RIGHT INTO GEBA STREET, TURN RIGHT TO MAIN REEF ROAD, TURN LEFT INTO ADCOCK STREET, PROCEED TO CHAMDOR, TURN RIGHT INTO MAIN ROAD, PROCEED TO WITPOORTJIE, OFFLOAD; PROCEED INTO MAIN ROAD TO HORIZON STATION, OFFLOAD; PROCEED ON MAIN ROAD, PROCEED TO WILGESPRUIT DRIVE, DROP OFF, PROCEED TO BONNE-DOONE DRIVE, DROP OFF AND PROCEED INTO WESTGATE SHOPPING COMPLEX MAIN TAXI RANK, DROP OFF AND LOAD RETURN ROUTE: SAME ROUTE BACK TO SWANNEVILLE (LUSAKA) MAIN TAXI RANK

- 1) AOGPGP0121629 2) T LESESA 8009115751086 4
- 3) 3-42 AVENUE, BLYVOORUITSIG, CARLTONVILLE, 14 CARLETONVILLE LOCAL AND LONG DISTANCE TAXI ASSOCIATION

4) not availableNew OL6)

5) 1 x 15 (Seating) Gazette Number: GPGWR279(NEW APPLICATIONS) (02 May 2017)

7.1.) Proposed List of Routes

7.1.1.) Minibus taxi-type service

- 7.1.1.1. CARLETONVILLE MAIN TAXI RANK (Origin), WESTERN DEEP MINE SHAFT 2,3,9 MINES (Destination) -GPWRDMCALLDTA0203(10000M1001IG00050843)CARLETONVILLE MAIN TAXI RANK, LOAD, TURN LEFT INTO OSMIUM STREET, TURN RIGHT INTO ANNAN ROAD, PROCEED TO CALTON JONES, OFFLOAD AND LOAD, PROCEED 007, OFFLOAD AND LOAD,PROCEED TO R500 TO LESLEY WILLIAM, OFFLOAD AND PICK UP, TURN RIGHT INTO WESTERN DEPP LEVEL BOOM GATE, PROCEED TO MINE SHAFTS 2,3,9 TAXI RANK, DROP OFF AND LOAD, RETURN THE SAME USING ROUTE
- 7.1.1.2. CARLETONVILLE MAIN TAXI RANK (Origin), ELANDSRAND MINE TEMPORARY TAXI RANK (Destination) -GPWRDMCALLDTA0222(10000M1001IH00050844)FROM CARLTONVILLE MAIN TAXI RANK, LOAD TURN RIGHT INTO OSMIUM STREET, TURN LEFT INTO RADIUM STREET, TURN RIGHT INTO KAOLIN STREET, ENTER DOLLOMITE STREET, PROCEED UNTIL T-JUNX, TURN RIGHT INTO POSCHEFSTROOM ROAD, PROCEED UNTILL BLYFOR MINE, PROCEED UNTIL ELANDRAND MINE BOOM GATE, PROCEED AND ENTER THE ELANDSRAND MINE TAXI RANK, DROP OFF AND LOAD, AND RETURN BACK THE SAME ROUTE.
- 7.1.1.3. KHUTSONG MAIN TAXI RANK (Origin), ELANDSRAND GOLD MINE TAXI RANK (Destination) -GPWRDMCALLDTA0223(1001II1001HC00050845)AFROM KHUTSONG TAXI RANK, LOAD, PROCEED STRAIGHT TO FOURWAY AND TURN LEFT INTO WONDERFONTEIN ROAD. AT THE T-JUNCTION, TURN RIGHT TO R500 ROAD, PROCEED OVER THE HIGH-WAY, PROCEED STRAIGHT TO ADA STREET, STRAIGHT TO CARBON STREET. AT THE ROBOT, TURN RIGHT TO ONYX DRIVE AND TURN LEFT INTO REDIUM STREET, AT T-JUNCTION, TURN RIGHT TO KAOLIN STREET, AT THE FOURWAY STOP TURN INTO DOLOMITE. PROCEED STRAIGHT TO T-JUNCTION, TURN RIGHT INTO POTCH & J-BURG ROAD, PROCEED AND TURN LEFT INTO BLYVOOR ROAD, PROCEED TO ELANDSRAND ROAD AND TURN LEFT TO ELANDSRAND GOLD MINE, DROP OFF AND LOAD, AND RETURN BACK SAME ROUTE TO KHUTSONG TAXI RANK.
- 7.1.1.4. CARLETONVILLE MAIN TAXI RANK (Origin), Matatiele Taxi Rank (Destination) -GPWRDM(CALLDTA)0202(10000M30012Z10124664)FROM CARLTONVILLE TAXI RANK LOAD,TURN RIGHT TO ANNAN ROAD AND PROCEED TO R500 PROCEED PASS FOCHVILLE, TURN LEFT TO SEBOKENG ROAD UNTIL T-JUNTION AND TURN RIGHT TO VANDEBIJL ROAD PROCEED TO FOUR WAY STOP AND TURN LEFT TO R54, PROCEED PASS VILIERS, TURN RIGHT TO N3, PROCEED PASS WADEN, HARRYSMITH, MOUNTROSE, ESCORT, MOOI RIVER TO HARWICK, TURN LEFT AT T- JUNTION ,TURN RIGHT TO R617, PASS BULWER, UNDERBURG,SWARTBERG TO KOKSTAD AND TURN RIGHT TO R56 PASS CERDAVIWME TO MATATIELE MAIN TAXI RANK OFF AND LOAD. RETURN THE SAME ROUTE TO CARLETONVILLE MAIN TAXI RANK.
- 7.1.1.5. CARLETONVILLE MAIN TAXI RANK (Origin), Butterworth AA (Mnquma Rural) (Destination) -GPWRDM(CALLDTA)0205(10000M3202OR10124665)FROM WEDELA MAIN TAXI RANK LOAD, THROUGH MPONENG MINE TURN LEFT INTO N12 PROCEED TURN RIGHT INTO R500 PASS FOCHVILLE TO PARYS TURN RIGHT INTO BREE STREET INTO R721 VREDEFORD R721 KROONSTAD TURN LEFT INTO N1 PASS VENTERSBURG PASS WINBURG PROCEED TO BLOEMFONTEIN TURN LEFT INTO N6 REDERSBURG TO SMITHFIELD THROUGH ROUXVILLE THROUGH ALIWAL NORTH THROUGH JAMES TOWN THROUGH QUEENSTOWN, TURN RIGHT TO COFIMVABA, PASS TSOMO, MQANDULI, TURN LEFT TO BUTTERWORTH MAIN TAXI RANK OFF LOAD AND LOAD. RETURN BACK SAME ROUTE REVERSED ROUTES THROUGH TOWNS AND CITIES AND ROUTE PER AGREEMENT.
- 7.1.1.6. CARLETONVILLE MAIN TAXI RANK (Origin), King Williams Town NU (Amahlati Rural) (Destination) -GPWRDM(CALLDTA)0209(10000M3204KM10124666)FROM WEDELA MAIN TAXI RANK LOAD, THROUGH MPONENG MINE TURN LEFT INTO N12 PROCEED TURN RIGHT INTO R500 PASS FOCHVILLE TO PARYS TURN RIGHT INTO BREE STREET INTO R721 VREDEFORD R721 KROONSTAD TURN LEFT INTO N1 PASS VENTERSBURG PASS WINBURG PROCEED TO BLOEMFONTEIN TURN LEFT INTO N6 REDERSBURG TO SMITHFIELD THROUGH ROUXVILLE THROUGH ALIWAL NORTH THROUGH JAMES TOWN THROUGH QUEENSTOWN DROP OFF PROCEED TO CATHCAT TO STURTERUHM AND TURN LEFT INTO R346 PROCEED TO KING WILLIAMS TOWN ENTER KING WILLIAMS TOWN MAIN TAXI RANK DROP OFF AND LOAD,

RETURN BACK THE SAME ROUTE.

7.1.1.7. CARLETONVILLE MAIN TAXI RANK (Origin), Umtata Main Rank (Destination) -

GPWRDM(CALLDTA)0207(10000M30014B10124667)FROM WEDELA MAIN TAXI RANK LOAD, TURN LEFT INTO BLYVOOR ROAD TURN RIGHT INTO N12 HIGH WAY TO POTCHESTROOM TURN LEFT INTO R501 TO VILJOENSKROON TURN RIGHT INTO R59 AND PROCEED TO BOTHAVILLE, TURN RIGHT INTO R30 VIA BOTHAVILLE, ELANDSRIDGE, ODENDAAL, WELKOM, THENUISSEN, BRANDFORT INTO N1 HIGHWAY IN BLOEMFONTEIN TURN LEFT INTO CHURCH STREET, TURN RIGHT INTO N6, PASS REDDERSBURG, SMITHFIELD, ROUXVILLE DROP OFF, ALIWAL NORTH DROP OFF, JAMESTOWN, QUEENSTOWN, TURN LEFT INTO R61, PASS QAMATA, COFIMVABA DROP OFF AND LOAD, TSOMO DROP AND LOAD, NGQAMAKWE DROP AND LOAD INTO N2 HIGH WAY THROUGH BUTTERWORTH DROP AND LOAD, IDUTYWA DROP AND LOAD, QUNU TO UMTATA MAIN TAXI RANK

ALTERNATIVELY ALIWAL NORTH TURN LEFT INTO R58 PASS LADY GREY PASS AND DROP OFF AT BARKLEY EAST AND PROCEED TO ELLIOT DROP OFF TURN RIGHT INTO R56 TURN LEFT INTO CALA ROAD TURN LEFT INTO ENGCOBO DRO OFF TURN LEFT INTO R61 THROUGH ENGCOBO PROCEED TO UMTATA MAIN TAXI RANK DROP OFF AND LOAD,

RETURN BACK THE SAME ROUTE.

- 7.1.1.8. CARLETONVILLE MAIN TAXI RANK (Origin), Ventersdorp Main Rank (Destination) -GPWRDM(CALLDTA)0212(10000M60011M10124668)FROM CARLTONVILLE TAXI RANK LOAD, PROCEED STRAIGHT TO ONYX DRIVE, TURN LEFT TO ANNAN ROAD AND ENTER R501 TO POTCHEFSTROOM ROAD. TURN RIGHT AND CROSS THE RAILWAY LINE THROUGH WELVERDIEN TO R30 ROAD PROCEEDING TO KLERKSKRAAL. AT THE T-JUNCTION, TURN LEFT TO R47 TO VENTERSDORP AND TURN RIGHT TO DE LANGE STREET, PROCEED STRAIGHT INTO VENTERSDORP TAXI RANK OFF LOAD AND LOAD AND RETURN BACK THE SAME ROUTE
- 7.1.1.9. CARLETONVILLE MAIN TAXI RANK (Origin), Umzimkhulu Taxi Rank (Destination) -GPWRDM(CALLDTA)0225(10000M20012T10124674)FROM CARLETONVILLE MAIN TAXI RANK LOAD, TURN LEFT INTO BLYVOOR ROAD PROCEED TURN LEFT INTO N12 PROCEED INTO N3 PASS VILLIERS TURN LEFT PASS HARRISMITH PASS VAN REENEN PASS ESCORT PASS MOOI RIVER PASS HOWICK PROCEED TO PIETERMARITZBURG INTO R56 TO UMZIMKHULU DROP OFF AND LOAD. AND BACK WITH R56 PROCEED TO IXOPO ENTER R612 THROUGH NYBROOK ENTER R617 TO BULWER AND BACK THE SAME ROUTE.
- 7.1.1.1 CARLETONVILLE MAIN TAXI RANK (Origin), Mount Frere (Destination) -GPEMM(CALLDTA)0201(10000M3100O310124675)FROM CARLETONVILLE TAXI RANK LOAD, TURN RIGHT TO ANNAN ROAD AND PROCEED STRAIGHT INTO R500 PROCEED STRAIGHT AND PASS FOCHVILLE, TURN LEFT TO SEBOKENG ROAD UNTIL T-JUNTION, TURN RIGHT TO VANDEBIJL ROAD PROCEED TO FOUR WAY STOP AND TURN LEFT TO R54, PROCEED PASS VILIERS, TURN RIGHT TO N3, PROCEED PASS WADEN, HARRYSMITH, MOUNTROSE, ESCORT, MOOI RIVER TO HARWICK, TURN LEFT AT T-JUNTION , TURN RIGHT TO R617, PASS BULWER, UNDERBURG, SWARTBERG TO KOKSTAD, PROCEED STRAIGHT TO N2, PASS MOUNT AYLIEFF, NTABANKULU TO MOUNT FRERE TAXI RANK OFF LOAD AND LOAD. RETURN BACK THE SAME ROUTE TO CARLETONVILLE MAIN TAXI RANK.
- 7.1.1.1 CARLETONVILLE MAIN TAXI RANK (Origin), Lusikisiki Taxi Rank (Destination) -GPWRDM(CALLDTA)0206(10000M3001EN10124676)FROM CARLTONVILLE TAXI RANK LOAD, TURN RIGHT TO ANNAN ROAD AND PROCEED TO R500 PROCEED PASS FOCHVILLE, TURN LEFT TO SEBOKENG ROAD UNTIL T-JUNTION AND TURN RIGHT TO VANDEBIJL ROAD PROCEED TO FOUR WAY STOP AND TURN LEFT TO R54, PROCEED PASS VILIERS, TURN RIGHT TO N3, PROCEED PASS WADEN, HARRYSMITH, MOUNTROSE, ESCORT,MOOI RIVER TO HARWICK, TO PETERMARITZBURG, PROCEED TO SISULU STREET, TURN RIGHT TO R56 PASS RICHMOND, IXOPO, UMZIMKHULU, KORKSTAD PROCEED TO N2 AND TURN LEFT TO MAKUSHINI PROCEED INTO R61 TO BIZANA PASS FLAGSTAFF, PROCEED TO LUSIKISIKI OFF LOAD AND LOAD RANK. RETURN BACK THE SAME ROUTE.
- 7.1.1.1 CARLETONVILLE MAIN TAXI RANK (Origin), Maseru Bridge Taxi Rank(Ladybrand) (Destination) -GPWRDM(CALLDTA)0208(10000M7000VD10124784)FROM CARLETONVILLE MAIN TAXI RANK LOAD, TURN RIGHT INTO OXYN DRIVE, TURN RIGHT INTO ANNAN STREET, PROCEED AND JOIN R500, PROCEED STRAIGHT AND TURN LEFT INTO R50, PROCEED STRAIGHT AND TURN RIGHT INTO R553 PROCEED AND TURN LEFT INTO R57 TO HEILBRON, TURN LEFT INTO LANGMARK STREET, PROCEED STRAIGHT AND JOIN R57, TURN RIGHT INTO R707, PROCEED AND PASS LENDELY, ARLINGTON, PROCEED AND TURN RIGHT INTO N5, PASS THROUGH SENEKAL AND DROP OFF, PROCEED AND TURN LEFT INTO R707, PROCEED TO MAQUARD, PROCEED AND TURN LEFT INTO R708 TO CLOCOLAN, TURN RIGHT INTO R26, PROCEED TO LADYBRAND, TURN LEFT INTO N8 PROCEED STRAIGHT INTO MASERU BORDER POST TAXI RANK DROP OFF AND LOAD.

RETURN BACK SAME ROUTE TO CARLETONVILLE

MAIN TAXI RANK.

1) AOGPGP0121629 2) T LESESA 8009115751086 6 3) 3-42 AVENUE, BLYVOORUITSIG, CARLTONVILLE, 14 CARLETONVILLE LOCAL AND LONG DISTANCE TAXI ASSOCIATION

5) 1 x 15 (Seating) Gazette Number: GPGWR279(NEW APPLICATIONS) (02 May 2017)

No. 40855 667

6)

7.1.) Proposed List of Routes

7.1.1.) Minibus taxi-type service

7.1.1.1. CARLETONVILLE MAIN TAXI RANK (Origin), Maseru Bridge Taxi Rank(Ladybrand) (Destination) -GPWRDM(CALLDTA)0208(10000M7000VD10124784)FROM CARLETONVILLE MAIN TAXI RANK LOAD, TURN RIGHT INTO OXYN DRIVE, TURN RIGHT INTO ANNAN STREET, PROCEED AND JOIN R500, PROCEED STRAIGHT AND TURN LEFT INTO R50, PROCEED STRAIGHT AND TURN RIGHT INTO R553 PROCEED AND TURN LEFT INTO R57 TO HEILBRON, TURN LEFT INTO LANGMARK STREET, PROCEED STRAIGHT AND JOIN R57, TURN RIGHT INTO R707, PROCEED AND PASS LENDELY, ARLINGTON, PROCEED AND TURN RIGHT INTO N5, PASS THROUGH SENEKAL AND DROP OFF, PROCEED AND TURN LEFT INTO R707, PROCEED TO MAQUARD, PROCEED AND TURN LEFT INTO R708 TO CLOCOLAN, TURN RIGHT INTO R26, PROCEED TO LADYBRAND, TURN LEFT INTO N8 PROCEED STRAIGHT INTO MASERU BORDER POST TAXI RANK DROP OFF AND LOAD.

RETURN BACK SAME ROUTE TO CARLETONVILLE

MAIN TAXI RANK.

- 7.1.1.2. CARLETONVILLE MAIN TAXI RANK (Origin), Mount Frere (Destination) -GPEMM(CALLDTA)0201(10000M3100O310124675)FROM CARLETONVILLE TAXI RANK LOAD, TURN RIGHT TO ANNAN ROAD AND PROCEED STRAIGHT INTO R500 PROCEED STRAIGHT AND PASS FOCHVILLE, TURN LEFT TO SEBOKENG ROAD UNTIL T-JUNTION, TURN RIGHT TO VANDEBIJL ROAD PROCEED TO FOUR WAY STOP AND TURN LEFT TO R54, PROCEED PASS VILIERS, TURN RIGHT TO N3, PROCEED PASS WADEN, HARRYSMITH, MOUNTROSE, ESCORT, MOOI RIVER TO HARWICK, TURN LEFT AT T-JUNTION , TURN RIGHT TO R617, PASS BULWER, UNDERBURG, SWARTBERG TO KOKSTAD, PROCEED STRAIGHT TO N2, PASS MOUNT AYLIEFF, NTABANKULU TO MOUNT FRERE TAXI RANK OFF LOAD AND LOAD. RETURN BACK THE SAME ROUTE TO CARLETONVILLE MAIN TAXI RANK.
- 7.1.1.3. CARLETONVILLE MAIN TAXI RANK (Origin), Lusikisiki Taxi Rank (Destination) -GPWRDM(CALLDTA)0206(10000M3001EN10124676)FROM CARLTONVILLE TAXI RANK LOAD, TURN RIGHT TO ANNAN ROAD AND PROCEED TO R500 PROCEED PASS FOCHVILLE, TURN LEFT TO SEBOKENG ROAD UNTIL T-JUNTION AND TURN RIGHT TO VANDEBIJL ROAD PROCEED TO FOUR WAY STOP AND TURN LEFT TO R54, PROCEED PASS VILIERS, TURN RIGHT TO N3, PROCEED PASS WADEN, HARRYSMITH, MOUNTROSE, ESCORT, MOOI RIVER TO HARWICK, TO PETERMARITZBURG, PROCEED TO SISULU STREET, TURN RIGHT TO R56 PASS RICHMOND, IXOPO, UMZIMKHULU, KORKSTAD PROCEED TO N2 AND TURN LEFT TO MAKUSHINI PROCEED INTO R61 TO BIZANA PASS FLAGSTAFF, PROCEED TO LUSIKISIKI OFF LOAD AND LOAD RANK. RETURN BACK THE SAME ROUTE.
- 7.1.1.4. CARLETONVILLE MAIN TAXI RANK (Origin), Umzimkhulu Taxi Rank (Destination) -GPWRDM(CALLDTA)0225(10000M20012T10124674)FROM CARLETONVILLE MAIN TAXI RANK LOAD, TURN LEFT INTO BLYVOOR ROAD PROCEED TURN LEFT INTO N12 PROCEED INTO N3 PASS VILLIERS TURN LEFT PASS HARRISMITH PASS VAN REENEN PASS ESCORT PASS MOOI RIVER PASS HOWICK PROCEED TO PIETERMARITZBURG INTO R56 TO UMZIMKHULU DROP OFF AND LOAD. AND BACK WITH R56 PROCEED TO IXOPO ENTER R612 THROUGH NYBROOK ENTER R617 TO BULWER AND BACK THE SAME ROUTE.
- 7.1.1.5. CARLETONVILLE MAIN TAXI RANK (Origin), WESTERN DEEP MINE SHAFT 2,3,9 MINES (Destination) -GPWRDMCALLDTA0203(10000M1001IG00050843)CARLETONVILLE MAIN TAXI RANK, LOAD, TURN LEFT INTO OSMIUM STREET, TURN RIGHT INTO ANNAN ROAD, PROCEED TO CALTON JONES, OFFLOAD AND LOAD, PROCEED 007, OFFLOAD AND LOAD,PROCEED TO R500 TO LESLEY WILLIAM, OFFLOAD AND PICK UP, TURN RIGHT INTO WESTERN DEPP LEVEL BOOM GATE, PROCEED TO MINE SHAFTS 2,3,9 TAXI RANK, DROP OFF AND LOAD, RETURN THE SAME USING ROUTE
- 7.1.1.6. CARLETONVILLE MAIN TAXI RANK (Origin), ELANDSRAND MINE TEMPORARY TAXI RANK (Destination) -GPWRDMCALLDTA0222(10000M1001IH00050844)FROM CARLTONVILLE MAIN TAXI RANK, LOAD TURN RIGHT INTO OSMIUM STREET, TURN LEFT INTO RADIUM STREET, TURN RIGHT INTO KAOLIN STREET, ENTER DOLLOMITE STREET, PROCEED UNTIL T-JUNX, TURN RIGHT INTO POSCHEFSTROOM ROAD, PROCEED UNTILL BLYFOR MINE, PROCEED UNTIL ELANDRAND MINE BOOM GATE, PROCEED AND ENTER THE ELANDSRAND MINE TAXI RANK, DROP OFF AND LOAD, AND RETURN BACK THE SAME ROUTE.
- 7.1.1.7. KHUTSONG MAIN TAXI RANK (Origin), ELANDSRAND GOLD MINE TAXI RANK (Destination) -GPWRDMCALLDTA0223(1001II1001HC00050845)AFROM KHUTSONG TAXI RANK, LOAD, PROCEED STRAIGHT TO FOURWAY AND TURN LEFT INTO WONDERFONTEIN ROAD. AT THE T-JUNCTION, TURN RIGHT TO R500 ROAD, PROCEED OVER THE HIGH-WAY, PROCEED STRAIGHT TO ADA STREET, STRAIGHT TO CARBON STREET. AT THE ROBOT, TURN RIGHT TO ONYX DRIVE AND TURN LEFT INTO REDIUM STREET, AT T-JUNCTION, TURN RIGHT TO KAOLIN STREET, AT THE FOURWAY STOP TURN INTO DOLOMITE. PROCEED STRAIGHT TO T-JUNCTION, TURN RIGHT INTO POTCH & J-BURG ROAD, PROCEED AND TURN LEFT INTO

BLYVOOR ROAD, PROCEED TO ELANDSRAND ROAD AND TURN LEFT TO ELANDSRAND GOLD MINE, DROP OFF AND LOAD, AND RETURN BACK SAME ROUTE TO KHUTSONG TAXI RANK.

7.1.1.8. CARLETONVILLE MAIN TAXI RANK (Origin), Matatiele Taxi Rank (Destination) -GPWRDM(CALLDTA)0202(10000M30012Z10124664)FROM CARLTONVILLE TAXI RANK LOAD,TURN RIGHT TO ANNAN ROAD AND PROCEED TO R500 PROCEED PASS FOCHVILLE, TURN LEFT TO SEBOKENG ROAD UNTIL T-JUNTION AND TURN RIGHT TO VANDEBIJL ROAD PROCEED TO FOUR WAY STOP AND TURN LEFT TO R54, PROCEED PASS VILIERS, TURN RIGHT TO N3, PROCEED PASS WADEN, HARRYSMITH, MOUNTROSE, ESCORT, MOOI RIVER TO HARWICK, TURN LEFT AT T- JUNTION ,TURN RIGHT TO R617, PASS BULWER, UNDERBURG,SWARTBERG TO KOKSTAD AND TURN RIGHT TO R56 PASS CERDAVIWME TO MATATIELE MAIN TAXI RANK OFF AND LOAD. RETURN THE SAME ROUTE TO CARLETONVILLE MAIN TAXI RANK.

7.1.1.9. CARLETONVILLE MAIN TAXI RANK (Origin), Butterworth AA (Mnquma Rural) (Destination) -GPWRDM(CALLDTA)0205(10000M3202OR10124665)FROM WEDELA MAIN TAXI RANK LOAD, THROUGH MPONENG MINE TURN LEFT INTO N12 PROCEED TURN RIGHT INTO R500 PASS FOCHVILLE TO PARYS TURN RIGHT INTO BREE STREET INTO R721 VREDEFORD R721 KROONSTAD TURN LEFT INTO N1 PASS VENTERSBURG PASS WINBURG PROCEED TO BLOEMFONTEIN TURN LEFT INTO N6 REDERSBURG TO SMITHFIELD THROUGH ROUXVILLE THROUGH ALIWAL NORTH THROUGH JAMES TOWN THROUGH QUEENSTOWN, TURN RIGHT TO COFIMVABA, PASS TSOMO, MQANDULI, TURN LEFT TO BUTTERWORTH MAIN TAXI RANK OFF LOAD AND LOAD.

RETURN BACK SAME ROUTE REVERSED ROUTES THROUGH TOWNS AND CITIES AND ROUTE PER AGREEMENT.

7.1.1.1 CARLETONVILLE MAIN TAXI RANK (Origin), King Williams Town NU (Amahlati Rural) (Destination) -GPWRDM(CALLDTA)0209(10000M3204KM10124666)FROM WEDELA MAIN TAXI RANK LOAD, THROUGH MPONENG MINE TURN LEFT INTO N12 PROCEED TURN RIGHT INTO R500 PASS FOCHVILLE TO PARYS TURN RIGHT INTO BREE STREET INTO R721 VREDEFORD R721 KROONSTAD TURN LEFT INTO N1 PASS VENTERSBURG PASS WINBURG PROCEED TO BLOEMFONTEIN TURN LEFT INTO N6 REDERSBURG TO SMITHFIELD THROUGH ROUXVILLE THROUGH ALIWAL NORTH THROUGH JAMES TOWN THROUGH QUEENSTOWN DROP OFF PROCEED TO CATHCAT TO STURTERUHM AND TURN LEFT INTO R346 PROCEED TO KING WILLIAMS TOWN ENTER KING WILLIAMS TOWN MAIN TAXI RANK DROP OFF AND LOAD,

RETURN BACK THE SAME ROUTE.

7.1.1.1 CARLETONVILLE MAIN TAXI RANK (Origin), Umtata Main Rank (Destination) -GPWRDM(CALLDTA)0207(10000M30014B10124667)FROM WEDELA MAIN TAXI RANK LOAD, TURN LEFT INTO BLYVOOR ROAD TURN RIGHT INTO N12 HIGH WAY TO POTCHESTROOM TURN LEFT INTO R501 TO VILJOENSKROON TURN RIGHT INTO R59 AND PROCEED TO BOTHAVILLE, TURN RIGHT INTO R30 VIA BOTHAVILLE, ELANDSRIDGE, ODENDAAL, WELKOM, THENUISSEN, BRANDFORT INTO N1 HIGHWAY IN BLOEMFONTEIN TURN LEFT INTO CHURCH STREET, TURN RIGHT INTO N6, PASS REDDERSBURG, SMITHFIELD, ROUXVILLE DROP OFF, ALIWAL NORTH DROP OFF, JAMESTOWN, QUEENSTOWN, TURN LEFT INTO R61, PASS QAMATA, COFIMVABA DROP OFF AND LOAD, TSOMO DROP AND LOAD, NGQAMAKWE DROP AND LOAD INTO N2 HIGH WAY THROUGH BUTTERWORTH DROP AND LOAD, IDUTYWA DROP AND LOAD, QUNU TO UMTATA MAIN TAXI RANK

ALTERNATIVELY ALIWAL NORTH TURN LEFT INTO R58 PASS LADY GREY PASS AND DROP OFF AT BARKLEY EAST AND PROCEED TO ELLIOT DROP OFF TURN RIGHT INTO R56 TURN LEFT INTO CALA ROAD TURN LEFT INTO ENGCOBO DRO OFF TURN LEFT INTO R61 THROUGH ENGCOBO PROCEED TO UMTATA MAIN TAXI RANK DROP OFF AND LOAD, RETURN BACK THE SAME ROUTE.

7.1.1.1 CARLETONVILLE MAIN TAXI RANK (Origin), Ventersdorp Main Rank (Destination) -GPWRDM(CALLDTA)0212(10000M60011M10124668)FROM CARLTONVILLE TAXI RANK LOAD, PROCEED STRAIGHT TO ONYX DRIVE, TURN LEFT TO ANNAN ROAD AND ENTER R501 TO POTCHEFSTROOM ROAD. TURN RIGHT AND CROSS THE RAILWAY LINE THROUGH WELVERDIEN TO R30 ROAD PROCEEDING TO KLERKSKRAAL. AT THE T-JUNCTION, TURN LEFT TO R47 TO VENTERSDORP AND TURN RIGHT TO DE LANGE STREET, PROCEED STRAIGHT INTO VENTERSDORP TAXI RANK OFF LOAD AND LOAD AND RETURN BACK THE SAME ROUTE

1) AOGPGP012162 7	9 2) TB MOKALANYANE 7209011186087	WESTRAND, 24	REET, CARLETONVILLE, 499 CARLETONVILLE LOCAL AND CE TAXI ASSOCIATION
not available	New OL	5) 1 x 15 (Seating))
6)		Gazette Number:	GPGWR279(NEW APPLICATIONS) (02 May 2017)
			Λ

7.1.) Proposed List of Routes

7.1.1.) Minibus taxi-type service

- 7.1.1.1. CARLETONVILLE MAIN TAXI RANK (Origin), WESTERN DEEP MINE SHAFT 2,3,9 MINES (Destination) -GPWRDMCALLDTA0203(10000M1001IG00050843)CARLETONVILLE MAIN TAXI RANK, LOAD, TURN LEFT INTO OSMIUM STREET, TURN RIGHT INTO ANNAN ROAD, PROCEED TO CALTON JONES, OFFLOAD AND LOAD, PROCEED 007, OFFLOAD AND LOAD,PROCEED TO R500 TO LESLEY WILLIAM, OFFLOAD AND PICK UP, TURN RIGHT INTO WESTERN DEPP LEVEL BOOM GATE, PROCEED TO MINE SHAFTS 2,3,9 TAXI RANK, DROP OFF AND LOAD, RETURN THE SAME USING ROUTE
- 7.1.1.2. CARLETONVILLE MAIN TAXI RANK (Origin), ELANDSRAND MINE TEMPORARY TAXI RANK (Destination) -GPWRDMCALLDTA0222(10000M1001IH00050844)FROM CARLTONVILLE MAIN TAXI RANK, LOAD TURN RIGHT INTO OSMIUM STREET, TURN LEFT INTO RADIUM STREET, TURN RIGHT INTO KAOLIN STREET, ENTER DOLLOMITE STREET, PROCEED UNTIL T-JUNX, TURN RIGHT INTO POSCHEFSTROOM ROAD, PROCEED UNTILL BLYFOR MINE, PROCEED UNTIL ELANDRAND MINE BOOM GATE, PROCEED AND ENTER THE ELANDSRAND MINE TAXI RANK, DROP OFF AND LOAD, AND RETURN BACK THE SAME ROUTE.
- 7.1.1.3. KHUTSONG MAIN TAXI RANK (Origin), ELANDSRAND GOLD MINE TAXI RANK (Destination) -GPWRDMCALLDTA0223(1001II1001HC00050845)AFROM KHUTSONG TAXI RANK, LOAD, PROCEED STRAIGHT TO FOURWAY AND TURN LEFT INTO WONDERFONTEIN ROAD. AT THE T-JUNCTION, TURN RIGHT TO R500 ROAD, PROCEED OVER THE HIGH-WAY, PROCEED STRAIGHT TO ADA STREET, STRAIGHT TO CARBON STREET. AT THE ROBOT, TURN RIGHT TO ONYX DRIVE AND TURN LEFT INTO REDIUM STREET, AT T-JUNCTION, TURN RIGHT TO KAOLIN STREET, AT THE FOURWAY STOP TURN INTO DOLOMITE. PROCEED STRAIGHT TO T-JUNCTION, TURN RIGHT INTO POTCH & J-BURG ROAD, PROCEED AND TURN LEFT INTO BLYVOOR ROAD, PROCEED TO ELANDSRAND ROAD AND TURN LEFT TO ELANDSRAND GOLD MINE, DROP OFF AND LOAD, AND RETURN BACK SAME ROUTE TO KHUTSONG TAXI RANK.
- 7.1.1.4. CARLETONVILLE MAIN TAXI RANK (Origin), Matatiele Taxi Rank (Destination) -GPWRDM(CALLDTA)0202(10000M30012Z10124664)FROM CARLTONVILLE TAXI RANK LOAD, TURN RIGHT TO ANNAN ROAD AND PROCEED TO R500 PROCEED PASS FOCHVILLE, TURN LEFT TO SEBOKENG ROAD UNTIL T-JUNTION AND TURN RIGHT TO VANDEBIJL ROAD PROCEED TO FOUR WAY STOP AND TURN LEFT TO R54, PROCEED PASS VILIERS, TURN RIGHT TO N3, PROCEED PASS WADEN, HARRYSMITH, MOUNTROSE, ESCORT, MOOI RIVER TO HARWICK, TURN LEFT AT T- JUNTION ,TURN RIGHT TO R617, PASS BULWER, UNDERBURG,SWARTBERG TO KOKSTAD AND TURN RIGHT TO R56 PASS CERDAVIWME TO MATATIELE MAIN TAXI RANK OFF AND LOAD. RETURN THE SAME ROUTE TO CARLETONVILLE MAIN TAXI RANK.

7.1.1.5. CARLETONVILLE MAIN TAXI RANK (Origin), Umtata Main Rank (Destination) -GPWRDM(CALLDTA)0207(10000M30014B10124667)FROM WEDELA MAIN TAXI RANK LOAD, TURN LEFT INTO BLYVOOR ROAD TURN RIGHT INTO N12 HIGH WAY TO POTCHESTROOM TURN LEFT INTO R501 TO VILJOENSKROON TURN RIGHT INTO R59 AND PROCEED TO BOTHAVILLE, TURN RIGHT INTO R30 VIA BOTHAVILLE, ELANDSRIDGE, ODENDAAL, WELKOM, THENUISSEN, BRANDFORT INTO N1 HIGHWAY IN BLOEMFONTEIN TURN LEFT INTO CHURCH STREET, TURN RIGHT INTO N6, PASS REDDERSBURG, SMITHFIELD, ROUXVILLE DROP OFF, ALIWAL NORTH DROP OFF, JAMESTOWN, QUEENSTOWN, TURN LEFT INTO R61, PASS QAMATA, COFIMVABA DROP OFF AND LOAD, TSOMO DROP AND LOAD, NGQAMAKWE DROP AND LOAD INTO N2 HIGH WAY THROUGH BUTTERWORTH DROP AND LOAD, IDUTYWA DROP AND LOAD,

ALTERNATIVELY ALIWAL NORTH TURN LEFT INTO R58 PASS LADY GREY PASS AND DROP OFF AT BARKLEY EAST AND PROCEED TO ELLIOT DROP OFF TURN RIGHT INTO R56 TURN LEFT INTO CALA ROAD TURN LEFT INTO ENGCOBO DRO OFF TURN LEFT INTO R61 THROUGH ENGCOBO PROCEED TO UMTATA MAIN TAXI RANK DROP OFF AND LOAD, DETURN DROK THE CAME DOUTE

RETURN BACK THE SAME ROUTE.

QUNU TO UMTATA MAIN TAXI RANK

- 7.1.1.6. CARLETONVILLE MAIN TAXI RANK (Origin), Ventersdorp Main Rank (Destination) -GPWRDM(CALLDTA)0212(10000M60011M10124668)FROM CARLTONVILLE TAXI RANK LOAD, PROCEED STRAIGHT TO ONYX DRIVE, TURN LEFT TO ANNAN ROAD AND ENTER R501 TO POTCHEFSTROOM ROAD. TURN RIGHT AND CROSS THE RAILWAY LINE THROUGH WELVERDIEN TO R30 ROAD PROCEEDING TO KLERKSKRAAL. AT THE T-JUNCTION, TURN LEFT TO R47 TO VENTERSDORP AND TURN RIGHT TO DE LANGE STREET, PROCEED STRAIGHT INTO VENTERSDORP TAXI RANK OFF LOAD AND LOAD AND RETURN BACK THE SAME ROUTE
- 7.1.1.7. CARLETONVILLE MAIN TAXI RANK (Origin), Butterworth AA (Mnquma Rural) (Destination) -GPWRDM(CALLDTA)0205(10000M3202OR10124665)FROM WEDELA MAIN TAXI RANK LOAD, THROUGH MPONENG MINE TURN LEFT INTO N12 PROCEED TURN RIGHT INTO R500 PASS FOCHVILLE TO PARYS TURN RIGHT INTO BREE STREET INTO R721 VREDEFORD R721 KROONSTAD TURN LEFT INTO N1 PASS

VENTERSBURG PASS WINBURG PROCEED TO BLOEMFONTEIN TURN LEFT INTO N6 REDERSBURG TO SMITHFIELD THROUGH ROUXVILLE THROUGH ALIWAL NORTH THROUGH JAMES TOWN THROUGH QUEENSTOWN, TURN RIGHT TO COFIMVABA, PASS TSOMO, MQANDULI, TURN LEFT TO BUTTERWORTH MAIN TAXI RANK OFF LOAD AND LOAD.

RETURN BACK SAME ROUTE REVERSED ROUTES THROUGH TOWNS AND CITIES AND ROUTE PER AGREEMENT.

7.1.1.8. CARLETONVILLE MAIN TAXI RANK (Origin), King Williams Town NU (Amahlati Rural) (Destination) -GPWRDM(CALLDTA)0209(10000M3204KM10124666)FROM WEDELA MAIN TAXI RANK LOAD, THROUGH MPONENG MINE TURN LEFT INTO N12 PROCEED TURN RIGHT INTO R500 PASS FOCHVILLE TO PARYS TURN RIGHT INTO BREE STREET INTO R721 VREDEFORD R721 KROONSTAD TURN LEFT INTO N1 PASS VENTERSBURG PASS WINBURG PROCEED TO BLOEMFONTEIN TURN LEFT INTO N6 REDERSBURG TO SMITHFIELD THROUGH ROUXVILLE THROUGH ALIWAL NORTH THROUGH JAMES TOWN THROUGH QUEENSTOWN DROP OFF PROCEED TO CATHCAT TO STURTERUHM AND TURN LEFT INTO R346 PROCEED TO KING WILLIAMS TOWN ENTER KING WILLIAMS TOWN MAIN TAXI RANK DROP OFF AND LOAD,

RETURN BACK THE SAME ROUTE.

- 7.1.1.9. CARLETONVILLE MAIN TAXI RANK (Origin), Lusikisiki Taxi Rank (Destination) -GPWRDM(CALLDTA)0206(10000M3001EN10124676)FROM CARLTONVILLE TAXI RANK LOAD, TURN RIGHT TO ANNAN ROAD AND PROCEED TO R500 PROCEED PASS FOCHVILLE, TURN LEFT TO SEBOKENG ROAD UNTIL T-JUNTION AND TURN RIGHT TO VANDEBIJL ROAD PROCEED TO FOUR WAY STOP AND TURN LEFT TO R54, PROCEED PASS VILIERS, TURN RIGHT TO N3, PROCEED PASS WADEN, HARRYSMITH, MOUNTROSE, ESCORT,MOOI RIVER TO HARWICK, TO PETERMARITZBURG, PROCEED TO SISULU STREET, TURN RIGHT TO R56 PASS RICHMOND, IXOPO, UMZIMKHULU, KORKSTAD PROCEED TO N2 AND TURN LEFT TO MAKUSHINI PROCEED INTO R61 TO BIZANA PASS FLAGSTAFF, PROCEED TO LUSIKISIKI OFF LOAD AND LOAD RANK. RETURN BACK THE SAME ROUTE.
- 7.1.1.1 CARLETONVILLE MAIN TAXI RANK (Origin), Maseru Bridge Taxi Rank(Ladybrand) (Destination) -GPWRDM(CALLDTA)0208(10000M7000VD10124784)FROM CARLETONVILLE MAIN TAXI RANK LOAD, TURN RIGHT INTO OXYN DRIVE, TURN RIGHT INTO ANNAN STREET, PROCEED AND JOIN R500, PROCEED STRAIGHT AND TURN LEFT INTO R50, PROCEED STRAIGHT AND TURN RIGHT INTO R553 PROCEED AND TURN LEFT INTO R57 TO HEILBRON, TURN LEFT INTO LANGMARK STREET, PROCEED STRAIGHT AND JOIN R57, TURN RIGHT INTO R707, PROCEED AND PASS LENDELY,ARLINGTON, PROCEED AND TURN RIGHT INTO N5, PASS THROUGH SENEKAL AND DROP OFF, PROCEED AND TURN LEFT INTO R707, PROCEED TO MAQUARD, PROCEED AND TURN LEFT INTO R708 TO CLOCOLAN, TURN RIGHT INTO R26, PROCEED TO LADYBRAND, TURN LEFT INTO N8 PROCEED STRAIGHT INTO MASERU BORDER POST TAXI RANK DROP OFF AND LOAD.

RETURN BACK SAME ROUTE TO CARLETONVILLE

MAIN TAXI RANK.

- 7.1.1.1 CARLETONVILLE MAIN TAXI RANK (Origin), Umzimkhulu Taxi Rank (Destination) -GPWRDM(CALLDTA)0225(10000M20012T10124674)FROM CARLETONVILLE MAIN TAXI RANK LOAD, TURN LEFT INTO BLYVOOR ROAD PROCEED TURN LEFT INTO N12 PROCEED INTO N3 PASS VILLIERS TURN LEFT PASS HARRISMITH PASS VAN REENEN PASS ESCORT PASS MOOI RIVER PASS HOWICK PROCEED TO PIETERMARITZBURG INTO R56 TO UMZIMKHULU DROP OFF AND LOAD. AND BACK WITH R56 PROCEED TO IXOPO ENTER R612 THROUGH NYBROOK ENTER R617 TO BULWER AND BACK THE SAME ROUTE.
- 7.1.1.1 CARLETONVILLE MAIN TAXI RANK (Origin), Mount Frere (Destination) -GPEMM(CALLDTA)0201(10000M31000310124675)FROM CARLETONVILLE TAXI RANK LOAD, TURN RIGHT TO ANNAN ROAD AND PROCEED STRAIGHT INTO R500 PROCEED STRAIGHT AND PASS FOCHVILLE, TURN LEFT TO SEBOKENG ROAD UNTIL T-JUNTION, TURN RIGHT TO VANDEBIJL ROAD PROCEED TO FOUR WAY STOP AND TURN LEFT TO R54, PROCEED PASS VILIERS, TURN RIGHT TO N3, PROCEED PASS WADEN, HARRYSMITH, MOUNTROSE, ESCORT, MOOI RIVER TO HARWICK, TURN LEFT AT T-JUNTION , TURN RIGHT TO R617, PASS BULWER, UNDERBURG, SWARTBERG TO KOKSTAD, PROCEED STRAIGHT TO N2, PASS MOUNT AYLIEFF, NTABANKULU TO MOUNT FRERE TAXI RANK OFF LOAD AND LOAD. RETURN BACK THE SAME ROUTE TO CARLETONVILLE MAIN TAXI RANK.

1) AOGPGP0121629 2) TB MOKALANYANE 7209011186087 8	3) 6 SHELTON STREET, CARLETONVILLE, WESTRAND, 2499 CARLETONVILLE LOCAL AND LONG DISTANCE TAXI ASSOCIATION
4) not available New OL	5) 1 x 15 (Seating)
6)	Gazette Number: GPGWR279(NEW APPLICATIONS) (02 May 2017)
7.4.) Deserves all list of Devites	

7.1.) Proposed List of Routes

7.1.1.) Minibus taxi-type service

7.1.1.1. CARLETONVILLE MAIN TAXI RANK (Origin), Maseru Bridge Taxi Rank(Ladybrand) (Destination) -GPWRDM(CALLDTA)0208(10000M7000VD10124784)FROM CARLETONVILLE MAIN TAXI RANK LOAD, TURN RIGHT INTO OXYN DRIVE, TURN RIGHT INTO ANNAN STREET, PROCEED AND JOIN R500, PROCEED STRAIGHT AND TURN LEFT INTO R50, PROCEED STRAIGHT AND TURN RIGHT INTO R553 PROCEED AND TURN LEFT INTO R57 TO HEILBRON, TURN LEFT INTO LANGMARK STREET, PROCEED STRAIGHT AND JOIN R57, TURN RIGHT INTO R707, PROCEED AND PASS LENDELY,ARLINGTON, PROCEED AND TURN RIGHT INTO N5, PASS THROUGH SENEKAL AND DROP OFF, PROCEED AND TURN LEFT INTO R707, PROCEED TO MAQUARD, PROCEED AND TURN LEFT INTO R708 TO CLOCOLAN, TURN RIGHT INTO R26, PROCEED TO LADYBRAND, TURN LEFT INTO N8 PROCEED STRAIGHT INTO MASERU BORDER POST TAXI RANK DROP OFF AND LOAD.

RETURN BACK SAME ROUTE TO CARLETONVILLE

MAIN TAXI RANK.

- 7.1.1.2. CARLETONVILLE MAIN TAXI RANK (Origin), Ventersdorp Main Rank (Destination) -GPWRDM(CALLDTA)0212(10000M60011M10124668)FROM CARLTONVILLE TAXI RANK LOAD, PROCEED STRAIGHT TO ONYX DRIVE, TURN LEFT TO ANNAN ROAD AND ENTER R501 TO POTCHEFSTROOM ROAD. TURN RIGHT AND CROSS THE RAILWAY LINE THROUGH WELVERDIEN TO R30 ROAD PROCEEDING TO KLERKSKRAAL. AT THE T-JUNCTION, TURN LEFT TO R47 TO VENTERSDORP AND TURN RIGHT TO DE LANGE STREET, PROCEED STRAIGHT INTO VENTERSDORP TAXI RANK OFF LOAD AND LOAD AND RETURN BACK THE SAME ROUTE
- 7.1.1.3. CARLETONVILLE MAIN TAXI RANK (Origin), Umzimkhulu Taxi Rank (Destination) -GPWRDM(CALLDTA)0225(10000M20012T10124674)FROM CARLETONVILLE MAIN TAXI RANK LOAD, TURN LEFT INTO BLYVOOR ROAD PROCEED TURN LEFT INTO N12 PROCEED INTO N3 PASS VILLIERS TURN LEFT PASS HARRISMITH PASS VAN REENEN PASS ESCORT PASS MOOI RIVER PASS HOWICK PROCEED TO PIETERMARITZBURG INTO R56 TO UMZIMKHULU DROP OFF AND LOAD. AND BACK WITH R56 PROCEED TO IXOPO ENTER R612 THROUGH NYBROOK ENTER R617 TO BULWER AND BACK THE SAME ROUTE.
- 7.1.1.4. CARLETONVILLE MAIN TAXI RANK (Origin), Mount Frere (Destination) -GPEMM(CALLDTA)0201(10000M3100O310124675)FROM CARLETONVILLE TAXI RANK LOAD, TURN RIGHT TO ANNAN ROAD AND PROCEED STRAIGHT INTO R500 PROCEED STRAIGHT AND PASS FOCHVILLE, TURN LEFT TO SEBOKENG ROAD UNTIL T-JUNTION, TURN RIGHT TO VANDEBIJL ROAD PROCEED TO FOUR WAY STOP AND TURN LEFT TO R54, PROCEED PASS VILIERS, TURN RIGHT TO N3, PROCEED PASS WADEN, HARRYSMITH, MOUNTROSE, ESCORT, MOOI RIVER TO HARWICK, TURN LEFT AT T-JUNTION , TURN RIGHT TO R617, PASS BULWER, UNDERBURG, SWARTBERG TO KOKSTAD, PROCEED STRAIGHT TO N2, PASS MOUNT AYLIEFF, NTABANKULU TO MOUNT FRERE TAXI RANK OFF LOAD AND LOAD. RETURN BACK THE SAME ROUTE TO CARLETONVILLE MAIN TAXI RANK.
- 7.1.1.5. CARLETONVILLE MAIN TAXI RANK (Origin), Lusikisiki Taxi Rank (Destination) -GPWRDM(CALLDTA)0206(10000M3001EN10124676)FROM CARLTONVILLE TAXI RANK LOAD, TURN RIGHT TO ANNAN ROAD AND PROCEED TO R500 PROCEED PASS FOCHVILLE, TURN LEFT TO SEBOKENG ROAD UNTIL T-JUNTION AND TURN RIGHT TO VANDEBIJL ROAD PROCEED TO FOUR WAY STOP AND TURN LEFT TO R54, PROCEED PASS VILIERS, TURN RIGHT TO N3, PROCEED PASS WADEN, HARRYSMITH, MOUNTROSE, ESCORT,MOOI RIVER TO HARWICK, TO PETERMARITZBURG, PROCEED TO SISULU STREET, TURN RIGHT TO R56 PASS RICHMOND, IXOPO, UMZIMKHULU, KORKSTAD PROCEED TO N2 AND TURN LEFT TO MAKUSHINI PROCEED INTO R61 TO BIZANA PASS FLAGSTAFF, PROCEED TO LUSIKISIKI OFF LOAD AND LOAD RANK. RETURN BACK THE SAME ROUTE.
- 7.1.1.6. CARLETONVILLE MAIN TAXI RANK (Origin), King Williams Town NU (Amahlati Rural) (Destination) -GPWRDM(CALLDTA)0209(10000M3204KM10124666)FROM WEDELA MAIN TAXI RANK LOAD, THROUGH MPONENG MINE TURN LEFT INTO N12 PROCEED TURN RIGHT INTO R500 PASS FOCHVILLE TO PARYS TURN RIGHT INTO BREE STREET INTO R721 VREDEFORD R721 KROONSTAD TURN LEFT INTO N1 PASS VENTERSBURG PASS WINBURG PROCEED TO BLOEMFONTEIN TURN LEFT INTO N6 REDERSBURG TO SMITHFIELD THROUGH ROUXVILLE THROUGH ALIWAL NORTH THROUGH JAMES TOWN THROUGH QUEENSTOWN DROP OFF PROCEED TO CATHCAT TO STURTERUHM AND TURN LEFT INTO R346 PROCEED TO KING WILLIAMS TOWN ENTER KING WILLIAMS TOWN MAIN TAXI RANK DROP OFF AND LOAD,

RETURN BACK THE SAME ROUTE.

7.1.1.7. CARLETONVILLE MAIN TAXI RANK (Origin), Umtata Main Rank (Destination) -

GPWRDM(CALLDTA)0207(10000M30014B10124667)FROM WEDELA MAIN TAXI RANK LOAD, TURN LEFT INTO BLYVOOR ROAD TURN RIGHT INTO N12 HIGH WAY TO POTCHESTROOM TURN LEFT INTO R501 TO VILJOENSKROON TURN RIGHT INTO R59 AND PROCEED TO BOTHAVILLE, TURN RIGHT INTO R30 VIA BOTHAVILLE, ELANDSRIDGE, ODENDAAL, WELKOM, THENUISSEN, BRANDFORT INTO N1 HIGHWAY IN BLOEMFONTEIN TURN LEFT INTO CHURCH STREET, TURN RIGHT INTO N6, PASS REDDERSBURG, SMITHFIELD, ROUXVILLE DROP OFF, ALIWAL NORTH DROP OFF, JAMESTOWN, QUEENSTOWN, TURN LEFT INTO R61, PASS QAMATA, COFIMVABA DROP OFF AND LOAD, TSOMO DROP AND LOAD, NGQAMAKWE DROP AND LOAD INTO N2 HIGH WAY THROUGH BUTTERWORTH DROP AND LOAD, IDUTYWA DROP AND LOAD, QUNU TO UMTATA MAIN TAXI RANK

ALTERNATIVELY ALIWAL NORTH TURN LEFT INTO R58 PASS LADY GREY PASS AND DROP OFF AT BARKLEY EAST AND PROCEED TO ELLIOT DROP OFF TURN RIGHT INTO R56 TURN LEFT INTO CALA ROAD TURN LEFT INTO ENGCOBO DRO OFF TURN LEFT INTO R61 THROUGH ENGCOBO PROCEED TO UMTATA MAIN TAXI RANK DROP OFF AND LOAD,

RETURN BACK THE SAME ROUTE.

- 7.1.1.8. CARLETONVILLE MAIN TAXI RANK (Origin), Matatiele Taxi Rank (Destination) -GPWRDM(CALLDTA)0202(10000M30012Z10124664)FROM CARLTONVILLE TAXI RANK LOAD, TURN RIGHT TO ANNAN ROAD AND PROCEED TO R500 PROCEED PASS FOCHVILLE, TURN LEFT TO SEBOKENG ROAD UNTIL T-JUNTION AND TURN RIGHT TO VANDEBIJL ROAD PROCEED TO FOUR WAY STOP AND TURN LEFT TO R54, PROCEED PASS VILIERS, TURN RIGHT TO NAND ROCEED TO FOUR WAY STOP AND TURN LEFT TO R54, PROCEED PASS VILIERS, TURN RIGHT TO N3, PROCEED PASS WADEN, HARRYSMITH, MOUNTROSE, ESCORT, MOOI RIVER TO HARWICK, TURN LEFT AT T- JUNTION ,TURN RIGHT TO R617, PASS BULWER, UNDERBURG,SWARTBERG TO KOKSTAD AND TURN RIGHT TO R56 PASS CERDAVIWME TO MATATIELE MAIN TAXI RANK OFF AND LOAD. RETURN THE SAME ROUTE TO CARLETONVILLE MAIN TAXI RANK.
- 7.1.1.9. CARLETONVILLE MAIN TAXI RANK (Origin), Butterworth AA (Mnquma Rural) (Destination) -GPWRDM(CALLDTA)0205(10000M3202OR10124665)FROM WEDELA MAIN TAXI RANK LOAD, THROUGH MPONENG MINE TURN LEFT INTO N12 PROCEED TURN RIGHT INTO R500 PASS FOCHVILLE TO PARYS TURN RIGHT INTO BREE STREET INTO R721 VREDEFORD R721 KROONSTAD TURN LEFT INTO N1 PASS VENTERSBURG PASS WINBURG PROCEED TO BLOEMFONTEIN TURN LEFT INTO N6 REDERSBURG TO SMITHFIELD THROUGH ROUXVILLE THROUGH ALIWAL NORTH THROUGH JAMES TOWN THROUGH QUEENSTOWN, TURN RIGHT TO COFIMVABA, PASS TSOMO, MQANDULI, TURN LEFT TO BUTTERWORTH MAIN TAXI RANK OFF LOAD AND LOAD. RETURN BACK SAME ROUTE REVERSED ROUTES THROUGH TOWNS AND CITIES AND ROUTE PER AGREEMENT.
- 7.1.1.1 CARLETONVILLE MAIN TAXI RANK (Origin), WESTERN DEEP MINE SHAFT 2,3,9 MINES (Destination) -GPWRDMCALLDTA0203(10000M1001IG00050843)CARLETONVILLE MAIN TAXI RANK, LOAD, TURN LEFT INTO OSMIUM STREET, TURN RIGHT INTO ANNAN ROAD, PROCEED TO CALTON JONES, OFFLOAD AND LOAD, PROCEED 007, OFFLOAD AND LOAD,PROCEED TO R500 TO LESLEY WILLIAM, OFFLOAD AND PICK UP, TURN RIGHT INTO WESTERN DEPP LEVEL BOOM GATE, PROCEED TO MINE SHAFTS 2,3,9 TAXI RANK, DROP OFF AND LOAD, RETURN THE SAME USING ROUTE
- 7.1.1.1 CARLETONVILLE MAIN TAXI RANK (Origin), ELANDSRAND MINE TEMPORARY TAXI RANK (Destination) -GPWRDMCALLDTA0222(10000M1001IH00050844)FROM CARLTONVILLE MAIN TAXI RANK, LOAD TURN RIGHT INTO OSMIUM STREET, TURN LEFT INTO RADIUM STREET, TURN RIGHT INTO KAOLIN STREET, ENTER DOLLOMITE STREET, PROCEED UNTIL T-JUNX, TURN RIGHT INTO POSCHEFSTROOM ROAD, PROCEED UNTILL BLYFOR MINE, PROCEED UNTIL ELANDRAND MINE BOOM GATE, PROCEED AND ENTER THE ELANDSRAND MINE TAXI RANK, DROP OFF AND LOAD, AND RETURN BACK THE SAME ROUTE.
- 7.1.1.1 KHUTSONG MAIN TAXI RANK (Origin), ELANDSRAND GOLD MINE TAXI RANK (Destination) -GPWRDMCALLDTA0223(1001II1001HC00050845)AFROM KHUTSONG TAXI RANK, LOAD, PROCEED STRAIGHT TO FOURWAY AND TURN LEFT INTO WONDERFONTEIN ROAD. AT THE T-JUNCTION, TURN RIGHT TO R500 ROAD, PROCEED OVER THE HIGH-WAY, PROCEED STRAIGHT TO ADA STREET, STRAIGHT TO CARBON STREET. AT THE ROBOT, TURN RIGHT TO ONYX DRIVE AND TURN LEFT INTO REDIUM STREET, AT T-JUNCTION, TURN RIGHT TO KAOLIN STREET, AT THE FOURWAY STOP TURN INTO DOLOMITE. PROCEED STRAIGHT TO T-JUNCTION, TURN RIGHT INTO POTCH & J-BURG ROAD, PROCEED AND TURN LEFT INTO BLYVOOR ROAD, PROCEED TO ELANDSRAND ROAD AND TURN LEFT TO ELANDSRAND GOLD MINE, DROP OFF AND LOAD, AND RETURN BACK SAME ROUTE TO KHUTSONG TAXI RANK.

 AOGPGP0121699 2) NJ NTOYI 5608140293080
 P O BOX 1739, CARLTONVILLE, CARLTONVILLE, 2500 CARLETONVILLE LOCAL AND LONG DISTANCE TAXI ASSOCIATION
 not available New OL
 1 x 15 (Seating)
 Gazette Number: GPGWR279(NEW APPLICATIONS) (02 May 2017)

7.1.) Proposed List of Routes

7.1.1.) Minibus taxi-type service

7.1.1.1. CARLETONVILLE MAIN TAXI RANK (Origin), WESTERN DEEP MINE SHAFT 2,3,9 MINES (Destination) -GPWRDMCALLDTA0203(10000M1001IG00050843)CARLETONVILLE MAIN TAXI RANK, LOAD, TURN LEFT INTO

OSMIUM STREET, TURN RIGHT INTO ANNAN ROAD, PROCEED TO CALTON JONES, OFFLOAD AND LOAD, PROCEED 007, OFFLOAD AND LOAD, PROCEED TO R500 TO LESLEY WILLIAM, OFFLOAD AND PICK UP, TURN RIGHT INTO WESTERN DEPP LEVEL BOOM GATE, PROCEED TO MINE SHAFTS 2,3,9 TAXI RANK, DROP OFF AND LOAD, RETURN THE SAME USING ROUTE

- 7.1.1.2. CARLETONVILLE MAIN TAXI RANK (Origin), ELANDSRAND MINE TEMPORARY TAXI RANK (Destination) -GPWRDMCALLDTA0222(10000M1001IH00050844)FROM CARLTONVILLE MAIN TAXI RANK, LOAD TURN RIGHT INTO OSMIUM STREET, TURN LEFT INTO RADIUM STREET, TURN RIGHT INTO KAOLIN STREET, ENTER DOLLOMITE STREET, PROCEED UNTIL T-JUNX, TURN RIGHT INTO POSCHEFSTROOM ROAD, PROCEED UNTILL BLYFOR MINE, PROCEED UNTIL ELANDRAND MINE BOOM GATE, PROCEED AND ENTER THE ELANDSRAND MINE TAXI RANK, DROP OFF AND LOAD, AND RETURN BACK THE SAME ROUTE.
- 7.1.1.3. KHUTSONG MAIN TAXI RANK (Origin), ELANDSRAND GOLD MINE TAXI RANK (Destination) -GPWRDMCALLDTA0223(1001II1001HC00050845)AFROM KHUTSONG TAXI RANK, LOAD, PROCEED STRAIGHT TO FOURWAY AND TURN LEFT INTO WONDERFONTEIN ROAD. AT THE T-JUNCTION, TURN RIGHT TO R500 ROAD, PROCEED OVER THE HIGH-WAY, PROCEED STRAIGHT TO ADA STREET, STRAIGHT TO CARBON STREET. AT THE ROBOT, TURN RIGHT TO ONYX DRIVE AND TURN LEFT INTO REDIUM STREET, AT T-JUNCTION, TURN RIGHT TO KAOLIN STREET, AT THE FOURWAY STOP TURN INTO DOLOMITE. PROCEED STRAIGHT TO T-JUNCTION, TURN RIGHT INTO POTCH & J-BURG ROAD, PROCEED AND TURN LEFT INTO BLYVOOR ROAD, PROCEED TO ELANDSRAND ROAD AND TURN LEFT TO ELANDSRAND GOLD MINE, DROP OFF AND LOAD, AND RETURN BACK SAME ROUTE TO KHUTSONG TAXI RANK.
- 7.1.1.4. CARLETONVILLE MAIN TAXI RANK (Origin), Matatiele Taxi Rank (Destination) -GPWRDM(CALLDTA)0202(10000M30012Z10124664)FROM CARLTONVILLE TAXI RANK LOAD, TURN RIGHT TO ANNAN ROAD AND PROCEED TO R500 PROCEED PASS FOCHVILLE, TURN LEFT TO SEBOKENG ROAD UNTIL T-JUNTION AND TURN RIGHT TO VANDEBIJL ROAD PROCEED TO FOUR WAY STOP AND TURN LEFT TO R54, PROCEED PASS VILIERS, TURN RIGHT TO N3, PROCEED PASS WADEN, HARRYSMITH, MOUNTROSE, ESCORT, MOOI RIVER TO HARWICK, TURN LEFT AT T- JUNTION ,TURN RIGHT TO R617, PASS BULWER, UNDERBURG,SWARTBERG TO KOKSTAD AND TURN RIGHT TO R56 PASS CERDAVIWME TO MATATIELE MAIN TAXI RANK OFF AND LOAD.
 - RETURN THE SAME ROUTE TO CARLETONVILLE MAIN TAXI RANK.
- 7.1.1.5. CARLETONVILLE MAIN TAXI RANK (Origin), Butterworth AA (Mnquma Rural) (Destination) -GPWRDM(CALLDTA)0205(10000M3202OR10124665)FROM WEDELA MAIN TAXI RANK LOAD, THROUGH MPONENG MINE TURN LEFT INTO N12 PROCEED TURN RIGHT INTO R500 PASS FOCHVILLE TO PARYS TURN RIGHT INTO BREE STREET INTO R721 VREDEFORD R721 KROONSTAD TURN LEFT INTO N1 PASS VENTERSBURG PASS WINBURG PROCEED TO BLOEMFONTEIN TURN LEFT INTO N6 REDERSBURG TO SMITHFIELD THROUGH ROUXVILLE THROUGH ALIWAL NORTH THROUGH JAMES TOWN THROUGH QUEENSTOWN, TURN RIGHT TO COFIMVABA, PASS TSOMO, MQANDULI, TURN LEFT TO BUTTERWORTH MAIN TAXI RANK OFF LOAD AND LOAD. RETURN BACK SAME ROUTE REVERSED ROUTES THROUGH TOWNS AND CITIES AND ROUTE PER AGREEMENT.
- 7.1.1.6. CARLETONVILLE MAIN TAXI RANK (Origin), King Williams Town NU (Amahlati Rural) (Destination) -GPWRDM(CALLDTA)0209(10000M3204KM10124666)FROM WEDELA MAIN TAXI RANK LOAD, THROUGH MPONENG MINE TURN LEFT INTO N12 PROCEED TURN RIGHT INTO R500 PASS FOCHVILLE TO PARYS TURN RIGHT INTO BREE STREET INTO R721 VREDEFORD R721 KROONSTAD TURN LEFT INTO N1 PASS VENTERSBURG PASS WINBURG PROCEED TO BLOEMFONTEIN TURN LEFT INTO N6 REDERSBURG TO SMITHFIELD THROUGH ROUXVILLE THROUGH ALIWAL NORTH THROUGH JAMES TOWN THROUGH QUEENSTOWN DROP OFF PROCEED TO CATHCAT TO STURTERUHM AND TURN LEFT INTO R346 PROCEED TO KING WILLIAMS TOWN ENTER KING WILLIAMS TOWN MAIN TAXI RANK DROP OFF AND LOAD,

RETURN BACK THE SAME ROUTE.

7.1.1.7. CARLETONVILLE MAIN TAXI RANK (Origin), Umtata Main Rank (Destination) -GPWRDM(CALLDTA)0207(10000M30014B10124667)FROM WEDELA MAIN TAXI RANK LOAD, TURN LEFT INTO BLYVOOR ROAD TURN RIGHT INTO N12 HIGH WAY TO POTCHESTROOM TURN LEFT INTO R501 TO VILJOENSKROON TURN RIGHT INTO R59 AND PROCEED TO BOTHAVILLE, TURN RIGHT INTO R30 VIA BOTHAVILLE, ELANDSRIDGE, ODENDAAL, WELKOM, THENUISSEN, BRANDFORT INTO N1 HIGHWAY IN BLOEMFONTEIN TURN LEFT INTO CHURCH STREET, TURN RIGHT INTO N6, PASS REDDERSBURG, SMITHFIELD, ROUXVILLE DROP OFF, ALIWAL NORTH DROP OFF, JAMESTOWN, QUEENSTOWN, TURN LEFT INTO R61, PASS QAMATA, COFIMVABA DROP OFF AND LOAD, TSOMO DROP AND LOAD, NGQAMAKWE DROP AND LOAD INTO N2 HIGH WAY THROUGH BUTTERWORTH DROP AND LOAD, IDUTYWA DROP AND LOAD, QUNU TO UMTATA MAIN TAXI RANK

ALTERNATIVELY ALIWAL NORTH TURN LEFT INTO R58 PASS LADY GREY PASS AND DROP OFF AT BARKLEY EAST AND PROCEED TO ELLIOT DROP OFF TURN RIGHT INTO R56 TURN LEFT INTO CALA ROAD TURN LEFT

INTO ENGCOBO DRO OFF TURN LEFT INTO R61 THROUGH ENGCOBO PROCEED TO UMTATA MAIN TAXI RANK DROP OFF AND LOAD, RETURN BACK THE SAME ROUTE.

- 7.1.1.8. CARLETONVILLE MAIN TAXI RANK (Origin), Ventersdorp Main Rank (Destination) -GPWRDM(CALLDTA)0212(10000M60011M10124668)FROM CARLTONVILLE TAXI RANK LOAD, PROCEED STRAIGHT TO ONYX DRIVE, TURN LEFT TO ANNAN ROAD AND ENTER R501 TO POTCHEFSTROOM ROAD. TURN RIGHT AND CROSS THE RAILWAY LINE THROUGH WELVERDIEN TO R30 ROAD PROCEEDING TO KLERKSKRAAL. AT THE T-JUNCTION, TURN LEFT TO R47 TO VENTERSDORP AND TURN RIGHT TO DE LANGE STREET, PROCEED STRAIGHT INTO VENTERSDORP TAXI RANK OFF LOAD AND LOAD AND RETURN BACK THE SAME ROUTE
- 7.1.1.9. CARLETONVILLE MAIN TAXI RANK (Origin), Umzimkhulu Taxi Rank (Destination) -GPWRDM(CALLDTA)0225(10000M20012T10124674)FROM CARLETONVILLE MAIN TAXI RANK LOAD, TURN LEFT INTO BLYVOOR ROAD PROCEED TURN LEFT INTO N12 PROCEED INTO N3 PASS VILLIERS TURN LEFT PASS HARRISMITH PASS VAN REENEN PASS ESCORT PASS MOOI RIVER PASS HOWICK PROCEED TO PIETERMARITZBURG INTO R56 TO UMZIMKHULU DROP OFF AND LOAD. AND BACK WITH R56 PROCEED TO IXOPO ENTER R612 THROUGH NYBROOK ENTER R617 TO BULWER AND BACK THE SAME ROUTE.
- 7.1.1.1 CARLETONVILLE MAIN TAXI RANK (Origin), Mount Frere (Destination) -GPEMM(CALLDTA)0201(10000M3100O310124675)FROM CARLETONVILLE TAXI RANK LOAD, TURN RIGHT TO ANNAN ROAD AND PROCEED STRAIGHT INTO R500 PROCEED STRAIGHT AND PASS FOCHVILLE, TURN LEFT TO SEBOKENG ROAD UNTIL T-JUNTION, TURN RIGHT TO VANDEBIJL ROAD PROCEED TO FOUR WAY STOP AND TURN LEFT TO R54, PROCEED PASS VILIERS, TURN RIGHT TO N3, PROCEED PASS WADEN, HARRYSMITH, MOUNTROSE, ESCORT, MOOI RIVER TO HARWICK, TURN LEFT AT T-JUNTION , TURN RIGHT TO R617, PASS BULWER, UNDERBURG, SWARTBERG TO KOKSTAD, PROCEED STRAIGHT TO N2, PASS MOUNT AYLIEFF, NTABANKULU TO MOUNT FRERE TAXI RANK OFF LOAD AND LOAD. RETURN BACK THE SAME ROUTE TO CARLETONVILLE MAIN TAXI RANK.
- 7.1.1.1 CARLETONVILLE MAIN TAXI RANK (Origin), Lusikisiki Taxi Rank (Destination) -GPWRDM(CALLDTA)0206(10000M3001EN10124676)FROM CARLTONVILLE TAXI RANK LOAD, TURN RIGHT TO ANNAN ROAD AND PROCEED TO R500 PROCEED PASS FOCHVILLE, TURN LEFT TO SEBOKENG ROAD UNTIL T-JUNTION AND TURN RIGHT TO VANDEBIJL ROAD PROCEED TO FOUR WAY STOP AND TURN LEFT TO R54, PROCEED PASS VILIERS, TURN RIGHT TO N3, PROCEED PASS WADEN, HARRYSMITH, MOUNTROSE, ESCORT, MOOI RIVER TO HARWICK, TO PETERMARITZBURG, PROCEED TO SISULU STREET, TURN RIGHT TO R56 PASS RICHMOND, IXOPO, UMZIMKHULU, KORKSTAD PROCEED TO N2 AND TURN LEFT TO MAKUSHINI PROCEED INTO R61 TO BIZANA PASS FLAGSTAFF, PROCEED TO LUSIKISIKI OFF LOAD AND LOAD RANK. RETURN BACK THE SAME ROUTE.
- 7.1.1.1 CARLETONVILLE MAIN TAXI RANK (Origin), Maseru Bridge Taxi Rank(Ladybrand) (Destination) -GPWRDM(CALLDTA)0208(10000M7000VD10124784)FROM CARLETONVILLE MAIN TAXI RANK LOAD, TURN RIGHT INTO OXYN DRIVE, TURN RIGHT INTO ANNAN STREET, PROCEED AND JOIN R500, PROCEED STRAIGHT AND TURN LEFT INTO R50, PROCEED STRAIGHT AND TURN RIGHT INTO R553 PROCEED AND TURN LEFT INTO R57 TO HEILBRON, TURN LEFT INTO LANGMARK STREET, PROCEED STRAIGHT AND JOIN R57, TURN RIGHT INTO R707, PROCEED AND PASS LENDELY,ARLINGTON, PROCEED AND TURN RIGHT INTO N5, PASS THROUGH SENEKAL AND DROP OFF, PROCEED AND TURN LEFT INTO R707, PROCEED TO MAQUARD, PROCEED AND TURN LEFT INTO R708 TO CLOCOLAN, TURN RIGHT INTO R26, PROCEED TO LADYBRAND, TURN LEFT INTO N8 PROCEED STRAIGHT INTO MASERU BORDER POST TAXI RANK DROP OFF AND LOAD.

RETURN BACK SAME ROUTE TO CARLETONVILLE

MAIN TAXI RANK.

1) AOGPGP0121699 1	9 2) NJ NTOYI 5608140293080	2500 CARLETO	CARLTONVILLE, CARLTONVILLE, DNVILLE LOCAL AND LONG XI ASSOCIATION
 4) not available 6) 	New OL	5) 1 x 14 (Seating) Gazette Number:) GPGWR279(NEW APPLICATIONS) (02 May 2017)

7.1.) Proposed List of Routes

7.1.1.) Minibus taxi-type service

7.1.1.1. CARLETONVILLE MAIN TAXI RANK (Origin), WESTERN DEEP MINE SHAFT 2,3,9 MINES (Destination) -GPWRDMCALLDTA0203(10000M1001IG00050843)CARLETONVILLE MAIN TAXI RANK, LOAD, TURN LEFT INTO OSMIUM STREET, TURN RIGHT INTO ANNAN ROAD, PROCEED TO CALTON JONES, OFFLOAD AND LOAD, PROCEED 007, OFFLOAD AND LOAD,PROCEED TO R500 TO LESLEY WILLIAM, OFFLOAD AND PICK UP, TURN RIGHT INTO WESTERN DEPP LEVEL BOOM GATE, PROCEED TO MINE SHAFTS 2,3,9 TAXI RANK, DROP OFF

AND LOAD, RETURN THE SAME USING ROUTE

- 7.1.1.2. CARLETONVILLE MAIN TAXI RANK (Origin), ELANDSRAND MINE TEMPORARY TAXI RANK (Destination) -GPWRDMCALLDTA0222(10000M1001IH00050844)FROM CARLTONVILLE MAIN TAXI RANK, LOAD TURN RIGHT INTO OSMIUM STREET, TURN LEFT INTO RADIUM STREET, TURN RIGHT INTO KAOLIN STREET, ENTER DOLLOMITE STREET, PROCEED UNTIL T-JUNX, TURN RIGHT INTO POSCHEFSTROOM ROAD, PROCEED UNTILL BLYFOR MINE, PROCEED UNTIL ELANDRAND MINE BOOM GATE, PROCEED AND ENTER THE ELANDSRAND MINE TAXI RANK, DROP OFF AND LOAD, AND RETURN BACK THE SAME ROUTE.
- 7.1.1.3. KHUTSONG MAIN TAXI RANK (Origin), ELANDSRAND GOLD MINE TAXI RANK (Destination) -GPWRDMCALLDTA0223(1001II1001HC00050845)AFROM KHUTSONG TAXI RANK, LOAD, PROCEED STRAIGHT TO FOURWAY AND TURN LEFT INTO WONDERFONTEIN ROAD. AT THE T-JUNCTION, TURN RIGHT TO R500 ROAD, PROCEED OVER THE HIGH-WAY, PROCEED STRAIGHT TO ADA STREET, STRAIGHT TO CARBON STREET. AT THE ROBOT, TURN RIGHT TO ONYX DRIVE AND TURN LEFT INTO REDIUM STREET, AT T-JUNCTION, TURN RIGHT TO KAOLIN STREET, AT THE FOURWAY STOP TURN INTO DOLOMITE. PROCEED STRAIGHT TO T-JUNCTION, TURN RIGHT INTO POTCH & J-BURG ROAD, PROCEED AND TURN LEFT INTO BLYVOOR ROAD, PROCEED TO ELANDSRAND ROAD AND TURN LEFT TO ELANDSRAND GOLD MINE, DROP OFF AND LOAD, AND RETURN BACK SAME ROUTE TO KHUTSONG TAXI RANK.
- 7.1.1.4. CARLETONVILLE MAIN TAXI RANK (Origin), Butterworth AA (Mnquma Rural) (Destination) -GPWRDM(CALLDTA)0205(10000M3202OR10124665)FROM WEDELA MAIN TAXI RANK LOAD, THROUGH MPONENG MINE TURN LEFT INTO N12 PROCEED TURN RIGHT INTO R500 PASS FOCHVILLE TO PARYS TURN RIGHT INTO BREE STREET INTO R721 VREDEFORD R721 KROONSTAD TURN LEFT INTO N1 PASS VENTERSBURG PASS WINBURG PROCEED TO BLOEMFONTEIN TURN LEFT INTO N6 REDERSBURG TO SMITHFIELD THROUGH ROUXVILLE THROUGH ALIWAL NORTH THROUGH JAMES TOWN THROUGH QUEENSTOWN, TURN RIGHT TO COFIMVABA, PASS TSOMO, MQANDULI, TURN LEFT TO BUTTERWORTH MAIN TAXI RANK OFF LOAD AND LOAD. RETURN BACK SAME ROUTE REVERSED ROUTES THROUGH TOWNS AND CITIES AND ROUTE PER AGREEMENT.
- 7.1.1.5. CARLETONVILLE MAIN TAXI RANK (Origin), Matatiele Taxi Rank (Destination) -GPWRDM(CALLDTA)0202(10000M30012Z10124664)FROM CARLTONVILLE TAXI RANK LOAD, TURN RIGHT TO ANNAN ROAD AND PROCEED TO R500 PROCEED PASS FOCHVILLE, TURN LEFT TO SEBOKENG ROAD UNTIL T-JUNTION AND TURN RIGHT TO VANDEBIJL ROAD PROCEED TO FOUR WAY STOP AND TURN LEFT TO R54, PROCEED PASS VILIERS, TURN RIGHT TO N3, PROCEED PASS WADEN, HARRYSMITH, MOUNTROSE, ESCORT, MOOI RIVER TO HARWICK, TURN LEFT AT T- JUNTION ,TURN RIGHT TO R617, PASS BULWER, UNDERBURG,SWARTBERG TO KOKSTAD AND TURN RIGHT TO R56 PASS CERDAVIWME TO MATATIELE MAIN TAXI RANK OFF AND LOAD. RETURN THE SAME ROUTE TO CARLETONVILLE MAIN TAXI RANK.
- 7.1.1.6. CARLETONVILLE MAIN TAXI RANK (Origin), Umtata Main Rank (Destination) -GPWRDM(CALLDTA)0207(10000M30014B10124667)FROM WEDELA MAIN TAXI RANK LOAD, TURN LEFT INTO BLYVOOR ROAD TURN RIGHT INTO N12 HIGH WAY TO POTCHESTROOM TURN LEFT INTO R501 TO VILJOENSKROON TURN RIGHT INTO R59 AND PROCEED TO BOTHAVILLE, TURN RIGHT INTO R30 VIA BOTHAVILLE, ELANDSRIDGE, ODENDAAL, WELKOM, THENUISSEN, BRANDFORT INTO N1 HIGHWAY IN BLOEMFONTEIN TURN LEFT INTO CHURCH STREET, TURN RIGHT INTO N6, PASS REDDERSBURG, SMITHFIELD, ROUXVILLE DROP OFF, ALIWAL NORTH DROP OFF, JAMESTOWN, QUEENSTOWN, TURN LEFT INTO R61, PASS QAMATA, COFIMVABA DROP OFF AND LOAD, TSOMO DROP AND LOAD, NGQAMAKWE DROP AND LOAD INTO N2 HIGH WAY THROUGH BUTTERWORTH DROP AND LOAD, IDUTYWA DROP AND LOAD, QUNU TO UMTATA MAIN TAXI RANK

ALTERNATIVELY ALIWAL NORTH TURN LEFT INTO R58 PASS LADY GREY PASS AND DROP OFF AT BARKLEY EAST AND PROCEED TO ELLIOT DROP OFF TURN RIGHT INTO R56 TURN LEFT INTO CALA ROAD TURN LEFT INTO ENGCOBO DRO OFF TURN LEFT INTO R61 THROUGH ENGCOBO PROCEED TO UMTATA MAIN TAXI RANK DROP OFF AND LOAD, RETURN BACK THE SAME ROUTE.

7.1.1.7. CARLETONVILLE MAIN TAXI RANK (Origin), King Williams Town NU (Amahlati Rural) (Destination) -GPWRDM(CALLDTA)0209(10000M3204KM10124666)FROM WEDELA MAIN TAXI RANK LOAD, THROUGH MPONENG MINE TURN LEFT INTO N12 PROCEED TURN RIGHT INTO R500 PASS FOCHVILLE TO PARYS TURN RIGHT INTO BREE STREET INTO R721 VREDEFORD R721 KROONSTAD TURN LEFT INTO N1 PASS VENTERSBURG PASS WINBURG PROCEED TO BLOEMFONTEIN TURN LEFT INTO N6 REDERSBURG TO SMITHFIELD THROUGH ROUXVILLE THROUGH ALIWAL NORTH THROUGH JAMES TOWN THROUGH QUEENSTOWN DROP OFF PROCEED TO CATHCAT TO STURTERUHM AND TURN LEFT INTO R346 PROCEED TO KING WILLIAMS TOWN ENTER KING WILLIAMS TOWN MAIN TAXI RANK DROP OFF AND LOAD,

RETURN BACK THE SAME ROUTE.

- 7.1.1.8. CARLETONVILLE MAIN TAXI RANK (Origin), Lusikisiki Taxi Rank (Destination) -
 - GPWRDM(CALLDTA)0206(10000M3001EN10124676)FROM CARLTONVILLE TAXI RANK LOAD, TURN RIGHT TO ANNAN ROAD AND PROCEED TO R500 PROCEED PASS FOCHVILLE, TURN LEFT TO SEBOKENG ROAD UNTIL T-JUNTION AND TURN RIGHT TO VANDEBIJL ROAD PROCEED TO FOUR WAY STOP AND TURN LEFT TO R54, PROCEED PASS VILIERS, TURN RIGHT TO N3, PROCEED PASS WADEN, HARRYSMITH, MOUNTROSE, ESCORT,MOOI RIVER TO HARWICK, TO PETERMARITZBURG, PROCEED TO SISULU STREET, TURN RIGHT TO R56 PASS RICHMOND, IXOPO, UMZIMKHULU, KORKSTAD PROCEED TO N2 AND TURN LEFT TO MAKUSHINI PROCEED INTO R61 TO BIZANA PASS FLAGSTAFF, PROCEED TO LUSIKISIKI OFF LOAD AND LOAD RANK. RETURN BACK THE SAME ROUTE.
- 7.1.1.9. CARLETONVILLE MAIN TAXI RANK (Origin), Maseru Bridge Taxi Rank(Ladybrand) (Destination) -GPWRDM(CALLDTA)0208(10000M7000VD10124784)FROM CARLETONVILLE MAIN TAXI RANK LOAD, TURN RIGHT INTO OXYN DRIVE, TURN RIGHT INTO ANNAN STREET, PROCEED AND JOIN R500, PROCEED STRAIGHT AND TURN LEFT INTO R50, PROCEED STRAIGHT AND TURN RIGHT INTO R553 PROCEED AND TURN LEFT INTO R57 TO HEILBRON, TURN LEFT INTO LANGMARK STREET, PROCEED STRAIGHT AND JOIN R57, TURN RIGHT INTO R707, PROCEED AND PASS LENDELY, ARLINGTON, PROCEED AND TURN RIGHT INTO N5, PASS THROUGH SENEKAL AND DROP OFF, PROCEED AND TURN LEFT INTO R707, PROCEED TO MAQUARD, PROCEED AND TURN LEFT INTO R708 TO CLOCOLAN, TURN RIGHT INTO R26, PROCEED TO LADYBRAND, TURN LEFT INTO N8 PROCEED STRAIGHT INTO MASERU BORDER POST TAXI RANK DROP OFF AND LOAD.

RETURN BACK SAME ROUTE TO CARLETONVILLE

MAIN TAXI RANK.

- 7.1.1.1 CARLETONVILLE MAIN TAXI RANK (Origin), Umzimkhulu Taxi Rank (Destination) -GPWRDM(CALLDTA)0225(10000M20012T10124674)FROM CARLETONVILLE MAIN TAXI RANK LOAD, TURN LEFT INTO BLYVOOR ROAD PROCEED TURN LEFT INTO N12 PROCEED INTO N3 PASS VILLIERS TURN LEFT PASS HARRISMITH PASS VAN REENEN PASS ESCORT PASS MOOI RIVER PASS HOWICK PROCEED TO PIETERMARITZBURG INTO R56 TO UMZIMKHULU DROP OFF AND LOAD. AND BACK WITH R56 PROCEED TO IXOPO ENTER R612 THROUGH NYBROOK ENTER R617 TO BULWER AND BACK THE SAME ROUTE.
- 7.1.1.1 CARLETONVILLE MAIN TAXI RANK (Origin), Ventersdorp Main Rank (Destination) -GPWRDM(CALLDTA)0212(10000M60011M10124668)FROM CARLTONVILLE TAXI RANK LOAD, PROCEED STRAIGHT TO ONYX DRIVE,TURN LEFT TO ANNAN ROAD AND ENTER R501 TO POTCHEFSTROOM ROAD. TURN RIGHT AND CROSS THE RAILWAY LINE THROUGH WELVERDIEN TO R30 ROAD PROCEEDING TO KLERKSKRAAL. AT THE T-JUNCTION, TURN LEFT TO R47 TO VENTERSDORP AND TURN RIGHT TO DE LANGE STREET,PROCEED STRAIGHT INTO VENTERSDORP TAXI RANK OFF LOAD AND LOAD AND RETURN BACK THE SAME ROUTE
- 7.1.1.1 CARLETONVILLE MAIN TAXI RANK (Origin), Mount Frere (Destination) -GPEMM(CALLDTA)0201(10000M3100O310124675)FROM CARLETONVILLE TAXI RANK LOAD, TURN RIGHT TO ANNAN ROAD AND PROCEED STRAIGHT INTO R500 PROCEED STRAIGHT AND PASS FOCHVILLE, TURN LEFT TO SEBOKENG ROAD UNTIL T-JUNTION, TURN RIGHT TO VANDEBIJL ROAD PROCEED TO FOUR WAY STOP AND TURN LEFT TO R54, PROCEED PASS VILIERS, TURN RIGHT TO N3, PROCEED PASS WADEN, HARRYSMITH, MOUNTROSE, ESCORT, MOOI RIVER TO HARWICK, TURN LEFT AT T-JUNTION , TURN RIGHT TO R617, PASS BULWER, UNDERBURG, SWARTBERG TO KOKSTAD, PROCEED STRAIGHT TO N2, PASS MOUNT AYLIEFF, NTABANKULU TO MOUNT FRERE TAXI RANK OFF LOAD AND LOAD. RETURN BACK THE SAME ROUTE TO CARLETONVILLE MAIN TAXI RANK.

- 1) AOGPGP0121547 2) RM LEFATA 6710055253080 9
- 3) P.O.BOX1394, WESTONARIA, WESTONARIA, 1780 Super Cab Transport Association

- 4) not available
- 6)
- New OL

- 5) 1 x 22 (Seating)
- **GPGWR279(NEW APPLICATIONS)** Gazette Number: (02 May 2017)

- 7.1.) Proposed List of Routes
- 7.1.1.) Minibus taxi-type service
- 7.1.1.1. CARLETONVILLE MAIN TAXI RANK (Origin), Maseru Bridge Taxi Rank(Ladybrand) (Destination) -GPWRDM(SCTA)1807(10000M7000VD10153177)FROM CARLTONVILLE TAXI RANK TURN RIHGT INTO ONYX DRIVE, TURN RÍGHT INTO ANNAN ROAD, PROCEED INTO R500 TURN RIHGT INTO BREE STREET AT PARYS, PROCEED AND JOIN R59 TO TO VREEDEFORD AND JOIN VOORTREKER STREET, PROCEED AND JOIN R721 TO KROONSTAD, TURN LEFT INTO N1, OFF RAMP FROM N1 INTO R76 TO STEYNSRUS, PROCEED STRAIHGT AND TURN RIHGT INTO R720, PROCEED AND TURN LEFT INTO R708, PROCEED STRAIHGT AND TURN LEFT IN TO N5, JOIN VOORTREKER STREET IN SENEKAL OFF LOAD, TURN BACK TO N5, PROCEED AND TURN LEFT INTO R707, PROCEED STRAIHGT UNTIL MARQUARD DROP OFF, PROCEED AND TURN LEFT INTO R708 TO CLOCOLAN AND TURN RIHGT INTO EERSTE STRAAT SUID AND PROCEED UNTIL SHELL GARAGE DROP OFF, TURN LEFT TO EESTE STRAAT SUID, TURN RIHGT INTO R708, TURN RIHGT INTO R26, PROCEED STRAIHGT TO LADYBRAND AND TURN RIHGT TO JOUBERT STREET, TURN LEFT INTO PIET RETIEF STREET DROP OFF. PROCEED STRAIHGT INTO R26, PROCEED AND TURN LEFT INTO N8, PROCEED STRAIHGT INTO LADYBRAND RSA BORDER TAXI DROP OFF AND LOAD RETURN BACK THE SAME ROUTE TO CARLTONVILLE TAXI RANK.
- 7.1.1.2. WESTONARIA MAIN TAXI RANK (EDWARD STREET) (Origin), Maseru Bridge Taxi Rank(Ladybrand) (Destination) -GPWRDM(SCTA)1803(1001GU7000VD10153235)FROM WESTONARIA ENGEN GARAGE TEMPORARY ALLOCATED TAXI RANK LOAD, PROCEED INTO DA GAMA STREET, TURN LEFT INTO HARLEM STREET, TURN RIHGT INTO VAN RIEBEECK STREET, TURN LEFT INTO NEPTUNUS STREET, TURN RIGHT INTO R28, TURN RIHGT INTO N12, PROCEED STRAIHGT INTO R500, TURN RIHGT INTO BREE STREET AT PARYS, PROCEED AND JOIN R59 TO TO VREEDEFORD AND JOIN VOORTREKER STREET, PROCEED AND JOIN R721 TO KROONSTART, TURN LEFT INTO N1, OFF RAMP FROM N1 INTO R76 TO STEYNSRUS, PROCEED STRAIHGT AND TURN RIHGT INTO R720, PROCEED AND TURN LEFT INTO R708, PROCEED STRAIHGT AND TURN LEFT IN TO N5, JOIN VOORTREKER STREET IN SENEKAL OFF LOAD, TURN BACK TO N5, PROCEED AND TURN LEFT INTO R707. PROCEED STRAIHGT UNTIL MARQUARD DROP OFF, PROCEED AND TURN LEFT INTO R708 TO CLOCOLAN AND TURN RIHGT INTO EERSTE STRAAT SUID AND PROCEED UNTIL SHELL GARAGE DROP OFF. TURN LEFT TO EESTE STRAAT SUID, TURN RIHGT INTO R708, TURN RIHGT INTO R26, PROCEED STRAIHGT TO LADYBRAND AND TURN RIHGT TO JOUBERT STREET, TURN LEFT INTO PIET RETIEF STREET DROP OFF PROCEED STRAIHGT INTO R26. PROCEED AND TURN LEFT INTO N8. PROCEED STRAIHGT INTO LADYBRAND RSA BORDER TAXI DROP OFF AND LOAD RETURN BACK THE SAME ROUTE TO WESTONAREA TAXI RANK.
- 7.1.1.3. CARLETONVILLE MAIN TAXI RANK (Origin), Maseru Bridge Taxi Rank(Ladybrand) (Destination) GPWRDM(SCTA) 1806(10000M7000VD10153239)FROM CARLTONVILLE TAXI RANK TURN RIHGT INTO ONYX DRIVE, TURN RIGHT INTO ANNAN ROAD, PROCEED INTO R500, TURN LEFT INTO N12 AND PROCEED STRAIHGT AND TURN RIHGT INTO R28 TO POORTJIE, PROCEED STRAIGHT AND TURN RIHGT TO N1, PROCEED STRAIHGT AND OFF RAMP TO R57 TO VANDERBIJLPARK, PROCEED TO SASOLBURG, PROCEED TO HEILBRON, TURN LEFT INTO LANDMARK STREET, PROCEED AND JOIN R57 TO PIETRUS STYN, TURN RIHGT TO R707 TO LINDLEY, PROCEED PASS ARLINGTON, PRCOCEED UNTIL T JUNTION AND TURN RIHGT TO N5, PRCOEED STRAIHGT AND JOIN VOORTREKER STREET SENEKAL DROP OFF, TURN BACK AND JOIN N5, TURN RIHGT INTO R70, PROCEED TO ROSENDAL DROP OFF, PROCEED AND TURN RIHGT INTO R26, PROCEED AND TURN LEFT INTO END STREET, PROCEED STRAIHGT INTO FICKSBURG RSA BORDER TAXI RANK DROP OFF AND LOAD, RETURN BACK THE SAME ROUTE TO CARLTONVILLE TAXI RANK.
- 7.1.1.4. WESTONARIA MAIN TAXI RANK (DAVIES STREET) (Origin), Ficksburg NU (Setsoto Rural) (Destination) -GPWRDM(SCTA)1801(1000V07204V610153240)FROM WESTONARIA ENGEN GARAGE TEMPORARY ALLOCATED TAXI RANK LOAD, PROCEED INTÓ DA GAMA STREET, TURN LEFT INTO HARLEM STREET, TURN RIHGT INTO VAN RIEBEECK STREET, TURN LEFT INTO NEPTUNUS STREET, TURN RIGHT INTO R28 TO POORTJIE, PROCEED STRAIHGT INTO R553 GOLDEN HIHGWAY TURN LEFT INTO R28, PROCEED TO VEREENING AND JOIN BOY LOUW ROAD, PROCEED AND JOIN BEACONSFIELD AVENUE, TURN RIGHT INTO UNION STREET. PROCEED AND TURN LEFT INTO R82 PROCEED STRAIGHT UNTIL AT THE FOURWAY STOP TURN LEFT INTO R57 PROCEED STRAIGHT AND TURN LEFT INTO LANGMARK STREET, PROCEED STRAIGHT ALONG R57 TO PETRUS STYEN , PROCEED STRAIGHT ON R57, TURN RIHGT AT FOURWAY STOP INTO R26, PROCEED STRAIGHT TO BETHLEHEM AND JOIN HOSPITAL ROAD, PROCEED AND JOIN EEUFEES STREET, TURN RIGHT INTO KERK STREET, TURN RIGHT INTO CAMBRIDGE STREET TEMPORARY ALLOCATED TAXI RANK IN BETHTLEM DROP OFF, PROCEED ON CAMBRIDGE AND JOIN R26 PROCEED STRAIGHT AND TURN LEFT INTO RIETZ STREET, PROCEED AND JOIN ROBERTSONS STREET PROCEED STRAIGHT INTO ROBERTONS STREET TEMPORARY ALLOCATED TAXI RANK IN FOURIESBURG DROP OFF, TURN RIGHT INTO DE-LA HAPPER STREET PROCEED STRAIGHT UNTIL FOURWAYS AND JOIN CALEDONSPOORT ROAD

PROCEED INTO CALEDONSPOORT RSA BORDER TEMPORARY ALLOCATED TAXI RANK DROP OFF AND LOAD, RETURN BACK THE SAME ROUTE TO WESTONARIA TAXI RANK.

- 7.1.1.5. WESTONARIA MAIN TAXI RANK (DAVIES STREET) (Origin), Maseru Bridge Taxi Rank(Ladybrand) (Destination) -GPWRDM(SCTA)1804(1000V07000VD10153242)FROM WESTONARIA ENGEN GARAGE TEMPORARY ALLOCATED TAXI RANK LOAD, PROCEED INTO DA GAMA STREET TURN LEFT INTO HARLEM STREET TURN RIGHT INTO VAN RIEBEECK STREET AT THE CIRCLE TURN LEFT INTO NEPTUNUS STREET TURN RIGHT INTO R28 TO POORTJIE, , PROCEED STRAIGHT UPTO R553 GOLDEN HIGHWAY. TURN RIHGT AT THE FOURWAY STOP, PROCEED STRAIGHT ON R553 GOLDEN HIGHWAY, AT THE FOURWAYS STOP TURN LEFT INTO R28 PROCEED STRAIGHT AND TURN RIGHT INTO MAREKA STREET TURN RIGHT INTO PULA GARAGE DROP OFF AND LOAD, RETURN BACK TO R28 (BOY LOUW ROAD) PROCEED AND JOIN BEACONSFIELD AVENUE, TURN RIGHT INTO UNION STREET, TURN LEFT INTO UNION STREET PROCEED AND TURN LEFT INTO R82 PROCEED STRAIGHT UNTIL AT THE FOURWAY STOP TURN LEFT INTO R57 PROCEED STRAIGHT AND TURN LEFT INTO LANGMARK STREET DROP OFF AND LOAD AT HEILBRON TAXI RANK, RETURN BACK INTO LANGMARK STREET PROCEED AND JOIN R57 PROCEED STRAIGHT ALONG R57 AT PETRUS STYEN DROP OFF AND LOAD, PROCEED STRAIGHT ON R57, TEMPORARY ALLOCATED TAXI RANK, PROCEED AND JOIN VILJOEN STREET, TURN LEFT INTO R26, PROCEED STRAIGHT AND JOIN HOSPITAL ROAD, PROCEED AND JOIN EEUFEES STREET, TURN RIGHT INTO KERK STREET, TURN RIGHT INTO CAMBRIDGE STREET TEMPORARY ALLOCATED TAXI RANK IN BETHTLEM DROP OFF AND LOAD, PROCEED ON CAMBRIDGE AND JOIN R26 PROCEED STRAIGHT AND TURN LEFT INTO RIETZ STREET, PROCEED AND JOIN ROBERTSONS STREET PROCEED STRAIGHT INTO ROBERTONS STREET TEMPORARY ALLOCATED TAXI RANK IN FOURIESBURG DROP OFF AND LOAD. TURN RIGHT INTO DE-LA HAPPER STREET PROCEED STRAIGHT UNTIL FOURWAYS AND JOIN CALEDONSPOORT ROAD PROCEED INTO CALEDONSPOORT RSA BORDER TEMPORARY ALLOCATED TAXI RANK DROP OFF AND LOAD. RETURN BACK THE SAME ROUTE UNTIL BETHLEM CAMBRIDGE STREET TEMPORARY ALLOCATED TAXI RANK, TURN RIGHT INTO COMMISSIONER STREET, RETURN BACK THE SAME ROUTE TO WESTONARIA TAXI RANK.
- 7.1.1.6. WESTONARIA MAIN TAXI RANK (DAVIES STREET) (Origin), Ficksburg Bridge Taxi Rank(Ficksburg) (Destination) -GPWRDM(SCTA)1802(1000V07000RB10153253)FROM WESTONARIA ENGEN GARAGE TEMPORARY ALLOCATED TAXI RANK LOAD, PROCEED INTO DA GAMA STREET, TURN LEFT INTO HARLEM STREET, TURN RIHGT INTO VAN RIEBEECK STREET, TURN LEFT INTO NEPTUNUS STREET, TURN RIGHT INTO R28 TO POORTJIE, PROCEED STRAIHGT INTO R553 GOLDEN HIHGWAY TURN LEFT INTO R28, PROCEED TO VEREENING AND JOIN BOY LOUW ROAD, PROCEED AND JOIN BEACONSFIELD AVENUE, TURN RIGHT INTO UNION STREET. PROCEED AND TURN LEFT INTO R82 PROCEED STRAIGHT UNTIL AT THE FOURWAY STOP TURN LEFT INTO R57 PROCEED STRAIGHT AND TURN LEFT INTO LANGMARK STREET IN HEILBRON, PROCEED STRAIGHT ALONG R57 TO PETRUS STYEN, TURN RIHGT TO R707 TO LINDLEY, PROCEED PASS ARLINGTON, PROCEED UNTIL T JUNTION AND TURN RIHGT TO N5, PROEED STRAIGHT AND JOIN VOORTREKER STREET SENEKAL DROP OFF, TURN BACK AND JOIN N5, TURN RIHGT INTO R70, PROCEED TO ROSENDAL DROP OFF, PROCEED AND TURN RIHGT INTO R26, PROCEED AND TURN LEFT INTO END STREET, PROCEED STRAIHGT INTO FICKSBURG BORDER TAXI RANK DROP OFF AND RETURN BACK THE SAME ROUTE TO WESTONARIA ENGEN GARAGE TEMPORARY ALLOCATED TAXI RANK.

- 1) AOGPGP0121615 2) NP ZUNGU 7312070610086 6
- 4) LGPGP0184656 Transfer of OL
- 6)

- 3) 19081 TSITSI STREET, KAGISO, WESTRAND, 1754 Leratong Randfontein Baragwanath Taxi Association 5) 1 x 12 (Seating)
- - GPGWR280(MBT APPLICATIONS) Gazette Number: (08 May 2017)

- 7.1.) Proposed List of Routes
- 7.1.1.) Minibus taxi-type service
- 7.1.1.1. RANDFONTEIN STATION MAIN TAXI RANK (Origin), BARAGWANATH MAIN TAXI RANK (JOHANNESBURG) (Destination) - GPWRDMLERABATA1103(1001G11001GE10050839)FROM RANDFONTEIN MAIN STATION RANK. LOAD, TURN LEFT INTO SUTHERLAND ROAD, PROCEED TO THE ROBOT, TURN RIGHT INTO MAIN REEF ROAD, PROCEED STRAIGHT PASS RANDFONTEIN LICENSING DEPARTMENT, TURN LEFT AT FOURWAY STOP, TURN LEFT INTO ZULBER ROAD, PROCEED PASS KOOKWAAN MINE, TURN LEFT INTO DOBSONVILLE ROAD, PROCEED UNTILL T-JUNCTIONN, TURN RIGHT INTO ADCOCK R558, PROCEED AND ENTER PROTEA GLEN, DROP OFF, PROCEED PASS THE ROBOT, TURN LEFT INTO RED CURRENT ROAD, PROCEED STRAIGHT UNTIL THREE WAY STOP, TURN RIGHT AND JOIN NDABA ROAD, PROCEED STRAIGHT UNTILL THE ROBOT, TURN LEFT INTO THE OLD POTCHEFSTROOM ROAD AT PROTEA SOUTH, DROP OFF ON DEDICATED STOPS ON THE ROAD, PROCEED TO BARAGWANATH MAIN TAXI RANK, DROP OFF AND LOAD. RETURN USING THE SAME ROUTE.
- 7.1.1.2. RANDFONTEIN STATION MAIN TAXI RANK (Origin), PHUMLANI MAIN TAXI RANK (Destination) -GPWRDMLERABATA1104(1001G11001IC00050840)FROM RANDFONTEIN TAXI RANK, LOAD, TURN LEFT INTO SEVENTH AVENUE, PROCEED AND TURN LEFT INTO MAIN REEF ROAD, PROCEED TO DELMAS MILLING COMPANY, DROP OFF, TURN RIGHT INTO LISTER STREET, PROCEED TO SIR ALBERT HOSPITAL, DROP OFF AND LOAD, PROCEED STRAIGHT TO BONGWENI VILLAGE, DROP OFF AND LOAD ALTERNATIVELY: FROM BONGWENI VILLAGE, ENTER PHUMLANI MAIN TAXI RANK, DROP OFF AND LOAD, TURN LEFT INTO MAIN REEF ROAD, PROCEED BACK TO THE RANDFONTEIN TAXI RANK, DROP OFF AND LOAD.
- 7.1.1.3. LERATONG HOSPITAL MAIN TAXI RANK (Origin), MOHLAKENG MAIN TAXI RANK (@ RALIRATA STREET) (Destination) - GPWRDMLERABATA1102(1001FB1001IB10050837)FROM LERATONG HOSPITAL MAIN TAXI RANK, LOAD, TURN RIGHT INTO ADCOCK ROAD, PROCEED STRAIGHT TO FOURWAY STOP, TURN RIGHT INTO MAIN REEF ROAD, PROCEED STRAIGHT ON MAIN REEF ROAD TO NEW MAIN REEF ROAD TO RANDFONTEIN, TURN LEFT AT THE TOTAL GARAGE INTO CECIL STREET, TURN LEFT INTO MAIN REEF ROAD, PASS LICENSING DEP, TURN RIGHT INTO PIET UYS STREET, DROP OFF, PROCEED STRAIGHT UNTILL THE ROBOTS, JOIN RALIRATA STREET, PASS MUNICEPAL OFFICES, TURN LEFT INTO INGONYELA STREET. PROCEED STRAIGHT UNTILL FOURWAY STOP, TURN RIGHT INTO MAGALIFA STREET, PROCEED ON MAGALIFA STREET UNTIL THREEWAY STOP, AND TURN RIGHT INTO SELOPE THEMA, PROCEED TO THREE WAY STOP AND TURN LEFT AND JOIN RALIRATA, PORCEED UNTILL FOURWAY STOP AND TURN RIGHT INTO LEBOSA STREET, PROCEED AND TURN RIGHT INTO TURBANAL STREET, PROCEED UNTILL FOURWAY STOP, TURN LEFT INTO NHLAPO STREET, PROCEED ON NHLAPO UNTIL ROBOTS, TURN RIGHT INTO LEMBEDE STREET, PROCEED UNTILL THREE WAY STOP, TURN LEFT INTO TURBENAL STREET, PROCEED AND JOIN RALIRATA STREET, ENTER MOHLAKENG TAXI RANK ON RALIRATA. STREET, DROP OFF AND LOAD.

RETURN THROUGH RALIRATA, TURN LEFT INTO R559, TURN RIGHT INTO R28, PASS CITY CENTER UNTILL DELMAS, ALTERNATIVELY INTO LISTER ROAD OR OLD RANDFONTEIN ROAD, PROCEED ACROSS THE RAILWAY LINE, DROP AND PICK UP NEXT TO AZAADVILLE, PROCEED AND PASS KAGISO EXT 6, DROP OFF AND LOAD AT KAGISO MALL, PASS EXT14 AND 12, DROP OFF AND LOAD, TURN LEFT INTO NEW MAIN REEF ROAD, PROCEED ACROSS EXT 12 ROBOTS, DROP OFF AND LOAD, UNTILL ADCOCK ROBOTS, TURN LEFT AND PROCEED UNTIL LERATONG MAIN TAXI RANK.

7.1.1.4. LERATONG HOSPITAL MAIN TAXI RANK (Origin), RANDFONTEIN STATION MAIN TAXI RANK (Destination) GPWRDMLERABATA1101(1001FB1001G110050838)FROM LERATONG HOSPITAL MAIN TAXI RANK, LOAD, TURN RIGHT INTO ADCOCK ROAD, TURN RIGHT AT ROBOT INTO MAIN REEF ROAD, PICK UP AT THE ROBOTS, PROCEED TO EXT 12, DROP OFF AND LOAD AT THE ROBOTS, PROCEED TO EXT 14, TURN RIGHT INTO OLD RANDFONTEIN ROAD, DROP OFF AND LOAD, PROCEED TO EXTENSION 9, DROP OFF AND LOAD, PROCEED TO FOURWAY STOP AT KAGISO MALL DROP OFF AND LOAD, PROCEED AND PASS NEXT TO AZAADVILLE TOWNSHIP, DROP OFF AND LOAD, PROCEED ACROSS THE RAILWAY LINE, TURN LEFT INTO BONGWENI ROAD, DROP OFF AND LOAD, PROCEED TO SIR ALBERT HOSPITAL, DROP OFF AND LOAD, PROCEED AND TURN LEFT AT THE T-JUNCTION INTO MAIN REEF ROAD, ENTER RANDFONTEIN, PROCEED AND TURN RIGHT INTO SUTHERLAND STREET, PROCEED AND TURN RIGHT INTO STATION STREET AND TURN LEFT INTO RANDFONTEIN STATION MAIN TAXI RANK, DROP OFF AND LOAD. RETURN BACK USING SAME ROUTE

7.1.1.5. LERATON HOSPITAL TAXI RANK (Origin), RANDFONTEIN MAIN TAXI RANK (Destination) -

GPWRDMLERABATA1101A(1001H91001G510050831)FROM LERATONG HOSPITAL MAIN TAXI RANK, LOAD, TURN RIGHT INTO ADCOCK RAOD, TURN RIGHT AT ROBOT INTO MAIN REEF ROAD, PICK UP AT THE ROBOTS, PROCEED TO EXT 12 AND DROP OFF AND LOAD AT THE ROBOTS, PROCEED TO EXT 14, TURN RIGHT INTO OLD RANDFONTEIN ROAD, DROP OFF AND LOAD, PROCEED TO EXTENSION 9, DROP OFF AND LOAD, PROCEED TO FOURWAY STOP AT KAGISO MALL DROP OFF AND LOAD, PROCEED AND PASS NEXT TO AZAADVILLE TOWNSHIP, DROP OFF AND LOAD, PROCEED ACROSS THE RAILWAY LINE, TURN LEFT INTO BONGWENI ROAD, PROCEED STRAIGHT TO ROADHOUSE AND TURN LEFT INTO MAIN REEF ROAD ENTER RANDFONTEIN, PROCEED AND TURN RIGHT INTO SUTHERLAND STREET, PROCEED AND TURN RIGHT INTO STATION STREET AND TURN LEFT INTO RANDFONTEIN STATION MAIN RANK, DROP OFF AND LOAD

RETURN SAME ROUTE

1) AOGPGP0121615 2) NP ZUNGU 7312070610086 9	 19081 TSITSI STREET, KAGISO, WESTRAND, 1754 Leratong Randfontein Baragwanath Taxi Association
4) LGPGP016772 Transfer of OL	5) 1 x 15 (Seating)
6)	Gazette Number: GPGWR280(MBT APPLICATIONS) (08 May 2017)
7.4.) Dranagad List of Doutes	

- 7.1.) Proposed List of Routes
- 7.1.1.) Minibus taxi-type service
- 7.1.1.1. LERATON HOSPITAL TAXI RANK (Origin), RANDFONTEIN MAIN TAXI RANK (Destination) -GPWRDMLERABATA1101A(1001H91001G510050831)FROM LERATONG HOSPITAL MAIN TAXI RANK, LOAD, TURN RIGHT INTO ADCOCK RAOD, TURN RIGHT AT ROBOT INTO MAIN REEF ROAD, PICK UP AT THE ROBOTS, PROCEED TO EXT 12 AND DROP OFF AND LOAD AT THE ROBOTS, PROCEED TO EXT 14, TURN RIGHT INTO OLD RANDFONTEIN ROAD, DROP OFF AND LOAD, PROCEED TO EXTENSION 9, DROP OFF AND LOAD, PROCEED TO FOURWAY STOP AT KAGISO MALL DROP OFF AND LOAD, PROCEED AND PASS NEXT TO AZAADVILLE TOWNSHIP, DROP OFF AND LOAD, PROCEED ACROSS THE RAILWAY LINE, TURN LEFT INTO BONGWENI ROAD, PROCEED STRAIGHT TO ROADHOUSE AND TURN LEFT INTO MAIN REEF ROAD ENTER RANDFONTEIN, PROCEED AND TURN RIGHT INTO SUTHERLAND STREET, PROCEED AND TURN RIGHT INTO STATION STREET AND TURN LEFT INTO RANDFONTEIN STATION MAIN RANK, DROP OFF AND LOAD

RETURN SAME ROUTE

- 7.1.1.2. LERATONG HOSPITAL MAIN TAXI RANK (Origin), RANDFONTEIN STATION MAIN TAXI RANK (Destination) -GPWRDMLERABATA1101(1001FB1001G110050838)FROM LERATONG HOSPITAL MAIN TAXI RANK, LOAD, TURN RIGHT INTO ADCOCK ROAD, TURN RIGHT AT ROBOT INTO MAIN REEF ROAD, PICK UP AT THE ROBOTS, PROCEED TO EXT 12, DROP OFF AND LOAD AT THE ROBOTS, PROCEED TO EXT 14, TURN RIGHT INTO OLD RANDFONTEIN ROAD, DROP OFF AND LOAD, PROCEED TO EXTENSION 9, DROP OFF AND LOAD, PROCEED TO FOURWAY STOP AT KAGISO MALL DROP OFF AND LOAD, PROCEED AND PASS NEXT TO AZAADVILLE TOWNSHIP, DROP OFF AND LOAD, PROCEED ACROSS THE RAILWAY LINE, TURN LEFT INTO BONGWENI ROAD, DROP OFF AND LOAD, PROCEED TO SIR ALBERT HOSPITAL, DROP OFF AND LOAD, PROCEED AND TURN LEFT AT THE T-JUNCTION INTO MAIN REEF ROAD, ENTER RANDFONTEIN, PROCEED AND TURN RIGHT INTO SUTHERLAND STREET, PROCEED AND TURN RIGHT INTO STATION STREET AND TURN LEFT INTO RANDFONTEIN STATION MAIN TAXI RANK, DROP OFF AND LOAD. RETURN BACK USING SAME ROUTE
- 7.1.1.3. RANDFONTEIN STATION MAIN TAXI RANK (Origin), BARAGWANATH MAIN TAXI RANK (JOHANNESBURG) (Destination) - GPWRDMLERABATA1103(1001G11001GE10050839)FROM RANDFONTEIN MAIN STATION RANK, LOAD, TURN LEFT INTO SUTHERLAND ROAD, PROCEED TO THE ROBOT, TURN RIGHT INTO MAIN REEF ROAD, PROCEED STRAIGHT PASS RANDFONTEIN LICENSING DEPARTMENT, TURN LEFT AT FOURWAY STOP, TURN LEFT INTO ZULBER ROAD, PROCEED PASS KOOKWAAN MINE, TURN LEFT INTO DOBSONVILLE ROAD, PROCEED UNTILL T-JUNCTIONN, TURN RIGHT INTO ADCOCK R558, PROCEED AND ENTER PROTEA GLEN, DROP OFF, PROCEED PASS THE ROBOT, TURN LEFT INTO RED CURRENT ROAD, PROCEED STRAIGHT UNTIL THREE WAY STOP, TURN RIGHT AND JOIN NDABA ROAD, PROCEED STRAIGHT UNTILL THE ROBOT, TURN LEFT INTO THE OLD POTCHEFSTROOM ROAD AT PROTEA SOUTH, DROP OFF ON DEDICATED STOPS ON THE ROAD, PROCEED TO BARAGWANATH MAIN TAXI RANK, DROP OFF AND LOAD. RETURN USING THE SAME ROUTE.
- 7.1.1.4. RANDFONTEIN STATION MAIN TAXI RANK (Origin), PHUMLANI MAIN TAXI RANK (Destination) -GPWRDMLERABATA1104(1001G11001IC00050840)FROM RANDFONTEIN TAXI RANK, LOAD, TURN LEFT INTO SEVENTH AVENUE, PROCEED AND TURN LEFT INTO MAIN REEF ROAD, PROCEED TO DELMAS MILLING

COMPANY, DROP OFF, TURN RIGHT INTO LISTER STREET, PROCEED TO SIR ALBERT HOSPITAL, DROP OFF AND LOAD, PROCEED STRAIGHT TO BONGWENI VILLAGE, DROP OFF AND LOAD ALTERNATIVELY: FROM BONGWENI VILLAGE, ENTER PHUMLANI MAIN TAXI RANK, DROP OFF AND LOAD, TURN LEFT INTO MAIN REEF ROAD, PROCEED BACK TO THE RANDFONTEIN TAXI RANK, DROP OFF AND LOAD.

1) AOGPGP0121616 2) C MAKIA 7709020325089 2	3) 1266B ZONE 9, MEADOWLANDS, JOHANNESBURG, 1852 MEADOWLANDS DUBE NOORD TAXI OWNERS ASSOCIATION
4) LGPGP01111679 Transfer of OL	5) 1 x 15 (Seating)
6)	Gazette Number: GPGWR280(MBT APPLICATIONS) (08 May 2017)

7.1.) Proposed List of Routes

7.1.1.) Minibus taxi-type service

7.1.1.1. DUBE STATION (Origin), VAN ONSELEN (Meadowlands (Zone1-10)) (Destination) -GPCOJ(MDN)5601(1001YE133N8000058475)FROM DUBE STATION TEMPORARY ALLOCATED TAXI RANK LOAD,TURN RIGHT INTO UMKUZE STREET (CNR UMKHUZE AND BICKLEY STR), TURN LEFT FORBES STREET,PROCEED STRAIGHT AND TURN LEFT INTOVAN ONSELEN ROAD,PROCEED STRAIGHT INTO MEZODO TEMPORARY ALLOCATED TAXI RANK DROP OFF AND LOAD.

RETURN ROUTE: FROM TAXI RANK, TURN LEFT INTO VAN ONSELEN STREET CORNER VAN ONSELEN AND ROODEPOORT RD, TURN LEFT INTO BEER HALL,TURN RIGHT INTOI MASEU STREET DROP OFF AND LOAD,TURN RIGHT INTO FORBES STREET,PROCEED STRAIGHT AND JOIN VAN ONSELEN STREET, TURN LEFT INTO FORBES STREET, TURN RIGHT OINTO ODENDAAL ROAD DROP OFF AND LOAD,INTO DUBE STATION TEMPORARY ALLOCATED TAXI RANK.

7.1.1.2. DUBE STATION (Origin), VAN ONSELEN (Meadowlands (Zone1-10)) (Destination) -

GPCOJ(MDN)5601.A1(1001YE133N8000058511)5602 FROM DUBE STATION TEMPORARY ALLOCATED TAXI RANK LOAD, TURN RIGHT INTO MKHUZE STREET, TURN LEFT INTO FORBES STREET, PROCEED STRAIGHT AND TURN RIGHT INTO HEALD STREET DROP OFF AND LOAD, PROCEED STRAIGHT AND TURN LEFT INTO MASERU STREET, PROCEED AND TURN LEFT AT THE WHITE CHURCH DROP OFF AND LOAD, TURN RIGHT INTO VAN ONSELEN ROAD TO MEZODO TAXI RANK DROP OFF AND LOAD.

RETURN ROUTE:RETURN BACK THE SAME UNTIL CORNER FORBES STREET AND ODENDAAL ROAD, TURN RIGHT INTO ODENDAAL ROAD OR PROCEED STRAIGHT INTO CORNER BICKLEY AND NDLOVU ROAD,

- 7.1.1.3. DUBE STATION TAXI RANK @ c/o Kumalo Main Rd. and Xorile Street) (Origin), VAN ONSELEN (Meadowlands (Zone1-10)) (Destination) - GPCOJ(MDN)5601.A2(1001YD133N8000058514)5602.A1 FROM DUBE STATION TEMPORARY ALLOCATED TAXI RANK LOAD, TURN RIGHT INTO MKHUZE STREET, TURN LEFT INTO FORBES STREET, PROCEED STRAIGHT AND TURN LEFT INTO VAN ONSELEN ROAD ,PROCEED STRAIGHT INTO MEZODO TECHNICAL COLLEGE TEMPORARY ALLOCATED TAXI RANK(DOBSONVILLE) DROP OFF AND LOAD AND RETURN BACK SAME ROUTE TO DUBE STATION TEMPORARY ALLOCATED TAXI RANK.
- 7.1.1.4. Mzimhlophe Hostel (Modise & Fox Lake str) (Origin), VAN ONSELEN (Dobsonville) (Destination) -GPCOJ(MDN)5602(10007H133Q0Y00058515)FROM MZIMHLOPHE HOSTEL TEMPORARY ALLOCATED TAXI RANK LOAD, TURN RIGHT INTO MODISE STREET, TURN LEFT INTO SAUNDERS ROAD, TURN LEFT INTO HEKROODT CIRCLE, TURN LEFT INTO SAUNDERS ROAD DROP OFF AND LOAD, TURN RIGHT INTO FORBES ROAD DROP OFF AND LOAD, TURN LEFT INTO VINCENT ROAD, TURN RIGHT INTO MNISI STREET DROP OFF AND LOAD, TURN RIGHT INTO MATLALA STREET, TURN LEFT INTO SIBEKO STREET, TURN RIGHT INTO VUZANE STREET, PROCEED STRAIGHT INTO MEZODO TECHNICAL COLLEGE TEMPORARY ALLOCATED TAXI RANK(DOBSONVILLE) DROP OFF AND LOAD.

RETURN ROUTE: FROM MEZODO TAXI RANK, PROCEED STRAIGHT INTO VAN ONSELEN STREET, TURN LEFT INTO VINCENT ROAD, PROCEED STRAIGHT AND JOIN MODISE STREET, TURN LEFT INTO MZIMHLOPHE HOSTEL.

7.1.1.5. Mzimhlophe Hostel (Modise & Fox Lake str) (Origin), VAN ONSELEN (Dobsonville) (Destination) -GPCOJ(MDN)5602.A1(10007H133Q0Y00058516)FROM MZIMHLOPHE HOSTEL TEMPORARY ALLOCATED TAXI RANK LOAD,TURN RIGHT INTO MODISE STREET,TURN LEFT INTO SAUNDERS ROAD,TURN LEFT INTO HEKROODT CIRCLE,TURN LEFT INTO SAUNDERS ROAD DROP OFF AND LOAD,TURN RIGHT INTO FORBES ROAD DROP OFF AND LOAD,PROCEED STRAIGHT INTO VAN ONSELEN ROAD,INTO MEZODO TECHNICAL COLLEGE TEMPORARY ALLOCATED TAXI RANK DOBSONVILLE DROP OFF AND LOAD.

RETURN ROUTE: FROM MEZODO TAXI RANK, PROCEED STRAIGHT INTO VAN ONSELEN STREET, TURN LEFT

INTO VINCENT ROAD, PROCEED STRAIGHT AND JOIN MODISE STREET, TURN LEFT INTO MZIMHLOPHE HOSTEL.

7.1.1.6. ROODEPOORT - VAN ONSELEN (Origin), BARAGWANATH HOSPITAL MAIN TAXI RANK (Destination) -GPCOJ(MDN)5603(1A2S2D1001S300058517)FROM MEZODO TECHNICAL COLLEGE TEMPORARY ALLOCATED TAXI RANK CORNER VAN ONSELEN AND ROODEPOORT ROAD LOAD, ONSELEN STREET PROCEED STRAIGHT INTO VAN ONSELEN ROAD DROP OFF AND LOAD,TURN LEFT INTO VINCENT ROAD DROP OFF AND LOAD,TURN RIGHT INTO ODENDAAL ROAD DROP OFF AND LOAD,TURN LEFT INTO HEKROODT CIRCLE DROP OFF AND LOAD, TURN LEFT INTO MARSH STREET DROP OFF AND LOAD,TURN LEFT INTO KENANG STREET,PROCEED STRAIGHT INTO HLONGWANE STREET,TURN RIGHT INOT HENNESSY STREET DROP OFF AND LOAD,TURN LEFT INTO OLIVER STREET DROP OFF AND LOAD,TURN LEFT INTO KENANG STREET,PROCEED STRAIGHT INTO OLIVER STREET DROP OFF AND LOAD,TURN LEFT INTO MOPHIRING STREET DROP OFF AND LOAD,TURN RIGHT INTO NKWANCA STREET DROP OFF AND LOAD, TURN LEFT INTO ARMITAGE STREET DROP OFF AND LOAD, TURN RIGHT NKWANCA STREET, TURN LEFT INTO MARTHA LOUW STREET,TURN RIGHT MOOKI STREET DROP OFF AND LOAD, TURN LEFT INTO MASUPHA STREET DROP OFF , TURN RIGHT INTO IMMINK DRIVE DROP OFF AND LOAD, PROCEED STRAIGHT AND TURN LEFT INTO "BARAGWANATH ROAD",TURN RIGHT INTO MOHLALA STREET,TURN LEFT INTO "KENTUCKY" TURN LEFT INTO CHRIS HANI BARAGWANATH HOSPITALTAXI RANK DROP OFF AND LOAD.

RETURN ROUTE: FROM TAXI RANK TURN LEFT INTO :BARAGWANATH ROAD"TURN RIGHT INTO IMMINK ROAD,PROCEED STRAIGHT INTO IMMINK DRIVE, TURN LEFT INTO EBEN CUYLER AND PROCEED INTO JACK KLIPIN PROCEED INTO MASUPHA STREET AND TURN RIGHT INTO MOOKI STREET ,TURN LEFT INTO MARTHA LOUW ,TURN RIGHT INTO NKWANCA STREET,TURN LEFT INTO MOPHIRING STREET ,TURN RIGHT INTO OLIVER STREET ,TURN RIGHT INTO HENNESSY STREET,TURN LEFT INTO HLONGWANE STREET AND PROCEED INTO KENANG STREET AND TURN RIGHT INTO MASH STREET,TURN RIGHT INTO HENNESSY CIRCLE AND TURN RIGHT ODENDAAL STREET ,TURN LEFT INTO VINCENT ROAD ,TURN RIGHT INTO HEALD ROAD ,TURN LEFT INTO MASERU STREET ,PROCEED AND TURN LEFT AT THE WHITE CHURCH ,TURN RIGHT INTO VAN ONSELEN ROAD TO MEZODO TAXI RANK.

ALTENATIVE RETURN ROUTE: FROM TAXI RANK ,TURN LEFT INTO "BARAGWANATH ROAD",TURN RIGHT INTO IMMINK DRIVE, TURN LEFT INTO EBEN CUYLER PROCEED AND TURN LEFT INTO SOWETO HIGHWAY PROCEED STRAIGHT INTO VINCENT ROA D AND TURN RIGHT INTO HEALD ROAD ,TURN LEFT INTO MASERU STREET ,PROCEED AND TURN LEFT AT THE WHITE CHURCH ,TURN RIGHT INTO VAN ONSELEN ROAD TO MEZODO TAXI RANK .

SECOND ALTENATIVE RETURN ROUTE: FROM TAXI RANK TURN LEFT INTO :BARAGWANATH ROAD"TURN RIGHT INTO IMMINK ROAD,PROCEED STRAIGHT INTO IMMINK DRIVE, TURN LEFT INTO BEN NAUDE DRIVE, INTO JACK KLIPIN PROCEED INTO MASUPHA STREET AND TURN RIGHT INTO MOOKI STREET, TURN LEFT INTO MARTHA LOUW, TURN RIGHT INTO NKWANCA STREET,TURN LEFT INTO MOPHIRING STREET, TURN RIGHT INTO OLIVER STREET, TURN RIGHT INTO HENNESSY STREET PROCEED INTO VINCENT ROAD UNTIL MEZODO TAXI RANK.

- 7.1.1.7. PHEFENI TAXI RANK (Origin), HIGHGATE SHOPPING CENTRE TAXI RANK (Destination) -GPCOJ(MDN)5604(1001VK1001XC00058518)FROM PHEFENI TAXI RANK CORNER NDLOVU AND BICKLEY ROAD LOAD, TURN LEFT INTO NDLOVU ROAD,PROCEED STRAIGHT AND TURN RIGHT INTO ODENDAAL ROAD DROP OFF AND LOAD,PROCEED STRAIGHT AND TURN RIGHT INTO HEKROODT CIRCLE DROP OFF AND LOAD, TURN RIGHT SAUNDERS ROAD DROP OFF AND LOAD, PROCEED STRAIGHT INTO MODISE ROAD DROP OFF AND LOAD, PROCEED STRAIGHT INTO SOWETO HIGHWAY, TURN LEFT INTO MAIN ROAD, PROCEED STRAIGHT INTO NEW CANADA ROAD DROP OFF AND LOAD, PROCEED STRAIGHT INTO COMMANDO ROAD,TURN LEFT INTO HIGHGATE TAXI RANK DROP OFF AND LOAD AND RETURN BACK SAME ROUTE TO PHEFENI TAXI RANK CORNER NDLOVU AND BICKLEY ROAD.
- 7.1.1.8. PHEFENI TAXI RANK (Origin), Croesus B (Edison & Kelvin) (Destination) -GPCOJ(MDN)5605(1001VK1000E100058519)FROM PHEFENI TAXI RANK CORNER NDLOVU AND BICKLEY ROAD LOAD, TURN LEFT INTO NDLOVU ROAD,PROCEED STRAIGHT AND TURN RIGHT INTO ODENDAAL ROAD DROP OFF AND LOAD,PROCEED STRAIGHT AND TURN RIGHT INTO HEKROODT CIRCLE DROP OFF AND LOAD, TURN RIGHT SANDERS ROAD DROP OFF AND LOAD, PROCEED STRAIGHT INTO MODISE ROAD DROP OFF AND LOAD, PROCEED STRAIGHT INTO SOWETO HIGHWAY, TURN LEFT INTO MAIN ROAD, PROCEED STRAIGHT INTO NEW CANADA ROAD DROP OFF AND LOAD, PROCEED STRAIGHT INTO COMMANDO ROAD DROP OFF AND LOAD,TURN RIGHT MARAISBURG ROAD DROP OFF AND LOAD, TURN RIGHT INTO CORNER KELVIN STREET KELVIN AND EDISON ROAD AT CROESUS TEMPORARY ALLOCATED TAXI RANK DROP OFF AND LOAD AND RETURN BACK SAME ROUTE UNTIL SOWETO HIGHWAY AND JOIN VINCENT ROAD,TURN LEFT INTO ODENDAAL ROAD,PROCEED STRAIGHT AND TURN LEFT INTO HEKROODT CIRCLE,TURN LEFT INTO ODENDAAL ROAD,TURN LEFT INTO NDLOVU ROAD INTO TAXI RANK.
- 7.1.1.9. ROODEPOORT VAN ONSELEN (Origin), Johannesburg Taxi Rank (Destination) -GPCOJ(MDN)5606(1A2S2D1000Z300058520)FROM MEZODO TECHNICAL COLLEGE TEMPORARY ALLOCATED TAXI RANK (DOBSONVILLE) LOAD, TURN RIGHT INTO VAN ONSELEN STREET, TURN LEFT INTO VAN ONSELEN CIRCLE DROP OFF AND LOAD, PROCEED STRAIGHT AND JOIN VAN ONSELEN STREET TURN LEFT INTO VINCENT STREET DROP OFF AND LOAD, PROCEED STRAIGHT INTO MODISE STREET, PROCEED STRAIGHT AND JOIN SOWETO HIGHWAY, TURN LEFT INTO MAIN ROAD, PROCEED STRAIGHT AND JOIN NEW CANADA

ROAD, TURN RIGHT INTO MAIN REEF ROAD DROP OFF AND LOAD, TURN LEFT INTO LINK ROAD, TURN RIGHT INTO NEW CLARE ROAD, PROCEED STRAIGHT AND JOIN DEVILLE ROAD, PROCEED STRAIGHT AND JOIN PAARLSHOOP ROAD DROP OFF AND LOAD, PROCEED STRAIGHT AND JOIN CENTRAL ROAD DROP OFF AND LOAD, PROCEED STRAIGHT AND JOIN MAIN ROAD DROP OFF AND LOAD, PROCEED STRAIGHT AND JOIN MAIN ROAD DROP OFF AND LOAD, PROCEED STRAIGHT AND JOIN MARKET STREET DROP OFF AND LOAD, TURN LEFT INTO NTEMI PILISO STREET DROP OFF AND LOAD, TURN RIGHT IN TO BREE STREET DROP OFF AND LOAD, TURN LEFT INTO WANDERERS STREET DROP OFF AND LOAD, TURN LEFT INTO KLEIN STREET DROP OFF, TURN LEFT INTO THE BRIDGE TAXI RANK DROP OFF AND LOAD.

RETURN ROUTE: FROM TAXI RANK TURN LEFT INTO WANDERERS STREET, TURN RIGHT INTO DE VILIERS STREET, TURN LEFT INTO LOVEDAY STREET OR HARRISON STREET, TURN RIGHT INTO JEPPE STREET, TURN LEFT INTO MIRRIAM MAKEBA STREEET, TURN RIGHT INTO PRESIDENT STREET, TURN LEFT INTO GOCH STREET, TURN RIGHT INTO MAIN STREET AND RETURN BACK SAME ROUTE TO MEZODO TECHNICAL COLLEGE TEMPORARY ALLOCATED TAXI RANK(DOBSONVILLE).

ALTERNATIVE RETURN ROUTE: FROM THE BRIDGE TAXI RANK, TURN LEFT INTO KING GEORGE STREET, TURN LEFT INTO WOLMARANS STREET, TURN LEFT INTO BICCARD STREET, PROCEED STRAIGHT AND JOIN SIMMONDS STREET, TURN RIGHT INTO COMMISSIONER STREET, PROCEED STRAIGHT AND JOIN MAIN REEF ROAD, TURN LEFT INTO NEW CANADA STREET, TURN RIGHT INTO SOWETO HIGHWAY, TURN LEFT INTO MPINGA STREET, TURN LEFT INTO HENNIS STREET, TURN RIGHT INTO RAMU STREET, PROCEED STRAIGHT AND JOIN MLAMBO STREET, TURN LEFT INTO MABITSELA STREET, TURN RIGHT INTO BICKLEY STREET AND NDLOVU STREET INTO THE TAXI RANK,

SECOND ALTERNATIVE RETURN ROUTE: FROM THE BRIDGE TAXI RANK, TURN LEFT INTO KING GEORGE STREET, TURN LEFT INTO WOLMARANS STREET , PROCEED STRAIGHT INTO M1 SOUTH, PROCEED STRAIGHT INTO M2 WEST, TURN LEFT INTO MAIN REEF ROAD DROP OFF AND LOAD, PROCEED STRAIGHT AND TURN LEFT INTO ROODEPOORT ROAD DROP OFF AND LOAD, TURN LEFT INTO MASERU STREET DROP OFF.

- 7.1.1.1 Ndingilizi B (Matlala Drive) (Origin), JOHANNESBURG METRO MALL TAXI RANK (Destination) -GPCOJ(MDN)5607(1000611001RW00058521)FROM DOROTHY NYEMBE PARK (NDINGILIZA) TEMPORARY ALLOCATED TAXI RANK LOAD, TURN LEFT INTO MNISI STREET, TURN LEFT INTO VINCENT STREET, TURN RIGHT INTO FORBES ROAD, TURN LEFT INTO SAUNDERS ROAD DROP OFF AND LOAD, TURN RIGHT INTO HEKROODT CIRCLE, PROCEED STRAIGHT AND JOIN SAUNDERS ROAD, TURN RIGHT INTO MODISE STREET, PROCEED STRAIGHT AND JOIN SOWETO FREEWAY, PROCEED STRAIGHT AND JOIN OPHIR BOYSEEN STREET TURN LEFT INTO OPHIR STREET PROCEED STRAIGHT INTO EARP STREET PROCEED STRAIGHT AND JOIN WERBER, PROCEED STRAIGHT A ND JOIN WESTEX STREET, PROCEED STRAIGHT AND JOIN NTEMI PILISO STREET, TURN RIGHT INTO BREE STREET INTO METRO MALL TAXI RANK DROP OFF AND LOAD. RETURN ROUTE: FROM METRO MALL TAXI RANK TURN LEFT INTO PIM STREET TURN LEFT INTO NTEMI PILISO STREET, TURN RIGHT INTO ANDERSON STREET, TURN LEFT INTO PAT MBATHA STREET TURN LEFT INTO FRASER STREET, TURN RIGHT INTO SOWETO HIGHWAY, PROCEED STRAIGHT AND TURN LEFT INTO KLIPSPRUIT VALLEY, TURN RIGHT INTO MARTHA LOUW, TURN RIGHT INTO NKWANCA STREET, TURN RIGHT INTO ARMITAGE STREET, PROCEED STRAIGHT AND JOIN MOKHELE STREET, TURN LEFT INTO MNGOMEZULU STREET, TURN RIGHT INTO NTOMBELA STREET, TURN LEFT INTO NKWANCA STREET, TURN RIGHT INTO MOPHIRING STREET, TURN RIGHT INTO OLIVER STREET, PROCEED STRAIGHT INTO RAMU STREET TEMPORARY ALLOCATED TAXI RANK DROP OFF AND LOAD.
- 7.1.1.1 Meadowlands (Zone1-10) (Diepkloof / Meadowlands) (Origin), RANDBURG TAXI RANK (Destination) -GPCOJ(MDN)5608(12058T1001NU00058522)FROM BEER HALL TEMPORARY ALLOCATED TAXI RANK(MEADOWLANDS) LOAD, TURN RIGHT INTO VAN ONSELEN STREET, PROCEED STRAIGHT INTO VINCENT STREET, PROCEED STRAIGHT AND JOIN MODISE STREET, PROCEED STRAIGHT AND JOIN SOWETO HIGHWAY ,PROCEED STRAIGHT AND JOIN N1 SOUTH, OFF RAMP INTO NASREC ,AND TURN RIGHT INTO RAND SHOW ROAD, TURN RIGHT INTO N1 NORTH PROCEED AND OFF RAMP AND TURN RIGHT INTO HANS STRYDOM DRIVE DROP OFF AND LOAD, PROCEED AND TURN LEFT INTO HILL STREET AND TURN RIGHT INTO KENT STREET, TURN LEFT INTO HARLEY STREET, PROCEED STRAIGHT INTO SELKIRK STREET ,TURN LEFT INTO JAN SMUTS STREET, TURN LEFT INTO RANDBURG TAXI RANK DROP OFF AND LOAD AND RETURN BACK SAME ROUTE TO BEER HALL TEMPORARY ALLOCATED TAXI RANK ,
- 7.1.1.1 Meadowlands (Zone1-10) (Diepkloof / Meadowlands) (Origin), RANDBURG TAXI RANK (Destination) -GPCOJ(MDN)5608.A1(12058T1001NU00058523)FROM BEER HALL TEMPORARY ALLOCATED TAXI RANK(MEADOWLANDS) LOAD,TURN RIGHT INTO VAN ONSELEN STREET,PROCEED STRAIGHT INTO VINCENT STREET,PROCEED STRAIGHT AND JOIN MODISE STREET,PROCEED STRAIGHT AND JOIN SOWETO HIGHWAY,TURN LEFT INTO MAIN ROAD,PROCEED STRAIGHT I NTO NEW CANADA STREET,PROCEED STRAIGHT INTO COMMANDO STREET DROP OFF AND LOAD,TURN LEFT INTO MARAISBURG ROAD DROP OFF AND LOAD,ON RAMP INTO N 1 NORTH, AND OFF RAMP INTO HANS STRYDOM DRIVE DROP OFF AND LOAD,PROCEED STRAIGHT AND TURN LEFT INTO HILL STREET AND TURN RIGHT INTO KENT STREET DROP OFF AND LOAD,TURN LEFT INTO HARLEY STREET,PROCEED STRAIGHT INTO SELKIRK STREET ,TURN LEFT INTO JAN SMUTS STREET,TURN LEFT INTO RANDBURG TAXI RANK DROP OFF AND LOAD AND RETURN BACK SAME ROUTE TO BEER HALL TEMPORARY ALLOCATED TAXI RANK ,
- 7.1.1.1 Fordsburg (Central Region) (Origin), Johannesburg Taxi Rank (Destination) -

GPCOJ(MDN)5609(1205G61000Z300058524)FROM ORIENTAL PLAZA TEMPORARY ALLOCATED TAXI RANK AT MAIN STREET LOAD, TURN LEFT INTO GOCH STREET, TURN RIGHT INTO BREE STREET, PROCEED STRAIGHT AND TURN LEFT INTO WANDERERS STREET, TURN RIGHT INTO PLEIN STREET, TURN LEFT INTO KLEIN STREET, TURN LEFT INTO NOORD STREET AT THE BRIDGE DROP OFF AND LOAD AND RETURN BACK SAME ROUTE TO PLAZA TEMPORARY ALLOCATED TAXI RANK..

RETURN ROUTE: FROM THE BRIDGE TAXI RANK, TURN LEFT INTO KING GEORGE STREET, TURN LEFT INTO WOLMARANS STREET, PROCEED STRAIGHT INTO M1 SOUTH, PROCEED STRAIGHT INTO M2 WEST, TURN LEFT INTO MAIN REEF ROAD DROP OFF AND LOAD AT LEA GLEN, PROCEED STRAIGHT AND TURN LEFT INTO ROODEPOORT ROAD DROP OFF AND LOAD, TURN LEFT INTO MASERU STREET DROP OFF.

7.1.1.1 HEKROODT (Meadowlands (Zone1-10)) (Origin), JEPPE STATION TAXI RANK @ c/o John Page Drive and Main Street) (Destination) - GPCOJ(MDN)5610(134TST1001Y500058525)FROM HEKROODT CIRCLE TEMPORARY ALLOCATED TAXI RANK LOAD,TURN RIGHT INTO HEKROODT ROAD,TURN RIGHT INTO MARSH ROAD, TURN LEFT INTO KENANG STREET, PROCEED STRAIGHT AND JOIN HLONGWANE STREET, TURN RIGHT INTO HENNESSY STREET, TURN LEFT INTO RAMU STREET, TURN RIGHT INTO POKA STREET,TURN LEFT INTO CARR STREET, TURN RIGHT INTO MODISE ROAD,PROCEED STRAIGHT INTO SOWETO HIGHWAY, PROCEED STRAIGHT AND JOIN OPHIR BOYSENS STREET, TURN LEFT INTO OPHIR STREET,PROCEED STRAIGHT AND JOIN EARP STREET,PROCEED STRAIGHT AND JOIN WESTEX STREET,TURN RIGHT INTO VILLAGE STREET, PROCEED STRAIGHT AND JOIN WEMMER JUBILLE STREET,TURN LEFT INTO END STREET,TURN RIGHT INTO MAIN STREET,PROCEED STRAIGHT AND TURN LEFT INTO JEPPE STATION TAXI RANK DROP OFF AND LOAD.

RETURN ROUTE:FROM THE TAXI RANK TURN LEFT INTO COMMISSIONER STREET,TURN LEFT INTO BETTY STREET,TURN RIGHT INTO PARK STREET,TURN LEFT INTO M2 WEST,OFF RAMP INTO SELBY /RISSIK STREET,PROCEED STRAIGHT INTO TRUMP STREET,TURN LEFT INTO BOOYSENS ROAD,TURN RIGHT INTO MERTZ STREET,TURN LEFT INTO SOWETO HIGHWAY,PROCEED STRAIGHT INTO MODISE STREET,PROCEED STRAIGHT INTO SAUNDERS ROAD,PROCEED STRAIGHT AND TURN LEFT INTO HEKROODT CIRCLE,TURN LEFT INTO SAUNDERS ROAD,TURN RIGHT INTO FORBES STREET,TURN LEFT INTO VINCENT STREET,TURN RIGHT INTO MATLALA STREET,TURN LEFT INTO SIBEKO STREET,TURN RIGHT INTO VUZANI STREET INTO MEZODO TECHNICAL COLLEGE TEMPORARY ALLOCATED TAXI RANK .

7.1.1.1 CARR (Orlando West) (Origin), Nugget & Commissioner (Nugget & Commissioner) (Destination) -GPCOJ(MDN)5611(134IEQ1000H300058526)FROM CARR TEMPORARY ALLOCATED TAXI RANK LOAD, TURN RIGHT INTO VINCENT ROAD, PROCEED STRAIGHT INTO SOWETO HIGHWAY, PROCEED STRAIGHT AND JOIN OPHIR BOYSENS STREET, TURN LEFT INTO OPHIR STREET, PROCEED STRAIGHT AND JOIN EARP STREET, PROCEED STRAIGHT AND JOIN WESTEX STREET, PROCEED STRAIGHT INTO NTEMI PILISO STREET, TURN RIGHT INTO MARKET STREET, TURN RIGHT INTO NUGGET STREET TEMPORARY ALLOCATED TAXI RANK DROP OFF AND LOAD.

RETURN ROUTE: FROM TEMPORARY ALLOCATED TAXI RANK, TURN LEFT INTO COMMISSIONER STREET, TURN LEFT INTO SIMMONDS STREET, TURN LEFT INTO BOOYENS ROAD, TURN RIGHT INTO HILLIARD STREET, TURN LEFT INTO EARP STREET, TURN RIGHT INTO OPHIR BOOYSENS ROAD, PROCEED STRAIGHT AND JOIN SOWETO HIGHWAY, TURN LEFT INTO CARR STREET TEMPORARY ALLOCATED TAXI RANK.

7.1.1.1 PHEFENI TAXI RANK (Origin), JOHANNESBURG METRO MALL TAXI RANK (Destination) -GPCOJ(MDN)5612(1001VK1001RW00058527)5614 FROM PHEFENI TAXI RANK CORNER NDLOVU AND BICKLEY ROAD LOAD, TURN LEFT INTO NDLOVU ROAD,PROCEED STRAIGHT AND TURN RIGHT INTO ODENDAAL ROAD DROP OFF AND LOAD,PROCEED STRAIGHT AND TURN RIGHT INTO HEKROODT CIRCLE DROP OFF AND LOAD, TURN RIGHT SANDERS ROAD DROP OFF AND LOAD, PROCEED STRAIGHT INTO MODISE ROAD DROP OFF AND LOAD, PROCEED STRAIGHT AND JOIN SOWETO FREEWAY,PROCEED STRAIGHT AND JOIN OPHIR BOYSEEN STREET,TURN LEFT INTO OPHIR STREET,PROCEED STRAIGHT INTO EARP STREET,PROCEED STRAIGHT AND JOIN WERBER,PROCEED STRAIGHT A ND JOIN WESTEX STREET,PROCEED STRAIGHT AND JOIN NTEMI PILISO STREET,TURN RIGHT INTO BREE STREET INTO METRO MALL TAXI RANK DROP OFF AND LOAD.

RETURN ROUTE: FROM METRO MALL TAXI RANK TURN LEFT INTO PIM STREET, TURN LEFT INTO NTEMI PILISO STREET, TURN RIGHT INTO ANDERSON STREET, TURN LEFT INTO PAT MBATHA STREET TURN LEFT INTO FRASER STREET, TURN RIGHT INTO SOWETO HIGHWAY, TURN LEFT INTO MPINGA STREET, TURN LEFT INTO HENNIS STREET, TURN RIGHT INTO RAMU STREET, PROCEED STRAIGHT AND JOIN MLAMBO STREET, TURN LEFT INTO MABITSELA STREET, TURN RIGHT INTO BICKLEY STREET AND NDLOVU STREET INTO THE TAXI RANK,

7.1.1.1 Meadowlands (Zone1-10) (Diepkloof / Meadowlands) (Origin), Booysens C (Booysens & Menz) (Destination) -GPCOJ(MDN)5613(12058T10009C00058528)FROM MANXUMALO TEMPORARY ALLOCATED TAXI RANK LOAD, PROCEED STRAIGHT AND JOIN HEKROODT CIRCLE DROP OF AND LOAD, TURN RIGHT INTO SAUNDERS ROAD DROP OFF AND LOAD, TURN RIGHT INTO MODISE ROAD DROP OFF AND LOAD, PROCEED STRAIGHT AND JOIN SOWETO HIGHWAY, TURN RIGHT INTO MERTZ STREET DROP OFF AND LOAD,TURN RIGHT INTO BOOYSENS TEMPORARY ALLOCATED TAXI RANK DROP OFF AND LOAD AND RETURN BACK SAME ROUTE TO MANXUMALO TEMPORARY ALLOCATED TAXI RANK .

7.1.1.1 Meadowlands (Zone1-10) (Diepkloof / Meadowlands) (Origin), END - JEPPE (Destination) -GPCOJ(MDN)5614(12058T1A4P8W00058529)FROM ZONE 5 SHOPS IN NDLOVU ROAD,TURN RIGHT INTO ODENDAAL TURN RIGHT INTO HEKROODT CIRCLE,TURN RIGHT AND JOIN SAUNDERS STREET DROP OFF AND LOAD,TURN RIGHT INTO MODISE STREET DROP OFF AND LOAD,PROCEED STRAIGHT INTO SOWETO HIGHWAY,TURN LEFT INTO MAIN ROAD,DROP OFF AND LOAD, PROCEED STRAIGHT INTO NEW CANADA ROAD DROP OFF AND LOAD,TURN RIGHT INTO MAIN REEF ROAD DROP OFF AND LOAD, PROCEED STRAIGHT INTO COMMISSIONER STREET,PROCEED STRAIGHT INTO MARKET STREET,DROP OFF AND LOAD AND PROCEED AND TURN LEFT INTO END STREET AND TURN LEFT INTO JEPPE STREET DROP OFF AND LOAD TEMPORARY ALLOCATED TAXI RANK.

RETURN ROUTE :FROM JEPPE AND END TEMPORARY ALLOCATED TAXI RANK PROCEED INTO JEPPE STREET AND TURN LEFT INTO MOOI STREET AND ON RAMP INTO M2 WEST ,OFF RAMP INTO RISSIK /SELBY ,PROCEED STRAIGHT INTO TRUMP STREET,TURN LEFT INTO BOOYSENS ROAD,TURN RIGHT INTO MERTZ STREET,TURN LEFT INTO SOWETO HIGHWAY,PROCEED AND TURN LEFT INTO MABASOTHO,PROCEED INTO MPINGA AND TURN LEFT INTO HENNESSY STREET,TURN RIGHT INTO RAMU STREET ,PROCEED INTO MLAMBO STREET AND TURN LEFT INTO MABITSELA STREET AND TURN RIGHT INTO BICKLEY STREET,TURN RIGHT INTO NDLOVU DROP OFF LOAD AT ROAD TEMPORARY ALLOCATED TAXI RANK.

- 7.1.1.1 Meadowlands (Zone1-10) (Diepkloof / Meadowlands) (Origin), Fordsburg (Central Region) (Destination) -GPCOJ(MDN)5615(12058T1205G600058530)FROM MEADOWLANDS GAS HOUSE LOAD, TURN LEFT INTO VINCENT ROAD, PROCEED STRAIGHT INTO MODISE STREET, PROCEED STRAIGHT INTO SOWETO HIGHWAY, TURN LEFT INTO MAIN ROAD DROP OFF AND LOAD, PROCEED STRAIGHT INTO NEW CANADA ROAD, TURN RIGHT INTO MAIN REEF ROAD, TURN LEFT INTO PRODUCTION STREET, OR CHURCH STREET, TURN RIGHT INTO INDUSTRIAL STREET,TURN LEFT INTO CHURCH STREET, TURN RIGHT INTO CENTRAL ROAD, PROCEED STRAIGHT INTO MAIN STREET DROP OFF AND LOAD AND RETURN BACK SAME ROUTE TO GAS HOUSE TEMPORARY ALLOCATED TAXI RANK.
- 7.1.1.2 Meadowlands (Zone1-10) (Diepkloof / Meadowlands) (Origin), Johannesburg Taxi Rank (Destination) -GPCOJ(MDN)5616(12058T1000Z300058531)FROM MARKET TEMPORARY ALLOCATED TAXI RANK, TURN RIGHT INTO SHINKHOVA STREET AND TURN LEFT INTO VINCENT STREET, TURN RIGHT INTO FORBES ROAD, TURN LEFT INTO SAUNDERS ROAD DROP OFF AND LOAD, TURN RIGHT INTO HEKROODT CIRCLE, PROCEED STRAIGHT AND JOIN SAUNDERS ROAD, TURN RIGHT INTO MODISE STREET, PROCEED STRAIGHT AND JOIN SOWETO FREEWAY, PROCEED STRAIGHT AND JOIN OPHIR BOYSEEN STREET, TURN LEFT INTO OPHIR STREET, PROCEED STRAIGHT INTO EARP STREET, PROCEED STRAIGHT AND JOIN WERBER, PROCEED STRAIGHT AND JOIN WESTEX STREET, PROCEED STRAIGHT AND JOIN NTEMI PILISO STREET, TURN RIGHT INTO BREE STREET, PROCEED AND TURN LEFT INTO KLEIN STREET DROP OFF LOAD AT THE BRIDGE TAXI RANK.

RETURN ROUTE : FROM THE BRIDGE TAXI RANK, TURN LEFT INTO KING GEORGE STREET, TURN LEFT INTO WOLMARANS STREET, TURN LEFT INTO BICCARD STREET, PROCEED STRAIGHT AND JOIN SIMMONDS STREET, TURN LEFT INTO BOOYENS ROAD, TURN RIGHT INTO HILLIARD STREET, TURN LEFT INTO EARP STREET, TURN RIGHT INTO OPHIR BOOYSENS ROAD, PROCEED STRAIGHT AND JOIN SOWETO HIGHWAY, PROCEED STRAIGHT INTO MODISE STREET, PROCEED STRAIGHT INTO SAUNDERS ROAD, TURN RIGHT INTO HIEKROODT CICLE, TURN RIGHT VAN ONSELEN STREET AND LEFT INTO SHINKOVA STREET AND TURN RIGHT INTO FORBES, LEFT INTO MKHARI, LEFT INTO ZONE 10 COMMUNITY HALL, RIGHT INTO SINKHOVA INTO TEMPORARY ALLOCATED MARKET TAXI RANK AND DROP OFF AND LOAD.

7.1.1.2 Meadowlands (Zone1-10) (Diepkloof / Meadowlands) (Origin), BICCARD (Johannesburg CBD) (Destination) -GPCOJ(MDN)5617(12058T1360LE00058532)FROM MEADOWLANDS SAUNDERS TEMPORARY ALLOCATED TAXI RANK(MANXUMALO) LOAD, PROCEED STRAIGHT INTO SAUNDERS STREET DROP OFF AND LOAD, TURN RIGHT INTO HEKROODT CIRCLE, TURN RIGHT AND JOIN SAUNDERS STREET DROP OFF AND LOAD, TURN RIGHT INTO MODISE STREET DROP OFF AND LOAD, PROCEED STRAIGHT INTO SOWETO HIGHWAY, TURN LEFT INTO MAIN ROAD, DROP OFF AND LOAD, PROCEED STRAIGHT INTO NEW CANADA ROAD DROP OFF AND LOAD, TURN RIGHT INTO MAIN REEF ROAD DROP OFF AND LOAD, PROCEED STRAIGHT INTO SAUER STREET, PROCEED STRAIGHT INTO MAIN REEF, PROCEED STRAIGHT INTO NEW CANADA ROAD DROP OFF AND LOAD, TURN RIGHT INTO MAIN REEF ROAD DROP OFF AND LOAD, PROCEED STRAIGHT INTO COMMISSIONER STREET, PROCEED STRAIGHT INTO MARKET STREET, TURN LEFT INTO SAUER STREET, PROCEED STRAIGHT INTO QUEEN ELIZABETH STREET, TURN RIGHT INTO LEYDS STREET, TURN LEFT INTO BICAARD STREET TEMPORARY ALLOCATED TAXI RANK DROP OFF AND LOAD.

RETURN ROUTE: FROM TAXI RANK TURN LEFT INTO LEYDS STREET, TURN RIGHT INTO HARRISON STREET, TURN RIGHT INTO ANDERSON STREET, TURN LEFT INTO SIMMONDS STREET, TURN LEFT INTO BOOYENS ROAD, TURN RIGHT INTO HILLIARD STREET, TURN LEFT INTO EARP STREET, TURN RIGHT INTO OPHIR BOOYSENS ROAD, PROCEED STRAIGHT AND JOIN SOWETO HIGHWAY, PROCEED STRAIGHT INTO MODISE STREET, PROCEED STRAIGHT INTO VINCENT ROAD, TURN RIGHT INTO HEALD STREET, TURN LEFT INTO MASERU STREET, TURN RIGHT INTO FORBES STREET, PROCEED STRAIGHT INTO SOTEBA ZONE 9 TEMPORARY ALLOCATED TAXI RANK DROP OFF AND LOAD,

- 1) AOGPGP0121640 2) SJ MULIWA 5903035057082
- 7

4) LGPGP016367 Transfer of OL6)

 3) 961 DUBE STREET, ZEWZELE, RANDFONTEIN, 1760 RANDFONTEIN TAXI OWNERS ASSOCIATION
 5) 1 x 16 (Seating)
 Gazette Number: GPGWR280(MBT APPLICATIONS) (08 May 2017)

7.1.) Proposed List of Routes

7.1.1.) Minibus taxi-type service

7.1.1.1. MOHLAKENG MAIN TAXI RANK (@ Four Square shopping complex) (Origin), RANDFONTEIN STATION MAIN TAXI RANK (and Village Street Taxi Rank) (Destination) - GPWRDMRATOA1601(1001FZ1001G000050240)FROM MOHLAKENG FOUR SQUARE MAIN TAXI RANK, LOAD, TURN LEFT INTO RALERATA STREET AND PROCEED THROUGH RALERATA STREET AND TURN LEFT INTO R559, AT 4-WAY STOP TURN RIGHT INTO R28, TURN RIGHT INTO FIRST STREET, PROCEED AND TURN LEFT INTO FEDLER STREET, TURN LEFT INTO RANDFONTEIN STATION MAIN TAXI RANK, DROP OFF AND LOAD. RETURN SAME ROUTE

ALTERNATIVELY AFTER R28, PROCEED AND TURN LEFT INTO SECOND STREET, TURN RIGHT INTO VILLAGE STREET, DROP OFF AND LOAD AT VILLAGE TAXI RANK, PROCEED AND TURN LEFT INTO SUTHERLAND STREET, PROCEED AND TURN RIGHT INTO FEDLER STREET AND TURN LEFT INTO THE RANDFONTEIN STATION MAIN TAXI RANK, DROP OFF AND LOAD.

AND RETURN BACK ON THE SAME ROUTE.

1) AOGPGP0121675 2) WD NKABINDE 8502085445085	3) 2834 SILWANE STREET, KAGISO, WESTRAND, 1754
3	GREATER KRUGERSDORP TAXI ASSOCIATION
4) LGPGP015877 Transfer of OL6)	5) 1 x 15 (Seating) Gazette Number: GPGWR280(MBT APPLICATIONS) (08 May 2017)

7.1.) Proposed List of Routes

7.1.1.) Minibus taxi-type service

- 7.1.1.1. Kagiso Ext 12 Main Taxi Rank (Origin), LUIPAARDSVLEI STATION MAIN TAXI RANK (Destination) -GPWRDMGKTA0416(1001FC1000CV00050134)FROM KAGISO EXT.12 MAIN TAXI RANK, LOAD, TURN RIGHT INTO GEBA STREET, PROCEED AND TURN LEFT INTO JACOB STREET, PROCEED AND TURN RIGHT INTO FRANSEN STREET, PROCEED AND TURN RIGHT INTO MACLEAN STREET, PROCEED AND TURN LEFT INTO ADCOCK STREET, PROCEED PASS MAIN REEF ROAD, TURN LEFT INTO BARRAT ROAD, TURN LEFT INTO THE LUIPAARDSVLEI STATION MAIN TAXI RANK, DROP OFF AND LOAD. RETURN USING THE SAME ROUTE BACK TO KAGISO MAIN TAXI RANK
- 7.1.1.2. KAGISO MAIN TAXI RANK (SONOP GARAGE) (Origin), Johannesburg Temporary allocated Taxi Rank (C/o Plein and King George Street) (Destination) GPWRDMGKTA0404(1001F91001F710050136)FROM KAGISO MAIN TAXI RANK, LOAD, TURN RIGHT INTO KAGISO AVENUE, PROCEED AND JOIN TUDOR ROAD. TURN LEFT INTO STATION STREET AND TURN RIGHT INTO WINDSOR ROAD, PROCEED AND TURN LEFT INTO LUIPAARD STREET, TURN RIGHT INTO BARRAT ROAD, PROCEED INTO ONTDEKKERS ROAD, PROCEED INTO SMITH STREET, TURN RIGHT INTO KING GEORGE STREET, TURN RIGHT INTO NOORD STREET, DROP OFF AND LOAD.
- 7.1.1.3. KAGISO MAIN TAXI RANK (SONOP GARAGE) (Origin), LUIPAARDSVLEI STATION MAIN TAXI RANK (Destination) -GPWRDMGKTA0408(1001F91000CV00050143)FROM KAGISO SONOP MAIN TAXI RANK, LOAD, TURN RIGHT INTO KAGISO AVENUE, PROCEED TO KAGISO 1, TURN RIGHT INTO DASTILE STREET, PROCEED AND TURN RIGHT INTO INTO AINSLIE AVENUE, PROCEED AND TURN LEFT INTO MACLEAN STREET, PROCEED AND TURN RIGHT INTO TUDOR ROAD, PROCEED AND TURN LEFT INTO STATION ROAD, PROCEED AND TURN RIGHT INTO WINSOR ROAD, PROCEED AND TURN LEFT MAIN REEF ROAD, PROCEED AND TURN RIGHT INTO BARRAT ROAD, PROCEED AND TURN RIGHT INTO THE LUIPAARDSVLEI STATION MAIN TAXI RANK, DROP OFF AND LOAD. RETURN THE SAME ROUTE DROP OFF AND PICK UP ALONG THE ROUTE.
- 7.1.1.4. KAGISO MAIN TAXI RANK (SONOP GARAGE) (Origin), Westgate Main Taxi Rank (Roodepoort) (Destination) -GPWRDMGKTA0406(1001F91001F810050145)FROM KAGISO SONOP MAIN TAXI RANK, LOAD, TURN RIGHT INTO KAGISO AVENUE, PROCEED INTO TUDOR ROAD, PROCEED AND TURN LEFT INTO STATION STREET, TURN LEFT INTO WINDSOR ROAD, AND TURN LEFT INTO LUIPAARD ROAD, PROCEED AND TURN RIGHT INTO BARRAT ROAD, TURN RIGHT INTO ONTDEKKERS ROAD, PROCEED AND TURN RIGHT INTO BOONEY-DOONE STREET, TURN RIGHT INTO WEST GATE SHOPPING CENTRE MAIN TAXI RANK. DROP OFF AND LOAD.RETURN BACK USING SAME ROUTE DROP OFF AND LOAD AT WILRO GATE AND PRINCESS CROSSING ON FORWARD AND RETURN TRIPS.

- 1) AOGPGP0121683 2) CP MALIA 7502130331083 6
- 967 UMZIMVUBU STREET, VANDERBIJLPARK, SEBOKENG, 1911 Sharpeville Vereeniging Vanderbijlpark Taxi Association

- 4) LGPGP0139963 Transfer of OL
- 6)

- 5) 1 x 13 (Seating) Gazette Number:
 - Gazette Number: GPGWR280(MBT APPLICATIONS) (08 May 2017)

- 7.1.) Proposed List of Routes
- 7.1.1.) Minibus taxi-type service
- 7.1.1.1. SHARPVILLE (VUKA TAXI RANK) (Origin), VANDERBIJLPARK CIVIC CENTRE TAXI RANK (Destination) -GPSDMSVVTA1301(1001101001IT00050940)FROM SHARPEVILLE (VUKA TAXI RANK) LOAD TURN RIGHT INTO DUBULA DRIVE DROP OFF AND LOAD TURN LEFT INTO NHLAPO STREET DROP OFF AND LOAD TURN RIGHT INTO ZWANE STREET DROP OFF AND LOAD TURN LEFT INTO HULWANA STREET ALONG THE ROUTE DROP OFF AND LOAD TURN RIGHT INTO MAREKA STREET DROP OFF AND LOAD TURN RIGHT INTO RAMOKHOASE STREET ALONG THE ROUTE DROP OFF AND LOAD TURN RIGHT INTO SEEISO STREET ALONG THE ROUTE DROP OFF AND LOAD TURN LEFT INTO DUBULA DRIVE DROP OFF AND LOAD TURN RIGHT INTO ASCOT ROAD DROP OFF AND LOAD TURN RIGHT INTO BARRAGE ROAD (R42) DROP OFF AND LOAD TURN LEFT INTO ANDRIES POTGIETER STREET TURN RIGHT INTO COLONEL GORDON STREET TURN LEFT INTO VAAL UNIVERSITY OF TECHNOLOGY TAXI RANK DROP-OFF AND LOAD TURN RIGHT INTO COLONEL GORDON STREET TURN LEFT INTO ANDRIES POTGIETER STREET TURN LEFT INTO PLAYFAIR BLVD / EDISON BLVD DROP OFF AND LOAD TURN RIGHT INTO LIVINGSTONE BLVD DROP OFF AND LOAD TURN LEFT INTO HANS STRIJDOM STREET DROP-OFF AND LOAD AT VANDERBIJLPARK CIVIC CENTRE TAXI RANK TURN LEFT INTO GENERAL SMUTS STREET PROCEED TO PLAYFAIR BLVD/EDISON BLVD AND BACK THE SAME ROUTE TO SHARPEVILLE VUKA TAXI RANK.
- 7.1.1.2. SHARPVILLE (VUKA TAXI RANK) (Origin), Arcon Park Taxi Rank (Arcon Park (Lee & Arum) (3) 14h00) (Destination) -GPSDMSVVTA1302(10011010002H00050942)FROM SHARPEVILLE VUKA TAXI RANK LOAD TURN LEFT INTO DUBULA DRIVE JOIN SEEISO STREET ALONG THE ROUTE DROP OFF AND LOAD JOIN LAGER STREET TURN RIGHT INTO BOY-LOUW ROAD TURN LEFT INTO R59 PROCEED TO OFF-RAMP ON TO VAN RIEBEECK ROAD TURN RIGHT INTO VAN RIEBEECK STREET PROCEED AND JOIN LEEUKUIL TURN LEFT INTO CASSINO STREET DROP OFF AND LOAD AT KOPANONG HOSPITAL U-TURN AND RETURN BACK TO LEEUKUIL CROSS R82 JOHANNESBURG ROAD AND JOIN RING ROAD TURN LEFT INTO ARCON PARK CHERCKERS TEMPORARY ALLOCATED TAXI RANK DROP OFF AND LOAD AND RETURN BACK THE SAME ROUTE TO SHARPEVILLE VUKA TAXI RANK.
- 7.1.1.3. SHARPVILLE (VUKA TAXI RANK) (Origin), STEEL (Steelpark) (Destination) -GPSDMSVVTA1303(10011010011000050944)FROM SHARPEVILLE VUKA TAXI RANK LOAD TURN LEFT INTO DUBULA DRIVE JOIN SEEISO STREET ALONG THE ROUTE DROP OFF AND LOAD JOIN LAGER STREET TURN RIGHT INTO BOY-LOUW ROAD AT GENERAL SMUTS HIGH SCHOOL DROP OFF AND LOAD TURN LEFT INTO VAN RIEBEECK ALONG THE ROUTE DROP OFF AND LOAD TURN RIGHT AT GENERAL SMUTS STREET ALONG THE ROUTE DROP OFF AND LOAD CROSS R82 JOHANNESBURG ROAD AND JOIN SCHONLAND STREET DROP OFF AND LOAD PROCEED DROP OFF AND LOAD ALONG THE ROUTE TURN LEFT INTO FARRADAY STREET DROP OFF AND LOAD TURN RIGHT INTO R82 JOHANNESBURG ROAD AND TURN RIGHT INTO LEEUWENHOEK AND TURN LEFT INTO BESSEMER STREET ALONG THE ROUTE DROP OFF AND LOAD RETURN BACK THE SAME ROUTE TO R82 JOHANNESBURG ROAD TURN RIGHT PROCEED STRAIGHT TURN RIGHT INTO HOUTKOP WEG ALONG THE ROUTE DROP OFF AND LOAD AND TURN RIGHT INTO STEEL ROAD ALONG THE ROUTE DROP OFF AND LOAD UP UNTIL USCOR TEMPORARY ALLOCATED TAXI RANK RETURN BACK THE SAME ROUTE SHARPEVILLE VUKA TAXI RANK.
- 7.1.1.4. SHARPVILLE (VUKA TAXI RANK) (Origin), Vaal Technikon Taxi Rank (Vaal Triangle Technikon) (Destination) -GPSDMSVVTA1304(1001101000X800050945)FROM SHARPEVILLE (VUKA TAXI RANK) LOAD TURN RIGHT INTO DUBULA DRIVE DROP OFF AND LOAD TURN LEFT INTO NHLAPO STREET DROP OFF AND LOAD TURN RIGHT INTO ZWANE STREET DROP OFF AND LOAD TURN LEFT INTO HULWANA STREET ALONG THE ROUTE DROP OFF AND LOAD TURN RIGHT INTO MAREKA STREET DROP OFF AND LOAD TURN RIGHT INTO RAMOKHOASE STREET ALONG THE ROUTE DROP OFF AND LOAD TURN RIGHT INTO SEEISO STREET ALONG THE ROUTE DROP OFF AND LOAD TURN LEFT INTO DUBULA DRIVE DROP OFF AND LOAD TURN RIGHT INTO ASCOT ROAD DROP OFF AND LOAD TURN RIGHT INTO BARRAGE ROAD (R42) DROP OFF AND LOAD TURN LEFT INTO ANDRIES POTGIETER STREET TURN RIGHT INTO COLONEL GORDON STREET TURN LEFT INTO VANDERBIJLPARK VAAL UNIVERSITY OF TECHNOLOGY TAXI RANK DROP-OFF AND LOAD RETURN BACK THE SAME ROUTE TO SHARPEVILLE VUKA TAXI RANK.
- 7.1.1.5. SHARPVILLE (VUKA TAXI RANK) (Origin), VEREENIGING TAXIDO JUCTION TAXI RANK (Destination) -GPSDMSVVTA1305(10011010011300050949)FROM SHARPEVILLE (VUKA TAXI RANK) LOAD TURN RIGHT INTO DUBULA DRIVE ALONG THE ROUTE DROP OFF AND LOAD TURN LEFT INTO NHLAPO STREET DROP OFF AND LOAD TURN LEFT INTO ZWANE STREET DROP OFF AND LOAD TURN RIGHT PASS CLINIC, POLICE STATION,

POST OFFICE, PRECINCT, SHOPPING CENTRE AND LIBRARY DROP OFF AND LOAD TURN RIGHT INTO SEEISO STREET ALONG THE ROUTE DROP OFF AND LOAD TURN LEFT INTO LAGER STREET TURN RIGHT INTO BOY LOUW ROAD PROCEED, AT CORNER BEACONSFIELD AVENUE & VAN RIEBEECK DROP OFF AND LOAD ALONG BEACONSFIELD AVENUE DROP OFF AND LOAD AT CORNER BOTHA STREET & LESLEY AVENUE VOORTREKKER STREET PROCEED TO TAXIDO JUNCTION TAXI RANK DROP OFF AND LOAD AND RETURN BACK BY TURNING RIGHT INTO SENATOR MARKS AVENUE TURN RIGHT INTO BOTHA STREET TURN LEFT INTO BEACONSFIELD AVENUE RETURN BACK THE SAME ROUTE UPTO SEEISO STREET TURN RIGHT INTO SENTHATLHOLE STREET DROP OFF AND LOAD TURN RIGHT INTO MILAPO STREET DROP OFF AND LOAD TURN LEFT INTO NHLAPO STREET DROP OFF AND LOAD TURN LEFT INTO NHLAPO STREET DROP OFF AND LOAD TURN LEFT INTO SHARPEVILLE VUKA TAXI RANK DROP OFF AND LOAD.

- 7.1.1.6. SHARPVILLE (VUKA TAXI RANK) (Origin), VEREENIGING TAXIDO JUCTION TAXI RANK (Destination) -GPSDMSVVTA1305A(1001I01001I300050951)FROM SHARPEVILLE STADIUM TEMPORARY ALLOCATED TAXI RANK LOAD JOIN MAREKA STREET DROP OFF AND LOAD TURN RIGHT INTO RAMOKHOASE STREET ALONG THE ROUTE DROP OFF AND LOAD TURN LEFT INTO SEEISO STREET DROP OFF AND LOAD TURN LEFT INTO LAGER STREET TURN RIGHT INTO BOY LOUW ROAD PROCEED, AT CORNER BEACONSFIELD AVENUE & VAN RIEBEECK DROP OFF AND LOAD ALONG BEACONSFIELD AVENUE DROP OFF AND LOAD AT CORNER BOTHA STREET & LESLEY AVENUE VOORTREKKER STREET PROCEED TO TAXIDO JUNCTION TAXI RANK DROP OFF AND LOAD AND RETURN BACK BY TURNING RIGHT INTO SENATOR MARKS AVENUE TURN RIGHT INTO BOTHA STREET TURN LEFT INTO BEACONSFIELD AVENUE RETURN BACK THE SAME ROUTE UPTO SHARPEVILLE STADIUM TEMPORARY ALLOCATED TAXI RANK.
- 7.1.1.7. SHARPVILLE (VUKA TAXI RANK) (Origin), VEREENIGING TAXIDO JUCTION TAXI RANK (Destination) -GPSDMSVVTA1305A1(1001I01001I300050952)FROM SHARPEVILLE (VUKA TAXI RANK) LOAD TURN LEFT INTO DUBULA DRIVE DROP OFF AND LOAD JOIN SEEISO STREET ALONG THE ROUTE DROP OFF AND LOAD TURN LEFT INTO LAGER STREET TURN RIGHT INTO BOY LOUW ROAD PROCEED, AT CORNER BEACONSFIELD AVENUE & VAN RIEBEECK DROP OFF AND LOAD ALONG BEACONSFIELD AVENUE DROP OFF AND LOAD AT CORNER BOTHA STREET & LESLEY AVENUE VOORTREKKER STREET PROCEED TO TAXIDO JUNCTION TAXI RANK DROP OFF AND LOAD AND RETURN BACK BY TURNING RIGHT INTO SENATOR MARKS AVENUE TURN RIGHT INTO BOTHA STREET TURN LEFT INTO BEACONSFIELD AVENUE RETURN BACK THE SAME ROUTE UPTO SHARPEVILLE VUKA TAXI RANK.
- 7.1.1.8. VEREENIGING TAXIDO JUCTION TAXI RANK (Origin), THREE RIVERS SQUARE TAXI RANK (Destination) -GPSDMSVVTA1306(1001I31001IQ00050953)FROM VEREENIGING TAXIDO JUNCTION TAXI RANK LOAD TURN LEFT INTO UNION STREET TURN LEFT INTO VICTORIA STREET TURN LEFT INTO MARIO MILANI STREET DROP OFF AND LOAD PROCEED AND JOIN GENERAL HERTZOG STREET DROP OFF AND LOAD CORNER NILE & G.HERTZOG DROP OFF AND LOAD PROCEED TURN RIGHT INTO HAWTHORN DRIVE DROP OFF AND LOAD PROCEED AND TURN LEFT INTO FLAMINGO ROAD DROP OFF AND LOAD AT CORNER FLAMINGO ROAD & MARIBOU ROAD DROP OFF AND LOAD TURN LEFT INTO MARIBOU ROAD AT FOURWAYS SPAR DROP OFF AND LOAD TURN RIGHT INTO BLACK WOOD STREET ALONG THE ROUTE DROP OFF AND LOAD TURN RIGHT INTO HEFER STREET DROP OFF AND LOAD TURN LEFT INTO RISI STREET DROP OFF AND LOAD TURN LEFT INTO BROCKETT STREET DROP OFF AND LOAD PROCEED TO LIMPOPO STREET DROP OFF AND LOAD TURN LEFT INTO GENERAL HERTZOG DROP OFF AND LOAD TURN RIGHT INTO NILE DRIVE DROP OFF AND LOAD TURN LEFT INTO GENERAL HERTZOG DROP OFF AND LOAD TURN BACK THE SAME ROUTE TO VEREENIGING TAXIDO JUNCTION TAXI RANK PLATFORM 45 & 46.
- 7.1.1.9. SHARPVILLE (VUKA TAXI RANK) (Origin), POWERVILLE TONY TAKE AWAYS TEMPORARY ALLOCATED TAXI RANK (Destination) - GPSDMSVVTA1307(1001I01001I700050954)FROM SHARPEVILLE VUKA TAXI RANK LOAD TURN LEFT INTO DUBULA DRIVE DROP OFF AND LOAD JOIN SEEISO STREET ALONG THE ROUTE DROP OFF AND LOAD PROCEED TO COLENSO STREET DROP OFF AND LOAD TURN LEFT INTO KELVIN STREET DROP OFF AND LOAD TURN RIGHT INTO ROSHERVILLE STREET DROP OFF AND LOAD UP TO POWERVILLE TONY TAKE AWAYS TEMPORARY ALLOCATED TAXI RANK DROP-OFF AND LOAD AND RETURN BACK THE SAME ROUTE TO SHARPEVILLE VUKA TAXI RANK.
- 7.1.1.1 VEREENIGING TAXIDO JUCTION TAXI RANK (Origin), VEREENIGING MAIN TAXI RANK (Destination) -GPSDMSVVTA1308(1001I31001GD00050959)FROM POWERVILLE TONY TAKE AWAYS TEMPORARY ALLOCATED TAXI RANK LOAD TURN LEFT INTO KARIBA STREET DROP OFF AND LOAD TURN RIGHT INTO VAN RIEBEECK STREET DROP OFF AND LOAD TURN RIGHT INTO LEWIS STREET DROP OFF AND LOAD TURN LEFT INTO VOORTREKKER STREET DROP OFF AND LOAD TURN RIGHT INTO BEACONSFIELD AVENUE DROP OFF AND LOAD PROCEED TO VEREENIGING TAXIDO JUNCTION TAXI RANK DROP OFF AND LOAD RETURN BACK BY TURNING LEFT INTO UNION STREET TURN RIGHT INTO LEWIS STREET AND BACK THE SAME ROUTE TO POWERVILLE TONY TAKE AWAYS TEMPORARY ALLOCATED TAXI RANKH

- 7.1.1.1 VEREENIGING TAXIDO JUCTION TAXI RANK (Origin), THREE RIVERS SQUARE TAXI RANK (Destination) -GPSDMSVVTA1309(10011310011000050961)FROM VEREENIGING TAXIDO JUNCTION TAXI RANK PLATFORM 45 & 46 LOAD TURN LEFT INTO UNION STREET TURN LEFT INTO VICTORIA STREET TURN LEFT INTO MARIO MILANI STREET DROP OFF AND LOAD PROCEED AND JOIN GENERAL HERTZOG STREET DROP OFF AND LOAD CORNER NILE & G.HERTZOG DROP OFF AND LOAD PROCEED TURN RIGHT INTO MARIBOU ROAD DROP OFF AND LOAD JOIN VILLIERS ROAD DROP OFF AND LOAD PROCEED AND TURN RIGHT INTO HEIDELBERG ROAD R54 ALONG THE ROUTE DROP OFF AND LOAD AT THE FOLLOWING FARMS: VELDENVLEI DROP OFF AND LOAD, GROENDENNE DROP OFF AND LOAD KOLFONTEIN DROP OFF AND LOAD RABERSDAL & GOEIEHOEK FARM DROP OFF AND LOAD, BLOEMENDAL DROP OFF AND LOAD, RUSOORD KRUGER DROP OFF AND LOAD & BALTON DROP OFF AND LOAD AND RETURN BACK THE SAME ROUTE TO THREE RIVERS SQUARE TAXI RANK DROP OFF AND LOAD BACK TO VEREENIGING TAXIDO JUNCTION TAXI RANK PLATFORM 45 & 46.
- 7.1.1.1 SHARPVILLE (VUKA TAXI RANK) (Origin), RESIDENSIA TEMPORARY ALLOCATED TAXI RANK (Destination) -GPEMMSVVTA1313A2(1001I01001HT00051494)FROM SHARPEVILLE (VUKA TAXI RANK) LOAD TURN LEFT INTO DUBULA DRIVE DROP OFF AND LOAD JOIN SEEISO STREET ALONG THE ROUTE DROP OFF AND LOAD TURN LEFT INTO RAMOKHOASE STREET JOIN GOVAN MBEKI ROAD DROP OFF AND LOAD TURN RIGHT INTO ANDRIES POTGIETER STREET TURN LEFT INTO R28 PROCEED AND TURN RIGHT INTO FRIKKIE MEYER BLVD. EXTENSION JOIN MOSHOESHOE STREET DROP OFF AND LOAD ALONG THE ROUTE TURN RIGHT INTO HOUTKOP ROAD AND LEFT INTO LEBOHANG MAHATA STREET ALONG THE ROUTE AT THE FOLLOWING POINTS KWAGGASTROOM STATION DROP OFF AND LOAD, EATONSIDE STATION DROP OFF AND LOAD AND JOIN EASTERN BYPASS AT RESIDENSIA STATION DROP OFF AND LOAD ANS JOIN SEBE STREET INTO RESIDENSIA TEMPORARY ALLOCATED TAXI RANK AND BACK THE SAME ROUTE TO SHARPEVILLE VUKA TAXI RANK
- 7.1.1.1 SHARPVILLE (VUKA TAXI RANK) (Origin), BOPHELONG SUPERMAKERT TEMPORARY ALLOCATED TAXI RANK (Destination) - GPSDMSVVTA1312(1001I01001J000051495)FROM SHARPEVILLE VUKA TAXI RANK LOAD TURN LEFT INTO DUBULA DRIVE ALONG THE ROUTE DROP OFF AND LOAD JOIN SEEISO ALONG THE ROUTE DROP OFF AND LOAD TURN LEFT INTO RAMOKHOASE JOIN GORVEN MBEKI DRIVE ALONG THE ROUTE DROP OFF AND LOAD TURN LEFT INTO ANDRIES POTGIETER STREET AND TURN RIGHT INTO DELFOS STREET PROCEED STRAIGHT ALONG THE ROUTE DROP OFF AND LOAD TURN LEFT INTO NELSON MANDELA DRIVE TURN LEFT INTO CURRIE STREET INTO BOPHELONG SUPERMARKET TEMPORARY ALLOCATED TAXI RANK DROP OFF AND LOAD RETURN AND RETURN BACK THE SAME ROUTE TO SHARPEVILLE VUKA TAXI RANK.
- 7.1.1.1 SHARPVILLE (VUKA TAXI RANK) (Origin), RESIDENSIA TEMPORARY ALLOCATED TAXI RANK (Destination) -GPEMMSVVTA1313(1001101001HT00051496)FROM SHARPEVILLE VUKA TAXI RANK LOAD TURN LEFT INTO DUBULA DRIVE DROP OFF AND LOAD JOIN SEEISO STREET ALONG THE ROUTE DROP OFF AND LOAD TURN LEFT INTO RAMOKHOASE STREET JOIN GOVAN MBEKI ROAD DROP OFF AND LOAD TURN RIGHT INTO ANDRIES POTGIETER STREET TURN LEFT INTO R28 PROCEED AND TURN RIGHT INTO FRIKKIE MEYER BLVD. EXTENSION JOIN MOSHOESHOE STREET DROP OFF AND LOAD ALONG THE ROUTE TURN LEFT INTO ZONE 14 SHOPPING COMPLEX ALONG THE ROUTE DROP OFF AND LOAD TURN RIGHT AND TURN LEFT INTO ZONE 13 PROCEED STRAIGHT AND TURN RIGHT INTO LEROTHODI STREET PROCEED AND TURN LEFT INTO MOSHOESHOE ROAD PROCEED AND TURN RIGHT INTO WESSELS MOTA STREET PROCEED STRAIGHT AND TURN LEFT INTO VILAKAZI STREET ALONG THE ROUTE DROP OFF AND LOAD AND TURN RIGHT INTO VAN DER MERWE STREET PROCEED AND TURN LEFT INTO SEBE STREET INTO RESIDENSIA TEMPORARY ALLOCATED TAXI RANK AND BACK THE SAME ROUTE TO SHARPEVILLE VUKA TAXI RANK.
- 7.1.1.1 SHARPVILLE (VUKA TAXI RANK) (Origin), RESIDENSIA TEMPORARY ALLOCATED TAXI RANK (Destination) -GPEMMSVVTA1313A1(1001I01001HT00051497)FROM SHARPEVILLE VUKA TAXI RANK LOAD TURN LEFT INTO DUBULA DRIVE DROP OFF AND LOAD JOIN SEEISO STREET ALONG THE ROUTE DROP OFF AND LOAD TURN LEFT INTO RAMOKHOASE STREET JOIN GOVAN MBEKI ROAD DROP OFF AND LOAD TURN RIGHT INTO ANDRIES POTGIETER STREET TURN LEFT INTO R28 PROCEED AND TURN RIGHT INTO FRIKKIE MEYER BLVD. EXTENSION JOIN MOSHOESHOE STREET DROP OFF AND LOAD ALONG THE ROAD TURN RIGHT INTO ADAMS ROAD ALONG THE ROUTE DROP OFF AND LOAD TURN RIGHT INTO UNION ROAD DROP OFF AND LOAD UNTIL TO RESIDENSIA TEMPORARY ALLOCATED TAXI RANK AND BACK THE SAME ROUTE TO SHARPEVILLE VUKA TAXI RANK.
- 7.1.1.1 POWERVILLE TONY TAKE AWAYS TEMPORARY ALLOCATED TAXI RANK (Origin), VEREENIGING TAXIDO JUCTION TAXI RANK (Destination) - GPSDMSVVTA1306A(1001I71001I300050956)FROM POWERVILLE TONY TAKE AWAYS TEMPORARY ALLOCATED TAXI RANK LOAD TURN LEFT INTO KARIBA STREET DROP OFF AND LOAD TURN RIGHT INTO VAN RIEBEECK STREET DROP OFF AND LOAD TURN LEFT INTO LEWIS STREET DROP OFF AND LOAD TURN LEFT INTO VOORTREKKER STREET DROP OFF AND LOAD TURN RIGHT INTO BEACONSFIELD AVENUE DROP OFF AND LOAD PROCEED TO VEREENIGING TAXIDO JUNCTION TAXI RANK DROP OFF AND LOAD RETURN BACK BY TURNING LEFT INTO UNION STREET TURN RIGHT INTO LEWIS STREET AND BACK THE SAME ROUTE TO POWERVILLE TONY TAKE AWAYS TEMPORARY ALLOCATED TAXI RANKH

- 7.1.1.1 VEREENING TAXIDO JUNCTION TAXI RANK (PLATFORM 47, 48 & 49) (Origin), THREE RIVERS SQUARE TAXI RANK (Destination) - GPSDMSVVTA1310(1001l21001lQ00051501)FROM VEREENIGING TAXIDO JUNCTION TAXI RANK PLATFORM 45 & 46 LOAD TURN LEFT INTO UNION STREET TURN LEFT INTO VICTORIA STREET TURN LEFT INTO MARIO MILANI STREET DROP OFF AND LOAD PROCEED AND JOIN GENERAL HERTZOG STREET DROP OFF AND LOAD CORNER NILE & G.HERTZOG DROP OFF AND LOAD PROCEED TURN RIGHT INTO MARIBOU ROAD DROP OFF AND LOAD JOIN VILLIERS ROAD DROP OFF AND LOAD AT UITVLUGT PROCEED JOIN BALFOUR ROAD DROP OFF AND LOAD PROCEED TO BLESBOK SPRUIT DROP OFF AND LOAD, VLAKFONTEIN DROP OFF AND LOAD, PANVLEI DROP OFF AND LOAD & HARTEBEESFONTEIN DROP OFF AND LOAD RETURN BACK THE SAME ROUTE TO THREE RIVERS SQUARE TAXI RANK DROP OFF AND LOAD BACK TO VEREENIGING TAXIDO JUNCTION TAXI RANK PLATFORM 45 & 46.
- 7.1.1.1 VEREENIGING TAXIDO JUCTION TAXI RANK (Origin), THREE RIVERS SQUARE TAXI RANK (Destination) -GPSDMSVVTA1311(1001I31001IQ00051503)FROM VEREENIGING TAXIDO JUNCTION TAXI RANK PLATFORM 45 & 46 LOAD TURN LEFT INTO UNION STREET TURN LEFT INTO VICTORIA STREET TURN LEFT INTO MARIO MILANI STREET DROP OFF AND LOAD PROCEED AND JOIN GENERAL HERTZOG STREET DROP OFF AND LOAD CORNER NILE & G.HERTZOG DROP OFF AND LOAD PROCEED TURN RIGHT INTO MARIBOU ROAD DROP OFF AND LOAD JOIN VILLIERS ROAD DROP OFF AND LOAD PROCEED AND TURN RIGHT INTO HEIDELBERG ROAD R54 ALONG THE ROUTE DROP OFF AND LOAD AT THE FOLLOWING FARMS: VELDENVLEI DROP OFF AND LOAD, GROENDENNE DROP OFF AND LOAD KOLFONTEIN DROP OFF AND LOAD RABERSDAL & GOEIEHOEK FARM DROP OFF AND LOAD, BLOEMENDAL DROP OFF AND LOAD, RUSOORD KRUGER DROP OFF AND LOAD & BALTON DROP OFF AND LOAD AND RETURN BACK THE SAME ROUTE TO THREE RIVERS SQUARE TAXI RANK DROP OFF AND LOAD BACK TO VEREENIGING TAXIDO JUNCTION TAXI RANK PLATFORM 45 & 46.
- 7.1.1.1 Tshepiso Taxi Rank (Tshepiso) (Origin), POWERVILLE TONY TAKE AWAYS TEMPORARY ALLOCATED TAXI RANK (Destination) - GPSDMSVVTA1316(10001010011700051506)FROM TSHEPISO TEMPORARY ALLOCATED TAXI RANK LOAD TURN RIGHT INTO GORVEN MBEKI ROAD ALONG THE ROUTE DROP OFF AND LOAD TURN LEFT INTO MAREKA STREET ALONG THE ROUTE DROP OFF AND LOAD TURN RIGHT INTO BOY LOUW ROAD AT CORNER LAGER STREET AND BOY LOUW ROAD DROP OFF AND LOAD TURN LEFT INTO LAGER STREET TURN LEFT INTO COLENSO STREET DROP OFF AND LOAD TURN LEFT INTO KELVIN STREET DROP OFF AND LOAD TURN RIGHT INTO ROSHERVILLE STREET DROP OFF AND LOAD UP TO POWERVILLE TONY TAKE AWAYS TEMPORARY ALLOCATED TAXI RANK DROP-OFF AND LOAD AND RETURN BACK THE SAME ROUTE TO TSHEPISO TEMPORARY ALLOCATED TAXI RANK.
- 7.1.1.2 Tshepiso Taxi Rank (Tshepiso) (Origin), VEREENIGING TAXIDO JUCTION TAXI RANK (Destination) -GPSDMSVVTA1314(10001010011300051507)FROM TSHEPISO TEMPORARY ALLOCATED TAXI RANK LOAD TURN RIGHT INTO GORVEN MBEKI ROAD ALONG THE ROUTE DROP OFF AND LOAD TURN LEFT INTO MAREKA STREET ALONG THE ROUTE DROP OFF AND LOAD TURN RIGHT INTO BOY LOUW ROAD AT CORNER LAGER STREET AND BOY LOUW ROAD DROP OFF AND LOAD JOIN BEACONSFIELD AVENUE AT CORNER BEACONSFIELD AVENUE & VAN RIEBEECK DROP OFF AND LOAD ALONG BEACONSFIELD AVENUE DROP OFF AND LOAD AT CORNER BOTHA STREET & BEACONSFIELD DROP OFF AND LOAD ALONG DROP OFF AND LOAD VOORTREKKER STREET & BEACONSFIELD DROP OFF AND LOAD PROCEED TO TAXIDO JUNCTION TAXI RANK DROP OFF AND LOAD AND RETURN BACK BY TURNING RIGHT INTO SENATOR MARKS AVENUE TURN RIGHT INTO BOTHA STREET TURN LEFT INTO BEACONSFIELD AVENUE RETURN BACK THE SAME ROUTE TO TSHEPISO TEMPORARY ALLOCATED TAXI RANK.
- 7.1.1.2 Tshepiso Taxi Rank (Tshepiso) (Origin), VANDERBIJLPARK CIVIC CENTRE TAXI RANK (Destination) -GPSDMSVVTA1315(1000101001IT00051508)FROM TSHEPISO TEMPORARY ALLOCATED TAXI RANK LOAD TURN LEFT INTO GORVEN MBEKI ROAD ALONG THE ROUTE DROP OFF AND LOAD TURN RIGHT INTO ANDRIES POTGIETER STREET ALONG THE ROUTE DROP OFF AND LOAD JOIN GAVENDISH STREET ALONG THE ROUTE DROP OFF AND LOAD TURN RIGHT INTO BOY LOUW STREET PROCEED TURN LEFT INTO MAREKA STREET ALONG THE ROUTE DROP OFF AND LOAD TURN LEFT INTO ANDRIES POTGIETER STREET TURN RIGHT INTO COLONEL GORDON STREET TURN LEFT INTO VAAL UNIVERSITY OF TECHNOLOGY TAXI RANK DROP-OFF AND LOAD TURN RIGHT INTO COLONEL GORDON STREET TURN LEFT INTO ANDRIES POTGIETER STREET TURN LEFT INTO PLAYFAIR BLVD / EDISON BLVD DROP OFF AND LOAD TURN RIGHT INTO LIVINGSTONE BLVD DROP OFF AND LOAD TURN LEFT INTO HANS STRIJDOM STREET DROP-OFF AND LOAD AT VANDERBIJLPARK CIVIC CENTRE TAXI RANK TURN LEFT INTO GENERAL SMUTS STREET PROCEED TO PLAYFAIR BLVD/EDISON BLVD AND BACK THE SAME ROUTE TO TSHEPISO TEMPORARY ALLOCATED TAXI RANK.
- 7.1.1.2 Tshepiso Taxi Rank (Tshepiso) (Origin), VEREENIGING TAXIDO JUCTION TAXI RANK (Destination) -GPSDMSVVTA1314A1(10001O1001I300051509)FROM TSHEPISO TEMPORARY ALLOCATED TAXI RANK LOAD TURN LEFT INTO GORVEN MBEKI ROAD ALONG THE ROUTE DROP OFF AND LOAD TURN RIGHT INTO ANDRIES POTGIETER STREET ALONG THE ROUTE DROP OFF AND LOAD JOIN GAVENDISH STREET DROP OFF AND LOAD TURN RIGHT INTO BOY LOUW ROAD AT CORNER LAGER STREET AND BOY LOUW ROAD DROP OFF AND LOAD JOIN BEACONSFIELD AVENUE AT CORNER BEACONSFIELD AVENUE & VAN RIEBEECK DROP OFF AND LOAD ALONG BEACONSFIELD AVENUE DROP OFF AND LOAD AT CORNER BOTHA STREET & BEACONSFIELD DROP OFF AND LOAD LESLEY AVENUE & BEACONSFIELD DROP OFF AND LOAD

VOORTREKKER STREET & BEACONSFIELD DROP OFF AND LOAD PROCEED TO TAXIDO JUNCTION TAXI RANK DROP OFF AND LOAD AND RETURN BACK BY TURNING RIGHT INTO SENATOR MARKS AVENUE TURN RIGHT INTO BOTHA STREET TURN LEFT INTO BEACONSFIELD AVENUE RETURN BACK THE SAME ROUTE TO TSHEPISO TEMPORARY ALLOCATED TAXI RANK.

7.1.1.2 Tshepiso Taxi Rank (Tshepiso) (Origin), POWERVILLE TONY TAKE AWAYS TEMPORARY ALLOCATED TAXI RANK (Destination) - GPSDMSVVTA1316A1(10001010011700051510)FROM TSHEPISO TEMPORARY ALLOCATED TAXI RANK LOAD TURN LEFT INTO GORVEN MBEKI ROAD ALONG THE ROUTE DROP OFF AND LOAD TURN RIGHT INTO ANDRIES POTGIETER STREET ALONG THE ROUTE DROP OFF AND LOAD JOIN GAVENDISH STREET DROP OFF AND LOAD TURN RIGHT INTO BOY LOUW ROAD AT CORNER LAGER STREET AND BOY LOUW ROAD DROP OFF TURN RIGHT INTO LAGER STREET TURN LEFT INTO COLENSO STREET DROP OFF AND LOAD TURN RIGHT INTO LAGER STREET TURN LEFT INTO ROSHERVILLE STREET DROP OFF AND LOAD UP TO POWERVILLE TONY TAKE AWAYS TEMPORARY ALLOCATED TAXI RANK DROP-OFF AND LOAD AND RETURN BACK THE SAME ROUTE TO TSHEPISO TEMPORARY ALLOCATED TAXI RANK.

1) AOGPGP0121684 2) T.J MAKIBINYANE 6808085498087 1	 3605 RAMAKAU STREET, SHARPEVILLE, VEREENIGING, 1928 Sharpeville Vereeniging Vanderbijlpark Taxi Association
4) LGPGP0110653 Amendment of Route6)	5) 1 x 14 (Seating) Gazette Number: GPGWR280(MBT APPLICATIONS) (08 May 2017)

- 7.1.) Proposed List of Routes
- 7.1.1.) Minibus taxi-type service
- 7.1.1.1. Tshepiso Taxi Rank (Tshepiso) (Origin), VEREENIGING TAXIDO JUCTION TAXI RANK (Destination) -GPSDMSVVTA1314A1(10001010011300051509)FROM TSHEPISO TEMPORARY ALLOCATED TAXI RANK LOAD TURN LEFT INTO GORVEN MBEKI ROAD ALONG THE ROUTE DROP OFF AND LOAD TURN RIGHT INTO ANDRIES POTGIETER STREET ALONG THE ROUTE DROP OFF AND LOAD JOIN GAVENDISH STREET DROP OFF AND LOAD TURN RIGHT INTO BOY LOUW ROAD AT CORNER LAGER STREET AND BOY LOUW ROAD DROP OFF AND LOAD JOIN BEACONSFIELD AVENUE AT CORNER BEACONSFIELD AVENUE & VAN RIEBEECK DROP OFF AND LOAD ALONG BEACONSFIELD AVENUE AT CORNER BEACONSFIELD AVENUE & VAN RIEBEECK DROP OFF AND LOAD ALONG BEACONSFIELD AVENUE DROP OFF AND LOAD AT CORNER BOTHA STREET & BEACONSFIELD DROP OFF AND LOAD LESLEY AVENUE & BEACONSFIELD DROP OFF AND LOAD VOORTREKKER STREET & BEACONSFIELD DROP OFF AND LOAD PROCEED TO TAXIDO JUNCTION TAXI RANK DROP OFF AND LOAD AND RETURN BACK BY TURNING RIGHT INTO SENATOR MARKS AVENUE TURN RIGHT INTO BOTHA STREET TURN LEFT INTO BEACONSFIELD AVENUE RETURN BACK THE SAME ROUTE TO TSHEPISO TEMPORARY ALLOCATED TAXI RANK.
- 7.1.1.2. Tshepiso Taxi Rank (Tshepiso) (Origin), POWERVILLE TONY TAKE AWAYS TEMPORARY ALLOCATED TAXI RANK (Destination) GPSDMSVVTA1316A1(10001O10011700051510)FROM TSHEPISO TEMPORARY ALLOCATED TAXI RANK LOAD TURN LEFT INTO GORVEN MBEKI ROAD ALONG THE ROUTE DROP OFF AND LOAD TURN RIGHT INTO ANDRIES POTGIETER STREET ALONG THE ROUTE DROP OFF AND LOAD JOIN GAVENDISH STREET DROP OFF AND LOAD TURN RIGHT INTO BOY LOUW ROAD AT CORNER LAGER STREET AND BOY LOUW ROAD DROP OFF TURN RIGHT INTO LAGER STREET TURN LEFT INTO COLENSO STREET DROP OFF AND LOAD TURN LEFT INTO KELVIN STREET DROP OFF AND LOAD TURN RIGHT INTO BOY OFF AND LOAD TURN RIGHT INTO ROSHERVILLE STREET DROP OFF AND LOAD TURN RIGHT INTO KELVIN STREET DROP OFF AND LOAD TURN RIGHT INTO POWERVILLE TONY TAKE AWAYS TEMPORARY ALLOCATED TAXI RANK DROP-OFF AND LOAD AND RETURN BACK THE SAME ROUTE TO TSHEPISO TEMPORARY ALLOCATED TAXI RANK.
- 7.1.1.3. Tshepiso Taxi Rank (Tshepiso) (Origin), VEREENIGING TAXIDO JUCTION TAXI RANK (Destination) -GPSDMSVVTA1314(10001010011300051507)FROM TSHEPISO TEMPORARY ALLOCATED TAXI RANK LOAD TURN RIGHT INTO GORVEN MBEKI ROAD ALONG THE ROUTE DROP OFF AND LOAD TURN LEFT INTO MAREKA STREET ALONG THE ROUTE DROP OFF AND LOAD TURN RIGHT INTO BOY LOUW ROAD AT CORNER LAGER STREET AND BOY LOUW ROAD DROP OFF AND LOAD JOIN BEACONSFIELD AVENUE AT CORNER BEACONSFIELD AVENUE & VAN RIEBEECK DROP OFF AND LOAD ALONG BEACONSFIELD AVENUE DROP OFF AND LOAD AT CORNER BOTHA STREET & BEACONSFIELD DROP OFF AND LOAD LOAD JOIN DROP OFF AND LOAD LOAD JOIN DROP OFF AND LOAD ALONG BEACONSFIELD AVENUE & BEACONSFIELD DROP OFF AND LOAD VOORTREKKER STREET & BEACONSFIELD DROP OFF AND LOAD PROCEED TO TAXIDO JUNCTION TAXI RANK DROP OFF AND LOAD AND RETURN BACK BY TURNING RIGHT INTO SENATOR MARKS AVENUE TURN RIGHT INTO BOTHA STREET TURN LEFT INTO BEACONSFIELD AVENUE RETURN BACK THE SAME ROUTE TO TSHEPISO TEMPORARY ALLOCATED TAXI RANK.
- 7.1.1.4. Tshepiso Taxi Rank (Tshepiso) (Origin), VANDERBIJLPARK CIVIC CENTRE TAXI RANK (Destination) -GPSDMSVVTA1315(1000101001IT00051508)FROM TSHEPISO TEMPORARY ALLOCATED TAXI RANK LOAD TURN LEFT INTO GORVEN MBEKI ROAD ALONG THE ROUTE DROP OFF AND LOAD TURN RIGHT INTO ANDRIES POTGIETER STREET ALONG THE ROUTE DROP OFF AND LOAD JOIN GAVENDISH STREET ALONG THE ROUTE DROP OFF AND LOAD TURN RIGHT INTO BOY LOUW STREET PROCEED TURN LEFT INTO MAREKA STREET ALONG THE ROUTE DROP OFF AND LOAD TURN LEFT INTO ANDRIES POTGIETER STREET TURN RIGHT INTO COLONEL GORDON STREET TURN LEFT INTO VAAL UNIVERSITY OF TECHNOLOGY TAXI RANK DROP-OFF AND LOAD TURN RIGHT INTO COLONEL GORDON STREET TURN LEFT INTO ANDRIES POTGIETER STREET TURN

LEFT INTO PLAYFAIR BLVD / EDISON BLVD DROP OFF AND LOAD TURN RIGHT INTO LIVINGSTONE BLVD DROP OFF AND LOAD TURN LEFT INTO HANS STRIJDOM STREET DROP-OFF AND LOAD AT VANDERBIJLPARK CIVIC CENTRE TAXI RANK TURN LEFT INTO GENERAL SMUTS STREET PROCEED TO PLAYFAIR BLVD/EDISON BLVD AND BACK THE SAME ROUTE TO TSHEPISO TEMPORARY ALLOCATED TAXI RANK.

- 7.1.1.5. VEREENIGING TAXIDO JUCTION TAXI RANK (Origin), THREE RIVERS SQUARE TAXI RANK (Destination) -GPSDMSVVTA1311(1001I31001IQ00051503)FROM VEREENIGING TAXIDO JUNCTION TAXI RANK PLATFORM 45 & 46 LOAD TURN LEFT INTO UNION STREET TURN LEFT INTO VICTORIA STREET TURN LEFT INTO MARIO MILANI STREET DROP OFF AND LOAD PROCEED AND JOIN GENERAL HERTZOG STREET DROP OFF AND LOAD CORNER NILE & G.HERTZOG DROP OFF AND LOAD PROCEED TURN RIGHT INTO MARIBOU ROAD DROP OFF AND LOAD JOIN VILLIERS ROAD DROP OFF AND LOAD PROCEED AND TURN RIGHT INTO HEIDELBERG ROAD R54 ALONG THE ROUTE DROP OFF AND LOAD AT THE FOLLOWING FARMS: VELDENVLEI DROP OFF AND LOAD, GROENDENNE DROP OFF AND LOAD KOLFONTEIN DROP OFF AND LOAD RABERSDAL & GOEIEHOEK FARM DROP OFF AND LOAD, BLOEMENDAL DROP OFF AND LOAD, RUSOORD KRUGER DROP OFF AND LOAD & BALTON DROP OFF AND LOAD AND RETURN BACK THE SAME ROUTE TO THREE RIVERS SQUARE TAXI RANK DROP OFF AND LOAD BACK TO VEREENIGING TAXIDO JUNCTION TAXI RANK PLATFORM 45 & 46.
- 7.1.1.6. VEREENING TAXIDO JUNCTION TAXI RANK (PLATFORM 47, 48 & 49) (Origin), THREE RIVERS SQUARE TAXI RANK (Destination) - GPSDMSVVTA1310(1001l21001lQ00051501)FROM VEREENIGING TAXIDO JUNCTION TAXI RANK PLATFORM 45 & 46 LOAD TURN LEFT INTO UNION STREET TURN LEFT INTO VICTORIA STREET TURN LEFT INTO MARIO MILANI STREET DROP OFF AND LOAD PROCEED AND JOIN GENERAL HERTZOG STREET DROP OFF AND LOAD CORNER NILE & G.HERTZOG DROP OFF AND LOAD PROCEED TURN RIGHT INTO MARIBOU ROAD DROP OFF AND LOAD JOIN VILLIERS ROAD DROP OFF AND LOAD AT UITVLUGT PROCEED JOIN BALFOUR ROAD DROP OFF AND LOAD PROCEED TO BLESBOK SPRUIT DROP OFF AND LOAD, VLAKFONTEIN DROP OFF AND LOAD, PANVLEI DROP OFF AND LOAD & HARTEBEESFONTEIN DROP OFF AND LOAD RETURN BACK THE SAME ROUTE TO THREE RIVERS SQUARE TAXI RANK DROP OFF AND LOAD BACK TO VEREENIGING TAXIDO JUNCTION TAXI RANK PLATFORM 45 & 46.
- 7.1.1.7. SHARPVILLE (VUKA TAXI RANK) (Origin), RESIDENSIA TEMPORARY ALLOCATED TAXI RANK (Destination) -GPEMMSVVTA1313A1(1001I01001HT00051497)FROM SHARPEVILLE VUKA TAXI RANK LOAD TURN LEFT INTO DUBULA DRIVE DROP OFF AND LOAD JOIN SEEISO STREET ALONG THE ROUTE DROP OFF AND LOAD TURN LEFT INTO RAMOKHOASE STREET JOIN GOVAN MBEKI ROAD DROP OFF AND LOAD TURN RIGHT INTO ANDRIES POTGIETER STREET TURN LEFT INTO R28 PROCEED AND TURN RIGHT INTO FRIKKIE MEYER BLVD. EXTENSION JOIN MOSHOESHOE STREET DROP OFF AND LOAD ALONG THE ROAD TURN RIGHT INTO ADAMS ROAD ALONG THE ROUTE DROP OFF AND LOAD TURN RIGHT INTO UNION ROAD DROP OFF AND LOAD UNTIL TO RESIDENSIA TEMPORARY ALLOCATED TAXI RANK AND BACK THE SAME ROUTE TO SHARPEVILLE VUKA TAXI RANK.
- 7.1.1.8. Tshepiso Taxi Rank (Tshepiso) (Origin), POWERVILLE TONY TAKE AWAYS TEMPORARY ALLOCATED TAXI RANK (Destination) - GPSDMSVVTA1316(10001010011700051506)FROM TSHEPISO TEMPORARY ALLOCATED TAXI RANK LOAD TURN RIGHT INTO GORVEN MBEKI ROAD ALONG THE ROUTE DROP OFF AND LOAD TURN LEFT INTO MAREKA STREET ALONG THE ROUTE DROP OFF AND LOAD TURN RIGHT INTO BOY LOUW ROAD AT CORNER LAGER STREET AND BOY LOUW ROAD DROP OFF AND LOAD TURN LEFT INTO LAGER STREET TURN LEFT INTO COLENSO STREET DROP OFF AND LOAD TURN LEFT INTO KELVIN STREET DROP OFF AND LOAD TURN RIGHT INTO ROSHERVILLE STREET DROP OFF AND LOAD UP TO POWERVILLE TONY TAKE AWAYS TEMPORARY ALLOCATED TAXI RANK DROP-OFF AND LOAD AND RETURN BACK THE SAME ROUTE TO TSHEPISO TEMPORARY ALLOCATED TAXI RANK.
- 7.1.1.9. SHARPVILLE (VUKA TAXI RANK) (Origin), VANDERBIJLPARK CIVIC CENTRE TAXI RANK (Destination) -GPSDMSVVTA1301(1001101001IT00050940)FROM SHARPEVILLE (VUKA TAXI RANK) LOAD TURN RIGHT INTO DUBULA DRIVE DROP OFF AND LOAD TURN LEFT INTO NHLAPO STREET DROP OFF AND LOAD TURN RIGHT INTO ZWANE STREET DROP OFF AND LOAD TURN LEFT INTO HULWANA STREET ALONG THE ROUTE DROP OFF AND LOAD TURN RIGHT INTO MAREKA STREET DROP OFF AND LOAD TURN RIGHT INTO RAMOKHOASE STREET ALONG THE ROUTE DROP OFF AND LOAD TURN RIGHT INTO SEEISO STREET ALONG THE ROUTE DROP OFF AND LOAD TURN LEFT INTO DUBULA DRIVE DROP OFF AND LOAD TURN RIGHT INTO ASCOT ROAD DROP OFF AND LOAD TURN RIGHT INTO BARRAGE ROAD (R42) DROP OFF AND LOAD TURN LEFT INTO ANDRIES POTGIETER STREET TURN RIGHT INTO COLONEL GORDON STREET TURN LEFT INTO VAAL UNIVERSITY OF TECHNOLOGY TAXI RANK DROP-OFF AND LOAD TURN RIGHT INTO COLONEL GORDON STREET TURN LEFT INTO ANDRIES POTGIETER STREET TURN LEFT INTO PLAYFAIR BLVD / EDISON BLVD DROP OFF AND LOAD TURN RIGHT INTO LIVINGSTONE BLVD DROP OFF AND LOAD TURN LEFT INTO HANS STRIJDOM STREET DROP-OFF AND LOAD AT VANDERBIJLPARK CIVIC CENTRE TAXI RANK TURN LEFT INTO GENERAL SMUTS STREET PROCEED TO PLAYFAIR BLVD/EDISON BLVD AND BACK THE SAME ROUTE TO SHARPEVILLE VUKA TAXI RANK.
- 7.1.1.1 SHARPVILLE (VUKA TAXI RANK) (Origin), VANDERBIJLPARK CIVIC CENTRE TAXI RANK (Destination) -GPSDMSVVTA1301A(1001I01001IT00050941)FROM SHARPEVILLE (VUKA TAXI RANK) LOAD TURN RIGHT INTO

DUBULA DRIVE DROP OFF AND LOAD TURN LEFT INTO NHLAPO STREET DROP OFF AND LOAD TURN RIGHT INTO ZWANE STREET DROP OFF AND LOAD TURN LEFT INTO HULWANA STREET ALONG THE ROUTE DROP OFF AND LOAD TURN RIGHT INTO MAREKA STREET DROP OFF AND LOAD TURN RIGHT INTO RAMOKHOASE STREET ALONG THE ROUTE DROP OFF AND LOAD TURN RIGHT INTO SEEISO STREET ALONG THE ROUTE DROP OFF AND LOAD TURN LEFT INTO DUBULA DRIVE DROP OFF AND LOAD TURN RIGHT INTO ASCOT ROAD DROP OFF AND LOAD AT PICK 'N PAY PROCEED TO ASCOT ROAD TURN RIGHT INTO HENDRIK VAN ECK DROP OFF AND LOAD AT NORTH WEST UNIVERSITY VAAL CAMPUS PROCEED ON HENDRIK VAN ECK BLVD. TURN RIGHT INTO FRIKKIE MEYER BLVD DROP OFF AND LOAD TURN LEFT INTO ROSSINI BLVD CORNER ROSSINI & R42 DROP OFF AND LOAD TURN RIGHT INTO BARRAGE ROAD (R42) TURN LEFT INTO D.F.MALAN STREET DROP OFF AND LOAD TURN RIGHT INTO JAN VAN RIEBEECK BLVD.TURN LEFT INTO D.F.MALAN STREET DROP OFF AND LOAD TURN RIGHT INTO KLASIE HAVENGA STREET TURN RIGHT INTO HANS STRIJDOM STREET DROP-OFF AND LOAD AT VANDERBIJLPARK CIVIC CENTRE TAXI RANK AND RETURN BACK THE SAME ROUTE TO SHARPEVILLE VUKA TAXI RANK.

- 7.1.1.1 SHARPVILLE (VUKA TAXI RANK) (Origin), Arcon Park Taxi Rank (Arcon Park (Lee & Arum) (3) 14h00) (Destination) -GPSDMSVVTA1302(10011010002H00050942)FROM SHARPEVILLE VUKA TAXI RANK LOAD TURN LEFT INTO DUBULA DRIVE JOIN SEEISO STREET ALONG THE ROUTE DROP OFF AND LOAD JOIN LAGER STREET TURN RIGHT INTO BOY-LOUW ROAD TURN LEFT INTO R59 PROCEED TO OFF-RAMP ON TO VAN RIEBEECK ROAD TURN RIGHT INTO VAN RIEBEECK STREET PROCEED AND JOIN LEEUKUIL TURN LEFT INTO CASSINO STREET DROP OFF AND LOAD AT KOPANONG HOSPITAL U-TURN AND RETURN BACK TO LEEUKUIL CROSS R82 JOHANNESBURG ROAD AND JOIN RING ROAD TURN LEFT INTO ARCON PARK CHERCKERS TEMPORARY ALLOCATED TAXI RANK DROP OFF AND LOAD AND RETURN BACK THE SAME ROUTE TO SHARPEVILLE VUKA TAXI RANK.
- 7.1.1.1 SHARPVILLE (VUKA TAXI RANK) (Origin), Arcon Park Taxi Rank (Arcon Park (Lee & Arum) (3) 14h00) (Destination) -GPSDMSVVTA1302A(1001I010002H00050943)FROM SHARPEVILLE VUKA TAXI RANK LOAD TURN LEFT INTO DUBULA DRIVE JOIN SEEISO STREET ALONG THE ROUTE DROP OFF AND LOAD JOIN LAGER STREET TURN RIGHT INTO BOY-LOUW ROAD AT GENERAL SMUTS HIGH SCHOOL DROP OFF AND LOAD TURN LEFT INTO VAN RIEBEECK ALONG THE ROUTE DROP OFF AND LOAD TURN LEFT INTO GENERAL SMUTS ROAD ALONG THE ROUTE DROP OFF AND LOAD TURN LEFT INTO EISENHOWER STREET DROP OFF AND LOAD U-TURN JOIN SPRINGBOK STREET INTO SENATOR ROOD AVENUE DROP OFF AND JOIN CASSIONO STREET AT KOPANONG HOSPITAL DROP OFF AND LOAD PROCEED AND TURN RIGHT INTO LEEUKUIL CROSS R82 JOHANNESBURG ROAD AND JOIN RING ROAD TURN LEFT INTO ARCON PARK CHERCKERS TEMPORARY ALLOCATED TAXI RANK DROP OFF PROCEED TO LEE AVENUE DROP OFF AND LOAD RIGHT INTO ZEA ROAD AND PROCEED TO DAVE NURSE DROP OFF AND LOAD TURN LEFT TO HERBY TAILOR STREET TURN LEFT INTO BENNIE OSLER BACK TO CHERCKERS TEMPORARY ALLOCATED TAXI RANK LOAD AND RETURN BACK THE SAME ROUTE TO SHARPEVILLE VUKA TAXI RANK.
- 7.1.1.1 SHARPVILLE (VUKA TAXI RANK) (Origin), STEEL (Steelpark) (Destination) -GPSDMSVVTA1303(10011010011000050944)FROM SHARPEVILLE VUKA TAXI RANK LOAD TURN LEFT INTO DUBULA DRIVE JOIN SEEISO STREET ALONG THE ROUTE DROP OFF AND LOAD JOIN LAGER STREET TURN RIGHT INTO BOY-LOUW ROAD AT GENERAL SMUTS HIGH SCHOOL DROP OFF AND LOAD TURN LEFT INTO VAN RIEBEECK ALONG THE ROUTE DROP OFF AND LOAD TURN RIGHT AT GENERAL SMUTS STREET ALONG THE ROUTE DROP OFF AND LOAD CROSS R82 JOHANNESBURG ROAD AND JOIN SCHONLAND STREET DROP OFF AND LOAD PROCEED DROP OFF AND LOAD ALONG THE ROUTE TURN LEFT INTO FARRADAY STREET DROP OFF AND LOAD TURN RIGHT INTO R82 JOHANNESBURG ROAD AND TURN RIGHT INTO LEEUWENHOEK AND TURN LEFT INTO BESSEMER STREET ALONG THE ROUTE DROP OFF AND LOAD RETURN BACK THE SAME ROUTE TO R82 JOHANNESBURG ROAD TURN RIGHT TURN RIGHT INTO HOUTKOP WEG ALONG THE ROUTE DROP OFF AND LOAD AND TURN RIGHT INTO STEEL ROAD ALONG THE ROUTE DROP OFF AND LOAD UP UNTIL USCOR TEMPORARY ALLOCATED TAXI RANK RETURN BACK THE SAME ROUTE SHARPEVILLE VUKA TAXI RANK.
- 7.1.1.1 SHARPVILLE (VUKA TAXI RANK) (Origin), Vaal Technikon Taxi Rank (Vaal Triangle Technikon) (Destination) -GPSDMSVVTA1304(1001101000X800050945)FROM SHARPEVILLE (VUKA TAXI RANK) LOAD TURN RIGHT INTO DUBULA DRIVE DROP OFF AND LOAD TURN LEFT INTO NHLAPO STREET DROP OFF AND LOAD TURN RIGHT INTO ZWANE STREET DROP OFF AND LOAD TURN LEFT INTO HULWANA STREET ALONG THE ROUTE DROP OFF AND LOAD TURN RIGHT INTO MAREKA STREET DROP OFF AND LOAD TURN RIGHT INTO RAMOKHOASE STREET ALONG THE ROUTE DROP OFF AND LOAD TURN RIGHT INTO SEEISO STREET ALONG THE ROUTE DROP OFF AND LOAD TURN LEFT INTO DUBULA DRIVE DROP OFF AND LOAD TURN RIGHT INTO ASCOT ROAD DROP OFF AND LOAD TURN RIGHT INTO BARRAGE ROAD (R42) DROP OFF AND LOAD TURN LEFT INTO ANDRIES POTGIETER STREET TURN RIGHT INTO COLONEL GORDON STREET TURN LEFT INTO VANDERBIJLPARK VAAL UNIVERSITY OF TECHNOLOGY TAXI RANK DROP-OFF AND LOAD RETURN BACK THE SAME ROUTE TO SHARPEVILLE VUKA TAXI RANK.
- 7.1.1.1 SHARPVILLE (VUKA TAXI RANK) (Origin), VEREENIGING TAXIDO JUCTION TAXI RANK (Destination) -

GPSDMSVVTA1305(1001I01001I300050949)FROM SHARPEVILLE (VUKA TAXI RANK) LOAD TURN RIGHT INTO DUBULA DRIVE ALONG THE ROUTE DROP OFF AND LOAD TURN LEFT INTO NHLAPO STREET DROP OFF AND LOAD TURN LEFT INTO ZWANE STREET DROP OFF AND LOAD TURN RIGHT PASS CLINIC, POLICE STATION, POST OFFICE, PRECINCT, SHOPPING CENTRE AND LIBRARY DROP OFF AND LOAD TURN RIGHT INTO SEEISO STREET ALONG THE ROUTE DROP OFF AND LOAD TURN LEFT INTO LAGER STREET TURN RIGHT INTO SEEISO STREET ALONG THE ROUTE DROP OFF AND LOAD TURN LEFT INTO LAGER STREET TURN RIGHT INTO BOY LOUW ROAD PROCEED, AT CORNER BEACONSFIELD AVENUE & VAN RIEBEECK DROP OFF AND LOAD ALONG BEACONSFIELD AVENUE DROP OFF AND LOAD AT CORNER BOTHA STREET & LESLEY AVENUE VOORTREKKER STREET PROCEED TO TAXIDO JUNCTION TAXI RANK DROP OFF AND LOAD AND RETURN BACK BY TURNING RIGHT INTO SENATOR MARKS AVENUE TURN RIGHT INTO BOTHA STREET TURN LEFT INTO BEACONSFIELD AVENUE RETURN BACK THE SAME ROUTE UPTO SEEISO STREET TURN RIGHT INTO SETLHATLHOLE STREET DROP OFF AND LOAD TURN RIGHT INTO KHABASHEANE STREET DROP OFF AND LOAD TURN RIGHT INTO MILAPO STREET DROP OFF AND LOAD TURN RIGHT INTO MILAPO STREET DROP OFF AND LOAD TURN RIGHT INTO MILAPO STREET DROP OFF AND LOAD TURN RIGHT INTO MILAPO STREET DROP OFF AND LOAD TURN LEFT INTO SHARPEVILLE VUKA TAXI RANK DROP OFF AND LOAD.

- 7.1.1.1 SHARPVILLE (VUKA TAXI RANK) (Origin), VEREENIGING TAXIDO JUCTION TAXI RANK (Destination) -GPSDMSVVTA1305A(1001I01001I300050951)FROM SHARPEVILLE STADIUM TEMPORARY ALLOCATED TAXI RANK LOAD JOIN MAREKA STREET DROP OFF AND LOAD TURN RIGHT INTO RAMOKHOASE STREET ALONG THE ROUTE DROP OFF AND LOAD TURN LEFT INTO SEEISO STREET DROP OFF AND LOAD TURN LEFT INTO LAGER STREET TURN RIGHT INTO BOY LOUW ROAD PROCEED, AT CORNER BEACONSFIELD AVENUE & VAN RIEBEECK DROP OFF AND LOAD ALONG BEACONSFIELD AVENUE DROP OFF AND LOAD AT CORNER BOTHA STREET & LESLEY AVENUE VOORTREKKER STREET PROCEED TO TAXIDO JUNCTION TAXI RANK DROP OFF AND LOAD AND RETURN BACK BY TURNING RIGHT INTO SENATOR MARKS AVENUE TURN RIGHT INTO BOTHA STREET TURN LEFT INTO BEACONSFIELD AVENUE RETURN BACK THE SAME ROUTE UPTO SHARPEVILLE STADIUM TEMPORARY ALLOCATED TAXI RANK.
- 7.1.1.1 SHARPVILLE (VUKA TAXI RANK) (Origin), VEREENIGING TAXIDO JUCTION TAXI RANK (Destination) -GPSDMSVVTA1305A1(1001I01001I300050952)FROM SHARPEVILLE (VUKA TAXI RANK) LOAD TURN LEFT INTO DUBULA DRIVE DROP OFF AND LOAD JOIN SEEISO STREET ALONG THE ROUTE DROP OFF AND LOAD TURN LEFT INTO LAGER STREET TURN RIGHT INTO BOY LOUW ROAD PROCEED, AT CORNER BEACONSFIELD AVENUE & VAN RIEBEECK DROP OFF AND LOAD ALONG BEACONSFIELD AVENUE DROP OFF AND LOAD AT CORNER BOTHA STREET & LESLEY AVENUE VOORTREKKER STREET PROCEED TO TAXIDO JUNCTION TAXI RANK DROP OFF AND LOAD AND RETURN BACK BY TURNING RIGHT INTO SENATOR MARKS AVENUE TURN RIGHT INTO BOTHA STREET TURN LEFT INTO BEACONSFIELD AVENUE RETURN BACK THE SAME ROUTE UPTO SHARPEVILLE VUKA TAXI RANK.
- 7.1.1.1 VEREENIGING TAXIDO JUCTION TAXI RANK (Origin), THREE RIVERS SQUARE TAXI RANK (Destination) -GPSDMSVVTA1306(1001I31001IQ00050953)FROM VEREENIGING TAXIDO JUNCTION TAXI RANK LOAD TURN LEFT INTO UNION STREET TURN LEFT INTO VICTORIA STREET TURN LEFT INTO MARIO MILANI STREET DROP OFF AND LOAD PROCEED AND JOIN GENERAL HERTZOG STREET DROP OFF AND LOAD CORNER NILE & G.HERTZOG DROP OFF AND LOAD PROCEED TURN RIGHT INTO HAWTHORN DRIVE DROP OFF AND LOAD PROCEED AND TURN LEFT INTO FLAMINGO ROAD DROP OFF AND LOAD AT CORNER FLAMINGO ROAD & MARIBOU ROAD DROP OFF AND LOAD TURN LEFT INTO MARIBOU ROAD AT FOURWAYS SPAR DROP OFF AND LOAD TURN RIGHT INTO BLACK WOOD STREET ALONG THE ROUTE DROP OFF AND LOAD TURN RIGHT INTO HEFER STREET DROP OFF AND LOAD TURN LEFT INTO RISI STREET DROP OFF AND LOAD TURN LEFT INTO BROCKETT STREET DROP OFF AND LOAD PROCEED TO LIMPOPO STREET DROP OFF AND LOAD TURN LEFT INTO GENERAL HERTZOG DROP OFF AND LOAD TURN RIGHT INTO NILE DRIVE DROP OFF AND LOAD TURN LEFT INTO GENERAL HERTZOG DROP OFF AND LOAD TURN RIGHT INTO NILE DRIVE DROP OFF AND LOAD TURN LEFT INTO GENERAL HERTZOG DROP OFF AND LOAD TURN RIGHT INTO NILE DRIVE DROP OFF AND LOAD TURN LEFT INTO GENERAL HERTZOG DROP OFF AND LOAD TURN RIGHT INTO NILE DRIVE DROP OFF AND LOAD TURN LEFT INTO GENERAL HERTZOG DROP OFF AND LOAD TURN RIGHT INTO NILE DRIVE DROP OFF AND LOAD TURN LEFT INTO GENERAL HERTZOG DROP OFF AND LOAD TURN RIGHT INTO NILE DRIVE DROP OFF AND LOAD TURN LEFT INTO GENERAL HERTZOG DROP OFF AND LOAD TURN RIGHT INTO NILE DRIVE DROP OFF AND LOAD IN THREE RIVERS SQUARE TAXI AND RETURN BACK THE SAME ROUTE TO VEREENIGING TAXIDO JUNCTION TAXI RANK PLATFORM 45 & 46.
- 7.1.1.1 SHARPVILLE (VUKA TAXI RANK) (Origin), POWERVILLE TONY TAKE AWAYS TEMPORARY ALLOCATED TAXI RANK (Destination) - GPSDMSVVTA1307(1001I01001I700050954)FROM SHARPEVILLE VUKA TAXI RANK LOAD TURN LEFT INTO DUBULA DRIVE DROP OFF AND LOAD JOIN SEEISO STREET ALONG THE ROUTE DROP OFF AND LOAD PROCEED TO COLENSO STREET DROP OFF AND LOAD TURN LEFT INTO KELVIN STREET DROP OFF AND LOAD TURN RIGHT INTO ROSHERVILLE STREET DROP OFF AND LOAD UP TO POWERVILLE TONY TAKE AWAYS TEMPORARY ALLOCATED TAXI RANK DROP-OFF AND LOAD AND RETURN BACK THE SAME ROUTE TO SHARPEVILLE VUKA TAXI RANK.
- 7.1.1.2 POWERVILLE TONY TAKE AWAYS TEMPORARY ALLOCATED TAXI RANK (Origin), VEREENIGING TAXIDO JUCTION TAXI RANK (Destination) - GPSDMSVVTA1306A(1001I71001I300050956)FROM POWERVILLE TONY TAKE AWAYS TEMPORARY ALLOCATED TAXI RANK LOAD TURN LEFT INTO KARIBA STREET DROP OFF AND LOAD TURN RIGHT INTO VAN RIEBEECK STREET DROP OFF AND LOAD TURN LEFT INTO LEWIS STREET DROP OFF AND LOAD TURN LEFT INTO VOORTREKKER STREET DROP OFF AND LOAD TURN RIGHT INTO BEACONSFIELD AVENUE DROP OFF AND LOAD PROCEED TO VEREENIGING TAXIDO JUNCTION TAXI RANK DROP OFF AND LOAD RETURN BACK BY TURNING LEFT INTO UNION STREET TURN RIGHT INTO LEWIS STREET AND BACK

THE SAME ROUTE TO POWERVILLE TONY TAKE AWAYS TEMPORARY ALLOCATED TAXI RANKH

- 7.1.1.2 VEREENIGING TAXIDO JUCTION TAXI RANK (Origin), VEREENIGING MAIN TAXI RANK (Destination) -GPSDMSVVTA1308(1001I31001GD00050959)FROM POWERVILLE TONY TAKE AWAYS TEMPORARY ALLOCATED TAXI RANK LOAD TURN LEFT INTO KARIBA STREET DROP OFF AND LOAD TURN RIGHT INTO VAN RIEBEECK STREET DROP OFF AND LOAD TURN RIGHT INTO LEWIS STREET DROP OFF AND LOAD TURN LEFT INTO VOORTREKKER STREET DROP OFF AND LOAD TURN RIGHT INTO BEACONSFIELD AVENUE DROP OFF AND LOAD PROCEED TO VEREENIGING TAXIDO JUNCTION TAXI RANK DROP OFF AND LOAD RETURN BACK BY TURNING LEFT INTO UNION STREET TURN RIGHT INTO LEWIS STREET AND BACK THE SAME ROUTE TO POWERVILLE TONY TAKE AWAYS TEMPORARY ALLOCATED TAXI RANKH
- 7.1.1.2 VEREENIGING TAXIDO JUCTION TAXI RANK (Origin), THREE RIVERS SQUARE TAXI RANK (Destination) -GPSDMSVVTA1309(1001I31001I000050961)FROM VEREENIGING TAXIDO JUNCTION TAXI RANK PLATFORM 45 & 46 LOAD TURN LEFT INTO UNION STREET TURN LEFT INTO VICTORIA STREET TURN LEFT INTO MARIO MILANI STREET DROP OFF AND LOAD PROCEED AND JOIN GENERAL HERTZOG STREET DROP OFF AND LOAD CORNER NILE & G.HERTZOG DROP OFF AND LOAD PROCEED TURN RIGHT INTO MARIBOU ROAD DROP OFF AND LOAD JOIN VILLIERS ROAD DROP OFF AND LOAD PROCEED AND TURN RIGHT INTO HEIDELBERG ROAD R54 ALONG THE ROUTE DROP OFF AND LOAD AT THE FOLLOWING FARMS: VELDENVLEI DROP OFF AND LOAD, GROENDENNE DROP OFF AND LOAD KOLFONTEIN DROP OFF AND LOAD RABERSDAL & GOEIEHOEK FARM DROP OFF AND LOAD, BLOEMENDAL DROP OFF AND LOAD, RUSOORD KRUGER DROP OFF AND LOAD & BALTON DROP OFF AND LOAD AND RETURN BACK THE SAME ROUTE TO THREE RIVERS SQUARE TAXI RANK DROP OFF AND LOAD BACK TO VEREENIGING TAXIDO JUNCTION TAXI RANK PLATFORM 45 & 46.
- 7.1.1.2 SHARPVILLE (VUKA TAXI RANK) (Origin), RESIDENSIA TEMPORARY ALLOCATED TAXI RANK (Destination) -GPEMMSVVTA1313A2(1001101001HT00051494)FROM SHARPEVILLE (VUKA TAXI RANK) LOAD TURN LEFT INTO DUBULA DRIVE DROP OFF AND LOAD JOIN SEEISO STREET ALONG THE ROUTE DROP OFF AND LOAD TURN LEFT INTO RAMOKHOASE STREET JOIN GOVAN MBEKI ROAD DROP OFF AND LOAD TURN RIGHT INTO ANDRIES POTGIETER STREET TURN LEFT INTO R28 PROCEED AND TURN RIGHT INTO FRIKKIE MEYER BLVD. EXTENSION JOIN MOSHOESHOE STREET DROP OFF AND LOAD ALONG THE ROUTE TURN RIGHT INTO HOUTKOP ROAD AND LEFT INTO LEBOHANG MAHATA STREET ALONG THE ROUTE AT THE FOLLOWING POINTS KWAGGASTROOM STATION DROP OFF AND LOAD, EATONSIDE STATION DROP OFF AND LOAD AND JOIN EASTERN BYPASS AT RESIDENSIA STATION DROP OFF AND LOAD ANS JOIN SEBE STREET INTO RESIDENSIA TEMPORARY ALLOCATED TAXI RANK AND BACK THE SAME ROUTE TO SHARPEVILLE VUKA TAXI RANK
- 7.1.1.2 SHARPVILLE (VUKA TAXI RANK) (Origin), BOPHELONG SUPERMAKERT TEMPORARY ALLOCATED TAXI RANK (Destination) - GPSDMSVVTA1312(1001I01001J000051495)FROM SHARPEVILLE VUKA TAXI RANK LOAD TURN LEFT INTO DUBULA DRIVE ALONG THE ROUTE DROP OFF AND LOAD JOIN SEEISO ALONG THE ROUTE DROP OFF AND LOAD TURN LEFT INTO RAMOKHOASE JOIN GORVEN MBEKI DRIVE ALONG THE ROUTE DROP OFF AND LOAD TURN LEFT INTO ANDRIES POTGIETER STREET AND TURN RIGHT INTO DELFOS STREET PROCEED STRAIGHT ALONG THE ROUTE DROP OFF AND LOAD TURN LEFT INTO NELSON MANDELA DRIVE TURN LEFT INTO CURRIE STREET INTO BOPHELONG SUPERMARKET TEMPORARY ALLOCATED TAXI RANK DROP OFF AND LOAD RETURN AND RETURN BACK THE SAME ROUTE TO SHARPEVILLE VUKA TAXI RANK.
- 7.1.1.2 SHARPVILLE (VUKA TAXI RANK) (Origin), RESIDENSIA TEMPORARY ALLOCATED TAXI RANK (Destination) -GPEMMSVVTA1313(1001101001HT00051496)FROM SHARPEVILLE VUKA TAXI RANK LOAD TURN LEFT INTO DUBULA DRIVE DROP OFF AND LOAD JOIN SEEISO STREET ALONG THE ROUTE DROP OFF AND LOAD TURN LEFT INTO RAMOKHOASE STREET JOIN GOVAN MBEKI ROAD DROP OFF AND LOAD TURN RIGHT INTO ANDRIES POTGIETER STREET TURN LEFT INTO R28 PROCEED AND TURN RIGHT INTO FRIKKIE MEYER BLVD. EXTENSION JOIN MOSHOESHOE STREET DROP OFF AND LOAD ALONG THE ROUTE TURN LEFT INTO ZONE 14 SHOPPING COMPLEX ALONG THE ROUTE DROP OFF AND LOAD TURN RIGHT AND TURN LEFT INTO ZONE 13 PROCEED STRAIGHT AND TURN RIGHT INTO LEROTHODI STREET PROCEED AND TURN LEFT INTO MOSHOESHOE ROAD PROCEED AND TURN RIGHT INTO WESSELS MOTA STREET PROCEED STRAIGHT AND TURN LEFT INTO VILAKAZI STREET ALONG THE ROUTE DROP OFF AND LOAD AND TURN RIGHT INTO VAN DER MERWE STREET PROCEED AND TURN LEFT INTO SEBE STREET INTO RESIDENSIA TEMPORARY ALLOCATED TAXI RANK AND BACK THE SAME ROUTE TO SHARPEVILLE VUKA TAXI RANK.
- 7.2.) Current List of Routes
- 7.2.1.) Minibus taxi-type service
- 7.2.1.1. VEREENIGING TAXIDO JUCTION TAXI RANK (Origin), THREE RIVERS SQUARE TAXI RANK (Destination) -

GPSDMSVVTA1306(1001I31001IQ00050953)FROM VEREENIGING TAXIDO JUNCTION TAXI RANK LOAD TURN LEFT INTO UNION STREET TURN LEFT INTO VICTORIA STREET TURN LEFT INTO MARIO MILANI STREET DROP OFF AND LOAD PROCEED AND JOIN GENERAL HERTZOG STREET DROP OFF AND LOAD CORNER NILE & G.HERTZOG DROP OFF AND LOAD PROCEED TURN RIGHT INTO HAWTHORN DRIVE DROP OFF AND LOAD PROCEED TURN RIGHT INTO HAWTHORN DRIVE DROP OFF AND LOAD PROCEED TURN RIGHT INTO HAWTHORN DRIVE DROP OFF AND LOAD PROCEED AND TURN LEFT INTO FLAMINGO ROAD DROP OFF AND LOAD AT CORNER FLAMINGO ROAD & MARIBOU ROAD DROP OFF AND LOAD TURN LEFT INTO MARIBOU ROAD AT FOURWAYS SPAR DROP OFF AND LOAD TURN RIGHT INTO BLACK WOOD STREET ALONG THE ROUTE DROP OFF AND LOAD TURN RIGHT INTO HEFER STREET DROP OFF AND LOAD TURN LEFT INTO RISI STREET DROP OFF AND LOAD TURN LEFT INTO BROCKETT STREET DROP OFF AND LOAD TURN LEFT INTO RIGHT INTO NILE DRIVE DROP OFF AND LOAD TURN LEFT INTO GENERAL HERTZOG DROP OFF AND LOAD TURN RIGHT INTO HITO BLACK WOOD STREET AND RIGHT INTO NILE DROP OFF AND LOAD TURN LEFT INTO RISI STREET DROP OFF AND LOAD TURN RIGHT INTO HEFT INTO RISI STREET DROP OFF AND LOAD TURN LEFT INTO BROCKETT STREET DROP OFF AND LOAD TURN RIGHT INTO NILE DRIVE DROP OFF AND LOAD TURN LEFT INTO GENERAL HERTZOG DROP OFF AND LOAD TURN RIGHT INTO NILE DRIVE DROP OFF AND LOAD TURN LEFT INTO RIGHT INTO NILE DRIVE DROP OFF AND LOAD TURN LEFT INTO RIGHT INTO NILE DRIVE DROP OFF AND LOAD TURN LEFT INTO RIGHT INTO NILE DRIVE DROP OFF AND LOAD TURN LEFT INTO RIGHT INTO NILE DRIVE DROP OFF AND LOAD TURN LEFT INTO RIGHT INTO NILE DRIVE DROP OFF AND LOAD TURN LEFT INTO RIGHT INTO NILE DRIVE DROP OFF AND LOAD TURN LEFT INTO RIGHT INTO NILE DRIVE DROP OFF AND LOAD TURN RIGHT INTO NILE DRIVE TO VEREENIGING TAXIDO JUNCTION TAXI RANK PLATFORM 45 & 46.

- 7.2.1.2. VEREENING TAXIDO JUNCTION TAXI RANK (PLATFORM 47, 48 & 49) (Origin), THREE RIVERS SQUARE TAXI RANK (Destination) - GPSDMSVVTA1310(1001l21001lQ00051501)FROM VEREENIGING TAXIDO JUNCTION TAXI RANK PLATFORM 45 & 46 LOAD TURN LEFT INTO UNION STREET TURN LEFT INTO VICTORIA STREET TURN LEFT INTO MARIO MILANI STREET DROP OFF AND LOAD PROCEED AND JOIN GENERAL HERTZOG STREET DROP OFF AND LOAD CORNER NILE & G.HERTZOG DROP OFF AND LOAD PROCEED TURN RIGHT INTO MARIBOU ROAD DROP OFF AND LOAD JOIN VILLIERS ROAD DROP OFF AND LOAD AT UITVLUGT PROCEED JOIN BALFOUR ROAD DROP OFF AND LOAD PROCEED TO BLESBOK SPRUIT DROP OFF AND LOAD, VLAKFONTEIN DROP OFF AND LOAD, PANVLEI DROP OFF AND LOAD & HARTEBEESFONTEIN DROP OFF AND LOAD RETURN BACK THE SAME ROUTE TO THREE RIVERS SQUARE TAXI RANK DROP OFF AND LOAD BACK TO VEREENIGING TAXIDO JUNCTION TAXI RANK PLATFORM 45 & 46.
- 7.2.1.3. VEREENIGING TAXIDO JUCTION TAXI RANK (Origin), THREE RIVERS SQUARE TAXI RANK (Destination) -GPSDMSVVTA1309(10011310011000050961)FROM VEREENIGING TAXIDO JUNCTION TAXI RANK PLATFORM 45 & 46 LOAD TURN LEFT INTO UNION STREET TURN LEFT INTO VICTORIA STREET TURN LEFT INTO MARIO MILANI STREET DROP OFF AND LOAD PROCEED AND JOIN GENERAL HERTZOG STREET DROP OFF AND LOAD CORNER NILE & G.HERTZOG DROP OFF AND LOAD PROCEED TURN RIGHT INTO MARIBOU ROAD DROP OFF AND LOAD JOIN VILLIERS ROAD DROP OFF AND LOAD PROCEED AND TURN RIGHT INTO HEIDELBERG ROAD R54 ALONG THE ROUTE DROP OFF AND LOAD AT THE FOLLOWING FARMS: VELDENVLEI DROP OFF AND LOAD, GROENDENNE DROP OFF AND LOAD KOLFONTEIN DROP OFF AND LOAD RABERSDAL & GOEIEHOEK FARM DROP OFF AND LOAD, BLOEMENDAL DROP OFF AND LOAD, RUSOORD KRUGER DROP OFF AND LOAD & BALTON DROP OFF AND LOAD AND RETURN BACK THE SAME ROUTE TO THREE RIVERS SQUARE TAXI RANK DROP OFF AND LOAD BACK TO VEREENIGING TAXIDO JUNCTION TAXI RANK PLATFORM 45 & 46.
- 7.2.1.4. VEREENIGING TAXIDO JUCTION TAXI RANK (Origin), THREE RIVERS SQUARE TAXI RANK (Destination) -GPSDMSVVTA1311(1001I31001IQ00051503)FROM VEREENIGING TAXIDO JUNCTION TAXI RANK PLATFORM 45 & 46 LOAD TURN LEFT INTO UNION STREET TURN LEFT INTO VICTORIA STREET TURN LEFT INTO MARIO MILANI STREET DROP OFF AND LOAD PROCEED AND JOIN GENERAL HERTZOG STREET DROP OFF AND LOAD CORNER NILE & G.HERTZOG DROP OFF AND LOAD PROCEED TURN RIGHT INTO MARIBOU ROAD DROP OFF AND LOAD JOIN VILLIERS ROAD DROP OFF AND LOAD PROCEED AND TURN RIGHT INTO HEIDELBERG ROAD R54 ALONG THE ROUTE DROP OFF AND LOAD AT THE FOLLOWING FARMS: VELDENVLEI DROP OFF AND LOAD, GROENDENNE DROP OFF AND LOAD KOLFONTEIN DROP OFF AND LOAD RABERSDAL & GOEIEHOEK FARM DROP OFF AND LOAD, BLOEMENDAL DROP OFF AND LOAD, RUSOORD KRUGER DROP OFF AND LOAD & BALTON DROP OFF AND LOAD AND RETURN BACK THE SAME ROUTE TO THREE RIVERS SQUARE TAXI RANK DROP OFF AND LOAD BACK TO VEREENIGING TAXIDO JUNCTION TAXI RANK PLATFORM 45 & 46.

1) AOGPGP012168 3	34 2) NME SKOSANA 6001012380087	,), BEDWORTH PARK, VERENIGING, e Vereeniging Vanderbijlpark Taxi
4) LGPGP019931 6)	Amendment of Route	5) 1 x 14 (Seating) Gazette Number:) GPGWR280(MBT APPLICATIONS) (08 May 2017)

7.1.) Proposed List of Routes

7.1.1.) Minibus taxi-type service

 7.1.1.1. VEREENIGING TAXIDO JUCTION TAXI RANK (Origin), THREE RIVERS SQUARE TAXI RANK (Destination) -GPSDMSVVTA1311(1001I31001IQ00051503)FROM VEREENIGING TAXIDO JUNCTION TAXI RANK PLATFORM 45 & 46 LOAD TURN LEFT INTO UNION STREET TURN LEFT INTO VICTORIA STREET TURN LEFT INTO MARIO MILANI STREET DROP OFF AND LOAD PROCEED AND JOIN GENERAL HERTZOG STREET DROP OFF AND LOAD CORNER NILE & G.HERTZOG DROP OFF AND LOAD PROCEED TURN RIGHT INTO MARIBOU ROAD DROP OFF

AND LOAD JOIN VILLIERS ROAD DROP OFF AND LOAD PROCEED AND TURN RIGHT INTO HEIDELBERG ROAD R54 ALONG THE ROUTE DROP OFF AND LOAD AT THE FOLLOWING FARMS: VELDENVLEI DROP OFF AND LOAD, GROENDENNE DROP OFF AND LOAD KOLFONTEIN DROP OFF AND LOAD RABERSDAL & GOEIEHOEK FARM DROP OFF AND LOAD, BLOEMENDAL DROP OFF AND LOAD, RUSOORD KRUGER DROP OFF AND LOAD & BALTON DROP OFF AND LOAD AND RETURN BACK THE SAME ROUTE TO THREE RIVERS SQUARE TAXI RANK DROP OFF AND LOAD BACK TO VEREENIGING TAXIDO JUNCTION TAXI RANK PLATFORM 45 & 46.

- 7.1.1.2. Tshepiso Taxi Rank (Tshepiso) (Origin), POWERVILLE TONY TAKE AWAYS TEMPORARY ALLOCATED TAXI RANK (Destination) - GPSDMSVVTA1316(10001010011700051506)FROM TSHEPISO TEMPORARY ALLOCATED TAXI RANK LOAD TURN RIGHT INTO GORVEN MBEKI ROAD ALONG THE ROUTE DROP OFF AND LOAD TURN LEFT INTO MAREKA STREET ALONG THE ROUTE DROP OFF AND LOAD TURN RIGHT INTO BOY LOUW ROAD AT CORNER LAGER STREET AND BOY LOUW ROAD DROP OFF AND LOAD TURN LEFT INTO LAGER STREET TURN LEFT INTO COLENSO STREET DROP OFF AND LOAD TURN LEFT INTO KELVIN STREET DROP OFF AND LOAD TURN RIGHT INTO ROSHERVILLE STREET DROP OFF AND LOAD UP TO POWERVILLE TONY TAKE AWAYS TEMPORARY ALLOCATED TAXI RANK DROP-OFF AND LOAD AND RETURN BACK THE SAME ROUTE TO TSHEPISO TEMPORARY ALLOCATED TAXI RANK.
- 7.1.1.3. Tshepiso Taxi Rank (Tshepiso) (Origin), VEREENIGING TAXIDO JUCTION TAXI RANK (Destination) -GPSDMSVVTA1314(10001010011300051507)FROM TSHEPISO TEMPORARY ALLOCATED TAXI RANK LOAD TURN RIGHT INTO GORVEN MBEKI ROAD ALONG THE ROUTE DROP OFF AND LOAD TURN LEFT INTO MAREKA STREET ALONG THE ROUTE DROP OFF AND LOAD TURN RIGHT INTO BOY LOUW ROAD AT CORNER LAGER STREET AND BOY LOUW ROAD DROP OFF AND LOAD JOIN BEACONSFIELD AVENUE AT CORNER BEACONSFIELD AVENUE & VAN RIEBEECK DROP OFF AND LOAD ALONG BEACONSFIELD AVENUE DROP OFF AND LOAD AT CORNER BOTHA STREET & BEACONSFIELD DROP OFF AND LOAD LESLEY AVENUE & BEACONSFIELD DROP OFF AND LOAD VOORTREKKER STREET & BEACONSFIELD DROP OFF AND LOAD PROCEED TO TAXIDO JUNCTION TAXI RANK DROP OFF AND LOAD AND RETURN BACK BY TURNING RIGHT INTO SENATOR MARKS AVENUE TURN RIGHT INTO BOTHA STREET TURN LEFT INTO BEACONSFIELD AVENUE RETURN BACK THE SAME ROUTE TO TSHEPISO TEMPORARY ALLOCATED TAXI RANK.
- 7.1.1.4. Tshepiso Taxi Rank (Tshepiso) (Origin), VANDERBIJLPARK CIVIC CENTRE TAXI RANK (Destination) -GPSDMSVVTA1315(1000101001IT00051508)FROM TSHEPISO TEMPORARY ALLOCATED TAXI RANK LOAD TURN LEFT INTO GORVEN MBEKI ROAD ALONG THE ROUTE DROP OFF AND LOAD TURN RIGHT INTO ANDRIES POTGIETER STREET ALONG THE ROUTE DROP OFF AND LOAD JOIN GAVENDISH STREET ALONG THE ROUTE DROP OFF AND LOAD TURN RIGHT INTO BOY LOUW STREET PROCEED TURN LEFT INTO MAREKA STREET ALONG THE ROUTE DROP OFF AND LOAD TURN LEFT INTO ANDRIES POTGIETER STREET TURN RIGHT INTO COLONEL GORDON STREET TURN LEFT INTO VAAL UNIVERSITY OF TECHNOLOGY TAXI RANK DROP-OFF AND LOAD TURN RIGHT INTO COLONEL GORDON STREET TURN LEFT INTO ANDRIES POTGIETER STREET TURN LEFT INTO PLAYFAIR BLVD / EDISON BLVD DROP OFF AND LOAD TURN RIGHT INTO LIVINGSTONE BLVD DROP OFF AND LOAD TURN LEFT INTO HANS STRIJDOM STREET DROP-OFF AND LOAD AT VANDERBIJLPARK CIVIC CENTRE TAXI RANK TURN LEFT INTO GENERAL SMUTS STREET PROCEED TO PLAYFAIR BLVD/EDISON BLVD AND BACK THE SAME ROUTE TO TSHEPISO TEMPORARY ALLOCATED TAXI RANK.
- 7.1.1.5. Tshepiso Taxi Rank (Tshepiso) (Origin), VEREENIGING TAXIDO JUCTION TAXI RANK (Destination) -GPSDMSVVTA1314A1(10001010011300051509)FROM TSHEPISO TEMPORARY ALLOCATED TAXI RANK LOAD TURN LEFT INTO GORVEN MBEKI ROAD ALONG THE ROUTE DROP OFF AND LOAD TURN RIGHT INTO ANDRIES POTGIETER STREET ALONG THE ROUTE DROP OFF AND LOAD JOIN GAVENDISH STREET DROP OFF AND LOAD TURN RIGHT INTO BOY LOUW ROAD AT CORNER LAGER STREET AND BOY LOUW ROAD DROP OFF AND LOAD JOIN BEACONSFIELD AVENUE AT CORNER BEACONSFIELD AVENUE & VAN RIEBEECK DROP OFF AND LOAD ALONG BEACONSFIELD AVENUE AT CORNER BEACONSFIELD AVENUE & VAN RIEBEECK DROP OFF AND LOAD ALONG BEACONSFIELD AVENUE AVENUE & BEACONSFIELD DROP OFF AND LOAD VOORTREKKER STREET & BEACONSFIELD DROP OFF AND LOAD AT CORNER BOTHA STREET & BEACONSFIELD DROP OFF AND LOAD LESLEY AVENUE & BEACONSFIELD TO TAXIDO JUNCTION TAXI RANK DROP OFF AND LOAD AND RETURN BACK BY TURNING RIGHT INTO SENATOR MARKS AVENUE TURN RIGHT INTO BOTHA STREET TURN LEFT INTO BEACONSFIELD AVENUE RETURN BACK THE SAME ROUTE TO TSHEPISO TEMPORARY ALLOCATED TAXI RANK.
- 7.1.1.6. Tshepiso Taxi Rank (Tshepiso) (Origin), POWERVILLE TONY TAKE AWAYS TEMPORARY ALLOCATED TAXI RANK (Destination) GPSDMSVVTA1316A1(10001O10011700051510)FROM TSHEPISO TEMPORARY ALLOCATED TAXI RANK LOAD TURN LEFT INTO GORVEN MBEKI ROAD ALONG THE ROUTE DROP OFF AND LOAD TURN RIGHT INTO ANDRIES POTGIETER STREET ALONG THE ROUTE DROP OFF AND LOAD JOIN GAVENDISH STREET DROP OFF AND LOAD TURN RIGHT INTO BOY LOUW ROAD AT CORNER LAGER STREET AND BOY LOUW ROAD DROP OFF TURN RIGHT INTO LAGER STREET TURN LEFT INTO COLENSO STREET DROP OFF AND LOAD TURN LEFT INTO KELVIN STREET DROP OFF AND LOAD TURN RIGHT INTO BOY OFF AND LOAD TURN RIGHT INTO ROSHERVILLE STREET DROP OFF AND LOAD TURN RIGHT INTO KELVIN STREET DROP OFF AND LOAD TURN RIGHT INTO POWERVILLE TONY TAKE AWAYS TEMPORARY ALLOCATED TAXI RANK DROP-OFF AND LOAD AND RETURN BACK THE SAME ROUTE TO TSHEPISO TEMPORARY ALLOCATED TAXI RANK.
- 7.1.1.7. VEREENIGING TAXIDO JUCTION TAXI RANK (Origin), THREE RIVERS SQUARE TAXI RANK (Destination) -GPSDMSVVTA1309(10011310011000050961)FROM VEREENIGING TAXIDO JUNCTION TAXI RANK PLATFORM 45 & 46 LOAD TURN LEFT INTO UNION STREET TURN LEFT INTO VICTORIA STREET TURN LEFT INTO MARIO MILANI STREET DROP OFF AND LOAD PROCEED AND JOIN GENERAL HERTZOG STREET DROP OFF AND

LOAD CORNER NILE & G.HERTZOG DROP OFF AND LOAD PROCEED TURN RIGHT INTO MARIBOU ROAD DROP OFF AND LOAD JOIN VILLIERS ROAD DROP OFF AND LOAD PROCEED AND TURN RIGHT INTO HEIDELBERG ROAD R54 ALONG THE ROUTE DROP OFF AND LOAD AT THE FOLLOWING FARMS: VELDENVLEI DROP OFF AND LOAD, GROENDENNE DROP OFF AND LOAD KOLFONTEIN DROP OFF AND LOAD RABERSDAL & GOEIEHOEK FARM DROP OFF AND LOAD, BLOEMENDAL DROP OFF AND LOAD, RUSOORD KRUGER DROP OFF AND LOAD & BALTON DROP OFF AND LOAD AND RETURN BACK THE SAME ROUTE TO THREE RIVERS SQUARE TAXI RANK DROP OFF AND LOAD BACK TO VEREENIGING TAXIDO JUNCTION TAXI RANK PLATFORM 45 & 46.

- 7.1.1.8. SHARPVILLE (VUKA TAXI RANK) (Origin), RESIDENSIA TEMPORARY ALLOCATED TAXI RANK (Destination) -GPEMMSVVTA1313A2(1001101001HT00051494)FROM SHARPEVILLE (VUKA TAXI RANK) LOAD TURN LEFT INTO DUBULA DRIVE DROP OFF AND LOAD JOIN SEEISO STREET ALONG THE ROUTE DROP OFF AND LOAD TURN LEFT INTO RAMOKHOASE STREET JOIN GOVAN MBEKI ROAD DROP OFF AND LOAD TURN RIGHT INTO ANDRIES POTGIETER STREET TURN LEFT INTO R28 PROCEED AND TURN RIGHT INTO FRIKKIE MEYER BLVD. EXTENSION JOIN MOSHOESHOE STREET DROP OFF AND LOAD ALONG THE ROUTE TURN RIGHT INTO HOUTKOP ROAD AND LEFT INTO LEBOHANG MAHATA STREET ALONG THE ROUTE AT THE FOLLOWING POINTS KWAGGASTROOM STATION DROP OFF AND LOAD, EATONSIDE STATION DROP OFF AND LOAD AND JOIN EASTERN BYPASS AT RESIDENSIA STATION DROP OFF AND LOAD ANS JOIN SEBE STREET INTO RESIDENSIA TEMPORARY ALLOCATED TAXI RANK AND BACK THE SAME ROUTE TO SHARPEVILLE VUKA TAXI RANK
- 7.1.1.9. SHARPVILLE (VUKA TAXI RANK) (Origin), BOPHELONG SUPERMAKERT TEMPORARY ALLOCATED TAXI RANK (Destination) - GPSDMSVVTA1312(1001101001J000051495)FROM SHARPEVILLE VUKA TAXI RANK LOAD TURN LEFT INTO DUBULA DRIVE ALONG THE ROUTE DROP OFF AND LOAD JOIN SEEISO ALONG THE ROUTE DROP OFF AND LOAD TURN LEFT INTO RAMOKHOASE JOIN GORVEN MBEKI DRIVE ALONG THE ROUTE DROP OFF AND LOAD TURN LEFT INTO ANDRIES POTGIETER STREET AND TURN RIGHT INTO DELFOS STREET PROCEED STRAIGHT ALONG THE ROUTE DROP OFF AND LOAD TURN LEFT INTO NELSON MANDELA DRIVE TURN LEFT INTO CURRIE STREET INTO BOPHELONG SUPERMARKET TEMPORARY ALLOCATED TAXI RANK DROP OFF AND LOAD RETURN AND RETURN BACK THE SAME ROUTE TO SHARPEVILLE VUKA TAXI RANK.
- 7.1.1.1 SHARPVILLE (VUKA TAXI RANK) (Origin), RESIDENSIA TEMPORARY ALLOCATED TAXI RANK (Destination) -GPEMMSVVTA1313(1001101001HT00051496)FROM SHARPEVILLE VUKA TAXI RANK LOAD TURN LEFT INTO DUBULA DRIVE DROP OFF AND LOAD JOIN SEEISO STREET ALONG THE ROUTE DROP OFF AND LOAD TURN LEFT INTO RAMOKHOASE STREET JOIN GOVAN MBEKI ROAD DROP OFF AND LOAD TURN RIGHT INTO ANDRIES POTGIETER STREET TURN LEFT INTO R28 PROCEED AND TURN RIGHT INTO FRIKKIE MEYER BLVD. EXTENSION JOIN MOSHOESHOE STREET DROP OFF AND LOAD ALONG THE ROUTE TURN LEFT INTO ZONE 14 SHOPPING COMPLEX ALONG THE ROUTE DROP OFF AND LOAD TURN RIGHT AND TURN LEFT INTO ZONE 13 PROCEED STRAIGHT AND TURN RIGHT INTO LEROTHODI STREET PROCEED AND TURN LEFT INTO MOSHOESHOE ROAD PROCEED AND TURN RIGHT INTO WESSELS MOTA STREET PROCEED STRAIGHT AND TURN LEFT INTO VILAKAZI STREET ALONG THE ROUTE DROP OFF AND LOAD AND TURN RIGHT INTO VAN DER MERWE STREET PROCEED AND TURN LEFT INTO SEBE STREET INTO RESIDENSIA TEMPORARY ALLOCATED TAXI RANK AND BACK THE SAME ROUTE TO SHARPEVILLE VUKA TAXI RANK.
- 7.1.1.1 POWERVILLE TONY TAKE AWAYS TEMPORARY ALLOCATED TAXI RANK (Origin), VEREENIGING TAXIDO JUCTION TAXI RANK (Destination) - GPSDMSVVTA1306A(1001I71001I300050956)FROM POWERVILLE TONY TAKE AWAYS TEMPORARY ALLOCATED TAXI RANK LOAD TURN LEFT INTO KARIBA STREET DROP OFF AND LOAD TURN RIGHT INTO VAN RIEBEECK STREET DROP OFF AND LOAD TURN LEFT INTO LEWIS STREET DROP OFF AND LOAD TURN LEFT INTO VOORTREKKER STREET DROP OFF AND LOAD TURN RIGHT INTO BEACONSFIELD AVENUE DROP OFF AND LOAD PROCEED TO VEREENIGING TAXIDO JUNCTION TAXI RANK DROP OFF AND LOAD RETURN BACK BY TURNING LEFT INTO UNION STREET TURN RIGHT INTO LEWIS STREET AND BACK THE SAME ROUTE TO POWERVILLE TONY TAKE AWAYS TEMPORARY ALLOCATED TAXI RANKH
- 7.1.1.1 VEREENIGING TAXIDO JUCTION TAXI RANK (Origin), VEREENIGING MAIN TAXI RANK (Destination) -GPSDMSVVTA1308(1001131001GD00050959)FROM POWERVILLE TONY TAKE AWAYS TEMPORARY ALLOCATED TAXI RANK LOAD TURN LEFT INTO KARIBA STREET DROP OFF AND LOAD TURN RIGHT INTO VAN RIEBEECK STREET DROP OFF AND LOAD TURN RIGHT INTO LEWIS STREET DROP OFF AND LOAD TURN LEFT INTO VOORTREKKER STREET DROP OFF AND LOAD TURN RIGHT INTO BEACONSFIELD AVENUE DROP OFF AND LOAD PROCEED TO VEREENIGING TAXIDO JUNCTION TAXI RANK DROP OFF AND LOAD RETURN BACK BY TURNING LEFT INTO UNION STREET TURN RIGHT INTO LEWIS STREET AND BACK THE SAME ROUTE TO POWERVILLE TONY TAKE AWAYS TEMPORARY ALLOCATED TAXI RANKH
- 7.1.1.1 SHARPVILLE (VUKA TAXI RANK) (Origin), RESIDENSIA TEMPORARY ALLOCATED TAXI RANK (Destination) -GPEMMSVVTA1313A1(1001I01001HT00051497)FROM SHARPEVILLE VUKA TAXI RANK LOAD TURN LEFT INTO DUBULA DRIVE DROP OFF AND LOAD JOIN SEEISO STREET ALONG THE ROUTE DROP OFF AND LOAD TURN

LEFT INTO RAMOKHOASE STREET JOIN GOVAN MBEKI ROAD DROP OFF AND LOAD TURN RIGHT INTO ANDRIES POTGIETER STREET TURN LEFT INTO R28 PROCEED AND TURN RIGHT INTO FRIKKIE MEYER BLVD. EXTENSION JOIN MOSHOESHOE STREET DROP OFF AND LOAD ALONG THE ROAD TURN RIGHT INTO ADAMS ROAD ALONG THE ROUTE DROP OFF AND LOAD TURN RIGHT INTO UNION ROAD DROP OFF AND LOAD UNTIL TO RESIDENSIA TEMPORARY ALLOCATED TAXI RANK AND BACK THE SAME ROUTE TO SHARPEVILLE VUKA TAXI RANK.

- 7.1.1.1 VEREENING TAXIDO JUNCTION TAXI RANK (PLATFORM 47, 48 & 49) (Origin), THREE RIVERS SQUARE TAXI RANK (Destination) - GPSDMSVVTA1310(1001I21001IQ00051501)FROM VEREENIGING TAXIDO JUNCTION TAXI RANK PLATFORM 45 & 46 LOAD TURN LEFT INTO UNION STREET TURN LEFT INTO VICTORIA STREET TURN LEFT INTO MARIO MILANI STREET DROP OFF AND LOAD PROCEED AND JOIN GENERAL HERTZOG STREET DROP OFF AND LOAD CORNER NILE & G.HERTZOG DROP OFF AND LOAD PROCEED TURN RIGHT INTO MARIBOU ROAD DROP OFF AND LOAD JOIN VILLIERS ROAD DROP OFF AND LOAD AT UITVLUGT PROCEED JOIN BALFOUR ROAD DROP OFF AND LOAD PROCEED TO BLESBOK SPRUIT DROP OFF AND LOAD, VLAKFONTEIN DROP OFF AND LOAD, PANVLEI DROP OFF AND LOAD & HARTEBEESFONTEIN DROP OFF AND LOAD RETURN BACK THE SAME ROUTE TO THREE RIVERS SQUARE TAXI RANK DROP OFF AND LOAD BACK TO VEREENIGING TAXIDO JUNCTION TAXI RANK PLATFORM 45 & 46.
- 7.1.1.1 VEREENIGING TAXIDO JUCTION TAXI RANK (Origin), THREE RIVERS SQUARE TAXI RANK (Destination) -GPSDMSVVTA1306(1001131001IQ00050953)FROM VEREENIGING TAXIDO JUNCTION TAXI RANK LOAD TURN LEFT INTO UNION STREET TURN LEFT INTO VICTORIA STREET TURN LEFT INTO MARIO MILANI STREET DROP OFF AND LOAD PROCEED AND JOIN GENERAL HERTZOG STREET DROP OFF AND LOAD CORNER NILE & G.HERTZOG DROP OFF AND LOAD PROCEED TURN RIGHT INTO HAWTHORN DRIVE DROP OFF AND LOAD PROCEED AND TURN LEFT INTO FLAMINGO ROAD DROP OFF AND LOAD AT CORNER FLAMINGO ROAD & MARIBOU ROAD DROP OFF AND LOAD TURN LEFT INTO MARIBOU ROAD AT FOURWAYS SPAR DROP OFF AND LOAD TURN RIGHT INTO BLACK WOOD STREET ALONG THE ROUTE DROP OFF AND LOAD TURN RIGHT INTO HEFER STREET DROP OFF AND LOAD TURN LEFT INTO RISI STREET DROP OFF AND LOAD TURN LEFT INTO BROCKETT STREET DROP OFF AND LOAD PROCEED TO LIMPOPO STREET DROP OFF AND LOAD TURN LEFT INTO GENERAL HERTZOG DROP OFF AND LOAD TURN RIGHT INTO NILE DRIVE DROP OFF AND LOAD TURN LEFT INTO GENERAL HERTZOG DROP OFF AND LOAD TURN BACK THE SAME ROUTE TO VEREENIGING TAXIDO JUNCTION TAXI RANK PLATFORM 45 & 46.
- 7.1.1.1 SHARPVILLE (VUKA TAXI RANK) (Origin), POWERVILLE TONY TAKE AWAYS TEMPORARY ALLOCATED TAXI RANK (Destination) - GPSDMSVVTA1307(1001I01001I700050954)FROM SHARPEVILLE VUKA TAXI RANK LOAD TURN LEFT INTO DUBULA DRIVE DROP OFF AND LOAD JOIN SEEISO STREET ALONG THE ROUTE DROP OFF AND LOAD PROCEED TO COLENSO STREET DROP OFF AND LOAD TURN LEFT INTO KELVIN STREET DROP OFF AND LOAD TURN RIGHT INTO ROSHERVILLE STREET DROP OFF AND LOAD UP TO POWERVILLE TONY TAKE AWAYS TEMPORARY ALLOCATED TAXI RANK DROP-OFF AND LOAD AND RETURN BACK THE SAME ROUTE TO SHARPEVILLE VUKA TAXI RANK.
- 7.1.1.1 SHARPVILLE (VUKA TAXI RANK) (Origin), Vaal Technikon Taxi Rank (Vaal Triangle Technikon) (Destination) -GPSDMSVVTA1304(1001101000X800050945)FROM SHARPEVILLE (VUKA TAXI RANK) LOAD TURN RIGHT INTO DUBULA DRIVE DROP OFF AND LOAD TURN LEFT INTO NHLAPO STREET DROP OFF AND LOAD TURN RIGHT INTO ZWANE STREET DROP OFF AND LOAD TURN LEFT INTO HULWANA STREET ALONG THE ROUTE DROP OFF AND LOAD TURN RIGHT INTO MAREKA STREET DROP OFF AND LOAD TURN RIGHT INTO RAMOKHOASE STREET ALONG THE ROUTE DROP OFF AND LOAD TURN RIGHT INTO SEEISO STREET ALONG THE ROUTE DROP OFF AND LOAD TURN LEFT INTO DUBULA DRIVE DROP OFF AND LOAD TURN RIGHT INTO ASCOT ROAD DROP OFF AND LOAD TURN RIGHT INTO BARRAGE ROAD (R42) DROP OFF AND LOAD TURN LEFT INTO ANDRIES POTGIETER STREET TURN RIGHT INTO COLONEL GORDON STREET TURN LEFT INTO VANDERBIJLPARK VAAL UNIVERSITY OF TECHNOLOGY TAXI RANK DROP-OFF AND LOAD RETURN BACK THE SAME ROUTE TO SHARPEVILLE VUKA TAXI RANK.
- 7.1.1.1 SHARPVILLE (VUKA TAXI RANK) (Origin), VEREENIGING TAXIDO JUCTION TAXI RANK (Destination) -GPSDMSVVTA1305(10011010011300050949)FROM SHARPEVILLE (VUKA TAXI RANK) LOAD TURN RIGHT INTO DUBULA DRIVE ALONG THE ROUTE DROP OFF AND LOAD TURN LEFT INTO NHLAPO STREET DROP OFF AND LOAD TURN LEFT INTO ZWANE STREET DROP OFF AND LOAD TURN RIGHT PASS CLINIC, POLICE STATION, POST OFFICE, PRECINCT, SHOPPING CENTRE AND LIBRARY DROP OFF AND LOAD TURN RIGHT INTO SEEISO STREET ALONG THE ROUTE DROP OFF AND LOAD TURN LEFT INTO LAGER STREET TURN RIGHT INTO SEE LOUW ROAD PROCEED, AT CORNER BEACONSFIELD AVENUE & VAN RIEBEECK DROP OFF AND LOAD ALONG BEACONSFIELD AVENUE DROP OFF AND LOAD AT CORNER BOTHA STREET & LESLEY AVENUE VOORTREKKER STREET PROCEED TO TAXIDO JUNCTION TAXI RANK DROP OFF AND LOAD AND RETURN BACK BY TURNING RIGHT INTO SENATOR MARKS AVENUE TURN RIGHT INTO BOTHA STREET TURN LEFT INTO BEACONSFIELD AVENUE RETURN BACK THE SAME ROUTE UPTO SEEISO STREET TURN RIGHT INTO SETLHATLHOLE STREET DROP OFF AND LOAD TURN RIGHT INTO MHLAPO STREET DROP LOAD TURN LEFT INTO HULWANA STREET DROP OFF AND LOAD TURN LEFT INTO NHLAPO STREET DROP

OFF AND LOAD TURN RIGHT INTO DUBULA DRIVE DROP OFF AND LOAD AND TURN LEFT INTO SHARPEVILLE VUKA TAXI RANK DROP OFF AND LOAD.

- 7.1.1.1 SHARPVILLE (VUKA TAXI RANK) (Origin), VEREENIGING TAXIDO JUCTION TAXI RANK (Destination) -GPSDMSVVTA1305A(10011010011300050951)FROM SHARPEVILLE STADIUM TEMPORARY ALLOCATED TAXI RANK LOAD JOIN MAREKA STREET DROP OFF AND LOAD TURN RIGHT INTO RAMOKHOASE STREET ALONG THE ROUTE DROP OFF AND LOAD TURN LEFT INTO SEEISO STREET DROP OFF AND LOAD TURN LEFT INTO LAGER STREET TURN RIGHT INTO BOY LOUW ROAD PROCEED, AT CORNER BEACONSFIELD AVENUE & VAN RIEBEECK DROP OFF AND LOAD ALONG BEACONSFIELD AVENUE DROP OFF AND LOAD AT CORNER BOTHA STREET & LESLEY AVENUE VOORTREKKER STREET PROCEED TO TAXIDO JUNCTION TAXI RANK DROP OFF AND LOAD AND RETURN BACK BY TURNING RIGHT INTO SENATOR MARKS AVENUE TURN RIGHT INTO BOTHA STREET TURN LEFT INTO BEACONSFIELD AVENUE RETURN BACK THE SAME ROUTE UPTO SHARPEVILLE STADIUM TEMPORARY ALLOCATED TAXI RANK.
- 7.1.1.2 SHARPVILLE (VUKA TAXI RANK) (Origin), VEREENIGING TAXIDO JUCTION TAXI RANK (Destination) -GPSDMSVVTA1305A1(1001I01001I300050952)FROM SHARPEVILLE (VUKA TAXI RANK) LOAD TURN LEFT INTO DUBULA DRIVE DROP OFF AND LOAD JOIN SEEISO STREET ALONG THE ROUTE DROP OFF AND LOAD TURN LEFT INTO LAGER STREET TURN RIGHT INTO BOY LOUW ROAD PROCEED, AT CORNER BEACONSFIELD AVENUE & VAN RIEBEECK DROP OFF AND LOAD ALONG BEACONSFIELD AVENUE DROP OFF AND LOAD AT CORNER BOTHA STREET & LESLEY AVENUE VOORTREKKER STREET PROCEED TO TAXIDO JUNCTION TAXI RANK DROP OFF AND LOAD AND RETURN BACK BY TURNING RIGHT INTO SENATOR MARKS AVENUE TURN RIGHT INTO BOTHA STREET TURN LEFT INTO BEACONSFIELD AVENUE RETURN BACK THE SAME ROUTE UPTO SHARPEVILLE VUKA TAXI RANK.
- 7.1.1.2 SHARPVILLE (VUKA TAXI RANK) (Origin), Arcon Park Taxi Rank (Arcon Park (Lee & Arum) (3) 14h00) (Destination) -GPSDMSVVTA1302A(1001I010002H00050943)FROM SHARPEVILLE VUKA TAXI RANK LOAD TURN LEFT INTO DUBULA DRIVE JOIN SEEISO STREET ALONG THE ROUTE DROP OFF AND LOAD JOIN LAGER STREET TURN RIGHT INTO BOY-LOUW ROAD AT GENERAL SMUTS HIGH SCHOOL DROP OFF AND LOAD TURN LEFT INTO VAN RIEBEECK ALONG THE ROUTE DROP OFF AND LOAD TURN LEFT INTO GENERAL SMUTS ROAD ALONG THE ROUTE DROP OFF AND LOAD TURN LEFT INTO EISENHOWER STREET DROP OFF AND LOAD U-TURN JOIN SPRINGBOK STREET INTO SENATOR ROOD AVENUE DROP OFF AND JOIN CASSIONO STREET AT KOPANONG HOSPITAL DROP OFF AND LOAD PROCEED AND TURN RIGHT INTO LEEUKUIL CROSS R82 JOHANNESBURG ROAD AND JOIN RING ROAD TURN LEFT INTO ARCON PARK CHERCKERS TEMPORARY ALLOCATED TAXI RANK DROP OFF PROCEED TO LEE AVENUE DROP OFF AND LOAD RIGHT INTO ZEA ROAD AND PROCEED TO DAVE NURSE DROP OFF AND LOAD TURN LEFT TO HERBY TAILOR STREET TURN LEFT INTO BENNIE OSLER BACK TO CHERCKERS TEMPORARY ALLOCATED TAXI RANK LOAD AND RETURN BACK THE SAME ROUTE TO SHARPEVILLE VUKA TAXI RANK.
- 7.1.1.2 SHARPVILLE (VUKA TAXI RANK) (Origin), STEEL (Steelpark) (Destination) -GPSDMSVVTA1303(10011010011000050944)FROM SHARPEVILLE VUKA TAXI RANK LOAD TURN LEFT INTO DUBULA DRIVE JOIN SEEISO STREET ALONG THE ROUTE DROP OFF AND LOAD JOIN LAGER STREET TURN RIGHT INTO BOY-LOUW ROAD AT GENERAL SMUTS HIGH SCHOOL DROP OFF AND LOAD TURN LEFT INTO VAN RIEBEECK ALONG THE ROUTE DROP OFF AND LOAD TURN RIGHT AT GENERAL SMUTS STREET ALONG THE ROUTE DROP OFF AND LOAD CROSS R82 JOHANNESBURG ROAD AND JOIN SCHONLAND STREET DROP OFF AND LOAD PROCEED DROP OFF AND LOAD ALONG THE ROUTE TURN LEFT INTO FARRADAY STREET DROP OFF AND LOAD TURN RIGHT INTO R82 JOHANNESBURG ROAD AND TURN RIGHT INTO LEEUWENHOEK AND TURN LEFT INTO BESSEMER STREET ALONG THE ROUTE DROP OFF AND LOAD RETURN BACK THE SAME ROUTE TO R82 JOHANNESBURG ROAD TURN RIGHT TURN RIGHT INTO HOUTKOP WEG ALONG THE ROUTE DROP OFF AND LOAD AND TURN RIGHT INTO STEEL ROAD ALONG THE ROUTE DROP OFF AND LOAD UP UNTIL USCOR TEMPORARY ALLOCATED TAXI RANK RETURN BACK THE SAME ROUTE SHARPEVILLE VUKA TAXI RANK.
- 7.1.1.2 SHARPVILLE (VUKA TAXI RANK) (Origin), VANDERBIJLPARK CIVIC CENTRE TAXI RANK (Destination) -GPSDMSVVTA1301A(1001I01001IT00050941)FROM SHARPEVILLE (VUKA TAXI RANK) LOAD TURN RIGHT INTO DUBULA DRIVE DROP OFF AND LOAD TURN LEFT INTO NHLAPO STREET DROP OFF AND LOAD TURN RIGHT INTO ZWANE STREET DROP OFF AND LOAD TURN LEFT INTO HULWANA STREET ALONG THE ROUTE DROP OFF AND LOAD TURN RIGHT INTO MAREKA STREET DROP OFF AND LOAD TURN RIGHT INTO RAMOKHOASE STREET ALONG THE ROUTE DROP OFF AND LOAD TURN RIGHT INTO SEEISO STREET ALONG THE ROUTE DROP OFF AND LOAD TURN LEFT INTO DUBULA DRIVE DROP OFF AND LOAD TURN RIGHT INTO ASCOT ROAD DROP OFF AND LOAD TURN LEFT INTO DUBULA DRIVE DROP OFF AND LOAD TURN RIGHT INTO ASCOT ROAD DROP OFF AND LOAD AT PICK 'N PAY PROCEED TO ASCOT ROAD TURN RIGHT INTO HENDRIK VAN ECK DROP OFF AND LOAD AT NORTH WEST UNIVERSITY VAAL CAMPUS PROCEED ON HENDRIK VAN ECK BLVD. TURN RIGHT INTO FRIKKIE MEYER BLVD DROP OFF AND LOAD TURN LEFT INTO ROSSINI BLVD CORNER ROSSINI & R42 DROP OFF AND LOAD TURN RIGHT INTO BARRAGE ROAD (R42) TURN LEFT INTO FRIKKIE MEYER BLVD DROP OFF AND LOAD TURN RIGHT INTO JAN VAN RIEBEECK BLVD.TURN LEFT INTO D.F.MALAN STREET DROP OFF AND LOAD TURN RIGHT INTO KLASIE HAVENGA STREET TURN RIGHT INTO HANS STRIJDOM

STREET DROP-OFF AND LOAD AT VANDERBIJLPARK CIVIC CENTRE TAXI RANK AND RETURN BACK THE SAME ROUTE TO SHARPEVILLE VUKA TAXI RANK.

- 7.1.1.2 SHARPVILLE (VUKA TAXI RANK) (Origin), Arcon Park Taxi Rank (Arcon Park (Lee & Arum) (3) 14h00) (Destination) -GPSDMSVVTA1302(10011010002H00050942)FROM SHARPEVILLE VUKA TAXI RANK LOAD TURN LEFT INTO DUBULA DRIVE JOIN SEEISO STREET ALONG THE ROUTE DROP OFF AND LOAD JOIN LAGER STREET TURN RIGHT INTO BOY-LOUW ROAD TURN LEFT INTO R59 PROCEED TO OFF-RAMP ON TO VAN RIEBEECK ROAD TURN RIGHT INTO VAN RIEBEECK STREET PROCEED AND JOIN LEEUKUIL TURN LEFT INTO CASSINO STREET DROP OFF AND LOAD AT KOPANONG HOSPITAL U-TURN AND RETURN BACK TO LEEUKUIL CROSS R82 JOHANNESBURG ROAD AND JOIN RING ROAD TURN LEFT INTO ARCON PARK CHERCKERS TEMPORARY ALLOCATED TAXI RANK DROP OFF AND LOAD AND RETURN BACK THE SAME ROUTE TO SHARPEVILLE VUKA TAXI RANK.
- 7.1.1.2 SHARPVILLE (VUKA TAXI RANK) (Origin), VANDERBIJLPARK CIVIC CENTRE TAXI RANK (Destination) -GPSDMSVVTA1301(1001101001IT00050940)FROM SHARPEVILLE (VUKA TAXI RANK) LOAD TURN RIGHT INTO DUBULA DRIVE DROP OFF AND LOAD TURN LEFT INTO NHLAPO STREET DROP OFF AND LOAD TURN RIGHT INTO ZWANE STREET DROP OFF AND LOAD TURN LEFT INTO HULWANA STREET ALONG THE ROUTE DROP OFF AND LOAD TURN RIGHT INTO MAREKA STREET DROP OFF AND LOAD TURN RIGHT INTO RAMOKHOASE STREET ALONG THE ROUTE DROP OFF AND LOAD TURN RIGHT INTO SEEISO STREET ALONG THE ROUTE DROP OFF AND LOAD TURN LEFT INTO DUBULA DRIVE DROP OFF AND LOAD TURN RIGHT INTO ASCOT ROAD DROP OFF AND LOAD TURN RIGHT INTO BARRAGE ROAD (R42) DROP OFF AND LOAD TURN LEFT INTO ANDRIES POTGIETER STREET TURN RIGHT INTO COLONEL GORDON STREET TURN LEFT INTO VAAL UNIVERSITY OF TECHNOLOGY TAXI RANK DROP-OFF AND LOAD TURN RIGHT INTO COLONEL GORDON STREET TURN LEFT INTO ANDRIES POTGIETER STREET TURN LEFT INTO PLAYFAIR BLVD / EDISON BLVD DROP OFF AND LOAD TURN RIGHT INTO LIVINGSTONE BLVD DROP OFF AND LOAD TURN LEFT INTO HANS STRIJDOM STREET DROP-OFF AND LOAD AT VANDERBIJLPARK CIVIC CENTRE TAXI RANK TURN LEFT INTO GENERAL SMUTS STREET PROCEED TO PLAYFAIR BLVD/EDISON BLVD AND BACK THE SAME ROUTE TO SHARPEVILLE VUKA TAXI RANK.
- 7.2.) Current List of Routes
- 7.2.1.) Minibus taxi-type service
- 7.2.1.1. SHARPVILLE (VUKA TAXI RANK) (Origin), Vaal Technikon Taxi Rank (Vaal Triangle Technikon) (Destination) -GPSDMSVVTA1304(1001101000X800050945)FROM SHARPEVILLE (VUKA TAXI RANK) LOAD TURN RIGHT INTO DUBULA DRIVE DROP OFF AND LOAD TURN LEFT INTO NHLAPO STREET DROP OFF AND LOAD TURN RIGHT INTO ZWANE STREET DROP OFF AND LOAD TURN LEFT INTO HULWANA STREET ALONG THE ROUTE DROP OFF AND LOAD TURN RIGHT INTO MAREKA STREET DROP OFF AND LOAD TURN RIGHT INTO RAMOKHOASE STREET ALONG THE ROUTE DROP OFF AND LOAD TURN RIGHT INTO SEEISO STREET ALONG THE ROUTE DROP OFF AND LOAD TURN LEFT INTO DUBULA DRIVE DROP OFF AND LOAD TURN RIGHT INTO ASCOT ROAD DROP OFF AND LOAD TURN RIGHT INTO BARRAGE ROAD (R42) DROP OFF AND LOAD TURN LEFT INTO ANDRIES POTGIETER STREET TURN RIGHT INTO COLONEL GORDON STREET TURN LEFT INTO VANDERBIJLPARK VAAL UNIVERSITY OF TECHNOLOGY TAXI RANK DROP-OFF AND LOAD RETURN BACK THE SAME ROUTE TO SHARPEVILLE VUKA TAXI RANK.
- 7.2.1.2. SHARPVILLE (VUKA TAXI RANK) (Origin), VEREENIGING TAXIDO JUCTION TAXI RANK (Destination) -GPSDMSVVTA1305A1(1001I01001I300050952)FROM SHARPEVILLE (VUKA TAXI RANK) LOAD TURN LEFT INTO DUBULA DRIVE DROP OFF AND LOAD JOIN SEEISO STREET ALONG THE ROUTE DROP OFF AND LOAD TURN LEFT INTO LAGER STREET TURN RIGHT INTO BOY LOUW ROAD PROCEED, AT CORNER BEACONSFIELD AVENUE & VAN RIEBEECK DROP OFF AND LOAD ALONG BEACONSFIELD AVENUE DROP OFF AND LOAD AT CORNER BOTHA STREET & LESLEY AVENUE VOORTREKKER STREET PROCEED TO TAXIDO JUNCTION TAXI RANK DROP OFF AND LOAD AND RETURN BACK BY TURNING RIGHT INTO SENATOR MARKS AVENUE TURN RIGHT INTO BOTHA STREET TURN LEFT INTO BEACONSFIELD AVENUE RETURN BACK THE SAME ROUTE UPTO SHARPEVILLE VUKA TAXI RANK.
- 7.2.1.3. VEREENIGING TAXIDO JUCTION TAXI RANK (Origin), THREE RIVERS SQUARE TAXI RANK (Destination) -GPSDMSVVTA1306(1001131001IQ00050953)FROM VEREENIGING TAXIDO JUNCTION TAXI RANK LOAD TURN LEFT INTO UNION STREET TURN LEFT INTO VICTORIA STREET TURN LEFT INTO MARIO MILANI STREET DROP OFF AND LOAD PROCEED AND JOIN GENERAL HERTZOG STREET DROP OFF AND LOAD CORNER NILE & G.HERTZOG DROP OFF AND LOAD PROCEED TURN RIGHT INTO HAWTHORN DRIVE DROP OFF AND LOAD PROCEED AND TURN LEFT INTO FLAMINGO ROAD DROP OFF AND LOAD AT CORNER FLAMINGO ROAD & MARIBOU ROAD DROP OFF AND LOAD TURN LEFT INTO MARIBOU ROAD AT FOURWAYS SPAR DROP OFF AND LOAD TURN RIGHT INTO BLACK WOOD STREET ALONG THE ROUTE DROP OFF AND LOAD TURN RIGHT INTO HEFER STREET DROP OFF AND LOAD TURN LEFT INTO RISI STREET DROP OFF AND LOAD TURN LEFT INTO

BROCKETT STREET DROP OFF AND LOAD PROCEED TO LIMPOPO STREET DROP OFF AND LOAD TURN LEFT INTO GENERAL HERTZOG DROP OFF AND LOAD TURN RIGHT INTO NILE DRIVE DROP OFF AND LOAD IN THREE RIVERS SQUARE TAXI AND RETURN BACK THE SAME ROUTE TO VEREENIGING TAXIDO JUNCTION TAXI RANK PLATFORM 45 & 46.

7.2.1.4. SHARPVILLE (VUKA TAXI RANK) (Origin), POWERVILLE TONY TAKE AWAYS TEMPORARY ALLOCATED TAXI RANK (Destination) - GPSDMSVVTA1307(1001I01001I700050954)FROM SHARPEVILLE VUKA TAXI RANK LOAD TURN LEFT INTO DUBULA DRIVE DROP OFF AND LOAD JOIN SEEISO STREET ALONG THE ROUTE DROP OFF AND LOAD PROCEED TO COLENSO STREET DROP OFF AND LOAD TURN LEFT INTO KELVIN STREET DROP OFF AND LOAD TURN RIGHT INTO ROSHERVILLE STREET DROP OFF AND LOAD UP TO POWERVILLE TONY TAKE AWAYS TEMPORARY ALLOCATED TAXI RANK DROP-OFF AND LOAD AND RETURN BACK THE SAME ROUTE TO SHARPEVILLE VUKA TAXI RANK.

- 1) AOGPGP0121632 2) M DYALIVANE 7403165703082
- 3) NO 6DAGAMA STREET, WESTONARIA, WESTRAND, 1779 GREATER WESTONARIA TRANSPORT SERVICES

4) LGPGP0173940 Transfer of OL6)

5) 1 x 15 (Seating) Gazette Number: GPGWR280(MBT APPLICATIONS) (08 May 2017)

7.1.) Proposed List of Routes

7.1.1.) Minibus taxi-type service

- 7.1.1.1. BEKKERSDAL MAIN TAXI RANK KHOMO-EA-HLABA (Origin), LIBANON MINE TAXI RANK (Destination) -GPWRDMGWTS0513(1001H51001GZ00050376)FROM BEKEKRSDAL MAIN RANK, LOAD, TURN LEFT INTO KHOMO-EA-HLABA STREET, PROCEED TO R28 ROAD,TURN LEFT INTO R28, TURN RIGHT INTO VANDERBIJL STREET, TURN LEFT AND PROCEED OVER THE RAIL-WAY CROSSING,THEN TURN RIGHT AND LEFT THEN PROCEED STRAIGHT AND TURN RIGHT INTO BRIDGES STREET, PROCEED STRAIGHT TO LIBANON MINE TAXI RANK, DROP OFF AND LOAD RETURN USING SAME ROUTE BACK TO BEKKERSDAL
- 7.1.1.2. BEKKERSDAL MAIN TAXI RANK KHOMO-EA-HLABA (Origin), POORTJIE MAIN TAXI RANK (Destination) -GWRDMGWTS0539(1001H51001H000050377)FROM BEKKERSDAL KHOMO-EA-HLABA TAXI RANK, LOAD, TURN LEFT INTO KHOMO-EA-HLABA STREET, PROCEED AND TURN LEFT INTO R28, PROCEED PASS FOURWAY STOP (JHB-POTCH), PROCEED ON R28 AND ENTER POORTJIE MAIN TAXI RANK, DROP OFF AND LOAD AND BACK USING SAME ROUTE TO BEKKERSDAL VIA WESTONARIA
- 7.1.1.3. BEKKERSDAL MAIN TAXI RANK KHOMO-EA-HLABA (Origin), KLOOF MINE TAXI RANK (Destination) -GPWRDMGWTS0519(1001H51001GX00050378)FROM BEKKERSDAL MAIN RANK INTO KHOMO-EA-HLABA STREET, LOAD, TURN LEFT INTO R28, PROCEED PAST SIMUNYE SETTLEMENT INTO FOURWAY STOP, THEN TURN RIGHT INTO N12, PROCEED TILL PROTEA, DROP OFF AND LOAD ALONG THE ROAD, PROCEED TILL LIBANON PRIVATE ROAD, DROP OFF AND PICK UP ALONG THE ROAD, PROCEED AND TURN LEFT INTO GLENHARVIE PRIVATE ROAD, PROCEED AND TURN LEFT INTO BARNSKLOOF DRIVE, DROP OFF AND PICK UP NEXT TO TOTAL GARAGE, PROCEED AND TURN LEFT INTO BARNSKLOOF DRIVE, DROP OFF AND PICK UP NEXT TO TOTAL GARAGE, PROCEED AND DROP OFF ALONG THE ROAD TILL STOP SIGN, THEN TURN LEFT INTO WATERSKLOOF STREET, PROCEED PASSING FOUR-WAY STOP, TURN RIGHT INTO BLOMSKLOOF STREET, DROP OFF AND PICK UP AT SPAR, PROCEED AND TURN RIGHT INTO DEVILLIERS KLOOF STREET, DROP OFF AND PICK UP AT SPAR, PROCEED AND TURN RIGHT INTO DEVILLIERS KLOOF STREET, DROP OFF AND PICK UP AT SPAR, PROCEED AND TURN RIGHT INTO DEVILLIERS KLOOF STREET, DROP OFF AND PICK UP AT SPAR, PROCEED AND TURN RIGHT INTO DEVILLIERS KLOOF STREET, DROP OFF AND PICK UP AT SPAR, PROCEED AND TURN RIGHT INTO DEVILLIERS KLOOF STREET, DROP OFF AND PICK UP AT SPAR, PROCEED AND TURN RIGHT INTO DEVILLIERS KLOOF STREET, DROP OFF AND PICK UP AT SPAR, PROCEED AND TURN RIGHT INTO DEVILLIERS KLOOF STREET, DROP OFF AND PICK UP ALONG, TURN LEFT INTO PROTEA STREET, PROCEED AND DROP OFF/PICK UP TILL PINE STREET AND RETURN THE SAME ROUTE, TURN LEFT INTO GLENHARVIE/KLOOF PRIVATE ROAD, PROCEED PASS KLOOF MINE OFFICES, DROP OFF AND PICK UP ALONG THE ROAD, PROCEED TO THREE WAY STOP AND TURN LEFT INTO KLOOF MINE TAXI RANK, DROP OFF AND LOAD AND BACK THE SAME ROUTE.
- 7.1.1.4. BEKKERSDAL MAIN TAXI RANK KHOMO-EA-HLABA (Origin), ELISBURG MINE TAXI RANK (Destination) -GPWRDMGWTS0518(1000141001GW00050379)FROM BEKKERSDAL MAIN RANK INTO KHOMO-EA-HLABA STREET, LOAD; PROCEED TO R28 ROAD, TURN LEFT INTO R28, THEN PROCEED STRAIGHT AND CROSS THE FOUR WAY STOP, DROP OFF AND PICK UP, THEN TURN RIGHT INTO A ROAD WHICH PASSES HILLSHAVEN, THEN TURN LEFT INTO A ROAD LEADING TOWARD THE MINE AND TURN LEFT INTO A PRIVATE MINE ROAD LEADING TO ELISBURG MINE RANK AND RETURN THE SAME ROUTE
- 7.1.1.5. BEKKERSDAL MAIN TAXI RANK KHOMO-EA-HLABA (Origin), POORTJIE MAIN TAXI RANK (Destination) -GPWRDMGWTS0516(1000141001H000050380)FROM BEKKERSDAL MAIN RANK KHOMO-EA-HLABA STREET, LOAD, TURN LEFT INTO R28, PROCEED PAST SIMUNYE SETTLEMENT, PROCEED PASS FOUR WAY STOP, PROCEED ALONG R28 TO ENGEN GARAGE, DROP OFF AND PICK UP, THEN PROCEED STRAIGHT ALONG A ROAD LEADING TO VEREENIGING THEN TURN LEFT INTO A ROAD LEADING TO POORTJIE TAXI RANK, DROP OFF AND LOAD AND RETURN THE SAME ROUTE.
- 7.1.1.6. WESTONARIA MAIN TAXI RANK (DAVIES STREET) (Origin), WESTERN AREAS MINE MAIN TAXI RANK (Destination) - GPWRDMGWTS0508(1000141001GV00050381)FROM WESTONARIA DAVIES STREET RANK, LOAD, PROCEED INTO PRESIDENT STREET, PROCEED INTO VAN RIEBECK STREET, PROCEED INTO NEPTUNUS STREET, THEN TURN RIGHT INTO R28, PROCEED AND TURN LEFT INTO N12, THEN TURN RIGHT INTO A PRIVATE ROAD LEADING STRAIGHT TO WESTERN AREAS MINE TAXI RANK, DROP OFF AND LOAD AND RETURN THE SAME ROUTE.
- 7.1.1.7. BEKKERSDAL MAIN TAXI RANK KHOMO-EA-HLABA (Origin), LEEUDOORN MINE TAXI RANK (Destination) -GPWRDMGWTS0533(1000141001GY00050382)FROM BEKKERSDAL MAIN RANK, LOAD, TURN LEFT INTO KHOMO-EA-HLABA STREET, PROCEED AND TURN LEFT INTO R28, THEN TURN RIGHT INTO N12, TURN LEFT INTO PRIVATE ROAD PASSING GLENHARVIE, THEN TURN RIGHT INTO LEEUDORN MINE TAXI RANK, DROP

OFF AND LOAD. AND RETURN SAME ROUTE

- 7.1.1.8. BEKKERSDAL MAIN TAXI RANK KHOMO-EA-HLABA (Origin), LIBANON MINE TAXI RANK (Destination) -GPWRDMGWTS0534(1000141001GZ00050383)FROM BEKEKRSDAL MAIN RANK, LOAD, TURN LEFT INTO KHOMO-EA-HLABA STREET, PROCEED AND TURN LEFT INTO R28, TURN RIGHT INTO VANDERBIJL STREET, TURN LEFT AND PROCEED OVER RAILWAY LINE, TURN RIGHT INTO BRIDGES STREET, THEN PROCEED STRAIGHT TO LIBANON MINE TAXI RANK, DROP OFF AND LOAD RETURN USING SAME ROUTE BACK TO BEKKERSDAL
- 7.1.1.9. BEKKERSDAL MAIN TAXI RANK KHOMO-EA-HLABA (Origin), KLOOF MINE TAXI RANK (Destination) -GWRDMGWTS0536(1000141001GX00050384)FROM BEKKERSDAL MAIN RANK, LOAD, TURN LEFT INTO KHOMO-EA-HLABA STREET, PROCEED AND TURN LEFT INTO R28, TURN RIGHT INTO N12, THEN TURN LEFT INTO ROAD PASSING GLENHARVIE, THEN TURN LEFT INTO PRIVATE ROAD LEADING STRAIGHT TO KLOOF MINE TAXI RANK, DROP OFF AND LOAD AND RETURN BACK SAME ROUTE
- 7.1.1.1 BEKKERSDAL MAIN TAXI RANK KHOMO-EA-HLABA (Origin), CARLETONVILLE MAIN TAXI RANK (Destination) -GPWRDMGWTS0535(10001410000M10050385)FROM BEKKERSDAL MAIN RANK, LOAD, TURN LEFT INTO KHOMO-EA-HLABA STREET, PROCEED AND TURN LEFT INTO R28, PROCEED TILL FOUR-WAY STOP (JHB-POTCH), TURN RIGHT INTO N12 WEST, PROCEED AND TURN RIGHT INTO R501, PROCEED UNTIL FOUR-WAY STOP, TURN RIGHT INTO ADNEW STREET, PROCEED OVER RAILWAY LINE INTO AGATE STREET, PROCEED ACROSS ANNAN ROAD, PROCEED INTO ONXY AVENUE, THEN TURN LEFT INTO CARLETONVILLE TAXI RANK, DROP OFF AND LOAD AND BACK THE SAME ROUTE
- 7.1.1.1 BEKKERSDAL MAIN TAXI RANK KHOMO-EA-HLABA (Origin), ELISBURG MINE TAXI RANK (Destination) -GPWRDMGWTS0537(1000141001GW00050386)FROM BEKKERSDAL MAIN RANK, LOAD, TURN LEFT INTO KHOMO-EA-HLABA STREET, PROCEED AND TURN LEFT INTO R28,TURN RIGHT INTO N12, PROCEED STRAIGHT UNTIL TURNING RIGHT INTO ROAD PASSING HILLSHAVEN, TURN LEFT INTO ROAD LEADING TO ELISBURG MINE TAXI RANK, DROP OFF AND LOAD AND RETURN BACK TO BEKKERSDAL PASS WESTONARIA
- 7.1.1.1 BEKKERSDAL MAIN TAXI RANK KHOMO-EA-HLABA (Origin), VENTERSPOST AND TOWNSHIP PICK UP POINT NEXT TO POST OFFICE (Destination) - GPWRDMGWTS0532(1000141001H100050387)FROM BEKKERSDAL MAIN RANK, LOAD, TURN LEFT INTO KHOMO-EA-HLABA STREET, PROCEED STRAIGHT AND PASS THE R28, TURN RIGHT INTO A ROAD LEADING TO VENTERSPOST, PROCEED AND DROP OFF AT STOP SIGN, TURN RIGHT INTO VENTERSPOST PRIVATE ROAD, PROCEED AND ENTER VENTERSPOST TOWNSHIP TEMPORARY TAXI RANK NEXT TO POST OFFICE, DROP OFF AND LOAD. RETURN BACK THE SAME ROUTE
- 7.1.1.1 BEKKERSDAL MAIN TAXI RANK KHOMO-EA-HLABA (Origin), LERATON HOSPITAL TAXI RANK (Destination) -GPWRDMGWTS0531(1000141001H910050388)FROM BEKKERSDAL MAIN RANK, LOAD, TURN LEFT INTO KHOMO-EA-HLABA STREET, TURN LEFT INTO PANYA-PANYA STREET, PROCEED TO THE NORTH WEST EXIT, TURN RIGHT INTO THE ROAD BETWEEN R28 & R558, THEN STRAIGHT AND TURN LEFT INTO R559. THEN STRAIGHT AND PASS A FOURWAY STOP, AND LEFT INTO LERATONG HOSPITAL MAIN TAXI RANK, DROP OFF AND LOAD. AND RETURN SAME ROUTE
- 7.1.1.1 BEKKERSDAL MAIN TAXI RANK KHOMO-EA-HLABA (Origin), COOKE 1, 2,3 & DOORNKOP MINE TAXI RANK (Destination) - GPWRDMGWTS0530(1000141001HA10050389)FROM BEKKERSDAL MAIN RANK, LOAD, TURN LEFT INTO KHOMO-EA-HLABA STREET, TURN LEFT INTO PANYA-PANYA STREET, THEN PROCEED TOWARDS THE NORTH-WEST, EXIT INTO THE ROAD BETWEEN R28 & R559, THEN TURN RIGHT INTO COOKE 2 MINE RANK, DROP OFF AND LOAD, PROCEED TO COOKE 3 MINE RANK, DROP OFF AND LOAD,PROCEED TO COOKE 1 MINE RANK, DROP OFF AND LOAD,RETURN BACK TO R559, PROCEED AND TURN LEFT INTO R558, PROCEED AND RETURN THE SAME ROUTE TO BEKKERSDAL
- 7.1.1.1 BEKKERSDAL MAIN TAXI RANK KHOMO-EA-HLABA (Origin), LENASIA & BARA MAIN TAXI RANK (STATRADE ROUTE MALL) (Destination) - GPWRDMGWTS0521(1000141001H200050390)FROM BEKKERSDAL MAIN RANK, RIGHT INTO KHOMO-EA-HLABA STREET, LOAD, THEN TURN LEFT INTO R28, THEN TURN LEFT INTO N12 LEADING TO JOHANNESBURG, THEN TURN RIGHT INTO R558 LEADING TO LENASIA, THEN TURN LEFT AND PROCEED OVER THE RAILWAY CROSSING, PROCEED TO MAIN RANK TRADE ROUTE MALL, DROP OFF, THEN BACK TO N12 LEADING TO JOHANNESBURG, THEN TURN LEFT INTO OLD POTCHEFSTROOM ROAD, STRAIGHT, PASS PROTEA GARDENS MALL, DROP OFF, PROCEED TO MARGWANATH TAXI RANK, DROP OFF

AND LOAD AND RETURN THE SAME ROUTE.

- 7.1.1.1 BEKKERSDAL MAIN TAXI RANK KHOMO-EA-HLABA (Origin), WESTERN AREAS MINE MAIN TAXI RANK (Destination) - GPWRDMGWTS0517(1000141001GV00050391)FROM BEKKERSDAL MAIN RANK KHOMO-EA-HLABA STREET, LOAD,TURN LEFT INTO R28 PROCEED, PROCEED PAST SIMUNYE SETTLEMENT, PROCEED TO FOUR WAY STOP, DROP OFF AND LOAD THEN TURN LEFT INTO N12, THEN TURN RIGHT INTO A PRIVATE ROAD LEADING STRAIGHT TO WESTERN AREAS MINE TAXI RANK, DROP OFF AND LOAD AND RETURN THE SAME ROUTE
- 7.1.1.1 BEKKERSDAL MAIN TAXI RANK KHOMO-EA-HLABA (Origin), WESTONARIA MAIN TAXI RANK (EDWARD STREET) (Destination) - GPWRDMGWTS0505(1000141001GU00050392)FROM BEKKERSDAL MAIN TAXI RANK, LOAD, TURN RIGHT INTO KHOMO-EA-HLABA STREET, PROCEED AND TURN LEFT INTO R28, PROCEED AND TURN RIGHT INTO VAN DER BEIJL STREET. DROP OFF AND PICK UP, PROCEED TO GRINAKER, DROP OFF AND PICK UP, THEN TURN LEFT TO RAILWAY CROSSING, THEN TURN RIGHT INTO INDUSTRIAL AREA INTO DARFCALL STREET, PROCEED AND TURN LEFT INTO EDWARD AVENUE, PROCEED AND TURN RIGHT INTO THE WESTONARIA EDWARD STREET TAXI RANK. DROP OFF AND LOAD.

RETURN THE SAM EROUTE

ALTERNATIVELY: FROM R28, DROP OFF AT REAKAGA ROAD, PROCEED AND TURN BACK INTO EDWARD STREET, PROCEED ON EDWARD AND DROP OFF ALONG THE ROAD, PROCEED UNTIL YOU EBTER THE WESTONARION EDWARD STREET TAXI RANK

RETURN: TURN RIGHT INTO FORBES STREET, TURN LEFT INTO BOTHA STREET, TURN RIGHT INTO EDWARD STREET, AND PROCEED THROUGH THE SAME ROUTE TO BEKKERSDAL MAIN TAXI RANK.

- 7.1.1.1 BEKKERSDAL MAIN TAXI RANK KHOMO-EA-HLABA (Origin), CARLETONVILLE MAIN TAXI RANK (Destination) -GPWRDMGWTS0529(10001410000M10050393)FROM BEKKERSDAL TAXI RANK ON KHOMO-EA-HLABA STREET, LOAD, TURN LEFT INTO R28, PROCEED PAST SIMUNYE SETTLEMENT UNTIL FOURWAY STOP (JOHANNESBURG-POTCHEFSTROOM). TURN RIGHT INTO N12 WEST, PROCEED AND TURN RIGHT INTO R501, PROCEED TO COROBRICK, DROP OFF, PROCEED TO EAST-DRIEFONTEIN ROAD, DROP OFF, PROCEED TO WEST-DRIEFONTEIN ROAD, DROP OFF, PROCEED TO FOURWAY STOP, TURN RIGHT INTO AGNEW ROAD, PROCEED OVER RAILWAY LINE INTO AGATE STREET, PROCEED PASS ANNAN ROAD, THEN TURN INTO ONXY AVENUE, AND THEN TURN LEFT INTO CARLETONVILLE TAXI RANK, DROP OFF AND LOAD AND BACK THE SAME ROUTE
- 7.1.1.1 BEKKERSDAL MAIN TAXI RANK KHOMO-EA-HLABA (Origin), JOHANNESBURG WANDERES MAIN RANK (Destination) - GPWRDMGWTS0524(1000141001H600050394)FROM BEKKERSDAL TAXI RANK, LOAD, PROCEED INTO KHOMO-EA-HLABA STREET, PROCEED PASS BEKKERSDAL WEST CLINIC UNTIL STOP SIGN, TURN RIGHT INTO R28. AT THE FOUR-WAY STOP, TURN LEFT INTO N12, PROCEED PASS ZUURBEKOM GARAGE, DROP OFF AND PICK UP, PROCEED TO LENZ N12 ROBOT, DROP OFF ALONG THE ROAD, PROCEED PASS THE SOWETO TURN-OFF, PROCEED ON N12, TURN LEFT INTO M2 EAST AND THEN TURN INTO RISSIK STREET. TURN RIGHT INTO BREE STREET AND THEN TURN LEFT INTO WANDERERS STREET, PROCEED AND ENTER WANDERES TAXI RANK. DROP OFF AND LOAD AND BACK THE SAME ROUTE.
- 7.1.1.2 BEKKERSDAL MAIN TAXI RANK KHOMO-EA-HLABA (Origin), MACHAENENG TAXI RANK (Destination) -GPWRDMGWTS0547(1000141001H800050395)FROM BEKKERSDAL TAXI RANK, LOAD, TURN LEFT INTO KHOMO-EA-HLABA STREET, PROCEED AND TURN LEFT INTO R28 TO VEREENIGING, PROCEED AND PASS THE JHB-POTCH FOUR-WAY STOP. PROCEED ON R28 AND TURN LEFT INTO GOLDEN HIGHWAY, AND TURN RIGHT INTO EVATON. COLLECT HAWKERS FROM THE FOLLOWING ADDRESS – 293 AVENDAL RD, 276 BATES ROAD, 293 WEST ROAD, 380 AVONDAL ROAD, 277 AVONDAL RD BACK THE SAME ROUTE
- 7.1.1.2 WESTONARIA MAIN TAXI RANK (FORGES STREET) (Origin), RANDFONTEIN STATION MAIN TAXI RANK (Destination) - GPWRDMGWTS0501(1001GT1001G110050397)FROM WESTONARIA FORBES STREET MAIN TAXI RANK, LOAD, PROCEED INTO FORBES STREET, PROCEED INTO BOTHA STREET, PROCEED TO EDWARD STREET, PROCEED INTO R28, DROP-OFF AND LOAD NEXT TO SEGAETSHO ROAD, PROCEED TO NGQONYELA STREET, DROP -OFF AND PICK UP, PROCEED TO FOUR WAYS STOP, DROP OFF, PROCEED TO RANDFONTEIN MAIN REEF ROAD AND THEN TURN LEFT INTO TWEEDE STREET, TURN RIGHT INTO VILLAGE STREET, DROP OFF, PROCEED TO SUTHERLAND STREET, TURN RIGHT INTO RANDFONTEIN STATION MAIN TAXI RANK, DROP OFF AND LOAD. RETURN THE SAME ROUTE
- 7.1.1.2 BEKKERSDAL MAIN TAXI RANK KHOMO-EA-HLABA (Origin), RANDFONTEIN STATION MAIN TAXI RANK (Destination) - GPWRDMGWTS0525(1000141001G110050398)FROM KHOMO-EA-HLABA STREET, LOAD, TURN RIGHT INTO R28 TO RANDFONTEIN, PROCEED TO PELZVALLEY ROAD, DROP OFF AND PICK UP ALONG THE

ROAD, PROCEED TO SEGAETSHO ROAD, DROP OFF AND PICK UP, PROCEED TO NGQONYELA STREET, DROP OFF AND PICK UP, PROCEED TO FOUR WAY STOP, DROP OFF, PROCEED TO RANDFONTEIN MAIN REEF ROAD, TURN LEFT INTO TWEEDE STREET, AND TURN RIGHT INTO VILLAGE STREET, DROP OFF, PROCEED TO SUTHERLAND STREET, TURN LEFT AND ENTER RANDFONTEIN STATION MAIN TAXI RANK, DROP OFF AND LOAD AND RETURN SAME ROUTE.

- 7.1.1.2 WESTONARIA MAIN TAXI RANK (DAVIES STREET) (Origin), LEEUDOORN MINE TAXI RANK (Destination) -GPWRDMGWTS0512(1000VO1001GY00050399)FROM WESTONARIA DAVIES STREET MAIN RANK, LOAD, TURN LEFT INTO PRESIDENT STEIN STREET, PROCEED AND TURN RIGHT INTO VAN BIEBEEK STREET, TURN RIGHT INTO JAN BLIGNAUT ROAD, PROCEED AND JOIN N12 LEADING TO POTCEFSTROOM, THEN TURN LEFT INTO A PRIVATE ROAD, DROP OFF AND LOAD, PROCEED PASS GLENHARVIE, THEN TURN RIGHT INTO A PRIVATE ROAD LEADING TO LEEUDORN MINE TAXI RANK, DROP OFF AND LOAD AND RETURN THE SAME ROUTE
- 7.1.1.2 WESTONARIA MAIN TAXI RANK (DAVIES STREET) (Origin), POORTJIE MAIN TAXI RANK (Destination) -GPWRDMGWTS0515(1000VO1001H000050400)FROM WESTONARIA DAVIES STREET RANK, LOAD, PROCEED INTO PRESIDENT STREET, PROCEED INTO NEPTUNUS STREET, THEN TURN RIGHT INTO R28, PROCEED PASS FOUR WAY STOP, ALONG R28 DROP OFF, PROCEED TO ENGEN GARAGE DROP OFF AND PICK UP, PROCEED TO JACHFONTEIN, DROP OFF AND PICK UP, PROCEED AND TURN LEFT INTO A ROAD LEADING TO POORTJIE MAIN RANK, DROP OFF AND LOAD AND RETURN THE SAME ROUTE
- 7.1.1.2 BEKKERSDAL MAIN TAXI RANK KHOMO-EA-HLABA (Origin), WESTERN AREAS MINE MAIN TAXI RANK (Destination) - GPWRDMGWTS0538(1000VO1001GV00050401)FROM BEKKERSDAL MAIN TAXI RANK, LOAD, TURN LEFT INTO KHOMO-EA-HLABA STREET, TURN LEFT INTO R28, PROCEED PAST SIMUNYE SETTLEMENT, TURN LEFT INTO N12, THEN TURN RIGHT INTO PRIVATE ROAD LEADING TO WESTERN AREAS MINE TAXI RANK, DROP OFF AND LOAD. AND RETURN THE SAME ROUTE
- 7.1.1.2 WESTONARIA MAIN TAXI RANK (DAVIES STREET) (Origin), ELISBURG MINE TAXI RANK (Destination) -GPWRDMGWTS0509(1000VO1001GW00050402)FROM WESTONARIA DAVIES STREET RANK, LOAD, PROCEED INTO PRESIDENT STREET, PROCEED INTO VAN RIEBEECK STREET, PROCEED INTO NEPTUNUS STREET, THEN TURN RIGHT INTO R28, PROCEED PASS FOUR WAY STOP, DROP OFF AND PICK UP ALONG R28, PROCEED INTO R28 ROAD LEADING TO VEREENIGING, THEN TURN RIGHT INTO A PRIVATE ROAD PASSING HILLSHAVEN, DROP OFF AND PICK UP, THEN PROCEED INTO D1520 ROAD, TURN LEFT INTO A PRIVATE ROAD LEADING TO ELISBURG MINE TAXI RANK. DROP OFF AND LOAD AND RETURN THE SAME ROUTE.
- 7.1.1.2 WESTONARIA MAIN TAXI RANK (DAVIES STREET) (Origin), LENASIA & BARA STATION MAIN TAXI RANK (TRADE ROUTE MALL) (Destination) GPWRDMGWTS0522(1000VO1001H300050403)FROM WESTONARIA DAVIES STREET RANK, LOAD, PROCEED INTO PRESIDENT STREET, PROCEED INTO VAN RIEBEECK STREET, PROCEED INTO NEPUTUNUS STREET, TURN RIGHT INTO R28, THEN LEFT INTO N12, PROCEED TO ZUURBEKOM GARAGE, DROP OFF AND LOAD, PROCEED INTO R558, LEADING TO LENASIA, PROCEED OVER THE RAILWAY CROSSING, PROCEED TO TRADE ROUTE MALL MAIN RANK, DROP OFF BACK, RETURN BACK TO N12 LEADING TO JOHANNESBURG, THEN TURN LEFT INTO OLD POTCHEFSTROOM ROAD, PROCEED TO PROTEA GARDEN MALL, DROP OFF, PROCEED TO MOROKA POLICE STATION, DROP OFF ALONG THE ROAD, PROCEED TO PIMVILLE, DROP OFF ALONG THE ROAD , PROCEED TO BARAGWANATH TAXI RANK, DROP OFF AND LOAD. AND RETURN THE SAME ROUTE
- 7.1.1.2 WESTONARIA MAIN TAXI RANK (DAVIES STREET) (Origin), KLOOF MINE TAXI RANK (Destination) -GPWRDMGWTS0510(1000VO1001GX00050404)FROM WESTONARIA DAVIES STREET TAXI RANK, LOAD, TURN LEFT INTO PRESIDENT STYN STREET, TURN RIGHT INTO VAN RIEBEECK STREET, TURN RIGHT INTO JAN BLIGNAUT STREET, THEN TURN RIGHT INTO N12 LEADING TO POTCHEFSTROOM, THEN TURN LEFT INTO A PRIVATE ROAD, DROP OFF AND PICK UP, TURN LEFT INTO BURNSKLOOF DRIVE, DROP OFF NEXT TO TOTAL GARAGE, PROCEED AND TURN LEFT INTO WATERKLOOF STREET, PROCEED PASS FOURWAY STOP, TURN RIGHT INTO BLOMSKLOOF DRIVE, PROCEED AND DROP OFF AND PICK UP AT SPAR, PROCEED AND TURN RIGHT INTO DE VILLIERSKLOOF STREET, DROP OFF, PROCEED AND TURN LEFT INTO PROTEA AVENUE, DROP OFF, TURN BACK AT PINE STREET AND RETURN ALONG PROTEA AVENUE, TURN LEFT INTO GLENHARVIE ROAD, PROCEED PASS KLOOF MINE MAIN OFFICES, PROCEED AND TURN LEFT INTO THE KLOOF OLD POST OFFICES, PROCEED AND TURN RIGHT INTO THE MINE MAIN GATE, PROCEED INTO THE MINE TAXI RANK, DROP OFF AND LOAD.RETURN THE SAME ROUTE
- 7.1.1.2 WESTONARIA MAIN TAXI RANK (EDWARD STREET) (Origin), COOKE 3 MINE TAXI RANK (Destination) -GPWRDMGWTS0527(1001GU1001HB10050405)FROM WESTONARIA EDWARD STREET MAIN TAXI RANK, LOAD, TURN RIGHT FORBES STREET, PROCEED AND TURN LEFT INTO VAN REEBIEK STREET, TURN LEFT INTO

NEPTUNUS STREET, TURN RIGHT INTO R28, TURN LEFT INTO N12, PROCEED PASS SIMUNYE EXT 4, TURN LEFT INTO COOK SECTION PRIVATE RD, PROCEED ACROSS RAILWAY LINE, PROCEED AND ENTER COOK 3 MINE TAXI RANK, DROP OFF AND LOAD. RETURN THE SAME ROUTE

- 7.1.1.3 WESTONARIA MAIN TAXI RANK (DAVIES STREET) (Origin), VENTERSPOST AND TOWNSHIP PICK UP POINT NEXT TO POST OFFICE (Destination) - GPWRDMGWTS0520(1001GU1001H100050406)FROM WESTONARIA FORBES RANK, LOAD, TURN LEFT INTO FORBES STREET, THEN LEFT INTO CONDRINGTON STREET, THEN RIGHT OVER THE RAILWAY CROSSING, PROCEED AND TURN LEFT INTO VANDERBIJL STREET, PROCEED STRAIGHT TO VENTERPOST MINE, DROP OFF AND LOAD, THEN PROCEED TO VENTERPOST TOWNSHIP, DROP OFF AND LOAD. AND RETURN THE SAME ROUTE.
- 7.1.1.3 WESTONARIA MAIN TAXI RANK (DAVIES STREET) (Origin), RANDFONTEIN STATION MAIN TAXI RANK (Destination) - GPWRDMGWTS0526(1001GT1001G110050407)FROM FORBES STREET TAXI RANK, LOAD, PROCEED INTO FORBES STREET, PROCEED INTO BOTHA STREET, PROCEED UP TO EDWARDS STREET, TURN RIGHT INTO R28, PROCEED TO PEZVALLEY ROAD, DROP OFF, PROCEED TO SEGAETSHO ROAD DROP OFF, PROCEED TO NGQONYELA STREET, DROP OFF, PROCEED TO FOUR-WAY STOP, DROP OFF, PROCEED TO MAIN REEF ROAD IN RANDFONTEIN, TURN LEFT INTO TWEEDE STREET, TURN RIGHT INTO VILLAGE STREET, DROP OFF, PROCEED TO SUTHERLAND STREET, TURN LEFT INTO RANDFONTEIN STATION TAXI RANK, DROP OFF AND LOAD AND RETURN THE SAME ROUTE.
- 7.1.1.3 BEKKERSDAL MAIN TAXI RANK KHOMO-EA-HLABA (Origin), LEEUDOORN MINE TAXI RANK (Destination) -GPWRDMGWTS0511(1001H51001GY00051613)FROM BEKKERSDAL MAIN TAXI RANK, LOAD, TURN RIGHT INTO KHOMO-EA-HLABA STREET, PROCEED TO R28 ROAD, TURN LEFT INTO R28, THEN TURN RIGHT INTO N12, LEADING TO POTCHEFSTROOM, THEN TURN LEFT INTO A PRIVATE ROAD, DROP OFF AND LOAD, PROCEED PASS GLENHARVIE, THEN TURN RIGHT INTO A PRIVATE ROAD LEADING TO LEEUDORN MINE TAXI RANK DROP OFF AND LOAD AND RETURN THE SAME ROUTE.
- 7.1.1.3 WESTONARIA MAIN TAXI RANK (DAVIES STREET) (Origin), LIBANON MINE TAXI RANK (Destination) -GPWRDMGWTS0514(1000VO1001GZ00051614)FROM WESTONARIA DAVIES STREET TAXI RANK, LOAD, TURN LEFT INTO PRESIDENT STYN STREET, TURN RIGHT INTO BOTHA STREET WHICH JOINS BRIDGES STREET, THEN PROCEED STRAIGHT TO LIBANON MINE TAXI RANK. DROP OFF AND LOAD. AND RETURN THE SAME ROUTE
- 7.1.1.3 WESTONARIA MAIN TAXI RANK (DAVIES STREET) (Origin), CARLETONVILLE MAIN TAXI RANK (Destination) -GPWRDMGWTS0528(1000VO10000M10051617)FROM DAVIES STREET TAXI RANK, LOAD, PROCEED INTO ALLEN STREET, TURN RIGHT INTO BOTHA STREET, TURN LEFT INTO LIBANON GOLD MINE PRIVATE ROAD, THEN TURN RIGHT INTO N12 (JOHANNESBURG-POTCHEFSTROOM ROAD), THEN TURN RIGHT INTO R501, PROCEED PASS COROBRICK, DROP OFF, PROCEED TO EAST-DRIEFONTEIN ROAD, DROP OFF, PROCEED TO WEST-DRIEFONTEIN ROAD, DROP OFF, PROCEED TO FOUR WAY STOP, TURN INTO AGNEW STREET, PROCEED OVER RAILWAY LINE INTO AGATE STREET,PROCEED PASS ANNAN ROAD, THEN TURN INTO ONYX AVENUE, THEN TURN LEFT INTO CARLETONVILLE TAXI RANK, DROP OFF AND LOAD. AND BACK SAME ROUTE.

LIMPOPO/POLOKWANE

Address to which representations must be submitted: Department Roads and Transport, Private Bag X9491, Polokwane, 0700, and the respective applicants.

Full particulars in respect of each application are open to inspection at the Local Road Transportation Board's Office.

5) 1 x 15 (Seating)

3) PO Box 2062, Burgersfort, Burgersfort, 1150

Gazette Number: APRIL2017 (26 Apr 2017)

Burgersfort Local and Long Distance Taxi Association

NLTA 5/2009

- 1) AOLPLOLB10431 2) PE Matsana 5604065604088
- 4) LMPPB18366 Amendment of Route
- 6)
- 7.1.) Proposed List of Routes
- 7.1.1.) Minibus taxi-type service
- 7.1.1.1. Burgersfort (Greater Tubatse Rural) (Origin) MPBRC00207(82093C10039956)From Burgersfort To Johannesburg Via Springs
- 7.1.1.2. Burgersfort (Greater Tubatse Rural) (Origin), Hartenbos (Mosselbay) (Destination) -MPBRC00208(82093C4200HM10039957)From Burgersfort To Pretoria Via Witbank
- 7.1.1.3. Burgersfort (Greater Tubatse Rural) (Origin), Durban Metro (Destination) -BRCLP020109(52093C21004R10179561)ROUTE 11

FORWARD JOURNEY

FROM BURGERSFORT TAXI RANK, LYDENBURG, DULLSTROOM, BELFAST, CAROLINA, ERMELO, ARMASFORT, NEWCASTLE, LADYSMITH, PITERMARITZBURG, PINETOWN AND PROCEED TO DURBAN TAXI RANK.

SUBJECT TO THE CONDITION THAT NO PSSENGERS MAY BE LOADED AND OFF-LOADED ON THE FORWARD AND RETURN JOURNEY.

RETURN JOURNEY VIA THE SAME ROUTE IN REVERSE.

7.1.1.4. Burgersfort (Greater Tubatse Rural) (Origin), Cape Town Taxi Rank(Cape Town) (Destination) -BRCLP022310(52093C4000WB10179563)ROUTE 12

FORWARD JOURNEY

FROM BURGERSFORT TAXI RANK, STEELPOORT, MIDDELBURG, N12 (BENONI), NI SOUTH, VENTERSBURG, BLOEMFONTEIN, COLESBURG, WORSTER, PAARL AND PROCEED TO CAPE TOWN TAXI RANK.

SUBJECT TO THE CONDITION THAT NO PASSENGERS WILL BE LOADED AND OFF-LOADED ON THE FORWARD AND RETURN JOURNEY.

RETURN JOURNEY VIA THE SAME ROUTE IN REVERSE

7.1.1.5. Burgersfort (Greater Tubatse Rural) (Origin), Umtata Urban (Umtata) (Destination) -BRCLP090871(52093C3202WN10179564)ROUTE 6

FORWARD JOURNEY

FROM BURGERSFORT TAXI RANK, LYDENBURG, DULLSTROOM, BELFAST, CAROLINA, ERMELO, ARMASFORT, NEW-CASTLE, LADYSMITH, PIETERMARITZBURG, UNDERBURG, KOKSTAD, LUSISIKI, PORTSHEPPSTONE TAXI RANK, MOUNT FRERE, AND PROCEED TO UMTHATHA TAXI RANK.

SUBJECT TO THE CONDITION THAT NO LOADING OF PASSENGERS BETWEEN BURGERSFORT AND UMTHATHA BUT PASSENGERS MAY BE OFFLOADED ALONG THE ROUTE.

SUBJECT TO THE CONDITION THAT NO LOADING OF PASSENGERS BETWEEN KOKSTAD AND BURGERSFORT, BUT PASSENGERS MAY BE OFF-LOADED ALONG THE WAY ON THE RETURN JOURNEY

ALTERNATIVE ROUTE

FROM BURGERSFORT TAXI RANK, STEELPOORT, MIDDELBURG, BETHAL, STANDERTON, VREDE, WARBEN, BETTLEHEM, LADYBRAND, ALIWAL NORTH, JAMESTOWN, QUEESTOWN, ENGCOBO, BUTTERWORTH AND PROCEED TO UMTHATHA TAXI RANK.

SUBJECT TO THE CONDITION THAT NO LOADING OF PASSENGERS BETWEEN BURGERSFORT AND UMTHATHA BUT PASSENGERS MAY BE OFF-LOADED ALONG THE WAY.

RETURN JOURNEY VIA THE SAME ROUTE IN REVERSE

7.1.1.6. Burgersfort (Greater Tubatse Rural) (Origin), Ladybrand (Destination) -BRCLP123450(52093C7100BE10179573)ROUTE 7

FORWARD JOURNEY

FROM BURGERSFORT TAXI RANK, STEELPOORT, MIDDELBURG, BETHAL, STANDERTON, VREDE, WARDEN, BETLEHEM, FOURIESBURG TAXI RANK, FICKSBURG TAXI RANK AND PROCEED TO LADYBRAND TAXI RANK.

SUBJECT TO THE CONDITION THAT NO LOADING OF PASSENGERS BETWEEN BURGERSFORT AND LADYBRAND BUT, PASSENGERS MAY BE OFF-LOADED ALONG THE WAY,

RETURN JOURNEY VIA THE SAME ROUTE IN REVERSE.

7.1.1.7. Burgersfort (Greater Tubatse Rural) (Origin), Groblersdal (Groblersdal) (Destination) -BRCLP66822(52093C5201NM10179577)ROUTE 4

FORWARD JOURNEY

FROM BURGERSFORT TAXI RANK, STEELPOORT, STOFBERG AND PROCEED TO GROBLERSDAL TAXI RANK.

RETURN JOURNEY VIA THE SAME ROUTE IN REVERSE.

7.1.1.8. Burgersfort (Greater Tubatse Rural) (Origin), Lydenburg (Lydenburg) (Destination) -BRCLP111100(52093C8200XJ10179580)ROUTE 1

FORWARD JOURNEY

FROM BURGERSFORT TAXI RANK USING ROAD R37 TO LYDENBERG TAXI RANK.

RETURN JOURNEY VIA THE SAME ROUTE IN REVERSE

7.1.1.9. Burgersfort (Greater Tubatse Rural) (Origin), Komatipoort (Komatiepoort) (Destination) -BRCLP337800(52093C8201E110179582)ROUTE 9

FORWARD JOURNEY

FROM BURGERSFORT TAXI RANK, LYDENBURG, NELSPRUIT TAXI RANK, MALELANE AND PROCEED TO KOMATIPOORT TAXI RANK .

SUBJECT TO THE CONDITION THAT NO LOADING IN NELSPRUIT ON FORWARD JOURNEY BUT PASSENGERS MAY BE OFF-LOADED, BUT LOADING AND OFF-LOADING ON THE RETURN JOURNEY.

RETURN JOURNEY VIA THE SAME ROUTE IN REVERSE.

7.1.1.1 Burgersfort (Greater Tubatse Rural) (Origin), Witbank (Destination) - BRCLP09098(52093C8100MX10179607)ROUTE 13

FORWARD JOURNEY

FROM BURGERSFORT TAXI RANK, STEELPOORT, STOFBERG, MIDDELBURG AND PROCEED TO WITBANK TAXI RANK.

RETURN JOURNEY VIA THE SAME ROUTE IN REVERSE

7.1.1.1 Burgersfort (Greater Tubatse Rural) (Origin), SPRINGS MAIN TAXI RANK (Destination) -BRCLP03110(52093C1001OG10179608)ROUTE 14

FORWARD JOURNEY

FROM BURGERSFORT TAXI RANK, STEELPOORT, STOFFBERG, MIDDELBURG, WITBANK, DELMAS AND PROCEED TO SPRINGS TAXI RANK.

RETURN JOURNEY VIA THE SAME ROUTE IN REVERSE.

7.1.1.1 Burgersfort (Greater Tubatse Rural) (Origin), OAKMOOR TAXI RANK (Destination) -BRCLP00219(52093C1001SP10179609)ROUTE 15

FORWARD JOURNEY

FROM BURGESFORT TAXI RANK, STEELPOORT, STOFFBERG, MIDDELBURG, WITBANK, BRONKHORSPRUIT, BAPSFONTEIN AND PROCEED TO OAKMORE TAXI RANK.

RETURN JOURNEY VIA THE SAME ROUTE IN REVERSE.

7.1.1.1 Burgersfort (Greater Tubatse Rural) (Origin), Pretoria (Destination) - BRCLP100390(52093C1100HM10179610)ROUTE 16

FORWARD JOURNEY

FROM BURGERSFORT TAXI RANK , STEELPOORT, STOFFBERG, MIDDELBURG, WITBANK, BRONKHORSPRUIT AND PROCEED TO PRETORIA(PRINSLOO TAXI RANK)

RETURN JOURNEY VIA THE SAME ROUTE IN REVERSE.

7.1.1.1 Burgersfort Taxi Rank (Origin), Secunda Taxi Rank(Secunda) (Destination) -BRCLP010102(5000ZA8000RL10179567)ROUTE 10

FORWARD JOURNEY

FROM BURGERSFORT TAXI RANK TO STEELPOORT, MIDDELBURG, BETHAL, TRICHSRDT AND PROCEED TO SECUNDA TAXI RANK.

SUBJECT TO THE CONDITION THAT NO LOADING OF PASSENGERS BETWEEN BURGERSFORT AND SECUNDA ON THE FORWARD AND RETURN JOURNEY.

RETURN JOURNEY VIA THE SAME ROUTE IN REVERSE.

7.1.1.1 Burgersfort Taxi Rank (Origin), Rustenburg Taxi Rank(Rustenburg) (Destination) -BRCLP11008(5000ZA6000YJ10179569)RPOUTE 8

FORWARD JOURNEY

FROM BURGERSFORT TAXI RANK, STEELPOORT, MIDDELBURG, N4, PRETORIA, BRITZ TAXI RANK, AND PROCEED TO RUSTENBURG TAXI RANK.

SUBJECT TO THE CONDITION THAT NO LOADING IN BRITZ ON FORWARD JOURNEY BUT PASSENGERS MAY BE OFF-LOADED, BUT LOADING ON THE RETURN JOURNEY IN BRITZ.

RETURN JOURNEY VIA THE SAME ROUTE IN REVERSE.

7.1.1.1 Burgersfort Taxi Rank (Origin), Steelpoort/Burgersfort (Destination) - BRCLP0908031(5000ZA5100JV00179570)ROUTE 5

FORWARD JOURNEY

FROM RIBA CROSS TAXI RANK TO STEELPOORT TAXI RANK.

RETURN JOURNEY VIA THE SAME ROUT IN REVERSE.

7.1.1.1 Burgersfort Taxi Rank (Origin), PARK CITY MAIN TAXI RANK (Johannesburg) (Destination) -BRCLP00976(5000ZA1000Z710179611)ROUTE 2

FORWARD JOURNEY

FROM BURGERSFORT TAXI RANK, STEELPOORT, MIDDELBURG, WITBANK,, DELMAS, AND PROCEED TO JOHANNESBURG TAXI RANK.

RETURN JOURNEY VIA THE SAME ROUTE IN REVERSE.

7.1.1.1 Burgersfort Taxi Rank (Origin), GERMISTON MAIN TAXI RANK (Destination) -BRCLP030102(5000ZA1001MM10179612)ROUTE 3

FORWARD JOUNEY

FROM BURGERSFORT TAXI RANK, STEELPOORT, STOFBERG, MIDDELBURG, DELMAS, SPRINGS, BRAKPAN, BOKSBURG, BENONI, AND PROCEED TO GERMISTON TAXI RANK.

RETURN JOURNEY VIA THE SAME ROUTE IN REVERSE.

7.2.) Current List of Routes

7.2.1.) Minibus taxi-type service

7.2.1.1. Burgersfort (Greater Tubatse Rural) (Origin) - MPBRC00207(82093C10039956)From Burgersfort To Johannesburg Via Springs

1) AOLPLOLB11491 2) April Klaas Motha 8204165589086 8	 P O BOX 781, Groblersdal, Sekhukhune, 0470 Groblersdal taxi Association 		
4) LMPPB110894 Transfer of OL	5) 1 x 15 (Seating)		
6)	Gazette Number: APRIL2017 (26 Apr 2017)		
7.1.) Proposed List of Routes7.1.1.) Minibus taxi-type service			
, ,,	nor Crableredel to Ctaffbarr		
7.1.1.1. Groblersdal (Origin) - mpbrc00129(81006V10039936)F	rom Groblersdal to Stonberg.		
7.1.1.2. Groblersdal (Origin), Groblersdal (Destination) - mpbrc	00127(81006V81006V00039937)From Groblersdal to Maleoskop.		
7.1.1.3. Groblersdal (Groblersdal) (Origin), Groblersdal (Groblersdal) (Destination) - MPBRC000241(8201NM8201NM00042101)From Groblersdal to Loskop Dam.			
7.1.1.4. Groblersdal (Groblersdal) (Origin), Matshiding (Dr J S M MPBRC000242(8201NM8200UO10042102)From Grob			
7.1.1.5. Groblersdal (Groblersdal) (Origin), Pietersburg Central MPBRC000243(8201NM52090G10042103)From Grob			
7.1.1.6. Groblersdal (Groblersdal) (Origin), Groblersdal (Groblersdal) (Destination) - MPBRC000244(8201NM8201NM00042104)From Groblersdal to Stoffberg.			
7.1.1.7. Groblersdal (Groblersdal) (Origin), Groblersdal (Groblersdal) (Destination) - MPBRC000447(8201NM8201NM00042407)From Groblresdal to Monsterlus			
1) AOLPLOLB91646 2) MAMASELE DINA THOKWANE 7103160539081	3) BOX 3193, NEBO, SEKHUKHUNE, 1059 JANE FURSE LONG DISTANCE TAXI ASSOCIATION		
4) LLPLOLB88888 Transfer of OL	5) 1 x 14 (Seating)		
6)	Gazette Number: APRIL2017 (26 Apr 2017)		
7.1.) Proposed List of Routes			
7.1.1.) Long distance service			

7.1.1.1. Jane Furse (Makhuduthamaga Rural) (Origin), Johannesburg CBD (Central Region) (Destination) -BRCLP07013(52095E1205GJ10048688)ROUTE ONE

FROM JANE FURSE TAXI RANK DISTRICT SEKHUKHUNE PROVINCE LIMPOPO TO OAKMOOR TAXI, TEMBISATOWNSHIP, JOHANNESBURG, VEREENIGING VIA MASLEROM, OUDE STAD, MORGENZON, UITKYK, RIETFONTEIN, NEBO, VLEESCHBOOM, VERSFONTEIN, KLIPRUIT, GEMSBOKSPRUIT, VRISCHGEWACHD, LUCKAU, ZUIKERBOSCHPLAATS, EENSGEVONDEN, TAFELKOP, R25 DENNILTON ROAD, VERENA, BRONKHONSPRUIT, WELBEKENDE, BABSFONTEIN, KALKFONTEIN, TEMBISA OAKMOOR, VIA BAPSFONTEIN, KALKFONTEIN, R21, R24, R22, ROAD WAY AVENUE, KITCHENER AVENUE, BEZUIDENHOUT, BETRAM ROAD, CHARLTON, SARATOGA AVENU, WOLMARANS STREET, HARRISON STREET, DEVILLERS STREET, WANDERS STREET, PARKSTATION TAXI RANK, JOHANNESBURG VIA BAPSFONTIN, KALFONTEIN, R21, R24, R22, M3, ALBERTON, MEYERTON, VERRENIGING VOORTREKKER STREET TOVEREENIGING TAXI RANK

RETURN JOURNEY

VIA THESAME ROUTE IN REVERSE

ONDITIONS AND RESTRICTIONS: SUBJECT TO THE CONDITION THAT PASSENGERSMAY BE LOADED AND OFFLOADED FROM JANE FURSE TO TEMBISA, JOHANNESBURG AND VERENIGING, BUT WITH RESTRICTIONS THAT NO PASSENGERS BE LOADED IN GAUTENG PROVINCE ON THE FORWARD JOURNEY.

ON THE RETURN JOURNEY ONLY PASSENGERS BOUNDFOR JANE FURSEMAY BE LOADED

^{7.2.1.2.} Burgersfort (Greater Tubatse Rural) (Origin), Hartenbos (Mosselbay) (Destination) -MPBRC00208(82093C4200HM10039957)From Burgersfort To Pretoria Via Witbank

- 3) Box 5727, GROBLERSDAL, SEKHUKHUNE, 0470 1) AOLPLPRE11738 2) Wonderboy Koos Mthimunye 3 8407115536087 Jane Furse Pretoria Taxi Association 4) LLPLOLB31847 Transfer of OL 5) 1 x 22 (Seating) 6) Gazette Number: APRIL2017 (26 Apr 2017) 7.1.) Proposed List of Routes 7.1.1.) Minibus taxi-type service 7.1.1.1. Jane Furse (Makhuduthamaga Rural) (Origin), Denneboom (Pretoria) (Destination) -BRCLP55550(52095E1209ZO10050064)ROUTE ONE FROM JANEFURSE TO DENNEBOOM (PRETORIA) VIA PHOKWANE, NEBO, VLEESCHBOOM, MONTERLUS, GROBLERSDAL, DENNILTON, MOTETI, KWAGGAFONTEIN, KWA-MHLANGA, MOLOTO, CULLINAN, MAMELODI EAST, MAMELODI WEST TO DENNEOOM TAXI RANK OR VIA PHOKWANE, NEBO VLEESCHBOOM, MONTERLUS, GROBLERSDAL, DENNILTON, VERINA, BRONKHORSPRUIT, N4 PRETORIA, MAMELODI TO DENNEBOOM TAXI RANK AND RETURN ON THE SAME ROUTE 3) P O BOX 72, DREIKOP, DREIKOP, 1129 Dilokong 1) AOLPLPRE13042 2) MS NAPO 4910105252080 Rehlophegile United Taxi Association 4 4) LLPLOLB22694 Amendment of Route 5) 1 x 14 (Seating) Gazette Number: APRIL2017 (26 Apr 2017) 6) 7.1.) Proposed List of Routes 7.1.1.) Minibus taxi-type service 7.1.1.1. Leporogong(Lebowakgomo) (Lepelle-Nkumpi Rural) (Origin), Burgersfort (Greater Tubatse Rural) (Destination) -BRCLP88810(520ALB82093C10050068)FORWARD JOURNEY FROM BURGERSFORT TO LEPOROGONG (LEEUKOP) TAXI RANK FORWARD JOURNEY LOADING AND OFF LOADING VIA ROAD NO. R37, MASHAMOTHANE, RIBA CROSS, DRIEKOP, SELALA, MANYAKA, MASHISHI, MQROKE, MOOILEK PHASHA, MPUSHENG, LOADING AND OFF LOADING THE SAME ROUTE IN REVERSE TO BURGERSFORT. ATOK MINE, MALOMANE, MARUPING, MOGABANENG, SELEPE, SEELANE, MONGATANE, MODIMELLE, DIPHALE, MAROGA, MAGABANENG, MAANDAGSHOEK, MOOIHOEK, TURN RIGHT AT ROAD NO. R37 TO BURGHERSFORT TAXI RANK LOADING AND AND OFF LOADING THE SAME ROUTE IN REVERSE TO LEPOROGONG TAXI RANK. FORWARD JOURNEY, LOADING AND OFF LOADING MALOKELA, SHAKUNG, PODILE, MOTOLOLO, TURN RIGHT AT ROAD NO. R37 TO BURGHERSFORT TAXI RANK LOADING AND OFF LOADING THE SAME ROUTE IN REVERSE TO LEPOROGONG TAXI RANK. 7.1.1.2. Burgersfort (Greater Tubatse Rural) (Origin), Burgersfort (Greater Tubatse Rural) (Destination) mpbrc00120(82093C82093C00039929)FROM BURGERSFORT TO MALOKELA. 7.1.1.3. Burgersfort (Greater Tubatse Rural) (Origin), Burgersfort (Greater Tubatse Rural) (Destination) mpbrc00121(82093C82093C00039930)FROM BURGERSFORT TO MALOKELA. 7.1.1.4. Burgersfort (Greater Tubatse Rural) (Origin), Burgersfort (Greater Tubatse Rural) (Destination) -MPBRC(82093C82093C00039931)From Burgersfort to Podile. 7.1.1.5. Burgersfort (Greater Tubatse Rural) (Origin), Burgersfort (Greater Tubatse Rural) (Destination) mpbrc00600(82093C82093C00039932)From Burgersfort to Mongatane. 7.1.1.6. Burgersfort (Greater Tubatse Rural) (Origin), Burgersfort (Greater Tubatse Rural) (Destination) mpbrc006006(82093C82093C00039933)From Burgersfort to Rivercross. 7.1.1.7. Burgersfort (Greater Tubatse Rural) (Origin), Burgersfort (Greater Tubatse Rural) (Destination) mpbrc006009(82093C82093C00039934)From Burgersfort to Rivercross. 7.1.1.8. Burgersfort (Greater Tubatse Rural) (Origin), Burgersfort (Greater Tubatse Rural) (Destination) -MPBRC6005(82093C82093C00039935) From Burgersfort to Botashoek and back from Burgersfort to Rivercross. From Burgersfort To Mandagshoek and Back. From Burgersfort to Diphale and Back. From Burgersfort to Mongatane and Back.From Burgersfort to Podile AND Back.From Burgersfort to Malokela AND back.From Burgersfort to Shakung AND Back.From Burgersfort to Batau Village AND BACK. 7.1.1.9. Burgersfort (Greater Tubatse Rural) (Origin), Burgersfort (Greater Tubatse Rural) (Destination) -
- MPBRC00042(82093C82093C00041880)FROM BURGERSFORT TO MAANDAGSHOEK VIA RIVERCROSS DRIEKOP, MOOIHOEK.

- 7.1.1.1 Burgersfort (Greater Tubatse Rural) (Origin), Burgersfort (Greater Tubatse Rural) (Destination) -MPBRC00043(82093C82093C00041881)From Burgersfort to Slakmanskloof.
- 7.1.1.1 Burgersfort (Greater Tubatse Rural) (Origin), Burgersfort (Greater Tubatse Rural) (Destination) -MPBRC00046(82093C82093C00041882)From Burgersfort to Batau Village.
- 7.1.1.1 Burgersfort (Greater Tubatse Rural) (Origin), Burgersfort (Greater Tubatse Rural) (Destination) MPBRC00048(82093C82093C00041883)From Burgersfort to Leporogong/Malepisi.
- 7.1.1.1 Burgersfort (Greater Tubatse Rural) (Origin), Lebowakgomo Metropolitan Complex Zone F (Destination) -BRCLP28063(52093C5100QE10201313)ROUTE 12

FORWARD JOURNEY

FROM BURGERSFORT TO LEBOWAKGOMO ZONE F, VIA ROAD NO.R37, MASHAMOTHANE, RIBA CROSS, DRIEKOP, SELALA, MANYAKA, MASHISHI, MOROKE, MOOILEK, PHASA, MPUSHENG, ATOK TAXI RANK, LEPOROGONG (LEEUKOP) TAXI RANK (OFF-LOADING AND LOADING) VIA PODUNGWANE ZCC AND PODUGWANE ST ENGENAS ZCC AS DROP-OFF/PICKUP POINTS AND PROCEED TO LEBOWAKGOMO ZONE F TAXI RANK USING ROAD R37, MOGODU, TURN LEFT METRO AND TURN RIGHT BRAMMLEY BRIDGE, ZONE A, LEBOWAKGOMO HOSPITAL, COMMERCIAL SCHOOL PROCEED TO LEBOWAKGOMO METROPOLITAN COMPLEX ZONE F TAXI RANK.

RETURN JOURNEY VIA THE SAME ROUTE IN REVERSE.

SUBJECT TO THE CONDITION THAT PASSENGERS BE LOADED FROM PODUNGWANE ZCC AND PODUNGWANE ST ENGENAS ZCC ON THE FORWARD AND RTURN JOURNEY.

ALTERNATIVE 1

FROM ATOK MINE, MALOMANE, MARUPING, MOGABANENG, SELEPE, SEELANE, MONGATANE, MODIMELLE, DIPHALE, MAROGA, MAGABANENG, MAANDAGSHOEK, MOOIHOEK, TURN RIGHT AT ROAD NO R37 TO BURGERSFORT TAXI RANK LOADING AND OFF-LOADING.

RETURN JOURNEY VIA THE SAME ROUTE IN REVERSE.

ALTERNATIVE 2

FROM MALOKELA, SHAKUNG, PODILE, MOTOLOLO, TURN RIGHT AT ROAD R37 TO BURGERSFORT TAXI RANK OFF-LOADING AND LOADING.

RETURN JOURNEY VIA THE SAME ROUTE IN REVERSE.

7.2.) Current List of Routes

7.2.1.) Minibus taxi-type service

- 7.2.1.1. Burgersfort (Greater Tubatse Rural) (Origin), Burgersfort (Greater Tubatse Rural) (Destination) mpbrc00120(82093C82093C00039929)FROM BURGERSFORT TO MALOKELA.
- 7.2.1.2. Burgersfort (Greater Tubatse Rural) (Origin), Burgersfort (Greater Tubatse Rural) (Destination) mpbrc00121(82093C82093C00039930)FROM BURGERSFORT TO MALOKELA.
- 7.2.1.3. Burgersfort (Greater Tubatse Rural) (Origin), Burgersfort (Greater Tubatse Rural) (Destination) MPBRC(82093C82093C00039931)From Burgersfort to Podile.
- 7.2.1.4. Burgersfort (Greater Tubatse Rural) (Origin), Burgersfort (Greater Tubatse Rural) (Destination) mpbrc00600(82093C82093C00039932)From Burgersfort to Mongatane.
- 7.2.1.5. Burgersfort (Greater Tubatse Rural) (Origin), Burgersfort (Greater Tubatse Rural) (Destination) mpbrc006006(82093C82093C00039933)From Burgersfort to Rivercross.
- 7.2.1.6. Burgersfort (Greater Tubatse Rural) (Origin), Burgersfort (Greater Tubatse Rural) (Destination) mpbrc006009(82093C82093C00039934)From Burgersfort to Rivercross.
- 7.2.1.7. Burgersfort (Greater Tubatse Rural) (Origin), Burgersfort (Greater Tubatse Rural) (Destination) -MPBRC6005(82093C82093C00039935)From Burgersfort to Botashoek and back.from Burgersfort to Rivercross.From Burgersfort To Mandagshoek and Back.From Burgersfort to Diphale and Back.From Burgersfort to Mongatane and Back.From Burgersfort to Podile AND Back.From Burgersfort to Malokela AND back.From Burgersfort to Shakung AND

Back.From Burgersfort to Batau Village AND BACK.

- 7.2.1.8. Burgersfort (Greater Tubatse Rural) (Origin), Burgersfort (Greater Tubatse Rural) (Destination) -MPBRC00042(82093C82093C00041880)FROM BURGERSFORT TO MAANDAGSHOEK VIA RIVERCROSS DRIEKOP, MOOIHOEK.
- 7.2.1.9. Burgersfort (Greater Tubatse Rural) (Origin), Burgersfort (Greater Tubatse Rural) (Destination) -MPBRC00043(82093C82093C00041881)From Burgersfort to Slakmanskloof.
- 7.2.1.1 Burgersfort (Greater Tubatse Rural) (Origin), Burgersfort (Greater Tubatse Rural) (Destination) -MPBRC00046(82093C82093C00041882)From Burgersfort to Batau Village.
- 7.2.1.1 Burgersfort (Greater Tubatse Rural) (Origin), Burgersfort (Greater Tubatse Rural) (Destination) -MPBRC00048(82093C82093C00041883)From Burgersfort to Leporogong/Malepisi.
- 7.2.1.1 Leporogong(Lebowakgomo) (Lepelle-Nkumpi Rural) (Origin), Burgersfort (Greater Tubatse Rural) (Destination) -BRCLP88810(520ALB82093C10050068)FORWARD JOURNEY

FROM BURGERSFORT TO LEPOROGONG (LEEUKOP) TAXI RANK FORWARD JOURNEY LOADING AND OFF LOADING VIA ROAD NO. R37, MASHAMOTHANE, RIBA CROSS, DRIEKOP, SELALA, MANYAKA, MASHISHI, MQROKE, MOOILEK PHASHA, MPUSHENG, LOADING AND OFF LOADING THE SAME ROUTE IN REVERSE TO BURGERSFORT.

ATOK MINE, MALOMANE, MARUPING, MOGABANENG, SELEPE, SEELANE, MONGATANE, MODIMELLE, DIPHALE, MAROGA, MAGABANENG, MAANDAGSHOEK, MOOIHOEK, TURN RIGHT AT ROAD NO. R37 TO BURGHERSFORT TAXI RANK LOADING AND AND OFF LOADING THE SAME ROUTE IN REVERSE TO LEPOROGONG TAXI RANK.

FORWARD JOURNEY, LOADING AND OFF LOADING MALOKELA, SHAKUNG, PODILE, MOTOLOLO, TURN RIGHT AT ROAD NO. R37 TO BURGHERSFORT TAXI RANK LOADING AND OFF LOADING THE SAME ROUTE IN REVERSE TO LEPOROGONG TAXI RANK.

- 1) AOLPLPRE13407 2) Phagahlana Michael Malatjie 5610095625084 1
- 4) LLPLOLB13466 Transfer of OL
- 6)
- 3) P.O Box 494, Janefurse, sekhukhune, 1085 Jane Furse Pretoria Taxi Association 5) 1 x 15 (Seating)
- Gazette Number: APRIL2017 (26 Apr 2017)

- 7.1.) Proposed List of Routes
- 7.1.1.) Minibus taxi-type service
- 7.1.1.1. Jane Furse (Makhuduthamaga Rural) (Origin), Denneboom (Pretoria) (Destination) -BRCLP55550(52095E1209ZO10050064)ROUTE ONE

FROM JANEFURSE TO DENNEBOOM (PRETORIA) VIA PHOKWANE, NEBO, VLEESCHBOOM, MONTERLUS, GROBLERSDAL, DENNILTON, MOTETI, KWAGGAFONTEIN, KWA-MHLANGA, MOLOTO, CULLINAN, MAMELODI EAST, MAMELODI WEST TO DENNEOOM TAXI RANK OR VIA PHOKWANE, NEBO VLEESCHBOOM, MONTERLUS, GROBLERSDAL, DENNILTON, VERINA, BRONKHORSPRUIT, N4 PRETORIA, MAMELODI TO DENNEBOOM TAXI RANK AND RETURN ON THE SAME ROUTE

7.1.1.2. Jane Furse (Makhuduthamaga Rural) (Origin), Brits (Brits) (Destination) -BRCLP55551(52095E6205P710050065)ROUTE TWO

> FROM JANEFURSE TO BRITS VIA PHOKWANE, NEBO, VLEESHBOOM, MONSTERLUS, GROBLERSDAL, DENNILTON, MOTETI, KWAGGAFONTEIN, KWA-MHLANGA, MOLOTO, DEWAGENDRIFT, WONNERBOOM, GA-RANKUA TO BRITS TAXI RANK AND RETURN ON THE SAME ROUTE

7.1.1.3. Vleisboom (Makhuduthamaga Rural) (Origin), Denneboom (Pretoria) (Destination) -BRCLP55552(52096T1209ZO10050066)ROUTE 3

> FROM VLEESCHBOOM TO DENNEBOOM PRETORIA VIA MONSTERLUS, TAFELKOP, GROBLERSDAL. DENNILTON, MOTETI, KWAGGAFONTEIN, KWA-MHLANGA, MOLOTO, CALLINAN, MAMELODI EAST, MAMELODI WEST TO DENNEBOOM TAXI RANK AND RETURN ON THE SAME ROUTE

1) AOLPLPRE13674	Mmboneni Lawrence Mukwevho	3) Box 980, SHAYANDIMA, VHEMBE, 0945 Thohoyandou
6	8105115414087	Taxi Association
4) LLPLOLB23989	Transfer of OL	5) 1 x 15 (Seating)
6)		Gazette Number: APRII 2017 (26 Apr 2017)

6)

~,

7.1.) Proposed List of Routes

- 7.1.1.) Minibus taxi-type service
- 7.1.1.1. sibasa (Thohayandou) (Origin), Shayandima (Thohayandou) (Destination) brclp1024(5209VL520AFL00044835)ROUTE THIRTEEN

FORWARD JOURNEY

LOADING AT SIBASA SCORE TAXI RANK TO SHAYANDIMA/ ITSANI TAXI RANK USING THE FOLLOWING ROUTES: LOADING AND OFFLOADING, TURN LEFT, PROCEED AND JOIN MPHEPHU STREET TURN LEFT TO VENDA PLAZA TAXI RANK, LOADING AND OFFLOADING, THEN TURN LEFT AND JOIN MPHEPHU STREET TURN LEFT TO CALTEX GARAGE THEN LEFT INTO TSHANDUKO STREET, PROCEED TO MVUSULUDZO TAXI RANK. TURN RIGHT INTO TSHANDUKO STREET, PROCEED TO MPHEPHU STREET THEN TURN LEFT TO JJ MOTORS, JOIN R524 TURN RIGHT TO MULLLLEDANI, SHAYANDIMA INDUSTRIAL SITE, TURN LEFT TO SHAYANDIMA LOCATION PROCEED ALONG MAINSTREET IN SHAYANDIMA AND MAINSTREET BECOMES ITSANI ROAD, PROCEED TO SHAYANDIMA/ ITSANI TAXI RANK

RETURN JOURNEY

LOADING AT SHAYANDIMA/ ITSANI TAXI RANK TO SIBASA SCORE TAXI RANK USING THE FOLLOWING ROUTES: LOADING AND OFFLOADING, JOIN R524 AT TSHILILO COMPLEX TURN RIGHT TO TSHISAULU, TSHILIDZINI, SHAYANDIMA INDUSTRIAL SITE, MULEDANE, J.J MOTORS, TURN LEFT INTO MPHEPHU STTREET, TO CALTEX GARAGE TURN RIGHT INTO TSHANDUKO STREET PROCEED TO MVUSULUDZO TAXI RANK LOADING AND OFFLOADING. TURN RIGHT INTO TSHANDUKO STREET BACK TO CALTEX GARAGE TURN RIGHT INTO MPHEPHU STREET, PROCEED TO VENDA TUSK HOTEL PROCEED TO SIBASA TOWN THEN JOIN R523 ROAD TURN RIGHT PROCEED TO SIBASA SCORE TAXI RANK.

ALTERNATIVELY

LOADING AT ITSANI LOCATION PROCEED INTO ITSANI ROAD TO SHAYANDIMA LOADO\ING AND OFFLOADING PROCEED TO JOIN R524 TURN RIGHT TO SHAYANDIMA INDUSTRIAL SITE, MULEDANE, J.J. MOTORS TURN LEFT JOIN MPHEPHU STREET TO PROCEED CALTEX GARAGE THEN TURN RIGHT TO MVUSULUDZO TAXI RANK, TURN LEFT TO THOHOYANDOU BUS TERMINUS STRAIGHT TURN LEFT AT PHALAPHALA F.M. BUILDING PROCEED AND TURN LEFT INTO VENDA PLAZA TAXI RANK THEN PROCEED AND JOIN MPHEPHU STREET TURN RIGHT TO SIBASA TOWN PROCEED AND JOIN R523 TURN RIGHT TO SIBASA SCORE TAXI RANK.

1) AOLPLPRE13694 2) HUMBULANI HENRY MUDAU	3) P O BOX 84, MAKONDE, VHEMBE, 0984
8 6005265894082	
4) LLPLOLB57509 Additional Authority	5) 1 x 59 (Seating)
6)	Gazette Number: APRIL2017 (26 Apr 2017)

7.1.) Proposed List of Routes

7.1.1.) Scholar Transport

7.1.1.1. Thohoyandou (Thohayandou) (Origin), Thohoyandou (Thohayandou) (Destination) - YYH9(5209HL5209HL00181697)VIA MATANGARI, MAKONDE, TSHANDAMA, KHUBVI, TSHIDIMBINI, HA-MAKHUVHA,TSHITEREKE, VHUFULI TURN BACK VONDWE, NGAUDZA, MAKWARELA, SIBASA TO THOHOYANDOU FHULUFHELO SCHOOL AND RETURN BACK TO THE SAME ROUTE.

7.1.2.) Organised group

- 7.1.2.1. Muhuyu (Thohayandou) (Origin), Muhuyu (Thohayandou) (Destination) HENRY ORGANISED(1208MQ1208MQ00248138)ORGANISED - CONVEYANCE OF ORGANISED GROUP FROM ANY POINT WITHIN THULAMELA MUNICIPALITY IN VHEMBE DISTRICT TO PLACES WITHIN THE REPUBLIC OF SOUTH AFRICA AND RETURN TO WHERE THE PARTY WAS PICKED,SUBJECT TO THE CONDITION THAT THE CONVEYANCE OF SUCH GROUP OF PASSENGERS SHALL ONLY BE CONVEYED IF THEY TAKE FOWARD AND RETURN JOURNEY WITH SOLE MUTUAL PURPOSE OF ATTENDING ONE OR MORE OF THE FOLLOWING:SPORTS,WEDDING,CHURCH,FUNERALS,SCHOOL TRIPS AND ANY KIND OF ORGANISED ENTERTAINMENT RECREATION.
- 7.2.) Current List of Routes
- 7.2.1.) Scholar Transport
- 7.2.1.1. Thohoyandou (Thohayandou) (Origin), Thohoyandou (Thohayandou) (Destination) YYH9(5209HL5209HL00181697)VIA MATANGARI, MAKONDE, TSHANDAMA, KHUBVI, TSHIDIMBINI, HA-MAKHUVHA,TSHITEREKE, VHUFULI TURN

BACK VONDWE, NGAUDZA, MAKWARELA, SIBASA TO THOHOYANDOU FHULUFHELO SCHOOL AND RETURN BACK TO THE SAME ROUTE.

1) AOL 5	PLPRE13732	2) RAMAITE SALOME RAMAOKO 5009100215082	3) PO BOX 146, G	A-MARABA, CAPRICORN, 0705
	vailable	New OL	5) 1 x 15 (Seating)	
6)				APRIL2017 (26 Apr 2017)
	oposed List c Scholar Tran			
7.1.1.1.	7.1.1.1. Kalkspruit (Aganang Rural) (Origin), Kalkspruit (Aganang Rural) (Destination) - RAMAO013(5208C85208C800243824)CONVEYANCE OF SCHOLARS FROM KALKSPRUIT VILLAGE AT 06:00 TO MMANARE HIGH SCHOOL, JOHN NRIMBA HIGHER PRIMARY, AND MMAPEPU CRECHE AND PRE SCHOOL AT 06:45, SOLOMON LOWER PRIMARY AT 07:00 TO MMAPHUTI HIGH AT 07:15 AND RETURN VIA THE SAME ROUTE IN REVERSE.			
7.1.2.)	Organised gr	oup		
 7.1.2.) Organised group 7.1.2.) Organised group 7.1.2.1. Kalkspruit (Aganang Rural) (Origin), Kalkspruit (Aganang Rural) (Destination) - RAMAOKAO1(5208C85208C800248307)CONVEYANCE OF ORGANISED GROUP OF PASSENGERS FROM:- 456 KALKSPRUIT VILLAGE GA-MARABA AGANANG MUNICIPALITY TO PLACES WITHIN THE REPUBLIC OF SOUTH AFRICA AND RETURN TO THE PLACE WHERE THE PARTY WAS PICKED UP IN THE FIRST INSTANCE. SUBJECT TO THE CONDITION THAT THE CONVEYANCE OF A SUCH A GROUP OF PASSENGERS SHALL ONLY BE CONVEYED PROVIDED THE SAME PARTY UNDERTAKES A FORWARD AND RETURN JOURNEY AS A UNIT IN THE SOLE MUTUAL PURPOSE OF THE ATTENDING OR MORE OF THE FOLLOWING;- A. A WEDDING B. A FUNERAL C. A RELIGIOUS D. A SPORT MEETING E. A SCHOOL OR EDUCATIONAL TRIP F. A PICNIC OR ANY SIMILAR KIND OF ORGANISED ENTERTAINMENT OR RECREATION TIME TABLE:- AS AND WHEN REQUIRED TARIFF:- AS PER AGREEMENT 				
	TIME TABL	E:- AS AND WHEN REQUIRED		
	TIME TABLI TARIFF:- AS	E:- AS AND WHEN REQUIRED		EKMEKAAR, CAPRICORN, 0810
4 4) LLPL	TIME TABLI TARIFF:- AS	E:- AS AND WHEN REQUIRED S PER AGREEMENT	Sekgosese Taxi 5) 1 x 15 (Seating)	Association
4 4) LLPL 6)	TIME TABLI TARIFF:- AS PLPRE13777 -OLB6984	E:- AS AND WHEN REQUIRED S PER AGREEMENT 2) NURSE MOTAU 6508160590085 Additional Authority	Sekgosese Taxi 5) 1 x 15 (Seating)	Association
4 4) LLPL 6) 7.1.) Pr	TIME TABLI TARIFF:- AS	E:- AS AND WHEN REQUIRED S PER AGREEMENT 2) NURSE MOTAU 6508160590085 Additional Authority If Routes	Sekgosese Taxi 5) 1 x 15 (Seating)	Association
4 4) LLPL 6) 7.1.) Pr 7.1.1.)	TIME TABLI TARIFF:- AS PLPRE13777 OLB6984 roposed List of Minibus taxi-1	E:- AS AND WHEN REQUIRED S PER AGREEMENT 2) NURSE MOTAU 6508160590085 Additional Authority of Routes type service	Sekgosese Taxi 5) 1 x 15 (Seating) Gazette Number:	Association
4 4) LLPL 6) 7.1.) Pr 7.1.1.)	TIME TABLI TARIFF:- AS PLPRE13777 -OLB6984 roposed List of Minibus taxi-1 Soekmekaa 1. FROM SOE VIA R36, SO	E:- AS AND WHEN REQUIRED S PER AGREEMENT 2) NURSE MOTAU 6508160590085 Additional Authority of Routes type service r (Polokwane Rural) (Origin), Modjadjiskloo KMEKAAR TAXI RANK DISTRICT CAPRIC	Sekgosese Taxi 5) 1 x 15 (Seating) Gazette Number: F (Destination) - BRC CORN TO MODJADJ TION, GOUD PLAAS	Association APRIL2017 (26 Apr 2017) CLP1306(520AK15100O910047733)ROUTE
4 4) LLPL 6) 7.1.) Pr 7.1.1.)	TIME TABLI TARIFF:- AS PLPRE13777 OLB6984 roposed List of Minibus taxi-f Soekmekaa 1. FROM SOE VIA R36, SO STREET, AN	E:- AS AND WHEN REQUIRED S PER AGREEMENT 2) NURSE MOTAU 6508160590085 Additional Authority of Routes type service r (Polokwane Rural) (Origin), Modjadjiskloo KMEKAAR TAXI RANK DISTRICT CAPRIC DEKMEKAAR PROVINCIAL TRAFFIC STA	Sekgosese Taxi 5) 1 x 15 (Seating) Gazette Number: F (Destination) - BRC CORN TO MODJADJ TION, GOUD PLAAS RANK.	Association APRIL2017 (26 Apr 2017) CLP1306(520AK15100O910047733)ROUTE
4 4) LLPL 6) 7.1.) Pr 7.1.1.)	TIME TABLI TARIFF:- AS PLPRE13777 OLB6984 Coposed List of Minibus taxi-t Soekmekaa 1. FROM SOE VIA R36, SO STREET, AI RETURN JO	E:- AS AND WHEN REQUIRED S PER AGREEMENT 2) NURSE MOTAU 6508160590085 Additional Authority of Routes type service r (Polokwane Rural) (Origin), Modjadjiskloo KMEKAAR TAXI RANK DISTRICT CAPRIC DEKMEKAAR PROVINCIAL TRAFFIC STA ND LEFT INTO MODJADJISKLOOF TAXI F	Sekgosese Taxi 5) 1 x 15 (Seating) Gazette Number: F (Destination) - BRC CORN TO MODJADJ TION, GOUD PLAAS RANK. ERSE.	Association APRIL2017 (26 Apr 2017) CLP1306(520AK15100O910047733)ROUTE ISKLOOF TAXI RANK DISTRICT MOPANI , MOOKETSI, BRAND BONTJIES, BOTHA
4 4) LLPL 6) 7.1.) Pr 7.1.1.) 7.1.1.1.	TIME TABLI TARIFF:- AS PLPRE13777 OLB6984 oposed List of Minibus taxi-1 Soekmekaa 1. FROM SOE VIA R36, SO STREET, AI RETURN JO SUBJECT T Mamaila (Po	E:- AS AND WHEN REQUIRED S PER AGREEMENT 2) NURSE MOTAU 6508160590085 Additional Authority of Routes type service r (Polokwane Rural) (Origin), Modjadjiskloo KMEKAAR TAXI RANK DISTRICT CAPRIC DEKMEKAAR PROVINCIAL TRAFFIC STA ND LEFT INTO MODJADJISKLOOF TAXI F DURNEY: VIA THE SAME ROUTE IN REVE	Sekgosese Taxi 5) 1 x 15 (Seating) Gazette Number: F (Destination) - BRC CORN TO MODJADJ TION, GOUD PLAAS RANK. ERSE. MAY BE LOADED A	Association APRIL2017 (26 Apr 2017) CLP1306(520AK15100O910047733)ROUTE ISKLOOF TAXI RANK DISTRICT MOPANI , MOOKETSI, BRAND BONTJIES, BOTHA

RETURN JOURNEY: VIA THE SAME ROUTE IN REVERSE.

OFFICE, VIA SEKGOSESE, AND IN TO SOEKMEKAAR TAXI RANK .

SUBJEC TO THE CONDITION THAT PASSENGERS MAY BE LOADED AND OFFLOADED ALONG THE ROUTE.

7.1.1.3. Mamaila (Polokwane Rural) (Origin), Indian centre Polokwane (Pietersburg) (Destination) -

BRCLP1308(520AK1520AJY00047735)ROUTE THREE

FORWARD ROUTE

FROM MAMAILA WHOLESALERS TAXI RANK DISTRICT MOPANI TO POLOKWANE ORIENTAL PLAZA TAXI RANK DISTRICT CAPRICORN VIA CHABELANG VILLAGE, ITIRELENG VILLAGE, THAKGALANE VILLAGE, MAGISTRATE OFFICE, VIA SEKGOSESE, AND IN TO SOEKMEKAAR TAXI RANK, INTO R36, NTHABISENG, TURN LEFT TO MOKGANYA, MOKOMENE, RAMATJOWE, BOTLOKWA HEALTH CENTRE, TURN LEFT INTO N1 INTO LANDROS MARE, TURN RIGHT INTO EXCELSIOR, TURN RIGHT INTO ORIENTAL PLAZA. NO LOADING BETWEEN MACHAKA AND MOKOMENE VILLAGES

RETURN ROUTE

FROM ORIENTAL PLAZA TAXI RANK IN POLOKWANE TO MAMAILA WHOLESALERS TAXI RANK. TURN LEFT INTO EXCELSIOR STREET, TURN LEFT INTO MARKET, TURN RIGHT INTO N1, TURN RIGHT INTO MATO TO BOTLOKWA HEALTH CENTRE, THROUGH RAMATJOWE, MOKOMENE, MOKGANYA, TURN RIGHT TO NTHABISENG, TURN LEFT INTO R36, TURN RIGHT INTO SOEKMEKAAR TAXI RANK, SEKGOSESE, MAGISTRATE OFFICE, THAKGALANE VILLAGE, CHABELANG VILLAGE AND MAMAILA WHOLESALERS TAXI RANK. NO LOADING BETWEEN MACHAKA AND MOKOMENE VILLAGES

7.1.1.4. Soekmekaar (Polokwane Rural) (Origin), Louis Trichardt (Destination) - BRCLP1309(520AK15100C310047736)ROUTE 4.

FROM SOEKMEKAAR TAXI RANK DISTRICT CAPRICORN TO MAKHADO ELTIVILLAS SHOPPING COMPLEX TAXI RANK DISTRICT VHEMBE VIA ROAD R36, N1 NORTH, BANDELIERKOP, LALAPANZI HOTEL, ADAMS APPLE HOTEL, MAKHADO TOWN, RISSK STREET, ELTIVILLAS SHOPPING COMPLEX TAXI RANK.

RETURN JOURNEY: VIA THE FORWARD JOURNEY IN REVERSE.

SUBJECT TO THE CONDITION THAT PASSENGERS MAY BE LOADED AND OFFLOADED ALONG THE ROUTE.

7.1.1.5. Mamaila (Polokwane Rural) (Origin), Louis Trichardt (Louis Trichardt) (Destination) -BRCLP1310(520AK252081O10047737)ROUTE 5.

FROM MAMAILA VILLAGE DISTRICT CAPRICORN TO MAKHADO TOWN ELTIVILLAS SHOPPING COMPLEX TAXI RANK DISTRICT VHEMBE VIA SERENI VILLAGE, MASHAMBA VILLAGE, ELIM HOSPITAL, N1 SOUTH INTO MAKHADO TOWN, RISSIK STREET, ELTIVILLAS SHOPPING COMPLEX TAXI RANK.

RETURN JOURNEY: VIA THE FORWARD ROUTE IN REVERSE.

SUBJECT TO THE CONDITION THAT PASSENGERS MAY BE LOADED AND OFFLOADED ALONG THE ROUTE.

7.1.1.6. Mamaila (Polokwane Rural) (Origin), ModjadjisklooF (Destination) - BRCLP1311(520AK25100O910047738)ROUTE 6.

FROM MAMAILA VILLAGE DISTRICT CAPRICORN TO MODJADJISKLOOF TAXI RANK DISTRICT MOPANI VIA SENWAMOKGOPE VILLAGE, LEMONDOKOP VILLAGE, BONGANI, R81, MOOKETSI, R36, BRANDBONTJIES, MODJADJISKLOOF BOTHA STREET, MODJADJISKLOOF TAXI RANK.

RETURN JOURNEY: VIA THE FORWARD ROUTE IN REVERSE.

7.1.1.7. Mamaila (Greater Letaba Rural) (Origin), BOSMAN STREET/ DAIRY MALL TAXI RANK (Destination) -BRCLP09801(520BBI1001XR10224739)ROUTE 7

FORWARD JOURNEY

LOADING FROM MAMAILA TAXI RANK, WHOLESALE IN MOPANI DISTRICT PROCEED TO D11 ROAD, JOIN R81 TURN

RIGHT, PASS MOOKETSI GARAGE TURN RIGHT INTO R81 PROCEED STRAIGHT FROM R81 INTO THABO MBEKI STREET

IN POLOKWANE, (SUBJECT TO THE CONDITION THAT NO PASSENGERS BE LOADED AND OFF-LOADED AT MOOKETSE GARAGE, SEKGOPO, DIKGALE, MAKOTOPONG, KOTISHING AND POLOKWANE, PROCEED STRAIGHT INTO R101 ROAD PASS MOKOPANE, MOOKGOPONG, BELA-BELA, OFF-LOADING AT HAMMANSKRAAL TAXI RANK PROCEED STRAIGHT TO PRETORIA VIA STORM VOEL ROAD, TURN LEFT INTOC.R SWART HIGHWAY, TURN RIGHT INTO SOUTPANSBERG ROAD INTOBLOED STREET, TURN LEFT INTO ANDRIES STREET AND TURN RIGHT INTO SCHEIDING STREET, OFFLOADING IN BOSMAN TAXI RANK PROCEED IN JEFF MASEMOLA STREET TURN RIGHT INTO ANDRIES STREET, JOIN R21, OFFLOADING IN OAKMOR STATION, OFFLOADING IN MIDRAND, BEN SCHOEMAN HIGHWAY, TURN LEFT INTO JOE SLOVO, OFFLOADING IN NOORD STREET, TURN RIGHT INTO

JEPPE STREET TAXI RANK,NO LOADING IN OAKMOR, MIDRAND,JOHANESBURG AND TURN BACK INTO BEN SCHOEMAN HIGHWAY INTO PRETORIA BOSMAN TAXI RANK. LOADING IN BOSMAN TAXI RANK.

ALTERNATIVE.

LOADING FROM MAMAILA TAXI RANK, WHOLESALE IN MOPANI DISTRICT PROCEED TO D11 ROAD, JOIN R81 TURN

RIGHT, PASS MOOKETSI GARAGE TURN RIGHT INTO R81 PROCEED STRAIGHT FROM R81 INTO THABO MBEKI STREET

IN POLOKWANE, (SUBJECT TO THE CONDITION THAT NO PASSENGERS BE LOADED AND OFF-LOADED AT MOOKETSE GARAGE, SEKGOPO, DIKGALE, MAKOTOPONG, KOTISHING AND POLOKWANE, PROCEED STRAIGHT INTO N1(TOLL ROAD) OFF-RAMP AT HAMMANSKRAAL AND PROCEED TO HAMMANSKRAAL TAXI RANK PROCEED STRAIGHT TO PRETORIA VIA STORM VOEL ROAD, TURN LEFT INTOC.R SWART HIGHWAY, TURN RIGHT INTO SOUTPANSBERG ROAD INTOBLOED STREET, TURN LEFT INTO ANDRIES STREET AND TURN RIGHT INTO SCHEIDING STREET, OFFLOADING IN BOSMA TAXI RANK PROCEED IN JEFF MASEMOLA STREET TURN RIGHT INTO ANDRIES STREET, JOIN R21, OFFLOADING IN OAKMOR STATION, OFFLOADING IN MIDRAND, BEN SCHOEMAN HIGHWAY, TURN LEFT INTO JOE SLOVO, OFFLOADING IN NOORD STREET, TURN RIGHT INTO JEPPE STREET TAXI RANK, NO LOADING IN OAKMOR, MIDRAND, JOHANESBURG AND TURN BACK INTO BEN SCHOEMAN HIGHWAY INTO PRETORIA BOSMAN TAXI RANK. LOADING IN BOSMAN TAXI RANK.

RETURN JOURNEY VIA THE SAME ROUTE IN REVERSE.

- 7.2.) Current List of Routes
- 7.2.1.) Minibus taxi-type service
- 7.2.1.1. Soekmekaar (Polokwane Rural) (Origin), ModjadjisklooF (Destination) BRCLP1306(520AK15100O910047733)ROUTE 1.

FROM SOEKMEKAAR TAXI RANK DISTRICT CAPRICORN TO MODJADJISKLOOF TAXI RANK DISTRICT MOPANI VIA R36, SOEKMEKAAR PROVINCIAL TRAFFIC STATION, GOUD PLAAS, MOOKETSI, BRAND BONTJIES, BOTHA STREET, AND LEFT INTO MODJADJISKLOOF TAXI RANK.

RETURN JOURNEY: VIA THE SAME ROUTE IN REVERSE.

SUBJECT TO THE CONDITION THAT PASSENGERS MAY BE LOADED AND OFFLOADED ALONG THE ROUTE.

7.2.1.2. Mamaila (Polokwane Rural) (Origin), Soekmekaar (Polokwane Rural) (Destination) -BRCLP1307(520AK1520AK200047734)ROUTE 2.

FROM MAMAILA WHOLESALERS TAXI RANK DISTRICT CAPRICORN TO SOEKMEKAAR TAXI RANK DISTRICT CAPRICORN VIA CHABELANG VILLAGE, ITIRELENG VILLAGE, THAKGALANE VILLAGE, MAGISTRATE OFFICE, VIA SEKGOSESE, AND IN TO SOEKMEKAAR TAXI RANK.

RETURN JOURNEY: VIA THE SAME ROUTE IN REVERSE.

SUBJEC TO THE CONDITION THAT PASSENGERS MAY BE LOADED AND OFFLOADED ALONG THE ROUTE.

7.2.1.3. Mamaila (Polokwane Rural) (Origin), Indian centre Polokwane (Pietersburg) (Destination) -BRCLP1308(520AK1520AJY00047735)ROUTE THREE

FORWARD ROUTE

FROM MAMAILA WHOLESALERS TAXI RANK DISTRICT MOPANI TO POLOKWANE ORIENTAL PLAZA TAXI RANK DISTRICT CAPRICORN VIA CHABELANG VILLAGE, ITIRELENG VILLAGE, THAKGALANE VILLAGE, MAGISTRATE OFFICE, VIA SEKGOSESE, AND IN TO SOEKMEKAAR TAXI RANK, INTO R36, NTHABISENG, TURN LEFT TO MOKGANYA, MOKOMENE, RAMATJOWE, BOTLOKWA HEALTH CENTRE, TURN LEFT INTO N1 INTO LANDROS MARE, TURN RIGHT INTO EXCELSIOR, TURN RIGHT INTO ORIENTAL PLAZA. NO LOADING BETWEEN MACHAKA AND MOKOMENE VILLAGES

RETURN ROUTE

FROM ORIENTAL PLAZA TAXI RANK IN POLOKWANE TO MAMAILA WHOLESALERS TAXI RANK. TURN LEFT INTO EXCELSIOR STREET, TURN LEFT INTO MARKET, TURN RIGHT INTO N1, TURN RIGHT INTO MATO TO

BOTLOKWA HEALTH CENTRE, THROUGH RAMATJOWE, MOKOMENE, MOKGANYA, TURN RIGHT TO NTHABISENG, TURN LEFT INTO R36, TURN RIGHT INTO SOEKMEKAAR TAXI RANK, SEKGOSESE, MAGISTRATE OFFICE, THAKGALANE VILLAGE, CHABELANG VILLAGE AND MAMAILA WHOLESALERS TAXI RANK. NO LOADING BETWEEN MACHAKA AND MOKOMENE VILLAGES

7.2.1.4. Soekmekaar (Polokwane Rural) (Origin), Louis Trichardt (Destination) - BRCLP1309(520AK15100C310047736)ROUTE 4.

FROM SOEKMEKAAR TAXI RANK DISTRICT CAPRICORN TO MAKHADO ELTIVILLAS SHOPPING COMPLEX TAXI RANK DISTRICT VHEMBE VIA ROAD R36, N1 NORTH, BANDELIERKOP, LALAPANZI HOTEL, ADAMS APPLE HOTEL, MAKHADO TOWN, RISSK STREET, ELTIVILLAS SHOPPING COMPLEX TAXI RANK.

RETURN JOURNEY: VIA THE FORWARD JOURNEY IN REVERSE.

SUBJECT TO THE CONDITION THAT PASSENGERS MAY BE LOADED AND OFFLOADED ALONG THE ROUTE.

7.2.1.5. Mamaila (Polokwane Rural) (Origin), Louis Trichardt (Louis Trichardt) (Destination) -BRCLP1310(520AK252081O10047737)ROUTE 5.

FROM MAMAILA VILLAGE DISTRICT CAPRICORN TO MAKHADO TOWN ELTIVILLAS SHOPPING COMPLEX TAXI RANK DISTRICT VHEMBE VIA SERENI VILLAGE, MASHAMBA VILLAGE, ELIM HOSPITAL, N1 SOUTH INTO MAKHADO TOWN, RISSIK STREET, ELTIVILLAS SHOPPING COMPLEX TAXI RANK.

RETURN JOURNEY: VIA THE FORWARD ROUTE IN REVERSE.

SUBJECT TO THE CONDITION THAT PASSENGERS MAY BE LOADED AND OFFLOADED ALONG THE ROUTE.

7.2.1.6. Mamaila (Polokwane Rural) (Origin), ModjadjisklooF (Destination) - BRCLP1311(520AK25100O910047738)ROUTE 6.

FROM MAMAILA VILLAGE DISTRICT CAPRICORN TO MODJADJISKLOOF TAXI RANK DISTRICT MOPANI VIA SENWAMOKGOPE VILLAGE, LEMONDOKOP VILLAGE, BONGANI, R81, MOOKETSI, R36, BRANDBONTJIES, MODJADJISKLOOF BOTHA STREET, MODJADJISKLOOF TAXI RANK.

RETURN JOURNEY: VIA THE FORWARD ROUTE IN REVERSE.

1) AOLPLPRE13809	2) MANHLAPILE JEANETTE THOSAGO	3) Box 194, Ga-Mothiba, Cspricorn, 0726
7	6303250424084	Seshego/Polokwane Association
4) LLPLOLB6055	Transfer of OL	5) 1 x 15 (Seating)
6)		Gazette Number: APRIL2017 (26 Apr 2017)

7.1.) Proposed List of Routes

7.1.1.) Minibus taxi-type service

7.1.1.1. seshego (Polokwane Rural) (Origin), polokwane pick `n pay taxi rank (Pietersburg) (Destination) -BRCLP1300(520AJW520AJX00047705) SESHEGO/ POLOKWANE TAXI ASSOCIATION.

ROUTE 1.

FORWARD JOURNEY

FROM SESHEGO TOWNSHIP DISTRICT CAPRICORN TO POLOKWANE PICK 'N PAY TAXI RANK, POLOKWANE DISTRICT CAPRICORN VIA: HELEN JOSEPH STREET, RIVER CROSS STREET, HECTOR PETERSON STREET, NGWAKO RAMALEPE, FREEDOM DRIVE, NEW ERA DRIVE, KHENSANI DRIVE, BRAAMFISCHER DRIVE, RE A LEBOGA STREET, ALF MAKALENG STREET, MASHININI,DITLOU DRIVE,OLIVER TAMBO STREET, NELSON MANDELA DRIVE, CHRIS HANI DRIVE, SOLOMON MAHLANGU STREET, SESHEGO HOSPITAL,MADIBA PARK, LEGAE LA BATHO, EXTENSION 44, DISTENENG, LUTHULI PARK, EXTENSION 29, LESEDI PARK, R521, POLOKWANE CITY, VERMUKULIET STREET, LADANNA, WITKLIP STREET, SCHOEMAN STREET, POLOKWANE RING ROUTE, BODENSTEIN STREET, CHURCH STREET, POLOKWANE PICK 'N PAY TAXI RANK.

ROUTE 1.1.

FROM THE INDIAN SHOPPING COMPLEX TAXI RANK, POLOKWANE TO POLOKWANE INTERNATIONAL AIRPORT, SOUTH AFRICAN BREWERY VIA EXCELSIOR STREET, MARKET STREET, LANDDORS MAREE STREET, VELDSPRAAT STREET, OUTSPAN STREET, DE VILLIERS,LANE, DE WET DRIVE, GENERAL DE LA REY, GENERAL VILJOEN, POTGIETER STREET, DIAZ STREET,MAGAZYN STREET, PIETERSBURG STREET,VANDER STEL STREET, HOSPITAL STREET.

ROUTE 1.2

FROM SESHEGO PLAZA SHOPPING COMPLEX TAXI RANK, DISTRICT CAPRICORN TO MMOTONG WA PEREKISI VILLAGE AT NKOTSANA SHOPPING COMPLEX TAXI RANK VIA NEW ERA ROAD.

RETURN JOURNEY: VIA THE SAME ROUTE IN REVERSE.

SUBJECT TO THE FOLLOWING CONDITIONS: PASSENGERS MAY BE LOADED AND OFFLOADED ALONG THE ENTIRE ROUTE.

1) AOLPLPRE13815 2	2) AVHURENGWI ERIC MATHAGU	3) PO BOX 6398, N	MULEDANE, VHEMBE, 0950
4	6708125549081		
4) not available	New OL	5) 1 x 22 (Seating)	
6)		Gazette Number:	APRIL2017 (26 Apr 2017)

7.1.) Proposed List of Routes

7.1.1.) Scholar Transport

7.1.1.1. Muledane (Thohoyandou Rural) (Origin), sibasa (Thohayandou) (Destination) - MATHAGU AE SCHOLAR TRANS(120AFN1209VL00245412)SCHOLAR - CONVEYANCE OF SCHOLARS FROM MULEDANE AT 05H00 THEN PROCEED TO TSWINGA AT 05H10,AND RETURN TO MULEDANE AT 05H20 THEN PROCEED TO MARUDE SECONDARY SCHOOL AT 05H45, MAKWARELA PRIMARY SCHOOL AT 06H00,BERGVLAM PRIMARY SCHOOL AT 06H10,MBILWI SECONDARY SCHOOL AT 06H30,MPHAPHULI HIGH SCHOOL AT 06H35.

RETURN - FROM MAKWARELA PRIMARY SCHOOL AT 14H30, THEN PROCEED TO BERGVLAM PRIMARY SCHOOL 15H00, MBILWI SECONDARY SCHOOL AT 15H30, MPHAPHULI SECONDARY SCHOOL AT 15H35, MARUDE SECONDARY SCHOOL AT 15H45, TSWINGA AT 16H00, MULEDANE AT 16H10.

7.1.2.) Organised group

7.1.2.1. Muledane (Thohoyandou Rural) (Origin), Muledane (Thohoyandou Rural) (Destination) - MATHAGU AE ORGANISED(120AFN120AFN00245410)ORGANISED - CONVEYANCE OF ORGANISED GROUP FROM ANY POINT WITHIN THULAMELA MUNICIPALITY IN VHEMBE DISTRICT TO PLACES WITHIN THE REPUBLIC OF SOUTH AFRICA AND RETURN TO WHERE THE PARTY WAS PICKED,SUBJECT TO THE CONDITION THAT THE CONVEYANCE OF SUCH GROUP OF PASSENGERS SHALL ONLY BE CONVEYED IF THEY TAKE FOWARD AND RETURN JOURNEY WITH SOLE MUTUAL PURPOSE OF ATTENDING ONE OR MORE OF THE FOLLOWING:SPORTS,WEDDING,CHURCH,FUNERALS,SCHOOL TRIPS AND ANY KIND OF ORGANISED ENTERTAINMENT RECREATION.

1) AOLPLPRE13839 2) MSIZENI EPHRAIM MONARENG	3) P.O BOX 7047, NAMAKGALE, MOPANI, 1391
6 6109115786082	Phalaborwa Taxi Transport
4) LLPLOLB21218 Amendment of Route	5) 1 x 13 (Seating)
6)	Gazette Number: APRIL2017 (26 Apr 2017)

7.1.) Proposed List of Routes

7.1.1.) Minibus taxi-type service

7.1.1.1. Namakgale (Ba-Phalaborwa Rural) (Origin), Lenyenye (Tzaneen) (Destination) -Brclp0759(5209WS5209A910048511)ROUTE FIVE

FORWARD JOURNEY

FROM NAMAKIGALE TAXI RANK MOPANI DISTRICT TO LENYENYE TAXI RANK MOPANI DISTRICT VIA: MASHISHIMANI CROSS, SELWAN CROSS, JCL, GRAVELOTTE, RUBERVALLE, LETSITELE, KA KING, MARIVENI, MALABOSANE (RITA), LENYE TAXI RANK

RETURN JOURNEY VIA THE SAME ROUTE IN REVERSE

SUBJECT TOTHE CONDITIONS THAT PASSENGERS MAY BE LOADED AND OFFLOADED ALONG THE ENTIRE ROUTE

7.1.1.2. Phalaborwa (Ba-Phalaborwa Rural) (Origin), Park Station Taxi Rank(Johannesburg) (Destination) -Brclp0760(5209WQ10010Z10048512)ROUTE SIX

FORWARD JOURNEY

FROM PHALABORWA TAXI RANK MOPANI DISTRICT TO PARK STATION TAXI RANK JOHANNESBURG, GAUTENG PROVINCE VIA: NAMAKGALE, MAKHUSHANE DAIRY, DE AOKS, DULLSTROOM AND BELFAST, WITBANK, SPRINGS, DAVYTON, PARK STATION TAXI RANK

ALTERNATIVE ROUTE

FROM PHALABORWA TAXI RANK MOPANI DISTRICT TO NOORD STREET TAXI RANK JOHANNESBURG, GAUTENG PROVINCE VIA: NAMAKGALE, MAKHUSHANE DAIRY, DE AOKS, DULLSTROOM AND BELFAST, N4 FREEWAY, PRETORIA - BOSMAN STREET TAXI RANK

RETURN JOURNEY VIA THE SAME ROUTE IN REVERSE

SUBJECT TO THE CONDITIONS THAT PASSENGERS MAY BE LOADED AND OFFLOADED AT PHALABORWA, PRETORIA, AND JOHANNESBURG.

7.1.1.3. Namakgale (Ba-Phalaborwa Rural) (Origin), Makhutswe (Ba-Phalaborwa Rural) (Destination) -Brclp0762(5209WS520ALO00048513)ROUTE SEVEN

FORWARD JOURNEY

FROM NAMAKGALE TAXI RANK MOPANI DISTRICT TO MAKHUTSWE TAXI RANK MOPANI DISTRICT VIA: MASHISHIMANI CROSS, SELWANE CROSS, JCL, GRAVELOTTE, RUBERVALLE, EILAND, DOWNS CROSS, TRICHARDTSDAL, MASOKISI TAXI RANK

RETURN JOURNEY VIA THE SAME ROUTE REVERSE

SUBJECT TO THE CONDITIONS THAT PASSENGERS MAY BE LOADED OFFLOADED ALONG THE ENTIRE ROUTE

7.1.1.4. Namakgale (Ba-Phalaborwa Rural) (Origin), Giyani (Greater Giyani Rural) (Destination) -Brclp0763(5209WS5208KJ10048514)ROUTE EIGHT

FORWARD JOURNEY

FROM NAMAKGALE TAXI RANK MOPANIDISTRICT TO GIYANI TAXI RANK MOPANI DISTRICT VIA: SELWANE CROSS, JCL, GRAVELOTTE, RUBERVALLE, LETSITELE, RISABA, MPHAGANI, DZUMERI, MAGEBA, BAMBENI, SEKHUNYANI, GIYANI TAXI RANK

ALTERNATIVE ROUTE

VIA LETABA RANCH, MATHI;PA, SELWANE, MBAULA, MAKHUBA, SAVULANI, SHIKHUMBA, SHAWELA, NKOMO, NGOBE, KREMETART, GIYANI TAXI RANK./

RETURN JOURNEY VIA THE SAME ROUTE IN REVERSE. SUBJECT TO THECONDITIONS THAT PASSENGERS MAY BE LOADED AND OFFLOADED ALONG THE ENTIRE ROUTE.

7.1.1.5. Mashishimale (Ba-Phalaborwa Rural) (Origin), kruger National Park (Ba-Phalaborwa Rural) (Destination) -BRCLP27310(520ALL520ALN00200684) ROUTE ONE

FORWARD JOURNEY

FROM MASHISHIMALE TAXI RANK MOPANI DISTRICT TO PHALABORWA VIA:NAMAKGALE,MAKUSHANE,MASEKE,PHALABORWA TAXI RANK.

RETURN JOURNEY VIA THE SAME ROUTE IN REVERSE.

SUBJECT TO THE CONDITION THAT PASSENGERS BE LOADED AND OFF-LOADED ALONG THE WAY.

ALTERNATIVE

FORWARD JOURNEY

FROM MASHISHIMALE TAXI RANK MOPANI DISTRICT TO PHALABORWA,NAMAKGALE VIA R71,KUDU GARAGE,BENFARM VILLAGE,MAKHUSANE CAMP,LULEKANE CROSS,THABANAPEDI,SCHITOCZ,PHALABORWA ENTRANCE,MELLOR AVENUE,SEALENE,KRUGER SPAR AND PROCEED TO KRUGER NATIONAL PARK GATE MOPANI DISTRICT.

RETURN JOURNEY VIATHE SAME ROUTE IN REVERSE

SUBJECT TO THE CONDITIONS THAT PASSENGERS MAY BE LOADED AND OFFLOADED ALONG THE ENTIRE ROUTE

7.1.1.6. Namakgale (Ba-Phalaborwa Rural) (Origin), Acornhoek (Bushbuckridge Rural) (Destination) -BRCLP90790(5209WS8209C110212258)ROUTE 12

FROM NAMAKGALE TAXI RANK PROCEED TO MAKHUSHANE FOUR WAY, MASEKE, MOPANI COUNTRY LODGE, GRIETJIES, MICA SAMMY GARAGE, D'OAKS, PROCEED TO HOEDSPRUIT, KLASERIE TO KRUGER OPEN GAT PROCEED TO ACORNHOEK TAXI RANK.

RETURN JOURNEY VIA THE SAME ROUTE IN REVERSE

SUBJECT TO THE RESTRICTION THAT PASSENGERS BE LOADED AND OFF-LOADED ALONG THE ROUTE.

7.1.1.7. Namakgale (Ba-Phalaborwa Rural) (Origin), Tzaneen Pick 'N Pay Taxi Rank (Destination) -BRCLP31937(5209WS5100TJ10212259)ROUTE 13

FROM NAMAKGALE TAXI RANK JOINING R71 PROCEED TO MASHISHIMALE, SELWANE, NGULUBE GAME LODGE, SELATI RIVER LODGE, JCI, GRAVELOTTE, RUBBERVALE, LETSITELE&EILAND CROSS, GIYANE&NWAMITWA CROSS, TARENTAL CROSS, MILLIEKLOOF INTO TZANEEN PICK 'N PAY TAXI RANK.

RETURN JOURNEY VIA THE SAME ROUTE IN REVERSE.

SUBJECT TO THE RESTRICTION THAT PASSENGERS BE LOADED AND OFF-LOADED ALONG THE ROUTE.

- 7.2.) Current List of Routes
- 7.2.1.) Minibus taxi-type service
- 7.2.1.1. Mashishimale (Ba-Phalaborwa Rural) (Origin), Phalaborwa (Ba-Phalaborwa Rural) (Destination) brclp0755(520ALL5209WQ00048507)ROUTE ONE

FORWARD JOURNEY

FROM MASHISHIMALE TAXI RANK MOPANI DISTRICT TO PHALABORWA MOPANI DISTRICT VIA: NAMAKGALE, MAKUSHANE, MASEKE, PHALABORWA TAXI RANK.

RETURN JOURNEY VIA THE SAME ROUTE IN REVERSE.

SUBJECT TO THE CONDITIONS THAT PASSENGERS MAY BE LOADED AND OFFLOADED ALONG THE ENTIRE ROUTE.

7.2.1.2. Phalaborwa (Ba-Phalaborwa Rural) (Origin), Park Station Taxi Rank(Johannesburg) (Destination) -Brclp0760(5209WQ10010Z10048512)ROUTE SIX

FORWARD JOURNEY

FROM PHALABORWA TAXI RANK MOPANI DISTRICT TO PARK STATION TAXI RANK JOHANNESBURG, GAUTENG PROVINCE VIA: NAMAKGALE, MAKHUSHANE DAIRY, DE AOKS, DULLSTROOM AND BELFAST, WITBANK, SPRINGS, DAVYTON, PARK STATION TAXI RANK

ALTERNATIVE ROUTE

FROM PHALABORWA TAXI RANK MOPANI DISTRICT TO NOORD STREET TAXI RANK JOHANNESBURG, GAUTENG PROVINCE VIA: NAMAKGALE, MAKHUSHANE DAIRY, DE AOKS, DULLSTROOM AND BELFAST, N4 FREEWAY, PRETORIA - BOSMAN STREET TAXI RANK

RETURN JOURNEY VIA THE SAME ROUTE IN REVERSE

SUBJECT TO THE CONDITIONS THAT PASSENGERS MAY BE LOADED AND OFFLOADED AT PHALABORWA, PRETORIA, AND JOHANNESBURG.

4) not available New OL

5

6)

5) 1 x 22 (Seating) Gazette Number: APRIL2017 (26 Apr 2017)

7.1.) Proposed List of Routes

- 7.1.1.) Scholar Transport
- 7.1.1.1. Ngovhela (Thohayandou) (Origin), Thohoyandou (Thohayandou) (Destination) KHAMPHA R SCHOLAR(12085C1209HL00247979)SCHOLAR - CONVEYANCE OF SCHOLARS FROM NGOVHELA BACKSIDE AT 05H45 THEN PROCEED TO MAKWARELA PRIMARY SCHOLL AT 05H50,PHASWANA SECONDARY SCHOOL AT 05H55,CHRIST THE KING SCHOOL AT 06H00,MPHAPHULI HIGH SCHOOL AT 06H05,NAZAREEN SNS 06H15,TSHILUVHI FULL SERVICE SCHOOL AT 06H20,LITTLE FLOWER LEARNING 06H25,LIIVHA COMBINED SCHOOL AT 06H30,PROGRESSIVE PRIMARY SCHOOL AT 06H35,TSHEDZA COMPREHENSIVE SCHOOL AT 06H35,TSHEDZA COMPREHENSIVE SCHOOL AT 06H40,HILMARY LEARNING CENTRE 06H45.

RETURN - FROM HILLMARY LEARNING CENTRE AT 15H00 AND PROCEED TO TSHEDZA COMPREHENSIVE SCHOOL AT 15H05,PROGRESIVE SCHOOL AT 15H10,LIIVHA COMBINED SCHOOL AT 15H15,LITTLE FLOWER LEARNING CENTRE AT 15H20,TSHILUVHI FULL SERVICE SCHOOL AT 15H25,NAZARENE SNS AT 15H30,MPHAPHULI HIGH SCHOOL AT 15H35,CHRIST THE KING AT 15H40,PHASWANA SECONDARY SCHOOL AT 15H45,MAKWARELA PRIMARY SCHOOL AT 15H50,BACK TO BACKSIDE AT 15H55.

ROUTE TWO - CONVEYANCE OF SCHOLARS FROM NGOVHELA BACKSIDE AT 07H00 THEN PROCEED TO TECHNOMASTER AT 07H04, MAMALI SIKHWIVHILU PRIMARY SCHOOL AT 07H06, RATSHITANGA PRIMARY SCHOOL AT 07H10, PFANANANI CENTRE AT 07H14, GUVHUKUVHU SECONDARY SCHOOL AT 07H18, JOHN MARUBINI SCHOOL AT 07H25.

RETURN - FROM DENGA TSHIVHASE AT 14H00 THEN PROCEED TO JOHN MARUBINI PRIMARY SCHOOL AT 14H03,GUVHUKUVHU SECONDARY SCHOOL AT 14H07,PFANANANI CENTRE AT 14H11,RATSHITANGA PRIMARY SCHOOL AT 14H15,MAMALI SIKHWIVHILU PRIMARY SCHOOL AT 14H19,TECHNO MASTER AT 14H21, BACK TO BACKSIDE AT 14H25.

7.1.2.) Organised group

7.1.2.1. Ngovhela (Thohayandou) (Origin), Ngovhela (Thohayandou) (Destination) - KAMPHA R ORGANISED TRANS(12085C12085C00247982)ORGANISED - CONVEYANCE OF ORGANISED GROUP FROM ANY POINT WITHIN THULAMELA MUNICIPALITY IN VHEMBE DISTRICT TO PLACES WITHIN THE REPUBLIC OF SOUTH AFRICA AND RETURN TO WHERE THE PARTY WAS PICKED, SUBJECT TO THE CONDITION THAT THE CONVEYANCE OF SUCH GROUP OF PASSENGERS SHALL ONLY BE CONVEYED IF THEY TAKE FOWARD AND RETURN JOURNEY WITH SOLE MUTUAL PURPOSE OF ATTENDING ONE OR MORE OF THE FOLLOWING:SPORTS, WEDDING, CHURCH, FUNERALS, SCHOOL TRIPS AND ANY KIND OF ORGANISED ENTERTAINMENT RECREATION.

1) AOLPLPRE13923 9	2) AVHATAKALI GILBERT MULIDZI 7504146016088	3) PO BOX 1655, SIBASA, VHEMBE, 0970
 4) not available 6) 	New OL	5) 1 x 14 (Seating) Gazette Number: APRIL2017 (26 Apr 2017)

7.1.) Proposed List of Routes

7.1.1.) Scholar Transport

7.1.1.1. Thohoyandou (Thohayandou) (Origin), Vhufuli (Thohayandou) (Destination) - MULIDZI SCHOLAR TRANSPORT(1209HL1208MF00247567)SCHOLAR - CONVEYANCE OF SCHOLARS FROM THOHOYANDOU TO TSHIVHASE SECONDARY SCHOOL AT 06H30 THEN PROCEED TO TSHITEREKE PRIMARY SCHOOL AT 06H50,CHRIST THE KING SCHOOL AT 07H30,TECHNIVEN AT 08H00.

RETURN - FROM CHRIST THE KING AT 13H30 AND PROCEED TO TSHITEREKE PRIMARY SCHOOL AT 14H00,TSHIVHASE SECONDARY SCHOOL AT 16H00,THOHOYANDOU AT 16H30.

7.1.2.) Organised group

7.1.2.1. Makwarela (Thohayandou) (Origin), Makwarela (Thohayandou) (Destination) - MULIDZI AG ORGANISED(1209HT1209HT00247566)ORGANISED - CONVEYANCE OF ORGANISED GROUP FROM ANY POINT WITHIN THULAMELA MUNICIPALITY IN VHEMBE DISTRICT TO PLACES WITHIN THE REPUBLIC OF SOUTH AFRICA AND RETURN TO WHERE THE PARTY WAS PICKED,SUBJECT TO THE CONDITION THAT THE CONVEYANCE OF SUCH GROUP OF PASSENGERS SHALL ONLY BE CONVEYED IF THEY TAKE FOWARD AND RETURN JOURNEY WITH SOLE MUTUAL PURPOSE OF ATTENDING ONE OR MORE OF THE FOLLOWING:SPORTS,WEDDING,CHURCH,FUNERALS,SCHOOL TRIPS AND ANY KIND OF ORGANISED ENTERTAINMENT RECREATION.

1) AOLPLPRE13924	2) MACHOSHI MARIA MALATJI	3) PO BOX 4863,	MANIINI, VHEMBE, 0950
2	6707060188087		
not available	New OL	5) 1 x 30 (Seating)	
6)		Gazette Number:	APRIL2017 (26 Apr 2017)

7.1.) Proposed List of Routes

7.1.1.) Scholar Transport

7.1.1.1. Manini (Thohayandou) (Origin), Thohoyandou (Thohayandou) (Destination) - MALATJI MARIA M SCHOLAR(1209HS1209HL00247557)SCHOLAR - CONVEYANCE OF SCHOLARS FROM THOHOYANDOU BLOCK M MANIINI AT 06H00 THEN PROCEED VIA MPHEPHU DRIVE TO P-WEST TO TSHEDZA PRIMARY SCHOOL AT 006H15,LUKUNDE PRIMARY SCHOOL AT 06H25,LIIVHA SCHOOL AT 06H35,MARUDE SECONDARY SCHOOL AT 06H50,UNIVERSITY CRECH AT 07H00,TSHILUVHI PRIMARY SCHOOL AT 07H10,FULUFHELO SPECIAL SCHOOL AT 07H27,MANIINI LITTLE STARS CRECHE AT 08H00.

RETURN - FROM MANIINI AT 13H00 AND PROCEED TO TSHILUVHI PRIMARY SCHOOL AT 13H30, MARUDE SECONDARY SCHOOL AT 14H10, UNIVERSITY CRECHE AT 14H20, LIIVHA AT 14H30, LUKUNDE AT 14H42, TSHEDZA PRIMARY SCHOOL AT 14H50, AND RETURN BACK TOP MANIINI.

- 7.1.2.) Organised group
- 7.1.2.1. Thohoyandou (Thohayandou) (Origin), Thohoyandou (Thohayandou) (Destination) MALATJI MACHOCHI ORGANISED(1209HL1209HL00247555)ORGANISED - CONVEYANCE OF ORGANISED GROUP FROM ANY POINT WITHIN THULAMELA MUNICIPALITY IN VHEMBE DISTRICT TO PLACES WITHIN THE REPUBLIC OF SOUTH AFRICA AND RETURN TO WHERE THE PARTY WAS PICKED,SUBJECT TO THE CONDITION THAT THE CONVEYANCE OF SUCH GROUP OF PASSENGERS SHALL ONLY BE CONVEYED IF THEY TAKE FOWARD AND RETURN JOURNEY WITH SOLE MUTUAL PURPOSE OF ATTENDING ONE OR MORE OF THE FOLLOWING:SPORTS,WEDDING,CHURCH,FUNERALS,SCHOOL TRIPS AND ANY KIND OF ORGANISED ENTERTAINMENT RECREATION.

1) AOLPLPRE13924 2) MANASE MOLAU MALATJI 4 6802285467083	3) PO BOX 4688, THOHOYANDOU, VHEMBE, 0950
4) not available New OL	5) 1 x 21 (Seating)
6)	Gazette Number: APRIL2017 (26 Apr 2017)

7.1.) Proposed List of Routes

7.1.1.) Scholar Transport

7.1.1.1. Thohoyandou (Thohayandou) (Origin), Tshisahulu (Thohayandou) (Destination) - MALATJI MM SCHOLAR(1209HL1208M100247554)SCHOLAR - TRIP ONE - CONVEYANCE OF SCHOLARS FROM MULEDANE AT 05H00 TO TSHIKEVHA AT 05H30.

TRIP TWO - FROM TSHISAULU AT 06H00 TO TSHIKEVHA AT 06H30.

TRIP THREE- FROM MULEDANE AT 07H00 TO MVUDI AT 07H20.

RETURN - TRIP ONE -FROM MVUDI AT 14H15 TO MULEDANE AT 15H00.

TRIP TWO - TSHIKEVHA AT 15H30 TO TSHISAULU AT 16H15.

TRIP THREE - FROM KHWEVHA AT 16H30 TO 17H00.

- 7.1.2.) Organised group
- 7.1.2.1. Thohoyandou (Thohayandou) (Origin), Thohoyandou (Thohayandou) (Destination) ACCESS AUTO ORGANISED GROUP(1209HL1209HL00247553)ORGANISED - CONVEYANCE OF ORGANISED GROUP FROM ANY POINT WITHIN THULAMELA MUNICIPALITY IN VHEMBE DISTRICT TO PLACES WITHIN THE REPUBLIC OF SOUTH AFRICA AND RETURN TO WHERE THE PARTY WAS PICKED,SUBJECT TO THE CONDITION THAT THE CONVEYANCE OF SUCH GROUP OF PASSENGERS SHALL ONLY BE CONVEYED IF THEY TAKE FOWARD AND RETURN JOURNEY WITH SOLE MUTUAL PURPOSE OF ATTENDING ONE OR MORE OF THE FOLLOWING:SPORTS,WEDDING,CHURCH,FUNERALS,SCHOOL TRIPS AND ANY KIND OF ORGANISED ENTERTAINMENT RECREATION.

3) P O BOX 929, LENYENYE, MOPANI, 0857 Greater

Gazette Number: APRIL2017 (26 Apr 2017)

Tzaneen Taxi Association

5) 1 x 15 (Seating)

- 1) AOLPLPRE13965 2) NGWAKO LEVY MONYELA
 - 3 7104065622089
- 4) LLPLOLB12303 Amendment of Route
- 6)

7.1.) Proposed List of Routes

- 7.1.1.) Minibus taxi-type service
- 7.1.1.1. Masoma (Greater Tzaneen Rural) (Origin), Tzaneen Crossing Taxi Rank (Destination) -BRCLP99100(520ALK5100QT00191271)ROUTE 1

FORWARD JOURNEY

FROM MASOMA(TOURS)TAXI RANK, VIA THE FOLLOWING VILLAGES; HWEETJI, MOGAPENE, PHARARE VIA PULANENG, SHILUVANE, MAKHWIBIDUNG, SUNNYSIDE, MAJAKANENG, MOKOMOTJI, PULANENG, KHOPO, RITA TAXI RANK PROCEED TO LENYENYE TAXI RANK, LETABA HOSPITAL, THABINE, LEOLO, MPHAME, RASEBALANE, MAHLOGWE JOIN LETSITELE VELLEY TO LETABA CROSS, MOIME, MOTJETENG, RAMOKAKO, NEW-KHOPHO, MOGOBOYA, LEPHEPANE, KHUJWANE THEN ALL ROUTES PROCEED TO TZANEEN USING LYDENBURG ROAD LOADING AND OFF-LOADING INTO BRIDGEWAY, CHICKEN FARM, DAN, MOKGOLOBOTHO, LEDZEE, GA-MAWASHA, TZANEEN INDUSTRIAL IN PLANTATION ROAD AND IN TOWN USING SEPEKOE STREET, MORGAN STREET, AGATHA STREET, DANIE JOUBERT STREET PROCEED TO TZANEEN CROSSING TAXI RANK(SANLAM)

RETURN JOURNEY VIA THE SAME ROUTE IN REVERSE

7.1.1.2. Lenyenye (Tzaneen) (Origin), Metz (Greater Tzaneen Rural) (Destination) -BRCLP66900(5209A95209WZ00191272)ROUTE 2

FORWARD JOURNEY

FROM LENYENYE TAXI RANK TO LETABA TAXI RANK AT METZ USING LYDENBURG ROAD VIA RITA, BURGERSDORP, OFCOLACO, TURN RGHT TO TRICHARDTSDAL, MASOKISI AND METZ TAXI RANK.

RETURN JOURNEY VIA THE SAME ROUTE IN REVERSE

7.1.1.3. Lenyenye (Tzaneen) (Origin), Phalaborwa/Namakgale (Destination) - BRCLP443911(5209A95100QU10191273)ROUTE 3

FORWARD JOURNEY

FROM LENYENYE TOWNSHIP TAXI RANK TO PHALABORWA TAXI RANK LOADING AND OFF-LOADING THROUGH LYDENBURG ROAD, TURN LEFT TO LETSETELE TO JOIN GRAVELOTTE ROAD AND TURN LEFT AT GRAVELOTTE STRAIGHT TO PHALABORWA/NAMAKGALE TAXI RANK.

RETURN JOURNEY VIA THE SAME ROUTE IN REVERSE.

- 7.2.) Current List of Routes
- 7.2.1.) Minibus taxi-type service
- 7.2.1.1. Lenyenye (Tzaneen) (Origin), Tzaneen (Destination) Brclp0750(5209A95100L700048500)ROUTE ONE

FORWARD JOURNEY

FROM LENYENYE TOWNSHIP TAXI RANK MOPANI DISTRICT TO TZANEEN TAXI RANK MOPANI DISTRICT VIA: MOIME VILLAGE, LEPHEPHANE, KHUNJWANE VILLAGES, AND TZANEEN TAXI RANK.

RETURN JOURNEY VIA THE SAME ROUTE IN REVERSE.

SUBJECT TO THE CONDITIONS THAT PASSENGERS MAY BE LOADED AND OFFLOADED ALONG THE ENTIRE ROUTE.

7.2.1.2. Lenyenye (Tzaneen) (Origin), Tzaneen (Destination) - Brclp0753(5209A95100L700048503)ROUTE FOUR

FORWARD JOURNEY

FROM LENYENYE TOWNSHIP TAXI RANK MOPANI DISTRICT TO TZANEEN TAXI RANK MOPANI DISTRICT USING RAMOKAKO, BRIDGEWAY, LEPHEPHANE, KHUJWANE VILLAGES AND TO TZANEEN TAXI RANK.

RETURN JOURNEY VIA THE SAME ROUTE IN REVERSE.

SUBJECT TO THE CONDITIONS THAT PASSENGERS MAY BE LOADED AND OFFLOADED ALONG THE ENTIRE ROUTE.

1) AOLPLPRE14031 2) MATODZI THOMAS LUDERE 5 7003056605089

- 4) LLPLOLB14599 Transfer of OL
- 6)

 P.O Box 3296, Loustrichardt, Vhembe, 0920 Makhado Local and Long Distance Taxi Association
 1 x 15 (Seating)
 Gazette Number: APRIL2017 (26 Apr 2017)

- ,
- 7.1.) Proposed List of Routes
- 7.1.1.) Minibus taxi-type service

7.1.1.1. Eltivillas (Louis Trichardt) (Origin), Pietersburg (Destination) - BRCLP1012(520AF95100H410044780)ROUTE ONE

FORWARD JOURNEY

FROM ELTIVILAS (MAKHADO)TAXI RANK VHEMBE DISTRICT TO POLOKWANE INDIAN SHOPPING CENTRE CAPRICORN DISTRICT USING THE FOLLOWING ROUTES: LOADING AT ELTIVILLAS TAXI RANK, INTO COMMERCIAL STREET, PROCEED ALONG AND TURN LEFT INTO N1 SOUTH. PROCEED TO POLOKWANE USING BANDELIERKOP, TROPIC OF CAPRICORN, TOLLGATE, MATOKS LOCATION PROCEED AND ENTER POLOKWANE ALONG LANDROS MARE STREET AND CROSS HOSPITAL STREET. TURN RIGHT INTO EXCELSIOR STREET. PROCEED ACROSS MARKET STREET, GEN JOURBERT STREET AND KRUGER STREET. TURN RIGHT INTO INDIAN PLAZA POLOKWANE TAXI RANK.

RETURN JOURNEY

LOADING AT INDIAN COMPLEX POLOKWANE TAXI RANK TO OK BAZAAR TAXI RANK MAKHADO, USING THE FOLLOWING ROUTES: PROCEED AND TURN LEFT INTO EXCELSIOR STREET, CROSS KRUGER STREET, GEN JOUBERT STREET. AT MARKET TURN LEFT INTO AND PROCEED ALONG MARKET STREET, CROSS TO HOSPITAL STREET AND PROCEED INTO N1 NORTH DIRECT TO OK BAZAARS TAXI RANK MAKHADO. CROSS COMMERCIAL STREET, TURN LEFT INTO TRICHARDT STREET AND CROSS GROBLER STREET, PRESIDENT, KRUGER STREET UNTIL BURGHER STREET. TURN RIGHT TO OK BAZAAR TAXI RANK, MAKHADO, ALONG COMMERICAL STREET PROCEED TO ELTIVILLAS TAXI RANK MAKHADO.

7.1.1.2. Eltivillas (Louis Trichardt) (Origin), Lephalale Shoprite (Lephalale Rural) (Destination) -BRCLP21021(520AF9520AOK10199735)ROUTE TWO

FORWARD JOURNEY

FROM ELTIVILAS TAXI RANK DISTRICT VHEMBE TO LEPHALALE TAXI RANK DISTRICT WATERBERG USING THE FOLLOWING ROUTE: JOIN COMMERCIAL STREET, APPROACH N1 INTERSECTION, PROCEEDS ON R522(MAKHADO TO VIVO ROAD)VIA SCHOEMANSDAL FARMS, MIDORONI, MAEBANE, TSHIKHODOBO VILLAGE, LAJUMA FARMS, MARA POLICE STATION, PROCEEDS AND TURN RIGHT AT VIVO "T" JUNCTION, JOIN R521, PROCEED TO ALLDAYS, JOIN R572 ROAD, PROCEEDS TO SWART-WATER, PROCEEDS AND TURN LEFT AT THE "T" JUNCTION, JOIN R510 ROAD, PROCEEDS TO LEPHALALE, JOIN O.R TAMBO STREET, TURN RIGHT AND JOIN ODENDAAL STREET, TURN LEFT JOIN HENDRICK STREET AND TO SHOPRITE TAXI RANK(OFF-LOADING AND LOADING)

RETURN JOURNEY VIA THE SAME ROUTE IN REVERSE

SUBJECT TO THE RESTRICTION THAT NO PASSENGERS WILL BE PICKED-UP ALONG THE WAY ON THE FORWARD AND RETURN JOURNEY

1) AOLPLPRE14041 8	2) AKONAHO PANEL BEATERS AND SPRAY 2007/122998/23	3) PO BOX 357, DZIMAULI, VHEMBE, 0975
 4) not available 6) 	New OL	5) 1 x 35 (Seating) Gazette Number: APRIL2017 (26 Apr 2017)

7.1.) Proposed List of Routes

7.1.1.) Scholar Transport

7.1.1.1. Dzimauli (Thohayandou) (Origin), Thengwe (Mutale Rural) (Destination) - AKONAHO PBS

SCHOLAR(1209X81209CV10247691)SCHOLAR - CONVEYANCE OF SCHOLARS FROM DZIMAULI AT 06H00,MBAHELA AT 06H10,TSHAPASHA AT 06H30,PILE AR 06H45,TSHANDAMA AT 07H00,AUGUSTINE RESIDENTIAL SCHOOL AT 07H00,THENGWE AT 07H15,VISION INDIPENDENT COMBINED SCHOOL AT 07H30,TODANI SECONDARY SCHOOL AT 07H35. RETURN - FROM TODANI SECONDARY SCHOOL AT 14H30 THEN PROCEED TO VISION INDIPENDENT SCHOOL AT 14H45,THENGWE SECONDSRY SCHOOL AT 15H15,AUGUSTINE RESIDENTIAL SCHOOL AT 15H30,TSHANDAMA AT 15H50,PILE AT 16H00,TSHAPASHA AT 16H25,MBAHELA AT 16H35,DZIMAULI AT 16H45.

7.1.2.) Organised group

7.1.2.1. Dzimauli (Thohayandou) (Origin), Dzimauli (Thohayandou) (Destination) - AKONAHO PANELBEATERS ORGANISED TRANS(1209X81209X800247690)ORGANISED - CONVEYANCE OF ORGANISED GROUP FROM ANY POINT WITHIN THULAMELA MUNICIPALITY IN VHEMBE DISTRICT TO PLACES WITHIN THE REPUBLIC OF SOUTH AFRICA AND RETURN TO WHERE THE PARTY WAS PICKED,SUBJECT TO THE CONDITION THAT THE CONVEYANCE OF SUCH GROUP OF PASSENGERS SHALL ONLY BE CONVEYED IF THEY TAKE FOWARD AND RETURN JOURNEY WITH SOLE MUTUAL PURPOSE OF ATTENDING ONE OR MORE OF THE FOLLOWING:SPORTS,WEDDING,CHURCH,FUNERALS,SCHOOL TRIPS AND ANY KIND OF ORGANISED ENTERTAINMENT RECREATION.

1) AOLPLPRE14041 2) MZAMANI HARRIS GABENI 9 7308195352083	3) PO BOX 43, FUMANI, VHEMBE, 0937
4) not available New OL	5) 1 x 16 (Seating)
6)	Gazette Number: APRIL2017 (26 Apr 2017)

7.1.) Proposed List of Routes

7.1.1.) Scholar Transport

7.1.1.1. Malamulele (NP343 Rural) (Origin), Malamulele (NP343 Rural) (Destination) - GABENI MH SCHOLAR(1208NQ1208NQ00247689)SCHOLAR - CONVEYANCE OF SCHOLARS FROM MTITITI AT 06H00,THEN PROCEED TO MAHLAHLE COMBINED SCHOOL MALAMULELE AT 06H45 THEN PROCEED TO HOLY ROSARY INDIPENDENT SCHOOL,XIHLELANI VILLAGE AT 07H00.

RETRURN - FROM MAHLAHLE COMBINED SCHOOL AT 13H30 THEN PROCEED TO HOLY ROSARY INDIPENDENT SCHOOL AT 15H30 AND RETURN TO MTITITI.

7.1.2.) Organised group

7.1.2.1. Malamulele (NP343 Rural) (Origin), Malamulele (NP343 Rural) (Destination) - GABENI ORGANISED GROUP(1208NQ1208NQ00247687)ORGANISED - CONVEYANCE OF ORGANISED GROUP FROM ANY POINT WITHIN THULAMELA MUNICIPALITY IN VHEMBE DISTRICT TO PLACES WITHIN THE REPUBLIC OF SOUTH AFRICA AND RETURN TO WHERE THE PARTY WAS PICKED, SUBJECT TO THE CONDITION THAT THE CONVEYANCE OF SUCH GROUP OF PASSENGERS SHALL ONLY BE CONVEYED IF THEY TAKE FOWARD AND RETURN JOURNEY WITH SOLE MUTUAL PURPOSE OF ATTENDING ONE OR MORE OF THE FOLLOWING:SPORTS, WEDDING, CHURCH, FUNERALS, SCHOOL TRIPS AND ANY KIND OF ORGANISED ENTERTAINMENT RECREATION.

1) AOLPLPRE14042 2) Fhatuwani Takalani 8712045920081 3) P.O. Box 2228, Vhufuli, vhembe, 0971

4) not available New OL

6)

5) 1 x 22 (Seating) Gazette Number: APRIL2017 (26 Apr 2017)

7.1.) Proposed List of Routes

7.1.1.) Scholar Transport

7.1.1.1. Mukumbani (Thohayandou) (Origin), Thohoyandou (Thohayandou) (Destination) - TAKALANI FHATUWANI SCHOLAR TRANSPORT(120AFH1209HL00247658)SCHOLAR - CONVEYANCE OF SCHOLARS FROM MUKUMBANI AT 05H45 TO NGWENANI AT 05H45,GONDENI AT 06H00,NGOVHELA AT 06H20,MBILWI SCHOOL AT 06H30,HA-MAGIDI AT 06H40,TSHIKEVHA AT 07H50,THOHOYANDOU TECHNICAL SCHOOL AT 07H00,LIIVHA COMBINED SCHOOL AT 07H10,LITTLE FLOWER LEARNING CENTRE AT 07H20.

RERTURN - FROM LITTLE FLOWER LEARNING CENTRE AT 14H30,LIIVHA COMBINED SCHOOL AT 14H40,THOHOYANDOU TECHNICAL SCHOOL AT 14H45,TSHIKEVHA SCHOOL AT 14H55,GONDENI AT 15H20,NGOVHELA,SIBASA,THOHOYANDOU TECHNICAL SCHOOL AT 15H50,TSHIKEVHA SCHOOL AT 16H10,MBILWI SECONDARY SCHOOL AT 16H30,NGOVHELA,NGWENANI HA-MAPHOLI,MUKUMBANI AT 17H10.

7.1.2.) Organised group

7.1.2.1. Mukumbani (Thohayandou) (Origin), Mukumbani (Thohayandou) (Destination) - FHATU TAKALANI ORGANISED(120AFH120AFH00247657)ORGANISED - CONVEYANCE OF ORGANISED GROUP FROM ANY POINT WITHIN THULAMELA MUNICIPALITY IN VHEMBE DISTRICT TO PLACES WITHIN THE REPUBLIC OF SOUTH AFRICA AND RETURN TO WHERE THE PARTY WAS PICKED,SUBJECT TO THE CONDITION THAT THE CONVEYANCE OF SUCH GROUP OF PASSENGERS SHALL ONLY BE CONVEYED IF THEY TAKE FOWARD AND RETURN JOURNEY WITH SOLE MUTUAL PURPOSE OF ATTENDING ONE OR MORE OF THE FOLLOWING:SPORTS,WEDDING,CHURCH,FUNERALS,SCHOOL TRIPS AND ANY KIND OF ORGANISED ENTERTAINMENT RECREATION.

1) AOLPLPRE14042	2 2) MUVHUSO MADOU 8209255704081	3) PO BOX 35, FONDWE, VHEMBE, 0969
9		
not available	New OL	5) 1 x 14 (Seating)
6)		Gazette Number: APRIL2017 (26 Apr 2017)

7.1.) Proposed List of Routes

7.1.1.) Scholar Transport

7.1.1.1. Fondwe (Thohoyandou Rural) (Origin), Siloam (Thohayandou) (Destination) - MADOU SCHOLAR(1208L6120BHW00247653)SCHOLAR - CONVEYANCE OF SCHOLARS FROM FONDWE AT 05H00 THEN PROCEED TO SHANZHA AT 05H50,DOPENI AT 06H00,TSHIRENZHENI AT 06H05,MPFARISENI PRE-SCHOOL AT 06H15,KHALAVHA AT 06H25,VHUTSHILO MOUNTAIN SCHOOL AT 06H40,SILOAM PRIMARY SCHOOL AT 06H45.

RETURN - FROM FONDWE VILLAGE TO SILOAM PRIMARY SCHOOL AT 13H00 THEN PROCEED TO SILOAM PRIMARY SCHOOL AT 13H30,DOPENI AT 13H45,MPFARISENI PRE-SCHOOL AT 13H55,KHALAVHA AT 14H05,VHUTSHILO MOUNTAIN SCHOOL AT 15H00,OFF-LOAD AT KHALAVHA VILLAGE AT 15H30 AND RETURN TO FONDWE VILLAGE AT 15H45

7.1.2.) Organised group

7.1.2.1. Fondwe (Thohoyandou Rural) (Origin), Fondwe (Thohoyandou Rural) (Destination) - MADOU MUVHUSO ORGANISED(1208L61208L600247650)ORGANISED - CONVEYANCE OF ORGANISED GROUP FROM ANY POINT WITHIN THULAMELA MUNICIPALITY IN VHEMBE DISTRICT TO PLACES WITHIN THE REPUBLIC OF SOUTH AFRICA AND RETURN TO WHERE THE PARTY WAS PICKED,SUBJECT TO THE CONDITION THAT THE CONVEYANCE OF SUCH GROUP OF PASSENGERS SHALL ONLY BE CONVEYED IF THEY TAKE FOWARD AND RETURN JOURNEY WITH SOLE MUTUAL PURPOSE OF ATTENDING ONE OR MORE OF THE FOLLOWING:SPORTS,WEDDING,CHURCH,FUNERALS,SCHOOL TRIPS AND ANY KIND OF ORGANISED ENTERTAINMENT RECREATION.

1) AOLPLPRE14044 2) TAKALANI MAUREEN MAWELEWELE 3) PO BOX 2456, SHAYANDIMA, VHEME, 0945 2 6406300248088

4) not availableNew OL5) 1 x 22 (Seating)6)Gazette Number:

Gazette Number: APRIL2017 (26 Apr 2017)

7.1.) Proposed List of Routes

7.1.1.) Scholar Transport

7.1.1.1. Itsani (Thohayandou) (Origin), Shayandima (Thohayandou) (Destination) - MWAWELEWELE TM SCHOLAR TRANSPORT(12085A120AFL00247646)SCHOLAR - COVEYANCE OF SCHOLARS FROM THEIR RESPECTIVE HOMES TO DZINDI ADVENTIST CHILDREN CARE CENTRE AT 06H10 THEN PROCEED TO ITSANI HAPPPY DAY CARE CENTRE AT 06H15,THIVHULAWI RUDZANI PRIMARY SCHOOL AT 06H20,MATHITHIVHALE PRIMARY SCHOOL AT 06H30,AWELANI PRIMARY SCHOOL AT 06H35,DAMBALWASHE PRIMARY SCHOOL AT 06H40,TSHIDUMBI PRIMARY SCHOOL AT 06H45,LURENZHENI PRIMARY SCHOOL AT 06H50,DIMANI AGRICULTURAL SCHOOL AT 06H55.

RETURN - FROM TSHIDUMBI PRIMARY SCHOOL AT 13H00 THEN PROCEED TO LURENZHENI PRIMARY SCHOOL AT 13H05,THIVHULAWI RUDZANI PRIMARY SCHOOL AT 13H10,MATHITHIVHALE PRIMARY SCHOOL AT 13H15,AWELANI PRIMARY SCHOOL AT 13H20,DAMBALWASHE PRIMARY SCHOOL AT 13H25,HAPPINESS DAY CARE CENTRE AT 17H30,DZINDI ADVENTIST CHILDREN CENTRE AT 17H35,DIMANI AGRICULTURAL SCHOOL AT 17H40.

- 7.1.2.) Organised group
- 7.1.2.1. Itsani (Thohayandou) (Origin), Itsani (Thohayandou) (Destination) MAWELEWELE ORGANISED TRANSPORT(12085A12085A00247643)ORGANISED - CONVEYANCE OF ORGANISED GROUP FROM ANY POINT

WITHIN THULAMELA MUNICIPALITY IN VHEMBE DISTRICT TO PLACES WITHIN THE REPUBLIC OF SOUTH AFRICA AND RETURN TO WHERE THE PARTY WAS PICKED, SUBJECT TO THE CONDITION THAT THE CONVEYANCE OF SUCH GROUP OF PASSENGERS SHALL ONLY BE CONVEYED IF THEY TAKE FOWARD AND RETURN JOURNEY WITH SOLE MUTUAL PURPOSE OF ATTENDING ONE OR MORE OF THE FOLLOWING:SPORTS, WEDDING, CHURCH, FUNERALS, SCHOOL TRIPS AND ANY KIND OF ORGANISED ENTERTAINMENT RECREATION.

1) AOLPLPRE14045 1	2) AVHASHAVHI MILLICENT KHADI 8005280554081	3) PO BOX 1823, LWAMC	ONDO, VHEMBE, 0985
 4) not available 6) 	New OL	5) 2 x 22 (Seating) Gazette Number: APRIL2	2017 (26 Apr 2017)

7.1.) Proposed List of Routes

7.1.1.) Scholar Transport

7.1.1.1. Lwamondo (Thohoyandou Rural) (Origin), Thohoyandou (Thohayandou) (Destination) - KHADI MA SCHOLAR(1208LT1209HL00247593)SCHOLAR - CONVEYANCE OF SCHOLARS FROM LWAMONDO HA-MATHOBO AT 06H00 AND PROCEED TO LWAMONDO HA-MUNERI AT 06H10,LWAMONDO CLINIC AT 06H15,SHONDONI SECONDARY SCHOOL AT 06H30,MANGOMANI PRIMARY SCHOOL AT 06H35,MUTSHIPISI PRIMARY SCHOOL AT 06H40,KHWEVHA SECONDARY SCHOOL AT 06H50,DIMANI SECONDARY SCHOOL AT 06H50,THOHOYANDOU SECONDARY SCHOOL AT 07H00,THOHOYANDOU TECHNICAL HIGH SCHOOL AT 07H10,FULUFHELO SPECIAL SCHOOL AT 07H15,TSHEDZA SCHOOL AT 07H20.

RETURN - FROM FULUFHELO SPECIAL SCHOOL AT 14H00 THEN PROCEED TO TSHEDZA SCHOOL AT 14H15,THHOHOYANDOU SECONDARY SCHOOL AT 14H30,KHWEVHA SECONDARY SCHOOL AT 15H00,,DIMANI SECONDARY SCHOOL AT 14H30,KHWEVHA SECONDARY SCHOOL AT 15H00,MUTSHIPISI PRIMARY SCHOOL AT 15H10,HA-MUNERI AT 15H30,LWAMONDO CLINIC AT 15H35,LWAMONDO AT 15H40.

7.1.1.2. Lwamondo (Thohoyandou Rural) (Origin), Thohoyandou (Thohayandou) (Destination) - KHADI MA SCHOLAR(1208LT1209HL00247593)SCHOLAR - CONVEYANCE OF SCHOLARS FROM LWAMONDO HA-MATHOBO AT 06H00 AND PROCEED TO LWAMONDO HA-MUNERI AT 06H10,LWAMONDO CLINIC AT 06H15,SHONDONI SECONDARY SCHOOL AT 06H30,MANGOMANI PRIMARY SCHOOL AT 06H35,MUTSHIPISI PRIMARY SCHOOL AT 06H40,KHWEVHA SECONDARY SCHOOL AT 06H50,DIMANI SECONDARY SCHOOL AT 06H50,THOHOYANDOU SECONDARY SCHOOL AT 07H00,THOHOYANDOU TECHNICAL HIGH SCHOOL AT 07H10,FULUFHELO SPECIAL SCHOOL AT 07H15,TSHEDZA SCHOOL AT 07H20.

RETURN - FROM FULUFHELO SPECIAL SCHOOL AT 14H00 THEN PROCEED TO TSHEDZA SCHOOL AT 14H15,THHOHOYANDOU SECONDARY SCHOOL AT 14H30,KHWEVHA SECONDARY SCHOOL AT 15H00,,DIMANI SECONDARY SCHOOL AT 14H30,KHWEVHA SECONDARY SCHOOL AT 15H00,MUTSHIPISI PRIMARY SCHOOL AT 15H10,HA-MUNERI AT 15H30,LWAMONDO CLINIC AT 15H35,LWAMONDO AT 15H40.

- 7.1.2.) Organised group
- 7.1.2.1. Lwamondo (Thohoyandou Rural) (Origin), Lwamondo (Thohoyandou Rural) (Destination) KHADI AM ORGANISED(1208LT1208LT100247588)ORGANISED - CONVEYANCE OF ORGANISED GROUP FROM ANY POINT WITHIN THULAMELA MUNICIPALITY IN VHEMBE DISTRICT TO PLACES WITHIN THE REPUBLIC OF SOUTH AFRICA AND RETURN TO WHERE THE PARTY WAS PICKED,SUBJECT TO THE CONDITION THAT THE CONVEYANCE OF SUCH GROUP OF PASSENGERS SHALL ONLY BE CONVEYED IF THEY TAKE FOWARD AND RETURN JOURNEY WITH SOLE MUTUAL PURPOSE OF ATTENDING ONE OR MORE OF THE FOLLOWING:SPORTS,WEDDING,CHURCH,FUNERALS,SCHOOL TRIPS AND ANY KIND OF ORGANISED ENTERTAINMENT RECREATION.
- 7.1.2.2. Lwamondo (Thohoyandou Rural) (Origin), Lwamondo (Thohoyandou Rural) (Destination) KHADI AM ORGANISED(1208LT1208LT100247588)ORGANISED - CONVEYANCE OF ORGANISED GROUP FROM ANY POINT WITHIN THULAMELA MUNICIPALITY IN VHEMBE DISTRICT TO PLACES WITHIN THE REPUBLIC OF SOUTH AFRICA AND RETURN TO WHERE THE PARTY WAS PICKED,SUBJECT TO THE CONDITION THAT THE CONVEYANCE OF SUCH GROUP OF PASSENGERS SHALL ONLY BE CONVEYED IF THEY TAKE FOWARD AND RETURN JOURNEY WITH SOLE MUTUAL PURPOSE OF ATTENDING ONE OR MORE OF THE FOLLOWING:SPORTS,WEDDING,CHURCH,FUNERALS,SCHOOL TRIPS AND ANY KIND OF ORGANISED ENTERTAINMENT RECREATION.

1) AOLPLPRE14045 3	2) AVHASHAVHI MILLICENT KHADI 8005280554081	3) PO BOX 1823,	LWAMONDO, VHEMBE, 0985
 4) not available 6) 	New OL	5) 1 x 15 (Seating) Gazette Number:) APRIL2017 (26 Apr 2017)

- 7.1.) Proposed List of Routes
- 7.1.1.) Scholar Transport
- 7.1.1.1. Lwamondo (Thohoyandou Rural) (Origin), Thohoyandou (Thohayandou) (Destination) KHADI SCHOLAR TRANS PORT(1208LT1209HL00247596)SCHOLAR - CONVEYANCE OF SCHOLARS FROM LWAMONDO HA-MATHOBO AT 06H00 AND PROCEED TO LWAMONDO HA-MUNERI AT 06H10,LWAMONDO CLINIC AT 06H15,SHONDONI SECONDARY SCHOOL AT 06H30,MANGOMANI PRIMARY SCHOOL AT 06H35,MUTSHIPISI PRIMARY SCHOOL AT 06H40,KHWEVHA SECONDARY SCHOOL AT 06H50,DIMANI SECONDARY SCHOOL AT 06H50,THOHOYANDOU SECONDARY SCHOOL AT 07H00,THOHOYANDOU TECHNICAL HIGH SCHOOL AT 07H10,FULUFHELO SPECIAL SCHOOL AT 07H15,TSHEDZA SCHOOL AT 07H20. RETURN - FROM FULUFHELO SPECIAL SCHOOL AT 14H00 THEN PROCEED TO TSHEDZA SCHOOL AT 14H15,THHOHOYANDOU SECONDARY SCHOOL AT 14H30,KHWEVHA SECONDARY SCHOOL AT 15H00,,DIMANI SECONDARY SCHOOL AT 14H30,KHWEVHA SECONDARY SCHOOL AT 15H00 AND DIMANI AT 15H00,MUTSHIPISI PRIMARY SCHOOL AT 15H10,HA-MUNERI AT 15H30,LWAMONDO CLINIC AT 15H35,LWAMONDO AT 15H40.
- 7.1.2.) Organised group
- 7.1.2.1. Lwamondo (Thohoyandou Rural) (Origin), Lwamondo (Thohoyandou Rural) (Destination) KHADI ORGANISED PROUP(1208LT1208LT00247598)ORGANISED - CONVEYANCE OF ORGANISED GROUP FROM ANY POINT WITHIN THULAMELA MUNICIPALITY IN VHEMBE DISTRICT TO PLACES WITHIN THE REPUBLIC OF SOUTH AFRICA AND RETURN TO WHERE THE PARTY WAS PICKED,SUBJECT TO THE CONDITION THAT THE CONVEYANCE OF SUCH GROUP OF PASSENGERS SHALL ONLY BE CONVEYED IF THEY TAKE FOWARD AND RETURN JOURNEY WITH SOLE MUTUAL PURPOSE OF ATTENDING ONE OR MORE OF THE FOLLOWING:SPORTS,WEDDING,CHURCH,FUNERALS,SCHOOL TRIPS AND ANY KIND OF ORGANISED ENTERTAINMENT RECREATION.

1) AOLPLPRE14045 2) THINASHAKA MPHAPHULI 4 9006255516088	3) PO BOX 7390, SIBASA, VHEMBE, 0970
4) not available New OL6)	5) 1 x 15 (Seating) Gazette Number: APRIL2017 (26 Apr 2017)

7.1.) Proposed List of Routes

7.1.1.) Scholar Transport

7.1.1.1. Ngudza (Thohayandou) (Origin), Vhufuli (Thohayandou) (Destination) - THINA SCHOLAR TRANSPORT(1208MK1208MF00247706)SCHOLAR - CONVEYANCE OF SCHOLARS FROM THIER RESPECTIVE HOMES TO TSHIVHASE SECONDARY SCHOOL AT 06H30 THEN PROCEED TO VHUFULI PRIMARY SCHOOL AT 06H40,GOODVILLE MISSION SCHOOL AT 06H45,TSHADZUME PRIMARY SCHOOL AT 06H50.

RETURN - FROM TSHADZUME PRIMARY SCHOOL AT 14H10 THEN PROCEED TO GOODVILLE MISION SCHOOL AT 14H20, VHUFULI SENIOR PRIMARY SCHOOL AT 14H30, TSHIVHASE SECONDARY SCHOOL AT 14H40.

7.1.2.) Organised group

7.1.2.1. Ngudza (Thohayandou) (Origin), Vhufuli (Thohayandou) (Destination) - MPHAPHULI THINA ORGANISED(1208MK1208MF00247700)ORGANISED - CONVEYANCE OF ORGANISED GROUP FROM ANY POINT WITHIN THULAMELA MUNICIPALITY IN VHEMBE DISTRICT TO PLACES WITHIN THE REPUBLIC OF SOUTH AFRICA AND RETURN TO WHERE THE PARTY WAS PICKED,SUBJECT TO THE CONDITION THAT THE CONVEYANCE OF SUCH GROUP OF PASSENGERS SHALL ONLY BE CONVEYED IF THEY TAKE FOWARD AND RETURN JOURNEY WITH SOLE MUTUAL PURPOSE OF ATTENDING ONE OR MORE OF THE FOLLOWING:SPORTS,WEDDING,CHURCH,FUNERALS,SCHOOL TRIPS AND ANY KIND OF ORGANISED ENTERTAINMENT RECREATION.

1) AOLPLPRE14087 2) CHU 3 6009 4) LLPLOLB11916 Amend	9295621085	 BOX 231, LIME Association 1 x 14 (Seating 	3URG, WATERBERG, 0613 Matlala Taxi)
6)		Gazette Number:	APRIL2017 (26 Apr 2017)
7.1.) Proposed List of Routes 7.1.1.) Minibus taxi-type serv			
	g Rural) (Origin), mokopane (Potg P520ALH10049638)ROUTE 1	ietersrus/Mokopane)	(Destination) -

FROM GA-MATLALA IN THE CAPRICORN DISTRICT TO MOKOPANE IN THE WATERBERG DISTRICT VIA:

GA-SEBOTSE, MAMEHLABE, LEKHURENG, CHIPANA, SEMORISHI, MABOPANE, TIBANE, MOETAGARE, GOEDGEVONDEN, HWIBI, SESHEGO ROAD, TO N11 TO LIMBURG, TAXI RANK, N11, MOSHATE CROSS ROADS,, TURN LEFT AND STRAIGHT BY DUDU MADISHA DRIVE, LEFT AT NELSON MANDELA STREET, RABIE STREET, VOORTREKKER HOSPITAL, BACK TO MOKOPANE SHOPRITE TAXI RANK AND SCORE SUPER MARKET TAXI RANK.

RETURN JOURNEY: VIA THE SAME ROUTE IN REVERSE

7.1.1.2. Ga-Matlala (Blouberg Rural) (Origin), Potgietersrus/Mokopane (Destination) -Brclp001332(520ANR5100HA10049639)ROUTE 2

FROM GA-MATLALA IN THE DISTRICT CAPRICORN TO POTGIETERSRUS SHOPRITE TAXI RANK IN THE DISTRICT WATERBERG VIA: VLAKFONTEIN, GORDON, MAHWAI, RAMALAPA, SETUMONG, GA-SELOLO, SEMANENG, KGOMO SCHOOL, DIBENG, PHOFU, PHETOLE, LIMBURG, PROCEED TO POTGIETERSRUS SHOPRITE TAXI RANK AND SCORE SUPER MARKET TAXI RANK.

RETURN JOURNEY: VIA THE SAME ROUTE IN REVERSE

7.1.1.3. Ga-Sebotse (Aganang Rural) (Origin), Mokopane (Potgietersrus/Mokopane) (Destination) -BRCLP000019(5208CX520ANO10190337)ROUTE 1

FORWARD JOURNEY

FROM GA-SEBOTSE TAXI RANK TO MOKOPANE SHOPRITE TAXI RANK USING MAMEHLABE, TURN RIGHT BY SESHEGO ROAD, TURN LEFT BY N11 TO LIMBURG TAXI RANK, PROCEED TO POTIES USING N11 MOSHATE CROSS ROADS TURN LEFT AND PROCEED STRAIGHT BY DUDU MADISHA DRIVE TURN LEFT AT NELSON MANDELA STREET PROCEED STRAIGHT UNTIL RABE STREET, TURN LEFT BY RABE TO VOORTREKKER HOSPITAL OFF-LOAD ONLY, BACK TO MOKOPANE SHOPRITE TAXI RANK AND SCORE SUPER-MARKET TAXI RANK.

RETURN JOURNEY VIA THE SAME ROUTE IN REVERSE.

7.1.1.4. Syplaas (Origin), Mokopane (Potgietersrus/Mokopane) (Destination) - BRCLP00020(5100QB520ANO10190339)ROUTE 2

FORWARD JOURNEY

FROM SYPLAAS TAXI RANK TO MOKOPANE SHOPRITE TAXI RANK USING RAMALAPA, IPOPENG, SELOLO, SEMANENG, DIBENG, TURN LEFT INTO N11 TO LIMBURG TAXI RANK,LOADING AND OFF-LOADING TO POTIES USING N11 TO MOSHATE CROSS-ROADS, TURN LEFT USING DUDU MADISHA DRIVE INTO MOGALAKWENA AT THE CONNER MGM GARAGE TURN LEFT BY NELSON MANDELA DRIVE AND PROCEED STRAIGHT BY THABO MBEKI STREET TURN LEFT TO VOORTREKKER HOSPITAL OFF-LOADING ONLY AND BACK TO MOKOPANE SHOPRITE AND SCORE SUPER MARKET TAXI RANK.

RETURN JOURNEY VIA THE SAME ROUTE IN REVERSE.

7.1.1.5. Vlakfontein (Origin), Mokopane (Potgietersrus/Mokopane) (Destination) -BRCLP00021(5100QC520ANO10190340)ROUTE 3

FORWARD JOURNEY

FROM VLAKFONTEIN TAXI RANK TO MOKOPANE SHOPRITE TAXI RANK USING MAHWAI, BORATAPELO, NTOANA, KGOMO SCHOOL TURN RIGHT INTO N11 TO LIMBURG TAXI RANK, LOADING AND OFF-LOADING TO MOGALAKWENA USING N11, PROCEED STRAIGHT BY NELSON MANDELA AND TURN LEFT INTO MOKOPANE SHOPRITE TAXI RANK.

RETURN JOUNEY VIA THE SAME ROUTE IN REVERSE.

7.1.1.6. Setumong (Origin), Mokopane (Potgietersrus/Mokopane) (Destination) -BRCLP00024(5100QD520ANO10190342)ROUTE 4

FORWARD JOURNEY

FROM SETUMUNG TAXI RANK USING MAMPHULO, MAINELENG, MADIATANE, PHETOLE, PHOFFU, TURN LEFT INTO LUXEMBURG ROAD INTO GILEMBERG, PROCEED STRAIGHT TO MILLENNIUM, RAOWELE INTO SUID HOLLAND TAXI RANK LOADING AND OFF-LOADING, PROCEED STRAIGHT TO MOGALAKWENA USING N11 INTO

NELSON MANDELA STREET AND TURN LEFT INTO MOKOPANE SHOPRITE TAXI RANK.

RETURN JOURNEY VIA THE SAME ROUTE IN REVERSE.

- 7.2.) Current List of Routes
- 7.2.1.) Minibus taxi-type service
- 7.2.1.1. Ga-Matlala (Blouberg Rural) (Origin), mokopane (Potgietersrus/Mokopane) (Destination) -Brclp001331(520ANP520ALH10049638)ROUTE 1

FROM GA-MATLALA IN THE CAPRICORN DISTRICT TO MOKOPANE IN THE WATERBERG DISTRICT VIA: GA-SEBOTSE, MAMEHLABE, LEKHURENG, CHIPANA, SEMORISHI, MABOPANE, TIBANE, MOETAGARE, GOEDGEVONDEN, HWIBI, SESHEGO ROAD, TO N11 TO LIMBURG, TAXI RANK, N11, MOSHATE CROSS ROADS,, TURN LEFT AND STRAIGHT BY DUDU MADISHA DRIVE, LEFT AT NELSON MANDELA STREET, RABIE STREET, VOORTREKKER HOSPITAL, BACK TO MOKOPANE SHOPRITE TAXI RANK AND SCORE SUPER MARKET TAXI RANK.

RETURN JOURNEY: VIA THE SAME ROUTE IN REVERSE

7.2.1.2. Ga-Matlala (Blouberg Rural) (Origin), Potgietersrus/Mokopane (Destination) -Brclp001332(520ANR5100HA10049639)ROUTE 2

FROM GA-MATLALA IN THE DISTRICT CAPRICORN TO POTGIETERSRUS SHOPRITE TAXI RANK IN THE DISTRICT WATERBERG VIA: VLAKFONTEIN, GORDON, MAHWAI, RAMALAPA, SETUMONG, GA-SELOLO, SEMANENG, KGOMO SCHOOL, DIBENG, PHOFU, PHETOLE, LIMBURG, PROCEED TO POTGIETERSRUS SHOPRITE TAXI RANK AND SCORE SUPER MARKET TAXI RANK.

3) P O BOX 2088, GA-KGAPANE, MOPANI, 0838

Gazette Number: APRIL2017 (26 Apr 2017)

Bolobedu United Taxi Association

5) 1 x 15 (Seating)

RETURN JOURNEY: VIA THE SAME ROUTE IN REVERSE

- 1) AOLPLPRE14088 2) KABELO NORMAN SESHAYI
- 0 8808165643089

4) LLPLOLB11593 Transfer of OL

6)

- 7.1.) Proposed List of Routes
- 7.1.1.) Minibus taxi-type service
- 7.1.1.1. Shayameriri (Greater Letaba Rural) (Origin), Tzaneen (Destination) brclp01230(5208XA5100L710176709)Route 1

Shayamoriri to Tzaneen

Forward Journey

From Shayamoriri Taxi Rank District Mopani to Tzaneen Pick 'n Pay Taxi Rank, Mopani District using the following: Mpepule, Jokong, Sekhiming, Kuranta, 18 Pietson, 17 Seapole, Mohokone

Mokwakwaila, Senopela, Polaseng, Mothobekgi, Mabulana, Kgotlabotse, Iketleng, Seshokolo, Madumane, Matswi, Madumelen g, Sehlakong, Mohlakamosom, Madibeng, Shotong, Motsinoni, Mamphakgathi, Kgapane Taxi Rank,

Moooiplaas,Leeudraai,Modikong,Modjadji Cross,chicken Farm,Charles Marble Street,Modjadjiskloof Taxi Rank, Menshie Store,Hospital,Van

Niekerk(Mokgoba), mmoleni, Westfalia, Polotsi, Greshoek, Taung, Merensky, Middlekop, Dinosing, BDF, Danie Joubert Street.

Alternative Route

From Kgapane Taxi Rank,Dinoko Garage,Modjadji College,Rapitsi,Mamphakgathi,Triangle,Makaba,Khetoni,Sepotlone,Modjadjiskloof Cross,Selokwe River,Deerpark road,Tzaneen road,Phalaborwa road,Danie Joubert Street,Agatha street,Maanorvlei,Fairview Lodge,Tzaneen Pick 'n Pay Taxi Rank.

Return Journey via the same route in reverse.

7.1.1.2. Block Five (Duiwelskloof) (Origin), Tzaneen (Destination) - brclp09182(520B7S5100L710176872)Route 4

Block Five to Tzaneen

Forward Journey

From Block Five Taxi Rank to Tzaneen Pick 'n Pay Taxi Rank using;Block 6,Block 7,Morapalala,Madumane,Seshokholo,Mothomeng,Botludi,Morutjie,Sethone,Relela,Moleketla,Motupa,Kobjana,Deerpark, Kowokwe,Mieliekloof,Ending Farm Ton Farm,Naartjie and Turn right to Phalaborwa road,turn left into Agatha street,proceed to Tzaneen Pick 'n Pay Taxi Rank

Alternative Route

Moruji,Mohlakong,Leretjeng,Bokhuta,Fobeng,Thapane,Ngwanetsi River,Deerpark Road,Modjadji headkraal,Sethone,Relela,Moleketla,Motupa,Marirone,Kobjana,Khetoni,Deerpark,Kowekwe,Mieliekloof,Edinton Farm,Nartjie,Phalaborwa Road,Danie Joubert Street,Agatha Street,Maanorvlei,Fairview Lodge and proceed to Tzaneen Pick 'n Pay Taxi Rank.

Return Journey via the the same route in reverse

Subject to the condition that Passengers be loaded and Offloaded along the Route on both forward and return Journey.

1) AOLPLPRE14088 1	3 2) KHAIZENI BARNARD BALOYI 5111015571086	3) PO BOX 88, M	OOKETSI, MOPANI, 0825
 4) not available 6) 	New OL	5) 1 x 22 (Seating) Gazette Number:) APRIL2017 (26 Apr 2017)

7.1.) Proposed List of Routes

7.1.1.) Charter service

7.1.1.1. Lemondokop (Greater Letaba Rural) (Origin), Lemondokop (Greater Letaba Rural) (Destination) -LEMOND5(1208JP1208JP00247556)CONVEYANCE OF CHARTER SERVICE

FROM STAND NO 220 LEMONDOKOP WITHIN GREATER LETABA MUNICIPALITY IN LIMPOPO PROVINCE TO ALL PLACES WITHIN THE REPUBLIC OF SOUTH AFRICA AND RETURN, SUBJECT TO THE CONDITION THAT THE CONVEYANCE OF SUCH A GROUP MAY ONLY BE UNTERTAKEN PROVIDED THE SAME PARTY UNDERTAKES THE FORWARD AND RETURN JOURNEY AS A UNIT WITH THE SOLE MUTUAL PURPOSE OF ATTENDING ONE OR MORE OF THE FOLLOWING: FUNERALS, WEDDINGS, CHURCH CONFERENCES, SPORTS ACTIVITIES, POLITICAL GATHERINGS, HAWKERS, EDUCATIONAL TOURS & PICNICS/ENTERTAINMENT.

 1) AOLI 3	PLPRE14088	2) LUCKY MAAKGALADI PH 7103025773081	IASHA		RIEKOP, SEKHUKHUNE, 1129 hegile United Taxi Association)
4) LMPI	PB17300	Amendment of Route		5) 1 x 15 (Seating)		
6)				Gazette Number:	APRIL2017 (26 Apr 2017)	
7.1.) Pr	oposed List c	f Routes				
7.1.1.)	Minibus taxi-	ype service				
7.1.1.1.		(Greater Tubatse Rural) (Origii)(82093C82093C00039929)FF				
7.1.1.2.		(Greater Tubatse Rural) (Origii (82093C82093C00039930)FF				
7.1.1.3.	0	(Greater Tubatse Rural) (Origii)93C82093C00039931)From E	<i>,,</i> 0	`	ural) (Destination) -	
7.1.1.4.	0	(Greater Tubatse Rural) (Origii)(82093C82093C00039932)Fr	<i>,,</i> 0	`	ural) (Destination) -	
7.1.1.5.	0	(Greater Tubatse Rural) (Origii)6(82093C82093C00039933)F	<i>,,</i> 0	`	ural) (Destination) -	
7.1.1.6.		(Greater Tubatse Rural) (Origii 9(82093C82093C00039934)F			ural) (Destination) -	
7.1.1.7.	MPBRC600 Burgersfort	To Mandagshoek and Back.Fr	rom Burgersfo om Burgersfor	rt to Botashoek and t to Diphale and Bac	ural) (Destination) - back.from Burgersfort to Riverc k.From Burgersfort to Mongatar ID back.From Burgersfort to Sha	ne and

Back.From Burgersfort to Batau Village AND BACK.

- 7.1.1.8. Burgersfort (Greater Tubatse Rural) (Origin), Burgersfort (Greater Tubatse Rural) (Destination) -MPBRC00042(82093C82093C00041880)FROM BURGERSFORT TO MAANDAGSHOEK VIA RIVERCROSS DRIEKOP, MOOIHOEK.
- 7.1.1.9. Burgersfort (Greater Tubatse Rural) (Origin), Burgersfort (Greater Tubatse Rural) (Destination) -MPBRC00043(82093C82093C00041881)From Burgersfort to Slakmanskloof.
- 7.1.1.1 Burgersfort (Greater Tubatse Rural) (Origin), Burgersfort (Greater Tubatse Rural) (Destination) -MPBRC00046(82093C82093C00041882)From Burgersfort to Batau Village.
- 7.1.1.1 Burgersfort (Greater Tubatse Rural) (Origin), Burgersfort (Greater Tubatse Rural) (Destination) MPBRC00048(82093C82093C00041883)From Burgersfort to Leporogong/Malepisi.
- 7.1.1.1 Burgersfort (Greater Tubatse Rural) (Origin), Lebowakgomo Metropolitan Complex Zone F (Destination) -BRCLP28063(52093C5100QE10201313)ROUTE 12

FORWARD JOURNEY

FROM BURGERSFORT TO LEBOWAKGOMO ZONE F,VIA ROAD NO.R37, MASHAMOTHANE,RIBA CROSS, DRIEKOP,SELALA,MANYAKA,MASHISHI,MOROKE,MOOILEK, PHASA,MPUSHENG,ATOK TAXI RANK,LEPOROGONG(LEEUKOP)TAXI RANK(OFF-LOADING AND LOADING) VIA PODUNGWANE ZCC AND PODUGWANE ST ENGENAS ZCC AS DROP-OFF/PICKUP POINTS AND PROCEED TO LEBOWAKGOMO ZONE F TAXI RANK USING ROAD R37, MOGODU, TURN LEFT METRO AND TURN RIGHT BRAMMLEY BRIDGE,ZONE A, LEBOWAKGOMO HOSPITAL,COMMERCIAL SCHOOL PROCEED TO LEBOWAKGOMO METROPOLITAN COMPLEX ZONE F TAXI RANK.

RETURN JOURNEY VIA THE SAME ROUTE IN REVERSE.

SUBJECT TO THE CONDITION THAT PASSENGERS BE LOADED FROM PODUNGWANE ZCC AND PODUNGWANE ST ENGENAS ZCC ON THE FORWARD AND RTURN JOURNEY.

ALTERNATIVE 1

FROM ATOK MINE,MALOMANE,MARUPING, MOGABANENG, SELEPE,SEELANE, MONGATANE, MODIMELLE, DIPHALE, MAROGA,MAGABANENG,MAANDAGSHOEK,MOOIHOEK,TURN RIGHT AT ROAD NO R37 TO BURGERSFORT TAXI RANK LOADING AND OFF-LOADING.

RETURN JOURNEY VIA THE SAME ROUTE IN REVERSE.

ALTERNATIVE 2

FROM MALOKELA, SHAKUNG, PODILE, MOTOLOLO, TURN RIGHT AT ROAD R37 TO BURGERSFORT TAXI RANK OFF-LOADING AND LOADING.

RETURN JOURNEY VIA THE SAME ROUTE IN REVERSE.

- 7.2.) Current List of Routes
- 7.2.1.) Minibus taxi-type service
- 7.2.1.1. Burgersfort (Greater Tubatse Rural) (Origin), Burgersfort (Greater Tubatse Rural) (Destination) mpbrc00120(82093C82093C00039929)FROM BURGERSFORT TO MALOKELA.
- 7.2.1.2. Burgersfort (Greater Tubatse Rural) (Origin), Burgersfort (Greater Tubatse Rural) (Destination) mpbrc00121(82093C82093C00039930)FROM BURGERSFORT TO MALOKELA.
- 7.2.1.3. Burgersfort (Greater Tubatse Rural) (Origin), Burgersfort (Greater Tubatse Rural) (Destination) -MPBRC(82093C82093C00039931)From Burgersfort to Podile.
- 7.2.1.4. Burgersfort (Greater Tubatse Rural) (Origin), Burgersfort (Greater Tubatse Rural) (Destination) mpbrc00600(82093C82093C00039932)From Burgersfort to Mongatane.
- 7.2.1.5. Burgersfort (Greater Tubatse Rural) (Origin), Burgersfort (Greater Tubatse Rural) (Destination) mpbrc006006(82093C82093C00039933)From Burgersfort to Rivercross.
- 7.2.1.6. Burgersfort (Greater Tubatse Rural) (Origin), Burgersfort (Greater Tubatse Rural) (Destination) mpbrc006009(82093C82093C00039934)From Burgersfort to Rivercross.

- 7.2.1.7. Burgersfort (Greater Tubatse Rural) (Origin), Burgersfort (Greater Tubatse Rural) (Destination) -MPBRC6005(82093C82093C00039935)From Burgersfort to Botashoek and back.from Burgersfort to Rivercross.From Burgersfort To Mandagshoek and Back.From Burgersfort to Diphale and Back.From Burgersfort to Mongatane and Back.From Burgersfort to Podile AND Back.From Burgersfort to Malokela AND back.From Burgersfort to Shakung AND Back.From Burgersfort to Batau Village AND BACK.
- 7.2.1.8. Burgersfort (Greater Tubatse Rural) (Origin), Burgersfort (Greater Tubatse Rural) (Destination) -MPBRC00042(82093C82093C00041880)FROM BURGERSFORT TO MAANDAGSHOEK VIA RIVERCROSS DRIEKOP, MOOIHOEK.
- 7.2.1.9. Burgersfort (Greater Tubatse Rural) (Origin), Burgersfort (Greater Tubatse Rural) (Destination) MPBRC00043(82093C82093C00041881)From Burgersfort to Slakmanskloof.
- 7.2.1.1 Burgersfort (Greater Tubatse Rural) (Origin), Burgersfort (Greater Tubatse Rural) (Destination) -MPBRC00046(82093C82093C00041882)From Burgersfort to Batau Village.
- 7.2.1.1 Burgersfort (Greater Tubatse Rural) (Origin), Burgersfort (Greater Tubatse Rural) (Destination) -MPBRC00048(82093C82093C00041883)From Burgersfort to Leporogong/Malepisi.

1) AOLPLPRE14088 2) RHULANI SHINGANGE 89062260410853) PO BOX 1843, GIYANI, MOPANI, 0826

4) not available	New OL	5) 1 x 15 (Seating)	
6)		Gazette Number:	APRIL2017 (26 Apr 2017)

7.1.) Proposed List of Routes

7.1.1.) Scholar Transport

8

7.1.1.1. Giyani (Greater Giyani Rural) (Origin), Giyani (Greater Giyani Rural) (Destination) -GIYSECT(1208KJ1208KJ00247569)CONVEYANCE OF SCHOLARS

FROM STAND NO 309 SECTION E GIYANI TO RISINGA HIGH SHOOL, NDZALAMA PRIMARY SCHOOL, MUHLURI COMBINED SCHOOL AND BRIGHT STAR CHRISTIAN LEARNING CENTRE AND RETURN BACK

TIME TABLE

FORWARD JOURNEY

RISINGA HIGH SCHOOL 06H00 AM NDZALAMA PRIMARY SCHOOL 06H40 AM MUHLURI COMBINED SCHOOL 06H45 AM BRIGHT STAR CHRISTIAN LEARNING CENTRE 07h20 AM

RETURN JOURNEY

NDZALAMA PRIMARY SCHOOL 13H30 PM BRIGHT STAR CHRISTIAN LEARNING CENTRE 14H30 PM MUHLURI COMBINED SCHOOL 16H00 PM RISINGA HIGH SCHOOL 18H00 PM

- 7.1.2.) Charter service
- 7.1.2.1. Giyani (Greater Giyani Rural) (Origin), Giyani (Greater Giyani Rural) (Destination) -SECTIONG(1208KJ1208KJ00247565) CONVEYANCE OF CHARTER SERVICE

FROM STAND NO 309 SECTION E GIYANI WITHIN GREATER GIYANI MUNICIPALITY IN LIMPOPO PROVINCE TO ALL PLACES WITHIN THE REPUBLIC OF SOUTH AFRICA AND RETURN, SUBJECT TO THE CONDITION THAT THE CONVEYANCE OF SUCH A GROUP MAY ONLY BE UNTERTAKEN PROVIDED THE SAME PARTY UNDERTAKES THE FORWARD AND RETURN JOURNEY AS A UNIT WITH THE SOLE MUTUAL PURPOSE OF ATTENDING ONE OR MORE OF THE FOLLOWING: FUNERALS, WEDDINGS, CHURCH CONFERENCES, SPORTS ACTIVITIES, POLITICAL GATHERINGS, HAWKERS, EDUCATIONAL TOURS & PICNICS/ENTERTAINMENT.

1) AOLPLPRE14090 2) MIDNIGHT STAR TRADING 92 7 200400864123 3) PO BOX 89, DWARSRIVER, CAPRICORN, 0812

4) not available New OL

5) 1 x 65 (Seating) + 20 (Standing) Gazette Number: APRIL2017 (26 Apr 2017)

7.1.) Proposed List of Routes

6)

7.1.1.) Scholar Transport

7.1.1.1. Zebediela (Lepelle-Nkumpi Rural) (Origin), Zebediela (Lepelle-Nkumpi Rural) (Destination) -MIDEDDP0719(12089Y12089Y00247564)CONVEYANCE OF SCHOLARS FROM CAPRICORN DISTRICT TO MABOLEPU SECONDARY SCHOOL AND SEKUTUPU PRIMARY SCHOOL RETURN.

TERRIFS AS PER CONTRACT WITH THE DEPT OF EDUCATION TIME TABLE AS PER CONTRACT WITH THE DEPT OF EDUCATION

1) AOLPLPRE14092 2) RJ RAMOTHWALA 69042852970883) PO BOX 1486, TZANEEN, MOPANI, 085024) not availableNew OL6)5) 1 x 15 (Seating)Gazette Number:APRIL2017 (26 Apr 2017)

7.1.) Proposed List of Routes

7.1.1.) Charter service

7.1.1.1. Ga-Mawa Block 12 (Greater Tzaneen Rural) (Origin), Ga-Mawa Block 12 (Greater Tzaneen Rural) (Destination) -GAMAW12(1208VZ1028VZ00247578)

CONVEYANCE OF CHARTER SERVICE

FROM STAND NO 433 MAWA BLOCK 12 WITHIN GREATER TZANEEN MUNICIPALITY IN LIMPOPO PROVINCE TO ALL PLACES WITHIN THE REPUBLIC OF SOUTH AFRICA AND RETURN, SUBJECT TO THE CONDITION THAT THE CONVEYANCE OF SUCH A GROUP MAY ONLY BE UNTERTAKEN PROVIDED THE SAME PARTY UNDERTAKES THE FORWARD AND RETURN JOURNEY AS A UNIT WITH THE SOLE MUTUAL PURPOSE OF ATTENDING ONE OR MORE OF THE FOLLOWING: FUNERALS, WEDDINGS, CHURCH CONFERENCES, SPORTS ACTIVITIES, POLITICAL GATHERINGS, HAWKERS, EDUCATIONAL TOURS & PICNICS/ENTERTAINMENT.

1) AOLPLPRE14092 2) MASILO CHARLES SEKOBO	3) PO BOX 55, MOOKETSI, CAPRICORN, 0825
3 4902105548088	Sekgosese Taxi Association
4) LLPLOLB32632 Transfer of OL	5) 1 x 14 (Seating)
6)	Gazette Number: APRIL2017 (26 Apr 2017)

7.1.) Proposed List of Routes

7.1.1.) Minibus taxi-type service

7.1.1.1. Soekmekaar (Polokwane Rural) (Origin), ModjadjisklooF (Destination) - BRCLP1306(520AK15100O910047733)ROUTE 1.

FROM SOEKMEKAAR TAXI RANK DISTRICT CAPRICORN TO MODJADJISKLOOF TAXI RANK DISTRICT MOPANI VIA R36, SOEKMEKAAR PROVINCIAL TRAFFIC STATION, GOUD PLAAS, MOOKETSI, BRAND BONTJIES, BOTHA STREET, AND LEFT INTO MODJADJISKLOOF TAXI RANK.

RETURN JOURNEY: VIA THE SAME ROUTE IN REVERSE.

SUBJECT TO THE CONDITION THAT PASSENGERS MAY BE LOADED AND OFFLOADED ALONG THE ROUTE.

7.1.1.2. Mamaila (Polokwane Rural) (Origin), Soekmekaar (Polokwane Rural) (Destination) -BRCLP1307(520AK1520AK200047734)ROUTE 2.

FROM MAMAILA WHOLESALERS TAXI RANK DISTRICT CAPRICORN TO SOEKMEKAAR TAXI RANK DISTRICT CAPRICORN VIA CHABELANG VILLAGE, ITIRELENG VILLAGE, THAKGALANE VILLAGE, MAGISTRATE OFFICE, VIA SEKGOSESE, AND IN TO SOEKMEKAAR TAXI RANK .

RETURN JOURNEY: VIA THE SAME ROUTE IN REVERSE.

SUBJEC TO THE CONDITION THAT PASSENGERS MAY BE LOADED AND OFFLOADED ALONG THE ROUTE.

7.1.1.3. Mamaila (Polokwane Rural) (Origin), Indian centre Polokwane (Pietersburg) (Destination) -BRCLP1308(520AK1520AJY00047735)ROUTE THREE

FORWARD ROUTE

FROM MAMAILA WHOLESALERS TAXI RANK DISTRICT MOPANI TO POLOKWANE ORIENTAL PLAZA TAXI RANK DISTRICT CAPRICORN VIA CHABELANG VILLAGE, ITIRELENG VILLAGE, THAKGALANE VILLAGE, MAGISTRATE OFFICE, VIA SEKGOSESE, AND IN TO SOEKMEKAAR TAXI RANK, INTO R36, NTHABISENG, TURN LEFT TO MOKGANYA, MOKOMENE, RAMATJOWE, BOTLOKWA HEALTH CENTRE, TURN LEFT INTO N1 INTO LANDROS MARE, TURN RIGHT INTO EXCELSIOR, TURN RIGHT INTO ORIENTAL PLAZA. NO LOADING BETWEEN MACHAKA AND MOKOMENE VILLAGES

RETURN ROUTE

FROM ORIENTAL PLAZA TAXI RANK IN POLOKWANE TO MAMAILA WHOLESALERS TAXI RANK. TURN LEFT INTO EXCELSIOR STREET, TURN LEFT INTO MARKET, TURN RIGHT INTO N1, TURN RIGHT INTO MATO TO BOTLOKWA HEALTH CENTRE, THROUGH RAMATJOWE, MOKOMENE, MOKGANYA, TURN RIGHT TO NTHABISENG, TURN LEFT INTO R36, TURN RIGHT INTO SOEKMEKAAR TAXI RANK, SEKGOSESE, MAGISTRATE OFFICE, THAKGALANE VILLAGE, CHABELANG VILLAGE AND MAMAILA WHOLESALERS TAXI RANK. NO LOADING BETWEEN MACHAKA AND MOKOMENE VILLAGES

7.1.1.4. Soekmekaar (Polokwane Rural) (Origin), Louis Trichardt (Destination) - BRCLP1309(520AK15100C310047736)ROUTE 4.

FROM SOEKMEKAAR TAXI RANK DISTRICT CAPRICORN TO MAKHADO ELTIVILLAS SHOPPING COMPLEX TAXI RANK DISTRICT VHEMBE VIA ROAD R36, N1 NORTH, BANDELIERKOP, LALAPANZI HOTEL, ADAMS APPLE HOTEL, MAKHADO TOWN, RISSK STREET, ELTIVILLAS SHOPPING COMPLEX TAXI RANK.

RETURN JOURNEY: VIA THE FORWARD JOURNEY IN REVERSE.

SUBJECT TO THE CONDITION THAT PASSENGERS MAY BE LOADED AND OFFLOADED ALONG THE ROUTE.

7.1.1.5. Mamaila (Polokwane Rural) (Origin), Louis Trichardt (Louis Trichardt) (Destination) -BRCLP1310(520AK252081O10047737)ROUTE 5.

FROM MAMAILA VILLAGE DISTRICT CAPRICORN TO MAKHADO TOWN ELTIVILLAS SHOPPING COMPLEX TAXI RANK DISTRICT VHEMBE VIA SERENI VILLAGE, MASHAMBA VILLAGE, ELIM HOSPITAL, N1 SOUTH INTO MAKHADO TOWN, RISSIK STREET, ELTIVILLAS SHOPPING COMPLEX TAXI RANK.

RETURN JOURNEY: VIA THE FORWARD ROUTE IN REVERSE.

SUBJECT TO THE CONDITION THAT PASSENGERS MAY BE LOADED AND OFFLOADED ALONG THE ROUTE.

7.1.1.6. Mamaila (Polokwane Rural) (Origin), ModjadjisklooF (Destination) - BRCLP1311(520AK25100O910047738)ROUTE 6.

FROM MAMAILA VILLAGE DISTRICT CAPRICORN TO MODJADJISKLOOF TAXI RANK DISTRICT MOPANI VIA SENWAMOKGOPE VILLAGE, LEMONDOKOP VILLAGE, BONGANI, R81, MOOKETSI, R36, BRANDBONTJIES, MODJADJISKLOOF BOTHA STREET, MODJADJISKLOOF TAXI RANK.

RETURN JOURNEY: VIA THE FORWARD ROUTE IN REVERSE.

7.1.1.7. Mamaila (Greater Letaba Rural) (Origin), BOSMAN STREET/ DAIRY MALL TAXI RANK (Destination) -BRCLP09801(520BBI1001XR10224739)ROUTE 7

FORWARD JOURNEY

LOADING FROM MAMAILA TAXI RANK, WHOLESALE IN MOPANI DISTRICT PROCEED TO D11 ROAD, JOIN R81 TURN

RIGHT, PASS MOOKETSI GARAGE TURN RIGHT INTO R81 PROCEED STRAIGHT FROM R81 INTO THABO MBEKI STREET

IN POLOKWANE, (SUBJECT TO THE CONDITION THAT NO PASSENGERS BE LOADED AND OFF-LOADED AT MOOKETSE GARAGE, SEKGOPO, DIKGALE, MAKOTOPONG, KOTISHING AND POLOKWANE, PROCEED STRAIGHT INTO R101 ROAD PASS MOKOPANE, MOOKGOPONG, BELA-BELA, OFF-LOADING AT HAMMANSKRAAL TAXI RANK PROCEED STRAIGHT TO PRETORIA VIA STORM VOEL ROAD, TURN LEFT INTOC.R SWART HIGHWAY, TURN RIGHT INTO SOUTPANSBERG ROAD INTOBLOED STREET, TURN LEFT INTO ANDRIES STREET AND TURN RIGHT INTO SCHEIDING STREET, OFFLOADING IN BOSMAN TAXI RANK PROCEED IN JEFF MASEMOLA STREET TURN RIGHT INTO ANDRIES STREET, JOIN R21, OFFLOADING IN OAKMOR STATION, OFFLOADING IN MIDRAND, BEN SCHOEMAN HIGHWAY, TURN LEFT INTO JOE SLOVO, OFFLOADING IN NOORD STREET, TURN RIGHT INTO JEPPE STREET TAXI RANK, NO LOADING IN OAKMOR, MIDRAND, JOHANESBURG AND TURN BACK INTO BEN SCHOEMAN HIGHWAY INTO PRETORIA BOSMAN TAXI RANK. LOADING IN BOSMAN TAXI RANK.

ALTERNATIVE.

LOADING FROM MAMAILA TAXI RANK, WHOLESALE IN MOPANI DISTRICT PROCEED TO D11 ROAD, JOIN R81 TURN

RIGHT, PASS MOOKETSI GARAGE TURN RIGHT INTO R81 PROCEED STRAIGHT FROM R81 INTO THABO MBEKI STREET

IN POLOKWANE, (SUBJECT TO THE CONDITION THAT NO

PASSENGERS BE LOADED AND OFF-LOADED AT MOOKETSE

GARAGE, SEKGOPO, DIKGALE, MAKOTOPONG, KOTISHING AND

POLOKWANE, PROCEED STRAIGHT INTO N1(TOLL ROAD)

OFF-RAMP AT HAMMANSKRAAL AND PROCEED TO HAMMANSKRAAL TAXI RANK PROCEED STRAIGHT TO PRETORIA VIA STORM VOEL ROAD, TURN LEFT INTOC.R SWART HIGHWAY,TURN RIGHT INTO SOUTPANSBERG ROAD

INTOBLOED STREET, TURN LEFT INTO ANDRIES STREET AND TURN RIGHT INTO SCHEIDING STREET, OFFLOADING

IN BOSMA TAXI RANK PROCEED IN JEFF MASEMOLA STREET TURN RIGHT INTO ANDRIES STREET, JOIN R21,OFFLOADING IN OAKMOR STATION,OFFLOADING IN MIDRAND,BEN SCHOEMAN HIGHWAY,TURN LEFT INTO JOE SLOVO,OFFLOADING IN NOORD STREET,TURN RIGHT INTO JEPPE STREET TAXI RANK,NO LOADING IN OAKMOR, MIDRAND,JOHANESBURG AND TURN BACK INTO BEN

SCHOEMAN HIGHWAY INTO PRETORIA BOSMAN TAXI RANK. LOADING IN BOSMAN TAXI RANK.

RETURN JOURNEY VIA THE SAME ROUTE IN REVERSE.

1) AOLPLPRE14093 1	2) RJ RAMOTHWALA 6904285297088	3) PO BOX 1486,	TZANEEN, MOPANI, 0850
4 6	 i) not available ii) 	New OL	5) 1 x 15 (Seating) Gazette Number:	APRIL2017 (26 Apr 2017)
7	7.1.) Proposed List o	f Routes		

7.1.1.) Charter service

7.1.1.1. Ga-Mawa Block 12 (Greater Tzaneen Rural) (Origin), Ga-Mawa Block 12 (Greater Tzaneen Rural) (Destination) -MAWA1212(1208VZ1208VZ00247597)CONVEYANCE OF CHARTER SERVICE

FROM STAND NO 433 MAWA WITHIN GREATER TZANEEN MUNICIPALITY IN LIMPOPO PROVINCE TO ALL PLACES WITHIN THE REPUBLIC OF SOUTH AFRICA AND RETURN, SUBJECT TO THE CONDITION THAT THE CONVEYANCE OF SUCH A GROUP MAY ONLY BE UNTERTAKEN PROVIDED THE SAME PARTY UNDERTAKES THE FORWARD AND RETURN JOURNEY AS A UNIT WITH THE SOLE MUTUAL PURPOSE OF ATTENDING ONE OR MORE OF THE FOLLOWING: FUNERALS, WEDDINGS, CHURCH CONFERENCES, SPORTS ACTIVITIES, POLITICAL GATHERINGS, HAWKERS, EDUCATIONAL TOURS & PICNICS/ENTERTAINMENT.

1) AOLPLPRE140 1	94 2) BD MASHABELA 6011010620087	3) PO BOX 4732,	BENONI, BENONI, 1500
4) not available	New OL	5) 1 x 22 (Seating))
6)		Gazette Number:	APRIL2017 (26 Apr 2017)
7.1.) Proposed Lis	t of Routes		
7.1.1.) Organised	group		
	epelle-Nkumpi Rural) (Origin), Mafefe (Lepell		stination) -
	12093812093800247615)ORGANISED PAR O 121 MALAKABANENG MAFEFE, LEPELL		PALITY – RSA – STAND NO 121
	BANENG MAFEFE, LEPELLE-NKUMPI MUI		
	ice of organized group from Stand no 121 Ma		
	blic of South Africa and return to the place wh		cked up in the first instance. Subject to the conveyed provided the same party undertakes
	and return journeys as a unit in the sole muti		
	and retain journeys as a unit in the sole mat		ing one of more of the following.
B. A fur	0		

C. A religious gathering

- D. A sport meeting
- E. A school or educational trip
- F. Training
- G. Promotions
- H. A picnic or any kind of organized trip and entertainment or recreation and etc.
- Tariff: as per agreement

1) AOLPLPRE14094	/	/	RESENT, SILVER CHARM,
7	(PTY) Ltd 2017/002337/07	LEPHALALE, 0	557
not available	New OL	5) 1 x 16 (Seating)
6)		Gazette Number:	APRIL2017 (26 Apr 2017)

7.1.) Proposed List of Routes

7.1.1.) Scholar Transport

7.1.1.1. Lephalale (Origin), Lephalale (Destination) - WD26729029288(1100OH1100OH00247619)ROUTE 01

THE CONVEYANCE OF LEARNERS FROM 25 AREND STREET TO WATERBERG ACADEMY.

VIA: TURN RIGHT ONTO NELSON MANDELA DRIVE GOING WEST, TURN RIGHT TOWARDS RATEL AVENUE, BACK ON NELSON MANDELA DRIVE, RIGHT ONTO ZEBRA STREE TOWARDS WATERBER FLATS, LEFT ONTO PALALA, TURN LEFT ONTO WALTER SISULU LANE. PROCEED TO KREMETART STREET, KOORSBOOM CRESENT, PETER MOKABA, TURN LEFT AND JOIN CLUBHOUSE, FONTEIN CRESENT, JOIN R510, , R33, AND THEN PROCEED TO WATERBERG ACADEMY.SUCH PASSENGERS WILL BE CONVEYED SOLELY WITH THE PURPOSE OF GOING TO AND FROM WORK SCHOOL.

THE RETURN JOURNEY VIA THE SAME ROUTE IN REVERSE.

TIME TABLE

MORNING TRIP: 05H00-07H00(MONDAY TO FRIDAY)

ATERNOON TRIP: 16H00-18H15 (MONDAY TO THURSDAY) 1400-16:H15 (FRIDAYS)

FURTHER CONDITIONS TRIP NOT TO START OR END AT A TAXI RANK

ROUTE 02

THE CONVEYANCE OF ORGANIZED FROM 25GROUP AREND STREET, IN LEPHALALE, LEPHALALE MUNICIPALITY TO PLACES WITHIN THE REPUBLIC OF SOUTH AFRICA AND RETURN TO THE PLACE WHERE THE PARTY WAS PICKED UP IN THE FIRST INSTANCE.

SUBJECT TO THE CONDITION THAT THE CONVEYANCE OF SUCH A GROUP OF PASSENGERS SHALL ONLY BE CONVEYED PROVIDED THE SAME PARTY UNDERTAKES A FORWARD AND RETURN JOURNEYS AS A UNIT IN THE SOLE MUTUAL PURPOSE OF ATTENDING ONE OR MORE OF THE FOLLOWING:

A. A WEDDING

6)

- B. A FUNERAL
- C. A RELIGIOUS GATHERING
- D. A SPORT MEETING
- E. A SCHOOL OR EDUCATIONAL TRIP
- F. A PICNIC OR ANY SIMILAR KIND OF ORGANIZED ENTERTAINMENT OR RECREATION

TIME TABLE: AS AND WHEN REQUIRED

TARIFF: AS PER AGREEMENT

 AOLPLPRE14094 	2) PETRUS MAFIRI MOSOMA
8	7712185271080
4) LLPLOLB52037	Transfer of OL

3) P O BOX 1559, LEBOWAKGOMO, LEBOWAKGOMO,

0745 Pietersburg/Burgersfort Taxi Association 5) 1 x 15 (Seating)

Gazette Number: APRII 2017 (26 Apr 2017)

7.1.) Proposed List of Routes

ς,

7.1.1.) Minibus taxi-type service

7.1.1.1. Polokwane Rural (Origin), Burgersfort (Greater Tubatse Rural) (Destination) brclp791(5100HA82093C10048094)ROUTE 1.

FORWARD JOURNEY

FROM POLOKWANE PICK 'N PAY TAXI RANK, POLOKWANE DISTRICT CAPRICORN TO BURGERSFORT TOWN TAXI RANK, BURGERSFORT DISTRICT SEKHUKHUNE VIA PRESIDENT KRUGERV STREET, BODENSTEIN STREET, KERK STREET, R37, MOOILYK VILLAGE, GA PHASHA VILLAGE, SEOKODIBENG VILLAGE. MAGOBADING VILLAGE, MOROKE VILLAGE, MANTSOKURWANENG CROSS, GA KGWETHE VILLAGE, GA MASHISHI, GA MANYAKA, SELALA, MATHIPA AND DILOKONG, RIBA CROSS A & B, MADISENG VILLAGE, MASHAMOTHANE VILLAGE, BOTHA 'S HOEK VILLAGE, STEELPOORT CROSS AND BUREGERSFORT TAXI RANK, BURGERSFORT, OHRIGSTAD ROAD, SPAR COMPLEX, R37, MARONE BUS & TAXI RANK AND BACK TO BURGERSFORT TAXI RANK.

SUBJECT TO THE CONDITIONS AND RESTRICTIONS THAT PASSENGERS BE OFFLOADED ONLY AT MOOILYK, GA PHASHA, SEOKODIBENG, MAGOBADING COROSS, MOROKE, MANTSOKURWANENG, GA KGWETHE, GA MASHISHI, GA MANYAKA, SELALA, MATHIPA, DILOKONG, RIBA CROSS A & B, MADISENG, MASHAMOTHANE, BOTHA'S HOEK. STEELPOORT.

RETURN JOURNEY: VIA THE FORWARD JOURNEY IN REVERSE.

SUBJECT TO THE RESTRICTION THAT PASSENGERS BE LOADED AT STEELPOORT CROSS, BOTHA'S HOEK CROSS, MASHAMOTHANE VILLAGE, MADISENG, RIBA CROSS A & B, DRIEKOP, DILOKONG MINE, MATHIPA, SELALA, MANYAKA, GA MASHISHI, GA KGWETHE, MANTSOKURWANENG, MOROKE, MAGOBADING, SEOKODIBENG, GA PHASHA AND MOOILYK VILLAGES.

AND OFFLOADING AT SHUSHUMELA, MBOBANE STATION, MASHITE CROSS, HWELESHANENG, SEROBANENG, PODUNGWANE A & B, METRO CROSS, MANG LE MANG, STAANPLAAS, CHUENESPOORT, THOGWANENG, FYNBOS, SMELTERS, VAN RHYN BRICKS, SOUTH GATE COUNTRY LODGE, PENINA PARK, KERK STREET, PAUL KRUGER STREET, EXCELSOR STREET, PAUL KRUGER STREET AND PICK ' PAY TAXI RANK, POLOKWANE CITY

1) AOLPLPRE140 0	7801016837084	3) P O BOX 5646, GA-MOKGWATHI, MOPANI, 0861
4) not available	New OL	5) 1 x 15 (Seating)
6)		Gazette Number: APRIL2017 (26 Apr 2017)
7.1.) Proposed Lis	t of Routes	
7.1.1.) Charter se	rvice	
	wathi (Greater Tzaneen Rural) (Origin), Ga- WA1(1208WY1208WY00247628)CONVE	Mokgwathi (Greater Tzaneen Rural) (Destination) - /ANCE OF CHARTER SERVICE
FROM ST	AND NO 394 GA MOKGWATHI WITHIN G	REATER TZANEEN MUNICIPALITY IN LIMPOPO PROVINCE TO
ALL PLAC	CES WITHIN THE REPUBLIC OF SOUTH /	AFRICA AND RETURN, SUBJECT TO THE CONDITION THAT TH
CONVEY	ANCE OF SUCH A GROUP MAY ONLY B	E UNTERTAKEN PROVIDED THE SAME PARTY UNDERTAKES
THE FOR	WARD AND RETURN JOURNEY AS A UN	NIT WITH THE SOLE MUTUAL PURPOSE OF ATTENDING ONE
OR MORI	E OF THE FOLLOWING: FUNERALS, WEI	DDINGS, CHURCH CONFERENCES, SPORTS ACTIVITIES,

POLITICAL GATHERINGS, HAWKERS, EDUCATIONAL TOURS & PICNICS/ENTERTAINMENT.

1) AOLPLPRE14095 2)	MOHALE PHILLIP RAMAWELA
4	7801016837084

4) not available New OL

6)

7.1.) Proposed List of Routes

7.1.1.) Charter service

7.1.1.1. Ga-Mokgwathi (Greater Tzaneen Rural) (Origin), Ga-Mokgwathi (Greater Tzaneen Rural) (Destination) -MOKGWA123(1208WY1208WY00247642)

33

3) P O BOX 5646, GA-MOKGWATHI, MOPANI, 0861

Gazette Number: APRIL2017 (26 Apr 2017)

THE

5) 1 x 22 (Seating)

CONVEYANCE OF CHARTER SERVICE

FROM STAND NO 394 GA MOKGWATHI WITHIN GREATER TZANEEN MUNICIPALITY IN LIMPOPO PROVINCE TO ALL PLACES WITHIN THE REPUBLIC OF SOUTH AFRICA AND RETURN, SUBJECT TO THE CONDITION THAT THE CONVEYANCE OF SUCH A GROUP MAY ONLY BE UNTERTAKEN PROVIDED THE SAME PARTY UNDERTAKES THE FORWARD AND RETURN JOURNEY AS A UNIT WITH THE SOLE MUTUAL PURPOSE OF ATTENDING ONE OR MORE OF THE FOLLOWING: FUNERALS, WEDDINGS, CHURCH CONFERENCES, SPORTS ACTIVITIES, POLITICAL GATHERINGS, HAWKERS, EDUCATIONAL TOURS & PICNICS/ENTERTAINMENT.

AOLPLPRE14096 2) PROMISE OUMA NGOBENI
 1 8207020530088
 4) LLPLOLB20271 Transfer of OL

4) LLPLOLB202716)

 STAND NO 504, NWAMITWA, NWAMITWA, 0871 NWAMITWA TAXI ASSCOCIATION
 1 x 13 (Seating)
 Gazette Number: APRIL2017 (26 Apr 2017)

7.1.) Proposed List of Routes

7.1.1.) Minibus taxi-type service

7.1.1.1. nwamitwa (Greater Giyani Rural) (Origin), Randburg (Sandton / Rosebank) (Destination) -BRCLP090030(520AM61205HG10048934)ROUTE THIRTEEN

FORWARD JOURNEY

FROM NWAMITWA TAXI RANK MOPANI DISTRICT IN THE LIMPOPO PROVINCE TO RANDBURG TAXI RANK IN THE GAUTENG PROVINCE VIA THE FOLLOWING ROUTE: TARENTAALRAAND, GRAMME FARM, GEORGE`S VALLEY, HANNESBURG, BOYNE, POLOKWANE,, N1, NYL PLAZA TOLL GATE, KRANSKOP TOLL GATE, PRETORIA, JOHANNESBURG PARK STATION AND TO RAND BURG TAXI RANK.

RETURN JOURNEY VIA THE SAME ROUTE IN REVERSE.

SUBJECT TO THE CONDITIONS THAT PASSENGERS MAY BE LOADED AND OFFLOADED FROM THE "A" POINT AND "B" POINT.

7.1.1.2. Nwamitwa (Greater Tzaneen Rural) (Origin), Nkowankowa (Greater Tzaneen Rural) (Destination) -BRCLP3(5209WI5208PU00040311)ROUTE THREE

FORWARD JOURNEY

FROM NWAMITWA TAXI RANK MOPANI DISTRICT TO NKOWANKOWA TAXI RANK MOPANI DISTRICT VIA: TAGANA ROAD, TARENTAALRANK, LETABA ESTATE, LETABA HOSPITAL, MADALA STATION, BINZULANI, NKOWANKOWA TAXI RANK.

RETURN JOURNEY VIA THE SAME ROUTE IN REVERSE.

SUBJECT TO THE CONDITIONS THAT PASSENGERS MAY BE LOADED AND OFFLOADED ALONG THE ENTIRE ROUTE

1) AOLPLPRE14097 2) 5	L.G Senamela 5202195759086	3) P.O Box 1167, Marble H Hall Taxi Association	Hall, Marble Hall, 0450 Marble
4) LMPPB112803 Tra 6)	ansfer of OL	5) 1 x 15 (Seating) Gazette Number: APRIL	2017 (26 Apr 2017)

7.1.) Proposed List of Routes

7.1.1.) Minibus taxi-type service

- 7.1.1.1. Marble Hall (Marblehall) (Origin), Denneboom (Pretoria) (Destination) MPBRC000128(8201N61209ZO10041950)From Marble Hall to Denneboom.
- 7.1.1.2. Marble Hall (Marblehall) (Origin), Marble Hall (Marblehall) (Destination) MPBRC000129(8201N68201N600041951)From Marble Hall to Morarela.
- 7.1.1.3. Marble Hall (Marblehall) (Origin), Tembisa (Midrand/Rabie Ridge/Ivory Park) (Destination) -MPBRC001042(8201N61205LZ10051211)From Marble Hall to Tembisa and Back
- 7.1.1.4. Marble Hall (Marblehall) (Origin), Benoni (Benoni) (Destination) MPBRC001043(8201N61205LC10051213)From Marble Hall to Benoni and Back

- 7.1.1.5. Marble Hall (Marblehall) (Origin), Denneboom (Pretoria) (Destination) MPBRC001044(8201N61209ZO10051215)From Marble Hall to Denneboom and Back
- 7.1.1.6. Marble Hall (Marblehall) (Origin), Elandskraal (Greater Marble Hall Rural) (Destination) -MPBRC001045(8201N682097F00051216)From Marble Hall to Elandskraal and Back
- 7.1.1.7. Marble Hall (Marblehall) (Origin), Hammanskraal (Hammanskraal) (Destination) -MPBRC001046(8201N61204R310051217)From Marble Hall to Hammanskraal and Back
- 7.1.1.8. Marble Hall (Marblehall) (Origin), Johannesburg South (Destination) MPBRC001047(8201N611008Z10051218)From Marble Hall to Johannesburg and Back
- 7.1.1.9. Marble Hall (Marblehall) (Origin), Matshiding (Dr J S Moroka Rural) (Destination) -MPBRC001048(8201N68200UO10051219)From Marble Hall to Machiding and Back
- 7.1.1.1 Marble Hall (Marblehall) (Origin), Middelburg MP (Destination) MPBRC001049(8201N68100DN10051220)From Marble Hall to Middelburg and Back
- 7.1.1.1 Marble Hall (Marblehall) (Origin), Witbank (Destination) MPBRC001050(8201N68100MX10051221)From Marble Hall to Witbank and Back
- 7.1.1.1 Marble Hall (Marblehall) (Origin), Groblersdal (Destination) MPBRC001051(8201N681006V10051222)From Marble Hall to Groblersdal and Back
- 7.1.1.1 Marble Hall (Marblehall) (Origin), Marabastad (Northern Pretoria) (Destination) -MPBRC001052(8201N61209ZP10051223)From Marble Hall to Marabastad and Back
- 7.1.1.1 Marble Hall (Marblehall) (Origin), Potgietersrus (Destination) MPBRC001053(8201N65100HL10051224)From Marble Hall to Potgietersrus and Back
- 7.1.1.1 Marble Hall (Marblehall) (Origin), Weltevreden (Greater Marble Hall Rural) (Destination) -MPBRC001054(8201N68209W000051225)From Marble Hall to Mbuzini and Back
- 7.1.1.1 Marble Hall (Marblehall) (Origin), Moletlane Village (Lepelle-Nkumpi Rural) (Destination) -MPBRC001055(8201N6520AKX10051226)From Marble Hall to Moletlane and Back

1) AOLPLPRE14097 2) NT	HAMBELENI SALPHINAH	MADIMAL30 Box 16, Sibasa	Vhembe, 0970 VUWANI TAXI
6 69	04031134080	ASSOCIATION	
4) LLPLOLB56355 Trans	fer of OL	5) 1 x 15 (Seating)
6)		Gazette Number:	APRIL2017 (26 Apr 2017)
,			(1)

7.1.) Proposed List of Routes

7.1.1.) Minibus taxi-type service

7.1.1.1. Malonga (Louis Trichardt Rural) (Origin), sibasa (Thohayandou) (Destination) -BRCLP1106(5208XR5209VL10046554)ROUTE 5 FROM MALONGA TO SIBASA

> VIA THE FOLLOWING ROUTE LOADING AND OFFLOADING, MABIDI LOCATION, DAVHANA LOCATION T.JUNCTION TURN RIGHT TO TSHIMBUPFE LOCATION, TSHIMBUPFE CLINIC, VUWANI TAXI RANK, MASWOLENI, ZWIKWENGANI T.JUNCTION TURN RIGHT TO PUNDA MALIA ROAD, TSHILIDZINI HOSPITAL, SHAYANDIMA INDUSTRIAL PALAMARY, JJ MOTORS TURN LEFT TO PR MPHEPHU STREET, FIRST ROBOT TURN TO RIGHT INTO MVUSUDZO TAXI RANK RETURN TO PR MPHEPHU STREET VIA VENDA PLAZA TAXI RANK, SIBASA TAXI RANK AND RETURN SAME ROUTE.

1) AOLPLPRE14097	2) MTHAVINI MARIA SHIRINDA
7	6205280333088
4) LLPLOLB19574	Transfer of OL

6)

 P.O Box 19, Saselamani, Vhembe, 0928 MALAMULELE TAXI ASSOCIATION
 1 x 15 (Seating)
 Gazette Number: APRIL2017 (26 Apr 2017)

7.1.) Proposed List of Routes

7.1.1.) Minibus taxi-type service

7.1.1.1. Malamulele (NP343 Rural) (Origin), Mhinga (NP343 Rural) (Destination) - BRCLP006(5208NQ5209DF00040098)ROUTE TWO

FORWARD JOURNEY

LOADING AT MALAMULELA TAXI RANK TO MHINGA TAXI RANK, USING THE FOLLOWING ROUTES: BOLTMAN FARM 211, MALAMULELE HOSPITAL, TURN RIGHT INTO R81 ROAD AT JEROME, ROADHUIS, SHIGALO PROCEED WITH PUNDA MALIA ROAD AT 524 ROAD, NYAVANI, PHAWENI NSIMBHI, G.V. PROGRESS, TURN LEFT TO SHIKUNDZU AT P98/1 ROAD TURN RIGHT TO R524 ROAD AT SASELAMANI THEN TURN LEFT TO XIMIXONI, TURN RIGHT TO MAPHOPHE D3708, BOTSOLENI D3860 JOIN R524 AGAIN TO THE TURN LEFT, PROCEED TO MHINGA TAXI RANK.

RETURN JOURNEY

LOADING AT MHINGA TAXI RANK TO MALAMULELE TAXI RANK, USING THE FOLLOWING ROUTES: TURN RIGHT TO R524, JOIN BOTSOLENI D3860, MAPHOPHE D3708, TURN LEFT TO XIMIXONI, LEFT AGAIN JOIN SASELAMANI AAT R524 ROAD THEN TURN LEFT SHIKUNDZU P98, 1 ROAD, G.V. PROGRESS, PHAWENI NSIMBHI, NYAVANI, JOIN PUNDA MALIA ROAD AT R524, SHIGALO, ROADHUIS, JEROME, THEN TURN LEFT INT R81 ROAD, MALAMULELE HOSPITAL, BOLTMAN FARM 211 THEN PROCEED TO MALAMULELE TAXI RANK.

 1) AOLPLPRE14097
 2) Mphephu Lucy Chauke 64021106540863)
 P.O Box 1872, Malamulele, VHEMBE, 0982

 8
 MALAMULELE TAXI ASSOCIATION

 4) LLPLOLB5183
 Transfer of OL
 5) 1 x 15 (Seating)

 6)
 Gazette Number:
 APRIL2017 (26 Apr 2017)

7.1.) Proposed List of Routes

7.1.1.) Minibus taxi-type service

7.1.1.1. Malamulele (NP343 Rural) (Origin), Hasani-Dakar (NP343 Rural) (Destination) brclp019(5208NQ5208JZ00041755)ROUTE SIXTEEN

FORWARD JOURNEY

LOADING AT MALAMULELE TAXI RANK TO HASANI DAKARI TAXI RANK (ALTERNATIVE ROUTE) USING THE FOLLOWING ROUTES: MALAMULELE MOTORS MALAMULELE POLICE STATION, TURN TO R81, MAVAMBE, TURN LEFT TO JIM-JONESAT 205, TURN RIGHT TO MAHOSINI, MUKHOMI, TURN RIGHT TO PHAPHAZELA, TURN LEFT TO GUMBANI MDABULA, MBHALATI AND PROCEED TO HASANI DAKARI TAXI RANK.

RETURN JOURNEY

LOADING AT HASANI DAKARI TAXI RANK TO MALAMULELE TAXI RANK USISNG THE FOLLOWING ROUTES: USING THE FOLLOWING ROUTES MBHALATI, MDABULA, TURN RIGHT TO GUMBANI, TURN LEFT TO PHAPHAZELA, TURN LEFT TO MUKHOMI, MAHOSINI, TURN RIGHT TO JIM-JONES, MAVAMBE, TURN TO R81, MALAMULELE POLICE STATION, MALAMULELE MOTORS AND PROCEED TO MALAMULELE TAXI RANK.

 1) AOLPLPRE14097
 2) Rendani Gladys Nemalili 6903260415087
 P.O Box 704, SIBASA, Vhembe, 0974 Thohoyandou Taxi Association

 9
 Transfer of OL
 5) 1 x 15 (Seating)

6)

7.1.) Proposed List of Routes

7.1.1.) Minibus taxi-type service

7.1.1.1. Thohoyandou (Thohayandou) (Origin), Malamulele (NP343 Rural) (Destination) brclp1036(5209HL5208NQ00044870)ROUTE TWENTY-FIVE

FORWARD JOURNEY

LOADING AT THOHOYANDOU TAXI RANK TO MALAMULELE TAXI RANK USING THE FOLLOWING ROUTES: LOADING AND OFFLOADING: TURN RIGHT INTO TSHANDUKO STREET, TURN LEFT INTO MPHEPHU STREE PROCEED TO J.J. MOTORS, THEN LEFT INTO R524 PUNDA MALIA ROAD, THEN PROCEED TO HOLLYWOOD MOTORS, TSHISELE, DUMASI, MANGONDI, TSHIANZWANE, MURAGA, BASANI, TURN RIGHT INTO GIYANI ROAD TO XIGALO THEN PROCEED TO JEROME THEN LEFT INTO MALAMULELE TAXI RANK.

Gazette Number: APRIL2017 (26 Apr 2017)

RETURN JOURNEY

LOADING AT MALAMULELE TAXI RANK TO THOHOYANDOU TAXI RANK USING THE FOLLOWING ROUTES: LOADING AND OFFLOADING: TURN LEFT, PROCEED TO JEROME, XIGALO, AND TURN LEFT INTO R524 PUNDA MALIA ROAD , PROCEED ALONG BASANI, MURAGA, TSHIANZWANE, MANGODI, DUMASI, TSHISELE,

HOLLYWOOD MOTORS PROCEED AND TURN RIGHT AT BLOCK G , TURN LEFT AT BLOCK F PROCEED STRAIGHT TO GREEN VALLEY COMPLEX THEN LEFT TO THOHOYANDOU TELEPHONE EXCHANGETHEN RIGHT TO THOHOYANDOU BUD TERMINUS , TURN LEFT INTO TSHANDUKO STREET THEN PROCEED AND TURN LEFT INTO THOHOYANDOU MVUSULUDZO TAXI RANK.

ALTERNATIVELY

LOADING AT THOHOYANDOU TAXI RANK USING MAVAMBE ROUTE TO MALAMULELE TAXI RANK USING THE FOLLOWING ROUTES: LOADING AND OFFLOADING: TURN RIGHT INTO TSHANDUKO STREET, TURN LEFT INTO MPHEPHU STREET, PROCEED TO J.J. MOTORS, , TURN LEFT INTO R524 PUNDA MALIA ROAD, PROCEED TO HOLLYWOOD MOTORS TSHISELE, DUMASI, TURN RIGHT INTO DUMASI ROAD IN DUMASI VILLAGE TO HAMUTOTI/MAVAMBE, MAKUMEKE, MALAMULELE TAXI RANK.

RETURN JOURNEY

TURN RIGHT, PROCEED TO MAVAMBE, MAKUMEKE, MUTOTI, DUMASI TURN RIGHT AT HA DUMASI THEN PROCEED AND TURN LEFT INTO R524 PUNDA MALIA ROAD PROCEED ALONG THE TSHISELE, HOLLYWOOD MOTORS, J.J. MOTORS, TURN RIGHT INTO MPHEPHU STREET PROCEED TO CALTEX GARAGE, TURN RIGHT INTO TSHANDUKO STREET, LEFT INTO MVUSULUDZO TAXI RANK.

1) AOLPLPRE14098 2) Frans Rasweswe 8202165677083 0	3) P.O Box 158, Mashamba, Vhembe, 0942 Zoutpansberg TA
4) LLPLPRE75145 Transfer of OL6)	5) 1 x 13 (Seating) Gazette Number: APRIL2017 (26 Apr 2017)

7.1.) Proposed List of Routes

7.1.1.) Minibus taxi-type service

7.1.1.1. Elim-Njakanjaka (Louis Trichardt Rural) (Origin), Louis Trichardt (Destination) brclp1046(5208JD5100C300044895)ROUTE ONE

ELIM TO LOUISTRICHARDT

FORWARD JOUNEY

FROM ELIM TAXI RANK PROCEED ALONG THE FOLLOWING VILLAGES AND FARMERS MPHENI, BEJA PROCEED AND JOIN N1 NORTH TURN RIGHT PROCEED TO MAKHADO LOCATION PROCEED AND TURN RIGHT INTO FIRST STREET AYOB MOTORS AND PROCEED AND TURN LEFT INTO COMMERCIAL STREET AND PROCEED INTO ELTIVILLAS TAXI RANK AND PROCEED INTO ORANGE STREET AND TURN LEFT INTO R524 PUNDA MARIA ROAD PROCEED AND R524 BECOMES SONGOZWEI STREET PROCEED UNTIL BURGER STREET TURN RIGHT AND SHORT RIGHT AGAIN INTO OK BAZAARS TAXI RANK LOADING AND OFFLOADING ALONG THE WAY

RETURN JOURNEY

FROM OK BAZAARS TAXI RANK PROCEED AND TURN RIGHT INTO KRUGER STREET PROCEED AND TURN LEFT INTO SONGOZWI STREET PROCEED AND SONGOZWI R524 PROCEED AND TURN RIGHT INTO ORANGE STREET PROCEED TO ELTIVILLAS TAXI RANK AND PROCEED INTO TURN LEFT PROCEED AND TURN LEFT INTO R576 ELIM ROAD PROCEED ALONG THE FOLLOWING VILLAGES AND FARMS BEJA, MPHENI PROCEED TO ELIM HOSPITAL TAXI RANK LOADING AND OFFLOADING ALONG THE WAY.

RETURN JOURNEY

7.1.) Proposed List of Routes7.1.1.) Minibus taxi-type service

FROM OK BAZAARS TAXI RANK PROCEED AND TURN RIGHT INTO KRUGER STREET PROCEED AND TURN LEFT INTO SONGOZWI STREET PROCEED AND SONGOZWI R524 PROCEED AND TURN RIGHT INTO ORANGE STREET PROCEED TO ELTIVILLAS TAXI RANK AND PROCEED INTO COMMERICIAL STREET AND TURN RIGHT INTO FIRST STREET PROCEED AND JOINING N1 SOUTH TURN LEFT PROCEED AND TURN LEFT INTO R576 ELIM ROAD PROCEED ALONG THE FOLLOWING VILLAGES AND FARMS BEJA, MPHENI PROCEED TO ELIM HOSPITAL TAXI RANK LOADING AND OFFLOADING ALONG THE WAY.

1) AOLPLPRE14098	2) TSHISAMPHIRI SOLO	DMON MADONDO3) P.O. BOX 367, KHAKHU, VHEMBE, 0974
, 1	5807195816080	SILOAM-SIBASA TAXI ASSOCIATION
4) LLPLOLB11344	Additional Authority	5) 1 x 14 (Seating)
6)		Gazette Number: APRIL2017 (26 Apr 2017)

7.1.1.1. SILOAM TAXI RANK (Origin), Thohoyandou (Thohayandou) (Destination) - brclp1000(5001D95209HL00044732)ROUTE ONE

FORWARD JOURNEY

LOADING AT SILOAM HOSPITAL TAXI RANK TO THOHOYANDOU TAXI RANK, USING THE FOLLOWING ROUTES: LOADING AND OFF LOADING: TSHIRENZEHENI, TSHIKOMBANI, MANDALA, FONDWE, KHALAVHA, MATONOLNI, DUTUNI, (MAPITAS), PHIPHIDI, NGULUMBI, MADAMALALA, NGOVELA, SOKOUTENDA, SIBASA TAXI RANK, TURN LEFT TO MPHEPHU STREET, AND PROCEED TO VENDA SUN TURN LEFT AND PROCEED TO VENA TAXI RANK (THOHOYANDOU).

RETURN JOURNEY

LOADING AT VENDA TAXI RANK TO SILOAM HOSPITAL TAXI RANK, USING THE FOLLOWING ROUTES: LOADING AND OFFLOADING TURN RIGHT TO MPHEPHU STREET, SIBASA TAXI RANKS SOKOUTANDA, NGOVELA, MADAMALALA, NGULUMBI, PHIPHIDI, DUTUNI, MANTONDONI, KHALAVHA, FONDWE, MANDALA, TSHIKOMBANI, TSHIRENZEHENI AND PROCEED TO SILOAM HOSPITAL TAXI RANK.

7.1.1.2. Tshixwadza (Thohayandou) (Origin), SILOAM TAXI RANK (Destination) - brclp1001(5001D9520AF000044735)ROUTE TWO

FORWARD JOURNEY

LOADING AT TSHIXWADZA TAXI RANK TO SILOAM HOSPITAL TAXI RANK USING THE FOLLOWING ROUTES: MAPULONI, MATSHAVHAWE, MABULO, DZAMBA, SHESHE, TSHIFHUME, MAKULENI, KHAKHU, MPHAGANE, MAZWIMBA, THONONDA, LUTOMBI, THULAME, TSHITHUTUNI, AND PROCEED TO SILOAM TAXI RANK.

RETURN JOURNEY

LOADING AT SILOAM HOSPITAL TAXI RANK TO TSHIXWADZA TAXI RANK USING THWE FOLLOWING:LOADINGANDOFFLOADINGROUTES:SILOAM,TSHITHUTUNI,THULAME,LUTOMBI,THONONDA,MAZW IMBA,MPHAGANE,KHAKHU, MAKULENI, TSHIFHUME, SHESHE, DZAMBA, MABULO, MATSHAVHAWE, MAPULONI AND PROCEED TO TSHIXWADZA TAXI RANK.

7.1.1.3. Tshamulungwi (Thohayandou) (Origin), Siloam Hospital (Thohayandou) (Destination) -BRCLP1002(520AEZ520AF100044761)ROUTE THREE

FORWARD JOURNEY

LOADING AT TSHAMULUNGWE TAXI RANK TO SILOAM TAXI RANK, USING THE FOLLOWING ROUTES:LOADING AT MAVHODE, FEFE ,MAVHUWA, GOGOGO, GODOTSI THEN PROCEED TO GOGOGO THEN TURN RIGHT INTO MAPULONI, TSHIXWADZA, MATSHAVHAWE, MABULO, DZAMBA, SHESHE, TSHIFUME, KHAKHU, MAKULENI, MPHAGANE, MAZWIMBA, THONONDA, LUTOMBONI, THULAME, TSHITHUTUNI, THEN PROCEED TO SILOAM TAXI RANK.

RETURN JOURNEY

LOADING AT SILOAM HOSPITAL TAXI RANK TO TSHAMULUNGWI TAXI RANK, USING THE FOLLOWINGROUTES:TSHITHUTUNI,THULAME,LUTOMBONI,THONONDA,MAZWIMBA,MPHAGANE, MAKULENI,KHAKHU,TSHIFUME,SHESHE,DZAMBA,MABULO,MATSHAVHAWE, TSHIXWADZA,MAPULONI,TURN LEFT INTO GOGOGO ROAD THEN PROCEED TO GODOTSI GOGOGO ,MAVHUWA, FEFE, MAVHODE, TSHAMULUNGWI TAXI RANK.

7.1.1.4. Matshavhawe (Thohayandou) (Origin), Siloam Hospital (Thohayandou) (Destination) -BRCLP1003(520AEZ520AF200044762)ROUTE FOUR

FORWARD JOURNEY

LOADING AT MATSHAVHAWE TAXI RANK TO SILOAM TAXI RANK, USING THE FOLLOWING ROUTES:LOADING AND OFFLOADING:TSHITOPENI, RAMMBUDA, TSHAGWA, MUKONDEN, LUHENI, MAPULONI, TSHIXWADZA, MATSHAVHAWE, MABULO, DZAMBA, SHESHE, TSHIFUME, KHAKHU, MAKULENI, MPHAGANE, MAZWIMBA, THONONDA, LUTOMBONI, THULAME, TSHITHUTUNI, THEN PROCEED TO SILOAM TAXI RANK.

RETURN JOURNEY

LOADING AT SILOAM HOSPITAL TAXI RANK TO MATSHAVHAWE TAXI RANK, USING THE FOLLOWING ROUTES: TSHITHUTHUNI, THULAME, LUTOMBONI, THONONDA, MAZWIMBA, MPHAGANE, MAKULENI, KHAKHU, TSHIFUME, SHESHE, DZAMBA, MABULO, MATSHAVHAWE, TSHIXWADZA, MAPULONI, LUHENI, MUKONDENI, TSHANGWA, RAMBUDA, TSHITOPENI, MATSHAVHAWE TAXI RANK.

7.1.1.5. Vhuvha (Thohayandou) (Origin), Siloam Hospital (Thohayandou) (Destination) -BRCLP1004(520AEZ520AF300044763)ROUTE FIVE

FORWARD JOURNEY

LOADING AT VUVHA TAXI RANK TO SILOAM TAXI RANK USING THE FOLLOWING ROUTES, LOADING AND OFFLOADING: TURN RIGHT TO VUVHA ROAD, TSHEDZA, TSHITAVHA, PHADZIMA, DOPENI, TURN INTO LEFT INTO PHADZIMA ROAD, TSHIKOMBANI, TSHIRENDHENI, THEN PROCEED TO SILOAM SIBASA TAXI RANK.

RETURN JOURNEY

LOADING AT SILOAM TAXI RANK TO VUVHA TAXI RANK USING THE FOLLOWING ROUTES, LOADING AND OFFLOADING, TSHIRENDHENI, TSHIKOMBANI, TURN RIGHT INTO PHADZIMA ROAD, DOPENI, PHADZIMA, TSHITAVHA, TSHEDZA, THEN TURN LEFT INTO VHUVHA ROAD THEN PROCEED TO VUVHA TAXI RANK.

7.1.1.6. Matshavhawe (Thohayandou) (Origin), Siloam Hospital (Thohayandou) (Destination) -BRCLP1005(520AEZ520AF400044764)ROUTE SIX

FORWARD JOURNEY

LOADING AT MATSHAVHAWE VIA TAXI RANK TO SILOAM TAXI RANK USING THE FOLLOWING ROUTES, LOADING AND OFFLOADING: TURN LEFT INTO PIESANGHOEK, MAELULA, MURUNWA, TSHITAVHA ,PHADZIMA, DOPENI, TURN LEFT INTO PHADZIMA ROAD, TSHIKOMBANI, TSHIRENZHENI, THEN PROCEED TO SILOAM TAXI RANK.

RETURN JOURNEY

LOADING AT SILOAM TAXI RANK TO MATSHAVHAWE VIA TAXI RANK USING THE FOLLOWING ROUTES, LOADING AND OFFLOADING: TSHIRENZHENI, TSHIKOMBANI, TURN RIGHT INTO PHADZIMA ROAD, DOPENI, PHADZIMA, TSHITAVHA, MURUNWA, MAELULA, PIESANGHOEK, TURN RIGHT INTO MATSHAVHAWE TAXI RANK

7.1.1.7. Mudunungu (Thohoyandou Rural) (Origin), Siloam Hospital (Thohayandou) (Destination) -BRCLP1006(520AEZ5208L200044765)ROUTE SEVEN

FORWARD JOURNEY

LOADING AT MUDUNUNGU TAXI RANK TO SILOAM TAXI RANK USING THE FOLLOWING ROUTES, LOADING AND OFFLOADING: MILABONI, MUDUNUNGU, TURN LEFT INTO MUDUNUNGU ROAD, TSHIRENZHENI, AND THEN PROCEED SILOAM TAXI RANK.

RETURN JOURNEY

LOADING AT SILOAM TAXI RANK TO MUDUNUNGU TAXI RANK USING THE FOLLOWING ROUTES, LOADING AND OFFLOADING: TSHIRENZHENI, TSHIKOMBANI, TURN RIGHT INTO MUDUNUNGU ROAD, MUDUNUNGU, MILABONI, THEN PROCEED TO MUDUNUNGU TAXI RANK.

7.1.1.8. Tshilungwi (Thohayandou) (Origin), Siloam Hospital (Thohayandou) (Destination) -BRCLP1007(520AEZ5208MB00044766)ROUTE EIGHT

FORWARD JOURNEY

LOADING AT TSHILUNGWI TAXI RANK TO SILOAM TAXI RANK USING THE, MADEMENE, TURN LEFT INTO TSHIDZIVHE ROAD, THONONDA, THULAME, TSHITHUTUNI THEN PROCEED TO SILOAM TAXI RANK.

RETURN JOURNEY

LOADING AT SILOAM TAXI RANK TO TSHILUNGWI TAXI RANK USING THE FOLLOWING ROUTES, LOADING AND OFFLOADING: TSHITHUTUNI, THULAME, THONONDA, TURN RIGHT INTO TSHIDZIVHE ROAD, MADEMENE, TSHIHENI, MALILI, THATHE VONDO, TSHIDZIVHE, THEN PROCEED TO TSHILUNGWI TAXI RANK.

7.1.1.9. Tshivhilidulu (Thohoyandou Rural) (Origin), Siloam Hospital (Thohayandou) (Destination) -BRCLP1008(520AEZ520AF700044767)ROUTE NINE

FORWARD JOURNEY

LOADING AT TSHIVHILUDULU TAXI RANK TO SILOAM TAXI RANK USING THE FOLLOWING ROUTES, LOADING AND OFFLOADING: TSHIVHILUDULU, SHANDZA, TURN RIGHT INTO SHANDZA ROAD, LEFT INTO ROAD, DOPENI, TSHIKOMBANI, TSHIRENDZENI THEN PROCEED TO SILOAM TAXI RANK.

RETURN JOURNEY

LOADING AT SILOAM TAXI RANK TO TSHIVHILUDULU TAXI RANK USING THE FOLLOWING ROUTES, LOADING AND OFFLOADING: TSHIRENZHENI, TSHIKOMBANI, TURN RIGHT INTO DOPENI ROAD, DOPENI, THEN TURN LEFT INTO SHANZHA ROAD, SHANDZA, TSHIVHILUDULU, AND THEN PROCEED TO TSHIVHILUDULU TAXI RANK.

- 7.2.) Current List of Routes
- 7.2.1.) Minibus taxi-type service
- 7.2.1.1. SILOAM TAXI RANK (Origin), Thohoyandou (Thohayandou) (Destination) brclp1000(5001D95209HL00044732)ROUTE ONE

FORWARD JOURNEY

LOADING AT SILOAM HOSPITAL TAXI RANK TO THOHOYANDOU TAXI RANK, USING THE FOLLOWING ROUTES: LOADING AND OFF LOADING: TSHIRENZEHENI, TSHIKOMBANI, MANDALA, FONDWE, KHALAVHA, MATONOLNI, DUTUNI, (MAPITAS), PHIPHIDI, NGULUMBI, MADAMALALA, NGOVELA, SOKOUTENDA, SIBASA TAXI RANK, TURN LEFT TO MPHEPHU STREET, AND PROCEED TO VENDA SUN TURN LEFT AND PROCEED TO VENA TAXI RANK (THOHOYANDOU).

RETURN JOURNEY

LOADING AT VENDA TAXI RANK TO SILOAM HOSPITAL TAXI RANK, USING THE FOLLOWING ROUTES: LOADING AND OFFLOADING TURN RIGHT TO MPHEPHU STREET, SIBASA TAXI RANKS SOKOUTANDA, NGOVELA, MADAMALALA, NGULUMBI, PHIPHIDI, DUTUNI, MANTONDONI, KHALAVHA, FONDWE, MANDALA, TSHIKOMBANI, TSHIRENZEHENI AND PROCEED TO SILOAM HOSPITAL TAXI RANK.

1) AOLPLPRE14098	2) Ntsedzeni Highson Mamidze
2	5709255485089
	Transfor of OI

4) LLPLOLB5558 Transfer of OL 6) 3) P.O Box 575, Vhufuli, Vhembe, 0971 Thohoyandou Taxi Association
5) 1 x 15 (Seating)
Gazette Number: APRIL2017 (26 Apr 2017)

- 7.1.) Proposed List of Routes
- 7.1.1.) Minibus taxi-type service

7.1.1.1. Vhufuli (Thohayandou) (Origin), Thohoyandou (Thohayandou) (Destination) brclp1018(520AFG5209HL00044816)ROUTE SEVEN

FORWARD JOURNEY

LOADING AT VHUFULI DONALD FRAZER HOSPITAL TAXI RANK TO THOHOYANDOU TAXI RANK. USING THE FOLLOWING ROUTES: LOADING AND OFFLOADING: VHUFULI, MAKHUVHA, VONDWE, TURN RIGHT JOIN RANBUDA ROAD TO NGUDZA, DZINGAHE, TSHIVHULAANI, NTHUME, MAKWARELA, JOIN MPHEPHU STREET PROCEED STRAIGHT INTO R523 TURN LEFT INTO SIBASA SCORE TAXI RANK, TURN LEFT PROCEED TO MPHEPHU STREET TURN LEFT TO THOHOYANDOU VENDA TUSK HOTEL THEN TURN LEFT AND PROCEED INTO VENDA PLAZA TAXI RANK.

RETURN JOURNEY

LOADING AT VENDA PLAZA TAXI RANK TO DONALD FRAZER HOSPITAL TAXI RANK. USING THE FOLLOWING ROUTES: LOADING AND OFFLOADING, TURN LEFT THEN PROCEED STRAIGHT INTO MPHEPHU STREET TURN RIGHT PROCEED STRAIGHT INTO R523 TURN RIGHT THEN JOIN SIBASA SCORE TAXI RANK, TURN LEFT PROCEED TO MPHEPHU STREET, TURN RIGHT TO MAKWARELA JOIN RAMBUDA ROAD TO NTHUME, TSHIVHULANI, DZINGAHE, NGUDZA, VONDWE, TURN LEFT THEN JOIN TSHILAMBA ROAD OR ALTERNATIVELY USING HA MAKHUVHA, TSHITEREKE, THEN PROCEED TO DONALD FRAZER HOSPITAL TAXI RANK.

 AOLPLPRE14098 2) Ntanganedzeni Obert Tshikovhi	 P.O Box 2277, SIBASA, Vhembe, 0970 Dzanani 1 Taxi
7 6812075794083 LLPLPRE81719 Transfer of OL 6)	Association 1 x 15 (Seating) Gazette Number: APRIL2017 (26 Apr 2017)

7.1.) Proposed List of Routes

7.1.1.) Minibus taxi-type service

7.1.1.1. Siloam (Louis Trichardt Rural) (Origin), Louis Trichardt (Destination) - brclp1071(5208KV5100C300045248)ROUTE ONE: SILOAM TAXI RANK TO LOUIS TRICHARDT ELTIVILLAS TAXI RANK

FORWARD JOURNEY

VIA WYLLIES POORT

FROM SILOAM TAXI RANK ON TSHIVHASE 213 VHEMBE DISTRIC TURN TO RIGHT INTO R523 THOHOYANDOU-WYLIESPOORT ROAD AND PROCEED TO SENDEDZA, TSHAVHALOVHEDZI, MAKATU, MPHEPHU CHIEF'S KRAAL, MANDIWANA, RABALI, MATIDZE, TSHITUNITSHA FHASI, MOVHOI, DZANANI POLICE STATION, AND TURN TO L EFT O FTHE DZANANI TAXI RANK AND PROCEE DTO DZANANI P9ST OFFICE AND THEN NNGWENI SECONDARY SCHOOL, TURN TO THE RIGH TAND AGAIN JOIN R523, TURN TO THE LEFT AND THEN PROCEED TO TSHIROLWE, LUVHALANI, TSHIKUWI, N1 ROAD TURN TO THE LEFT PROCEED TO WYLLIESPOORT TRADING STORE, INGWE HOTEL, MOUNTAIN INN, CLLOUDS END HOTEL, SAFARI MOTORS TURN RIGHT TO STUBS STREET, PROCEED TO BURGER STREET, TURN TO LEFT PROCEED TO K TAXI RANK TO OFF LOAD AND PROCEED TO KRUGER STREET TURN TO RIGHT PROCEED TO THE RAILWAY STATION RETURN BACK TO KRUGER STREET AND TURN TO THE RIGHT AT RISSIK STREET PROCDE DTO AYOB MOTORS AND THE TURN TO LEFT AND PROCCED TO ELTIVILLARS TAXI RANK

RETURN JOURNEY

FROM ELTIVLLARS TAXI RANK TURN RIGHT TO ORANGE STREET PROCEED TO R524 TURN TO THE LEFT AND PROCEED TO SONGOZWI STREET AT BURGER STREET TO THE RIGHT, PROCEE DAND TUN TO THE RIGHT AGAIN TO OK TAXI RANK, PROCEED TOKRUGER STREET TURN TO THE LEFT, PROCEED TO STUBS STREET TURN TO THE RIGHT, PROCEED DO N1 ROAD, TURN TO THE LEFT, PROCEED TO CLOUDS END HOTEL, MOUNTAIN INN, INGWE HOTEL, WYLIES POORT TRADING STORE, PROCEED TO R523 TURN TO THE RIGHT AND PROCEED TO TSHIKUWI, LUVHALANI, TSHIROLWE AND TURN TO RIGHT AT NGWENI SECONDARY SCHOOL AGAIN TURN TO THE LEFT TO PROCEED TO DZANANI POST OFFICE, PROCEED AND TURN TO LEFT PROCEED TO R523 TRUN TO THE RIGHT, THEN PROCEED TO DZANANI POLICE STATION, MAVHOI, TSHITUNI TSHA FHASE, MATIDZA, RABALI, MANDIWANA, MPHEPHU CHIEF'S KRAAL, MAKATU, TSHAVHALOVHEDZI, SENDEDZA, AND AT SILOAM, TURN LEFT TO SILOAM TAXI RANK.

1) AOLPLPRE14098	2) TSHISAMPHIRI SOLON	ION MADONDO3) P.O. BOX 367, KHAKHU, VHEMBE, 0974
8	5807195816080	SILOAM-SIBASA TAXI ASSOCIATION
4) LLPLOLB11342	Additional Authority	5) 1 x 12 (Seating)
6)		Gazette Number: APRIL2017 (26 Apr 2017)

- 7.1.) Proposed List of Routes
- 7.1.1.) Minibus taxi-type service
- 7.1.1.1. Tshixwadza (Thohayandou) (Origin), SILOAM TAXI RANK (Destination) brclp1001(5001D9520AF000044735)ROUTE TWO

FORWARD JOURNEY

LOADING AT TSHIXWADZA TAXI RANK TO SILOAM HOSPITAL TAXI RANK USING THE FOLLOWING ROUTES: MAPULONI, MATSHAVHAWE, MABULO, DZAMBA, SHESHE, TSHIFHUME, MAKULENI, KHAKHU, MPHAGANE, MAZWIMBA, THONONDA, LUTOMBI, THULAME, TSHITHUTUNI, AND PROCEED TO SILOAM TAXI RANK.

RETURN JOURNEY

LOADING AT SILOAM HOSPITAL TAXI RANK TO TSHIXWADZA TAXI RANK USING THWE FOLLOWING:LOADINGANDOFFLOADINGROUTES:SILOAM,TSHITHUTUNI,THULAME,LUTOMBI,THONONDA,MAZW IMBA,MPHAGANE,KHAKHU, MAKULENI, TSHIFHUME, SHESHE, DZAMBA, MABULO, MATSHAVHAWE, MAPULONI AND PROCEED TO TSHIXWADZA TAXI RANK.

7.2.) Current List of Routes

- 7.2.1.) Minibus taxi-type service
- 7.2.1.1. Tshixwadza (Thohayandou) (Origin), SILOAM TAXI RANK (Destination) brclp1001(5001D9520AF000044735)ROUTE TWO

FORWARD JOURNEY

LOADING AT TSHIXWADZA TAXI RANK TO SILOAM HOSPITAL TAXI RANK USING THE FOLLOWING ROUTES: MAPULONI, MATSHAVHAWE, MABULO, DZAMBA, SHESHE, TSHIFHUME, MAKULENI, KHAKHU, MPHAGANE, MAZWIMBA, THONONDA, LUTOMBI, THULAME, TSHITHUTUNI, AND PROCEED TO SILOAM TAXI RANK.

RETURN JOURNEY

LOADING AT SILOAM HOSPITAL TAXI RANK TO TSHIXWADZA TAXI RANK USING THWE FOLLOWING:LOADINGANDOFFLOADINGROUTES:SILOAM,TSHITHUTUNI,THULAME,LUTOMBI,THONONDA,MAZW IMBA,MPHAGANE,KHAKHU, MAKULENI, TSHIFHUME, SHESHE, DZAMBA, MABULO, MATSHAVHAWE, MAPULONI AND PROCEED TO TSHIXWADZA TAXI RANK.

1) AOLPLPRE14098	2) Thambulo Lilian Muthelo 69010800830	308 3) P.O Box 372, Dzanani, Vhembe, 0955 LOUIS
9		TRICHARDT/MESSINA TAXI ASSOCIATION
4) LLPLOLB8996	Transfer of OL	5) 1 x 13 (Seating)
6)		Gazette Number: APRIL2017 (26 Apr 2017)

7.1.) Proposed List of Routes

7.1.1.) Minibus taxi-type service

7.1.1.1. Eltivillas (Louis Trichardt) (Origin), Messina (Messina) (Destination) - brclp1010(520AF9520AF800044769)ROUTE ONE

FORWARD JOURNEY

LOADING AT ELTIVILLAS TAXI RANK TO SASOL TAXI RANK, USING THE FOLLOWING ROUTES: LOADING AND OFFLOADING TURN LEFT INTO R524 AND PROCEED TO N1 TURN RIGHT INTO N1 MAIN ROAD TO MUSINA TOWN. WYLIESPOORRT/NDZHELELE (R523) TURN OFF. H.K. PATEL TRADING STORE, TURN OFF NZHELELE DAM,TURN OFF HUNTLEIGH,,,BOKMAKIRIE GARAGE,TSHIPISE (R525 ROAD) TURN OFF MOPANI, VERBAAARD,SADNF, PROCEED ALONG N1 AT MUSINA TOWN AND TURN LEFT INTO MUSINA SASOL TAXI RANK.

RETURN JOURNEY

LOADING AT MUSINA SASOL TAXI RANK TO ELTIVILLAS TAXI RANK, USING THE FOLLOWING ROUTES: LOADING AND OFFLOADING, TURN RIGHT INTO N1 MAIN ROAD AND PROCEED SSOOUTH TO MAKHADO (LOUIS TRICHADT) TOWN. SANDF TURN OFF VERBAARD. BOKMAKERIE GARAGE, TSHIPISE (R525 ROAD) TURN OFF, MOPANI TURN HUTLEIGH, NZHELELE DAM TURN AT H.K. PATEL TRADING STORE, WATERPROOF (R523) TURN OFF INGWE 799, WITVLAG MOUNTAIN INN 804 WITVLAG TURN OFF, CLOUDS END OFFLOADING ONLY. PROCEED TO TURN LEFT INTO OK BAZAAR/SHOPRITE TAXI RANK. LOADING AT OK BAZAAR / SHOPRITE TAXI RANK TURN INTO KRUGER STREET. PROCEED TO TURN LEFT INTO SHONGOZWI STREET. PROCEED TO R524 ROAD. TURN RIGHT INTO ORANGE STREET AND ENTER INTO ELTIVILLAS TAXI RANK PROCEED TO TURN TO RIGHT INTO 1st STREET. PROCEED TO RISSIK STREET, PROCEED TO TURN RIGHT INTO KRUGER STREET, RAILWAY STATION, TURN BACK ALONG KRUGER STREET. PROCEED TO TURN RIGHT INTO RISSIK STREET. PROCEED TO 1st STREET. TURN LEFT TO ELTIVILLAS TAXI RANK.

ALTERNATIVE ROUTE

FORWARD JOURNEY

LOADING AT ELTIVILLAS TAXI RANK TO MUSINA TAXI RANK USING THE FOLLOWING ROUTES: LOADING AND OFFLOADING TURN LEFT INTO R524 AND PROCEED TO N1. TURN RIGHT INTO N1 MAIN ROAD AND PROCEED NORTH TOWARDS MUSINA TOWN. PROCEED FROM N1 TURN RIGHT INTO R525). TURN OFF AT NZHELELE DAM, SCHUITDRIFT, MASWIRI BORDERY. LOADING AND OFFLOADING AT ALICEDALE, TSHIPISE AVENTURA RESORT,, TURN BACK ALONG R525 AND PROCEED TO TURN INTO R508 TSHIPISE/MUSINA ROAD. DOREEN ESTATE TURN OFF MALALA DRIFTT PROCEED ALONG R508 TO TURN RIGHT INTO N1 MAIN ROAD. PROCEED TO TURN LEFT INTO MUSINA SASOL TAXI RANK.

RETURN JOURNEY

LOADING AT MUSINA SASOL TAXI RANK TO ELTIVILLAS TAXI RANK, USING THE FOLLOWING ROUTES: TURN RIGHT INTO N1 MAIN ROAD. PROCEED AND TURN LEFT INTO R508. PROCEED ALONG R508 AND TURN LEFT INTO R525, PROCEED RIGHT TO TSHIPISE AVENTURA RESORT.LOADING AT TSHIPISE AVENTURA RESORT TURN LEFT INTO R525. ALICEDALE, TURN OFF AT NZHELELE DAM, TURN LEFT INTO N1 BOKMAKERIE GARAGE, HUTLEIGH, NZHELELE DAM, H.K. PATEL TRADING STORE. WATERPOORT (R523) TURN OFF AT WILLIESPOORT/NZHELELE (R523) TURN OFF, INGWE 799, WITVLAG TURN OFF AT MOUNTAIN INN 804. TURN OFF AT WITVLAG, CLOUDS END. PROCEED TO TURN RIGHT INTO STUBBS STREET. TURN LEFT INTO BURGER STREET. PROCEED TO TURN LEFT INTO OK BAZAAR/SHOPRITE TAXI RANK. LOADING AT OK BAZAAR/ SHOPRITE TAXI RANK RIGHT INTO KRUGER STREET. TURN LEFT INTO SONGOZWI STREET, WHICH BECOMES R524 ROAD. TURN RIGHT INTO ORANGE STREET. PROCEED TO ELTIVILLAS TAXI RANK.

- 1) AOLPLPRE14099 2) MOYAHABO PHILLIP SELABE
- 6 4707165476082
- 4) LLPLOLB11228 Transfer of OL6)

- 3) P O BOX 221, DWARSRIVER, CAPRICORN, 0812 Machaka-Ramokgopa Taxi Association
- 5) 1 x 13 (Seating)
- Gazette Number: APRIL2017 (26 Apr 2017)

- 7.1.) Proposed List of Routes
- 7.1.1.) Minibus taxi-type service
- 7.1.1.1. ga-masubelele (Molemole Rural) (Origin), Indian centre Polokwane (Pietersburg) (Destination) brc1010(520ALG520AJY10049603)indROUTE 1

FORWARD JOURNEY

FROM BOTLOKWA GA-MASUBELELE TAXI RANK DISTRICT CAPRICORN TO POLOKWANE INDIAN CENTRE TAXI RANK VIA: PERSEVERANCE FILLING STATION, BJATLADI BAR LOUNGE, MUNNIK CROSS, GA-MPHOPHA FARM, ROODEWAL, LEGKRAAL, DROOS, NO-NAME STORE, ZZ2, PALMIETFONTEIN, 24 HOUR FILLING STATION, SAB, GATEWAY INTERNATIONAL AIRPORT, SUNBAKE BAKERY, TRADE CENTRE, BACK TO N1, LANDROS MARE STREET, VIA THE RING ROUTE TO POLOKWANE INDIAN CENTRE TAXI RANK.

RETURN JOURNEY: VIA THE SAME ROUTE IN RETURN

SUBJECT TO THE RESTRICTION THAT NO LOADING BUT ONLY OFFLOADING OF PASSENGERS AT SAB ON THE FORWARD JOURNEY AND NO OFFLOADING BUT ONLY LOADING OF PASSENGERS AT SAB ON THE RETURN JOURNEY.

1) AOLPLPRE14100 2) Tsakani Gabril Kubayi 8706256254081	3) P.O Box 150, Soekmekaar, Muila, 0810 TSHITALE
8	TAXI ASSOCIATION
4) LLPLOLB46131 Transfer of OL	5) 1 x 15 (Seating)
6)	Gazette Number: APRIL2017 (26 Apr 2017)

7.1.) Proposed List of Routes

- 7.1.1.) Minibus taxi-type service
- 7.1.1.1. MUILA (Louis Trichardt) (Origin), Louis Trichardt (Destination) brclp1050(520AEQ5100C300044915)ROUTE 1: FROM MUILA TAXI RANK TO LOUISTRICHARDT

FORWARD JOURNEY

FROM MULA TAXI RANK IN THE DISTRICT OF TSHITALE, PROCEED STRAIGHT NORTH TO MULIMA ROAD VIA THE FOLLOWING PLACES (OFF – LOADING AND LOADING). TSHITALE COMMUNITY SERVICE CENTRE, DONKERHOEK, MAMPHAGI, MULIMA. TO LAMBANI: MAKE U- TURN AT LAMBANI HAENERSKLOF STORE: PROCEED STRAIGHT VIA MULIMA

(OFF LOADING AND LOADING) TILL MIBOMONI: TURN RIGHT TO VLEIFONTEIN ROAD PROCEED STRAIGHT VIA THE FOLLOWING PLACES (OFF LOADING AND LOADING): PFANANANI, MPHUPHULEDZI, MPOFU, NTHABALALA, MUNZHEDZI, TO T- JUNCTION: TURN LEFT TO MAILASKOP ROAD TO MAILASKOP MAKE U- TURN AT MAILASKOP TAXI RANK TO ELIM ROAD VIA VLEIFONTEIN (OFF LOADING AND LOADING): TURN LEFT TO BEN LAVIN ROAD AND PROCEED STRAIGHT TILL T- JUNCTION: TURN RIGHT TO N1 NORTH, PROCEED STRAIGHT TILL 4 WAY STOP. TURN RIGHT TO RISSIK STREET: TURN LEFT AT AYOB MOTORS TO FIRST STREET: PROCEED STRAIGHT TO ELTIVILLAS TAXI RANK: PROCEED STRAIGHT TO SONGOZWI STREET: TURN LEFT JOIN R524 PROCEED STRAIGHT TILL JUNCTION: PROCEED STRAIGHT TO SONGOZWI STREET: TURN RIGHT AT BURGER STREET: TURN RIGHT TO OK BAZAAR TAXI RANK (OFF LOADING AND LOADING)

RETURN JOURNEY

FROM OK BAZAAR TAXI TANK TURN RIGHT TO KRUGER STREET: TURN LEFT JOIN SONGOZWI STREET AND PROCEED STRAIGHT TILL 4 WAY STOP : PROCEED TURN RIGHT JOIN N1 SOUTH TURN LEFT TO BEN LAVIN STREET, PROCEED STRAIGHT TILL T-JUNCTION: TURN RIGHT JOIN VLEIFOINTEIN ROAD VIA THE FOLLOWING PLACES (OFF LOADING AND LOADING): VLEIFOINTEIN, MAILASKOP: TURN LEFT JOIN MULIMA ROAD VIA THE FOLLOWING PLACES: MUNZHEDZI, NTHABALALA, MPOFU, MPHUPHULEDZI, PFANANANI TILL T-JUNCTION: TURN MULIMA ROAD AND PROCEED STRAIGHT VIA MULIMA (OFF LOADING AND LOADING) TO LAMBANI HAENERSKLOOF STORE: MAKE U- TURN PROCEED STRAIGHT ALONG MUILA ROAD VIA THE FOLLOWING PLACES (OFF- LOADING AND LOADING): MAMPHAGI, DONKERHOEK, TSHITALE COMMUNITY SERVICE CENTRE TO MUILA TAXI RANK.

1) AOLPLPRE14101 2) MALOMA FRANS MAWELA

5) 1 x 22 (Seating)

Gazette Number: APRIL2017 (26 Apr 2017)

3) P.O Box 420, Thohoyandou, Vhembe, 0950

Gazette Number: APRIL2017 (26 Apr 2017)

Thohoyandou Taxi Association

5) 1 x 14 (Seating)

0 6412165783086

4) not available New OL

6)

7.1.) Proposed List of Routes

7.1.1.) Organised group

7.1.1.1. Burgersfort (Greater Tubatse Rural) (Origin), Burgersfort (Greater Tubatse Rural) (Destination) - MAWELA 44(12093C12093C00247680)THE CONVEYANCE OF THE ORGANISED GROUP AND THEIR PERSONAL BELONGINGS FROM STAND NO: 374B MAKGANE VILLAGE MAKHUDUTHAMAGA MUNICIPALITY IN LIMPOPO PROVINCE TO PLACES WITHIN THE BOUNDARY OF SOUTH AFRICA, SUBJECT TO THE CONDITIONS THAT NO PASSANGERS MAY BE PICKED ALONG THE ROAD SUCH GROUP MAY BE TRANSPORTED FOR THE FOLLOWING OCCASIONS:

- 1. SOCIAL CLUBS.
- 2. WEDDINGS.
- 3. FUNERALS.
- 4. CHURCH SERVICES.
- 5. TRADITIONAL CEREMONIES OR SERVICES.
- 6. EDUCATIONAL SERVICES.
- 7. POLOTICAL ORGANISATIONS
- 8. PRIVATE/GOVERNMENTAL ORGANISATIONS.

9. ANY ORGANISED GROUP FOR ECONOMIC, SOCIAL, COMMUNITY, OR ELECTORAL PURPOSES RO SERVICES.

10. SPORTS ACTIVITIES OR ANY OTHER SIMILAR ACTIVITIES OF ORGANISED ENTERTAINMENT OR CREATION.

1) AOLPLPRE14101 2) Mphedziseni Joyce Muthaphuli 2 5902050926080

- 4) LLPLOLB5410 Transfer of OL
- 6)

Deserved List of Devites

7.1.) Proposed List of Routes

7.1.1.) Minibus taxi-type service

7.1.1.1. Tshikhudini (Thohayandou) (Origin), Thohoyandou (Thohayandou) (Destination) brclp1035(5209I15209HL00044869)ROUTE TWENTY-FOUR

FORWARD JOURNEY

LOADING AT TSHIKHUDINI TAXI RANK TO THOHOYANDOU TAXI RANK USING THE FOLLOWING ROUTES: LOADING AND OFFLOADING: TURN TO OLD MAVAMBE ROAD, PROCEED TO BUDELI VILLAGE, DUMASI, PROCEED INTO R524 PUNDA MALIA ROAD, PROCEED TURN LEFT ALONG TSHISELE, HOLLYWOOD MOTORS, PROCEED TO THOHOYANDOU BLOCK G LOCATION, TURN RIGHT PROCEED T, TURN LEFT TO THOHOYANDOU BLOCK F LOCATION STRAIGHT TO GREEN VALLEY COMPLEX TURN LEFT TO THOHOYANDOU TELEPHONE EXCHANGE THEN RIGHT TO THOHOYANDOU BUS TERMINUS THEN LEFT INTO TSHANDUKO STREET TO MVUSULUDZO, THOHOYANDOU TAXI RANK.

RETURN JOURNEY

LOADING AT THOHOYANDOU TAXI RANK TO TSHIKHUDINI TAXI RANK USING THE FOLLOWING ROUTES: LOADING AND OFFLOADING: TURN LEFT INTO TSHANDUKO STREET PROCEED TO THOHOYANDOU BUS TERMINUS THEN RIGHT TO THOHOYANDOU TELEPHONE EXCHANGE THEN LEFT TO GREEN VALLEY COMPLEX THEN RIGHT TO BLOCK F PROCEED TO BLOCK G TURN RIGHT AND LEFT INTO R524 PUNDA MALIA ROAD PROCEED TO HOLLYWOOD MOTORS THEN PROCEED TO TSHISELE TO HA DUMASI, HA BUDELI THEN FINALLY PROCEED TO TSHIKHUDINI TAXI RANK.

1) AOLPLPRE14102 2) Tlou Frans Lamola 7307145596088 4	 30300 Shongoane, Lephalale, Waterberg, 0555 Bakone Taxi Association
4) LLPLOLB26066 Transfer of OL6)	5) 1 x 13 (Seating) Gazette Number: APRIL2017 (26 Apr 2017)
7.1.) Proposed List of Routes	

7.1.1.) Minibus taxi-type service

7.1.1.1. Harry Oppenheimer (Aganang Rural) (Origin), Polokwane Rural (Destination) -

brclp7001(520AL35100HA10048278)ROUTE 1

FORWARD JOURNEY

FROM HARRY OPPENHEIMER, DISTRICT CAPRICORN TO IPOPENG TAXI RANK, DISTRICT CAPRICORN VIA: DIBENG, DIBENG ROAD R3385, SEMANENG, SELOLO, SERAPE, SEDIE, KGOMO SCHOOL, NTLOLANE, MAHOAI, MAKWATE,SCHOEMAN, PHOFU-PHETOLE ROAD R3386, MADIETANE, MANAMELA, MAINELENG, SETUMONG, MAMPHULO, SERALANE, BORATAPELO, MAHWAI ,GORDON, RAMALAPA, ZAAIPLAAS TO POLOKWANE INDIAN PLAZA TAXI RANK, DISTRICT CAPRICORN.

RETURN JOURNEY: VIA THE SAME ROUTE IN REVERSE

SUBJECT TO THE CONDITION THAT PASSENGERS MAY LOADED AND OFF-LOADED BETWEEN HARRY OPPENHEIMER AND ZAAIPLAAS AND ONLY OFF-LOADED BETWEEN ZAAIPLAAS AND POLOKWANE INDIAN PLAZA TAXI RANK.

7.1.1.2. Harry Oppenheimer (Aganang Rural) (Origin), Indian centre Polokwane (Pietersburg) (Destination) -BRCLP000000(520AL3520AJY10187299)ROUTE 1

FORWARD JOURNEY

FROM HARRY OPPENHEIMER TO POLOKWANE INDIAN PLAZA TAXI RANK VIA; GILEAD, HWIBI, LEKHURENG, AMBERGATE, KRANSPLAAS, HARRISWISH, EALYDAWN, AURORA, LEWANENG, NORMA A&B, UITKYK 1,2&3, KGATLU, MANKGODI, SCHOENGEZIGHT, ROZENKRANS, SEBOTSE, MAMEHLABE, TIBANE, CHLOE, VLAKFONTEIN, GORDON, IPOPENG TAXI RANK, PROCEED TO SETUMONG, MAMPHULO, MADIETANE, PHOFFU, DIBENG, SELOLO, CHLOE THABANENG, KNOBEL HOSPITAL, AGANANG MUNICIPALITY VIA RAMPURU, CERES SELEPE, MANAMELA, SESHEGO MAGISTRATE, MADIBA PARK AND PROCEED TO POLOKWANE INDIANPLAZA TAXI RANK.

RETURN JOURNEY VIA THE SAME ROUTE IN REVERSE.

SUBJECT TO THE CONDITION THAT PASSENGERS MAY BE LOADED AND OFF-LOADED BETWEEN HARRY OPPENHEIMER AND CHLOE ON THE FORWARD AND RETURN JOURNEY, BUT ONLY OFF-LOADING BETWEEN AGANANG MUNICIPALITY AND POLOKWANE INDIAN PLAZA TAXI RANK.

ALTERNATIVE

FROM HARRY OPPENHEIMER TO POLOKWANE INDIAN PLAZA TAXI RANK VIA; GILEAD, HWIBI, LEKHURENG, AMBERGATE, KRANSPLAAS, HARRISWISH, EARLYDAWN, SCHOENGEZIGHT, ROZENKRANS, BOSLAAGTE, TIBANE, VLAKFONTEIN, GORDON, IPOPENG TAXI RANK, ZAAIPLAAS, LEPOTLAKO ON D19 ROAD VIA;WESTENBURG AND PROCEED TO INDIAN PLAZA TAXI RANK.

RETURN JOURNEY VIA THE SAME ROUTE IN REVERSE.

SUBJECT TO THE CONDITION THAT PASSENGERS MAY BE OFF-LOADED BETWEEN LEPOTLAKO AND POLOKWANE.

7.1.1.3. ipopeng (Aganang Rural) (Origin), Knobel Hospital (Aganang Rural) (Destination) -BRCLP1213140(520AL4520AD800187301)ROUTE 2

FORWARD JOURNEY

FROM IPOPENG TAXI RANK TO AGANANG MUNICIPALITY OFFICES VIA; TIBANE, GORDON, RAMALAPA, VLAKFONTEIN, KGOROSHI, SETSHABA, AGANANG MUNICIPALITY OFFICES AND PROCEED TO KNOBEL HOSPITAL.

RETURN JOURNEY VIATHE SAME ROUTE IN REVERSE.

SUBJECT TO THE CONDITION THAT NO LOADING FROM KGOROSHI AND GA-SETSHABA ON THE FORWARD AND RETURN JOURNEY

7.1.1.4. Gilead (Aganang Rural) (Origin), Bochum magistrates offices (Blouberg Rural) (Destination) -BRCLP987650(520AL2520AOE10187302)ROUTE 3

FORWARD JOURNEY

FROM GILEAD TO BOCHUM TAXI RANK VIA; SESHEGO, GILEAD ROAD, TIBANEFONTEIN, PROSPECT, BOSLAAGTE, MAMEHLABE, SEBOTSE, AMBERGATE, ROZENKRANZ, BURGWAL, UITKYK, KRANSPLAAS, HARRISWICH, KGATLU, EARLY DAWN, COOPERSPARK, SCHOENGEZIGT AND PROCEED TO BOCHUM TAXI RANK. RETURN JOURNEY VIA THE SAME ROUTE IN REVERSE.

SUBJECT TO THE CONDITION THAT PASSENGERS MAY BE LOADED AND OFF-LOADED ALONG THE ROUTE

7.1.1.5. Indian centre Polokwane (Pietersburg) (Origin), Ellisrus Kudu Taxi Rank (Destination) -BRCLP191615(520AJY5100Q510187304)ROUTE 4

FORWARD JOURNEY

FROM POLOKWANE INDIAN PLAZA TAXI RANK DISTRICT CAPRICORN TO ELLISRAS DISTRICT WATERBERG VIA; EXCELSIOR STREET, DAHL STREET, BOK, DEVINISH, MANDELADRIVE, SESHEGO-GILEAD ROAD, BALTIMORE, SHONGOANE AND PROCEED TO ELLISRAS KUDU TAXI RANK.

RETURN JOURNEY VIA THE SAME ROUTE IN REVERSE.

ALTERNATIVE

FROM POLOKWANE INDIAN PLAZA TAXI RANK TO LEPHALALE VIA; EXELSIOR STREET, DAHL, BOK, DEVINISH, MANDELA DRIVE, TURN LEFT INTO WESTENBURG, MATLALA ROAD AND PROCEED STRAIGHT ON D19 ROAD, TURN LEFT AT TIBANE INTO SESHEGO GILEAD ROAD TO LEPHALALE OR TURN LEFT AT STEILOOP AND PROCEED STRAIGHT VIA MARKEN TO LEPHALALALE KUD U TAXI RANK.

RETURN JOURNEY VIA THE SAME ROUTE IN REVERSE.

SUBJECT TO THE CONDITION THAT NO LOADING AND OFF-LOADING BETWEEN POLOKWANE AND MARKEN ON THE FORWARD AND RETURN JOURNEY, BUT LOADING AND OFF-LOADING AT IPOPENG, TIBANE AND GILEAD.

1) AOLPLPRE14103 2) Hendrick Tshimangadzo Mandevu	3) P.O Box 72, Sibasa, Vhembe, 0970 SILOAM-SIBASA
3 5804046022083	TAXI ASSOCIATION
4) LLPLOLB11257 Transfer of OL	5) 1 x 15 (Seating)
6)	Gazette Number: APRIL2017 (26 Apr 2017)

7.1.) Proposed List of Routes

- 7.1.1.) Minibus taxi-type service
- 7.1.1.1. SILOAM TAXI RANK (Origin), Thohoyandou (Thohayandou) (Destination) brclp1000(5001D95209HL00044732)ROUTE ONE

FORWARD JOURNEY

LOADING AT SILOAM HOSPITAL TAXI RANK TO THOHOYANDOU TAXI RANK, USING THE FOLLOWING ROUTES: LOADING AND OFF LOADING: TSHIRENZEHENI, TSHIKOMBANI, MANDALA, FONDWE, KHALAVHA, MATONOLNI, DUTUNI, (MAPITAS), PHIPHIDI, NGULUMBI, MADAMALALA, NGOVELA, SOKOUTENDA, SIBASA TAXI RANK, TURN LEFT TO MPHEPHU STREET, AND PROCEED TO VENDA SUN TURN LEFT AND PROCEED TO VENA TAXI RANK (THOHOYANDOU).

RETURN JOURNEY

LOADING AT VENDA TAXI RANK TO SILOAM HOSPITAL TAXI RANK, USING THE FOLLOWING ROUTES: LOADING AND OFFLOADING TURN RIGHT TO MPHEPHU STREET, SIBASA TAXI RANKS SOKOUTANDA, NGOVELA, MADAMALALA, NGULUMBI, PHIPHIDI, DUTUNI, MANTONDONI, KHALAVHA, FONDWE, MANDALA, TSHIKOMBANI, TSHIRENZEHENI AND PROCEED TO SILOAM HOSPITAL TAXI RANK.

1) AOLPLPRE1410	3 2) MUKHACANA GOLD MONGWE
5	5505135688086
4) LLPLOLB7854	Additional Authority

 P.O BOX 656, NWAMITWA, MOPANI, 0871 NWAMITWA TAXI ASSCOCIATION
 1 x 15 (Seating)
 Gazette Number: APRIL2017 (26 Apr 2017)

7.1.) Proposed List of Routes

6)

7.1.1.) Minibus taxi-type service

7.1.1.1. Nwamitwa (Greater Tzaneen Rural) (Origin), Tzaneen (Destination) - BRCLP1(5209WI5100L700040309)ROUTE ONE

FORWARD JOURNEY

FROM NWAMITWA TAXI RANK MOPANI DISTRICT TO TZANEEN PICK N PAY TAXI RANK MOPANI DISTRICT VIA: TAGANA, LUSHOF, GRAMME, TZANEEN TAXI RANK.

RETURN JOURNEY VIA THE SAME ROUTE IN REVERSE.

SUBJECT TO THE CONDITIONS THAT PASSENGERS MAY BE LOADED AND OFFLOADED ALONG THE ENTIRE ROUTE.

7.1.1.2. Mavele (Greater Tzaneen Rural) (Origin), Tzaneen (Destination) - BRCLP2(5208VN5100L700040310)ROUTE TWO

FORWARD JOURNEY

FROM MAVELE TAXI RANK MOPANI DISTRICT TO TZANEEN PICK AND PAY TAXI RANK MOPANI DISTRICT VIA: MORUDJI VILLAGE, THAPANI, DEERPAK ROAD, MATHOMA, GRAMME, TZANEEN PICK AND PAY TAXI RANK.

RETURN JOURNEY VIA THE SAME ROUTE IN REVERSE.

SUBJECT TO THE CONDITIONS THAT PASSENGERS MAY BE LOADED AND OFFLOADED ALONG THE ENTIRE ROUTE

7.1.1.3. Nwamitwa (Greater Tzaneen Rural) (Origin), Nkowankowa (Greater Tzaneen Rural) (Destination) -BRCLP3(5209WI5208PU00040311)ROUTE THREE

FORWARD JOURNEY

FROM NWAMITWA TAXI RANK MOPANI DISTRICT TO NKOWANKOWA TAXI RANK MOPANI DISTRICT VIA: TAGANA ROAD, TARENTAALRANK, LETABA ESTATE, LETABA HOSPITAL, MADALA STATION, BINZULANI, NKOWANKOWA TAXI RANK.

RETURN JOURNEY VIA THE SAME ROUTE IN REVERSE.

SUBJECT TO THE CONDITIONS THAT PASSENGERS MAY BE LOADED AND OFFLOADED ALONG THE ENTIRE ROUTE

7.1.1.4. Nkambako (Greater Tzaneen Rural) (Origin), Tzaneen (Destination) - BRCLP5(5208VL5100L700040314)ROUTE FIVE

FORWARD JOURNEY

FROM NKAMBAKO TAXI RANK MOPANI DISTRICT TO TZANEEN PICK AND PAY TAXI RNK MOPANI DISTRICT VIA: LUFAFA, TARENTAALRANK, LUSHOF, GRAMME, TZANEEN TAXI RANK.

RETURN JOURNEY VIA THE SAME ROUTE IN REVERSE.

SUBJECT TO THE CONDITIONS THAT PASSENGERS MAY BE LOADED AND OFFLOADED ALONG THE ENTIRE ROUTE

7.1.1.5. Nkambako (Greater Tzaneen Rural) (Origin), Letsitele (Greater Tzaneen Rural) (Destination) -BRCLP6(5208VL5209WJ00040316)ROUTE SIX

FORWARD JOURNEY

FROM NKAMBAKO TAXI RANK MOPANI DISTRICT TO LETSITELE TAXI RANK MOPANI DISTRICT VIA: NWAMITWA SKOP VILLAGE, MUHLUVULELA, GILMOND FIVE, DU ROOI, LETSITELE GARAGE, LETSITELE TAXI RANK.

RETURN JOURNEY VIA THE SAME ROUTE IN REVERSE.

SUBJECT TO THE CONDITIONS THAT PASSENGERS MAY BE LOADED AND OFFLOADED ALONG THE ENTIRE ROUTE

7.1.1.6. Nwamitwa (Greater Tzaneen Rural) (Origin), Lulekani (Greater Tzaneen Rural) (Destination) -BRCLP7(5209WI5209WK00040318)ROUTE SEVEN

FORWARD JOURNEY

FROM NWAMITWA TAXI RANK MOPANI DISTRICT TO LULEKANI TAXI RANK MOPANI DISTRICT VIA: LETSITELE CROSS, GRAVELOTTE, J.C.L. NAMAKGALE CROSS, MAJEJE, LULEKANI TAXI RANK.

RETURN JOURNEY VIA THE SAME ROUTE IN REVERSE.

SUBJECT TO THE CONDITIONS THAT PASSENGERS MAY BE LOADED AND OFFLOADED ALONG THE ENTIRE ROUTE

7.1.1.7. Silwaana (Greater Tzaneen Rural) (Origin), Tzaneen (Destination) - BRCLP8(5209WL5100L700040319)ROUTE EIGHT

FORWARD JOURNEY

FROM SILWANA TAXI RANK MOPANI DISTRICT TO TZANEEN PICK AND PAY TAXI RANK MOPANI DISTRICT VIA: EILAND ROAD, MASALALA, EILAND AVENTURA, JACOB, MIAMI, BOYZZ, MANICKY, LETSITELE CROSS, DUROOI, LUFAFA, TARENTAALRAND, LUSHOF, TZANEEN PICK AND PAY TAXI RANK.

RETURN JOURNEY VIA THE SAME ROUTE IN REVERSE.

SUBJECT TO THE CONDITIONS THAT PASSENGERS MAY BE LOADED AND OFFLOADED ALONG THE ENTIRE ROUTE

7.1.1.8. Block Five (Tzaneen) (Origin), Tzaneen (Destination) - BRCLP12(5209WN5100L700040323)ROUTE TWELVE

FORWARD JOURNEY

FROM BLOCK FIVE TAXI RANK MOPANI DISTRICT TO TZANEEN PICK AND PAY TAXI RANK MOPANI DISTRICT: LUFAFA, TARENTAALRANK, LUSHOF, GRAMME, TAGANA, BUSH VALLEY, MSIPHANI, JOPPI, MAVELE, RUNNYMEDE, RIKHODZO, NYANGELANI, XIHOKO, WALLY, MUHOKO BLOCK 6 & 7, TZANEEN TAXI RANK.

RETURN JOURNEY VIA THE SAME ROUTE IN REVERSE.

SUBJECT TO THE CONDITIONS THAT PASSENGERS MAY BE LOADED AND OFFLOADED ALONG THE ENTIRE ROUTE

7.1.1.9. Nwamitwa (Greater Tzaneen Rural) (Origin), Randburg (Sandton / Rosebank) (Destination) -BRCLP009430(5209WI1205HG10162805)ROUTE THIRTEEN

FORWARD JOURNEY

FROM NWAMITWA TAXI RANK MOPANI DISTRICT IN THE LIMPOPO PROVINCE TO RANDBURG TAXI RANK IN THE GAUTENG PROVINCE VIA THE FOLLOWING ROUTE:TARENTAALRAAND,GRAMME FARM,GEORGE'S VALLEY,HANNESBURG, BOYNE, POLOKWANE, N1, NYL PLAZA TOLL GATE, KRANSKOP TOLL GATE, PRETORIA, JOHANNESBURG PARK STATION AND TO RANDBURG TAXI RANK.

RETURN JOURNEY VIA THE SAME ROUTE IN REVERSE.

SUBJECT TO THE CONDITIONS THAT PASSENGERS MAY BE LOADED AND OFFLOADED FROM THE "A" POINT AND "B" POINT.

7.1.1.1 Nwamitwa Tribal Taxi Rank (Origin), Giyani Taxi Rank (Greater Giyani Rural) (Destination) -NWAMI09(5100RP520AVA00228797)ROUTE NINE

FORWARD JOURNEY

FROM NWAMITWA TAXI RANK MOPANI DISTRICT TO GIYANI TAXI RANK MOPANI DISTRICT USING MSIPHANI, MAVELE,RUNNYMEDE,RIKHOTSO,XIHOKO,BLOCK 7, WALLY, BLOCK 12 MUKHWATSI,DANIEL RABALALELA, DZUMERI, MAGEVA,BAMBENI,SEKHUNYANE,KREMETART INTO GIYANI TAXI RANK NEXT TO OBC.

RETURN JOURNEY VIA THE SAME ROUTE IN REVERSE.

SUBJECT TO THE CONDITIONS THAT NO PASSENGERS MAY BE LOADED AND OFFLOADED BETWEEN SEKHUNYANI AND GIYANI BOTH ON FORWARD AND RETURN JOURNEY.

- 7.2.) Current List of Routes
- 7.2.1.) Minibus taxi-type service
- 7.2.1.1. Block Five (Tzaneen) (Origin), Tzaneen (Destination) BRCLP12(5209WN5100L700040323)ROUTE TWELVE

FORWARD JOURNEY

FROM BLOCK FIVE TAXI RANK MOPANI DISTRICT TO TZANEEN PICK AND PAY TAXI RANK MOPANI DISTRICT: LUFAFA, TARENTAALRANK, LUSHOF, GRAMME, TAGANA, BUSH VALLEY, MSIPHANI, JOPPI, MAVELE,

RUNNYMEDE, RIKHODZO, NYANGELANI, XIHOKO, WALLY, MUHOKO BLOCK 6 & 7, TZANEEN TAXI RANK.

RETURN JOURNEY VIA THE SAME ROUTE IN REVERSE.

SUBJECT TO THE CONDITIONS THAT PASSENGERS MAY BE LOADED AND OFFLOADED ALONG THE ENTIRE ROUTE

0	2) AFHELI JOHANNES RAPHUNGA 3911095292087	3) P.O. BOX 1020, SIBASA, VHEMBE, 0970 SILOAM-SIBASA TAXI ASSOCIATION	
4) LLPLOLB5703 6)	Transfer of OL	5) 1 x 15 (Seating) Gazette Number: APRIL2017 (26 Apr 2017)	
7.1.) Proposed List o 7.1.1.) Minibus taxi-t			
7.1.1.1. SILOAM TA ONE	XI RANK (Origin), Thohoyandou (Thohayan	dou) (Destination) - brclp1000(5001D95209HL00044732)ROUTE	
FORWARD	JOURNEY		
LOADING A DUTUNI, (M	ND OFF LOADING: TSHIRENZEHENI, TSH APITAS), PHIPHIDI, NGULUMBI, MADAMA PHEPHU STREET, AND PROCEED TO VE	DHOYANDOU TAXI RANK, USING THE FOLLOWING ROUTES: HIKOMBANI, MANDALA, FONDWE, KHALAVHA, MATONOLNI, ALALA, NGOVELA, SOKOUTENDA, SIBASA TAXI RANK, TURN NDA SUN TURN LEFT AND PROCEED TO VENA TAXI RANK	
RETURN JC	DURNEY		
AND OFFLC MADAMALA	DADING TURN RIGHT TO MPHEPHU STR	TAL TAXI RANK, USING THE FOLLOWING ROUTES: LOADING EET, SIBASA TAXI RANKS SOKOUTANDA, NGOVELA, TONDONI, KHALAVHA, FONDWE, MANDALA, TSHIKOMBANI, TAL TAXI RANK.	
1) AOLPLPRE14104 2	 MORRIS ELECTRICAL ENT. CC 200507674523 	3) PO BOX 284, POLOKWANE, CAPRICORN, 0700	
 4) not available 6) 	New OL	5) 1 x 15 (Seating) Gazette Number: APRIL2017 (26 Apr 2017)	
7.1.) Proposed List o 7.1.1.) Organised gro			
 7.1.1.1. Polokwane Rural (Origin), Polokwane Rural (Destination) - MABAKANEMM0028(1100HA1100HA00247722)ORGANISED PARTIES ROUTES STAND NO 430, GA-THABA VILLAGE, POLOKWANE MUNICIPALITY – RSA – STAND NO 430, GA-THABA. POLOKWANE MUNICIPALITY Conveyance of organized group from Stand No: 430, Ga-Thaba, Polokwane Municipality to places within the Republic of South Africa and return to the place where the party was picked up in the first instance. Subject to the condition that the conveyance of such a group of passengers shall only be conveyed provided the same party undertakes a forward and return journeys as a unit in the sole mutual purpose of attending one or more of the following: A. A wedding B. A funeral C. A religious gathering D. A sport meeting E. A school or educational trip F. Training G. Promotions H. A picnic or any kind of organized trip and entertainment or recreation and etc. Tariff: as per agreement 			
1) AOLPLPRE14104 4	2) ERIC MIYEN 6104035851082	3) BOX 40/HOSPITAL, ELIM, VHEMBE, 0960 Zoutpansberg TA	
4) LLPLOLB12344	Transfer of OL	5) 1 x 15 (Seating)	

6)

49

Gazette Number: APRIL2017 (26 Apr 2017)

7.1.) Proposed List of Routes

7.1.1.) Minibus taxi-type service

7.1.1.1. Elim-Njakanjaka (Louis Trichardt Rural) (Origin), Louis Trichardt (Destination) brclp1046(5208JD5100C300044895)ROUTE ONE

ELIM TO LOUISTRICHARDT

FORWARD JOUNEY

FROM ELIM TAXI RANK PROCEED ALONG THE FOLLOWING VILLAGES AND FARMERS MPHENI, BEJA PROCEED AND JOIN N1 NORTH TURN RIGHT PROCEED TO MAKHADO LOCATION PROCEED AND TURN RIGHT INTO FIRST STREET AYOB MOTORS AND PROCEED AND TURN LEFT INTO COMMERCIAL STREET AND PROCEED INTO ELTIVILLAS TAXI RANK AND PROCEED INTO ORANGE STREET AND TURN LEFT INTO R524 PUNDA MARIA ROAD PROCEED AND R524 BECOMES SONGOZWEI STREET PROCEED UNTIL BURGER STREET TURN RIGHT AND SHORT RIGHT AGAIN INTO OK BAZAARS TAXI RANK LOADING AND OFFLOADING ALONG THE WAY

RETURN JOURNEY

FROM OK BAZAARS TAXI RANK PROCEED AND TURN RIGHT INTO KRUGER STREET PROCEED AND TURN LEFT INTO SONGOZWI STREET PROCEED AND SONGOZWI R524 PROCEED AND TURN RIGHT INTO ORANGE STREET PROCEED TO ELTIVILLAS TAXI RANK AND PROCEED INTO TURN LEFT PROCEED AND TURN LEFT INTO R576 ELIM ROAD PROCEED ALONG THE FOLLOWING VILLAGES AND FARMS BEJA, MPHENI PROCEED TO ELIM HOSPITAL TAXI RANK LOADING AND OFFLOADING ALONG THE WAY.

RETURN JOURNEY

FROM OK BAZAARS TAXI RANK PROCEED AND TURN RIGHT INTO KRUGER STREET PROCEED AND TURN LEFT INTO SONGOZWI STREET PROCEED AND SONGOZWI R524 PROCEED AND TURN RIGHT INTO ORANGE STREET PROCEED TO ELTIVILLAS TAXI RANK AND PROCEED INTO COMMERICIAL STREET AND TURN RIGHT INTO FIRST STREET PROCEED AND JOINING N1 SOUTH TURN LEFT PROCEED AND TURN LEFT INTO R576 ELIM ROAD PROCEED ALONG THE FOLLOWING VILLAGES AND FARMS BEJA, MPHENI PROCEED TO ELIM HOSPITAL TAXI RANK LOADING AND OFFLOADING ALONG THE WAY.

7.1.1.2. Mashamba (Louis Trichardt Rural) (Origin), Louis Trichardt (Destination) - brclp1049(5208LH5100C300044902)ROUTE FOUR

MASHAMBA VILLAGE TO LOUISTRICHARDT

FORWARD JOURNEY

FROM MASHAMBA VILLAGE TAXI RANK PROCEED UNTIL R576 GIYANI ROAD TURN LEFT AND PROCEED ALONG THE FOLLOWING VILLAGES GHAVANI, MBOKOTA, SHIRLEY, WATERVAL PROCEED TO ELIM HOSPITAL TAXI RANK AND PROCEED TO MPHENI, BEJA PROCEED AND JOIN N1 NORTH TURN RIGHT PROCEED AND TURN RIGHT INTO FIRST STREET PROCEED AND JOIN N1 NORTH TURN RIGHT PROCEED AND TURN RIGHT INTO FIRST STREET PROCEED AND TURN LEFT INTO COMMERCIAL STREET PROCEED INTO ELTIVILLAS TAXI RANK PROCEED INTO ORANGE STREET PROCEED AND TURN LEFT INTO R524 PROCEED R524 BECOMES SONGOZWI STREET PROCEED INTO BURGHER STREET AND TURN RIGHT SHORT RIGHT INTO OK BAZAARS TAXI RANK LOADING AND OFF LOADING ALONG THE WAY.

RETURN JOURNEY

FROM OK BAZAARS TAXI RANK TURN RIGHT PROCEED AND TURN LEFT INTO SONGOZWI STREET PROCEED SONGOZWI BECOMES R524 PROCEED AND TURN RIGHT INTO ORANGE STREET PROCEED TO ELTIVILLAS TAXI RANK PROCEED INTO COMMERCIAL STREET PROCEED AND TURN RIGHT INTO FIRST STREET AND TURN LEFT INTO N1 SOUTH PROCEED AND TURN LEFT INTO R576 ELIM ROAD ALONG THE FOLLOWING VILLAGES BEJA, MPHENI, ELIM TAXI RANK LOADING

1) AOLPLPRE1410	4 2) MASHUDU PHILLICE MUGURU	3) MAKWARELA EXT 3, THOHOYANDOU, VHEMBE,
6	7603080888088	0950
not available	Additional Vehicle	5) 1 x 22 (Seating)
6)		Gazette Number: APRIL2017 (26 Apr 2017)

7.1.) Proposed List of Routes

7.1.1.) Scholar Transport

7.1.1.1. Makwarela (Thohayandou) (Origin), Thohoyandou (Thohayandou) (Destination) -GFDX(5209HT5209HL00188057)CONVEYANCE OF SCHOLARS FROM MAKWARELA EXT 3 TO THOHOYANDOU

UNIVERSITY OF VENDA VIA THE FOLLOWING SCHOOLS:TSHIKEVHA CHRISTIAN SCHOOL,TSHEDZA COMPREHENSIVE SCHOOL,PROGRESSIVE SCHOOL,TSHILUVHI SCHOOL THE VEHICLE WILL BE STATIONED AT MAKWARELA EXT 3,LOADING AND OFFLOADING IN THE MORNING AND AFTERNOON

1) AOLPLPRE14104 9	2) NDIMANDI TRANSPORT 2014/047396/07	3) PO BOX 2418, MALAMULELE, VHEMBE, 0982	
 4) not available 6) 	New OL	5) 1 x 22 (Seating) Gazette Number: APRIL2017 (26 Apr 2017)	
7.1.) Proposed List of 7.1.1.) Scholar Tran			
PROJECTS THEN PRO	(1208NH1208NQ00247743)SCHOLAR - C	Rural) (Destination) - NDIMANDI TRANSPORT AND DNVEYANCE OF SCHOLARS FROM GANDLANANI AT 06H00 L AT 06H20,MAHLAHLE COMBINED SCHOOL AT 50.	
	FROM HOLLY ROSARY SCHOOL AT 14H3 BANGENI PRIMARY SCHOOL AT 15H00 A	0 THEN PPROCEED TO MAHLAHLE COMBINED SCHOOL AT ND BACK TO GANDLANANI VILLAGE.	
7.1.2.) Organised g	roup		
TRANSPOR WITHIN TH AFRICA AN CONVEYAN RETURN JO FOLLOWIN	RT(1208N41208N400247742)ORĠANISED ULAMELA MUNICIPALITY IN VHEMBE D ID RETURN TO WHERE THE PARTY WAS NCE OF SUCH GROUP OF PASSENGERS DURNEY WITH SOLE MUTUAL PURPOSE	Iral) (Destination) - NDIMANDI ORGANISED - CONVEYANCE OF ORGANISED GROUP FROM ANY POINT ISTRICT TO PLACES WITHIN THE REPUBLIC OF SOUTH PICKED,SUBJECT TO THE CONDITION THAT THE SHALL ONLY BE CONVEYED IF THEY TAKE FOWARD AND OF ATTENDING ONE OR MORE OF THE _S,SCHOOL TRIPS AND ANY KIND OF ORGANISED	
1) AOLPLPRE14105	5 2) MOLEPO WILSON NGOBENI 3806215179083	 1531 Zone 3, SESHEGO, CAPRICORN, 0742 Seshego/Polokwane Association 	
4) LLPLOLB6670 6)	Additional Authority	5) 1 x 15 (Seating) Gazette Number: APRIL2017 (26 Apr 2017)	
7.1.) Proposed List of 7.1.1.) Minibus taxi-			
BRCLP130	olokwane Rural) (Origin), polokwane pick `n 0(520AJW520AJX00047705) ' POLOKWANE TAXI ASSOCIATION.	pay taxi rank (Pietersburg) (Destination) -	
ROUTE 1.			
FORWARD	JOURNEY		
DISTRICT (NGWAKO F LEBOGA S MANDELA LEGAE LA POLOKWA	CAPRICORN VIA: HELEN JOSEPH STREE RAMALEPE, FREEDOM DRIVE, NEW ERA TREET, ALF MAKALENG STREET, MASHI DRIVE, CHRIS HANI DRIVE, SOLOMON M BATHO, EXTENSION 44, DISTENENG, LU NE CITY, VERMUKULIET STREET, LADAN	I TO POLOKWANE PICK 'N PAY TAXI RANK, POLOKWANE T, RIVER CROSS STREET, HECTOR PETERSON STREET, DRIVE, KHENSANI DRIVE, BRAAMFISCHER DRIVE,RE A VINI,DITLOU DRIVE,OLIVER TAMBO STREET, NELSON AHLANGU STREET, SESHEGO HOSPITAL,MADIBA PARK, THULI PARK, EXTENSION 29, LESEDI PARK, R521, NA, WITKLIP STREET, SCHOEMAN STREET, POLOKWANE EET, POLOKWANE PICK 'N PAY TAXI RANK.	

ROUTE 1.1.

FROM THE INDIAN SHOPPING COMPLEX TAXI RANK, POLOKWANE TO POLOKWANE INTERNATIONAL AIRPORT, SOUTH AFRICAN BREWERY VIA EXCELSIOR STREET, MARKET STREET, LANDDORS MAREE STREET, VELDSPRAAT STREET, OUTSPAN STREET, DE VILLIERS, LANE, DE WET DRIVE, GENERAL DE LA REY, GENERAL VILJOEN, POTGIETER STREET, DIAZ STREET, MAGAZYN STREET, PIETERSBURG STREET, VANDER STEL STREET, HOSPITAL STREET.

ROUTE 1.2

FROM SESHEGO PLAZA SHOPPING COMPLEX TAXI RANK, DISTRICT CAPRICORN TO MMOTONG WA PEREKISI VILLAGE AT NKOTSANA SHOPPING COMPLEX TAXI RANK VIA NEW ERA ROAD.

RETURN JOURNEY: VIA THE SAME ROUTE IN REVERSE.

SUBJECT TO THE FOLLOWING CONDITIONS: PASSENGERS MAY BE LOADED AND OFFLOADED ALONG THE ENTIRE ROUTE.

7.1.1.2. seshego (Polokwane Rural) (Origin), Mall of the North taxi rank (polokwane) (Destination) -BRCLP0305060(520AJW520B5T00169984)ROUTE 2

FORWARD JOURNEY

2.1

FROM SESHEGO USING POLOKWANE DRIVE,LUTHULI PARK, EXTENSION 29 AND 69, LESEDI PARK,MAHLASEDI 1 AND 2,TURN RIGHT INTO WITKLIP STREET, TURN RIGHT INTO VEMUKULEIT STREET,TURN LEFT INTO LANDROS-MAREE, TURN RIGHT INTO VELDSPAAT STREET,TURN LEFT INTO MUNNIK AVENUE AND PROCEED TO MALL OF THE NORTH.

RETURN JOURNEY VIA THE SAME ROUTE IN REVERSE.

SUBJECT TO THE CONDITION THAT PASSENGERS WILL BE LOADED AND OFF-LOADED ALONG THE WAY ON THE FORWARD AND RETURN JOURNEY.

2.2

FROM SESHEGO EXTENSION 71,73,75,76 AND 40 VIA MATLALA ROAD,RISSIK STREET,TURN RIGHT INTO POTGIETER STREET,TURN LEFT INTO JORISSEN STREET,TURN LEFT INTO MUNNIK AVENUE AND PROCEED TO MALL OF THE NORTH. (LOADING AND OFFLOADING ALONG THE WAY)

RETURN JOURNEY FROM MALL OF THE NORTH, JOINING MUNNIK AVENUE, TURN RIGHT INTO JORISSEN STREET, TURN RIGHT INTO POTGIETER STREET, TURN LEFT INTO DEVENISH STREET AND PROCEED TO SESHEGO EXTENSION 71, 73, 75, 76, AND 40 TAXI RANK. (LOADING AND OFF-LOADING ALONG THE WAY)

2.3

FROM INDIAN CENTRE SHOPPING COMPLEX TAXI RANK TO MALL OF THE NORTH VIA POLOKWANE INTERNATIONAL AIRPORT AND SAB, TURN LEFT INTO EXCELSIOR, TURN LEFT INTO MARKET STREET, TURN RIGHT JOINING LANDROS MAREE STREET, TURN LEFT INTO POLOKWANE INTERNATIONAL AIRPORT, SAB, TURN RIGHT INTO VELDSPAAT STREET, TURN LEFT INTO MUNNIK AVENUE AND PROCEED TO MALL OF THE NORTH. (LOADING AND OFF-LOADING ALONG THE WAY)

RETURN JOURNEY VIA THE SAME ROUTE IN REVERSE.

2.4

FROM INDIAN CENTRE SHOPING COMPLEX TAXI RANK TO MALL OF THE NORTH, TURN LEFT INTO EXCELSIOR STREET, TURN LEFT INTO MARKET STREET, TURN RIGHT INTO LANDROS MAREE STREET, TURN LEFT INTO POLOKWANE INTERNATIONAL AIRPORT, TURN RIGHT INTO LANDROS MAREE STREET VIA SAB, TURN RIGHT INTO VELDSPAAT STREET, TURN LEFT INTO MUNNIK AVENUE, PROCEED TO MALL OF THE NORTH.

RETURN JOURNEY VIA THE SAME ROUTE IN REVERSE

SUBJECT TO THE CONDITION THAT PASSENGERS WILL BE LOADED AND OFF-LOADED ON THE FORWARD AND RETURN JOURNEY.

ALTERNATIVE ROUTE (RETURN JOURNEY)

FROM MALL OF THE ,TURN RIGHT INTO MUNNIK AVENUE,TURN RIGHT INTO VELDSPAAT STREET,TURN LEFT INTO OUTSPAN STREET,TURN LEFT INTO DE VILLERS LANE,TURN RIGHT INTO DE-WET LANE,TURN LEFT INTO DE MEER STREET,TURN LEFT INTO HILLARY STREET,TURN LEFT INTO GENERAL DE LARAY,TURN RIGHT INTO GENERAL VELJOEN,TURN RIGHT INTO POTGIETER STREET,TURN LEFT INTO DIAZ STREET,TURN RIGHT INTO MAGAZYN STREET,TURN RIGHT INTO VAN DER STEL STREET, JOINING PLEIN STREET,TURN RIGHT INTO HOSPITAL STREET,TURN LEFT INTO LANDROS MARE STREET,TURN RIGHT INTO EXCELSIOR STREET AND PROCEED TO INDIAN CENTRE COMPLEX TAXI RANK.

(SUBJECT TO THE CONDITION THAT PASSENGERS WILL BE LOADED AND OFF-LOADED ALONG THE WAY)

2.5

No. 40855 761

FROM PICK AND PAY TAXI RANK, JOIN CHURCH STREET, TURN LEFT INTO RISSIK STREET, TURN RIGHT INTO POTGIETER STREET, TURN LEFT INTO JORISSEN STREET, TURN LEFT INTO MUNNIK AVENUE AND PROCEED TO MALL OF THE NORTH TAXI RANK.

RETURN JOURNEY, TURN RIGHT INTO MUNNIK AVENUE, TURN RIGHT INTO JORISSEN STREET, TURN RIGHT INTO CHURCH STREET PROCEED TO PICK AND PAY TAXI RANK.

SUBJCT TO THE CONDITION THAT PASSENGERS WILL BE LOADED AND OFF-LOADED ALONG THE WAY.

7.2.) Current List of Routes

7.2.1.) Minibus taxi-type service

7.2.1.1. seshego (Polokwane Rural) (Origin), polokwane pick `n pay taxi rank (Pietersburg) (Destination) -BRCLP1300(520AJW520AJX00047705) SESHEGO/ POLOKWANE TAXI ASSOCIATION.

ROUTE 1.

FORWARD JOURNEY

FROM SESHEGO TOWNSHIP DISTRICT CAPRICORN TO POLOKWANE PICK 'N PAY TAXI RANK, POLOKWANE DISTRICT CAPRICORN VIA: HELEN JOSEPH STREET, RIVER CROSS STREET, HECTOR PETERSON STREET, NGWAKO RAMALEPE, FREEDOM DRIVE, NEW ERA DRIVE, KHENSANI DRIVE, BRAAMFISCHER DRIVE, REA LEBOGA STREET, ALF MAKALENG STREET, MASHININI,DITLOU DRIVE,OLIVER TAMBO STREET, NELSON MANDELA DRIVE, CHRIS HANI DRIVE, SOLOMON MAHLANGU STREET, SESHEGO HOSPITAL,MADIBA PARK, LEGAE LA BATHO, EXTENSION 44, DISTENENG, LUTHULI PARK, EXTENSION 29, LESEDI PARK, R521, POLOKWANE CITY, VERMUKULIET STREET, LADANNA, WITKLIP STREET, SCHOEMAN STREET, POLOKWANE RING ROUTE, BODENSTEIN STREET, CHURCH STREET, POLOKWANE PICK 'N PAY TAXI RANK.

ROUTE 1.1.

FROM THE INDIAN SHOPPING COMPLEX TAXI RANK, POLOKWANE TO POLOKWANE INTERNATIONAL AIRPORT, SOUTH AFRICAN BREWERY VIA EXCELSIOR STREET, MARKET STREET, LANDDORS MAREE STREET, VELDSPRAAT STREET, OUTSPAN STREET, DE VILLIERS, LANE, DE WET DRIVE, GENERAL DE LA REY, GENERAL VILJOEN, POTGIETER STREET, DIAZ STREET, MAGAZYN STREET, PIETERSBURG STREET, VANDER STEL STREET, HOSPITAL STREET.

ROUTE 1.2

FROM SESHEGO PLAZA SHOPPING COMPLEX TAXI RANK, DISTRICT CAPRICORN TO MMOTONG WA PEREKISI VILLAGE AT NKOTSANA SHOPPING COMPLEX TAXI RANK VIA NEW ERA ROAD.

RETURN JOURNEY: VIA THE SAME ROUTE IN REVERSE.

SUBJECT TO THE FOLLOWING CONDITIONS: PASSENGERS MAY BE LOADED AND OFFLOADED ALONG THE ENTIRE ROUTE.

1) AOLPLPRE14106 2) NKHENSANI LILLY NTIMBANI 3 7403070461081

4) LLPLOLB8267 Transfer of OL

6)

 PO BOX 4570, PHALABORWA, MOPANI, 1390 Twananani Taxi Association
 1 x 14 (Seating) Gazette Number: APRIL2017 (26 Apr 2017)

7.1.) Proposed List of Routes

7.1.1.) Minibus taxi-type service

7.1.1.1. Phalaubeni (Greater Giyani Rural) (Origin), Giyani (Greater Giyani Rural) (Destination) -BRCLP0209(5208KJ5209WR10048381)ROUTE TWO

FORWARD JOURNEY

FROM PHALAWUBENI TAXI RANK MOPANI DISTRICT TO GIYANI TAXI RANK MOPANI DISTRICT VIA: MBAULA, MAKHUBA, MISHIYANI, KHEYI, GUWELA, SHIKHUMBA, SHAWELA, NKOMO A, B,C, , NGOVE, KREMETART, GIYANI TAXI RANK.

RETURN JOURNEY VIA THE SAME ROUTE IN REVERSE.

SUBJECT TO THE CONDITIONS THAT PASSENGERS MAY BE LOADED AND OFFLOADED ALONG THE ENTIRE ROUTE

7.1.1.2. Giyani (Greater Giyani Rural) (Origin), Lulekani (Ba-Phalaborwa Rural) (Destination) -BRCLP0202(5208KJ5209WR10048388)ROUTE THREE

FORWARD JOURNEY

FROM GIYANI TAXI RANK MOPANI DISTRICT TO LULEKANI TAXI RANK MOPANI DISTRICT VIA: KREMETART, NGOBE, , NKOMO A, B, & C, SHAWELA, SHIKHUMBA, SAVULANI, MAKHUBA, MBAWULA, SILWANI, LETABA RANCH, NAMAKGALE, LULEKANI TAXI RANK.

RETURN JOURNEY VIA THE SAME ROUTE IN REVERSE.

SUBJECT TO THE CONDITIONS THAT PASSENGERS MAY BE LOADED OFFLOADED ALONG THE ENTIRE ROUTE.

1) AOLPLPRE14107 2) NGWAKO LESLEY MAHLANE	3) P.O.BOX4047, GA-KGAPANE, MOPANI, 0838
2 8603046066083	
4) not available New OL	5) 1 x 13 (Seating)
6)	Gazette Number: APRIL2017 (26 Apr 2017)

7.1.) Proposed List of Routes

7.1.1.) Charter service

7.1.1.1. Motsinoni (Greater Letaba Rural) (Origin), Motsinoni (Greater Letaba Rural) (Destination) -MOPHLANE1720(1208QE1208QE00247741)CONVEYANCE OF CHARTER SERVICE

FROM:MOTSINONI VILLAGE HOUSE NO:1720 KGAPANE IN GREATER LETABA MUNICIPALITY WITHIN MOPANI DISTRICT LIMPOPO PROVINCE TO ALL PLACES WITHIN THE REPUBLIC OF SOUTH AFRICA AND RETURN, SUBJECT TO THE CONDITION THAT THE CONVEYANCE OF SUCH A GROUP MAY ONLY BE UNDERTAKEN PROVIDED THE SAME PARTY UNDERTAKES THE FORWARD AND RETURN JOURNEY AS A UNIT WITH THE SOLE MUTUAL PURPOSE OF ATTENDING ONE OR MORE OF THE FOLLOWING: FUNERALS, WEDDING, CHURCH CONFERENCES, SPORTS ACTIVITIES, POLITICAL GATHERINGS, EDUCATIONAL TOURS, PICNINCS/ENTERTAINMENT.

	AOLPLPRE 9	,	ENG MATSHWENE 7801280269089	EVELYN 3) PO BOX 348, 1	HORNHILL, POLOKWANE, 0882	
4)	not available	e New OL		5) 1 x 15 (Seating)	
6)				Gazette Number:	APRIL2017 (26 Apr 2017)	
7.1	1.) Organi .1.1. Ga-Di kg122 514 M POLC Conve Reput condit a forw A. A B. A C. A D. A F. T G. H	kgale (Polokwane R (1208GR1208GR00 (ANTHEDING GA-D KWANE MUNICIPA eyance of organized blic of South Africa a ion that the conveya ard and return journ A wedding A funeral A religious gathering A sport meeting A school or educatio Training Promotions	1247751)ÕRĜANISE IKGALE, POLOKWA LITY group from House 5 ind return to the plac ince of such a group eys as a unit in the s	14 Mantheding Ga-Dikgale P e where the party was picked of passengers shall only be	514 MANTHEDING GA-DIKGALE, olokwane Municipality to places within the lup in the first instance. Subject to the conveyed provided the same party undertakes ing one or more of the following:	

1) AOLPLPRE14110 2) CHOSHANE VICTOR MOGOBA 0 8103255818084 3) PRIVATE BAG X35, CHUENESPOORT, CHUENESPOORT, 0745 Ikageng

4) LLPLOLB29703 Additional Authority

6)

5) 1 x 15 (Seating) Gazette Number: APRIL2017 (26 Apr 2017)

7.1.) Proposed List of Routes

7.1.1.) Minibus taxi-type service

7.1.1.1. Mafefe (Lepelle-Nkumpi Rural) (Origin), Lebowakgomo (Lepelle-Nkumpi Rural) (Destination) brclp780(52093852097V00048090)ROUTE 1

FROM MAFEFE VILLAGE KAPPA TAXI RANK DISTRICT CAPRICORN TO LEBOWAKGOMO UNIT A TAXI RANK DISTRICT CAPRICORN VIA DUBLIN, GA MAMPA, GA MADIBA, MAHLATJANE, RAMONWANE, MATHABATHA VILLAGES OF MPHANENG, LEKGWARENG, MADILELELENG 1 & 2, AND GA- MAKGOBA, LEPOROGONG, SHUSHUMELA, MPOBANA STATION, MASHITE CROSS, PHALAKWANE, BOLOPA, PODUNGWANE 1 & 2, METRO CROSS, LEBOWAKGOMO SHOW GROUNDS, MAMAOLO, LEBOWAKGOMO UNIT TAXI RANK

RETURN VIA THE SAME ROUTE IN REVERSE

SUBJECT TO THE RESTRICTION THAT NO PASSENGERS BE LOADED AT LEPOROGONG TAXI RANK ON BOTH THE FORWARD AND RETURN JOURNEYS

7.1.1.2. Mafefe (Lepelle-Nkumpi Rural) (Origin), Polokwane Rural (Destination) - brclp781(5209385100HA10048091)ROUTE 2

FROM MAFEFE VILLAGE KAPPA TAXI RANK DISTRICT CAPRICORN TO POLOKWANE PICK A PAY TAXI RANK, POLOKWANE DISTRICT CAPRICORN VIA DUBLUN, GA MAMPA, GA MADIBA, MAHLATJANE, RAMONWANE, MPHAANENG, LEKGWARENG, MADILELENG 1 & 2, MAKGOBA, JOIN R37 TO POLOKWANE, SHUSHUMELA, THEN PROCEED DIRECT TO POLOKWANE TOWN-CHURCH STREET, EXCELSIOR STREET, PAUL KRUGER STREET AND POLOKWANE PICK 'N PAY TAXI RANK

RETURN JOURNEY: VIA THE SAME ROUTE IN REVERSE

SUBJECT TO THE CONDITION THAT PASSENGERS MAY BE LOADED AND OFFLOADED FROM KAPPA TAXI RANK TO METRO CROSS AND SUBJECT TO THE RESTRICTION THAT NO PASSENGERS BE PICKED BETWEEN METRO CROSS AND POLOKWANE PICK 'N PAY TAXI RANK

7.1.1.3. Mafefe (Lepelle-Nkumpi Rural) (Origin), Lebowakgomo Unit F Taxi Rank (Destination) -BRCLP293200(5209385100S500209016)ROUTE 1

FROM MAFEFE VILLAGE KAPPA TAXI RANK DISTRICT CAPRICORN TO LEBOWAKGOMO UNIT A TAXI RANK DISTRICT CAPRICORN VIA DUBLIN, GA MAMPA, GA MADIBA, MAHLATJANE, RAMONWANE, MATHABATHA VILLAGES OF MPHANENG, LEKGWARENG, MADILELELENG 1 & 2, AND GA- MAKGOBA, LEPOROGONG, SHUSHUMELA, MPOBANA STATION, MASHITE CROSS, PHALAKWANE, BOLOPA, PODUNGWANE 1 & 2, METRO CROSS, LEBOWAKGOMO SHOW GROUNDS, MAMAOLO, LEBOWAKGOMO UNIT TAXI RANK

RETURN VIA THE SAME ROUTE IN REVERSE

SUBJECT TO THE RESTRICTION THAT NO PASSENGERS BE LOADED AT LEPOROGONG TAXI RANK ON BOTH THE FORWARD AND RETURN JOURNEYS

ALTERNATIVE

MAFEFE/MATHABATHA TO LEBOWA-KGOMO ZONE F TAXI RANK

FROM MAFEFE VILLAGE KAPPA TAXI RANK TO LEBOWA-KGOMO UNIT F TAXI RANK VIA DUBLIN, GA-MAMPA, GA-MADIBA, MAHLATJANE, RAMONWANE,MATHABATHA VILLAGES OF MPHANENG, LEKGWARENG,MADILELENG 1&2, AND GA-MAKGOBA,LEPOROGONG,SHUSHUMELA,MPOBANE STATION,HWELESHANENG, BOLOPA, SEROBANENG, SHOW-GROUND(OFF-LOADING) PROCEED TO LEBOWA-KGOMO HOSPITAL(OFF-LOADING), COMMERCIAL SCHOOL(OFF-LOADING) TO LEBOWAKGOMO UNIT F TAXI RANK.

RETURN JOURNEY VIA THE SAME ROUTE IN REVERSE (NB. NO RETURN TO LEBOWAKGOMO SHOWGROUND)

SUBJECT TO THE CONDITION THAT PASSENGERS MAY BE LOADED FROM UNIT A TAXI RANK ON THE RETURN JOURNEY AND NO PASSENGERS SHOULD BE LOADED ON THE FORWARD JOUNEY AT LEPOROGONG TAXI RANK.

7.2.) Current List of Routes

7.2.1.) Minibus taxi-type service

7.2.1.1. Mafefe (Lepelle-Nkumpi Rural) (Origin), Lebowakgomo (Lepelle-Nkumpi Rural) (Destination) brclp780(52093852097V00048090)ROUTE 1

FROM MAFEFE VILLAGE KAPPA TAXI RANK DISTRICT CAPRICORN TO LEBOWAKGOMO UNIT A TAXI RANK DISTRICT CAPRICORN VIA DUBLIN, GA MAMPA, GA MADIBA, MAHLATJANE, RAMONWANE, MATHABATHA VILLAGES OF MPHANENG, LEKGWARENG, MADILELELENG 1 & 2, AND GA- MAKGOBA, LEPOROGONG, SHUSHUMELA, MPOBANA STATION, MASHITE CROSS, PHALAKWANE, BOLOPA, PODUNGWANE 1 & 2, METRO CROSS, LEBOWAKGOMO SHOW GROUNDS, MAMAOLO, LEBOWAKGOMO UNIT TAXI RANK

RETURN VIA THE SAME ROUTE IN REVERSE

SUBJECT TO THE RESTRICTION THAT NO PASSENGERS BE LOADED AT LEPOROGONG TAXI RANK ON BOTH THE FORWARD AND RETURN JOURNEYS

7.2.1.2. Mafefe (Lepelle-Nkumpi Rural) (Origin), Polokwane Rural (Destination) - brclp781(5209385100HA10048091)ROUTE 2

FROM MAFEFE VILLAGE KAPPA TAXI RANK DISTRICT CAPRICORN TO POLOKWANE PICK A PAY TAXI RANK, POLOKWANE DISTRICT CAPRICORN VIA DUBLUN, GA MAMPA, GA MADIBA, MAHLATJANE, RAMONWANE, MPHAANENG, LEKGWARENG, MADILELENG 1 & 2, MAKGOBA, JOIN R37 TO POLOKWANE, SHUSHUMELA, THEN PROCEED DIRECT TO POLOKWANE TOWN-CHURCH STREET, EXCELSIOR STREET, PAUL KRUGER STREET AND POLOKWANE PICK 'N PAY TAXI RANK

RETURN JOURNEY: VIA THE SAME ROUTE IN REVERSE

SUBJECT TO THE CONDITION THAT PASSENGERS MAY BE LOADED AND OFFLOADED FROM KAPPA TAXI RANK TO METRO CROSS AND SUBJECT TO THE RESTRICTION THAT NO PASSENGERS BE PICKED BETWEEN METRO CROSS AND POLOKWANE PICK 'N PAY TAXI RANK

1) AOLPLPRE14111 2) LESIBA JOHANNES LEGODI	3) P.O. Box 128, Chuenespoort, CAPRICORN, 0745
9 4106175258087	LEBOWAKGOMO TAXI OWNERS ASSOCIATION
4) LLPLOLB7338 Additional Authority	5) 1 x 15 (Seating)
6)	Gazette Number: APRIL2017 (26 Apr 2017)

7.1.) Proposed List of Routes

- 7.1.1.) Minibus taxi-type service
- 7.1.1.1. Lebowakgomo Zone A and Zone F (Origin), Mokopane (Destination) BRCLP001320(5100UI5100S110220789)ROUTE 6

FORWARD JOURNEY

FROM LEBOWAKGOMO ZONE A AND ZONE F TAXI RANK TO MOKOPANE TAXI RANK, USING PADI GARAGE, MOHLAPA GARAGE, LEBOWAKGOMO HOSPITAL, SPECON, WATERBERG FET COLLEGE, S.J VAN DER MERWE TECHNICAL HIGH SCHOOL, METROPOLITAN SHOPPING COMPLEX, LEBOWAKGOMO UNIT F & UNIT B, MAKOTSE VILLAGE, MOTANTANYANA VILLAGE, GA-LEDWABA VILLAGE, DITENENG VILLAGE, MATOME VILLAGE, GA-RAKGWATHA VILLAGE, MATHIBELA VILLAGE, GROOTHOEK HOSPITAL, R518 ROAD TO MOKOPANE, VAN RIEBECK STREET, HOOG STREET, MANDELA DRIVE, CALTEX GARAGE, JOIN MANDELA DRIVE, RUITERWEG TO OK TAXI RANK.

RETURN JOURNEY VIA THE SAME ROUTE IN REVERSE.

SUBJECT TO THE CONDITION THAT PASSENGERS BE LOADED AND OFF-LOADED ON THE FORWARD AND RETURN JOURNEY.

7.1.1.2. Lebowakgomo (Lepelle-Nkumpi Rural) (Origin), polokwane pick `n pay taxi rank (Pietersburg) (Destination) -BRCLP1312(52097V520AJX10047793)ROUTE 1.

FORWARD JOURNEY

FROM LEBOWAKGOMO UNIT A & B DISTRICT CAPRICORN TO POLOKWANE PICK 'N PAY TAXI RANK IN POLOKWANE DISTRICT CAPRICORN VIA PHUTI'S FUNERAL PARLOUR, BRAMLEY BRIDGE, METRO CASH & CARRY, POLOKWANE / BURGERSFORT ROAD, STAANPLAAS, (ALTERNATIVELY FROM LEBOWAKGOMO UNIT F VIA METROPOLITAN PLAZA SHOPPING CENTRE, JANE FURSE / POLOKWANE ROAD, CAPRICORN DISTRICT GOVERNMENT PREMISES, NPDC, MEC RESIDENCE, SEPANAPUDI VILLAGE,) MANGLEMANG, CHUENESPOORT, GA CHUENE VILLAGE, THOGWANENG VILLAGE, FYNBOS, POLOKWANE CITY VIA CHURCH STREET, POLOKWANE PICK 'N PAY TAXI RANK.

RETURN JOURNEY: VIA THE FORWARD ROUTE IN REVERSE.

SUBJECT TO THE CONDITION THAT PASSENGERS MAY BE LOADED AND OFFLOADED ALONG THE ROUTE.

7.1.1.3. Lebowakgomo (Lepelle-Nkumpi Rural) (Origin), Mathibela/Groothoek (Lepelle-Nkumpi Rural) (Destination) -BRCLP1313(52097V5208A300047794)ROUTE 2.

FORWARD JOURNEY

FROM LEBOWAKGOMO UNIT A DISTRICT CAPRICORN TO MATHIBELA VILLAGE TAXI RANK AND GROOTHOEK HOSPITAL DISTRICT CAPRICORN VIA: PADI GARAGE, MOHLAPA GARAGE, LEBOWAKGOMO HOSPITAL, SPECON, LEBOWAKGOMO COMMERCIAL SCHOOL, SJ VAN DER MERWE TECHNICAL HIGH SCHOOL, LEBOWAKGOMO METROPOLITAN SHOPPING COMPLEX, LEBOWAKGOMO UNIT F & B, MAKOTSE VILLAGE, MOTANTANYANE VILLAGE, LEDWABA VILLAGE, DITENENG VILLAGE, MATOME VILLAGE, GA RAKGWATHA VILLAGE, MATHIBELA VILLAGE AND GROOTHOEK HOSPITAL.

RETURN JOURNEY: VIA THE FORWARD ROUTE IN REVERSE.

SUBJECT TO HE CONDITION THAT PASSENGERS MAY BE LOADED AND OFFLOADED ALONG THE ROUTE.

7.1.1.4. Lebowakgomo (Lepelle-Nkumpi Rural) (Origin), Boyne/Moria (Polokwane Rural) (Destination) -BRCLP33991(52097V520AL610163527)ROUTE 4

FORWARD JOURNEY

FROM LEBOWAKGOMO ZONE F(SHOPRITE) TAXI RANK USING PARLIAMENT OFFICES ROAD, SEPANAPUDI VILLAGE, TURN LEFT TO JOIN THE BURGERSFORT-POLOKWANE ROAD VIA CHUENE VILLAGE, TURN RIGHT TO JOIN THE D40-40 ROAD VIA MAJA, MATOBOLE, MOTHIBA, GA-THABA, MMAKATA, DIHLOPHANENG, TURN RIGHT TO SEBJENG, MAROBO, RAMPHERI, TSHEBELA, MAMATSHA, MANKGAILE AND MOUNTAIN VIEW VILLAGES TO St. ENGENAS ZCC AND ZCC MORIA BOYNE.

RETURN JOURNEY VIA THE SAME ROUTE IN REVERSE

SUBJECT TO THE CONDITION THAT NO PASSENGERS MAY BE LOADED AND OFF-LOADED BETWEEN LEBOWAKGOMO AND BOYNE ON THE FORWARD JOURNEY.

ALTERNATIVE ROUTE

FORWAD JOURNEY

FROM LEBOWAKGOMO ZONE A TAXI RANK, TURN RIGHT TO BRAMLEY BRIDGE, TURN LEFT TO METRO MOGODI TO JOIN THE BURGERSFORT-POLOKWANE ROAD VIA MANGLEMANG, MOLAPONG, TO CHUENESPOORT AND TURN RIGHT TO JOIN THE D40-40 ROAD VIA MAJA, MATOBOLE, MOTHIBA, GA-THABA, MMAKATA, DIHLOPHANENG, TURN RIGHT TO SEBJENG, MAROBO, RAMPHERI, TSHEBELA, MAMATSHA, MANKGAILE, AND MOUTAIN VIEW VILLAGES TO St.ENGENAS ZCC AND ZCC MORIA BOYNE.

RETURN JOURNEY VIA THE SAME ROUTE IN REVERSE

SUBJECT TO THE CONDITION THAT NO PASSENGERS MAY BE LOADED AND OFF-LOADED BETWEEN BOYNE AND LEBOWAKGOMO ZONE A ON THE RETURN JOURNEY.

7.1.1.5. Lebowakgomo (Lepelle-Nkumpi Rural) (Origin), Mall of the North taxi rank (polokwane) (Destination) -BRCLP005670(52097V520B5T10169907)ROUTE 5

FORWARD JOURNEY

FROM LEBOWA-KGOMO USING ROAD R37 JOINING CHURCH STREET PROCEED TO PICK AND PAY TAXI RANK(OFF-LOADING), TURN INTO CHURCH STREET, TURN LEFT INTO JORISSEN STREET, TURN LEFT INTO MUNNIK EVENUE(GIYANE ROAD)AND PROCEED INTO MALL OF THE NORTH TAXI RANK.

ALTERNATIVE ROUTE FROM LEBOWA-KGOMO TO MALL OF THE NORTH.

FROM LEBOWA-KGOMO USING ROAD R37 TURN RIGHT INTO ROAD R81(N1 PRETORIA)TURN RIGHT INTO MUNNIK AVENUE AND PROCEED TO MALL OF THE NORTH.

RETURN JOURNEY TO (LEBOWA-KGOMO)

FROM MALL OF THE NORTH TAXI RANK, TURN RIGHT INTO MUNNIK AVENUE, TURN LEFT INTO NI ROAD PROCEED AND TURN LEFT INTO ROAD R37, PROCEED TO THOGWANENG, STAANPLAAS, MANGLEMANG, TURN RIGHT INTO METRO ROAD AND TURN RIGHT INTO PRAMLEY AND PROCEED TO LEBOWA-KGOMO TAXI RANK.

RETURN JOURNEY TO (PICK AND PAY)

FROM MALL OF THE NORTH TAXI RANK TURN INTO MUNNIK AVENUE, TURN RIGHT INTO JORISSEN STREET, TURN RIGHT INTO CHURCH STREET PROCEED TO PICK AND PAY TAXI RANK

NO LOADING AND OFF-LOADING ALONG THE WAY

7.1.1.6. Lebowakgomo (Lepelle-Nkumpi Rural) (Origin), Atok (Fetakgomo Rural) (Destination) -BRCLP91093(52097V5208YC10201312)ROUTE 3

FORWARD JOURNEY

FROM LEBOWAKGOMO ZONE A TAXI RANK, TURN TO BRAMLEY BRIDGE. TURN LEFT TO METRO MOGODI AND TURN RIGHT TO JOIN THE BURGERSFORT ROAD AND PROCEED STRAIGHT TO PODUNGWANE ZCC AND PODUNGWANE ST ENGENAS(DROP/PICK-UP),LEPOROGONG AND PROCEED TO ATOK TAXI RANK.OFF-LOADING AND LOADING.

RETURN JOURNEY VIA THE SAME ROUTE IN REVERSE.

ALTERNATIVE

FROM LEBOWAKGOMO ZONE F(SHOPRITE)TURN RIGHT AT THE ROBOT TO S.J VAN DER MERWE SCHOOL,LEBOWAKGOMO HOSPITAL,LEBOWAKGOMO ZONE A, BRAMLEY BRIDGE. TURN LEFT TO METRO MOGODI AND TURN RIGHT TO JOIN THE BURGERSFORT ROAD AND PROCEED STRAIGHT TO PODUNGWANE ZCC AND PODUNGWANE ST ENGENAS(DROP/PICK-UP),LEPOROGONG AND PROCEED TO ATOK TAXI RANK.OFF-LOADING AND LOADING.

RETURN JOURNEY VIA THE SAME ROUTE IN REVERSE.

7.2.) Current List of Routes

- 7.2.1.) Minibus taxi-type service
- 7.2.1.1. Lebowakgomo (Lepelle-Nkumpi Rural) (Origin), polokwane pick `n pay taxi rank (Pietersburg) (Destination) -BRCLP1312(52097V520AJX10047793)ROUTE 1.

FORWARD JOURNEY

FROM LEBOWAKGOMO UNIT A & B DISTRICT CAPRICORN TO POLOKWANE PICK 'N PAY TAXI RANK IN POLOKWANE DISTRICT CAPRICORN VIA PHUTI'S FUNERAL PARLOUR, BRAMLEY BRIDGE, METRO CASH & CARRY, POLOKWANE / BURGERSFORT ROAD, STAANPLAAS, (ALTERNATIVELY FROM LEBOWAKGOMO UNIT F VIA METROPOLITAN PLAZA SHOPPING CENTRE, JANE FURSE / POLOKWANE ROAD, CAPRICORN DISTRICT GOVERNMENT PREMISES, NPDC, MEC RESIDENCE, SEPANAPUDI VILLAGE,) MANGLEMANG, CHUENESPOORT, GA CHUENE VILLAGE, THOGWANENG VILLAGE, FYNBOS, POLOKWANE CITY VIA CHURCH STREET, POLOKWANE PICK 'N PAY TAXI RANK.

RETURN JOURNEY: VIA THE FORWARD ROUTE IN REVERSE.

SUBJECT TO THE CONDITION THAT PASSENGERS MAY BE LOADED AND OFFLOADED ALONG THE ROUTE.

7.2.1.2. Lebowakgomo (Lepelle-Nkumpi Rural) (Origin), Mathibela/Groothoek (Lepelle-Nkumpi Rural) (Destination) -BRCLP1313(52097V5208A300047794)ROUTE 2.

FORWARD JOURNEY

FROM LEBOWAKGOMO UNIT A DISTRICT CAPRICORN TO MATHIBELA VILLAGE TAXI RANK AND GROOTHOEK HOSPITAL DISTRICT CAPRICORN VIA: PADI GARAGE, MOHLAPA GARAGE, LEBOWAKGOMO HOSPITAL, SPECON, LEBOWAKGOMO COMMERCIAL SCHOOL, SJ VAN DER MERWE TECHNICAL HIGH SCHOOL, LEBOWAKGOMO METROPOLITAN SHOPPING COMPLEX, LEBOWAKGOMO UNIT F & B, MAKOTSE VILLAGE, MOTANTANYANE VILLAGE, LEDWABA VILLAGE, DITENENG VILLAGE, MATOME VILLAGE, GA RAKGWATHA VILLAGE, MATHIBELA VILLAGE AND GROOTHOEK HOSPITAL.

RETURN JOURNEY: VIA THE FORWARD ROUTE IN REVERSE.

SUBJECT TO HE CONDITION THAT PASSENGERS MAY BE LOADED AND OFFLOADED ALONG THE ROUTE.

7.2.1.3. Lebowakgomo (Lepelle-Nkumpi Rural) (Origin), Atok (Fetakgomo Rural) (Destination) -BRCLP91093(52097V5208YC10201312)ROUTE 3

FORWARD JOURNEY

FROM LEBOWAKGOMO ZONE A TAXI RANK , TURN TO BRAMLEY BRIDGE. TURN LEFT TO METRO MOGODI AND TURN RIGHT TO JOIN THE BURGERSFORT ROAD AND PROCEED STRAIGHT TO PODUNGWANE ZCC AND PODUNGWANE ST ENGENAS(DROP/PICK-UP),LEPOROGONG AND PROCEED TO ATOK TAXI RANK.OFF-LOADING AND LOADING.

RETURN JOURNEY VIA THE SAME ROUTE IN REVERSE.

ALTERNATIVE

FROM LEBOWAKGOMO ZONE F(SHOPRITE)TURN RIGHT AT THE ROBOT TO S.J VAN DER MERWE SCHOOL,LEBOWAKGOMO HOSPITAL,LEBOWAKGOMO ZONE A, BRAMLEY BRIDGE. TURN LEFT TO METRO MOGODI AND TURN RIGHT TO JOIN THE BURGERSFORT ROAD AND PROCEED STRAIGHT TO PODUNGWANE ZCC AND PODUNGWANE ST ENGENAS(DROP/PICK-UP),LEPOROGONG AND PROCEED TO ATOK TAXI RANK.OFF-LOADING AND LOADING.

RETURN JOURNEY VIA THE SAME ROUTE IN REVERSE.

1) AOLPLPRE14113	2) Gladys Molobanyana Mohlala	3) P O BOX 1110,	Sekhukhune, Sekhukhune, 1124
3	7606100452082	Sekhukhune Ta	xi Association
4) LLPLOLB59558 6)	Transfer of OL	5) 1 x 15 (Seating) Gazette Number:	APRIL2017 (26 Apr 2017)

7.1.) Proposed List of Routes

- 7.1.1.) Minibus taxi-type service
- 7.1.1.1. Jane Furse (Makhuduthamaga Rural) (Origin), Mphanama (Makhuduthamaga Rural) (Destination) -BRCLP08001(52095E520ALT00048749)ROUTE 2

FROM JANE FURSE TAXI RANK DISTRICT SEKHUKHUNE TO MPHANAMA CROSS DISTRICT SEKHUKHUNE VIA MARULANENG, SEGOLO, RADINGWANA, AND MPHANAMA TAXI RANK, RETURN JOURNEY VIA THE SAME ROUTE IN REVERSE

SUBJECT TO THE CONDITION THAT PASSENGERS MAY BE LOADED AND OFF LOADED ALONG THE ENTIRE ROUTES

7.1.1.2. Jane Furse (Makhuduthamaga Rural) (Origin), Lydenburg (Lydenburg) (Destination) -BRCLP199990(52095E8200XJ10189820)ROUTE 4

FORWARD JOURNEY

FROM JANE FURSE TAXI RANK TO LYDENBURG TAXI RANK USING MORETSELE, MOKGANE, MAPHOPHA, RANTHO, MASHA, MALEKANE TURN LEFT AT ROOIBRIDGE ROAD ON R555 AND TURN RIGHT AT PHEPHENG T-JUNCTION TO KAALKFONTEIN, SHAGA, BOSCHFONTEIN, ROOIKRANS AND PROCEED TO LYDENBURG TAXI RANK.

RETURN JOURNEY VIA THE SAME ROUTE IN REVERSE

SUBJECT TO THE CONDITION THAT PASSENGERS BE LOADED AND OFF-LOADED ALONG THE ROUTE ADDING TSHEHLWANENG ON THE RETURN JOURNEY.

7.1.1.3. Jane Furse (Makhuduthamaga Rural) (Origin), Apel (Fetakgomo Rural) (Destination) -BRCLP20543(52095E5208YE10191481)ROUTE 3


FROM JANE FURSE TAXI RANK DISTRICT SEKHUKHUNE TO APEL TAXI RANK (GA-NKOANA) DISTRICT SEKHUKHUNE VIA THE FOLLOWING AREAS OR VILLAGES:MORETSELE, TSHEHLWANENG, SCHOONOORD, MALEGALE,GA-ORIA, SEROKA, MATSHILABELA, MOHLALETSE, NCHABELENG AND TO APEL TAXI RANK(GA-NKWANA).

RETURN JOURNEY VIA THE SAME ROUTE IN REVERSE.

SUBJECT TO THE CONDITION THAT PASSENGERS BE LOADED AND OFF-LOADED ALONG THE ENTIRE ROUTE ON THE FORWARD AND RETURN JOURNEY.

CONTINUES ON PAGE 770 - PART 7

This gazette is also available free online at www.gpwonline.co.za



3) PO BOX 320, DUIWELSKLOOF, MOPANI, 0835

Gazette Number: APRIL2017 (26 Apr 2017)

Rotterdam Taxi Association

5) 1 x 15 (Seating)

- 1) AOLPLPRE14115 2) MICHAEL MLAMBO 6610205296080
- 3
- 4) LLPLOLB8355 Amendment of Route
- 6)

7.1.) Proposed List of Routes

- 7.1.1.) Minibus taxi-type service
- 7.1.1.1. Blinkwater (Greater Giyani Rural) (Origin), Giyani (Greater Giyani Rural) (Destination) -BRCLP16(5208SA5208KJ00040327)ROUTE ONE

BLINKWATER TO GIYANI

FROM ROTTERDAM TAXI RANK LOAD UNTIL BLINKWATER TAXI RANK AND OFFLOAD AND LOAD TO GIYANI VIA XIMAWUSA, NOBLEHOEK, PHIKELA, NDENGEZA A, NDENGEZA BLOCK C AND BABANGU AND LOAD ONLY AND BABANGU. JOIN THE ELIM GIYANI ROAD AND PROCEED VIA WHILE OFF LOADING ONLY, HLANEKI, HLANEKI MINE AND FARMS, MASWANGANYI, BODE, DZINGIDZINGI AND ABBATTOIR, JOIN MOOKETSI GIYANI ROAD AND PROCEED TO TZANEEN CROSS AND KREMERTART AND OFF LOAD ONLY. FROM KREMERTART PROCEED TO MASINGA RANK AND OFFLOAD AND LOAD. RETURN THE SAME ROUTE.

7.1.1.2. Rotterdam (Greater Giyani Rural) (Origin), Giyani (Greater Giyani Rural) (Destination) -BRCLP17(5209WO5208KJ00040328)ROUTE ONE

FORWARD JOURNEY

FROM ROTTERDAM TAXI RANK MOPANI DISTRICT TO GIYANI TAXI RANK MOPANI DISTRICT VIA: OLIFANTSHOEK, TIYANI RANK, MAGORO, NTSHUXI, NDHENGEZA RDP HOUSES, MIDLE LETABA DAM, BABANGU, HLANEKI, HLANEKI MINE AND FARMS, MASWANGANYI, BODE, DZINGIDZINGI, ABBOTTOIR, KREMETART, MASINGITA RANK.

ALTERNATIVE ROUTE

FROM ROTTERDAM TAXI RANK MOPANI DISTRICT TO GIYANI TAXI RANK MOPANI DISTRICT VIA: XIMAWUSA, NOBLEHOEK, PHIKELA, NDENGEZA A, NDENGEZA BLOCK C AND BABANGU HLANEKI, HLANEKI MINE AND FARMS, MASWANGANYI, BODE, DZINGIDZINGI AND ABBATTOIR, KREMERTART MASINGITA RANK.

RETURN JOURNEY VIA THE SAME ROUTE IN REVERSE.

SUBJECT TO THE CONDITIONS THAT PASSENGERS MAY BE LOADED UNTIL BABANGU AND OFFLOADED ALONG THE ENTIRE ROUTE

7.1.1.3. Rotterdam (Greater Giyani Rural) (Origin), Duiwelskloof (Duiwelskloof) (Destination) -BRCLP18(5209WO52099L10040329)ROUTE TWO

FORWARD JOURNEY

FROM ROTTERDAM TAXI RANK MOPANI DISTRICT TO DUIWELSKLOOF MOPANI DISTRICT VIA: BLINKWATER, MAPALLE, JAHTPAD, BRAANBOONTJIES, WITKRANS, MODJADJIE CROSS (36) TROPHY MOTORS AND DUIWELSKLOOF TAXI RANK.

RETURN JOURNEY VIA THE SAME ROUTE IN REVERSE.

SUBJECT TO THE CONDITIONS THAT PASSENGERS MAY BE LOADED UNTIL BLINKWATER AND DUIWELSKLOOF TAXI RANK AND OFFLOADED ALONG THE ENTERE ROUTE.

7.1.1.4. Blinkwater (Greater Giyani Rural) (Origin), Rotterdam (Greater Giyani Rural) (Destination) -BRCLP21(5208SA5209WO00040332)ROUTE THREE

FORWARD JOURNEY

FROM BLINKWATER MOPANI DISTRICT TO ROTTERDAM TAXI RANK MOPANI DISTRICT.

RETURN JOURNEY VIA THE SAME ROUTE IN REVERSE.

SUBJECT TO THE CONDITIONS THAT PASSENGERS MAY BE LOADED AND OFFLOADED ALONG THE ENTIRE ROUTE

- 7.2.) Current List of Routes
- 7.2.1.) Minibus taxi-type service
- 7.2.1.1. Blinkwater (Greater Giyani Rural) (Origin), Giyani (Greater Giyani Rural) (Destination) -BRCLP16(5208SA5208KJ00040327)ROUTE ONE

BLINKWATER TO GIYANI

FROM ROTTERDAM TAXI RANK LOAD UNTIL BLINKWATER TAXI RANK AND OFFLOAD AND LOAD TO GIYANI VIA XIMAWUSA, NOBLEHOEK, PHIKELA, NDENGEZA A, NDENGEZA BLOCK C AND BABANGU AND LOAD ONLY AND BABANGU. JOIN THE ELIM GIYANI ROAD AND PROCEED VIA WHILE OFF LOADING ONLY, HLANEKI, HLANEKI MINE AND FARMS, MASWANGANYI, BODE, DZINGIDZINGI AND ABBATTOIR, JOIN MOOKETSI GIYANI ROAD AND PROCEED TO TZANEEN CROSS AND KREMERTART AND OFF LOAD ONLY. FROM KREMERTART PROCEED TO MASINGA RANK AND OFFLOAD AND LOAD. RETURN THE SAME ROUTE.

7.2.1.2. Blinkwater (Greater Giyani Rural) (Origin), Rotterdam (Greater Giyani Rural) (Destination) -BRCLP21(5208SA5209WO00040332)ROUTE THREE

FORWARD JOURNEY

FROM BLINKWATER MOPANI DISTRICT TO ROTTERDAM TAXI RANK MOPANI DISTRICT.

RETURN JOURNEY VIA THE SAME ROUTE IN REVERSE.

SUBJECT TO THE CONDITIONS THAT PASSENGERS MAY BE LOADED AND OFFLOADED ALONG THE ENTIRE ROUTE

1) AOLPI 6	LPRE14115	5 2) KHANA HARRY SANGA 5711135		NORTHAM, WATERBERG, 0360 XI ASSOCIATION
4) LLPLC	DLB14505	Additional Authority	5) 1 x 15 (Seating	3)
6)			Gazette Number:	APRIL2017 (26 Apr 2017)
,	posed List o linibus taxi-	of Routes type service		
		nabazimbi Rural) (Origin), Rustenburg (5201J86204YI10048935)FORWARD		n) -
	ROUTE 1			
		ORTHAM TAXI RANK, DISTRICT WAT VEST PROVINCE) VIA: JOIN R510 RC		
	RETURN	JOURNEY: VIA THE SAME ROUTE IN	REVERSE	
		nabazimbi Rural) (Origin), Dikweipi (Ma (5201J862012P10048992)ROUTE 2	ankwe-Madikwe Rural) ([Destination) -
	FORWARI	D JOURNEY		
		RTHAM TAXI RANK, DISTRICT WAT ID, CROSS RAILWAY LINE, SANDFO EIPI .		
	RETURN	JOURNEY : VIA THE SAME ROUTE II	N REVERSE	
		nabazimbi Rural) (Origin), Sefikile (Mai (5201J86201J610048993)ROUTE 3	nkwe-Madikwe Rural) (D	estination) -
l	FORWARD	JOURNEY		
		RTHAM TAXI RANK, DISTRICT WATE DENTER SEFIKILE TAXI RANK	RBERG TO SEFIKLE TA	AXI RANK VIA: JOIN R510 ROAD, TURN

RETURN JOURNEY: VIA THE SAME ROUTE IN REVERSE

7.1.1.4. Northam (Thabazimbi Rural) (Origin), Ramokokastad (Mankwe-Madikwe Rural) (Destination) -Brclp11103(5201J86201JD10048994) ROUTE 4

FORWARD JOURNEY

FROM NORTHAM TAXI RANK, DISTRICT WATERBERG TO RAMOKOKA STAD VIA: JOIN ROAD TO BRITZ, RAMOKOKA/ PHADI, TURN RIGHT, PROCEED TO MOGORONG VILLAGE, JOIN PHADI ROAD, TURN RIGHT TO ROMOKOKA STAD. RETURN JOURNEY: VIA THE SAME ROUTE IN REVERSE

7.1.1.5. Northam (Thabazimbi Rural) (Origin), Timela (Thabazimbi) (Destination) - Brclp11104(5201J8520AM900048998)ROUTE

FORWARD JOURNEY

FROM NORTHAM TAXI RANK, DISTRICT WATERBERG TO TIMELA MINE TAXI RANK VIA: R510 ROAD NORTH TO TIMELA MINE TAXI RANK.

RETURN JOURNEY: VIA THE SAME ROUTE IN REVERSE

7.1.1.6. Northam (Thabazimbi Rural) (Origin), Northarm Platinum Mine (Thabazimbi) (Destination) -Brclp11105(5201J8520AMJ00048999)ROUTE 6

FORWARD JOURNEY

FROM NORTHAM TAXI RANK, DISTRICT WATERBERG TO NORTHAM PLATINUM MINE VIA: JOIN R510 ROAD, PROCEED AND TURN RIGHT AND LEFT TO THE HOSTEL AND TO THE TAXI RANK.

RETURN JOURNEY: VIA THE SAME ROUTE IN REVERSE

7.1.1.7. Northam (Thabazimbi Rural) (Origin), Schilpadnest (Thabazimbi) (Destination) -Brclp11106(5201J8520AMA00049000)ROUTE 7

FORWARD JOURNEY

FROM NORTHAM TAXI RANK, DISTRICT WATERBERG TO SCHILPADNEST VIA: JOIN R510 ROAD TO NORTH PASS CHROMITE, TURN RIGHT AND PROCEED TO SCHILPADNEST.

RETURN JOURNEY: VIA THE SAME ROUTE IN REVERSE

7.1.1.8. Northam (Thabazimbi Rural) (Origin), Dichaba (Thabazimbi) (Destination) -Brclp11107(5201J8520AMB00049001)ROUTE 8

FORWARD JOURNEY

FROM NORTHAM TAXI RANK, DISTRICT WATERBERG TO DICHABA VIA: JOIN R510 ROAD, SMATCHBLOCK PLATINUM MINE, TURNLEFT AND LEFT AGAIN UNTIL MLANTJE HOSTEL, RETHABILE VILLAGE AND TO DICHABA.

RETURN JOURNEY: VIA THE SAME ROUTE IN REVERSE

7.1.1.9. Northam (Thabazimbi Rural) (Origin), PARK CITY MAIN TAXI RANK (Johannesburg) (Destination) -BRCLP767620(5201J81000Z710200028)ROUTE 9

FORWARD JOURNEY

FROM NORTHARM/PRETORIA/JOHANNESBURG

FROM NORTHAM TAXI RANK TURN RIGHT ALONG BOTHA STREET AND TURN RIGHT TO BRITS/NORTHAM ROAD, PROCEED TO CROCODILE RIVER, JOIN R511 PROCEED TO BRITS TAXI RANK OFF-LOADING/LOADING,PROCEED WITH R511 JOIN R514 TO HERCULES,PROCEED TO BOSMAN TAXI RANK OFF-LOADING AND LOADING,TURN TO CHURCH STREET PASS ATTREDGEVILLE AND PROCEED UNTIL R511 PROCEED ON R511 TO DIEPSLOOT TURN LEFT AND PROCEED TO MIDRAND ROAD PROCEED ON AND TURN RIGHT TO N1,TURN LEFT TO M31 JOE SLOVO ROAD, TURN RIGHT INTO LOUIS BOTHA AVENUE, TURN LEFT INTO CLAIM STREET, TURN RIGHT INTO NOORD STREET, OFF-LOADING AND LOADING. RETURN JOURNEY VIA THE SAME ROUTE IN REVERSE.

SUJECT TO THE CONDITION THAT PASSENGERS BE OFF-LOADED AND LOADED AT BOSMAN ONLY ON THE RETURN JOURNEY.

ALTERNATIVE ROUTE TURN LEFT FROM N1 TO R511 HARTEBEESPOORTDAM PROCEED TO SCHOEMANVILLE PROCEED WITH R511 TO NORTHAM.

7.1.1.1 Northam (Thabazimbi Rural) (Origin), Zeerust (Destination) - NORTHAM12(5201J86100N510225146)ROUTE 11

FORWARD JOURNEY

LOADING FROM NORTHAM TAXI RANK TURN RIGHT INTO BOTHA STREET TURN LEFT INTO D1235 ROAD, PROCEED TO R510 ROAD TO RUSTENBURG THROUGH SANDFONTEIN VILLAGE, TURN RIGHT AT MOGWASE INDUSTRIES AND PASS THROUGH MOGWASE TOWNSHIP, JOIN R556, TURN RIGHT AT BOSHOEK TOWN, PROCEED THROUGH TLOKWENG AND PELLA VILLAGES TURN RIGHT, PROCEED AND TURN LEFT AND AGAIN TURN RIGHT PROCEED TO SWATRUGGENS, PROCEED TO WEVEDACHT TAXI RANK IN ZEERUST.OFF-(LOADING AND LOADING).

RETURN JOURNEY VIA THE SAME ROUTE IN REVERSE.

SUBJECT TO THE CONDITION THAT NO PASSENGERS WILL BE LOADED AND OFF-LOADED ALONG THE WAY

7.1.1.1 Northam (Thabazimbi Rural) (Origin), Umtata (Destination) - NORTHAM13(5201J83100LI10225149)ROUTE 12

FORWARD JOURNEY

LOADING FROM NORTHAM VIA RUSTENBURG, DERBY, VENTERSDORP, KLERKSDORP, ORKNEY, BOTHAVILLE, WELKOM, THEUNISSEN, BRANDFORT, BLOEMFONTEIN, READERSBURG, SMITHFIELD, WEPENAAR, ROUCVILLE, ZASTRON, ALUWAL NORTH, STRKSPRUIT, LADYCREY, BARKLEY EAST ELLIOT, NGCOBO, DUTYWA, UMTATA TO MAQANDULI TAXI RANK.

ALTERNATIVE

FROM NORTHAM VIA BRITS, HARTEBEESPOORT, DIEPSLOOT, TURN LEFT TO MIDRAND, JOIN N1 ANDJOIN N3 TOWARSD HEIDELBURG, DE HOEK, WILLIARS, WARDEN, HARRISMITH, PIETERMARITZBURG, RICHMOND, XHOPO, MZIMKHULU, KOKSTAD FLAGSTAD TO LUSIKISIKI UNCEDO TAXI RANK, OFF-LOADING, PROCEED TOMOUNT AYLIFT, MOUNT FRERE, QHUMBU UMTATA TOWARDS N2 VIEDGESVILLE TURN LEFT AND PROCEED TO MQANDULI TAXI RANK. (OFF-LOADING AND LOADING)

RETURN JOURNEY VIA THE SAME ROUTE IN REVERSE.

7.1.1.1 Northam (Thabazimbi Rural) (Origin), Ga-Kgapane Taxi Rank (Destination) -NORTHAM14(5201J85100XX10226028)ROUTE 13

FORWARD JOURNEY

FROM NORTHAM TAXI RANK AT 21 BOTHA STREET TURN RIGHT AND PROCEED TO D1235 THEN TURN RIGHT AND PROCEED UNTIL 5511 THEN AT R511, TURN LEFT PROCEED TO BELABELA, MODIMOLLE PROCEED WITH NI TOLL ROAD AND ALTERNATIVE R101 TO POLOKWANE TO 36, DIKGALE, SEKGOPO, MOOKETSI AND TURN LEFT AT MODJADJI CROSS, MOOIPLAAS AND TURN AT MALATJIE GARAGE TO GA-KGAPANE TAXI RANK. (OFF-LOADING AND LOADING)

RETURN JOURNEY VIA THE SAME ROUTE IN REVERSE.

- 7.2.) Current List of Routes
- 7.2.1.) Minibus taxi-type service
- 7.2.1.1. Northam (Thabazimbi Rural) (Origin), Rustenburg (Rustenburg) (Destination) -Brclp11111(5201J86204YI10048935)FORWARD JOURNEY

ROUTE 1

FROM NORTHAM TAXI RANK, DISTRICT WATERBERG TO RUSTENBURG (NORTH WEST PROVINCE) VIA: JOIN R510 ROAD TO RUSTENBURG TAXI RANK.

RETURN JOURNEY: VIA THE SAME ROUTE IN REVERSE

7.2.1.2. Northam (Thabazimbi Rural) (Origin), Dikweipi (Mankwe-Madikwe Rural) (Destination) -Brclp11101(5201J862012P10048992)ROUTE 2

FORWARD JOURNEY

FROM NORTHAM TAXI RANK, DISTRICT WATERBERG TO DIKWEIPI VIA: R510 ROAD, CROSS RAILWAY LINE, SANDFONTEIN, WELGEVAL, LEROME TO DIKWEIPI .

RETURN JOURNEY : VIA THE SAME ROUTE IN REVERSE

7.2.1.3. Northam (Thabazimbi Rural) (Origin), Sefikile (Mankwe-Madikwe Rural) (Destination) -Brclp11102(5201J86201J610048993)ROUTE 3

FORWARD JOURNEY

FROM NORTHAM TAXI RANK, DISTRICT WATERBERG TO SEFIKLE TAXI RANK VIA: JOIN R510 ROAD, TURN RIGHT AND ENTER SEFIKILE TAXI RANK

RETURN JOURNEY: VIA THE SAME ROUTE IN REVERSE

7.2.1.4. Northam (Thabazimbi Rural) (Origin), Ramokokastad (Mankwe-Madikwe Rural) (Destination) -Brclp11103(5201J86201JD10048994) ROUTE 4

FORWARD JOURNEY

FROM NORTHAM TAXI RANK, DISTRICT WATERBERG TO RAMOKOKA STAD VIA: JOIN ROAD TO BRITZ, RAMOKOKA/ PHADI, TURN RIGHT, PROCEED TO MOGORONG VILLAGE, JOIN PHADI ROAD, TURN RIGHT TO ROMOKOKA STAD. RETURN JOURNEY: VIA THE SAME ROUTE IN REVERSE

7.2.1.5. Northam (Thabazimbi Rural) (Origin), Timela (Thabazimbi) (Destination) - Brclp11104(5201J8520AM900048998)ROUTE 5

FORWARD JOURNEY

FROM NORTHAM TAXI RANK, DISTRICT WATERBERG TO TIMELA MINE TAXI RANK VIA: R510 ROAD NORTH TO TIMELA MINE TAXI RANK.

RETURN JOURNEY: VIA THE SAME ROUTE IN REVERSE

7.2.1.6. Northam (Thabazimbi Rural) (Origin), Northarm Platinum Mine (Thabazimbi) (Destination) -Brclp11105(5201J8520AMJ00048999)ROUTE 6

FORWARD JOURNEY

FROM NORTHAM TAXI RANK, DISTRICT WATERBERG TO NORTHAM PLATINUM MINE VIA: JOIN R510 ROAD, PROCEED AND TURN RIGHT AND LEFT TO THE HOSTEL AND TO THE TAXI RANK.

RETURN JOURNEY: VIA THE SAME ROUTE IN REVERSE

7.2.1.7. Northam (Thabazimbi Rural) (Origin), Schilpadnest (Thabazimbi) (Destination) -Brclp11106(5201J8520AMA00049000)ROUTE 7

FORWARD JOURNEY

FROM NORTHAM TAXI RANK, DISTRICT WATERBERG TO SCHILPADNEST VIA: JOIN R510 ROAD TO NORTH PASS CHROMITE, TURN RIGHT AND PROCEED TO SCHILPADNEST.

RETURN JOURNEY: VIA THE SAME ROUTE IN REVERSE

7.2.1.8. Northam (Thabazimbi Rural) (Origin), Dichaba (Thabazimbi) (Destination) -Brclp11107(5201J8520AMB00049001)ROUTE 8

FORWARD JOURNEY

FROM NORTHAM TAXI RANK, DISTRICT WATERBERG TO DICHABA VIA: JOIN R510 ROAD, SMATCHBLOCK PLATINUM MINE, TURNLEFT AND LEFT AGAIN UNTIL MLANTJE HOSTEL, RETHABILE VILLAGE AND TO DICHABA.

RETURN JOURNEY: VIA THE SAME ROUTE IN REVERSE

1) AOLPLPRE14115 2) MASIA PATRICK PHATUDI	3) P O BOX 109, SENOAMOKGOPE, SENOAMOKGOPE,
8 7508045445082	0815 Sekgosese Taxi Association
4) LLPLOLB7038 Transfer of OL	5) 1 x 15 (Seating)
6)	Gazette Number: APRIL2017 (26 Apr 2017)

7.1.) Proposed List of Routes

7.1.1.) Minibus taxi-type service

7.1.1.1. Soekmekaar (Polokwane Rural) (Origin), ModjadjisklooF (Destination) - BRCLP1306(520AK15100O910047733)ROUTE 1.

FROM SOEKMEKAAR TAXI RANK DISTRICT CAPRICORN TO MODJADJISKLOOF TAXI RANK DISTRICT MOPANI VIA R36, SOEKMEKAAR PROVINCIAL TRAFFIC STATION, GOUD PLAAS, MOOKETSI, BRAND BONTJIES, BOTHA STREET, AND LEFT INTO MODJADJISKLOOF TAXI RANK.

RETURN JOURNEY: VIA THE SAME ROUTE IN REVERSE.

SUBJECT TO THE CONDITION THAT PASSENGERS MAY BE LOADED AND OFFLOADED ALONG THE ROUTE.

7.1.1.2. Mamaila (Polokwane Rural) (Origin), Soekmekaar (Polokwane Rural) (Destination) -BRCLP1307(520AK1520AK200047734)ROUTE 2.

FROM MAMAILA WHOLESALERS TAXI RANK DISTRICT CAPRICORN TO SOEKMEKAAR TAXI RANK DISTRICT CAPRICORN VIA CHABELANG VILLAGE, ITIRELENG VILLAGE, THAKGALANE VILLAGE, MAGISTRATE OFFICE, VIA SEKGOSESE, AND IN TO SOEKMEKAAR TAXI RANK .

RETURN JOURNEY: VIA THE SAME ROUTE IN REVERSE.

SUBJEC TO THE CONDITION THAT PASSENGERS MAY BE LOADED AND OFFLOADED ALONG THE ROUTE.

7.1.1.3. Mamaila (Polokwane Rural) (Origin), Indian centre Polokwane (Pietersburg) (Destination) -BRCLP1308(520AK1520AJY00047735)ROUTE THREE

FORWARD ROUTE

FROM MAMAILA WHOLESALERS TAXI RANK DISTRICT MOPANI TO POLOKWANE ORIENTAL PLAZA TAXI RANK DISTRICT CAPRICORN VIA CHABELANG VILLAGE, ITIRELENG VILLAGE, THAKGALANE VILLAGE, MAGISTRATE OFFICE, VIA SEKGOSESE, AND IN TO SOEKMEKAAR TAXI RANK, INTO R36, NTHABISENG, TURN LEFT TO MOKGANYA, MOKOMENE, RAMATJOWE, BOTLOKWA HEALTH CENTRE, TURN LEFT INTO N1 INTO LANDROS MARE, TURN RIGHT INTO EXCELSIOR, TURN RIGHT INTO ORIENTAL PLAZA. NO LOADING BETWEEN MACHAKA AND MOKOMENE VILLAGES

RETURN ROUTE

FROM ORIENTAL PLAZA TAXI RANK IN POLOKWANE TO MAMAILA WHOLESALERS TAXI RANK. TURN LEFT INTO EXCELSIOR STREET, TURN LEFT INTO MARKET, TURN RIGHT INTO N1, TURN RIGHT INTO MATO TO BOTLOKWA HEALTH CENTRE, THROUGH RAMATJOWE, MOKOMENE, MOKGANYA, TURN RIGHT TO NTHABISENG, TURN LEFT INTO R36, TURN RIGHT INTO SOEKMEKAAR TAXI RANK, SEKGOSESE, MAGISTRATE OFFICE, THAKGALANE VILLAGE, CHABELANG VILLAGE AND MAMAILA WHOLESALERS TAXI RANK. NO LOADING BETWEEN MACHAKA AND MOKOMENE VILLAGES

7.1.1.4. Soekmekaar (Polokwane Rural) (Origin), Louis Trichardt (Destination) - BRCLP1309(520AK15100C310047736)ROUTE 4.

FROM SOEKMEKAAR TAXI RANK DISTRICT CAPRICORN TO MAKHADO ELTIVILLAS SHOPPING COMPLEX TAXI RANK DISTRICT VHEMBE VIA ROAD R36, N1 NORTH, BANDELIERKOP, LALAPANZI HOTEL, ADAMS APPLE HOTEL, MAKHADO TOWN, RISSK STREET, ELTIVILLAS SHOPPING COMPLEX TAXI RANK. RETURN JOURNEY: VIA THE FORWARD JOURNEY IN REVERSE.

SUBJECT TO THE CONDITION THAT PASSENGERS MAY BE LOADED AND OFFLOADED ALONG THE ROUTE.

7.1.1.5. Mamaila (Polokwane Rural) (Origin), Louis Trichardt (Louis Trichardt) (Destination) -BRCLP1310(520AK252081O10047737)ROUTE 5.

FROM MAMAILA VILLAGE DISTRICT CAPRICORN TO MAKHADO TOWN ELTIVILLAS SHOPPING COMPLEX TAXI RANK DISTRICT VHEMBE VIA SERENI VILLAGE, MASHAMBA VILLAGE, ELIM HOSPITAL, N1 SOUTH INTO MAKHADO TOWN, RISSIK STREET, ELTIVILLAS SHOPPING COMPLEX TAXI RANK.

RETURN JOURNEY: VIA THE FORWARD ROUTE IN REVERSE.

SUBJECT TO THE CONDITION THAT PASSENGERS MAY BE LOADED AND OFFLOADED ALONG THE ROUTE.

7.1.1.6. Mamaila (Polokwane Rural) (Origin), ModjadjisklooF (Destination) - BRCLP1311(520AK25100O910047738)ROUTE 6.

FROM MAMAILA VILLAGE DISTRICT CAPRICORN TO MODJADJISKLOOF TAXI RANK DISTRICT MOPANI VIA SENWAMOKGOPE VILLAGE, LEMONDOKOP VILLAGE, BONGANI, R81, MOOKETSI, R36, BRANDBONTJIES, MODJADJISKLOOF BOTHA STREET, MODJADJISKLOOF TAXI RANK.

RETURN JOURNEY: VIA THE FORWARD ROUTE IN REVERSE.

7.1.1.7. Mamaila (Greater Letaba Rural) (Origin), BOSMAN STREET/ DAIRY MALL TAXI RANK (Destination) -BRCLP09801(520BBI1001XR10224739)ROUTE 7

FORWARD JOURNEY

LOADING FROM MAMAILA TAXI RANK, WHOLESALE IN MOPANI DISTRICT PROCEED TO D11 ROAD, JOIN R81 TURN

RIGHT, PASS MOOKETSI GARAGE TURN RIGHT INTO R81 PROCEED STRAIGHT FROM R81 INTO THABO MBEKI STREET

IN POLOKWANE, (SUBJECT TO THE CONDITION THAT NO PASSENGERS BE LOADED AND OFF-LOADED AT MOOKETSE GARAGE, SEKGOPO, DIKGALE, MAKOTOPONG, KOTISHING AND POLOKWANE, PROCEED STRAIGHT INTO R101 ROAD PASS MOKOPANE, MOOKGOPONG, BELA-BELA, OFF-LOADING AT HAMMANSKRAAL TAXI RANK PROCEED STRAIGHT TO PRETORIA VIA STORM VOEL ROAD, TURN LEFT INTOC.R SWART HIGHWAY, TURN RIGHT INTO SOUTPANSBERG ROAD INTOBLOED STREET, TURN LEFT INTO ANDRIES STREET AND TURN RIGHT INTO SCHEIDING STREET, OFFLOADING IN BOSMAN TAXI RANK PROCEED IN JEFF MASEMOLA STREET TURN RIGHT INTO ANDRIES STREET, JOIN R21, OFFLOADING IN OAKMOR STATION, OFFLOADING IN MIDRAND, BEN SCHOEMAN HIGHWAY, TURN LEFT INTO JOE SLOVO, OFFLOADING IN NOORD STREET, TURN RIGHT INTO JEPPE STREET TAXI RANK, NO LOADING IN OAKMOR, MIDRAND, JOHANESBURG AND TURN BACK INTO BEN SCHOEMAN HIGHWAY INTO PRETORIA BOSMAN TAXI RANK. LOADING IN BOSMAN TAXI RANK,

ALTERNATIVE.

LOADING FROM MAMAILA TAXI RANK, WHOLESALE IN MOPANI DISTRICT PROCEED TO D11 ROAD, JOIN R81 TURN

RIGHT, PASS MOOKETSI GARAGE TURN RIGHT INTO R81 PROCEED STRAIGHT FROM R81 INTO THABO MBEKI STREET

IN POLOKWANE, (SUBJECT TO THE CONDITION THAT NO

PASSENGERS BE LOADED AND OFF-LOADED AT MOOKETSE

GARAGE, SEKGOPO, DIKGALE, MAKOTOPONG, KOTISHING AND

POLOKWANE, PROCEED STRAIGHT INTO N1(TOLL ROAD)

OFF-RAMP AT HAMMANSKRAAL AND PROCEED TO HAMMANSKRAAL TAXI RANK PROCEED STRAIGHT TO PRETORIA VIA STORM VOEL ROAD, TURN LEFT INTOC.R SWART HIGHWAY, TURN RIGHT INTO SOUTPANSBERG ROAD

INTOBLOED STREET, TURN LEFT INTO ANDRIES STREET AND TURN RIGHT INTO SCHEIDING STREET, OFFLOADING

IN BOSMA TAXI RANK PROCEED IN JEFF MASEMOLA STREET TURN RIGHT INTO ANDRIES STREET, JOIN R21,OFFLOADING IN OAKMOR STATION,OFFLOADING IN MIDRAND,BEN SCHOEMAN HIGHWAY,TURN LEFT INTO JOE SLOVO,OFFLOADING IN NOORD STREET,TURN RIGHT INTO

JEPPE STREET TAXI RANK,NO LOADING IN OAKMOR, MIDRAND,JOHANESBURG AND TURN BACK INTO BEN SCHOEMAN HIGHWAY INTO PRETORIA BOSMAN TAXI RANK.

LOADING IN BOSMAN TAXI RANK.

RETURN JOURNEY VIA THE SAME ROUTE IN REVERSE.

1) AOLPLPRE14119	2) MOTSHIDI DANIEL MAILULA	 Box 1267, Lebowakgomo, CAPRICORN, 0745
8	5701085257085	LEBOWAKGOMO TAXI OWNERS ASSOCIATION
4) LLPLOLB68670 6)	Additional Authority	5) 1 x 15 (Seating) Gazette Number: APRIL2017 (26 Apr 2017)

7.1.) Proposed List of Routes

7.1.1.) Minibus taxi-type service

7.1.1.1. Lebowakgomo Zone A and Zone F (Origin), Mokopane (Destination) - BRCLP001320(5100UI5100S110220789)ROUTE 6

FORWARD JOURNEY

FROM LEBOWAKGOMO ZONE A AND ZONE F TAXI RANK TO MOKOPANE TAXI RANK, USING PADI GARAGE, MOHLAPA GARAGE, LEBOWAKGOMO HOSPITAL, SPECON, WATERBERG FET COLLEGE, S.J VAN DER MERWE TECHNICAL HIGH SCHOOL, METROPOLITAN SHOPPING COMPLEX, LEBOWAKGOMO UNIT F & UNIT B, MAKOTSE VILLAGE, MOTANTANYANA VILLAGE, GA-LEDWABA VILLAGE, DITENENG VILLAGE, MATOME VILLAGE, GA-RAKGWATHA VILLAGE, MATHIBELA VILLAGE, GROOTHOEK HOSPITAL, R518 ROAD TO MOKOPANE, VAN RIEBECK STREET, HOOG STREET, MANDELA DRIVE, CALTEX GARAGE, JOIN MANDELA DRIVE, RUITERWEG TO OK TAXI RANK.

RETURN JOURNEY VIA THE SAME ROUTE IN REVERSE.

SUBJECT TO THE CONDITION THAT PASSENGERS BE LOADED AND OFF-LOADED ON THE FORWARD AND RETURN JOURNEY.

7.1.1.2. Lebowakgomo (Lepelle-Nkumpi Rural) (Origin), polokwane pick `n pay taxi rank (Pietersburg) (Destination) -BRCLP1312(52097V520AJX10047793)ROUTE 1.

FORWARD JOURNEY

FROM LEBOWAKGOMO UNIT A & B DISTRICT CAPRICORN TO POLOKWANE PICK 'N PAY TAXI RANK IN POLOKWANE DISTRICT CAPRICORN VIA PHUTI'S FUNERAL PARLOUR, BRAMLEY BRIDGE, METRO CASH & CARRY, POLOKWANE / BURGERSFORT ROAD, STAANPLAAS, (ALTERNATIVELY FROM LEBOWAKGOMO UNIT F VIA METROPOLITAN PLAZA SHOPPING CENTRE, JANE FURSE / POLOKWANE ROAD, CAPRICORN DISTRICT GOVERNMENT PREMISES, NPDC, MEC RESIDENCE, SEPANAPUDI VILLAGE,) MANGLEMANG, CHUENESPOORT, GA CHUENE VILLAGE, THOGWANENG VILLAGE, FYNBOS, POLOKWANE CITY VIA CHURCH STREET, POLOKWANE PICK 'N PAY TAXI RANK.

RETURN JOURNEY: VIA THE FORWARD ROUTE IN REVERSE.

SUBJECT TO THE CONDITION THAT PASSENGERS MAY BE LOADED AND OFFLOADED ALONG THE ROUTE.

7.1.1.3. Lebowakgomo (Lepelle-Nkumpi Rural) (Origin), Mathibela/Groothoek (Lepelle-Nkumpi Rural) (Destination) -BRCLP1313(52097V5208A300047794)ROUTE 2.

FORWARD JOURNEY

FROM LEBOWAKGOMO UNIT A DISTRICT CAPRICORN TO MATHIBELA VILLAGE TAXI RANK AND GROOTHOEK HOSPITAL DISTRICT CAPRICORN VIA: PADI GARAGE, MOHLAPA GARAGE, LEBOWAKGOMO HOSPITAL, SPECON, LEBOWAKGOMO COMMERCIAL SCHOOL, SJ VAN DER MERWE TECHNICAL HIGH SCHOOL, LEBOWAKGOMO METROPOLITAN SHOPPING COMPLEX, LEBOWAKGOMO UNIT F & B, MAKOTSE VILLAGE, MOTANTANYANE VILLAGE, LEDWABA VILLAGE, DITENENG VILLAGE, MATOME VILLAGE, GA RAKGWATHA VILLAGE, MATHIBELA VILLAGE AND GROOTHOEK HOSPITAL.

RETURN JOURNEY: VIA THE FORWARD ROUTE IN REVERSE.

SUBJECT TO HE CONDITION THAT PASSENGERS MAY BE LOADED AND OFFLOADED ALONG THE ROUTE.

7.1.1.4. Lebowakgomo (Lepelle-Nkumpi Rural) (Origin), Boyne/Moria (Polokwane Rural) (Destination) -BRCLP33991(52097V520AL610163527)ROUTE 4

FORWARD JOURNEY

FROM LEBOWAKGOMO ZONE F(SHOPRITE) TAXI RANK USING PARLIAMENT OFFICES ROAD, SEPANAPUDI VILLAGE, TURN LEFT TO JOIN THE BURGERSFORT-POLOKWANE ROAD VIA CHUENE VILLAGE, TURN RIGHT TO JOIN THE D40-40 ROAD VIA MAJA, MATOBOLE, MOTHIBA, GA-THABA, MMAKATA, DIHLOPHANENG, TURN RIGHT TO SEBJENG, MAROBO, RAMPHERI, TSHEBELA, MAMATSHA, MANKGAILE AND MOUNTAIN VIEW VILLAGES TO St. ENGENAS ZCC AND ZCC MORIA BOYNE.

RETURN JOURNEY VIA THE SAME ROUTE IN REVERSE

SUBJECT TO THE CONDITION THAT NO PASSENGERS MAY BE LOADED AND OFF-LOADED BETWEEN LEBOWAKGOMO AND BOYNE ON THE FORWARD JOURNEY.

ALTERNATIVE ROUTE

FORWAD JOURNEY

FROM LEBOWAKGOMO ZONE A TAXI RANK, TURN RIGHT TO BRAMLEY BRIDGE, TURN LEFT TO METRO MOGODI TO JOIN THE BURGERSFORT-POLOKWANE ROAD VIA MANGLEMANG, MOLAPONG, TO CHUENESPOORT AND TURN RIGHT TO JOIN THE D40-40 ROAD VIA MAJA, MATOBOLE, MOTHIBA, GA-THABA, MMAKATA, DIHLOPHANENG, TURN RIGHT TO SEBJENG, MAROBO, RAMPHERI, TSHEBELA, MAMATSHA, MANKGAILE, AND MOUTAIN VIEW VILLAGES TO St. ENGENAS ZCC AND ZCC MORIA BOYNE.

RETURN JOURNEY VIA THE SAME ROUTE IN REVERSE

SUBJECT TO THE CONDITION THAT NO PASSENGERS MAY BE LOADED AND OFF-LOADED BETWEEN BOYNE AND LEBOWAKGOMO ZONE A ON THE RETURN JOURNEY.

7.1.1.5. Lebowakgomo (Lepelle-Nkumpi Rural) (Origin), Mall of the North taxi rank (polokwane) (Destination) -BRCLP005670(52097V520B5T10169907)ROUTE 5

FORWARD JOURNEY

FROM LEBOWA-KGOMO USING ROAD R37 JOINING CHURCH STREET PROCEED TO PICK AND PAY TAXI RANK(OFF-LOADING), TURN INTO CHURCH STREET, TURN LEFT INTO JORISSEN STREET, TURN LEFT INTO MUNNIK EVENUE(GIYANE ROAD)AND PROCEED INTO MALL OF THE NORTH TAXI RANK.

ALTERNATIVE ROUTE FROM LEBOWA-KGOMO TO MALL OF THE NORTH.

FROM LEBOWA-KGOMO USING ROAD R37 TURN RIGHT INTO ROAD R81(N1 PRETORIA)TURN RIGHT INTO MUNNIK AVENUE AND PROCEED TO MALL OF THE NORTH.

RETURN JOURNEY TO (LEBOWA-KGOMO)

FROM MALL OF THE NORTH TAXI RANK, TURN RIGHT INTO MUNNIK AVENUE, TURN LEFT INTO NI ROAD PROCEED AND TURN LEFT INTO ROAD R37, PROCEED TO THOGWANENG, STAANPLAAS, MANGLEMANG, TURN RIGHT INTO METRO ROAD AND TURN RIGHT INTO PRAMLEY AND PROCEED TO LEBOWA-KGOMO TAXI RANK.

RETURN JOURNEY TO (PICK AND PAY)

FROM MALL OF THE NORTH TAXI RANK TURN INTO MUNNIK AVENUE, TURN RIGHT INTO JORISSEN STREET, TURN RIGHT INTO CHURCH STREET PROCEED TO PICK AND PAY TAXI RANK

NO LOADING AND OFF-LOADING ALONG THE WAY

7.1.1.6. Lebowakgomo (Lepelle-Nkumpi Rural) (Origin), Atok (Fetakgomo Rural) (Destination) -BRCLP91093(52097V5208YC10201312)ROUTE 3

FORWARD JOURNEY

FROM LEBOWAKGOMO ZONE A TAXI RANK, TURN TO BRAMLEY BRIDGE. TURN LEFT TO METRO MOGODI AND TURN RIGHT TO JOIN THE BURGERSFORT ROAD AND PROCEED STRAIGHT TO PODUNGWANE ZCC AND PODUNGWANE ST ENGENAS(DROP/PICK-UP),LEPOROGONG AND PROCEED TO ATOK TAXI RANK.OFF-LOADING AND LOADING.

RETURN JOURNEY VIA THE SAME ROUTE IN REVERSE.

ALTERNATIVE

FROM LEBOWAKGOMO ZONE F(SHOPRITE)TURN RIGHT AT THE ROBOT TO S.J VAN DER MERWE SCHOOL,LEBOWAKGOMO HOSPITAL,LEBOWAKGOMO ZONE A, BRAMLEY BRIDGE. TURN LEFT TO METRO

MOGODI AND TURN RIGHT TO JOIN THE BURGERSFORT ROAD AND PROCEED STRAIGHT TO PODUNGWANE ZCC AND PODUNGWANE ST ENGENAS(DROP/PICK-UP), LEPOROGONG AND PROCEED TO ATOK TAXI RANK.OFF-LOADING AND LOADING.

RETURN JOURNEY VIA THE SAME ROUTE IN REVERSE.

- 7.2.) Current List of Routes
- 7.2.1.) Minibus taxi-type service
- 7.2.1.1. Lebowakgomo (Lepelle-Nkumpi Rural) (Origin), polokwane pick `n pay taxi rank (Pietersburg) (Destination) -BRCLP1312(52097V520AJX10047793)ROUTE 1.

FORWARD JOURNEY

FROM LEBOWAKGOMO UNIT A & B DISTRICT CAPRICORN TO POLOKWANE PICK 'N PAY TAXI RANK IN POLOKWANE DISTRICT CAPRICORN VIA PHUTI'S FUNERAL PARLOUR, BRAMLEY BRIDGE, METRO CASH & CARRY, POLOKWANE / BURGERSFORT ROAD, STAANPLAAS, (ALTERNATIVELY FROM LEBOWAKGOMO UNIT F VIA METROPOLITAN PLAZA SHOPPING CENTRE, JANE FURSE / POLOKWANE ROAD, CAPRICORN DISTRICT GOVERNMENT PREMISES, NPDC, MEC RESIDENCE, SEPANAPUDI VILLAGE,) MANGLEMANG, CHUENESPOORT, GA CHUENE VILLAGE, THOGWANENG VILLAGE, FYNBOS, POLOKWANE CITY VIA CHURCH STREET. POLOKWANE PICK 'N PAY TAXI RANK.

RETURN JOURNEY: VIA THE FORWARD ROUTE IN REVERSE.

SUBJECT TO THE CONDITION THAT PASSENGERS MAY BE LOADED AND OFFLOADED ALONG THE ROUTE.

1) AOLPLPRE14120 2) MOTSHIDI DANIEL MAILULA 1 5701085257085	3) Box 1267, Lebowakgomo, CAPRICORN, 0745 LEBOWAKGOMO TAXI OWNERS ASSOCIATION
4) LLPLOLB68669 Additional Authority	5) 1 x 15 (Seating)
6)	Gazette Number: APRIL2017 (26 Apr 2017)

7.1.) Proposed List of Routes

- 7.1.1.) Minibus taxi-type service
- 7.1.1.1. Lebowakgomo Zone A and Zone F (Origin), Mokopane (Destination) BRCLP001320(5100UI5100S110220789)ROUTE 6

FORWARD JOURNEY

FROM LEBOWAKGOMO ZONE A AND ZONE F TAXI RANK TO MOKOPANE TAXI RANK, USING PADI GARAGE, MOHLAPA GARAGE, LEBOWAKGOMO HOSPITAL, SPECON, WATERBERG FET COLLEGE, S.J VAN DER MERWE TECHNICAL HIGH SCHOOL, METROPOLITAN SHOPPING COMPLEX, LEBOWAKGOMO UNIT F & UNIT B, MAKOTSE VILLAGE, MOTANTANYANA VILLAGE, GA-LEDWABA VILLAGE, DITENENG VILLAGE, MATOME VILLAGE, GA-RAKGWATHA VILLAGE, MATHIBELA VILLAGE, GROOTHOEK HOSPITAL, R518 ROAD TO MOKOPANE, VAN RIEBECK STREET, HOOG STREET, MANDELA DRIVE, CALTEX GARAGE, JOIN MANDELA DRIVE, RUITERWEG TO OK TAXI RANK.

RETURN JOURNEY VIA THE SAME ROUTE IN REVERSE.

SUBJECT TO THE CONDITION THAT PASSENGERS BE LOADED AND OFF-LOADED ON THE FORWARD AND RETURN JOURNEY.

7.1.1.2. Lebowakgomo (Lepelle-Nkumpi Rural) (Origin), polokwane pick `n pay taxi rank (Pietersburg) (Destination) -BRCLP1312(52097V520AJX10047793)ROUTE 1.

FORWARD JOURNEY

FROM LEBOWAKGOMO UNIT A & B DISTRICT CAPRICORN TO POLOKWANE PICK 'N PAY TAXI RANK IN POLOKWANE DISTRICT CAPRICORN VIA PHUTI'S FUNERAL PARLOUR, BRAMLEY BRIDGE, METRO CASH & CARRY, POLOKWANE / BURGERSFORT ROAD, STAANPLAAS, (ALTERNATIVELY FROM LEBOWAKGOMO UNIT F VIA METROPOLITAN PLAZA SHOPPING CENTRE, JANE FURSE / POLOKWANE ROAD, CAPRICORN DISTRICT GOVERNMENT PREMISES, NPDC, MEC RESIDENCE, SEPANAPUDI VILLAGE,) MANGLEMANG, CHUENESPOORT, GA CHUENE VILLAGE, THOGWANENG VILLAGE, FYNBOS, POLOKWANE CITY VIA CHURCH STREET, POLOKWANE PICK 'N PAY TAXI RANK.

RETURN JOURNEY: VIA THE FORWARD ROUTE IN REVERSE.

SUBJECT TO THE CONDITION THAT PASSENGERS MAY BE LOADED AND OFFLOADED ALONG THE ROUTE.

7.1.1.3. Lebowakgomo (Lepelle-Nkumpi Rural) (Origin), Mathibela/Groothoek (Lepelle-Nkumpi Rural) (Destination) -BRCLP1313(52097V5208A300047794)ROUTE 2.

FORWARD JOURNEY

FROM LEBOWAKGOMO UNIT A DISTRICT CAPRICORN TO MATHIBELA VILLAGE TAXI RANK AND GROOTHOEK HOSPITAL DISTRICT CAPRICORN VIA: PADI GARAGE, MOHLAPA GARAGE, LEBOWAKGOMO HOSPITAL, SPECON, LEBOWAKGOMO COMMERCIAL SCHOOL, SJ VAN DER MERWE TECHNICAL HIGH SCHOOL, LEBOWAKGOMO METROPOLITAN SHOPPING COMPLEX, LEBOWAKGOMO UNIT F & B, MAKOTSE VILLAGE, MOTANTANYANE VILLAGE, LEDWABA VILLAGE, DITENENG VILLAGE, MATOME VILLAGE, GA RAKGWATHA VILLAGE, MATHIBELA VILLAGE AND GROOTHOEK HOSPITAL.

RETURN JOURNEY: VIA THE FORWARD ROUTE IN REVERSE.

SUBJECT TO HE CONDITION THAT PASSENGERS MAY BE LOADED AND OFFLOADED ALONG THE ROUTE.

7.1.1.4. Lebowakgomo (Lepelle-Nkumpi Rural) (Origin), Boyne/Moria (Polokwane Rural) (Destination) -BRCLP33991(52097V520AL610163527)ROUTE 4

FORWARD JOURNEY

FROM LEBOWAKGOMO ZONE F(SHOPRITE) TAXI RANK USING PARLIAMENT OFFICES ROAD, SEPANAPUDI VILLAGE, TURN LEFT TO JOIN THE BURGERSFORT-POLOKWANE ROAD VIA CHUENE VILLAGE, TURN RIGHT TO JOIN THE D40-40 ROAD VIA MAJA, MATOBOLE, MOTHIBA, GA-THABA, MMAKATA, DIHLOPHANENG, TURN RIGHT TO SEBJENG, MAROBO, RAMPHERI, TSHEBELA, MAMATSHA, MANKGAILE AND MOUNTAIN VIEW VILLAGES TO St. ENGENAS ZCC AND ZCC MORIA BOYNE.

RETURN JOURNEY VIA THE SAME ROUTE IN REVERSE

SUBJECT TO THE CONDITION THAT NO PASSENGERS MAY BE LOADED AND OFF-LOADED BETWEEN LEBOWAKGOMO AND BOYNE ON THE FORWARD JOURNEY.

ALTERNATIVE ROUTE

FORWAD JOURNEY

FROM LEBOWAKGOMO ZONE A TAXI RANK,TURN RIGHT TO BRAMLEY BRIDGE,TURN LEFT TO METRO MOGODI TO JOIN THE BURGERSFORT-POLOKWANE ROAD VIA MANGLEMANG,MOLAPONG,TO CHUENESPOORT AND TURN RIGHT TO JOIN THE D40-40 ROAD VIA MAJA,MATOBOLE,MOTHIBA,GA-THABA,MMAKATA,DIHLOPHANENG,TURN RIGHT TO SEBJENG,MAROBO,RAMPHERI,TSHEBELA,MAMATSHA,MANKGAILE,AND MOUTAIN VIEW VILLAGES TO St.ENGENAS ZCC AND ZCC MORIA BOYNE.

RETURN JOURNEY VIA THE SAME ROUTE IN REVERSE

SUBJECT TO THE CONDITION THAT NO PASSENGERS MAY BE LOADED AND OFF-LOADED BETWEEN BOYNE AND LEBOWAKGOMO ZONE A ON THE RETURN JOURNEY.

7.1.1.5. Lebowakgomo (Lepelle-Nkumpi Rural) (Origin), Mall of the North taxi rank (polokwane) (Destination) -BRCLP005670(52097V520B5T10169907)ROUTE 5

FORWARD JOURNEY

FROM LEBOWA-KGOMO USING ROAD R37 JOINING CHURCH STREET PROCEED TO PICK AND PAY TAXI RANK(OFF-LOADING), TURN INTO CHURCH STREET, TURN LEFT INTO JORISSEN STREET, TURN LEFT INTO MUNNIK EVENUE(GIYANE ROAD)AND PROCEED INTO MALL OF THE NORTH TAXI RANK.

ALTERNATIVE ROUTE FROM LEBOWA-KGOMO TO MALL OF THE NORTH.

FROM LEBOWA-KGOMO USING ROAD R37 TURN RIGHT INTO ROAD R81(N1 PRETORIA)TURN RIGHT INTO MUNNIK AVENUE AND PROCEED TO MALL OF THE NORTH.

RETURN JOURNEY TO (LEBOWA-KGOMO)

FROM MALL OF THE NORTH TAXI RANK, TURN RIGHT INTO MUNNIK AVENUE, TURN LEFT INTO NI ROAD PROCEED AND TURN LEFT INTO ROAD R37, PROCEED TO THOGWANENG, STAANPLAAS, MANGLEMANG, TURN RIGHT INTO METRO ROAD AND TURN RIGHT INTO PRAMLEY AND PROCEED TO LEBOWA-KGOMO TAXI RANK.

RETURN JOURNEY TO (PICK AND PAY)

FROM MALL OF THE NORTH TAXI RANK TURN INTO MUNNIK AVENUE, TURN RIGHT INTO JORISSEN STREET, TURN RIGHT INTO CHURCH STREET PROCEED TO PICK AND PAY TAXI RANK

NO LOADING AND OFF-LOADING ALONG THE WAY

7.1.1.6. Lebowakgomo (Lepelle-Nkumpi Rural) (Origin), Atok (Fetakgomo Rural) (Destination) -BRCLP91093(52097V5208YC10201312)ROUTE 3

FORWARD JOURNEY

FROM LEBOWAKGOMO ZONE A TAXI RANK, TURN TO BRAMLEY BRIDGE. TURN LEFT TO METRO MOGODI AND TURN RIGHT TO JOIN THE BURGERSFORT ROAD AND PROCEED STRAIGHT TO PODUNGWANE ZCC AND PODUNGWANE ST ENGENAS(DROP/PICK-UP),LEPOROGONG AND PROCEED TO ATOK TAXI RANK.OFF-LOADING AND LOADING.

RETURN JOURNEY VIA THE SAME ROUTE IN REVERSE.

ALTERNATIVE

FROM LEBOWAKGOMO ZONE F(SHOPRITE)TURN RIGHT AT THE ROBOT TO S.J VAN DER MERWE SCHOOL,LEBOWAKGOMO HOSPITAL,LEBOWAKGOMO ZONE A, BRAMLEY BRIDGE. TURN LEFT TO METRO MOGODI AND TURN RIGHT TO JOIN THE BURGERSFORT ROAD AND PROCEED STRAIGHT TO PODUNGWANE ZCC AND PODUNGWANE ST ENGENAS(DROP/PICK-UP),LEPOROGONG AND PROCEED TO ATOK TAXI RANK.OFF-LOADING AND LOADING.

RETURN JOURNEY VIA THE SAME ROUTE IN REVERSE.

7.2.) Current List of Routes

- 7.2.1.) Minibus taxi-type service
- 7.2.1.1. Lebowakgomo (Lepelle-Nkumpi Rural) (Origin), polokwane pick `n pay taxi rank (Pietersburg) (Destination) -BRCLP1312(52097V520AJX10047793)ROUTE 1.

FORWARD JOURNEY

FROM LEBOWAKGOMO UNIT A & B DISTRICT CAPRICORN TO POLOKWANE PICK 'N PAY TAXI RANK IN POLOKWANE DISTRICT CAPRICORN VIA PHUTI'S FUNERAL PARLOUR, BRAMLEY BRIDGE, METRO CASH & CARRY, POLOKWANE / BURGERSFORT ROAD, STAANPLAAS, (ALTERNATIVELY FROM LEBOWAKGOMO UNIT F VIA METROPOLITAN PLAZA SHOPPING CENTRE, JANE FURSE / POLOKWANE ROAD, CAPRICORN DISTRICT GOVERNMENT PREMISES, NPDC, MEC RESIDENCE, SEPANAPUDI VILLAGE,) MANGLEMANG, CHUENESPOORT, GA CHUENE VILLAGE, THOGWANENG VILLAGE, FYNBOS, POLOKWANE CITY VIA CHURCH STREET, POLOKWANE PICK 'N PAY TAXI RANK.

RETURN JOURNEY: VIA THE FORWARD ROUTE IN REVERSE.

SUBJECT TO THE CONDITION THAT PASSENGERS MAY BE LOADED AND OFFLOADED ALONG THE ROUTE.

1) AOLPLPRE14121 2) MOTSHIDI DANIEL MAILULA	3) Box 1267, Lebowakgomo, CAPRICORN, 0745	
0 5701085257085	LEBOWAKGOMO TAXI OWNERS ASSOCIATION	
4) LLPLOLB12933 Additional Authority	5) 1 x 22 (Seating)	
6)	Gazette Number: APRIL2017 (26 Apr 2017)	

^{7.1.)} Proposed List of Routes

7.1.1.) Minibus taxi-type service

7.1.1.1. Lebowakgomo Zone A and Zone F (Origin), Mokopane (Destination) - BRCLP001320(5100UI5100S110220789)ROUTE 6

FORWARD JOURNEY

FROM LEBOWAKGOMO ZONE A AND ZONE F TAXI RANK TO MOKOPANE TAXI RANK, USING PADI GARAGE, MOHLAPA GARAGE, LEBOWAKGOMO HOSPITAL, SPECON, WATERBERG FET COLLEGE, S.J VAN DER MERWE TECHNICAL HIGH SCHOOL, METROPOLITAN SHOPPING COMPLEX, LEBOWAKGOMO UNIT F & UNIT B, MAKOTSE VILLAGE, MOTANTANYANA VILLAGE, GA-LEDWABA VILLAGE, DITENENG VILLAGE, MATOME

VILLAGE, GA-RAKGWATHA VILLAGE, MATHIBELA VILLAGE, GROOTHOEK HOSPITAL, R518 ROAD TO MOKOPANE, VAN RIEBECK STREET, HOOG STREET, MANDELA DRIVE, CALTEX GARAGE, JOIN MANDELA DRIVE, RUITERWEG TO OK TAXI RANK.

RETURN JOURNEY VIA THE SAME ROUTE IN REVERSE.

SUBJECT TO THE CONDITION THAT PASSENGERS BE LOADED AND OFF-LOADED ON THE FORWARD AND RETURN JOURNEY.

7.1.1.2. Lebowakgomo (Lepelle-Nkumpi Rural) (Origin), polokwane pick `n pay taxi rank (Pietersburg) (Destination) -BRCLP1312(52097V520AJX10047793)ROUTE 1.

FORWARD JOURNEY

FROM LEBOWAKGOMO UNIT A & B DISTRICT CAPRICORN TO POLOKWANE PICK 'N PAY TAXI RANK IN POLOKWANE DISTRICT CAPRICORN VIA PHUTI'S FUNERAL PARLOUR, BRAMLEY BRIDGE, METRO CASH & CARRY, POLOKWANE / BURGERSFORT ROAD, STAANPLAAS, (ALTERNATIVELY FROM LEBOWAKGOMO UNIT F VIA METROPOLITAN PLAZA SHOPPING CENTRE, JANE FURSE / POLOKWANE ROAD, CAPRICORN DISTRICT GOVERNMENT PREMISES, NPDC, MEC RESIDENCE, SEPANAPUDI VILLAGE,) MANGLEMANG, CHUENESPOORT, GA CHUENE VILLAGE, THOGWANENG VILLAGE, FYNBOS, POLOKWANE CITY VIA CHURCH STREET, POLOKWANE PICK 'N PAY TAXI RANK.

RETURN JOURNEY: VIA THE FORWARD ROUTE IN REVERSE.

SUBJECT TO THE CONDITION THAT PASSENGERS MAY BE LOADED AND OFFLOADED ALONG THE ROUTE.

7.1.1.3. Lebowakgomo (Lepelle-Nkumpi Rural) (Origin), Mathibela/Groothoek (Lepelle-Nkumpi Rural) (Destination) -BRCLP1313(52097V5208A300047794)ROUTE 2.

FORWARD JOURNEY

FROM LEBOWAKGOMO UNIT A DISTRICT CAPRICORN TO MATHIBELA VILLAGE TAXI RANK AND GROOTHOEK HOSPITAL DISTRICT CAPRICORN VIA: PADI GARAGE, MOHLAPA GARAGE, LEBOWAKGOMO HOSPITAL, SPECON, LEBOWAKGOMO COMMERCIAL SCHOOL, SJ VAN DER MERWE TECHNICAL HIGH SCHOOL, LEBOWAKGOMO METROPOLITAN SHOPPING COMPLEX, LEBOWAKGOMO UNIT F & B, MAKOTSE VILLAGE, MOTANTANYANE VILLAGE, LEDWABA VILLAGE, DITENENG VILLAGE, MATOME VILLAGE, GA RAKGWATHA VILLAGE, MATHIBELA VILLAGE AND GROOTHOEK HOSPITAL.

RETURN JOURNEY: VIA THE FORWARD ROUTE IN REVERSE.

SUBJECT TO HE CONDITION THAT PASSENGERS MAY BE LOADED AND OFFLOADED ALONG THE ROUTE.

7.1.1.4. Lebowakgomo (Lepelle-Nkumpi Rural) (Origin), Boyne/Moria (Polokwane Rural) (Destination) -BRCLP33991(52097V520AL610163527)ROUTE 4

FORWARD JOURNEY

FROM LEBOWAKGOMO ZONE F(SHOPRITE) TAXI RANK USING PARLIAMENT OFFICES ROAD, SEPANAPUDI VILLAGE, TURN LEFT TO JOIN THE BURGERSFORT-POLOKWANE ROAD VIA CHUENE VILLAGE, TURN RIGHT TO JOIN THE D40-40 ROAD VIA MAJA, MATOBOLE, MOTHIBA, GA-THABA, MMAKATA, DIHLOPHANENG, TURN RIGHT TO SEBJENG, MAROBO, RAMPHERI, TSHEBELA, MAMATSHA, MANKGAILE AND MOUNTAIN VIEW VILLAGES TO St. ENGENAS ZCC AND ZCC MORIA BOYNE.

RETURN JOURNEY VIA THE SAME ROUTE IN REVERSE

SUBJECT TO THE CONDITION THAT NO PASSENGERS MAY BE LOADED AND OFF-LOADED BETWEEN LEBOWAKGOMO AND BOYNE ON THE FORWARD JOURNEY.

ALTERNATIVE ROUTE

FORWAD JOURNEY

FROM LEBOWAKGOMO ZONE A TAXI RANK, TURN RIGHT TO BRAMLEY BRIDGE, TURN LEFT TO METRO MOGODI TO JOIN THE BURGERSFORT-POLOKWANE ROAD VIA MANGLEMANG, MOLAPONG, TO CHUENESPOORT AND TURN RIGHT TO JOIN THE D40-40 ROAD VIA MAJA, MATOBOLE, MOTHIBA, GA-THABA, MMAKATA, DIHLOPHANENG, TURN RIGHT TO SEBJENG, MAROBO, RAMPHERI, TSHEBELA, MAMATSHA, MANKGAILE, AND MOUTAIN VIEW VILLAGES TO St.ENGENAS ZCC AND ZCC MORIA BOYNE.

RETURN JOURNEY VIA THE SAME ROUTE IN REVERSE

SUBJECT TO THE CONDITION THAT NO PASSENGERS MAY BE LOADED AND OFF-LOADED BETWEEN BOYNE AND LEBOWAKGOMO ZONE A ON THE RETURN JOURNEY.

7.1.1.5. Lebowakgomo (Lepelle-Nkumpi Rural) (Origin), Mall of the North taxi rank (polokwane) (Destination) -BRCLP005670(52097V520B5T10169907)ROUTE 5

FORWARD JOURNEY

FROM LEBOWA-KGOMO USING ROAD R37 JOINING CHURCH STREET PROCEED TO PICK AND PAY TAXI RANK(OFF-LOADING), TURN INTO CHURCH STREET, TURN LEFT INTO JORISSEN STREET, TURN LEFT INTO MUNNIK EVENUE(GIYANE ROAD)AND PROCEED INTO MALL OF THE NORTH TAXI RANK.

ALTERNATIVE ROUTE FROM LEBOWA-KGOMO TO MALL OF THE NORTH.

FROM LEBOWA-KGOMO USING ROAD R37 TURN RIGHT INTO ROAD R81(N1 PRETORIA)TURN RIGHT INTO MUNNIK AVENUE AND PROCEED TO MALL OF THE NORTH.

RETURN JOURNEY TO (LEBOWA-KGOMO)

FROM MALL OF THE NORTH TAXI RANK, TURN RIGHT INTO MUNNIK AVENUE, TURN LEFT INTO NI ROAD PROCEED AND TURN LEFT INTO ROAD R37, PROCEED TO THOGWANENG, STAANPLAAS, MANGLEMANG, TURN RIGHT INTO METRO ROAD AND TURN RIGHT INTO PRAMLEY AND PROCEED TO LEBOWA-KGOMO TAXI RANK.

RETURN JOURNEY TO (PICK AND PAY)

FROM MALL OF THE NORTH TAXI RANK TURN INTO MUNNIK AVENUE, TURN RIGHT INTO JORISSEN STREET, TURN RIGHT INTO CHURCH STREET PROCEED TO PICK AND PAY TAXI RANK

NO LOADING AND OFF-LOADING ALONG THE WAY

7.1.1.6. Lebowakgomo (Lepelle-Nkumpi Rural) (Origin), Atok (Fetakgomo Rural) (Destination) -BRCLP91093(52097V5208YC10201312)ROUTE 3

FORWARD JOURNEY

FROM LEBOWAKGOMO ZONE A TAXI RANK, TURN TO BRAMLEY BRIDGE. TURN LEFT TO METRO MOGODI AND TURN RIGHT TO JOIN THE BURGERSFORT ROAD AND PROCEED STRAIGHT TO PODUNGWANE ZCC AND PODUNGWANE ST ENGENAS(DROP/PICK-UP),LEPOROGONG AND PROCEED TO ATOK TAXI RANK.OFF-LOADING AND LOADING.

RETURN JOURNEY VIA THE SAME ROUTE IN REVERSE.

ALTERNATIVE

FROM LEBOWAKGOMO ZONE F(SHOPRITE)TURN RIGHT AT THE ROBOT TO S.J VAN DER MERWE SCHOOL,LEBOWAKGOMO HOSPITAL,LEBOWAKGOMO ZONE A, BRAMLEY BRIDGE. TURN LEFT TO METRO MOGODI AND TURN RIGHT TO JOIN THE BURGERSFORT ROAD AND PROCEED STRAIGHT TO PODUNGWANE ZCC AND PODUNGWANE ST ENGENAS(DROP/PICK-UP),LEPOROGONG AND PROCEED TO ATOK TAXI RANK.OFF-LOADING AND LOADING.

RETURN JOURNEY VIA THE SAME ROUTE IN REVERSE.

7.2.) Current List of Routes

- 7.2.1.) Minibus taxi-type service
- 7.2.1.1. Lebowakgomo (Lepelle-Nkumpi Rural) (Origin), polokwane pick `n pay taxi rank (Pietersburg) (Destination) -BRCLP1312(52097V520AJX10047793)ROUTE 1.

FORWARD JOURNEY

FROM LEBOWAKGOMO UNIT A & B DISTRICT CAPRICORN TO POLOKWANE PICK 'N PAY TAXI RANK IN POLOKWANE DISTRICT CAPRICORN VIA PHUTI'S FUNERAL PARLOUR, BRAMLEY BRIDGE, METRO CASH & CARRY, POLOKWANE / BURGERSFORT ROAD, STAANPLAAS, (ALTERNATIVELY FROM LEBOWAKGOMO UNIT F VIA METROPOLITAN PLAZA SHOPPING CENTRE, JANE FURSE / POLOKWANE ROAD, CAPRICORN DISTRICT GOVERNMENT PREMISES, NPDC, MEC RESIDENCE, SEPANAPUDI VILLAGE,) MANGLEMANG, CHUENESPOORT, GA CHUENE VILLAGE, THOGWANENG VILLAGE, FYNBOS, POLOKWANE CITY VIA CHURCH STREET, POLOKWANE PICK 'N PAY TAXI RANK. RETURN JOURNEY: VIA THE FORWARD ROUTE IN REVERSE.

SUBJECT TO THE CONDITION THAT PASSENGERS MAY BE LOADED AND OFFLOADED ALONG THE ROUTE.

7.2.1.2. Lebowakgomo (Lepelle-Nkumpi Rural) (Origin), Mathibela/Groothoek (Lepelle-Nkumpi Rural) (Destination) -BRCLP1313(52097V5208A300047794)ROUTE 2.

FORWARD JOURNEY

FROM LEBOWAKGOMO UNIT A DISTRICT CAPRICORN TO MATHIBELA VILLAGE TAXI RANK AND GROOTHOEK HOSPITAL DISTRICT CAPRICORN VIA: PADI GARAGE, MOHLAPA GARAGE, LEBOWAKGOMO HOSPITAL, SPECON, LEBOWAKGOMO COMMERCIAL SCHOOL, SJ VAN DER MERWE TECHNICAL HIGH SCHOOL, LEBOWAKGOMO METROPOLITAN SHOPPING COMPLEX, LEBOWAKGOMO UNIT F & B, MAKOTSE VILLAGE, MOTANTANYANE VILLAGE, LEDWABA VILLAGE, DITENENG VILLAGE, MATOME VILLAGE, GA RAKGWATHA VILLAGE, MATHIBELA VILLAGE AND GROOTHOEK HOSPITAL.

RETURN JOURNEY: VIA THE FORWARD ROUTE IN REVERSE.

SUBJECT TO HE CONDITION THAT PASSENGERS MAY BE LOADED AND OFFLOADED ALONG THE ROUTE.

 AOLPLPRE14121 2) MOTSHIDI DANIEL MAILULA	 Box 1267, Lebowakgomo, CAPRICORN, 0745
1 5701085257085 LLPLOLB71887 Additional Authority 6)	LEBOWAKGOMO TAXI OWNERS ASSOCIATION 1 x 13 (Seating) Gazette Number: APRIL2017 (26 Apr 2017)

7.1.) Proposed List of Routes

- 7.1.1.) Minibus taxi-type service
- 7.1.1.1. Lebowakgomo Zone A and Zone F (Origin), Mokopane (Destination) BRCLP001320(5100UI5100S110220789)ROUTE 6

FORWARD JOURNEY

FROM LEBOWAKGOMO ZONE A AND ZONE F TAXI RANK TO MOKOPANE TAXI RANK, USING PADI GARAGE, MOHLAPA GARAGE, LEBOWAKGOMO HOSPITAL, SPECON, WATERBERG FET COLLEGE, S.J VAN DER MERWE TECHNICAL HIGH SCHOOL, METROPOLITAN SHOPPING COMPLEX, LEBOWAKGOMO UNIT F & UNIT B, MAKOTSE VILLAGE, MOTANTANYANA VILLAGE, GA-LEDWABA VILLAGE, DITENENG VILLAGE, MATOME VILLAGE, GA-RAKGWATHA VILLAGE, MATHIBELA VILLAGE, GROOTHOEK HOSPITAL, R518 ROAD TO MOKOPANE, VAN RIEBECK STREET, HOOG STREET, MANDELA DRIVE, CALTEX GARAGE, JOIN MANDELA DRIVE, RUITERWEG TO OK TAXI RANK.

RETURN JOURNEY VIA THE SAME ROUTE IN REVERSE.

SUBJECT TO THE CONDITION THAT PASSENGERS BE LOADED AND OFF-LOADED ON THE FORWARD AND RETURN JOURNEY.

7.1.1.2. Lebowakgomo (Lepelle-Nkumpi Rural) (Origin), polokwane pick `n pay taxi rank (Pietersburg) (Destination) -BRCLP1312(52097V520AJX10047793)ROUTE 1.

FORWARD JOURNEY

FROM LEBOWAKGOMO UNIT A & B DISTRICT CAPRICORN TO POLOKWANE PICK 'N PAY TAXI RANK IN POLOKWANE DISTRICT CAPRICORN VIA PHUTI'S FUNERAL PARLOUR, BRAMLEY BRIDGE, METRO CASH & CARRY, POLOKWANE / BURGERSFORT ROAD, STAANPLAAS, (ALTERNATIVELY FROM LEBOWAKGOMO UNIT F VIA METROPOLITAN PLAZA SHOPPING CENTRE, JANE FURSE / POLOKWANE ROAD, CAPRICORN DISTRICT GOVERNMENT PREMISES, NPDC, MEC RESIDENCE, SEPANAPUDI VILLAGE,) MANGLEMANG, CHUENESPOORT, GA CHUENE VILLAGE, THOGWANENG VILLAGE, FYNBOS, POLOKWANE CITY VIA CHURCH STREET, POLOKWANE PICK 'N PAY TAXI RANK.

RETURN JOURNEY: VIA THE FORWARD ROUTE IN REVERSE.

SUBJECT TO THE CONDITION THAT PASSENGERS MAY BE LOADED AND OFFLOADED ALONG THE ROUTE.

7.1.1.3. Lebowakgomo (Lepelle-Nkumpi Rural) (Origin), Mathibela/Groothoek (Lepelle-Nkumpi Rural) (Destination) -BRCLP1313(52097V5208A300047794)ROUTE 2.

FORWARD JOURNEY

FROM LEBOWAKGOMO UNIT A DISTRICT CAPRICORN TO MATHIBELA VILLAGE TAXI RANK AND GROOTHOEK HOSPITAL DISTRICT CAPRICORN VIA: PADI GARAGE, MOHLAPA GARAGE, LEBOWAKGOMO HOSPITAL,

SPECON, LEBOWAKGOMO COMMERCIAL SCHOOL, SJ VAN DER MERWE TECHNICAL HIGH SCHOOL, LEBOWAKGOMO METROPOLITAN SHOPPING COMPLEX, LEBOWAKGOMO UNIT F & B, MAKOTSE VILLAGE, MOTANTANYANE VILLAGE, LEDWABA VILLAGE, DITENENG VILLAGE, MATOME VILLAGE, GA RAKGWATHA VILLAGE, MATHIBELA VILLAGE AND GROOTHOEK HOSPITAL.

RETURN JOURNEY: VIA THE FORWARD ROUTE IN REVERSE.

SUBJECT TO HE CONDITION THAT PASSENGERS MAY BE LOADED AND OFFLOADED ALONG THE ROUTE.

7.1.1.4. Lebowakgomo (Lepelle-Nkumpi Rural) (Origin), Boyne/Moria (Polokwane Rural) (Destination) -BRCLP33991(52097V520AL610163527)ROUTE 4

FORWARD JOURNEY

FROM LEBOWAKGOMO ZONE F(SHOPRITE) TAXI RANK USING PARLIAMENT OFFICES ROAD, SEPANAPUDI VILLAGE, TURN LEFT TO JOIN THE BURGERSFORT-POLOKWANE ROAD VIA CHUENE VILLAGE, TURN RIGHT TO JOIN THE D40-40 ROAD VIA MAJA, MATOBOLE, MOTHIBA, GA-THABA, MMAKATA, DIHLOPHANENG, TURN RIGHT TO SEBJENG, MAROBO, RAMPHERI, TSHEBELA, MAMATSHA, MANKGAILE AND MOUNTAIN VIEW VILLAGES TO St. ENGENAS ZCC AND ZCC MORIA BOYNE.

RETURN JOURNEY VIA THE SAME ROUTE IN REVERSE

SUBJECT TO THE CONDITION THAT NO PASSENGERS MAY BE LOADED AND OFF-LOADED BETWEEN LEBOWAKGOMO AND BOYNE ON THE FORWARD JOURNEY.

ALTERNATIVE ROUTE

FORWAD JOURNEY

FROM LEBOWAKGOMO ZONE A TAXI RANK, TURN RIGHT TO BRAMLEY BRIDGE, TURN LEFT TO METRO MOGODI TO JOIN THE BURGERSFORT-POLOKWANE ROAD VIA MANGLEMANG, MOLAPONG, TO CHUENESPOORT AND TURN RIGHT TO JOIN THE D40-40 ROAD VIA MAJA, MATOBOLE, MOTHIBA, GA-THABA, MMAKATA, DIHLOPHANENG, TURN RIGHT TO SEBJENG, MAROBO, RAMPHERI, TSHEBELA, MAMATSHA, MANKGAILE, AND MOUTAIN VIEW VILLAGES TO St.ENGENAS ZCC AND ZCC MORIA BOYNE.

RETURN JOURNEY VIA THE SAME ROUTE IN REVERSE

SUBJECT TO THE CONDITION THAT NO PASSENGERS MAY BE LOADED AND OFF-LOADED BETWEEN BOYNE AND LEBOWAKGOMO ZONE A ON THE RETURN JOURNEY.

7.1.1.5. Lebowakgomo (Lepelle-Nkumpi Rural) (Origin), Mall of the North taxi rank (polokwane) (Destination) -BRCLP005670(52097V520B5T10169907)ROUTE 5

FORWARD JOURNEY

FROM LEBOWA-KGOMO USING ROAD R37 JOINING CHURCH STREET PROCEED TO PICK AND PAY TAXI RANK(OFF-LOADING), TURN INTO CHURCH STREET, TURN LEFT INTO JORISSEN STREET, TURN LEFT INTO MUNNIK EVENUE(GIYANE ROAD)AND PROCEED INTO MALL OF THE NORTH TAXI RANK.

ALTERNATIVE ROUTE FROM LEBOWA-KGOMO TO MALL OF THE NORTH.

FROM LEBOWA-KGOMO USING ROAD R37 TURN RIGHT INTO ROAD R81(N1 PRETORIA)TURN RIGHT INTO MUNNIK AVENUE AND PROCEED TO MALL OF THE NORTH.

RETURN JOURNEY TO (LEBOWA-KGOMO)

FROM MALL OF THE NORTH TAXI RANK, TURN RIGHT INTO MUNNIK AVENUE, TURN LEFT INTO NI ROAD PROCEED AND TURN LEFT INTO ROAD R37, PROCEED TO THOGWANENG, STAANPLAAS, MANGLEMANG, TURN RIGHT INTO METRO ROAD AND TURN RIGHT INTO PRAMLEY AND PROCEED TO LEBOWA-KGOMO TAXI RANK.

RETURN JOURNEY TO (PICK AND PAY)

FROM MALL OF THE NORTH TAXI RANK TURN INTO MUNNIK AVENUE, TURN RIGHT INTO JORISSEN STREET, TURN RIGHT INTO CHURCH STREET PROCEED TO PICK AND PAY TAXI RANK

NO LOADING AND OFF-LOADING ALONG THE WAY

7.1.1.6. Lebowakgomo (Lepelle-Nkumpi Rural) (Origin), Atok (Fetakgomo Rural) (Destination) -BRCLP91093(52097V5208YC10201312)ROUTE 3

FORWARD JOURNEY

FROM LEBOWAKGOMO ZONE A TAXI RANK , TURN TO BRAMLEY BRIDGE. TURN LEFT TO METRO MOGODI AND TURN RIGHT TO JOIN THE BURGERSFORT ROAD AND PROCEED STRAIGHT TO PODUNGWANE ZCC AND PODUNGWANE ST ENGENAS(DROP/PICK-UP),LEPOROGONG AND PROCEED TO ATOK TAXI RANK.OFF-LOADING AND LOADING.

RETURN JOURNEY VIA THE SAME ROUTE IN REVERSE.

ALTERNATIVE

FROM LEBOWAKGOMO ZONE F(SHOPRITE)TURN RIGHT AT THE ROBOT TO S.J VAN DER MERWE SCHOOL,LEBOWAKGOMO HOSPITAL,LEBOWAKGOMO ZONE A, BRAMLEY BRIDGE. TURN LEFT TO METRO MOGODI AND TURN RIGHT TO JOIN THE BURGERSFORT ROAD AND PROCEED STRAIGHT TO PODUNGWANE ZCC AND PODUNGWANE ST ENGENAS(DROP/PICK-UP),LEPOROGONG AND PROCEED TO ATOK TAXI RANK.OFF-LOADING AND LOADING.

RETURN JOURNEY VIA THE SAME ROUTE IN REVERSE.

7.2.) Current List of Routes

- 7.2.1.) Minibus taxi-type service
- 7.2.1.1. Lebowakgomo (Lepelle-Nkumpi Rural) (Origin), polokwane pick `n pay taxi rank (Pietersburg) (Destination) -BRCLP1312(52097V520AJX10047793)ROUTE 1.

FORWARD JOURNEY

FROM LEBOWAKGOMO UNIT A & B DISTRICT CAPRICORN TO POLOKWANE PICK 'N PAY TAXI RANK IN POLOKWANE DISTRICT CAPRICORN VIA PHUTI'S FUNERAL PARLOUR, BRAMLEY BRIDGE, METRO CASH & CARRY, POLOKWANE / BURGERSFORT ROAD, STAANPLAAS, (ALTERNATIVELY FROM LEBOWAKGOMO UNIT F VIA METROPOLITAN PLAZA SHOPPING CENTRE, JANE FURSE / POLOKWANE ROAD, CAPRICORN DISTRICT GOVERNMENT PREMISES, NPDC, MEC RESIDENCE, SEPANAPUDI VILLAGE,) MANGLEMANG, CHUENESPOORT, GA CHUENE VILLAGE, THOGWANENG VILLAGE, FYNBOS, POLOKWANE CITY VIA CHURCH STREET, POLOKWANE PICK 'N PAY TAXI RANK.

RETURN JOURNEY: VIA THE FORWARD ROUTE IN REVERSE.

SUBJECT TO THE CONDITION THAT PASSENGERS MAY BE LOADED AND OFFLOADED ALONG THE ROUTE.

7.2.1.2. Lebowakgomo (Lepelle-Nkumpi Rural) (Origin), Mathibela/Groothoek (Lepelle-Nkumpi Rural) (Destination) -BRCLP1313(52097V5208A300047794)ROUTE 2.

FORWARD JOURNEY

FROM LEBOWAKGOMO UNIT A DISTRICT CAPRICORN TO MATHIBELA VILLAGE TAXI RANK AND GROOTHOEK HOSPITAL DISTRICT CAPRICORN VIA: PADI GARAGE, MOHLAPA GARAGE, LEBOWAKGOMO HOSPITAL, SPECON, LEBOWAKGOMO COMMERCIAL SCHOOL, SJ VAN DER MERWE TECHNICAL HIGH SCHOOL, LEBOWAKGOMO METROPOLITAN SHOPPING COMPLEX, LEBOWAKGOMO UNIT F & B, MAKOTSE VILLAGE, MOTANTANYANE VILLAGE, LEDWABA VILLAGE, DITENENG VILLAGE, MATOME VILLAGE, GA RAKGWATHA VILLAGE, MATHIBELA VILLAGE AND GROOTHOEK HOSPITAL.

RETURN JOURNEY: VIA THE FORWARD ROUTE IN REVERSE.

SUBJECT TO HE CONDITION THAT PASSENGERS MAY BE LOADED AND OFFLOADED ALONG THE ROUTE.

1) AOLPLPRE1412	24 2) MAHLOKO STEPHEN	CARL MADIBANB) P.O BOX 94, FAUNA PARK, CAPRICORN, 0787
2	7908305358084	
1) not available	Now OI	F) 1 x 16 (Section)

- 4) not available New OL
- 6)

5) 1 x 16 (Seating) Gazette Number: APRIL2017 (26 Apr 2017)

7.1.) Proposed List of Routes

7.1.1.) Scholar Transport

7.1.1.1. polokwane (Origin), polokwane (Destination) - MAD SCH0002(1100P71100P700247893)MADIBANE MSC 'S SCHOLAR TIME TABLE POLOKWANE –POLOKWANE

CONVEYANCE OF SCHOLARS FROM POLOKWANE TO SCHOOLS IN POLOKWANE FROM:- POLOKWANE CAPRICORN DISTRICT, BENDOR 06H00, SERALA VIEW 06H10, FAUNA PARK 06H15, FLORA PARK 06H20, STERK PARK 06H30, BENDOR PARK 06H45, FLORA PARK PRIMARY 06H50, FLORA PARK HIGH SCHOOL 06H55, PIET JOUBERT AND CAPRICORN HIGH 07H00, PIETERSBURG COMPREHENSIVE 07H05 AND NOORDELAND 07H15 AND TOM NAUDE' THS. RETURN JOURNEY VIA THE SAME ROUTE FROM 12H30 TO 17H30 SCHOOLS MORNING AFTERNOON BENDOR 06H00 15H15 SPORTS DAY 17H30 SERALA VIEW 06H00 15H00 SPORTS DAY 17H00
 STERK PARK
 06H15
 15H30 SPORTS DAY 16H50

 FAUNA PARK
 06H30
 14H15 SPORTS DAY 16H30
 FLORA PARK 06H55 14H30 SPORTS DAY 16H45 PIET JOUBERT/CAPRICORN 07H00 13H40 SPORTS DAYS 15H30 PIETERSBURG COMPREHENSIVE 07H05 13H15 SPORTS DAY 15H45 NOORDELAND/TOM NAUDE' THS 07H15 13H30 SPORTS DAY 16H00

THE ABOVE TIME-TABLE IS APPLICABLE ON WEEK DAYS ONLY.

7.1.2.) Organised group

7.1.2.1. polokwane (Origin), polokwane (Destination) - MAD OR02(1100P71100P700247889)ORGANISED PARTIES ROUTES

07 KREMETART STREET, FLORA PARK POLOKWANE MUNICIPALITY RSA -07 KREMETART STREET, FLORA PARK POLKWANE MUNICIPALITY CONVEYANCE OF ORGANISED GROUP OF PASSENGERS FROM:- 07 KREMETART STREET, FLORA PARK, POLOKWANE, MUNICIPALITY TO PLACES WITHIN THE REPUBLIC OF SOUTH AFRICA AND RETURN TO THE PLACES WHERE THE PARTY WAS PICKEDUP IN THE FIRST INTSANCE, SUBJECT TO THE CONDITION THAT THE CONVEYANCE OF SUCH A GROUP OF PASSENGERS SHALL ONLY BE CONVEYED PROVIDED THE SAME PARTY UNDERTAKES A FORWARD AND RETURN JOURNEY AS A UNIT IN THE SOLE MUTUL PURPOSE OF ATTENDING ONE OR MORE OF THE FOLLOWING:-

- A. A WEDDING
- B. A FUNERAL
- C. A RELIGIOUS
- D. A SPORT MEETING
- E. A SCHOOL AU EDUCATIONAL TRIP
- F. A PICNIC AO ANY SIMILAR KIND OF ORGANISED ENTERTAINMENT OR RECREATION TIME TABLE: AS AND WHEN REQUIRED

TARIFF:- AS PER AGREEMENT

1) AOLPLPRE14124	2) Molatelo Elizabeth Sokana
7	7003080541086
4) PI OI B7269	Additional Authority

6)

 Box 122, Moeketsi, Capricorn, 0814 Sekgosese Taxi Association
 1 x 14 (Seating)
 Gazette Number: APRIL2017 (26 Apr 2017)

7.1.1.) Minibus taxi-type service

7.1.1.1. Soekmekaar (Polokwane Rural) (Origin), ModjadjisklooF (Destination) - BRCLP1306(520AK15100O910047733)ROUTE 1.

FROM SOEKMEKAAR TAXI RANK DISTRICT CAPRICORN TO MODJADJISKLOOF TAXI RANK DISTRICT MOPANI VIA R36, SOEKMEKAAR PROVINCIAL TRAFFIC STATION, GOUD PLAAS, MOOKETSI, BRAND BONTJIES, BOTHA STREET, AND LEFT INTO MODJADJISKLOOF TAXI RANK.

RETURN JOURNEY: VIA THE SAME ROUTE IN REVERSE.

SUBJECT TO THE CONDITION THAT PASSENGERS MAY BE LOADED AND OFFLOADED ALONG THE ROUTE.

7.1.1.2. Mamaila (Polokwane Rural) (Origin), Soekmekaar (Polokwane Rural) (Destination) -BRCLP1307(520AK1520AK200047734)ROUTE 2.

FROM MAMAILA WHOLESALERS TAXI RANK DISTRICT CAPRICORN TO SOEKMEKAAR TAXI RANK DISTRICT CAPRICORN VIA CHABELANG VILLAGE, ITIRELENG VILLAGE, THAKGALANE VILLAGE, MAGISTRATE OFFICE, VIA SEKGOSESE, AND IN TO SOEKMEKAAR TAXI RANK .

RETURN JOURNEY: VIA THE SAME ROUTE IN REVERSE.

^{7.1.)} Proposed List of Routes

SUBJEC TO THE CONDITION THAT PASSENGERS MAY BE LOADED AND OFFLOADED ALONG THE ROUTE.

7.1.1.3. Mamaila (Polokwane Rural) (Origin), Indian centre Polokwane (Pietersburg) (Destination) -

BRCLP1308(520AK1520AJY00047735)ROUTE THREE FORWARD ROUTE

FROM MAMAILA WHOLESALERS TAXI RANK DISTRICT MOPANI TO POLOKWANE ORIENTAL PLAZA TAXI RANK DISTRICT CAPRICORN VIA CHABELANG VILLAGE, ITIRELENG VILLAGE, THAKGALANE VILLAGE, MAGISTRATE OFFICE, VIA SEKGOSESE, AND IN TO SOEKMEKAAR TAXI RANK, INTO R36, NTHABISENG, TURN LEFT TO MOKGANYA, MOKOMENE, RAMATJOWE, BOTLOKWA HEALTH CENTRE, TURN LEFT INTO N1 INTO LANDROS MARE, TURN RIGHT INTO EXCELSIOR, TURN RIGHT INTO ORIENTAL PLAZA. NO LOADING BETWEEN MACHAKA AND MOKOMENE VILLAGES

RETURN ROUTE

FROM ORIENTAL PLAZA TAXI RANK IN POLOKWANE TO MAMAILA WHOLESALERS TAXI RANK. TURN LEFT INTO EXCELSIOR STREET, TURN LEFT INTO MARKET, TURN RIGHT INTO N1, TURN RIGHT INTO MATO TO BOTLOKWA HEALTH CENTRE, THROUGH RAMATJOWE, MOKOMENE, MOKGANYA, TURN RIGHT TO NTHABISENG, TURN LEFT INTO R36, TURN RIGHT INTO SOEKMEKAAR TAXI RANK, SEKGOSESE, MAGISTRATE OFFICE, THAKGALANE VILLAGE, CHABELANG VILLAGE AND MAMAILA WHOLESALERS TAXI RANK. NO LOADING BETWEEN MACHAKA AND MOKOMENE VILLAGES

7.1.1.4. Soekmekaar (Polokwane Rural) (Origin), Louis Trichardt (Destination) - BRCLP1309(520AK15100C310047736)ROUTE 4

FROM SOEKMEKAAR TAXI RANK DISTRICT CAPRICORN TO MAKHADO ELTIVILLAS SHOPPING COMPLEX TAXI RANK DISTRICT VHEMBE VIA ROAD R36, N1 NORTH, BANDELIERKOP, LALAPANZI HOTEL, ADAMS APPLE HOTEL, MAKHADO TOWN, RISSK STREET, ELTIVILLAS SHOPPING COMPLEX TAXI RANK.

RETURN JOURNEY: VIA THE FORWARD JOURNEY IN REVERSE.

SUBJECT TO THE CONDITION THAT PASSENGERS MAY BE LOADED AND OFFLOADED ALONG THE ROUTE.

7.1.1.5. Mamaila (Polokwane Rural) (Origin), Louis Trichardt (Louis Trichardt) (Destination) -BRCLP1310(520AK252081O10047737)ROUTE 5.

> FROM MAMAILA VILLAGE DISTRICT CAPRICORN TO MAKHADO TOWN ELTIVILLAS SHOPPING COMPLEX TAXI RANK DISTRICT VHEMBE VIA SERENI VILLAGE, MASHAMBA VILLAGE, ELIM HOSPITAL, N1 SOUTH INTO MAKHADO TOWN, RISSIK STREET, ELTIVILLAS SHOPPING COMPLEX TAXI RANK.

RETURN JOURNEY: VIA THE FORWARD ROUTE IN REVERSE.

SUBJECT TO THE CONDITION THAT PASSENGERS MAY BE LOADED AND OFFLOADED ALONG THE ROUTE.

7.1.1.6. Mamaila (Polokwane Rural) (Origin), ModjadjisklooF (Destination) - BRCLP1311(520AK25100O910047738)ROUTE 6.

FROM MAMAILA VILLAGE DISTRICT CAPRICORN TO MODJADJISKLOOF TAXI RANK DISTRICT MOPANI VIA SENWAMOKGOPE VILLAGE, LEMONDOKOP VILLAGE, BONGANI, R81, MOOKETSI, R36, BRANDBONTJIES, MODJADJISKLOOF BOTHA STREET, MODJADJISKLOOF TAXI RANK.

RETURN JOURNEY: VIA THE FORWARD ROUTE IN REVERSE.

7.1.1.7. Mamaila (Greater Letaba Rural) (Origin), BOSMAN STREET/ DAIRY MALL TAXI RANK (Destination) -BRCLP09801(520BBI1001XR10224739)ROUTE 7

FORWARD JOURNEY

LOADING FROM MAMAILA TAXI RANK, WHOLESALE IN MOPANI DISTRICT PROCEED TO D11 ROAD, JOIN R81 TURN

RIGHT, PASS MOOKETSI GARAGE TURN RIGHT INTO R81 PROCEED STRAIGHT FROM R81 INTO THABO MBEKI STRFFT

IN POLOKWANE, (SUBJECT TO THE CONDITION THAT NO

PASSENGERS BE LOADED AND OFF-LOADED AT MOOKETSE

GARAGE, SEKGOPO, DIKGALE, MAKOTOPONG, KOTISHING AND

POLOKWANE, PROCEED STRAIGHT INTO R101 ROAD PASS

MOKOPANE, MOOKGOPONG, BELA-BELA, OFF-LOADING AT

HAMMANSKRAAL TAXI RANK PROCEED STRAIGHT TO PRETORIA VIA STORM VOEL ROAD. TURN LEFT INTOC.R SWART HIGHWAY, TURN RIGHT INTO SOUTPANSBERG ROAD

INTOBLOED STREET, TURN LEFT INTO ANDRIES STREET AND TURN RIGHT INTO SCHEIDING STREET.OFFLOADING

IN BOSMAN TAXI RANK PROCEED IN JEFF MASEMOLA STREET TURN RIGHT INTO ANDRIES STREET. JOIN R21, OFFLOADING IN OAKMOR STATION, OFFLOADING IN MIDRAND, BEN SCHOEMAN HIGHWAY, TURN LEFT

INTO JOE SLOVO,OFFLOADING IN NOORD STREET,TURN RIGHT INTO JEPPE STREET TAXI RANK,NO LOADING IN OAKMOR, MIDRAND,JOHANESBURG AND TURN BACK INTO BEN SCHOEMAN HIGHWAY INTO PRETORIA BOSMAN TAXI RANK. LOADING IN BOSMAN TAXI RANK.

ALTERNATIVE.

LOADING FROM MAMAILA TAXI RANK, WHOLESALE IN MOPANI DISTRICT PROCEED TO D11 ROAD, JOIN R81 TURN

RIGHT, PASS MOOKETSI GARAGE TURN RIGHT INTO R81 PROCEED STRAIGHT FROM R81 INTO THABO MBEKI STREET

IN POLOKWANE, (SUBJECT TO THE CONDITION THAT NO PASSENGERS BE LOADED AND OFF-LOADED AT MOOKETSE GARAGE, SEKGOPO, DIKGALE, MAKOTOPONG, KOTISHING AND POLOKWANE, PROCEED STRAIGHT INTO N1(TOLL ROAD) OFF-RAMP AT HAMMANSKRAAL AND PROCEED TO HAMMANSKRAAL TAXI RANK PROCEED STRAIGHT TO PRETORIA VIA STORM VOEL ROAD, TURN LEFT INTOC.R SWART HIGHWAY, TURN RIGHT INTO SOUTPANSBERG ROAD INTOBLOED STREET, TURN LEFT INTO ANDRIES STREET AND TURN RIGHT INTO SCHEIDING STREET, OFFLOADING IN BOSMA TAXI RANK PROCEED IN JEFF MASEMOLA STREET TURN RIGHT INTO ANDRIES STREET, JOIN R21, OFFLOADING IN OAKMOR STATION, OFFLOADING IN MIDRAND, BEN SCHOEMAN HIGHWAY, TURN LEFT INTO JOE SLOVO, OFFLOADING IN NOORD STREET, TURN RIGHT INTO JEPPE STREET TAXI RANK, NO LOADING IN OAKMOR, MIDRAND, JOHANESBURG AND TURN BACK INTO BEN SCHOEMAN HIGHWAY INTO PRETORIA BOSMAN TAXI RANK. LOADING IN BOSMAN TAXI RANK.

RETURN JOURNEY VIA THE SAME ROUTE IN REVERSE.

- 7.2.) Current List of Routes
- 7.2.1.) Minibus taxi-type service
- 7.2.1.1. Soekmekaar (Polokwane Rural) (Origin), Louis Trichardt (Destination) BRCLP1309(520AK15100C310047736)ROUTE 4.

FROM SOEKMEKAAR TAXI RANK DISTRICT CAPRICORN TO MAKHADO ELTIVILLAS SHOPPING COMPLEX TAXI RANK DISTRICT VHEMBE VIA ROAD R36, N1 NORTH, BANDELIERKOP, LALAPANZI HOTEL, ADAMS APPLE HOTEL, MAKHADO TOWN, RISSK STREET, ELTIVILLAS SHOPPING COMPLEX TAXI RANK.

RETURN JOURNEY: VIA THE FORWARD JOURNEY IN REVERSE.

SUBJECT TO THE CONDITION THAT PASSENGERS MAY BE LOADED AND OFFLOADED ALONG THE ROUTE.

 AOLPLPRE14126 2) Kweletji John Msiza 6203145423087 UMPPB112954 Transfer of OL O 	 P.O Box 237, Rosenokal, Sekhukhune, 1066 TUBATSE TAXI ASSOCIATION 1 x 15 (Seating) Gazette Number: APRIL2017 (26 Apr 2017)
7.1.) Proposed List of Routes7.1.1.) Minibus taxi-type service	
7.1.1.1. Steelpoort/Burgersfort (Origin), Phasha (Makhuduthama	aga Rural) (Destination) -

MPBRC001068(8100JV52094P10051292)From Steelpoort to Mampuru via Longtill and Phasha.

- 7.1.1.2. Steelpoort/Burgersfort (Origin), Witbank (Destination) MPBRC001069(8100JV8100MX10051293)From Loporogong to Witbank via Middelburg
- 7.1.1.3. Burgersfort (Greater Tubatse Rural) (Origin), Leporogong(Lebowakgomo) (Lepelle-Nkumpi Rural) (Destination) -MPBRC001070(82093C520ALB10051321)From Burgersfort to Loporogong and Back
- 7.1.1.4. Lydenburg (Lydenburg) (Origin), Jane Furse (Makhuduthamaga Rural) (Destination) -MPBRC001067(8200XJ52095E10051261)From Lydenburg to Jane Fursse

7.1.1.5. Burgersfort (Greater Tubatse Rural) (Origin), Steelpoort/Burgersfort (Destination) -MPBRC001064(82093C8100JV00051258)From Burgersfort to Steelpoort

1) AOLPLPRE14126 2) MOKONE JOHANNES MASHA 4 4609035449085	3) P.O. BOX 576, NGWAABE, SEKHUKHUNE, 1058 TUBATSE TAXI ASSOCIATION	
4 4009030449000 4) LLPLOLB53302 Additional Authority	5) 1 x 14 (Seating)	
6)	Gazette Number: APRIL2017 (26 Apr 2017)	
7.1.) Proposed List of Routes7.1.1.) Minibus taxi-type service		
7.1.1.1. Steelpoort/Burgersfort (Origin), Phasha (Makhuduthamaga Rural) (Destination) - MPBRC001068(8100JV52094P10051292)From Steelpoort to Mampuru via Longtill and Phasha.		
7.1.1.2. Steelpoort/Burgersfort (Origin), Witbank (Destination) - Witbank via Middelburg	MPBRC001069(8100JV8100MX10051293)From Loporogong to	
7.1.1.3. Burgersfort (Greater Tubatse Rural) (Origin), Leporogong(Lebowakgomo) (Lepelle-Nkumpi Rural) (Destination) - MPBRC001070(82093C520ALB10051321)From Burgersfort to Loporogong and Back		
7.1.1.4. Lydenburg (Lydenburg) (Origin), Jane Furse (Makhuduthamaga Rural) (Destination) - MPBRC001067(8200XJ52095E10051261)From Lydenburg to Jane Fursse		
7.1.1.5. Burgersfort (Greater Tubatse Rural) (Origin), Steelpoort/Burgersfort (Destination) - MPBRC001064(82093C8100JV00051258)From Burgersfort to Steelpoort		
7.1.1.6. Burgersfort (Greater Tubatse Rural) (Origin), Jane Furse (Makhuduthamaga Rural) (Destination) - MPBRC001065(82093C52095E10051259)From Burgersfort to Jane-Furse.		
7.2.) Current List of Routes		
7.2.1.) Minibus taxi-type service		
7.2.1.1. Burgersfort (Greater Tubatse Rural) (Origin), Jane Furs MPBRC001065(82093C52095E10051259)From Burge		
7.2.1.2. Steelpoort/Burgersfort (Origin), Witbank (Destination) - MPBRC001069(8100JV8100MX10051293)From Loporogong to Witbank via Middelburg		
7.2.1.3. Lydenburg (Lydenburg) (Origin), Jane Furse (Makhuduthamaga Rural) (Destination) - MPBRC001067(8200XJ52095E10051261)From Lydenburg to Jane Fursse		
1) AOLPLPRE14126 2) JOHANNES JANTJIE MAHLANGU 8 6203035311087	 P O BOX 275, SEHLAKWANE, SEKHUKHUNE, 1047 Groblersdal taxi Association 	
4) LMPPB110652 Amendment of Route	5) 1 x 15 (Seating)	
6)	Gazette Number: APRIL2017 (26 Apr 2017)	
7.1.) Proposed List of Routes7.1.1.) Minibus taxi-type service		
7.1.1.1. Groblersdal (Origin) - mpbrc00129(81006V10039936)F	From Groblersdal to Stoffberg	
	for crossiciour to clonberg.	
7.1.1.2. Groblersdal (Origin), Groblersdal (Destination) - mpbrc00127(81006V81006V00039937)From Groblersdal to Maleoskop		
7.1.1.3. Groblersdal (Groblersdal) (Origin), Groblersdal (Groblersdal) (Destination) - MPBRC000241(8201NM8201NM00042101)From Groblersdal to Loskop Dam.		
7.1.1.4. Groblersdal (Groblersdal) (Origin), Matshiding (Dr J S Moroka Rural) (Destination) - MPBRC000242(8201NM8200UO10042102)From Groblersdal to Matshiding		
7.1.1.5. Groblersdal (Groblersdal) (Origin), Pietersburg Central (Pietersburg) (Destination) - MPBRC000243(8201NM52090G10042103)From Groblersdal to Polokwane		

^{7.1.1.6.} Burgersfort (Greater Tubatse Rural) (Origin), Jane Furse (Makhuduthamaga Rural) (Destination) -MPBRC001065(82093C52095E10051259)From Burgersfort to Jane-Furse.

- 7.1.1.6. Groblersdal (Groblersdal) (Origin), Groblersdal (Groblersdal) (Destination) -MPBRC000244(8201NM8201NM00042104)From Groblersdal to Stoffberg.
- 7.1.1.7. Groblersdal (Groblersdal) (Origin), Groblersdal (Groblersdal) (Destination) -MPBRC000447(8201NM8201NM00042407)From Groblersdal to Monsterlus
- 7.1.1.8. Groblersdal (Groblersdal) (Origin), PARK CITY MAIN TAXI RANK (Johannesburg) (Destination) -BRCL010112(5201NM1000Z710179487)ROUTE 1

FORWARD JOURNEY

FROM GROBLERSDAL TAXI RANK TO BENONI, OAKMORE, PRETORIA(BOSMAN STATION), AND PROCEED TO JOHANNESBURG PARK CITY TAXI RANK.

ALTERNATIVE ROUTE

FROM GROBLERSDAL TAXI RANK, TO PRETORIA(BOSMAN STATION), AND PROCEED TO JOHANNESBURG PARK CITY TAXI RANK.

RETURN JOURNEY VIA THE SAME ROUTE IN REVERSE.

7.1.1.9. Groblersdal (Origin), Witbank (Destination) - BRCLP0010019(51006V8100MX10179488)ROUTE 2

FORWARD JOURNEY

FROM GROBLERSDAL TAXI RANK TO WITBANK TAXI RANK.

RETURN JOURNEY VIA THE SAME ROUTE IN REVERSE

7.1.1.1 Groblersdal (Origin), Kwaggafontein (Thembisile Rural) (Destination) - BRCLP909823(51006V8200UG10179489)ROUTE 10

FORWARD JOURNEY

FROM GROBLERSDAL TAXI RANK TO MATSHIDING, DENNILTON AND PROCEED TO KWAGGAFONTEIN TAXI RANK.

RETURN JOURNEY VIA THE SAME RPOUTE IN REVERSE

7.1.1.1 Groblersdal (Origin), Burgersfort (Greater Tubatse Rural) (Destination) -BRCLP10168804(51006V52093C10179491)ROUTE 11

FORWARD JOURNEY.

FROM GROBLERSDAL TAXI RANK TO STOFBERG, STEELPOORT, AND PROCEED TO BURGERSFORD TAXI RANK.

RETURN JOURNEY VIA THE SAME ROUTE IN REVERSE.

7.1.1.1 Groblersdal (Origin), Jane Furse (Makhuduthamaga Rural) (Destination) -BRCLP0050031(51006V52095E10179492)ROUTE 5

FORWARD JOURNEY

FROM GROBLERSDAL TAXI RANK TO MOTETEMA, TAFELKOP, MONSTERLUS, JANE FURSE, VLEISBOOM, PHOKWANE, AND PROCEED TO JANE FURSE TAXI RANK.

RETURN JOURNEY VIA THE SAME ROUTE IN REVERSE

7.1.1.1 Groblersdal (Origin), Siyabuswa (Dr J S Moroka Rural) (Destination) - BRCLP099009(51006V8201MS10179493)ROUTE 9

FORWARD JOURNEY

FROM GROBLERSDAL TAXI RANK TO MARBLE HALL AND PROCEED TO SEYABUSWA TAXI RANK.

RETURN JOURNEY VIA THE SAME ROUTE IN REVERSE.

7.1.1.1 Groblersdal (Origin), Middelburg (Middelburg - MP) (Destination) - BRCLP0020022(51006V82026810179494)ROUTE 3

FORWARD JOURNEY

FROM GROBLERSDAL TAXI RANK TO MIDDELBURG TAXI RANK.

RETURN JOURNEY VIA THE SAME ROUTE IN REVERSE.

7.1.1.1 Groblersdal (Origin), Tsimanyane (Greater Marble Hall Rural) (Destination) -BRCLP00778(51006V52097O10179500)ROUTE 7

FORWARD JOURNEY

FROM GROBLERSDAL TAXI RANK TO LEGOLANENG, TSIMANYANA, VAALBANK, MABITSI, MMOTWANENG AND PROCEED TO TSIMANYANE TAXI RANK.

ALTERNATIVE ROUTE.

FROM GROBLERSDAL TAXI RANK TO RAMOGWERANE, SERITHING, MOHLALAOTWANA AND PROCEED TO TSIMANYANE TAXI RANK.

RETURN JOURNEY VIA THE SAME ROUTE IN REVERSE.

7.1.1.1 Groblersdal (Origin), ZAAIPLAAS (Destination) - BRCLP0022440(51006V5100PH00179501)ROUTE 6

FORWARD JOURNEY

FRON GROBLERSDAL TAXI RANK TO MOTETEMA, MONSTERLUS, MAKHOPHENG, AND PROCEED TO ZAAIPLAAS TAXI RANK.

RETURN JOURNEY VIA THE SAME ROUTE IN REVERSE.

7.1.1.1 Groblersdal (Origin), Leeufontein (Greater Marble Hall Rural) (Destination) -BRCLP118184(51006V5201NT10179505)ROUTE 8

FORWARD JOURNEY

FROM GROBLERSDAL TAXI RANK TO MOGANYAKA, AND PROCEED TO LEEUFONTEIN TAXI RANK

RETURN JOURNEY VIA THE SAME ROUTE IN REVERSE

7.1.1.1 Groblersdal (Origin), Pick 'n Pay Taxi Rank (Destination) - BRCLP00400311(51006V5100PI10179512)ROUTE 4

FORWARD JOURNEY

FROM GROBLERSDAL TAXI RANK TO LEEUWFONTEIN, APEL, LEBOWAKGOMO AND PROCEED TO POLOKWANE PICK'N PAY TAXI RANK.

RETURN JOURNEY VIA THE SAME ROUTE IN REVERSE.

SUBJECT TO THE CONDITION THAT NO PASSENGERS MAY BE LOADED AND OFF-LOADED ALONG THE ENTIRE ROUTE.

7.1.1.1 Groblersdal (Origin), Stofberg (Destination) - BRCLP1927261(51006V5100PJ00179513)ROUTE 12

FORWARD JOURNEY

FROM GROBLERSDAL TAXI RANK TO MALEOSKOP, AND PROCEED TO STOFBERG TAXI RANK.

RETURN JOURNEY VIA THE SAME ROUTE IN REVERSE.

- 7.2.) Current List of Routes
- 7.2.1.) Minibus taxi-type service
- 7.2.1.1. Groblersdal (Origin) mpbrc00129(81006V10039936)From Groblersdal to Stoffberg.
- 7.2.1.2. Groblersdal (Origin), Groblersdal (Destination) mpbrc00127(81006V81006V00039937)From Groblersdal to Maleoskop.
- 7.2.1.3. Groblersdal (Groblersdal) (Origin), Groblersdal (Groblersdal) (Destination) -

MPBRC000241(8201NM8201NM00042101)From Groblersdal to Loskop Dam.

- 7.2.1.4. Groblersdal (Groblersdal) (Origin), Matshiding (Dr J S Moroka Rural) (Destination) -MPBRC000242(8201NM8200UO10042102)From Groblersdal to Matshiding
- 7.2.1.5. Groblersdal (Groblersdal) (Origin), Pietersburg Central (Pietersburg) (Destination) -MPBRC000243(8201NM52090G10042103)From Groblersdal to Polokwane
- 7.2.1.6. Groblersdal (Groblersdal) (Origin), Groblersdal (Groblersdal) (Destination) -MPBRC000244(8201NM8201NM00042104)From Groblersdal to Stoffberg.
- 7.2.1.7. Groblersdal (Groblersdal) (Origin), Groblersdal (Groblersdal) (Destination) -MPBRC000447(8201NM8201NM00042407)From Groblresdal to Monsterlus

1) AOLPLPRE14127 1	2) ML DITSHEGO 7602185309081	 P O BOX 401, DENNILTON, DENNILTON, 1030 DENNILTON TAXI ASSOCIATION
4) LMPPB15381 6)	Amendment of Route	5) 1 x 13 (Seating) Gazette Number: APRIL2017 (26 Apr 2017)

7.1.) Proposed List of Routes

- 7.1.1.) Minibus taxi-type service
- 7.1.1.1. Dennilton (Greater Groblersdal Rural) (Origin), Siyabuswa (Dr J S Moroka Rural) (Destination) -MPBRC000433(8200UX8201MS10042392)From Philadelphia to Siyabuswa.
- 7.1.1.2. Dennilton (Greater Groblersdal Rural) (Origin), Dennilton (Greater Groblersdal Rural) (Destination) -MPBRC000434(8200UX8200UX00042393)From Philadelphia to Kgobokwane.
- 7.1.1.3. Dennilton (Greater Groblersdal Rural) (Origin), Marble Hall (Marblehall) (Destination) -MPBRC000435(8200UX8201N610042394)From Philadelphia to Marble Hall.
- 7.1.1.4. Dennilton (Greater Groblersdal Rural) (Origin), Kwamhlanga (Kwamahlanga) (Destination) -MPBRC000436(8200UX8201D610042395)From Philadelphia to Verena.
- 7.1.1.5. Groblersdal (Groblersdal) (Origin), Groblersdal (Groblersdal) (Destination) -MPBRC000437(8201NM8201NM00042396)From Philadelphia to Groblersdal.
- 7.1.1.6. Dennilton (Greater Groblersdal Rural) (Origin), Loskop Dam (Greater Groblersdal Rural) (Destination) -MPBRC000438(8200UX8209VY00042397)From Philadelphia to Loskopdam.
- 7.1.1.7. Dennilton (Greater Groblersdal Rural) (Origin), Dennilton (Greater Groblersdal Rural) (Destination) -MPBRC000439(8200UX8200UX00042398)From Philadelphia to Makuleng.
- 7.1.1.8. Dennilton (Greater Groblersdal Rural) (Origin), Mpheleng (Greater Groblersdal Rural) (Destination) MPBRC000440(8200UX8203FM00042399)From Philadelphia to Mpheleng.
- 7.1.1.9. Dennilton (Greater Groblersdal Rural) (Origin), Marble Hall (Marblehall) (Destination) -MPBRC000441(8200UX8201N610042400)From Kgobokwane to Marble hall
- 7.1.1.1 Dennilton (Greater Groblersdal Rural) (Origin), Dennilton (Greater Groblersdal Rural) (Destination) -MPBRC000442(8200UX8200UX00042401)From Dennilton to Makuleng.
- 7.1.1.1 Dennilton (Greater Groblersdal Rural) (Origin), Ntwane (Greater Groblersdal Rural) (Destination) -MPBRC000443(8200UX8203FT00042403)From Dennilton to Ntwane/Thabakhubedu.
- 7.1.1.1 Dennilton (Greater Groblersdal Rural) (Origin), Dennilton (Greater Groblersdal Rural) (Destination) -MPBRC000444(8200UX8200UX00042404)From Dennilton to Phooko.
- 7.1.1.1 Dennilton (Greater Groblersdal Rural) (Origin), Tembisa (Midrand/Rabie Ridge/Ivory Park) (Destination) -MPBRC000445(8200UX1205LZ10042405)From Moteti to Tembisa via Kalkfontein.
- 7.1.1.1 Moteti (Greater Groblersdal Rural) (Origin), Tembisa (Midrand/Rabie Ridge/Ivory Park) (Destination) -MPBRC000446(8200UR1205LZ10042406)From Moteti to Tembisa via Pretoria
- 7.1.1.1 Dennilton (Greater Groblersdal Rural) (Origin), Park Station Taxi Rank(Johannesburg) (Destination) -BRCLP020222(5200UX10010Z10179521)ROUTE 1

FORWARD JOURNEY

FROM DENNILTON TAXI RANK TO BRONKHORSPRUIT, TEMBISA, KAALFONTEIN, PRETORIA PROCEED TO JOHANNESBURG PARK STATION TAXI RANK.

ALTERNATIVE ROUTE.

FROM DENNILTON TAXI RANK TO PRETORIA, SPRINGS, BENONI AND PROCEED TO JOHANNESBURG TAXI RANK.

RETURN JOURNEY VIA THE SAME ROUTE IN REVERSE.

7.1.1.1 Dennilton (Greater Groblersdal Rural) (Origin), Witbank (Destination) - BRCLP10220(5200UX8100MX10179522)ROUTE 2

FORWARD JOURNEY

FROM DENNILTON TAXI RANK TO MIDDELBURG AND PROCEED TO WITBANK TAXI RANK.

ALTERNATIVE ROUTE

FROM DENNILTON TAXI RANK TO LOSKOP, MIDDELBURG AND PROCEED TO WITBANK TAXI RANK.

RETURN JOURNEY VIA THE SAME ROUTE IN REVERSE

7.1.1.1 Dennilton (Greater Groblersdal Rural) (Origin), polokwane pick `n pay taxi rank (Pietersburg) (Destination) -BRCLP121040(5200UX520AJX10179523)ROUTE 3

FORWARD JOURNEY

FROM DENNILTON TAXI RANK TO POLOKWANE PICK & PAY TAXI RANK

RETURN JOURNEY VIA THE SAME ROUTE IN REVERSE.

7.1.1.1 Dennilton (Greater Groblersdal Rural) (Origin), Groblersdal (Destination) -BRCLP210091(5200UX51006V00179526)ROUTE 4

FORWARD JOURNEY

FROM DENNILTON TAXI RANK TO MAKULENG, NTWANA, THABAKHUBEDU, MARAPONG AND PROCEED TO GROBLERSDAL TAXI RANK.

RETURN JOURNEY VIA THE SAME ROUTE IN REVERSE.

7.1.1.1 Dennilton (Greater Groblersdal Rural) (Origin), Jane Furse (Makhuduthamaga Rural) (Destination) -BRCLP0110098(5200UX52095E10179527)ROUTE 8

FORWARD JOURNEY

FROM DENNILTON TAXI RANK TO GROBLERSDAL, MOTETEMA, MONSTERLUS AND PROCEED TO JANE-FURSE TAXI RANK.

RETURN JOURNEY VIA THE SAME ROUTE IN REVERSE

7.1.1.2 Dennilton (Greater Groblersdal Rural) (Origin), Groblersdal (Destination) -BRCLP220190(5200UX51006V00179528)ROUTE 5

FORWARD JOURNEY

FROM DENNILTON TAXI RANK TO PHILADELPHIA, MATSHIDING, SIYABUSWA, KGOBOKWANE, MARBLE-HALL AND PROCEED TO GROBLERSDAL TAXI RANK.

RETURN JOURNEY VIA THE SAME ROUTE IN REVERSE.

7.1.1.2 Dennilton (Greater Groblersdal Rural) (Origin), Moloto (Kwamahlanga) (Destination) -BRCLP220211(5200UX8201D310179530)ROUTE 7

FORWARD JOURNEY

FROM DENNILTON TAXI RANK TO MOTETI, BUNDU, VERENA, MATHYSENLOOP, KWA-MHLANGA AND PROCEED TO MOLOTO TAXI RANK.

RETURN JOURNEY VIA THE SAME ROUTE IN REVERSE.

7.1.1.2 Dennilton (Greater Groblersdal Rural) (Origin), Marble Hall (Marblehall) (Destination) -BRCLP09934(5200UX5201N610179531)ROUTE 6

FORWARD JOURNEY

FROM DENNILTON TAXI RANK TO MPHELENG, DA-MATLALA AND PROCEED TO MARBLE-HALL TAXI RANK.

RETURN JOURNEY VIA THE SAME ROUTE IN REVERSE.

7.2.) Current List of Routes

7.2.1.) Minibus taxi-type service

- 7.2.1.1. Dennilton (Greater Groblersdal Rural) (Origin), Siyabuswa (Dr J S Moroka Rural) (Destination) -MPBRC000433(8200UX8201MS10042392)From Philadelphia to Siyabuswa.
- 7.2.1.2. Dennilton (Greater Groblersdal Rural) (Origin), Dennilton (Greater Groblersdal Rural) (Destination) -MPBRC000434(8200UX8200UX00042393)From Philadelphia to Kgobokwane.
- 7.2.1.3. Dennilton (Greater Groblersdal Rural) (Origin), Marble Hall (Marblehall) (Destination) -MPBRC000435(8200UX8201N610042394)From Philadelphia to Marble Hall.
- 7.2.1.4. Dennilton (Greater Groblersdal Rural) (Origin), Kwamhlanga (Kwamahlanga) (Destination) -MPBRC000436(8200UX8201D610042395)From Philadelphia to Verena.
- 7.2.1.5. Groblersdal (Groblersdal) (Origin), Groblersdal (Groblersdal) (Destination) -MPBRC000437(8201NM8201NM00042396)From Philadelphia to Groblersdal.
- 7.2.1.6. Dennilton (Greater Groblersdal Rural) (Origin), Loskop Dam (Greater Groblersdal Rural) (Destination) -MPBRC000438(8200UX8209VY00042397)From Philadelphia to Loskopdam.
- 7.2.1.7. Dennilton (Greater Groblersdal Rural) (Origin), Dennilton (Greater Groblersdal Rural) (Destination) -MPBRC000439(8200UX8200UX00042398)From Philadelphia to Makuleng.
- 7.2.1.8. Dennilton (Greater Groblersdal Rural) (Origin), Mpheleng (Greater Groblersdal Rural) (Destination) -MPBRC000440(8200UX8203FM00042399)From Philadelphia to Mpheleng.
- 7.2.1.9. Dennilton (Greater Groblersdal Rural) (Origin), Marble Hall (Marblehall) (Destination) -MPBRC000441(8200UX8201N610042400)From Kgobokwane to Marble hall
- 7.2.1.1 Dennilton (Greater Groblersdal Rural) (Origin), Dennilton (Greater Groblersdal Rural) (Destination) -MPBRC000442(8200UX8200UX00042401)From Dennilton to Makuleng.
- 7.2.1.1 Dennilton (Greater Groblersdal Rural) (Origin), Ntwane (Greater Groblersdal Rural) (Destination) -MPBRC000443(8200UX8203FT00042403)From Dennilton to Ntwane/Thabakhubedu.
- 7.2.1.1 Dennilton (Greater Groblersdal Rural) (Origin), Dennilton (Greater Groblersdal Rural) (Destination) -MPBRC000444(8200UX8200UX00042404)From Dennilton to Phooko.
- 7.2.1.1 Dennilton (Greater Groblersdal Rural) (Origin), Tembisa (Midrand/Rabie Ridge/Ivory Park) (Destination) -MPBRC000445(8200UX1205LZ10042405)From Moteti to Tembisa via Kalkfontein.
- 7.2.1.1 Moteti (Greater Groblersdal Rural) (Origin), Tembisa (Midrand/Rabie Ridge/Ivory Park) (Destination) -MPBRC000446(8200UR1205LZ10042406)From Moteti to Tembisa via Pretoria

1) AOLPLPRE14127	7 2) NKHANGWELENI NANCY	MUTHEIWANA Box 9774, Thohoyandou, Vhembe, 0945 VUWANI TAX	I.
2	6810071011080	ASSOCIATION	
4) LLPLOLB7208	Transfer of OL	5) 1 x 14 (Seating)	
6)		Gazette Number: APRIL2017 (26 Apr 2017)	

7.1.) Proposed List of Routes

7.1.1.) Minibus taxi-type service

7.1.1.1. Majosi (Louis Trichardt Rural) (Origin), sibasa (Thohayandou) (Destination) -BRCLP1112(520AHC5209VL10046564)ROUTE 11 MAJOSI TO SIBASA

> VIA THE FOLLOWING ROUTES.LOADING AND OFFLOADING MAJOSI NEW ENGLAND, MASIA POST OFFICE TURN RIGHT TO, KURULENI, VYEBOOM, VUWANI, TSHINO, MAHEMATSHENA, ZWIKWENGANI T JUNCTION TURN RIGHT TO PUNDA MALIA ROAD R524, TSHILIDZINI HOSPITAL, SHAYANDIMA INDUSTRIAL SITE, J.J MOTORS TURN TO THE LEFT INTO MPHEPHU STREET TURN INTO TSHANDUKO TO MVUSULUDZO TAXI RANK, RETURN TO MPHEPHU STREET, VENDA PLAZA TAXI RANK, MINISTERS HOUSE, SIBASA TAXI RANK, RETURN JOURNEY THE SAME ROUTE

1) AOLPLPRE14127 2) ML DITSHEGO 7602185309081	3) P O BOX 401, DENNILTON, DENNILTON, 1030
3	DENNILTON TAXI ASSOCIATION
LLPLOLB23890 Amendment of Route	5) 1 x 15 (Seating)
6)	Gazette Number: APRIL2017 (26 Apr 2017)

7.1.) Proposed List of Routes

- 7.1.1.) Minibus taxi-type service
- 7.1.1.1. Dennilton (Greater Groblersdal Rural) (Origin), Siyabuswa (Dr J S Moroka Rural) (Destination) -MPBRC000433(8200UX8201MS10042392)From Philadelphia to Siyabuswa.
- 7.1.1.2. Dennilton (Greater Groblersdal Rural) (Origin), Dennilton (Greater Groblersdal Rural) (Destination) -MPBRC000434(8200UX8200UX00042393)From Philadelphia to Kgobokwane.
- 7.1.1.3. Dennilton (Greater Groblersdal Rural) (Origin), Marble Hall (Marblehall) (Destination) -MPBRC000435(8200UX8201N610042394)From Philadelphia to Marble Hall.
- 7.1.1.4. Dennilton (Greater Groblersdal Rural) (Origin), Kwamhlanga (Kwamahlanga) (Destination) -MPBRC000436(8200UX8201D610042395)From Philadelphia to Verena.
- 7.1.1.5. Groblersdal (Groblersdal) (Origin), Groblersdal (Groblersdal) (Destination) -MPBRC000437(8201NM8201NM00042396)From Philadelphia to Groblersdal.
- 7.1.1.6. Dennilton (Greater Groblersdal Rural) (Origin), Loskop Dam (Greater Groblersdal Rural) (Destination) -MPBRC000438(8200UX8209VY00042397)From Philadelphia to Loskopdam.
- 7.1.1.7. Dennilton (Greater Groblersdal Rural) (Origin), Dennilton (Greater Groblersdal Rural) (Destination) -MPBRC000439(8200UX8200UX00042398)From Philadelphia to Makuleng.
- 7.1.1.8. Dennilton (Greater Groblersdal Rural) (Origin), Mpheleng (Greater Groblersdal Rural) (Destination) MPBRC000440(8200UX8203FM00042399)From Philadelphia to Mpheleng.
- 7.1.1.9. Dennilton (Greater Groblersdal Rural) (Origin), Marble Hall (Marblehall) (Destination) -MPBRC000441(8200UX8201N610042400)From Kgobokwane to Marble hall
- 7.1.1.1 Dennilton (Greater Groblersdal Rural) (Origin), Dennilton (Greater Groblersdal Rural) (Destination) MPBRC000442(8200UX8200UX00042401)From Dennilton to Makuleng.
- 7.1.1.1 Dennilton (Greater Groblersdal Rural) (Origin), Ntwane (Greater Groblersdal Rural) (Destination) MPBRC000443(8200UX8203FT00042403)From Dennilton to Ntwane/Thabakhubedu.
- 7.1.1.1 Dennilton (Greater Groblersdal Rural) (Origin), Dennilton (Greater Groblersdal Rural) (Destination) MPBRC000444(8200UX8200UX00042404)From Dennilton to Phooko.
- 7.1.1.1 Dennilton (Greater Groblersdal Rural) (Origin), Tembisa (Midrand/Rabie Ridge/Ivory Park) (Destination) -MPBRC000445(8200UX1205LZ10042405)From Moteti to Tembisa via Kalkfontein.
- 7.1.1.1 Moteti (Greater Groblersdal Rural) (Origin), Tembisa (Midrand/Rabie Ridge/Ivory Park) (Destination) -MPBRC000446(8200UR1205LZ10042406)From Moteti to Tembisa via Pretoria
- 7.1.1.1 Dennilton (Greater Groblersdal Rural) (Origin), Park Station Taxi Rank(Johannesburg) (Destination) -BRCLP020222(5200UX10010Z10179521)ROUTE 1

FORWARD JOURNEY

FROM DENNILTON TAXI RANK TO BRONKHORSPRUIT, TEMBISA, KAALFONTEIN, PRETORIA PROCEED TO

JOHANNESBURG PARK STATION TAXI RANK.

ALTERNATIVE ROUTE.

FROM DENNILTON TAXI RANK TO PRETORIA, SPRINGS, BENONI AND PROCEED TO JOHANNESBURG TAXI RANK.

RETURN JOURNEY VIA THE SAME ROUTE IN REVERSE.

7.1.1.1 Dennilton (Greater Groblersdal Rural) (Origin), Witbank (Destination) - BRCLP10220(5200UX8100MX10179522)ROUTE

FORWARD JOURNEY

FROM DENNILTON TAXI RANK TO MIDDELBURG AND PROCEED TO WITBANK TAXI RANK.

ALTERNATIVE ROUTE

FROM DENNILTON TAXI RANK TO LOSKOP, MIDDELBURG AND PROCEED TO WITBANK TAXI RANK.

RETURN JOURNEY VIA THE SAME ROUTE IN REVERSE

7.1.1.1 Dennilton (Greater Groblersdal Rural) (Origin), polokwane pick `n pay taxi rank (Pietersburg) (Destination) -BRCLP121040(5200UX520AJX10179523)ROUTE 3

FORWARD JOURNEY

FROM DENNILTON TAXI RANK TO POLOKWANE PICK & PAY TAXI RANK

RETURN JOURNEY VIA THE SAME ROUTE IN REVERSE.

7.1.1.1 Dennilton (Greater Groblersdal Rural) (Origin), Groblersdal (Destination) -BRCLP210091(5200UX51006V00179526)ROUTE 4

FORWARD JOURNEY

FROM DENNILTON TAXI RANK TO MAKULENG, NTWANA, THABAKHUBEDU, MARAPONG AND PROCEED TO GROBLERSDAL TAXI RANK.

RETURN JOURNEY VIA THE SAME ROUTE IN REVERSE.

7.1.1.1 Dennilton (Greater Groblersdal Rural) (Origin), Jane Furse (Makhuduthamaga Rural) (Destination) -BRCLP0110098(5200UX52095E10179527)ROUTE 8

FORWARD JOURNEY

FROM DENNILTON TAXI RANK TO GROBLERSDAL, MOTETEMA, MONSTERLUS AND PROCEED TO JANE-FURSE TAXI RANK.

RETURN JOURNEY VIA THE SAME ROUTE IN REVERSE

7.1.1.2 Dennilton (Greater Groblersdal Rural) (Origin), Groblersdal (Destination) -BRCLP220190(5200UX51006V00179528)ROUTE 5

FORWARD JOURNEY

FROM DENNILTON TAXI RANK TO PHILADELPHIA, MATSHIDING, SIYABUSWA, KGOBOKWANE, MARBLE-HALL AND PROCEED TO GROBLERSDAL TAXI RANK.

RETURN JOURNEY VIA THE SAME ROUTE IN REVERSE.

7.1.1.2 Dennilton (Greater Groblersdal Rural) (Origin), Moloto (Kwamahlanga) (Destination) -BRCLP220211(5200UX8201D310179530)ROUTE 7

FORWARD JOURNEY

FROM DENNILTON TAXI RANK TO MOTETI, BUNDU, VERENA, MATHYSENLOOP, KWA-MHLANGA AND PROCEED TO MOLOTO TAXI RANK.

RETURN JOURNEY VIA THE SAME ROUTE IN REVERSE.

7.1.1.2 Dennilton (Greater Groblersdal Rural) (Origin), Marble Hall (Marblehall) (Destination) -BRCLP09934(5200UX5201N610179531)ROUTE 6

FORWARD JOURNEY

FROM DENNILTON TAXI RANK TO MPHELENG, DA-MATLALA AND PROCEED TO MARBLE-HALL TAXI RANK.

RETURN JOURNEY VIA THE SAME ROUTE IN REVERSE.

- 7.2.) Current List of Routes
- 7.2.1.) Minibus taxi-type service
- 7.2.1.1. Dennilton (Greater Groblersdal Rural) (Origin), Siyabuswa (Dr J S Moroka Rural) (Destination) -MPBRC000433(8200UX8201MS10042392)From Philadelphia to Siyabuswa.
- 7.2.1.2. Dennilton (Greater Groblersdal Rural) (Origin), Dennilton (Greater Groblersdal Rural) (Destination) -MPBRC000434(8200UX8200UX00042393)From Philadelphia to Kgobokwane.
- 7.2.1.3. Dennilton (Greater Groblersdal Rural) (Origin), Marble Hall (Marblehall) (Destination) -MPBRC000435(8200UX8201N610042394)From Philadelphia to Marble Hall.
- 7.2.1.4. Dennilton (Greater Groblersdal Rural) (Origin), Kwamhlanga (Kwamahlanga) (Destination) -MPBRC000436(8200UX8201D610042395)From Philadelphia to Verena.
- 7.2.1.5. Groblersdal (Groblersdal) (Origin), Groblersdal (Groblersdal) (Destination) -MPBRC000437(8201NM8201NM00042396)From Philadelphia to Groblersdal.
- 7.2.1.6. Dennilton (Greater Groblersdal Rural) (Origin), Loskop Dam (Greater Groblersdal Rural) (Destination) -MPBRC000438(8200UX8209VY00042397)From Philadelphia to Loskopdam.
- 7.2.1.7. Dennilton (Greater Groblersdal Rural) (Origin), Dennilton (Greater Groblersdal Rural) (Destination) -MPBRC000439(8200UX8200UX00042398)From Philadelphia to Makuleng.
- 7.2.1.8. Dennilton (Greater Groblersdal Rural) (Origin), Mpheleng (Greater Groblersdal Rural) (Destination) MPBRC000440(8200UX8203FM00042399)From Philadelphia to Mpheleng.
- 7.2.1.9. Dennilton (Greater Groblersdal Rural) (Origin), Marble Hall (Marblehall) (Destination) -MPBRC000441(8200UX8201N610042400)From Kgobokwane to Marble hall
- 7.2.1.1 Dennilton (Greater Groblersdal Rural) (Origin), Dennilton (Greater Groblersdal Rural) (Destination) -MPBRC000442(8200UX8200UX00042401)From Dennilton to Makuleng.
- 7.2.1.1 Dennilton (Greater Groblersdal Rural) (Origin), Ntwane (Greater Groblersdal Rural) (Destination) -MPBRC000443(8200UX8203FT00042403)From Dennilton to Ntwane/Thabakhubedu.
- 7.2.1.1 Dennilton (Greater Groblersdal Rural) (Origin), Dennilton (Greater Groblersdal Rural) (Destination) -MPBRC000444(8200UX8200UX00042404)From Dennilton to Phooko.
- 7.2.1.1 Dennilton (Greater Groblersdal Rural) (Origin), Tembisa (Midrand/Rabie Ridge/Ivory Park) (Destination) -MPBRC000445(8200UX1205LZ10042405)From Moteti to Tembisa via Kalkfontein.
- 7.2.1.1 Moteti (Greater Groblersdal Rural) (Origin), Tembisa (Midrand/Rabie Ridge/Ivory Park) (Destination) -MPBRC000446(8200UR1205LZ10042406)From Moteti to Tembisa via Pretoria

1) AOLPLPRE14127	2) Zenani Maria Kabinde 6402010333088	3)	P.O Box 2459, 0	Groblersdal, Sekhukhune, 0470
	5			Groblersdal taxi	Association
2	I) LMPPB16641	Amendment of Route	5)	1 x 15 (Seating)	
6	6)		Ga	azette Number:	APRIL2017 (26 Apr 2017)

7.1.) Proposed List of Routes

7.1.1.) Minibus taxi-type service

7.1.1.1. Groblersdal (Origin) - mpbrc00129(81006V10039936)From Groblersdal to Stoffberg.

- 7.1.1.2. Groblersdal (Origin), Groblersdal (Destination) mpbrc00127(81006V81006V00039937)From Groblersdal to Maleoskop.
- 7.1.1.3. Groblersdal (Groblersdal) (Origin), Groblersdal (Groblersdal) (Destination) -MPBRC000241(8201NM8201NM00042101)From Groblersdal to Loskop Dam.
- 7.1.1.4. Groblersdal (Groblersdal) (Origin), Matshiding (Dr J S Moroka Rural) (Destination) -MPBRC000242(8201NM8200UO10042102)From Groblersdal to Matshiding
- 7.1.1.5. Groblersdal (Groblersdal) (Origin), Pietersburg Central (Pietersburg) (Destination) -MPBRC000243(8201NM52090G10042103)From Groblersdal to Polokwane
- 7.1.1.6. Groblersdal (Groblersdal) (Origin), Groblersdal (Groblersdal) (Destination) -MPBRC000244(8201NM8201NM00042104)From Groblersdal to Stoffberg.
- 7.1.1.7. Groblersdal (Groblersdal) (Origin), Groblersdal (Groblersdal) (Destination) -MPBRC000447(8201NM8201NM00042407)From Groblresdal to Monsterlus
- 7.1.1.8. Groblersdal (Groblersdal) (Origin), PARK CITY MAIN TAXI RANK (Johannesburg) (Destination) -BRCL010112(5201NM1000Z710179487)ROUTE 1

FORWARD JOURNEY

FROM GROBLERSDAL TAXI RANK TO BENONI, OAKMORE, PRETORIA(BOSMAN STATION), AND PROCEED TO JOHANNESBURG PARK CITY TAXI RANK.

ALTERNATIVE ROUTE

FROM GROBLERSDAL TAXI RANK, TO PRETORIA(BOSMAN STATION), AND PROCEED TO JOHANNESBURG PARK CITY TAXI RANK.

RETURN JOURNEY VIA THE SAME ROUTE IN REVERSE.

7.1.1.9. Groblersdal (Origin), Witbank (Destination) - BRCLP0010019(51006V8100MX10179488)ROUTE 2

FORWARD JOURNEY

FROM GROBLERSDAL TAXI RANK TO WITBANK TAXI RANK.

RETURN JOURNEY VIA THE SAME ROUTE IN REVERSE

7.1.1.1 Groblersdal (Origin), Kwaggafontein (Thembisile Rural) (Destination) - BRCLP909823(51006V8200UG10179489)ROUTE 10

FORWARD JOURNEY

FROM GROBLERSDAL TAXI RANK TO MATSHIDING, DENNILTON AND PROCEED TO KWAGGAFONTEIN TAXI RANK.

RETURN JOURNEY VIA THE SAME RPOUTE IN REVERSE

7.1.1.1 Groblersdal (Origin), Burgersfort (Greater Tubatse Rural) (Destination) -BRCLP10168804(51006V52093C10179491)ROUTE 11

FORWARD JOURNEY.

FROM GROBLERSDAL TAXI RANK TO STOFBERG, STEELPOORT, AND PROCEED TO BURGERSFORD TAXI RANK.

RETURN JOURNEY VIA THE SAME ROUTE IN REVERSE.

7.1.1.1 Groblersdal (Origin), Jane Furse (Makhuduthamaga Rural) (Destination) -BRCLP0050031(51006V52095E10179492)ROUTE 5

FORWARD JOURNEY

FROM GROBLERSDAL TAXI RANK TO MOTETEMA, TAFELKOP, MONSTERLUS, JANE FURSE, VLEISBOOM, PHOKWANE, AND PROCEED TO JANE FURSE TAXI RANK.

RETURN JOURNEY VIA THE SAME ROUTE IN REVERSE

7.1.1.1 Groblersdal (Origin), Siyabuswa (Dr J S Moroka Rural) (Destination) - BRCLP099009(51006V8201MS10179493)ROUTE

FORWARD JOURNEY

FROM GROBLERSDAL TAXI RANK TO MARBLE HALL AND PROCEED TO SEYABUSWA TAXI RANK.

RETURN JOURNEY VIA THE SAME ROUTE IN REVERSE.

7.1.1.1 Groblersdal (Origin), Middelburg (Middelburg - MP) (Destination) - BRCLP0020022(51006V82026810179494)ROUTE 3

FORWARD JOURNEY

FROM GROBLERSDAL TAXI RANK TO MIDDELBURG TAXI RANK.

RETURN JOURNEY VIA THE SAME ROUTE IN REVERSE.

7.1.1.1 Groblersdal (Origin), Tsimanyane (Greater Marble Hall Rural) (Destination) -BRCLP00778(51006V52097O10179500)ROUTE 7

FORWARD JOURNEY

FROM GROBLERSDAL TAXI RANK TO LEGOLANENG, TSIMANYANA, VAALBANK, MABITSI, MMOTWANENG AND PROCEED TO TSIMANYANE TAXI RANK.

ALTERNATIVE ROUTE.

FROM GROBLERSDAL TAXI RANK TO RAMOGWERANE, SERITHING, MOHLALAOTWANA AND PROCEED TO TSIMANYANE TAXI RANK.

RETURN JOURNEY VIA THE SAME ROUTE IN REVERSE.

7.1.1.1 Groblersdal (Origin), ZAAIPLAAS (Destination) - BRCLP0022440(51006V5100PH00179501)ROUTE 6

FORWARD JOURNEY

FRON GROBLERSDAL TAXI RANK TO MOTETEMA, MONSTERLUS, MAKHOPHENG, AND PROCEED TO ZAAIPLAAS TAXI RANK.

RETURN JOURNEY VIA THE SAME ROUTE IN REVERSE.

7.1.1.1 Groblersdal (Origin), Leeufontein (Greater Marble Hall Rural) (Destination) -BRCLP118184(51006V5201NT10179505)ROUTE 8

FORWARD JOURNEY

FROM GROBLERSDAL TAXI RANK TO MOGANYAKA, AND PROCEED TO LEEUFONTEIN TAXI RANK

RETURN JOURNEY VIA THE SAME ROUTE IN REVERSE

7.1.1.1 Groblersdal (Origin), Pick 'n Pay Taxi Rank (Destination) - BRCLP00400311(51006V5100PI10179512)ROUTE 4

FORWARD JOURNEY

FROM GROBLERSDAL TAXI RANK TO LEEUWFONTEIN, APEL, LEBOWAKGOMO AND PROCEED TO POLOKWANE PICK'N PAY TAXI RANK.

RETURN JOURNEY VIA THE SAME ROUTE IN REVERSE.

SUBJECT TO THE CONDITION THAT NO PASSENGERS MAY BE LOADED AND OFF-LOADED ALONG THE ENTIRE ROUTE.

7.1.1.1 Groblersdal (Origin), Stofberg (Destination) - BRCLP1927261(51006V5100PJ00179513)ROUTE 12

FORWARD JOURNEY

FROM GROBLERSDAL TAXI RANK TO MALEOSKOP, AND PROCEED TO STOFBERG TAXI RANK.

RETURN JOURNEY VIA THE SAME ROUTE IN REVERSE.

7.2.) Current List of Routes

7.2.1.) Minibus taxi-type service

- 7.2.1.1. Groblersdal (Origin) mpbrc00129(81006V10039936)From Groblersdal to Stoffberg.
- 7.2.1.2. Groblersdal (Origin), Groblersdal (Destination) mpbrc00127(81006V81006V00039937)From Groblersdal to Maleoskop.
- 7.2.1.3. Groblersdal (Groblersdal) (Origin), Groblersdal (Groblersdal) (Destination) -MPBRC000241(8201NM8201NM00042101)From Groblersdal to Loskop Dam.
- 7.2.1.4. Groblersdal (Groblersdal) (Origin), Matshiding (Dr J S Moroka Rural) (Destination) -MPBRC000242(8201NM8200UO10042102)From Groblersdal to Matshiding
- 7.2.1.5. Groblersdal (Groblersdal) (Origin), Pietersburg Central (Pietersburg) (Destination) -MPBRC000243(8201NM52090G10042103)From Groblersdal to Polokwane
- 7.2.1.6. Groblersdal (Groblersdal) (Origin), Groblersdal (Groblersdal) (Destination) -MPBRC000244(8201NM8201NM00042104)From Groblersdal to Stoffberg.
- 7.2.1.7. Groblersdal (Groblersdal) (Origin), Groblersdal (Groblersdal) (Destination) -MPBRC000447(8201NM8201NM00042407)From Groblresdal to Monsterlus

1) AOLPLPRE14128 2) SAMEMA TOURS CC 2001/041143/233) BOX 1040, POLOKWANE, CAPRICORN, 0699

- 4) not available New OL
- 6)

2

7.1.) Proposed List of Routes

- 7.1.1.) Scholar Transport
- 7.1.1.1. Makotopong (Polokwane Rural) (Origin), Makotopong (Polokwane Rural) (Destination) -BHIMEDDP719(12099H12099H00247920)CONVEYANCE OF SCHOLARS FROM CAPRICORN DISTRICT TO MAKOTOPONG PRIMARY SCHOOL AND RETURN.

5) 3 x 64 (Seating)

Gazette Number: APRIL2017 (26 Apr 2017)

TIME TABLE: AS PER CONTRACT WITH THE DEPT OF EDUCATION TARRIF: AS PER CONTRACT WITH THE DEPT OF EDUCATION

7.1.1.2. Makotopong (Polokwane Rural) (Origin), Makotopong (Polokwane Rural) (Destination) -BHIMEDDP719(12099H12099H00247920)CONVEYANCE OF SCHOLARS FROM CAPRICORN DISTRICT TO MAKOTOPONG PRIMARY SCHOOL AND RETURN.

TIME TABLE: AS PER CONTRACT WITH THE DEPT OF EDUCATION TARRIF: AS PER CONTRACT WITH THE DEPT OF EDUCATION

7.1.1.3. Makotopong (Polokwane Rural) (Origin), Makotopong (Polokwane Rural) (Destination) -BHIMEDDP719(12099H12099H00247920)CONVEYANCE OF SCHOLARS FROM CAPRICORN DISTRICT TO MAKOTOPONG PRIMARY SCHOOL AND RETURN.

TIME TABLE: AS PER CONTRACT WITH THE DEPT OF EDUCATION TARRIF: AS PER CONTRACT WITH THE DEPT OF EDUCATION

7.1.1.) Scholar Transport

0

7.1.1.1. seshego (Pietersburg) (Origin), seshego (Pietersburg) (Destination) -BHIMEDDP724(1209VK1209VK00247925)CONVEYANCE OF SCHOLARS FROM CAPRICORN DISTRICT TO ME MOKGATO SECONDARY SCHOOL AND RETURN.

¹⁾ AOLPLPRE14129 2) SAMEMA TOURS CC 2001/041143/233) BOX 1040, POLOKWANE, CAPRICORN, 0699

⁴⁾ not availableNew OL5) 1 x 69 (Seating) + 20 (Standing)6)Gazette Number:APRIL2017 (26 Apr 2017)

^{7.1.)} Proposed List of Routes

1) AOLPLPRE14129 2) MSESENYANE JOHN MALULEKE 6 5102185660080	3) P O BOX 1775, MOKOPANE, WATERBERG, 0600		
4) not available New OL	5) 1 x 15 (Seating)		
6)	Gazette Number: APRIL2017 (26 Apr 2017)		
7.1.) Proposed List of Routes			
7.1.1.) Charter service			
 7.1.1.1 Potgietersrus (Potgietersrus) (Origin), Potgietersrus (Potgietersrus) (Destination) - MSE7765(1201NE1201NE00247939)ROUTE 1: THE CONVEYANCE OF ORGANISED GROUP FROM TSHAMAHANZI VILLAGE IN MOKOPANE, MOGALAKWENA MUNICIPALITY TO PLACES WITHIN THE BOUNDARIES OF SOUTH AFRICA AND RETURN TO THE PLACE WHE THE PARTY WAS PICKED UP IN THE FIRST INSTANCE.SUBJECT TO THE CONDITION THAT THE CONVEYANC OF SUCH A GROUP OF PASSENGERS SHALL ONLY BE CONVEYED PROVIDED THE SAME PARTY UNDERTA A FORWARD AND RETURN JOURNEYS AS A UNIT IN THE SOLE MUTUAL PURPOSE OF ATTENDING ONE OF MORE OF THE FOLLOWING: A.A WEDDING B.A FUNERAL C.A RELIGIOUS GATHERING D.A SPORT MEETIN E.A SCHOOL OR EDUCATIONAL TRIP F.A PICNIC OR ANY SIMILAR KIND OF ORGANISED ENTERTAINMENT OR RECREATION. TIME TABLE:AS AND WHEN REQUIRED TARIFF:AS PER AGREEMENT. 			
	I LEFT INTO ZEBEDIELA ROAD TO GROOTHOEK,PROCEED D,PROCEED STRAIGHT UNTIL AT ZEBEDIELA BRICKS ON		
TIME TABLE: MORNING TRIP: SHIFT 1			
FROM TSHAMAHANZI CLINIC 05H30 TO MASODI VILLAGE 05H40 FROM MASODI VILLAGE 05H40 TO MAHWELERENG 05H50 FROM MAHWELERENG 05H50 TO POLAR PARK(WEST END MOTORS) 06H00 FROM POLAR PARK(WEST END MOTORS) 06H00 TO ZEBEDIELA BRICKS 06H50			
RETURN TRIP: FROM ZEBEDIELA BRICKS 07H10 TO POLAR PARK(WEST END MOTORS) 08H00 FROM WEST END MOTORS 08H00 TO MAHWELERENG 08H10 FROM MAHWELERENG 08H10 TO MASODI VILLAGE 18H20 FROM MASODI VILLAGE 18H20 TO TSHAMAHANZI VILLAGE 18H30			
AFTERNOON TRIP: SHIFT 2: FROM TSHAMAHAZI CLINIC 15H30 TO MASODI VILLAGE 15H40 FROM MASODI VILLAGE 15H40 TO MAHWELERENG 15H50 FROM MAHWELERENG 15H50 TO POLAR PARK(WEST END MOTORS) 16H00			
FROM POLAR PARK(WEST END MOTORS) 16H00 TO ZEBEDIELA BRIČKS 16H50 RETURN TRIP: FROM ZEBEDIELA BRICKS 17H10 TO POLAR PARK 18H00 FROM POLAR PARK(WEST END MOTORS) TO MAHWELERENG 18H10 FROM MAHWELERENG 18H10 TO MASODI VILLAGE 18H20 FROM MASODI VILLAGE TO TSHAMAHANZI VILLAGE 18H30			
1) AOLPLPRE14131 2) THOMI CHRISTOPH MNISI 2 6303015472089 4) LLPLOLB57765 Replacement of Vehicle	 3) P O BOX 1266, DENNITON, SEKHUKHUNE, 1030 DENNILTON TAXI ASSOCIATION 5) 1 x 22 (Seating) 		
6)	Gazette Number: APRIL2017 (26 Apr 2017)		

7.1.) Proposed List of Routes

7.1.1.) Minibus taxi-type service

7.1.1.1. Dennilton (Greater Groblersdal Rural) (Origin), Park Station Taxi Rank(Johannesburg) (Destination) -BRCLP020222(5200UX10010Z10179521)ROUTE 1

FORWARD JOURNEY

FROM DENNILTON TAXI RANK TO BRONKHORSPRUIT, TEMBISA, KAALFONTEIN, PRETORIA PROCEED TO JOHANNESBURG PARK STATION TAXI RANK.

ALTERNATIVE ROUTE.

FROM DENNILTON TAXI RANK TO PRETORIA, SPRINGS, BENONI AND PROCEED TO JOHANNESBURG TAXI RANK.

RETURN JOURNEY VIA THE SAME ROUTE IN REVERSE.

7.1.1.2. Dennilton (Greater Groblersdal Rural) (Origin), Witbank (Destination) - BRCLP10220(5200UX8100MX10179522)ROUTE 2

FORWARD JOURNEY

FROM DENNILTON TAXI RANK TO MIDDELBURG AND PROCEED TO WITBANK TAXI RANK.

ALTERNATIVE ROUTE

FROM DENNILTON TAXI RANK TO LOSKOP, MIDDELBURG AND PROCEED TO WITBANK TAXI RANK.

RETURN JOURNEY VIA THE SAME ROUTE IN REVERSE

7.1.1.3. Dennilton (Greater Groblersdal Rural) (Origin), polokwane pick `n pay taxi rank (Pietersburg) (Destination) -BRCLP121040(5200UX520AJX10179523)ROUTE 3

FORWARD JOURNEY

FROM DENNILTON TAXI RANK TO POLOKWANE PICK & PAY TAXI RANK

RETURN JOURNEY VIA THE SAME ROUTE IN REVERSE.

7.1.1.4. Dennilton (Greater Groblersdal Rural) (Origin), Groblersdal (Destination) -BRCLP210091(5200UX51006V00179526)ROUTE 4

FORWARD JOURNEY

FROM DENNILTON TAXI RANK TO MAKULENG, NTWANA, THABAKHUBEDU, MARAPONG AND PROCEED TO GROBLERSDAL TAXI RANK.

RETURN JOURNEY VIA THE SAME ROUTE IN REVERSE.

7.1.1.5. Dennilton (Greater Groblersdal Rural) (Origin), Jane Furse (Makhuduthamaga Rural) (Destination) -BRCLP0110098(5200UX52095E10179527)ROUTE 8

FORWARD JOURNEY

FROM DENNILTON TAXI RANK TO GROBLERSDAL, MOTETEMA, MONSTERLUS AND PROCEED TO JANE-FURSE TAXI RANK.

RETURN JOURNEY VIA THE SAME ROUTE IN REVERSE

7.1.1.6. Dennilton (Greater Groblersdal Rural) (Origin), Groblersdal (Destination) -BRCLP220190(5200UX51006V00179528)ROUTE 5

FORWARD JOURNEY

FROM DENNILTON TAXI RANK TO PHILADELPHIA, MATSHIDING, SIYABUSWA, KGOBOKWANE, MARBLE-HALL AND PROCEED TO GROBLERSDAL TAXI RANK.

RETURN JOURNEY VIA THE SAME ROUTE IN REVERSE.

7.1.1.7. Dennilton (Greater Groblersdal Rural) (Origin), Moloto (Kwamahlanga) (Destination) -BRCLP220211(5200UX8201D310179530)ROUTE 7

FORWARD JOURNEY

FROM DENNILTON TAXI RANK TO MOTETI, BUNDU, VERENA, MATHYSENLOOP, KWA-MHLANGA AND PROCEED TO MOLOTO TAXI RANK.

RETURN JOURNEY VIA THE SAME ROUTE IN REVERSE.

7.1.1.8. Dennilton (Greater Groblersdal Rural) (Origin), Marble Hall (Marblehall) (Destination) -BRCLP09934(5200UX5201N610179531)ROUTE 6

FORWARD JOURNEY

FROM DENNILTON TAXI RANK TO MPHELENG, DA-MATLALA AND PROCEED TO MARBLE-HALL TAXI RANK.

RETURN JOURNEY VIA THE SAME ROUTE IN REVERSE.

1) AOLPLPRE14131 2) MATJOTJO JOSEPH SEPADI	3) PRIVATE BAGX 534, THABAZIMBI, WATERBERG,
8 4809125696088	0380 Regorogile Taxi Association
4) LLPLOLB18015 Transfer of OL	5) 1 x 15 (Seating)
6)	Gazette Number: APRIL2017 (26 Apr 2017)

7.1.) Proposed List of Routes

- 7.1.1.) Minibus taxi-type service
- 7.1.1.1. Thabazimbi (Thabazimbi) (Origin), Holfontein (Thabazimbi) (Destination) -Brclp001335(5201JO520AMF00049642)ROUTE 3

FORWARD JOURNEY

FROM THABAZIMBI TAXI RANK, DISTRICT WATERBERG TO HOLFONTEIN VIA: KRAALHOEK, MOPYANE,, MMANTSERRE, SWARTKLIP TAXI RANK, R510 ROAD, TURN RIGHT D1649 AND TURN LEFT TO HOLFONTEIN.

RETURN JOURNEY: VIA THE SAME ROUTE IN REVERSE

SUBJECT TO THE CONDITION THAT PASSENGERS MAY BE LOADED AND OFF-LOADED ON THE FORWARD AND RETURN JOURNEY

7.1.1.2. Thabazimbi (Thabazimbi) (Origin), Brits (Brits) (Destination) - Brclp0013310(5201JO6205P710049647)ROUTE 9

FORWARD JOURNEY

FROM THABAZIMBI TAXI RANK, DISTRICT WATERBERG TO BRITZ TAXI RANK VIA:VAN DER BIJL STREET, TURN LEFT R510 ROAD, TURN LEFT R511 ROAD, TURN LEFT R511 AND PROCEED TO BRIT TAXI RANK..

RETURN JOURNEY: VIA THE SAME ROUTE IN RETURN

SUBJECT TO THE CONDITION THAT PASSENGERS MAY BE LOADED AND OFF-LOADED ON THE FORWARD AND RETURN JOURNEY.

7.1.1.3. Thabazimbi (Thabazimbi) (Origin), Swartklip (Thabazimbi) (Destination) -Brclp0013313(5201JO520ANT00049650)ROUTE 12

FORWARD JOURNEY

FROM THABAZIMBI TAXI RANK, DISTRICT WATERBERG TO SWARTKLIP VIA: VAN DER BIJL STREET, TURL LEFT R510 AND TURN RIGHT D869 TO SWARTKLIP TAXI RANK.

RETURN JOURNEY: VIATHE SAME ROUTE IN REVERSE

SUBJECT TO THE CONDITION THAT PASSENGERS MAY BE LOADED AND OFF-LOADED ON THE FORWARD AND RETURN JOURNEY.

7.1.1.4. Thabazimbi (Thabazimbi) (Origin), Polokwane Rural (Destination) - Brclp0013316(5201JO5100HA10049653)ROUTE 15

FORWARD JOURNEY

FROM TAHABAZIMBI TAXI RANK, DISTRICT WATERBERG TO POLOKWANE, DISTRICT CAPRICORN VIA: VAN DER BIJL STREET, NYLSTROOM.

RETURN JOURNEY: VIA P16, P110, P1031, P928, P1-5 AND N1 THE SAME ROUTE IN REVERSE.

7.1.1.5. Thabazimbi (Thabazimbi) (Origin), Anglo Platinum Mine (Thabazimbi) (Destination) -Brclp0013317(5201JO520AUX00055910)ROUTE 11

FORWARD JOURNEY

FROM THABAZIMBI TAXI RANK, DISTRICT WATERBERG TO ANGLO PLATINUM MINE VIA: VAN DER BIJL STREET, R510 TURN LEFT INTO THE MINE AREA, TO MLANJE HOSTEL AND DICHABA HOSTEL, JOIN R510 TO TUMELA HOSTEL (ANGLO PLATINUM MINE).

RETURN JOURNEY: VIA THE SAME ROUTE IN REVERSE

SUBJECT TO THE CONDITION THAT PASSENGERS MAY BE LOADED AND OFF-LOADED ON THE FORWARD AND RETURN JOURNEY.

7.1.1.6. Thabazimbi (Thabazimbi) (Origin), Northam (Thabazimbi Rural) (Destination) -BRCLP00133018(5201JO520AW500058566)ROUTE 16

FROM THABAZIMBI TAXI RANK AT VANDERBILJ STREET TONORTHAM VIA SMASH-BLOCK ALONG THE FOLLOWING ROUTES: TURN LEFT R510, AND TURN RIGHT D1590 SMASHBLOCK AND TURN RIGHT R510 TO NORTHAM. LOAD AND OFFLOADING ALONG THE WAY AND BACK WITH THE SAME ROUTE IN REVERSE.

7.1.1.7. Thabazimbi (Thabazimbi) (Origin), Northam (Thabazimbi Rural) (Destination) -BRCLP00133019(5201JO5201J800058567)ROUTE 17

FORWARD ROUTE

FROM THABAZIMBI TAXI RANK AT VAN DER BIJL STREET TO NORTHAM. ALONG THE FOLLOWING ROUTES: TURN LEFT R510 AND PROCEED TO NORTHAM TAXI RANK. LOAD AND OFFLOAD ALONG THE WAY. OFFLOAD AND LOAD NORTHAM TAXI RANK: BACK WITH THE SAME ROUTES

1) AOLPLPRE14132	2) NGWANATSOMANE KARIGE MAGOF	ROB) P.O BOX 122, SEKWATI, SEKHUKHUNE, 1063 JANE
6	7707125980089	FURSE - PIETERSBURG T/A
4) LLPLOLB13307	Transfer of OL	5) 1 x 14 (Seating)
6)		Gazette Number: APRII 2017 (26 Apr 2017)

7.1.) Proposed List of Routes

7.1.1.) Minibus taxi-type service

7.1.1.1. Jane Furse (Makhuduthamaga Rural) (Origin), polokwane pick `n pay taxi rank (Pietersburg) (Destination) -Brclp8005(52095E520AJX10048848)ROUTE I

JANE FURSE TAXI RANK TO POLOKWANE PICKN PAY TXI RANK

FROM JANE FURSE TAXI RANK DISTRICT SEKHUKHUNE TO POLOKWANE PICKN PAY TAXI RANK DISTRICT CAPRICORN VIA: MAMONE, TISANA, MARISHANE, PHAAHLA, LOBETHAL, DIPHAGANE, MASHABELA, MOHWELERE, MOLEBELEDI, MASEMOLA, VEEPLAAS ROUT, APEL CROSS, MARULANENG, LENTING, HABAKUK, LEBOWAKGOMO, SEPANAPUDI, R37, POLOKWANE CHURCH STREET, EXCELSIOR STREET, KRUGER STREET, PICK N PAY TAXI RANK

RETURN JOURNEY: FORWARD ROUTE IN REVERSE

CONDITIONS AND RESTRICTIONS: SUBJECT TO THE CONDITION THAT PASSENGERS MAY BE LOADEDED AND OFFLOADED FROM JANE FURSE TO LEBOWAKGOMO TAXI RANK AND NO LOADIN FROM LEBOWAKGOMO TO POLOKWANE ON THE FORWARD JOURNEY.

1) AOLPLPRE14133	3 2) NAKAMPE JONATHAN MOROPENE	3) P O BOX 4051, GA-KGAPANE, MOPANI, 0838
9	7409145440083	Bolobedu United Taxi Association
4) LLPLOLB20548	Additional Authority	5) 1 x 14 (Seating)

6)

Gazette Number: APRIL2017 (26 Apr 2017)

7.1.) Proposed List of Routes

- 7.1.1.) Minibus taxi-type service
- 7.1.1.1. Ga-sekgopo (Greater Letaba Rural) (Origin), MODJADJISKLOOF (Duiwelskloof) (Destination) brclp47100(520AM3520B7X00176915)Route 8

Sekgopo to Modjadji

Forward Journey

From Sekgop Headkraal Taxi Rank, to Modjadji Taxi Rank using:Phaphathi Supermarket,Sekgopo,Mountain,Malatjie Garage,Raphete Supermarket,Seale Shopping Center,Fraizen Farm,Soekmekaar Cross,Mooketsi ZZ2 Market,Braanboontjies,Modjadji Cross,Modikoni,Leeudraai,Mooiplaas,Ga-Kgapane Taxi Rank,Chicken Farm,Charles Marble Street,Botha Street,Modjadji Town Area,Hospital and proceed to Modjadjiskloof Taxi Rank.

Return journey via the same route in reverse

Subject to the condition that Passengers be Loaded and Off-Loaded along the route on the Forward and Return Journey.

7.1.1.2. MODJADJISKLOOF (Duiwelskloof) (Origin), Giyani Taxi Rank (Greater Giyani Rural) (Destination) brclp60801(520B7X520AVA10176918)Route 9

Modjadjiskloof to Giyani

Forwrad Journey

From Modjadjiskloof Taxi Rank toGiyani Taxi Rank using: Chalrles Marble Street,Botha Street,Chicken Farm,Modjaji Cross,Jaagpad,Braamboontjies,ZZ2 Market,Mooketsi Filling Station,Montypol,Jaagpad,Maphalle,Lebaka,Bellevue,Mamaila,Makgakgapatje,Malenga High School,Gaza Beef,Kremetart and proceed to Giyani Taxi Rank.

Return journey via the same route in reverse.

Subject to the condition that NO Loading from Maphalle to Giyani on the Forward Journey and No Loading between Giyani and Maphalle on the Return Journey.

7.1.1.3. Ramotshinyadi (Greater Letaba Rural) (Origin), Tzaneen (Destination) - Brclp091130(520AM25100L710180151)Route 3

Ramotshinyadi to Tzaneen

Forward Journey

From Ramotshinyadi Taxi Rank to Tzaneen Pick 'n Pay Taxi Rank using the following Route:Mokwakwaila, Mokgwathi, Lekgwareng, Mawa, Block 8,9,12, Taolome,Maekhwe, Sekhula, Thlothlokwe, Pampepe,(Mokoko), Mokwakwaila, Senopela, Polaseng, Mothobeng, Mabulana, Kgotlabotse, Iketleng, Seshokolo, Madumane, Matswi, Madumeleng, Sehlakong, Mohlakamosom, Madibeng, Shotong, Motsinoni, Mamphakgathi, Kgapane Taxi Rank, Mooiplass, Leeudraai, modikong, Modjadjicross, Chicken Farm, Charles Marble street, Modjadjiskloof Taxi Rank, Menshie store, Hospital, Van Niekerk(Makgoba), Mmoeni, Wesstafalia, Politsi, Greshoek, Merensky, Middlekop, Dinosing, Bdf, Danie Joubert Street.

Alternative Route

From Taolome Taxi Rank, Sekhula, block 8,9,12 and 13, Makgwathi, Lekgwareng, Ramotshinyadi,Merekome River, Leratlou, Lapaside, Montrose,Risava, Nwanezi River, Constetia, Letsitele,Giyani-R71 Road T-Junction, Turn right into Bushvalley, Letaba Hospital, Tarentaalrand, Mielieklof, Lushof, Manorvlei, Fairview Lodge, Showground, Total Garage, Danie Joubert street, Agatha street, Tzaneen industrial area, and proceed to Tzaneen pick 'n Pay Taxi Rank.

Return journey via the same route in reverse

7.1.1.4. Ramotshinyadi (Greater Letaba Rural) (Origin), Noord Street Taxi Rank(Joubertpark) (Destination) -Brclp991120(520AM21000RM10180152)Route 10

Ramotshinyadi to Johannesburg

Forwra Journey

From Ramotshinyadi Taxi Rank Mopani District, to Noord Street Taxi Rank Gauteng Province using, Ramotshinyadi, Mokgwathi, Lekgwareng, Boqa, Abel Mohlele, Romodumo, Ga-Kuranta, Sekhiming, Botshabelo, Nakampe, Mamaila, Bellevue, Lebaka, Maphalle, Mooketse, Sekgopo, Dikgale, Polokwane, Join N1/R101 to Pretoria, Eislen, Mamelodi and

Alternative Route

Ramotshinyadi, Wally Block 7 and 6,Morapalala,Madumane, Mothomeng, Morutji, Relela, Motupa, Deerpark, Addington Farm,Manorvlei Tzaneen Taxi Rank, Selokwe, Mokwakwaila, Madumeleng,Mamphakathi,Kgapane Taxi Rank, Mooiplass, R36 Modjadjiskloof,Mooketsi, Sekgopo, Dikgale, Polokwane, Join N1 R10 to Pretoria and proceed to Alexandra Taxi Rank(Pan)Arkwrite(Pan)and turn left to M1,N1 to Joe Slovo Avenue and turn left to Claim Street and turn to Corner Noord and Quartz street Taxi Rank in Johannesburg.

Return Journey via the same route in reverse

Subject to the condition that No Passengers may be Loaded from Sekhiming until Johannesburg on the FORWARD JOURNEY and No Passengers may be loaded between Alexandra and Ramotshinyadi but Off-Loaded from Ga-Sekgopo until Ramotshinyadi on the RETURN JOURNEY.

7.1.1.5. Lebaka (Greater Letaba Rural) (Origin), Mokwakwaila (Greater Letaba Rural) (Destination) -Brclp0890024(5209W85209W900180155)Route 11

Lebaka to Mokwakwaila

Forward Journey

From Lebaka Taxi Rank to Mokwakwaila Taxi Rank using,Kheale High School,Lebaka School,Mohlabaneng, Mononyaneng School, Ntata,Femani, Molototsi River and proceed to Mokwakwaila Taxi Rank.

Return journey via the same route in reverse.

7.1.1.6. Ga-Kgapane (Duiwelskloof) (Origin), Northam (Thabazimbi Rural) (Destination) -BRCLP29107(5208Q85201J810219686)ROUTE 12

Forward Journey

From Ga-Kgapane Taxi Rank in Mopani District to Northam Taxi Rank in Bushveld District.From Ga-Kgapane Mooiplaas,Mooketsi Cross,turn to R36 Road, ZZ2 Mini Market,Mooketsi Garage,Ga-Sekgopo,Dikgale,Polokwane proceed with N1,alternative R101,Mokopane,Mookgopong,Modimolle,Belabela,R516 Road to Koeduskop turn left to R511 Road turn right to D1235 Road to Northam Taxi Rank.(OFF-LOADING AND LOADING)

Return journey via the same route in reverse.

SUBJECT TO THE CONDITION THAT NO LOADING AND OFF-LOADING ALONG THE WAY.

7.1.1.7. Mokwakwaila (Greater Letaba Rural) (Origin), Giyani Taxi Rank (Greater Giyani Rural) (Destination) - BOLOBE 13(5209W9520AVA10238333)ROUTE 13

FROM MOKWAKWAILA TAXI RANK MOPANI DISTRICT TO GIYANI TAXI RANK USING THE FOLLWING ROUTES:RAMPEPE VILLAGE, HLOHLOKWE,MAMANYOHA, TAOLOME,BLOCK 9&8, MOKGWATHI,LEKGWARENG,GA-DANIEL RABALELA,NDAMBHI VILLAGE AND JOINED R529

ROAD AND TURN LEFT AND PROCEED TO MAGGEVA, BAMBENI,SEKHONYANE TO GAZA BEEF AND JOIN MOOKETSI ROAD TO GIYANI AND TURN TO NURSING COLLEGE, NKHENSANI HOSPITAL ANDTURN LEFT TO GIYANI TAXI RANK.

RETURN JOURNEY VIA THE SAME ROUTE IN REVERSE

ALTERNATIVE

FROM MOKWAKWAILA TAXI RANK MOPANI DISTRICT TO GIYANI TAXI RANK USING THE FOLLWING ROUTES: MOKWAKWAILA TAXI RANK,MOHOKONI,18, PETERSON, RAJEKE,RAMUDUMO,KURANTA,SEKHIMING,JOKONG,MPEPULE, CHAMFANA,SEKHUNYANE,KREMETANT ANDTURN RIGHT TO NKHENSANI HOSPITAL AND TURN TO GIYANI

7.1.1.8. Tzaneen (Origin), Namakgale (Ba-Phalaborwa Rural) (Destination) - brclp3310(5100L75209WS10176914)Route 7

Tzaneen to Namakgale

Forward Journey

No. 40855

From Tzaneen Taxi Rank to Namakgale Taxi Rank using:Danie Joubert Street,Total Garage,Phalaborwa road R71,Showground,Manorvlei,Lushof,Fairview

Lodge, Mieliekloof, Tarentaalrand, Tzalema, LetsiteleCross, Rubbervalley, Gravelotte, J.C.I, Selati

River, Selwana, Mashishimale Cross, Namakgale Township Area and proceed to Namakgale Taxi Rank.

Return journey via the same route in reverse.

Subject to the condition that Passengers may be Loaded and Off-Loaded along the route on the forward and return journey.

7.1.1.9. Shayameriri (Greater Letaba Rural) (Origin), Tzaneen (Destination) - brclp01230(5208XA5100L710176709)Route 1

Shayamoriri to Tzaneen

Forward Journey

From Shayamoriri Taxi Rank District Mopani to Tzaneen Pick 'n Pay Taxi Rank,Mopani District using the following:Mpepule,Jokong,Sekhiming, Kuranta,18 Pietson,17 Seapole,Mohokone Mokwakwaila,Senopela,Polaseng,Mothobekgi,Mabulana,Kgotlabotse,Iketleng,Seshokolo,Madumane,Matswi,Madumelen g,Sehlakong,Mohlakamosom,Madibeng,Shotong,Motsinoni,Mamphakgathi,Kgapane Taxi Rank, Moooiplaas,Leeudraai,Modikong,Modjadji Cross,chicken Farm,Charles Marble Street,Modjadjiskloof Taxi Rank, Menshie

Store, Hospital, Van Niekerk (Mokgoba), mmoleni, Westfalia, Polotsi, Greshoek, Taung, Merensky, Middlekop, Dinosing, BDF, Danie Joubert Street.

Alternative Route

From Kgapane Taxi Rank,Dinoko Garage,Modjadji College,Rapitsi,Mamphakgathi,Triangle,Makaba,Khetoni,Sepotlone,Modjadjiskloof Cross,Selokwe River,Deerpark road,Tzaneen road,Phalaborwa road,Danie Joubert Street,Agatha street,Maanorvlei,Fairview Lodge,Tzaneen Pick 'n Pay Taxi Rank.

Return Journey via the same route in reverse.

7.1.1.1 Lekgwareng (Greater Letaba Rural) (Origin), Tzaneen (Destination) - brclp02340(5208X25100L710176804)Route 2

Lekgwareng to Tzaneen

Forward Journey

From Lekgwareng Taxi Rank to Tzaneen Pick 'n Pay Taxi Rank using the following:Boqua,Abel,Mohlele,Ramodumo,Maekgwe,Ratseke,Seapole,Mohokone,Mokwakwaila,Madumane,Senopela,Pol aseng,Mothobeng,Mabulana,Kgotlabotse,Iketleng,Seshokolo,Mothobekgi,Madumane,Matswi,Madumeleng,Sehlakong,M ohlakamosoma,Madibeng,Shotong,Motsinoni,Mamphakgathi,Kgapane Taxi Rank,Mooiplaas,Leeudraai,Modikong,Modjadji Cross,Chicken Farm,Charles Marble Street,Modjadjiskloof Taxi Rank,Menshie Store,Hospital,Van Niekerk(Mokgobo),MMoleni,Westafalia,Politsi,Greshoek,Taung,Merensky,Middlekop,Dinosing,BDF,Danie Joubert Street proceed to Pick 'n Pay Taxi Rank.

Alternative Route

From Kgapane Taxi Rank, Dinoko Garage, Modjadji

College, Rapitsi, Mamphakgathi, Triagle, Makaba, Khetoni, Sepotlone, Modjadjiskloof Cross, Selokwe River, Deerpark road, Tzaneen road, Phalaborwa road, Danie joubert street, Agatha Street, Maanorvlei, Fairview lodge and proceed to Tzanee Pick 'n Pay Taxi Rank.

Return journey via the same route in reverse

7.1.1.1 Block Five (Duiwelskloof) (Origin), Tzaneen (Destination) - brclp09182(520B7S5100L710176872)Route 4

Block Five to Tzaneen

Forward Journey

From Block Five Taxi Rank to Tzaneen Pick 'n Pay Taxi Rank using;Block 6,Block 7,Morapalala,Madumane,Seshokholo,Mothomeng,Botludi,Morutjie,Sethone,Relela,Moleketla,Motupa,Kobjana,Deerpark, Kowokwe,Mieliekloof,Ending Farm Ton Farm,Naartjie and Turn right to Phalaborwa road,turn left into Agatha street,proceed to Tzaneen Pick 'n Pay Taxi Rank

Alternative Route

Moruji,Mohlakong,Leretjeng,Bokhuta,Fobeng,Thapane,Ngwanetsi River,Deerpark Road,Modjadji headkraal,Sethone,Relela,Moleketla,Motupa,Marirone,Kobjana,Khetoni,Deerpark,Kowekwe,Mieliekloof,Edinton Farm,Nartjie,Phalaborwa Road,Danie Joubert Street,Agatha Street,Maanorvlei,Fairview Lodge and proceed to Tzaneen Pick 'n Pay Taxi Rank.

Return Journey via the the same route in reverse

Subject to the condition that Passengers be loaded and Offloaded along the Route on both forward and return Journey.

7.1.1.1 Malematja (Duiwelskloof) (Origin), Tzaneen (Destination) - brclp0876(520B7W5100L710176900)Route 5

Malematja to Tzaneen

Forward Journey

From Malematja Taxi rank to Tzaneen Pick 'n Pay Taxi Rank using the following:Ga-Rabothata,Medingen,Ga-Rapitsi,Modjadji College,Ga-Kgapane Taxi Rank,Mooiplaas,Leeudraai,Modikong,ModjadjiCross,Chicken Farm,Charles Marble Street,Modjadjiskloof Taxi Rank,Menshie Store,Hospital,Van Niekerk(Mokgoba),mmoleni,Westafalia,Politsi,Greshoek,Taung,Merensky,Middlekop,Dinosing,BDF,Danie Joubert Street and proceed to Tzaneen Pick 'n Pay Taxi Rank.

Alternative Route

From Kgapane Taxi Rank,Dinoko Garage,Modjadji College,Rapitsi,Mamphakgathi,Triangle,Makaba,Khetoni,Sepotlone,Modjadjiskloof Cross,Selokwe River,Deerpark road,Tzaneen road,Phalaborwa road,Danie Joubert Street,Agatha street,Maanorvlei,Fairview Lodge and proceed to Tzaneen Pick 'n Pay Taxi Rank.

Return Journey via the same route in reverse.

Subject to the condition that Passengers be Loaded and Off-Loaded along the route on the forward and return journey

7.1.1.1 MODJADJISKLOOF (Duiwelskloof) (Origin), Makhado (Louis Trichardt Rural) (Destination) brclp00112(520B7X5209EZ10176911)Route 6

Modjadjiskloof to Makhado

From Modjadjiskloof Taxi Rank Mopani District to Makhado Taxi Rank Vhenbe district using:Chicken Farm,Modjadji Cross,Branboontjies,Mooketsi,Soekmekaar,Baskloof,Joppa R473,South Pamberg,Join N1,Vreyheid 418,Smith Plaats,Zwarandjies 337,Braakspruit 320,Oorg Van Doorn River 318,Nanpark,Rondebocsh 287 and proceed to Makhado Taxi Rank.

Return Journey via the same route in reverse.

Subject to the condition that Passengers may be Loaded and Off-Loaded along the route on the forward and return journey

- 7.2.) Current List of Routes
- 7.2.1.) Minibus taxi-type service
- 7.2.1.1. Block Five (Duiwelskloof) (Origin), Tzaneen (Destination) brclp09182(520B7S5100L710176872)Route 4

Block Five to Tzaneen

Forward Journey

From Block Five Taxi Rank to Tzaneen Pick 'n Pay Taxi Rank using;Block 6,Block 7,Morapalala,Madumane,Seshokholo,Mothomeng,Botludi,Morutjie,Sethone,Relela,Moleketla,Motupa,Kobjana,Deerpark, Kowokwe,Mieliekloof,Ending Farm Ton Farm,Naartjie and Turn right to Phalaborwa road,turn left into Agatha street,proceed to Tzaneen Pick 'n Pay Taxi Rank

Alternative Route

Moruji,Mohlakong,Leretjeng,Bokhuta,Fobeng,Thapane,Ngwanetsi River,Deerpark Road,Modjadji headkraal,Sethone,Relela,Moleketla,Motupa,Marirone,Kobjana,Khetoni,Deerpark,Kowekwe,Mieliekloof,Edinton Farm,Nartjie,Phalaborwa Road,Danie Joubert Street,Agatha Street,Maanorvlei,Fairview Lodge and proceed to Tzaneen Pick 'n Pay Taxi Rank. Return Journey via the the same route in reverse

Subject to the condition that Passengers be loaded and Offloaded along the Route on both forward and return Journey.

7.2.1.2. Ramotshinyadi (Greater Letaba Rural) (Origin), Tzaneen (Destination) - Brclp091130(520AM25100L710180151)Route 3

Ramotshinyadi to Tzaneen

Forward Journey

From Ramotshinyadi Taxi Rank to Tzaneen Pick 'n Pay Taxi Rank using the following Route:Mokwakwaila, Mokgwathi, Lekgwareng, Mawa, Block 8,9,12, Taolome,Maekhwe, Sekhula, Thlothlokwe, Pampepe,(Mokoko), Mokwakwaila, Senopela, Polaseng, Mothobeng, Mabulana, Kgotlabotse, Iketleng, Seshokolo, Madumane, Matswi, Madumeleng, Sehlakong, Mohlakamosom, Madibeng, Shotong, Motsinoni, Mamphakgathi, Kgapane Taxi Rank, Mooiplass, Leeudraai, modikong, Modjadjicross, Chicken Farm, Charles Marble street, Modjadjiskloof Taxi Rank, Menshie store, Hospital, Van Niekerk(Makgoba), Mmoeni, Wesstafalia, Politsi, Greshoek, Merensky, Middlekop, Dinosing, Bdf, Danie Joubert Street.

Alternative Route

From Taolome Taxi Rank, Sekhula, block 8,9,12 and 13, Makgwathi, Lekgwareng, Ramotshinyadi,Merekome River, Leratlou, Lapaside, Montrose,Risava, Nwanezi River, Constetia, Letsitele,Giyani-R71 Road T-Junction, Turn right into Bushvalley, Letaba Hospital, Tarentaalrand, Mielieklof, Lushof, Manorvlei, Fairview Lodge, Showground, Total Garage, Danie Joubert street, Agatha street, Tzaneen industrial area, and proceed to Tzaneen pick 'n Pay Taxi Rank.

Return journey via the same route in reverse

1) AOLPLPRE14134	2) NAKAMPE JONATHAN MOROPENE	3) P O BOX 4051, GA-KGAPANE, MOPANI, 0838
5	7409145440083	Bolobedu United Taxi Association
4) LLPLOLB16142	Additional Authority	5) 1 x 15 (Seating)
6)		Gazette Number: APRIL2017 (26 Apr 2017)

7.1.) Proposed List of Routes

7.1.1.) Minibus taxi-type service

7.1.1.1. Tzaneen (Origin), Namakgale (Ba-Phalaborwa Rural) (Destination) - brclp3310(5100L75209WS10176914)Route 7

Tzaneen to Namakgale

Forward Journey

From Tzaneen Taxi Rank to Namakgale Taxi Rank using:Danie Joubert Street,Total Garage,Phalaborwa road R71,Showground,Manorvlei,Lushof,Fairview Lodge,Mieliekloof,Tarentaalrand,Tzalema,LetsiteleCross,Rubbervalley,Gravelotte,J.C.I,Selati River,Selwana,Mashishimale Cross,Namakgale Township Area and proceed to Namakgale Taxi Rank.

Return journey via the same route in reverse.

Subject to the condition that Passengers may be Loaded and Off-Loaded along the route on the forward and return journey.

7.1.1.2. Shayameriri (Greater Letaba Rural) (Origin), Tzaneen (Destination) - brclp01230(5208XA5100L710176709)Route 1

Shayamoriri to Tzaneen

Forward Journey

From Shayamoriri Taxi Rank District Mopani to Tzaneen Pick 'n Pay Taxi Rank,Mopani District using the following:Mpepule,Jokong,Sekhiming, Kuranta,18 Pietson,17 Seapole,Mohokone Mokwakwaila,Senopela,Polaseng,Mothobekgi,Mabulana,Kgotlabotse,Iketleng,Seshokolo,Madumane,Matswi,Madumelen g,Sehlakong,Mohlakamosom,Madibeng,Shotong,Motsinoni,Mamphakgathi,Kgapane Taxi Rank, Moooiplaas,Leeudraai,Modikong,Modjadji Cross,chicken Farm,Charles Marble Street,Modjadjiskloof Taxi Rank, Menshie Store,Hospital,Van Niekerk(Mokgoba),mmoleni,Westfalia,Polotsi,Greshoek,Taung,Merensky,Middlekop,Dinosing,BDF,Danie Joubert Street. Alternative Route

From Kgapane Taxi Rank, Dinoko Garage, Modjadji College, Rapitsi, Mamphakgathi, Triangle, Makaba, Khetoni, Sepotlone, Modjadjiskloof Cross, Selokwe River, Deerpark

road, Tzaneen road, Phalaborwa road, Danie Joubert Street, Agatha street, Maanorvlei, Fairview Lodge, Tzaneen Pick 'n Pay Taxi Rank.

Return Journey via the same route in reverse.

7.1.1.3. Lekgwareng (Greater Letaba Rural) (Origin), Tzaneen (Destination) - brclp02340(5208X25100L710176804)Route 2

Lekgwareng to Tzaneen

Forward Journey

From Lekgwareng Taxi Rank to Tzaneen Pick 'n Pay Taxi Rank using the following:Boqua,Abel,Mohlele,Ramodumo,Maekgwe,Ratseke,Seapole,Mohokone,Mokwakwaila,Madumane,Senopela,Pol aseng,Mothobeng,Mabulana,Kgotlabotse,Iketleng,Seshokolo,Mothobekgi,Madumane,Matswi,Madumeleng,Sehlakong,M ohlakamosoma,Madibeng,Shotong,Motsinoni,Mamphakgathi,Kgapane Taxi Rank,Mooiplaas,Leeudraai,Modikong,Modjadji Cross,Chicken Farm,Charles Marble Street,Modjadjiskloof Taxi Rank,Menshie Store,Hospital,Van Niekerk(Mokgobo),MMoleni,Westafalia,Politsi,Greshoek,Taung,Merensky,Middlekop,Dinosing,BDF,Danie Joubert Street proceed to Pick 'n Pay Taxi Rank.

Alternative Route

From Kgapane Taxi Rank,Dinoko Garage,Modjadji College,Rapitsi,Mamphakgathi,Triagle,Makaba,Khetoni,Sepotlone,Modjadjiskloof Cross,Selokwe River,Deerpark road,Tzaneen road,Phalaborwa road,Danie joubert street,Agatha Street,Maanorvlei,Fairview lodge and proceed to Tzanee Pick 'n Pay Taxi Rank.

Return journey via the same route in reverse

7.1.1.4. Block Five (Duiwelskloof) (Origin), Tzaneen (Destination) - brclp09182(520B7S5100L710176872)Route 4

Block Five to Tzaneen

Forward Journey

From Block Five Taxi Rank to Tzaneen Pick 'n Pay Taxi Rank using;Block 6,Block 7,Morapalala,Madumane,Seshokholo,Mothomeng,Botludi,Morutjie,Sethone,Relela,Moleketla,Motupa,Kobjana,Deerpark, Kowokwe,Mieliekloof,Ending Farm Ton Farm,Naartjie and Turn right to Phalaborwa road,turn left into Agatha street,proceed to Tzaneen Pick 'n Pay Taxi Rank

Alternative Route

Moruji,Mohlakong,Leretjeng,Bokhuta,Fobeng,Thapane,Ngwanetsi River,Deerpark Road,Modjadji headkraal,Sethone,Relela,Moleketla,Motupa,Marirone,Kobjana,Khetoni,Deerpark,Kowekwe,Mieliekloof,Edinton Farm,Nartjie,Phalaborwa Road,Danie Joubert Street,Agatha Street,Maanorvlei,Fairview Lodge and proceed to Tzaneen Pick 'n Pay Taxi Rank.

Return Journey via the the same route in reverse

Subject to the condition that Passengers be loaded and Offloaded along the Route on both forward and return Journey.

7.1.1.5. Malematja (Duiwelskloof) (Origin), Tzaneen (Destination) - brclp0876(520B7W5100L710176900)Route 5

Malematja to Tzaneen

Forward Journey

From Malematja Taxi rank to Tzaneen Pick 'n Pay Taxi Rank using the following:Ga-Rabothata,Medingen,Ga-Rapitsi,Modjadji College,Ga-Kgapane Taxi Rank,Mooiplaas,Leeudraai,Modikong,ModjadjiCross,Chicken Farm,Charles Marble Street,Modjadjiskloof Taxi Rank,Menshie Store,Hospital,Van Niekerk(Mokgoba),mmoleni,Westafalia,Politsi,Greshoek,Taung,Merensky,Middlekop,Dinosing,BDF,Danie Joubert Street and proceed to Tzaneen Pick 'n Pay Taxi Rank.

Alternative Route

From Kgapane Taxi Rank, Dinoko Garage, Modjadji

College, Rapitsi, Mamphakgathi, Triangle, Makaba, Khetoni, Sepotlone, Modjadjiskloof Cross, Selokwe River, Deerpark road, Tzaneen road, Phalaborwa road, Danie Joubert Street, Agatha street, Maanorvlei, Fairview Lodge and proceed to Tzaneen Pick 'n Pay Taxi Rank.

Return Journey via the same route in reverse.

Subject to the condition that Passengers be Loaded and Off-Loaded along the route on the forward and return journey

7.1.1.6. MODJADJISKLOOF (Duiwelskloof) (Origin), Makhado (Louis Trichardt Rural) (Destination) brclp00112(520B7X5209EZ10176911)Route 6

Modjadjiskloof to Makhado

From Modjadjiskloof Taxi Rank Mopani District to Makhado Taxi Rank Vhenbe district using:Chicken Farm,Modjadji Cross,Branboontjies,Mooketsi,Soekmekaar,Baskloof,Joppa R473,South Pamberg,Join N1,Vreyheid 418,Smith Plaats,Zwarandjies 337,Braakspruit 320,Oorg Van Doorn River 318,Nanpark,Rondebocsh 287 and proceed to Makhado Taxi Rank.

Return Journey via the same route in reverse.

Subject to the condition that Passengers may be Loaded and Off-Loaded along the route on the forward and return journey

7.1.1.7. Ga-sekgopo (Greater Letaba Rural) (Origin), MODJADJISKLOOF (Duiwelskloof) (Destination) brclp47100(520AM3520B7X00176915)Route 8

Sekgopo to Modjadji

Forward Journey

From Sekgop Headkraal Taxi Rank, to Modjadji Taxi Rank using:Phaphathi Supermarket,Sekgopo,Mountain,Malatjie Garage,Raphete Supermarket,Seale Shopping Center,Fraizen Farm,Soekmekaar Cross,Mooketsi ZZ2 Market,Braanboontjies,Modjadji Cross,Modikoni,Leeudraai,Mooiplaas,Ga-Kgapane Taxi Rank,Chicken Farm,Charles Marble Street,Botha Street,Modjadji Town Area,Hospital and proceed to Modjadjiskloof Taxi Rank.

Return journey via the same route in reverse

Subject to the condition that Passengers be Loaded and Off-Loaded along the route on the Forward and Return Journey.

7.1.1.8. MODJADJISKLOOF (Duiwelskloof) (Origin), Giyani Taxi Rank (Greater Giyani Rural) (Destination) brclp60801(520B7X520AVA10176918)Route 9

Modjadjiskloof to Giyani

Forwrad Journey

From Modjadjiskloof Taxi Rank toGiyani Taxi Rank using: Chalrles Marble Street,Botha Street,Chicken Farm,Modjaji Cross,Jaagpad,Braamboontjies,ZZ2 Market,Mooketsi Filling Station,Montypol,Jaagpad,Maphalle,Lebaka,Bellevue,Mamaila,Makgakgapatje,Malenga High School,Gaza Beef,Kremetart and proceed to Giyani Taxi Rank.

Return journey via the same route in reverse.

Subject to the condition that NO Loading from Maphalle to Giyani on the Forward Journey and No Loading between Giyani and Maphalle on the Return Journey.

7.1.1.9. Ramotshinyadi (Greater Letaba Rural) (Origin), Tzaneen (Destination) - Brclp091130(520AM25100L710180151)Route 3

Ramotshinyadi to Tzaneen

Forward Journey

From Ramotshinyadi Taxi Rank to Tzaneen Pick 'n Pay Taxi Rank using the following Route:Mokwakwaila, Mokgwathi, Lekgwareng, Mawa, Block 8,9,12, Taolome,Maekhwe, Sekhula, Thlothlokwe, Pampepe,(Mokoko), Mokwakwaila, Senopela, Polaseng, Mothobeng, Mabulana, Kgotlabotse, Iketleng, Seshokolo, Madumane, Matswi, Madumeleng, Sehlakong, Mohlakamosom, Madibeng, Shotong, Motsinoni, Mamphakgathi, Kgapane Taxi Rank, Mooiplass, Leeudraai, modikong, Modjadjicross, Chicken Farm, Charles Marble street, Modjadjiskloof Taxi Rank, Menshie store, Hospital, Van Niekerk(Makgoba), Mmoeni, Wesstafalia, Politsi, Greshoek, Merensky, Middlekop, Dinosing, Bdf, Danie Joubert Street.

Alternative Route

From Taolome Taxi Rank, Sekhula, block 8,9,12 and 13, Makgwathi, Lekgwareng, Ramotshinyadi, Merekome River, Leratlou, Lapaside, Montrose, Risava, Nwanezi River, Constetia, Letsitele, Giyani-R71 Road T-Junction, Turn right into

Bushvalley, Letaba Hospital, Tarentaalrand, Mielieklof, Lushof, Manorvlei, Fairview Lodge, Showground, Total Garage, Danie Joubert street, Agatha street, Tzaneen industrial area, and proceed to Tzaneen pick 'n Pay Taxi Rank.

Return journey via the same route in reverse

7.1.1.1 Ramotshinyadi (Greater Letaba Rural) (Origin), Noord Street Taxi Rank(Joubertpark) (Destination) -Brclp991120(520AM21000RM10180152)Route 10

Ramotshinyadi to Johannesburg

Forwra Journey

From Ramotshinyadi Taxi Rank Mopani District, to Noord Street Taxi Rank Gauteng Province using, Ramotshinyadi, Mokgwathi, Lekgwareng, Boqa, Abel Mohlele, Romodumo, Ga-Kuranta, Sekhiming, Botshabelo, Nakampe, Mamaila, Bellevue, Lebaka, Maphalle, Mooketse, Sekgopo, Dikgale, Polokwane, Join N1/R101 to Pretoria, Eislen, Mamelodi and proceed to Alexandra Taxi Rand(PAN)Arkwrite(PAN) and turn to M1,N1,to Joe Slovo Avenue and turn left to Claim Street and turn to Conner Noord and Quartz Street Taxi Rank in Johannesburg.

Alternative Route

Ramotshinyadi, Wally Block 7 and 6,Morapalala,Madumane, Mothomeng, Morutji, Relela, Motupa, Deerpark, Addington Farm,Manorvlei Tzaneen Taxi Rank, Selokwe, Mokwakwaila, Madumeleng,Mamphakathi,Kgapane Taxi Rank, Mooiplass, R36 Modjadjiskloof,Mooketsi, Sekgopo, Dikgale, Polokwane, Join N1 R10 to Pretoria and proceed to Alexandra Taxi Rank(Pan)Arkwrite(Pan)and turn left to M1,N1 to Joe Slovo Avenue and turn left to Claim Street and turn to Corner Noord and Quartz street Taxi Rank in Johannesburg.

Return Journey via the same route in reverse

Subject to the condition that No Passengers may be Loaded from Sekhiming until Johannesburg on the FORWARD JOURNEY and No Passengers may be loaded between Alexandra and Ramotshinyadi but Off-Loaded from Ga-Sekgopo until Ramotshinyadi on the RETURN JOURNEY.

7.1.1.1 Lebaka (Greater Letaba Rural) (Origin), Mokwakwaila (Greater Letaba Rural) (Destination) -Brclp0890024(5209W85209W900180155)Route 11

Lebaka to Mokwakwaila

Forward Journey

From Lebaka Taxi Rank to Mokwakwaila Taxi Rank using,Kheale High School,Lebaka School,Mohlabaneng, Mononyaneng School, Ntata,Femani, Molototsi River and proceed to Mokwakwaila Taxi Rank.

Return journey via the same route in reverse.

7.1.1.1 Ga-Kgapane (Duiwelskloof) (Origin), Northam (Thabazimbi Rural) (Destination) -BRCLP29107(5208Q85201J810219686)ROUTE 12

Forward Journey

From Ga-Kgapane Taxi Rank in Mopani District to Northam Taxi Rank in Bushveld District.From Ga-Kgapane Mooiplaas,Mooketsi Cross,turn to R36 Road, ZZ2 Mini Market,Mooketsi Garage,Ga-Sekgopo,Dikgale,Polokwane proceed with N1,alternative R101,Mokopane,Mookgopong,Modimolle,Belabela,R516 Road to Koeduskop turn left to R511 Road turn right to D1235 Road to Northam Taxi Rank.(OFF-LOADING AND LOADING)

Return journey via the same route in reverse.

SUBJECT TO THE CONDITION THAT NO LOADING AND OFF-LOADING ALONG THE WAY.

7.1.1.1 Mokwakwaila (Greater Letaba Rural) (Origin), Giyani Taxi Rank (Greater Giyani Rural) (Destination) - BOLOBE 13(5209W9520AVA10238333)ROUTE 13

FROM MOKWAKWAILA TAXI RANK MOPANI DISTRICT TO GIYANI TAXI RANK USING THE FOLLWING ROUTES:RAMPEPE VILLAGE, HLOHLOKWE, MAMANYOHA, TAOLOME, BLOCK 9&8, MOKGWATHI, LEKGWARENG, GA-DANIEL RABALELA, NDAMBHI VILLAGE AND JOINED R529

ROAD AND TURN LEFT AND PROCEED TO MAGGEVA, BAMBENI,SEKHONYANE TO GAZA BEEF AND JOIN MOOKETSI ROAD TO GIYANI AND TURN TO NURSING COLLEGE, NKHENSANI HOSPITAL ANDTURN LEFT TO GIYANI TAXI RANK.

RETURN JOURNEY VIA THE SAME ROUTE IN REVERSE

ALTERNATIVE

FROM MOKWAKWAILA TAXI RANK MOPANI DISTRICT TO GIYANI TAXI RANK USING THE FOLLWING ROUTES: MOKWAKWAILA TAXI RANK,MOHOKONI,18, PETERSON, RAJEKE,RAMUDUMO,KURANTA,SEKHIMING,JOKONG,MPEPULE, CHAMFANA,SEKHUNYANE,KREMETANT ANDTURN RIGHT TO NKHENSANI HOSPITAL AND TURN TO GIYANI

7.2.) Current List of Routes

7.2.1.) Minibus taxi-type service

7.2.1.1. Shayameriri (Greater Letaba Rural) (Origin), Tzaneen (Destination) - brclp01230(5208XA5100L710176709)Route 1

Shayamoriri to Tzaneen

Forward Journey

From Shayamoriri Taxi Rank District Mopani to Tzaneen Pick 'n Pay Taxi Rank,Mopani District using the following:Mpepule,Jokong,Sekhiming, Kuranta,18 Pietson,17 Seapole,Mohokone Mokwakwaila,Senopela,Polaseng,Mothobekgi,Mabulana,Kgotlabotse,Iketleng,Seshokolo,Madumane,Matswi,Madumelen g,Sehlakong,Mohlakamosom,Madibeng,Shotong,Motsinoni,Mamphakgathi,Kgapane Taxi Rank, Moooiplaas,Leeudraai,Modikong,Modjadji Cross,chicken Farm,Charles Marble Street,Modjadjiskloof Taxi Rank, Menshie Store,Hospital,Van

Niekerk(Mokgoba), mmoleni, Westfalia, Polotsi, Greshoek, Taung, Merensky, Middlekop, Dinosing, BDF, Danie Joubert Street.

Alternative Route

From Kgapane Taxi Rank, Dinoko Garage, Modjadji

College, Rapitsi, Mamphakgathi, Triangle, Makaba, Khetoni, Sepotlone, Modjadjiskloof Cross, Selokwe River, Deerpark road, Tzaneen road, Phalaborwa road, Danie Joubert Street, Agatha street, Maanorvlei, Fairview Lodge, Tzaneen Pick 'n Pay Taxi Rank.

Return Journey via the same route in reverse.

7.2.1.2. Block Five (Duiwelskloof) (Origin), Tzaneen (Destination) - brclp09182(520B7S5100L710176872)Route 4

Block Five to Tzaneen

Forward Journey

From Block Five Taxi Rank to Tzaneen Pick 'n Pay Taxi Rank using;Block 6,Block 7,Morapalala,Madumane,Seshokholo,Mothomeng,Botludi,Morutjie,Sethone,Relela,Moleketla,Motupa,Kobjana,Deerpark, Kowokwe,Mieliekloof,Ending Farm Ton Farm,Naartjie and Turn right to Phalaborwa road,turn left into Agatha street,proceed to Tzaneen Pick 'n Pay Taxi Rank

Alternative Route

Moruji,Mohlakong,Leretjeng,Bokhuta,Fobeng,Thapane,Ngwanetsi River,Deerpark Road,Modjadji headkraal,Sethone,Relela,Moleketla,Motupa,Marirone,Kobjana,Khetoni,Deerpark,Kowekwe,Mieliekloof,Edinton Farm,Nartjie,Phalaborwa Road,Danie Joubert Street,Agatha Street,Maanorvlei,Fairview Lodge and proceed to Tzaneen Pick 'n Pay Taxi Rank.

Return Journey via the the same route in reverse

Subject to the condition that Passengers be loaded and Offloaded along the Route on both forward and return Journey.

1) AOLPLPRE14134	2) Khupa Hezekiel Mohale 77032355670	803) P O BOX 6060,	Modjadji, Mopani, 0837 Bolobedu
8		United Taxi Ass	ociation
4) LLPLOLB25137	Amendment of Route	5) 1 x 12 (Seating)	1
6)		Gazette Number:	APRIL2017 (26 Apr 2017)
,			
7.1.) Proposed List c	of Routes		

7.1.1.) Minibus taxi-type service

7.1.1.1. Tzaneen (Origin), Namakgale (Ba-Phalaborwa Rural) (Destination) - brclp3310(5100L75209WS10176914)Route 7

Tzaneen to Namakgale

Forward Journey

From Tzaneen Taxi Rank to Namakgale Taxi Rank using:Danie Joubert Street,Total Garage,Phalaborwa road R71,Showground,Manorvlei,Lushof,Fairview Lodge,Mieliekloof,Tarentaalrand,Tzalema,LetsiteleCross,Rubbervalley,Gravelotte,J.C.I,Selati

River, Selwana, Mashishimale Cross, Namakgale Township Area and proceed to Namakgale Taxi Rank.

Return journey via the same route in reverse.

Subject to the condition that Passengers may be Loaded and Off-Loaded along the route on the forward and return journey.

7.1.1.2. Ga-sekgopo (Greater Letaba Rural) (Origin), MODJADJISKLOOF (Duiwelskloof) (Destination) brclp47100(520AM3520B7X00176915)Route 8

Sekgopo to Modjadji

Forward Journey

From Sekgop Headkraal Taxi Rank, to Modjadji Taxi Rank using:Phaphathi Supermarket,Sekgopo,Mountain,Malatjie Garage,Raphete Supermarket,Seale Shopping Center,Fraizen Farm,Soekmekaar Cross,Mooketsi ZZ2 Market,Braanboontjies,Modjadji Cross,Modikoni,Leeudraai,Mooiplaas,Ga-Kgapane Taxi Rank,Chicken Farm,Charles Marble Street,Botha Street,Modjadji Town Area,Hospital and proceed to Modjadjiskloof Taxi Rank.

Return journey via the same route in reverse

Subject to the condition that Passengers be Loaded and Off-Loaded along the route on the Forward and Return Journey.

7.1.1.3. MODJADJISKLOOF (Duiwelskloof) (Origin), Giyani Taxi Rank (Greater Giyani Rural) (Destination) brclp60801(520B7X520AVA10176918)Route 9

Modjadjiskloof to Giyani

Forwrad Journey

From Modjadjiskloof Taxi Rank toGiyani Taxi Rank using: Chalrles Marble Street,Botha Street,Chicken Farm,Modjaji Cross,Jaagpad,Braamboontjies,ZZ2 Market,Mooketsi Filling Station,Montypol,Jaagpad,Maphalle,Lebaka,Bellevue,Mamaila,Makgakgapatje,Malenga High School,Gaza Beef,Kremetart and proceed to Giyani Taxi Rank.

Return journey via the same route in reverse.

Subject to the condition that NO Loading from Maphalle to Giyani on the Forward Journey and No Loading between Giyani and Maphalle on the Return Journey.

7.1.1.4. Ramotshinyadi (Greater Letaba Rural) (Origin), Tzaneen (Destination) - Brclp091130(520AM25100L710180151)Route 3

Ramotshinyadi to Tzaneen

Forward Journey

From Ramotshinyadi Taxi Rank to Tzaneen Pick 'n Pay Taxi Rank using the following Route:Mokwakwaila, Mokgwathi, Lekgwareng, Mawa, Block 8,9,12, Taolome,Maekhwe, Sekhula, Thlothlokwe, Pampepe,(Mokoko), Mokwakwaila, Senopela, Polaseng, Mothobeng, Mabulana, Kgotlabotse, Iketleng, Seshokolo, Madumane, Matswi, Madumeleng, Sehlakong, Mohlakamosom, Madibeng, Shotong, Motsinoni, Mamphakgathi, Kgapane Taxi Rank, Mooiplass, Leeudraai, modikong, Modjadjicross, Chicken Farm, Charles Marble street, Modjadjiskloof Taxi Rank, Menshie store, Hospital, Van Niekerk(Makgoba), Mmoeni, Wesstafalia, Politsi, Greshoek, Merensky, Middlekop, Dinosing, Bdf, Danie Joubert Street.

Alternative Route

From Taolome Taxi Rank, Sekhula, block 8,9,12 and 13, Makgwathi, Lekgwareng, Ramotshinyadi, Merekome River, Leratlou, Lapaside, Montrose, Risava, Nwanezi River, Constetia, Letsitele, Giyani-R71 Road T-Junction, Turn right into Bushvalley, Letaba Hospital, Tarentaalrand, Mielieklof, Lushof, Manorvlei, Fairview Lodge, Showground, Total Garage, Danie Joubert street, Agatha street, Tzaneen industrial area, and proceed to Tzaneen pick 'n Pay Taxi Rank.

Return journey via the same route in reverse

7.1.1.5. Ramotshinyadi (Greater Letaba Rural) (Origin), Noord Street Taxi Rank(Joubertpark) (Destination) -

Brclp991120(520AM21000RM10180152)Route 10

Ramotshinyadi to Johannesburg

Forwra Journey

From Ramotshinyadi Taxi Rank Mopani District, to Noord Street Taxi Rank Gauteng Province using, Ramotshinyadi, Mokgwathi, Lekgwareng, Boqa, Abel Mohlele, Romodumo, Ga-Kuranta, Sekhiming, Botshabelo,Nakampe, Mamaila, Bellevue, Lebaka, Maphalle, Mooketse, Sekgopo, Dikgale, Polokwane, Join N1/R101 to Pretoria,Eislen,Mamelodi and proceed to Alexandra Taxi Rand(PAN)Arkwrite(PAN) and turn to M1,N1,to Joe Slovo Avenue and turn left to Claim Street and turn to Conner Noord and Quartz Street Taxi Rank in Johannesburg.

Alternative Route

Ramotshinyadi, Wally Block 7 and 6,Morapalala,Madumane, Mothomeng, Morutji, Relela, Motupa, Deerpark, Addington Farm,Manorvlei Tzaneen Taxi Rank, Selokwe, Mokwakwaila, Madumeleng,Mamphakathi,Kgapane Taxi Rank, Mooiplass, R36 Modjadjiskloof,Mooketsi, Sekgopo, Dikgale, Polokwane, Join N1 R10 to Pretoria and proceed to Alexandra Taxi Rank(Pan)Arkwrite(Pan)and turn left to M1,N1 to Joe Slovo Avenue and turn left to Claim Street and turn to Corner Noord and Quartz street Taxi Rank in Johannesburg.

Return Journey via the same route in reverse

Subject to the condition that No Passengers may be Loaded from Sekhiming until Johannesburg on the FORWARD JOURNEY and No Passengers may be loaded between Alexandra and Ramotshinyadi but Off-Loaded from Ga-Sekgopo until Ramotshinyadi on the RETURN JOURNEY.

7.1.1.6. Lebaka (Greater Letaba Rural) (Origin), Mokwakwaila (Greater Letaba Rural) (Destination) -Brclp0890024(5209W85209W900180155)Route 11

Lebaka to Mokwakwaila

Forward Journey

From Lebaka Taxi Rank to Mokwakwaila Taxi Rank using,Kheale High School,Lebaka School,Mohlabaneng, Mononyaneng School, Ntata,Femani, Molototsi River and proceed to Mokwakwaila Taxi Rank.

Return journey via the same route in reverse.

7.1.1.7. Ga-Kgapane (Duiwelskloof) (Origin), Northam (Thabazimbi Rural) (Destination) -BRCLP29107(5208Q85201J810219686)ROUTE 12

Forward Journey

From Ga-Kgapane Taxi Rank in Mopani District to Northam Taxi Rank in Bushveld District.From Ga-Kgapane Mooiplaas,Mooketsi Cross,turn to R36 Road, ZZ2 Mini Market,Mooketsi Garage,Ga-Sekgopo,Dikgale,Polokwane proceed with N1,alternative R101,Mokopane,Mookgopong,Modimolle,Belabela,R516 Road to Koeduskop turn left to R511 Road turn right to D1235 Road to Northam Taxi Rank.(OFF-LOADING AND LOADING)

Return journey via the same route in reverse.

SUBJECT TO THE CONDITION THAT NO LOADING AND OFF-LOADING ALONG THE WAY.

7.1.1.8. Mokwakwaila (Greater Letaba Rural) (Origin), Giyani Taxi Rank (Greater Giyani Rural) (Destination) - BOLOBE 13(5209W9520AVA10238333)ROUTE 13

FROM MOKWAKWAILA TAXI RANK MOPANI DISTRICT TO GIYANI TAXI RANK USING THE FOLLWING ROUTES:RAMPEPE VILLAGE, HLOHLOKWE,MAMANYOHA, TAOLOME,BLOCK 9&8, MOKGWATHI,LEKGWARENG,GA-DANIEL RABALELA,NDAMBHI VILLAGE AND JOINED R529 ROAD AND TURN LEFT AND PROCEED TO MAGGEVA, BAMBENI,SEKHONYANE TO GAZA BEEF AND JOIN MOOKETSI ROAD TO GIYANI AND TURN TO NURSING COLLEGE, NKHENSANI HOSPITAL ANDTURN LEFT TO GIYANI TAXI RANK.

RETURN JOURNEY VIA THE SAME ROUTE IN REVERSE

ALTERNATIVE

FROM MOKWAKWAILA TAXI RANK MOPANI DISTRICT TO GIYANI TAXI RANK USING THE FOLLWING ROUTES: MOKWAKWAILA TAXI RANK,MOHOKONI,18, PETERSON, RAJEKE,RAMUDUMO,KURANTA,SEKHIMING,JOKONG,MPEPULE,

CHAMFANA, SEKHUNYANE, KREMETANT ANDTURN RIGHT TO NKHENSANI HOSPITAL AND TURN TO GIYANI

7.1.1.9. Shayameriri (Greater Letaba Rural) (Origin), Tzaneen (Destination) - brclp01230(5208XA5100L710176709)Route 1

Shayamoriri to Tzaneen

Forward Journey

From Shayamoriri Taxi Rank District Mopani to Tzaneen Pick 'n Pay Taxi Rank,Mopani District using the following:Mpepule,Jokong,Sekhiming, Kuranta,18 Pietson,17 Seapole,Mohokone

Mokwakwaila, Senopela, Polaseng, Mothobekgi, Mabulana, Kgotlabotse, Iketleng, Seshokolo, Madumane, Matswi, Madumelen g, Sehlakong, Mohlakamosom, Madibeng, Shotong, Motsinoni, Mamphakgathi, Kgapane Taxi Rank,

Moooiplaas,Leeudraai,Modikong,Modjadji Cross,chicken Farm,Charles Marble Street,Modjadjiskloof Taxi Rank, Menshie Store,Hospital,Van

Niekerk(Mokgoba), mmoleni, Westfalia, Polotsi, Greshoek, Taung, Merensky, Middlekop, Dinosing, BDF, Danie Joubert Street.

Alternative Route

From Kgapane Taxi Rank, Dinoko Garage, Modjadji

College, Rapitsi, Mamphakgathi, Triangle, Makaba, Khetoni, Sepotlone, Modjadjiskloof Cross, Selokwe River, Deerpark road, Tzaneen road, Phalaborwa road, Danie Joubert Street, Agatha street, Maanorvlei, Fairview Lodge, Tzaneen Pick 'n Pay Taxi Rank.

Return Journey via the same route in reverse.

7.1.1.1 Lekgwareng (Greater Letaba Rural) (Origin), Tzaneen (Destination) - brclp02340(5208X25100L710176804)Route 2

Lekgwareng to Tzaneen

Forward Journey

From Lekgwareng Taxi Rank to Tzaneen Pick 'n Pay Taxi Rank using the following:Boqua,Abel,Mohlele,Ramodumo,Maekgwe,Ratseke,Seapole,Mohokone,Mokwakwaila,Madumane,Senopela,Pol aseng,Mothobeng,Mabulana,Kgotlabotse,Iketleng,Seshokolo,Mothobekgi,Madumane,Matswi,Madumeleng,Sehlakong,M ohlakamosoma,Madibeng,Shotong,Motsinoni,Mamphakgathi,Kgapane Taxi

Rank,Mooiplaas,Leeudraai,Modikong,Modjadji Cross,Chicken Farm,Charles Marble Street,Modjadjiskloof Taxi Rank,Menshie Store,Hospital,Van

Niekerk(Mokgobo), MMoleni, Westafalia, Politsi, Greshoek, Taung, Merensky, Middlekop, Dinosing, BDF, Danie Joubert Street proceed to Pick 'n Pay Taxi Rank.

Alternative Route

From Kgapane Taxi Rank,Dinoko Garage,Modjadji College,Rapitsi,Mamphakgathi,Triagle,Makaba,Khetoni,Sepotlone,Modjadjiskloof Cross,Selokwe River,Deerpark road,Tzaneen road,Phalaborwa road,Danie joubert street,Agatha Street,Maanorvlei,Fairview lodge and proceed to Tzanee Pick 'n Pay Taxi Rank.

Return journey via the same route in reverse

7.1.1.1 Block Five (Duiwelskloof) (Origin), Tzaneen (Destination) - brclp09182(520B7S5100L710176872)Route 4

Block Five to Tzaneen

Forward Journey

From Block Five Taxi Rank to Tzaneen Pick 'n Pay Taxi Rank using;Block 6,Block 7,Morapalala,Madumane,Seshokholo,Mothomeng,Botludi,Morutjie,Sethone,Relela,Moleketla,Motupa,Kobjana,Deerpark, Kowokwe,Mieliekloof,Ending Farm Ton Farm,Naartjie and Turn right to Phalaborwa road,turn left into Agatha street,proceed to Tzaneen Pick 'n Pay Taxi Rank

Alternative Route

Moruji,Mohlakong,Leretjeng,Bokhuta,Fobeng,Thapane,Ngwanetsi River,Deerpark Road,Modjadji headkraal,Sethone,Relela,Moleketla,Motupa,Marirone,Kobjana,Khetoni,Deerpark,Kowekwe,Mieliekloof,Edinton Farm,Nartjie,Phalaborwa Road,Danie Joubert Street,Agatha Street,Maanorvlei,Fairview Lodge and proceed to Tzaneen Pick 'n Pay Taxi Rank.

Return Journey via the the same route in reverse

Subject to the condition that Passengers be loaded and Offloaded along the Route on both forward and return Journey.

7.1.1.1 Malematja (Duiwelskloof) (Origin), Tzaneen (Destination) - brclp0876(520B7W5100L710176900)Route 5

Malematja to Tzaneen

Forward Journey

From Malematja Taxi rank to Tzaneen Pick 'n Pay Taxi Rank using the following:Ga-Rabothata,Medingen,Ga-Rapitsi,Modjadji College,Ga-Kgapane Taxi Rank,Mooiplaas,Leeudraai,Modikong,ModjadjiCross,Chicken Farm,Charles Marble Street,Modjadjiskloof Taxi Rank,Menshie Store,Hospital,Van Niekerk(Mokgoba),mmoleni,Westafalia,Politsi,Greshoek,Taung,Merensky,Middlekop,Dinosing,BDF,Danie Joubert Street and proceed to Tzaneen Pick 'n Pay Taxi Rank.

Alternative Route

From Kgapane Taxi Rank, Dinoko Garage, Modjadji

College, Rapitsi, Mamphakgathi, Triangle, Makaba, Khetoni, Sepotlone, Modjadjiskloof Cross, Selokwe River, Deerpark road, Tzaneen road, Phalaborwa road, Danie Joubert Street, Agatha street, Maanorvlei, Fairview Lodge and proceed to Tzaneen Pick 'n Pay Taxi Rank.

Return Journey via the same route in reverse.

Subject to the condition that Passengers be Loaded and Off-Loaded along the route on the forward and return journey

7.1.1.1 MODJADJISKLOOF (Duiwelskloof) (Origin), Makhado (Louis Trichardt Rural) (Destination) brclp00112(520B7X5209EZ10176911)Route 6

Modjadjiskloof to Makhado

From Modjadjiskloof Taxi Rank Mopani District to Makhado Taxi Rank Vhenbe district using:Chicken Farm,Modjadji Cross,Branboontjies,Mooketsi,Soekmekaar,Baskloof,Joppa R473,South Pamberg,Join N1,Vreyheid 418,Smith Plaats,Zwarandjies 337,Braakspruit 320,Oorg Van Doorn River 318,Nanpark,Rondebocsh 287 and proceed to Makhado Taxi Rank.

Return Journey via the same route in reverse.

Subject to the condition that Passengers may be Loaded and Off-Loaded along the route on the forward and return journey

7.2.) Current List of Routes

7.2.1.) Minibus taxi-type service

7.2.1.1. Mokwakwaila (Greater Letaba Rural) (Origin), Ga-Kgapane (Duiwelskloof) (Destination) -Brclp09004(5209W95208Q800048911)ROUTE 4

FORWARD JOURNEY

FROM MOKWAKWAILA TAXI RANK MOPANI DISTRICT TO GA-KGAPANE TAXI RANK MOPANI DISTRICT USING THE FOLLOWING ROUTE: MOLOTOTSI, POSENG, POSENG, MOTHOBHEKI, MABULANE, GOTLABOTSE, BOSHAKA, MAHLAKONG, BODUPE, MAMPHAKGATI, GA-RAPITSI, MODJDJI COLLEGE, GA0KGAPANE HOSPITAL TURN RIGHT INTO DINOKO GARAGE ENTER GA-KGAPANE TAXI RANK.

RETURN JOURNEY VIA THE SAME ROUTE IN REVERSE.

SUBJECT TO THE CONDITIONS THAT PASSENGERS MAY BE LOADED AND OFFLOADED ALONG THE ENTIRE ROUTE.

7.2.1.2. Ga-Kgapane (Duiwelskloof) (Origin), Tzaneen (Destination) - Brclp090022(5208Q85100L710048927)ROUTE 21

FORWARD JOURNEY

FROM GA-KGAPANE TAXI RANK MOPANI DISTRICT TO TZANEEN PICK 'N PAY MOPANI DISTRICT, USING THE FOLLOWING ROUTES: LOADING AND OFFLOADING ; TURN LEFT LEFT AT DINOKO GARAGE, MODJADJI COLLEGE, GA RAPITSI, MAMPAKGATI, TRIANGLE, SEPOTLONE, DUIWELSKLOOF CROSS, SELOKWE RIVER, TURN LEFT TO JOIN MOTUPA TZANEEN ROAD, TURN RIGHT INTO PHALABORWA ROAD TURN LEFT AT DANIE JOUBERT STREET, TURN LEFT INTO AGATHA STREET, THEN TURN RIGHT INTO DINOKO GARAGE PROCEED

TO GA-KGAPANE TAXI RANK.

RETURN JOURNEY VIA THE SAME ROUTE IN REVERSE.

SUBJECT TO THE CONDITIONS THAT PASSENGERS MAY BE LOADED AND OFFLOADED ALONG THE ENTIRE ROUTE.

1) AOLPLPRE1413 7	5 2) Makokori Johannnes Malatji 6004075853081	3) P O BOX 111, LENYENYE, MOPANI, 0852
4) not available	New OL	5) 1 x 15 (Seating)
6)		Gazette Number: APRIL2017 (26 Apr 2017)
7.1.) Proposed List	of Routes	
7.1.1.) Charter serv	vice	
	ross (Tzaneen) (Origin), Mohlaba Cross (Tz 120BIG120BIG00247985)CONVEYANCE (
LIMPOPO THE CONI SAME PAF PURPOSE CONFERE	PROVINCE TO ALL PLACES WITHIN THE DITION THAT THE CONVEYANCE OF SUC RTY UNDERTAKES THE FORWARD AND I OF ATTENDING ONE OR MORE OF THE	REATER TZANEEN MUNICIPALITY MOPANI DISTRICT IN REPUBLIC OF SOUTH AFRICA AND RETURN, SUBJECT TO H A GROUP MAY ONLY BE UNTERTAKEN PROVIDED THE RETURN JOURNEY AS A UNIT WITH THE SOLE MUTUAL FOLLOWING: FUNERALS, WEDDINGS, CHURCH GATHERINGS, HAWKERS, EDUCATIONAL TOURS &
1) AOLPLPRE1413 6	6 2) Matsobane Thomas Mosena 5004235296081	 Box 22, Hwiti, Waterberg, 0758 Matlala Taxi Association
	Amendment of Route	5) 1 x 15 (Seating)
6)		Gazette Number: APRIL2017 (26 Apr 2017)
7.1.) Proposed List 7.1.1.) Minibus taxi		
	e (Aganang Rural) (Origin), Mokopane (Pot 0019(5208CX520ANO10190337)ROUTE 1	gietersrus/Mokopane) (Destination) -
FORWARD	JOURNEY	
SESHEGO CROSS RO MANDELA	ROAD, TURN LEFT BY N11 TO LIMBURG DADS TURN LEFT AND PROCEED STRAID STREET PROCEED STRAIGHT UNTIL RA	HOPRITE TAXI RANK USING MAMEHLABE, TURN RIGHT BY 5 TAXI RANK, PROCEED TO POTIES USING N11 MOSHATE 3HT BY DUDU MADISHA DRIVE TURN LEFT AT NELSON NBE STREET, TURN LEFT BY RABE TO VOORTREKKER SHOPRITE TAXI RANK AND SCORE SUPER-MARKET TAXI
RETURN J	OURNEY VIA THE SAME ROUTE IN REVI	ERSE.
7.1.1.2. Syplaas (O 2	rigin), Mokopane (Potgietersrus/Mokopane)	(Destination) - BRCLP00020(5100QB520ANO10190339)ROUTE
FORWARE	JOURNEY	
SEMANEN USING N1 THE CONM MBEKI STI	IG, DIBENG, TURN LEFT INTO N11 TO LIN 1 TO MOSHATE CROSS-ROADS, TURN L NER MGM GARAGE TURN LEFT BY NELS	RITE TAXI RANK USING RAMALAPA, IPOPENG, SELOLO, IBURG TAXI RANK,LOADING AND OFF-LOADING TO POTIES EFT USING DUDU MADISHA DRIVE INTO MOGALAKWENA AT ON MANDELA DRIVE AND PROCEED STRAIGHT BY THABO DSPITAL OFF-LOADING ONLY AND BACK TO MOKOPANE IK.

RETURN JOURNEY VIA THE SAME ROUTE IN REVERSE.

7.1.1.3. Vlakfontein (Origin), Mokopane (Potgietersrus/Mokopane) (Destination) -BRCLP00021(5100QC520ANO10190340)ROUTE 3

FORWARD JOURNEY

FROM VLAKFONTEIN TAXI RANK TO MOKOPANE SHOPRITE TAXI RANK USING MAHWAI, BORATAPELO, NTOANA, KGOMO SCHOOL TURN RIGHT INTO N11 TO LIMBURG TAXI RANK, LOADING AND OFF-LOADING TO MOGALAKWENA USING N11, PROCEED STRAIGHT BY NELSON MANDELA AND TURN LEFT INTO MOKOPANE SHOPRITE TAXI RANK.

RETURN JOUNEY VIA THE SAME ROUTE IN REVERSE.

7.1.1.4. Setumong (Origin), Mokopane (Potgietersrus/Mokopane) (Destination) -BRCLP00024(5100QD520ANO10190342)ROUTE 4

FORWARD JOURNEY

FROM SETUMUNG TAXI RANK USING MAMPHULO, MAINELENG, MADIATANE, PHETOLE, PHOFFU, TURN LEFT INTO LUXEMBURG ROAD INTO GILEMBERG, PROCEED STRAIGHT TO MILLENNIUM, RAOWELE INTO SUID HOLLAND TAXI RANK LOADING AND OFF-LOADING, PROCEED STRAIGHT TO MOGALAKWENA USING N11 INTO NELSON MANDELA STREET AND TURN LEFT INTO MOKOPANE SHOPRITE TAXI RANK.

RETURN JOURNEY VIA THE SAME ROUTE IN REVERSE.

7.2.) Current List of Routes

- 7.2.1.) Minibus taxi-type service
- 7.2.1.1. Syplaas (Origin), Mokopane (Potgietersrus/Mokopane) (Destination) BRCLP00020(5100QB520ANO10190339)ROUTE 2

FORWARD JOURNEY

FROM SYPLAAS TAXI RANK TO MOKOPANE SHOPRITE TAXI RANK USING RAMALAPA, IPOPENG, SELOLO, SEMANENG, DIBENG, TURN LEFT INTO N11 TO LIMBURG TAXI RANK,LOADING AND OFF-LOADING TO POTIES USING N11 TO MOSHATE CROSS-ROADS, TURN LEFT USING DUDU MADISHA DRIVE INTO MOGALAKWENA AT THE CONNER MGM GARAGE TURN LEFT BY NELSON MANDELA DRIVE AND PROCEED STRAIGHT BY THABO MBEKI STREET TURN LEFT TO VOORTREKKER HOSPITAL OFF-LOADING ONLY AND BACK TO MOKOPANE SHOPRITE AND SCORE SUPER MARKET TAXI RANK.

RETURN JOURNEY VIA THE SAME ROUTE IN REVERSE.

7.2.1.2. Vlakfontein (Origin), Mokopane (Potgietersrus/Mokopane) (Destination) -BRCLP00021(5100QC520ANO10190340)ROUTE 3

FORWARD JOURNEY

FROM VLAKFONTEIN TAXI RANK TO MOKOPANE SHOPRITE TAXI RANK USING MAHWAI, BORATAPELO, NTOANA, KGOMO SCHOOL TURN RIGHT INTO N11 TO LIMBURG TAXI RANK, LOADING AND OFF-LOADING TO MOGALAKWENA USING N11, PROCEED STRAIGHT BY NELSON MANDELA AND TURN LEFT INTO MOKOPANE SHOPRITE TAXI RANK.

RETURN JOUNEY VIA THE SAME ROUTE IN REVERSE.

7.2.1.3. Setumong (Origin), Mokopane (Potgietersrus/Mokopane) (Destination) -BRCLP00024(5100QD520ANO10190342)ROUTE 4

FORWARD JOURNEY

FROM SETUMUNG TAXI RANK USING MAMPHULO, MAINELENG, MADIATANE, PHETOLE, PHOFFU, TURN LEFT INTO LUXEMBURG ROAD INTO GILEMBERG, PROCEED STRAIGHT TO MILLENNIUM, RAOWELE INTO SUID HOLLAND TAXI RANK LOADING AND OFF-LOADING, PROCEED STRAIGHT TO MOGALAKWENA USING N11 INTO NELSON MANDELA STREET AND TURN LEFT INTO MOKOPANE SHOPRITE TAXI RANK.

RETURN JOURNEY VIA THE SAME ROUTE IN REVERSE.

1) AOLPLPRE14136 2) Frans Lesetja Seopa 7608125354087 3) Box 150, Bakone, Waterberg, 0746 Matlala Taxi

Association

5) 1 x 14 (Seating)

Gazette Number: APRIL2017 (26 Apr 2017)

9

4) LLPLOLB12116 Amendment of Route

6)

7.1.) Proposed List of Routes

7.1.1.) Minibus taxi-type service

7.1.1.1. Ga-Sebotse (Aganang Rural) (Origin), Mokopane (Potgietersrus/Mokopane) (Destination) -BRCLP000019(5208CX520ANO10190337)ROUTE 1

FORWARD JOURNEY

FROM GA-SEBOTSE TAXI RANK TO MOKOPANE SHOPRITE TAXI RANK USING MAMEHLABE, TURN RIGHT BY SESHEGO ROAD, TURN LEFT BY N11 TO LIMBURG TAXI RANK, PROCEED TO POTIES USING N11 MOSHATE CROSS ROADS TURN LEFT AND PROCEED STRAIGHT BY DUDU MADISHA DRIVE TURN LEFT AT NELSON MANDELA STREET PROCEED STRAIGHT UNTIL RABE STREET, TURN LEFT BY RABE TO VOORTREKKER HOSPITAL OFF-LOAD ONLY, BACK TO MOKOPANE SHOPRITE TAXI RANK AND SCORE SUPER-MARKET TAXI RANK.

RETURN JOURNEY VIA THE SAME ROUTE IN REVERSE.

7.1.1.2. Syplaas (Origin), Mokopane (Potgietersrus/Mokopane) (Destination) - BRCLP00020(5100QB520ANO10190339)ROUTE

FORWARD JOURNEY

FROM SYPLAAS TAXI RANK TO MOKOPANE SHOPRITE TAXI RANK USING RAMALAPA, IPOPENG, SELOLO, SEMANENG, DIBENG, TURN LEFT INTO N11 TO LIMBURG TAXI RANK,LOADING AND OFF-LOADING TO POTIES USING N11 TO MOSHATE CROSS-ROADS, TURN LEFT USING DUDU MADISHA DRIVE INTO MOGALAKWENA AT THE CONNER MGM GARAGE TURN LEFT BY NELSON MANDELA DRIVE AND PROCEED STRAIGHT BY THABO MBEKI STREET TURN LEFT TO VOORTREKKER HOSPITAL OFF-LOADING ONLY AND BACK TO MOKOPANE SHOPRITE AND SCORE SUPER MARKET TAXI RANK.

RETURN JOURNEY VIA THE SAME ROUTE IN REVERSE.

7.1.1.3. Vlakfontein (Origin), Mokopane (Potgietersrus/Mokopane) (Destination) -BRCLP00021(5100QC520ANO10190340)ROUTE 3

FORWARD JOURNEY

FROM VLAKFONTEIN TAXI RANK TO MOKOPANE SHOPRITE TAXI RANK USING MAHWAI, BORATAPELO, NTOANA, KGOMO SCHOOL TURN RIGHT INTO N11 TO LIMBURG TAXI RANK, LOADING AND OFF-LOADING TO MOGALAKWENA USING N11, PROCEED STRAIGHT BY NELSON MANDELA AND TURN LEFT INTO MOKOPANE SHOPRITE TAXI RANK.

RETURN JOUNEY VIA THE SAME ROUTE IN REVERSE.

7.1.1.4. Setumong (Origin), Mokopane (Potgietersrus/Mokopane) (Destination) -BRCLP00024(5100QD520ANO10190342)ROUTE 4

FORWARD JOURNEY

FROM SETUMUNG TAXI RANK USING MAMPHULO, MAINELENG, MADIATANE, PHETOLE, PHOFFU, TURN LEFT INTO LUXEMBURG ROAD INTO GILEMBERG, PROCEED STRAIGHT TO MILLENNIUM, RAOWELE INTO SUID HOLLAND TAXI RANK LOADING AND OFF-LOADING, PROCEED STRAIGHT TO MOGALAKWENA USING N11 INTO NELSON MANDELA STREET AND TURN LEFT INTO MOKOPANE SHOPRITE TAXI RANK.

RETURN JOURNEY VIA THE SAME ROUTE IN REVERSE.

7.1.1.5. Ga-Matlala (Blouberg Rural) (Origin), mokopane (Potgietersrus/Mokopane) (Destination) -Brclp001331(520ANP520ALH10049638)ROUTE 1

FROM GA-MATLALA IN THE CAPRICORN DISTRICT TO MOKOPANE IN THE WATERBERG DISTRICT VIA: GA-SEBOTSE, MAMEHLABE, LEKHURENG, CHIPANA, SEMORISHI, MABOPANE, TIBANE, MOETAGARE, GOEDGEVONDEN, HWIBI, SESHEGO ROAD, TO N11 TO LIMBURG, TAXI RANK, N11, MOSHATE CROSS ROADS,, TURN LEFT AND STRAIGHT BY DUDU MADISHA DRIVE, LEFT AT NELSON MANDELA STREET, RABIE STREET, VOORTREKKER HOSPITAL, BACK TO MOKOPANE SHOPRITE TAXI RANK AND SCORE SUPER MARKET TAXI RANK.

RETURN JOURNEY: VIA THE SAME ROUTE IN REVERSE

7.1.1.6. Ga-Matlala (Blouberg Rural) (Origin), Potgietersrus/Mokopane (Destination) -Brclp001332(520ANR5100HA10049639)ROUTE 2

FROM GA-MATLALA IN THE DISTRICT CAPRICORN TO POTGIETERSRUS SHOPRITE TAXI RANK IN THE DISTRICT WATERBERG VIA: VLAKFONTEIN, GORDON, MAHWAI, RAMALAPA, SETUMONG, GA-SELOLO, SEMANENG, KGOMO SCHOOL, DIBENG, PHOFU, PHETOLE, LIMBURG, PROCEED TO POTGIETERSRUS SHOPRITE TAXI RANK AND SCORE SUPER MARKET TAXI RANK.

RETURN JOURNEY: VIA THE SAME ROUTE IN REVERSE

- 7.2.) Current List of Routes
- 7.2.1.) Minibus taxi-type service
- 7.2.1.1. Ga-Matlala (Blouberg Rural) (Origin), mokopane (Potgietersrus/Mokopane) (Destination) -Brclp001331(520ANP520ALH10049638)ROUTE 1

FROM GA-MATLALA IN THE CAPRICORN DISTRICT TO MOKOPANE IN THE WATERBERG DISTRICT VIA: GA-SEBOTSE, MAMEHLABE, LEKHURENG, CHIPANA, SEMORISHI, MABOPANE, TIBANE, MOETAGARE, GOEDGEVONDEN, HWIBI, SESHEGO ROAD, TO N11 TO LIMBURG, TAXI RANK, N11, MOSHATE CROSS ROADS,, TURN LEFT AND STRAIGHT BY DUDU MADISHA DRIVE, LEFT AT NELSON MANDELA STREET, RABIE STREET, VOORTREKKER HOSPITAL, BACK TO MOKOPANE SHOPRITE TAXI RANK AND SCORE SUPER MARKET TAXI RANK.

RETURN JOURNEY: VIA THE SAME ROUTE IN REVERSE

7.2.1.2. Ga-Matlala (Blouberg Rural) (Origin), Potgietersrus/Mokopane (Destination) -Brclp001332(520ANR5100HA10049639)ROUTE 2

FROM GA-MATLALA IN THE DISTRICT CAPRICORN TO POTGIETERSRUS SHOPRITE TAXI RANK IN THE DISTRICT WATERBERG VIA: VLAKFONTEIN, GORDON, MAHWAI, RAMALAPA, SETUMONG, GA-SELOLO, SEMANENG, KGOMO SCHOOL, DIBENG, PHOFU, PHETOLE, LIMBURG, PROCEED TO POTGIETERSRUS SHOPRITE TAXI RANK AND SCORE SUPER MARKET TAXI RANK.

RETURN JOURNEY: VIA THE SAME ROUTE IN REVERSE

1) AOLPLPRE14137 1	2) Mabu Johannes Mokhomole 8105085297082	3) P.O Box 5689, Polokwane North, Capricorn, 0699 MOLEPO LOCAL AND LONG DISTANCE TAXI ASSOCIATION
4) LLPLOLB12214 6)	Transfer of OL	5) 1 x 15 (Seating) Gazette Number: APRIL2017 (26 Apr 2017)

7.1.) Proposed List of Routes

7.1.1.) Minibus taxi-type service

7.1.1.1. Ga-Molepo (Polokwane Rural) (Origin), Polokwane Rural (Destination) - brclp70008(52084F5100HA00048285)ROUTE 1

FORWARD JOURNEY

FROM GA-MOLEPO CHIEFSKRAAL, DISTRICT CAPRICORN TO POLOKWANE CHECKERS CENTRE, DISTRICT CAPRICORN VIA: MAPHAKANE, MOLEPO EATING HOUSE, BOSHEGA, MAPHETOANE, GA-MOGANO 2393, TSHEBELA, SEBJENG-MAROBO, 2375, DIHLOPHANENG 2204, BETHEL, RAMPHERI 3927, SUBIACO, ROMA 432, NOKO, MOTHAPO, HORO, GA-MALATJIE, MANTHOROANE, 83 MAJISKRAAL, D877, LEKGOTHOANE 1499, SEBATI 2903, LAASTEHOOP 3667, MMABOI 2316, NOBODY 5420, MARIPATHEKONG 201, MAKUBUNG 853, MAMATSHA 307, GA-MOLELEMANE, MAKATJANE 1143, SEKGWENG 1208, PODILE, MABI 2316 MAMATSHA, 307, MANKATJANE 1143, SEKGWENG TAXI RANK, R71 ROAD, RAMATLHODI PARK, DALMADA, THABO MBEKI STREET, SAVANNAH CENTRE CHURCH STREET, PICK 'N PAY TAXI RANK, INDIAN PLAZA, EXCELSIOR STREET, BICCARD STREET, GROBLER STREET TO CHECKERS CENTRE, POLOKWANE.

RETURN JOURNEY: VIA THE SAME ROUTE IN REVERSE

SUBJECT TO THE RESTRICTION THAT PASSENGERS NOT TO BE LOADED AT BOYNE ON THE FORWARD JOURNEY; BUT ON THE RETURN JOURNEY, LOADING UP IS ALLOWED.

7.1.1.2. Boyne (Polokwane Rural) (Origin), Lebowakgomo (Lepelle-Nkumpi Rural) (Destination) brclp070009(52099752097V10049685)ROUTE TWO

FORWARD JOURNEY

FROM BOYNE ON MACLEAN FARM TAXI RANK 1046 TO LEBOWAKGOMO VIA MOUNTAINVIEW, MMANKGAILE 2831 PROCEED ON ROAD D4020, RAMPHERI 3927, TSHEBELA ZAMENLOOP 188, SEBJENG MOTHAPO ONE 2375, DIHLOPANENG ON ROAD D4040, SEKGWENG, MAKTSANE, GA-MMAKATA, GA-THABA UITVA FARM 186, POORTJIE FARM 240, STEELPADSNEK FARM 183, JASKRAAL FARM 244, DOORNDRAAI FARM 245, LUCASRUST FARM 256, KOPERMYN FARM 255, 258 AND 259. UNNAMED FARM 265 CHUENES LOCATION 263. CHUENESPOORT. 361 STAANPLAATS 357, MORGECON 371, UITLOOP 372, BOOMPLAAT 446, MIDDLEKOP 445, MPHAHLELE LOCATION 457, LEBOWAKGOMO ON DE BEER 448 AND VOORSPOED 449 ZONE F LEBOWAKGOMO.

RETURN JOURNEY: VIA THE SAME ROUTE IN REVERSE

SUBJECT TO THE CONDITION THAT PASSENGERS MAY BE LOADED AND OFFLOADED ALONG THE ROUTE

1) AOLPLPRE1413	8 2) Balushi Vincent Fenyane 8501295589	9088) P O Box 584, Sekhukhune, Sekhukhune, 1124
1		Sekhukhune Taxi Association
4) LLPLOLB9914	Transfer of OL	5) 1 x 15 (Seating)
6)		Gazette Number: APRIL2017 (26 Apr 2017)

7.1.) Proposed List of Routes

7.1.1.) Minibus taxi-type service

7.1.1.1. Jane Furse (Makhuduthamaga Rural) (Origin), Lydenburg (Lydenburg) (Destination) -BRCLP0800(52095E8200XJ10048748)ROUTE 1.

FROM JANE FURSE TAXI RANK DISTRICT SEKHUKHUNE TO LYDENBURG TOWN, MPUMALAGA PROVINCE, VIA MORETSELE, MOKGANE, MAPHOPHA, RANTHO, MASHA, MALEKANE, ROOIBRIDGE ROAD NO R555, STEELPOORT, BURGERSFORT TAXI RANK, PHEPHENG T JUNCTION, KAALFONTEIN, SHAGA, BOSCHFONTEIN, ROOIKRANS, LYDENBURG TAXI RANK RETURN JOURNEY VIA THE SAME ROUTE IN REVERSE.

SUBJECT TO THE CONDITION THAT PASSENGERS MAY BE LOADED AND OFF LOADED ALONG THE ENTIRE ROUTES.

7.1.1.2. Jane Furse (Makhuduthamaga Rural) (Origin), Mphanama (Makhuduthamaga Rural) (Destination) -BRCLP08001(52095E520ALT00048749)ROUTE 2

FROM JANE FURSE TAXI RANK DISTRICT SEKHUKHUNE TO MPHANAMA CROSS DISTRICT SEKHUKHUNE VIA MARULANENG, SEGOLO, RADINGWANA, AND MPHANAMA TAXI RANK, RETURN JOURNEY VIA THE SAME ROUTE IN REVERSE

SUBJECT TO THE CONDITION THAT PASSENGERS MAY BE LOADED AND OFF LOADED ALONG THE ENTIRE ROUTES

7.1.1.3. Jane Furse (Makhuduthamaga Rural) (Origin), Apel (Fetakgomo Rural) (Destination) -BRCLP8111(52095E5208YE10055011)ROUTE 3

FROM JANE FURSE TAXI RANK DISTRICT SEKHUKHUNE TO APEL TAXI RANK DISTRICT SEKHUKHUNE VIA THE FOLLOWING AREAS OR VILLAGES: TSHEHLWANENG, SCHOONOORD, MALEGALE, MOLAHLALETSE, NCHABELENG AND TO APEL TAXI RANK.

THE RETURN JOURNEY VIA THE SAME ROUTE IN REVERSE.

LOADING AND OFFLOADING ALONG THE ENTIRE ROUTE ON THE FORWARD AND RETURN JOURNEY.

1) AOLPLPRE14139 2) Victor Nelutshindwi 7805015483089 5	3) P O Box 512, Sagole, Vhembe, 0995 Nancefield Taxi Association
4) LLPLPRE87471 Transfer of OL	5) 1 x 13 (Seating)
6)	Gazette Number: APRIL2017 (26 Apr 2017)

7.1.) Proposed List of Routes

7.1.1.) Minibus taxi-type service

7.1.1.1. Messina (Origin), TEMPELL HOFF (Messina) (Destination) - BRCLP1099(5100DI520AEH00046457)ROUTES ONE: FROM MESSINA TAXI RANK TO TEMPELL HOF TAXI RANK

FORWARD JOURNEY

FROM MESSINA TAXI RANK INTO N1 ROAD R10 TRUN LEFT AND PROCEED STRIGHT TO THE NORTH AND TRUNLEFT INTO NANCEFIELD LOCATION WITH RALPH SMAIL STREET STRAIGHT TO ELIAS RMAUTHIVHELI STREET STRAIGHT A ND TURN TO THE RIGHT TO PONDRIFT ROAD R572 AND TURN IMMEDIATELY TO THE LEFT TO ROAD AND PROCEED STRAIGHT TEMPELL HOF TAXI RANK .

N.B. AT THE ABOVE ROUTE WE LOAD AND OFFLOAD

RETURN JOURNEY

FROM TEMPEL HOF TAXI RANK PROCEED STRAIGHT AND TURN IMMEDIATELY TO THE LEFT TO PONDRIFT ROAD R572 TURN TO THE RIGHT TO STRAIGHT TO ELIAS RAMUTHIVHELI STREET STRAIGHT TO RALPH SMAIL STEET, TURN LEFT INTO NANCEFIELD LOCATION PROCEED STRAIGHT TO THE NORTH, N1 ROAD R10 AND ENTER MESSINA TAXI RANK.

7.1.1.2. Messina (Origin), sibasa (Thohayandou) (Destination) - BRCLP1093(5100DI5209VL10046471)ROUTE EIGHT: FROM MESSINA TAXI RANK TO SIBASA TAXI RANK

FORWARD JOURNEY

FROM MESSINA TAXI RANK INTO N1 R10 TURN TO THE RIGHT AND PROCEED STRAIGHT TO THE SOUTH AND TURN TO THE LEFT WITH ROAD R509 STRAIGHT TO THE SOUTH AND TRUN TO THE LEFT AT TSHIPISE INTO ROAD R525 TO PUNDAMARIA STRAIGHT TO THE EAST AND TURN TO THE RIGHT TO NWANEDI ROAD TO FOLOVHEODE AND PROCEED STRAIGHT TO MUSWODI TSHISIMANI, MUSWODI DIPENI AND TURN RIGHT SHAKADZA AND STRAIGHT MATAVHELA, STRAIGHT TO MAFUKANI STRAIGHT TO TSHITHUTHUNI, TSHIDONGOLOLWE, THENGWE, TSHILAMBA, SHADANI, SIBASA TAXI RANK

N.B. FROM MESSINA TAXI RANK TO TSHILAMBA WE LOAD AND OFFLOAD AND FROM SHADANI, MAKONDE, MUKULA, TSHIDIMBINI, VONDWE, DZANGAYE, SIBAS WE OFFLOAD ONLY.

RETURN JOURNEY

FROM SIBASA TAXI RANK TO SHADANI, TSHILAMBA, THENGWE, TSHIDONGOLOLWE, TSHITHUTHUNI STRAIGHT TO MAFUKANI, STRAIGTH TO MATAVHELA, SHAKADZA THEN TURN LEFT TO MUSWODI DIPENI, MUSWODI TSHISIMANI, PROCEED STRAIGHT TO FOLOVHODE TO NWAMEDI THEN LEFT TO THE WEST STRAIGHT TO PUNDAMARIA TO R525 ROAD THEN TURN RIGHT TO TSHIPISE THEN STRAIGHT TO R508 TURN RIGHT TO NORTH AND PROCEED STRAIGHT TO THE LEFT THEN TURN TO N1-R10.

1) AOLPLPRE14140 2) Malakia Madou 7903065487082	 P O Box 326, Mutale, Vhembe, 0956 Nancefield Taxi Association
4) LLPLPRE87472 Transfer of OL	5) 1 x 15 (Seating)
6)	Gazette Number: APRIL2017 (26 Apr 2017)

7.1.) Proposed List of Routes

7.1.1.) Minibus taxi-type service

7.1.1.1. Musina Rural (Origin), CAMPBELL (Messina) (Destination) - BRCLP101087(5100EP520AEI00046465)ROUTE TWO

FROM MESSINA TAXI RANK TO NANCEFIELD, HARPER, CAMPBELL TAXI RANK

FORWARD JOURNEY

FROM MESSINA TAXI RANK INTO THE N1-R10 ROAD AND TURN LEFT AND PROCEED STRAIGH TO THE NORTH AND TURN RIGHT WITH STEVEN MARUPING ROAD TO MSHONGO VILLAGE AND INTERCEPT WITH SAMIEL RAMABULANA ROAD STRAIGHT TO THE WEST AND TRUN LEFT TO ELIAS RAMUTHIVHELI ROAD STRAIGHT TO THE SOUTH AND INTERCEPT WITH RALPH SMAIL ROAD, AND TURN RIGHT AT THE STADIUM WITH FREEDON STREET STRAIGHT TO MMATSOALE TO HARPER LOCATION STRAIGHT TO THE AIRPORT ON WEST AND TURN LEFT AND PROCEED WITH CAMPBELL ROAD TO THE WEST AND PROCEED STRAIGHT TO THE CAMPBELL TAXI RANK

RETURN JOURNEY

FROM CAMPBEL TAXI RANK PROCEED STRAIGHT TO CAMPBEL ROAD TO THE WEST AND PROCEED AND TURNLEFT TO THE AIRPORT ON WEST STRAIGHT TO THE HARPER LOCATION, MMATSOALE STRAIGHT TO FREEDOM STREET, AND TURN RIGHT AT THE STADIUM, RALPH SMAIL ROAD, STRAIGHT TO THE SOUTH, ELIAS RAMUTHIVHELI ROAD TURN LEFT TO THE WEST STRAIGHT TO SAMIEL RAMABULANA ROAD, MSHONGO VILLAGE, STEVEN MARUPING ROAD TURN RIGHT NORTH PROCEED STRAIGH AND TURN LEFT N1 R10 INT MESSINA TAXI RANK

1) AOLPLPRE14140 2) Ailwei Africa Matshusa 6903195739080 3) Box 512, Sagole, Vhembe, 0995 Nancefield Taxi 6 Association

4) LLPLPRE87469 Transfer of OL

5) 1 x 15 (Seating) Gazette Number: APRIL2017 (26 Apr 2017)

- 6)
- 7.1.) Proposed List of Routes
- 7.1.1.) Minibus taxi-type service
- 7.1.1.1. Messina (Origin), TEMPELL HOFF (Messina) (Destination) BRCLP1099(5100DI520AEH00046457)ROUTES ONE: FROM MESSINA TAXI RANK TO TEMPELL HOF TAXI RANK

FORWARD JOURNEY

FROM MESSINA TAXI RANK INTO N1 ROAD R10 TRUN LEFT AND PROCEED STRIGHT TO THE NORTH AND TRUNLEFT INTO NANCEFIELD LOCATION WITH RALPH SMAIL STREET STRAIGHT TO ELIAS RMAUTHIVHELI STREET STRAIGHT A ND TURN TO THE RIGHT TO PONDRIFT ROAD R572 AND TURN IMMEDIATELY TO THE LEFT TO ROAD AND PROCEED STRAIGHT TEMPELL HOF TAXI RANK .

N.B. AT THE ABOVE ROUTE WE LOAD AND OFFLOAD

RETURN JOURNEY

FROM TEMPEL HOF TAXI RANK PROCEED STRAIGHT AND TURN IMMEDIATELY TO THE LEFT TO PONDRIFT ROAD R572 TURN TO THE RIGHT TO STRAIGHT TO ELIAS RAMUTHIVHELI STREET STRAIGHT TO RALPH SMAIL STEET, TURN LEFT INTO NANCEFIELD LOCATION PROCEED STRAIGHT TO THE NORTH, N1 ROAD R10 AND ENTER MESSINA TAXI RANK.

7.1.1.2. Messina (Origin), sibasa (Thohayandou) (Destination) - BRCLP1093(5100DI5209VL10046471)ROUTE EIGHT: FROM MESSINA TAXI RANK TO SIBASA TAXI RANK

FORWARD JOURNEY

FROM MESSINA TAXI RANK INTO N1 R10 TURN TO THE RIGHT AND PROCEED STRAIGHT TO THE SOUTH AND TURN TO THE LEFT WITH ROAD R509 STRAIGHT TO THE SOUTH AND TRUN TO THE LEFT AT TSHIPISE INTO ROAD R525 TO PUNDAMARIA STRAIGHT TO THE EAST AND TURN TO THE RIGHT TO NWANEDI ROAD TO FOLOVHEODE AND PROCEED STRAIGHT TO MUSWODI TSHISIMANI, MUSWODI DIPENI AND TURN RIGHT SHAKADZA AND STRAIGHT MATAVHELA, STRAIGHT TO MAFUKANI STRAIGHT TO TSHITHUTHUNI, TSHIDONGOLOLWE, THENGWE, TSHILAMBA, SHADANI, SIBASA TAXI RANK

N.B. FROM MESSINA TAXI RANK TO TSHILAMBA WE LOAD AND OFFLOAD AND FROM SHADANI, MAKONDE, MUKULA, TSHIDIMBINI, VONDWE, DZANGAYE, SIBAS WE OFFLOAD ONLY.

RETURN JOURNEY

FROM SIBASA TAXI RANK TO SHADANI, TSHILAMBA, THENGWE, TSHIDONGOLOLWE, TSHITHUTHUNI STRAIGHT TO MAFUKANI, STRAIGTH TO MATAVHELA, SHAKADZA THEN TURN LEFT TO MUSWODI DIPENI, MUSWODI TSHISIMANI, PROCEED STRAIGHT TO FOLOVHODE TO NWAMEDI THEN LEFT TO THE WEST STRAIGHT TO PUNDAMARIA TO R525 ROAD THEN TURN RIGHT TO TSHIPISE THEN STRAIGHT TO R508 TURN RIGHT TO NORTH AND PROCEED STRAIGHT TO THE LEFT THEN TURN TO N1-R10.

1) AOLPLPRE14141 2) SJ Raphudu 3708185163081 4	3) BOX 182, INDERMARK, CAPRICORN, 0717
 4) not available New OL 6) 	5) 1 x 14 (Seating) Gazette Number: APRIL2017 (26 Apr 2017)
7.1.) Proposed List of Routes 7.1.1.) Organised group	

- 7.1.1.1. Indermark/Dikgomong (Blouberg Rural) (Origin), Indermark/Dikgomong (Blouberg Rural) (Destination)
 - raph011(12087112087100248014)ORGANISED PARTIES ROUTES

495 INDERMARK BOCHUM, BLOUBERG MUNICIPALITY – RSA – 495 INDERMARK BOCHUM, BLOUIBERG MUNICIPALITY

Conveyance of organized group from 495 Indermark Bochum, Blouberg Municipality to places within the Republic of South Africa and return to the place where the party was picked up in the first instance. Subject to the condition that the conveyance of such a group of passengers shall only be conveyed provided the same party undertakes a forward and return journeys as a unit in the sole mutual purpose of attending one or more of the following:

- A wedding Α.
- Β. A funeral
- C. A religious gathering
- D. A sport meeting
- Ε. A school or educational trip
- F. Training
- G. Promotions

A picnic or any kind of organized trip and entertainment or recreation and etc. Η. Tariff: as per agreement

1) AOLPLPRE14143 2) Gladys Molobanyana Mohlala 3) P O BOX 1110. Sekhukhune. Sekhukhune. 1124 8 7606100452082 Sekhukhune Taxi Association 4) LLPLOLB15076 Transfer of OL 5) 1 x 15 (Seating) Gazette Number: APRIL2017 (26 Apr 2017)

6)

- 7.1.) Proposed List of Routes
- 7.1.1.) Minibus taxi-type service
- 7.1.1.1. Jane Furse (Makhuduthamaga Rural) (Origin), Lydenburg (Lydenburg) (Destination) -
 - BRCLP0800(52095E8200XJ10048748)ROUTE 1.

FROM JANE FURSE TAXI RANK DISTRICT SEKHUKHUNE TO LYDENBURG TOWN, MPUMALAGA PROVINCE , VIA MORETSELE, MOKGANE, MAPHOPHA, RANTHO, MASHA, MALEKANE, ROOIBRIDGE ROAD NO R555, STEELPOORT, BURGERSFORT TAXI RANK, PHEPHENG T JUNCTION, KAALFONTEIN, SHAGA, BOSCHFONTEIN, ROOIKRANS, LYDENBURG TAXI RANK RETURN JOURNEY VIA THE SAME ROUTE IN REVERSE.

SUBJECT TO THE CONDITION THAT PASSENGERS MAY BE LOADED AND OFF LOADED ALONG THE ENTIRE ROUTES.

7.1.1.2. Jane Furse (Makhuduthamaga Rural) (Origin), Mphanama (Makhuduthamaga Rural) (Destination) -BRCLP08001(52095E520ALT00048749)ROUTE 2

FROM JANE FURSE TAXI RANK DISTRICT SEKHUKHUNE TO MPHANAMA CROSS DISTRICT SEKHUKHUNE VIA MARULANENG, SEGOLO, RADINGWANA, AND MPHANAMA TAXI RANK, RETURN JOURNEY VIA THE SAME ROUTE IN REVERSE

SUBJECT TO THE CONDITION THAT PASSENGERS MAY BE LOADED AND OFF LOADED ALONG THE ENTIRE ROUTES

7.1.1.3. Jane Furse (Makhuduthamaga Rural) (Origin), Apel (Fetakgomo Rural) (Destination) -BRCLP8111(52095E5208YE10055011)ROUTE 3

FROM JANE FURSE TAXI RANK DISTRICT SEKHUKHUNE TO APEL TAXI RANK DISTRICT SEKHUKHUNE VIA THE FOLLOWING AREAS OR VILLAGES: TSHEHLWANENG, SCHOONOORD, MALEGALE, MOLAHLALETSE, NCHABELENG AND TO APEL TAXI RANK.

THE RETURN JOURNEY VIA THE SAME ROUTE IN REVERSE.

LOADING AND OFFLOADING ALONG THE ENTIRE ROUTE ON THE FORWARD AND RETURN JOURNEY.

1) AOLPLPRE14146 2) MBU	DZENI SARAH MASIDWALI	, .	THOHOYANDOU, VHEMBE, 0950
6 55112	290205088		TAXI ASSOCIATION
4) LLPLOLB6895 Amendm 6)		5) 1 x 14 (Seating) Gazette Number:	APRIL2017 (26 Apr 2017)

7.1.) Proposed List of Routes

7.1.1.) Minibus taxi-type service

7.1.1.1. Malamulele (NP343 Rural) (Origin), Thohoyandou (Thohayandou) (Destination) -BRCLP005(5208NQ5209HL00040096)ROUTE ONE

FORWARD JOURNEY

LOADING AT MALAMULELA TAXI RANK TO MVUSULUDZI TAXI RANK IN THOHOYANDOU, USING THE FOLLOWING ROUTES: BOLTMAN FARM 211, MALAMULELE HOSPITAL, TURN RIGHT INTO R81 ROAD AT JEROME, ROADHUIS, SHIGALO, PROCEED TO R52 ROAD THEN TURN LEFT TO BASANI, CHEAPSIDE FILLING STATION, MURAGA, MANGOUDI, DUMADZI, TSHISELE, HOLLYWOOD MOTORS, PROCEED TO R52 ROAD, J.J. MOTORS THEN TURN RIGHT WITH MPHEPU STREET, THEN TURN TO CALTEX AT SHANDUKE STREET TO MVUSULUDZI TAXI RANK AT THOHOYANDOU.

RETURN JOURNEY

LOADING AT MVUSULUDZI TAXI RANK AT THOHOYANDOU TO MALAMULELA TAXI RANK USING THE FOLLOWING ROUTES: LOADING: TURN TO CALTEX WITH SHANDUKE STREET, MPHEPU STREET, TURN LEFT AT J.J. MOTORS, R52 ROAD, PROCEED TO HOLLYWOOD MOTORS, TSHISELE, DUMADZI, MANGOUDI, MURAGA, CHEAPSIDE FILLING STATION, BASANI THEN TURN RIGHT TO JOIN R52, SHIGALO, ROADHUIS, JEROME, THEN TURN LEFT TO JOIN 81 ROAD TO MALAMULELE HOSPITAL, BOLTMAN FARM 211 THEN PROCEED TO MALAMULELA TAXI RANK.

7.1.1.2. Malamulele (NP343 Rural) (Origin), Thohoyandou (Thohayandou) (Destination) -BRCLP022930(5208NQ5209HL00179554)ROUTE ONE

FORWARD JOURNEY

LOADING AT MALAMULELE TAXI RANK TO MVUSULUDZI TAXI RANK IN THOHOYANDOU, USING THE FOLLOWING ROUTES, BOLTMAN FARM 211, MALAMULELE HOSPITAL, TURN RIGHT INTO R18 ROAD AT JEROME, ROADHUIS, SHIGALO, PROCEED TO R52 ROAD, THEN TURN LEFT INTO BASANI, CHEAPSIDE FILLING STATION, MURAGA, MANGONDI, DUMAZI, TSHISELE, HOLLYWOOD MOTORS, PROCEED TO R25 ROAD, J.J.MOTORS, THEN TURN TOCALTEX AT SHANDUKE STREET TO MVUSULUDZO TAXI RANK AT THOHOYANDOU.

ALTERNATIVE ROUTE

LOADING FROM MALAMULELE TAXI RANK TO MVUSULUDZO TAXI RANK IN THOHOYANDOU USING THE FOLLOWING ROUTE: MAVAMBE, MAKUMEKE, MUTOTI, DUMAZI, JOHN PUNDAMARIA ROAD, TURN LEFT AND PROCEED TO TSHISELE, HOLLYWOOD MOTORS, J.J.MOTORS AND TURN RIGHT JOIN MPHEPHU STREET, PROCEED AND TURN LEFT AND JOIN SHANDUKO STREET, TURN LEFT TO THOHOYANDUO MVUSULUDZO TAXI RANK.LOADING AND OFF-LOADING.

RETURN JOURNEY VIA THE SAME ROUTE IN REVERSE.

SUBJECT TO THE CONDITION THAT PASSENGERS MAY BE LOADED AND OFF-LOADED ALONG THE ENTIRE ROUTE ON THE FORWARD AND RETURN JOURNEY.

- 7.2.) Current List of Routes
- 7.2.1.) Minibus taxi-type service
- 7.2.1.1. Malamulele (NP343 Rural) (Origin), Thohoyandou (Thohayandou) (Destination) -BRCLP005(5208NQ5209HL00040096)ROUTE ONE

FORWARD JOURNEY

LOADING AT MALAMULELA TAXI RANK TO MVUSULUDZI TAXI RANK IN THOHOYANDOU, USING THE FOLLOWING ROUTES: BOLTMAN FARM 211, MALAMULELE HOSPITAL, TURN RIGHT INTO R81 ROAD AT JEROME, ROADHUIS, SHIGALO, PROCEED TO R52 ROAD THEN TURN LEFT TO BASANI, CHEAPSIDE FILLING STATION, MURAGA, MANGOUDI, DUMADZI, TSHISELE, HOLLYWOOD MOTORS, PROCEED TO R52 ROAD, J.J. MOTORS THEN TURN RIGHT WITH MPHEPU STREET, THEN TURN TO CALTEX AT SHANDUKE STREET TO MVUSULUDZI TAXI RANK AT THOHOYANDOU.

RETURN JOURNEY

LOADING AT MVUSULUDZI TAXI RANK AT THOHOYANDOU TO MALAMULELA TAXI RANK USING THE FOLLOWING ROUTES: LOADING: TURN TO CALTEX WITH SHANDUKE STREET, MPHEPU STREET, TURN LEFT AT J.J. MOTORS, R52 ROAD, PROCEED TO HOLLYWOOD MOTORS, TSHISELE, DUMADZI, MANGOUDI, MURAGA, CHEAPSIDE FILLING STATION, BASANI THEN TURN RIGHT TO JOIN R52, SHIGALO, ROADHUIS, JEROME, THEN TURN LEFT TO JOIN 81 ROAD TO MALAMULELE HOSPITAL, BOLTMAN FARM 211 THEN PROCEED TO MALAMULELA TAXI RANK.

3) P O BOX 986, BURGERSFORT, BURGERSFORT,

1050 Eastern Leolo Taxi Association

Gazette Number: APRIL2017 (26 Apr 2017)

5) 1 x 15 (Seating)

1) AOLPLPRE14147 2) MJ MAGABE 5709165388084

4) LLPLPRE72375 Amendment of Route

6)

- 7.1.) Proposed List of Routes
- 7.1.1.) Minibus taxi-type service
- 7.1.1.1. Burgersfort (Greater Tubatse Rural) (Origin), The Oaks (Drakensberg Rural) (Destination) -BRCLP000111(52093C5208V910177410)ROUTE 1

FROM BURGERSFORT TO THE OAKS

FORWARD JOURNEY

FROM BURGERSFORT TAXI RANK USING,MAEPA,OHRIGSTAD,LEBOENG,TSWENYANE,MAKUPUNG,MANOTSHA AND PROCEED TO THE OAKS TAXI RANK.

RETURN JOURNEY VIA THE SAME ROUTE IN REVERSE.

7.1.1.2. Burgersfort (Greater Tubatse Rural) (Origin), Graskop (Destination) - BRCLP110022(52093C81006F10177423)ROUTE 3

BURGERSFORT TO GRASKOP

FORWARD JOURNEY

FROM BURGERSFORT TAXI RANK USING, MAEPA, LETLAPIROANE, MATIBIDI AND PROCEED TO GRASKOP TAXI RANK.

ALTERNATIVE ROUTE

FROM BURGESFORT TAXI RANK, MAEPA, OHRIGSTAD, PILGRIMSREST AND PROCEED TO GRASKOP TAXI RANK.

RETURN JOURNEY VIA THE SAME ROUTE IN REVERSE.

SUBJICT TO THE CONDITION THAT NO LOADING BETWEEN BURGERSFORT AND GRASKOP ON THE FORWARD AND RETURN JOURNEY BUT PASSENGERS MAY BE OFF-LOADED ALONG THE ROUTE.

7.1.1.3. Burgersfort (Greater Tubatse Rural) (Origin), Phalaborwa (Ba-Phalaborwa Rural) (Destination) -BRCLP330022(52093C5209WQ10177443)ROUTE 4

BURGERSFORT TO PHALABORWA

FORWARD JOURNEY

FROM BURGERSFORT TAXI RANK USING, MAEPA, LETLAPIROANE, LEBOENG, STRYDOM TUNNEL, THE OAKS AND PROCEED TO PHALABORWA TAXI RANK.

RETURN JOURNEY VIA THE SAME ROUTE IN REVERSE.

SUBJECT TO THE CONDITION THAT NO PASSENGERS MAY BE LOADED BETWEEN BURGERSFORT AND PHALABORWA ON THE FORWARD AND RETURN JOURNEY BUT PASSENGERS MAY BE OFF-LOADED ALONG THE ROUTE.

7.1.1.4. Burgersfort (Greater Tubatse Rural) (Origin), Acornhoek (Bushbuckridge Rural) (Destination) -BRCLP54620(52093C8209C110177450)ROUTE 5

FROM BURGERSFORT TO ACORNHOEK

FORWARD JOURNEY

FROM BURGERSFORT TAXI RANK USING,MAEPA,LETLAPIROANE,LEBOENG,STRYDOM TUNNEL,KLASERIE AND PROCEED TO ACORNHOEK TAXI RANK.

RETURN JOURNEY VIA THE SAME ROUTE IN REVERSE

- No. 40855 829
- 7.1.1.5. Burgersfort (Greater Tubatse Rural) (Origin), Penge (Greater Tubatse Rural) (Destination) -BRCLP19560(52093C52090100203128)ROUTE 2

FROM BURGERSFORT TO PENGE

FORWARD JOURNEY

FROM BURGERSFORT TAXI RANK TO PENGE USING, BOTHASOEK, PRAKTESIER AND PROCEED TO PENGE TAXI RANK.

ALTERNATIVE ROUTE FROM BURGERSFORT TO PENGE(MANKELE) USING DRESDEN,MANOK,ALVERTON,MAHLASHI,MAFARAFARA,PRAKTISEER,GA-MOTODI,TAUNG,MABOCHA,MAKOFA NE,SEKOPUNG,MAAKUBU,SEGORONG,GA-MOTSHANA,GA-MALEPE,PENGE,GA-MOKGOTHO,MAMOGOLO,MANK ELE.

RETURN JOURNEY VIA THE SAME ROUTE IN REVERSE.

SUBJECT TO THE CONDITION THAT PASSENGERS BE LOADED AND OFF-LOADED ALONG THE ROUTE AND NOT PROCEED TO KGOPANENG.

7.1.1.6. Burgersfort (Greater Tubatse Rural) (Origin), Tzaneen Rank (Tzaneen) (Destination) -EAST01(52093C520BJE10233297)ROUTE6

FORWARD JOURNEY

FROM BURGERSFORT TAXI RANK USING MAEPA,OHRISTAD, LETLAPIRWANE,LEBOENG,TSWENYANE,THE AOKS,AFCOLACO ,LENYENYE,NKOWANKOWA,PROCEED TO TZANEEN TAXI RANK.

RETURN JOURNEY VIA THE SAME ROUTE IN REVERSE.

SUBJECT TO THE CONDITION THAT NO PASSENGERS BE LOADED/OFF-LOADED ALONG THE WAY ON THE FORWARD AND RETURN JOURNEY.

7.2.) Current List of Routes

- 7.2.1.) Minibus taxi-type service
- 7.2.1.1. Burgersfort (Greater Tubatse Rural) (Origin), The Oaks (Drakensberg Rural) (Destination) -BRCLP000111(52093C5208V910177410)ROUTE 1

FROM BURGERSFORT TO THE OAKS

FORWARD JOURNEY

FROM BURGERSFORT TAXI RANK USING,MAEPA,OHRIGSTAD,LEBOENG,TSWENYANE,MAKUPUNG,MANOTSHA AND PROCEED TO THE OAKS TAXI RANK.

RETURN JOURNEY VIA THE SAME ROUTE IN REVERSE.

7.2.1.2. Burgersfort (Greater Tubatse Rural) (Origin), Graskop (Destination) - BRCLP110022(52093C81006F10177423)ROUTE 3

BURGERSFORT TO GRASKOP

FORWARD JOURNEY

FROM BURGERSFORT TAXI RANK USING, MAEPA, LETLAPIROANE, MATIBIDI AND PROCEED TO GRASKOP TAXI RANK.

ALTERNATIVE ROUTE

FROM BURGESFORT TAXI RANK, MAEPA, OHRIGSTAD, PILGRIMSREST AND PROCEED TO GRASKOP TAXI RANK.

RETURN JOURNEY VIA THE SAME ROUTE IN REVERSE.

SUBJICT TO THE CONDITION THAT NO LOADING BETWEEN BURGERSFORT AND GRASKOP ON THE FORWARD AND RETURN JOURNEY BUT PASSENGERS MAY BE OFF-LOADED ALONG THE ROUTE.

7.2.1.3. Burgersfort (Greater Tubatse Rural) (Origin), Penge (Greater Tubatse Rural) (Destination) -BRCLP19560(52093C52090100203128)ROUTE 2

FROM BURGERSFORT TO PENGE

A) AOL DUDDEA 44 47 A) ED ANOLO ANU MADULANO A

FORWARD JOURNEY

FROM BURGERSFORT TAXI RANK TO PENGE USING, BOTHASOEK, PRAKTESIER AND PROCEED TO PENGE TAXI RANK.

ALTERNATIVE ROUTE FROM BURGERSFORT TO PENGE(MANKELE) USING DRESDEN,MANOK,ALVERTON,MAHLASHI,MAFARAFARA,PRAKTISEER,GA-MOTODI,TAUNG,MABOCHA,MAKOFA NE,SEKOPUNG,MAAKUBU,SEGORONG,GA-MOTSHANA,GA-MALEPE,PENGE,GA-MOKGOTHO,MAMOGOLO,MANK ELE.

RETURN JOURNEY VIA THE SAME ROUTE IN REVERSE.

SUBJECT TO THE CONDITION THAT PASSENGERS BE LOADED AND OFF-LOADED ALONG THE ROUTE AND NOT PROCEED TO KGOPANENG.

AND A DAY MARA BUDAEDAEADT BUDAUDAEADT

 AOLPLPRE14² 8 4) LMPPB114122 6) 	147 2) FRANSISCAH MAPHANGA 6506280540089 2 Amendment of Route	 3) P O BOX 2888, BURGERSFORT, 1150 Eastern Leolo Taxi Associati 5) 1 x 14 (Seating) Gazette Number: APRIL2017 (26 / 	ion
7.1.) Proposed Lis 7.1.1.) Minibus ta			
0	7.1.1.1. Burgersfort (Greater Tubatse Rural) (Origin), Burgersfort (Greater Tubatse Rural) (Destination) - MPBRC00015(82093C82093C00041852)From Burgersfort to Gamotshana.) -
•	ort (Greater Tubatse Rural) (Origin), Burgerst 00017(82093C82093C00041853)From Burge) -

- 7.1.1.3. Burgersfort (Greater Tubatse Rural) (Origin), The Oaks (Drakensberg Rural) (Destination) -MPBRC00018(82093C5208V910041854)From Burgesfort to The Oaks via Spekboomrivier, Dresden, Ohrigstad, Califonia(Leboeng), Strydomtunnel.
- 7.1.1.4. Burgersfort (Greater Tubatse Rural) (Origin), The Oaks (Drakensberg Rural) (Destination) -MPBRC00019(82093C5208V910041855)From Burgesfort to The Oaks via Spekboomrivier, Dresden, Ohrigstad, Califonia(Leboeng), Strydomtunnel.
- 7.1.1.5. Burgersfort (Greater Tubatse Rural) (Origin), The Oaks (Drakensberg Rural) (Destination) -MPBRC00020(82093C5208V910041856)From Burgesfort to The Oaks via Spekboomrivier, Dresden, Ohrigstad, Califonia(Leboeng), Strydomtunnel.
- 7.1.1.6. Burgersfort (Greater Tubatse Rural) (Origin), Burgersfort (Greater Tubatse Rural) (Destination) -MPBRC00021(82093C82093C00041857)From Burgersfort to Praktiseer via Bothashoek, Ditabaneng, Ga-Motode village.
- 7.1.1.7. Burgersfort (Greater Tubatse Rural) (Origin), Burgersfort (Greater Tubatse Rural) (Destination) MPBRC00023(82093C82093C00041858)From Burgersfort to Kataung.
- 7.1.1.8. Burgersfort (Greater Tubatse Rural) (Origin), Penge (Greater Tubatse Rural) (Destination) -MPBRC00024(82093C82090100041859)From Burgersfort to Segorong,manoge,gamakofane, gamotodi, gamolepe, penge, maepa and back.
- 7.1.1.9. Burgersfort (Greater Tubatse Rural) (Origin), The Oaks (Drakensberg Rural) (Destination) -BRCLP000111(52093C5208V910177410)ROUTE 1

FROM BURGERSFORT TO THE OAKS

FORWARD JOURNEY

FROM BURGERSFORT TAXI RANK USING,MAEPA,OHRIGSTAD,LEBOENG,TSWENYANE,MAKUPUNG,MANOTSHA AND PROCEED TO THE OAKS TAXI RANK.

RETURN JOURNEY VIA THE SAME ROUTE IN REVERSE.

7.1.1.1 Burgersfort (Greater Tubatse Rural) (Origin), Graskop (Destination) - BRCLP110022(52093C81006F10177423)ROUTE 3

BURGERSFORT TO GRASKOP

FORWARD JOURNEY

FROM BURGERSFORT TAXI RANK USING, MAEPA, LETLAPIROANE, MATIBIDI AND PROCEED TO GRASKOP TAXI RANK.

ALTERNATIVE ROUTE

FROM BURGESFORT TAXI RANK, MAEPA, OHRIGSTAD, PILGRIMSREST AND PROCEED TO GRASKOP TAXI RANK.

RETURN JOURNEY VIA THE SAME ROUTE IN REVERSE.

SUBJICT TO THE CONDITION THAT NO LOADING BETWEEN BURGERSFORT AND GRASKOP ON THE FORWARD AND RETURN JOURNEY BUT PASSENGERS MAY BE OFF-LOADED ALONG THE ROUTE.

7.1.1.1 Burgersfort (Greater Tubatse Rural) (Origin), Phalaborwa (Ba-Phalaborwa Rural) (Destination) -BRCLP330022(52093C5209WQ10177443)ROUTE 4

BURGERSFORT TO PHALABORWA

FORWARD JOURNEY

FROM BURGERSFORT TAXI RANK USING, MAEPA, LETLAPIROANE, LEBOENG, STRYDOM TUNNEL, THE OAKS AND PROCEED TO PHALABORWA TAXI RANK.

RETURN JOURNEY VIA THE SAME ROUTE IN REVERSE.

SUBJECT TO THE CONDITION THAT NO PASSENGERS MAY BE LOADED BETWEEN BURGERSFORT AND PHALABORWA ON THE FORWARD AND RETURN JOURNEY BUT PASSENGERS MAY BE OFF-LOADED ALONG THE ROUTE.

7.1.1.1 Burgersfort (Greater Tubatse Rural) (Origin), Acornhoek (Bushbuckridge Rural) (Destination) -BRCLP54620(52093C8209C110177450)ROUTE 5

FROM BURGERSFORT TO ACORNHOEK

FORWARD JOURNEY

FROM BURGERSFORT TAXI RANK USING, MAEPA, LETLAPIROANE, LEBOENG, STRYDOM TUNNEL, KLASERIE AND PROCEED TO ACORNHOEK TAXI RANK.

RETURN JOURNEY VIA THE SAME ROUTE IN REVERSE

7.1.1.1 Burgersfort (Greater Tubatse Rural) (Origin), Penge (Greater Tubatse Rural) (Destination) -BRCLP19560(52093C52090100203128)ROUTE 2

FROM BURGERSFORT TO PENGE

FORWARD JOURNEY

FROM BURGERSFORT TAXI RANK TO PENGE USING, BOTHASOEK, PRAKTESIER AND PROCEED TO PENGE TAXI RANK.

ALTERNATIVE ROUTE FROM BURGERSFORT TO PENGE(MANKELE) USING DRESDEN,MANOK,ALVERTON,MAHLASHI,MAFARAFARA,PRAKTISEER,GA-MOTODI,TAUNG,MABOCHA,MAKOFA NE,SEKOPUNG,MAAKUBU,SEGORONG,GA-MOTSHANA,GA-MALEPE,PENGE,GA-MOKGOTHO,MAMOGOLO,MANK ELE.

RETURN JOURNEY VIA THE SAME ROUTE IN REVERSE.

SUBJECT TO THE CONDITION THAT PASSENGERS BE LOADED AND OFF-LOADED ALONG THE ROUTE AND NOT PROCEED TO KGOPANENG.

7.1.1.1 Burgersfort (Greater Tubatse Rural) (Origin), Tzaneen Rank (Tzaneen) (Destination) -

EAST01(52093C520BJE10233297)ROUTE6

FORWARD JOURNEY

FROM BURGERSFORT TAXI RANK USING MAEPA, OHRISTAD, LETLAPIRWANE, LEBOENG, TSWENYANE, THE AOKS, AFCOLACO , LENYENYE, NKOWANKOWA, PROCEED TO TZANEEN TAXI RANK.

RETURN JOURNEY VIA THE SAME ROUTE IN REVERSE.

SUBJECT TO THE CONDITION THAT NO PASSENGERS BE LOADED/OFF-LOADED ALONG THE WAY ON THE FORWARD AND RETURN JOURNEY.

- 7.2.) Current List of Routes
- 7.2.1.) Minibus taxi-type service
- 7.2.1.1. Burgersfort (Greater Tubatse Rural) (Origin), Burgersfort (Greater Tubatse Rural) (Destination) MPBRC00015(82093C82093C00041852)From Burgersfort to Gamotshana.
- 7.2.1.2. Burgersfort (Greater Tubatse Rural) (Origin), Burgersfort (Greater Tubatse Rural) (Destination) MPBRC00017(82093C82093C00041853)From Burgersfort to Gamotshana.
- 7.2.1.3. Burgersfort (Greater Tubatse Rural) (Origin), The Oaks (Drakensberg Rural) (Destination) -MPBRC00018(82093C5208V910041854)From Burgesfort to The Oaks via Spekboomrivier, Dresden, Ohrigstad, Califonia(Leboeng), Strydomtunnel.
- 7.2.1.4. Burgersfort (Greater Tubatse Rural) (Origin), The Oaks (Drakensberg Rural) (Destination) -MPBRC00019(82093C5208V910041855)From Burgesfort to The Oaks via Spekboomrivier, Dresden, Ohrigstad, Califonia(Leboeng), Strydomtunnel.
- 7.2.1.5. Burgersfort (Greater Tubatse Rural) (Origin), The Oaks (Drakensberg Rural) (Destination) -MPBRC00020(82093C5208V910041856)From Burgesfort to The Oaks via Spekboomrivier, Dresden, Ohrigstad, Califonia(Leboeng), Strydomtunnel.
- 7.2.1.6. Burgersfort (Greater Tubatse Rural) (Origin), Burgersfort (Greater Tubatse Rural) (Destination) -MPBRC00021(82093C82093C00041857)From Burgersfort to Praktiseer via Bothashoek, Ditabaneng, Ga-Motode village.
- 7.2.1.7. Burgersfort (Greater Tubatse Rural) (Origin), Burgersfort (Greater Tubatse Rural) (Destination) MPBRC00023(82093C82093C00041858)From Burgersfort to Kataung.
- 7.2.1.8. Burgersfort (Greater Tubatse Rural) (Origin), Penge (Greater Tubatse Rural) (Destination) -MPBRC00024(82093C82090100041859)From Burgersfort to Segorong,manoge,gamakofane, gamotodi, gamolepe, penge, maepa and back.

1) AOLPLPRE14148 2) KALUSHI SAMUEL KOMANA	3) P O BOX 536, BURGERSFORT, SEKHUKHUNE, 1150
1 5103225458089	Eastern Leolo Taxi Association
4) LMPPB110258 Amendment of Route	5) 1 x 15 (Seating)
6)	Gazette Number: APRIL2017 (26 Apr 2017)

7.1.) Proposed List of Routes

- 7.1.1.) Minibus taxi-type service
- 7.1.1.1. Burgersfort (Greater Tubatse Rural) (Origin), The Oaks (Drakensberg Rural) (Destination) -BRCLP000111(52093C5208V910177410)ROUTE 1

FROM BURGERSFORT TO THE OAKS

FORWARD JOURNEY

FROM BURGERSFORT TAXI RANK USING,MAEPA,OHRIGSTAD,LEBOENG,TSWENYANE,MAKUPUNG,MANOTSHA AND PROCEED TO THE OAKS TAXI RANK.

RETURN JOURNEY VIA THE SAME ROUTE IN REVERSE.

7.1.1.2. Burgersfort (Greater Tubatse Rural) (Origin), Graskop (Destination) - BRCLP110022(52093C81006F10177423)ROUTE 3

BURGERSFORT TO GRASKOP

FORWARD JOURNEY

FROM BURGERSFORT TAXI RANK USING, MAEPA, LETLAPIROANE, MATIBIDI AND PROCEED TO GRASKOP TAXI RANK.

ALTERNATIVE ROUTE

FROM BURGESFORT TAXI RANK, MAEPA, OHRIGSTAD, PILGRIMSREST AND PROCEED TO GRASKOP TAXI RANK.

RETURN JOURNEY VIA THE SAME ROUTE IN REVERSE.

SUBJICT TO THE CONDITION THAT NO LOADING BETWEEN BURGERSFORT AND GRASKOP ON THE FORWARD AND RETURN JOURNEY BUT PASSENGERS MAY BE OFF-LOADED ALONG THE ROUTE.

7.1.1.3. Burgersfort (Greater Tubatse Rural) (Origin), Phalaborwa (Ba-Phalaborwa Rural) (Destination) -BRCLP330022(52093C5209WQ10177443)ROUTE 4

BURGERSFORT TO PHALABORWA

FORWARD JOURNEY

FROM BURGERSFORT TAXI RANK USING,MAEPA,LETLAPIROANE,LEBOENG,STRYDOM TUNNEL,THE OAKS AND PROCEED TO PHALABORWA TAXI RANK.

RETURN JOURNEY VIA THE SAME ROUTE IN REVERSE.

SUBJECT TO THE CONDITION THAT NO PASSENGERS MAY BE LOADED BETWEEN BURGERSFORT AND PHALABORWA ON THE FORWARD AND RETURN JOURNEY BUT PASSENGERS MAY BE OFF-LOADED ALONG THE ROUTE.

7.1.1.4. Burgersfort (Greater Tubatse Rural) (Origin), Acornhoek (Bushbuckridge Rural) (Destination) -BRCLP54620(52093C8209C110177450)ROUTE 5

FROM BURGERSFORT TO ACORNHOEK

FORWARD JOURNEY

FROM BURGERSFORT TAXI RANK USING,MAEPA,LETLAPIROANE,LEBOENG,STRYDOM TUNNEL,KLASERIE AND PROCEED TO ACORNHOEK TAXI RANK.

RETURN JOURNEY VIA THE SAME ROUTE IN REVERSE

7.1.1.5. Burgersfort (Greater Tubatse Rural) (Origin), Penge (Greater Tubatse Rural) (Destination) -BRCLP19560(52093C52090100203128)ROUTE 2

FROM BURGERSFORT TO PENGE

FORWARD JOURNEY

FROM BURGERSFORT TAXI RANK TO PENGE USING, BOTHASOEK, PRAKTESIER AND PROCEED TO PENGE TAXI RANK.

ALTERNATIVE ROUTE FROM BURGERSFORT TO PENGE(MANKELE) USING DRESDEN,MANOK,ALVERTON,MAHLASHI,MAFARAFARA,PRAKTISEER,GA-MOTODI,TAUNG,MABOCHA,MAKOFA NE,SEKOPUNG,MAAKUBU,SEGORONG,GA-MOTSHANA,GA-MALEPE,PENGE,GA-MOKGOTHO,MAMOGOLO,MANK ELE.

RETURN JOURNEY VIA THE SAME ROUTE IN REVERSE.

SUBJECT TO THE CONDITION THAT PASSENGERS BE LOADED AND OFF-LOADED ALONG THE ROUTE AND NOT PROCEED TO KGOPANENG.

7.1.1.6. Burgersfort (Greater Tubatse Rural) (Origin), Tzaneen Rank (Tzaneen) (Destination) -EAST01(52093C520BJE10233297)ROUTE6

FORWARD JOURNEY

FROM BURGERSFORT TAXI RANK USING MAEPA, OHRISTAD, LETLAPIRWANE, LEBOENG, TSWENYANE, THE AOKS, AFCOLACO , LENYENYE, NKOWANKOWA, PROCEED TO TZANEEN TAXI RANK.

RETURN JOURNEY VIA THE SAME ROUTE IN REVERSE.

SUBJECT TO THE CONDITION THAT NO PASSENGERS BE LOADED/OFF-LOADED ALONG THE WAY ON THE FORWARD AND RETURN JOURNEY.

- 7.2.) Current List of Routes
- 7.2.1.) Minibus taxi-type service
- 7.2.1.1. Burgersfort (Greater Tubatse Rural) (Origin), Graskop (Destination) BRCLP110022(52093C81006F10177423)ROUTE 3

BURGERSFORT TO GRASKOP

FORWARD JOURNEY

FROM BURGERSFORT TAXI RANK USING, MAEPA, LETLAPIROANE, MATIBIDI AND PROCEED TO GRASKOP TAXI RANK.

ALTERNATIVE ROUTE

FROM BURGESFORT TAXI RANK, MAEPA, OHRIGSTAD, PILGRIMSREST AND PROCEED TO GRASKOP TAXI RANK.

RETURN JOURNEY VIA THE SAME ROUTE IN REVERSE.

SUBJICT TO THE CONDITION THAT NO LOADING BETWEEN BURGERSFORT AND GRASKOP ON THE FORWARD AND RETURN JOURNEY BUT PASSENGERS MAY BE OFF-LOADED ALONG THE ROUTE.

7.2.1.2. Burgersfort (Greater Tubatse Rural) (Origin), Phalaborwa (Ba-Phalaborwa Rural) (Destination) -BRCLP330022(52093C5209WQ10177443)ROUTE 4

BURGERSFORT TO PHALABORWA

FORWARD JOURNEY

FROM BURGERSFORT TAXI RANK USING, MAEPA, LETLAPIROANE, LEBOENG, STRYDOM TUNNEL, THE OAKS AND PROCEED TO PHALABORWA TAXI RANK.

RETURN JOURNEY VIA THE SAME ROUTE IN REVERSE.

SUBJECT TO THE CONDITION THAT NO PASSENGERS MAY BE LOADED BETWEEN BURGERSFORT AND PHALABORWA ON THE FORWARD AND RETURN JOURNEY BUT PASSENGERS MAY BE OFF-LOADED ALONG THE ROUTE.

7.2.1.3. Burgersfort (Greater Tubatse Rural) (Origin), Acornhoek (Bushbuckridge Rural) (Destination) -BRCLP54620(52093C8209C110177450)ROUTE 5

FROM BURGERSFORT TO ACORNHOEK

FORWARD JOURNEY

FROM BURGERSFORT TAXI RANK USING,MAEPA,LETLAPIROANE,LEBOENG,STRYDOM TUNNEL,KLASERIE AND PROCEED TO ACORNHOEK TAXI RANK.

RETURN JOURNEY VIA THE SAME ROUTE IN REVERSE

1) AOLPLPRE14151 4	2) Frans Mapula Motjopi 7603035511082	 Box 130, Northam, Waterberg, 0360 NORTHAM TAX ASSOCIATION 	<
4) LLPLOLB17802	Additional Authority	5) 1 x 16 (Seating)	
6)		Gazette Number: APRIL2017 (26 Apr 2017)	

- 7.1.) Proposed List of Routes
- 7.1.1.) Minibus taxi-type service
- 7.1.1.1. Northam (Thabazimbi Rural) (Origin), Rustenburg (Rustenburg) (Destination) -Brclp11111(5201J86204YI10048935)FORWARD JOURNEY

ROUTE 1

FROM NORTHAM TAXI RANK, DISTRICT WATERBERG TO RUSTENBURG (NORTH WEST PROVINCE) VIA: JOIN R510 ROAD TO RUSTENBURG TAXI RANK.

RETURN JOURNEY: VIA THE SAME ROUTE IN REVERSE

7.1.1.2. Northam (Thabazimbi Rural) (Origin), Dikweipi (Mankwe-Madikwe Rural) (Destination) -Brclp11101(5201J862012P10048992)ROUTE 2

FORWARD JOURNEY

FROM NORTHAM TAXI RANK, DISTRICT WATERBERG TO DIKWEIPI VIA: R510 ROAD, CROSS RAILWAY LINE, SANDFONTEIN, WELGEVAL, LEROME TO DIKWEIPI .

RETURN JOURNEY : VIA THE SAME ROUTE IN REVERSE

7.1.1.3. Northam (Thabazimbi Rural) (Origin), Sefikile (Mankwe-Madikwe Rural) (Destination) -Brclp11102(5201J86201J610048993)ROUTE 3

FORWARD JOURNEY

FROM NORTHAM TAXI RANK, DISTRICT WATERBERG TO SEFIKLE TAXI RANK VIA: JOIN R510 ROAD, TURN RIGHT AND ENTER SEFIKILE TAXI RANK

RETURN JOURNEY: VIA THE SAME ROUTE IN REVERSE

7.1.1.4. Northam (Thabazimbi Rural) (Origin), Ramokokastad (Mankwe-Madikwe Rural) (Destination) -Brclp11103(5201J86201JD10048994) ROUTE 4

FORWARD JOURNEY

FROM NORTHAM TAXI RANK, DISTRICT WATERBERG TO RAMOKOKA STAD VIA: JOIN ROAD TO BRITZ, RAMOKOKA/ PHADI, TURN RIGHT, PROCEED TO MOGORONG VILLAGE, JOIN PHADI ROAD, TURN RIGHT TO ROMOKOKA STAD. RETURN JOURNEY: VIA THE SAME ROUTE IN REVERSE

7.1.1.5. Northam (Thabazimbi Rural) (Origin), Timela (Thabazimbi) (Destination) - Brclp11104(5201J8520AM900048998)ROUTE 5

FORWARD JOURNEY

FROM NORTHAM TAXI RANK, DISTRICT WATERBERG TO TIMELA MINE TAXI RANK VIA: R510 ROAD NORTH TO TIMELA MINE TAXI RANK.

RETURN JOURNEY: VIA THE SAME ROUTE IN REVERSE

7.1.1.6. Northam (Thabazimbi Rural) (Origin), Northarm Platinum Mine (Thabazimbi) (Destination) -Brclp11105(5201J8520AMJ00048999)ROUTE 6

FORWARD JOURNEY

FROM NORTHAM TAXI RANK, DISTRICT WATERBERG TO NORTHAM PLATINUM MINE VIA: JOIN R510 ROAD, PROCEED AND TURN RIGHT AND LEFT TO THE HOSTEL AND TO THE TAXI RANK.

RETURN JOURNEY: VIA THE SAME ROUTE IN REVERSE

7.1.1.7. Northam (Thabazimbi Rural) (Origin), Schilpadnest (Thabazimbi) (Destination) -Brclp11106(5201J8520AMA00049000)ROUTE 7

FORWARD JOURNEY

FROM NORTHAM TAXI RANK, DISTRICT WATERBERG TO SCHILPADNEST VIA: JOIN R510 ROAD TO NORTH PASS CHROMITE, TURN RIGHT AND PROCEED TO SCHILPADNEST.

RETURN JOURNEY: VIA THE SAME ROUTE IN REVERSE

7.1.1.8. Northam (Thabazimbi Rural) (Origin), Dichaba (Thabazimbi) (Destination) -Brclp11107(5201J8520AMB00049001)ROUTE 8

FORWARD JOURNEY

FROM NORTHAM TAXI RANK, DISTRICT WATERBERG TO DICHABA VIA: JOIN R510 ROAD, SMATCHBLOCK PLATINUM MINE, TURNLEFT AND LEFT AGAIN UNTIL MLANTJE HOSTEL, RETHABILE VILLAGE AND TO DICHABA.

RETURN JOURNEY: VIA THE SAME ROUTE IN REVERSE

7.1.1.9. Northam (Thabazimbi Rural) (Origin), PARK CITY MAIN TAXI RANK (Johannesburg) (Destination) -BRCLP767620(5201J81000Z710200028)ROUTE 9

FORWARD JOURNEY

FROM NORTHARM/PRETORIA/JOHANNESBURG

FROM NORTHAM TAXI RANK TURN RIGHT ALONG BOTHA STREET AND TURN RIGHT TO BRITS/NORTHAM ROAD, PROCEED TO CROCODILE RIVER, JOIN R511 PROCEED TO BRITS TAXI RANK OFF-LOADING/LOADING,PROCEED WITH R511 JOIN R514 TO HERCULES,PROCEED TO BOSMAN TAXI RANK OFF-LOADING AND LOADING,TURN TO CHURCH STREET PASS ATTREDGEVILLE AND PROCEED UNTIL R511 PROCEED ON R511 TO DIEPSLOOT TURN LEFT AND PROCEED TO MIDRAND ROAD PROCEED ON AND TURN RIGHT TO N1,TURN LEFT TO M31 JOE SLOVO ROAD, TURN RIGHT INTO LOUIS BOTHA AVENUE, TURN LEFT INTO CLAIM STREET, TURN RIGHT INTO NOORD STREET, OFF-LOADING AND LOADING.

RETURN JOURNEY VIA THE SAME ROUTE IN REVERSE.

SUJECT TO THE CONDITION THAT PASSENGERS BE OFF-LOADED AND LOADED AT BOSMAN ONLY ON THE RETURN JOURNEY.

ALTERNATIVE ROUTE TURN LEFT FROM N1 TO R511 HARTEBEESPOORTDAM PROCEED TO SCHOEMANVILLE PROCEED WITH R511 TO NORTHAM.

7.1.1.1 Northam (Thabazimbi Rural) (Origin), Northam Platinum Mine/Amandebuilt Mines (Destination) -BRCLP17016(5201J85100S200208031)ROUTE 6

FORWARD JOURNEY

FROM NORTHAM TAXI RANK, DISTRICT WATERBERG TO NORTHAM PLATINUM MINE AND AMANDEBUILT MINE, JOIN R510 ROAD, PROCEED AND TURN RIGHT AND LEFT TO THE HOSTEL AND TO THE TAXI RANK.

RETURN JOURNEY: VIA THE SAME ROUTE IN REVERSE

7.1.1.1 Northam (Thabazimbi Rural) (Origin), Zeerust (Destination) - NORTHAM12(5201J86100N510225146)ROUTE 11

FORWARD JOURNEY

LOADING FROM NORTHAM TAXI RANK TURN RIGHT INTO BOTHA STREET TURN LEFT INTO D1235 ROAD, PROCEED TO R510 ROAD TO RUSTENBURG THROUGH SANDFONTEIN VILLAGE, TURN RIGHT AT MOGWASE INDUSTRIES AND PASS THROUGH MOGWASE TOWNSHIP, JOIN R556, TURN RIGHT AT BOSHOEK TOWN, PROCEED THROUGH TLOKWENG AND PELLA VILLAGES TURN RIGHT, PROCEED AND TURN LEFT AND AGAIN TURN RIGHT PROCEED TO SWATRUGGENS, PROCEED TO WEVEDACHT TAXI RANK IN ZEERUST.OFF-(LOADING AND LOADING).

RETURN JOURNEY VIA THE SAME ROUTE IN REVERSE.

SUBJECT TO THE CONDITION THAT NO PASSENGERS WILL BE LOADED AND OFF-LOADED ALONG THE WAY 126

7.1.1.1 Northam (Thabazimbi Rural) (Origin), Umtata (Destination) - NORTHAM13(5201J83100LI10225149)ROUTE 12

FORWARD JOURNEY

LOADING FROM NORTHAM VIA RUSTENBURG, DERBY, VENTERSDORP, KLERKSDORP, ORKNEY, BOTHAVILLE, WELKOM, THEUNISSEN, BRANDFORT, BLOEMFONTEIN, READERSBURG, SMITHFIELD, WEPENAAR, ROUCVILLE, ZASTRON, ALUWAL NORTH, STRKSPRUIT, LADYCREY, BARKLEY EAST ELLIOT, NGCOBO, DUTYWA, UMTATA TO MAQANDULI TAXI RANK.

ALTERNATIVE

FROM NORTHAM VIA BRITS, HARTEBEESPOORT, DIEPSLOOT, TURN LEFT TO MIDRAND, JOIN N1 ANDJOIN N3 TOWARSD HEIDELBURG, DE HOEK, WILLIARS, WARDEN, HARRISMITH, PIETERMARITZBURG, RICHMOND, XHOPO, MZIMKHULU, KOKSTAD FLAGSTAD TO LUSIKISIKI UNCEDO TAXI RANK, OFF-LOADING, PROCEED TOMOUNT AYLIFT, MOUNT FRERE, QHUMBU UMTATA TOWARDS N2 VIEDGESVILLE TURN LEFT AND PROCEED TO MQANDULI TAXI RANK. (OFF-LOADING AND LOADING)

RETURN JOURNEY VIA THE SAME ROUTE IN REVERSE.

7.1.1.1 Northam (Thabazimbi Rural) (Origin), Ga-Kgapane Taxi Rank (Destination) -NORTHAM14(5201J85100XX10226028)ROUTE 13

FORWARD JOURNEY

FROM NORTHAM TAXI RANK AT 21 BOTHA STREET TURN RIGHT AND PROCEED TO D1235 THEN TURN RIGHT AND PROCEED UNTIL 5511 THEN AT R511, TURN LEFT PROCEED TO BELABELA, MODIMOLLE PROCEED WITH NI TOLL ROAD AND ALTERNATIVE R101 TO POLOKWANE TO 36, DIKGALE, SEKGOPO, MOOKETSI AND TURN LEFT AT MODJADJI CROSS, MOOIPLAAS AND TURN AT MALATJIE GARAGE TO GA-KGAPANE TAXI RANK. (OFF-LOADING AND LOADING)

RETURN JOURNEY VIA THE SAME ROUTE IN REVERSE.

7.2.) Current List of Routes

- 7.2.1.) Minibus taxi-type service
- 7.2.1.1. Northam (Thabazimbi Rural) (Origin), Rustenburg (Rustenburg) (Destination) -Brclp11111(5201J86204YI10048935)FORWARD JOURNEY

ROUTE 1

FROM NORTHAM TAXI RANK, DISTRICT WATERBERG TO RUSTENBURG (NORTH WEST PROVINCE) VIA: JOIN R510 ROAD TO RUSTENBURG TAXI RANK.

RETURN JOURNEY: VIA THE SAME ROUTE IN REVERSE

7.2.1.2. Northam (Thabazimbi Rural) (Origin), Dikweipi (Mankwe-Madikwe Rural) (Destination) -Brclp11101(5201J862012P10048992)ROUTE 2

FORWARD JOURNEY

FROM NORTHAM TAXI RANK, DISTRICT WATERBERG TO DIKWEIPI VIA: R510 ROAD, CROSS RAILWAY LINE, SANDFONTEIN, WELGEVAL, LEROME TO DIKWEIPI .

RETURN JOURNEY : VIA THE SAME ROUTE IN REVERSE

7.2.1.3. Northam (Thabazimbi Rural) (Origin), Sefikile (Mankwe-Madikwe Rural) (Destination) -Brclp11102(5201J86201J610048993)ROUTE 3

FORWARD JOURNEY

FROM NORTHAM TAXI RANK, DISTRICT WATERBERG TO SEFIKLE TAXI RANK VIA: JOIN R510 ROAD, TURN

RIGHT AND ENTER SEFIKILE TAXI RANK

RETURN JOURNEY: VIA THE SAME ROUTE IN REVERSE

7.2.1.4. Northam (Thabazimbi Rural) (Origin), Ramokokastad (Mankwe-Madikwe Rural) (Destination) -Brclp11103(5201J86201JD10048994) ROUTE 4

FORWARD JOURNEY

FROM NORTHAM TAXI RANK, DISTRICT WATERBERG TO RAMOKOKA STAD VIA: JOIN ROAD TO BRITZ, RAMOKOKA/ PHADI, TURN RIGHT, PROCEED TO MOGORONG VILLAGE, JOIN PHADI ROAD, TURN RIGHT TO ROMOKOKA STAD RETURN JOURNEY: VIA THE SAME ROUTE IN REVERSE

7.2.1.5. Northam (Thabazimbi Rural) (Origin), Timela (Thabazimbi) (Destination) - Brclp11104(5201J8520AM900048998)ROUTE 5

FORWARD JOURNEY

FROM NORTHAM TAXI RANK, DISTRICT WATERBERG TO TIMELA MINE TAXI RANK VIA: R510 ROAD NORTH TO TIMELA MINE TAXI RANK.

RETURN JOURNEY: VIA THE SAME ROUTE IN REVERSE

7.2.1.6. Northam (Thabazimbi Rural) (Origin), Northarm Platinum Mine (Thabazimbi) (Destination) -Brclp11105(5201J8520AMJ00048999)ROUTE 6

FORWARD JOURNEY

FROM NORTHAM TAXI RANK, DISTRICT WATERBERG TO NORTHAM PLATINUM MINE VIA: JOIN R510 ROAD, PROCEED AND TURN RIGHT AND LEFT TO THE HOSTEL AND TO THE TAXI RANK.

RETURN JOURNEY: VIA THE SAME ROUTE IN REVERSE

7.2.1.7. Northam (Thabazimbi Rural) (Origin), Schilpadnest (Thabazimbi) (Destination) -Brclp11106(5201J8520AMA00049000)ROUTE 7

FORWARD JOURNEY

FROM NORTHAM TAXI RANK, DISTRICT WATERBERG TO SCHILPADNEST VIA: JOIN R510 ROAD TO NORTH PASS CHROMITE, TURN RIGHT AND PROCEED TO SCHILPADNEST.

RETURN JOURNEY: VIA THE SAME ROUTE IN REVERSE

7.2.1.8. Northam (Thabazimbi Rural) (Origin), Dichaba (Thabazimbi) (Destination) -Brclp11107(5201J8520AMB00049001)ROUTE 8

FORWARD JOURNEY

FROM NORTHAM TAXI RANK, DISTRICT WATERBERG TO DICHABA VIA: JOIN R510 ROAD, SMATCHBLOCK PLATINUM MINE, TURNLEFT AND LEFT AGAIN UNTIL MLANTJE HOSTEL, RETHABILE VILLAGE AND TO DICHABA.

RETURN JOURNEY: VIA THE SAME ROUTE IN REVERSE

1) AOLPLPRE14152 2) MADINA KILLION MDHLULI	3) BOX 87, LULEKANI, MOPANI, 1392 Lulekani Taxi
7 6309225377083	Association
4) LLPLOLB12231 Additional Authority	5) 1 x 13 (Seating)
6)	Gazette Number: APRIL2017 (26 Apr 2017)

6)

7.1.) Proposed List of Routes

7.1.1.) Minibus taxi-type service

7.1.1.1. Majeje Village (Ba-Phalaborwa Rural) (Origin), Phalaborwa (Ba-Phalaborwa Rural) (Destination) -BRCLP32(5209WR5209WQ00040342)ROUTE ONE

FORWARD JOURNEY

FROM MAJEJE VILLAGE TAXI RANK MOPANI DISTRICT TO PHALABORWA TAXI RANK MOPANI DISTRICT VIA LULEKANI AND INTO PHALABORWA TAXI RANK.

RETURN JOURNEY VIA THE SAME ROUTE IN REVERSE.

SUBJECT TO THE CONDITIONS THAT PASSENGERS MAY BE LOADED AND OFFLOADED ALONG THE ENTIRE ROUTE.

7.1.1.2. Lulekani (Ba-Phalaborwa Rural) (Origin), Namakgale (Ba-Phalaborwa Rural) (Destination) -BRCLP33(5209WR5209WS00040343)ROUTE TWO

FORWARD JOURNEY

FROM LULEKANI TAXI RANK MOPANI DISTRICT TO NAMAKGALE TAXI RANK MOPANI DISTRICT VIA: MATIKO-XAKAYA, HUMULANI, MAJEJE, KUDU REST CAMP, NAMAKGALE TAXI RANK.

RETURN JOURNEY VIA THE SAME ROUTE IN REVERSE.

SUBJECT TO THE CONDITIONS THAT PASSENGERS MAY BE LOADED AND OFFLOADED ALONG THE ENTIRE ROUTE.

7.1.1.3. Lulekani (Ba-Phalaborwa Rural) (Origin), Acornhoek (Bushbuckridge Rural) (Destination) -BRCLP34(5209WT5209C110040344)ROUTE THREE

FORWARD JOURNEY

FROM LULEKANI TAXI RANK MOPANI DISTRICT TO ACORNHOEK TAXI RANK BOHLABELA DISTRICT VIA: MAJEJE, MATIKO-XIKAYA, HUMBULANI, JOPIN R40, MIKA, HOEDSPRUIT, KLASERIE, ACORNHOEK TAXI RANK

RETURN JOURNEY VIA THE SAME ROUTE IN REVERSE.

SUBJECT TO THE CONDITIONS THAT PASSENGERS MAY BE LOADED AND OFFLOADED ALONG THE ENTIRE ROUTE.

7.1.1.4. Majeje Kudu Rest Camp (Ba-Phalaborwa Rural) (Origin), Giyani (Greater Giyani Rural) (Destination) -BRCLP35(5209WU5208KJ10040345)ROUTE FOUR

FORWARD JOURNEY

FROM MAJEJE KUDU REST CAMPTAXI RANK MOPANI DISTRICT TO GIYANI TAXI RANK MOPANI DISTRICT VIA: J.C.I. GRAVELLOTTE, LETSITELE, DZUMERI, MAGEVA, SEKHUNYANI, GIYANI TAXI RANK.

RETURN JOURNEY VIA THE SAME ROUTE IN REVERSE.

SUBJECT TO THE CONDITIONS THAT PASSENGERS MAY BE LOADED AND OFFLOADED ALONG THE ENTIRE ROUTE.

ALTERNATIVE ROUTE.

ROUTE FIVE

FORWARD JOURNEY

FROM MAJEJE KUDU REST CAMP TAXI RANK MOPANI DISTRICT TO GIYANI TAXI RANK MOPANI DISTRICT VIA: SELOANE, LETABA RANCH, MAKHUVA, MUXIYANI, MBHEDHLE, XIKHUMBA, SHAWELA, NKOMO, KREMETART, GIYANI TAXI RANK.

RETURN JOURNEY VIA THE SAME ROUTE IN REVERSE.

SUBJECT TO THE CONDITIONS THAT PASSENGERS MAY BE LOADED AND OFFLOADED ALONG THE ENTIRE ROUTE.

7.1.1.5. Majeje Kudu Rest Camp (Ba-Phalaborwa Rural) (Origin), Nwamitwa (Greater Tzaneen Rural) (Destination) -BRCLP037(5209WU5209WI10040350)ROUTE SEVEN

FORWARD JOURNEY

FROM MAJEJE KUDU REST CAMP TAXI RANK MOPANI DISTRICT TO MAMITWA TAXI RANK MOPANI DISTRICT VIA: R71 ROAD, NAMAKGALE TAXI RANK, GRAVELLOTE, TARENTAAL CROSS, DESIDE, MAMITWA TAXI RANK.

RETURN JOURNEY VIA THE SAME ROUTE IN REVERSE.

SUBJECT TO THE CONDITIONS THAT PASSENGERS MAY BE LOADED AND OFFLOADED ALONG THE ENTIRE ROUTE.

7.1.1.6. Majeje Kudu Rest Camp (Ba-Phalaborwa Rural) (Origin), Metz (Greater Tzaneen Rural) (Destination) -BRCLP38(5209WU5209WZ10040351)ROUTE EIGHT

FORWARD JOURNEY

FROM MAJEJE REST CAMP TAXI RANK MOPANI DISTRICT TO METZ TAXI RANK MOPANI DISTRICT VIA: JCI, GRAVELOTTE, LETSITELE, AFCOLACO ROAD, METZ TAXI RANK.

RETURN JOURNEY VIA THE SAME ROUTE IN REVERSE.

SUBJECT TO THE CONDITIONS THAT NO PASSENGERS MAY BE LOADED AT GRAVELOTTE, LETSITELE AND AFCOLACOAND OFFLOADED ALONG THE ENTIRE ROUTE.

7.1.1.7. Lulekani (Ba-Phalaborwa Rural) (Origin), Johannesburg Taxi Rank (Destination) -BRCLP39(5209WT1000Z310040352)ROUTE NINE

FORWARD JOURNEY

FROM LULEKANI / AKANANI TAXI RANK MOPANI DISTRICT TO PARK STATION /JOHANNESBURG TAXI RANK GAUTENG PROVINCE VIA: MICA ROAD, R71 ROAD, DE OAKES, R529 ROAD, LYDENBURG, DULSTROOM, BELFAST JOINING N4, JOIN N12, AND ENTER JOHANNESBURG TAXI RANK.

RETURN JOURNEY VIA THE SAME ROUTE IN REVERSE.

SUBJECT TO THE CONDITIONS THAT NO PASSENGERS MAY BE LOADED AT DE AOKS BUT MAY BE OFFLOADED ALONG THE ENTIRE ROUTE.

7.2.) Current List of Routes

- 7.2.1.) Minibus taxi-type service
- 7.2.1.1. Majeje Village (Ba-Phalaborwa Rural) (Origin), Phalaborwa (Ba-Phalaborwa Rural) (Destination) -BRCLP32(5209WR5209WQ00040342)ROUTE ONE

FORWARD JOURNEY

FROM MAJEJE VILLAGE TAXI RANK MOPANI DISTRICT TO PHALABORWA TAXI RANK MOPANI DISTRICT VIA LULEKANI AND INTO PHALABORWA TAXI RANK.

RETURN JOURNEY VIA THE SAME ROUTE IN REVERSE.

SUBJECT TO THE CONDITIONS THAT PASSENGERS MAY BE LOADED AND OFFLOADED ALONG THE ENTIRE ROUTE.

7.2.1.2. Majeje Kudu Rest Camp (Ba-Phalaborwa Rural) (Origin), Metz (Greater Tzaneen Rural) (Destination) -BRCLP38(5209WU5209WZ10040351)ROUTE EIGHT

FORWARD JOURNEY

FROM MAJEJE REST CAMP TAXI RANK MOPANI DISTRICT TO METZ TAXI RANK MOPANI DISTRICT VIA: JCI, GRAVELOTTE, LETSITELE, AFCOLACO ROAD, METZ TAXI RANK.

RETURN JOURNEY VIA THE SAME ROUTE IN REVERSE.

SUBJECT TO THE CONDITIONS THAT NO PASSENGERS MAY BE LOADED AT GRAVELOTTE, LETSITELE AND AFCOLACOAND OFFLOADED ALONG THE ENTIRE ROUTE.

1) AOLPLPRE14154 2) Phuti Paulinah Nong 62090104980883) P.O Box 1847, Seshego, Capricorn, 07422Seshego/Polokwane Association

6)

7.1.) Proposed List of Routes

7.1.1.) Minibus taxi-type service

7.1.1.1. seshego (Polokwane Rural) (Origin), polokwane pick `n pay taxi rank (Pietersburg) (Destination) -BRCLP1300(520AJW520AJX00047705) SESHEGO/ POLOKWANE TAXI ASSOCIATION.

ROUTE 1.

FORWARD JOURNEY

FROM SESHEGO TOWNSHIP DISTRICT CAPRICORN TO POLOKWANE PICK 'N PAY TAXI RANK, POLOKWANE DISTRICT CAPRICORN VIA: HELEN JOSEPH STREET, RIVER CROSS STREET, HECTOR PETERSON STREET, NGWAKO RAMALEPE, FREEDOM DRIVE, NEW ERA DRIVE, KHENSANI DRIVE, BRAAMFISCHER DRIVE, RE A LEBOGA STREET, ALF MAKALENG STREET, MASHININI,DITLOU DRIVE,OLIVER TAMBO STREET, NELSON MANDELA DRIVE, CHRIS HANI DRIVE, SOLOMON MAHLANGU STREET, SESHEGO HOSPITAL,MADIBA PARK, LEGAE LA BATHO, EXTENSION 44, DISTENENG, LUTHULI PARK, EXTENSION 29, LESEDI PARK, R521, POLOKWANE CITY, VERMUKULIET STREET, LADANNA, WITKLIP STREET, SCHOEMAN STREET, POLOKWANE RING ROUTE, BODENSTEIN STREET, CHURCH STREET, POLOKWANE PICK 'N PAY TAXI RANK.

ROUTE 1.1.

FROM THE INDIAN SHOPPING COMPLEX TAXI RANK, POLOKWANE TO POLOKWANE INTERNATIONAL AIRPORT, SOUTH AFRICAN BREWERY VIA EXCELSIOR STREET, MARKET STREET, LANDDORS MAREE STREET, VELDSPRAAT STREET, OUTSPAN STREET, DE VILLIERS, LANE, DE WET DRIVE, GENERAL DE LA REY, GENERAL VILJOEN, POTGIETER STREET, DIAZ STREET, MAGAZYN STREET, PIETERSBURG STREET, VANDER STEL STREET, HOSPITAL STREET.

ROUTE 1.2

FROM SESHEGO PLAZA SHOPPING COMPLEX TAXI RANK, DISTRICT CAPRICORN TO MMOTONG WA PEREKISI VILLAGE AT NKOTSANA SHOPPING COMPLEX TAXI RANK VIA NEW ERA ROAD.

RETURN JOURNEY: VIA THE SAME ROUTE IN REVERSE.

SUBJECT TO THE FOLLOWING CONDITIONS: PASSENGERS MAY BE LOADED AND OFFLOADED ALONG THE ENTIRE ROUTE.

1) AOLPLPRE14158	3 2) KHOROMMBI CALEB MATHIELEDZ	HA3) BOX 244, VHULAUDZI, VHEMBE, 0926
4	5002026289083	SILOAM-SIBASA TAXI ASSOCIATION
4) LLPLOLB11142	Additional Authority	5) 1 x 15 (Seating)
6)		Gazette Number: APRIL2017 (26 Apr 2017)

7.1.) Proposed List of Routes

7.1.1.) Minibus taxi-type service

7.1.1.1. Tshixwadza (Thohayandou) (Origin), SILOAM TAXI RANK (Destination) - brclp1001(5001D9520AF000044735)ROUTE TWO

FORWARD JOURNEY

LOADING AT TSHIXWADZA TAXI RANK TO SILOAM HOSPITAL TAXI RANK USING THE FOLLOWING ROUTES: MAPULONI, MATSHAVHAWE, MABULO, DZAMBA, SHESHE, TSHIFHUME, MAKULENI, KHAKHU, MPHAGANE, MAZWIMBA, THONONDA, LUTOMBI, THULAME, TSHITHUTUNI, AND PROCEED TO SILOAM TAXI RANK.

RETURN JOURNEY

LOADING AT SILOAM HOSPITAL TAXI RANK TO TSHIXWADZA TAXI RANK USING THWE FOLLOWING:LOADINGANDOFFLOADINGROUTES:SILOAM,TSHITHUTUNI,THULAME,LUTOMBI,THONONDA,MAZW IMBA,MPHAGANE,KHAKHU, MAKULENI, TSHIFHUME, SHESHE, DZAMBA, MABULO, MATSHAVHAWE, MAPULONI AND PROCEED TO TSHIXWADZA TAXI RANK.

7.1.1.2. Tshamulungwi (Thohayandou) (Origin), Siloam Hospital (Thohayandou) (Destination) -BRCLP1002(520AEZ520AF100044761)ROUTE THREE

FORWARD JOURNEY

LOADING AT TSHAMULUNGWE TAXI RANK TO SILOAM TAXI RANK, USING THE FOLLOWING ROUTES:LOADING AT MAVHODE, FEFE ,MAVHUWA, GOGOGO, GODOTSI THEN PROCEED TO GOGOGO THEN TURN RIGHT INTO MAPULONI, TSHIXWADZA, MATSHAVHAWE, MABULO, DZAMBA, SHESHE, TSHIFUME, KHAKHU, MAKULENI, MPHAGANE, MAZWIMBA, THONONDA, LUTOMBONI, THULAME, TSHITHUTUNI, THEN PROCEED TO SILOAM TAXI RANK.

RETURN JOURNEY

LOADING AT SILOAM HOSPITAL TAXI RANK TO TSHAMULUNGWI TAXI RANK, USING THE FOLLOWINGROUTES:TSHITHUTUNI,THULAME,LUTOMBONI,THONONDA,MAZWIMBA,MPHAGANE, MAKULENI,KHAKHU,TSHIFUME,SHESHE,DZAMBA,MABULO,MATSHAVHAWE, TSHIXWADZA,MAPULONI,TURN LEFT INTO GOGOGO ROAD THEN PROCEED TO GODOTSI GOGOGO ,MAVHUWA, FEFE, MAVHODE, TSHAMULUNGWI TAXI RANK.

7.1.1.3. Matshavhawe (Thohayandou) (Origin), Siloam Hospital (Thohayandou) (Destination) -BRCLP1003(520AEZ520AF200044762)ROUTE FOUR

FORWARD JOURNEY

LOADING AT MATSHAVHAWE TAXI RANK TO SILOAM TAXI RANK, USING THE FOLLOWING ROUTES:LOADING AND OFFLOADING:TSHITOPENI, RAMMBUDA, TSHAGWA, MUKONDEN, LUHENI, MAPULONI, TSHIXWADZA, MATSHAVHAWE, MABULO, DZAMBA, SHESHE, TSHIFUME, KHAKHU, MAKULENI, MPHAGANE, MAZWIMBA, THONONDA, LUTOMBONI, THULAME, TSHITHUTUNI, THEN PROCEED TO SILOAM TAXI RANK.

RETURN JOURNEY

LOADING AT SILOAM HOSPITAL TAXI RANK TO MATSHAVHAWE TAXI RANK, USING THE FOLLOWING ROUTES: TSHITHUTHUNI, THULAME, LUTOMBONI, THONONDA, MAZWIMBA, MPHAGANE, MAKULENI, KHAKHU, TSHIFUME, SHESHE, DZAMBA, MABULO, MATSHAVHAWE, TSHIXWADZA, MAPULONI, LUHENI, MUKONDENI, TSHANGWA, RAMBUDA, TSHITOPENI, MATSHAVHAWE TAXI RANK.

7.1.1.4. Vhuvha (Thohayandou) (Origin), Siloam Hospital (Thohayandou) (Destination) -BRCLP1004(520AEZ520AF300044763)ROUTE FIVE

FORWARD JOURNEY

LOADING AT VUVHA TAXI RANK TO SILOAM TAXI RANK USING THE FOLLOWING ROUTES, LOADING AND OFFLOADING: TURN RIGHT TO VUVHA ROAD, TSHEDZA, TSHITAVHA, PHADZIMA, DOPENI, TURN INTO LEFT INTO PHADZIMA ROAD, TSHIKOMBANI, TSHIRENDHENI, THEN PROCEED TO SILOAM SIBASA TAXI RANK.

RETURN JOURNEY

LOADING AT SILOAM TAXI RANK TO VUVHA TAXI RANK USING THE FOLLOWING ROUTES, LOADING AND OFFLOADING, TSHIRENDHENI, TSHIKOMBANI, TURN RIGHT INTO PHADZIMA ROAD, DOPENI, PHADZIMA, TSHITAVHA, TSHEDZA, THEN TURN LEFT INTO VHUVHA ROAD THEN PROCEED TO VUVHA TAXI RANK.

7.1.1.5. Matshavhawe (Thohayandou) (Origin), Siloam Hospital (Thohayandou) (Destination) -BRCLP1005(520AEZ520AF400044764)ROUTE SIX

FORWARD JOURNEY

LOADING AT MATSHAVHAWE VIA TAXI RANK TO SILOAM TAXI RANK USING THE FOLLOWING ROUTES, LOADING AND OFFLOADING: TURN LEFT INTO PIESANGHOEK, MAELULA, MURUNWA, TSHITAVHA, PHADZIMA, DOPENI, TURN LEFT INTO PHADZIMA ROAD, TSHIKOMBANI, TSHIRENZHENI, THEN PROCEED TO SILOAM TAXI RANK.

RETURN JOURNEY

LOADING AT SILOAM TAXI RANK TO MATSHAVHAWE VIA TAXI RANK USING THE FOLLOWING ROUTES, LOADING AND OFFLOADING: TSHIRENZHENI, TSHIKOMBANI, TURN RIGHT INTO PHADZIMA ROAD, DOPENI, PHADZIMA, TSHITAVHA, MURUNWA, MAELULA, PIESANGHOEK, TURN RIGHT INTO MATSHAVHAWE TAXI RANK

7.1.1.6. Mudunungu (Thohoyandou Rural) (Origin), Siloam Hospital (Thohayandou) (Destination) -BRCLP1006(520AEZ5208L200044765)ROUTE SEVEN

FORWARD JOURNEY

LOADING AT MUDUNUNGU TAXI RANK TO SILOAM TAXI RANK USING THE FOLLOWING ROUTES, LOADING AND OFFLOADING: MILABONI, MUDUNUNGU, TURN LEFT INTO MUDUNUNGU ROAD, TSHIRENZHENI, AND THEN

PROCEED SILOAM TAXI RANK.

RETURN JOURNEY

LOADING AT SILOAM TAXI RANK TO MUDUNUNGU TAXI RANK USING THE FOLLOWING ROUTES, LOADING AND OFFLOADING: TSHIRENZHENI, TSHIKOMBANI, TURN RIGHT INTO MUDUNUNGU ROAD, MUDUNUNGU, MILABONI, THEN PROCEED TO MUDUNUNGU TAXI RANK.

7.1.1.7. Tshilungwi (Thohayandou) (Origin), Siloam Hospital (Thohayandou) (Destination) -BRCLP1007(520AEZ5208MB00044766)ROUTE EIGHT

FORWARD JOURNEY

LOADING AT TSHILUNGWI TAXI RANK TO SILOAM TAXI RANK USING THE, MADEMENE, TURN LEFT INTO TSHIDZIVHE ROAD, THONONDA, THULAME, TSHITHUTUNI THEN PROCEED TO SILOAM TAXI RANK.

RETURN JOURNEY

LOADING AT SILOAM TAXI RANK TO TSHILUNGWI TAXI RANK USING THE FOLLOWING ROUTES, LOADING AND OFFLOADING: TSHITHUTUNI, THULAME, THONONDA, TURN RIGHT INTO TSHIDZIVHE ROAD, MADEMENE, TSHIHENI, MALILI, THATHE VONDO, TSHIDZIVHE, THEN PROCEED TO TSHILUNGWI TAXI RANK.

7.1.1.8. Tshivhilidulu (Thohoyandou Rural) (Origin), Siloam Hospital (Thohayandou) (Destination) -BRCLP1008(520AEZ520AF700044767)ROUTE NINE

FORWARD JOURNEY

LOADING AT TSHIVHILUDULU TAXI RANK TO SILOAM TAXI RANK USING THE FOLLOWING ROUTES, LOADING AND OFFLOADING: TSHIVHILUDULU, SHANDZA, TURN RIGHT INTO SHANDZA ROAD, LEFT INTO ROAD, DOPENI, TSHIKOMBANI, TSHIRENDZENI THEN PROCEED TO SILOAM TAXI RANK.

RETURN JOURNEY

LOADING AT SILOAM TAXI RANK TO TSHIVHILUDULU TAXI RANK USING THE FOLLOWING ROUTES, LOADING AND OFFLOADING: TSHIRENZHENI, TSHIKOMBANI, TURN RIGHT INTO DOPENI ROAD, DOPENI, THEN TURN LEFT INTO SHANZHA ROAD, SHANDZA, TSHIVHILUDULU, AND THEN PROCEED TO TSHIVHILUDULU TAXI RANK.

7.1.1.9. SILOAM TAXI RANK (Origin), Thohoyandou (Thohayandou) (Destination) - brclp1000(5001D95209HL00044732)ROUTE ONE

FORWARD JOURNEY

LOADING AT SILOAM HOSPITAL TAXI RANK TO THOHOYANDOU TAXI RANK, USING THE FOLLOWING ROUTES: LOADING AND OFF LOADING: TSHIRENZEHENI, TSHIKOMBANI, MANDALA, FONDWE, KHALAVHA, MATONOLNI, DUTUNI, (MAPITAS), PHIPHIDI, NGULUMBI, MADAMALALA, NGOVELA, SOKOUTENDA, SIBASA TAXI RANK, TURN LEFT TO MPHEPHU STREET, AND PROCEED TO VENDA SUN TURN LEFT AND PROCEED TO VENA TAXI RANK (THOHOYANDOU).

RETURN JOURNEY

LOADING AT VENDA TAXI RANK TO SILOAM HOSPITAL TAXI RANK, USING THE FOLLOWING ROUTES: LOADING AND OFFLOADING TURN RIGHT TO MPHEPHU STREET, SIBASA TAXI RANKS SOKOUTANDA, NGOVELA, MADAMALALA, NGULUMBI, PHIPHIDI, DUTUNI, MANTONDONI, KHALAVHA, FONDWE, MANDALA, TSHIKOMBANI, TSHIRENZEHENI AND PROCEED TO SILOAM HOSPITAL TAXI RANK.

7.2.) Current List of Routes

7.2.1.) Minibus taxi-type service

7.2.1.1. Matshavhawe (Thohayandou) (Origin), Siloam Hospital (Thohayandou) (Destination) -BRCLP1003(520AEZ520AF200044762)ROUTE FOUR

FORWARD JOURNEY

LOADING AT MATSHAVHAWE TAXI RANK TO SILOAM TAXI RANK, USING THE FOLLOWING ROUTES:LOADING AND OFFLOADING:TSHITOPENI, RAMMBUDA, TSHAGWA, MUKONDEN, LUHENI, MAPULONI, TSHIXWADZA, MATSHAVHAWE , MABULO, DZAMBA, SHESHE, TSHIFUME, KHAKHU, MAKULENI, MPHAGANE, MAZWIMBA, THONONDA, LUTOMBONI, THULAME, TSHITHUTUNI, THEN PROCEED TO SILOAM TAXI RANK.

RETURN JOURNEY

LOADING AT SILOAM HOSPITAL TAXI RANK TO MATSHAVHAWE TAXI RANK, USING THE FOLLOWING ROUTES: TSHITHUTHUNI, THULAME, LUTOMBONI, THONONDA, MAZWIMBA, MPHAGANE, MAKULENI, KHAKHU, TSHIFUME, SHESHE, DZAMBA, MABULO, MATSHAVHAWE, TSHIXWADZA, MAPULONI, LUHENI, MUKONDENI, TSHANGWA, RAMBUDA, TSHITOPENI, MATSHAVHAWE TAXI RANK.

7.2.1.2. SILOAM TAXI RANK (Origin), Thohoyandou (Thohayandou) (Destination) - brclp1000(5001D95209HL00044732)ROUTE ONE

FORWARD JOURNEY

LOADING AT SILOAM HOSPITAL TAXI RANK TO THOHOYANDOU TAXI RANK, USING THE FOLLOWING ROUTES: LOADING AND OFF LOADING: TSHIRENZEHENI, TSHIKOMBANI, MANDALA, FONDWE, KHALAVHA, MATONOLNI, DUTUNI, (MAPITAS), PHIPHIDI, NGULUMBI, MADAMALALA, NGOVELA, SOKOUTENDA, SIBASA TAXI RANK, TURN LEFT TO MPHEPHU STREET, AND PROCEED TO VENDA SUN TURN LEFT AND PROCEED TO VENA TAXI RANK (THOHOYANDOU).

RETURN JOURNEY

LOADING AT VENDA TAXI RANK TO SILOAM HOSPITAL TAXI RANK, USING THE FOLLOWING ROUTES: LOADING AND OFFLOADING TURN RIGHT TO MPHEPHU STREET, SIBASA TAXI RANKS SOKOUTANDA, NGOVELA, MADAMALALA, NGULUMBI, PHIPHIDI, DUTUNI, MANTONDONI, KHALAVHA, FONDWE, MANDALA, TSHIKOMBANI, TSHIRENZEHENI AND PROCEED TO SILOAM HOSPITAL TAXI RANK.

1) AOLPLPRE14158 2) Ramafhidza Transport Services (PTY)LT P.O Box 2456, Thohoyandou, Vhembe, 0950 SILOAM-SIBASA TAXI ASSOCIATION 2013/155344/07 4) LLPLOLB25246 Transfer of OL 5) 1 x 15 (Seating) Gazette Number: APRIL2017 (26 Apr 2017)

6)

7.1.) Proposed List of Routes

7.1.1.) Minibus taxi-type service

7.1.1.1. SILOAM TAXI RANK (Origin), Thohoyandou (Thohayandou) (Destination) - brclp1000(5001D95209HL00044732)ROUTE ONE

FORWARD JOURNEY

LOADING AT SILOAM HOSPITAL TAXI RANK TO THOHOYANDOU TAXI RANK, USING THE FOLLOWING ROUTES: LOADING AND OFF LOADING: TSHIRENZEHENI, TSHIKOMBANI, MANDALA, FONDWE, KHALAVHA, MATONOLNI, DUTUNI, (MAPITAS), PHIPHIDI, NGULUMBI, MADAMALALA, NGOVELA, SOKOUTENDA, SIBASA TAXI RANK, TURN LEFT TO MPHEPHU STREET, AND PROCEED TO VENDA SUN TURN LEFT AND PROCEED TO VENA TAXI RANK (THOHOYANDOU).

RETURN JOURNEY

LOADING AT VENDA TAXI RANK TO SILOAM HOSPITAL TAXI RANK, USING THE FOLLOWING ROUTES: LOADING AND OFFLOADING TURN RIGHT TO MPHEPHU STREET, SIBASA TAXI RANKS SOKOUTANDA, NGOVELA, MADAMALALA, NGULUMBI, PHIPHIDI, DUTUNI, MANTONDONI, KHALAVHA, FONDWE, MANDALA, TSHIKOMBANI, TSHIRENZEHENI AND PROCEED TO SILOAM HOSPITAL TAXI RANK.

1) AOLPLPRE14159 2) F.L. MAPEA 6510105809083	 P.O Box 45, Driekop, Sekhukhune, 1129 Burgersfort
3	Local and Long Distance Taxi Association
4) LMPPB19476 Transfer of OL6)	5) 1 x 13 (Seating) Gazette Number: APRIL2017 (26 Apr 2017)

7.1.) Proposed List of Routes

7.1.1.) Minibus taxi-type service

- 7.1.1.1. Burgersfort (Greater Tubatse Rural) (Origin) MPBRC00207(82093C10039956)From Burgersfort To Johannesburg Via Springs
- 7.1.1.2. Burgersfort (Greater Tubatse Rural) (Origin), Hartenbos (Mosselbay) (Destination) -MPBRC00208(82093C4200HM10039957)From Burgersfort To Pretoria Via Witbank

1) AOLPLPRE14159 2)	MASEBETSI JULIUS PHOSHOKO
8	8803065241084

- 4) LLPLPRE90796 Additional Authority
- 6)

7.1.) Proposed List of Routes

- 3) BOX 2076, SEGOPYE, CAPRICORN, 0744 Mankweng Taxi Association 5) 1 x 15 (Seating)
- Gazette Number: APRIL2017 (26 Apr 2017)
- 7.1.1.) Minibus taxi-type service 7.1.1.1. Dikgale/Mantheding (Polokwane Rural) (Origin), Indian centre Polokwane (Pietersburg) (Destination) brclp0717(5208GA520AJY00048373)ROUTE ONE

FROM DIKGALE VILLAGETAXI RANK DISTRICT CAPRICORN TO POLOKWANE PICK N PAY TAXI RANK, POLOKWANE CITY DISTRICT CAPRICORN VIA MAROBALA TAXI RANK, MAKGOBA, ZZ2 GA-MAPONTO, TITIBE, DIKGOPHENG, KGWARENG, MOKGOPO, MASELAPHALENG, MANTHEDING, MADIGA, SEBAYENG TAXI RANK, SEBAYENG TOWN, SEGOPYE VILLAGE, POTSE TAXI RANK, MEHLAKONG, VAN VUURNEN, MOSHATE, NTSIMA, PHEPELE, SEFATENG, PHIRIKOLOBE, MAPHOTO, KGOKONG, RAMOSHAI, KANE TJALE, HOUTBOSDORP ROAD KAMA, MATSIE, MOTHOLO, MAMOTINTANE, SYFERKUIL, MANKWENG UNIT C, MANKWENG MAGISTRATE OFFICES, UNIVERSITY OF LIMPOPO AND RETUN VIA TURFLOOP, SOLOMONDALE, MANTHEDING MAPONDO, MMAROBALA AND PROCEED TO POLOKWANE VIA SOLOMONDALETAXI RANK, TURFLOOP/SOLOMONDALE ROAD R526, MAKOTOPONG GA MAMABOLO TAXI RANK, GA BABY, STASENG, MOKWANSHENG, MOTHIMAKO, GA-MALATJI, MAKGWARENG, GA-MOTHIBA, NOBODY: ALTERNATIVE: MAKOTOPONG T/JUNCTION, KOTISHENG T/JUNCTION, BOLOVIA LODGE, BEN DAO GARAGE, POLOKWANE - MUNNIK AVENUE, JORISSEN STREET, POLOKWANE PICK N PAY TAXI RANK, CHURCH STREET EXCELSIOR STREET, LANDROS MAREE STREET, LADANNA, VELDPAD STREET, SABC, SAB, POLOKWANE INTERNATIONAL AIRPORT AND RETURN VIA PLEIN STREET, POLOKWANE HOSPITAL, VAN DER STEL STREET, POTGIETER STREET, JORISSEN STREET BACK TO POLOKWANE PICK N PAY TAXI RANK.

RETURN JOURNEY: VIA THE FORWARD JOURNEY IN REVERSE

CONDITIONS AND RESTRICTIONS: SUBJECT TO THE CONDITIONS THAT PASSENGERS MAY BE LOADEDAND OFFLOADED ALONG THE ROUTE FROM DIKGALE TO POLOKWANE PICK N PAY TAXI RANK BUT SUBJECT TO THE RESTRICTION THAT NO PASSENGERS BE LOADED BETWEEN POLOKWANE PICK AND PAY TAXI AND POLOKWANE INTERNATIONAL AIRPORT, POLOKWANE PROVINCIAL HOSPITAL AND POLOKWANE PICK AND PAY TAXI RANK

7.1.1.2. Boyne (Polokwane Rural) (Origin), polokwane pick `n pay taxi rank (Pietersburg) (Destination) -Brclp0718(520997520AJX00048374)ROUTE TWO

FROM BOYNE VILLAGE TAXI RANK, DISTRICT CAPRICORN TO POLOKWANE PICK AND PAY TAXI RANK. POLOKWANE DISTRICT CAPRICORN VIA R71, VIKING, THABAKGONE, BADIMONG, MALESA, MENTZ, MAMABOLO VILLAGE, MOSHATE DISTRICTCAPRICORN VIA KOMANENG TAXI RANK MASELAPHALENG VILLAGE, TSWARE TAXI RANK, SELELENG, MAILULA MOROPO, MALAHLELA, KGWARA, MAMPHAKA, SPITSKOP, THUNE, MONGWARENG, MONYOANENG, KOMANENG, R71, MAKANYE CROSS, MANKWENG UNIVERSITY OF LIMPOPO, MOTHAPO VILLAGE, MAGOWA TAXI RANK, HORO, TJATJANENG, MOSHATE, PHUTI, PHOMOLONG, MAKGWARENG, NOKO, RAMOGALE, THOKA, TINTIS, SCORE SUPERMARKET TAXI RANK, HOUTBOSDORP, MANKWENG HOSPITAL, MAGISTRATE OFFICES, R71 VIA MAKANYE, NOBODYVILLAGE, MATHIBASKRAAL, RAMATHLODI PARK, DALMADA, PEPPS, SAVANNA, THABO MBEKI STREET, CHURCH STREET, POLOKWANE PIK AND PAY TAXI RANK

RETURN: JOURNEY: VIA THE FORWARD ROUTE IN REVERSE

CONDITIONS AND RESTRICTIONS: SUBJECT TO THE CONDITION THAT PASSENGERS MAY BE LOADED AND OFFLOADED ALONG THE ENTIRE ROUTE

7.1.1.3. polokwane pick 'n pay taxi rank (Pietersburg) (Origin), Tzaneen (Tzaneen) (Destination) brclp0719(520AJX5208Q010048376)ROUTE THREE

FROM POLOKWANE PICK N PAY TAXI RANK, POLOKWANE DISTRICT CAPRICORN TO TZANEEN PICK N PAY MALL, TZANNEN TOWN DISTRICT MOPANI VIA CHURCH STREET, GROBLER STREET, R71 AND/OR R528, HAENETZBURG, TZANEEN UP TO NUMBER3020 AGATHA STREET, PICK N PAY MALL

RETURN JOURNEY: VIA THE FORWARD TRIP IN REVERSE

SUBJECT TO THE RESTRICTION NO PASSENGERS BE LOADED AND OFFLOADED ALONG R71 AND/ORR528 EXCEPT AT HAENETZBURG, WHERE PASSENGERS MAY ONLY BE OFFLOADED.

7.1.1.4. Dikgale/Mantheding (Polokwane Rural) (Origin), Mall of the North taxi rank (polokwane) (Destination) -BRCLP102030(5208GA520B5T00169954)ROUTE FOUR 4.1

FROM GA-DIKGALE VILLAGE AND SURROUNDING AREAS USING ROAD R81 TO MALL OF THE NORTH.

RETURN JOURNEY VIA THE SAME ROUTE IN REVERSE

ALTERNATIVE ROUTE

FROM DIKGALE/MANTHEDING, BOLIVIA LODGE, THORNHILL PROCEED WITH MUNNIK AVENUE, TURN RIGHT INTO JORISSEN STREET TURN RIGHT INTO CHURCH STREET OFF-LOADING AT PICK AND PAY.

RETURN JOUERNEY VIA THE SAME ROUTE IN REVERSE

ALTERNATIVE ROUTE

FROM PICK AND PAY TAXI RANK, PROCEED WITH CHURCH STREET, TURN RIGHT INTO EXCELSIOR STREET TURN LEFT INTO MARKET STREET, PROCEED WITH WITKLIP STREET TO LADANNA, TURN RIGHT INTO VERMUKULEIT STREET, TURN LEFT INTO LANDROS MARE STREET, TURN LEFT INTO POLOKWANE INTERNATIONAL AIRPORT(OFF-LOADING ONLY)SAB(OFF-LOADING ONLY), TURN RIGHT INTO VELDSPAAT STREET TURN LEFT INTO MUNNIK AVENUE, TURN LEFT INTO MALL OF THE NORTH, LOADING AND OFF-LOADING AND PROCEED TO DIKGALE/MANTHEDING.

4.2

FROM MANKWENG, GA-MOTHIBA, GA-MOTHAPO, NOBODY JOINING ROAD R71, DALMADA, ONWVERWARGHT, RAMAHLODI PARK, MYNGENOEGEN AREA AND PROCEED TO MALL OF THE NORTH VIA NI. RETURN JOURNEY VIA THE SAME ROUTE IN REVERSE

7.2.) Current List of Routes

7.2.1.) Minibus taxi-type service

7.2.1.1. Dikgale/Mantheding (Polokwane Rural) (Origin), Indian centre Polokwane (Pietersburg) (Destination) brclp0717(5208GA520AJY00048373)ROUTE ONE

FROM DIKGALE VILLAGETAXI RANK DISTRICT CAPRICORN TO POLOKWANE PICK N PAY TAXI RANK, POLOKWANE CITY DISTRICT CAPRICORN VIA MAROBALA TAXI RANK, MAKGOBA, ZZ2 GA-MAPONTO, TITIBE, DIKGOPHENG, KGWARENG, MOKGOPO, MASELAPHALENG, MANTHEDING, MADIGA, SEBAYENG TAXI RANK, SEBAYENG TOWN, SEGOPYE VILLAGE, POTSE TAXI RANK, MEHLAKONG, VAN VUURNEN, MOSHATE, NTSIMA, PHEPELE, SEFATENG, PHIRIKOLOBE, MAPHOTO, KGOKONG, RAMOSHAI, KANE TJALE, HOUTBOSDORP ROAD KAMA, MATSIE, MOTHOLO, MAMOTINTANE, SYFERKUIL, MANKWENG UNIT C, MANKWENG MAGISTRATE OFFICES, UNIVERSITY OF LIMPOPO AND RETUN VIA TURFLOOP, SOLOMONDALE, MANTHEDING MAPONDO, MMAROBALA AND PROCEED TO POLOKWANE VIA SOLOMONDALETAXI RANK, TURFLOOP/SOLOMONDALE ROAD R526, MAKOTOPONG GA MAMABOLO TAXI RANK, GA BABY, STASENG, MOKWANSHENG, MOTHIMAKO, GA-MALATJI, MAKGWARENG, GA-MOTHIBA, NOBODY: ALTERNATIVE: MAKOTOPONG T/JUNCTION, KOTISHENG T/JUNCTION, BOLOVIA LODGE, BEN DAO GARAGE, POLOKWANE - MUNNIK AVENUE, JORISSEN STREET, POLOKWANE PICK N PAY TAXI RANK, CHURCH STREET EXCELSIOR STREET, LANDROS MAREE STREET, LADANNA, VELDPAD STREET, SABC, SAB, POLOKWANE INTERNATIONAL AIRPORT AND RETURN VIA PLEIN STREET, POLOKWANE PICK N PAY TAXI RANK.

RETURN JOURNEY: VIA THE FORWARD JOURNEY IN REVERSE

CONDITIONS AND RESTRICTIONS: SUBJECT TO THE CONDITIONS THAT PASSENGERS MAY BE LOADEDAND OFFLOADED ALONG THE ROUTE FROM DIKGALE TO POLOKWANE PICK N PAY TAXI RANK BUT SUBJECT TO THE RESTRICTION THAT NO PASSENGERS BE LOADED BETWEEN POLOKWANE PICK AND PAY TAXI AND POLOKWANE INTERNATIONAL AIRPORT, POLOKWANE PROVINCIAL HOSPITAL AND POLOKWANE PICK AND PAY TAXI RANK

7.2.1.2. Boyne (Polokwane Rural) (Origin), polokwane pick `n pay taxi rank (Pietersburg) (Destination) -Brclp0718(520997520AJX00048374)ROUTE TWO

FROM BOYNE VILLAGE TAXI RANK, DISTRICT CAPRICORN TO POLOKWANE PICK AND PAY TAXI RANK, POLOKWANE DISTRICT CAPRICORN VIA R71, VIKING, THABAKGONE, BADIMONG, MALESA, MENTZ, MAMABOLO VILLAGE, MOSHATE DISTRICTCAPRICORN VIA KOMANENG TAXI RANK MASELAPHALENG VILLAGE, TSWARE TAXI RANK, SELELENG, MAILULA MOROPO, MALAHLELA, KGWARA, MAMPHAKA, SPITSKOP, THUNE, MONGWARENG, MONYOANENG, KOMANENG, R71, MAKANYE CROSS, MANKWENG UNIVERSITY OF LIMPOPO, MOTHAPO VILLAGE, MAGOWA TAXI RANK, HORO, TJATJANENG, MOSHATE, PHUTI, PHOMOLONG, MAKGWARENG, NOKO, RAMOGALE, THOKA, TINTIS, SCORE SUPERMARKET TAXI RANK, HOUTBOSDORP, MANKWENG HOSPITAL, MAGISTRATE OFFICES, R71 VIA MAKANYE, NOBODYVILLAGE, MATHIBASKRAAL, RAMATHLODI PARK, DALMADA, PEPPS, SAVANNA, THABO MBEKI STREET, CHURCH STREET, POLOKWANE PIK AND PAY TAXI RANK

RETURN: JOURNEY: VIA THE FORWARD ROUTE IN REVERSE

CONDITIONS AND RESTRICTIONS: SUBJECT TO THE CONDITION THAT PASSENGERS MAY BE LOADED AND OFFLOADED ALONG THE ENTIRE ROUTE

1) AOLPLPRE14 9	159 2) SIJAGA TRADING ENTE 2007/128330/23	RPRISE CC 3) P O BOX 29476 1023	, SOMAROBOGO, SOMAROBOGO,
4) not available	New OL	5) 1 x 20 (Seating)	
6)			APRIL2017 (26 Apr 2017)
7.1.) Proposed Li 7.1.1.) Scholar T			
7.1.1.1. Nylstroor SOMAR(STARTII MONITC KNOCK PICKUP	m (Nylstroom) (Origin), Nylstroom	(Nylstroom) (Destination) - PERDEPLAAS FARM TO DOORN	IFONTEIN PRIMARY SCHOOL.
HOUSES 03KM,PI MODIMO DOORNI MODIMO	NVEYANCE OF DOORNFONTEI S,PROCEED STRAIGHT ON THE CKUP LEARNERS U-TURN BAC DLLE/MELKRIVIER,TURN LEFT T FONTEIN,TURN RIGHT AND PR DLLE/VAALWATER,TURN TO MC	K ON THE SAME GRAVEL ROAD TOWARDS MODIMOLLE,PROCEI OCEED VIA DOORNFONTEIN PF	NCTION,TURN RIGHT PROCEED FO D,PROCEED TO ED UNTIL AT THE SIDE ROAD TO RIMARY TO THE TARRED ROAD ARRED ROAD UNTIL AT WITKLIP
DEPART MODIMO SAME R SIDE RO	DLLE/VAALWATER,TURN TO MC OAD VIA DOORNFONTEIN T-JU DAD TO PERDEPLAAS FOR 03KI	NCTION MODIMOLLE/MELKRIVI	L AT WITKLIP,U-TURN BACK ON THE ER,TURN TO MELKRIVIER,PASS THE GRAVEL ROAD,TURN LEFT AND
 1) AOLPLPRE14 3	160 2) Jonas Kwena Makhafola 7	710314551808 3) Box 234, Ga - Le LEBOWAKGOM	edwaba, Capricorn, 0781 O TAXI OWNERS ASSOCIATION
4) LLPLOLB7374	Additional Authority	5) 1 x 13 (Seating)	
6)			
		Gazette Number:	APRIL2017 (26 Apr 2017)
7.1.) Proposed Li 7.1.1.) Minibus ta		Gazette Number:	APRIL2017 (26 Apr 2017)
7.1.1.) Minibus ta 7.1.1.1. Lebowak	axi-type service	rigin), polokwane pick `n pay taxi ra	
7.1.1.) Minibus ta 7.1.1.1. Lebowak BRCLP1	axi-type service gomo (Lepelle-Nkumpi Rural) (Or	rigin), polokwane pick `n pay taxi ra	
7.1.1.) Minibus ta 7.1.1.1. Lebowak BRCLP1 FORWAL FROM L POLOKV CARRY, F VIA ME GOVERI CHUENE	axi-type service gomo (Lepelle-Nkumpi Rural) (Or 312(52097V520AJX10047793)RC RD JOURNEY EBOWAKGOMO UNIT A & B DIS VANE DISTRICT CAPRICORN VI POLOKWANE / BURGERSFOR ETROPOLITAN PLAZA SHOPPIN MENT PREMISES, NPDC, MEC	rigin), polokwane pick `n pay taxi ra DUTE 1. TRICT CAPRICORN TO POLOKV IA PHUTI'S FUNERAL PARLOUR T ROAD, STAANPLAAS, (ALTEF IG CENTRE, JANE FURSE / POL RESIDENCE, SEPANAPUDI VILI E, THOGWANENG VILLAGE, FYI	ank (Pietersburg) (Destination) - VANE PICK 'N PAY TAXI RANK IN R, BRAMLEY BRIDGE, METRO CASH & RNATIVELY FROM LEBOWAKGOMO UNIT OKWANE ROAD, CAPRICORN DISTRICT
7.1.1.) Minibus ta 7.1.1.1. Lebowak BRCLP1 FORWAI FROM LI POLOKV CARRY, F VIA ME GOVERI CHUENE STREET	axi-type service gomo (Lepelle-Nkumpi Rural) (Or 312(52097V520AJX10047793)RC RD JOURNEY EBOWAKGOMO UNIT A & B DIS VANE DISTRICT CAPRICORN VI POLOKWANE / BURGERSFOR ETROPOLITAN PLAZA SHOPPIN MENT PREMISES, NPDC, MEC ESPOORT, GA CHUENE VILLAG	rigin), polokwane pick `n pay taxi ra DUTE 1. STRICT CAPRICORN TO POLOKV IA PHUTI'S FUNERAL PARLOUR T ROAD, STAANPLAAS, (ALTEF IG CENTRE, JANE FURSE / POL RESIDENCE, SEPANAPUDI VILI E, THOGWANENG VILLAGE, FYI XI RANK.	ank (Pietersburg) (Destination) - VANE PICK 'N PAY TAXI RANK IN R, BRAMLEY BRIDGE, METRO CASH & RNATIVELY FROM LEBOWAKGOMO UNIT OKWANE ROAD, CAPRICORN DISTRICT LAGE,) MANGLEMANG,
7.1.1.) Minibus ta 7.1.1.1. Lebowak BRCLP1 FORWAL FROM LI POLOKV CARRY, F VIA ME GOVERI CHUENE STREET RETURN	axi-type service gomo (Lepelle-Nkumpi Rural) (Or 312(52097V520AJX10047793)RC RD JOURNEY EBOWAKGOMO UNIT A & B DIS VANE DISTRICT CAPRICORN VI POLOKWANE / BURGERSFOR ETROPOLITAN PLAZA SHOPPIN NMENT PREMISES, NPDC, MEC ESPOORT, GA CHUENE VILLAG ; POLOKWANE PICK 'N PAY TA J JOURNEY: VIA THE FORWARE	rigin), polokwane pick `n pay taxi ra DUTE 1. TRICT CAPRICORN TO POLOKV IA PHUTI'S FUNERAL PARLOUR T ROAD, STAANPLAAS, (ALTEF IG CENTRE, JANE FURSE / POL RESIDENCE, SEPANAPUDI VILI E, THOGWANENG VILLAGE, FYI XI RANK. D ROUTE IN REVERSE.	ank (Pietersburg) (Destination) - VANE PICK 'N PAY TAXI RANK IN R, BRAMLEY BRIDGE, METRO CASH & RNATIVELY FROM LEBOWAKGOMO UNIT OKWANE ROAD, CAPRICORN DISTRICT LAGE,) MANGLEMANG,

7.1.1.2. Lebowakgomo (Lepelle-Nkumpi Rural) (Origin), Mathibela/Groothoek (Lepelle-Nkumpi Rural) (Destination) -BRCLP1313(52097V5208A300047794)ROUTE 2.

FORWARD JOURNEY

FROM LEBOWAKGOMO UNIT A DISTRICT CAPRICORN TO MATHIBELA VILLAGE TAXI RANK AND GROOTHOEK HOSPITAL DISTRICT CAPRICORN VIA: PADI GARAGE, MOHLAPA GARAGE, LEBOWAKGOMO HOSPITAL, SPECON, LEBOWAKGOMO COMMERCIAL SCHOOL, SJ VAN DER MERWE TECHNICAL HIGH SCHOOL, LEBOWAKGOMO METROPOLITAN SHOPPING COMPLEX, LEBOWAKGOMO UNIT F & B, MAKOTSE VILLAGE, MOTANTANYANE VILLAGE, LEDWABA VILLAGE, DITENENG VILLAGE, MATOME VILLAGE, GA RAKGWATHA VILLAGE, MATHIBELA VILLAGE AND GROOTHOEK HOSPITAL.

RETURN JOURNEY: VIA THE FORWARD ROUTE IN REVERSE.

SUBJECT TO HE CONDITION THAT PASSENGERS MAY BE LOADED AND OFFLOADED ALONG THE ROUTE.

7.1.1.3. Lebowakgomo (Lepelle-Nkumpi Rural) (Origin), Boyne/Moria (Polokwane Rural) (Destination) -BRCLP33991(52097V520AL610163527)ROUTE 4

FORWARD JOURNEY

FROM LEBOWAKGOMO ZONE F(SHOPRITE) TAXI RANK USING PARLIAMENT OFFICES ROAD, SEPANAPUDI VILLAGE, TURN LEFT TO JOIN THE BURGERSFORT-POLOKWANE ROAD VIA CHUENE VILLAGE, TURN RIGHT TO JOIN THE D40-40 ROAD VIA MAJA, MATOBOLE, MOTHIBA, GA-THABA, MMAKATA, DIHLOPHANENG, TURN RIGHT TO SEBJENG, MAROBO, RAMPHERI, TSHEBELA, MAMATSHA, MANKGAILE AND MOUNTAIN VIEW VILLAGES TO St. ENGENAS ZCC AND ZCC MORIA BOYNE.

RETURN JOURNEY VIA THE SAME ROUTE IN REVERSE

SUBJECT TO THE CONDITION THAT NO PASSENGERS MAY BE LOADED AND OFF-LOADED BETWEEN LEBOWAKGOMO AND BOYNE ON THE FORWARD JOURNEY.

ALTERNATIVE ROUTE

FORWAD JOURNEY

FROM LEBOWAKGOMO ZONE A TAXI RANK, TURN RIGHT TO BRAMLEY BRIDGE, TURN LEFT TO METRO MOGODI TO JOIN THE BURGERSFORT-POLOKWANE ROAD VIA MANGLEMANG, MOLAPONG, TO CHUENESPOORT AND TURN RIGHT TO JOIN THE D40-40 ROAD VIA MAJA, MATOBOLE, MOTHIBA, GA-THABA, MMAKATA, DIHLOPHANENG, TURN RIGHT TO SEBJENG, MAROBO, RAMPHERI, TSHEBELA, MAMATSHA, MANKGAILE, AND MOUTAIN VIEW VILLAGES TO St.ENGENAS ZCC AND ZCC MORIA BOYNE.

RETURN JOURNEY VIA THE SAME ROUTE IN REVERSE

SUBJECT TO THE CONDITION THAT NO PASSENGERS MAY BE LOADED AND OFF-LOADED BETWEEN BOYNE AND LEBOWAKGOMO ZONE A ON THE RETURN JOURNEY.

7.1.1.4. Lebowakgomo (Lepelle-Nkumpi Rural) (Origin), Mall of the North taxi rank (polokwane) (Destination) -BRCLP005670(52097V520B5T10169907)ROUTE 5

FORWARD JOURNEY

FROM LEBOWA-KGOMO USING ROAD R37 JOINING CHURCH STREET PROCEED TO PICK AND PAY TAXI RANK(OFF-LOADING), TURN INTO CHURCH STREET, TURN LEFT INTO JORISSEN STREET,TURN LEFT INTO MUNNIK EVENUE(GIYANE ROAD)AND PROCEED INTO MALL OF THE NORTH TAXI RANK.

ALTERNATIVE ROUTE FROM LEBOWA-KGOMO TO MALL OF THE NORTH.

FROM LEBOWA-KGOMO USING ROAD R37 TURN RIGHT INTO ROAD R81(N1 PRETORIA)TURN RIGHT INTO MUNNIK AVENUE AND PROCEED TO MALL OF THE NORTH.

RETURN JOURNEY TO (LEBOWA-KGOMO)

FROM MALL OF THE NORTH TAXI RANK, TURN RIGHT INTO MUNNIK AVENUE, TURN LEFT INTO NI ROAD PROCEED AND TURN LEFT INTO ROAD R37, PROCEED TO THOGWANENG, STAANPLAAS, MANGLEMANG, TURN RIGHT INTO METRO ROAD AND TURN RIGHT INTO PRAMLEY AND PROCEED TO LEBOWA-KGOMO TAXI RANK.

RETURN JOURNEY TO (PICK AND PAY)

FROM MALL OF THE NORTH TAXI RANK TURN INTO MUNNIK AVENUE, TURN RIGHT INTO JORISSEN STREET, TURN RIGHT INTO CHURCH STREET PROCEED TO PICK AND PAY TAXI RANK

NO LOADING AND OFF-LOADING ALONG THE WAY

7.1.1.5. Lebowakgomo (Lepelle-Nkumpi Rural) (Origin), Atok (Fetakgomo Rural) (Destination) -BRCLP91093(52097V5208YC10201312)ROUTE 3

FORWARD JOURNEY

FROM LEBOWAKGOMO ZONE A TAXI RANK, TURN TO BRAMLEY BRIDGE. TURN LEFT TO METRO MOGODI AND TURN RIGHT TO JOIN THE BURGERSFORT ROAD AND PROCEED STRAIGHT TO PODUNGWANE ZCC AND PODUNGWANE ST ENGENAS(DROP/PICK-UP),LEPOROGONG AND PROCEED TO ATOK TAXI RANK.OFF-LOADING AND LOADING.

RETURN JOURNEY VIA THE SAME ROUTE IN REVERSE.

ALTERNATIVE

FROM LEBOWAKGOMO ZONE F(SHOPRITE)TURN RIGHT AT THE ROBOT TO S.J VAN DER MERWE SCHOOL,LEBOWAKGOMO HOSPITAL,LEBOWAKGOMO ZONE A, BRAMLEY BRIDGE. TURN LEFT TO METRO MOGODI AND TURN RIGHT TO JOIN THE BURGERSFORT ROAD AND PROCEED STRAIGHT TO PODUNGWANE ZCC AND PODUNGWANE ST ENGENAS(DROP/PICK-UP),LEPOROGONG AND PROCEED TO ATOK TAXI RANK.OFF-LOADING AND LOADING.

RETURN JOURNEY VIA THE SAME ROUTE IN REVERSE.

7.1.1.6. Lebowakgomo Zone A and Zone F (Origin), Mokopane (Destination) - BRCLP001320(5100UI5100S110220789)ROUTE 6

FORWARD JOURNEY

FROM LEBOWAKGOMO ZONE A AND ZONE F TAXI RANK TO MOKOPANE TAXI RANK, USING PADI GARAGE, MOHLAPA GARAGE, LEBOWAKGOMO HOSPITAL, SPECON, WATERBERG FET COLLEGE, S.J VAN DER MERWE TECHNICAL HIGH SCHOOL, METROPOLITAN SHOPPING COMPLEX, LEBOWAKGOMO UNIT F & UNIT B, MAKOTSE VILLAGE, MOTANTANYANA VILLAGE, GA-LEDWABA VILLAGE, DITENENG VILLAGE, MATOME VILLAGE, GA-RAKGWATHA VILLAGE, MATHIBELA VILLAGE, GROOTHOEK HOSPITAL, R518 ROAD TO MOKOPANE, VAN RIEBECK STREET, HOOG STREET, MANDELA DRIVE, CALTEX GARAGE, JOIN MANDELA DRIVE, RUITERWEG TO OK TAXI RANK.

RETURN JOURNEY VIA THE SAME ROUTE IN REVERSE.

SUBJECT TO THE CONDITION THAT PASSENGERS BE LOADED AND OFF-LOADED ON THE FORWARD AND RETURN JOURNEY.

7.2.) Current List of Routes

- 7.2.1.) Minibus taxi-type service
- 7.2.1.1. Lebowakgomo (Lepelle-Nkumpi Rural) (Origin), polokwane pick `n pay taxi rank (Pietersburg) (Destination) -BRCLP1312(52097V520AJX10047793)ROUTE 1.

FORWARD JOURNEY

FROM LEBOWAKGOMO UNIT A & B DISTRICT CAPRICORN TO POLOKWANE PICK 'N PAY TAXI RANK IN POLOKWANE DISTRICT CAPRICORN VIA PHUTI'S FUNERAL PARLOUR, BRAMLEY BRIDGE, METRO CASH & CARRY, POLOKWANE / BURGERSFORT ROAD, STAANPLAAS, (ALTERNATIVELY FROM LEBOWAKGOMO UNIT F VIA METROPOLITAN PLAZA SHOPPING CENTRE, JANE FURSE / POLOKWANE ROAD, CAPRICORN DISTRICT GOVERNMENT PREMISES, NPDC, MEC RESIDENCE, SEPANAPUDI VILLAGE,) MANGLEMANG, CHUENESPOORT, GA CHUENE VILLAGE, THOGWANENG VILLAGE, FYNBOS, POLOKWANE CITY VIA CHURCH STREET, POLOKWANE PICK 'N PAY TAXI RANK.

RETURN JOURNEY: VIA THE FORWARD ROUTE IN REVERSE.

SUBJECT TO THE CONDITION THAT PASSENGERS MAY BE LOADED AND OFFLOADED ALONG THE ROUTE.

7.2.1.2. Lebowakgomo (Lepelle-Nkumpi Rural) (Origin), Mathibela/Groothoek (Lepelle-Nkumpi Rural) (Destination) -BRCLP1313(52097V5208A300047794)ROUTE 2.

FORWARD JOURNEY

FROM LEBOWAKGOMO UNIT A DISTRICT CAPRICORN TO MATHIBELA VILLAGE TAXI RANK AND GROOTHOEK HOSPITAL DISTRICT CAPRICORN VIA: PADI GARAGE, MOHLAPA GARAGE, LEBOWAKGOMO HOSPITAL, SPECON, LEBOWAKGOMO COMMERCIAL SCHOOL, SJ VAN DER MERWE TECHNICAL HIGH SCHOOL,

LEBOWAKGOMO METROPOLITAN SHOPPING COMPLEX, LEBOWAKGOMO UNIT F & B, MAKOTSE VILLAGE, MOTANTANYANE VILLAGE, LEDWABA VILLAGE, DITENENG VILLAGE, MATOME VILLAGE, GA RAKGWATHA VILLAGE, MATHIBELA VILLAGE AND GROOTHOEK HOSPITAL.

RETURN JOURNEY: VIA THE FORWARD ROUTE IN REVERSE.

SUBJECT TO HE CONDITION THAT PASSENGERS MAY BE LOADED AND OFFLOADED ALONG THE ROUTE.

7.2.1.3. Lebowakgomo (Lepelle-Nkumpi Rural) (Origin), Atok (Fetakgomo Rural) (Destination) -BRCLP91093(52097V5208YC10201312)ROUTE 3

FORWARD JOURNEY

FROM LEBOWAKGOMO ZONE A TAXI RANK , TURN TO BRAMLEY BRIDGE. TURN LEFT TO METRO MOGODI AND TURN RIGHT TO JOIN THE BURGERSFORT ROAD AND PROCEED STRAIGHT TO PODUNGWANE ZCC AND PODUNGWANE ST ENGENAS(DROP/PICK-UP),LEPOROGONG AND PROCEED TO ATOK TAXI RANK.OFF-LOADING AND LOADING.

RETURN JOURNEY VIA THE SAME ROUTE IN REVERSE.

ALTERNATIVE

FROM LEBOWAKGOMO ZONE F(SHOPRITE)TURN RIGHT AT THE ROBOT TO S.J VAN DER MERWE SCHOOL,LEBOWAKGOMO HOSPITAL,LEBOWAKGOMO ZONE A, BRAMLEY BRIDGE. TURN LEFT TO METRO MOGODI AND TURN RIGHT TO JOIN THE BURGERSFORT ROAD AND PROCEED STRAIGHT TO PODUNGWANE ZCC AND PODUNGWANE ST ENGENAS(DROP/PICK-UP),LEPOROGONG AND PROCEED TO ATOK TAXI RANK.OFF-LOADING AND LOADING.

RETURN JOURNEY VIA THE SAME ROUTE IN REVERSE.

1) AOLPLPRE14160 2) SIJAGA TRADING ENTERPF 5 2007/128330/23	RISE CC 3) P O BOX 29476, SOMAROBOGO, SOMAROBOGO, 1023	
4) not available New OL	5) 1 x 39 (Seating)	
6)	Gazette Number: APRIL2017 (26 Apr 2017)	
7.1.) Proposed List of Routes7.1.1.) Scholar Transport		
 7.1.1.1. Ellisras (Ellisras) (Origin), Ellisras (Ellisras) (Destination) - SOMAR00988(1201KK1201KK00248122)SOUTPAN FARM TO TIELELO SECONDARY SCHOOL. STARING TIME: 07H30 MONITORING TIME: 07H00 KNOCK OFF TIME: 14H30 PICK UP TIME: 15H00 DURATION : 01/07/2016 TO 30/06/2019 		
BERGKAMP PROCEED ON THE TARRED R	RAVEL ROAD PROCEED TO DOORNLAAGTE,VIA SKILPAD AND OAD TOWARDS LEPHALALE,TURN LEFT AT THE ARAPONG AND PROCEED UNTIL AT TIELELO SECONDARY SCHOOL.	
	IOOL,PROCEED UNTIL AT THE CROSS ROADS,TURN LEFT TURN RIGHT TO STEENBOKPAN VIA DOORNLAAGTE,SKILPAD AND	
	/OGUDI 3) P.O BOX 526, LEFALANE, SEKHUKHUNE, 0741 Apel	
6 6106270707085	Taxi Association	
4) not available New OL	5) 1 x 22 (Seating)	
6)	Gazette Number: APRIL2017 (26 Apr 2017)	
7.1.) Proposed List of Routes7.1.1.) Organised group		
7.1.1.1. Apel (Fetakgomo Rural) (Origin), Apel (Fetakg	omo Rural) (Destination) - MAMOGUDI 44(1208YE1208YE00248133)	
	140	

THE CONVEYANCE OF THE ORGANISED GROUP AND THEIR PERSONAL BELONGINGS FROM STAND NO: 045 MOHLALETSE FETAKGOMO MUNICIPALITY IN LIMPOPO PROVINCE TO PLACES WITHIN THE BOUNDARY OF SOUTH AFRICA, SUBJECT TO THE CONDITIONS THAT NO PASSANGERS MAY BE PICKED ALONG THE ROAD SUCH GROUP MAY BE TRANSPORTED FOR THE FOLLOWING OCCASIONS:

- 1. SOCIAL CLUBS.
- 2. WEDDINGS.
- 3. FUNERALS.
- 4. CHURCH SERVICES.
- 5. TRADITIONAL CEREMONIES OR SERVICES.
- 6. EDUCATIONAL SERVICES.
- 7. POLOTICAL ORGANISATIONS.
- 8. PRIVATE/GOVERNMENTAL ORGANISATIONS.
- 9. ANY ORGANISED GROUP FOR ECONOMIC, SOCIAL, COMMUNITY, OR ELECTORAL PURPOSES RO SERVICES.
- 10. SPORTS ACTIVITIES OR ANY OTHER SIMILAR ACTIVITIES OF ORGANISED ENTERTAINMENT OR CREATION.

1) AOLPLPRE14161 7	2) LUFUNO ELISABETH TSHIKOVHI 6103160145088	3) BOX 1028, LWA	AMONDO, VHEMBE, 0985
4) not available	New OL	5) 1 x 15 (Seating)	
6)		Gazette Number:	APRIL2017 (26 Apr 2017)
7.1.) Proposed List o 7.1.1.) Scholar Tran			
7.1.1.1. Lwamondo ((Thohoyandou Rural) (Origin), Lwamondo (Thohoyandou Rural)	(Destination) - TSHIKOVHI LE

TRANSPORT SERVICE(1208LT1208LT00248134)CONVEYANCE OF SCHOLARS FROM TSHAKHUMA TO SIBASA VIA PUNDAMARIA ROAD PIKCING SCHOLARS AT TSHAKHUMA,TSIANDA,HA-MUTSHA,TSHIFULANANI,MVELAPHANDA,ZWAVHAVHILI,TSHISAULU,SHAYANDIMAAN D BACK TO THE MAIN ROAD.LEANERS ARE DROPED TO THEIR RESPECTIVE SCHOOLS.BACK HOME THE SAME ROUTE DELIVERED TO THEIR HOME STREETS FOR SECURITY REASONS. ROUTE TWO ORGANISED CONVEYANCE OF ORGANISED GROUP FROM POINTS WITHIN VHEMBE DISTRICT TO PLACES WITHIN THE REPUBLIC OF SOUTH AFRICA AND RETURN BACK TO WHERE THE PARTY WAS PICKED WITH SOLE MUTUAL PURPOSE OF ATTENDING EVENTS LIKE WEDDING,FUNERALS,SCHOOL TRIPS, SOCCER OTHER EVENTS.

1) AOLPLPRE14165	2) MABITLENG PHINEAS MALATJI	3) BOX 870, FAUNA PARK, CAPRICORN, 0787
6	6508295305086	Mankweng Taxi Association
4) LLPLOLB9487	Additional Authority	5) 1 x 15 (Seating)
6)		Gazette Number: APRIL2017 (26 Apr 2017)

7.1.) Proposed List of Routes

7.1.1.1. Dikgale/Mantheding (Polokwane Rural) (Origin), Indian centre Polokwane (Pietersburg) (Destination) brclp0717(5208GA520AJY00048373)ROUTE ONE

FROM DIKGALE VILLAGETAXI RANK DISTRICT CAPRICORN TO POLOKWANE PICK N PAY TAXI RANK, POLOKWANE CITY DISTRICT CAPRICORN VIA MAROBALA TAXI RANK, MAKGOBA, ZZ2 GA-MAPONTO, TITIBE, DIKGOPHENG, KGWARENG, MOKGOPO, MASELAPHALENG, MANTHEDING, MADIGA, SEBAYENG TAXI RANK, SEBAYENG TOWN, SEGOPYE VILLAGE, POTSE TAXI RANK, MEHLAKONG, VAN VUURNEN, MOSHATE, NTSIMA, PHEPELE, SEFATENG, PHIRIKOLOBE, MAPHOTO, KGOKONG, RAMOSHAI, KANE TJALE, HOUTBOSDORP ROAD KAMA, MATSIE, MOTHOLO, MAMOTINTANE, SYFERKUIL, MANKWENG UNIT C, MANKWENG MAGISTRATE OFFICES, UNIVERSITY OF LIMPOPO AND RETUN VIA TURFLOOP, SOLOMONDALE, MANTHEDING MAPONDO, MMAROBALA AND PROCEED TO POLOKWANE VIA SOLOMONDALETAXI RANK, TURFLOOP/SOLOMONDALE ROAD R526, MAKOTOPONG GA MAMABOLO TAXI RANK, GA BABY, STASENG, MOKWANSHENG, MOTHIMAKO, GA-MALATJI, MAKGWARENG, GA-MOTHIBA, NOBODY: ALTERNATIVE: MAKOTOPONG T/JUNCTION, KOTISHENG T/JUNCTION, BOLOVIA LODGE, BEN DAO GARAGE, POLOKWANE - MUNNIK AVENUE, JORISSEN STREET, POLOKWANE PICK N PAY TAXI RANK, CHURCH STREET EXCELSIOR STREET, LANDROS MAREE STREET, LADANNA, VELDPAD STREET, SABC, SAB, POLOKWANE INTERNATIONAL AIRPORT AND RETURN VIA PLEIN STREET, POLOKWANE PICK N PAY TAXI RANK.

RETURN JOURNEY: VIA THE FORWARD JOURNEY IN REVERSE

^{7.1.1.)} Minibus taxi-type service

CONDITIONS AND RESTRICTIONS: SUBJECT TO THE CONDITIONS THAT PASSENGERS MAY BE LOADEDAND OFFLOADED ALONG THE ROUTE FROM DIKGALE TO POLOKWANE PICK N PAY TAXI RANK BUT SUBJECT TO THE RESTRICTION THAT NO PASSENGERS BE LOADED BETWEEN POLOKWANE PICK AND PAY TAXI AND POLOKWANE INTERNATIONAL AIRPORT, POLOKWANE PROVINCIAL HOSPITAL AND POLOKWANE PICK AND PAY TAXI RANK

7.1.1.2. Boyne (Polokwane Rural) (Origin), polokwane pick `n pay taxi rank (Pietersburg) (Destination) -Brclp0718(520997520AJX00048374)ROUTE TWO

FROM BOYNE VILLAGE TAXI RANK, DISTRICT CAPRICORN TO POLOKWANE PICK AND PAY TAXI RANK, POLOKWANE DISTRICT CAPRICORN VIA R71, VIKING, THABAKGONE, BADIMONG, MALESA, MENTZ, MAMABOLO VILLAGE, MOSHATE DISTRICTCAPRICORN VIA KOMANENG TAXI RANK MASELAPHALENG VILLAGE, TSWARE TAXI RANK, SELELENG, MAILULA MOROPO, MALAHLELA, KGWARA, MAMPHAKA, SPITSKOP, THUNE, MONGWARENG, MONYOANENG, KOMANENG, R71, MAKANYE CROSS, MANKWENG UNIVERSITY OF LIMPOPO, MOTHAPO VILLAGE, MAGOWA TAXI RANK, HORO, TJATJANENG, MOSHATE, PHUTI, PHOMOLONG, MAKGWARENG, NOKO, RAMOGALE, THOKA, TINTIS, SCORE SUPERMARKET TAXI RANK, HOUTBOSDORP, MANKWENG HOSPITAL, MAGISTRATE OFFICES, R71 VIA MAKANYE, NOBODYVILLAGE, MATHIBASKRAAL, RAMATHLODI PARK, DALMADA, PEPPS, SAVANNA, THABO MBEKI STREET, CHURCH STREET, POLOKWANE PIK AND PAY TAXI RANK

RETURN: JOURNEY: VIA THE FORWARD ROUTE IN REVERSE

CONDITIONS AND RESTRICTIONS: SUBJECT TO THE CONDITION THAT PASSENGERS MAY BE LOADED AND OFFLOADED ALONG THE ENTIRE ROUTE

7.1.1.3. polokwane pick `n pay taxi rank (Pietersburg) (Origin), Tzaneen (Tzaneen) (Destination) brclp0719(520AJX5208Q010048376)ROUTE THREE

FROM POLOKWANE PICK N PAY TAXI RANK, POLOKWANE DISTRICT CAPRICORN TO TZANEEN PICK N PAY MALL, TZANNEN TOWN DISTRICT MOPANI VIA CHURCH STREET, GROBLER STREET, R71 AND/OR R528, HAENETZBURG, TZANEEN UP TO NUMBER3020 AGATHA STREET, PICK N PAY MALL

RETURN JOURNEY: VIA THE FORWARD TRIP IN REVERSE

SUBJECT TO THE RESTRICTION NO PASSENGERS BE LOADED AND OFFLOADED ALONG R71 AND/ORR528 EXCEPT AT HAENETZBURG, WHERE PASSENGERS MAY ONLY BE OFFLOADED.

7.1.1.4. Dikgale/Mantheding (Polokwane Rural) (Origin), Mall of the North taxi rank (polokwane) (Destination) -BRCLP102030(5208GA520B5T00169954)ROUTE FOUR

FROM GA-DIKGALE VILLAGE AND SURROUNDING AREAS USING ROAD R81 TO MALL OF THE NORTH.

RETURN JOURNEY VIA THE SAME ROUTE IN REVERSE

ALTERNATIVE ROUTE

FROM DIKGALE/MANTHEDING, BOLIVIA LODGE, THORNHILL PROCEED WITH MUNNIK AVENUE, TURN RIGHT INTO JORISSEN STREET TURN RIGHT INTO CHURCH STREET OFF-LOADING AT PICK AND PAY.

RETURN JOUERNEY VIA THE SAME ROUTE IN REVERSE

ALTERNATIVE ROUTE

FROM PICK AND PAY TAXI RANK, PROCEED WITH CHURCH STREET, TURN RIGHT INTO EXCELSIOR STREET TURN LEFT INTO MARKET STREET, PROCEED WITH WITKLIP STREET TO LADANNA, TURN RIGHT INTO VERMUKULEIT STREET, TURN LEFT INTO LANDROS MARE STREET, TURN LEFT INTO POLOKWANE INTERNATIONAL AIRPORT(OFF-LOADING ONLY)SAB(OFF-LOADING ONLY), TURN RIGHT INTO VELDSPAAT STREET TURN LEFT INTO MUNNIK AVENUE, TURN LEFT INTO MALL OF THE NORTH, LOADING AND OFF-LOADING AND PROCEED TO DIKGALE/MANTHEDING.

4.2

4.1

FROM MANKWENG, GA-MOTHIBA, GA-MOTHAPO, NOBODY JOINING ROAD R71, DALMADA, ONWVERWARGHT, RAMAHLODI PARK, MYNGENOEGEN AREA AND PROCEED TO MALL OF THE NORTH VIA NI. RETURN JOURNEY VIA THE SAME ROUTE IN REVERSE

7.2.) Current List of Routes

7.2.1.) Minibus taxi-type service

7.2.1.1. Boyne (Polokwane Rural) (Origin), polokwane pick `n pay taxi rank (Pietersburg) (Destination) -Brclp0718(520997520AJX00048374)ROUTE TWO

FROM BOYNE VILLAGE TAXI RANK, DISTRICT CAPRICORN TO POLOKWANE PICK AND PAY TAXI RANK, POLOKWANE DISTRICT CAPRICORN VIA R71, VIKING, THABAKGONE, BADIMONG, MALESA, MENTZ, MAMABOLO VILLAGE, MOSHATE DISTRICTCAPRICORN VIA KOMANENG TAXI RANK MASELAPHALENG VILLAGE, TSWARE TAXI RANK, SELELENG, MAILULA MOROPO, MALAHLELA, KGWARA, MAMPHAKA, SPITSKOP, THUNE, MONGWARENG, MONYOANENG, KOMANENG, R71, MAKANYE CROSS, MANKWENG UNIVERSITY OF LIMPOPO, MOTHAPO VILLAGE, MAGOWA TAXI RANK, HORO, TJATJANENG, MOSHATE, PHUTI, PHOMOLONG, MAKGWARENG, NOKO, RAMOGALE, THOKA, TINTIS, SCORE SUPERMARKET TAXI RANK, HOUTBOSDORP, MANKWENG HOSPITAL, MAGISTRATE OFFICES, R71 VIA MAKANYE, NOBODYVILLAGE, MATHIBASKRAAL, RAMATHLODI PARK, DALMADA, PEPPS, SAVANNA, THABO MBEKI STREET, CHURCH STREET, POLOKWANE PIK AND PAY TAXI RANK

RETURN: JOURNEY: VIA THE FORWARD ROUTE IN REVERSE

CONDITIONS AND RESTRICTIONS: SUBJECT TO THE CONDITION THAT PASSENGERS MAY BE LOADED AND OFFLOADED ALONG THE ENTIRE ROUTE

7.2.1.2. polokwane pick `n pay taxi rank (Pietersburg) (Origin), Tzaneen (Tzaneen) (Destination) brclp0719(520AJX5208Q010048376)ROUTE THREE

FROM POLOKWANE PICK N PAY TAXI RANK, POLOKWANE DISTRICT CAPRICORN TO TZANEEN PICK N PAY MALL, TZANNEN TOWN DISTRICT MOPANI VIA CHURCH STREET, GROBLER STREET, R71 AND/OR R528, HAENETZBURG, TZANEEN UP TO NUMBER3020 AGATHA STREET, PICK N PAY MALL

RETURN JOURNEY: VIA THE FORWARD TRIP IN REVERSE

SUBJECT TO THE RESTRICTION NO PASSENGERS BE LOADED AND OFFLOADED ALONG R71 AND/ORR528 EXCEPT AT HAENETZBURG, WHERE PASSENGERS MAY ONLY BE OFFLOADED.

- 1) AOLPLPRE14165 2) MADIMA JOHANNES MAROBELA 7 5309075232082
- 4) LLPLOLB8570 Replacement of Vehicle
- 6)

3) P O BOX 380, LENYENYE, MOPANI, 0857 Greater Tzaneen Taxi Association
5) 1 x 22 (Seating)

Gazette Number: APRIL2017 (26 Apr 2017)

7.1.) Proposed List of Routes

- 7.1.1.) Minibus taxi-type service
- 7.1.1.1. Lenyenye (Tzaneen) (Origin), Metz (Greater Tzaneen Rural) (Destination) -Brclp0751(5209A95209WZ00048501)ROUTE TWO

FORWARD JOURNEY

FROM LENYENYE TOWNSHIP TAXI RANK MOPANI DISTRICT TO METZ TAXI RANK MOPANI DISTRICT VIA: RITA, MHANGWENI, SKORORO, BURGERSDORP, OFCOLACO, METZ TAXI RANK,

RETURN JOURNEY VIA THE SAME ROUTE IN REVERSE.

SUBJECT TO THE CONDITIONS THAT PASSENGERS MAY BE LOADED AND OFFLOADED ALONG THE ENTIRE ROUTE.

7.1.1.2. Masoma (Greater Tzaneen Rural) (Origin), Tzaneen (Destination) - brclp0754(520ALK5100L700048505)ROUTE FIVE

FORWARD JOURNEY

FROM MASOMA TAXI RANK MOPANI DISTRICT TO TZANEEN TAXI RANK MOPANI DISTRICT VIA: MOGAPENG, SHILUVANE HOSPITAL, PARARE VILLAGE, CN PHATUDI HOSPITAL, MAAKE ROYAL KRAAL, SUNNYSIDE, TICKELINE, THLALAMPSA, RITA, LENYENYE TOWNSHIP, USING MOGOBOYA ROAD, LEOLO VILLAGE TO TZANEEN TAXI RANK.

RETURN JOURNEY VIA THE SAME ROUTE IN REVERSE.

SUBJECT TO THE CONDITIONS THAT PASSENGERS MAY BE LOADED AND OFFLOADED ALONG THE ENTIRE ROUTE.

3) 19 SWANEPOEL STREET, BELABELA,

Gazette Number: APRIL2017 (26 Apr 2017)

WATERBERG, 0480

5) 2 x 65 (Seating)

- 1) AOLPLPRE14166 2) JOEL MOLEFE NTLOANA 2 6404095847081
 - 6404095847081 ot available New OL
- not available
- 6)
- 7.1.) Proposed List of Routes
- 7.1.1.) Bus-type-service
- 7.1.1.1. Warmbad (Origin), Warmbad (Warmbad) (Destination) NTLO5510(1100M61201KC00248160)ROUTE 1: THE CONVEYANCE OF PERSONS ON A PARTICULAR BUS ROUTE FROM BELA-BELA TO LEBOTLOANE AS FROM MONDAY TO SATERDAY.

TIME TABLE: DEPARTURE TIME: FROM BELA-BELA 17H15 TO RADIUM 17H35 FROM RADIUM 17H35 TO MASAKHANE 17H40 FROM MASAKHANE 17H40 TO CYFERSKUIL 17H45 FROM CYFERSKUIL 17H45 TO VOYENTIN 17H55 FROM VOYENTIN 17H55 TO SWAARTBOOM 18H00 FROM SWAARTBOOM 18H00 TO DIPETLOANE 18H05 FROM DIPETLOANE 18H05 TO NGOBI 18H15 FROM NGOBI 18H15 TO TRANSACTIE 18H20 FROM TRANSACIE 18H20 TO SLAGBOOM 18H25 FROM SLAGBOOM 18H25 TO MMUKUBYANE 18H30 FROM MMUKUBYANE 18H30 TO LEBOTLOANE/LYTTLE 18H40

RETURN:

FROM LEBOTLOANE/LYTTLE 05H30 TO MMUKUBYANE 05H40 FROM MMUKUBYANE 05H40 TO SLAGBOOM 05H45 FROM SLAGBOOM 05H45 TO TRANSACTIE 05H50 FROM TRANSACTIE 05H50 TO NGOBI 05H55 FROM NGOBI 05H55 TO DIPETLOANE 06H05 FROM DIPETLOANE 06H05 TO SWAARTBOOM 06H10 FROM SWAARTBOOM 06H10 TO VOYENTIN 06H15 FROM VOYENTIN 06H15 TO CYFERSKUIL 06H25 FROM CYFERSKUIL 06H25 TO MASAKHANE 06H30 FROM MASAKHANE 06H30 TO RADIUM 06H35 FROM RADIUM 06H35 TO BELA-BELA 06H55.

ROUTE 2:

BELA-BELA TO PANKOP: DEPARTURE TIME: FROM BELA-BELA 16H00 TO KATJIBANE 16H20 FROM KATJIBANE 16H20 TO GA-SEABE 16H30 FROM GA-SEABE 16H30 TO NOKANENG 16H40 FROM NOKANENG 16H40 TO MAHARENG 16H45 FROM MAHARENG 16H45 TO DIEREFENG 16H50 FROM DIEREFENG 16H50 TO MMAMETLHAKE 16H55 FROM MMAMETLHAKE 16H55 TO PHAKE 1 17H05 FROM PHAKE 1 17H05 TO PHAKE 2 17H10 FROM PHAKE 2 17H10 TO PHAKE 3 17H15 FROM PHAKE 3 17H15 TO PANKOP 17H20

RETURN TRIP:

FROM PANKOP 05H00 TO PHAKE 3 05H10 FROM PHAKE 3 05H10 TO PHAKE 2 05H15 FROM PHAKE 2 05H15 TO PHAKE 1 05H20 FROM PHAKE 1 05H20 TO MMAMETLHAKE 05H30 FROM MMAMETLHAKE 05H30 TO DIEREFENG 05H35 FROM DIEREFENG 05H35 TO MAHARENG 05H40 FROM MAHARENG 05H40 TO NOKANENG 05H45 FROM NOKANENG 05H45 TO GA-SEABE 05H55 FROM GA-SEABE 05H55 TO KATJIBANE 06H10 FROM KATJIBANE 06H10 TO BELA-BELA 06H40.

ROUTE 3: BELA-BELA TO THABAZIMBI: DEPARTURE TIME: FROM BELA-BELA 05H45 TO PLATRIVIER 05H55 FROM PLATRIVIER 05H55 TO MABALINGWE 06H15 FROM MABALINGWE 06H15 TO MABULA CROSS 06H20 FROM MABULA CROSS 06H20 TO ROOIBERG 06H35 FROM ROOIBERG 06H35 TO LEEWPORT 06H50 FROM LEEWPORT 06H50 TO KOEDOESKOP/VAKANSIE 07H10 FROM KOEDOESKOP/VAKANSIE 07H10 TO 07H30.

RETURN TRIP:

FROM THABAZIMBI 16H00 TO KOEDOESKOP/VAKANSIE 16H20 FROM KOEDOESKOP/VAKANSIE 16H20 TO LEEWPORT 16H40 FROM LEEWPORT 16H40 TO ROOIBERG 16H55 FROM ROOIBERG 16H55 TO MABULA CROSS 17H10 FROM MABULA CROSS 17H10 TO MABALINGWE 17H20 FROM MABALINGWE 17H20 TO PLATRIVIER 17H35 FROM PLATRIVIER 17H35 TO BELA-BELA LOCATION 17H45.

ROUTE 4:

BELA-BELA TO LEPHALALE: DEPARTURE TIME: FROM BELA-BELA 06H00 TO KLEIN KARIBA 06H10 FROM KLEIN KARIBA 06H10 TO BELA-BELA LODGE 06H15 FROM BELA-BELA LODGE 06H15 TO VERLOREN 06H20 FROM VERLOREN 06H20 TO SONIC CHIX 06H25 FROM SONIC CHIX 06H25 TO MODIMOLLE 06H35 FROM MODIMOLLE 06H35 TO METSI-TSHETLHA 06H50 FROM METSI-TSHETLHA 06H50 TO VAALWATER 07H15 FROM VAALWATER 07H15 TO LEPHALALE 07H45.

RETURN TRIP:

FROM LEPHALALE 16H00 TO VAALWATER 16H25 FROM VAALWATER 16H25 TO METSI-TSHETLHA 16H50 FROM METSI-TSHETLHA 16H50 TO MODIMOLLE 17H15 FROM MODIMOLLE 17H15 TO SONIC CHIX 17H25 FROM SONIC CHIX 17H25 TO VERLOREN 17H30 FROM VERLOREN 17H30 TO BELA-BELA LODGE 17H35 FROM BELA-BELA LODGE 17H35 TO KLEIN KARIBA 17H40 FROM KLEIN KARIBA 17H40 TO BELA-BELA 17H50.

ROUTE 5:

DEPARTURE TIME: FROM BELA-BELA 16H00 TO PLATRIVIER 16H05 FROM PLATRIVIER 16H05 TO MABALINGWE 16H15 FROM MABALINGWE 16H15 TO MABULA STOP 16H25 FROM MABULA STOP 16H25 TO VINGERKRAAL 16H40

RETURN TRIP: FROM VINGERKRAAL 07H00 TO MABULA STOP 07H15 FROM MABULA STOP 07H15 TO MABALINGWE 07H25 FROM MABALINGWE 07H25 TO PLATRIVIER 07H35 FROM PLATRIVIER 07H35 TO BELA-BELA 07H40.

7.1.1.2. Warmbad (Origin), Warmbad (Warmbad) (Destination) - NTLO5510(1100M61201KC00248160)ROUTE 1: THE CONVEYANCE OF PERSONS ON A PARTICULAR BUS ROUTE FROM BELA-BELA TO LEBOTLOANE AS FROM MONDAY TO SATERDAY.

TIME TABLE: DEPARTURE TIME: FROM BELA-BELA 17H15 TO RADIUM 17H35 FROM RADIUM 17H35 TO MASAKHANE 17H40 FROM MASAKHANE 17H40 TO CYFERSKUIL 17H45 FROM CYFERSKUIL 17H45 TO VOYENTIN 17H55 FROM VOYENTIN 17H55 TO SWAARTBOOM 18H00 FROM SWAARTBOOM 18H00 TO DIPETLOANE 18H05 FROM DIPETLOANE 18H05 TO NGOBI 18H15 FROM NGOBI 18H15 TO TRANSACTIE 18H20 FROM TRANSACIE 18H20 TO SLAGBOOM 18H25 FROM SLAGBOOM 18H25 TO MMUKUBYANE 18H30 FROM MMUKUBYANE 18H30 TO LEBOTLOANE/LYTTLE 18H40

RETURN: FROM LEBOTLOANE/LYTTLE 05H30 TO MMUKUBYANE 05H40 FROM MMUKUBYANE 05H40 TO SLAGBOOM 05H45 FROM SLAGBOOM 05H45 TO TRANSACTIE 05H50 FROM TRANSACTIE 05H50 TO NGOBI 05H55 FROM NGOBI 05H55 TO DIPETLOANE 06H05 FROM DIPETLOANE 06H05 TO SWAARTBOOM 06H10 FROM SWAARTBOOM 06H10 TO VOYENTIN 06H15 FROM VOYENTIN 06H15 TO CYFERSKUIL 06H25 FROM CYFERSKUIL 06H25 TO MASAKHANE 06H30 FROM MASAKHANE 06H30 TO RADIUM 06H35 FROM RADIUM 06H35 TO BELA-BELA 06H55.

ROUTE 2:

BELA-BELA TO PANKOP: DEPARTURE TIME: FROM BELA-BELA 16H00 TO KATJIBANE 16H20 FROM KATJIBANE 16H20 TO GA-SEABE 16H30 FROM GA-SEABE 16H30 TO NOKANENG 16H40 FROM NOKANENG 16H40 TO MAHARENG 16H45 FROM MAHARENG 16H45 TO DIEREFENG 16H50 FROM DIEREFENG 16H50 TO MMAMETLHAKE 16H55 FROM MMAMETLHAKE 16H55 TO PHAKE 1 17H05 FROM PHAKE 1 17H05 TO PHAKE 2 17H10 FROM PHAKE 2 17H10 TO PHAKE 3 17H15 FROM PHAKE 3 17H15 TO PANKOP 17H20

RETURN TRIP:

FROM PANKOP 05H00 TO PHAKE 3 05H10 FROM PHAKE 3 05H10 TO PHAKE 2 05H15 FROM PHAKE 2 05H15 TO PHAKE 1 05H20 FROM PHAKE 1 05H20 TO MMAMETLHAKE 05H30 FROM MMAMETLHAKE 05H30 TO DIEREFENG 05H35 FROM DIEREFENG 05H35 TO MAHARENG 05H40 FROM MAHARENG 05H40 TO NOKANENG 05H45 FROM NOKANENG 05H45 TO GA-SEABE 05H55 FROM GA-SEABE 05H55 TO KATJIBANE 06H10 FROM KATJIBANE 06H10 TO BELA-BELA 06H40.

ROUTE 3:

BELA-BELA TO THABAZIMBI: DEPARTURE TIME: FROM BELA-BELA 05H45 TO PLATRIVIER 05H55 FROM PLATRIVIER 05H55 TO MABALINGWE 06H15 FROM MABALINGWE 06H15 TO MABULA CROSS 06H20 FROM MABULA CROSS 06H20 TO ROOIBERG 06H35 FROM ROOIBERG 06H35 TO LEEWPORT 06H50 FROM LEEWPORT 06H50 TO KOEDOESKOP/VAKANSIE 07H10 FROM KOEDOESKOP/VAKANSIE 07H10 TO 07H30.

RETURN TRIP:

FROM THABAZIMBI 16H00 TO KOEDOESKOP/VAKANSIE 16H20 FROM KOEDOESKOP/VAKANSIE 16H20 TO LEEWPORT 16H40 FROM LEEWPORT 16H40 TO ROOIBERG 16H55 FROM ROOIBERG 16H55 TO MABULA CROSS 17H10 FROM MABULA CROSS 17H10 TO MABALINGWE 17H20 FROM MABALINGWE 17H20 TO PLATRIVIER 17H35 FROM PLATRIVIER 17H35 TO BELA-BELA LOCATION 17H45.

ROUTE 4: BELA-BELA TO LEPHALALE: DEPARTURE TIME: FROM BELA-BELA 06H00 TO KLEIN KARIBA 06H10 FROM KLEIN KARIBA 06H10 TO BELA-BELA LODGE 06H15 FROM BELA-BELA LODGE 06H15 TO VERLOREN 06H20 FROM VERLOREN 06H20 TO SONIC CHIX 06H25 FROM SONIC CHIX 06H25 TO MODIMOLLE 06H35 FROM MODIMOLLE 06H35 TO METSI-TSHETLHA 06H50 FROM METSI-TSHETLHA 06H50 TO VAALWATER 07H15 FROM VAALWATER 07H15 TO LEPHALALE 07H45.

RETURN TRIP:

FROM LEPHALALE 16H00 TO VAALWATER 16H25 FROM VAALWATER 16H25 TO METSI-TSHETLHA 16H50 FROM METSI-TSHETLHA 16H50 TO MODIMOLLE 17H15 FROM MODIMOLLE 17H15 TO SONIC CHIX 17H25 FROM SONIC CHIX 17H25 TO VERLOREN 17H30 FROM VERLOREN 17H30 TO BELA-BELA LODGE 17H35 FROM BELA-BELA LODGE 17H35 TO KLEIN KARIBA 17H40 FROM KLEIN KARIBA 17H40 TO BELA-BELA 17H50.

ROUTE 5: DEPARTURE TIME: FROM BELA-BELA 16H00 TO PLATRIVIER 16H05 FROM PLATRIVIER 16H05 TO MABALINGWE 16H15 FROM MABALINGWE 16H15 TO MABULA STOP 16H25 FROM MABULA STOP 16H25 TO VINGERKRAAL 16H40

RETURN TRIP: FROM VINGERKRAAL 07H00 TO MABULA STOP 07H15 FROM MABULA STOP 07H15 TO MABALINGWE 07H25 FROM MABALINGWE 07H25 TO PLATRIVIER 07H35 FROM PLATRIVIER 07H35 TO BELA-BELA 07H40.

NTLOANA 3) 19 SWANEPOEL STREET, BELABELA,
WATERBERG, 0480
5) 1 x 50 (Seating)
Gazette Number: APRIL2017 (26 Apr 2017)

7.1.) Proposed List of Routes

7.1.1.) Bus-type-service

7.1.1.1. Warmbad (Origin), Warmbad (Warmbad) (Destination) - NTLO5510(1100M61201KC00248160)ROUTE 1: THE CONVEYANCE OF PERSONS ON A PARTICULAR BUS ROUTE FROM BELA-BELA TO LEBOTLOANE AS FROM MONDAY TO SATERDAY.

TIME TABLE: DEPARTURE TIME: FROM BELA-BELA 17H15 TO RADIUM 17H35 FROM RADIUM 17H35 TO MASAKHANE 17H40 FROM MASAKHANE 17H40 TO CYFERSKUIL 17H45 FROM CYFERSKUIL 17H45 TO VOYENTIN 17H55 FROM VOYENTIN 17H55 TO SWAARTBOOM 18H00 FROM SWAARTBOOM 18H00 TO DIPETLOANE 18H05 FROM DIPETLOANE 18H05 TO NGOBI 18H15 FROM NGOBI 18H15 TO TRANSACTIE 18H20 FROM TRANSACIE 18H20 TO SLAGBOOM 18H25 FROM SLAGBOOM 18H25 TO MMUKUBYANE 18H30 FROM MMUKUBYANE 18H30 TO LEBOTLOANE/LYTTLE 18H40

RETURN: FROM LEBOTLOANE/LYTTLE 05H30 TO MMUKUBYANE 05H40 FROM MMUKUBYANE 05H40 TO SLAGBOOM 05H45 FROM SLAGBOOM 05H45 TO TRANSACTIE 05H50 FROM TRANSACTIE 05H50 TO NGOBI 05H55 FROM NGOBI 05H55 TO DIPETLOANE 06H05 FROM DIPETLOANE 06H05 TO SWAARTBOOM 06H10 FROM SWAARTBOOM 06H10 TO VOYENTIN 06H15 FROM VOYENTIN 06H15 TO CYFERSKUIL 06H25 FROM CYFERSKUIL 06H25 TO MASAKHANE 06H30 FROM MASAKHANE 06H30 TO RADIUM 06H35 FROM RADIUM 06H35 TO BELA-BELA 06H55.

ROUTE 2: BELA-BELA TO PANKOP: DEPARTURE TIME: FROM BELA-BELA 16H00 TO KATJIBANE 16H20 FROM KATJIBANE 16H20 TO GA-SEABE 16H30 FROM GA-SEABE 16H30 TO NOKANENG 16H40 FROM NOKANENG 16H40 TO MAHARENG 16H45 FROM MAHARENG 16H45 TO DIEREFENG 16H50 FROM DIEREFENG 16H50 TO MMAMETLHAKE 16H55 FROM MMAMETLHAKE 16H55 TO PHAKE 1 17H05 FROM PHAKE 1 17H05 TO PHAKE 2 17H10 FROM PHAKE 2 17H10 TO PHAKE 3 17H15 FROM PHAKE 3 17H15 TO PANKOP 17H20

RETURN TRIP:

FROM PANKOP 05H00 TO PHAKE 3 05H10 FROM PHAKE 3 05H10 TO PHAKE 2 05H15 FROM PHAKE 2 05H15 TO PHAKE 1 05H20 FROM PHAKE 1 05H20 TO MMAMETLHAKE 05H30 FROM MMAMETLHAKE 05H30 TO DIEREFENG 05H35 FROM DIEREFENG 05H35 TO MAHARENG 05H40 FROM MAHARENG 05H40 TO NOKANENG 05H45 FROM NOKANENG 05H45 TO GA-SEABE 05H55 FROM GA-SEABE 05H55 TO KATJIBANE 06H10 FROM KATJIBANE 06H10 TO BELA-BELA 06H40.

ROUTE 3:

BELA-BELA TO THABAZIMBI: DEPARTURE TIME: FROM BELA-BELA 05H45 TO PLATRIVIER 05H55 FROM PLATRIVIER 05H55 TO MABALINGWE 06H15 FROM MABALINGWE 06H15 TO MABULA CROSS 06H20 FROM MABULA CROSS 06H20 TO ROOIBERG 06H35 FROM ROOIBERG 06H35 TO LEEWPORT 06H50 FROM LEEWPORT 06H50 TO KOEDOESKOP/VAKANSIE 07H10 FROM KOEDOESKOP/VAKANSIE 07H10 TO 07H30.

RETURN TRIP:

FROM THABAZIMBI 16H00 TO KOEDOESKOP/VAKANSIE 16H20 FROM KOEDOESKOP/VAKANSIE 16H20 TO LEEWPORT 16H40 FROM LEEWPORT 16H40 TO ROOIBERG 16H55 FROM ROOIBERG 16H55 TO MABULA CROSS 17H10 FROM MABULA CROSS 17H10 TO MABALINGWE 17H20 FROM MABALINGWE 17H20 TO PLATRIVIER 17H35 FROM PLATRIVIER 17H35 TO BELA-BELA LOCATION 17H45.

ROUTE 4:

BELA-BELA TO LEPHALALE: DEPARTURE TIME: FROM BELA-BELA 06H00 TO KLEIN KARIBA 06H10 FROM KLEIN KARIBA 06H10 TO BELA-BELA LODGE 06H15 FROM BELA-BELA LODGE 06H15 TO VERLOREN 06H20 FROM VERLOREN 06H20 TO SONIC CHIX 06H25 FROM SONIC CHIX 06H25 TO MODIMOLLE 06H35 FROM MODIMOLLE 06H35 TO METSI-TSHETLHA 06H50

FROM METSI-TSHETLHA 06H50 TO VAALWATER 07H15 FROM VAALWATER 07H15 TO LEPHALALE 07H45.

RETURN TRIP:

FROM LEPHALALE 16H00 TO VAALWATER 16H25 FROM VAALWATER 16H25 TO METSI-TSHETLHA 16H50 FROM METSI-TSHETLHA 16H50 TO MODIMOLLE 17H15 FROM MODIMOLLE 17H15 TO SONIC CHIX 17H25 FROM SONIC CHIX 17H25 TO VERLOREN 17H30 FROM VERLOREN 17H30 TO BELA-BELA LODGE 17H35 FROM BELA-BELA LODGE 17H35 TO KLEIN KARIBA 17H40 FROM KLEIN KARIBA 17H40 TO BELA-BELA 17H50.

ROUTE 5:

DEPARTURE TIME: FROM BELA-BELA 16H00 TO PLATRIVIER 16H05 FROM PLATRIVIER 16H05 TO MABALINGWE 16H15 FROM MABALINGWE 16H15 TO MABULA STOP 16H25 FROM MABULA STOP 16H25 TO VINGERKRAAL 16H40

RETURN TRIP: FROM VINGERKRAAL 07H00 TO MABULA STOP 07H15 FROM MABULA STOP 07H15 TO MABALINGWE 07H25 FROM MABALINGWE 07H25 TO PLATRIVIER 07H35 FROM PLATRIVIER 07H35 TO BELA-BELA 07H40.

- 1) AOLPLPRE14169 2) MYSELF EPHRAIM PHASHE 0 4910105281089
- 4) LLPLOLB13118 Additional Authority
- 6)

3) BOX 307, GOMPIES, CAPRICORN, 0631 UNITED ZEBEDIELA TAXI ASSOCIATION 5) 1 x 14 (Seating) Gazette Number: APRIL2017 (26 Apr 2017)

7.1.) Proposed List of Routes

7.1.1.) Minibus taxi-type service

7.1.1.1. Moletlane Village (Lepelle-Nkumpi Rural) (Origin), Germiston (Germiston) (Destination) -Brclp0790(520AKX1205C410048600)ROUTE ONE

FROM MOLETLANE VILLAGE DISCO TAXI RANK, DISTRICT CAPRICORN TO GERMISTON TOWN TAXI RANK, GAUTENG PROVINCE VIA MOLETLANE, R516, ROEDTAN, CRECY, R516, TUINPLAAS, SETTLERS, N1 SOUTH, PIENAARSRIVIER, MAUBANE, HAMMANSKRAAL, WAALMANSDAL, ZAMBEZI ROAD, EAST LYN, ATTERBRY, NIGEL ROAD, R21, M18, OAKMOOR STATION, TEMBISA, KALFONTEIN, BIRCHELIGH ROAD, VAN RIEBEECK STATION, KEMPTON PARK TAXI RANK, PRETORIA ROAD, ISANDO ELANSDFONTEIN, PRIMROSE, VICTORIA, PARK ROAD, RAILWAY STREET, GERMISTON, UP TO THE GERMISTON TAXI RANK

ALTERNATIVE ROUTE: R101, PRETORIA ROAD, ZAMBEZI ROAD, M1 SOUTH, EAST LYN, STORMVOEGEL ROAD, CRN SWAR ROAD, ZOUTPANSBERG ROAD, THEN JOIN R21.

RETURN JOURNEY: VIA THE FORWARD ROUTE IN REVERSE, BUT PROCEED TO MATHIBELA, LEBOWAKGOMO AND POSUNGWANE FOR OFFLOADING ONLY,

SUBJECT TO THE RESTRICTION THAT NO PASSENGERS BE LOADED AND OFFLOADED BETWEEN N1 SOUTH AND GERMISTON AND NO LOADING BETWEEN MOLETLANE AND PODUNGWANE ON THE RETURN JOURNEY.

7.1.1.2. Moletlane Village (Lepelle-Nkumpi Rural) (Origin), Mehlareng (Lepelle-Nkumpi Rural) (Destination) brclp0791(520AKX52095S00048601)ROUTE TWO

FROM MOLETLANE DISCO TAXI RANK DISTRICT CAPRICORN TO MEHLARENG VILLAGE TAXI RANK DISTRICT CAPRICORN VIA NTAMATIES, VOLOP, MAGATLE, BOLAHLAKGOMO, GEDROOGTE AND MOLAPO

SUBJECT TO THE CONDITION THAT PASSENGERS MAY BE LOADED AND OFFLOADED ALONG THE ROUTE.

7.1.1.3. Disco (Lepelle-Nkumpi Rural) (Origin), Lebowakgomo (Lepelle-Nkumpi Rural) (Destination) -BRCLP99888(520AOW52097V00051767)ROUTE THREE

FROM DISCO TAXI RANK DISTRICT CAPRICORN TO LEBOWAKGOMO ZONE UNIT F & B & A TAXI RANKS, DISTRICT CAPRICON VIA: HWELERENG, HABAKUK, MMAKOTSI, RAKGWATHA, MATOME, MAKHUSHOANENG, MORULENG, MOTANTANYANE, LEDWABA, THEN PROCEED TO LEBOWAKGOMO UNIT A & B, LEBOWAKGOMO UNIT A, VIA LEBOWAKGOMO HOSPITAL.

SUBJECT TO THE CONDITION THAT PASSENGERS MAY LOADED AND OFFLOADED ALONG THE ROUTE

RETURN JOURNEY: VIA THE FORWARD ROUTE IN REVERSE WITH THE SAME CONDITION.

(SUBJECT TO THE OFFICIAL CONFIRMATION OF THE MERGER BETWEEN ZEBTA, MANDEBELE, MAJANENG TAXI ASSOCIATION

7.1.1.4. Disco (Lepelle-Nkumpi Rural) (Origin), Marble Hall (Marblehall) (Destination) -BRCLP99889(520AOW8201N610051768)ROUTE FOUR

> FROM DISCO TAXI RANK VIA MATHIBELA TO POLOKWANE RETURN FROM POLOKWANE EXTENDED TO MARBLE HALL.

7.1.1.5. Disco (Lepelle-Nkumpi Rural) (Origin), Hammanskraal (Hammanskraal) (Destination) -BRCLP99990(520AOW1204R310051769)ROUTE FIVE

FROM DISCO TAXI RANK TO HAMMANSKRAAL TAXI AND PROCEED TO PRINSLOO AND BOSMAN TAXI RANK

7.1.1.6. Disco (Lepelle-Nkumpi Rural) (Origin), Local (Lepelle-Nkumpi Rural) (Destination) -BRCLP99991(520AOW520AOX00051770)ROUTE SIX

FROM DISCO TAXI RANK TO THE FOLLOWING VILLAGES: MOGOTO,GA RAFIRI, RAKGOATHA, MAKWENG,GA MADISHA 1& 2, MAPATJAKENG, MALOPANE, MAKHUSHWANENG, MATOME, GA LEDWABA, MONTATANYANE,MAKOTSI, SKIMING AND MAKOPONG.

LOADING AND OFF LOADING ALONG THE ENTIRE ROUTE.

- 7.2.) Current List of Routes
- 7.2.1.) Minibus taxi-type service
- 7.2.1.1. Moletlane Village (Lepelle-Nkumpi Rural) (Origin), Germiston (Germiston) (Destination) -Brclp0790(520AKX1205C410048600)ROUTE ONE

FROM MOLETLANE VILLAGE DISCO TAXI RANK, DISTRICT CAPRICORN TO GERMISTON TOWN TAXI RANK, GAUTENG PROVINCE VIA MOLETLANE, R516, ROEDTAN, CRECY, R516, TUINPLAAS, SETTLERS, N1 SOUTH, PIENAARSRIVIER, MAUBANE, HAMMANSKRAAL, WAALMANSDAL, ZAMBEZI ROAD, EAST LYN, ATTERBRY, NIGEL ROAD, R21, M18, OAKMOOR STATION, TEMBISA, KALFONTEIN, BIRCHELIGH ROAD, VAN RIEBEECK STATION, KEMPTON PARK TAXI RANK, PRETORIA ROAD, ISANDO ELANSDFONTEIN, PRIMROSE, VICTORIA, PARK ROAD, RAILWAY STREET, GERMISTON, UP TO THE GERMISTON TAXI RANK

ALTERNATIVE ROUTE: R101, PRETORIA ROAD, ZAMBEZI ROAD, M1 SOUTH, EAST LYN, STORMVOEGEL ROAD, CRN SWAR ROAD, ZOUTPANSBERG ROAD, THEN JOIN R21.

RETURN JOURNEY: VIA THE FORWARD ROUTE IN REVERSE, BUT PROCEED TO MATHIBELA, LEBOWAKGOMO AND POSUNGWANE FOR OFFLOADING ONLY,

SUBJECT TO THE RESTRICTION THAT NO PASSENGERS BE LOADED AND OFFLOADED BETWEEN N1 SOUTH AND GERMISTON AND NO LOADING BETWEEN MOLETLANE AND PODUNGWANE ON THE RETURN JOURNEY.

7.2.1.2. Moletlane Village (Lepelle-Nkumpi Rural) (Origin), Mehlareng (Lepelle-Nkumpi Rural) (Destination) brclp0791(520AKX52095S00048601)ROUTE TWO

FROM MOLETLANE DISCO TAXI RANK DISTRICT CAPRICORN TO MEHLARENG VILLAGE TAXI RANK DISTRICT CAPRICORN VIA NTAMATIES, VOLOP, MAGATLE, BOLAHLAKGOMO, GEDROOGTE AND MOLAPO

SUBJECT TO THE CONDITION THAT PASSENGERS MAY BE LOADED AND OFFLOADED ALONG THE ROUTE.

1) AOLPLPRE14169 2) MOREPIWA REGINALD MAKWALANA 3) D0056 WESTPHALIA VILLAGE, BOCHUM,				
8	LEKOLWANE 5706085840087	CAPRICORN, 0790		
not available	New OL	5) 1 x 15 (Seating)		
6)		Gazette Number: APRIL2017 (26 Apr 2017)		

7.1.) Proposed List of Routes

7.1.1.) Scholar Transport

7.1.1.1. Bochum (Blouberg Rural) (Origin), Bochum (Blouberg Rural) (Destination) -LEK11332(12085Z12085Z00248196)CONVEYANCE OF LEARNERS FROM D0056 WESTPHALIA VILLAGE BOCHUM AT 06:25 TO MATHEW PHOSA SEC SCHOOL AND BOTHANANG PRIMARY. RETURN TO COLLECT LEARNERS FROM WESTPHALIA TO PETER HERMANS PRIMARY SCHOOL AND PROCEED TO BATAUNG SEC SCHOOL AT 07:40.

SCHOLARS TO BE RETURNED TO THEIR RESPECTIVE FROM PETER HERMANS AT 14:30; MATHEW PHOSA AND BOTHANANG PRIMARY SCHOOL AT 15:00. RETURN AT 19:00 TO COLLECT LEARNERS FROM BATAUNG SEC SCHOOL TO MOHODI VILLAGE.

- 7.1.2.) Organised group
- 7.1.2.1. Bochum (Blouberg Rural) (Origin), Bochum (Blouberg Rural) (Destination) -
 - LEK1133(12085Z12085Z00248193)ORGANISED PARTIES ROUTES

D0056 WESTPHALIA VILLAGE BOCHUM, BLOUBERG MUNICIPALITY – RSA – D0056 WESTPHALIA VILLAGE BOCHUM, BLOUBERG MUNICIPALITY

Conveyance of organized group from House No. D0056 Westphalia Village Bochum, Blouberg Municipality to places within the Republic of South Africa and return to the place where the party was picked up in the first instance. Subject to the condition that the conveyance of such a group of passengers shall only be conveyed provided the same party undertakes a forward and return journeys as a unit in the sole mutual purpose of attending one or more of the following: A. A wedding

- B. A funeral
- C. A religious gathering
- D. A sport meeting
- E. A school or educational trip
- F. Training
- G. Promotions

H. A picnic or any kind of organized trip and entertainment or recreation and etc.

Tariff: as per agreement

1) AOLPLPRE14170	2) Senyane Enicca Sebopela	Box 1216, Sekhu	ukhune, Sekhukhune, 1124
5	5306230299089	Sekhukhune Tax	ki Association
4) LLPLOLB9074 6)	Transfer of OL	1 x 13 (Seating) zette Number:	APRIL2017 (26 Apr 2017)

7.1.) Proposed List of Routes

7.1.1.1. Jane Furse (Makhuduthamaga Rural) (Origin), Lydenburg (Lydenburg) (Destination) -BRCLP0800(52095E8200XJ10048748)ROUTE 1.

FROM JANE FURSE TAXI RANK DISTRICT SEKHUKHUNE TO LYDENBURG TOWN, MPUMALAGA PROVINCE, VIA MORETSELE, MOKGANE, MAPHOPHA, RANTHO, MASHA, MALEKANE, ROOIBRIDGE ROAD NO R555, STEELPOORT, BURGERSFORT TAXI RANK, PHEPHENG T JUNCTION, KAALFONTEIN, SHAGA, BOSCHFONTEIN, ROOIKRANS, LYDENBURG TAXI RANK RETURN JOURNEY VIA THE SAME ROUTE IN REVERSE.

SUBJECT TO THE CONDITION THAT PASSENGERS MAY BE LOADED AND OFF LOADED ALONG THE ENTIRE ROUTES.

7.1.1.2. Jane Furse (Makhuduthamaga Rural) (Origin), Mphanama (Makhuduthamaga Rural) (Destination) -BRCLP08001(52095E520ALT00048749)ROUTE 2

FROM JANE FURSE TAXI RANK DISTRICT SEKHUKHUNE TO MPHANAMA CROSS DISTRICT SEKHUKHUNE VIA MARULANENG, SEGOLO, RADINGWANA, AND MPHANAMA TAXI RANK, RETURN JOURNEY VIA THE SAME ROUTE IN REVERSE

SUBJECT TO THE CONDITION THAT PASSENGERS MAY BE LOADED AND OFF LOADED ALONG THE ENTIRE ROUTES

7.1.1.3. Jane Furse (Makhuduthamaga Rural) (Origin), Apel (Fetakgomo Rural) (Destination) -BRCLP8111(52095E5208YE10055011)ROUTE 3

FROM JANE FURSE TAXI RANK DISTRICT SEKHUKHUNE TO APEL TAXI RANK DISTRICT SEKHUKHUNE VIA THE FOLLOWING AREAS OR VILLAGES: TSHEHLWANENG, SCHOONOORD, MALEGALE, MOLAHLALETSE, NCHABELENG AND TO APEL TAXI RANK.

THE RETURN JOURNEY VIA THE SAME ROUTE IN REVERSE.

LOADING AND OFFLOADING ALONG THE ENTIRE ROUTE ON THE FORWARD AND RETURN JOURNEY.

1) AOLPLPRE1417	1 2) MANYANE EKETHON SELOTA	3) P.O Box 673, BOCHUM, CAPRICORN, 0790 Bochum
3	5407125706087	Taxi Association
4) LLPLOLB9817	Additional Authority	5) 1 x 13 (Seating)
6)		Gazette Number: APRIL2017 (26 Apr 2017)

7.1.) Proposed List of Routes

7.1.1.) Minibus taxi-type service

7.1.1.1. Bochum (Blouberg Rural) (Origin), Dendron (Molemole Rural) (Destination) brclp0721(52085Z52086O10048379)ROUTE TWO

FORWARD JOURNEY

FROM BOCHUM TAXI RANK, DISTRICT CAPRICORN TO DENDRON TAXI RANK VIA: WESTPHALIA, GA-MAPONTO, MOHODI TO DENDRON TAXI RANK, DISTRICT CAPRICORN

RETURN JOURNEY: VIA THE SAME ROUTE IN REVERSE

^{7.1.1.)} Minibus taxi-type service

7.1.1.2. Bochum (Blouberg Rural) (Origin), polokwane pick `n pay taxi rank (Pietersburg) (Destination) brclp0724(52085Z520AJX10048386)ROUTE FIVE

FORWARD JOURNEY

FROM BOCHUM TAXI RANK, DISTRICT CAPRICORN TO POLOKWANE PICK N PAY TAXI RANK VIA: GA-MATIPANE, DENDRON TAXI RANK, JOIN R521 ROAD, KALKBANK, KALKFONTEIN WINKEL, GAHLAHLA GATE, GA SEMENYA GATE, MMAKGODU, LADANNA, WITKLIP STREET, LANDROS MARE STREET, EXCESIOR, STREET, KERK STREET AND ENTER POLOKWANE PICK N PAY TAXI RANK, DISTRICT CAPRICORN

RETURN JOURNEY: VIA THE SAME ROUTE IN REVERSE

SUBJECT TO THE RESTRICTION THAT PASSENGERS NOT TO BE LOADED BETWEEN MATEKERENG AND POLOKWANE ON THE FORWARD JOURNEY

7.1.1.3. langlagte (Blouberg Rural) (Origin), Galakwena (Mogalakwena Rural) (Destination) brclp0365(520ALQ5208EN10049601)ROUTE 4

FORWARD JOURNEY

FROM LANGALAGTE TAXI RANK, DISTRICT CAPRICORN TO STEILOOP TAXI RANK VIA: GROOTDRAAI, PAPEGAAI, DRIEKOPPIES, SEWATE, MOTZ, NOMBRALL, BRIDDAH, DOORN, MONTE CHRISTO, GALAKWENA AND PROCCED TO STEILOOP TAXI RANK,

RETURN JOURNEY: VIA THE SAME ROUTES IN REVERSE

7.1.1.4. Bochum (Blouberg Rural) (Origin), Elandsfontein (Germiston) (Destination) - BRC0725(52085Z1205K610058192)ROUTE SIX

FORWARD JOURNEY

LOADING FROM BOCHUM TAXI RANK DISTRICT CAPRICORN IN LIMPOPO PROVINCE TO ELANDSFONTEIN TAXI RANK IN PRETORIA GAUTENG PROVINCE USING THE FOLLOWING ROUTES: FROM BOCHUM TAXI RANK TURN RIGHT AT DENDRON CROSS ROAD INTO R521 TO POLOKWANE, JOIN N1 AT LADANA, PASS POLOKWANE, MOKOPANE, NABOOMSPRUIT, NYL TOLL PLAZA, THE CAROUSEL, PRETORIA JOINING R24 AT DELMAS OFF RAMP AND TO OR TAMBO INTERNATIONAL AIRPORT, PASS THE AIRPORT TO ELANDSFONTEIN TRAIN STATION TAXI RANK.

CONDITIONS: LOADING AND OFF LOADING ONLY AT BOCHUM AND ELANDSFONTEIN TAXI RANK AND NO LOADING AND OFF LOADING ALONG THE WAY.

RETURN JOURNEY: VIA THE SAME ROUTE IN REVERSE.

7.1.1.5. Indermark/Dikgomong (Blouberg Rural) (Origin), Bochum magistrates offices (Blouberg Rural) (Destination) -BRCLP90909(520871520AOE00181756)ROUTE ONE

FORWARD JOURNEY

FROM INDERMARK TAXI RANK DISTRICT CAPRICORN TO BOCHUM TAXI RANK VIA:DE GLADE, DANSIG, SEPHEKA, MENZ, KANANA, NORMA, GA-SAKO, TO BOCHUM TAXI RANK DISTRICT CAPRICORN.

RETURN JOURNEY VIA THE SAME ROUTE IN REVERSE.

7.1.1.6. Indermark/Dikgomong (Blouberg Rural) (Origin), Bochum Taxi Rank (Destination) - BOCHUM 01(5208715100YT00235058)ROUTE ONE

FORWARD JOURNEY

FROM INDERMARK TAXI RANK DISTRICT CAPRICORN TO BOCHUM TAXI RANK VIA:AVON,THE GLADE,PICKUM,GA-RAMMUTLA,PURSPAN,GA-MAREIS AND PROCEED TO BOCHUM TAXI RANK DISTRICT CAPRICORN.

RETURN JOURNEY VIA THE SAME ROUTE IN REVERSE.

7.1.1.7. Gideon (Blouberg Rural) (Origin), Bochum Taxi Rank (Destination) - BOCHUM04(520AOD5100YT00235063)ROUTE 4

FORWARD JOURNEY LOADING FROM GIDION VIA THORP, ZIEST, DIEPSLOOT, GROOTDRAAI, MY DARLING, LAANGLAAGTE, PAPEGAAI/ WINDHOEK, DRIEKOPPIES, BRIDDAH, DOORN, MONTECHRISTO DEVILLIERDALE, NORMANDY, SPRINGFILED, SWAEET HOME, BLACKHILL, BUFFELSHOEK, THALAANE, INVERAAN, BLOUBERG HOSPITAL, NAIRON, LETHALENG, MOCCHEMI, SEKIDING, MONGALO DITHABANENG, GALASHILE, NEW JERUSALEM, GA-MONYEBODI, GA-LEKGWARA, MILTONDUFF, MATEMANA TERWISION, DITATSU, STOKING, SCHORELEN, GA-MASHALANE DILAENENG, TIBUNYANA AND PROCEED TO BOCHUM TAXI RANK,

RETURN JOURNEY: VIA THE SAME ROUTES IN REVERSE

7.1.1.8. Bochum Taxi Rank (Origin), Dendron (Molemole Rural) (Destination) - BOCHUM02(5100YT52086O10235059)ROUTE TWO

FORWARD JOURNEY

FROM BOCHUM TAXI RANK, DISTRICT CAPRICORN TO DENDRON TAXI RANK VIA:GA-MOLEELE,GEMAARKE,BRANA, OLDLONGSINE,NORMA A,AURORA,MOSEHLENG,RAWESHI, CRACOUW,BYSWATE,LEWANENG,VIENEN,UITKYK, SCHOONGEZI,BRILLIANT,SCHOONVELD,RHEINLAND,SAKO, KGARE,TIBU,GA-MOKGEHLE,MAUPYE,KOEKOEK, GA-BROEKMANNE,MAPONTO,GA-MADIKANA,MOHODI HA MANTHATA AND PROCEED TO DENDRON TAXI RANK, DISTRICT CAPRICORN.

RETURN JOURNEY: VIA THE SAME ROUTE IN REVERSE

7.1.1.9. Bochum Taxi Rank (Origin), Polokwane City Centre Taxi Rank (Destination) -BOCHUM05(5100YT5100YW10235065)ROUTE FIVE

FORWARD JOURNEY

FROM BOCHUM TAXI RANK, DISTRICT CAPRICORN TO POLOKWANE CITY CENTRE TAXI RANK VIA: GA-MATIPANE, DENDRON TOWN, JOIN R521 ROAD, KALKBANK, KALKFONTEIN WINKEL, GAHLAHLA,GA-SEMENYA, MMAKGODU, LADANNA, WITKLIP STREET, LANDROS MARE STREET, EXCESIOR, STREET, KERK STREET AND ENTER POLOKWANE CITY CENTRE TAXI RANK, DISTRICT CAPRICORN.

SUBJECT TO THE CONDITION THAT PASSENGERS NOT TO BE LOADED BETWEEN MATEKERENG AND POLOKWANE ON THE FORWARD JOURNEY.

RETURN JOURNEY VIA THE SAME ROUTE IN REVERSE

7.1.1.1 Bochum Taxi Rank (Origin), Elandsfontein (Germiston) (Destination) - BOCHUM07(5100YT1205K610235068)ROUTE SIX

FORWARD JOURNEY

LOADING FROM BOCHUM TAXI RANK DISTRICT CAPRICORN IN LIMPOPO PROVINCE TO ELANDSFONTEIN TAXI RANK IN GERMISTON GAUTENG PROVINCE USING THE FOLLOWING ROUTES: FROM BOCHUM TAXI RANK PROCEED TO POLOKWANE VIA R521 AND JOIN N1,PASS MOKOPANE, MOOKGOPONG,KRANSKOP TOLL PLAZA,THE CAROUSEL, HAMMANSKRAAL,BOSMAN TAXI RANK AND JOIN R21,OAKMOOR,KEMPTON PARK,OR TAMBO INTERNATION AIRPORT AND PROCEED TO ELANDFONTEIN STATION TAXI RANK.

ALTERNATIVE ROUTE N1

CONDITIONS: LOADING AND OFF LOADING ONLY AT BOCHUM AND ELANDSFONTEIN TAXI RANK AND NO LOADING AND OFF LOADING ALONG THE WAY.

RETURN JOURNEY: VIA THE SAME ROUTE IN REVERSE.

7.1.1.1 Dendron Taxi Rank (Origin), Masubelele Taxi Rank (Destination) - BOCHUM03(5100YX5100YV00235061)ROUTE 3

FORWARD JOURNEY

FROM DENDRON TAXI RANK, DISTRICT CAPRICORN TO GA-MASUBELELE TAXI RANK VIA: LEGKRAAL, SEKAKENG VILLAGE AND PROCEED TO GA-MASUBELELE TAXI RANK, DISTRICT CAPRICORN.

RETURN JOURNEY: VIA THE SAME ROUTE IN REVERSE

7.1.1.1 Dendron (Molemole Rural) (Origin), ga-masubelele (Molemole Rural) (Destination) -

brclp0722(52086O520ALG00048385)ROUTE 3

FORWARD JOURNEY

FROM DENDRON TAXI RANK, DISTRICT CAPRICORN TO GA-MASUBELELE TAXI RANK AT MATOKS VIA: LEGRAAL, TURN RIGHT AND LEFT AT SEKAKENG, AND PROCEED TO GA-MASUBELELE TAXI RANK, DISTRICT CAPRICORN

RETURN JOURNEY: VIA THE SAME ROUTE IN REVERSE

7.2.) Current List of Routes

7.2.1.) Minibus taxi-type service

7.2.1.1. Dendron (Molemole Rural) (Origin), ga-masubelele (Molemole Rural) (Destination) brclp0722(52086O520ALG00048385)ROUTE 3

FORWARD JOURNEY

FROM DENDRON TAXI RANK, DISTRICT CAPRICORN TO GA-MASUBELELE TAXI RANK AT MATOKS VIA: LEGRAAL, TURN RIGHT AND LEFT AT SEKAKENG, AND PROCEED TO GA-MASUBELELE TAXI RANK, DISTRICT CAPRICORN

RETURN JOURNEY: VIA THE SAME ROUTE IN REVERSE

7.2.1.2. Bochum (Blouberg Rural) (Origin), Dendron (Molemole Rural) (Destination) brclp0721(52085Z52086O10048379)ROUTE TWO

FORWARD JOURNEY

FROM BOCHUM TAXI RANK, DISTRICT CAPRICORN TO DENDRON TAXI RANK VIA: WESTPHALIA, GA-MAPONTO, MOHODI TO DENDRON TAXI RANK, DISTRICT CAPRICORN

RETURN JOURNEY: VIA THE SAME ROUTE IN REVERSE

7.2.1.3. Bochum (Blouberg Rural) (Origin), polokwane pick `n pay taxi rank (Pietersburg) (Destination) brclp0724(52085Z520AJX10048386)ROUTE FIVE

FORWARD JOURNEY

FROM BOCHUM TAXI RANK, DISTRICT CAPRICORN TO POLOKWANE PICK N PAY TAXI RANK VIA: GA-MATIPANE, DENDRON TAXI RANK, JOIN R521 ROAD, KALKBANK, KALKFONTEIN WINKEL, GAHLAHLA GATE, GA SEMENYA GATE, MMAKGODU, LADANNA, WITKLIP STREET, LANDROS MARE STREET, EXCESIOR, STREET, KERK STREET AND ENTER POLOKWANE PICK N PAY TAXI RANK, DISTRICT CAPRICORN

RETURN JOURNEY: VIA THE SAME ROUTE IN REVERSE

SUBJECT TO THE RESTRICTION THAT PASSENGERS NOT TO BE LOADED BETWEEN MATEKERENG AND POLOKWANE ON THE FORWARD JOURNEY

7.2.1.4. langlagte (Blouberg Rural) (Origin), Galakwena (Mogalakwena Rural) (Destination) brclp0365(520ALQ5208EN10049601)ROUTE 4

FORWARD JOURNEY

FROM LANGALAGTE TAXI RANK, DISTRICT CAPRICORN TO STEILOOP TAXI RANK VIA: GROOTDRAAI, PAPEGAAI, DRIEKOPPIES, SEWATE, MOTZ, NOMBRALL, BRIDDAH, DOORN, MONTE CHRISTO, GALAKWENA AND PROCCED TO STEILOOP TAXI RANK,

RETURN JOURNEY: VIA THE SAME ROUTES IN REVERSE

7.2.1.5. Bochum (Blouberg Rural) (Origin), Elandsfontein (Germiston) (Destination) - BRC0725(52085Z1205K610058192)ROUTE SIX

FORWARD JOURNEY

LOADING FROM BOCHUM TAXI RANK DISTRICT CAPRICORN IN LIMPOPO PROVINCE TO ELANDSFONTEIN TAXI RANK IN PRETORIA GAUTENG PROVINCE USING THE FOLLOWING ROUTES: FROM BOCHUM TAXI RANK TURN RIGHT AT DENDRON CROSS ROAD INTO R521 TO POLOKWANE, JOIN N1 AT LADANA, PASS POLOKWANE,

MOKOPANE, NABOOMSPRUIT, NYL TOLL PLAZA, THE CAROUSEL, PRETORIA JOINING R24 AT DELMAS OFF RAMP AND TO OR TAMBO INTERNATIONAL AIRPORT, PASS THE AIRPORT TO ELANDSFONTEIN TRAIN STATION TAXI RANK.

CONDITIONS: LOADING AND OFF LOADING ONLY AT BOCHUM AND ELANDSFONTEIN TAXI RANK AND NO LOADING AND OFF LOADING ALONG THE WAY.

RETURN JOURNEY: VIA THE SAME ROUTE IN REVERSE.

7.2.1.6. Indermark/Dikgomong (Blouberg Rural) (Origin), Bochum magistrates offices (Blouberg Rural) (Destination) -BRCLP90909(520871520AOE00181756)ROUTE ONE

FORWARD JOURNEY

FROM INDERMARK TAXI RANK DISTRICT CAPRICORN TO BOCHUM TAXI RANK VIA:DE GLADE, DANSIG, SEPHEKA, MENZ, KANANA, NORMA, GA-SAKO, TO BOCHUM TAXI RANK DISTRICT CAPRICORN.

RETURN JOURNEY VIA THE SAME ROUTE IN REVERSE.

1) AOLPLPRE14171 2) KLAAS CHUENE SEPALE 4 5106205503089

4) LLPLOLB15680 Additional Authority

 P.O BOX 360, JUNO, CAPRICON, 0748 Bakone Taxi Association
 1 x 14 (Seating)
 Gazette Number: APRIL2017 (26 Apr 2017)

6)

7.1.) Proposed List of Routes

7.1.1.) Minibus taxi-type service

7.1.1.1. Polokwane Rural (Origin), Ellisras (Destination) - brclp70005(5100HA51005610048282)ROUTE 5

FORWARD JOURNEY

FROM POLOKWANE INDIAN PLAZA TAXI RANK, DISTRICT CAPRICORN TO ELLISRAS, DISTRICT WATERBERG VIA: EXCELSIOR STREET, DAHL STREET, BOK/ DEVINISH STREETS, MANDELA DRIVE, SESHEGO-GILEAD ROAD, BALTIMORE, SHONGOANE TO ELLISRAS KUDU TAXI RANK.

RETURN JOURNEY: VIA THE SAME ROUTE IN REVERSE

7.1.1.2. Indian centre Polokwane (Pietersburg) (Origin), Ellisrus Kudu Taxi Rank (Destination) -BRCLP191615(520AJY5100Q510187304)ROUTE 4

FORWARD JOURNEY

FROM POLOKWANE INDIAN PLAZA TAXI RANK DISTRICT CAPRICORN TO ELLISRAS DISTRICT WATERBERG VIA; EXCELSIOR STREET, DAHL STREET, BOK, DEVINISH, MANDELADRIVE, SESHEGO-GILEAD ROAD, BALTIMORE, SHONGOANE AND PROCEED TO ELLISRAS KUDU TAXI RANK.

RETURN JOURNEY VIA THE SAME ROUTE IN REVERSE.

ALTERNATIVE

FROM POLOKWANE INDIAN PLAZA TAXI RANK TO LEPHALALE VIA; EXELSIOR STREET, DAHL, BOK, DEVINISH, MANDELA DRIVE, TURN LEFT INTO WESTENBURG, MATLALA ROAD AND PROCEED STRAIGHT ON D19 ROAD, TURN LEFT AT TIBANE INTO SESHEGO GILEAD ROAD TO LEPHALALE OR TURN LEFT AT STEILOOP AND PROCEED STRAIGHT VIA MARKEN TO LEPHALALALE KUD U TAXI RANK.

RETURN JOURNEY VIA THE SAME ROUTE IN REVERSE.

SUBJECT TO THE CONDITION THAT NO LOADING AND OFF-LOADING BETWEEN POLOKWANE AND MARKEN ON THE FORWARD AND RETURN JOURNEY, BUT LOADING AND OFF-LOADING AT IPOPENG, TIBANE AND GILEAD.

7.1.1.3. Harry Oppenheimer (Aganang Rural) (Origin), Polokwane Rural (Destination) brclp7001(520AL35100HA10048278)ROUTE 1

FORWARD JOURNEY

FROM HARRY OPPENHEIMER, DISTRICT CAPRICORN TO IPOPENG TAXI RANK, DISTRICT CAPRICORN VIA: DIBENG, DIBENG ROAD R3385, SEMANENG, SELOLO, SERAPE, SEDIE, KGOMO SCHOOL, NTLOLANE, MAHOAI,

MAKWATE,SCHOEMAN, PHOFU-PHETOLE ROAD R3386, MADIETANE, MANAMELA, MAINELENG, SETUMONG, MAMPHULO, SERALANE, BORATAPELO, MAHWAI ,GORDON, RAMALAPA, ZAAIPLAAS TO POLOKWANE INDIAN PLAZA TAXI RANK, DISTRICT CAPRICORN.

RETURN JOURNEY: VIA THE SAME ROUTE IN REVERSE

SUBJECT TO THE CONDITION THAT PASSENGERS MAY LOADED AND OFF-LOADED BETWEEN HARRY OPPENHEIMER AND ZAAIPLAAS AND ONLY OFF-LOADED BETWEEN ZAAIPLAAS AND POLOKWANE INDIAN PLAZA TAXI RANK.

7.1.1.4. Gilead (Aganang Rural) (Origin), Polokwane Rural (Destination) - brclp7002(520AL25100HA10048279)ROUTE 2

FORWARD JOURNEY

FROM GILEAD, DISTRICT CAPRICORN TO POLOKWANE INDIAN PLAZA TAXI RANK VIA: HWIBI, GOEDGEVONDEN, MOETAGARE, ALTONA, LEKHURENG, SESHEGO-GILEAD ROAD, IPOPENG TAXI RANK, R3396 ROAD, LEKHURENG, CHIPANA, SEMORISHI, BOSLAAGTE, PROSPECT, JUNO, CHLOE-THABANENG, MABOPANE, R19 ROAD, GORDON, RAMALAPA, VLAKFONTEIN, LEPOTLAKO, MADIETANE, SCHOEMAN, MAMPHULO, SETUMONG, CHLOE, RAMOSHOANE, RAMMOBOLA, KNOBEL HOSPITAL, RAMPURU, CERES, SELEPE, MANAMELA, KOMAPE, SESHEGO-CROSS, BLOODRIVER, SESHEGO MAGISTRATE, MADIBA PARK TO POLOKWANE INDIAN PLAZA TAXI RANK, DISTRICT CAPRICORN

SUBJECT TO THE CONDITION THAT PASSENGERS MAY BE LOADED AND OFF-LOADED ON THE FORWARD AND RETURN JOURNEY BETWEEN GILEAD AND KNOBEL HOSPITAL, AND MAY OFF-LOAD ONLY BETWEEN KNOBEL HOSPITAL AND SESHEGO ON THE FORWARD JOURNEY.

RETURN JOURNEY: VIA THE SAME ROUTE IN RETURN

7.1.1.5. ipopeng (Aganang Rural) (Origin), aganang municipality offices (Aganang Rural) (Destination) brclp70003(520AL4520AL500048280)ROUTE 3

FORWARD JOURNEY

FROM IPOPENG TAXI RANK, DISTRICT CAPRICORN TO AGANANG MUNICIPALITY OFFICES, DISTRICT CAPRICORN VIA: TIBANE, GORDON, RAMALAPA, VLAKFONTEIN, KGOROSHI, GA-SETSHABA TO AGANANG MUNICIPALITY OFFICES.

RETURN JOURNEY: VIA THE SAME ROUTE IN REVERSE

7.1.1.6. Gilead (Aganang Rural) (Origin), Bochum (Blouberg Rural) (Destination) - brclp70004(520AL252085Z10048281)ROUTE 4

FORWARD JOURNEY

FROM GILEAD, DISTRICT CAPRICORN TO BOCHUM TAXI RANK, DISTRICT CAPRICORN VIA: SESHEGO-GILEAD ROAD, TIBANEFONTEIN, PROSPECT, BOSLAAGTE, MAMEHLABE,PINKIE, SEBOTSE, AMBERGATE, ROZENKRNZ, BURGWAL, UITKYK, KRANZPLAAS, HARRISWISH, KGATLU, EARLYDAWN, COOPERSPARK, SCHOONGEZICHT TO BOCHUM TAXI RANK, DISTRICT CAPRICORN.

RETURN JOURNEY: VIA THE SAME ROUTE IN RWEVERSE

7.1.1.7. Harry Oppenheimer (Aganang Rural) (Origin), Indian centre Polokwane (Pietersburg) (Destination) -BRCLP000000(520AL3520AJY10187299)ROUTE 1

FORWARD JOURNEY

FROM HARRY OPPENHEIMER TO POLOKWANE INDIAN PLAZA TAXI RANK VIA; GILEAD, HWIBI, LEKHURENG, AMBERGATE, KRANSPLAAS, HARRISWISH, EALYDAWN, AURORA, LEWANENG, NORMA A&B, UITKYK 1,2&3, KGATLU, MANKGODI, SCHOENGEZIGHT, ROZENKRANS, SEBOTSE, MAMEHLABE, TIBANE, CHLOE, VLAKFONTEIN, GORDON, IPOPENG TAXI RANK, PROCEED TO SETUMONG, MAMPHULO, MADIETANE, PHOFFU, DIBENG, SELOLO, CHLOE THABANENG, KNOBEL HOSPITAL, AGANANG MUNICIPALITY VIA RAMPURU, CERES SELEPE, MANAMELA, SESHEGO MAGISTRATE, MADIBA PARK AND PROCEED TO POLOKWANE INDIANPLAZA TAXI RANK.

RETURN JOURNEY VIA THE SAME ROUTE IN REVERSE.

SUBJECT TO THE CONDITION THAT PASSENGERS MAY BE LOADED AND OFF-LOADED BETWEEN HARRY OPPENHEIMER AND CHLOE ON THE FORWARD AND RETURN JOURNEY, BUT ONLY OFF-LOADING BETWEEN AGANANG MUNICIPALITY AND POLOKWANE INDIAN PLAZA TAXI RANK.

ALTERNATIVE

FROM HARRY OPPENHEIMER TO POLOKWANE INDIAN PLAZA TAXI RANK VIA; GILEAD, HWIBI, LEKHURENG, AMBERGATE, KRANSPLAAS, HARRISWISH, EARLYDAWN, SCHOENGEZIGHT, ROZENKRANS, BOSLAAGTE, TIBANE, VLAKFONTEIN, GORDON, IPOPENG TAXI RANK, ZAAIPLAAS, LEPOTLAKO ON D19 ROAD VIA;WESTENBURG AND PROCEED TO INDIAN PLAZA TAXI RANK.

RETURN JOURNEY VIA THE SAME ROUTE IN REVERSE.

SUBJECT TO THE CONDITION THAT PASSENGERS MAY BE OFF-LOADED BETWEEN LEPOTLAKO AND POLOKWANE.

7.1.1.8. ipopeng (Aganang Rural) (Origin), Knobel Hospital (Aganang Rural) (Destination) -BRCLP1213140(520AL4520AD800187301)ROUTE 2

FORWARD JOURNEY

FROM IPOPENG TAXI RANK TO AGANANG MUNICIPALITY OFFICES VIA; TIBANE, GORDON, RAMALAPA, VLAKFONTEIN, KGOROSHI, SETSHABA, AGANANG MUNICIPALITY OFFICES AND PROCEED TO KNOBEL HOSPITAL.

RETURN JOURNEY VIATHE SAME ROUTE IN REVERSE.

SUBJECT TO THE CONDITION THAT NO LOADING FROM KGOROSHI AND GA-SETSHABA ON THE FORWARD AND RETURN JOURNEY

7.1.1.9. Gilead (Aganang Rural) (Origin), Bochum magistrates offices (Blouberg Rural) (Destination) -BRCLP987650(520AL2520AOE10187302)ROUTE 3

FORWARD JOURNEY

FROM GILEAD TO BOCHUM TAXI RANK VIA; SESHEGO, GILEAD ROAD, TIBANEFONTEIN, PROSPECT, BOSLAAGTE, MAMEHLABE, SEBOTSE, AMBERGATE, ROZENKRANZ, BURGWAL, UITKYK, KRANSPLAAS, HARRISWICH, KGATLU, EARLY DAWN, COOPERSPARK, SCHOENGEZIGT AND PROCEED TO BOCHUM TAXI RANK.

RETURN JOURNEY VIA THE SAME ROUTE IN REVERSE.

SUBJECT TO THE CONDITION THAT PASSENGERS MAY BE LOADED AND OFF-LOADED ALONG THE ROUTE

- 7.2.) Current List of Routes
- 7.2.1.) Minibus taxi-type service
- 7.2.1.1. Harry Oppenheimer (Aganang Rural) (Origin), Polokwane Rural (Destination) brclp7001(520AL35100HA10048278)ROUTE 1

FORWARD JOURNEY

FROM HARRY OPPENHEIMER, DISTRICT CAPRICORN TO IPOPENG TAXI RANK, DISTRICT CAPRICORN VIA: DIBENG, DIBENG ROAD R3385, SEMANENG, SELOLO, SERAPE, SEDIE, KGOMO SCHOOL, NTLOLANE, MAHOAI, MAKWATE,SCHOEMAN, PHOFU-PHETOLE ROAD R3386, MADIETANE, MANAMELA, MAINELENG, SETUMONG, MAMPHULO, SERALANE, BORATAPELO, MAHWAI,GORDON, RAMALAPA, ZAAIPLAAS TO POLOKWANE INDIAN PLAZA TAXI RANK, DISTRICT CAPRICORN.

RETURN JOURNEY: VIA THE SAME ROUTE IN REVERSE

SUBJECT TO THE CONDITION THAT PASSENGERS MAY LOADED AND OFF-LOADED BETWEEN HARRY OPPENHEIMER AND ZAAIPLAAS AND ONLY OFF-LOADED BETWEEN ZAAIPLAAS AND POLOKWANE INDIAN PLAZA TAXI RANK.

7.2.1.2. Gilead (Aganang Rural) (Origin), Polokwane Rural (Destination) - brclp7002(520AL25100HA10048279)ROUTE 2

FORWARD JOURNEY

FROM GILEAD, DISTRICT CAPRICORN TO POLOKWANE INDIAN PLAZA TAXI RANK VIA: HWIBI, GOEDGEVONDEN, MOETAGARE, ALTONA, LEKHURENG, SESHEGO-GILEAD ROAD, IPOPENG TAXI RANK, R3396 ROAD, LEKHURENG, CHIPANA, SEMORISHI, BOSLAAGTE, PROSPECT, JUNO, CHLOE-THABANENG, MABOPANE, R19 ROAD, GORDON, RAMALAPA, VLAKFONTEIN, LEPOTLAKO, MADIETANE,

SCHOEMAN,MAMPHULO, SETUMONG, CHLOE, RAMOSHOANE, RAMMOBOLA, KNOBEL HOSPITAL, RAMPURU,CERES, SELEPE, MANAMELA, KOMAPE,SESHEGO-CROSS, BLOODRIVER, SESHEGO MAGISTRATE, MADIBA PARK TO POLOKWANE INDIAN PLAZA TAXI RANK, DISTRICT CAPRICORN

SUBJECT TO THE CONDITION THAT PASSENGERS MAY BE LOADED AND OFF-LOADED ON THE FORWARD AND RETURN JOURNEY BETWEEN GILEAD AND KNOBEL HOSPITAL, AND MAY OFF-LOAD ONLY BETWEEN KNOBEL HOSPITAL AND SESHEGO ON THE FORWARD JOURNEY.

RETURN JOURNEY: VIA THE SAME ROUTE IN RETURN

7.2.1.3. ipopeng (Aganang Rural) (Origin), aganang municipality offices (Aganang Rural) (Destination) brclp70003(520AL4520AL500048280)ROUTE 3

FORWARD JOURNEY

FROM IPOPENG TAXI RANK, DISTRICT CAPRICORN TO AGANANG MUNICIPALITY OFFICES, DISTRICT CAPRICORN VIA: TIBANE, GORDON, RAMALAPA, VLAKFONTEIN, KGOROSHI, GA-SETSHABA TO AGANANG MUNICIPALITY OFFICES.

RETURN JOURNEY: VIA THE SAME ROUTE IN REVERSE

7.2.1.4. Gilead (Aganang Rural) (Origin), Bochum (Blouberg Rural) (Destination) - brclp70004(520AL252085Z10048281)ROUTE

FORWARD JOURNEY

FROM GILEAD, DISTRICT CAPRICORN TO BOCHUM TAXI RANK, DISTRICT CAPRICORN VIA: SESHEGO-GILEAD ROAD, TIBANEFONTEIN, PROSPECT, BOSLAAGTE, MAMEHLABE,PINKIE, SEBOTSE, AMBERGATE, ROZENKRNZ, BURGWAL, UITKYK, KRANZPLAAS, HARRISWISH, KGATLU, EARLYDAWN, COOPERSPARK, SCHOONGEZICHT TO BOCHUM TAXI RANK, DISTRICT CAPRICORN.

RETURN JOURNEY: VIA THE SAME ROUTE IN RWEVERSE

7.2.1.5. Polokwane Rural (Origin), Ellisras (Destination) - brclp70005(5100HA51005610048282)ROUTE 5

FORWARD JOURNEY

FROM POLOKWANE INDIAN PLAZA TAXI RANK, DISTRICT CAPRICORN TO ELLISRAS, DISTRICT WATERBERG VIA: EXCELSIOR STREET, DAHL STREET, BOK/ DEVINISH STREETS, MANDELA DRIVE, SESHEGO-GILEAD ROAD, BALTIMORE, SHONGOANE TO ELLISRAS KUDU TAXI RANK.

RETURN JOURNEY: VIA THE SAME ROUTE IN REVERSE

1) AOLPLPRE14171 2) KEEKWEDITSE MARY MAMPANE	3) P O BOX 524, MARISHANE, MARISHANE, 1064 JANE
9 8003080648088 4) LLPLOLB9845 Transfer of OL	FURSE - PIETERSBURG T/A 5) 1 x 15 (Seating)
6)	Gazette Number: APRIL2017 (26 Apr 2017)

7.1.) Proposed List of Routes

7.1.1.) Minibus taxi-type service

7.1.1.1. Jane Furse (Makhuduthamaga Rural) (Origin), polokwane pick `n pay taxi rank (Pietersburg) (Destination) -Brclp8005(52095E520AJX10048848)ROUTE I

JANE FURSE TAXI RANK TO POLOKWANE PICKN PAY TXI RANK

FROM JANE FURSE TAXI RANK DISTRICT SEKHUKHUNE TO POLOKWANE PICKN PAY TAXI RANK DISTRICT CAPRICORN VIA: MAMONE, TISANA, MARISHANE, PHAAHLA, LOBETHAL, DIPHAGANE, MASHABELA, MOHWELERE, MOLEBELEDI, MASEMOLA, VEEPLAAS ROUT, APEL CROSS, MARULANENG, LENTING, HABAKUK, LEBOWAKGOMO, SEPANAPUDI, R37, POLOKWANE CHURCH STREET, EXCELSIOR STREET, KRUGER STREET, PICK N PAY TAXI RANK

RETURN JOURNEY: FORWARD ROUTE IN REVERSE

CONDITIONS AND RESTRICTIONS: SUBJECT TO THE CONDITION THAT PASSENGERS MAY BE LOADEDED AND OFFLOADED FROM JANE FURSE TO LEBOWAKGOMO TAXI RANK AND NO LOADIN FROM LEBOWAKGOMO TO POLOKWANE ON THE FORWARD JOURNEY.

5) 1 x 13 (Seating)

Gazette Number: APRIL2017 (26 Apr 2017)

1) AOLPLPRE14173 2) Sello Mangope Sekwati 85031255490843) P.O Box 1934, Burgersfort, Capricorn, 1150 9 Pietersburg/Burgersfort Taxi Association

4) LLPLOLB22497 Transfer of OL

6)

6)	Gazette Number: APRIL2017 (26 Apr 2017)
7.1.) Proposed List of Routes7.1.1.) Minibus taxi-type service	
7.1.1.1. Polokwane Rural (Origin), Burgersfort (Greater Tubatso brclp791(5100HA82093C10048094)ROUTE 1.	e Rural) (Destination) -
FORWARD JOURNEY.	
TAXI RANK, BURGERSFORT DISTRICT SEKHÜKHÜ STREET, KERK STREET, R37, MOOILYK VILLAGE, (MAGOBADING VILLAGE, MOROKE VILLAGE, MANT MASHISHI, GA MANYAKA, SELALA, MATHIPA AND I MASHAMOTHANE VILLAGE, BOTHA 'S HOEK VILLA	DKWANE DISTRICT CAPRICORN TO BURGERSFORT TOWN NE VIA PRESIDENT KRUGERV STREET, BODENSTEIN GA PHASHA VILLAGE, SEOKODIBENG VILLAGE, SOKURWANENG CROSS, GA KGWETHE VILLAGE, GA DILOKONG, RIBA CROSS A & B, MADISENG VILLAGE, GE, STEELPOORT CROSS AND BUREGERSFORT TAXI RANK, .EX, R37, MARONE BUS & TAXI RANK AND BACK TO
GA PHASHA, SEOKODIBENG, MAGOBADING COR	IS THAT PASSENGERS BE OFFLOADED ONLY AT MOOILYK, DSS, MOROKE, MANTSOKURWANENG, GA KGWETHE, GA KONG, RIBA CROSS A & B, MADISENG, MASHAMOTHANE,
RETURN JOURNEY: VIA THE FORWARD JOURNEY	IN REVERSE.
PODUNGWANE A & B, METRO CROSS, MANG LE M FYNBOS, SMELTERS, VAN RHYN BRICKS, SOUTH	TATION, MASHITE CROSS, HWELESHANENG, SEROBANENG, IANG, STAANPLAAS, CHUENESPOORT, THOGWANENG, GATE COUNTRY LODGE, PENINA PARK, KERK STREET, PAUL GER STREET AND PICK ' PAY TAXI RANK, POLOKWANE
1) AOLPLPRE14174 2) Hlabishi Frans Makofane 4909135262	,
0 4) LLPLPRE76156 Amendment of Route 6)	Leolo Taxi Association 5) 1 x 15 (Seating) Gazette Number: APRIL2017 (26 Apr 2017)
7.1.) Proposed List of Routes7.1.1.) Minibus taxi-type service	
7.1.1.1. Burgersfort (Greater Tubatse Rural) (Origin), The Oaks BRCLP000111(52093C5208V910177410)ROUTE 1	(Drakensberg Rural) (Destination) -
FROM BURGERSFORT TO THE OAKS	
FORWARD JOURNEY	
FROM BURGERSFORT TAXI RANK USING,MAEPA, AND PROCEED TO THE OAKS TAXI RANK.	DHRIGSTAD,LEBOENG,TSWENYANE,MAKUPUNG,MANOTSHA
RETURN JOURNEY VIA THE SAME ROUTE IN REVE	ERSE.
7.1.1.2. Burgersfort (Greater Tubatse Rural) (Origin), Graskop	(Destination) - BRCLP110022(52093C81006F10177423)ROUTE 3
BURGERSFORT TO GRASKOP	
FORWARD JOURNEY	
	159
This gazette is also available	free online at www.gpwonline.co.za

FROM BURGERSFORT TAXI RANK USING, MAEPA, LETLAPIROANE, MATIBIDI AND PROCEED TO GRASKOP TAXI RANK.

ALTERNATIVE ROUTE

FROM BURGESFORT TAXI RANK, MAEPA, OHRIGSTAD, PILGRIMSREST AND PROCEED TO GRASKOP TAXI RANK.

RETURN JOURNEY VIA THE SAME ROUTE IN REVERSE.

SUBJICT TO THE CONDITION THAT NO LOADING BETWEEN BURGERSFORT AND GRASKOP ON THE FORWARD AND RETURN JOURNEY BUT PASSENGERS MAY BE OFF-LOADED ALONG THE ROUTE.

7.1.1.3. Burgersfort (Greater Tubatse Rural) (Origin), Phalaborwa (Ba-Phalaborwa Rural) (Destination) -BRCLP330022(52093C5209WQ10177443)ROUTE 4

BURGERSFORT TO PHALABORWA

FORWARD JOURNEY

FROM BURGERSFORT TAXI RANK USING, MAEPA, LETLAPIROANE, LEBOENG, STRYDOM TUNNEL, THE OAKS AND PROCEED TO PHALABORWA TAXI RANK.

RETURN JOURNEY VIA THE SAME ROUTE IN REVERSE.

SUBJECT TO THE CONDITION THAT NO PASSENGERS MAY BE LOADED BETWEEN BURGERSFORT AND PHALABORWA ON THE FORWARD AND RETURN JOURNEY BUT PASSENGERS MAY BE OFF-LOADED ALONG THE ROUTE.

7.1.1.4. Burgersfort (Greater Tubatse Rural) (Origin), Acornhoek (Bushbuckridge Rural) (Destination) -BRCLP54620(52093C8209C110177450)ROUTE 5

FROM BURGERSFORT TO ACORNHOEK

FORWARD JOURNEY

FROM BURGERSFORT TAXI RANK USING,MAEPA,LETLAPIROANE,LEBOENG,STRYDOM TUNNEL,KLASERIE AND PROCEED TO ACORNHOEK TAXI RANK.

RETURN JOURNEY VIA THE SAME ROUTE IN REVERSE

7.1.1.5. Burgersfort (Greater Tubatse Rural) (Origin), Penge (Greater Tubatse Rural) (Destination) -BRCLP19560(52093C52090100203128)ROUTE 2

FROM BURGERSFORT TO PENGE

FORWARD JOURNEY

FROM BURGERSFORT TAXI RANK TO PENGE USING, BOTHASOEK, PRAKTESIER AND PROCEED TO PENGE TAXI RANK.

ALTERNATIVE ROUTE FROM BURGERSFORT TO PENGE(MANKELE) USING DRESDEN,MANOK,ALVERTON,MAHLASHI,MAFARAFARA,PRAKTISEER,GA-MOTODI,TAUNG,MABOCHA,MAKOFA NE,SEKOPUNG,MAAKUBU,SEGORONG,GA-MOTSHANA,GA-MALEPE,PENGE,GA-MOKGOTHO,MAMOGOLO,MANK ELE.

RETURN JOURNEY VIA THE SAME ROUTE IN REVERSE.

SUBJECT TO THE CONDITION THAT PASSENGERS BE LOADED AND OFF-LOADED ALONG THE ROUTE AND NOT PROCEED TO KGOPANENG.

7.1.1.6. Burgersfort (Greater Tubatse Rural) (Origin), Tzaneen Rank (Tzaneen) (Destination) -EAST01(52093C520BJE10233297)ROUTE6

FORWARD JOURNEY

FROM BURGERSFORT TAXI RANK USING MAEPA,OHRISTAD, LETLAPIRWANE,LEBOENG,TSWENYANE,THE AOKS,AFCOLACO ,LENYENYE,NKOWANKOWA,PROCEED TO TZANEEN TAXI RANK.

RETURN JOURNEY VIA THE SAME ROUTE IN REVERSE.

SUBJECT TO THE CONDITION THAT NO PASSENGERS BE LOADED/OFF-LOADED ALONG THE WAY ON THE FORWARD AND RETURN JOURNEY.

- 7.2.) Current List of Routes
- 7.2.1.) Minibus taxi-type service
- 7.2.1.1. Burgersfort (Greater Tubatse Rural) (Origin), Phalaborwa (Ba-Phalaborwa Rural) (Destination) -BRCLP330022(52093C5209WQ10177443)ROUTE 4

BURGERSFORT TO PHALABORWA

FORWARD JOURNEY

FROM BURGERSFORT TAXI RANK USING,MAEPA,LETLAPIROANE,LEBOENG,STRYDOM TUNNEL,THE OAKS AND PROCEED TO PHALABORWA TAXI RANK.

RETURN JOURNEY VIA THE SAME ROUTE IN REVERSE.

SUBJECT TO THE CONDITION THAT NO PASSENGERS MAY BE LOADED BETWEEN BURGERSFORT AND PHALABORWA ON THE FORWARD AND RETURN JOURNEY BUT PASSENGERS MAY BE OFF-LOADED ALONG THE ROUTE.

7.2.1.2. Burgersfort (Greater Tubatse Rural) (Origin), Acornhoek (Bushbuckridge Rural) (Destination) -BRCLP54620(52093C8209C110177450)ROUTE 5

FROM BURGERSFORT TO ACORNHOEK

FORWARD JOURNEY

FROM BURGERSFORT TAXI RANK USING, MAEPA, LETLAPIROANE, LEBOENG, STRYDOM TUNNEL, KLASERIE AND PROCEED TO ACORNHOEK TAXI RANK.

RETURN JOURNEY VIA THE SAME ROUTE IN REVERSE

1) AOLPLPRE14178	2) LEDEKA STEVENS MAKEKETLANA	3) 202 HILLARY S	STREET, POLOKWANE, CAPRICORN,
8	6810145605081	0700	
not available	Additional Vehicle	5) 1 x 15 (Seating)	
6)		Gazette Number:	APRIL2017 (26 Apr 2017)

7.1.) Proposed List of Routes

7.1.1.) Scholar Transport

- 7.1.1.1. polokwane (Origin), polokwane (Destination) GG29(5100P75100P700239918)CONVEYANCE OF LEARNERS AND STAFF FROM 202 HILARY DRIVE MOVING THE JOIN DEMEER STR, VELDSPAAT STR, R81 TO COLLECT PASSENGERS AT THORNHILL, JOIN R71 TOWARDS MCDONALD, JOIN THABO MBEKI STR, TURN LEFT INTO CHURCH STR,R37, TURN RIGHT TO LEBOWAKGOMO ZONE A, PUBLIC WORKS, PROCEED TO MAMAOLO TO DROP LEARNERS AND STAFF AT KGAGATLOU SECONDARY SCHOOL.
- 7.1.2.) Organised group
- 7.1.2.1. Bendor Park (Pietersburg) (Origin), polokwane (Destination) GG26(52083P5100P700229425)ORGANISED PARTIES ROUTES

202 HILLARY DRIVE STREET, POLOKWANE – RSA – 202 HILLARY DRIVE STREET, POLOKWANE Conveyance of organized group from 202 HILLARY DRIVE STREET Polokwane Municipality to places within the republic of South Africa and return to the place where the party was picked up in the first instance. Subject to the condition that the conveyance of such a group of passengers shall only be conveyed provided the same party undertakes a forward and return journeys as a unit in the sole mutual purpose of attending one or more of the following:

- A. A wedding B. A funeral
- B. A funeralC. A religious ga
- C. A religious gathering D. A sport meeting
- 5. A oport mootin

E. A school or educational trip

- F. A picnic or any similar kind of organized entertainment or recreation
- Time table: as and when required
- Tariff: as per agreement

1) AOLPLPRE14178 2) MADINA KILLION MDHLULI	BOX 87, LULEKANI, MOPANI, 1392 Lulekani Taxi
9 6309225377083	Association
4) LLPLOLB18122 Additional Authority	5) 1 x 13 (Seating)
6)	Gazette Number: APRIL2017 (26 Apr 2017)

7.1.) Proposed List of Routes

7.1.1.) Minibus taxi-type service

7.1.1.1. Majeje Village (Ba-Phalaborwa Rural) (Origin), Phalaborwa (Ba-Phalaborwa Rural) (Destination) -BRCLP32(5209WR5209WQ00040342)ROUTE ONE

FORWARD JOURNEY

FROM MAJEJE VILLAGE TAXI RANK MOPANI DISTRICT TO PHALABORWA TAXI RANK MOPANI DISTRICT VIA LULEKANI AND INTO PHALABORWA TAXI RANK.

RETURN JOURNEY VIA THE SAME ROUTE IN REVERSE.

SUBJECT TO THE CONDITIONS THAT PASSENGERS MAY BE LOADED AND OFFLOADED ALONG THE ENTIRE ROUTE.

7.1.1.2. Lulekani (Ba-Phalaborwa Rural) (Origin), Namakgale (Ba-Phalaborwa Rural) (Destination) -BRCLP33(5209WR5209WS00040343)ROUTE TWO

FORWARD JOURNEY

FROM LULEKANI TAXI RANK MOPANI DISTRICT TO NAMAKGALE TAXI RANK MOPANI DISTRICT VIA: MATIKO-XAKAYA, HUMULANI, MAJEJE, KUDU REST CAMP, NAMAKGALE TAXI RANK.

RETURN JOURNEY VIA THE SAME ROUTE IN REVERSE.

SUBJECT TO THE CONDITIONS THAT PASSENGERS MAY BE LOADED AND OFFLOADED ALONG THE ENTIRE ROUTE.

7.1.1.3. Lulekani (Ba-Phalaborwa Rural) (Origin), Acornhoek (Bushbuckridge Rural) (Destination) -BRCLP34(5209WT5209C110040344)ROUTE THREE

FORWARD JOURNEY

FROM LULEKANI TAXI RANK MOPANI DISTRICT TO ACORNHOEK TAXI RANK BOHLABELA DISTRICT VIA: MAJEJE, MATIKO-XIKAYA, HUMBULANI, JOPIN R40, MIKA, HOEDSPRUIT, KLASERIE, ACORNHOEK TAXI RANK

RETURN JOURNEY VIA THE SAME ROUTE IN REVERSE.

SUBJECT TO THE CONDITIONS THAT PASSENGERS MAY BE LOADED AND OFFLOADED ALONG THE ENTIRE ROUTE.

7.1.1.4. Majeje Kudu Rest Camp (Ba-Phalaborwa Rural) (Origin), Giyani (Greater Giyani Rural) (Destination) -BRCLP35(5209WU5208KJ10040345)ROUTE FOUR

FORWARD JOURNEY

FROM MAJEJE KUDU REST CAMPTAXI RANK MOPANI DISTRICT TO GIYANI TAXI RANK MOPANI DISTRICT VIA: J.C.I. GRAVELLOTTE, LETSITELE, DZUMERI, MAGEVA, SEKHUNYANI, GIYANI TAXI RANK.

RETURN JOURNEY VIA THE SAME ROUTE IN REVERSE.

SUBJECT TO THE CONDITIONS THAT PASSENGERS MAY BE LOADED AND OFFLOADED ALONG THE ENTIRE ROUTE.

ALTERNATIVE ROUTE.

ROUTE FIVE

FORWARD JOURNEY

FROM MAJEJE KUDU REST CAMP TAXI RANK MOPANI DISTRICT TO GIYANI TAXI RANK MOPANI DISTRICT VIA: SELOANE, LETABA RANCH, MAKHUVA, MUXIYANI, MBHEDHLE, XIKHUMBA, SHAWELA, NKOMO, KREMETART, GIYANI TAXI RANK.

RETURN JOURNEY VIA THE SAME ROUTE IN REVERSE.

SUBJECT TO THE CONDITIONS THAT PASSENGERS MAY BE LOADED AND OFFLOADED ALONG THE ENTIRE ROUTE.

7.1.1.5. Majeje Kudu Rest Camp (Ba-Phalaborwa Rural) (Origin), Nwamitwa (Greater Tzaneen Rural) (Destination) -BRCLP037(5209WU5209WI10040350)ROUTE SEVEN

FORWARD JOURNEY

FROM MAJEJE KUDU REST CAMP TAXI RANK MOPANI DISTRICT TO MAMITWA TAXI RANK MOPANI DISTRICT VIA: R71 ROAD, NAMAKGALE TAXI RANK, GRAVELLOTE, TARENTAAL CROSS, DESIDE, MAMITWA TAXI RANK.

RETURN JOURNEY VIA THE SAME ROUTE IN REVERSE.

SUBJECT TO THE CONDITIONS THAT PASSENGERS MAY BE LOADED AND OFFLOADED ALONG THE ENTIRE ROUTE.

7.1.1.6. Majeje Kudu Rest Camp (Ba-Phalaborwa Rural) (Origin), Metz (Greater Tzaneen Rural) (Destination) -BRCLP38(5209WU5209WZ10040351)ROUTE EIGHT

FORWARD JOURNEY

FROM MAJEJE REST CAMP TAXI RANK MOPANI DISTRICT TO METZ TAXI RANK MOPANI DISTRICT VIA: JCI, GRAVELOTTE, LETSITELE, AFCOLACO ROAD, METZ TAXI RANK.

RETURN JOURNEY VIA THE SAME ROUTE IN REVERSE.

SUBJECT TO THE CONDITIONS THAT NO PASSENGERS MAY BE LOADED AT GRAVELOTTE, LETSITELE AND AFCOLACOAND OFFLOADED ALONG THE ENTIRE ROUTE.

7.1.1.7. Lulekani (Ba-Phalaborwa Rural) (Origin), Johannesburg Taxi Rank (Destination) -BRCLP39(5209WT1000Z310040352)ROUTE NINE

FORWARD JOURNEY

FROM LULEKANI / AKANANI TAXI RANK MOPANI DISTRICT TO PARK STATION /JOHANNESBURG TAXI RANK GAUTENG PROVINCE VIA: MICA ROAD, R71 ROAD, DE OAKES, R529 ROAD, LYDENBURG, DULSTROOM, BELFAST JOINING N4, JOIN N12, AND ENTER JOHANNESBURG TAXI RANK.

RETURN JOURNEY VIA THE SAME ROUTE IN REVERSE.

SUBJECT TO THE CONDITIONS THAT NO PASSENGERS MAY BE LOADED AT DE AOKS BUT MAY BE OFFLOADED ALONG THE ENTIRE ROUTE.

7.2.) Current List of Routes

7.2.1.) Minibus taxi-type service

7.2.1.1. Majeje Village (Ba-Phalaborwa Rural) (Origin), Phalaborwa (Ba-Phalaborwa Rural) (Destination) -BRCLP32(5209WR5209WQ00040342)ROUTE ONE

FORWARD JOURNEY

FROM MAJEJE VILLAGE TAXI RANK MOPANI DISTRICT TO PHALABORWA TAXI RANK MOPANI DISTRICT VIA LULEKANI AND INTO PHALABORWA TAXI RANK.

RETURN JOURNEY VIA THE SAME ROUTE IN REVERSE.

SUBJECT TO THE CONDITIONS THAT PASSENGERS MAY BE LOADED AND OFFLOADED ALONG THE ENTIRE ROUTE.

7.2.1.2. Lulekani (Ba-Phalaborwa Rural) (Origin), Acornhoek (Bushbuckridge Rural) (Destination) -BRCLP34(5209WT5209C110040344)ROUTE THREE

FORWARD JOURNEY

FROM LULEKANI TAXI RANK MOPANI DISTRICT TO ACORNHOEK TAXI RANK BOHLABELA DISTRICT VIA: MAJEJE, MATIKO-XIKAYA, HUMBULANI, JOPIN R40, MIKA, HOEDSPRUIT, KLASERIE, ACORNHOEK TAXI RANK

RETURN JOURNEY VIA THE SAME ROUTE IN REVERSE.

SUBJECT TO THE CONDITIONS THAT PASSENGERS MAY BE LOADED AND OFFLOADED ALONG THE ENTIRE ROUTE.

1) AOLPLPRE14179 2) SELLO AMOS SELEMELA	3) P O BOX 1566, LEPHALALE, WATERBERG, 0555
2 6510215348089	
4) not available New OL	5) 1 x 22 (Seating)
6)	Gazette Number: APRIL2017 (26 Apr 2017)

7.1.) Proposed List of Routes

7.1.1.) Staff service

7.1.1.1. Ellisras (Ellisras) (Origin), Ellisras (Ellisras) (Destination) - SEL0909(1201KK1201KK00248267)THE CONVEYANCE OF MEDUPI POWER STATION EMPLOYEES FROM 70 BLINKOOL STREET ONVERWACHT IN LEPHALALE TO MEDUPI POWER STATION, VIA LEPHALALE TOWN, MARAPONG AND THEN PROCEED TO MEDUPI POWER STATION AND RETURN VIA THE SAME ROUTE IN REVERSE.

TIME TABLE: MORNING TRIP: FROM ONVERWACHT 05H45 TO LEPHALALE TOWN 06H00 FROM LEPHALALE TOWN 06H00 TO MARAPONG 06H20 FROM MARAPONG 06H20 TO MEDUPI POWER STATION 06H45 FROM MEDUPI POWER STATION 06H45 TO ONVERWACHT 07H15

AFTERNOON TRIP: FROM ONVERWACHT 16H30 TO MEDUPI POWER STATION 17H00 FROM MEDUPI POWER STATION 17H00 TO MARAPONG 17H20 FROM MARAPONG 17H20 TO LEPHALALE TOWN 17H45 FROM LEPHALALE TOWN 17H45 TO ONVERWACHT 18H45.

1) AOLPLPRE14179 2) MATINI HENDRICK SEBOLA	3) P O BOX 1941, RADITSHABA, RADICHABA, 0718
5 8206166295084	KROMHOEK VIVO TAXI ASSOCIATION
 4) LLPLOLB27112 Additional Authority 6) 	5) 1 x 15 (Seating) Gazette Number: APRIL2017 (26 Apr 2017)

7.1.) Proposed List of Routes

7.1.1.) Minibus taxi-type service

7.1.1.1. Gedion (Blouberg Rural) (Origin), Kromhoek (Blouberg Rural) (Destination) -BRCLP1315(52087752088000047805)ROUTE 1.

FROM GED1ON VILLAGE TAXI RANK DISTRICT CAPRICORN TO KROMHOEK VILLAGE DISRICT CAPRICORN VIA GA MOTADI, WEGDRAAI, SLAAPHOEK, GOUDMYN, TOWERFONTEIN, ELDORADO, GA MASHAMAITE, MAKGARI, ESORINGA, PAX, BURGERUGHT, LOVELY, MOKOENA, DE VREDE, KROMHOEK VILLAGE.

SUBJECT TO THE CONDITION THAT PASSENGERS MAY BE LOADED AND OFFLOADED ALONG THE ROUTE.

RETURN JOURNEY: VIA THE FORWARD ROUTE IN REVERSE WITH THE SAME CONDITIONS AS IN THE FORWARD ROUTE.

7.1.1.2. Ga-Ramaswikana (Blouberg Rural) (Origin), Kromhoek (Blouberg Rural) (Destination) -BRCLP1316(52087K52088000047806)ROUTE 2.

FROM GA RAMASWIKANA VILLAGE TAXI RANK DISTRICT CAPRICORN TO KROMHOEK VILLAGE VIA

GROOTPAN, SIAS, MOISIMANE, LONDON, ROYSTON, RADIPATLANA, TAAIBOSCH, DE VREDE AND KROMHOEK.

SUBJECT TO THE CONDITION THAT PASSNEGERS MAY BE LOADED AND OFFLOADED ALONG THE ROUTE.

RETURN JOURNEY: VIA THE FORWARD ROUTE IN REVERSE WITH THE SAME CONDITION.

7.1.1.3. Kromhoek (Blouberg Rural) (Origin), polokwane pick `n pay taxi rank (Pietersburg) (Destination) -BRCLP1317(520880520AJX10047807)ROUTE 3.

FROM KROMHOEK VILLAGE TAXI RANK, DISTRICT CAPRICORN TO POLOKWANE PICK 'N PAY TAXI RANK, POLOKWANE DISTRICT CAPRICORN VIA ROAD D1589, VIVO, R521, DENDRON, POLOKWANE, LADANNA, WITKLIP STREET, LANDDROS MAREE STREET, EXCELSIOR STREET, CHURCH STREET AND PICK 'N PAY TAXI RANK.

SUBJECT TO THE CONDITION THAT PASSENGERS MAY BE LOADED AND OFFLOADED BETWEEN KROMHOEK AND DENDRON AND LOADING AND OFFLOADING BETWEEN DENRON AND POLOKWANE.

RETURN JOURNEY: VIA THE FORWARD ROUTE IN REVERSE.

SUBJECT TO THE RESTRICTION THAT NO PASSENGERS BE LOADED BETWEEN POLOKWANE AND DENDRON AND THAT PASSENGERS MAY BE LOADED BETWEEN DENDRON AND KROMHOEK.

7.1.1.4. Kromhoek (Blouberg Rural) (Origin), Senwabarwana (Blouberg Rural) (Destination) -BRCLP1318(520880520AK700047808)ROUTE 4.

FROM KROMHOEK VILLAGE TAXI RANK DISTRICT CAPRICORN TO SENWABARWANA (BOCHUM) TAXI RANK DISTRICT CAPRICORN VIA ROAD D1589, KGOBOKANANG, INDERMARK VILLAGE AND SENWABARWANA (BOCHUM) TAXI RANK.

SUBJECT TO THE CONDITION THAT PASSNEGERS BE LOADED AND OFFLOADED ALONG THE ROUTE.

RETURN JOURNEY: VIA THE FORWARD ROUTE IN REVERSE WITH THE SAME CONDITION.

7.1.1.5. Indermark/Dikgomong (Blouberg Rural) (Origin), Makhado (Louis Trichardt Rural) (Destination) -BRCLP1314(5208715209EZ10047809)ROUTE 5.

FROM INDERMAK VILLAGE TAXI RANK, DISTRICT CAPRICORN TO MAKHADO TOWN (LOUIS TRICHARDT) ELTIVILLAS SHOPPING COMPLEX TAXI RANK DISTRICT VHEMBE VIA: KGOBOKANANG, VIVO TOWN, R522, BUYSDORP, SEKGWARENG, MAEPANE, MAKHADO (LOUIS TRICHARDT) WERDA GARAGE, MONICA STREET, SHONGADZWI AND ELTIVILLAS SHOPPING COMPLEX TAXI RANK.

SUBJECT TO THE CONDITION THAT PASSENGERS MAY BE LOADED BETWEEN BUYSDORP AND MAEPANE AND THAT NO PASSENGERS BE LOADED BETWEEN MAEPANE AND MAKHADO.

RETURN JOURNEY: VIA THE FORWARD ROUTE IN REVERSE.

SUBJECT TO THE CONDITION THAT PASSENGERS MAY BE LOADED ALONG THE ROUTE BUT NO OFFLOADING BETWEEN MAKHADO AND MAEPANE VILLAGE.

7.1.1.6. Kromhoek (Blouberg Rural) (Origin), Alldays (Blouberg Rural) (Destination) -BRCLP1320(5208805201NL00047810)ROUTE 6.

FROM KROMHOEK VILLAGE TAXI RANK, DISTRICT CAPRICORN TO ALLDAYS TOWN TAXI RANK DISTRICT CAPRICORN VIA R521, TAAIBOSCH, PONTDRIFT AND ALLDAYS.

SUBJECT TO THE CONDITION THAT PASSENGERS LOADED AND OFFLOADED ALONG THE ROUTE.

RETURN JOURNEY: VIA THE FORWARD ROUTE IN REVERSE WITH SAME CONDITION.

7.1.1.7. Kromhoek (Blouberg Rural) (Origin), Maleboho Village (Blouberg Rural) (Destination) -BRCLP1321(520880520AK800047811)ROUTE 7.

FROM KROMHOEK VILLAGE TAXI RANK DISTRICT CAPRICORN TO MALEBOHO VILLAGE TRIBAL OFFICE TAXI RANK DISTRICT CAPRICORN VIA MOKOENA, LOVELY FARM, BURGERUGHT, MY DARLING, SEPHIKENG, SESALONG, MOHLABENG WA MALOMALOKELO AND MALEBOHO TRIBAL OFFICE.

SUBJECT TO THE CONDITION THAT PASSENGERS MAY BE LOADE AND OFFLOADED ALONG THE ROUTE.

RETURN JOURNEY: VIA THE FORWARD JOURNY IN REVERSE WITH THE SAME CONDITION.

7.1.1.8. Eldorado (Blouberg Rural) (Origin), Tolwe (Blouberg Rural) (Destination) -BRCL071291(52087G520AP400052556)ROUTE 8

> FROM ELDORADO TAXI RANK LOADING ZONE FROM THE FOLLOWING VLLAGES-ELDORADO, ESSORINKA, TOVERFONTEIN, GOUTMAIN, SLAAPHOEK, WEGDRAAI, GA-MOTADI (BERSBA).GEDION TAXI RANK, GA-MOTADI, TURN LEFT AND CROSS MOGALAKWENA RIVER, TURN LEFT TO TOLWE ROAD, PASS POLICESTATION, TOLWE FILLING AND SHOPING COMPLEX (TOLWE TAXI RANK), TURN RIGHT MARTINDRIFT, MASTROOM.

RETURN JOURNEY: VIA THE FORWARD JOURNEY IN REVERSE WITH THE SAME CONDITION.

- 7.1.1.9. Plantjan (Blouberg Rural) (Origin), Eldorado (Blouberg Rural) (Destination) -BRCLP71292(520AP552087G00052557)ROUTE 9
 FROM PLAATJAN BORDER AND RESTING PLACE, TURN RIGHT TO PLAATJAN KONTANT WINKEL, TUGELA SANBOU, ZANZIBA BORDER, SANBOU POLICE, TURN RIGHT, SANDBERRY CROSS MOGALAKWENA RIVER, SIMOSN,GROOTPAN, LONDON,UNIONSLOOP, RADIPATLANA, DANKIE,RAMOTSHO, ARRIE, AND TURN BACK AND TURN BACK TO SIAS, TURN BACK TO RAMOTSHO,DANKIE,TURN RIGHT TO ELDORADO TAXI RANK. RETURN JOURNEY: VIA THE FORWARD ROUTE IN REVERSE WITH THE SAME CONDITION.
- 7.1.1.1 Kromhoek (Blouberg Rural) (Origin), GERMISTON MAIN TAXI RANK (Destination) -BRCLP98203(5208801001MM10224765)ROUTE 10

FORWARD JOURNEY

LOADING FROM KROMHOEK TAXI RANK PROCEED TO VIVO TURN INTO R521 TO DENDRON, PROCEED TO POLOKWANE N1 TO R101 TO MOKOPANE, MOOKGOPONG, MODIMOLLE, BELA-BELA, HAMMANSKRAAL, PRETORIA INTO R21(OFF-RAMP TO OLIFANSFONTEIN), OAKMOOR PROCEED TO KEMPTONPARK,

O.R TAMBO, ELANDFONTEIN PROCEED TO GERMISTON MAIN TAXI RANK(OFF-LOADING AND LOADING)

ALTERNATIVE

LOADING FROM KROMHOEK TAXI RANK PROCEED TO VIVO TURN INTO R521 TO DENDRON, PROCEED TO POLOKWANE N1 TOLL ROAD (OFF-RAMP TO HAMMANSKRAAL), PRETORIA INTO R21(OFF-RAMP TO OLIFANSFONTEIN), OAKMOOR PROCEED TO KEMPTONPARK, O.R TAMBO, ELANDFONTEIN PROCEED TO GERMISTON MAIN TAXI RANK(OFF-LOADING AND LOADING)

RETURN JOURNEY VIA THE SAME ROUTE IN RETURN.

- 7.2.) Current List of Routes
- 7.2.1.) Minibus taxi-type service
- 7.2.1.1. Gedion (Blouberg Rural) (Origin), Kromhoek (Blouberg Rural) (Destination) -BRCLP1315(52087752088000047805)ROUTE 1.

FROM GED1ON VILLAGE TAXI RANK DISTRICT CAPRICORN TO KROMHOEK VILLAGE DISRICT CAPRICORN VIA GA MOTADI, WEGDRAAI, SLAAPHOEK, GOUDMYN, TOWERFONTEIN, ELDORADO, GA MASHAMAITE, MAKGARI, ESORINGA, PAX, BURGERUGHT, LOVELY, MOKOENA, DE VREDE, KROMHOEK VILLAGE.

SUBJECT TO THE CONDITION THAT PASSENGERS MAY BE LOADED AND OFFLOADED ALONG THE ROUTE.

RETURN JOURNEY: VIA THE FORWARD ROUTE IN REVERSE WITH THE SAME CONDITIONS AS IN THE FORWARD ROUTE.

7.2.1.2. Ga-Ramaswikana (Blouberg Rural) (Origin), Kromhoek (Blouberg Rural) (Destination) -BRCLP1316(52087K52088000047806)ROUTE 2.

FROM GA RAMASWIKANA VILLAGE TAXI RANK DISTRICT CAPRICORN TO KROMHOEK VILLAGE VIA GROOTPAN, SIAS, MOISIMANE, LONDON, ROYSTON, RADIPATLANA, TAAIBOSCH, DE VREDE AND KROMHOEK.

SUBJECT TO THE CONDITION THAT PASSNEGERS MAY BE LOADED AND OFFLOADED ALONG THE ROUTE.

RETURN JOURNEY: VIA THE FORWARD ROUTE IN REVERSE WITH THE SAME CONDITION.

7.2.1.3. Kromhoek (Blouberg Rural) (Origin), polokwane pick `n pay taxi rank (Pietersburg) (Destination) -BRCLP1317(520880520AJX10047807)ROUTE 3.

FROM KROMHOEK VILLAGE TAXI RANK, DISTRICT CAPRICORN TO POLOKWANE PICK 'N PAY TAXI RANK, POLOKWANE DISTRICT CAPRICORN VIA ROAD D1589, VIVO, R521, DENDRON, POLOKWANE, LADANNA, WITKLIP STREET, LANDDROS MAREE STREET, EXCELSIOR STREET, CHURCH STREET AND PICK 'N PAY TAXI RANK.

SUBJECT TO THE CONDITION THAT PASSENGERS MAY BE LOADED AND OFFLOADED BETWEEN KROMHOEK AND DENDRON AND LOADING AND OFFLOADING BETWEEN DENRON AND POLOKWANE.

RETURN JOURNEY: VIA THE FORWARD ROUTE IN REVERSE.

SUBJECT TO THE RESTRICTION THAT NO PASSENGERS BE LOADED BETWEEN POLOKWANE AND DENDRON AND THAT PASSENGERS MAY BE LOADED BETWEEN DENDRON AND KROMHOEK.

7.2.1.4. Kromhoek (Blouberg Rural) (Origin), Senwabarwana (Blouberg Rural) (Destination) -BRCLP1318(520880520AK700047808)ROUTE 4.

FROM KROMHOEK VILLAGE TAXI RANK DISTRICT CAPRICORN TO SENWABARWANA (BOCHUM) TAXI RANK DISTRICT CAPRICORN VIA ROAD D1589, KGOBOKANANG, INDERMARK VILLAGE AND SENWABARWANA (BOCHUM) TAXI RANK.

SUBJECT TO THE CONDITION THAT PASSNEGERS BE LOADED AND OFFLOADED ALONG THE ROUTE.

RETURN JOURNEY: VIA THE FORWARD ROUTE IN REVERSE WITH THE SAME CONDITION.

7.2.1.5. Indermark/Dikgomong (Blouberg Rural) (Origin), Makhado (Louis Trichardt Rural) (Destination) -BRCLP1314(5208715209EZ10047809)ROUTE 5.

FROM INDERMAK VILLAGE TAXI RANK, DISTRICT CAPRICORN TO MAKHADO TOWN (LOUIS TRICHARDT) ELTIVILLAS SHOPPING COMPLEX TAXI RANK DISTRICT VHEMBE VIA: KGOBOKANANG, VIVO TOWN, R522, BUYSDORP, SEKGWARENG, MAEPANE, MAKHADO (LOUIS TRICHARDT) WERDA GARAGE, MONICA STREET, SHONGADZWI AND ELTIVILLAS SHOPPING COMPLEX TAXI RANK.

SUBJECT TO THE CONDITION THAT PASSENGERS MAY BE LOADED BETWEEN BUYSDORP AND MAEPANE AND THAT NO PASSENGERS BE LOADED BETWEEN MAEPANE AND MAKHADO.

RETURN JOURNEY: VIA THE FORWARD ROUTE IN REVERSE.

SUBJECT TO THE CONDITION THAT PASSENGERS MAY BE LOADED ALONG THE ROUTE BUT NO OFFLOADING BETWEEN MAKHADO AND MAEPANE VILLAGE.

7.2.1.6. Kromhoek (Blouberg Rural) (Origin), Alldays (Blouberg Rural) (Destination) -BRCLP1320(5208805201NL00047810)ROUTE 6.

FROM KROMHOEK VILLAGE TAXI RANK, DISTRICT CAPRICORN TO ALLDAYS TOWN TAXI RANK DISTRICT CAPRICORN VIA R521, TAAIBOSCH, PONTDRIFT AND ALLDAYS.

SUBJECT TO THE CONDITION THAT PASSENGERS LOADED AND OFFLOADED ALONG THE ROUTE.

RETURN JOURNEY: VIA THE FORWARD ROUTE IN REVERSE WITH SAME CONDITION.

7.2.1.7. Kromhoek (Blouberg Rural) (Origin), Maleboho Village (Blouberg Rural) (Destination) -BRCLP1321(520880520AK800047811)ROUTE 7.

FROM KROMHOEK VILLAGE TAXI RANK DISTRICT CAPRICORN TO MALEBOHO VILLAGE TRIBAL OFFICE TAXI RANK DISTRICT CAPRICORN VIA MOKOENA, LOVELY FARM, BURGERUGHT, MY DARLING, SEPHIKENG, SESALONG, MOHLABENG WA MALOMALOKELO AND MALEBOHO TRIBAL OFFICE.

SUBJECT TO THE CONDITION THAT PASSENGERS MAY BE LOADE AND OFFLOADED ALONG THE ROUTE.

RETURN JOURNEY: VIA THE FORWARD JOURNY IN REVERSE WITH THE SAME CONDITION.

7.2.1.8. Eldorado (Blouberg Rural) (Origin), Tolwe (Blouberg Rural) (Destination) -BRCL071291(52087G520AP400052556)ROUTE 8

> FROM ELDORADO TAXI RANK LOADING ZONE FROM THE FOLLOWING VLLAGES-ELDORADO, ESSORINKA, TOVERFONTEIN, GOUTMAIN, SLAAPHOEK, WEGDRAAI, GA-MOTADI (BERSBA).GEDION TAXI RANK, GA-MOTADI, TURN LEFT AND CROSS MOGALAKWENA RIVER, TURN LEFT TO TOLWE ROAD, PASS POLICESTATION, TOLWE FILLING AND SHOPING COMPLEX (TOLWE TAXI RANK), TURN RIGHT MARTINDRIFT, MASTROOM.

RETURN JOURNEY: VIA THE FORWARD JOURNEY IN REVERSE WITH THE SAME CONDITION.

7.2.1.9. Plantjan (Blouberg Rural) (Origin), Eldorado (Blouberg Rural) (Destination) -

BRCLP71292(520AP552087G00052557)ROUTE 9 FROM PLAATJAN BORDER AND RESTING PLACE, TURN RIGHT TO PLAATJAN KONTANT WINKEL, TUGELA SANBOU, ZANZIBA BORDER, SANBOU POLICE, TURN RIGHT, SANDBERRY CROSS MOGALAKWENA RIVER, SIMOSN,GROOTPAN, LONDON,UNIONSLOOP, RADIPATLANA, DANKIE,RAMOTSHO, ARRIE, AND TURN BACK AND TURN BACK TO SIAS, TURN BACK TO RAMOTSHO,DANKIE,TURN RIGHT TO ELDORADO TAXI RANK. RETURN JOURNEY: VIA THE FORWARD ROUTE IN REVERSE WITH THE SAME CONDITION.

1) AOLPLPRE14181 2) Mpho David Lekoana 8911065465080	3) Box 28, Rosano, Capricorn, 0723 Mankweng Taxi
8	Association
4) LLPLOLB29000 Additional Authority	5) 1 x 15 (Seating)
6)	Gazette Number: APRIL2017 (26 Apr 2017)

7.1.) Proposed List of Routes

7.1.1.) Minibus taxi-type service

7.1.1.1. Dikgale/Mantheding (Polokwane Rural) (Origin), Indian centre Polokwane (Pietersburg) (Destination) brclp0717(5208GA520AJY00048373)ROUTE ONE

FROM DIKGALE VILLAGETAXI RANK DISTRICT CAPRICORN TO POLOKWANE PICK N PAY TAXI RANK, POLOKWANE CITY DISTRICT CAPRICORN VIA MAROBALA TAXI RANK, MAKGOBA, ZZ2 GA-MAPONTO, TITIBE, DIKGOPHENG, KGWARENG, MOKGOPO, MASELAPHALENG, MANTHEDING, MADIGA, SEBAYENG TAXI RANK, SEBAYENG TOWN, SEGOPYE VILLAGE, POTSE TAXI RANK, MEHLAKONG, VAN VUURNEN, MOSHATE, NTSIMA, PHEPELE, SEFATENG, PHIRIKOLOBE, MAPHOTO, KGOKONG, RAMOSHAI, KANE TJALE, HOUTBOSDORP ROAD KAMA, MATSIE, MOTHOLO, MAMOTINTANE, SYFERKUIL, MANKWENG UNIT C, MANKWENG MAGISTRATE OFFICES, UNIVERSITY OF LIMPOPO AND RETUN VIA TURFLOOP, SOLOMONDALE, MANTHEDING MAPONDO, MMAROBALA AND PROCEED TO POLOKWANE VIA SOLOMONDALETAXI RANK, TURFLOOP/SOLOMONDALE ROAD R526, MAKOTOPONG GA MAMABOLO TAXI RANK, GA BABY, STASENG, MOKWANSHENG, MOTHIMAKO, GA-MALATJI, MAKGWARENG, GA-MOTHIBA, NOBODY: ALTERNATIVE: MAKOTOPONG T/JUNCTION, KOTISHENG T/JUNCTION, BOLOVIA LODGE, BEN DAO GARAGE, POLOKWANE - MUNNIK AVENUE, JORISSEN STREET, POLOKWANE PICK N PAY TAXI RANK, CHURCH STREET EXCELSIOR STREET, LANDROS MAREE STREET, LADANNA, VELDPAD STREET, SABC, SAB, POLOKWANE INTERNATIONAL AIRPORT AND RETURN VIA PLEIN STREET, POLOKWANE HOSPITAL, VAN DER STEL STREET, POTGIETER STREET, JORISSEN STREET BACK TO POLOKWANE PICK N PAY TAXI RANK.

RETURN JOURNEY: VIA THE FORWARD JOURNEY IN REVERSE

CONDITIONS AND RESTRICTIONS: SUBJECT TO THE CONDITIONS THAT PASSENGERS MAY BE LOADEDAND OFFLOADED ALONG THE ROUTE FROM DIKGALE TO POLOKWANE PICK N PAY TAXI RANK BUT SUBJECT TO THE RESTRICTION THAT NO PASSENGERS BE LOADED BETWEEN POLOKWANE PICK AND PAY TAXI AND POLOKWANE INTERNATIONAL AIRPORT, POLOKWANE PROVINCIAL HOSPITAL AND POLOKWANE PICK AND PAY TAXI RANK

7.1.1.2. Boyne (Polokwane Rural) (Origin), polokwane pick `n pay taxi rank (Pietersburg) (Destination) -Brclp0718(520997520AJX00048374)ROUTE TWO

FROM BOYNE VILLAGE TAXI RANK, DISTRICT CAPRICORN TO POLOKWANE PICK AND PAY TAXI RANK, POLOKWANE DISTRICT CAPRICORN VIA R71, VIKING, THABAKGONE, BADIMONG, MALESA, MENTZ, MAMABOLO VILLAGE, MOSHATE DISTRICTCAPRICORN VIA KOMANENG TAXI RANK MASELAPHALENG VILLAGE, TSWARE TAXI RANK, SELELENG, MAILULA MOROPO, MALAHLELA, KGWARA, MAMPHAKA, SPITSKOP, THUNE, MONGWARENG, MONYOANENG, KOMANENG, R71, MAKANYE CROSS, MANKWENG UNIVERSITY OF LIMPOPO, MOTHAPO VILLAGE, MAGOWA TAXI RANK, HORO, TJATJANENG, MOSHATE, PHUTI, PHOMOLONG, MAKGWARENG, NOKO, RAMOGALE, THOKA, TINTIS, SCORE SUPERMARKET TAXI RANK, HOUTBOSDORP, MANKWENG HOSPITAL, MAGISTRATE OFFICES, R71 VIA MAKANYE, NOBODYVILLAGE, MATHIBASKRAAL, RAMATHLODI PARK, DALMADA, PEPPS, SAVANNA, THABO MBEKI STREET, CHURCH STREET, POLOKWANE PIK AND PAY TAXI RANK

RETURN: JOURNEY: VIA THE FORWARD ROUTE IN REVERSE

CONDITIONS AND RESTRICTIONS: SUBJECT TO THE CONDITION THAT PASSENGERS MAY BE LOADED AND OFFLOADED ALONG THE ENTIRE ROUTE

7.1.1.3. polokwane pick `n pay taxi rank (Pietersburg) (Origin), Tzaneen (Tzaneen) (Destination) brclp0719(520AJX5208Q010048376)ROUTE THREE FROM POLOKWANE PICK N PAY TAXI RANK, POLOKWANE DISTRICT CAPRICORN TO TZANEEN PICK N PAY MALL, TZANNEN TOWN DISTRICT MOPANI VIA CHURCH STREET, GROBLER STREET, R71 AND/OR R528, HAENETZBURG, TZANEEN UP TO NUMBER3020 AGATHA STREET, PICK N PAY MALL

RETURN JOURNEY: VIA THE FORWARD TRIP IN REVERSE

SUBJECT TO THE RESTRICTION NO PASSENGERS BE LOADED AND OFFLOADED ALONG R71 AND/ORR528 EXCEPT AT HAENETZBURG, WHERE PASSENGERS MAY ONLY BE OFFLOADED.

7.1.1.4. Dikgale/Mantheding (Polokwane Rural) (Origin), Mall of the North taxi rank (polokwane) (Destination) -BRCLP102030(5208GA520B5T00169954)ROUTE FOUR 4.1

FROM GA-DIKGALE VILLAGE AND SURROUNDING AREAS USING ROAD R81 TO MALL OF THE NORTH.

RETURN JOURNEY VIA THE SAME ROUTE IN REVERSE

ALTERNATIVE ROUTE

FROM DIKGALE/MANTHEDING, BOLIVIA LODGE, THORNHILL PROCEED WITH MUNNIK AVENUE, TURN RIGHT INTO JORISSEN STREET TURN RIGHT INTO CHURCH STREET OFF-LOADING AT PICK AND PAY.

RETURN JOUERNEY VIA THE SAME ROUTE IN REVERSE

ALTERNATIVE ROUTE

FROM PICK AND PAY TAXI RANK, PROCEED WITH CHURCH STREET, TURN RIGHT INTO EXCELSIOR STREET TURN LEFT INTO MARKET STREET, PROCEED WITH WITKLIP STREET TO LADANNA, TURN RIGHT INTO VERMUKULEIT STREET, TURN LEFT INTO LANDROS MARE STREET, TURN LEFT INTO POLOKWANE INTERNATIONAL AIRPORT(OFF-LOADING ONLY)SAB(OFF-LOADING ONLY), TURN RIGHT INTO VELDSPAAT STREET TURN LEFT INTO MUNNIK AVENUE, TURN LEFT INTO MALL OF THE NORTH, LOADING AND OFF-LOADING AND PROCEED TO DIKGALE/MANTHEDING.

4.2

FROM MANKWENG, GA-MOTHIBA, GA-MOTHAPO, NOBODY JOINING ROAD R71, DALMADA, ONWVERWARGHT, RAMAHLODI PARK, MYNGENOEGEN AREA AND PROCEED TO MALL OF THE NORTH VIA NI. RETURN JOURNEY VIA THE SAME ROUTE IN REVERSE

7.2.) Current List of Routes

- 7.2.1.) Minibus taxi-type service
- 7.2.1.1. Boyne (Polokwane Rural) (Origin), polokwane pick `n pay taxi rank (Pietersburg) (Destination) -Brclp0718(520997520AJX00048374)ROUTE TWO

FROM BOYNE VILLAGE TAXI RANK, DISTRICT CAPRICORN TO POLOKWANE PICK AND PAY TAXI RANK, POLOKWANE DISTRICT CAPRICORN VIA R71, VIKING, THABAKGONE, BADIMONG, MALESA, MENTZ, MAMABOLO VILLAGE, MOSHATE DISTRICTCAPRICORN VIA KOMANENG TAXI RANK MASELAPHALENG VILLAGE, TSWARE TAXI RANK, SELELENG, MAILULA MOROPO, MALAHLELA, KGWARA, MAMPHAKA, SPITSKOP, THUNE, MONGWARENG, MONYOANENG, KOMANENG, R71, MAKANYE CROSS, MANKWENG UNIVERSITY OF LIMPOPO, MOTHAPO VILLAGE, MAGOWA TAXI RANK, HORO, TJATJANENG, MOSHATE, PHUTI, PHOMOLONG, MAKGWARENG, NOKO, RAMOGALE, THOKA, TINTIS, SCORE SUPERMARKET TAXI RANK, HOUTBOSDORP, MANKWENG HOSPITAL, MAGISTRATE OFFICES, R71 VIA MAKANYE, NOBODYVILLAGE, MATHIBASKRAAL, RAMATHLODI PARK, DALMADA, PEPPS, SAVANNA, THABO MBEKI STREET, CHURCH STREET, POLOKWANE PIK AND PAY TAXI RANK

RETURN: JOURNEY: VIA THE FORWARD ROUTE IN REVERSE

CONDITIONS AND RESTRICTIONS: SUBJECT TO THE CONDITION THAT PASSENGERS MAY BE LOADED AND OFFLOADED ALONG THE ENTIRE ROUTE

- 1) AOLPLPRE14184 2) Mashegwaneng Gladys Fenyane 4 5901250764085
- 4) LLPLOLB13325 Transfer of OL

6)

- Box 159, JANEFURSE, SEKHUKHUNE, 1085 Sekhukhune Taxi Association
- 5) 1 x 14 (Seating)
- Gazette Number: APRIL2017 (26 Apr 2017)

7.1.) Proposed List of Routes

- 7.1.1.) Minibus taxi-type service
- 7.1.1.1. Jane Furse (Makhuduthamaga Rural) (Origin), Lydenburg (Lydenburg) (Destination) -BRCLP0800(52095E8200XJ10048748)ROUTE 1.

FROM JANE FURSE TAXI RANK DISTRICT SEKHUKHUNE TO LYDENBURG TOWN, MPUMALAGA PROVINCE, VIA MORETSELE, MOKGANE, MAPHOPHA, RANTHO, MASHA, MALEKANE, ROOIBRIDGE ROAD NO R555, STEELPOORT, BURGERSFORT TAXI RANK, PHEPHENG T JUNCTION, KAALFONTEIN, SHAGA, BOSCHFONTEIN, ROOIKRANS, LYDENBURG TAXI RANK RETURN JOURNEY VIA THE SAME ROUTE IN REVERSE.

SUBJECT TO THE CONDITION THAT PASSENGERS MAY BE LOADED AND OFF LOADED ALONG THE ENTIRE ROUTES.

7.1.1.2. Jane Furse (Makhuduthamaga Rural) (Origin), Mphanama (Makhuduthamaga Rural) (Destination) -BRCLP08001(52095E520ALT00048749)ROUTE 2

FROM JANE FURSE TAXI RANK DISTRICT SEKHUKHUNE TO MPHANAMA CROSS DISTRICT SEKHUKHUNE VIA MARULANENG, SEGOLO, RADINGWANA, AND MPHANAMA TAXI RANK, RETURN JOURNEY VIA THE SAME ROUTE IN REVERSE

SUBJECT TO THE CONDITION THAT PASSENGERS MAY BE LOADED AND OFF LOADED ALONG THE ENTIRE ROUTES

7.1.1.3. Jane Furse (Makhuduthamaga Rural) (Origin), Apel (Fetakgomo Rural) (Destination) -BRCLP8111(52095E5208YE10055011)ROUTE 3

FROM JANE FURSE TAXI RANK DISTRICT SEKHUKHUNE TO APEL TAXI RANK DISTRICT SEKHUKHUNE VIA THE FOLLOWING AREAS OR VILLAGES: TSHEHLWANENG, SCHOONOORD, MALEGALE, MOLAHLALETSE, NCHABELENG AND TO APEL TAXI RANK.

THE RETURN JOURNEY VIA THE SAME ROUTE IN REVERSE.

LOADING AND OFFLOADING ALONG THE ENTIRE ROUTE ON THE FORWARD AND RETURN JOURNEY.

1) AOLPLPRE14184 2) NANCY MAKWERHU MKWINIK	A 3) P.O BOX 310, GIYANI, MOPANI, 0826
5 6803230537087	
4) not available New OL	5) 1 x 15 (Seating)
6)	Gazette Number: APRIL2017 (26 Apr 2017)

7.1.) Proposed List of Routes

7.1.1.) Scholar Transport

7.1.1.1. Siyandani (Greater Giyani Rural) (Origin), Siyandani (Greater Giyani Rural) (Destination) -MAKWERHUN01(1208K41208K400248306)FROM STAND NO. 344 SIYANDHANI VILLAGE VIA GIYANI BENDSTORE TO NKWANGULATILO EDUCATION CENTRE AND TO NDZALAMA PRIMARY SCHOOL AT SECTION D1 THEN PROCEED TO BRIGHT STAR CHRISTIAN LEARNING CENTRE AND BACK.

TIME TABLE

MORNING TRIP

SIYANDHANIVILLAGE 06H30 - NKWANGULATILO - 07H00 NKWANGULATILO 07H00 - NDZALAMA - 07H10 NDZALAMA 07H10 - BRIGHTSTAR - 07H25

AFTERNOON TRIP

BRIGHTSTAR TO NDZALAMA - 15H00 NDZALAMA TO NKWANGULATILO - 16H00 NKWANGULATILO - SIYANDHANI - 16H00

- 7.1.2.) Charter service
- 7.1.2.1. Siyandani (Greater Giyani Rural) (Origin), Siyandani (Greater Giyani Rural) (Destination) -MAKWERHU01(1208K41208K400248291)CONVEYANCE OF CHARTER SERVICE

FROM STAND NO. 344 SIYANDHANI VILLAGE MOPANI DISTRICT LIMPOPO PROVINCE TO ALL PLACES WITHIN THE REPUBLIC OF SOUTH AFRICA AND RETURN, SUBJECT TO THE CONDITION THAT THE CONVEYANCE OF

No. 40855 881

SUCH A GROUP MAY ONLY BE UNTERTAKEN PROVIDED THE SAME PARTY UNDERTAKES THE FORWARD AND RETURN JOURNEY AS A UNIT WITH THE SOLE MUTUAL PURPOSE OF ATTENDING ONE OR MORE OF THE FOLLOWING: FUNERALS, WEDDINGS, CHURCH CONFERENCES, SPORTS ACTIVITIES, POLITICAL GATHERINGS, EDUCATIONAL TOURS & PICNICS/ENTERTAINMENT

1) AOLPLPRE1418 7	4 2) TSHILIDZI EDWARD MABILA 6411275827080	3) BOX 2438, THOHOYANDOU, VHEMBE, 0950	
4) not available	New OL	5) 1 x 15 (Seating)	
6)		Gazette Number: APRIL2017 (26 Apr 2017)	
7.1.) Proposed List	of Routes		
7.1.1.) Organised	group		
ORGANIS WITHIN TI AFRICA A CONVEYA RETURN FOLLOWI	HULAMELA MUNICIPALITY IN VHEMBE I ND RETURN TO WHERE THE PARTY WAS NCE OF SUCH GROUP OF PASSENGERS JOURNEY WITH SOLE MUTUAL PURPOSE	- COŃVEYANCE ÓF ORGANISED GROUP FROM ANY POINT DISTRICT TO PLACES WITHIN THE REPUBLIC OF SOUTH S PICKED,SUBJECT TO THE CONDITION THAT THE S SHALL ONLY BE CONVEYED IF THEY TAKE FOWARD AND	T
1) AOLPLPRE1418	5 2) TSHIVHENGWA RABSON MAGORO 5304135789080	3) P.O. BOX 273, SIBASA, VHEMBE, 0970	
4) not available	New OL	5) 1 x 22 (Seating)	
6)		Gazette Number: APRIL2017 (26 Apr 2017)	
7.1.) Proposed List 7.1.1.) Organised (
TRANSPC WITHIN TI AFRICA A CONVEYA RETURN FOLLOWII	HULAMELA MUNICIPALITY IN VHEMBE I ND RETURN TO WHERE THE PARTY WAS NCE OF SUCH GROUP OF PASSENGERS JOURNEY WITH SOLE MUTUAL PURPOSE	- CONVEYANCE OF ORGANISED GROUP FROM ANY POINT DISTRICT TO PLACES WITHIN THE REPUBLIC OF SOUTH PICKED,SUBJECT TO THE CONDITION THAT THE SHALL ONLY BE CONVEYED IF THEY TAKE FOWARD AND	-
1) AOLPLPRE1418 2	5 2) Shirelela Freddy Chabalala 5403045488088	 P.O. Box 456, Bakenburg, Waterberg, 0611 Bakenberg Taxi Association 	
—	Additional Authority	5) 1 x 15 (Seating)	
6)		Gazette Number: APRIL2017 (26 Apr 2017)	
7.1.) Proposed List	of Routes		
7.1.1.) Minibus tax	i-type service		
7.1.1.1. Nelly (Mogalakwena Rural) (Origin), Potgietersrus/Mokopane (Destination) - Brclp0013365(5208EY5100OA00049681)ROUTE 1			
FORWARI	DJORNEY		
FROM NELLY TAXI RANK, DISTRUCT WATERBERG TO MOKOPANE SHOPRITE TAXI RANK VIA: NELLY VILLAGE, PAULUS VILLAGE, KROMKLOOF VILLAGE, VAN WYKSPAN, BOKWIDI VILLAGE, MARULANENG VILLAGE, GEORGE MASEBE TAXI RANK, KADITSHWENE VILLAGE,GRANITE MINE, R518 ROAD, N11, MABULA, LEYDEN VILLAGE, DITLHARE, HARMANSDAL, MOSHATE CROSS, MAHWELERENG, VREDENBURG STREET, NELSON MANDELA DRIVE, RUITER STREET			
RETURN	RETURN JOURNEY: VIA THE SAME ROUTE IN RETURN		
SUBJECT TO THE RESTRICTION THAT PASSENGERS NOT BE LOADED BETWEEN MAHWELERENG AND MOKOPANE			
7.1.1.2. Magabane	ng (Mogalakwena Rural) (Origin), Potgieters	rus/Mokopane (Destination) -	
		171	

Brclp0013366(5208F85100OA00049682)ROUTE 2

FROM MAGABANENG TAXI RANK, DISTRICT WATERBERG TO MOKOPANE SHOPRITE TAXI RANK VIA: MOGABANENG, BAKENBERG TAXI RANK, MATEBELENG VILLAGE, GA-MASIPA, MAHLAPA VILLAGE, PUDIAKGOP, TAULOME VILLAGE, DITLOTSWANE VILLAGE, STEILOOP ROAD, MARKEN ROAD R518, MAHWELERENG, VREDENBERG STREET, NELSON MANDELA DRIVE, RUITER STREET AND MOKOPANE SHOPRITE TAXI RANK

RETURN JOURNEY: VIA THE SAME ROUTE IN REVERSE

SUBJECT TO THE CONDITION THAT PASSENGERS NOT BE LOADED BETWEEN MAHWELERENG AND POLOKWANE

7.1.1.3. Bakenberg (Mogalakwena Rural) (Origin), Polokwane Indian Centre Taxi rank (Destination) -BRCLP0001234(520AY850023G10163556)ROUTE 3

FORWARD JOURNEY

FROM BAKENBERG TAXI RANK DISTRICT WATERBERG PROCEED TO ROAD DE3537 PUDIYAKGOPA AND TURN LEFT INTO N11,STEILOOP ROAD AND TURN RIGHT INTO R521 ROAD(MATLALA-POLOKWANE ROAD),PROCEED AND PASS TIBANE VILLAGE,JOIN D19,PROCEED TO MATLALA,MOLETJI,PASS BLOOD RIVER,SESHEGO TOWNSHIP,USING KHENSANI DRIVE AND JOIN NELSON MANDELA DRIVE,PROCEED AND JOIN RISSIK STREET,PROCEED AND TURN LEFT AT BOK STREET AND PROCEED TO INDIAN CENTRE TAXI RANK IN POLOKWANE.

RETURN JOURNEY VIA THE SAME ROUTE IN REVERSE.

SUBJECT TO THE CONDITION THAT NO LOADING BETWEEN PUDIYAKGOPA AND POLOKWANE ON THE FORWARD JOURNEY, BUT PASSENGERS MAY BE OFF LOADED ALONG THE ROUTE.

NO LOADING AND OFF-LOADING BETWEEN POLOKWANE AND PUDIYAKGOPA ON THE RETURN JOURNEY.

- 7.2.) Current List of Routes
- 7.2.1.) Minibus taxi-type service
- 7.2.1.1. Nelly (Mogalakwena Rural) (Origin), Potgietersrus/Mokopane (Destination) -Brclp0013365(5208EY5100OA00049681)ROUTE 1

FORWARD JORNEY

FROM NELLY TAXI RANK, DISTRUCT WATERBERG TO MOKOPANE SHOPRITE TAXI RANK VIA: NELLY VILLAGE, PAULUS VILLAGE, KROMKLOOF VILLAGE, VAN WYKSPAN, BOKWIDI VILLAGE, MARULANENG VILLAGE, GEORGE MASEBE TAXI RANK, KADITSHWENE VILLAGE,GRANITE MINE, R518 ROAD, N11, MABULA, LEYDEN VILLAGE, DITLHARE, HARMANSDAL, MOSHATE CROSS, MAHWELERENG, VREDENBURG STREET, NELSON MANDELA DRIVE, RUITER STREET

RETURN JOURNEY: VIA THE SAME ROUTE IN RETURN

SUBJECT TO THE RESTRICTION THAT PASSENGERS NOT BE LOADED BETWEEN MAHWELERENG AND MOKOPANE

7.2.1.2. Magabaneng (Mogalakwena Rural) (Origin), Potgietersrus/Mokopane (Destination) -Brclp0013366(5208F85100OA00049682)ROUTE 2

FROM MAGABANENG TAXI RANK, DISTRICT WATERBERG TO MOKOPANE SHOPRITE TAXI RANK VIA: MOGABANENG, BAKENBERG TAXI RANK, MATEBELENG VILLAGE, GA-MASIPA, MAHLAPA VILLAGE, PUDIAKGOP, TAULOME VILLAGE, DITLOTSWANE VILLAGE, STEILOOP ROAD, MARKEN ROAD R518, MAHWELERENG, VREDENBERG STREET, NELSON MANDELA DRIVE, RUITER STREET AND MOKOPANE SHOPRITE TAXI RANK

RETURN JOURNEY: VIA THE SAME ROUTE IN REVERSE

SUBJECT TO THE CONDITION THAT PASSENGERS NOT BE LOADED BETWEEN MAHWELERENG AND POLOKWANE

1) AOLPLPRE14186 2)	MAHLAFO STEPHEN SERAKWANA	3) P.O BOX 1146, GA-KGAPANE, MOPANI, 0838
4	6310265546082	Bolobedu United Taxi Association

5) 1 x 15 (Seating)

Gazette Number: APRIL2017 (26 Apr 2017)

4) LLPLOLB50154 Additional Authority

6)

7.1.) Proposed List of Routes

7.1.1.) Minibus taxi-type service

7.1.1.1. Tzaneen (Origin), Namakgale (Ba-Phalaborwa Rural) (Destination) - brclp3310(5100L75209WS10176914)Route 7

Tzaneen to Namakgale

Forward Journey

From Tzaneen Taxi Rank to Namakgale Taxi Rank using:Danie Joubert Street, Total Garage, Phalaborwa road R71, Showground, Manorvlei, Lushof, Fairview Lodge, Mieliekloof, Tarentaalrand, Tzalema, LetsiteleCross, Rubbervalley, Gravelotte, J.C.I, Selati River, Selwana, Mashishimale Cross, Namakgale Township Area and proceed to Namakgale Taxi Rank.

Return journey via the same route in reverse.

Subject to the condition that Passengers may be Loaded and Off-Loaded along the route on the forward and return journey.

7.1.1.2. Shayameriri (Greater Letaba Rural) (Origin), Tzaneen (Destination) - brclp01230(5208XA5100L710176709)Route 1

Shayamoriri to Tzaneen

Forward Journey

From Shayamoriri Taxi Rank District Mopani to Tzaneen Pick 'n Pay Taxi Rank,Mopani District using the following:Mpepule,Jokong,Sekhiming, Kuranta,18 Pietson,17 Seapole,Mohokone Mokwakwaila,Senopela,Polaseng,Mothobekgi,Mabulana,Kgotlabotse,Iketleng,Seshokolo,Madumane,Matswi,Madumelen g,Sehlakong,Mohlakamosom,Madibeng,Shotong,Motsinoni,Mamphakgathi,Kgapane Taxi Rank, Moooiplaas,Leeudraai,Modikong,Modjadji Cross,chicken Farm,Charles Marble Street,Modjadjiskloof Taxi Rank, Menshie Store,Hospital,Van Niekerk(Mokgoba),mmoleni,Westfalia,Polotsi,Greshoek,Taung,Merensky,Middlekop,Dinosing,BDF,Danie Joubert Street.

Alternative Route

From Kgapane Taxi Rank, Dinoko Garage, Modjadji

College, Rapitsi, Mamphakgathi, Triangle, Makaba, Khetoni, Sepotlone, Modjadjiskloof Cross, Selokwe River, Deerpark road, Tzaneen road, Phalaborwa road, Danie Joubert Street, Agatha street, Maanorvlei, Fairview Lodge, Tzaneen Pick 'n Pay Taxi Rank.

Return Journey via the same route in reverse.

7.1.1.3. Lekgwareng (Greater Letaba Rural) (Origin), Tzaneen (Destination) - brclp02340(5208X25100L710176804)Route 2

Lekgwareng to Tzaneen

Forward Journey

From Lekgwareng Taxi Rank to Tzaneen Pick 'n Pay Taxi Rank using the

following:Boqua,Abel,Mohlele,Ramodumo,Maekgwe,Ratseke,Seapole,Mohokone,Mokwakwaila,Madumane,Senopela,Pol aseng,Mothobeng,Mabulana,Kgotlabotse,Iketleng,Seshokolo,Mothobekgi,Madumane,Matswi,Madumeleng,Sehlakong,Mohlakamosoma,Madibeng,Shotong,Motsinoni,Mamphakgathi,Kgapane Taxi

Rank,Mooiplaas,Leeudraai,Modikong,Modjadji Cross,Chicken Farm,Charles Marble Street,Modjadjiskloof Taxi Rank,Menshie Store,Hospital,Van

Niekerk(Mokgobo), MMoleni, Westafalia, Politsi, Greshoek, Taung, Merensky, Middlekop, Dinosing, BDF, Danie Joubert Street proceed to Pick 'n Pay Taxi Rank.

Alternative Route

From Kgapane Taxi Rank, Dinoko Garage, Modjadji

College, Rapitsi, Mamphakgathi, Triagle, Makaba, Khetoni, Sepotlone, Modjadjiskloof Cross, Selokwe River, Deerpark road, Tzaneen road, Phalaborwa road, Danie joubert street, Agatha Street, Maanorvlei, Fairview lodge and proceed to Tzanee Pick 'n Pay Taxi Rank.

Return journey via the same route in reverse

7.1.1.4. Block Five (Duiwelskloof) (Origin), Tzaneen (Destination) - brclp09182(520B7S5100L710176872)Route 4

Block Five to Tzaneen

Forward Journey

From Block Five Taxi Rank to Tzaneen Pick 'n Pay Taxi Rank using;Block 6,Block 7,Morapalala,Madumane,Seshokholo,Mothomeng,Botludi,Morutjie,Sethone,Relela,Moleketla,Motupa,Kobjana,Deerpark, Kowokwe,Mieliekloof,Ending Farm Ton Farm,Naartjie and Turn right to Phalaborwa road,turn left into Agatha street,proceed to Tzaneen Pick 'n Pay Taxi Rank

Alternative Route

Moruji,Mohlakong,Leretjeng,Bokhuta,Fobeng,Thapane,Ngwanetsi River,Deerpark Road,Modjadji headkraal,Sethone,Relela,Moleketla,Motupa,Marirone,Kobjana,Khetoni,Deerpark,Kowekwe,Mieliekloof,Edinton Farm,Nartjie,Phalaborwa Road,Danie Joubert Street,Agatha Street,Maanorvlei,Fairview Lodge and proceed to Tzaneen Pick 'n Pay Taxi Rank.

Return Journey via the the same route in reverse

Subject to the condition that Passengers be loaded and Offloaded along the Route on both forward and return Journey.

7.1.1.5. Malematja (Duiwelskloof) (Origin), Tzaneen (Destination) - brclp0876(520B7W5100L710176900)Route 5

Malematja to Tzaneen

Forward Journey

From Malematja Taxi rank to Tzaneen Pick 'n Pay Taxi Rank using the following:Ga-Rabothata,Medingen,Ga-Rapitsi,Modjadji College,Ga-Kgapane Taxi Rank,Mooiplaas,Leeudraai,Modikong,ModjadjiCross,Chicken Farm,Charles Marble Street,Modjadjiskloof Taxi Rank,Menshie Store,Hospital,Van Niekerk(Mokgoba),mmoleni,Westafalia,Politsi,Greshoek,Taung,Merensky,Middlekop,Dinosing,BDF,Danie Joubert Street and proceed to Tzaneen Pick 'n Pay Taxi Rank.

Alternative Route

From Kgapane Taxi Rank,Dinoko Garage,Modjadji College,Rapitsi,Mamphakgathi,Triangle,Makaba,Khetoni,Sepotlone,Modjadjiskloof Cross,Selokwe River,Deerpark road,Tzaneen road,Phalaborwa road,Danie Joubert Street,Agatha street,Maanorvlei,Fairview Lodge and proceed to Tzaneen Pick 'n Pay Taxi Rank.

Return Journey via the same route in reverse.

Subject to the condition that Passengers be Loaded and Off-Loaded along the route on the forward and return journey

7.1.1.6. MODJADJISKLOOF (Duiwelskloof) (Origin), Makhado (Louis Trichardt Rural) (Destination) brclp00112(520B7X5209EZ10176911)Route 6

Modjadjiskloof to Makhado

From Modjadjiskloof Taxi Rank Mopani District to Makhado Taxi Rank Vhenbe district using:Chicken Farm,Modjadji Cross,Branboontjies,Mooketsi,Soekmekaar,Baskloof,Joppa R473,South Pamberg,Join N1,Vreyheid 418,Smith Plaats,Zwarandjies 337,Braakspruit 320,Oorg Van Doorn River 318,Nanpark,Rondebocsh 287 and proceed to Makhado Taxi Rank.

Return Journey via the same route in reverse.

Subject to the condition that Passengers may be Loaded and Off-Loaded along the route on the forward and return journey

7.1.1.7. Ga-sekgopo (Greater Letaba Rural) (Origin), MODJADJISKLOOF (Duiwelskloof) (Destination) brclp47100(520AM3520B7X00176915)Route 8

Sekgopo to Modjadji

Forward Journey

From Sekgop Headkraal Taxi Rank, to Modjadji Taxi Rank using:Phaphathi Supermarket,Sekgopo,Mountain,Malatjie Garage,Raphete Supermarket,Seale Shopping Center,Fraizen Farm,Soekmekaar Cross,Mooketsi ZZ2 Market,Braanboontjies,Modjadji Cross,Modikoni,Leeudraai,Mooiplaas,Ga-Kgapane Taxi Rank,Chicken Farm,Charles

Marble Street, Botha Street, Modjadji Town Area, Hospital and proceed to Modjadjiskloof Taxi Rank.

Return journey via the same route in reverse

Subject to the condition that Passengers be Loaded and Off-Loaded along the route on the Forward and Return Journey.

7.1.1.8. MODJADJISKLOOF (Duiwelskloof) (Origin), Giyani Taxi Rank (Greater Giyani Rural) (Destination) brclp60801(520B7X520AVA10176918)Route 9

Modjadjiskloof to Giyani

Forwrad Journey

From Modjadjiskloof Taxi Rank toGiyani Taxi Rank using: Chalrles Marble Street,Botha Street,Chicken Farm,Modjaji Cross,Jaagpad,Braamboontjies,ZZ2 Market,Mooketsi Filling Station,Montypol,Jaagpad,Maphalle,Lebaka,Bellevue,Mamaila,Makgakgapatje,Malenga High School,Gaza Beef,Kremetart and proceed to Giyani Taxi Rank.

Return journey via the same route in reverse.

Subject to the condition that NO Loading from Maphalle to Giyani on the Forward Journey and No Loading between Giyani and Maphalle on the Return Journey.

7.1.1.9. Ramotshinyadi (Greater Letaba Rural) (Origin), Tzaneen (Destination) - Brclp091130(520AM25100L710180151)Route 3

Ramotshinyadi to Tzaneen

Forward Journey

From Ramotshinyadi Taxi Rank to Tzaneen Pick 'n Pay Taxi Rank using the following Route:Mokwakwaila, Mokgwathi, Lekgwareng, Mawa, Block 8,9,12, Taolome,Maekhwe, Sekhula, Thlothlokwe, Pampepe,(Mokoko), Mokwakwaila, Senopela, Polaseng, Mothobeng, Mabulana, Kgotlabotse, Iketleng, Seshokolo, Madumane, Matswi, Madumeleng, Sehlakong, Mohlakamosom, Madibeng, Shotong, Motsinoni, Mamphakgathi, Kgapane Taxi Rank, Mooiplass, Leeudraai, modikong, Modjadjicross, Chicken Farm, Charles Marble street, Modjadjiskloof Taxi Rank, Menshie store, Hospital, Van Niekerk(Makgoba), Mmoeni, Wesstafalia, Politsi, Greshoek, Merensky, Middlekop, Dinosing, Bdf, Danie Joubert Street.

Alternative Route

From Taolome Taxi Rank, Sekhula, block 8,9,12 and 13, Makgwathi, Lekgwareng, Ramotshinyadi,Merekome River, Leratlou, Lapaside, Montrose,Risava, Nwanezi River, Constetia, Letsitele,Giyani-R71 Road T-Junction, Turn right into Bushvalley, Letaba Hospital, Tarentaalrand, Mielieklof, Lushof, Manorvlei, Fairview Lodge, Showground, Total Garage, Danie Joubert street, Agatha street, Tzaneen industrial area, and proceed to Tzaneen pick 'n Pay Taxi Rank.

Return journey via the same route in reverse

7.1.1.1 Ramotshinyadi (Greater Letaba Rural) (Origin), Noord Street Taxi Rank(Joubertpark) (Destination) -Brclp991120(520AM21000RM10180152)Route 10

Ramotshinyadi to Johannesburg

Forwra Journey

From Ramotshinyadi Taxi Rank Mopani District, to Noord Street Taxi Rank Gauteng Province using, Ramotshinyadi, Mokgwathi, Lekgwareng, Boqa, Abel Mohlele, Romodumo, Ga-Kuranta, Sekhiming, Botshabelo, Nakampe, Mamaila, Bellevue, Lebaka, Maphalle, Mooketse, Sekgopo, Dikgale, Polokwane, Join N1/R101 to Pretoria, Eislen, Mamelodi and proceed to Alexandra Taxi Rand(PAN)Arkwrite(PAN) and turn to M1,N1,to Joe Slovo Avenue and turn left to Claim Street and turn to Conner Noord and Quartz Street Taxi Rank in Johannesburg.

Alternative Route

Ramotshinyadi, Wally Block 7 and 6,Morapalala,Madumane, Mothomeng, Morutji, Relela, Motupa, Deerpark, Addington Farm,Manorvlei Tzaneen Taxi Rank, Selokwe, Mokwakwaila, Madumeleng,Mamphakathi,Kgapane Taxi Rank, Mooiplass, R36 Modjadjiskloof,Mooketsi, Sekgopo, Dikgale, Polokwane, Join N1 R10 to Pretoria and proceed to Alexandra Taxi Rank(Pan)Arkwrite(Pan)and turn left to M1,N1 to Joe Slovo Avenue and turn left to Claim Street and turn to Corner Noord and Quartz street Taxi Rank in Johannesburg.

Return Journey via the same route in reverse

Subject to the condition that No Passengers may be Loaded from Sekhiming until Johannesburg on the FORWARD JOURNEY and No Passengers may be loaded between Alexandra and Ramotshinyadi but Off-Loaded from Ga-Sekgopo

until Ramotshinyadi on the RETURN JOURNEY.

7.1.1.1 Lebaka (Greater Letaba Rural) (Origin), Mokwakwaila (Greater Letaba Rural) (Destination) -Brclp0890024(5209W85209W900180155)Route 11

Lebaka to Mokwakwaila

Forward Journey

From Lebaka Taxi Rank to Mokwakwaila Taxi Rank using,Kheale High School,Lebaka School,Mohlabaneng, Mononyaneng School, Ntata,Femani, Molototsi River and proceed to Mokwakwaila Taxi Rank.

Return journey via the same route in reverse.

7.1.1.1 Ga-Kgapane (Duiwelskloof) (Origin), Northam (Thabazimbi Rural) (Destination) -BRCLP29107(5208Q85201J810219686)ROUTE 12

Forward Journey

From Ga-Kgapane Taxi Rank in Mopani District to Northam Taxi Rank in Bushveld District.From Ga-Kgapane Mooiplaas,Mooketsi Cross,turn to R36 Road, ZZ2 Mini Market,Mooketsi Garage,Ga-Sekgopo,Dikgale,Polokwane proceed with N1,alternative R101,Mokopane,Mookgopong,Modimolle,Belabela,R516 Road to Koeduskop turn left to R511 Road turn right to D1235 Road to Northam Taxi Rank.(OFF-LOADING AND LOADING)

Return journey via the same route in reverse.

SUBJECT TO THE CONDITION THAT NO LOADING AND OFF-LOADING ALONG THE WAY.

7.1.1.1 Mokwakwaila (Greater Letaba Rural) (Origin), Giyani Taxi Rank (Greater Giyani Rural) (Destination) - BOLOBE 13(5209W9520AVA10238333)ROUTE 13

FROM MOKWAKWAILA TAXI RANK MOPANI DISTRICT TO GIYANI TAXI RANK USING THE FOLLWING ROUTES:RAMPEPE VILLAGE, HLOHLOKWE,MAMANYOHA, TAOLOME,BLOCK 9&8, MOKGWATHI,LEKGWARENG,GA-DANIEL RABALELA,NDAMBHI VILLAGE AND JOINED R529

ROAD AND TURN LEFT AND PROCEED TO MAGGEVA, BAMBENI,SEKHONYANE TO GAZA BEEF AND JOIN MOOKETSI ROAD TO GIYANI AND TURN TO NURSING COLLEGE, NKHENSANI HOSPITAL ANDTURN LEFT TO GIYANI TAXI RANK.

RETURN JOURNEY VIA THE SAME ROUTE IN REVERSE

ALTERNATIVE

FROM MOKWAKWAILA TAXI RANK MOPANI DISTRICT TO GIYANI TAXI RANK USING THE FOLLWING ROUTES: MOKWAKWAILA TAXI RANK,MOHOKONI,18, PETERSON, RAJEKE,RAMUDUMO,KURANTA,SEKHIMING,JOKONG,MPEPULE, CHAMFANA,SEKHUNYANE,KREMETANT ANDTURN RIGHT TO NKHENSANI HOSPITAL AND TURN TO GIYANI

- 7.2.) Current List of Routes
- 7.2.1.) Minibus taxi-type service
- 7.2.1.1. Shayameriri (Greater Letaba Rural) (Origin), Tzaneen (Destination) brclp01230(5208XA5100L710176709)Route 1

Shayamoriri to Tzaneen

Forward Journey

From Shayamoriri Taxi Rank District Mopani to Tzaneen Pick 'n Pay Taxi Rank,Mopani District using the following:Mpepule,Jokong,Sekhiming, Kuranta,18 Pietson,17 Seapole,Mohokone

Mokwakwaila, Senopela, Polaseng, Mothobekgi, Mabulana, Kgotlabotse, Iketleng, Seshokolo, Madumane, Matswi, Madumelen g, Sehlakong, Mohlakamosom, Madibeng, Shotong, Motsinoni, Mamphakgathi, Kgapane Taxi Rank,

Moooiplaas,Leeudraai,Modikong,Modjadji Cross,chicken Farm,Charles Marble Street,Modjadjiskloof Taxi Rank, Menshie Store.Hospital.Van

Niekerk(Mokgoba), mmoleni, Westfalia, Polotsi, Greshoek, Taung, Merensky, Middlekop, Dinosing, BDF, Danie Joubert Street.

Alternative Route

From Kgapane Taxi Rank, Dinoko Garage, Modjadji

College, Rapitsi, Mamphakgathi, Triangle, Makaba, Khetoni, Sepotlone, Modjadjiskloof Cross, Selokwe River, Deerpark road, Tzaneen road, Phalaborwa road, Danie Joubert Street, Agatha street, Maanorvlei, Fairview Lodge, Tzaneen Pick 'n Pay Taxi Rank.

Return Journey via the same route in reverse.

7.2.1.2. Block Five (Duiwelskloof) (Origin), Tzaneen (Destination) - brclp09182(520B7S5100L710176872)Route 4

Block Five to Tzaneen

Forward Journey

From Block Five Taxi Rank to Tzaneen Pick 'n Pay Taxi Rank using;Block 6,Block 7,Morapalala,Madumane,Seshokholo,Mothomeng,Botludi,Morutjie,Sethone,Relela,Moleketla,Motupa,Kobjana,Deerpark, Kowokwe,Mieliekloof,Ending Farm Ton Farm,Naartjie and Turn right to Phalaborwa road,turn left into Agatha street,proceed to Tzaneen Pick 'n Pay Taxi Rank

Alternative Route

Moruji,Mohlakong,Leretjeng,Bokhuta,Fobeng,Thapane,Ngwanetsi River,Deerpark Road,Modjadji headkraal,Sethone,Relela,Moleketla,Motupa,Marirone,Kobjana,Khetoni,Deerpark,Kowekwe,Mieliekloof,Edinton Farm,Nartjie,Phalaborwa Road,Danie Joubert Street,Agatha Street,Maanorvlei,Fairview Lodge and proceed to Tzaneen Pick 'n Pay Taxi Rank.

Return Journey via the the same route in reverse

Subject to the condition that Passengers be loaded and Offloaded along the Route on both forward and return Journey.

7.2.1.3. Ramotshinyadi (Greater Letaba Rural) (Origin), Noord Street Taxi Rank(Joubertpark) (Destination) -Brclp991120(520AM21000RM10180152)Route 10

Ramotshinyadi to Johannesburg

Forwra Journey

From Ramotshinyadi Taxi Rank Mopani District, to Noord Street Taxi Rank Gauteng Province using, Ramotshinyadi, Mokgwathi, Lekgwareng, Boqa, Abel Mohlele, Romodumo, Ga-Kuranta, Sekhiming, Botshabelo,Nakampe, Mamaila, Bellevue, Lebaka, Maphalle, Mooketse, Sekgopo, Dikgale, Polokwane, Join N1/R101 to Pretoria,Eislen,Mamelodi and proceed to Alexandra Taxi Rand(PAN)Arkwrite(PAN) and turn to M1,N1,to Joe Slovo Avenue and turn left to Claim Street and turn to Conner Noord and Quartz Street Taxi Rank in Johannesburg.

Alternative Route

Ramotshinyadi, Wally Block 7 and 6,Morapalala,Madumane, Mothomeng, Morutji, Relela, Motupa, Deerpark, Addington Farm,Manorvlei Tzaneen Taxi Rank, Selokwe, Mokwakwaila, Madumeleng,Mamphakathi,Kgapane Taxi Rank, Mooiplass, R36 Modjadjiskloof,Mooketsi, Sekgopo, Dikgale, Polokwane, Join N1 R10 to Pretoria and proceed to Alexandra Taxi Rank(Pan)Arkwrite(Pan)and turn left to M1,N1 to Joe Slovo Avenue and turn left to Claim Street and turn to Corner Noord and Quartz street Taxi Rank in Johannesburg.

Return Journey via the same route in reverse

Subject to the condition that No Passengers may be Loaded from Sekhiming until Johannesburg on the FORWARD JOURNEY and No Passengers may be loaded between Alexandra and Ramotshinyadi but Off-Loaded from Ga-Sekgopo until Ramotshinyadi on the RETURN JOURNEY.

1) AOLPLPRE14187 2) Piter Kgomoswana Morena 2 5903205482086	 21325 ETWATWA, EXTENTION 33, DAVEYTON, 1520 Ohrigstad Local & Long Distance Association
4) LMPPB110812 Transfer of OL6)	5) 1 x 13 (Seating) Gazette Number: APRIL2017 (26 Apr 2017)

7.1.) Proposed List of Routes

7.1.1.) Minibus taxi-type service

- 7.1.1.1. Burgersfort (Greater Tubatse Rural) (Origin), Burgersfort (Greater Tubatse Rural) (Destination) -MPBRC000504(82093C82093C00042509)From Burgersfort to the Oaks
- 7.1.1.2. Ohrigstad (Steelpoort/Burgersfort) (Origin), Lydenburg (Lydenburg) (Destination) -

MPBRC000505(8200XK8200XJ10042512)From Ohrigstad to Lydenburg

- 7.1.1.3. Ohrigstad (Steelpoort/Burgersfort) (Origin), Johannesburg CBD (Central Region) (Destination) -MPBRC000506(8200XK1205GJ10042513)From Ohrigstad to Johannesburg via Springs, Boksbur, Germiston, Benoni
- 7.1.1.4. Ohrigstad (Steelpoort/Burgersfort) (Origin), Pretoria (Destination) MPBRC000507(8200XK1100HM10042514)From Ohrigstad to Pretoria
- 7.1.1.5. Ohrigstad (Steelpoort/Burgersfort) (Origin), Johannesburg South (Destination) -MPBRC000508(8200XK11008Z10042515)From Ohrigstad to Oakmoor
- 7.1.1.6. Ohrigstad (Steelpoort/Burgersfort) (Origin), Burgersfort (Greater Tubatse Rural) (Destination) -MPBRC000509(8200XK82093C00042519)From Ohrigstad to Burgersfort via Mahlashi
- 7.1.1.7. Burgersfort (Greater Tubatse Rural) (Origin), Burgersfort (Greater Tubatse Rural) (Destination) -MPBRC000510(82093C82093C00042520)From Ohrigstad to Burgersfort
- 7.1.1.8. Ohrigstad (Steelpoort/Burgersfort) (Origin), Leboeng (Greater Tubatse Rural) (Destination) -MPBRC000511(8200XK8208U400042521)From Ohrigstad to Leboeng
- 7.1.1.9. Ohrigstad (Steelpoort/Burgersfort) (Origin), Tswenyane (Greater Tubatse Rural) (Destination) -MPBRC000512(8200XK8208U200042522)From Ohrigstad to Tswenyana
- 7.1.1.1 Ohrigstad (Steelpoort/Burgersfort) (Origin), Burgersfort (Greater Tubatse Rural) (Destination) -MPBRC000513(8200XK82093C00042523)From Ohrigstad to Manotsha
- 7.1.1.1 Ohrigstad (Steelpoort/Burgersfort) (Origin), Ohrigstad (Steelpoort/Burgersfort) (Destination) -MPBRC000514(8200XK8200XK00042524)From Ohrigstad to Makupung
- 7.1.1.1 Ohrigstad (Steelpoort/Burgersfort) (Origin), Phiring (Greater Tubatse Rural) (Destination) -MPBRC000515(8200XK8208US00042525)From Ohrigstad to Matibidi via Phiring
- 7.1.1.1 Ohrigstad (Steelpoort/Burgersfort) (Origin), Pilgrims Rest NU (Thaba Chweu Rural) (Destination) -MPBRC000516(8200XK8200XN10042526)From Ohrigstad to Pilgrims rest
- 7.1.1.1 Ohrigstad (Steelpoort/Burgersfort) (Origin), Burgersfort (Greater Tubatse Rural) (Destination) -MPBRC000517(8200XK82093C00042527)From Ohrigstad to Maepa

1) AOLPLPRE14187 2) TSHOANE FRANS TISANE	3) BOX 4129, MARISHANE, SEKHUKHUNE, 1064 JANE
5 6504045803082	FURSE - PIETERSBURG T/A
4) LLPLOLB10094 Transfer of OL6)	5) 1 x 12 (Seating) Gazette Number: APRIL2017 (26 Apr 2017)

7.1.) Proposed List of Routes

7.1.1.) Minibus taxi-type service

7.1.1.1. Jane Furse (Makhuduthamaga Rural) (Origin), polokwane pick `n pay taxi rank (Pietersburg) (Destination) -Brclp8005(52095E520AJX10048848)ROUTE I

JANE FURSE TAXI RANK TO POLOKWANE PICKN PAY TXI RANK

FROM JANE FURSE TAXI RANK DISTRICT SEKHUKHUNE TO POLOKWANE PICKN PAY TAXI RANK DISTRICT CAPRICORN VIA: MAMONE, TISANA, MARISHANE, PHAAHLA, LOBETHAL, DIPHAGANE, MASHABELA, MOHWELERE, MOLEBELEDI, MASEMOLA, VEEPLAAS ROUT, APEL CROSS, MARULANENG, LENTING, HABAKUK, LEBOWAKGOMO, SEPANAPUDI, R37, POLOKWANE CHURCH STREET, EXCELSIOR STREET, KRUGER STREET, PICK N PAY TAXI RANK

RETURN JOURNEY: FORWARD ROUTE IN REVERSE

CONDITIONS AND RESTRICTIONS: SUBJECT TO THE CONDITION THAT PASSENGERS MAY BE LOADEDED AND OFFLOADED FROM JANE FURSE TO LEBOWAKGOMO TAXI RANK AND NO LOADIN FROM LEBOWAKGOMO TO POLOKWANE ON THE FORWARD JOURNEY.

AOLPLPRE14187 2) MANCHA SOLOMON NAWA
 8 5912155439087
 4) LLPLOLB12917 Transfer of OL

3) P O BOX 191, DIKGALE, DIKGALE, 0721 Mankweng
Taxi Association
5) 1 x 15 (Seating)

Gazette Number: APRIL2017 (26 Apr 2017)

6)

7.1.) Proposed List of Routes

7.1.1.) Minibus taxi-type service

7.1.1.1. Dikgale/Mantheding (Polokwane Rural) (Origin), Indian centre Polokwane (Pietersburg) (Destination) brclp0717(5208GA520AJY00048373)ROUTE ONE

FROM DIKGALE VILLAGETAXI RANK DISTRICT CAPRICORN TO POLOKWANE PICK N PAY TAXI RANK, POLOKWANE CITY DISTRICT CAPRICORN VIA MAROBALA TAXI RANK, MAKGOBA, ZZ2 GA-MAPONTO, TITIBE, DIKGOPHENG, KGWARENG, MOKGOPO, MASELAPHALENG, MANTHEDING, MADIGA, SEBAYENG TAXI RANK, SEBAYENG TOWN, SEGOPYE VILLAGE, POTSE TAXI RANK, MEHLAKONG, VAN VUURNEN, MOSHATE, NTSIMA, PHEPELE, SEFATENG, PHIRIKOLOBE, MAPHOTO, KGOKONG, RAMOSHAI, KANE TJALE, HOUTBOSDORP ROAD KAMA, MATSIE, MOTHOLO, MAMOTINTANE, SYFERKUIL, MANKWENG UNIT C, MANKWENG MAGISTRATE OFFICES, UNIVERSITY OF LIMPOPO AND RETUN VIA TURFLOOP, SOLOMONDALE, MANTHEDING MAPONDO, MMAROBALA AND PROCEED TO POLOKWANE VIA SOLOMONDALETAXI RANK, TURFLOOP/SOLOMONDALE ROAD R526, MAKOTOPONG GA MAMABOLO TAXI RANK, GA BABY, STASENG, MOKWANSHENG, MOTHIMAKO, GA-MALATJI, MAKGWARENG, GA-MOTHIBA, NOBODY: ALTERNATIVE: MAKOTOPONG T/JUNCTION, KOTISHENG T/JUNCTION, BOLOVIA LODGE, BEN DAO GARAGE, POLOKWANE - MUNNIK AVENUE, JORISSEN STREET, POLOKWANE PICK N PAY TAXI RANK, CHURCH STREET EXCELSIOR STREET, LANDROS MAREE STREET, LADANNA, VELDPAD STREET, SABC, SAB, POLOKWANE INTERNATIONAL AIRPORT AND RETURN VIA PLEIN STREET, POLOKWANE PICK N PAY TAXI RANK.

RETURN JOURNEY: VIA THE FORWARD JOURNEY IN REVERSE

CONDITIONS AND RESTRICTIONS: SUBJECT TO THE CONDITIONS THAT PASSENGERS MAY BE LOADEDAND OFFLOADED ALONG THE ROUTE FROM DIKGALE TO POLOKWANE PICK N PAY TAXI RANK BUT SUBJECT TO THE RESTRICTION THAT NO PASSENGERS BE LOADED BETWEEN POLOKWANE PICK AND PAY TAXI AND POLOKWANE INTERNATIONAL AIRPORT, POLOKWANE PROVINCIAL HOSPITAL AND POLOKWANE PICK AND PAY TAXI RANK

7.1.1.2. Boyne (Polokwane Rural) (Origin), polokwane pick `n pay taxi rank (Pietersburg) (Destination) -Brclp0718(520997520AJX00048374)ROUTE TWO

FROM BOYNE VILLAGE TAXI RANK, DISTRICT CAPRICORN TO POLOKWANE PICK AND PAY TAXI RANK, POLOKWANE DISTRICT CAPRICORN VIA R71, VIKING, THABAKGONE, BADIMONG, MALESA, MENTZ, MAMABOLO VILLAGE, MOSHATE DISTRICTCAPRICORN VIA KOMANENG TAXI RANK MASELAPHALENG VILLAGE, TSWARE TAXI RANK, SELELENG, MAILULA MOROPO, MALAHLELA, KGWARA, MAMPHAKA, SPITSKOP, THUNE, MONGWARENG, MONYOANENG, KOMANENG, R71, MAKANYE CROSS, MANKWENG UNIVERSITY OF LIMPOPO, MOTHAPO VILLAGE, MAGOWA TAXI RANK, HORO, TJATJANENG, MOSHATE, PHUTI, PHOMOLONG, MAKGWARENG, NOKO, RAMOGALE, THOKA, TINTIS, SCORE SUPERMARKET TAXI RANK, HOUTBOSDORP, MANKWENG HOSPITAL, MAGISTRATE OFFICES, R71 VIA MAKANYE, NOBODYVILLAGE, MATHIBASKRAAL, RAMATHLODI PARK, DALMADA, PEPPS, SAVANNA, THABO MBEKI STREET, CHURCH STREET, POLOKWANE PIK AND PAY TAXI RANK

RETURN: JOURNEY: VIA THE FORWARD ROUTE IN REVERSE

CONDITIONS AND RESTRICTIONS: SUBJECT TO THE CONDITION THAT PASSENGERS MAY BE LOADED AND OFFLOADED ALONG THE ENTIRE ROUTE

7.1.1.3. polokwane pick `n pay taxi rank (Pietersburg) (Origin), Tzaneen (Tzaneen) (Destination) brclp0719(520AJX5208Q010048376)ROUTE THREE

FROM POLOKWANE PICK N PAY TAXI RANK, POLOKWANE DISTRICT CAPRICORN TO TZANEEN PICK N PAY MALL, TZANNEN TOWN DISTRICT MOPANI VIA CHURCH STREET, GROBLER STREET, R71 AND/OR R528, HAENETZBURG, TZANEEN UP TO NUMBER3020 AGATHA STREET, PICK N PAY MALL

RETURN JOURNEY: VIA THE FORWARD TRIP IN REVERSE

SUBJECT TO THE RESTRICTION NO PASSENGERS BE LOADED AND OFFLOADED ALONG R71 AND/ORR528 EXCEPT AT HAENETZBURG, WHERE PASSENGERS MAY ONLY BE OFFLOADED.

1) AOLPLPRE1418	9 2) MOLESA CATHERINE RALIWEDZHA	3) PO BOX 1181, THOHOYANDOU, VHEMBE, 0950
7	6308100400085	
not available	New OL	5) 1 x 13 (Seating)
6)		Gazette Number: APRIL2017 (26 Apr 2017)

7.1.) Proposed List of Routes

7.1.1.) Organised group

7.1.1.1. Thohoyandou (Thohayandou) (Origin), Thohoyandou (Thohayandou) (Destination) - raliwedza mc organised group(1209HL1209HL00248711)ORGANISED - CONVEYANCE OF ORGANISED GROUP FROM ANY POINT WITHIN THULAMELA MUNICIPALITY IN VHEMBE DISTRICT TO PLACES WITHIN THE REPUBLIC OF SOUTH AFRICA AND RETURN TO WHERE THE PARTY WAS PICKED,SUBJECT TO THE CONDITION THAT THE CONVEYANCE OF SUCH GROUP OF PASSENGERS SHALL ONLY BE CONVEYED IF THEY TAKE FOWARD AND RETURN JOURNEY WITH SOLE MUTUAL PURPOSE OF ATTENDING ONE OR MORE OF THE FOLLOWING:SPORTS,WEDDING,CHURCH,FUNERALS,SCHOOL TRIPS AND ANY KIND OF ORGANISED ENTERTAINMENT RECREATION.

1) AOLPLPRE14190	2) Morebodi Denis Leinana 55011658470	303) P.O. Box 271, N	NORTHAM, Waterberg, 0360
4		NORTHAM TAX	KI ASSOCIATION
4) LLPLOLB14106	Additional Authority	5) 1 x 14 (Seating))
6)		Gazette Number:	APRIL2017 (26 Apr 2017)

7.1.) Proposed List of Routes

- 7.1.1.) Minibus taxi-type service
- 7.1.1.1. Northam (Thabazimbi Rural) (Origin), Rustenburg (Rustenburg) (Destination) -Brclp11111(5201J86204YI10048935)FORWARD JOURNEY

ROUTE 1

FROM NORTHAM TAXI RANK, DISTRICT WATERBERG TO RUSTENBURG (NORTH WEST PROVINCE) VIA: JOIN R510 ROAD TO RUSTENBURG TAXI RANK.

RETURN JOURNEY: VIA THE SAME ROUTE IN REVERSE

7.1.1.2. Northam (Thabazimbi Rural) (Origin), Dikweipi (Mankwe-Madikwe Rural) (Destination) -Brclp11101(5201J862012P10048992)ROUTE 2

FORWARD JOURNEY

FROM NORTHAM TAXI RANK, DISTRICT WATERBERG TO DIKWEIPI VIA: R510 ROAD, CROSS RAILWAY LINE, SANDFONTEIN, WELGEVAL, LEROME TO DIKWEIPI .

RETURN JOURNEY : VIA THE SAME ROUTE IN REVERSE

7.1.1.3. Northam (Thabazimbi Rural) (Origin), Sefikile (Mankwe-Madikwe Rural) (Destination) -Brclp11102(5201J86201J610048993)ROUTE 3

FORWARD JOURNEY

FROM NORTHAM TAXI RANK, DISTRICT WATERBERG TO SEFIKLE TAXI RANK VIA: JOIN R510 ROAD, TURN RIGHT AND ENTER SEFIKILE TAXI RANK

RETURN JOURNEY: VIA THE SAME ROUTE IN REVERSE

7.1.1.4. Northam (Thabazimbi Rural) (Origin), Ramokokastad (Mankwe-Madikwe Rural) (Destination) -Brclp11103(5201J86201JD10048994) ROUTE 4

FORWARD JOURNEY

FROM NORTHAM TAXI RANK, DISTRICT WATERBERG TO RAMOKOKA STAD VIA: JOIN ROAD TO BRITZ, RAMOKOKA/ PHADI, TURN RIGHT, PROCEED TO MOGORONG VILLAGE, JOIN PHADI ROAD, TURN RIGHT TO ROMOKOKA STAD. RETURN JOURNEY: VIA THE SAME ROUTE IN REVERSE

7.1.1.5. Northam (Thabazimbi Rural) (Origin), Timela (Thabazimbi) (Destination) - Brclp11104(5201J8520AM900048998)ROUTE 5

FORWARD JOURNEY

FROM NORTHAM TAXI RANK, DISTRICT WATERBERG TO TIMELA MINE TAXI RANK VIA: R510 ROAD NORTH TO TIMELA MINE TAXI RANK.

RETURN JOURNEY: VIA THE SAME ROUTE IN REVERSE

7.1.1.6. Northam (Thabazimbi Rural) (Origin), Northarm Platinum Mine (Thabazimbi) (Destination) -Brclp11105(5201J8520AMJ00048999)ROUTE 6

FORWARD JOURNEY

FROM NORTHAM TAXI RANK, DISTRICT WATERBERG TO NORTHAM PLATINUM MINE VIA: JOIN R510 ROAD, PROCEED AND TURN RIGHT AND LEFT TO THE HOSTEL AND TO THE TAXI RANK.

RETURN JOURNEY: VIA THE SAME ROUTE IN REVERSE

7.1.1.7. Northam (Thabazimbi Rural) (Origin), Schilpadnest (Thabazimbi) (Destination) -Brclp11106(5201J8520AMA00049000)ROUTE 7

FORWARD JOURNEY

FROM NORTHAM TAXI RANK, DISTRICT WATERBERG TO SCHILPADNEST VIA: JOIN R510 ROAD TO NORTH PASS CHROMITE, TURN RIGHT AND PROCEED TO SCHILPADNEST.

RETURN JOURNEY: VIA THE SAME ROUTE IN REVERSE

7.1.1.8. Northam (Thabazimbi Rural) (Origin), Dichaba (Thabazimbi) (Destination) -Brclp11107(5201J8520AMB00049001)ROUTE 8

FORWARD JOURNEY

FROM NORTHAM TAXI RANK, DISTRICT WATERBERG TO DICHABA VIA: JOIN R510 ROAD, SMATCHBLOCK PLATINUM MINE, TURNLEFT AND LEFT AGAIN UNTIL MLANTJE HOSTEL, RETHABILE VILLAGE AND TO DICHABA.

RETURN JOURNEY: VIA THE SAME ROUTE IN REVERSE

7.1.1.9. Northam (Thabazimbi Rural) (Origin), PARK CITY MAIN TAXI RANK (Johannesburg) (Destination) -BRCLP767620(5201J81000Z710200028)ROUTE 9

FORWARD JOURNEY

FROM NORTHARM/PRETORIA/JOHANNESBURG

FROM NORTHAM TAXI RANK TURN RIGHT ALONG BOTHA STREET AND TURN RIGHT TO BRITS/NORTHAM ROAD, PROCEED TO CROCODILE RIVER, JOIN R511 PROCEED TO BRITS TAXI RANK OFF-LOADING/LOADING,PROCEED WITH R511 JOIN R514 TO HERCULES,PROCEED TO BOSMAN TAXI RANK OFF-LOADING AND LOADING,TURN TO CHURCH STREET PASS ATTREDGEVILLE AND PROCEED UNTIL R511 PROCEED ON R511 TO DIEPSLOOT TURN LEFT AND PROCEED TO MIDRAND ROAD PROCEED ON AND TURN RIGHT TO N1,TURN LEFT TO M31 JOE SLOVO ROAD, TURN RIGHT INTO LOUIS BOTHA AVENUE, TURN LEFT INTO CLAIM STREET, TURN RIGHT INTO NOORD STREET, OFF-LOADING AND LOADING.

RETURN JOURNEY VIA THE SAME ROUTE IN REVERSE.

SUJECT TO THE CONDITION THAT PASSENGERS BE OFF-LOADED AND LOADED AT BOSMAN ONLY ON THE RETURN JOURNEY.

ALTERNATIVE ROUTE TURN LEFT FROM N1 TO R511 HARTEBEESPOORTDAM PROCEED TO SCHOEMANVILLE PROCEED WITH R511 TO NORTHAM.

7.1.1.1 Northam (Thabazimbi Rural) (Origin), Zeerust (Destination) - NORTHAM12(5201J86100N510225146)ROUTE 11

FORWARD JOURNEY

LOADING FROM NORTHAM TAXI RANK TURN RIGHT INTO BOTHA STREET TURN LEFT INTO D1235 ROAD,PROCEED TO R510 ROAD TO RUSTENBURG THROUGH SANDFONTEIN VILLAGE,TURN RIGHT AT MOGWASE INDUSTRIES

AND PASS THROUGH MOGWASE TOWNSHIP, JOIN R556, TURN RIGHT AT BOSHOEK TOWN, PROCEED THROUGH TLOKWENG AND PELLA VILLAGES TURN RIGHT, PROCEED AND TURN LEFT AND AGAIN TURN RIGHT PROCEED TO SWATRUGGENS,

PROCEED TO WEVEDACHT TAXI RANK IN ZEERUST.OFF-(LOADING AND LOADING).

RETURN JOURNEY VIA THE SAME ROUTE IN REVERSE.

SUBJECT TO THE CONDITION THAT NO PASSENGERS WILL BE LOADED AND OFF-LOADED ALONG THE WAY

7.1.1.1 Northam (Thabazimbi Rural) (Origin), Umtata (Destination) - NORTHAM13(5201J83100LI10225149)ROUTE 12

FORWARD JOURNEY

LOADING FROM NORTHAM VIA RUSTENBURG, DERBY, VENTERSDORP, KLERKSDORP, ORKNEY, BOTHAVILLE, WELKOM, THEUNISSEN, BRANDFORT, BLOEMFONTEIN, READERSBURG, SMITHFIELD, WEPENAAR, ROUCVILLE, ZASTRON, ALUWAL NORTH, STRKSPRUIT, LADYCREY, BARKLEY EAST ELLIOT, NGCOBO, DUTYWA, UMTATA TO MAQANDULI TAXI RANK.

ALTERNATIVE

FROM NORTHAM VIA BRITS, HARTEBEESPOORT, DIEPSLOOT, TURN LEFT TO MIDRAND, JOIN N1 ANDJOIN N3 TOWARSD HEIDELBURG, DE HOEK, WILLIARS, WARDEN, HARRISMITH, PIETERMARITZBURG, RICHMOND, XHOPO, MZIMKHULU, KOKSTAD FLAGSTAD TO LUSIKISIKI UNCEDO TAXI RANK, OFF-LOADING, PROCEED TOMOUNT AYLIFT, MOUNT FRERE, QHUMBU UMTATA TOWARDS N2 VIEDGESVILLE TURN LEFT AND PROCEED TO MQANDULI TAXI RANK. (OFF-LOADING AND LOADING)

RETURN JOURNEY VIA THE SAME ROUTE IN REVERSE.

7.1.1.1 Northam (Thabazimbi Rural) (Origin), Ga-Kgapane Taxi Rank (Destination) -NORTHAM14(5201J85100XX10226028)ROUTE 13

FORWARD JOURNEY

FROM NORTHAM TAXI RANK AT 21 BOTHA STREET TURN RIGHT AND PROCEED TO D1235 THEN TURN RIGHT AND PROCEED UNTIL 5511 THEN AT R511,TURN LEFT PROCEED TO BELABELA,MODIMOLLE PROCEED WITH NI TOLL ROAD AND ALTERNATIVE R101 TO POLOKWANE TO 36, DIKGALE,SEKGOPO,MOOKETSI AND TURN LEFT AT MODJADJI CROSS,MOOIPLAAS AND TURN AT MALATJIE GARAGE TO GA-KGAPANE TAXI RANK.(OFF-LOADING AND LOADING)

RETURN JOURNEY VIA THE SAME ROUTE IN REVERSE.

- 7.2.) Current List of Routes
- 7.2.1.) Minibus taxi-type service
- 7.2.1.1. Northam (Thabazimbi Rural) (Origin), Rustenburg (Rustenburg) (Destination) -Brclp11111(5201J86204YI10048935)FORWARD JOURNEY

ROUTE 1

FROM NORTHAM TAXI RANK, DISTRICT WATERBERG TO RUSTENBURG (NORTH WEST PROVINCE) VIA: JOIN R510 ROAD TO RUSTENBURG TAXI RANK.

RETURN JOURNEY: VIA THE SAME ROUTE IN REVERSE

7.2.1.2. Northam (Thabazimbi Rural) (Origin), Dikweipi (Mankwe-Madikwe Rural) (Destination) -Brclp11101(5201J862012P10048992)ROUTE 2

FORWARD JOURNEY

FROM NORTHAM TAXI RANK, DISTRICT WATERBERG TO DIKWEIPI VIA: R510 ROAD, CROSS RAILWAY LINE, SANDFONTEIN, WELGEVAL, LEROME TO DIKWEIPI . RETURN JOURNEY : VIA THE SAME ROUTE IN REVERSE

7.2.1.3. Northam (Thabazimbi Rural) (Origin), Sefikile (Mankwe-Madikwe Rural) (Destination) -Brclp11102(5201J86201J610048993)ROUTE 3

FORWARD JOURNEY

FROM NORTHAM TAXI RANK, DISTRICT WATERBERG TO SEFIKLE TAXI RANK VIA: JOIN R510 ROAD, TURN RIGHT AND ENTER SEFIKILE TAXI RANK

RETURN JOURNEY: VIA THE SAME ROUTE IN REVERSE

7.2.1.4. Northam (Thabazimbi Rural) (Origin), Ramokokastad (Mankwe-Madikwe Rural) (Destination) -Brclp11103(5201J86201JD10048994) ROUTE 4

FORWARD JOURNEY

FROM NORTHAM TAXI RANK, DISTRICT WATERBERG TO RAMOKOKA STAD VIA: JOIN ROAD TO BRITZ, RAMOKOKA/ PHADI, TURN RIGHT, PROCEED TO MOGORONG VILLAGE, JOIN PHADI ROAD, TURN RIGHT TO ROMOKOKA STAD. RETURN JOURNEY: VIA THE SAME ROUTE IN REVERSE

7.2.1.5. Northam (Thabazimbi Rural) (Origin), Timela (Thabazimbi) (Destination) - Brclp11104(5201J8520AM900048998)ROUTE 5

FORWARD JOURNEY

FROM NORTHAM TAXI RANK, DISTRICT WATERBERG TO TIMELA MINE TAXI RANK VIA: R510 ROAD NORTH TO TIMELA MINE TAXI RANK.

RETURN JOURNEY: VIA THE SAME ROUTE IN REVERSE

7.2.1.6. Northam (Thabazimbi Rural) (Origin), Northarm Platinum Mine (Thabazimbi) (Destination) -Brclp11105(5201J8520AMJ00048999)ROUTE 6

FORWARD JOURNEY

FROM NORTHAM TAXI RANK, DISTRICT WATERBERG TO NORTHAM PLATINUM MINE VIA: JOIN R510 ROAD, PROCEED AND TURN RIGHT AND LEFT TO THE HOSTEL AND TO THE TAXI RANK.

RETURN JOURNEY: VIA THE SAME ROUTE IN REVERSE

7.2.1.7. Northam (Thabazimbi Rural) (Origin), Schilpadnest (Thabazimbi) (Destination) -Brclp11106(5201J8520AMA00049000)ROUTE 7

FORWARD JOURNEY

FROM NORTHAM TAXI RANK, DISTRICT WATERBERG TO SCHILPADNEST VIA: JOIN R510 ROAD TO NORTH PASS CHROMITE, TURN RIGHT AND PROCEED TO SCHILPADNEST.

RETURN JOURNEY: VIA THE SAME ROUTE IN REVERSE

7.2.1.8. Northam (Thabazimbi Rural) (Origin), Dichaba (Thabazimbi) (Destination) -Brclp11107(5201J8520AMB00049001)ROUTE 8

FORWARD JOURNEY

FROM NORTHAM TAXI RANK, DISTRICT WATERBERG TO DICHABA VIA: JOIN R510 ROAD, SMATCHBLOCK PLATINUM MINE, TURNLEFT AND LEFT AGAIN UNTIL MLANTJE HOSTEL, RETHABILE VILLAGE AND TO DICHABA.

RETURN JOURNEY: VIA THE SAME ROUTE IN REVERSE

1) AOLPLPRE14190 2) Lebogang Isaac Magakwe

3) P.O Box 7795, Namakgale, Mopani, 1391

5) 1 x 15 (Seating)

Gazette Number: APRIL2017 (26 Apr 2017)

	8502055773086
available	New OL

not available

6)

7

7.1.) Proposed List of Routes

7.1.1.) Scholar Transport

7.1.1.1. Namakgale (Ba-Phalaborwa Rural) (Origin), Namakgale (Ba-Phalaborwa Rural) (Destination) -CIN5522(1209WS1209WS00249585)CONVEYANCE OF SCHOLARS

FROM HOUSE NO. 1285 NAMAKGALE IN BA-PHALABORWA MUNICIPALITY TO SEBALAMAKGOLO HIGH SCHOOL VIA SCORE SHOPPING CENTRE, BOSVELD, CINEMA, MAPHUTHA HOSPITAL CORNER, MASWIKENG BUS STOP, MEGABUS BUS STOP THEN PROCEED TO SEBALAMAKGOLO AND RETURN BACK.

TIME TABLE FORWARD JOURNEY HOUSE NO. 1285 (NAMAKGALE) 06H00 AM SCORE SHOPPING CENTRE 06H10 AM BOSVELD 06H20 AM CINEMA 06H30 AM MAPHUTHA HOSPITAL CORNER 06H35 AM MASWIKENG BUS STOP 06H45 AM MEGABUS BUS STOP 06H45 AM SEBALAMAKGOLO HIGH SCHOOL 07H10 AM

RETURN JOURNEY SEBALAMAKGOLO HIGH SCHOOL 14H00 PM MEGABUS BUS STOP 14H15 PM MASWIKENG BUS STOP 14H20 PM MAPHUTHA HOSPITAL CORNER 14H30 PM CINEMA 14H35 PM BOSVELD 14H45 PM SCORE SHOPPING CENTRE 14H55 PM HOUSE NO. 1285 (NAMAKGALE) 15H10 PM

- 7.1.2.) Charter service
- 7.1.2.1. Namakgale (Ba-Phalaborwa Rural) (Origin), Namakgale (Ba-Phalaborwa Rural) (Destination) ISAAC001(1209WS1209WS00249581)CONVEYANCE OF CHARTER SERVICE

FROM STAND NO.1285 NAMAKGALE WITHIN BA-PHALABORWA MUNICIPALITY IN LIMPOPO PROVINCE TO ALL PLACES WITHIN THE REPUBLIC OF SOUTH AFRICA AND RETURN, SUBJECT TO THE CONDITION THAT THE CONVEYANCE OF SUCH A GROUP MAY ONLY BE UNTERTAKEN PROVIDED THE SAME PARTY UNDERTAKES THE FORWARD AND RETURN JOURNEY AS A UNIT WITH THE SOLE MUTUAL PURPOSE OF ATTENDING ONE OR MORE OF THE FOLLOWING: FUNERALS, SHOPPINGS, WEDDINGS, CHURCH CONFERENCES, SPORTS ACTIVITIES, POLITICAL GATHERINGS, EDUCATIONAL TOURS, PICNICS/ENTERTAINMENT E.T.C.

1) AOLPLPRE14192 2) TF LETLAPA 6207235373086
23) P.O. BOX 183, SLOVO PARK, SPRINGS, 1572
Burgersfort Local and Long Distance Taxi Association4) LLPLPRE89492Amendment of Route5) 1 x 15 (Seating)6)Gazette Number:APRIL2017 (26 Apr 2017)

7.1.) Proposed List of Routes

- 7.1.1.) Minibus taxi-type service
- 7.1.1.1. Burgersfort (Greater Tubatse Rural) (Origin), Ladybrand (Destination) -BRCLP123450(52093C7100BE10179573)ROUTE 7

FORWARD JOURNEY

FROM BURGERSFORT TAXI RANK, STEELPOORT, MIDDELBURG, BETHAL, STANDERTON, VREDE, WARDEN, BETLEHEM, FOURIESBURG TAXI RANK, FICKSBURG TAXI RANK AND PROCEED TO LADYBRAND TAXI RANK.

SUBJECT TO THE CONDITION THAT NO LOADING OF PASSENGERS BETWEEN BURGERSFORT AND LADYBRAND BUT, PASSENGERS MAY BE OFF-LOADED ALONG THE WAY,

RETURN JOURNEY VIA THE SAME ROUTE IN REVERSE.

7.1.1.2. Burgersfort (Greater Tubatse Rural) (Origin), Groblersdal (Groblersdal) (Destination) -BRCLP66822(52093C5201NM10179577)ROUTE 4

FORWARD JOURNEY

FROM BURGERSFORT TAXI RANK, STEELPOORT, STOFBERG AND PROCEED TO GROBLERSDAL TAXI RANK.

RETURN JOURNEY VIA THE SAME ROUTE IN REVERSE.

7.1.1.3. Burgersfort (Greater Tubatse Rural) (Origin), Lydenburg (Lydenburg) (Destination) -BRCLP111100(52093C8200XJ10179580)ROUTE 1

FORWARD JOURNEY

FROM BURGERSFORT TAXI RANK USING ROAD R37 TO LYDENBERG TAXI RANK.

RETURN JOURNEY VIA THE SAME ROUTE IN REVERSE

7.1.1.4. Burgersfort (Greater Tubatse Rural) (Origin), Komatipoort (Komatiepoort) (Destination) -BRCLP337800(52093C8201E110179582)ROUTE 9

FORWARD JOURNEY

FROM BURGERSFORT TAXI RANK, LYDENBURG, NELSPRUIT TAXI RANK, MALELANE AND PROCEED TO KOMATIPOORT TAXI RANK .

SUBJECT TO THE CONDITION THAT NO LOADING IN NELSPRUIT ON FORWARD JOURNEY BUT PASSENGERS MAY BE OFF-LOADED, BUT LOADING AND OFF-LOADING ON THE RETURN JOURNEY.

RETURN JOURNEY VIA THE SAME ROUTE IN REVERSE.

7.1.1.5. Burgersfort (Greater Tubatse Rural) (Origin), Witbank (Destination) - BRCLP09098(52093C8100MX10179607)ROUTE 13

FORWARD JOURNEY

FROM BURGERSFORT TAXI RANK, STEELPOORT, STOFBERG, MIDDELBURG AND PROCEED TO WITBANK TAXI RANK.

RETURN JOURNEY VIA THE SAME ROUTE IN REVERSE

7.1.1.6. Burgersfort (Greater Tubatse Rural) (Origin), SPRINGS MAIN TAXI RANK (Destination) -BRCLP03110(52093C1001OG10179608)ROUTE 14

FORWARD JOURNEY

FROM BURGERSFORT TAXI RANK, STEELPOORT, STOFFBERG, MIDDELBURG, WITBANK, DELMAS AND PROCEED TO SPRINGS TAXI RANK.

RETURN JOURNEY VIA THE SAME ROUTE IN REVERSE.

7.1.1.7. Burgersfort (Greater Tubatse Rural) (Origin), OAKMOOR TAXI RANK (Destination) -BRCLP00219(52093C1001SP10179609)ROUTE 15

FORWARD JOURNEY

FROM BURGESFORT TAXI RANK, STEELPOORT, STOFFBERG, MIDDELBURG, WITBANK, BRONKHORSPRUIT, BAPSFONTEIN AND PROCEED TO OAKMORE TAXI RANK.

RETURN JOURNEY VIA THE SAME ROUTE IN REVERSE.


7.1.1.8. Burgersfort (Greater Tubatse Rural) (Origin), Pretoria (Destination) - BRCLP100390(52093C1100HM10179610)ROUTE 16

FORWARD JOURNEY

FROM BURGERSFORT TAXI RANK , STEELPOORT, STOFFBERG, MIDDELBURG, WITBANK, BRONKHORSPRUIT AND PROCEED TO PRETORIA(PRINSLOO TAXI RANK)

CONTINUES ON PAGE 898 - PART 8

This gazette is also available free online at www.gpwonline.co.za



RETURN JOURNEY VIA THE SAME ROUTE IN REVERSE.

- 7.1.1.9. Burgersfort (Greater Tubatse Rural) (Origin) MPBRC00207(82093C10039956)From Burgersfort To Johannesburg Via Springs
- 7.1.1.1 Burgersfort (Greater Tubatse Rural) (Origin), Hartenbos (Mosselbay) (Destination) -MPBRC00208(82093C4200HM10039957)From Burgersfort To Pretoria Via Witbank
- 7.1.1.1 Burgersfort (Greater Tubatse Rural) (Origin), Durban Metro (Destination) -BRCLP020109(52093C21004R10179561)ROUTE 11

FORWARD JOURNEY

FROM BURGERSFORT TAXI RANK, LYDENBURG, DULLSTROOM, BELFAST, CAROLINA, ERMELO, ARMASFORT, NEWCASTLE, LADYSMITH, PITERMARITZBURG, PINETOWN AND PROCEED TO DURBAN TAXI RANK.

SUBJECT TO THE CONDITION THAT NO PSSENGERS MAY BE LOADED AND OFF-LOADED ON THE FORWARD AND RETURN JOURNEY.

RETURN JOURNEY VIA THE SAME ROUTE IN REVERSE.

7.1.1.1 Burgersfort (Greater Tubatse Rural) (Origin), Cape Town Taxi Rank(Cape Town) (Destination) -BRCLP022310(52093C4000WB10179563)ROUTE 12

FORWARD JOURNEY

FROM BURGERSFORT TAXI RANK, STEELPOORT, MIDDELBURG, N12 (BENONI), NI SOUTH, VENTERSBURG, BLOEMFONTEIN, COLESBURG, WORSTER, PAARL AND PROCEED TO CAPE TOWN TAXI RANK.

SUBJECT TO THE CONDITION THAT NO PASSENGERS WILL BE LOADED AND OFF-LOADED ON THE FORWARD AND RETURN JOURNEY.

RETURN JOURNEY VIA THE SAME ROUTE IN REVERSE

7.1.1.1 Burgersfort (Greater Tubatse Rural) (Origin), Umtata Urban (Umtata) (Destination) -BRCLP090871(52093C3202WN10179564)ROUTE 6

FORWARD JOURNEY

FROM BURGERSFORT TAXI RANK, LYDENBURG, DULLSTROOM, BELFAST, CAROLINA, ERMELO, ARMASFORT, NEW-CASTLE, LADYSMITH, PIETERMARITZBURG, UNDERBURG, KOKSTAD, LUSISIKI, PORTSHEPPSTONE TAXI RANK, MOUNT FRERE, AND PROCEED TO UMTHATHA TAXI RANK.

SUBJECT TO THE CONDITION THAT NO LOADING OF PASSENGERS BETWEEN BURGERSFORT AND UMTHATHA BUT PASSENGERS MAY BE OFFLOADED ALONG THE ROUTE.

SUBJECT TO THE CONDITION THAT NO LOADING OF PASSENGERS BETWEEN KOKSTAD AND BURGERSFORT, BUT PASSENGERS MAY BE OFF-LOADED ALONG THE WAY ON THE RETURN JOURNEY

ALTERNATIVE ROUTE

FROM BURGERSFORT TAXI RANK, STEELPOORT, MIDDELBURG, BETHAL, STANDERTON, VREDE, WARBEN, BETTLEHEM, LADYBRAND, ALIWAL NORTH, JAMESTOWN, QUEESTOWN, ENGCOBO, BUTTERWORTH AND PROCEED TO UMTHATHA TAXI RANK.

SUBJECT TO THE CONDITION THAT NO LOADING OF PASSENGERS BETWEEN BURGERSFORT AND UMTHATHA BUT PASSENGERS MAY BE OFF-LOADED ALONG THE WAY.

RETURN JOURNEY VIA THE SAME ROUTE IN REVERSE

7.1.1.1 Burgersfort Taxi Rank (Origin), Secunda Taxi Rank(Secunda) (Destination) -BRCLP010102(5000ZA8000RL10179567)ROUTE 10

FORWARD JOURNEY

FROM BURGERSFORT TAXI RANK TO STEELPOORT, MIDDELBURG, BETHAL, TRICHSRDT AND PROCEED TO SECUNDA TAXI RANK.

SUBJECT TO THE CONDITION THAT NO LOADING OF PASSENGERS BETWEEN BURGERSFORT AND SECUNDA ON THE FORWARD AND RETURN JOURNEY.

RETURN JOURNEY VIA THE SAME ROUTE IN REVERSE.

7.1.1.1 Burgersfort Taxi Rank (Origin), Rustenburg Taxi Rank(Rustenburg) (Destination) -BRCLP11008(5000ZA6000YJ10179569)RPOUTE 8

FORWARD JOURNEY

FROM BURGERSFORT TAXI RANK, STEELPOORT, MIDDELBURG, N4, PRETORIA, BRITZ TAXI RANK, AND PROCEED TO RUSTENBURG TAXI RANK.

SUBJECT TO THE CONDITION THAT NO LOADING IN BRITZ ON FORWARD JOURNEY BUT PASSENGERS MAY BE OFF-LOADED, BUT LOADING ON THE RETURN JOURNEY IN BRITZ.

RETURN JOURNEY VIA THE SAME ROUTE IN REVERSE.

7.1.1.1 Burgersfort Taxi Rank (Origin), Steelpoort/Burgersfort (Destination) - BRCLP0908031(5000ZA5100JV00179570)ROUTE 5

FORWARD JOURNEY

FROM RIBA CROSS TAXI RANK TO STEELPOORT TAXI RANK.

RETURN JOURNEY VIA THE SAME ROUT IN REVERSE.

7.1.1.1 Burgersfort Taxi Rank (Origin), PARK CITY MAIN TAXI RANK (Johannesburg) (Destination) -BRCLP00976(5000ZA1000Z710179611)ROUTE 2

FORWARD JOURNEY

FROM BURGERSFORT TAXI RANK, STEELPOORT, MIDDELBURG, WITBANK,, DELMAS, AND PROCEED TO JOHANNESBURG TAXI RANK.

RETURN JOURNEY VIA THE SAME ROUTE IN REVERSE.

7.1.1.1 Burgersfort Taxi Rank (Origin), GERMISTON MAIN TAXI RANK (Destination) -BRCLP030102(5000ZA1001MM10179612)ROUTE 3

FORWARD JOUNEY

FROM BURGERSFORT TAXI RANK, STEELPOORT, STOFBERG, MIDDELBURG, DELMAS, SPRINGS, BRAKPAN, BOKSBURG, BENONI, AND PROCEED TO GERMISTON TAXI RANK.

RETURN JOURNEY VIA THE SAME ROUTE IN REVERSE.

7.2.) Current List of Routes

- 7.2.1.) Minibus taxi-type service
- 7.2.1.1. Burgersfort (Greater Tubatse Rural) (Origin) MPBRC00207(82093C10039956)From Burgersfort To Johannesburg Via Springs
- 7.2.1.2. Burgersfort (Greater Tubatse Rural) (Origin), Hartenbos (Mosselbay) (Destination) -MPBRC00208(82093C4200HM10039957)From Burgersfort To Pretoria Via Witbank

1) AOLPLPRE14192 2) Mmaphuti Elijah Ngoetjana	3) P O BOX 283, Manyama, Capricorn, 0753 Bahlaloga
7 7306165609086	Taxi Association
4) LLPLPRE85264 Transfer of OL	5) 1 x 15 (Seating)
6)	Gazette Number: APRIL2017 (26 Apr 2017)

7.1.) Proposed List of Routes

7.1.1.) Minibus taxi-type service

7.1.1.1. Ga-Semenya (Polokwane Rural) (Origin), Indian centre Polokwane (Pietersburg) (Destination) -BRCLP09870(520842520AJY00189436)ROUTE 1

FORWARD JOURNEY

FROM GA-SEMENYA TAXI RANK TO POLOKWANE INDIAN CENTRE TAXI RANK, PROCEED TO GA-RAMONGWANA, MAKGODU, VENCOR, MIKE-CHICKEN, DOORINGBUILT INTO LADANNA AND PROCEED TO POLOKWANE CBD TO INDIAN CENTRE TAXI RANK.

RETURN JOURNEY VIA THE SAME ROUTE IN REVERSE

SUBJECT TO THE CONDITION THAT PASSENGERS BE LOADED AND OFF-LOADED ALONG THE WAY.

7.1.1.2. Ga-Hlahla (Polokwane Rural) (Origin), Indian centre Polokwane (Pietersburg) (Destination) -BRCLP07650(520844520AJY00189438)ROUTE 2

FORWARD JOURNEY

FROM GA-HLAHLA TAXI RANK TO POLOKWANE INDIAN CENTRE TAXI RANK, PROCEED TO GA-MAKIBELO,GA-SEMENYA, GA-RAMONGWANA, MAKGODU, VENCOR, MIKE-CHICKEN, DOORINGBUILT INTO LADANNA AND PROCEED TO POLOKWANE CBD TO INDIAN CENTRE TAXI RANK.

RETURN JOURNEY VIA THE SAME ROUTE IN REVERSE.

SUBJECT TO THE CONDITION THAT PASENGERS BE LOADED AND OFF-LOADED ALONG THE WAY

7.1.1.3. Ga-Choekoe (Origin), Indian centre Polokwane (Pietersburg) (Destination) -BRCLP04320(5100Q9520AJY00189440)ROUTE 4

FORWARD JOURNEY

FROM GA-CHOEKOE TAXI RANK TO POLOKWANE INDIAN CENTRE TAXI RANK PROCEED TO GA-SETATI, MATAMANYANE, GA-HLAHLA 2(MATEKERENG), GA-SEMENYA, GA-RAMONGWANA, MAKGODU, VENCOR, MIKE-CHICKEN, DOORINGBULT INTO LADANNA AND PROCEED TO POLOKWANE CBD TO INDIAN CENTRE TAXI RANK.

RETURN JOURNEY VIA THE SAME ROUTE.

SUBJECT TO THE CONDITION THAT PASSENGERS BE LOADED AND OFF-LOADED ALONG THE WAY.

7.1.1.4. ga-kobo (Aganang Rural) (Origin), moletjie-moshate (Aganang Rural) (Destination) -BRCLP3412(520AL8520AL900199531)ROUTE 3

FORWARD JOURNEY

FROM GA-KOBO DISTRICT CAPRICORN TO MOLETJIE-MOSHATE TAXI RANK VIA MASHOBOHLENG, GA-MABITSELA AND PROCEED TO MOLETJIE MOSHATE TAXI RANK.

RETURN JOURNEY VIA THE SAME ROUTE IN REVERSE

SUBJECT TO THE CONDITION THAT PASSENGERS BE LOADED AND OFF-LOADED ALONG THE WAY.

 AOLPLPRE14192 2) Jacob Kgwakgwara Diphofa 8 8110045589081 LMPPB110757 Transfer of OL 	 3) Stand No. 21, Tshikanoshi, Sekhukhune, 0468 Moutse West Taxi Association 5) 1 x 13 (Seating) 			
6)	Gazette Number: APRIL2017 (26 Apr 2017)			
7.1.) Proposed List of Routes				
7.1.1) Minihus taxi-type service				

- 7.1.1.1. Uitvlugt (Greater Marble Hall Rural) (Origin), Denneboom (Pretoria) (Destination) -MPBRC000566(8201MY1209ZO10042704)From Uitvlug to Denneboom
- 7.1.1.2. Uitvlugt (Greater Marble Hall Rural) (Origin), Marabastad (Northern Pretoria) (Destination) -MPBRC000567(8201MY1209ZP10042705)From Uitvlug to Marabastad
- 7.1.1.3. Marble Hall (Marblehall) (Origin), Denneboom (Pretoria) (Destination) MPBRC000568(8201N61209ZO10042706)From Senotlelo to Denneboom
- 7.1.1.4. Marble Hall (Marblehall) (Origin), Marabastad (Northern Pretoria) (Destination) -MPBRC000569(8201N61209ZP10042714)From Senotlelo to Marabastad

- 7.1.1.5. Rathoke (Greater Marble Hall Rural) (Origin), Denneboom (Pretoria) (Destination) -MPBRC000570(8201N01209ZO10042715)From Rathoke to Denneboom
- 7.1.1.6. Rathoke (Greater Marble Hall Rural) (Origin), Marabastad (Northern Pretoria) (Destination) -MPBRC000571(8201N01209ZP10042716)From Rathoke to Marabastad
- 7.1.1.7. Marble Hall (Marblehall) (Origin), Denneboom (Pretoria) (Destination) MPBRC000572(8201N61209ZO10042717)From Toitskraal to Denneboom
- 7.1.1.8. Marble Hall (Marblehall) (Origin), Marabastad (Northern Pretoria) (Destination) -MPBRC000573(8201N61209ZP10042719)From Toitskraal to Marabastad
- 7.1.1.9. Matlerekeng (Greater Marble Hall Rural) (Origin), Groblersdal (Groblersdal) (Destination) -MPBRC000574(8201MZ8201NM10042724)From Matlerekeng to Groblersdal Via Marble Hall
- 7.1.1.1 Matlerekeng (Greater Marble Hall Rural) (Origin), Malebitsa (Greater Marble Hall Rural) (Destination) -MPBRC000575(8201MZ8201N100042725)From Matlerekeng to Malebitsa via Nylstroom
- 7.1.1.1 Malebitsa (Greater Marble Hall Rural) (Origin), Denneboom (Pretoria) (Destination) -MPBRC000577(8201N11209ZO10042727)From Malebitsa to Denneboom
- 7.1.1.1 Malebitsa (Greater Marble Hall Rural) (Origin), Marabastad (Northern Pretoria) (Destination) -MPBRC000578(8201N11209ZP10042728)From Malebitsa to Marabastad
- 7.1.1.1 Matlerekeng (Greater Marble Hall Rural) (Origin), Siyabuswa (Dr J S Moroka Rural) (Destination) -MPBRC000579(8201MZ8201MS10042729)From Matlerekeng to Siyabuswa
- 7.1.1.1 Marble Hall (Marblehall) (Origin), Dennilton (Greater Groblersdal Rural) (Destination) -MPBRC000580(8201N68200UX10042730)From Toitskraal to Kgobokwane / Dennilton.
- 7.1.1.1 Marble Hall (Marblehall) (Origin), Vaalbank (Dr J S Moroka Rural) (Destination) -MPBRC000581(8201N68201M810042731)From Senotlelo to Vaalbank.
- 7.1.1.1 Marble Hall (Marblehall) (Origin), Matshiding (Dr J S Moroka Rural) (Destination) -MPBRC000582(8201N68200UO10042732)From Senotlelo to Matshiding.
- 7.1.1.1 Marble Hall (Marblehall) (Origin), Kwamhlanga (Kwamahlanga) (Destination) -MPBRC000583(8201N68201D610042733)From Senotlelo to Kwamhlanga.
- 7.1.1.1 Marble Hall (Marblehall) (Origin), Marapyane (Dr J S Moroka Rural) (Destination) -MPBRC000584(8201N68201M610042734)From Senotlelo to Marapyane
- 7.1.1.1 Marble Hall (Marblehall) (Origin), Matlerekeng (Greater Marble Hall Rural) (Destination) -MPBRC000585(8201N68201MZ00042735)From Marble Hall to Matlerekeng.
- 7.1.1.2 Marble Hall (Marblehall) (Origin), Marble Hall (Marblehall) (Destination) MPBRC000586(8201N68201N600042736)From Marble Hall to Tooitskraal.
- 7.1.1.2 Marble Hall (Marblehall) (Origin), Rathoke (Greater Marble Hall Rural) (Destination) -MPBRC000587(8201N68201N000042737)From Marble Hall to Rathoke.
- 7.1.1.2 Marble Hall (Marblehall) (Origin), Uitvlugt (Greater Marble Hall Rural) (Destination) -MPBRC000588(8201N68201MY00042738)From Marble Hall to Uitvlugt
- 7.1.1.2 Marble Hall (Marblehall) (Origin), Piet Retief (Piet Retief) (Destination) MPBRC000589(8201N68201I410042739)From Marble Hall to Driefontein.
- 7.1.1.2 Marble Hall (Marblehall) (Origin), Malebitsa (Greater Marble Hall Rural) (Destination) -MPBRC000590(8201N68201N100042744)From Marble Hall to Malebitsa.
- 7.1.1.2 Marble Hall (Marblehall) (Origin), Lefiso (Dr J S Moroka Rural) (Destination) -MPBRC000591(8201N68201MK10042745)From Marble Hall to Lefiso.
- 7.1.1.2 Marble Hall (Marblehall) (Origin), Spitspunt (Greater Marble Hall Rural) (Destination) -MPBRC000592(8201N68201MM00042747)From Marble Hall to Spitspunt
- 7.1.1.2 Marble Hall (Marblehall) (Origin), Marble Hall (Marblehall) (Destination) MPBRC000593(8201N68201N600042748)From Marble Hall to Keerom.

- 7.1.1.2 Marble Hall (Marblehall) (Origin), Marble Hall (Marblehall) (Destination) MPBRC000594(8201N68201N600042749)From Marble Hall to Klopper.
- 7.1.1.2 Marble Hall (Marblehall) (Origin), Tshikanosi (Greater Marble Hall Rural) (Destination) -MPBRC000595(8201N68201ML00042750)From Marble Hall to Tshikanosi.
- 7.1.1.3 Marble Hall (Marblehall) (Origin), Marble Hall (Marblehall) (Destination) MPBRC000596(8201N68201N600042751)From Marble Hall to Mamaneng.
- 7.1.1.3 Marble Hall (Marblehall) (Origin), Marble Hall (Marblehall) (Destination) MPBRC000597(8201N68201N600042752)From Marble Hall to Senotlelo.
- 7.1.1.3 Marble Hall (Marblehall) (Origin), Marble Hall (Marblehall) (Destination) MPBRC000598(8201N68201N600042753)From Marble hall to Mokgwaneng

Mankweng Taxi Association

Gazette Number: APRIL2017 (26 Apr 2017)

5) 1 x 15 (Seating)

1) AOLPLPRE14194 2) TLOU FLORAH MODIBA 52042408090800 P.O.BOX 1573, POLOKWANE, POLOKWANE, 0700 2

4) LLPLOLB9281 Transfer of OL

6)

7.1.) Proposed List of Routes

- 7.1.1.) Minibus taxi-type service
- 7.1.1.1. Dikgale/Mantheding (Polokwane Rural) (Origin), Indian centre Polokwane (Pietersburg) (Destination) brclp0717(5208GA520AJY00048373)ROUTE ONE

FROM DIKGALE VILLAGETAXI RANK DISTRICT CAPRICORN TO POLOKWANE PICK N PAY TAXI RANK, POLOKWANE CITY DISTRICT CAPRICORN VIA MAROBALA TAXI RANK, MAKGOBA, ZZ2 GA-MAPONTO, TITIBE, DIKGOPHENG, KGWARENG, MOKGOPO, MASELAPHALENG, MANTHEDING, MADIGA, SEBAYENG TAXI RANK, SEBAYENG TOWN, SEGOPYE VILLAGE, POTSE TAXI RANK, MEHLAKONG, VAN VUURNEN, MOSHATE, NTSIMA, PHEPELE, SEFATENG, PHIRIKOLOBE, MAPHOTO, KGOKONG, RAMOSHAI, KANE TJALE, HOUTBOSDORP ROAD KAMA, MATSIE, MOTHOLO, MAMOTINTANE, SYFERKUIL, MANKWENG UNIT C, MANKWENG MAGISTRATE OFFICES, UNIVERSITY OF LIMPOPO AND RETUN VIA TURFLOOP, SOLOMONDALE, MANTHEDING MAPONDO, MMAROBALA AND PROCEED TO POLOKWANE VIA SOLOMONDALETAXI RANK, TURFLOOP/SOLOMONDALE ROAD R526, MAKOTOPONG GA MAMABOLO TAXI RANK, GA BABY, STASENG, MOKWANSHENG, MOTHIMAKO, GA-MALATJI, MAKGWARENG, GA-MOTHIBA, NOBODY: ALTERNATIVE: MAKOTOPONG T/JUNCTION, KOTISHENG T/JUNCTION, BOLOVIA LODGE, BEN DAO GARAGE, POLOKWANE - MUNNIK AVENUE, JORISSEN STREET, POLOKWANE PICK N PAY TAXI RANK, CHURCH STREET EXCELSIOR STREET, LANDROS MAREE STREET, LADANNA, VELDPAD STREET, SABC, SAB, POLOKWANE INTERNATIONAL AIRPORT AND RETURN VIA PLEIN STREET, POLOKWANE HOSPITAL, VAN DER STEL STREET, POTGIETER STREET, JORISSEN STREET BACK TO POLOKWANE PICK N PAY TAXI RANK.

RETURN JOURNEY: VIA THE FORWARD JOURNEY IN REVERSE

CONDITIONS AND RESTRICTIONS: SUBJECT TO THE CONDITIONS THAT PASSENGERS MAY BE LOADEDAND OFFLOADED ALONG THE ROUTE FROM DIKGALE TO POLOKWANE PICK N PAY TAXI RANK BUT SUBJECT TO THE RESTRICTION THAT NO PASSENGERS BE LOADED BETWEEN POLOKWANE PICK AND PAY TAXI AND POLOKWANE INTERNATIONAL AIRPORT, POLOKWANE PROVINCIAL HOSPITAL AND POLOKWANE PICK AND PAY TAXI RANK

7.1.1.2. Boyne (Polokwane Rural) (Origin), polokwane pick `n pay taxi rank (Pietersburg) (Destination) -Brclp0718(520997520AJX00048374)ROUTE TWO

FROM BOYNE VILLAGE TAXI RANK, DISTRICT CAPRICORN TO POLOKWANE PICK AND PAY TAXI RANK, POLOKWANE DISTRICT CAPRICORN VIA R71, VIKING, THABAKGONE, BADIMONG, MALESA, MENTZ, MAMABOLO VILLAGE, MOSHATE DISTRICTCAPRICORN VIA KOMANENG TAXI RANK MASELAPHALENG VILLAGE, TSWARE TAXI RANK, SELELENG, MAILULA MOROPO, MALAHLELA, KGWARA, MAMPHAKA, SPITSKOP, THUNE, MONGWARENG, MONYOANENG, KOMANENG, R71, MAKANYE CROSS, MANKWENG UNIVERSITY OF LIMPOPO, MOTHAPO VILLAGE, MAGOWA TAXI RANK, HORO, TJATJANENG, MOSHATE, PHUTI, PHOMOLONG, MAKGWARENG, NOKO, RAMOGALE, THOKA, TINTIS, SCORE SUPERMARKET TAXI RANK, HOUTBOSDORP, MANKWENG HOSPITAL, MAGISTRATE OFFICES, R71 VIA MAKANYE, NOBODYVILLAGE, MATHIBASKRAAL, RAMATHLODI PARK, DALMADA, PEPPS, SAVANNA, THABO MBEKI STREET, CHURCH STREET, POLOKWANE PIK AND PAY TAXI RANK

RETURN: JOURNEY: VIA THE FORWARD ROUTE IN REVERSE

CONDITIONS AND RESTRICTIONS: SUBJECT TO THE CONDITION THAT PASSENGERS MAY BE LOADED AND

OFFLOADED ALONG THE ENTIRE ROUTE

7.1.1.3. polokwane pick `n pay taxi rank (Pietersburg) (Origin), Tzaneen (Tzaneen) (Destination) brclp0719(520AJX5208Q010048376)ROUTE THREE

FROM POLOKWANE PICK N PAY TAXI RANK, POLOKWANE DISTRICT CAPRICORN TO TZANEEN PICK N PAY MALL, TZANNEN TOWN DISTRICT MOPANI VIA CHURCH STREET, GROBLER STREET, R71 AND/OR R528, HAENETZBURG, TZANEEN UP TO NUMBER3020 AGATHA STREET, PICK N PAY MALL

RETURN JOURNEY: VIA THE FORWARD TRIP IN REVERSE

SUBJECT TO THE RESTRICTION NO PASSENGERS BE LOADED AND OFFLOADED ALONG R71 AND/ORR528 EXCEPT AT HAENETZBURG, WHERE PASSENGERS MAY ONLY BE OFFLOADED.

1) AOLPLPRE14 6	4195 2) MAJEGU CONSULTING PTY LTD 201203555707	3) P O BOX 36, ONVERWACHT, WATERBERG, 05557
 4) not available 6) 	New OL	5) 3 x 65 (Seating) Gazette Number: APRIL2017 (26 Apr 2017)
7.1.) Proposed l 7.1.1.) Staff ser		
STEVA ,LEPKH	L ENGINEERING EMPLOYEES FROM DEPOT	n) - MAJ2121(1201KK1201KK00248435)THE CONVEYANCE OF THOUSE NO.49 AZALIA STREET IN ONVERWACHT ELEKA,SHONGOANE 1,2,3,LEPHALALE,ONVERWACHT AND D BACK.
FROM FROM		
FROM	E 2: DEPOT 03H50 TO LEPHALALE TOWN 04H00 LEPHALALE TOWN 04H00 TO SHONGOANE SHONGONE 1,2,3, 05H20 TO MEDUPI POWE	
AFTER ROUTE FROM FROM	RN TRIP: NOON TRIP: E 1: MEDUPI POWER STATION 17H00 TO LEPHA LEPHALALE TOWN 17H30 TO SELEKA 18H15 SELEKA 18H15 TO DEPOT 19H30	
FROM FROM	E 2: MEDUPI POWER STATION 17H00 TO LEPHA LEPHALALE TOWN 17H15 TO SHONGOANE SHONGOANE 1,2,3, 18H20 TO DEPOT 19H3 SHONGOANE 1,2,3, 18H20 TO DEPOT 19H3	1,2,3, 18H20 D
STEVA ,LEPKH	L ENGINEERING EMPLOYEES FROM DEPOT	n) - MAJ2121(1201KK1201KK00248435)THE CONVEYANCE OF THOUSE NO.49 AZALIA STREET IN ONVERWACHT ELEKA,SHONGOANE 1,2,3,LEPHALALE,ONVERWACHT AND D BACK.
FROM FROM		5
FROM	E 2: DEPOT 03H50 TO LEPHALALE TOWN 04H00 LEPHALALE TOWN 04H00 TO SHONGOANE SHONGONE 1,2,3, 05H20 TO MEDUPI POWE	

RETURN TRIP: AFTERNOON TRIP: ROUTE 1: FROM MEDUPI POWER STATION 17H00 TO LEPHALALE TOWN17H30 FROM LEPHALALE TOWN 17H30 TO SELEKA 18H15 FROM SELEKA 18H15 TO DEPOT 19H30

ROUTE 2: FROM MEDUPI POWER STATION 17H00 TO LEPHALALE TOWN 17H15 FROM LEPHALALE TOWN 17H15 TO SHONGOANE 1,2,3, 18H20 FROM SHONGOANE 1,2,3, 18H20 TO DEPOT 19H30 FROM SHONGOANE 1,2,3, 18H20 TO DEPOT 19H30

7.1.1.3. Ellisras (Ellisras) (Origin), Ellisras (Ellisras) (Destination) - MAJ2121(1201KK1201KK00248435)THE CONVEYANCE OF STEVAL ENGINEERING EMPLOYEES FROM DEPOT HOUSE NO.49 AZALIA STREET IN ONVERWACHT ,LEPKHALALE TO MEDUPI POWER STATION VIA SELEKA,SHONGOANE 1,2,3,LEPHALALE,ONVERWACHT AND THEN PROCEED TO MEDUPI POWER STATION AND BACK.

TIME TABLE: ROUTER 1: MORNING TRIP: FROM DEPOT 04H00 TO LEPHALALE TOWN 04H10 FROM LEPHALALE TOWN 04H10 TO SELEKA 05H15 FROM SELEKA 05H15 TO MEDUPI POWER STATION 06H30

ROUTE 2: FROM DEPOT 03H50 TO LEPHALALE TOWN 04H00 FROM LEPHALALE TOWN 04H00 TO SHONGOANE 1,2,3, 05H20 FROM SHONGONE 1,2,3, 05H20 TO MEDUPI POWER STATION 06H30

RETURN TRIP: AFTERNOON TRIP: ROUTE 1: FROM MEDUPI POWER STATION 17H00 TO LEPHALALE TOWN17H30 FROM LEPHALALE TOWN 17H30 TO SELEKA 18H15 FROM SELEKA 18H15 TO DEPOT 19H30

ROUTE 2: FROM MEDUPI POWER STATION 17H00 TO LEPHALALE TOWN 17H15 FROM LEPHALALE TOWN 17H15 TO SHONGOANE 1,2,3, 18H20 FROM SHONGOANE 1,2,3, 18H20 TO DEPOT 19H30 FROM SHONGOANE 1,2,3, 18H20 TO DEPOT 19H30

1) AOLPLPRE14196 2) MAJEGU CONSULTING PTY LTD 1 201203555707	3) P O BOX 36, ONVERWACHT, WATERBERG, 05557
4) not available New OL6)	5) 5 x 22 (Seating) Gazette Number: APRIL2017 (26 Apr 2017)

7.1.) Proposed List of Routes

7.1.1.) Staff service

7.1.1.1. Ellisras (Ellisras) (Origin), Ellisras (Ellisras) (Destination) - MAJ2121(1201KK1201KK00248435)THE CONVEYANCE OF STEVAL ENGINEERING EMPLOYEES FROM DEPOT HOUSE NO.49 AZALIA STREET IN ONVERWACHT ,LEPKHALALE TO MEDUPI POWER STATION VIA SELEKA,SHONGOANE 1,2,3,LEPHALALE,ONVERWACHT AND THEN PROCEED TO MEDUPI POWER STATION AND BACK.

TIME TABLE: ROUTER 1: MORNING TRIP: FROM DEPOT 04H00 TO LEPHALALE TOWN 04H10 FROM LEPHALALE TOWN 04H10 TO SELEKA 05H15 FROM SELEKA 05H15 TO MEDUPI POWER STATION 06H30

ROUTE 2: FROM DEPOT 03H50 TO LEPHALALE TOWN 04H00 FROM LEPHALALE TOWN 04H00 TO SHONGOANE 1,2,3, 05H20 FROM SHONGONE 1,2,3, 05H20 TO MEDUPI POWER STATION 06H30

RETURN TRIP: AFTERNOON TRIP: ROUTE 1: FROM MEDUPI POWER STATION 17H00 TO LEPHALALE TOWN17H30 FROM LEPHALALE TOWN 17H30 TO SELEKA 18H15 FROM SELEKA 18H15 TO DEPOT 19H30

ROUTE 2: FROM MEDUPI POWER STATION 17H00 TO LEPHALALE TOWN 17H15 FROM LEPHALALE TOWN 17H15 TO SHONGOANE 1,2,3, 18H20 FROM SHONGOANE 1,2,3, 18H20 TO DEPOT 19H30 FROM SHONGOANE 1,2,3, 18H20 TO DEPOT 19H30

7.1.1.2. Ellisras (Ellisras) (Origin), Ellisras (Ellisras) (Destination) - MAJ2121(1201KK1201KK00248435)THE CONVEYANCE OF STEVAL ENGINEERING EMPLOYEES FROM DEPOT HOUSE NO.49 AZALIA STREET IN ONVERWACHT ,LEPKHALALE TO MEDUPI POWER STATION VIA SELEKA,SHONGOANE 1,2,3,LEPHALALE,ONVERWACHT AND THEN PROCEED TO MEDUPI POWER STATION AND BACK.

TIME TABLE: ROUTER 1: MORNING TRIP: FROM DEPOT 04H00 TO LEPHALALE TOWN 04H10 FROM LEPHALALE TOWN 04H10 TO SELEKA 05H15 FROM SELEKA 05H15 TO MEDUPI POWER STATION 06H30

ROUTE 2: FROM DEPOT 03H50 TO LEPHALALE TOWN 04H00 FROM LEPHALALE TOWN 04H00 TO SHONGOANE 1,2,3, 05H20 FROM SHONGONE 1,2,3, 05H20 TO MEDUPI POWER STATION 06H30

RETURN TRIP: AFTERNOON TRIP: ROUTE 1: FROM MEDUPI POWER STATION 17H00 TO LEPHALALE TOWN17H30 FROM LEPHALALE TOWN 17H30 TO SELEKA 18H15 FROM SELEKA 18H15 TO DEPOT 19H30

ROUTE 2: FROM MEDUPI POWER STATION 17H00 TO LEPHALALE TOWN 17H15 FROM LEPHALALE TOWN 17H15 TO SHONGOANE 1,2,3, 18H20 FROM SHONGOANE 1,2,3, 18H20 TO DEPOT 19H30 FROM SHONGOANE 1,2,3, 18H20 TO DEPOT 19H30

7.1.1.3. Ellisras (Ellisras) (Origin), Ellisras (Ellisras) (Destination) - MAJ2121(1201KK1201KK00248435)THE CONVEYANCE OF STEVAL ENGINEERING EMPLOYEES FROM DEPOT HOUSE NO.49 AZALIA STREET IN ONVERWACHT ,LEPKHALALE TO MEDUPI POWER STATION VIA SELEKA,SHONGOANE 1,2,3,LEPHALALE,ONVERWACHT AND THEN PROCEED TO MEDUPI POWER STATION AND BACK.

TIME TABLE: ROUTER 1: MORNING TRIP: FROM DEPOT 04H00 TO LEPHALALE TOWN 04H10 FROM LEPHALALE TOWN 04H10 TO SELEKA 05H15 FROM SELEKA 05H15 TO MEDUPI POWER STATION 06H30

ROUTE 2: FROM DEPOT 03H50 TO LEPHALALE TOWN 04H00 FROM LEPHALALE TOWN 04H00 TO SHONGOANE 1,2,3, 05H20 FROM SHONGONE 1,2,3, 05H20 TO MEDUPI POWER STATION 06H30

RETURN TRIP: AFTERNOON TRIP: ROUTE 1: FROM MEDUPI POWER STATION 17H00 TO LEPHALALE TOWN17H30 FROM LEPHALALE TOWN 17H30 TO SELEKA 18H15 FROM SELEKA 18H15 TO DEPOT 19H30

ROUTE 2: FROM MEDUPI POWER STATION 17H00 TO LEPHALALE TOWN 17H15 FROM LEPHALALE TOWN 17H15 TO SHONGOANE 1,2,3, 18H20 FROM SHONGOANE 1,2,3, 18H20 TO DEPOT 19H30 FROM SHONGOANE 1,2,3, 18H20 TO DEPOT 19H30

7.1.1.4. Ellisras (Ellisras) (Origin), Ellisras (Ellisras) (Destination) - MAJ2121(1201KK1201KK00248435)THE CONVEYANCE OF STEVAL ENGINEERING EMPLOYEES FROM DEPOT HOUSE NO.49 AZALIA STREET IN ONVERWACHT ,LEPKHALALE TO MEDUPI POWER STATION VIA SELEKA,SHONGOANE 1,2,3,LEPHALALE,ONVERWACHT AND THEN PROCEED TO MEDUPI POWER STATION AND BACK.

TIME TABLE: ROUTER 1: MORNING TRIP: FROM DEPOT 04H00 TO LEPHALALE TOWN 04H10 FROM LEPHALALE TOWN 04H10 TO SELEKA 05H15 FROM SELEKA 05H15 TO MEDUPI POWER STATION 06H30

ROUTE 2: FROM DEPOT 03H50 TO LEPHALALE TOWN 04H00 FROM LEPHALALE TOWN 04H00 TO SHONGOANE 1,2,3, 05H20 FROM SHONGONE 1,2,3, 05H20 TO MEDUPI POWER STATION 06H30

RETURN TRIP: AFTERNOON TRIP: ROUTE 1: FROM MEDUPI POWER STATION 17H00 TO LEPHALALE TOWN17H30 FROM LEPHALALE TOWN 17H30 TO SELEKA 18H15 FROM SELEKA 18H15 TO DEPOT 19H30

ROUTE 2: FROM MEDUPI POWER STATION 17H00 TO LEPHALALE TOWN 17H15 FROM LEPHALALE TOWN 17H15 TO SHONGOANE 1,2,3, 18H20 FROM SHONGOANE 1,2,3, 18H20 TO DEPOT 19H30 FROM SHONGOANE 1,2,3, 18H20 TO DEPOT 19H30

7.1.1.5. Ellisras (Ellisras) (Origin), Ellisras (Ellisras) (Destination) - MAJ2121(1201KK1201KK00248435)THE CONVEYANCE OF STEVAL ENGINEERING EMPLOYEES FROM DEPOT HOUSE NO.49 AZALIA STREET IN ONVERWACHT ,LEPKHALALE TO MEDUPI POWER STATION VIA SELEKA,SHONGOANE 1,2,3,LEPHALALE,ONVERWACHT AND THEN PROCEED TO MEDUPI POWER STATION AND BACK.

TIME TABLE: ROUTER 1: MORNING TRIP: FROM DEPOT 04H00 TO LEPHALALE TOWN 04H10 FROM LEPHALALE TOWN 04H10 TO SELEKA 05H15 FROM SELEKA 05H15 TO MEDUPI POWER STATION 06H30

ROUTE 2: FROM DEPOT 03H50 TO LEPHALALE TOWN 04H00 FROM LEPHALALE TOWN 04H00 TO SHONGOANE 1,2,3, 05H20 FROM SHONGONE 1,2,3, 05H20 TO MEDUPI POWER STATION 06H30

RETURN TRIP: AFTERNOON TRIP: ROUTE 1: FROM MEDUPI POWER STATION 17H00 TO LEPHALALE TOWN17H30 FROM LEPHALALE TOWN 17H30 TO SELEKA 18H15 FROM SELEKA 18H15 TO DEPOT 19H30

ROUTE 2: FROM MEDUPI POWER STATION 17H00 TO LEPHALALE TOWN 17H15 FROM LEPHALALE TOWN 17H15 TO SHONGOANE 1,2,3, 18H20 FROM SHONGOANE 1,2,3, 18H20 TO DEPOT 19H30 FROM SHONGOANE 1,2,3, 18H20 TO DEPOT 19H30

 AOLPLPRE14196 2) Motshelo Lydia Mothiba 51121503970893) Box 555, Mashashane, Capricorn, 0743 7 MASHASHANE MARABA
 LLPLOLB59962 Transfer of OL 5) 1 x 15 (Seating)

6)

5) 1 x 15 (Seating) Gazette Number: APRII 2017 (26 Apr 2017)

~,

7.1.) Proposed List of Routes

- 7.1.1.) Minibus taxi-type service
- 7.1.1.1. Mohlonong (Aganang Rural) (Origin), Mars (Aganang Rural) (Destination) Brclp0771(5208BS5208BJ00048519)ROUTE ONE

FORWARD JOURNEY

FROM MOHLONONG TAXI RANK, DISTRICT CAPRICORN TO LOCAL VILLAGES: MAPEDING VILLAGE, MONOTWANE, DIANA, JUPITER, KGAPHAMADI, BELLINGSGATE, VENUS, NALEDI, GLENROY AND MARS

RETURN JOURNEY: VIA THE SAME ROUTE IN REVERSE

7.1.1.2. Mohlonong (Aganang Rural) (Origin), Indian centre Polokwane (Pietersburg) (Destination) brclp0772(5208BS520AJY10048520)ROUTE TWO

FORWARD JOURNEY

FROM MOHLONONG TAXI RANK, DISTRICT CAPRICORN TO POLOKWANE INDIAN CENTRE TAXI RANK VIA: MOHLONONG, TLAKALE, MASHASHANE CLINIC, MASHASHANE-MOSHATE, MOSHITO, MAPATENG, SEGWAHLENG, MATLA, KGASHA, BOHLAPA-KOLOBE TAXI RANK, MAUNE, SEBORA, SEKELE TAXI RANK, UTJANE, MANYAPYE, SEKELE TAXI RANK, PERCY FIVEROAD, DIKOLOBENG FARM, LEEUKUIL, PASS WESTERNBURG, RISSIK STREET, KERK STREET TO INDIAN CENTRE TAXI RANK, DISTRICT CAPRICORN

RETURN JOURNEY: VIA THE SAME ROUTES IN REVERSE

7.1.1.3. Mashashane (Aganang Rural) (Origin), Potgietersrus/Mokopane (Destination) brclp0773(520ALR5100OA10048521)ROUTE 3

FORWARD JOURNEY

FROM MASHASHANE TAXI RANK, DISTRICT CAPRICORN TO MOKOPANE (POTGIETERSRUS TAXI RANK) VIA: MOHLONONG TAXI RANK, TLAKALE, MASHASHANE CLINIC, MAUNE, BOHLABAKOLOBE TAXI RANK, KGASHA, MASHASHANE-MOSHATE, MAPATENG, SEGWAHLENG, MATLAPA VILLAGE, PROCEED TO CROSS ROADS, POTTIES PRIDE, TIBANE LODGE, DINAMUNENG, PERCY FIVE, MMALEOKO ROAD, STEILOOP0 ROAD T-JUNCTION, TSHAMAHANTSHE, MABONGWA, MOSHATE, PIETERSBURG- POTGIETERSRUS ROAD TURN RIGHT INTO POTGIETERSRUS TAXI RANK

RETURN JOURNEY: VIA THE SAME ROUTE IN REVERSE

SUBJECT TO THE RESTRICTION THAT PASSENGERS MAY ONLY BE OFFLOADED AT MMALEOKO AND MOSHATE ON THE FORWARD JOURNEY

1) AOLPLPRE14196	2) Motshelo Lydia Mothiba 511215039708	893) Box 555, Mashashane, Capricorn, 0743	
9		MASHASHANE MARABA	
4) LLPLOLB9995	Transfer of OL	5) 1 x 13 (Seating)	
6)		Gazette Number: APRII 2017 (26 Apr 2017)	

7.1.) Proposed List of Routes

7.1.1.) Minibus taxi-type service

7.1.1.1. Mohlonong (Aganang Rural) (Origin), Indian centre Polokwane (Pietersburg) (Destination) brclp0772(5208BS520AJY10048520)ROUTE TWO

FORWARD JOURNEY

FROM MOHLONONG TAXI RANK, DISTRICT CAPRICORN TO POLOKWANE INDIAN CENTRE TAXI RANK VIA: MOHLONONG, TLAKALE, MASHASHANE CLINIC, MASHASHANE-MOSHATE, MOSHITO, MAPATENG, SEGWAHLENG, MATLA, KGASHA, BOHLAPA-KOLOBE TAXI RANK, MAUNE, SEBORA, SEKELE TAXI RANK, UTJANE, MANYAPYE, SEKELE TAXI RANK, PERCY FIVEROAD, DIKOLOBENG FARM, LEEUKUIL, PASS WESTERNBURG, RISSIK STREET, KERK STREET TO INDIAN CENTRE TAXI RANK, DISTRICT CAPRICORN

RETURN JOURNEY: VIA THE SAME ROUTES IN REVERSE

1) AOLPLPRE14198 2) SAMUEL SAMPI RAMOSHAI

3) P O BOX 37, GA-MOTHIBA, GA-MOTHIBA, 0726

5) 1 x 15 (Seating)

Seshego/Polokwane Association

Gazette Number: APRIL2017 (26 Apr 2017)

6	5106275503084
4) I I PI OI B21616	Transfer of OI

6)

7.1.) Proposed List of Routes

7.1.1.) Minibus taxi-type service

7.1.1.1. seshego (Polokwane Rural) (Origin), polokwane pick `n pay taxi rank (Pietersburg) (Destination) -BRCLP1300(520AJW520AJX00047705) SESHEGO/ POLOKWANE TAXI ASSOCIATION.

ROUTE 1.

FORWARD JOURNEY

FROM SESHEGO TOWNSHIP DISTRICT CAPRICORN TO POLOKWANE PICK 'N PAY TAXI RANK, POLOKWANE DISTRICT CAPRICORN VIA: HELEN JOSEPH STREET, RIVER CROSS STREET, HECTOR PETERSON STREET, NGWAKO RAMALEPE, FREEDOM DRIVE, NEW ERA DRIVE, KHENSANI DRIVE, BRAAMFISCHER DRIVE, RE A LEBOGA STREET, ALF MAKALENG STREET, MASHININI,DITLOU DRIVE,OLIVER TAMBO STREET, NELSON MANDELA DRIVE, CHRIS HANI DRIVE, SOLOMON MAHLANGU STREET, SESHEGO HOSPITAL,MADIBA PARK, LEGAE LA BATHO, EXTENSION 44, DISTENENG, LUTHULI PARK, EXTENSION 29, LESEDI PARK, R521, POLOKWANE CITY, VERMUKULIET STREET, LADANNA, WITKLIP STREET, SCHOEMAN STREET, POLOKWANE RING ROUTE, BODENSTEIN STREET, CHURCH STREET, POLOKWANE PICK 'N PAY TAXI RANK.

ROUTE 1.1.

FROM THE INDIAN SHOPPING COMPLEX TAXI RANK, POLOKWANE TO POLOKWANE INTERNATIONAL AIRPORT, SOUTH AFRICAN BREWERY VIA EXCELSIOR STREET, MARKET STREET, LANDDORS MAREE STREET, VELDSPRAAT STREET, OUTSPAN STREET, DE VILLIERS, LANE, DE WET DRIVE, GENERAL DE LA REY, GENERAL VILJOEN, POTGIETER STREET, DIAZ STREET, MAGAZYN STREET, PIETERSBURG STREET, VANDER STEL STREET, HOSPITAL STREET.

ROUTE 1.2

FROM SESHEGO PLAZA SHOPPING COMPLEX TAXI RANK, DISTRICT CAPRICORN TO MMOTONG WA PEREKISI VILLAGE AT NKOTSANA SHOPPING COMPLEX TAXI RANK VIA NEW ERA ROAD.

RETURN JOURNEY: VIA THE SAME ROUTE IN REVERSE.

SUBJECT TO THE FOLLOWING CONDITIONS: PASSENGERS MAY BE LOADED AND OFFLOADED ALONG THE ENTIRE ROUTE.

1) AOLPLPRE1420 6	1 2) MADIBA SAMUEL MALAPANE 6205085868080	3) BOX 291, NEBO, SEKHUKHUNE, 1059
4) not available	New OL	5) 1 x 15 (Seating)
6)		Gazette Number: APRIL2017 (26 Apr 2017)

7.1.) Proposed List of Routes

7.1.1.) Organised group

7.1.1.1. Jane Furse (Makhuduthamaga Rural) (Origin), Jane Furse (Makhuduthamaga Rural) (Destination) malapane1(12095E12095E00248626)THE CONVEYANCE OF ORGANISED GROUP OF PEOPLE AND THEIR PERSONAL EFFECTS FRO STAND NO 343, MAKOSHALA VILLAGE NEBO, MAKHUDUTHAMAGA MUNICIPALITY IN SEKHUKHUNE DISTRICT LIMPOPO PROVINCE TO PLACES WITHIN THE REPUBLIC OF SOUTH AFRICA FOR A COMMON PURPOSE OF ATTENDING ONE THE FOLLOWING ACTIVITIES:

WEDDING CHURCH SERVICES SPORTS ACTIVITIES FUNERALS PICNIC AND ACTIVITIES OF SIMILAR KIND

 AOLPLPRE14209 2) Simon Metse Mosiamo 8503035981088 3) SOWETO, SOWETO, SOWETO, 1800 Machaka-Ramokgopa Taxi Association
 LLPLOLB11258 Transfer of OL 5) 1 x 15 (Seating)
 Gazette Number: APRII 2017 (26 Apr 2017)

····

Gazette Number: APRIL2017 (26 Apr 2017)

7.1.) Proposed List of Routes

7.1.1.) Minibus taxi-type service

7.1.1.1. ga-masubelele (Molemole Rural) (Origin), Indian centre Polokwane (Pietersburg) (Destination) brc1030lp(520ALG520AJY10049604)ROUTE 2

FORWARD JOURNEY

FROM BOTLOKWA GA-MASUBELELE TAXI RANK DISTRICT CAPRICORN TO MAKHADO (LOUIS TRICHARDT) VIA: GA-PASHA, ST. BRENDAN'S SCHOOL, CAPRICORN, TOLLGATE PLAZA, SOEKMEKAAR & DENDRON CROSS, BANDELIERKOP, LALAPANZI HOTEL, ELIM CROSS, ADAMS APPLE HOTEL, LTA INDUSTRIAL SITE AND INTO LOUIS TRICHARDT TOWN, OK BAZAAR TAXI RANK OFFLOADING AND LOADING AND PROCEED TO INDIAN CENTRE TAXI RANK.

RETURN JOURNEY: VIA THE SAME ROUTE IN REVERSE

1) AOLPLPRE14211 2) MOSHE HOLDINGS 2015/240326/07 3) 1650 ZONE 1, SESHEGO, POLOKWANE, 0742 3 4) not available New OL 5) 1 x 70 (Seating)

6)

ς,

7.1.) Proposed List of Routes

7.1.1.) Bus-type-service

7.1.1.1. polokwane (Origin), Nelspruit (Destination) - MH0001(1100P71100F310248730)CONVEYANCE OF PASSENGERS FROM AZMO PLACE PARKING LOT - POLOKWANE CITY, CAPRICORN DISTRICT LIMPOPO PROVINCE TO NELSPRUIT TOWN ENHLANZENI MPUMALANGA PROCINCE TO COMPULSORY BUS TERMINAL, VIA THE FOLLOWING ROUTES:

FORWARD JOPURNEY: FROM AZMO PARKING LOT TURN LEFT INTO R37, THOKGWANENG, GA-MAJA, PODUNGWANE, MOHLAHLANENG, MOROKE, GA-MASHISHI, MOTLOLO, GA-MAROGA, BOTHASHOEK, BURGERSFORT, FREICHGEWAAT, R555, MASHISHING, TURN LEFT TO R37 LONGTOM PASS, TURN LEFT TO R40 MBOMBELA, TURN RIGHT N4 TO PROMENADE BUILDING PARKING LOT.

1) AOLPLPRE14212 2) Nasbooi Emma Masango 6411030346089 p.o. box 578, GROBLERSDAL, Sekhukhune, 0470 Groblersdal taxi Association 4 4) LLPLOLB53428 Transfer of OL 5) 1 x 15 (Seating) Gazette Number: APRIL2017 (26 Apr 2017)

6)

7.1.) Proposed List of Routes

7.1.1.) Minibus taxi-type service

7.1.1.1. Groblersdal (Groblersdal) (Origin), PARK CITY MAIN TAXI RANK (Johannesburg) (Destination) -BRCL010112(5201NM1000Z710179487)ROUTE 1

FORWARD JOURNEY

FROM GROBLERSDAL TAXI RANK TO BENONI, OAKMORE, PRETORIA(BOSMAN STATION), AND PROCEED TO JOHANNESBURG PARK CITY tAXI RANK.

ALTERNATIVE ROUTE

FROM GROBLERSDAL TAXI RANK, TO PRETORIA(BOSMAN STATION), AND PROCEED TO JOHANNESBURG PARK CITY TAXI RANK.

RETURN JOURNEY VIA THE SAME ROUTE IN REVERSE.

7.1.1.2. Groblersdal (Origin), Witbank (Destination) - BRCLP0010019(51006V8100MX10179488)ROUTE 2

FORWARD JOURNEY

FROM GROBLERSDAL TAXI RANK TO WITBANK TAXI RANK.

RETURN JOURNEY VIA THE SAME ROUTE IN REVERSE

7.1.1.3. Groblersdal (Origin), Kwaggafontein (Thembisile Rural) (Destination) - BRCLP909823(51006V8200UG10179489)ROUTE 10

FORWARD JOURNEY

FROM GROBLERSDAL TAXI RANK TO MATSHIDING, DENNILTON AND PROCEED TO KWAGGAFONTEIN TAXI RANK.

RETURN JOURNEY VIA THE SAME RPOUTE IN REVERSE

7.1.1.4. Groblersdal (Origin), Burgersfort (Greater Tubatse Rural) (Destination) -BRCLP10168804(51006V52093C10179491)ROUTE 11

FORWARD JOURNEY.

FROM GROBLERSDAL TAXI RANK TO STOFBERG, STEELPOORT, AND PROCEED TO BURGERSFORD TAXI RANK.

RETURN JOURNEY VIA THE SAME ROUTE IN REVERSE.

7.1.1.5. Groblersdal (Origin), Jane Furse (Makhuduthamaga Rural) (Destination) -BRCLP0050031(51006V52095E10179492)ROUTE 5

FORWARD JOURNEY

FROM GROBLERSDAL TAXI RANK TO MOTETEMA, TAFELKOP, MONSTERLUS, JANE FURSE, VLEISBOOM, PHOKWANE, AND PROCEED TO JANE FURSE TAXI RANK.

RETURN JOURNEY VIA THE SAME ROUTE IN REVERSE

7.1.1.6. Groblersdal (Origin), Siyabuswa (Dr J S Moroka Rural) (Destination) - BRCLP099009(51006V8201MS10179493)ROUTE 9

FORWARD JOURNEY

FROM GROBLERSDAL TAXI RANK TO MARBLE HALL AND PROCEED TO SEYABUSWA TAXI RANK.

RETURN JOURNEY VIA THE SAME ROUTE IN REVERSE.

7.1.1.7. Groblersdal (Origin), Middelburg (Middelburg - MP) (Destination) - BRCLP0020022(51006V82026810179494)ROUTE 3

FORWARD JOURNEY

FROM GROBLERSDAL TAXI RANK TO MIDDELBURG TAXI RANK.

RETURN JOURNEY VIA THE SAME ROUTE IN REVERSE.

7.1.1.8. Groblersdal (Origin), Tsimanyane (Greater Marble Hall Rural) (Destination) -BRCLP00778(51006V52097O10179500)ROUTE 7

FORWARD JOURNEY

FROM GROBLERSDAL TAXI RANK TO LEGOLANENG, TSIMANYANA, VAALBANK, MABITSI, MMOTWANENG AND PROCEED TO TSIMANYANE TAXI RANK.

ALTERNATIVE ROUTE.

FROM GROBLERSDAL TAXI RANK TO RAMOGWERANE, SERITHING, MOHLALAOTWANA AND PROCEED TO TSIMANYANE TAXI RANK.

RETURN JOURNEY VIA THE SAME ROUTE IN REVERSE.

7.1.1.9. Groblersdal (Origin), ZAAIPLAAS (Destination) - BRCLP0022440(51006V5100PH00179501)ROUTE 6

FORWARD JOURNEY

FRON GROBLERSDAL TAXI RANK TO MOTETEMA, MONSTERLUS, MAKHOPHENG, AND PROCEED TO ZAAIPLAAS TAXI RANK.

RETURN JOURNEY VIA THE SAME ROUTE IN REVERSE.

7.1.1.1 Groblersdal (Origin), Leeufontein (Greater Marble Hall Rural) (Destination) -BRCLP118184(51006V5201NT10179505)ROUTE 8

FORWARD JOURNEY

FROM GROBLERSDAL TAXI RANK TO MOGANYAKA, AND PROCEED TO LEEUFONTEIN TAXI RANK

RETURN JOURNEY VIA THE SAME ROUTE IN REVERSE

7.1.1.1 Groblersdal (Origin), Pick 'n Pay Taxi Rank (Destination) - BRCLP00400311(51006V5100PI10179512)ROUTE 4

FORWARD JOURNEY

FROM GROBLERSDAL TAXI RANK TO LEEUWFONTEIN, APEL, LEBOWAKGOMO AND PROCEED TO POLOKWANE PICK'N PAY TAXI RANK.

RETURN JOURNEY VIA THE SAME ROUTE IN REVERSE.

SUBJECT TO THE CONDITION THAT NO PASSENGERS MAY BE LOADED AND OFF-LOADED ALONG THE ENTIRE ROUTE.

7.1.1.1 Groblersdal (Origin), Stofberg (Destination) - BRCLP1927261(51006V5100PJ00179513)ROUTE 12

FORWARD JOURNEY

FROM GROBLERSDAL TAXI RANK TO MALEOSKOP, AND PROCEED TO STOFBERG TAXI RANK.

RETURN JOURNEY VIA THE SAME ROUTE IN REVERSE.

1) AOLPLPRE1421 5	2 2) JOHANNES MADIMETSA GALANE 6505205258082	3) P.O.Box 5058, Pietersburg, Pietersburg, 0699
4) not available	New OL	5) 1 x 15 (Seating)
6)		Gazette Number: APRIL2017 (26 Apr 2017)

7.1.) Proposed List of Routes

7.1.1.) Scholar Transport

7.1.1.1. Kalkspruit (Aganang Rural) (Origin), Kalkspruit (Aganang Rural) (Destination) -

galaneo02(5208C85208C800248754)Conveyance of scholars from Kalkspruit at 05:40 to Westernburg via Matlala road, to Nirvana via Ben Harris to Taxilla Secondary at 06:15, to Nirvana Primary at 06:17, proceed to Flora Park and to Northern Academy at 06:20 using Marshall Street into Munnik Avenue to Northern Academy College near Mall of the North.

Return Northern Academy near Mall of the North at 15:25 to Northern Academy Primary at Flora Park using Munnik Avenue, reach Northern Academy at 15:40 to Nirvana Primary School using Marshall Str at 15:50 to Taxilla Secondary at 15:55 into Ben Harris to Westernburg High at 16:05 into Matlala road at 16:10 to Kalkspruit and arrive at Kalkspruit at 16:40.

7.1.2.) Organised group

7.1.2.1. Nirvana (Pietersburg) (Origin), Nirvana (Pietersburg) (Destination) - galaneo01(12090D12090D00248738)ORGANISED PARTIES ROUTES

27 AGRA STREET NIRVANA, POLOKWANE MUNICIPALITY – RSA – 27 AGRA STREET VIRVANA, POLOKWANE MUNICIPALITY

Conveyance of organized group from 27 AGRA Street Nirvana Polokwane Municipality to places within the Republic of South Africa and return to the place where the party was picked up in the first instance. Subject to the condition that the conveyance of such a group of passengers shall only be conveyed provided the same party undertakes a forward and return journeys as a unit in the sole mutual purpose of attending one or more of the following:

- A. A wedding
- B. A funeral
- C. A religious gathering
- D. A sport meeting
- E. A school or educational trip
- F. Training G. Promotic
- G. Promotions

H. A picnic or any kind of organized trip and entertainment or recreation and etc. Tariff: as per agreement

3) BOX 416, GROOTHOEK, CAPRICORN, 0628 UNITED

ZEBEDIELA TAXI ASSOCIATION

Gazette Number: APRIL2017 (26 Apr 2017)

5) 1 x 15 (Seating)

- 1) AOLPLPRE14215 2) LESIBA JAN TLOUMATSANA 2 5103125435088
- 4) LLPLOLB17723 Transfer of OL
- 6)

7.1.) Proposed List of Routes

- 7.1.1.) Minibus taxi-type service
- 7.1.1.1. Moletlane Village (Lepelle-Nkumpi Rural) (Origin), Germiston (Germiston) (Destination) -Brclp0790(520AKX1205C410048600)ROUTE ONE

FROM MOLETLANE VILLAGE DISCO TAXI RANK, DISTRICT CAPRICORN TO GERMISTON TOWN TAXI RANK, GAUTENG PROVINCE VIA MOLETLANE, R516, ROEDTAN, CRECY, R516, TUINPLAAS, SETTLERS, N1 SOUTH, PIENAARSRIVIER, MAUBANE, HAMMANSKRAAL, WAALMANSDAL, ZAMBEZI ROAD, EAST LYN, ATTERBRY, NIGEL ROAD, R21, M18, OAKMOOR STATION, TEMBISA, KALFONTEIN, BIRCHELIGH ROAD, VAN RIEBEECK STATION, KEMPTON PARK TAXI RANK, PRETORIA ROAD, ISANDO ELANSDFONTEIN, PRIMROSE, VICTORIA, PARK ROAD, RAILWAY STREET, GERMISTON, UP TO THE GERMISTON TAXI RANK

ALTERNATIVE ROUTE: R101, PRETORIA ROAD, ZAMBEZI ROAD, M1 SOUTH, EAST LYN, STORMVOEGEL ROAD, CRN SWAR ROAD, ZOUTPANSBERG ROAD, THEN JOIN R21.

RETURN JOURNEY: VIA THE FORWARD ROUTE IN REVERSE, BUT PROCEED TO MATHIBELA, LEBOWAKGOMO AND POSUNGWANE FOR OFFLOADING ONLY,

SUBJECT TO THE RESTRICTION THAT NO PASSENGERS BE LOADED AND OFFLOADED BETWEEN N1 SOUTH AND GERMISTON AND NO LOADING BETWEEN MOLETLANE AND PODUNGWANE ON THE RETURN JOURNEY.

7.1.1.2. Moletlane Village (Lepelle-Nkumpi Rural) (Origin), Mehlareng (Lepelle-Nkumpi Rural) (Destination) brclp0791(520AKX52095S00048601)ROUTE TWO

FROM MOLETLANE DISCO TAXI RANK DISTRICT CAPRICORN TO MEHLARENG VILLAGE TAXI RANK DISTRICT CAPRICORN VIA NTAMATIES, VOLOP, MAGATLE, BOLAHLAKGOMO, GEDROOGTE AND MOLAPO

SUBJECT TO THE CONDITION THAT PASSENGERS MAY BE LOADED AND OFFLOADED ALONG THE ROUTE.

7.1.1.3. Disco (Lepelle-Nkumpi Rural) (Origin), Lebowakgomo (Lepelle-Nkumpi Rural) (Destination) -BRCLP99888(520AOW52097V00051767)ROUTE THREE

FROM DISCO TAXI RANK DISTRICT CAPRICORN TO LEBOWAKGOMO ZONE UNIT F & B & A TAXI RANKS, DISTRICT CAPRICON VIA: HWELERENG, HABAKUK, MMAKOTSI, RAKGWATHA, MATOME, MAKHUSHOANENG, MORULENG, MOTANTANYANE, LEDWABA, THEN PROCEED TO LEBOWAKGOMO UNIT A & B, LEBOWAKGOMO UNIT A, VIA LEBOWAKGOMO HOSPITAL.

SUBJECT TO THE CONDITION THAT PASSENGERS MAY LOADED AND OFFLOADED ALONG THE ROUTE

RETURN JOURNEY: VIA THE FORWARD ROUTE IN REVERSE WITH THE SAME CONDITION.

(SUBJECT TO THE OFFICIAL CONFIRMATION OF THE MERGER BETWEEN ZEBTA, MANDEBELE, MAJANENG TAXI ASSOCIATION

7.1.1.4. Disco (Lepelle-Nkumpi Rural) (Origin), Marble Hall (Marblehall) (Destination) -BRCLP99889(520AOW8201N610051768)ROUTE FOUR

FROM DISCO TAXI RANK VIA MATHIBELA TO POLOKWANE RETURN FROM POLOKWANE EXTENDED TO MARBLE HALL.

7.1.1.5. Disco (Lepelle-Nkumpi Rural) (Origin), Hammanskraal (Hammanskraal) (Destination) -BRCLP99990(520AOW1204R310051769)ROUTE FIVE

FROM DISCO TAXI RANK TO HAMMANSKRAAL TAXI AND PROCEED TO PRINSLOO AND BOSMAN TAXI RANK

7.1.1.6. Disco (Lepelle-Nkumpi Rural) (Origin), Local (Lepelle-Nkumpi Rural) (Destination) -BRCLP99991(520AOW520AOX00051770)ROUTE SIX

FROM DISCO TAXI RANK TO THE FOLLOWING VILLAGES: MOGOTO,GA RAFIRI, RAKGOATHA, MAKWENG,GA MADISHA 1& 2, MAPATJAKENG, MALOPANE, MAKHUSHWANENG, MATOME, GA LEDWABA,

MONTATANYANE, MAKOTSI, SKIMING AND MAKOPONG.

LOADING AND OFF LOADING ALONG THE ENTIRE ROUTE.

1) AOLPLPRE14223 2) BENJAMIN MASEKO 7806265773088 3	3) MARAPONG FLATS BLOCK L 203, LEPHALALE, WATERBERG, 0555
4) LLPLOLB71586 Replacement of Vehicle	5) 1 x 22 (Seating)
6)	Gazette Number: APRIL2017 (26 Apr 2017)
7.1.) Proposed List of Routes7.1.1.) Scholar Transport	
) - KJL980(5201KK5201KK00209068)THE CONVEYANCE OF HALALE DISTRICT WATERBERG IN LIMPOPO PROVINCE SCHOOL IN ONVERWACHT AND RETURN VIA THE SAME
FURTHER CONDITIONS ARE: TRIP NOT TO START OR END ON A TAXI RANK.	
1) AOLPLPRE14226 2) TABUDI APRIL KGOLE 691202553808	333) P O BOX 5409, LYDENBURG, LYDENBURG, 1120 TUBATSE TAXI ASSOCIATION
4) LLPLOLB30068 Additional Authority6)	5) 1 x 13 (Seating) Gazette Number: APRIL2017 (26 Apr 2017)
7.1.) Proposed List of Routes7.1.1.) Minibus taxi-type service	
7.1.1.1. Lydenburg (Lydenburg) (Origin), Jane Furse (Makhudut MPBRC001067(8200XJ52095E10051261)From Lydenb	
7.2.) Current List of Routes7.2.1.) Minibus taxi-type service	
7.2.1.1. Lydenburg (Lydenburg) (Origin), Jane Furse (Makhudut MPBRC001067(8200XJ52095E10051261)From Lydenb	
 AOLPLPRE14234 2) ELIAS STEVEN MTHOMBENI 8 6712256226089 LMPPB113352 Amendment of Route 6) 	 3) P.O Box 500, SEHLAKOANE, SEKHUKHUNE, 1047 Groblersdal taxi Association 5) 1 x 15 (Seating) Gazette Number: APRIL2017 (26 Apr 2017)
7.1.) Proposed List of Routes7.1.1.) Minibus taxi-type service	
7.1.1.1. Groblersdal (Origin) - mpbrc00129(81006V10039936)Fi	rom Groblersdal to Stoffberg.
7.1.1.2. Groblersdal (Origin), Groblersdal (Destination) - mpbrc0	0127(81006V81006V00039937)From Groblersdal to Maleoskop.
7.1.1.3. Groblersdal (Groblersdal) (Origin), Groblersdal (Grobler MPBRC000241(8201NM8201NM00042101)From Grob	
7.1.1.4. Groblersdal (Groblersdal) (Origin), Matshiding (Dr J S M MPBRC000242(8201NM8200UO10042102)From Grob	
7.1.1.5. Groblersdal (Groblersdal) (Origin), Pietersburg Central (MPBRC000243(8201NM52090G10042103)From Grobl	
7.1.1.6. Groblersdal (Groblersdal) (Origin), Groblersdal (Grobler MPBRC000244(8201NM8201NM00042104)From Grob	
	201

- 7.1.1.7. Groblersdal (Groblersdal) (Origin), Groblersdal (Groblersdal) (Destination) -MPBRC000447(8201NM8201NM00042407)From Groblresdal to Monsterlus
- 7.1.1.8. Groblersdal (Groblersdal) (Origin), PARK CITY MAIN TAXI RANK (Johannesburg) (Destination) -BRCL010112(5201NM1000Z710179487)ROUTE 1

FORWARD JOURNEY

FROM GROBLERSDAL TAXI RANK TO BENONI, OAKMORE, PRETORIA(BOSMAN STATION), AND PROCEED TO JOHANNESBURG PARK CITY TAXI RANK.

ALTERNATIVE ROUTE

FROM GROBLERSDAL TAXI RANK, TO PRETORIA(BOSMAN STATION), AND PROCEED TO JOHANNESBURG PARK CITY TAXI RANK.

RETURN JOURNEY VIA THE SAME ROUTE IN REVERSE.

7.1.1.9. Groblersdal (Origin), Witbank (Destination) - BRCLP0010019(51006V8100MX10179488)ROUTE 2

FORWARD JOURNEY

FROM GROBLERSDAL TAXI RANK TO WITBANK TAXI RANK.

RETURN JOURNEY VIA THE SAME ROUTE IN REVERSE

7.1.1.1 Groblersdal (Origin), Kwaggafontein (Thembisile Rural) (Destination) - BRCLP909823(51006V8200UG10179489)ROUTE 10

FORWARD JOURNEY

FROM GROBLERSDAL TAXI RANK TO MATSHIDING, DENNILTON AND PROCEED TO KWAGGAFONTEIN TAXI RANK.

RETURN JOURNEY VIA THE SAME RPOUTE IN REVERSE

7.1.1.1 Groblersdal (Origin), Burgersfort (Greater Tubatse Rural) (Destination) -BRCLP10168804(51006V52093C10179491)ROUTE 11

FORWARD JOURNEY.

FROM GROBLERSDAL TAXI RANK TO STOFBERG, STEELPOORT, AND PROCEED TO BURGERSFORD TAXI RANK.

RETURN JOURNEY VIA THE SAME ROUTE IN REVERSE.

7.1.1.1 Groblersdal (Origin), Jane Furse (Makhuduthamaga Rural) (Destination) -BRCLP0050031(51006V52095E10179492)ROUTE 5

FORWARD JOURNEY

FROM GROBLERSDAL TAXI RANK TO MOTETEMA, TAFELKOP, MONSTERLUS, JANE FURSE, VLEISBOOM, PHOKWANE, AND PROCEED TO JANE FURSE TAXI RANK.

RETURN JOURNEY VIA THE SAME ROUTE IN REVERSE

7.1.1.1 Groblersdal (Origin), Siyabuswa (Dr J S Moroka Rural) (Destination) - BRCLP099009(51006V8201MS10179493)ROUTE 9

FORWARD JOURNEY

FROM GROBLERSDAL TAXI RANK TO MARBLE HALL AND PROCEED TO SEYABUSWA TAXI RANK.

RETURN JOURNEY VIA THE SAME ROUTE IN REVERSE.

7.1.1.1 Groblersdal (Origin), Middelburg (Middelburg - MP) (Destination) - BRCLP0020022(51006V82026810179494)ROUTE 3 FORWARD JOURNEY

FROM GROBLERSDAL TAXI RANK TO MIDDELBURG TAXI RANK.

RETURN JOURNEY VIA THE SAME ROUTE IN REVERSE.

7.1.1.1 Groblersdal (Origin), Tsimanyane (Greater Marble Hall Rural) (Destination) -BRCLP00778(51006V52097O10179500)ROUTE 7

FORWARD JOURNEY

FROM GROBLERSDAL TAXI RANK TO LEGOLANENG, TSIMANYANA, VAALBANK, MABITSI, MMOTWANENG AND PROCEED TO TSIMANYANE TAXI RANK.

ALTERNATIVE ROUTE.

FROM GROBLERSDAL TAXI RANK TO RAMOGWERANE, SERITHING, MOHLALAOTWANA AND PROCEED TO TSIMANYANE TAXI RANK.

RETURN JOURNEY VIA THE SAME ROUTE IN REVERSE.

7.1.1.1 Groblersdal (Origin), ZAAIPLAAS (Destination) - BRCLP0022440(51006V5100PH00179501)ROUTE 6

FORWARD JOURNEY

FRON GROBLERSDAL TAXI RANK TO MOTETEMA, MONSTERLUS, MAKHOPHENG, AND PROCEED TO ZAAIPLAAS TAXI RANK.

RETURN JOURNEY VIA THE SAME ROUTE IN REVERSE.

7.1.1.1 Groblersdal (Origin), Leeufontein (Greater Marble Hall Rural) (Destination) -BRCLP118184(51006V5201NT10179505)ROUTE 8

FORWARD JOURNEY

FROM GROBLERSDAL TAXI RANK TO MOGANYAKA, AND PROCEED TO LEEUFONTEIN TAXI RANK

RETURN JOURNEY VIA THE SAME ROUTE IN REVERSE

7.1.1.1 Groblersdal (Origin), Pick 'n Pay Taxi Rank (Destination) - BRCLP00400311(51006V5100PI10179512)ROUTE 4

FORWARD JOURNEY

FROM GROBLERSDAL TAXI RANK TO LEEUWFONTEIN, APEL, LEBOWAKGOMO AND PROCEED TO POLOKWANE PICK'N PAY TAXI RANK.

RETURN JOURNEY VIA THE SAME ROUTE IN REVERSE.

SUBJECT TO THE CONDITION THAT NO PASSENGERS MAY BE LOADED AND OFF-LOADED ALONG THE ENTIRE ROUTE.

7.1.1.1 Groblersdal (Origin), Stofberg (Destination) - BRCLP1927261(51006V5100PJ00179513)ROUTE 12

FORWARD JOURNEY

FROM GROBLERSDAL TAXI RANK TO MALEOSKOP, AND PROCEED TO STOFBERG TAXI RANK.

RETURN JOURNEY VIA THE SAME ROUTE IN REVERSE.

- 7.2.) Current List of Routes
- 7.2.1.) Minibus taxi-type service
- 7.2.1.1. Groblersdal (Origin) mpbrc00129(81006V10039936)From Groblersdal to Stoffberg.
- 7.2.1.2. Groblersdal (Origin), Groblersdal (Destination) mpbrc00127(81006V81006V00039937)From Groblersdal to Maleoskop.
- 7.2.1.3. Groblersdal (Groblersdal) (Origin), Groblersdal (Groblersdal) (Destination) -MPBRC000241(8201NM8201NM00042101)From Groblersdal to Loskop Dam.
- 7.2.1.4. Groblersdal (Groblersdal) (Origin), Matshiding (Dr J S Moroka Rural) (Destination) -MPBRC000242(8201NM8200UO10042102)From Groblersdal to Matshiding

- 7.2.1.5. Groblersdal (Groblersdal) (Origin), Pietersburg Central (Pietersburg) (Destination) -MPBRC000243(8201NM52090G10042103)From Groblersdal to Polokwane
- 7.2.1.6. Groblersdal (Groblersdal) (Origin), Groblersdal (Groblersdal) (Destination) -MPBRC000244(8201NM8201NM00042104)From Groblersdal to Stoffberg.
- 7.2.1.7. Groblersdal (Groblersdal) (Origin), Groblersdal (Groblersdal) (Destination) -MPBRC000447(8201NM8201NM00042407)From Groblresdal to Monsterlus

1) AOLPLPRE14236 2) T.G SIKHWIVHILU 7203270966081	3) BOX 1341, SIBASA, VHEMBE, 0970
4) LLPLPRE75909 Amendment of Route6)	5) 1 x 22 (Seating) Gazette Number: APRIL2017 (26 Apr 2017)

7.1.) Proposed List of Routes

7.1.1.) Bus-type-service

- 7.1.1.1. Ngovhela (Thohayandou) (Origin), Ngovhela (Thohayandou) (Destination) Sikhwivhilu02(52085C52085C00209650) CONVEYANCE OF SCHOOL CHILDREN FROM NGOVHELA BACKSIDE SIBASA VIA MAKWARELA PRIMARY SCHOOL,MBILWI SECONDARY SCHOOL,MPHAPHULI HIGH SCHOOL AND BACK VIA THE SAME ROUTE.THE VEHICLE STATIONED AT NGOVHELA.
- 7.1.1.2. Ngovhela (Thohayandou) (Origin), Thohoyandou (Thohayandou) (Destination) SIKHWIVHILU TG SCHOLAR(12085C1209HL00249369)CONVEYANCE OF SCHOOL CHILDREN FROM NGOVHELA BACKSIDE AT 06H00 AND PROCEED TO NGWENANI AT 06H20, VIA MADAMALALA 06H25, SIBASA 06H35, MAKWARELA PRIMARY SCHOOL 06H40, MBILWI SECONDARY SCHOOL 06H45, MPHAPHULI HIGH SCHOOL 06H50 THEN PROCEED TO TSHIKEVHA CHRISTIAN SCHOOL 06H55, HILLMARRY 07H05, TSHEDZA COMPREHENSIVE SCHOOL 07H15. RETURN TRIP ONE FROM TSHEDZA COMPREHENSIVE SCHOOL AT 13H00, HILLMARY PRIMARY SCHOOL AT 13H15, MAKWARELA 13H40, NGOVHELA. TRIP TWO -FROM NGOVHELA 14H15, TSHIKEVHA 14H45, MPHAPHULI 15H10 MBILWI 15H15, NGOVHELA 15H30, TRIP THREE -FROM NGOVHELA TO TSHIKEVHA 15H40, MADAMALALA 16H40, NGWENANI 16H55, BACK TO NGOVHELA.

ROUTE TWO

ORGANISED - CONVEYANCE OF ORGANISED GROUP FROM ANY POINT WITHIN THULAMELA MUNICIPALITY IN VHEMBE DISTRICT TO PLACES WITHIN THE REPUBLIC OF SOUTH AFRICA AND RETURN TO WHERE THE PARTY WAS PICKED, SUBJECT TO THE CONDITION THAT THE CONVEYANCE OF SUCH GROUP OF PASSENGERS SHALL ONLY BE CONVEYED IF THEY TAKE FOWARD AND RETURN JOURNEY WITH SOLE MUTUAL PURPOSE OF ATTENDING ONE OR MORE OF THE FOLLOWING:SPORTS, WEDDING, CHURCH, FUNERALS, SCHOOL TRIPS AND ANY KIND OF ORGANISED ENTERTAINMENT RECREATION.

7.2.) Current List of Routes

7.2.1.) Bus-type-service

7.2.1.1. Ngovhela (Thohayandou) (Origin), Ngovhela (Thohayandou) (Destination) - Sikhwivhilu02(52085C52085C00209650) CONVEYANCE OF SCHOOL CHILDREN FROM NGOVHELA BACKSIDE SIBASA VIA MAKWARELA PRIMARY SCHOOL,MBILWI SECONDARY SCHOOL,MPHAPHULI HIGH SCHOOL AND BACK VIA THE SAME ROUTE.THE VEHICLE STATIONED AT NGOVHELA.

1) AOLPLPRE14239 2) KOP 3 GENI	ANANG DITLOU KOPANG 3) P O BOX16 ERAL CC 4091016N70002	62, KGOBOKWANE, SEKHUKHUNE, 0484
 not available New OL New OL 	, (ting) + 15 (Standing) er: APRIL2017 (26 Apr 2017)

7.1.) Proposed List of Routes

7.1.1.) Bus-type-service

7.1.1.1. Groblersdal (Groblersdal) (Origin), Groblersdal (Groblersdal) (Destination) - DITLOU

1(1201NM1201NM00249550)CONVEYANCE OF LEARNERS FROM MATAMONG TO SISABONGA SCHOOL

MORNING TRIP MATAMONG 06H00 GOLONG 06H30 MATOKOMANE 06H45 MOSITSING 07H00 ZONE 11 07H15 SISABONGA 07H30 AFTERNOON TRIP SISABONGA 14H00 ZONE 11 14H15 MOSITSING 14H30 MATOKOMANE 14H45 GOLONG 15H00 MATAMONG 15H30	
1) AOLPLPRE14239 2) KOPANANG DITLOU KOPANG 5 GENERAL CC 4091016N70002	3) P O BOX1662, KGOBOKWANE, SEKHUKHUNE, 0484
4) not available New OL6)	5) 1 x 65 (Seating) Gazette Number: APRIL2017 (26 Apr 2017)
7.1.) Proposed List of Routes7.1.1.) Bus-type-service	
7.1.1.1. Groblersdal (Groblersdal) (Origin), Groblersdal (Groble	rsdal) (Destination) - DITLOU RNERS FROM MATAMONG TO SISABONGA SCHOOL
1) AOLPLPRE14239 2) BAKONE PHUTI BAKONE HEALTH 8 CARE F140283490012	3) P O BOX 984, MARBLE HALL, SEKHUKHUNE, 0450
4) not available New OL6)	5) 1 x 65 (Seating) Gazette Number: APRIL2017 (26 Apr 2017)
7.1.) Proposed List of Routes7.1.1.) Bus-type-service	
7.1.1.1. Groblersdal (Groblersdal) (Origin), Groblersdal (Groble	ersdal) (Destination) - PHUTI RNERS FROM MADIKOTI FARM TO MOOSREVIER COMBINED
MADIKOTI 06H300 MOOSREVIER SCHOOL	07H00
AFTERNOON TRIP MOOSREVIER SCHOOL 14H30 MADIKOTI FARM	14H45
FROM STAND NUMBER 457 DOORMLAGTE IN EPH	eater Groblersdal Rural) (Destination) - TJIANE ORGANISE GROUP AND THEIR PERSONAL BELONGINGS RAIM MOGALE MUNICIPALITY IN SEKHUKHUNE DISTRICT PUBLIC OF SOUTH AFRICA FOR THE FOLLOWING ACTIVITIE:
	205

SOCCER FUNERAL AND ANY OTHER ACTIVITY

´ 8	PLPRE14242 .OLB7663	2) RAMATLADI MORGAN MOTLOUTSI 4311285206089 Replacement of Vehicle	Association 5) 1 x 22 (Seating)	NYENYE, MOPANI, 0857 Pusela Taxi
6)			Gazette Number:	APRIL2017 (26 Apr 2017)
7.1.) Pr	oposed List o	of Routes		
7.1.1.)	Minibus taxi-	type service		
7.1.1.1.	Tzaneen (O ROUTE ON	rigin), Johannesburg South (Destination) - b E	rclp41(5100L7110082	210041564)
	FORWARD	JOURNEY		
	FROM TZANEEN TAXI RANK, MOPANI DISTRICT TO INTERSITE TAXI RANK IN JOHANNESBURG MUNICIPALITY IN GAUTENG PROVINCE VIA: MAKGOEBASKLOOF, HAENESBURG, BOYNE, MOKOPANI, NABOOMSPRUIT, HAMMANSKRAAL VIA PRETORIA AND CENTURIAN, ALEXANDER, HARROW ROAD, LOUIS BOTHA AVENUE, CLERANDAN STREET, KLEIN STREET, WOLMARANS STREET, SIMMONS STREET, DEVILLERS STREET AND INTO INTERSITE TAXI RANK.			NE, MOKOPANI, NABOOMSPRUIT, OW ROAD, LOUIS BOTHA AVENUE,
	RETURN JO	OURNEY VIA THE SAME ROUTE IN REVE	RSE.	
		O THE CONDITIONS THAT PASSENGERS N, ALEXANDER AND INTERSITE TAXI RA		AND OFFLOADED IN THE TZANEEN,
,	PLPRE14243	3 2) Mabeba Richard Maribulula		Janna, Capricorn, 0704 Bahlaloga Taxi
8 4) LLPL 6)	OLB28275	6601215463083 Transfer of OL	Association 5) 1 x 15 (Seating) Gazette Number:	APRIL2017 (26 Apr 2017)
,	oposed List o Minibus taxi-			
7.1.1.1.		ganang Rural) (Origin), moletjie-moshate (Ag 520AL8520AL900048287)ROUTE 2	ganang Rural) (Destina	ation) -
		KOBO, DISTRICT CAPRICORN TO MOLET SELA TO MOLETJIE-MOSHATE TAXI RANI		RANK, MOLETJIE VIA: MASHOBOHLENG, ORN.
	RETURN JO	OURNEY: VIA THE SAME ROUTE IN REVE	RSE.	
7.1.1.2.	U (Polokwane Rural) (Origin), Dendron (Molemo 520ALA52086O10048288)ROUTE 3	le Rural) (Destination) -
	GA-MATAN	GODU TAXI RANK, DISTRICT CAPRICOR IANYANE GATE, MAKIBELO GATE, MATE NTO DENDRON.		
	RETURN R	OUTE: VIA THE SAME ROUTE IN REVERS	SE	
		O THE CONDITION THAT PASSENGERS RN JOURNEYS	MAY BE LOADED AN	ID OFF-LOADED ON THE FORWARD
7.1.1.3.		e Polokwane (Pietersburg) (Origin), Dendroi 520AJY52086O10048289)ROUTE 4	n (Molemole Rural) (D	estination) -
	FORWARD	JOURNEY		

FROM POLOKWANE INDIAN PLAZA TAXI RANK, DISTRICT CAPRICORN TO

DENDRON, DISTRICT CAPRICORN VIA: PIETERSBURG-DENDRON ROAD TO DENDRON, DISTRICT CAPRICORN.

RETURN JOURNEY: VIA THE SAME ROUTE IN REVERSE

SUBJECT TO THE CONDITION THAT PASSENGES MAY ONLY BE OFF-LOADED ALONG THE ROUTE ON THE FORWARD AND RETURN JOURNEY.

7.1.1.4. Ga-Hlahla (Polokwane Rural) (Origin), Indian centre Polokwane (Pietersburg) (Destination) brclp70009(520844520AJY00048286)BAHLALOGA TAXI ASSOCIATION

ROUTE 1

FROM GA-HLAHLA TAXI RANK, DISTRICT CAPRICORN TO POLOKWANE IDIAN CENTRE TAXI RANK: VIA GA-MAKIBELO, GA-SETATI, GA-SEMENYA, GA-RAMONGOANA, MAKGODU, TO POLOKWANE INDIAN PLAZA TAXI RANK, DISTRICT CAPRICORN.

RETURN JOURNEY: VIA THE SAME ROUTE IN REVERSE

1) AOLPLPRE14244 2) Mmanare Lydia Mmakobela 8 3508080267080	 P.O Box 1270, Senwabarwana, Bochum, 0823 Bochum Taxi Association 		
4) LLPLOLB11413 Transfer of OL	5) 1 x 15 (Seating)		
6)	Gazette Number: APRIL2017 (26 Apr 2017)		
7.1.) Proposed List of Routes7.1.1.) Minibus taxi-type service			
, ,			
7.1.1.1. Bochum (Blouberg Rural) (Origin), Dendron (Molemole brclp0721(52085Z52086O10048379)ROUTE TWO	Rural) (Destination) -		
FORWARD JOURNEY			
FROM BOCHUM TAXI RANK, DISTRICT CAPRICORN MOHODI TO DENDRON TAXI RANK, DISTRICT CAPI	I TO DENDRON TAXI RANK VIA: WESTPHALIA, GA-MAPONTO, RICORN		
RETURN JOURNEY: VIA THE SAME ROUTE IN REVI	ERSE		
7.1.1.2. Bochum (Blouberg Rural) (Origin), polokwane pick `n p brclp0724(52085Z520AJX10048386)ROUTE FIVE	ay taxi rank (Pietersburg) (Destination) -		
FORWARD JOURNEY			
GA-MATIPANE, DENDRON TAXI RANK, JOIN R521 F GA SEMENYA GATE, MMAKGODU, LADANNA, WITK	FROM BOCHUM TAXI RANK, DISTRICT CAPRICORN TO POLOKWANE PICK N PAY TAXI RANK VIA: GA-MATIPANE, DENDRON TAXI RANK, JOIN R521 ROAD, KALKBANK, KALKFONTEIN WINKEL, GAHLAHLA GATE, GA SEMENYA GATE, MMAKGODU, LADANNA, WITKLIP STREET, LANDROS MARE STREET, EXCESIOR, STREET, KERK STREET AND ENTER POLOKWANE PICK N PAY TAXI RANK, DISTRICT CAPRICORN		
RETURN JOURNEY: VIA THE SAME ROUTE IN REV	ERSE		
SUBJECT TO THE RESTRICTION THAT PASSENGE POLOKWANE ON THE FORWARD JOURNEY	RS NOT TO BE LOADED BETWEEN MATEKERENG AND		
1) AOLPLPRE14245 2) JOSEPH QUIT PUGGENS 7 6001015924089	 BOX 647, LULEKANI, MOPANI, 0852 Lulekani Taxi Association 		
4) LLPLOLB13541 Additional Authority	5) 1 x 15 (Seating)		
6)	Gazette Number: APRIL2017 (26 Apr 2017)		
7.1.) Proposed List of Routes			
7.1.1.) Minibus taxi-type service			
7.1.1.1. Majeje Village (Ba-Phalaborwa Rural) (Origin), Phalaborwa (Ba-Phalaborwa Rural) (Destination) - BRCLP32(5209WR5209WQ00040342)ROUTE ONE			

FORWARD JOURNEY

FROM MAJEJE VILLAGE TAXI RANK MOPANI DISTRICT TO PHALABORWA TAXI RANK MOPANI DISTRICT VIA LULEKANI AND INTO PHALABORWA TAXI RANK.

RETURN JOURNEY VIA THE SAME ROUTE IN REVERSE.

SUBJECT TO THE CONDITIONS THAT PASSENGERS MAY BE LOADED AND OFFLOADED ALONG THE ENTIRE ROUTE.

7.1.1.2. Lulekani (Ba-Phalaborwa Rural) (Origin), Namakgale (Ba-Phalaborwa Rural) (Destination) -BRCLP33(5209WR5209WS00040343)ROUTE TWO

FORWARD JOURNEY

FROM LULEKANI TAXI RANK MOPANI DISTRICT TO NAMAKGALE TAXI RANK MOPANI DISTRICT VIA: MATIKO-XAKAYA, HUMULANI, MAJEJE, KUDU REST CAMP, NAMAKGALE TAXI RANK.

RETURN JOURNEY VIA THE SAME ROUTE IN REVERSE.

SUBJECT TO THE CONDITIONS THAT PASSENGERS MAY BE LOADED AND OFFLOADED ALONG THE ENTIRE ROUTE.

7.1.1.3. Lulekani (Ba-Phalaborwa Rural) (Origin), Acornhoek (Bushbuckridge Rural) (Destination) -BRCLP34(5209WT5209C110040344)ROUTE THREE

FORWARD JOURNEY

FROM LULEKANI TAXI RANK MOPANI DISTRICT TO ACORNHOEK TAXI RANK BOHLABELA DISTRICT VIA: MAJEJE, MATIKO-XIKAYA, HUMBULANI, JOPIN R40, MIKA, HOEDSPRUIT, KLASERIE, ACORNHOEK TAXI RANK

RETURN JOURNEY VIA THE SAME ROUTE IN REVERSE.

SUBJECT TO THE CONDITIONS THAT PASSENGERS MAY BE LOADED AND OFFLOADED ALONG THE ENTIRE ROUTE.

7.1.1.4. Majeje Kudu Rest Camp (Ba-Phalaborwa Rural) (Origin), Giyani (Greater Giyani Rural) (Destination) -BRCLP35(5209WU5208KJ10040345)ROUTE FOUR

FORWARD JOURNEY

FROM MAJEJE KUDU REST CAMPTAXI RANK MOPANI DISTRICT TO GIYANI TAXI RANK MOPANI DISTRICT VIA: J.C.I. GRAVELLOTTE, LETSITELE, DZUMERI, MAGEVA, SEKHUNYANI, GIYANI TAXI RANK.

RETURN JOURNEY VIA THE SAME ROUTE IN REVERSE.

SUBJECT TO THE CONDITIONS THAT PASSENGERS MAY BE LOADED AND OFFLOADED ALONG THE ENTIRE ROUTE.

ALTERNATIVE ROUTE.

ROUTE FIVE

FORWARD JOURNEY

FROM MAJEJE KUDU REST CAMP TAXI RANK MOPANI DISTRICT TO GIYANI TAXI RANK MOPANI DISTRICT VIA: SELOANE, LETABA RANCH, MAKHUVA, MUXIYANI, MBHEDHLE, XIKHUMBA, SHAWELA, NKOMO, KREMETART, GIYANI TAXI RANK.

RETURN JOURNEY VIA THE SAME ROUTE IN REVERSE.

SUBJECT TO THE CONDITIONS THAT PASSENGERS MAY BE LOADED AND OFFLOADED ALONG THE ENTIRE ROUTE.

7.1.1.5. Majeje Kudu Rest Camp (Ba-Phalaborwa Rural) (Origin), Majeje No. 2 (Ba-Phalaborwa Rural) (Destination) -BRCLP37(5209WU5209WV00040349)ROUTE SIX

FORWARD JOURNEY

FROM MAJEJE KUDU REST CAMP TAXI RANK MOPANI DISTRICT TO MAJEJE NO. 2 TAXI RANK MOPANI DISTRICT VIA: R71 ROAD, SELOANE, MAJEJE NO. 2 TAXI RANK.

RETURN JOURNEY VIA THE SAME ROUTE IN REVERSE.

SUBJECT TO THE CONDITIONS THAT PASSENGERS MAY BE LOADED AND OFFLOADED ALONG THE ENTIRE ROUTE.

7.1.1.6. Majeje Kudu Rest Camp (Ba-Phalaborwa Rural) (Origin), Nwamitwa (Greater Tzaneen Rural) (Destination) -BRCLP037(5209WU5209WI10040350)ROUTE SEVEN

FORWARD JOURNEY

FROM MAJEJE KUDU REST CAMP TAXI RANK MOPANI DISTRICT TO MAMITWA TAXI RANK MOPANI DISTRICT VIA: R71 ROAD, NAMAKGALE TAXI RANK, GRAVELLOTE, TARENTAAL CROSS, DESIDE, MAMITWA TAXI RANK.

RETURN JOURNEY VIA THE SAME ROUTE IN REVERSE.

SUBJECT TO THE CONDITIONS THAT PASSENGERS MAY BE LOADED AND OFFLOADED ALONG THE ENTIRE ROUTE.

7.1.1.7. Majeje Kudu Rest Camp (Ba-Phalaborwa Rural) (Origin), Metz (Greater Tzaneen Rural) (Destination) -BRCLP38(5209WU5209WZ10040351)ROUTE EIGHT

FORWARD JOURNEY

FROM MAJEJE REST CAMP TAXI RANK MOPANI DISTRICT TO METZ TAXI RANK MOPANI DISTRICT VIA: JCI, GRAVELOTTE, LETSITELE, AFCOLACO ROAD, METZ TAXI RANK.

RETURN JOURNEY VIA THE SAME ROUTE IN REVERSE.

SUBJECT TO THE CONDITIONS THAT NO PASSENGERS MAY BE LOADED AT GRAVELOTTE, LETSITELE AND AFCOLACOAND OFFLOADED ALONG THE ENTIRE ROUTE.

7.1.1.8. Lulekani (Ba-Phalaborwa Rural) (Origin), Johannesburg Taxi Rank (Destination) -BRCLP39(5209WT1000Z310040352)ROUTE NINE

FORWARD JOURNEY

FROM LULEKANI / AKANANI TAXI RANK MOPANI DISTRICT TO PARK STATION /JOHANNESBURG TAXI RANK GAUTENG PROVINCE VIA: MICA ROAD, R71 ROAD, DE OAKES, R529 ROAD, LYDENBURG, DULSTROOM, BELFAST JOINING N4, JOIN N12, AND ENTER JOHANNESBURG TAXI RANK.

RETURN JOURNEY VIA THE SAME ROUTE IN REVERSE.

SUBJECT TO THE CONDITIONS THAT NO PASSENGERS MAY BE LOADED AT DE AOKS BUT MAY BE OFFLOADED ALONG THE ENTIRE ROUTE.

- 7.2.) Current List of Routes
- 7.2.1.) Minibus taxi-type service
- 7.2.1.1. Majeje Village (Ba-Phalaborwa Rural) (Origin), Phalaborwa (Ba-Phalaborwa Rural) (Destination) -BRCLP32(5209WR5209WQ00040342)ROUTE ONE

FORWARD JOURNEY

FROM MAJEJE VILLAGE TAXI RANK MOPANI DISTRICT TO PHALABORWA TAXI RANK MOPANI DISTRICT VIA LULEKANI AND INTO PHALABORWA TAXI RANK.

RETURN JOURNEY VIA THE SAME ROUTE IN REVERSE.

SUBJECT TO THE CONDITIONS THAT PASSENGERS MAY BE LOADED AND OFFLOADED ALONG THE ENTIRE ROUTE.

7.2.1.2. Majeje Kudu Rest Camp (Ba-Phalaborwa Rural) (Origin), Giyani (Greater Giyani Rural) (Destination) -BRCLP35(5209WU5208KJ10040345)ROUTE FOUR

FORWARD JOURNEY

FROM MAJEJE KUDU REST CAMPTAXI RANK MOPANI DISTRICT TO GIYANI TAXI RANK MOPANI DISTRICT VIA: J.C.I. GRAVELLOTTE, LETSITELE, DZUMERI, MAGEVA, SEKHUNYANI, GIYANI TAXI RANK.

RETURN JOURNEY VIA THE SAME ROUTE IN REVERSE.

SUBJECT TO THE CONDITIONS THAT PASSENGERS MAY BE LOADED AND OFFLOADED ALONG THE ENTIRE ROUTE.

ALTERNATIVE ROUTE.

ROUTE FIVE

FORWARD JOURNEY

FROM MAJEJE KUDU REST CAMP TAXI RANK MOPANI DISTRICT TO GIYANI TAXI RANK MOPANI DISTRICT VIA: SELOANE, LETABA RANCH, MAKHUVA, MUXIYANI, MBHEDHLE, XIKHUMBA, SHAWELA, NKOMO, KREMETART, GIYANI TAXI RANK.

RETURN JOURNEY VIA THE SAME ROUTE IN REVERSE.

SUBJECT TO THE CONDITIONS THAT PASSENGERS MAY BE LOADED AND OFFLOADED ALONG THE ENTIRE ROUTE.

3) P O BOX 231, THOLONGWE, CAPRICORN, 0743
Mankweng Taxi Association
5) 1 x 15 (Seating)
Gazette Number: APRIL2017 (26 Apr 2017)

7.1.) Proposed List of Routes

- 7.1.1.) Minibus taxi-type service
- 7.1.1.1. Dikgale/Mantheding (Polokwane Rural) (Origin), Indian centre Polokwane (Pietersburg) (Destination) brclp0717(5208GA520AJY00048373)ROUTE ONE

FROM DIKGALE VILLAGETAXI RANK DISTRICT CAPRICORN TO POLOKWANE PICK N PAY TAXI RANK, POLOKWANE CITY DISTRICT CAPRICORN VIA MAROBALA TAXI RANK, MAKGOBA, ZZ2 GA-MAPONTO, TITIBE, DIKGOPHENG, KGWARENG, MOKGOPO, MASELAPHALENG, MANTHEDING, MADIGA, SEBAYENG TAXI RANK, SEBAYENG TOWN, SEGOPYE VILLAGE, POTSE TAXI RANK, MEHLAKONG, VAN VUURNEN, MOSHATE, NTSIMA, PHEPELE, SEFATENG, PHIRIKOLOBE, MAPHOTO, KGOKONG, RAMOSHAI, KANE TJALE, HOUTBOSDORP ROAD KAMA, MATSIE, MOTHOLO, MAMOTINTANE, SYFERKUIL, MANKWENG UNIT C, MANKWENG MAGISTRATE OFFICES, UNIVERSITY OF LIMPOPO AND RETUN VIA TURFLOOP, SOLOMONDALE, MANTHEDING MAPONDO, MMAROBALA AND PROCEED TO POLOKWANE VIA SOLOMONDALETAXI RANK, TURFLOOP/SOLOMONDALE ROAD R526, MAKOTOPONG GA MAMABOLO TAXI RANK, GA BABY, STASENG, MOKWANSHENG, MOTHIMAKO, GA-MALATJI, MAKGWARENG, GA-MOTHIBA, NOBODY: ALTERNATIVE: MAKOTOPONG T/JUNCTION, KOTISHENG T/JUNCTION, BOLOVIA LODGE, BEN DAO GARAGE, POLOKWANE - MUNNIK AVENUE, JORISSEN STREET, POLOKWANE PICK N PAY TAXI RANK, CHURCH STREET EXCELSIOR STREET, LANDROS MAREE STREET, LADANNA, VELDPAD STREET, SABC, SAB, POLOKWANE INTERNATIONAL AIRPORT AND RETURN VIA PLEIN STREET, POLOKWANE HOSPITAL, VAN DER STEL STREET, POTGIETER STREET, JORISSEN STREET BACK TO POLOKWANE PICK N PAY TAXI RANK.

RETURN JOURNEY: VIA THE FORWARD JOURNEY IN REVERSE

CONDITIONS AND RESTRICTIONS: SUBJECT TO THE CONDITIONS THAT PASSENGERS MAY BE LOADEDAND OFFLOADED ALONG THE ROUTE FROM DIKGALE TO POLOKWANE PICK N PAY TAXI RANK BUT SUBJECT TO THE RESTRICTION THAT NO PASSENGERS BE LOADED BETWEEN POLOKWANE PICK AND PAY TAXI AND POLOKWANE INTERNATIONAL AIRPORT, POLOKWANE PROVINCIAL HOSPITAL AND POLOKWANE PICK AND PAY TAXI RANK

7.1.1.2. Boyne (Polokwane Rural) (Origin), polokwane pick `n pay taxi rank (Pietersburg) (Destination) -Brclp0718(520997520AJX00048374)ROUTE TWO

FROM BOYNE VILLAGE TAXI RANK, DISTRICT CAPRICORN TO POLOKWANE PICK AND PAY TAXI RANK, POLOKWANE DISTRICT CAPRICORN VIA R71, VIKING, THABAKGONE, BADIMONG, MALESA, MENTZ, MAMABOLO VILLAGE, MOSHATE DISTRICTCAPRICORN VIA KOMANENG TAXI RANK MASELAPHALENG VILLAGE, TSWARE TAXI RANK, SELELENG, MAILULA MOROPO, MALAHLELA, KGWARA, MAMPHAKA, SPITSKOP, THUNE, MONGWARENG, MONYOANENG, KOMANENG, R71, MAKANYE CROSS, MANKWENG UNIVERSITY OF LIMPOPO, MOTHAPO VILLAGE, MAGOWA TAXI RANK, HORO, TJATJANENG, MOSHATE, PHUTI, PHOMOLONG, MAKGWARENG, NOKO, RAMOGALE, THOKA, TINTIS, SCORE SUPERMARKET TAXI RANK, HOUTBOSDORP, MANKWENG HOSPITAL, MAGISTRATE OFFICES, R71 VIA MAKANYE, NOBODYVILLAGE, MATHIBASKRAAL, RAMATHLODI PARK, DALMADA, PEPPS, SAVANNA, THABO MBEKI STREET, CHURCH STREET, POLOKWANE PIK AND PAY TAXI RANK

RETURN: JOURNEY: VIA THE FORWARD ROUTE IN REVERSE

CONDITIONS AND RESTRICTIONS: SUBJECT TO THE CONDITION THAT PASSENGERS MAY BE LOADED AND OFFLOADED ALONG THE ENTIRE ROUTE

7.1.1.3. polokwane pick `n pay taxi rank (Pietersburg) (Origin), Tzaneen (Tzaneen) (Destination) brclp0719(520AJX5208Q010048376)ROUTE THREE

FROM POLOKWANE PICK N PAY TAXI RANK, POLOKWANE DISTRICT CAPRICORN TO TZANEEN PICK N PAY MALL, TZANNEN TOWN DISTRICT MOPANI VIA CHURCH STREET, GROBLER STREET, R71 AND/OR R528, HAENETZBURG, TZANEEN UP TO NUMBER3020 AGATHA STREET, PICK N PAY MALL

RETURN JOURNEY: VIA THE FORWARD TRIP IN REVERSE

SUBJECT TO THE RESTRICTION NO PASSENGERS BE LOADED AND OFFLOADED ALONG R71 AND/ORR528 EXCEPT AT HAENETZBURG, WHERE PASSENGERS MAY ONLY BE OFFLOADED.

1) AOLPLPRE14246 2) Rekgopese Maboloke Mokoena 4 6611270306085	3) Box 24, Marishane, Sekhukhune, 1064
4) not available New OL	5) 1 x 15 (Seating)
6)	Gazette Number: APRIL2017 (26 Apr 2017)

5)

7.1.) Proposed List of Routes

7.1.1.) Organised group

- 7.1.1.1. Apel (Fetakgomo Rural) (Origin), Apel (Fetakgomo Rural) (Destination) MOKOENA44(1208YE1208YE00249579)THE CONVEYANCE OF THE ORGANISED GROUP AND THEIR PERSONAL BELONGINGS FROM STAND NO: 59 KGOPANENG VILLAGE MAKHUDUTHAMAGA MUNICIPALITY IN LIMPOPO PROVINCE TO PLACES WITHIN THE BOUNDARY OF SOUTH AFRICA, SUBJECT TO THE CONDITIONS THAT NO PASSANGERS MAY BE PICKED ALONG THE ROAD SUCH GROUP MAY BE TRANSPORTED FOR THE FOLLOWING OCCASIONS:
 - 1. SOCIAL CLUBS.
 - 2. WEDDINGS.
 - 3. FUNERALS.
 - 4. CHURCH SERVICES.
 - 5. TRADITIONAL CEREMONIES OR SERVICES.
 - 6. EDUCATIONAL SERVICES.
 - 7. POLITICAL ORGANISATIONS.
 - 8. PRIVATE/GOVERNMENTAL ORGANISATIONS.
 - 9. ANY ORGANISED GROUP FOR ECONOMIC, SOCIAL, COMMUNITY, OR ELECTORAL PURPOSES RO SERVICES.

10. SPORTS ACTIVITIES OR ANY OTHER SIMILAR ACTIVITIES OF ORGANISED ENTERTAINMENT OR CREATION.

- 1) AOLPLPRE14246 2) Ramaesele Sophy Mashiane 6 5710040585084
- 0 57 100405850 4) LL DL OL D17870 Transfer of OL

4) LLPLOLB17870 Transfer of OL

6)

- 7.1.) Proposed List of Routes
- 7.1.1.) Minibus taxi-type service
- 7.1.1.1. RSA SUPERMARKET (Pietersburg) (Origin), Johannesburg Other (Johannesburg South) (Destination) -BRCLP1305(520AK012059J10047728)ROUTE 1.

FROM THE RSA SUPERMARKET TAXI RANK, POLOKWANE DISTRICT CAPRICORN, LIMPOPO PROVINCE TO JOHANNESBURG PARK CITY TAXI RANK, GAUTENG PROVINCE VIA N1 SOUTH, MOKOPANE TOWN, MOOKGOPONG, KRANSKOP TOLL GATE, MANTSOLE WEIGH BRIDGE STATION, HAMMANSKRAAL, PETRO PORT, M1 JOHANNEBURG, OFFRAMP INTO SMITH STREET, HARRISON STREET, DE VILLIERS STREET, WANDERES STREET AND INTO JOHANNESBURG PARK CITY TAXI RANK.

Association

5) 1 x 15 (Seating)

3) P.O Box 1567, Mogodumo, Capricorn, 0735 RSA Taxi

Gazette Number: APRIL2017 (26 Apr 2017)

RETURN JOURNEY: VIA THE FORWARD ROUTE IN REVERSE.

SUBJECT TO THE RESTRICTION THAT NO PASSENGERS BE LOADED AND OFFLOADED BETWEEN POLOKWANE AND JOHANNESBURG.

 AOLPLPRE14247 2) Ramaesele Sophy Mashiane 0 5710040585084 LLPLOLB16981 Transfer of OL 6) 	 3) P.O Box 1567, Mogodumo, Capricorn, 0735 RSA Taxi Association 5) 1 x 15 (Seating) Gazette Number: APRIL2017 (26 Apr 2017)
7.1.) Proposed List of Routes7.1.1.) Minibus taxi-type service	
7 1 1 1 RSA SUPERMARKET (Pietersburg) (Origin) Johan	neshurg Other (Johanneshurg South) (Destination) -

1.1.1. RSA SUPERMARKET (Pietersburg) (Origin), Johannesburg Other (Johannesburg South) (Destination) -BRCLP1305(520AK012059J10047728)ROUTE 1.

FROM THE RSA SUPERMARKET TAXI RANK, POLOKWANE DISTRICT CAPRICORN, LIMPOPO PROVINCE TO JOHANNESBURG PARK CITY TAXI RANK, GAUTENG PROVINCE VIA N1 SOUTH, MOKOPANE TOWN, MOOKGOPONG, KRANSKOP TOLL GATE, MANTSOLE WEIGH BRIDGE STATION, HAMMANSKRAAL, PETRO PORT, M1 JOHANNEBURG, OFFRAMP INTO SMITH STREET, HARRISON STREET, DE VILLIERS STREET, WANDERES STREET AND INTO JOHANNESBURG PARK CITY TAXI RANK.

RETURN JOURNEY: VIA THE FORWARD ROUTE IN REVERSE.

SUBJECT TO THE RESTRICTION THAT NO PASSENGERS BE LOADED AND OFFLOADED BETWEEN POLOKWANE AND JOHANNESBURG.

1) AOLPLPRE14249 2) MAKGETSEPE ELLY MODIBA	 23 KHARTOUM, NIRVANA, POLOKWANE, 0699
9 7301050839088	Mankweng Taxi Association
4) LLPLOLB12941 Transfer of OL6)	5) 1 x 14 (Seating) Gazette Number: APRIL2017 (26 Apr 2017)

7.1.) Proposed List of Routes

7.1.1.1. Dikgale/Mantheding (Polokwane Rural) (Origin), Indian centre Polokwane (Pietersburg) (Destination) brclp0717(5208GA520AJY00048373)ROUTE ONE

FROM DIKGALE VILLAGETAXI RANK DISTRICT CAPRICORN TO POLOKWANE PICK N PAY TAXI RANK, POLOKWANE CITY DISTRICT CAPRICORN VIA MAROBALA TAXI RANK, MAKGOBA, ZZ2 GA-MAPONTO, TITIBE, DIKGOPHENG, KGWARENG, MOKGOPO, MASELAPHALENG, MANTHEDING, MADIGA, SEBAYENG TAXI RANK, SEBAYENG TOWN, SEGOPYE VILLAGE, POTSE TAXI RANK, MEHLAKONG, VAN VUURNEN, MOSHATE, NTSIMA, PHEPELE, SEFATENG, PHIRIKOLOBE, MAPHOTO, KGOKONG, RAMOSHAI, KANE TJALE, HOUTBOSDORP ROAD KAMA, MATSIE, MOTHOLO, MAMOTINTANE, SYFERKUIL, MANKWENG UNIT C, MANKWENG MAGISTRATE OFFICES, UNIVERSITY OF LIMPOPO AND RETUN VIA TURFLOOP, SOLOMONDALE, MANTHEDING MAPONDO, MMAROBALA AND PROCEED TO POLOKWANE VIA SOLOMONDALETAXI RANK, TURFLOOP/SOLOMONDALE ROAD R526, MAKOTOPONG GA MAMABOLO TAXI RANK, GA BABY, STASENG, MOKWANSHENG, MOTHIMAKO, GA-MALATJI, MAKGWARENG, GA-MOTHIBA, NOBODY: ALTERNATIVE: MAKOTOPONG T/JUNCTION, KOTISHENG T/JUNCTION, BOLOVIA LODGE, BEN DAO GARAGE, POLOKWANE - MUNNIK AVENUE, JORISSEN STREET, POLOKWANE PICK N PAY TAXI RANK, CHURCH STREET EXCELSIOR STREET, LANDROS MAREE STREET, LADANNA, VELDPAD STREET, SABC, SAB, POLOKWANE INTERNATIONAL AIRPORT AND RETURN VIA PLEIN STREET, POLOKWANE HOSPITAL, VAN DER STEL STREET, POTGIETER STREET, JORISSEN STREET BACK TO POLOKWANE PICK N PAY TAXI RANK.

RETURN JOURNEY: VIA THE FORWARD JOURNEY IN REVERSE

CONDITIONS AND RESTRICTIONS: SUBJECT TO THE CONDITIONS THAT PASSENGERS MAY BE LOADEDAND OFFLOADED ALONG THE ROUTE FROM DIKGALE TO POLOKWANE PICK N PAY TAXI RANK BUT SUBJECT TO THE RESTRICTION THAT NO PASSENGERS BE LOADED BETWEEN POLOKWANE PICK AND PAY TAXI AND POLOKWANE INTERNATIONAL AIRPORT, POLOKWANE PROVINCIAL HOSPITAL AND POLOKWANE PICK AND PAY TAXI RANK

7.1.1.2. Boyne (Polokwane Rural) (Origin), polokwane pick `n pay taxi rank (Pietersburg) (Destination) -Brclp0718(520997520AJX00048374)ROUTE TWO

FROM BOYNE VILLAGE TAXI RANK, DISTRICT CAPRICORN TO POLOKWANE PICK AND PAY TAXI RANK, POLOKWANE DISTRICT CAPRICORN VIA R71, VIKING, THABAKGONE, BADIMONG, MALESA, MENTZ, MAMABOLO VILLAGE, MOSHATE DISTRICTCAPRICORN VIA KOMANENG TAXI RANK MASELAPHALENG VILLAGE, TSWARE TAXI RANK, SELELENG, MAILULA MOROPO, MALAHLELA, KGWARA, MAMPHAKA, SPITSKOP, THUNE, MONGWARENG, MONYOANENG, KOMANENG, R71, MAKANYE CROSS, MANKWENG UNIVERSITY OF LIMPOPO, MOTHAPO VILLAGE, MAGOWA TAXI RANK, HORO, TJATJANENG, MOSHATE, PHUTI,

^{7.1.1.)} Minibus taxi-type service

PHOMOLONG, MAKGWARENG, NOKO, RAMOGALE, THOKA, TINTIS, SCORE SUPERMARKET TAXI RANK, HOUTBOSDORP, MANKWENG HOSPITAL, MAGISTRATE OFFICES, R71 VIA MAKANYE, NOBODYVILLAGE, MATHIBASKRAAL, RAMATHLODI PARK, DALMADA, PEPPS, SAVANNA, THABO MBEKI STREET, CHURCH STREET, POLOKWANE PIK AND PAY TAXI RANK

RETURN: JOURNEY: VIA THE FORWARD ROUTE IN REVERSE

CONDITIONS AND RESTRICTIONS: SUBJECT TO THE CONDITION THAT PASSENGERS MAY BE LOADED AND OFFLOADED ALONG THE ENTIRE ROUTE

7.1.1.3. polokwane pick `n pay taxi rank (Pietersburg) (Origin), Tzaneen (Tzaneen) (Destination) brclp0719(520AJX5208Q010048376)ROUTE THREE

FROM POLOKWANE PICK N PAY TAXI RANK, POLOKWANE DISTRICT CAPRICORN TO TZANEEN PICK N PAY MALL, TZANNEN TOWN DISTRICT MOPANI VIA CHURCH STREET, GROBLER STREET, R71 AND/OR R528, HAENETZBURG, TZANEEN UP TO NUMBER3020 AGATHA STREET, PICK N PAY MALL

RETURN JOURNEY: VIA THE FORWARD TRIP IN REVERSE

SUBJECT TO THE RESTRICTION NO PASSENGERS BE LOADED AND OFFLOADED ALONG R71 AND/ORR528 EXCEPT AT HAENETZBURG, WHERE PASSENGERS MAY ONLY BE OFFLOADED.

1) AOLPLPRE14250 2) MAKGETSEPE ELLY MODIBA	3) 23 KHARTOUM, NIRVANA, POLOKWANE, 0699
1 7301050839088	Mankweng Taxi Association
4) LLPLOLB9712 Transfer of OL	5) 1 x 13 (Seating)
6)	Gazette Number: APRIL2017 (26 Apr 2017)

7.1.) Proposed List of Routes

7.1.1.) Minibus taxi-type service

7.1.1.1. Dikgale/Mantheding (Polokwane Rural) (Origin), Indian centre Polokwane (Pietersburg) (Destination) brclp0717(5208GA520AJY00048373)ROUTE ONE

FROM DIKGALE VILLAGETAXI RANK DISTRICT CAPRICORN TO POLOKWANE PICK N PAY TAXI RANK, POLOKWANE CITY DISTRICT CAPRICORN VIA MAROBALA TAXI RANK, MAKGOBA, ZZ2 GA-MAPONTO, TITIBE, DIKGOPHENG, KGWARENG, MOKGOPO, MASELAPHALENG, MANTHEDING, MADIGA, SEBAYENG TAXI RANK, SEBAYENG TOWN, SEGOPYE VILLAGE, POTSE TAXI RANK, MEHLAKONG, VAN VUURNEN, MOSHATE, NTSIMA, PHEPELE, SEFATENG, PHIRIKOLOBE, MAPHOTO, KGOKONG, RAMOSHAI, KANE TJALE, HOUTBOSDORP ROAD KAMA, MATSIE, MOTHOLO, MAMOTINTANE, SYFERKUIL, MANKWENG UNIT C, MANKWENG MAGISTRATE OFFICES, UNIVERSITY OF LIMPOPO AND RETUN VIA TURFLOOP, SOLOMONDALE, MANTHEDING MAPONDO, MMAROBALA AND PROCEED TO POLOKWANE VIA SOLOMONDALETAXI RANK, TURFLOOP/SOLOMONDALE ROAD R526, MAKOTOPONG GA MAMABOLO TAXI RANK, GA BABY, STASENG, MOKWANSHENG, MOTHIMAKO, GA-MALATJI, MAKGWARENG, GA-MOTHIBA, NOBODY: ALTERNATIVE: MAKOTOPONG T/JUNCTION, KOTISHENG T/JUNCTION, BOLOVIA LODGE, BEN DAO GARAGE, POLOKWANE - MUNNIK AVENUE, JORISSEN STREET, POLOKWANE PICK N PAY TAXI RANK, CHURCH STREET EXCELSIOR STREET, LANDROS MAREE STREET, LADANNA, VELDPAD STREET, SABC, SAB, POLOKWANE INTERNATIONAL AIRPORT AND RETURN VIA PLEIN STREET, POLOKWANE HOSPITAL, VAN DER STEL STREET, POTGIETER STREET, JORISSEN STREET BACK TO POLOKWANE PICK N PAY TAXI RANK.

RETURN JOURNEY: VIA THE FORWARD JOURNEY IN REVERSE

CONDITIONS AND RESTRICTIONS: SUBJECT TO THE CONDITIONS THAT PASSENGERS MAY BE LOADEDAND OFFLOADED ALONG THE ROUTE FROM DIKGALE TO POLOKWANE PICK N PAY TAXI RANK BUT SUBJECT TO THE RESTRICTION THAT NO PASSENGERS BE LOADED BETWEEN POLOKWANE PICK AND PAY TAXI AND POLOKWANE INTERNATIONAL AIRPORT, POLOKWANE PROVINCIAL HOSPITAL AND POLOKWANE PICK AND PAY TAXI RANK

7.1.1.2. Boyne (Polokwane Rural) (Origin), polokwane pick `n pay taxi rank (Pietersburg) (Destination) -Brclp0718(520997520AJX00048374)ROUTE TWO

FROM BOYNE VILLAGE TAXI RANK, DISTRICT CAPRICORN TO POLOKWANE PICK AND PAY TAXI RANK, POLOKWANE DISTRICT CAPRICORN VIA R71, VIKING, THABAKGONE, BADIMONG, MALESA, MENTZ, MAMABOLO VILLAGE, MOSHATE DISTRICTCAPRICORN VIA KOMANENG TAXI RANK MASELAPHALENG VILLAGE, TSWARE TAXI RANK, SELELENG, MAILULA MOROPO, MALAHLELA, KGWARA, MAMPHAKA, SPITSKOP, THUNE, MONGWARENG, MONYOANENG, KOMANENG, R71, MAKANYE CROSS, MANKWENG UNIVERSITY OF LIMPOPO, MOTHAPO VILLAGE, MAGOWA TAXI RANK, HORO, TJATJANENG, MOSHATE, PHUTI, PHOMOLONG,MAKGWARENG, NOKO, RAMOGALE, THOKA, TINTIS, SCORE SUPERMARKET TAXI RANK, HOUTBOSDORP, MANKWENG HOSPITAL, MAGISTRATE OFFICES, R71 VIA MAKANYE, NOBODYVILLAGE,

MATHIBASKRAAL, RAMATHLODI PARK, DALMADA, PEPPS, SAVANNA, THABO MBEKI STREET, CHURCH STREET, POLOKWANE PIK AND PAY TAXI RANK

RETURN: JOURNEY: VIA THE FORWARD ROUTE IN REVERSE

CONDITIONS AND RESTRICTIONS: SUBJECT TO THE CONDITION THAT PASSENGERS MAY BE LOADED AND OFFLOADED ALONG THE ENTIRE ROUTE

7.1.1.3. polokwane pick `n pay taxi rank (Pietersburg) (Origin), Tzaneen (Tzaneen) (Destination) brclp0719(520AJX5208Q010048376)ROUTE THREE

FROM POLOKWANE PICK N PAY TAXI RANK, POLOKWANE DISTRICT CAPRICORN TO TZANEEN PICK N PAY MALL, TZANNEN TOWN DISTRICT MOPANI VIA CHURCH STREET, GROBLER STREET, R71 AND/OR R528, HAENETZBURG, TZANEEN UP TO NUMBER3020 AGATHA STREET, PICK N PAY MALL

RETURN JOURNEY: VIA THE FORWARD TRIP IN REVERSE

SUBJECT TO THE RESTRICTION NO PASSENGERS BE LOADED AND OFFLOADED ALONG R71 AND/ORR528 EXCEPT AT HAENETZBURG, WHERE PASSENGERS MAY ONLY BE OFFLOADED.

AOLPLPRE14250 2) ANDREW MOLAI KGATLA	3) GA-RAMOTSHINYADI, STAND NO. 376, BOLOBEDU,
9 8005225414086	0838 NWAMITWA TAXI ASSCOCIATION
LLPLOLB18539 Transfer of OL	5) 1 x 15 (Seating)
	Gazette Number: APRIL2017 (26 Apr 2017)

7.1.) Proposed List of Routes

7.1.1.) Minibus taxi-type service

7.1.1.1. Nwamitwa (Greater Tzaneen Rural) (Origin), Lulekani (Greater Tzaneen Rural) (Destination) -BRCLP7(5209WI5209WK00040318)ROUTE SEVEN

FORWARD JOURNEY

FROM NWAMITWA TAXI RANK MOPANI DISTRICT TO LULEKANI TAXI RANK MOPANI DISTRICT VIA: LETSITELE CROSS, GRAVELOTTE, J.C.L. NAMAKGALE CROSS, MAJEJE, LULEKANI TAXI RANK.

RETURN JOURNEY VIA THE SAME ROUTE IN REVERSE.

SUBJECT TO THE CONDITIONS THAT PASSENGERS MAY BE LOADED AND OFFLOADED ALONG THE ENTIRE ROUTE

7.1.1.2. Silwaana (Greater Tzaneen Rural) (Origin), Tzaneen (Destination) - BRCLP8(5209WL5100L700040319)ROUTE EIGHT

FORWARD JOURNEY

FROM SILWANA TAXI RANK MOPANI DISTRICT TO TZANEEN PICK AND PAY TAXI RANK MOPANI DISTRICT VIA: EILAND ROAD, MASALALA, EILAND AVENTURA, JACOB, MIAMI, BOYZZ, MANICKY, LETSITELE CROSS, DUROOI, LUFAFA, TARENTAALRAND, LUSHOF, TZANEEN PICK AND PAY TAXI RANK.

RETURN JOURNEY VIA THE SAME ROUTE IN REVERSE.

SUBJECT TO THE CONDITIONS THAT PASSENGERS MAY BE LOADED AND OFFLOADED ALONG THE ENTIRE ROUTE

1) AOLPLPRE14252 2) VICTOR MOKGOMOGANE	 P O BOX 781, GROBLERSDAL, SEKHUKHUNE, 0470
7 7610155565087	Groblersdal taxi Association
4) LMPPB18820 Amendment of Route6)	5) 1 x 15 (Seating) Gazette Number: APRIL2017 (26 Apr 2017)

7.1.) Proposed List of Routes

7.1.1.) Minibus taxi-type service

7.1.1.1. Groblersdal (Origin) - mpbrc00129(81006V10039936)From Groblersdal to Stoffberg.

7.1.1.2. Groblersdal (Origin), Groblersdal (Destination) - mpbrc00127(81006V81006V00039937)From Groblersdal to Maleoskop.

- 7.1.1.3. Groblersdal (Groblersdal) (Origin), Groblersdal (Groblersdal) (Destination) -MPBRC000241(8201NM8201NM00042101)From Groblersdal to Loskop Dam.
- 7.1.1.4. Groblersdal (Groblersdal) (Origin), Matshiding (Dr J S Moroka Rural) (Destination) -MPBRC000242(8201NM8200UO10042102)From Groblersdal to Matshiding
- 7.1.1.5. Groblersdal (Groblersdal) (Origin), Pietersburg Central (Pietersburg) (Destination) -MPBRC000243(8201NM52090G10042103)From Groblersdal to Polokwane
- 7.1.1.6. Groblersdal (Groblersdal) (Origin), Groblersdal (Groblersdal) (Destination) -MPBRC000244(8201NM8201NM00042104)From Groblersdal to Stoffberg.
- 7.1.1.7. Groblersdal (Groblersdal) (Origin), Groblersdal (Groblersdal) (Destination) -MPBRC000447(8201NM8201NM00042407)From Groblresdal to Monsterlus
- 7.1.1.8. Groblersdal (Groblersdal) (Origin), PARK CITY MAIN TAXI RANK (Johannesburg) (Destination) -BRCL010112(5201NM1000Z710179487)ROUTE 1

FORWARD JOURNEY

FROM GROBLERSDAL TAXI RANK TO BENONI, OAKMORE, PRETORIA(BOSMAN STATION), AND PROCEED TO JOHANNESBURG PARK CITY TAXI RANK.

ALTERNATIVE ROUTE

FROM GROBLERSDAL TAXI RANK, TO PRETORIA(BOSMAN STATION), AND PROCEED TO JOHANNESBURG PARK CITY TAXI RANK.

RETURN JOURNEY VIA THE SAME ROUTE IN REVERSE.

7.1.1.9. Groblersdal (Origin), Witbank (Destination) - BRCLP0010019(51006V8100MX10179488)ROUTE 2

FORWARD JOURNEY

FROM GROBLERSDAL TAXI RANK TO WITBANK TAXI RANK.

RETURN JOURNEY VIA THE SAME ROUTE IN REVERSE

7.1.1.1 Groblersdal (Origin), Kwaggafontein (Thembisile Rural) (Destination) - BRCLP909823(51006V8200UG10179489)ROUTE 10

FORWARD JOURNEY

FROM GROBLERSDAL TAXI RANK TO MATSHIDING, DENNILTON AND PROCEED TO KWAGGAFONTEIN TAXI RANK.

RETURN JOURNEY VIA THE SAME RPOUTE IN REVERSE

7.1.1.1 Groblersdal (Origin), Burgersfort (Greater Tubatse Rural) (Destination) -BRCLP10168804(51006V52093C10179491)ROUTE 11

FORWARD JOURNEY.

FROM GROBLERSDAL TAXI RANK TO STOFBERG, STEELPOORT, AND PROCEED TO BURGERSFORD TAXI RANK.

RETURN JOURNEY VIA THE SAME ROUTE IN REVERSE.

7.1.1.1 Groblersdal (Origin), Jane Furse (Makhuduthamaga Rural) (Destination) -BRCLP0050031(51006V52095E10179492)ROUTE 5

FORWARD JOURNEY

FROM GROBLERSDAL TAXI RANK TO MOTETEMA, TAFELKOP, MONSTERLUS, JANE FURSE, VLEISBOOM, PHOKWANE, AND PROCEED TO JANE FURSE TAXI RANK.

RETURN JOURNEY VIA THE SAME ROUTE IN REVERSE

7.1.1.1 Groblersdal (Origin), Siyabuswa (Dr J S Moroka Rural) (Destination) - BRCLP099009(51006V8201MS10179493)ROUTE

q			
a			

FORWARD JOURNEY

FROM GROBLERSDAL TAXI RANK TO MARBLE HALL AND PROCEED TO SEYABUSWA TAXI RANK.

RETURN JOURNEY VIA THE SAME ROUTE IN REVERSE.

7.1.1.1 Groblersdal (Origin), Middelburg (Middelburg - MP) (Destination) - BRCLP0020022(51006V82026810179494)ROUTE 3

FORWARD JOURNEY

FROM GROBLERSDAL TAXI RANK TO MIDDELBURG TAXI RANK.

RETURN JOURNEY VIA THE SAME ROUTE IN REVERSE.

7.1.1.1 Groblersdal (Origin), Tsimanyane (Greater Marble Hall Rural) (Destination) -BRCLP00778(51006V52097O10179500)ROUTE 7

FORWARD JOURNEY

FROM GROBLERSDAL TAXI RANK TO LEGOLANENG, TSIMANYANA, VAALBANK, MABITSI, MMOTWANENG AND PROCEED TO TSIMANYANE TAXI RANK.

ALTERNATIVE ROUTE.

FROM GROBLERSDAL TAXI RANK TO RAMOGWERANE, SERITHING, MOHLALAOTWANA AND PROCEED TO TSIMANYANE TAXI RANK.

RETURN JOURNEY VIA THE SAME ROUTE IN REVERSE.

7.1.1.1 Groblersdal (Origin), ZAAIPLAAS (Destination) - BRCLP0022440(51006V5100PH00179501)ROUTE 6

FORWARD JOURNEY

FRON GROBLERSDAL TAXI RANK TO MOTETEMA, MONSTERLUS, MAKHOPHENG, AND PROCEED TO ZAAIPLAAS TAXI RANK.

RETURN JOURNEY VIA THE SAME ROUTE IN REVERSE.

7.1.1.1 Groblersdal (Origin), Leeufontein (Greater Marble Hall Rural) (Destination) -BRCLP118184(51006V5201NT10179505)ROUTE 8

FORWARD JOURNEY

FROM GROBLERSDAL TAXI RANK TO MOGANYAKA, AND PROCEED TO LEEUFONTEIN TAXI RANK

RETURN JOURNEY VIA THE SAME ROUTE IN REVERSE

7.1.1.1 Groblersdal (Origin), Pick 'n Pay Taxi Rank (Destination) - BRCLP00400311(51006V5100PI10179512)ROUTE 4

FORWARD JOURNEY

FROM GROBLERSDAL TAXI RANK TO LEEUWFONTEIN, APEL, LEBOWAKGOMO AND PROCEED TO POLOKWANE PICK'N PAY TAXI RANK.

RETURN JOURNEY VIA THE SAME ROUTE IN REVERSE.

SUBJECT TO THE CONDITION THAT NO PASSENGERS MAY BE LOADED AND OFF-LOADED ALONG THE ENTIRE ROUTE.

7.1.1.1 Groblersdal (Origin), Stofberg (Destination) - BRCLP1927261(51006V5100PJ00179513)ROUTE 12

FORWARD JOURNEY

FROM GROBLERSDAL TAXI RANK TO MALEOSKOP, AND PROCEED TO STOFBERG TAXI RANK.

RETURN JOURNEY VIA THE SAME ROUTE IN REVERSE.

7.2.) Current List of Routes

7.2.1.) Minibus taxi-type service

7.2.1.1. Groblersdal (Origin) - mpbrc00129(81006V10039936)From Groblersdal to Stoffberg.

7.2.1.2. Groblersdal (Origin), Groblersdal (Destination) - mpbrc00127(81006V81006V00039937)From Groblersdal to Maleoskop.

- 7.2.1.3. Groblersdal (Groblersdal) (Origin), Groblersdal (Groblersdal) (Destination) -MPBRC000241(8201NM8201NM00042101)From Groblersdal to Loskop Dam.
- 7.2.1.4. Groblersdal (Groblersdal) (Origin), Matshiding (Dr J S Moroka Rural) (Destination) -MPBRC000242(8201NM8200UO10042102)From Groblersdal to Matshiding
- 7.2.1.5. Groblersdal (Groblersdal) (Origin), Pietersburg Central (Pietersburg) (Destination) -MPBRC000243(8201NM52090G10042103)From Groblersdal to Polokwane
- 7.2.1.6. Groblersdal (Groblersdal) (Origin), Groblersdal (Groblersdal) (Destination) -MPBRC000244(8201NM8201NM00042104)From Groblersdal to Stoffberg.
- 7.2.1.7. Groblersdal (Groblersdal) (Origin), Groblersdal (Groblersdal) (Destination) -MPBRC000447(8201NM8201NM00042407)From Groblresdal to Monsterlus

1) AOLPLPRE14252 2) MAGEZI MOSES SITHOLE	3) P O BOX 08, NWAMITWA, MOPANI, 0871
8 7106175446085	NWAMITWA TAXI ASSCOCIATION
 4) LLPLOLB13494 Additional Authority 6) 	5) 1 x 15 (Seating) Gazette Number: APRIL2017 (26 Apr 2017)

7.1.) Proposed List of Routes

7.1.1.) Minibus taxi-type service

7.1.1.1. Nwamitwa Tribal Taxi Rank (Origin), Giyani Taxi Rank (Greater Giyani Rural) (Destination) -NWAMI09(5100RP520AVA00228797)ROUTE NINE

FORWARD JOURNEY

FROM NWAMITWA TAXI RANK MOPANI DISTRICT TO GIYANI TAXI RANK MOPANI DISTRICT USING MSIPHANI, MAVELE,RUNNYMEDE,RIKHOTSO,XIHOKO,BLOCK 7, WALLY, BLOCK 12 MUKHWATSI,DANIEL RABALALELA, DZUMERI, MAGEVA,BAMBENI,SEKHUNYANE,KREMETART INTO GIYANI TAXI RANK NEXT TO OBC.

RETURN JOURNEY VIA THE SAME ROUTE IN REVERSE.

SUBJECT TO THE CONDITIONS THAT NO PASSENGERS MAY BE LOADED AND OFFLOADED BETWEEN SEKHUNYANI AND GIYANI BOTH ON FORWARD AND RETURN JOURNEY.

7.1.1.2. Nwamitwa (Greater Tzaneen Rural) (Origin), Tzaneen (Destination) - BRCLP1(5209WI5100L700040309)ROUTE ONE

FORWARD JOURNEY

FROM NWAMITWA TAXI RANK MOPANI DISTRICT TO TZANEEN PICK N PAY TAXI RANK MOPANI DISTRICT VIA: TAGANA, LUSHOF, GRAMME, TZANEEN TAXI RANK.

RETURN JOURNEY VIA THE SAME ROUTE IN REVERSE.

SUBJECT TO THE CONDITIONS THAT PASSENGERS MAY BE LOADED AND OFFLOADED ALONG THE ENTIRE ROUTE.

7.1.1.3. Mavele (Greater Tzaneen Rural) (Origin), Tzaneen (Destination) - BRCLP2(5208VN5100L700040310)ROUTE TWO

FORWARD JOURNEY

FROM MAVELE TAXI RANK MOPANI DISTRICT TO TZANEEN PICK AND PAY TAXI RANK MOPANI DISTRICT VIA: MORUDJI VILLAGE, THAPANI, DEERPAK ROAD, MATHOMA, GRAMME, TZANEEN PICK AND PAY TAXI RANK.

RETURN JOURNEY VIA THE SAME ROUTE IN REVERSE.

SUBJECT TO THE CONDITIONS THAT PASSENGERS MAY BE LOADED AND OFFLOADED ALONG THE ENTIRE

ROUTE

7.1.1.4. Nwamitwa (Greater Tzaneen Rural) (Origin), Nkowankowa (Greater Tzaneen Rural) (Destination) -BRCLP3(5209WI5208PU00040311)ROUTE THREE

FORWARD JOURNEY

FROM NWAMITWA TAXI RANK MOPANI DISTRICT TO NKOWANKOWA TAXI RANK MOPANI DISTRICT VIA: TAGANA ROAD, TARENTAALRANK, LETABA ESTATE, LETABA HOSPITAL, MADALA STATION, BINZULANI, NKOWANKOWA TAXI RANK.

RETURN JOURNEY VIA THE SAME ROUTE IN REVERSE.

SUBJECT TO THE CONDITIONS THAT PASSENGERS MAY BE LOADED AND OFFLOADED ALONG THE ENTIRE ROUTE

7.1.1.5. Nkambako (Greater Tzaneen Rural) (Origin), Tzaneen (Destination) - BRCLP5(5208VL5100L700040314)ROUTE FIVE

FORWARD JOURNEY

FROM NKAMBAKO TAXI RANK MOPANI DISTRICT TO TZANEEN PICK AND PAY TAXI RNK MOPANI DISTRICT VIA: LUFAFA, TARENTAALRANK, LUSHOF, GRAMME, TZANEEN TAXI RANK.

RETURN JOURNEY VIA THE SAME ROUTE IN REVERSE.

SUBJECT TO THE CONDITIONS THAT PASSENGERS MAY BE LOADED AND OFFLOADED ALONG THE ENTIRE ROUTE

7.1.1.6. Nkambako (Greater Tzaneen Rural) (Origin), Letsitele (Greater Tzaneen Rural) (Destination) -BRCLP6(5208VL5209WJ00040316)ROUTE SIX

FORWARD JOURNEY

FROM NKAMBAKO TAXI RANK MOPANI DISTRICT TO LETSITELE TAXI RANK MOPANI DISTRICT VIA: NWAMITWA SKOP VILLAGE, MUHLUVULELA, GILMOND FIVE, DU ROOI, LETSITELE GARAGE, LETSITELE TAXI RANK.

RETURN JOURNEY VIA THE SAME ROUTE IN REVERSE.

SUBJECT TO THE CONDITIONS THAT PASSENGERS MAY BE LOADED AND OFFLOADED ALONG THE ENTIRE ROUTE

7.1.1.7. Nwamitwa (Greater Tzaneen Rural) (Origin), Lulekani (Greater Tzaneen Rural) (Destination) -BRCLP7(5209WI5209WK00040318)ROUTE SEVEN

FORWARD JOURNEY

FROM NWAMITWA TAXI RANK MOPANI DISTRICT TO LULEKANI TAXI RANK MOPANI DISTRICT VIA: LETSITELE CROSS, GRAVELOTTE, J.C.L. NAMAKGALE CROSS, MAJEJE, LULEKANI TAXI RANK.

RETURN JOURNEY VIA THE SAME ROUTE IN REVERSE.

SUBJECT TO THE CONDITIONS THAT PASSENGERS MAY BE LOADED AND OFFLOADED ALONG THE ENTIRE ROUTE

7.1.1.8. Silwaana (Greater Tzaneen Rural) (Origin), Tzaneen (Destination) - BRCLP8(5209WL5100L700040319)ROUTE EIGHT

FORWARD JOURNEY

FROM SILWANA TAXI RANK MOPANI DISTRICT TO TZANEEN PICK AND PAY TAXI RANK MOPANI DISTRICT VIA: EILAND ROAD, MASALALA, EILAND AVENTURA, JACOB, MIAMI, BOYZZ, MANICKY, LETSITELE CROSS, DUROOI, LUFAFA, TARENTAALRAND, LUSHOF, TZANEEN PICK AND PAY TAXI RANK.

RETURN JOURNEY VIA THE SAME ROUTE IN REVERSE.

SUBJECT TO THE CONDITIONS THAT PASSENGERS MAY BE LOADED AND OFFLOADED ALONG THE ENTIRE ROUTE

7.1.1.9. Block Five (Tzaneen) (Origin), Tzaneen (Destination) - BRCLP12(5209WN5100L700040323)ROUTE TWELVE

FORWARD JOURNEY

FROM BLOCK FIVE TAXI RANK MOPANI DISTRICT TO TZANEEN PICK AND PAY TAXI RANK MOPANI DISTRICT: LUFAFA, TARENTAALRANK, LUSHOF, GRAMME, TAGANA, BUSH VALLEY, MSIPHANI, JOPPI, MAVELE, RUNNYMEDE, RIKHODZO, NYANGELANI, XIHOKO, WALLY, MUHOKO BLOCK 6 & 7, TZANEEN TAXI RANK.

RETURN JOURNEY VIA THE SAME ROUTE IN REVERSE.

SUBJECT TO THE CONDITIONS THAT PASSENGERS MAY BE LOADED AND OFFLOADED ALONG THE ENTIRE ROUTE

7.1.1.1 Nwamitwa (Greater Tzaneen Rural) (Origin), Randburg (Sandton / Rosebank) (Destination) -BRCLP009430(5209WI1205HG10162805)ROUTE THIRTEEN

FORWARD JOURNEY

FROM NWAMITWA TAXI RANK MOPANI DISTRICT IN THE LIMPOPO PROVINCE TO RANDBURG TAXI RANK IN THE GAUTENG PROVINCE VIA THE FOLLOWING ROUTE:TARENTAALRAAND,GRAMME FARM,GEORGE'S VALLEY,HANNESBURG, BOYNE, POLOKWANE, N1, NYL PLAZA TOLL GATE, KRANSKOP TOLL GATE, PRETORIA, JOHANNESBURG PARK STATION AND TO RANDBURG TAXI RANK.

RETURN JOURNEY VIA THE SAME ROUTE IN REVERSE.

SUBJECT TO THE CONDITIONS THAT PASSENGERS MAY BE LOADED AND OFFLOADED FROM THE "A" POINT AND "B" POINT.

- 7.2.) Current List of Routes
- 7.2.1.) Minibus taxi-type service
- 7.2.1.1. Nwamitwa (Greater Tzaneen Rural) (Origin), Tzaneen (Destination) BRCLP1(5209WI5100L700040309)ROUTE ONE

FORWARD JOURNEY

FROM NWAMITWA TAXI RANK MOPANI DISTRICT TO TZANEEN PICK N PAY TAXI RANK MOPANI DISTRICT VIA: TAGANA, LUSHOF, GRAMME, TZANEEN TAXI RANK.

RETURN JOURNEY VIA THE SAME ROUTE IN REVERSE.

SUBJECT TO THE CONDITIONS THAT PASSENGERS MAY BE LOADED AND OFFLOADED ALONG THE ENTIRE ROUTE.

3) BOX 4692, POLOKWANE, CAPRICORN, 0700
Mankweng Taxi Association
5) 1 x 22 (Seating)
Gazette Number: APRIL2017 (26 Apr 2017)

7.1.) Proposed List of Routes

7.1.1.) Minibus taxi-type service

7.1.1.1. Dikgale/Mantheding (Polokwane Rural) (Origin), Indian centre Polokwane (Pietersburg) (Destination) brclp0717(5208GA520AJY00048373)ROUTE ONE

FROM DIKGALE VILLAGETAXI RANK DISTRICT CAPRICORN TO POLOKWANE PICK N PAY TAXI RANK, POLOKWANE CITY DISTRICT CAPRICORN VIA MAROBALA TAXI RANK, MAKGOBA, ZZ2 GA-MAPONTO, TITIBE, DIKGOPHENG, KGWARENG, MOKGOPO, MASELAPHALENG, MANTHEDING, MADIGA, SEBAYENG TAXI RANK, SEBAYENG TOWN, SEGOPYE VILLAGE, POTSE TAXI RANK, MEHLAKONG, VAN VUURNEN, MOSHATE, NTSIMA, PHEPELE, SEFATENG, PHIRIKOLOBE, MAPHOTO, KGOKONG, RAMOSHAI, KANE TJALE, HOUTBOSDORP ROAD KAMA, MATSIE, MOTHOLO, MAMOTINTANE, SYFERKUIL, MANKWENG UNIT C, MANKWENG MAGISTRATE OFFICES, UNIVERSITY OF LIMPOPO AND RETUN VIA TURFLOOP, SOLOMONDALE, MANTHEDING MAPONDO, MMAROBALA AND PROCEED TO POLOKWANE VIA SOLOMONDALETAXI RANK, TURFLOOP/SOLOMONDALE ROAD R526, MAKOTOPONG GA MAMABOLO TAXI RANK, GA BABY, STASENG, MOKWANSHENG, MOTHIMAKO, GA-MALATJI, MAKGWARENG, GA-MOTHIBA, NOBODY: ALTERNATIVE: MAKOTOPONG T/JUNCTION, KOTISHENG T/JUNCTION, BOLOVIA LODGE, BEN DAO GARAGE, POLOKWANE - MUNNIK AVENUE, JORISSEN STREET, POLOKWANE PICK N PAY TAXI RANK, CHURCH STREET EXCELSIOR STREET, LANDROS MAREE STREET, LADANNA, VELDPAD STREET, SABC, SAB, POLOKWANE INTERNATIONAL AIRPORT AND RETURN VIA PLEIN STREET, POLOKWANE HOSPITAL, VAN DER STEL STREET, POTGIETER STREET, JORISSEN STREET BACK TO POLOKWANE PICK N PAY TAXI RANK. RETURN JOURNEY: VIA THE FORWARD JOURNEY IN REVERSE

CONDITIONS AND RESTRICTIONS: SUBJECT TO THE CONDITIONS THAT PASSENGERS MAY BE LOADEDAND OFFLOADED ALONG THE ROUTE FROM DIKGALE TO POLOKWANE PICK N PAY TAXI RANK BUT SUBJECT TO THE RESTRICTION THAT NO PASSENGERS BE LOADED BETWEEN POLOKWANE PICK AND PAY TAXI AND POLOKWANE INTERNATIONAL AIRPORT, POLOKWANE PROVINCIAL HOSPITAL AND POLOKWANE PICK AND PAY TAXI RANK

7.1.1.2. Boyne (Polokwane Rural) (Origin), polokwane pick `n pay taxi rank (Pietersburg) (Destination) -Brclp0718(520997520AJX00048374)ROUTE TWO

FROM BOYNE VILLAGE TAXI RANK, DISTRICT CAPRICORN TO POLOKWANE PICK AND PAY TAXI RANK, POLOKWANE DISTRICT CAPRICORN VIA R71, VIKING, THABAKGONE, BADIMONG, MALESA, MENTZ, MAMABOLO VILLAGE, MOSHATE DISTRICTCAPRICORN VIA KOMANENG TAXI RANK MASELAPHALENG VILLAGE, TSWARE TAXI RANK, SELELENG, MAILULA MOROPO, MALAHLELA, KGWARA, MAMPHAKA, SPITSKOP, THUNE, MONGWARENG, MONYOANENG, KOMANENG, R71, MAKANYE CROSS, MANKWENG UNIVERSITY OF LIMPOPO, MOTHAPO VILLAGE, MAGOWA TAXI RANK, HORO, TJATJANENG, MOSHATE, PHUTI, PHOMOLONG, MAKGWARENG, NOKO, RAMOGALE, THOKA, TINTIS, SCORE SUPERMARKET TAXI RANK, HOUTBOSDORP, MANKWENG HOSPITAL, MAGISTRATE OFFICES, R71 VIA MAKANYE, NOBODYVILLAGE, MATHIBASKRAAL, RAMATHLODI PARK, DALMADA, PEPPS, SAVANNA, THABO MBEKI STREET, CHURCH STREET, POLOKWANE PIK AND PAY TAXI RANK

RETURN: JOURNEY: VIA THE FORWARD ROUTE IN REVERSE

CONDITIONS AND RESTRICTIONS: SUBJECT TO THE CONDITION THAT PASSENGERS MAY BE LOADED AND OFFLOADED ALONG THE ENTIRE ROUTE

7.1.1.3. polokwane pick `n pay taxi rank (Pietersburg) (Origin), Tzaneen (Tzaneen) (Destination) brclp0719(520AJX5208Q010048376)ROUTE THREE

FROM POLOKWANE PICK N PAY TAXI RANK, POLOKWANE DISTRICT CAPRICORN TO TZANEEN PICK N PAY MALL, TZANNEN TOWN DISTRICT MOPANI VIA CHURCH STREET, GROBLER STREET, R71 AND/OR R528, HAENETZBURG, TZANEEN UP TO NUMBER3020 AGATHA STREET, PICK N PAY MALL

RETURN JOURNEY: VIA THE FORWARD TRIP IN REVERSE

SUBJECT TO THE RESTRICTION NO PASSENGERS BE LOADED AND OFFLOADED ALONG R71 AND/ORR528 EXCEPT AT HAENETZBURG, WHERE PASSENGERS MAY ONLY BE OFFLOADED.

1) AOLPLPRE14256 2) J. Ntshudisane 4703050350086 9	 P O BOX 87, MOTETEMA, SEKHUKHUNE DISTRICT, 1030 Groblersdal taxi Association
4) LMPPB19885 Transfer of OL	5) 1 x 15 (Seating)
6)	Gazette Number: APRIL2017 (26 Apr 2017)
7.1.) Proposed List of Routes	
7.1.1.) Minibus taxi-type service	
7.1.1.1. Groblersdal (Origin) - mpbrc00129(81006V10039936)F	From Groblersdal to Stoffberg.
7.1.1.2. Groblersdal (Origin), Groblersdal (Destination) - mpbrc	00127(81006V81006V00039937)From Groblersdal to Maleoskop.
7.1.1.3. Groblersdal (Groblersdal) (Origin), Groblersdal (Groble MPBRC000241(8201NM8201NM00042101)From Grob	
7.1.1.4. Groblersdal (Groblersdal) (Origin), Matshiding (Dr J S I MPBRC000242(8201NM8200UO10042102)From Grob	
7.1.1.5. Groblersdal (Groblersdal) (Origin), Pietersburg Central MPBRC000243(8201NM52090G10042103)From Grob	
7.1.1.6. Groblersdal (Groblersdal) (Origin), Groblersdal (Groble MPBRC000244(8201NM8201NM00042104)From Grob	
7.1.1.7. Groblersdal (Groblersdal) (Origin), Groblersdal (Groble MPBRC000447(8201NM8201NM00042407)From Grob	

- 1) AOLPLPRE14258 2) J. Ntshudisane 4703050350086
- 4) LMPPB19882 Amendment of Route
- 3) P O BOX 87, MOTETEMA, SEKHUKHUNE DISTRICT, 1030 Groblersdal taxi Association
- 5) 1 x 15 (Seating) Gazette Number: APRIL2017 (26 Apr 2017)

- 6)
- 7.1.) Proposed List of Routes
- 7.1.1.) Minibus taxi-type service
- 7.1.1.1. Groblersdal (Origin) mpbrc00129(81006V10039936)From Groblersdal to Stoffberg.
- 7.1.1.2. Groblersdal (Origin), Groblersdal (Destination) mpbrc00127(81006V81006V00039937)From Groblersdal to Maleoskop.
- 7.1.1.3. Groblersdal (Groblersdal) (Origin), Groblersdal (Groblersdal) (Destination) -MPBRC000241(8201NM8201NM00042101)From Groblersdal to Loskop Dam.
- 7.1.1.4. Groblersdal (Groblersdal) (Origin), Matshiding (Dr J S Moroka Rural) (Destination) -MPBRC000242(8201NM8200UO10042102)From Groblersdal to Matshiding
- 7.1.1.5. Groblersdal (Groblersdal) (Origin), Pietersburg Central (Pietersburg) (Destination) -MPBRC000243(8201NM52090G10042103)From Groblersdal to Polokwane
- 7.1.1.6. Groblersdal (Groblersdal) (Origin), Groblersdal (Groblersdal) (Destination) -MPBRC000244(8201NM8201NM00042104)From Groblersdal to Stoffberg.
- 7.1.1.7. Groblersdal (Groblersdal) (Origin), Groblersdal (Groblersdal) (Destination) -MPBRC000447(8201NM8201NM00042407)From Groblresdal to Monsterlus
- 7.1.1.8. Groblersdal (Groblersdal) (Origin), PARK CITY MAIN TAXI RANK (Johannesburg) (Destination) -BRCL010112(5201NM1000Z710179487)ROUTE 1

FORWARD JOURNEY

FROM GROBLERSDAL TAXI RANK TO BENONI, OAKMORE, PRETORIA(BOSMAN STATION), AND PROCEED TO JOHANNESBURG PARK CITY TAXI RANK.

ALTERNATIVE ROUTE

FROM GROBLERSDAL TAXI RANK, TO PRETORIA(BOSMAN STATION), AND PROCEED TO JOHANNESBURG PARK CITY TAXI RANK.

RETURN JOURNEY VIA THE SAME ROUTE IN REVERSE.

7.1.1.9. Groblersdal (Origin), Witbank (Destination) - BRCLP0010019(51006V8100MX10179488)ROUTE 2

FORWARD JOURNEY

FROM GROBLERSDAL TAXI RANK TO WITBANK TAXI RANK.

RETURN JOURNEY VIA THE SAME ROUTE IN REVERSE

7.1.1.1 Groblersdal (Origin), Kwaggafontein (Thembisile Rural) (Destination) - BRCLP909823(51006V8200UG10179489)ROUTE 10

FORWARD JOURNEY

FROM GROBLERSDAL TAXI RANK TO MATSHIDING, DENNILTON AND PROCEED TO KWAGGAFONTEIN TAXI RANK.

RETURN JOURNEY VIA THE SAME RPOUTE IN REVERSE

7.1.1.1 Groblersdal (Origin), Burgersfort (Greater Tubatse Rural) (Destination) -BRCLP10168804(51006V52093C10179491)ROUTE 11

FORWARD JOURNEY.

FROM GROBLERSDAL TAXI RANK TO STOFBERG, STEELPOORT, AND PROCEED TO BURGERSFORD TAXI RANK.

RETURN JOURNEY VIA THE SAME ROUTE IN REVERSE.

7.1.1.1 Groblersdal (Origin), Jane Furse (Makhuduthamaga Rural) (Destination) -BRCLP0050031(51006V52095E10179492)ROUTE 5

FORWARD JOURNEY

FROM GROBLERSDAL TAXI RANK TO MOTETEMA, TAFELKOP, MONSTERLUS, JANE FURSE, VLEISBOOM, PHOKWANE, AND PROCEED TO JANE FURSE TAXI RANK.

RETURN JOURNEY VIA THE SAME ROUTE IN REVERSE

7.1.1.1 Groblersdal (Origin), Siyabuswa (Dr J S Moroka Rural) (Destination) - BRCLP099009(51006V8201MS10179493)ROUTE 9

FORWARD JOURNEY

FROM GROBLERSDAL TAXI RANK TO MARBLE HALL AND PROCEED TO SEYABUSWA TAXI RANK.

RETURN JOURNEY VIA THE SAME ROUTE IN REVERSE.

7.1.1.1 Groblersdal (Origin), Middelburg (Middelburg - MP) (Destination) - BRCLP0020022(51006V82026810179494)ROUTE 3

FORWARD JOURNEY

FROM GROBLERSDAL TAXI RANK TO MIDDELBURG TAXI RANK.

RETURN JOURNEY VIA THE SAME ROUTE IN REVERSE.

7.1.1.1 Groblersdal (Origin), Tsimanyane (Greater Marble Hall Rural) (Destination) -BRCLP00778(51006V52097O10179500)ROUTE 7

FORWARD JOURNEY

FROM GROBLERSDAL TAXI RANK TO LEGOLANENG, TSIMANYANA, VAALBANK, MABITSI, MMOTWANENG AND PROCEED TO TSIMANYANE TAXI RANK.

ALTERNATIVE ROUTE.

FROM GROBLERSDAL TAXI RANK TO RAMOGWERANE, SERITHING, MOHLALAOTWANA AND PROCEED TO TSIMANYANE TAXI RANK.

RETURN JOURNEY VIA THE SAME ROUTE IN REVERSE.

7.1.1.1 Groblersdal (Origin), ZAAIPLAAS (Destination) - BRCLP0022440(51006V5100PH00179501)ROUTE 6

FORWARD JOURNEY

FRON GROBLERSDAL TAXI RANK TO MOTETEMA, MONSTERLUS, MAKHOPHENG, AND PROCEED TO ZAAIPLAAS TAXI RANK.

RETURN JOURNEY VIA THE SAME ROUTE IN REVERSE.

7.1.1.1 Groblersdal (Origin), Leeufontein (Greater Marble Hall Rural) (Destination) -BRCLP118184(51006V5201NT10179505)ROUTE 8

FORWARD JOURNEY

FROM GROBLERSDAL TAXI RANK TO MOGANYAKA, AND PROCEED TO LEEUFONTEIN TAXI RANK

RETURN JOURNEY VIA THE SAME ROUTE IN REVERSE

7.1.1.1 Groblersdal (Origin), Pick 'n Pay Taxi Rank (Destination) - BRCLP00400311(51006V5100PI10179512)ROUTE 4

FORWARD JOURNEY

FROM GROBLERSDAL TAXI RANK TO LEEUWFONTEIN, APEL, LEBOWAKGOMO AND PROCEED TO POLOKWANE PICK'N PAY TAXI RANK.

RETURN JOURNEY VIA THE SAME ROUTE IN REVERSE.

SUBJECT TO THE CONDITION THAT NO PASSENGERS MAY BE LOADED AND OFF-LOADED ALONG THE ENTIRE ROUTE.

7.1.1.1 Groblersdal (Origin), Stofberg (Destination) - BRCLP1927261(51006V5100PJ00179513)ROUTE 12

FORWARD JOURNEY

FROM GROBLERSDAL TAXI RANK TO MALEOSKOP, AND PROCEED TO STOFBERG TAXI RANK.

RETURN JOURNEY VIA THE SAME ROUTE IN REVERSE.

- 7.2.) Current List of Routes
- 7.2.1.) Minibus taxi-type service
- 7.2.1.1. Groblersdal (Origin) mpbrc00129(81006V10039936)From Groblersdal to Stoffberg.
- 7.2.1.2. Groblersdal (Origin), Groblersdal (Destination) mpbrc00127(81006V81006V00039937)From Groblersdal to Maleoskop.
- 7.2.1.3. Groblersdal (Groblersdal) (Origin), Groblersdal (Groblersdal) (Destination) -MPBRC000241(8201NM8201NM00042101)From Groblersdal to Loskop Dam.
- 7.2.1.4. Groblersdal (Groblersdal) (Origin), Matshiding (Dr J S Moroka Rural) (Destination) -MPBRC000242(8201NM8200UO10042102)From Groblersdal to Matshiding
- 7.2.1.5. Groblersdal (Groblersdal) (Origin), Pietersburg Central (Pietersburg) (Destination) -MPBRC000243(8201NM52090G10042103)From Groblersdal to Polokwane
- 7.2.1.6. Groblersdal (Groblersdal) (Origin), Groblersdal (Groblersdal) (Destination) -MPBRC000244(8201NM8201NM00042104)From Groblersdal to Stoffberg.
- 7.2.1.7. Groblersdal (Groblersdal) (Origin), Groblersdal (Groblersdal) (Destination) -MPBRC000447(8201NM8201NM00042407)From Groblresdal to Monsterlus

1)	AOLPLPRE14258 8	2) J. Ntshudisane 4703050350086	, , ,	DTETEMA, SEKHUKHUNE DISTRICT, al taxi Association
4) 6)			5) 1 x 15 (Seating) Gazette Number:	APRIL2017 (26 Apr 2017)

7.1.) Proposed List of Routes

- 7.1.1.) Minibus taxi-type service
- 7.1.1.1. Groblersdal (Origin) mpbrc00129(81006V10039936)From Groblersdal to Stoffberg.
- 7.1.1.2. Groblersdal (Origin), Groblersdal (Destination) mpbrc00127(81006V81006V00039937)From Groblersdal to Maleoskop.
- 7.1.1.3. Groblersdal (Groblersdal) (Origin), Groblersdal (Groblersdal) (Destination) -MPBRC000241(8201NM8201NM00042101)From Groblersdal to Loskop Dam.
- 7.1.1.4. Groblersdal (Groblersdal) (Origin), Matshiding (Dr J S Moroka Rural) (Destination) -MPBRC000242(8201NM8200UO10042102)From Groblersdal to Matshiding
- 7.1.1.5. Groblersdal (Groblersdal) (Origin), Pietersburg Central (Pietersburg) (Destination) -MPBRC000243(8201NM52090G10042103)From Groblersdal to Polokwane
- 7.1.1.6. Groblersdal (Groblersdal) (Origin), Groblersdal (Groblersdal) (Destination) -MPBRC000244(8201NM8201NM00042104)From Groblersdal to Stoffberg.
- 7.1.1.7. Groblersdal (Groblersdal) (Origin), Groblersdal (Groblersdal) (Destination) -MPBRC000447(8201NM8201NM00042407)From Groblresdal to Monsterlus
- 7.1.1.8. Groblersdal (Groblersdal) (Origin), PARK CITY MAIN TAXI RANK (Johannesburg) (Destination) -BRCL010112(5201NM1000Z710179487)ROUTE 1

FORWARD JOURNEY

FROM GROBLERSDAL TAXI RANK TO BENONI, OAKMORE, PRETORIA(BOSMAN STATION), AND PROCEED TO

JOHANNESBURG PARK CITY TAXI RANK.

ALTERNATIVE ROUTE

FROM GROBLERSDAL TAXI RANK, TO PRETORIA(BOSMAN STATION), AND PROCEED TO JOHANNESBURG PARK CITY TAXI RANK.

RETURN JOURNEY VIA THE SAME ROUTE IN REVERSE.

7.1.1.9. Groblersdal (Origin), Witbank (Destination) - BRCLP0010019(51006V8100MX10179488)ROUTE 2

FORWARD JOURNEY

FROM GROBLERSDAL TAXI RANK TO WITBANK TAXI RANK.

RETURN JOURNEY VIA THE SAME ROUTE IN REVERSE

7.1.1.1 Groblersdal (Origin), Kwaggafontein (Thembisile Rural) (Destination) - BRCLP909823(51006V8200UG10179489)ROUTE

FORWARD JOURNEY

10

FROM GROBLERSDAL TAXI RANK TO MATSHIDING, DENNILTON AND PROCEED TO KWAGGAFONTEIN TAXI RANK.

RETURN JOURNEY VIA THE SAME RPOUTE IN REVERSE

7.1.1.1 Groblersdal (Origin), Burgersfort (Greater Tubatse Rural) (Destination) -BRCLP10168804(51006V52093C10179491)ROUTE 11

FORWARD JOURNEY.

FROM GROBLERSDAL TAXI RANK TO STOFBERG, STEELPOORT, AND PROCEED TO BURGERSFORD TAXI RANK.

RETURN JOURNEY VIA THE SAME ROUTE IN REVERSE.

7.1.1.1 Groblersdal (Origin), Jane Furse (Makhuduthamaga Rural) (Destination) -BRCLP0050031(51006V52095E10179492)ROUTE 5

FORWARD JOURNEY

FROM GROBLERSDAL TAXI RANK TO MOTETEMA, TAFELKOP, MONSTERLUS, JANE FURSE, VLEISBOOM, PHOKWANE, AND PROCEED TO JANE FURSE TAXI RANK.

RETURN JOURNEY VIA THE SAME ROUTE IN REVERSE

7.1.1.1 Groblersdal (Origin), Siyabuswa (Dr J S Moroka Rural) (Destination) - BRCLP099009(51006V8201MS10179493)ROUTE

FORWARD JOURNEY

FROM GROBLERSDAL TAXI RANK TO MARBLE HALL AND PROCEED TO SEYABUSWA TAXI RANK.

RETURN JOURNEY VIA THE SAME ROUTE IN REVERSE.

7.1.1.1 Groblersdal (Origin), Middelburg (Middelburg - MP) (Destination) - BRCLP0020022(51006V82026810179494)ROUTE 3

FORWARD JOURNEY

FROM GROBLERSDAL TAXI RANK TO MIDDELBURG TAXI RANK.

RETURN JOURNEY VIA THE SAME ROUTE IN REVERSE.

7.1.1.1 Groblersdal (Origin), Tsimanyane (Greater Marble Hall Rural) (Destination) -BRCLP00778(51006V52097O10179500)ROUTE 7

FORWARD JOURNEY

FROM GROBLERSDAL TAXI RANK TO LEGOLANENG, TSIMANYANA, VAALBANK, MABITSI, MMOTWANENG AND 224

PROCEED TO TSIMANYANE TAXI RANK.

ALTERNATIVE ROUTE.

FROM GROBLERSDAL TAXI RANK TO RAMOGWERANE, SERITHING, MOHLALAOTWANA AND PROCEED TO TSIMANYANE TAXI RANK.

RETURN JOURNEY VIA THE SAME ROUTE IN REVERSE.

7.1.1.1 Groblersdal (Origin), ZAAIPLAAS (Destination) - BRCLP0022440(51006V5100PH00179501)ROUTE 6

FORWARD JOURNEY

FRON GROBLERSDAL TAXI RANK TO MOTETEMA, MONSTERLUS, MAKHOPHENG, AND PROCEED TO ZAAIPLAAS TAXI RANK.

RETURN JOURNEY VIA THE SAME ROUTE IN REVERSE.

7.1.1.1 Groblersdal (Origin), Leeufontein (Greater Marble Hall Rural) (Destination) -BRCLP118184(51006V5201NT10179505)ROUTE 8

FORWARD JOURNEY

FROM GROBLERSDAL TAXI RANK TO MOGANYAKA, AND PROCEED TO LEEUFONTEIN TAXI RANK

RETURN JOURNEY VIA THE SAME ROUTE IN REVERSE

7.1.1.1 Groblersdal (Origin), Pick 'n Pay Taxi Rank (Destination) - BRCLP00400311(51006V5100PI10179512)ROUTE 4

FORWARD JOURNEY

FROM GROBLERSDAL TAXI RANK TO LEEUWFONTEIN, APEL, LEBOWAKGOMO AND PROCEED TO POLOKWANE PICK'N PAY TAXI RANK.

RETURN JOURNEY VIA THE SAME ROUTE IN REVERSE.

SUBJECT TO THE CONDITION THAT NO PASSENGERS MAY BE LOADED AND OFF-LOADED ALONG THE ENTIRE ROUTE.

7.1.1.1 Groblersdal (Origin), Stofberg (Destination) - BRCLP1927261(51006V5100PJ00179513)ROUTE 12

FORWARD JOURNEY

FROM GROBLERSDAL TAXI RANK TO MALEOSKOP, AND PROCEED TO STOFBERG TAXI RANK.

RETURN JOURNEY VIA THE SAME ROUTE IN REVERSE.

- 7.2.) Current List of Routes
- 7.2.1.) Minibus taxi-type service
- 7.2.1.1. Groblersdal (Origin) mpbrc00129(81006V10039936)From Groblersdal to Stoffberg.
- 7.2.1.2. Groblersdal (Origin), Groblersdal (Destination) mpbrc00127(81006V81006V00039937)From Groblersdal to Maleoskop.
- 7.2.1.3. Groblersdal (Groblersdal) (Origin), Groblersdal (Groblersdal) (Destination) -MPBRC000241(8201NM8201NM00042101)From Groblersdal to Loskop Dam.
- 7.2.1.4. Groblersdal (Groblersdal) (Origin), Matshiding (Dr J S Moroka Rural) (Destination) -MPBRC000242(8201NM8200UO10042102)From Groblersdal to Matshiding
- 7.2.1.5. Groblersdal (Groblersdal) (Origin), Pietersburg Central (Pietersburg) (Destination) -MPBRC000243(8201NM52090G10042103)From Groblersdal to Polokwane
- 7.2.1.6. Groblersdal (Groblersdal) (Origin), Groblersdal (Groblersdal) (Destination) -MPBRC000244(8201NM8201NM00042104)From Groblersdal to Stoffberg.
- 7.2.1.7. Groblersdal (Groblersdal) (Origin), Groblersdal (Groblersdal) (Destination) -MPBRC000447(8201NM8201NM00042407)From Groblresdal to Monsterlus

3) P O BOX 400, MOTETEMA, GROBLERSDAL, 0473

Gazette Number: APRIL2017 (26 Apr 2017)

Moganyaka Taxi Association

5) 1 x 13 (Seating)

- 1) AOLPLPRE14259 2) DOCTOR ABRAHAM MATSAMA 0 7011285394086
- 4) LLPLOLB23416 Amendment of Route
- 6)
- 7.1.) Proposed List of Routes
- 7.1.1.) Minibus taxi-type service
- 7.1.1.1. Marble Hall (Marblehall) (Origin), Marble Hall (Marblehall) (Destination) MPBRC000116(8201N68201N600041938)From Marble Hall to Mmatilo/Perdesoek.
- 7.1.1.2. Mamphokgo (Greater Marble Hall Rural) (Origin), Groblersdal (Groblersdal) (Destination) -MPBRC000117(8201NY8201NM10041939)From Mamphokgo to Groblersdal
- 7.1.1.3. Marble Hall (Marblehall) (Origin), Denneboom (Pretoria) (Destination) MPBRC000525(8201N61209ZO10042586)From Marble Hall to Denneboom.
- 7.1.1.4. Mamphokgo (Greater Marble Hall Rural) (Origin), Groblersdal (Groblersdal) (Destination) -MOGANYA01(5201NY5201NM10230784)ROUTE 1

MAMPHOKGO-GROBLERSDAL

FROM MAMPHOKGO, LEEUWFONTEIN TO GROBLERSDAL (LOADING AND OFF-LOADING ALONG THE ROUTE)

RETURN JOURNEY VIA THE SAME ROUTE IN REVERSE.

7.1.1.5. Marble Hall (Marblehall) (Origin), Mmatilo/Perdesoek (Destination) - NOGANYA02(5201N65100YP00230785)ROUTE 2

MARBLE HALL-MATILO/PERDESHOEK

FROM MARBLE HALL, MAMPHOKGO TO MATILO/PERDESHOEK (LOADING AND OFF-LOADING ALONG THE ROUTE)

RETURN JOURNEY VIA THE SAME ROUTE IN REVERSE

7.1.1.6. Marble Hall (Marblehall) (Origin), Leeufontein (Greater Marble Hall Rural) (Destination) -MOGANYA03(5201N65201NT00230786)ROUTE 3

MARBLE HALL TO LEEUWFONTEIN

FROM MARBLE HALL TO LEEUWFONTEIN (LOADING AND OFF-LOADING ALONG THE ROUTE)

RETURN JOURNEY VIA THE SAME ROUTE IN REVERSE

7.1.1.7. Marble Hall (Marblehall) (Origin), Park Station Taxi Rank(Johannesburg) (Destination) -MOGANYA04(5201N610010Z10230788)ROUTE 4

MARBLE HALL TO JOHANNESBURG

FROM MARBLE HALL, GROBERSDAL, MIDDELBURG, WITBANK, DENNEBOOM-HAMMANSKRAAL (MAIN TAXI RANK), PRTORIA (MARABASTASTAD MAIN TAXI RANK), PROCEED TO JOHANNESBURG (PARK STATION TAXI RANK) (LOADING AND OFF-LOADING ALONG THE ROUTE)

ALTERNATIVE

FROM MARBLE HALL, GROBLERSDAL, SIYABUSWA, MOLOTO ROAD, MIDDELBURG, WITBANK, BENONI, PROCEED TO JOHANNESBURG (PARK STATION TAXI RANK) LOADING AND OFF-LOADING ALONG THE ROUTE.

RETURN JOURNEY VIA THE SAME ROUTE IN REVERSE

7.1.1.8. Marble Hall (Marblehall) (Origin), Mokopane (Destination) - MOGANYA05(5201N65100S110230789)ROUTE 5

MARBLE-HALL TO MOKOPANE

FROM MARBLE-HALL TAXI RANK N11, ROETAN PROCEED AND TURN RIGHT INTO R101, THABO MBEKI STREET. (LOADING AND OFF-LOADING ALONG THE ROUTE)

RETURN JOURNEY VIA THE SAME ROUTE IN REVERSE

7.1.1.9. Marble Hall (Marblehall) (Origin), Pick 'n Pay Taxi Rank (Destination) - MOGANYA06(5201N65100PI10230790)ROUTE 6

MARBLE-HALL TO POLOKWANE

FROM MARBLE-HALL, PROCEED TO APEL CROSS, TURN LEFT PROCEED TO LENTING, LEBOWAKGOMO PROCEED TO CHUENESPOORT(OFF-LOADING ONLY), CHURCH STREET, PROCEED TO POLOKWANE PICK 'N PAY TAXI RANK (OFF-LOADING AND LOADING).

ALTERNATIVE

FROM MARBLE-HALL TAXI RANK, ZEBEDIELA,R518,GROOT-HOEK,TURN RIGHT PROCEED STRAIGHT,TURN RIGHT OLD-POLOKWANE ROAD TO GROBLER STREET(OFF-LOADING ONLY)TURN INTO CHURCH STREET PROCEED TO PICP 'N PAY TAXI RANK(OFF-LOADING AND LOADING).

RETURN JOURNEY VIA THE SAME ROUTE IN REVERSE.

7.1.1.1 Marble Hall (Marblehall) (Origin), Dikgalaopeng (Destination) - MOGANYA07(5201N65100RJ00230791)ROUTE 7

MARBLE-HALL TO DIKGALAUPENG

FROM MARBLE-HALL TAXI RANK,LEEUWFONTEIN,TURN RIGHT,MANAPSANE,MOGANYAKA,REST IN PEACE, MAMPHOKGO,PROCEED TO MOEDING,GA-MATHUNYANE,INTO DIKGALAOPENG TAXI RANK.(OFF-LOADING AND LOADING)

RETURN JOURNEY VIA THE SAME ROUTE IN REVERSE.

- 7.2.) Current List of Routes
- 7.2.1.) Minibus taxi-type service
- 7.2.1.1. Marble Hall (Marblehall) (Origin), Marble Hall (Marblehall) (Destination) MPBRC000116(8201N68201N600041938)From Marble Hall to Mmatilo/Perdesoek.
- 7.2.1.2. Mamphokgo (Greater Marble Hall Rural) (Origin), Groblersdal (Groblersdal) (Destination) -MPBRC000117(8201NY8201NM10041939)From Mamphokgo to Groblersdal
- 7.2.1.3. Marble Hall (Marblehall) (Origin), Denneboom (Pretoria) (Destination) MPBRC000525(8201N61209ZO10042586)From Marble Hall to Denneboom.

1) AOLPLPRE14260 2) CHRIS MOKGOMOGANE 9 8512106035088

- 4) LMPPB19328 Transfer of OL

3) P O Box 89, Boleu, SEKHUKHUNE, 0474 Groblersdal taxi Association
5) 1 x 15 (Seating)
Gazette Number: APRIL2017 (26 Apr 2017)

7.1.) Proposed List of Routes

6)

- 7.1.1.) Minibus taxi-type service
- 7.1.1.1. Groblersdal (Origin) mpbrc00129(81006V10039936)From Groblersdal to Stoffberg.
- 7.1.1.2. Groblersdal (Origin), Groblersdal (Destination) mpbrc00127(81006V81006V00039937)From Groblersdal to Maleoskop.
- 7.1.1.3. Groblersdal (Groblersdal) (Origin), Groblersdal (Groblersdal) (Destination) -MPBRC000241(8201NM8201NM00042101)From Groblersdal to Loskop Dam.
- 7.1.1.4. Groblersdal (Groblersdal) (Origin), Matshiding (Dr J S Moroka Rural) (Destination) -MPBRC000242(8201NM8200UO10042102)From Groblersdal to Matshiding

- 7.1.1.5. Groblersdal (Groblersdal) (Origin), Pietersburg Central (Pietersburg) (Destination) -MPBRC000243(8201NM52090G10042103)From Groblersdal to Polokwane
- 7.1.1.6. Groblersdal (Groblersdal) (Origin), Groblersdal (Groblersdal) (Destination) -MPBRC000244(8201NM8201NM00042104)From Groblersdal to Stoffberg.
- 7.1.1.7. Groblersdal (Groblersdal) (Origin), Groblersdal (Groblersdal) (Destination) -MPBRC000447(8201NM8201NM00042407)From Groblresdal to Monsterlus

1) AOLPLPRE14261	2) DAVID MADIMETJA MOKONYAMA	3) P O BOX 522, Mashashne, CAPRICORN, 0743
2	7406165320088	MASHASHANE MARABA
4) LLPLOLB16760	Transfer of OL	5) 1 x 15 (Seating)
6)		Gazette Number: APRIL2017 (26 Apr 2017)

7.1.) Proposed List of Routes

7.1.1.) Minibus taxi-type service

7.1.1.1. Kalkspruit (Aganang Rural) (Origin), Indian centre Polokwane (Pietersburg) (Destination) -Brclp0770(5208C8520AJY10048518)ROUTE ONE

FORWARD JOURNEY

FROM KALKSPRUIT TAXI RANK, DISTRICT CAPRICORN TO POLOKWANE INDIAN CENTRE TAXI RANK AND POLOKWANE SCORE TAXI RANK VIA: JOIN MATLALA ROAD NEXT TO MARABA BOTTLE STORE, CHRISTIAN, BERZICHT, WASHBANK, LEPOTLAKO, MAGONGOA, MAMADILA, CHEBENG TAXI RANK, MANYAPE, LEJANNA, MADIBA, MAPANGULA, DOORNSPRUIT, PAX, NEWLANDS, VAALKOP, MAKWEYA, SENGATANE, ALONG MATLALA ROAD, RISSIK STREET, PRESIDENT KRUGER STREET INTO POLOKWANE SCORE TAXI RANK AND POLOKWANE INDIAN CENTRE TAXI RANK, DISTRICT CAPRICORN

7.1.1.2. Mohlonong (Aganang Rural) (Origin), Indian centre Polokwane (Pietersburg) (Destination) brclp0772(5208BS520AJY10048520)ROUTE TWO

FORWARD JOURNEY

FROM MOHLONONG TAXI RANK, DISTRICT CAPRICORN TO POLOKWANE INDIAN CENTRE TAXI RANK VIA: MOHLONONG, TLAKALE, MASHASHANE CLINIC, MASHASHANE-MOSHATE, MOSHITO, MAPATENG, SEGWAHLENG, MATLA, KGASHA, BOHLAPA-KOLOBE TAXI RANK, MAUNE, SEBORA, SEKELE TAXI RANK, UTJANE, MANYAPYE, SEKELE TAXI RANK, PERCY FIVEROAD, DIKOLOBENG FARM, LEEUKUIL, PASS WESTERNBURG, RISSIK STREET, KERK STREET TO INDIAN CENTRE TAXI RANK, DISTRICT CAPRICORN

RETURN JOURNEY: VIA THE SAME ROUTES IN REVERSE

7.1.1.3. Mashashane (Aganang Rural) (Origin), Potgietersrus/Mokopane (Destination) brclp0773(520ALR5100OA10048521)ROUTE 3

FORWARD JOURNEY

FROM MASHASHANE TAXI RANK, DISTRICT CAPRICORN TO MOKOPANE (POTGIETERSRUS TAXI RANK) VIA: MOHLONONG TAXI RANK, TLAKALE, MASHASHANE CLINIC, MAUNE, BOHLABAKOLOBE TAXI RANK, KGASHA, MASHASHANE-MOSHATE, MAPATENG, SEGWAHLENG, MATLAPA VILLAGE, PROCEED TO CROSS ROADS, POTTIES PRIDE, TIBANE LODGE, DINAMUNENG, PERCY FIVE, MMALEOKO ROAD, STEILOOP0 ROAD T-JUNCTION, TSHAMAHANTSHE, MABONGWA, MOSHATE, PIETERSBURG- POTGIETERSRUS ROAD TURN RIGHT INTO POTGIETERSRUS TAXI RANK

RETURN JOURNEY: VIA THE SAME ROUTE IN REVERSE

SUBJECT TO THE RESTRICTION THAT PASSENGERS MAY ONLY BE OFFLOADED AT MMALEOKO AND MOSHATE ON THE FORWARD JOURNEY

1) AOLPLPRE14262 2	2 2) SHILAS BUSINESS ENTERPRISE SHILAS BUSINESS ENTERPRISE 5612175672085	3) PO BOX 369, VONGANI, GIYANI, 0930
 4) not available 6) 	New OL	5) 1 x 34 (Seating) Gazette Number: APRIL2017 (26 Apr 2017)

7.1.) Proposed List of Routes

7.1.1.) Organised group

7.1.1.1. Mokopane (Potgietersrus/Mokopane) (Origin), Mokopane (Potgietersrus/Mokopane) (Destination) -WDMM2017042001SCHOLAR(120ANO120ANO00249702)THE CONVEYANCE OF LEARNERS: FROM ZANDKRAAL FARM AND KLIPPOORT SAFARIS SIDE FARM IN MOKOPANE, DISTRICT WATERBERG IN LIMPOPO PROVINCE AT 06H00 AND TRANSPORTING THOSE LEARNERS TO BALTIMORE PRIMARY SCHOOL AT MOKOPANE TOWN, DISTRICT WATERBERG IN LIMPOPO PROVINCE

THE RETURN JOURNEY IS VIA BALTIMORE PRIMARY SCHOOLAT 14H30, PROCEED TO KLIPPOORT SAFARIS SIDE FARM AT 14H50 AND PROCEED STRAIGHT TO ZANDKRAAL FARM AT 16H00.

SUBJECT TO THE CONDITION THAT THE CONVEYANCE OF SUCH A GROUP OF LEARNERS SHALL ONLY BE CONVEYED PROVIDED THAT THE SAME PARTY UNDERTAKES A FORWARD AND RETURN JOURNEYS AS A UNIT IN THE SOLE MUTUAL PURPOSE OF ATTENDING SCHOOL OR EDUCATIONAL ACTIVITIES.

1) AOLPLPRE1426	2 2) SHILAS BUSINESS ENTERPRISE	3) PO BOX 369, VANGANI, GIYANI, 0930
6	2002/100098/23	
not available	New OL	5) 1 x 34 (Seating)
6)		Gazette Number: APRIL2017 (26 Apr 2017)

7.1.) Proposed List of Routes

7.1.1.) Scholar Transport

7.1.1.1. Mokopane (Potgietersrus/Mokopane) (Origin), Mokopane (Potgietersrus/Mokopane) (Destination) -WDMM2017042001SCHOLAR(120ANO120ANO00249702)THE CONVEYANCE OF LEARNERS: FROM ZANDKRAAL FARM AND KLIPPOORT SAFARIS SIDE FARM IN MOKOPANE, DISTRICT WATERBERG IN LIMPOPO PROVINCE AT 06H00 AND TRANSPORTING THOSE LEARNERS TO BALTIMORE PRIMARY SCHOOL AT MOKOPANE TOWN, DISTRICT WATERBERG IN LIMPOPO PROVINCE

THE RETURN JOURNEY IS VIA BALTIMORE PRIMARY SCHOOLAT 14H30, PROCEED TO KLIPPOORT SAFARIS SIDE FARM AT 14H50 AND PROCEED STRAIGHT TO ZANDKRAAL FARM AT 16H00.

SUBJECT TO THE CONDITION THAT THE CONVEYANCE OF SUCH A GROUP OF LEARNERS SHALL ONLY BE CONVEYED PROVIDED THAT THE SAME PARTY UNDERTAKES A FORWARD AND RETURN JOURNEYS AS A UNIT IN THE SOLE MUTUAL PURPOSE OF ATTENDING SCHOOL OR EDUCATIONAL ACTIVITIES.

 AOLPLPRE14264 2) KHUTSISHI JOHANNES SI 	EBELA 3) 769 Zone 3, SESHEGO, CAPRICORN, 0742
6 7906275327089	Seshego/Polokwane Association
4) LLPLOLB6693 Replacement of Vehicle	5) 1 x 22 (Seating)
6)	Gazette Number: APRIL2017 (26 Apr 2017)

7.1.) Proposed List of Routes

7.1.1.) Minibus taxi-type service

7.1.1.1. seshego (Polokwane Rural) (Origin), polokwane pick `n pay taxi rank (Pietersburg) (Destination) -BRCLP1300(520AJW520AJX00047705) SESHEGO/ POLOKWANE TAXI ASSOCIATION.

ROUTE 1.

FORWARD JOURNEY

FROM SESHEGO TOWNSHIP DISTRICT CAPRICORN TO POLOKWANE PICK 'N PAY TAXI RANK, POLOKWANE DISTRICT CAPRICORN VIA: HELEN JOSEPH STREET, RIVER CROSS STREET, HECTOR PETERSON STREET, NGWAKO RAMALEPE, FREEDOM DRIVE, NEW ERA DRIVE, KHENSANI DRIVE, BRAAMFISCHER DRIVE, RE A LEBOGA STREET, ALF MAKALENG STREET, MASHININI,DITLOU DRIVE,OLIVER TAMBO STREET, NELSON MANDELA DRIVE, CHRIS HANI DRIVE, SOLOMON MAHLANGU STREET, SESHEGO HOSPITAL,MADIBA PARK, LEGAE LA BATHO, EXTENSION 44, DISTENENG, LUTHULI PARK, EXTENSION 29, LESEDI PARK, R521, POLOKWANE CITY, VERMUKULIET STREET, LADANNA, WITKLIP STREET, SCHOEMAN STREET, POLOKWANE RING ROUTE, BODENSTEIN STREET, CHURCH STREET, POLOKWANE PICK 'N PAY TAXI RANK.

ROUTE 1.1.

FROM THE INDIAN SHOPPING COMPLEX TAXI RANK, POLOKWANE TO POLOKWANE INTERNATIONAL AIRPORT, SOUTH AFRICAN BREWERY VIA EXCELSIOR STREET, MARKET STREET, LANDDORS MAREE STREET, VELDSPRAAT STREET, OUTSPAN STREET, DE VILLIERS, LANE, DE WET DRIVE, GENERAL DE LA REY,

GENERAL VILJOEN, POTGIETER STREET, DIAZ STREET, MAGAZYN STREET, PIETERSBURG STREET, VANDER STEL STREET, HOSPITAL STREET.

ROUTE 1.2

FROM SESHEGO PLAZA SHOPPING COMPLEX TAXI RANK, DISTRICT CAPRICORN TO MMOTONG WA PEREKISI VILLAGE AT NKOTSANA SHOPPING COMPLEX TAXI RANK VIA NEW ERA ROAD.

RETURN JOURNEY: VIA THE SAME ROUTE IN REVERSE.

SUBJECT TO THE FOLLOWING CONDITIONS: PASSENGERS MAY BE LOADED AND OFFLOADED ALONG THE ENTIRE ROUTE.

1) AOLPLPRE14264 2) Lesiba Jan Ledwaba 7809215407088 9	3) P.O Box 1170, Polokwane, Capricon, 0781
4) not available New OL6)	5) 1 x 15 (Seating) Gazette Number: APRIL2017 (26 Apr 2017)
7.1.) Proposed List of Routes	
7.1.1.) Scholar Transport	
SCHOLAR TIME TABLE MANKWENG TO POLOKWANE CONVEYANCE OF SCHOLARS FROM MANKWENG FROM:- TO	DAY/ EXTRA CLASSES AFTER
7.1.2.) Organised group	
7.1.2.1. polokwane (Origin), polokwane (Destination) - LEDW02 LEDWABA L.J CONVEYANCE OF ORGANISED GROUP OF PASSE MUNICIPALITY TO PLACES WITHIN THE REPUBLIC PARTY WAS PICKED UP IN THE FIRST INTSANCE. SUCH A GROUP OF PASSENGERS SHALL ONLY BE	NGERS FROM NO:- 52 MAKANYE VILLAGE POLOKWANE OF SOUTH AFRICAN RETURN TO THE PLACES WHERE THE SUBJECT TO THE CONDITION THAT THE CONVEYANCE OF CONVEYED PROVIDED THE SAME PARTY UNDERTAKES A THE SOLE MUTUAL PURPOSE OF ATTENDING ONE OR
1) AOLPLPRE14265 2) LESETJA BROWN LEDWABA 6 6704046054087	3) PO BOX 444, GA-LEDWABA, CAPRICORN, 0781
4) not available New OL	5) 1 x 14 (Seating)
6)	Gazette Number: APRIL2017 (26 Apr 2017)

7.1.) Proposed List of Routes

7.1.1.) Scholar Transport

7.1.1.1. Ledwaba/Mosate (Lepelle-Nkumpi Rural) (Origin), Ledwaba/Mosate (Lepelle-Nkumpi Rural) (Destination) - LED 04(12083H12083H00249733)LEDWABA L.B'S SCHOLAR TIME TABLE GA-LEDWABA TO LEBOWAKGOMO CONVEYANCE OF SCHOLARS FROM GA-LEDWABA TO SCHOOLS IN LEBOWAKGOMO. FROM:- AND TO SCHOOLS MORNING AFTERNOON SPORTS DAY/ EXTRA CLASSES AFTER GA-LEDWABA 05H30 15H40 17H30 JACK ELAND 05H40 15H25 16H50 05H50 15H15 15H40 MAKOTSE EUREKA ZONE B 06H10 14H45 15H30 DR DIXON ZONE F 06H20 14H30 16H00 THE ABOVE TIME TABLE IS APPLICABLE ON WEEK DAYS ONLY

- 7.1.2.) Organised group
- 7.1.2.1. Ledwaba/Mosate (Lepelle-Nkumpi Rural) (Origin), Ledwaba/Mosate (Lepelle-Nkumpi Rural) (Destination) LEW 03(12083H12083H00249731)ORGANISED PARTY ROUTE.

LEDWABA L.B CONVEYANCE OF ORGANISED GROUP OF PASSENGERS FROM NO:- STAND NO:- 01 GA-LEDWABA LEPELE NKUMPI MUNICIPALITY TO PLACES WITHIN THE REPUBLIC OF SOUTH AFRICAN RETURN TO THE PLACES WHERE THE PARTY WAS PICKED UP IN THE FIRST INTSANCE. SUBJECT TO THE CONDITION THAT THE CONVEYANCE OF SUCH A GROUP OF PASSENGERS SHALL ONLY BE CONVEYED PROVIDED THE SAME PARTY UNDERTAKES A FORWARD AND RETURN JOURNEYS AS A UNIT IN THE SOLE MUTUAL PURPOSE OF ATTENDING ONE OR MORE OF THE FOLLOWING:-

- WEDDING A
- В. A FUNERAL
- C. RELIGIOUS
- A SPORTS MEETING D
- E. A SCHOOL OR EDUCATIONAL TRIPS
- F. A PICNIC OR ANY SIMILAR KIND OF ORGANISED ENTERTAIMENT OR RECREATION TIME TABLE: AS ANDWHEN REQUIRED

TARIFF AS PER AGREEMENT

1) AOLPLPRE14267 5	2) TSHIDI KENNETH MOLOTO 7605075393081	3) 107 ZONE 5, SESHEGO, CAPRICORN, 0742
4) not available	New OL	5) 1 x 22 (Seating)
6)		Gazette Number: APRIL2017 (26 Apr 2017)
7.1.) Proposed List c	of Routes	
7.1.1.) Organised gr	oup	
moloto63(12 STAND NO POLOKWAI Conveyance Republic of condition tha a forward ar A. A wedo B. A fune	NE MUNICIPALITY e of organized group from House No. 107, S South Africa and return to the place where t at the conveyance of such a group of passed and return journeys as a unit in the sole mutual ding	

- D.
- A sport meeting A school or educational trip Ε.
- F Training
- G. Promotions

4) not available

- Η. A picnic or any kind of organized trip and entertainment or recreation and etc.
- Tariff: as per agreement

1) AOLPLPRE14269 2) K2017104381(SOUTH AFRICA)(PTY)LTD 2017/104381/07 2

New OL

- 3) P.O.BOX3046, JUSTICIA, ENHLAZNI MPUMALANGA, 1289
- 5) 1 x 72 (Seating)

6)

Gazette Number: APRIL2017 (26 Apr 2017)

7.1.) Proposed List of Routes

7.1.1.) Bus-type-service 7.1.1.1. Giyani (Greater Giyani Rural) (Origin), Phalaborwa (Ba-Phalaborwa Rural) (Destination) -MOPK2017(1208KJ1209WQ10249771)ORIGIN: NKAXA CAR WASH (GIYANI) DESTINATION: PHALABORWA DESCRIPTION: CONVEYANCE OF PERSON ON A PARTICULAR BUS ROUTE. FROM NKAXA CAR WASH GIYANI, MOPANI DISTRICT TO PHALABORWA MOPANI DISTRICT VIA GIYANI SHOPPING COMPLEX BUS RANK, THOMO, KHAKHALA, GAWULA, MAHLATHI, NDINDANI, HLOMELA, PHALAUBENI AND PHALABORWA BUS RANK AND BACK TO NKAXA CAR WASH GIYANI. TIME TABLE FORWARD JOURNEY DEPART NKAXA CAR WASH : 06H00 GITANI SHOPPING COMPLEX BUS RANK:06H10 THOMO :06H30 KHAKHALA :07H00 GAWULA :07H30 MAHLATHI :08H00 NDINDANI :08H25 HLOMELA :09H00 PHALAUBENI :09H30 PHALABORWA BUS RANK :10H00 **REVERSE JOURNEY** PHALABORWA BUS RANK :13H00 PHALAUBENI :14H00 HLOMELA :14H30 NDINDANI :15H00 MAHLATHI :15H25 GAWULA :15H55 ·16H25 KHAKHALA THOMO :16H55 GIYANI SHOPPING COMPLEX BUS RANK:17H15 NKAXA CAR WASH ·17H25 1) AOLPLPRE14270 2) NURSE MOTAU 6508160590085 3) PO BOX 82, SOEKMEKAAR, CAPRICORN, 0810 9 Sekgosese Taxi Association 4) LLPLOLB6991 Additional Authority 5) 1 x 15 (Seating) Gazette Number: APRIL2017 (26 Apr 2017) 6) 7.1.) Proposed List of Routes 7.1.1.) Minibus taxi-type service 7.1.1.1. Mamaila (Greater Letaba Rural) (Origin), BOSMAN STREET/ DAIRY MALL TAXI RANK (Destination) -BRCLP09801(520BBI1001XR10224739)ROUTE 7 FORWARD JOURNEY LOADING FROM MAMAILA TAXI RANK, WHOLESALE IN MOPANI DISTRICT PROCEED TO D11 ROAD, JOIN R81 TURN RIGHT, PASS MOOKETSI GARAGE TURN RIGHT INTO R81 PROCEED STRAIGHT FROM R81 INTO THABO MBEKI STREET

STREET IN POLOKWANE, (SUBJECT TO THE CONDITION THAT NO PASSENGERS BE LOADED AND OFF-LOADED AT MOOKETSE GARAGE, SEKGOPO, DIKGALE, MAKOTOPONG, KOTISHING AND POLOKWANE, PROCEED STRAIGHT INTO R101 ROAD PASS MOKOPANE, MOOKGOPONG, BELA-BELA, OFF-LOADING AT HAMMANSKRAAL TAXI RANK PROCEED STRAIGHT TO PRETORIA VIA STORM VOEL ROAD, TURN LEFT INTOC.R SWART HIGHWAY, TURN RIGHT INTO SOUTPANSBERG ROAD INTOBLOED STREET, TURN LEFT INTO ANDRIES STREET AND TURN RIGHT INTO SCHEIDING STREET, OFFLOADING IN BOSMAN TAXI RANK PROCEED IN JEFF MASEMOLA STREET TURN RIGHT INTO ANDRIES STREET, JOIN R21, OFFLOADING IN OAKMOR STATION, OFFLOADING IN MIDRAND, BEN SCHOEMAN HIGHWAY, TURN LEFT INTO JOE SLOVO, OFFLOADING IN NOORD STREET, TURN RIGHT INTO

JEPPE STREET TAXI RANK,NO LOADING IN OAKMOR, MIDRAND,JOHANESBURG AND TURN BACK INTO BEN SCHOEMAN HIGHWAY INTO PRETORIA BOSMAN TAXI RANK. LOADING IN BOSMAN TAXI RANK.

ALTERNATIVE.

LOADING FROM MAMAILA TAXI RANK, WHOLESALE IN MOPANI DISTRICT PROCEED TO D11 ROAD, JOIN R81 TURN

RIGHT, PASS MOOKETSI GARAGE TURN RIGHT INTO R81 PROCEED STRAIGHT FROM R81 INTO THABO MBEKI STREET

IN POLOKWANE, (SUBJECT TO THE CONDITION THAT NO PASSENGERS BE LOADED AND OFF-LOADED AT MOOKETSE GARAGE, SEKGOPO, DIKGALE, MAKOTOPONG, KOTISHING AND POLOKWANE, PROCEED STRAIGHT INTO N1(TOLL ROAD) OFF-RAMP AT HAMMANSKRAAL AND PROCEED TO HAMMANSKRAAL TAXI RANK PROCEED STRAIGHT TO PRETORIA VIA STORM VOEL ROAD, TURN LEFT INTOC.R SWART HIGHWAY, TURN RIGHT INTO SOUTPANSBERG ROAD INTOBLOED STREET, TURN LEFT INTO ANDRIES STREET AND TURN RIGHT INTO SCHEIDING STREET, OFFLOADING IN BOSMA TAXI RANK PROCEED IN JEFF MASEMOLA STREET TURN RIGHT INTO ANDRIES STREET, JOIN R21, OFFLOADING IN OAKMOR STATION, OFFLOADING IN MIDRAND, BEN SCHOEMAN HIGHWAY, TURN LEFT INTO JOE SLOVO, OFFLOADING IN NOORD STREET, TURN RIGHT INTO JEPPE STREET TAXI RANK, NO LOADING IN OAKMOR, MIDRAND, JOHANESBURG AND TURN BACK INTO BEN SCHOEMAN HIGHWAY INTO PRETORIA BOSMAN TAXI RANK. LOADING IN BOSMAN TAXI RANK.

RETURN JOURNEY VIA THE SAME ROUTE IN REVERSE.

7.1.1.2. Soekmekaar (Polokwane Rural) (Origin), ModjadjisklooF (Destination) - BRCLP1306(520AK15100O910047733)ROUTE 1.

FROM SOEKMEKAAR TAXI RANK DISTRICT CAPRICORN TO MODJADJISKLOOF TAXI RANK DISTRICT MOPANI VIA R36, SOEKMEKAAR PROVINCIAL TRAFFIC STATION, GOUD PLAAS, MOOKETSI, BRAND BONTJIES, BOTHA STREET, AND LEFT INTO MODJADJISKLOOF TAXI RANK.

RETURN JOURNEY: VIA THE SAME ROUTE IN REVERSE.

SUBJECT TO THE CONDITION THAT PASSENGERS MAY BE LOADED AND OFFLOADED ALONG THE ROUTE.

7.1.1.3. Mamaila (Polokwane Rural) (Origin), Soekmekaar (Polokwane Rural) (Destination) -BRCLP1307(520AK1520AK200047734)ROUTE 2.

FROM MAMAILA WHOLESALERS TAXI RANK DISTRICT CAPRICORN TO SOEKMEKAAR TAXI RANK DISTRICT CAPRICORN VIA CHABELANG VILLAGE, ITIRELENG VILLAGE, THAKGALANE VILLAGE, MAGISTRATE OFFICE, VIA SEKGOSESE, AND IN TO SOEKMEKAAR TAXI RANK.

RETURN JOURNEY: VIA THE SAME ROUTE IN REVERSE.

SUBJEC TO THE CONDITION THAT PASSENGERS MAY BE LOADED AND OFFLOADED ALONG THE ROUTE.

7.1.1.4. Mamaila (Polokwane Rural) (Origin), Indian centre Polokwane (Pietersburg) (Destination) -BRCLP1308(520AK1520AJY00047735)ROUTE THREE

FORWARD ROUTE

FROM MAMAILA WHOLESALERS TAXI RANK DISTRICT MOPANI TO POLOKWANE ORIENTAL PLAZA TAXI RANK DISTRICT CAPRICORN VIA CHABELANG VILLAGE, ITIRELENG VILLAGE, THAKGALANE VILLAGE, MAGISTRATE OFFICE, VIA SEKGOSESE, AND IN TO SOEKMEKAAR TAXI RANK, INTO R36, NTHABISENG, TURN LEFT TO MOKGANYA, MOKOMENE, RAMATJOWE, BOTLOKWA HEALTH CENTRE, TURN LEFT INTO N1 INTO LANDROS MARE, TURN RIGHT INTO EXCELSIOR, TURN RIGHT INTO ORIENTAL PLAZA. NO LOADING BETWEEN MACHAKA AND MOKOMENE VILLAGES

RETURN ROUTE

FROM ORIENTAL PLAZA TAXI RANK IN POLOKWANE TO MAMAILA WHOLESALERS TAXI RANK. TURN LEFT INTO EXCELSIOR STREET, TURN LEFT INTO MARKET, TURN RIGHT INTO N1, TURN RIGHT INTO MATO TO BOTLOKWA HEALTH CENTRE, THROUGH RAMATJOWE, MOKOMENE, MOKGANYA, TURN RIGHT TO NTHABISENG, TURN LEFT INTO R36, TURN RIGHT INTO SOEKMEKAAR TAXI RANK, SEKGOSESE, MAGISTRATE OFFICE, THAKGALANE VILLAGE, CHABELANG VILLAGE AND MAMAILA WHOLESALERS TAXI RANK. NO LOADING BETWEEN MACHAKA AND MOKOMENE VILLAGES

7.1.1.5. Soekmekaar (Polokwane Rural) (Origin), Louis Trichardt (Destination) - BRCLP1309(520AK15100C310047736)ROUTE 4.

FROM SOEKMEKAAR TAXI RANK DISTRICT CAPRICORN TO MAKHADO ELTIVILLAS SHOPPING COMPLEX TAXI RANK DISTRICT VHEMBE VIA ROAD R36, N1 NORTH, BANDELIERKOP, LALAPANZI HOTEL, ADAMS APPLE HOTEL, MAKHADO TOWN, RISSK STREET, ELTIVILLAS SHOPPING COMPLEX TAXI RANK.

RETURN JOURNEY: VIA THE FORWARD JOURNEY IN REVERSE.

SUBJECT TO THE CONDITION THAT PASSENGERS MAY BE LOADED AND OFFLOADED ALONG THE ROUTE.

7.1.1.6. Mamaila (Polokwane Rural) (Origin), Louis Trichardt (Louis Trichardt) (Destination) -BRCLP1310(520AK252081O10047737)ROUTE 5.

FROM MAMAILA VILLAGE DISTRICT CAPRICORN TO MAKHADO TOWN ELTIVILLAS SHOPPING COMPLEX TAXI RANK DISTRICT VHEMBE VIA SERENI VILLAGE, MASHAMBA VILLAGE, ELIM HOSPITAL, N1 SOUTH INTO MAKHADO TOWN, RISSIK STREET, ELTIVILLAS SHOPPING COMPLEX TAXI RANK.

RETURN JOURNEY: VIA THE FORWARD ROUTE IN REVERSE.

SUBJECT TO THE CONDITION THAT PASSENGERS MAY BE LOADED AND OFFLOADED ALONG THE ROUTE.

7.1.1.7. Mamaila (Polokwane Rural) (Origin), ModjadjisklooF (Destination) - BRCLP1311(520AK25100O910047738)ROUTE 6.

FROM MAMAILA VILLAGE DISTRICT CAPRICORN TO MODJADJISKLOOF TAXI RANK DISTRICT MOPANI VIA SENWAMOKGOPE VILLAGE, LEMONDOKOP VILLAGE, BONGANI, R81, MOOKETSI, R36, BRANDBONTJIES, MODJADJISKLOOF BOTHA STREET, MODJADJISKLOOF TAXI RANK.

RETURN JOURNEY: VIA THE FORWARD ROUTE IN REVERSE.

- 7.2.) Current List of Routes
- 7.2.1.) Minibus taxi-type service
- 7.2.1.1. Soekmekaar (Polokwane Rural) (Origin), ModjadjisklooF (Destination) BRCLP1306(520AK15100O910047733)ROUTE 1.

FROM SOEKMEKAAR TAXI RANK DISTRICT CAPRICORN TO MODJADJISKLOOF TAXI RANK DISTRICT MOPANI VIA R36, SOEKMEKAAR PROVINCIAL TRAFFIC STATION, GOUD PLAAS, MOOKETSI, BRAND BONTJIES, BOTHA STREET, AND LEFT INTO MODJADJISKLOOF TAXI RANK.

RETURN JOURNEY: VIA THE SAME ROUTE IN REVERSE.

SUBJECT TO THE CONDITION THAT PASSENGERS MAY BE LOADED AND OFFLOADED ALONG THE ROUTE.

7.2.1.2. Mamaila (Polokwane Rural) (Origin), Soekmekaar (Polokwane Rural) (Destination) -BRCLP1307(520AK1520AK200047734)ROUTE 2.

FROM MAMAILA WHOLESALERS TAXI RANK DISTRICT CAPRICORN TO SOEKMEKAAR TAXI RANK DISTRICT CAPRICORN VIA CHABELANG VILLAGE, ITIRELENG VILLAGE, THAKGALANE VILLAGE, MAGISTRATE OFFICE, VIA SEKGOSESE, AND IN TO SOEKMEKAAR TAXI RANK.

RETURN JOURNEY: VIA THE SAME ROUTE IN REVERSE.

SUBJEC TO THE CONDITION THAT PASSENGERS MAY BE LOADED AND OFFLOADED ALONG THE ROUTE.

- 7.2.1.3. Mamaila (Polokwane Rural) (Origin), Indian centre Polokwane (Pietersburg) (Destination) -
 - BRCLP1308(520AK1520AJY00047735)ROUTE THREE

FORWARD ROUTE

FROM MAMAILA WHOLESALERS TAXI RANK DISTRICT MOPANI TO POLOKWANE ORIENTAL PLAZA TAXI RANK DISTRICT CAPRICORN VIA CHABELANG VILLAGE, ITIRELENG VILLAGE, THAKGALANE VILLAGE, MAGISTRATE OFFICE, VIA SEKGOSESE, AND IN TO SOEKMEKAAR TAXI RANK, INTO R36, NTHABISENG, TURN LEFT TO MOKGANYA, MOKOMENE, RAMATJOWE, BOTLOKWA HEALTH CENTRE, TURN LEFT INTO N1 INTO LANDROS MARE, TURN RIGHT INTO EXCELSIOR, TURN RIGHT INTO ORIENTAL PLAZA. NO LOADING BETWEEN MACHAKA AND MOKOMENE VILLAGES

RETURN ROUTE

FROM ORIENTAL PLAZA TAXI RANK IN POLOKWANE TO MAMAILA WHOLESALERS TAXI RANK. TURN LEFT INTO EXCELSIOR STREET, TURN LEFT INTO MARKET, TURN RIGHT INTO N1, TURN RIGHT INTO MATO TO

BOTLOKWA HEALTH CENTRE, THROUGH RAMATJOWE, MOKOMENE, MOKGANYA, TURN RIGHT TO NTHABISENG, TURN LEFT INTO R36, TURN RIGHT INTO SOEKMEKAAR TAXI RANK, SEKGOSESE, MAGISTRATE OFFICE, THAKGALANE VILLAGE, CHABELANG VILLAGE AND MAMAILA WHOLESALERS TAXI RANK. NO LOADING BETWEEN MACHAKA AND MOKOMENE VILLAGES

7.2.1.4. Soekmekaar (Polokwane Rural) (Origin), Louis Trichardt (Destination) - BRCLP1309(520AK15100C310047736)ROUTE 4.

FROM SOEKMEKAAR TAXI RANK DISTRICT CAPRICORN TO MAKHADO ELTIVILLAS SHOPPING COMPLEX TAXI RANK DISTRICT VHEMBE VIA ROAD R36, N1 NORTH, BANDELIERKOP, LALAPANZI HOTEL, ADAMS APPLE HOTEL, MAKHADO TOWN, RISSK STREET, ELTIVILLAS SHOPPING COMPLEX TAXI RANK.

RETURN JOURNEY: VIA THE FORWARD JOURNEY IN REVERSE.

SUBJECT TO THE CONDITION THAT PASSENGERS MAY BE LOADED AND OFFLOADED ALONG THE ROUTE.

7.2.1.5. Mamaila (Polokwane Rural) (Origin), Louis Trichardt (Louis Trichardt) (Destination) -BRCLP1310(520AK252081O10047737)ROUTE 5.

FROM MAMAILA VILLAGE DISTRICT CAPRICORN TO MAKHADO TOWN ELTIVILLAS SHOPPING COMPLEX TAXI RANK DISTRICT VHEMBE VIA SERENI VILLAGE, MASHAMBA VILLAGE, ELIM HOSPITAL, N1 SOUTH INTO MAKHADO TOWN, RISSIK STREET, ELTIVILLAS SHOPPING COMPLEX TAXI RANK.

RETURN JOURNEY: VIA THE FORWARD ROUTE IN REVERSE.

SUBJECT TO THE CONDITION THAT PASSENGERS MAY BE LOADED AND OFFLOADED ALONG THE ROUTE.

7.2.1.6. Mamaila (Polokwane Rural) (Origin), ModjadjisklooF (Destination) - BRCLP1311(520AK25100O910047738)ROUTE 6.

FROM MAMAILA VILLAGE DISTRICT CAPRICORN TO MODJADJISKLOOF TAXI RANK DISTRICT MOPANI VIA SENWAMOKGOPE VILLAGE, LEMONDOKOP VILLAGE, BONGANI, R81, MOOKETSI, R36, BRANDBONTJIES, MODJADJISKLOOF BOTHA STREET, MODJADJISKLOOF TAXI RANK.

RETURN JOURNEY: VIA THE FORWARD ROUTE IN REVERSE.

1) AOLPLPRE14272 2) SB MAGAGULA 6301215472081	3) P O BOX 249, GROBLERSDAL, GROBLERSDAL,
2	0470 Groblersdal taxi Association
4) LLPLOLB28213 Amendment of Route	5) 1 x 15 (Seating)
6)	Gazette Number: APRIL2017 (26 Apr 2017)

7.1.) Proposed List of Routes

7.1.1.) Minibus taxi-type service

- 7.1.1.1. Groblersdal (Origin) mpbrc00129(81006V10039936)From Groblersdal to Stoffberg.
- 7.1.1.2. Groblersdal (Origin), Groblersdal (Destination) mpbrc00127(81006V81006V00039937)From Groblersdal to Maleoskop.
- 7.1.1.3. Groblersdal (Groblersdal) (Origin), Groblersdal (Groblersdal) (Destination) -MPBRC000241(8201NM8201NM00042101)From Groblersdal to Loskop Dam.
- 7.1.1.4. Groblersdal (Groblersdal) (Origin), Matshiding (Dr J S Moroka Rural) (Destination) -MPBRC000242(8201NM8200UO10042102)From Groblersdal to Matshiding
- 7.1.1.5. Groblersdal (Groblersdal) (Origin), Pietersburg Central (Pietersburg) (Destination) -MPBRC000243(8201NM52090G10042103)From Groblersdal to Polokwane
- 7.1.1.6. Groblersdal (Groblersdal) (Origin), Groblersdal (Groblersdal) (Destination) -MPBRC000244(8201NM8201NM00042104)From Groblersdal to Stoffberg.
- 7.1.1.7. Groblersdal (Groblersdal) (Origin), Groblersdal (Groblersdal) (Destination) -MPBRC000447(8201NM8201NM00042407)From Groblresdal to Monsterlus
- 7.1.1.8. Groblersdal (Groblersdal) (Origin), PARK CITY MAIN TAXI RANK (Johannesburg) (Destination) -BRCL010112(5201NM1000Z710179487)ROUTE 1

FORWARD JOURNEY

FROM GROBLERSDAL TAXI RANK TO BENONI, OAKMORE, PRETORIA(BOSMAN STATION), AND PROCEED TO JOHANNESBURG PARK CITY TAXI RANK.

ALTERNATIVE ROUTE

FROM GROBLERSDAL TAXI RANK, TO PRETORIA(BOSMAN STATION), AND PROCEED TO JOHANNESBURG PARK CITY TAXI RANK.

RETURN JOURNEY VIA THE SAME ROUTE IN REVERSE.

7.1.1.9. Groblersdal (Origin), Witbank (Destination) - BRCLP0010019(51006V8100MX10179488)ROUTE 2

FORWARD JOURNEY

FROM GROBLERSDAL TAXI RANK TO WITBANK TAXI RANK.

RETURN JOURNEY VIA THE SAME ROUTE IN REVERSE

7.1.1.1 Groblersdal (Origin), Kwaggafontein (Thembisile Rural) (Destination) - BRCLP909823(51006V8200UG10179489)ROUTE 10

FORWARD JOURNEY

FROM GROBLERSDAL TAXI RANK TO MATSHIDING, DENNILTON AND PROCEED TO KWAGGAFONTEIN TAXI RANK.

RETURN JOURNEY VIA THE SAME RPOUTE IN REVERSE

7.1.1.1 Groblersdal (Origin), Burgersfort (Greater Tubatse Rural) (Destination) -BRCLP10168804(51006V52093C10179491)ROUTE 11

FORWARD JOURNEY.

FROM GROBLERSDAL TAXI RANK TO STOFBERG, STEELPOORT, AND PROCEED TO BURGERSFORD TAXI RANK.

RETURN JOURNEY VIA THE SAME ROUTE IN REVERSE.

7.1.1.1 Groblersdal (Origin), Jane Furse (Makhuduthamaga Rural) (Destination) -BRCLP0050031(51006V52095E10179492)ROUTE 5

FORWARD JOURNEY

FROM GROBLERSDAL TAXI RANK TO MOTETEMA, TAFELKOP, MONSTERLUS, JANE FURSE, VLEISBOOM, PHOKWANE, AND PROCEED TO JANE FURSE TAXI RANK.

RETURN JOURNEY VIA THE SAME ROUTE IN REVERSE

7.1.1.1 Groblersdal (Origin), Siyabuswa (Dr J S Moroka Rural) (Destination) - BRCLP099009(51006V8201MS10179493)ROUTE 9

FORWARD JOURNEY

FROM GROBLERSDAL TAXI RANK TO MARBLE HALL AND PROCEED TO SEYABUSWA TAXI RANK.

RETURN JOURNEY VIA THE SAME ROUTE IN REVERSE.

7.1.1.1 Groblersdal (Origin), Middelburg (Middelburg - MP) (Destination) - BRCLP0020022(51006V82026810179494)ROUTE 3

FORWARD JOURNEY

FROM GROBLERSDAL TAXI RANK TO MIDDELBURG TAXI RANK.

RETURN JOURNEY VIA THE SAME ROUTE IN REVERSE.

7.1.1.1 Groblersdal (Origin), Tsimanyane (Greater Marble Hall Rural) (Destination) -BRCLP00778(51006V52097O10179500)ROUTE 7

FORWARD JOURNEY

FROM GROBLERSDAL TAXI RANK TO LEGOLANENG, TSIMANYANA, VAALBANK, MABITSI, MMOTWANENG AND PROCEED TO TSIMANYANE TAXI RANK.

ALTERNATIVE ROUTE.

FROM GROBLERSDAL TAXI RANK TO RAMOGWERANE, SERITHING, MOHLALAOTWANA AND PROCEED TO TSIMANYANE TAXI RANK.

RETURN JOURNEY VIA THE SAME ROUTE IN REVERSE.

7.1.1.1 Groblersdal (Origin), ZAAIPLAAS (Destination) - BRCLP0022440(51006V5100PH00179501)ROUTE 6

FORWARD JOURNEY

FRON GROBLERSDAL TAXI RANK TO MOTETEMA, MONSTERLUS, MAKHOPHENG, AND PROCEED TO ZAAIPLAAS TAXI RANK.

RETURN JOURNEY VIA THE SAME ROUTE IN REVERSE.

7.1.1.1 Groblersdal (Origin), Leeufontein (Greater Marble Hall Rural) (Destination) -BRCLP118184(51006V5201NT10179505)ROUTE 8

FORWARD JOURNEY

FROM GROBLERSDAL TAXI RANK TO MOGANYAKA, AND PROCEED TO LEEUFONTEIN TAXI RANK

RETURN JOURNEY VIA THE SAME ROUTE IN REVERSE

7.1.1.1 Groblersdal (Origin), Pick 'n Pay Taxi Rank (Destination) - BRCLP00400311(51006V5100PI10179512)ROUTE 4

FORWARD JOURNEY

FROM GROBLERSDAL TAXI RANK TO LEEUWFONTEIN, APEL, LEBOWAKGOMO AND PROCEED TO POLOKWANE PICK'N PAY TAXI RANK.

RETURN JOURNEY VIA THE SAME ROUTE IN REVERSE.

SUBJECT TO THE CONDITION THAT NO PASSENGERS MAY BE LOADED AND OFF-LOADED ALONG THE ENTIRE ROUTE.

7.1.1.1 Groblersdal (Origin), Stofberg (Destination) - BRCLP1927261(51006V5100PJ00179513)ROUTE 12

FORWARD JOURNEY

FROM GROBLERSDAL TAXI RANK TO MALEOSKOP, AND PROCEED TO STOFBERG TAXI RANK.

RETURN JOURNEY VIA THE SAME ROUTE IN REVERSE.

- 7.2.) Current List of Routes
- 7.2.1.) Minibus taxi-type service
- 7.2.1.1. Groblersdal (Origin) mpbrc00129(81006V10039936)From Groblersdal to Stoffberg.
- 7.2.1.2. Groblersdal (Origin), Groblersdal (Destination) mpbrc00127(81006V81006V00039937)From Groblersdal to Maleoskop.
- 7.2.1.3. Groblersdal (Groblersdal) (Origin), Groblersdal (Groblersdal) (Destination) -MPBRC000241(8201NM8201NM00042101)From Groblersdal to Loskop Dam.
- 7.2.1.4. Groblersdal (Groblersdal) (Origin), Matshiding (Dr J S Moroka Rural) (Destination) -MPBRC000242(8201NM8200UO10042102)From Groblersdal to Matshiding
- 7.2.1.5. Groblersdal (Groblersdal) (Origin), Pietersburg Central (Pietersburg) (Destination) -MPBRC000243(8201NM52090G10042103)From Groblersdal to Polokwane
- 7.2.1.6. Groblersdal (Groblersdal) (Origin), Groblersdal (Groblersdal) (Destination) -MPBRC000244(8201NM8201NM00042104)From Groblersdal to Stoffberg.
- 7.2.1.7. Groblersdal (Groblersdal) (Origin), Groblersdal (Groblersdal) (Destination) -

MPBRC000447(8201NM8201NM00042407)From GrobIresdal to Monsterlus

1) AOL 6	PLPRE14272	2) RISIMATI SIMON KHOSA 5311235445083	3) PO BOX 147, V	ONGANI, MAKHADO, 0930
4) not a 6)	vailable	New OL	5) 1 x 14 (Seating) Gazette Number:	APRIL2017 (26 Apr 2017)
,	oposed List o Scholar Tran			
7.1.1.1.	SCHOLAR(SCHOOLS / 05H20,MAR		OF SCHOLARS FRO AT 04H55,MBOKOTA T 05H40,RIBUNGWA	M ELIM WATERVAAL TO TIYANI A AT 05H00,CHAVANI 05H10,BUNGENI
	15H10,MAR 15H45,MAH	FROM KULANI PRIMARY SCHOOL AT 15H HOLENI SECONDARY SCHOOL AT 15H2 IATLANI AT 15H50,MARHOLENI CROSS A TO BUNGENI AT 16H00,CHAVANI AT 16H	0,AKANI HIGH SCH0 ND TURN LEFT TO	DOL AT 15H30,RIBUNGWANI AT GIYANI MAKHADO ROAD R578 THEN
7.1.2.)	Organised gr	oup		
7.1.2.1.	ORGANISE WITHIN MA AFRICA AN CONVEYAN RETURN JO FOLLOWING	s Trichardt Rural) (Origin), Tiyani (Louis Tric D(120AG5120AG500249816)ORGANISED KHADO MUNICIPALITY IN VHEMBE DIS D RETURN TO WHERE THE PARTY WAS ICE OF SUCH GROUP OF PASSENGERS DURNEY WITH SOLE MUTUAL PURPOSE G:SPORTS,WEDDING,CHURCH,FUNERAI IMENT RECREATION.	- CONVEYANCE OF TRICT TO PLACES \ PICKED,SUBJECT SHALL ONLY BE CO OF ATTENDING ON	ORGANISED GROUP FROM ANY POINT WITHIN THE REPUBLIC OF SOUTH TO THE CONDITION THAT THE DNVEYED IF THEY TAKE FOWARD AND IE OR MORE OF THE
1) AOL 1	PLPRE14273	2) SB MAGAGULA 6301215472081		GROBLERSDAL, GROBLERSDAL, all taxi Association
1	PLPRE14273 PB114218	2) SB MAGAGULA 6301215472081 Amendment of Route	0470 Groblersda 5) 1 x 14 (Seating)	
1 4) LMP 6) 7.1.) Pr		Amendment of Route	0470 Groblersda 5) 1 x 14 (Seating)	I taxi Association
1 4) LMP 6) 7.1.) Pr 7.1.1.)	PB114218 oposed List o Minibus taxi-t	Amendment of Route	0470 Groblersda 5) 1 x 14 (Seating) Gazette Number:	al taxi Association APRIL2017 (26 Apr 2017)
1 4) LMP 6) 7.1.) Pr 7.1.1.) 7.1.1.1.	PB114218 roposed List o Minibus taxi-t Groblersdal	Amendment of Route of Routes type service (Origin) - mpbrc00129(81006V10039936)Fr	0470 Groblersda 5) 1 x 14 (Seating) Gazette Number:	al taxi Association APRIL2017 (26 Apr 2017)
1 4) LMP 6) 7.1.) Pr 7.1.1.) 7.1.1.1. 7.1.1.2.	PB114218 roposed List o Minibus taxi-1 Groblersdal Groblersdal Groblersdal	Amendment of Route of Routes type service (Origin) - mpbrc00129(81006V10039936)Fr	0470 Groblersda 5) 1 x 14 (Seating) Gazette Number: om Groblersdal to St 0127(81006V81006V sdal) (Destination) -	al taxi Association APRIL2017 (26 Apr 2017) offberg. /00039937)From Groblersdal to Maleoskop.
1 4) LMP 6) 7.1.) Pr 7.1.1.) 7.1.1.1. 7.1.1.2. 7.1.1.3.	PB114218 roposed List o Minibus taxi-1 Groblersdal Groblersdal MPBRC000 Groblersdal	Amendment of Route of Routes type service (Origin) - mpbrc00129(81006V10039936)Fr (Origin), Groblersdal (Destination) - mpbrc0 (Groblersdal) (Origin), Groblersdal (Groblersdal)	0470 Groblersda 5) 1 x 14 (Seating) Gazette Number: om Groblersdal to St 0127(81006V81006V sdal) (Destination) - ersdal to Loskop Dar loroka Rural) (Destin	al taxi Association APRIL2017 (26 Apr 2017) offberg. /00039937)From Groblersdal to Maleoskop. n.
1 4) LMP 6) 7.1.) Pr 7.1.1.) 7.1.1.1. 7.1.1.2. 7.1.1.3. 7.1.1.4.	PB114218 roposed List o Minibus taxi-1 Groblersdal Groblersdal MPBRC000 Groblersdal MPBRC000	Amendment of Route of Routes type service (Origin) - mpbrc00129(81006V10039936)Fr (Origin), Groblersdal (Destination) - mpbrc0 (Groblersdal) (Origin), Groblersdal (Grobler 241(8201NM8201NM00042101)From Grobl (Groblersdal) (Origin), Matshiding (Dr J S M	0470 Groblersda 5) 1 x 14 (Seating) Gazette Number: om Groblersdal to Si 0127(81006V81006V sdal) (Destination) - ersdal to Loskop Dar loroka Rural) (Destin ersdal to Matshiding Pietersburg) (Destina	al taxi Association APRIL2017 (26 Apr 2017) offberg. /00039937)From Groblersdal to Maleoskop. n. ation) -
1 4) LMP 6) 7.1.) Pr 7.1.1.) 7.1.1.1. 7.1.1.2. 7.1.1.3. 7.1.1.4. 7.1.1.5.	PB114218 oposed List o Minibus taxi-t Groblersdal Groblersdal MPBRC000 Groblersdal MPBRC000 Groblersdal MPBRC000	Amendment of Route of Routes type service (Origin) - mpbrc00129(81006V10039936)Fr (Origin), Groblersdal (Destination) - mpbrc0 (Groblersdal) (Origin), Groblersdal (Groblers 241(8201NM8201NM00042101)From Grobl (Groblersdal) (Origin), Matshiding (Dr J S M 242(8201NM8200UO10042102)From Grobl (Groblersdal) (Origin), Pietersburg Central (0470 Groblersda 5) 1 x 14 (Seating) Gazette Number: om Groblersdal to St 0127(81006V81006V sdal) (Destination) - ersdal to Loskop Dar loroka Rural) (Destin ersdal to Matshiding Pietersburg) (Destina ersdal to Polokwane sdal) (Destination) -	al taxi Association APRIL2017 (26 Apr 2017) offberg. /00039937)From Groblersdal to Maleoskop. n. ation) -
1 4) LMP 6) 7.1.) Pr 7.1.1.) 7.1.1.1. 7.1.1.2. 7.1.1.3. 7.1.1.4. 7.1.1.5. 7.1.1.6.	PB114218 oposed List o Minibus taxi-1 Groblersdal Groblersdal MPBRC000 Groblersdal MPBRC000 Groblersdal MPBRC000 Groblersdal MPBRC000 Groblersdal	Amendment of Route of Routes type service (Origin) - mpbrc00129(81006V10039936)Fr (Origin), Groblersdal (Destination) - mpbrc0 (Groblersdal) (Origin), Groblersdal (Groblers 241(8201NM8201NM00042101)From Grobl (Groblersdal) (Origin), Matshiding (Dr J S M 242(8201NM8200UO10042102)From Grobl (Groblersdal) (Origin), Pietersburg Central (243(8201NM52090G10042103)From Groble (Groblersdal) (Origin), Groblersdal (Groblersdal)	0470 Groblersda 5) 1 x 14 (Seating) Gazette Number: om Groblersdal to St 0127(81006V81006V sdal) (Destination) - ersdal to Loskop Dar loroka Rural) (Destina ersdal to Matshiding Pietersburg) (Destina ersdal to Polokwane sdal) (Destination) - ersdal to Stoffberg. sdal) (Destination) -	al taxi Association APRIL2017 (26 Apr 2017) offberg. /00039937)From Groblersdal to Maleoskop. n. ation) -
1 4) LMP 6) 7.1.) Pr 7.1.1.) 7.1.1.1. 7.1.1.2. 7.1.1.3. 7.1.1.4. 7.1.1.5. 7.1.1.6. 7.1.1.7.	PB114218 roposed List of Minibus taxi-1 Groblersdal Groblersdal MPBRC000 Groblersdal MPBRC000 Groblersdal MPBRC000 Groblersdal MPBRC000 Groblersdal MPBRC000	Amendment of Route of Routes type service (Origin) - mpbrc00129(81006V10039936)Fr (Origin), Groblersdal (Destination) - mpbrc0 (Groblersdal) (Origin), Groblersdal (Groblers 241(8201NM8201NM00042101)From Grobl (Groblersdal) (Origin), Matshiding (Dr J S M 242(8201NM8200UO10042102)From Grobl (Groblersdal) (Origin), Pietersburg Central (243(8201NM52090G10042103)From Groble (Groblersdal) (Origin), Groblersdal (Groblers 244(8201NM8201NM00042104)From Groble (Groblersdal) (Origin), Groblersdal (Groblers	0470 Groblersda 5) 1 x 14 (Seating) Gazette Number: om Groblersdal to St 0127(81006V81006V sdal) (Destination) - ersdal to Loskop Dar loroka Rural) (Destination) ersdal to Matshiding Pietersburg) (Destination) ersdal to Polokwane sdal) (Destination) - ersdal to Stoffberg. sdal) (Destination) - resdal to Monsterlus	al taxi Association APRIL2017 (26 Apr 2017) offberg. /00039937)From Groblersdal to Maleoskop. m. ation) -

FROM GROBLERSDAL TAXI RANK TO BENONI, OAKMORE, PRETORIA(BOSMAN STATION), AND PROCEED TO JOHANNESBURG PARK CITY TAXI RANK.

ALTERNATIVE ROUTE

FROM GROBLERSDAL TAXI RANK, TO PRETORIA(BOSMAN STATION), AND PROCEED TO JOHANNESBURG PARK CITY TAXI RANK.

RETURN JOURNEY VIA THE SAME ROUTE IN REVERSE.

7.1.1.9. Groblersdal (Origin), Witbank (Destination) - BRCLP0010019(51006V8100MX10179488)ROUTE 2

FORWARD JOURNEY

FROM GROBLERSDAL TAXI RANK TO WITBANK TAXI RANK.

RETURN JOURNEY VIA THE SAME ROUTE IN REVERSE

7.1.1.1 Groblersdal (Origin), Kwaggafontein (Thembisile Rural) (Destination) - BRCLP909823(51006V8200UG10179489)ROUTE 10

FORWARD JOURNEY

FROM GROBLERSDAL TAXI RANK TO MATSHIDING, DENNILTON AND PROCEED TO KWAGGAFONTEIN TAXI RANK.

RETURN JOURNEY VIA THE SAME RPOUTE IN REVERSE

7.1.1.1 Groblersdal (Origin), Burgersfort (Greater Tubatse Rural) (Destination) -BRCLP10168804(51006V52093C10179491)ROUTE 11

FORWARD JOURNEY.

FROM GROBLERSDAL TAXI RANK TO STOFBERG, STEELPOORT, AND PROCEED TO BURGERSFORD TAXI RANK.

RETURN JOURNEY VIA THE SAME ROUTE IN REVERSE.

7.1.1.1 Groblersdal (Origin), Jane Furse (Makhuduthamaga Rural) (Destination) -BRCLP0050031(51006V52095E10179492)ROUTE 5

FORWARD JOURNEY

FROM GROBLERSDAL TAXI RANK TO MOTETEMA, TAFELKOP, MONSTERLUS, JANE FURSE, VLEISBOOM, PHOKWANE, AND PROCEED TO JANE FURSE TAXI RANK.

RETURN JOURNEY VIA THE SAME ROUTE IN REVERSE

7.1.1.1 Groblersdal (Origin), Siyabuswa (Dr J S Moroka Rural) (Destination) - BRCLP099009(51006V8201MS10179493)ROUTE 9

FORWARD JOURNEY

FROM GROBLERSDAL TAXI RANK TO MARBLE HALL AND PROCEED TO SEYABUSWA TAXI RANK.

RETURN JOURNEY VIA THE SAME ROUTE IN REVERSE.

7.1.1.1 Groblersdal (Origin), Middelburg (Middelburg - MP) (Destination) - BRCLP0020022(51006V82026810179494)ROUTE 3

FORWARD JOURNEY

FROM GROBLERSDAL TAXI RANK TO MIDDELBURG TAXI RANK.

RETURN JOURNEY VIA THE SAME ROUTE IN REVERSE.

7.1.1.1 Groblersdal (Origin), Tsimanyane (Greater Marble Hall Rural) (Destination) -BRCLP00778(51006V52097O10179500)ROUTE 7

FORWARD JOURNEY

FROM GROBLERSDAL TAXI RANK TO LEGOLANENG, TSIMANYANA, VAALBANK, MABITSI, MMOTWANENG AND PROCEED TO TSIMANYANE TAXI RANK.

ALTERNATIVE ROUTE.

FROM GROBLERSDAL TAXI RANK TO RAMOGWERANE, SERITHING, MOHLALAOTWANA AND PROCEED TO TSIMANYANE TAXI RANK.

RETURN JOURNEY VIA THE SAME ROUTE IN REVERSE.

7.1.1.1 Groblersdal (Origin), ZAAIPLAAS (Destination) - BRCLP0022440(51006V5100PH00179501)ROUTE 6

FORWARD JOURNEY

FRON GROBLERSDAL TAXI RANK TO MOTETEMA, MONSTERLUS, MAKHOPHENG, AND PROCEED TO ZAAIPLAAS TAXI RANK.

RETURN JOURNEY VIA THE SAME ROUTE IN REVERSE.

7.1.1.1 Groblersdal (Origin), Leeufontein (Greater Marble Hall Rural) (Destination) -BRCLP118184(51006V5201NT10179505)ROUTE 8

FORWARD JOURNEY

FROM GROBLERSDAL TAXI RANK TO MOGANYAKA, AND PROCEED TO LEEUFONTEIN TAXI RANK

RETURN JOURNEY VIA THE SAME ROUTE IN REVERSE

7.1.1.1 Groblersdal (Origin), Pick 'n Pay Taxi Rank (Destination) - BRCLP00400311(51006V5100PI10179512)ROUTE 4

FORWARD JOURNEY

FROM GROBLERSDAL TAXI RANK TO LEEUWFONTEIN, APEL, LEBOWAKGOMO AND PROCEED TO POLOKWANE PICK'N PAY TAXI RANK.

RETURN JOURNEY VIA THE SAME ROUTE IN REVERSE.

SUBJECT TO THE CONDITION THAT NO PASSENGERS MAY BE LOADED AND OFF-LOADED ALONG THE ENTIRE ROUTE.

7.1.1.1 Groblersdal (Origin), Stofberg (Destination) - BRCLP1927261(51006V5100PJ00179513)ROUTE 12

FORWARD JOURNEY

FROM GROBLERSDAL TAXI RANK TO MALEOSKOP, AND PROCEED TO STOFBERG TAXI RANK.

RETURN JOURNEY VIA THE SAME ROUTE IN REVERSE.

- 7.2.) Current List of Routes
- 7.2.1.) Minibus taxi-type service
- 7.2.1.1. Groblersdal (Origin) mpbrc00129(81006V10039936)From Groblersdal to Stoffberg.
- 7.2.1.2. Groblersdal (Origin), Groblersdal (Destination) mpbrc00127(81006V81006V00039937)From Groblersdal to Maleoskop.
- 7.2.1.3. Groblersdal (Groblersdal) (Origin), Groblersdal (Groblersdal) (Destination) -MPBRC000241(8201NM8201NM00042101)From Groblersdal to Loskop Dam.
- 7.2.1.4. Groblersdal (Groblersdal) (Origin), Matshiding (Dr J S Moroka Rural) (Destination) -MPBRC000242(8201NM8200UO10042102)From Groblersdal to Matshiding
- 7.2.1.5. Groblersdal (Groblersdal) (Origin), Pietersburg Central (Pietersburg) (Destination) -MPBRC000243(8201NM52090G10042103)From Groblersdal to Polokwane
- 7.2.1.6. Groblersdal (Groblersdal) (Origin), Groblersdal (Groblersdal) (Destination) -MPBRC000244(8201NM8201NM00042104)From Groblersdal to Stoffberg.
- 7.2.1.7. Groblersdal (Groblersdal) (Origin), Groblersdal (Groblersdal) (Destination) -

MPBRC000447(8201NM8201NM00042407)From GrobIresdal to Monsterlus

- 1) AOLPLPRE14273
 2) RISIMATI SIMON KHOSA
 3) PO BOX 147, VONGANI, MAKHADO, 0930

 6
 5311235445083
 5) 1 x 14 (Seating)

 6)
 Gazette Number: APRIL2017 (26 Apr 2017)
- 7.1.) Proposed List of Routes
- 7.1.1.) Scholar Transport
- 7.1.1.1. Elim (Louis Trichardt Rural) (Origin), Tiyani (Louis Trichardt Rural) (Destination) KHOSA RS SCHOLAR GROUP(120B3S120AG500249834)CONVEYANCE OF SCHOLARS FROM ELIM WATERVAAL TO TIYANI SCHOOLS AT 04H45 THEN PROCEED TO SHIRLEY AT 04H55,MBOKOTA AT 05H00,CHAVANI 05H10,BUNGENI 05H20,MARHOLENI CROSS AT 05H30,MAHATLANI AT 05H40,RIBUNGWANI 05H50,AKANI HIGH SCHOOL AT 06H00,MARHOLENI SECONDARY SCHOOL AT 06H10 ,TIYANI SECONDARY SCHOOL AT 06H20,KULANI PRIMARY SCHOOL AT 06H30. RETURN - FROM KULANI PRIMARY SCHOOL AT 15H00 THEN PROCEED TO TIYANI SECONDARY SCHOOL AT 15H10,MARHOLENI SECONDARY SCHOOL AT 15H20,AKANI HIGH SCHOOL AT 15H30,RIBUNGWANI AT 15H45,MAHATLANI AT 15H50,MARHOLENI CROSS AND TURN LEFT TO GIYANI MAKHADO ROAD R578 THEN PROCEED TO BUNGENI AT 16H00,CHAVANI AT 16H05,MBHOKOTA AT 16H20,ELIM WATERVAAL AT 16H30.
- 7.1.2.) Organised group
- 7.1.2.1. Tiyani (Louis Trichardt Rural) (Origin), Tiyani (Louis Trichardt Rural) (Destination) KHOSA RISIMATI(120AG5120AG500249832)ORGANISED - CONVEYANCE OF ORGANISED GROUP FROM ANY POINT WITHIN MAKHADO MUNICIPALITY IN VHEMBE DISTRICT TO PLACES WITHIN THE REPUBLIC OF SOUTH AFRICA AND RETURN TO WHERE THE PARTY WAS PICKED,SUBJECT TO THE CONDITION THAT THE CONVEYANCE OF SUCH GROUP OF PASSENGERS SHALL ONLY BE CONVEYED IF THEY TAKE FOWARD AND RETURN JOURNEY WITH SOLE MUTUAL PURPOSE OF ATTENDING ONE OR MORE OF THE FOLLOWING:SPORTS,WEDDING,CHURCH,FUNERALS,SCHOOL TRIPS AND ANY KIND OF ORGANISED ENTERTAINMENT RECREATION.

This gazette is also available free online at www.gpwonline.co.za

Printed by and obtainable from the Government Printer, Bosman Street, Private Bag X85, Pretoria, 0001 Contact Centre Tel: 012-748 6200. eMail: info.egazette@gpw.gov.za Publications: Tel: (012) 748 6053, 748 6061, 748 6065