

IMPORTANT NOTICE:

THE GOVERNMENT PRINTING WORKS WILL NOT BE HELD RESPONSIBLE FOR ANY ERRORS THAT MIGHT OCCUR DUE TO THE SUBMISSION OF INCOMPLETE / INCORRECT / ILLEGIBLE COPY.

NO FUTURE QUERIES WILL BE HANDLED IN CONNECTION WITH THE ABOVE.

Contents

	No.
Transport, Department of	
Applications concerning Operating Licences	
East London – G201703	3
Johannesburg – GPGTSHW816	
Johannesburg – GPGWR283 and GPGWR284	

Page

APPLICATIONS CONCERNING OPERATING LICENCES

Particulars in respect of applications concerning operating licences and permits (as submitted to the respective Provincial Regulatory Entities/Operating Licensing Boards or the National Public Transport Regulator) indicating, firstly, the reference number, and then—

- (a) the name of the applicant;
- (b) the place where the applicant conducts his/her/its business or wishes to conduct such business, as well as his/her/its postal address;
- (c) the nature of the application, that is whether it is an application for-
 - (i) the granting of an operating licence;
 - (ii) the granting of additional authority;
 - (iii) the amendment of a route;
 - (iv) the amendment of a time-table;
 - (v) the amendment of tariffs;
 - (vi) the transfer of an operating licence or permit;
 - (vii) the change of the name of the undertaking concerned;
 - (viii) an additional vehicle with existing authorisation; or,
 - (ix) the conversion of a permit to an operating licence (conversion from radius/area based permit to route specific operating licence in case of a minibus taxi-type or scheduled service);

as well as, in the case of an application contemplated in (ii) to (ix)-

- (x) the number of the operating licence or permit concerned.
- (d) the number and type of the vehicle or vehicles, including the passenger carrying capacity of the vehicle or vehicles involved in the application;
- (e) the nature of the public transport or proposed public transport; and
- (f) the points between or the route or routes along or the area or areas within which the public transport is conducted or the proposed public transport is to be conducted,

where any of (a) to (f) above are applicable, are published below in terms of section 59 of the National Land Transport Act, 2009 (Act No. 5 of 2009).

In terms of regulation 17 (4) of the National Land Transport Regulations, 2009, written representations supporting or opposing these applications must be lodged by hand with, or sent by registered post, electronic mail (e-mail) or fax to, the Provincial Regulatory Entity/Operating Licensing Board concerned/Public Transport Regulatory Entity, in quadruplicate and lodged by hand with, or sent by registered post, e-mail or fax to, the applicant at his/her/its advertised address [see (b) above], in single copy, within 21 (twenty-one) days from the date of this publication.

AANSOEKE AANGAANDE BEDRYFSLISENSIES

Besonderhede ten opsigte van aansoeke om bedryfslisensies en permitte (soos by die onderskeie Provinsiale Reguleringsentiteite/Bedryfslisensierade of die Nasionale Openbare Vervoerreguleerder), met aanduiding van, eerstens die verwysingsnommer, en dan-

- (a) die naam van die aansoeker;
- (b) die plek waar die aansoeker sy/haar besigheid dryf of wil dryf, asook sy/haar posadres;
- (c) die aard van die aansoek, dit wil sê of dit 'n aansoek is om-
 - (i) die toestaan van 'n bedryfslisensie;
 - (ii) die toestaan van bykomende magtiging;
 - (iii) die wysiging van 'n roete;
 - (iv) die wysiging van 'n tydtafel;
 - (v) die wysiging van tariewe;
 - (vi) die oordrag van 'n bedryfslisensie of permit;
 - (vii) die verandering van die naam van die betrokke onderneming;
 - (viii) 'n bykomende voertuig met bestaande magtiging; of
 - (ix) die omskakeling van 'n permit in 'n bedryfslisensie (omskakeling van radius/gebiedgebaseerde permit na roetespesifieke bedryfslisensie in die geval van 'n minibus taxitipe of geskeduleerde diens);

asook in die geval van 'n aansoek in (ii) tot (ix) bedoel-

- (x) die nommer van die betrokke bedryfslisensie of permit;
- (d) die getal en tipe voertuig of voertuie, met inbegrip van die passasierdravermoë van die voertuig of voertuie wat by die aansoek betrokke is;
- (e) die aard van die openbare vervoer of voorgenome openbare vervoer; en,
- (f) die punte waartussen, die roete of roetes waaroor, of die gebied of geiede waarbinne die openbare vervoer of voorgestelde openbare vervoer onderneem word of staan te word,

waar enige van (a) tot (f) hierbo van toepassing is, word ingevolge artikel 59 van die Wet op Nasionale Landvervoer, 2009 (Wet No. 5 van 2009), hieronder gepubliseer.

Ingevolge regulasie 17 (4) van die Nasionale Landvervoerregulasies, 2009, moet skriftelike vertoë ter ondersteuning of bestryding van hierdie aansoeke, binne 21 (een-en-twintig) dae vanaf die datum van hierdie publikasie, in viervoud, óf per hand ingedien word by, óf per geregistreerde pos gestuur word aan, die betrokke Provinsiale Reguleringsentiteit/Bedryfslisensieraad of die Nasionale Openbare Vervoerreguleerder en in enkelvoud óf per hand ingedien word óf per geregistreerde pos gestuur word aan die aansoeker by sy gepubliseerde adres [kyk (b) hierbo]. Address to which representations must be submitted: The Secretary, Local Road Transportation Board, Private Bag X9009, East London, 5200, and the respective applicant.

Adres waarheen vertoë gerig moet word: Die Sekretaris, Plaaslike Padvervoerraad, Privaat Sak X9009, Oos-Londen, 5200, en die betrokke applikant.

Full particulars in respect of each application are open to inspection at the Local Road Transportation Board's office.

Volle besonderhede ten opsigte van elke aansoek lê ter insae by die Plaaslike Padvervoerraad se kantoor.

G201703 ANNEXURE BIKITA

- King Williams Town (Origin), King Williams Town (Destination) ecbrcad198(31009P31009P00045028)From authorized King Williams Town Rank to any designated Taxi Stop/Rank within King Williams Town and return.
- 2. King Williams Town (Origin), King Williams Town (Destination) ecbrcad199(31009P31009P00045029)From authorized King Williams Town Rank to Ndakana, Peelton, Skobeni, Rhamyiba, Luphondweni, Cwengcwe, Kwamxhalanga, Mxhalanga, Zinyoka, Kwanyande, Balazi, Ethembeni, Liefeld, Nkqantosi, Debe Nek, Gubevu, Bulembu, Kwaqwele, Mamata, Handasi, Masingata, Pirrie, Modaka, Zigodlo, Bonke, Godidi, Kwajubisa, Zimbaba, Mtyolo, Kwalini, Rhayi, Noncampa, Gwaba, Gxwalane, Bhele, Qaga, Masele, Qugqwala, Tyata, Kalana, Tamarha, Dolomba, Zalarha, Mtati, Dubu, Zwelitsha, Machibini, Mimosa Park, Welcome Wood, Gwili-Gwili, Qongqotha, Gwethu, Twecu, Mlakalaka, Phakamisa, Breidbach, Mount Coke and Ndileka return.
- 3. King Williams Town (Origin), Berlin (East London) (Destination) ecbrcad200(31009P3204K500045030)From authorized King Williams Town Rank, along N2 to Berlin Rank and return.
- King Williams Town (Origin), Border Technikon (East London) (Destination) ecbrcad201(31009P320AFK00045031)From authorized King Williams Town Rank, along N2 to Border Technikon, Berlin and return.
- 5. King Williams Town (Origin), Mdantsane (East London) (Destination) ecbrcad203(31009P3204IW00045033)From authorized King Williams Town Rank, along R102 to authorized Mdantsane Rank and return.
- King Williams Town (Origin), East London Taxi Rank (Destination) ecbrcad204(31009P30012M00045034)From authorized King Williams Town Rank along N2 to authorized East London Rank and return.
- 7. King Williams Town (Origin), Bisho (Destination) ecbrcad206(31009P3100NQ00045037)From authorized King Williams Town Rank, along Maitland Road into R63 to authorized Bisho Rank and return.
- 8. King Williams Town (Origin), Stutterheim (Destination) ecbrcad210(31009P3100KA10045042)From authorized King Williams Town Rank, along R346 to join N6, continue to authorized Stutterheim Rank and return.
- King Williams Town (Origin), Whittlesea/Sada (Destination) ecbrcad211(31009P3100MO10045044)From authorized King Williams Town Rank, along R346 to join N6, continue via Stutterheim and Cathcart, turn left into R345 to authorized Whittlesea Rank and return.
- King Williams Town (Origin), Queenstown Taxi Rank (Destination) ecbrcad213(31009P30012K10045046)From authorized King Williams Town Rank, along R346 to join N6, continue via Stutterheim and Cathcart to authorized Queenstown Rank and return.
- King Williams Town (Origin), Queenstown Taxi Rank (Destination) ecbrcad214(31009P30012K10045048)From authorized King Williams Town Rank, along R346 to join N6, continue via Stutterheim and Cathcart, turn left into R345 to Whittlesea, along R67 to authorized Queenstown Rank and return.
- 12. King Williams Town (Origin), Butterworth (Destination) ecbrcad215(31009P31002F10045049)From authorized King Williams Town Rank, along R63 to Komga, along N2 to authorized Butterworth Rank and return.
- King Williams Town (Origin), Keiskammahoek (Amahlati Rural) (Destination) ecbrcad216(31009P3203WN10045050)From authorized King Williams Town Rank, along R63, turn off to authorized Keiskammahoek Rank and return.
- 14. King Williams Town (Origin), Alice (Destination) ecbrcad217(31009P31000B10045051)From authorized King Williams Town Rank, along R63 to authorized Alice Rank and return.
- King Williams Town (Origin), Middeldrift (Middeldrift) (Destination) ecbrcad219(31009P3204EF10045053)From authorized King Williams Town Rank, along R63 to Middledrift and return.
- King Williams Town (Origin), Peddie (Destination) ecbrcad220(31009P3100GP10045055)From authorized King Williams Town Rank, along N2 to authorized Peddie Rank and return.
- 17. King Williams Town (Origin), Port Elizabeth (Destination) ecbrcad222(31009P3100NP10045057)From authorized King Williams Town Rank, along N2 via Grahamstown to authorized Port Elizabeth Rank and return.
- King Williams Town (Origin), Cape Town Taxi Rank(Cape Town) (Destination) ecbrcad223(31009P4000WB10045058)From authorized King Williams Town Rank, along N2 via Port Elizabeth, George, Riversdale and Somerset West to authorized Cape Town Rank and return.
- King Williams Town (Origin), Cape Town Taxi Rank(Cape Town) (Destination) ecbrcad224(31009P4000WB10045059)From authorized King Williams Town Rank, join R63, continue along R63 via Fort Beaufort, Cookhouse and Somerset East to N9, along N9 to Aberdeen, along R61 to Beaufort West, along N1 through Laingsburg and Paarl to authorized Cape Town Rank and return.
- King Williams Town (Origin), Welkom (Destination) ecbrcad226(31009P7100MF10045061)From authorized King Williams Town Rank, along R346 to join N6, along the N6 to Bloemfontein, join R30 to authorized Welkom Rank and return.
- King Williams Town (Origin), Carletonville (Destination) ecbrcad228(31009P11002P10045063)From authorized King Williams Town Rank, along R346 to join N6, along the N6 to Bloemfontein, join R30 to Klerksdorp, join N12 to Potchefstroom, turn right to authorized Carletonville Rank and return.

- 22. King Williams Town (Origin), Johannesburg Taxi Rank (Destination) ecbrcad231(31009P1000Z310045066)From authorized King Williams Town Rank, along R346 to join N6, along the N6 to Bloemfontein, join R30 to Klerksdorp, join N12 to Potchefstroom, turn right to Carletonville, then right to authorized Johannesburg Rank and return.
- 23. King Williams Town (Origin), Johannesburg Taxi Rank (Destination) ecbrcad233(31009P1000Z310045068)From authorized King Williams Town Rank, along R346 to Stutterheim, along N6 to Bloemfontein, join N1 via Kroonstad to authorized Johannesburg Rank and return.
- 24. King Williams Town (Origin), Durban Taxi Rank (Destination) ecbrcad237(31009P20018410045072)From authorized King Williams Town Rank, along R63 via Komga to join N2, along N2 authorized Durban Rank and return.
- 25. King Williams Town (Origin), Secunda (Highveld Ridge) (Destination) ecbrcad229(31009P12059J10047709)From authorized King Williams Town Rank, along R346 to join N6, along the N6 to Bloemfontein, join R30 to Klerksdorp, join N12 to Potchefstroom, turn right to Carletonville and Johannesburg, join N3 to authorized Secunda Rank and return.
- 26. King Williams Town Taxi Rank (Origin), Standerton NU (Lekwa Rural) (Destination) ecbrcad580(30012U8203DL10148567)From authorized King William's Town along R346 towards Stutterheim, join N6 towards Queenstown, Jamestown, Alwal North, Rouxville turn right towards Zastron, Wepennar, turn right towards Hobhouse, turn right towards Ladybrandt, Forriesburg, Chlocolan, Bethlehem, join N3 towards Wadden, Vrede, Standarton to Secunda authorised rank and return the same direction (off-loading without loading en route both directions).

1) AOECALB135107 2) MAJOLANDILE WELCOME HLWEMPU 5606066590083 3) THYHUSHA LOCATION, KING WILLIAMS TOWN,5600 Bisho King Taxi Association 4) New OL 5) 1 x 15 (Seating) 6) Gazette Number: G201703 7.1.) Proposed List of Routes – ANNEXURE BIKITA 7.1.1.) Minibus taxi-type service

1) AOECALB135304 2) WM HOZA 5704035790080 3) P.O. Box 3335, KING WILLIAMS TOWN, 5600 Bisho King Taxi Association 4) New OL 5) 1 x 13 (Seating) 6) Bisho King Taxi Association Box 2035, King Williams Town, 5600 Gazette Number: G201703 7.1.) Proposed List of Routes - ANNEXURE BIKITA

7.1.1.) Minibus taxi-type service

1) AOECALB135370 2) M S FIGLAN 6809176000089 3) 6946 SWEET WATERS, KING WILLIAM'S TOWN, 5600 Bisho King Taxi Association 4) New OL 5) 1 x 15 (Seating) 6) Gazette Number: G201703

7.1.) Proposed List of Routes - ANNEXURE BIKITA

7.1.1.) Minibus taxi-type service

1) AOECALB135419 2) S NASI 8305295796085 3) PO BOX 1597, KEI ROAD, KEI ROAD, 4920 Bisho King Taxi Association 4) New OL 5) 1 x 11 (Seating) 6) Bisho King Taxi Association Box 2035, King Williams Town, 5600 Gazette Number: G201703 7.1.) Proposed List of Routes – ANNEXURE BIKITA

7.1.1.) Minibus taxi-type service

1) AOECALB135420 2) NOKUBONGA CHRISTIAN 8408121053083 3) 1769 ZONE 7. ZWELITSHA, 5608 Bisho King Taxi Association 4) New OL 5) 1 x 15 (Seating) 6) Bisho King Taxi Association Box 2035, King Williams Town, 5600 Gazette Number: G201703 7.1.) Proposed List of Routes - ANNEXURE BIKITA

7.1.1.) Minibus taxi-type service

1) AOECALB135726 2) Ntabelanga Sydney Sowazi 6108155851087 3) PO Box 3479, King William's Town, 5600 Bisho King Taxi Association 4) New OL 5) 1 x 15 (Seating) 6) Gazette Number: G201703

7.1.) Proposed List of Routes - ANNEXURE BIKITA

7.1.1.) Minibus taxi-type service

1) AOECALB135754 2) B WILLIE 6507135438081 3) 8052, Sweetwaters, KING WILLIAMS TOWN, 5600 Bisho King Taxi Association 4) New OL 5) 1 x 13 (Seating) 6) Gazette Number: G201703 7.1.) Proposed List of Routes - ANNEXURE BIKITA

7.1.1.) Minibus taxi-type service

ANNEXURE BTTA

- Butterworth (Origin), Siwalala Taxi Rank (Destination) ecbrcad098(31002F30014I10044839)From authorized 1. Butterworth Rank, along N2 to authorized Umtata Rank and return.
- Butterworth (Origin), Ngqeleni (Destination) ecbrcad099(31002F3100F710044840)From authorized Butterworth Rank, 2. along N2 to Umtata, along R61, turn right to Ngqeleni and return.
- Butterworth (Origin), Nqamakwe (Destination) ecbrcad094(31002F3100FQ00044831)From authorized Butterworth 3. Rank, along N2, join R409 to Ngamakwe and return.
- 4. Butterworth (Origin), Mazeppa Bay (Destination) - ecbrcad095(31002F3100NR00044836)From authorized Butterworth Rank, along N2, turn right at Ibika Junction via Tafalofefe to Mazeppa Bay and return.
- 5. Butterworth (Origin), Durban Taxi Rank (Destination) - ecbrcad0928(31002F20018410207953)From Butterworth taxi rank via Idutywa join N2 proceed to Umtata drop and pickup, Tsolo, Qumbu, Mt. Frere drop and pickup, proceed to Mt Ayliff,Kokstad,drop and pickup,proceed to Harding,PortSherpstone,drop and pickup or along R61 via Port St. Johns, Lusikisiki, Flagstaff, Bizana, drop and pickup proceed to Port Edward, or along R56 via Umzimkhulu, Ixopo, Richmond, drop and pickup, proceed to Pietermaritzburg, drop and pickup, join N3 to Durban and return on the same route

- 6. Butterworth (Origin), Johannesburg Taxi Rank (Destination) ecbrcad0929(31002F1000Z310207956)From Butterworth taxi rank via Idutywa join R408 towards Engcobo join R61 via Cofimvaba, Queenstown drop and pickup proceed to N6 via Jamestown, aliwal North, drop and pickup proceed to Rouxville, Smithfield, Reddensburg,Bloemfonterin drop and pickup join N1 via Kroonstad or join R30 via Bramfort, Theunissen, Virginia, Welkom, drop and pickup proceed to
- 7. Odendaalsrus, Bothaville, Orkney, Klerksdorp drop and pickup proceed to Ventersdorp drop and pickup proceed to Derby, Rustenburg, drop and pickup proceed to join R510 towards Northham join N12 Potchstroom take R26 via Zastron, Wepener, Hobhouse, join N8 towards LadyBrand via Bethlehem join N8 towards Ladybrand, via Bethlehem join R417 towards Warden along N3 join R103 towards Vrede join R546 via Standerton, Secunda join N17 or along N2 via Umtata, Mt.Frere, Kokstad, join R617 via Franklin, Underberg, Bulweni join N3 via Howick, Mooi Rver, Escourt, Van Reneen, Harrismith, Warden, villiers, or joinR393 towards Elliot via Barkly east alon R58 turn off R392 towards Sterkspruit join R726 towards Sterkspruit join R726 towards N1 join N5 via Winburg, Senekal to Johannesburg and return on the same route.
- Butterworth (Origin), Kentani (Destination) ecbrcad093(31002F31009G00044830)From authorized Butterworth Rank, along unmarked road to Kentani Rank and return.
- 9. Butterworth (Origin), Tsomo (Destination) ecbrcad100(31002F3100L210044842)From authorized Butterworth Rank, along N2, join R409 via Nqamakwe to Tsomo and return.
- 10. Butterworth (Origin), Engcobo (Destination) ecbrcad101(31002F31005D10044843)From Butterworth Rank, along N2, right along R409 via Ngqamakwe, Tsomo, join R61 to Engcobo and return.
- 11. Butterworth (Origin), King Williams Town Taxi Rank (Destination) ecbrcad103(31002F30012U10044846)From authorized Butterworth Rank, along N2 to Komga, along R63 via Kei Road to authorized King Williams Town Rank and return.
- 12. Butterworth (Origin), East London Taxi Rank (Destination) ecbrcad104(31002F30012M10044848)From authorized Butterworth Rank, along N2, join Northeast Expressway to authorized East London Rank and return.
- 13. Butterworth (Origin), Port Elizabeth (Destination) ecbrcad105(31002F3100NP10044850)From authorized Butterworth Rank, along N2 to East London, join R72 via Port Alfred, join N2 to authorized Port Elizabeth Rank and return.
- 14. Butterworth (Origin), Port Elizabeth (Destination) ecbrcad106(31002F3100NP10044851)From authorized Butterworth Rank, along N2 to Komga, join R63 to King Williams Town, join N2 to authorized Port Elizabeth Rank and return.
- Butterworth (Origin), Graaff-Reinet (Destination) ecbrcad107(31002F31006B10044853)From authorized Butterworth Rank, along N2 to Komga, join R63 via King Williams Town Somerset East, join R75 to N9, along N9 to authorized Graaff-Reinet Rank and return.
- Butterworth (Origin), Cape Town Taxi Rank(Cape Town) (Destination) ecbrcad108(31002F4000WB10044854)From authorized Butterworth Rank, along N2 to East London, join R72 via Port Alfred, join N2 via Port Elizabeth and Somerset West to authorized Cape Town Rank and return.
- 17. Butterworth (Origin), Cape Town Taxi Rank(Cape Town) (Destination) ecbrcad109(31002F4000WB10044855)From authorized Butterworth Rank, along N2 to Komga, join R63 via King Williams Town and Somerset East, join R75 to N9, along N9 to Aberdeen, along R61 to Beaufort West, along N1 through Laingsburg and Paarl to authorized Cape Town Rank and return.
- Butterworth (Origin), Bloemfontein (Destination) ecbrcad110(31002F71001G10044856)From Butterworth Rank, along N2, right along R409 via Nqamakwe, join R61 to Engcobo, along R50 to Elliot, along R58 via Barkly East, right along R392, R393, then R726 via Zastron, join R26 and R702 via Dewetsdorp to authorized Bloemfontein Rank and return.
- Butterworth (Origin), Johannesburg Taxi Rank (Destination) ecbrcad114(31002F1000Z310044864)From authorized Butterworth Rank, join R409 via Nqamakwe to R61, along R61, join N6 via Queenstown, join N1 bypassing Bloemfontein via Kroonstad to authorized Johannesburg Rank and return.
- 20. Butterworth (Origin), Johannesburg Taxi Rank (Destination) ecbrcad115(31002F1000Z310044866)From authorized Butterworth Rank, join R409 via Nqamakwe to R61, along R61, join N6 to Bloemfontein, join R30 to Klerksdorp, join N12 to Potchefstroom, turn right to Carletonville, then right to authorized Johannesburg Rank and return.
- Butterworth (Origin), Johannesburg Taxi Rank (Destination) ecbrcad116(31002F1000Z310044872)From authorized Butterworth Rank, along N2 through Mount Frere, join R56 to Kokstad, then along R617 via Franklin and Edendale towards Pietermaritzburg, join N3 via Howick, join R34, then R26 via Frankfort to Heilbron, along R57 via Sasolburg to authorized Johannesburg Rank and return.
- 22. Butterworth (Origin), Port St. Johns (Destination) ecbrcad117(31002F3100NS10044878)From authorized Butterworth Rank, along N2 to Umtata, along R61 to Libode and Port St Johns and return.
- Butterworth (Origin), Durban Taxi Rank (Destination) ecbrcad118(31002F20018410044879)From authorized Butterworth Rank, along N2 to authorized Durban Rank and return.
- Butterworth (Origin), Durban Taxi Rank (Destination) ecbrcad119(31002F20018410044881)From authorized Butterworth Rank, along N2 through Mount Frere, join R56 to Kokstad, turn back to N2, join R56 via Umzimkulu and Richmond to Pietermaritzburg, join N3 to authorized Durban Rank and return.
- Butterworth (Origin), Mnquma Rural (Destination) ecbrcad092a(31002F3100DZ00162693)From authorized Butterworth Rank to Locations within 15 km, as well as to Msobomvu, Cuba, Ibika, Ndabakazi, Mission Location and Zagwityi and return.

- 26. Butterworth (Origin), Cape Town Taxi Rank(Cape Town) (Destination) ecbrcad0924(31002F4000WB10201454)From Butterworth Taxi Rank join N2 via East London, join R72 via Port Alfred, Alendria, or take R63 via Komga, Bisho, King William's Town, Peddie, Grahamstown, Port Elizabeth, Humansdorp, Plettenbergbay, Knysna, Wilderness, George, Mosselbay, Albertina, Riversdale, Heidelberg, Swellendam, Riversonderend, Caledon, Botrivier, Grabouw, Strand, Somerset West, Khayelitsha, or via Hermanus along R320 or along N2 join R60 via Ashton, Robertson, Worcester, or along R43 via Villersdorp, or towards Alice, Fort Beautfort, Adelaide, Bedford, Cookhouse, Somerset East, Pearston, Graaff-Reinet, join N9 towards Aberdeen, join R61 via Beaufort West, join N1 via Laingsburg, Touws River, Worcester, Paarl, Bellville, or towards Ndabakazi Junction, join R409 via Ngqamakwe, Tsomo, join R61 via Queenstown, Tarkastad, Cradock, join N10 take R61 and join N9 towards Graaff-Reinet to Cape Town and return either way on the same route.
- 27. Butterworth (Origin), Durban Taxi Rank (Destination) ecbrcad0925(31002F20018410201455)From Butterworth Taxi Rank via Idutywa join N2 via Mthatha, Tsolo, Qumbu, Mount Frere, Mount Ayliff, Kokstad, Harding, Port Shepstone, or along R61 via Port st Johns, Lusikisiki, Flagstaff, Bizana, Port Edward, or along R56 via UMzimkhulu, Ixopo, Richmond, Pietermaritzburg, join N3 to Durban and return either way on the same route.
- 28. Butterworth (Origin), Johannesburg Taxi Rank (Destination) ecbrcad0926(31002F1000Z310201456)From Butterworth Taxi Rank via Idutywa, join R408 towards Ngcobo, join R61 via Cofimvaba, Queenstown, join N6 via Jamestown, Aliwal North, Rouxville, Smithfield, Reddersburg, Bloemfontein, join N1 via Kroonstad, or join R30 via Braamfort, Theunissen, Virginia, Welkom, Odendaalsrus, Bothaville, Orkney, Klerksdorp, Ventersdorp, Derby, Rustenburg, join R510 towards, Northam, join N12 or via Potchefstroom, take R26 via Zastron, Wepener, Hobhouse, join N8 towards Ladybrand, via Bethlehem, join R714 towards Warden, along N3 join R103 towards Vrede, join R546 via Standerton, Secunda, join N17 or along N2 via Mthatha, Mount Frere, Kokstad, join R105 via Franklin, Underberg, Bullwer, join N3 via Honick, Mooi River, Escourt, Van Renen, Harrismith, Warden, Villiers, or join R393 towards Elliot, via Barkly East, Along R58 turn off R392 towards Sterkspruit, join R726 towards N1 join N5 via Winburg, Senekal to Johannesburg and return either on the same route.
- 29. Butterworth (Origin), Bellville taxi rank (Destination) ecbrcad0927(31002F4000S610207952)From Butterworth taxi rank join N2 via East London drop and pickup, proceed and join R72 via Port Alfred drop and pickup proceed to Alexandria or take R63 via Komga, Bisho, King Williamstown, Peddie, Grahamstown, drop and pickup proceed to Port Elizabeth drop and pickup proceed to Humansdorp, Plettenburgbay drop and pickup proceed to Knysna, Wilderness, George drop and pickup, Mosselbay drop and pickup proceed to Albertina, Riversondered, Caledon, Botrivier, Grabowdrp[amd [ocli [rpceed to Strand ,Somerset West,Khayelitsha drop and pickup via Hermanus along R320 or along N2 join R60 via Ashton,Robertson,Worcester, or alongR43 via Villiersdorp, or towards Alice, FortBeaufort,Adelaide Bedford, Cookhouse, Somerset East, drop and pickup proceed to Pearson, GraafReinet drop and pickup, proceed or join N9 towards Aberdeen, join R61 via Beaufort West, join N1 via Lainsburg, TouwsRiver, Worcester, Paarl drop and pickup, proceed to Belville drop and pickup and return on the same route

1) AOECALB135138 2) SAMKELO MAHOBE 8609235621083 3) P.O. BOX 110, BUTTERWORTH, 4960 Butterworth Taxi Association 4) New OL 5) 1 x 14 (Seating) 6) Butterworth Taxi Association Box 190, Butterworth, 4960 Gazette Number: G201703 7.1.) Proposed List of Routes – ANNEXURE BTTA

7.1.1.) Minibus taxi-type service

1) AOECALB135139 2) Songezo Mgweba 7610235556080 3) 1216 Mcubakazi Township, BUTTERWORTH, 4960 Butterworth Taxi Association 4) New OL 5) 1 x 21 (Seating) 6) Butterworth Taxi Association Box 190, Butterworth, 4960 Gazette Number: G201703 7.1.) Proposed List of Routes – ANNEXURE BTTA

7.1.1.) Minibus taxi-type service

1) AOECALB135185 2) SONWABILE MNYAZI 8610015816083 3) P.O. BOX 1263, BUTTERWORTH, 4960 Butterworth Taxi Association 4) New OL 5) 1 x 15 (Seating) 6) Gazette Number: G201703

7.1.) Proposed List of Routes - ANNEXURE BTTA

7.1.1.) Minibus taxi-type service

1) AOECALB135267 2) KNJ Mbhem 8401065644082 3) PO BOX 168, IDUTYWA, IDUTYWA, 5000 Butterworth Taxi Association 4) New OL 5) 1 x 13 (Seating) 6) Gazette Number: G201703 7.1.) Proposed List of Routes - ANNEXURE BTTA

7.1.1.) Minibus taxi-type service

1) AOECALB135268 2) KNJ Mbhem 8401065644082 3) PO BOX 168, IDUTYWA, IDUTYWA, 5000 Butterworth Taxi Association 4) New OL 5) 1 x 15 (Seating) 6) Gazette Number: G201703

7.1.) Proposed List of Routes - ANNEXURE BTTA

7.1.1.) Minibus taxi-type service

1) AOECALB135665 2) NOBUHLE TANA 7405061273086 3) NO. 81 ZITULELE TOWNSHIP, BUTTERWORTH, 4960 Butterworth Taxi Association 4) New OL 5) 1 x 15 (Seating) 6) Gazette Number: G201703

7.1.) Proposed List of Routes - ANNEXURE BTTA

7.1.1.) Minibus taxi-type service

1) AOECALB135667 2) KWANELE ZAULA 8205205577080 3) 1982 GUBA TOWNSHIP, BUTTERWORTH, 4960 Butterworth Taxi Association 4) New OL 5) 1 x 15 (Seating) 6) Gazette Number: G201703

7.1.) Proposed List of Routes - ANNEXURE BTTA

7.1.1.) Minibus taxi-type service

1) AOECALB135724 2) SIMTHANDILE XALISA 86042455720873) P.O. BOX 32, NDABAKAZI, NDABAKAZI, 4962 Butterworth Taxi Association 4) New OL 5) 1 x 13 (Seating) 6) Gazette Number: G201703 7.1.) Proposed List of Routes - ANNEXURE BTTA

7.1.1.) Minibus taxi-type service

- 1) AOECALB136027 2) Lundi Douglas Jozana 6308286069084 3) P.O. Box 236, BUTTERWORTH, 4960 Butterworth Taxi Association
- 4) New OL 5) 1 x 13 (Seating) 6) Gazette Number: G201703 7.1.) Proposed List of Routes - ANNEXURE BTTA
- 7.1.1.) Minibus taxi-type service

1) AOECALB136028 2) Lundi Douglas Jozana 6308286069084 3) P.O. Box 236, BUTTERWORTH, 4960 Butterworth Taxi Association 4) New OL 5) 1 x 13 (Seating) 6) Gazette Number: G201703

7.1.) Proposed List of Routes - ANNEXURE BTTA

7.1.1.) Minibus taxi-type service

ANNEXURE BTUTA

- Butterworth (Origin), Mnquma Rural (Destination) ecbrcad092a(31002F3100DZ00162693)From authorized Butterworth 1. Rank to Locations within 15 km, as well as to Msobomvu, Cuba, Ibika, Ndabakazi, Mission Location and Zagwityi and return.
- Butterworth (Origin), Cape Town Taxi Rank(Cape Town) (Destination) ecbrcad0920(31002F4000WB10201448)From 2. Butterworth Taxi Rank join N2 via East London, join R72 via Port Alfred, Alexandria, or take R63 via Komga, Bisho join N2 via Port King William's Town, Peddie, Grahamstown, Port Elizabeth, Humansdorp, Plettenbergbay, Knysna, Wilderness, George, Mosselbay, Albertina, Riversdale, Heidelberg, Swellendam, Riversonderend, Caledon, Botrivier, Grabouw, Strand, Somerset West, Khayelitsha, or via Hermanus along R320 or along N2 join R60 via Ashton, Robertson, Worcester, or along R43 via Villersdorp, or towards Alice, Fort Beautfort, Adelaide, Bedford, Cookhouse, Somerset East, Pearston, Graaff-Reinet, join N9 towards Aberdeen, join R61 towards Beaufort West, join N1 via Laingsburg, Touws River, Worcester, Paarl, Bellville, or along N2 via Peddie, Grahamstown, or at Ndabakazi Junction, join R409 via Ngqamakhwe, Tsomo, join R61 via Queenstown, Tarkastard, Cradock, join N10 take R61 and join N9 towards Graaff-Reinet to Cape Town Taxi Rank and return either way on the same routes.
- Butterworth (Origin), Durban Taxi Rank (Destination) ecbrcad0922(31002F20018410201452)From Butterworth Taxi 3. Rank via Idutywa join N2 via Umtata, Tsolo, Qumbu, Mount Frere, Mount Aliff, Kokstad, Harding, Port Shepstone, or along R61 via Port st Johns, Lusikisiki, Flagstaff, Bizana, Port Edward, or along via, Umzikhulu, Ixopo, Richmond, Pietermaritzburg, join N3 to Durban and either way on the same way.
- Butterworth (Origin), Johannesburg Taxi Rank (Destination) ecbrcad0923(31002F1000Z310201453)From Butterworth 4. Taxi Rank via Idutywa, join R408 towards Ngcobo, join R61 via Cofimvaba, Queenstown, join N6 via Jamestown, Aliwal North, Rouxville, Smithfield, Reddersburg, Bloemfontein, join N1 via Kronstad, or join R721 via Parys, join R500 via Fouchville, Carletonville, join N12 or join R30 via Bramfort, Theunnissen, Virginia, Welkom, Odendaalsrus, Bothaville, Orkney, Klerksdorp, Ventersdorp, Derby, Rustenburg, join R510 towards Northam, join N12 or via Potchefstroom or via Rouxville along R26 via Zastron, Wepener, Hobhouse, join N8 towards Ladybrand, via Bethlehem, join R714 towards Warden, along N3 join R103 towards Vrede, join R546 via Standerton, Secunda, join N17 or along N2 via Mthatha, Mount Frere, Kokstad, join R617 via Franklin, Underberg, Bulwer, join N3 via Howick, Mooi River, Escourt, Van Renen, Harrismith, Warden, Villiers, or join R393 towards, Elliot, via Barkly East, along R58 turn off R392 towards Sterkspruit, join R726 towards N1 join N5 via Winburg, Senekal to Johannesburg and return either way on the same route
- 5. Butterworth (Origin), Kentani (Destination) - ecbrcad093(31002F31009G00044830)From authorized Butterworth Rank, along unmarked road to Kentani Rank and return.
- Butterworth (Origin), Ngamakwe (Destination) ecbrcad094(31002F3100FQ00044831)From authorized Butterworth 6. Rank, along N2, join R409 to Ngamakwe and return.
- 7. Butterworth (Origin), Idutywa (Destination) - ecbrcad096(31002F31008B10044837)From authorized Butterworth Rank, along N2 to Idutywa Rank and return.
- Butterworth (Origin), Willowvale (Destination) ecbrcad097(31002F3100MS10044838)From authorized Butterworth 8. Rank, along N2 to Idutywa, along unmarked road Willowvale Rank and return.
- Butterworth (Origin), Siwalala Taxi Rank (Destination) ecbrcad098(31002F30014I10044839)From authorized 9 Butterworth Rank, along N2 to authorized Umtata Rank and return.
- 10. Butterworth (Origin), Tsomo (Destination) - ecbrcad100(31002F3100L210044842)From authorized Butterworth Rank, along N2, join R409 via Nqamakwe to Tsomo and return.
- 11. Butterworth (Origin), Queenstown Taxi Rank (Destination) ecbrcad102(31002F30012K10044845)From Butterworth Rank, along N2, join R409 via Tsomo, join R61, join N6 to authorized Queenstown Rank and return.
- 12. Butterworth (Origin), King Williams Town Taxi Rank (Destination) ecbrcad103(31002F30012U10044846)From authorized Butterworth Rank, along N2 to Komga, along R63 via Kei Road to authorized King Williams Town Rank and return.
- 13. Butterworth (Origin), East London Taxi Rank (Destination) - ecbrcad104(31002F30012M10044848)From authorized Butterworth Rank, along N2, join Northeast Expressway to authorized East London Rank and return.
- Butterworth (Origin), Port Elizabeth (Destination) ecbrcad105(31002F3100NP10044850)From authorized Butterworth 14. Rank, along N2 to East London, join R72 via Port Alfred, join N2 to authorized Port Elizabeth Rank and return.
- Butterworth (Origin), Port Elizabeth (Destination) ecbrcad106(31002F3100NP10044851)From authorized Butterworth 15 Rank, along N2 to Komga, join R63 to King Williams Town, join N2 to authorized Port Elizabeth Rank and return.

- 16. Butterworth (Origin), Cape Town Taxi Rank(Cape Town) (Destination) ecbrcad108(31002F4000WB10044854)From authorized Butterworth Rank, along N2 to East London, join R72 via Port Alfred, join N2 via Port Elizabeth and Somerset West to authorized Cape Town Rank and return.
- 17. Butterworth (Origin), Cape Town Taxi Rank(Cape Town) (Destination) ecbrcad109(31002F4000WB10044855)From authorized Butterworth Rank, along N2 to Komga, join R63 via King Williams Town and Somerset East, join R75 to N9, along N9 to Aberdeen, along R61 to Beaufort West, along N1 through Laingsburg and Paarl to authorized Cape Town Rank and return.
- 18. Butterworth (Origin), Welkom (Destination) ecbrcad111(31002F7100MF10044858)From authorized Butterworth Rank, join R409 via Ngamakwe to R61, along R61, join N6 to Bloemfontein, join R30 to authorized Welkom Rank and return.
- 19. Butterworth (Origin), Klerksdorp Taxi Rank(Klerksdorp) (Destination) ecbrcad112(31002F6000XZ10044860)From authorized Butterworth Rank, join R409 via Nqamakwe R61, along R61, join N6 to Bloemfontein, join R30 to authorized Klerksdorp Rank and return.
- 20. Butterworth (Origin), Carletonville (Destination) - ecbrcad113(31002F11002P10044863)From authorized Butterworth Rank, join R409 via Nqamakwe to R61, along R61, join N6 to Bloemfontein, join R30 to Klerksdorp, along N12 via Potchefstroom to authorized Carletonville Rank and return.
- 21. Butterworth (Origin), Johannesburg Taxi Rank (Destination) ecbrcad114(31002F1000Z310044864)From authorized Butterworth Rank, join R409 via Ngamakwe to R61, along R61, join N6 via Queenstown, join N1 bypassing Bloemfontein via Kroonstad to authorized Johannesburg Rank and return.
- 22. Butterworth (Origin), Johannesburg Taxi Rank (Destination) ecbrcad115(31002F1000Z310044866)From authorized Butterworth Rank, join R409 via Ngamakwe to R61, along R61, join N6 to Bloemfontein, join R30 to Klerksdorp, join N12 to Potchefstroom, turn right to Carletonville, then right to authorized Johannesburg Rank and return.
- Butterworth (Origin), Durban Taxi Rank (Destination) ecbrcad118(31002F20018410044879)From authorized 23 Butterworth Rank, along N2 to authorized Durban Rank and return.

1) AOECALB135709 2) FEKILE LUCAS JALEKILE 7311025389085 3) PO BOX 170, BUSILA STORE, WILLOWVALE, 5040 Butterworth Uncedo Service Taxi Association 4) New OL 5) 1 x 6 (Seating) 6) Gazette Number: G201703 7.1.) Proposed List of Routes – ANNEXURE BTUTA

7.1.1.) Minibus taxi-type service

1) AOECALB135787 2) M NTAKANA 6703125977085 3) 2159 Cuba Township, BUTTERWORTH, 4960 Butterworth Uncedo Service Taxi Association 4) LECOLBEC6677 Additional Authority 5) 1 x 15 (Seating) 6) Butterworth Uncedo Service Taxi Association P.O. Box 355, Butterworth, 4960 Gazette Number: G201703

7.1.) Proposed List of Routes - ANNEXURE BTUTA

7.1.1.) Minibus taxi-type service

7.2.) Current List of Routes

7.2.1.) Minibus taxi-type service

Butterworth (Origin), Port Elizabeth (Destination) - ecbrcad105(31002F3100NP10044850)From authorized Butterworth Rank, along N2 to East London, join R72 via Port Alfred, join N2 to authorized Port Elizabeth Rank and return.

7.2.1.1. Butterworth (Origin), East London Taxi Rank (Destination) - ecbrcad104(31002F30012M10044848)From authorized

Butterworth Rank, along N2, join Northeast Expressway to authorized East London Rank and return. 7.2.1.2. Butterworth (Origin), King Williams Town Taxi Rank (Destination) - ecbrcad103(31002F30012U10044846)From authorized Butterworth Rank, along N2 to Komga, along R63 via Kei Road to authorized King Williams Town Rank and return.

7.2.1.3. Butterworth (Origin), Queenstown Taxi Rank (Destination) - ecbrcad102(31002F30012K10044845)From Butterworth Rank, along N2, join R409 via Tsomo, join R61, join N6 to authorized Queenstown Rank and return. 7.2.1.4. Butterworth (Origin), Tsomo (Destination) - ecbrcad100(31002F3100L210044842)From authorized Butterworth Rank,

along N2, join R409 via Nqamakwe to Tsomo and return.

7.2.1.5. Butterworth (Origin), Siwalala Taxi Rank (Destination) - ecbrcad098(31002F30014I10044839)From authorized Butterworth Rank, along N2 to authorized Umtata Rank and return.

7.2.1.6. Butterworth (Origin), Nqamakwe (Destination) - ecbrcad094(31002F3100FQ00044831)From authorized Butterworth Rank, along N2, join R409 to Ngamakwe and return.

7.2.1.7. Butterworth (Origin), Idutywa (Destination) - ecbrcad096(31002F31008B10044837)From authorized Butterworth Rank, along N2 to Idutywa Rank and return.

7.2.1.8. Butterworth (Origin), Willowvale (Destination) - ecbrcad097(31002F3100MS10044838)From authorized Butterworth Rank, along N2 to Idutywa, along unmarked road Willowvale Rank and return.

7.2.1.9. Butterworth (Origin), Welkom (Destination) - ecbrcad111(31002F7100MF10044858)From authorized Butterworth Rank, join R409 via Ngamakwe to R61, along R61, join N6 to Bloemfontein, join R30 to authorized Welkom Rank and return.

7.2.1.1 Butterworth (Origin), Carletonville (Destination) - ecbrcad113(31002F11002P10044863)From authorized Butterworth Rank, join R409 via Ngamakwe to R61, along R61, join N6 to Bloemfontein, join R30 to Klerksdorp, along N12 via Potchefstroom to authorized Carletonville Rank and return.

7.2.1.1 Butterworth (Origin), Johannesburg Taxi Rank (Destination) - ecbrcad114(31002F1000Z310044864)From authorized Butterworth Rank, join R409 via Ngamakwe to R61, along R61, join N6 via Queenstown, join N1 bypassing Bloemfontein via Kroonstad to authorized Johannesburg Rank and return.

7.2.1.1 Butterworth (Origin), Cape Town Taxi Rank(Cape Town) (Destination) - ecbrcad108(31002F4000WB10044854)From authorized Butterworth Rank, along N2 to East London, join R72 via Port Alfred, join N2 via Port Elizabeth and Somerset West to authorized Cape Town Rank and return.

7.2.1.1 Butterworth (Origin), Cape Town Taxi Rank(Cape Town) (Destination) - ecbrcad109(31002F4000WB10044855)From authorized Butterworth Rank, along N2 to Komga, join R63 via King Williams Town and Somerset East, join R75 to N9, along N9 to Aberdeen, along R61 to Beaufort West, along N1 through Laingsburg and Paarl to authorized Cape Town Rank and return.

7.2.1.1 Butterworth (Origin), Port Elizabeth (Destination) - ecbrcad106(31002F3100NP10044851)From authorized Butterworth Rank, along N2 to Komga, join R63 to King Williams Town, join N2 to authorized Port Elizabeth Rank and return.

7.2.1.1 Butterworth (Origin), Johannesburg Taxi Rank (Destination) - ecbrcad115(31002F1000Z310044866)From authorized Butterworth Rank, join R409 via Nqamakwe to R61, along R61, join N6 to Bloemfontein, join R30 to Klerksdorp, join N12 to Potchefstroom, turn right to Carletonville, then right to authorized Johannesburg Rank and return. 7.2.1.1 Area of Operation - From authorized Butterworth Rank to Locations within 15 km, as well as to Msobomvu, Cuba, Ibika,

Ndabakazi, Mission Location and Zagwityi and return. - ecbrcad092(EC0ecbrcad0920044828)From authorized Butterworth Rank to Locations within 15 km, as well as to Msobomvu, Cuba, Ibika, Ndabakazi, Mission Location and Zagwitvi and return.

7.2.1.1 Butterworth (Origin), Kentani (Destination) - ecbrcad093(31002F31009G00044830)From authorized Butterworth Rank, along unmarked road to Kentani Rank and return.

1) AOECALB135794 2) LL Ndlazi 6709281008086 3) 29 Bell Street, Railway Cottage, Butterworth, 4960 Butterworth Uncedo Service Taxi Association 4) New OL 5) 1 x 15 (Seating) 6) Gazette Number: G201703

7.1.) Proposed List of Routes - ANNEXURE BTUTA

7.1.1.) Minibus taxi-type service

1) AOECALB135965 2) MM Buso 5905015931087 3) 57 Centane Road, Coloured Township, Butterworth, 4960 Butterworth Uncedo Service Taxi Association 4) New OL 5) 1 x 15 (Seating) 6) Gazette Number: G201703 7.1.) Proposed List of Routes - ANNEXURE BTUTA

7.1.1.) Minibus taxi-type service

1) AOECALB135975 2) MP Filtane 4904155821084 3) PO Box 248, Butterworth, Butterworth, 4960 Butterworth Uncedo Service Taxi Association 4) New OL 5) 1 x 13 (Seating) 6) Gazette Number: G201703 7.1.) Proposed List of Routes – ANNEXURE BTUTA

7.1.1.) Minibus taxi-type service

ANNEXURE DIDITA

- King Williams Town (Origin), Secunda (Highveld Ridge) (Destination) ecbrcad229(31009P12059J10047709)From 1. authorized King Williams Town Rank, along R346 to join N6, along the N6 to Bloemfontein, join R30 to Klerksdorp, join N12 to Potchefstroom, turn right to Carletonville and Johannesburg, join N3 to authorized Secunda Rank and return.
- Bisho (Origin), Mdantsane (East London) (Destination) ecbrcad083(3100NQ3204IW00044809)From authorized Bisho 2. Rank, along N2 and R102 to authorized Mdantsane Rank and return.
- Bisho (Origin), Berlin (East London) (Destination) ecbrcad084(3100NQ3204K500044810)From authorized Bisho Rank. 3 along N2 to authorized Berlin Rank and return.
- Bisho (Origin), Border Technikon (Buffalo City Rural) (Destination) ecbrcad085(3100NQ3204KD00044812)From 4. authorized Bisho Rank, along N2 to Border Technikon, Berlin and return.
- Dimbaza (Buffalo City Rural) (Origin), Dimbaza (Buffalo City Rural) (Destination) -5. ecbrcad120(3203T43203T400044882)From authorized Dimbaza Rank to any designated Taxi Stop/Rank within Dimbaza and return.
- Dimbaza (Buffalo City Rural) (Origin), King Williams Town (Destination) ecbrcad121(3203T431009P00044883)From 6. authorized Dimbaza Rank, along R63 to authorized King Williams Town Rank and return.
- King Williams Town (Origin), Bethlehem (Destination) ecbrcad230(31009P71001B10047726)From authorised King 7. William's Rank, along R346 to join N6, along N6 to Rouxville along R26 via Wepener and Bethlehem to 57, along 57 via Heilbron to authorised Secunda rank and return.
- Dimbaza (Buffalo City Rural) (Origin), Buffalo City Rural (Destination) ecbrcad122a(3203T431002A00162703)From 8 authorized Dimbaza Rank, along R63 to Zihlaleni and return.
- King Williams Town (Origin), King Williams Town (Destination) ecbrcad198(31009P31009P00045028)From authorized 9. King Williams Town Rank to any designated Taxi Stop/Rank within King Williams Town and return.
- King Williams Town (Origin), King Williams Town (Destination) ecbrcad199(31009P31009P00045029)From authorized 10. King Williams Town Rank to Ndakana, Peelton, Skobeni, Rhamyiba, Luphondweni, Cwengcwe, Kwamxhalanga, Mxhalanga, Zinyoka, Kwanyande, Balazi, Ethembeni, Liefeld, Nkqantosi, Debe Nek, Gubevu, Bulembu, Kwaqwele, Mamata, Handasi, Masingata, Pirrie, Modaka, Zigodlo, Bonke, Godidi, Kwajubisa, Zimbaba, Mtyolo, Kwalini, Rhayi, Noncampa, Gwaba, Gxwalane, Bhele, Qaga, Masele, Qugqwala, Tyata, Kalana, Tamarha, Dolomba, Zalarha, Mtati, Dubu, Zwelitsha, Machibini, Mimosa Park, Welcome Wood, Gwili-Gwili, Qongqotha, Gwethu, Twecu, Mlakalaka, Phakamisa, Breidbach, Mount Coke and Ndileka return.
- 11. King Williams Town (Origin), Berlin (East London) (Destination) ecbrcad200(31009P3204K500045030)From authorized King Williams Town Rank, along N2 to Berlin Rank and return.
- 12. King Williams Town (Origin), Border Technikon (East London) (Destination) ecbrcad201(31009P320AFK00045031)From authorized King Williams Town Rank, along N2 to Border Technikon, Berlin and return.
- 13. King Williams Town (Origin), Mdantsane (East London) (Destination) ecbrcad203(31009P3204IW00045033)From authorized King Williams Town Rank, along R102 to authorized Mdantsane Rank and return.
- 14. King Williams Town (Origin), East London Taxi Rank (Destination) ecbrcad204(31009P30012M00045034)From authorized King Williams Town Rank along N2 to authorized East London Rank and return.

- 15. King Williams Town (Origin), East London Taxi Rank (Destination) ecbrcad205(31009P30012M00045035)From authorized King Williams Town Rank, along N2 to Berlin, then proceed along N2 to authorized East London Rank and return.
- 16. King Williams Town (Origin), Bisho (Destination) ecbrcad206(31009P3100NQ00045037)From authorized King Williams Town Rank, along Maitland Road into R63 to authorized Bisho Rank and return.
- 17. King Williams Town (Origin), Stutterheim (Destination) ecbrcad210(31009P3100KA10045042)From authorized King Williams Town Rank, along R346 to join N6, continue to authorized Stutterheim Rank and return.
- King Williams Town (Origin), Whittlesea/Sada (Destination) ecbrcad211(31009P3100MO10045044)From authorized 18. King Williams Town Rank, along R346 to join N6, continue via Stutterheim and Cathcart, turn left into R345 to authorized Whittlesea Rank and return.
- 19. King Williams Town (Origin), Queenstown Taxi Rank (Destination) ecbrcad213(31009P30012K10045046)From authorized King Williams Town Rank, along R346 to join N6, continue via Stutterheim and Cathcart to authorized Queenstown Rank and return.
- 20. King Williams Town (Origin), Queenstown Taxi Rank (Destination) ecbrcad214(31009P30012K10045048)From authorized King Williams Town Rank, along R346 to join N6, continue via Stutterheim and Cathcart, turn left into R345 to Whittlesea, along R67 to authorized Queenstown Rank and return.
- 21. King Williams Town (Origin), Butterworth (Destination) ecbrcad215(31009P31002F10045049)From authorized King Williams Town Rank, along R63 to Komga, along N2 to authorized Butterworth Rank and return.
- 22. King Williams Town (Origin), Keiskammahoek (Amahlati Rural) (Destination) ecbrcad216(31009P3203WN10045050)From authorized King Williams Town Rank, along R63, turn off to authorized Keiskammahoek Rank and return.
- 23. King Williams Town (Origin), Alice (Destination) ecbrcad217(31009P31000B10045051)From authorized King Williams Town Rank, along R63 to authorized Alice Rank and return.
- 24. King Williams Town (Origin), Middeldrift (Middeldrift) (Destination) - ecbrcad219(31009P3204EF10045053)From authorized King Williams Town Rank, along R63 to Middledrift and return.
- King Williams Town (Origin), Peddie (Destination) ecbrcad220(31009P3100GP10045055)From authorized King 25. Williams Town Rank, along N2 to authorized Peddie Rank and return.
- 26. King Williams Town (Origin), Grahamstown (Destination) ecbrcad221(31009P31006E10045056)From authorized King Williams Town Rank, along N2 via Peddie to authorized Grahamstown Rank and return.
- 27. King Williams Town (Origin), Port Elizabeth (Destination) ecbrcad222(31009P3100NP10045057)From authorized King Williams Town Rank, along N2 via Grahamstown to authorized Port Elizabeth Rank and return.
- King Williams Town (Origin), Cape Town Taxi Rank(Cape Town) (Destination) -ecbrcad223(31009P4000WB10045058)From authorized King Williams Town Rank, along N2 via Port Elizabeth, George, Riversdale and Somerset West to authorized Cape Town Rank and return.
- 29. King Williams Town (Origin), Cape Town Taxi Rank(Cape Town) (Destination) ecbrcad224(31009P4000WB10045059)From authorized King Williams Town Rank, join R63, continue along R63 via Fort Beaufort, Cookhouse and Somerset East to N9, along N9 to Aberdeen, along R61 to Beaufort West, along N1 through Laingsburg and Paarl to authorized Cape Town Rank and return.
- 30. King Williams Town (Origin), Welkom (Destination) - ecbrcad226(31009P7100MF10045061)From authorized King Williams Town Rank, along R346 to join N6, along the N6 to Bloemfontein, join R30 to authorized Welkom Rank and return
- 31. King Williams Town (Origin), Johannesburg Taxi Rank (Destination) ecbrcad231(31009P1000Z310045066)From authorized King Williams Town Rank, along R346 to join N6, along the N6 to Bloemfontein, join R30 to Klerksdorp, join N12 to Potchefstroom, turn right to Carletonville, then right to authorized Johannesburg Rank and return.
- 32. King Williams Town (Origin), Johannesburg Taxi Rank (Destination) ecbrcad232(31009P1000Z310045067)From authorized King Williams Town Rank, along R346 to join N6, along the N6 to Rouxville, along R26 via Bethlehem, Vanderbijlpark and Vereeniging to authorized Johannesburg Rank and return.
- 33. King Williams Town (Origin), Johannesburg Taxi Rank (Destination) ecbrcad233(31009P1000Z310045068)From authorized King Williams Town Rank, along R346 to Stutterheim, along N6 to Bloemfontein, join N1 via Kroonstad to authorized Johannesburg Rank and return.
- 34. King Williams Town (Origin), Siwalala Taxi Rank (Destination) ecbrcad236(31009P30014I10045071)From authorized King Williams Town Rank, along R63 via Komga to join N2, along N2 authorized Umtata Rank and return.
- 35. King Williams Town (Origin), Durban Taxi Rank (Destination) ecbrcad237(31009P20018410045072) From authorized King Williams Town Rank, along R63 via Komga to join N2, along N2 authorized Durban Rank and return.

1) AOECALB135662 2) T E Stofile 6109095940089 3) Bulembu Location, King Williams Town, King Williams Town, 5600 Dimbaza and Districts Taxi Association 4) New OL 5) 1 x 7 (Seating) 6) Gazette Number: G201703 7.1.) Proposed List of Routes – ANNEXURE DIDITA

7.1.1.) Minibus taxi-type service

This gazette is also available free online at **www.gpwonline.co.za**

- 1) AOECALB135820 2) N N A TSHALI 6406060895086 3) 1010 DIMBAZA LOCATION, DIMBAZA, 5671 Dimbaza and Districts Taxi Association
- 4) LECOLBEC12285 Transfer of OL 5) 1 x 14 (Seating) 6) Gazette Number: G201703
- 7.1.) Proposed List of Routes AS PER EXISTING ROUTES OF DIDITA

7.1.1.) Minibus taxi-type service

1) AOECALB135992 2) THEMBA BEN DYANTYI 58041353410893) P.O. BOX 212, DIMBAZA, 5671 Dimbaza and Districts Taxi Association 4) New OL 5) 1 x 22 (Seating) 6) Gazette Number: G201703

7.1.) Proposed List of Routes – ANNEXURE DIDITA

7.1.1.) Minibus taxi-type service

ANNEXURE ELDISTA

- East London Taxi Rank (Origin), East London (Stopping Point 1), East London (Destination) ecbrcad001(30012M31004U00042984)From authorized East London Rank to any designated Taxi Stops within East London and return.
- East London Taxi Rank (Origin), East London (Destination) ecbrcad008(30012M31004U00043002)From East London Rank, along Western Ave, Grenville Road and N2 to Berlin and return.
- 3. East London Taxi Rank (Origin), East London Taxi Rank (Destination) ecbrcad009(30012M30012M00043003)From authorized East London Rank, along N2 to authorized King Williams Town Rank and return.
- 4. East London Taxi Rank (Origin), COMMERCIAL (Quigney) (Via Point 1), North East Expressway (East London) (Via Point 2), N2 (East London) (Via Point 3), Butterworth (Destination) ecbrcad013(30012M31002F10043027)From authorized East London Rank, along Commercial Road, join Northeast Expressway, along N2 to Butterworth Taxi Rank and return
- East London Taxi Rank (Origin), Queenstown Taxi Rank (Destination) ecbrcad016(30012M30012K10043031)From authorized East London Rank to Commercial Road, left onto the North East Expressway, left at the Traffic Circle, along the N6 to authorized Queenstown Rank and return.
- East London Taxi Rank (Origin), Queenstown Taxi Rank (Destination) ecbrcad017(30012M30012K10043032)From authorized East London Rank to Western Ave, left into Grenville Road, right onto the N2 to King Williams Town, along R346 to join N6, continue via Stutterheim and Cathcart, turn left into R345 to Whittlesea, along R67 to authorized Queenstown Rank and return.
- 7. East London Taxi Rank (Origin), Port Elizabeth (Destination) ecbrcad024(30012M3100NP10043046)From authorized East London Rank, along R72 via Port Alfred, then along N2 to authorized Port Elizabeth Rank and return.
- East London Taxi Rank (Origin), Port Elizabeth (Destination) ecbrcad025(30012M3100NP10043047)From authorized East London Rank to Western Ave, left into Grenville Road, right onto the N2 to authorized Port Elizabeth Rank and return.
- 9. East London Taxi Rank (Origin), Siwalala Taxi Rank (Destination) ecbrcad029(30012M30014I10043051)From authorized East London Rank to Commercial Road, left into North East Expressway, right onto the N2 to authorized Umtata Rank and return.

1) AOECALB135604 2) D RIPA 6604035084089 3) 133 Haven Hills Road, Wilsonia, East London, 5247 East London District Taxi Association 4) New OL 5) 1 x 15 (Seating) 6) Gazette Number: G201703

7.1.) Proposed List of Routes - ANNEXURE ELDISTA

7.1.1.) Minibus taxi-type service

ANNEXURE ELTA

- 1. East London Taxi Rank (Origin), Mooiplaas (Great Kei Rural) (Destination) ecbrcad011(30012M3204DA10043045)From authorized East London Rank, along Northeast Expressway, join N2 to Mooiplaas and return.
- 2. East London Taxi Rank (Origin), Port Elizabeth (Destination) ecbrcad024(30012M3100NP10043046)From authorized East London Rank, along R72 via Port Alfred, then along N2 to authorized Port Elizabeth Rank and return.
- East London Taxi Rank (Origin), Port Elizabeth (Destination) ecbrcad025(30012M3100NP10043047)From authorized East London Rank to Western Ave, left into Grenville Road, right onto the N2 to authorized Port Elizabeth Rank and return.
- 4. East London Taxi Rank (Origin), Cape Town Taxi Rank(Cape Town) (Destination) ecbrcad026(30012M4000WB10043048)From authorized East London Rank, along R72 via Port Alfred, then along N2 via Port Elizabeth and Somerset West to authorized Cape Town Rank and return.
- East London Taxi Rank (Origin), Siwalala Taxi Rank (Destination) ecbrcad029(30012M30014I10043051)From authorized East London Rank to Commercial Road, left into North East Expressway, right onto the N2 to authorized Umtata Rank and return.
- East London Taxi Rank (Origin), Cape Town Taxi Rank(Cape Town) (Destination) ecbrcad027(30012M4000WB10043049)From authorized East London Rank to Western Ave, left into Grenville Road, right onto the N2 via King Williams Town and Somerset West to authorized Cape Town Rank and return.

- 7. East London Taxi Rank (Origin), Durban Taxi Rank (Destination) ecbrcad030(30012M20018410043052)From authorized East London Rank to Commercial Road, left into North East Expressway, right onto the N2 to authorized Durban Rank and return.
- East London Taxi Rank (Origin), Bloemfontein (Destination) ecbrcad031(30012M71001G10043053)From authorized East London Rank to Commercial Road, left onto the North East Expressway, left at the Traffic Circle, along the N6 to authorized Bloemfontein Rank and return.
- East London Taxi Rank (Origin), Bloemfontein (Destination) ecbrcad032(30012M71001G10043054)From authorized East London Rank to Western Ave, left into Grenville Road, right onto the N2 to King Williams Town, along R346 to join N6, continue via Stutterheim to authorized Bloemfontein Rank and return.
- 10. East London Taxi Rank (Origin), Johannesburg Taxi Rank (Destination) ecbrcad034(30012M1000Z310043056)From authorized East London Rank to Commercial Road, left onto the North East Expressway, left at the Traffic Circle, along the N6 towards Bloemfontein, join N1 and bypass Bloemfontein to authorized Johannesburg Rank and return.
- East London Taxi Rank (Origin), Johannesburg Taxi Rank (Destination) ecbrcad035(30012M1000Z310043057)From authorized East London Rank to Commercial Road, left onto the North East Expressway, left at the Traffic Circle, along the N6 to Bloemfontein, join R30 through Welkom to Klerksdorp, join N12 via Potchefstroom, turn right to Carletonville, then right to authorized Johannesburg Rank and return.
- East London (Origin), Buffalo City Rural (Destination) ECBRCAD002a(31004U31002A00162660)From authorized East London Rank any Location/Squater Camp within 20 km of East London, incl. Kwelera, Esanthini, Kwetyana, Grey Hospital, Needs Camp, Mount Coke and Newlands and return.
- East London Taxi Rank (Origin), East London (Stopping Point 1), East London (Destination) ecbrcad001(30012M31004U00042984)From authorized East London Rank to any designated Taxi Stops within East London and return.
- East London Taxi Rank (Origin), East London (Via Point 1), East London (Destination) ecbrcad003(30012M31004U00042997)From authorized East London Rank, along Northeast Expressway, join N2 and Old Transkei Road to Gonubie and return.
- 15. East London Taxi Rank (Origin), East London (Destination) ecbrcad005(30012M31004U00042999)From authorized East London Rank, along Mdantsane Access Road to Mdantsane Rank and return.
- 16. East London Taxi Rank (Origin), East London Taxi Rank (Destination) ecbrcad006(30012M30012M00043000)From authorized East London Rank, along Ziphunzana Bypass to Mdantsane Rank and return
- 17. East London Taxi Rank (Origin), East London (Destination) ecbrcad008(30012M31004U00043002)From East London Rank, along Western Ave, Grenville Road and N2 to Berlin and return.
- 18. East London Taxi Rank (Origin), East London Taxi Rank (Destination) ecbrcad009(30012M30012M00043003)From authorized East London Rank, along N2 to authorized King Williams Town Rank and return.
- East London Taxi Rank (Origin), North East Expressway (East London) (Via Point 1), N2 (East London) (Via Point 2), Cintsa (East London) (Stopping Point 1), East London Taxi Rank (Destination) ecbrcad010(30012M30012M00043012)From authorized East London Rank, along Northeast Expressway, join N2 and East Coast Resorts Road to Cintsa and return.
- East London Taxi Rank (Origin), COMMERCIAL (Quigney) (Via Point 1), North East Expressway (East London) (Via Point 2), N2 (East London) (Via Point 3), Butterworth (Destination) - ecbrcad013(30012M31002F10043027)From authorized East London Rank, along Commercial Road, join Northeast Expressway, along N2 to Butterworth Taxi Rank and return
- 21. East London Taxi Rank (Origin), Queenstown Taxi Rank (Destination) ecbrcad016(30012M30012K10043031)From authorized East London Rank to Commercial Road, left onto the North East Expressway, left at the Traffic Circle, along the N6 to authorized Queenstown Rank and return.
- 22. East London Taxi Rank (Origin), Queenstown Taxi Rank (Destination) ecbrcad017(30012M30012K10043032)From authorized East London Rank to Western Ave, left into Grenville Road, right onto the N2 to King Williams Town, along R346 to join N6, continue via Stutterheim and Cathcart, turn left into R345 to Whittlesea, along R67 to authorized Queenstown Rank and return.
- 23. East London Taxi Rank (Origin), Queenstown Taxi Rank (Destination) ecbrcad018(30012M30012K10043033)From authorized East London Rank to Western Ave, left into Grenville Road, right onto the N2 to King Williams Town, along R346 to join N6, continue via Stutterheim and Cathcart to authorized Queenstown Rank and return.
- 24. East London Taxi Rank (Origin), Port Alfred (Destination) ecbrcad019(30012M3100HC10043034)From authorized East London Rank, along R72 to authorized Port Alfred Rank and return.

1) AOECALB135684 2) M Sixhonxo 6808286012083 3) 2 Mekeni Street, Duncan Village, EAST LONDON, 5209 East London Taxi Association 4) New OL 5) 1 x 6 (Seating) 4) New OL 5) 1 x 6 (Seating) 6) East London Taxi Association P OBOX 847, EAST LONDON, EAST LONDON, 5200 Gazette Number: G201703

7.1.) Proposed List of Routes – ANNEXURE ELTA

7.1.1.) Minibus taxi-type service

1) AOECALB135685 2) BAKHOKHELE SIKHULILE MTOTYWA 8303295638084 3) 41.12 SOCHO FLATS, EASTLONDON,

4) New OL 5) 1 x 6 (Seating) 6) East London Taxi Association P OBOX 847, EAST LONDON, 5200 Gazette Number: G201703

7.1.) Proposed List of Routes – ANNEXURE ELTA

7.1.1.) Minibus taxi-type service

1) AOECALB135723 2) F Wiliams 7310065245082 3) 49 Andries Crescent, Buffalo Flats, EAST LONDON, 5209 East London Taxi Association 4) New OL 5) 1 x 15 (Seating) 6) Gazette Number: G201703

7.1.) Proposed List of Routes – ANNEXURE ELTA

7.1.1.) Minibus taxi-type service

1) AOECALB135753 2) QONDISO POSISO 8203106441084 3) 193 MZAMOHLE TOWNSHIP, GONUBIE, EAST LONDON, 5257 East London Taxi Association 4) New OL 5) 1 x 15 (Seating) 6) Gazette Number: G201703 7.1.) Proposed List of Routes – ANNEXURE ELTA

7.1.1.) Minibus taxi-type service

(. I. I.) Millibus taxi-type service

1) AOECALB135756 2) F E Mlonyeni 5801285309080 3) 1230 NU17, Mdantsane, EAST LONDON, 5219 East London Taxi Association 4) New OL 5) 1 x 15 (Seating) 6) East London Taxi Association P OBOX 847, EAST LONDON, 5200 Gazette Number: G201703 7.1.) Proposed List of Routes – ANNEXURE ELTA

7.1.1.) Minibus taxi-type service

1) AOECALB135765 2) A.M. Honjana 8002046115083 3) 58623 Border Street, Reeston, East London, 5247 East London Taxi Association 4) New OL 5) 1 x 6 (Seating) 6) East London Taxi Association P OBOX 847, EAST LONDON, 5200 Gazette Number: G201703 7.1.) Proposed List of Routes – ANNEXURE ELTA

7.1.1.) Minibus taxi-type service

1) AOECALB135991 2) M Nogwaja 5301135492087 3) 276 D SECTION, DUNCAN VILLIAGE, EAST LONDON, 5201 East London Taxi Association 4) New OL 5) 1 x 6 (Seating) 6) Gazette Number: G201703 7.1.) Proposed List of Routes – ANNEXURE ELTA

7.1.1.) Minibus taxi-type service

ANNEXURE FBUTA

- 1. Fort Beaufort (Origin), Humansdorp (Destination) ecbrcad145(31005Q31008810044920)From authorized Fort Beaufort Rank, along R67, join N2 to authorized Humansdorp Rank and return.
- Fort Beaufort (Origin), Cape Town Taxi Rank(Cape Town) (Destination) ecbrcad146(31005Q4000WB10044921)From authorized Fort Beaufort Rank, along R67, join N2 via Port Elizabeth and Somerset West to authorized Cape Town Rank and return.
- Fort Beaufort (Origin), Cape Town Taxi Rank(Cape Town) (Destination) ecbrcad147(31005Q4000WB10044922)From authorized Fort Beaufort Rank, along R63 via Somerset East, right into the R75 to Graaff Reinet, along N9 to Aberdeen, along R61 to Beaufort West, along N1 via Paarl to authorized Cape Town Rank and return.
- 4. Fort Beaufort (Origin), Johannesburg Taxi Rank (Destination) ecbrcad148(31005Q1000Z310044923)From authorized Fort Beaufort Rank, along R67 via Whittlesea, join R61 to Queenstown, along N6 via Aliwal North, join N1 bypassing Bloemfontein via Kroonstad and Vanderbijlpark to authorized Johannesburg Rank and return.
- Fort Beaufort (Origin), Johannesburg Taxi Rank (Destination) ecbrcad149(31005Q1000Z310044924)From authorized Fort Beaufort Rank, along R63, along N10 via Cradock, along N9, along N1 via Edenburg to authorized Johannesburg Rank and return.
- Fort Beaufort (Origin), Kokstad (Destination) ecbrcad150(31005Q21009Z10044925)From authorized Fort Beaufort Rank, along R63, join N2 to King Williams Town, along R63 via Kei Road to Komga, along N2 via Mount Frere, join R56 to authorized Kokstad Rank and return.
- Fort Beaufort (Origin), Durban Taxi Rank (Destination) ecbrcad151(31005Q20018410044926)From authorized Fort Beaufort Rank, along R63, join N2 to King Williams Town, along R63 via Kei Road to Komga, along N2 to authorized Durban Rank and return.
- 8. Fort Beaufort (Origin), Nkonkobe Rural (Destination) ecbrcad134a(31005Q3100FI00162783)From authorized Fort Beaufort Rank to Cape College, Thubalethu, Healdtown Villages, Tinis, Zwide, Dorrington and Newtown and return.
- 9. Fort Beaufort (Origin), Alice (Destination) ecbrcad135(31005Q31000B00044907)From authorized Fort Beaufort Rank, along R63 to Alice Rank and return.
- Fort Beaufort (Origin), Adelaide (Destination) ecbrcad136(31005Q31000310044908)From authorized Fort Beaufort Rank, along R63 to Adelaide Rank and return.
- 11. Fort Beaufort (Origin), Seymore (Destination) ecbrcad137(31005Q3100JE00044909)From authorized Fort Beaufort Rank, along R67 to Seymour Rank and return.
- 12. Fort Beaufort (Origin), King Williams Town (Destination) ecbrcad138(31005Q31009P10044910)From authorized Fort Beaufort Rank, along R63, join N2 to authorized King Williams Town Rank and return.
- 13. Fort Beaufort (Origin), Whittlesea/Sada (Destination) ecbrcad139(31005Q3100MO10044911)From authorized Fort Beaufort Rank, along R67 to authorized Whittlesea Rank and return.

- 14. Fort Beaufort (Origin), Queenstown (Destination) ecbrcad140(31005Q3100HT10044913)From authorized Fort Beaufort Rank, along R67 via Whittlesea, join R61 to authorized Queenstown Rank and return.
- 15. Fort Beaufort (Origin), Cradock (Destination) ecbrcad141(31005Q31003H10044914)From authorized Fort Beaufort Rank, along R63, join N10 to authorized Cradock Rank and return.
- Fort Beaufort (Origin), Somerset East (Destination) ecbrcad142(31005Q3100JI10044916)From authorized Fort Beaufort Rank, along R63, join N10 to Cookhouse, along R63 to authorized Somerset East Rank and return.
- 17. Fort Beaufort (Origin), Grahamstown (Destination) ecbrcad143(31005Q31006E10044917)From authorized Fort Beaufort Rank, along R67, join N2 to authorized Grahamstown Rank and return.
- Fort Beaufort (Origin), Port Elizabeth (Destination) ecbrcad144(31005Q3100NP10044918)From authorized Fort Beaufort Rank, along R67, join N2 to authorized Port Elizabeth Rank and return.

1) AOECALB135755 2) JE Sowambi 7509156008081 3) P O Box 131, Seymour, 5720 Fort Beaufort Uncedo Service Taxi Association 4) New OL 5) 1 x 13 (Seating) 6) Fort Beaufort Uncedo Service Taxi Association P.O. Box 327, Fort Beaufort, 5720 Gazette Number: G201703 7.1.) Proposed List of Routes – ANNEXURE FBUTA 7.1.1.) Minibus taxi-type service

ANNEXURE GITA

- 1. King Williams Town (Origin), Berlin (East London) (Destination) ecbrcad200(31009P3204K500045030)From authorized King Williams Town Rank, along N2 to Berlin Rank and return.
- King Williams Town (Origin), Border Technikon (East London) (Destination) ecbrcad201(31009P320AFK00045031)From authorized King Williams Town Rank, along N2 to Border Technikon, Berlin and return.
- King Williams Town (Origin), Ilitha Township (Buffalo City Rural) (Destination) ecbrcad202(31009P3204K400045032)From authorized King Williams Town Rank, along N2 to Ilitha-Ndevana and return.
- 4. King Williams Town (Origin), Mdantsane (East London) (Destination) ecbrcad203(31009P3204IW00045033)From authorized King Williams Town Rank, along R102 to authorized Mdantsane Rank and return.
- 5. King Williams Town (Origin), King Williams Town (Destination) ecbrcad199(31009P31009P00045029)From authorized King Williams Town Rank to Ndakana, Peelton, Skobeni, Rhamyiba, Luphondweni, Cwengcwe, Kwamxhalanga, Mxhalanga, Zinyoka, Kwanyande, Balazi, Ethembeni, Liefeld, Nkqantosi, Debe Nek, Gubevu, Bulembu, Kwaqwele, Mamata, Handasi, Masingata, Pirrie, Modaka, Zigodlo, Bonke, Godidi, Kwajubisa, Zimbaba, Mtyolo, Kwalini, Rhayi, Noncampa, Gwaba, Gxwalane, Bhele, Qaga, Masele, Qugqwala, Tyata, Kalana, Tamarha, Dolomba, Zalarha, Mtati, Dubu, Zwelitsha, Machibini, Mimosa Park, Welcome Wood, Gwili-Gwili, Qongqotha, Gwethu, Twecu, Mlakalaka, Phakamisa, Breidbach, Mount Coke and Ndileka return.
- King Williams Town (Origin), East London Taxi Rank (Destination) ecbrcad204(31009P30012M00045034)From authorized King Williams Town Rank along N2 to authorized East London Rank and return.
- King Williams Town (Origin), East London Taxi Rank (Destination) ecbrcad205(31009P30012M00045035)From authorized King Williams Town Rank, along N2 to Berlin, then proceed along N2 to authorized East London Rank and return.
- 8. Bisho (Origin), Mdantsane (East London) (Destination) ecbrcad083(3100NQ3204IW00044809)From authorized Bisho Rank, along N2 and R102 to authorized Mdantsane Rank and return.
- 9. Bisho (Origin), Berlin (East London) (Destination) ecbrcad084(3100NQ3204K500044810)From authorized Bisho Rank, along N2 to authorized Berlin Rank and return.
- 10. Bisho (Origin), Border Technikon (Buffalo City Rural) (Destination) ecbrcad085(3100NQ3204KD00044812)From authorized Bisho Rank, along N2 to Border Technikon, Berlin and return.
- 11. King Williams Town (Origin), King Williams Town (Destination) ecbrcad198(31009P31009P00045028)From authorized King Williams Town Rank to any designated Taxi Stop/Rank within King Williams Town and return.
- 12. King Williams Town (Origin), Whittlesea/Sada (Destination) ecbrcad211(31009P3100MO10045044)From authorized King Williams Town Rank, along R346 to join N6, continue via Stutterheim and Cathcart, turn left into R345 to authorized Whittlesea Rank and return.
- King Williams Town (Origin), Whittlesea (Whittlesea/Sada) (Destination) ecbrcad212(31009P3203ZP10045045)From authorized King Williams Town Rank, along R63 to Fort Beaufort, along R67 to authorized Whittlesea Rank and return.
- King Williams Town (Origin), Queenstown Taxi Rank (Destination) ecbrcad213(31009P30012K10045046)From authorized King Williams Town Rank, along R346 to join N6, continue via Stutterheim and Cathcart to authorized Queenstown Rank and return.
- 15. King Williams Town (Origin), Bisho (Destination) ecbrcad206(31009P3100NQ00045037)From authorized King Williams Town Rank, along Maitland Road into R63 to authorized Bisho Rank and return.
- 16. King Williams Town (Origin), Bisho (Destination) ecbrcad207(31009P3100NQ00045038)From authorized King Williams Town Rank, along R63 to Skobeni-B, join R63 to authorized Bisho Rank and return.

- 17. King Williams Town (Origin), Butterworth (Destination) ecbrcad215(31009P31002F10045049)From authorized King Williams Town Rank, along R63 to Komga, along N2 to authorized Butterworth Rank and return.
- King Williams Town (Origin), Keiskammahoek (Amahlati Rural) (Destination) ecbrcad216(31009P3203WN10045050)From authorized King Williams Town Rank, along R63, turn off to authorized Keiskammahoek Rank and return.
- King Williams Town (Origin), Alice (Destination) ecbrcad217(31009P31000B10045051)From authorized King Williams Town Rank, along R63 to authorized Alice Rank and return.
- King Williams Town (Origin), Middeldrift (Middeldrift) (Destination) ecbrcad219(31009P3204EF10045053)From authorized King Williams Town Rank, along R63 to Middledrift and return.
- King Williams Town (Origin), Dimbaza (Buffalo City Rural) (Destination) ecbrcad208(31009P3203T400045040)From authorized King Williams Town Rank, along R63 to Dimbaza Rank and return.
- 22. King Williams Town (Origin), Ginsberg (King Williams Town) (Destination) ecbrcad209(31009P3204BE00045041)From authorized King Williams Town Rank, along N2, join Wodehouse Street to Ginsberg and return.
- King Williams Town (Origin), Peddie (Destination) ecbrcad220(31009P3100GP10045055)From authorized King Williams Town Rank, along N2 to authorized Peddie Rank and return.
- 24. King Williams Town (Origin), Port Elizabeth (Destination) ecbrcad222(31009P3100NP10045057)From authorized King Williams Town Rank, along N2 via Grahamstown to authorized Port Elizabeth Rank and return.
- 25. King Williams Town (Origin), Cape Town Taxi Rank(Cape Town) (Destination) ecbrcad223(31009P4000WB10045058)From authorized King Williams Town Rank, along N2 via Port Elizabeth, George, Riversdale and Somerset West to authorized Cape Town Rank and return.
- 26. King Williams Town (Origin), Cape Town Taxi Rank(Cape Town) (Destination) ecbrcad224(31009P4000WB10045059)From authorized King Williams Town Rank, join R63, continue along R63 via Fort Beaufort, Cookhouse and Somerset East to N9, along N9 to Aberdeen, along R61 to Beaufort West, along N1 through Laingsburg and Paarl to authorized Cape Town Rank and return.
- King Williams Town (Origin), Welkom (Destination) ecbrcad226(31009P7100MF10045061)From authorized King Williams Town Rank, along R346 to join N6, along the N6 to Bloemfontein, join R30 to authorized Welkom Rank and return.
- King Williams Town (Origin), Carletonville (Destination) ecbrcad228(31009P11002P10045063)From authorized King Williams Town Rank, along R346 to join N6, along the N6 to Bloemfontein, join R30 to Klerksdorp, join N12 to Potchefstroom, turn right to authorized Carletonville Rank and return.
- 29. King Williams Town (Origin), Johannesburg Taxi Rank (Destination) ecbrcad231(31009P1000Z310045066)From authorized King Williams Town Rank, along R346 to join N6, along the N6 to Bloemfontein, join R30 to Klerksdorp, join N12 to Potchefstroom, turn right to Carletonville, then right to authorized Johannesburg Rank and return.
- King Williams Town (Origin), Stutterheim (Destination) ecbrcad210(31009P3100KA10045042)From authorized King Williams Town Rank, along R346 to join N6, continue to authorized Stutterheim Rank and return.
- King Williams Town (Origin), Johannesburg Taxi Rank (Destination) ecbrcad233(31009P1000Z310045068)From authorized King Williams Town Rank, along R346 to Stutterheim, along N6 to Bloemfontein, join N1 via Kroonstad to authorized Johannesburg Rank and return.
- 32. King Williams Town (Origin), Secunda (Highveld Ridge) (Destination) ecbrcad229(31009P12059J10047709)From authorized King Williams Town Rank, along R346 to join N6, along the N6 to Bloemfontein, join R30 to Klerksdorp, join N12 to Potchefstroom, turn right to Carletonville and Johannesburg, join N3 to authorized Secunda Rank and return.
- 33. King Williams Town (Origin), Durban Taxi Rank (Destination) ecbrcad237(31009P20018410045072)From authorized King Williams Town Rank, along R63 via Komga to join N2, along N2 authorized Durban Rank and return.

1) AOECALB135030 2) Maliviwe, Wiseman Mpeqeka 7611125488087 3) 2380 Extention 5, Ginsberg Township, King William's Town, 5600 GINSBERG TAXI ASSOCIATION 4) LECALB91441 Additional Authority 5) 1 x 15 (Seating) 6) GINSBERG TAXI ASSOCIATION 343 ZAULA STREET , GINSBERG TOWN SHIP, KING WILLIAMS TOWN, 5601 Gazette Number: G201703

7.1.) Proposed List of Routes – ANNEXURE GITA

7.1.1.) Minibus taxi-type service 7.2.) Current List of Routes

7.2.) Current List of Routes 7.2.1) Minibus taxi-type service

King Williams Town (Origin), Secunda (Highveld Ridge) (Destination) - ecbrcad229(31009P12059J10047709)From authorized King Williams Town Rank, along R346 to join N6, along the N6 to Bloemfontein, join R30 to Klerksdorp, join N12 to Potchefstroom, turn right to Carletonville and Johannesburg, join N3 to authorized Secunda Rank and return. 7.2.1.1. King Williams Town (Origin), Durban Taxi Rank (Destination) - ecbrcad237(31009P20018410045072)From authorized King Williams Town Rank, along R63 via Komga to join N2, along N2 authorized Durban Rank and return. 7.2.1.2. King Williams Town (Origin), Welkom (Destination) - ecbrcad226(31009P7100MF10045061)From authorized King Williams Town Rank, along R346 to join N6, along the N6 to Bloemfontein, join R30 to authorized Welkom Rank and return.

7.2.1.3. King Williams Town (Origin), Carletonville (Destination) - ecbrcad228(31009P11002P10045063)From authorized King Williams Town Rank, along R346 to join N6, along the N6 to Bloemfontein, join R30 to Klerksdorp, join N12 to Potchefstroom, turn right to authorized Carletonville Rank and return.

7.2.1.4. King Williams Town (Origin), Cape Town Taxi Rank(Cape Town) (Destination) -

ecbrcad224(31009P4000WB10045059)From authorized King Williams Town Rank, join R63, continue along R63 via Fort

Beaufort, Cookhouse and Somerset East to N9, along N9 to Aberdeen, along R61 to Beaufort West, along N1 through Laingsburg and Paarl to authorized Cape Town Rank and return.

7.2.1.5. King Williams Town (Origin), Cape Town Taxi Rank(Cape Town) (Destination) -

ecbrcad223(31009P4000WB10045058)From authorized King Williams Town Rank, along N2 via Port Elizabeth, George,

Riversdale and Somerset West to authorized Cape Town Rank and return. 7.2.1.6. King Williams Town (Origin), Port Elizabeth (Destination) - ecbrcad222(31009P3100NP10045057)From authorized King Williams Town Rank, along N2 via Grahamstown to authorized Port Elizabeth Rank and return.

7.2.1.7. King Williams Town (Origin), Peddie (Destination) - ecbrcad220(31009P3100GP10045055)From authorized King Williams Town Rank, along N2 to authorized Peddie Rank and return.

7.2.1.8. King Williams Town (Origin), Alice (Destination) - ecbrcad217(31009P31000B10045051)From authorized King Williams Town Rank, along R63 to authorized Alice Rank and return.

7.2.1.9. King Williams Town (Origin), Middeldrift (Middeldrift) (Destination) - ecbrcad219(31009P3204EF10045053)From authorized King Williams Town Rank, along R63 to Middledrift and return.

7.2.1.1 King Williams Town (Origin), Keiskammahoek (Amahlati Rural) (Destination) -

ecbrcad216(31009P3203WN10045050)From authorized King Williams Town Rank, along R63, turn off to authorized Keiskammahoek Rank and return.

7.2.1.1 King Williams Town (Origin), Butterworth (Destination) - ecbrcad215(31009P31002F10045049)From authorized King Williams Town Rank, along R63 to Komga, along N2 to authorized Butterworth Rank and return.

7.2.1.1 King Williams Town (Origin), Whittlesea/Sada (Destination) - ecbrcad211(31009P3100MO10045044) From authorized King Williams Town Rank, along R346 to join N6, continue via Stutterheim and Cathcart, turn left into R345 to authorized Whittlesea Rank and return.

7.2.1.1 King Williams Town (Origin), Whittlesea (Whittlesea/Sada) (Destination) - ecbrcad212(31009P3203ZP10045045)From authorized King Williams Town Rank, along R63 to Fort Beaufort, along R67 to authorized Whittlesea Rank and return. 7.2.1.1 King Williams Town (Origin), Queenstown Taxi Rank (Destination) - ecbrcad213(31009P30012K10045046)From authorized King Williams Town Rank, along R346 to join N6, continue via Stutterheim and Cathcart to authorized Queenstown Rank and return.

7.2.1.1 King Williams Town (Origin), Ginsberg (King Williams Town) (Destination) - ecbrcad209(31009P3204BE00045041)From authorized King Williams Town Rank, along N2, join Wodehouse Street to Ginsberg and return.

7.2.1.1 King Williams Town (Origin), Stutterheim (Destination) - ecbrcad210(31009P3100KA10045042)From authorized King Williams Town Rank, along R346 to join N6, continue to authorized Stutterheim Rank and return

7.2.1.1 King Williams Town (Origin), Bisho (Destination) - ecbrcad207(31009P3100NQ00045038)From authorized King Williams Town Rank, along R63 to Skobeni-B, join R63 to authorized Bisho Rank and return.

7.2.1.1 King Williams Town (Origin), Dimbaza (Buffalo City Rural) (Destination) - ecbrcad208(31009P3203T400045040)From authorized King Williams Town Rank, along R63 to Dimbaza Rank and return.

7.2.1.1 King Williams Town (Origin), Bisho (Destination) - ecbrcad206(31009P3100NQ00045037)From authorized King Williams Town Rank, along Maitland Road into R63 to authorized Bisho Rank and return.

7.2.1.2 King Williams Town (Origin), East London Taxi Rank (Destination) - ecbrcad205(31009P30012M00045035)From authorized King Williams Town Rank, along N2 to Berlin, then proceed along N2 to authorized East London Rank and return.

7.2.1.2 King Williams Town (Origin), East London Taxi Rank (Destination) - ecbrcad204(31009P30012M00045034)From authorized King Williams Town Rank along N2 to authorized East London Rank and return.

7.2.1.2 King Williams Town (Origin), Mdantsane (East London) (Destination) - ecbrcad203(31009P3204IW00045033)From authorized King Williams Town Rank, along R102 to authorized Mdantsane Rank and return.

7.2.1.2 King Williams Town (Origin), Ilitha Township (Buffalo City Rural) (Destination)

ecbrcad202(31009P3204K400045032)From authorized King Williams Town Rank, along N2 to Ilitha-Ndevana and return. 7.2.1.2 King Williams Town (Origin), Border Technikon (East London) (Destination) -

ecbrcad201(31009P320AFK00045031)From authorized King Williams Town Rank, along N2 to Border Technikon, Berlin and return.

7.2.1.2 King Williams Town (Origin), Berlin (East London) (Destination) - ecbrcad200(31009P3204K500045030) From authorized King Williams Town Rank, along N2 to Berlin Rank and return.

7.2.1.2 King Williams Town (Origin), King Williams Town (Destination) - ecbrcad199(31009P31009P00045029) From authorized King Williams Town Rank to Ndakana, Peelton, Skobeni, Rhamyiba, Luphondweni, Cwengcwe, Kwamxhalanga,

Mxhalanga, Zinyoka, Kwanyande, Balazi, Ethembeni, Liefeld, Nkqantosi, Debe Nek, Gubevu, Bulembu, Kwaqwele,

Mamata, Handasi, Masingata, Pirrie, Modaka, Zigodlo, Bonke, Godidi, Kwajubisa, Zimbaba, Mtyolo, Kwalini, Rhayi, Noncampa, Gwaba, Gxwalane, Bhele, Qaga, Masele, Qugqwala, Tyata, Kalana, Tamarha, Dolomba, Zalarha, Mtati, Dubu, Zwelitsha, Machibini, Mimosa Park, Welcome Wood, Gwili-Gwili, Qongqotha, Gwethu, Twecu, Mlakalaka, Phakamisa, Breidbach, Mount Coke and Ndileka return.

7.2.1.2 King Williams Town (Origin), King Williams Town (Destination) - ecbrcad198(31009P31009P00045028) From authorized King Williams Town Rank to any designated Taxi Stop/Rank within King Williams Town and return.

7.2.1.2 Bisho (Origin), Mdantsane (East London) (Destination) - ecbrcad083(3100NQ3204IW00044809)From authorized Bisho Rank, along N2 and R102 to authorized Mdantsane Rank and return.

7.2.1.2 Bisho (Origin), Berlin (East London) (Destination) - ecbrcad084(3100NQ3204K500044810)From authorized Bisho Rank, along N2 to authorized Berlin Rank and return.

7.2.1.3 Bisho (Origin), Border Technikon (Buffalo City Rural) (Destination) - ecbrcad085(3100NQ3204KD00044812)From authorized Bisho Rank, along N2 to Border Technikon, Berlin and return.

1) AOECALB135603 2) MTHOBELI ATTWELL MOSS 6908135695086 3) 343 Cwayi Street, Ginsberg, KING WILLIAMS TOWN, 5601 GINSBERG TAXI ASSOCIATION 4) LECALB61100 Additional Authority 5) 1 x 15 (Seating) 6) GINSBERG TAXI ASSOCIATION 343 ZAULA STREET , GINSBERG TOWN SHIP, KING WILLIAMS TOWN, 5601 Gazette Number: G201703 7.1.) Proposed List of Routes - ANNEXURE GITA

7.1.1.) Minibus taxi-type service

7.2.) Current List of Routes

7.2.1.) Minibus taxi-type service

King Williams Town (Origin), Secunda (Highveld Ridge) (Destination) - ecbrcad229(31009P12059J10047709)From authorized King Williams Town Rank, along R346 to join N6, along the N6 to Bloemfontein, join R30 to Klerksdorp, join N12 to Potchefstroom, turn right to Carletonville and Johannesburg, join N3 to authorized Secunda Rank and return.

7.2.1.1. King Williams Town (Origin), Queenstown Taxi Rank (Destination) - ecbrcad213(31009P30012K10045046)From authorized King Williams Town Rank, along R346 to join N6, continue via Stutterheim and Cathcart to authorized Queenstown Rank and return.

7.2.1.2. King Williams Town (Origin), Whittlesea (Whittlesea/Sada) (Destination) - ecbrcad212(31009P3203ZP10045045)From authorized King Williams Town Rank, along R63 to Fort Beaufort, along R67 to authorized Whittlesea Rank and return. 7.2.1.3. King Williams Town (Origin), Ginsberg (King Williams Town) (Destination) - ecbrcad209(31009P3204BE00045041)From

authorized King Williams Town Rank, along N2, join Wodehouse Street to Ginsberg and return. 7.2.1.4. King Williams Town (Origin), Dimbaza (Buffalo City Rural) (Destination) - ecbrcad208(31009P3203T400045040)From

authorized King Williams Town Rank, along R63 to Dimbaza Rank and return.

7.2.1.5. King Williams Town (Origin), Bisho (Destination) - ecbrcad207(31009P3100NQ00045038)From authorized King Williams Town Rank, along R63 to Skobeni-B, join R63 to authorized Bisho Rank and return.

7.2.1.6. King Williams Town (Origin), Whittlesea/Sada (Destination) - ecbrcad211(31009P3100MO10045044)From authorized King Williams Town Rank, along R346 to join N6, continue via Stutterheim and Cathcart, turn left into R345 to authorized Whittlesea Rank and return.

7.2.1.7. King Williams Town (Origin), Bisho (Destination) - ecbrcad206(31009P3100NQ00045037)From authorized King Williams Town Rank, along Maitland Road into R63 to authorized Bisho Rank and return.

7.2.1.8. King Williams Town (Origin), East London Taxi Rank (Destination) - ecbrcad204(31009P30012M00045034)From authorized King Williams Town Rank along N2 to authorized East London Rank and return.

7.2.1.9. King Williams Town (Origin), East London Taxi Rank (Destination) - ecbrcad205(31009P30012M00045035)From authorized King Williams Town Rank, along N2 to Berlin, then proceed along N2 to authorized East London Rank and return.

7.2.1.1 King Williams Town (Origin), Ilitha Township (Buffalo City Rural) (Destination) -

ecbrcad202(31009P3204K400045032)From authorized King Williams Town Rank, along N2 to Ilitha-Ndevana and return. 7.2.1.1 King Williams Town (Origin), Mdantsane (East London) (Destination) - ecbrcad203(31009P3204IW00045033)From authorized King Williams Town Rank, along R102 to authorized Mdantsane Rank and return.

7.2.1.1 King Williams Town (Origin), Border Technikon (East London) (Destination) -

ecbrcad201(31009P320AFK00045031)From authorized King Williams Town Rank, along N2 to Border Technikon, Berlin and return.

7.2.1.1 King Williams Town (Origin), King Williams Town (Destination) - ecbrcad198(31009P31009P00045028)From authorized King Williams Town Rank to any designated Taxi Stop/Rank within King Williams Town and return.

7.2.1.1 King Williams Town (Origin), Berlin (East London) (Destination) - ecbrcad200(31009P3204K500045030)From authorized King Williams Town Rank, along N2 to Berlin Rank and return.

7.2.1.1 King Williams Town (Origin), King Williams Town (Destination) - ecbrcad199(31009P31009P00045029)From authorized King Williams Town Rank to Ndakana, Peelton, Skobeni, Rhamyiba, Luphondweni, Cwengcwe, Kwamxhalanga,

Mxhalanga, Zinyoka, Kwanyande, Balazi, Ethembeni, Liefeld, Nkqantosi, Debe Nek, Gubevu, Bulembu, Kwaqwele, Mamata, Handasi, Masingata, Pirrie, Modaka, Zigodlo, Bonke, Godidi, Kwajubisa, Zimbaba, Mtyolo, Kwalini, Rhayi, Noncampa, Gwaba, Gxwalane, Bhele, Qaga, Masele, Qugqwala, Tyata, Kalana, Tamarha, Dolomba, Zalarha, Mtati, Dubu, Zwelitsha, Machibini, Mimosa Park, Welcome Wood, Gwili-Gwili, Qongqotha, Gwethu, Twecu, Mlakalaka, Phakamisa, Breidbach, Mount Coke and Ndileka return.

7.2.1.1 King Williams Town (Origin), Cape Town Taxi Rank(Cape Town) (Destination) -

ecbrcad224(31009P4000WB10045059)From authorized King Williams Town Rank, join R63, continue along R63 via Fort Beaufort, Cookhouse and Somerset East to N9, along N9 to Aberdeen, along R61 to Beaufort West, along N1 through Laingsburg and Paarl to authorized Cape Town Rank and return.

7.2.1.1 King Williams Town (Origin), Welkom (Destination) - ecbrcad226(31009P7100MF10045061)From authorized King Williams Town Rank, along R346 to join N6, along the N6 to Bloemfontein, join R30 to authorized Welkom Rank and return.

7.2.1.1 King Williams Town (Origin), Port Elizabeth (Destination) - ecbrcad222(31009P3100NP10045057)From authorized King Williams Town Rank, along N2 via Grahamstown to authorized Port Elizabeth Rank and return.

7.2.1.1 King Williams Town (Origin), Cape Town Taxi Rank(Cape Town) (Destination) -

ecbrcad223(31009P4000WB10045058)From authorized King Williams Town Rank, along N2 via Port Elizabeth, George, Riversdale and Somerset West to authorized Cape Town Rank and return.

7.2.1.2 King Williams Town (Origin), Middeldrift (Middeldrift) (Destination) - ecbrcad219(31009P3204EF10045053)From authorized King Williams Town Rank, along R63 to Middledrift and return.

7.2.1.2 King Williams Town (Origin), Peddie (Destination) - ecbrcad220(31009P3100GP10045055)From authorized King Williams Town Rank, along N2 to authorized Peddie Rank and return.

7.2.1.2 King Williams Town (Origin), Alice (Destination) - ecbrcad217(31009P31000B10045051)From authorized King Williams Town Rank, along R63 to authorized Alice Rank and return.

7.2.1.2 King Williams Town (Origin), Stutterheim (Destination) - ecbrcad210(31009P3100KA10045042)From authorized King Williams Town Rank, along R346 to join N6, continue to authorized Stutterheim Rank and return.

7.2.1.2 King Williams Town (Origin), Keiskammahoek (Amahlati Rural) (Destination) -

ecbrcad216(31009P3203WN10045050)From authorized King Williams Town Rank, along R63, turn off to authorized Keiskammahoek Rank and return.

7.2.1.2 King Williams Town (Origin), Butterworth (Destination) - ecbrcad215(31009P31002F10045049)From authorized King Williams Town Rank, along R63 to Komga, along N2 to authorized Butterworth Rank and return.

7.2.1.2 King Williams Town (Origin), Carletonville (Destination) - ecbrcad228(31009P11002P10045063)From authorized King Williams Town Rank, along R346 to join N6, along the N6 to Bloemfontein, join R30 to Klerksdorp, join N12 to Potchefstroom, turn right to authorized Carletonville Rank and return.

7.2.1.2 Bisho (Origin), Berlin (East London) (Destination) - ecbrcad084(3100NQ3204K500044810)From authorized Bisho Rank, along N2 to authorized Berlin Rank and return.

7.2.1.2 Bisho (Origin), Border Technikon (Buffalo City Rural) (Destination) - ecbrcad085(3100NQ3204KD00044812)From authorized Bisho Rank, along N2 to Border Technikon, Berlin and return.

7.2.1.2 Bisho (Origin), Mdantsane (East London) (Destination) - ecbrcad083(3100NQ3204IW00044809)From authorized Bisho Rank, along N2 and R102 to authorized Mdantsane Rank and return.

ANNEXURE IDTA

- Idutywa (Origin), Cape Town Taxi Rank(Cape Town) (Destination) ecbrcad163(31008B4000WB10044979)From authorized Idutywa Rank, along N2 to East London, join R72 via Port Alfred, join N2 via Port Elizabeth, Plettenberg Bay,Knysna,by-pass George, Mossel Bay, and Somerset West to Cape Town Taxi Rank and return.
- Idutywa (Origin), Cape Town Taxi Rank(Cape Town) (Destination) ecbrcad164(31008B4000WB10044981)From Idutywa Taxi Rank, join N2 towards Butterworth, turn right at Ndabakazi at the junction towards Ngqamakwe, pass Tsomo, join R61 towards Queenstown, along R61 towards Tarkastad, Cradock, Graaf-Reinet, Aberdeen,join N1 at Beaufort West, pass through Laingsburg, Worcester, Paarl to Cape Town Taxi Rank and return the same route.
- 3. Idutywa (Origin), Cape Town Taxi Rank(Cape Town) (Destination) ECBRCAD01667(31008B4000WB10192694)From Dutywa Taxi Rank join N2 via Butterworth, East London, join R72 via Port Alfred, Alexandria, join N2 via Port Elizabeth, Humansdorp, Plettenberg Bay, Knysna, George, Mossel Bay, Albertinia, Riversdale, Heidelberg, Swellendam, Riviersonderend, Caledon, Botrivier, Grabouw, Strand, Somerset West, Khayelitsha, or via Hermanus along R320 or along N2 join R60 via Ashton, Robertson, Worceter, or along R43 via Villisdorp, or along N2 join R63 via Komga, King William's Town, Alice, Fort Beautfort, Adelaide, Bedford, Cookhouse, Somerset East, Pearston, Graaff-Reinet, join N9 towards Aberdeen, join R61 towards Beaufort West, join N1 via Lainsburg, Touws Rivier, Worcester, Paarl, Bellville, or along N2 via Peddie, Grahamstown or at Ndabakazi Junction join R409 via Ngqamakhwe, Tsomo, join R61 via Queenstown, Tarkastad, Cradock, join N10, take R61 and join N9 towards Graaff-Reinet to Cape Town Taxi Rank and return either way on the same routes.
- 4. Idutywa (Origin), Durban Taxi Rank (Destination) ECBRCAD01668(31008B20018410192695)From Dutywa Taxi Rank join N2 via Mthatha, Tsolo, Qumbu, Mount Frere, Mount Ayliff, Kokstad, Harding, Port Shepstone, or along R61 via Port St. Johns, Lusikisiki, Flagstaff, Bizana, Port Edward, or along R56 via Umzimkhulu, Ixopo, Richmond, Pietermaritzburg, join N3 to Durban and return either way on the same routes
- Idutywa (Origin), Elliotdale (Destination) ECBRCAD01669(31008B31005500192697)From Dutywa Taxi Rank join N2 via Viedgesville, Mqanduli, or along N2 turn right at Bityi Junction to Elliotdale Taxi Rank and return either way on the same route.
- 6. Idutywa (Origin), JOHANNESBURG PARK CITY MAIN TAXI RANK (Destination) -ECBRCAD01700(31008B1001S010192698)From Dutywa Taxi Rank join R408 towards Ngcobo, join R61 via Cofimvaba, Queenstown, join N6 via Jamestown, Aliwal North, Rouxville, Smithvield, Reddersburg, Bloemfontein, join N1 via Kroonstad, or join R721 via Parys, join R500 via Fochville, Carletonville, join N12 or jon R30 via Braandfort, Theunissen, Virginia, Welkom, Odendaaalsrus, Bothaville, Orkney, Klerksdorp, Ventersdorp, Derby, Rustenburg, join R510 towards Northam, join N12 or via Klerksdorp, join N12 via Pochefstroom, or via Rouxville along R26 via Zastron, Wepener, Hobhouse, join N8 towards Ladybrand via Bethlehem, join R714 towards Warden along N3 join R103 towards Vrdee join R546 via Standerton, Seccunda, join N17 or along N2 via Mthatha, Mount Frere, Kokstad, join R617 via Franklin, Underberg, Bulwer, join N3 via Howick, Mooi River, Escourt, Van Reenen, Harrismith, Warden, Villiers, or join R393 towards Elliot via Barkly East along R58 turn off R392 towards Sterkspruit, join R726 towards Zastron or along N1 join N5 via Winburg, Senekal, Bethlehem to Johannesburg Taxi Rank and return either way on the same routes.
- Idutywa AA (Idutywa) (Origin), Idutywa (Destination) ECBRCAD01701(3203Y131008B00192700)From Doti, Colosa, Govan Mbeki, Timane, Xhomo, Mazwayi, Candu, Mtentu, Chizele, Collywobles or via Goodhope, Sofute, Ngcingwana, Malingatshoni, Taleni, Bobeni, or via Ggxakaxa, Wakeni, Emgcwe, Qhorha, or via Mputi, Zingcuka, Mapipa, Xeni, Sinqumeni, Hlobo, Mbewuleni, Ziwundwana, Kukhethi, Sikhobeni, Kumlindini, Mqonci, Ngonyama, Tshazibana, Gwadana, Dadamba, Clarkebury to Dutywa and return.
- 8. Idutywa (Origin), Idutywa (Destination) ecbrcad153(31008B31008B00044928)From authorized Idutywa Rank to any point within Idutywa and return.
- 9. Idutywa (Origin), Willowvale AA (Willowvale) (Destination) ecbrcad155(31008B3203XT00044930)From authorized Idutywa Rank, along unmarked road to Willowvale Rank and return.
- 10. Idutywa (Origin), East London Taxi Rank (Destination) ecbrcad158(31008B30012M10044933)From authorized Idutywa Rank, along N2, join Northeast Expressway to authorized East London Rank and return.
- 11. Idutywa (Origin), Siwalala Taxi Rank (Destination) ecbrcad159(31008B30014I10044934)From authorized Idutywa Rank, along N2 to authorized Umtata Rank and return.
- 12. Idutywa (Origin), Butterworth (Destination) ecbrcad156(31008B31002F10044931)From authorized Idutywa Rank, along N2 to Butterworth Rank and return.
- 13. Idutywa (Origin), Engcobo (Destination) ecbrcad160(31008B31005D10044935)From Idutywa Rank, along N2, right along R409 via Ngqamakwe to R61, along R61 to Engcobo Rank and return.
- Idutywa (Origin), Johannesburg Taxi Rank (Destination) ecbrcad165(31008B1000Z310044982)From authorized Idutywa Rank, turn-off via Nqamakwe and Tsomo to R61, along R61, join N6 via Queenstown, join N1 bypassing Bloemfontein via Kroonstad to authorized Johannesburg Rank and return.
- 15. Idutywa (Origin), Durban Taxi Rank (Destination) ecbrcad166(31008B20018410044984)From authorized Idutywa Rank, along N2 to authorized Durban Rank and return.
- 16. Idutywa (Origin), Mbhashe Rural (Destination) ecbrcad154a(31008B3100DA00162690)From authorized Idutywa Rank to Locations within 15 km, as well as to Xhora(Elliotdale),Coughlan, Weza, Gwadana, Cizele and Mputi and return.

1) AOECALB135663 2) BONGANI GLADSTONE JWAMBI 7506135269081 3) P.O. BOX 70801, IDUTYWA, 5000 Idutywa Taxi Association 4) New OL 5) 1 x 6 (Seating) 6) Idutywa Taxi Association PO Box 114, Idutywa, Idutywa, 5001 Gazette Number: G201703 7.1.) Proposed List of Routes – ANNEXURE IDTA

7.1.1.) Minibus taxi-type service

1) AOECALB135666 2) YAMKELA MPAYIPELI 9012095828089 3) P.O. BOX 182, IDUTYWA, 5000 Idutywa Taxi Association 4) New OL 5) 1 x 21 (Seating) 6) Idutywa Taxi Association PO Box 114, Idutywa, Idutywa, 5001 Gazette Number: G201703 7.1.) Proposed List of Routes – ANNEXURE IDTA

7.1.1.) Minibus taxi-type service

1) AOECALB135670 2) M. Jim 7008185793086 3) P.O. Box 179, DUTYWA, 5000 Idutywa Taxi Association 4) New OL 5) 1 x 21 (Seating) 6) Idutywa Taxi Association PO Box 114, Idutywa, Idutywa, 5001 Gazette Number: G201703 7.1.) Proposed List of Routes – ANNEXURE IDTA 7.1.1.) Minibus taxi-type service

1) AOECALB135994 2) MASANDE ELLIOT MANYINGWA 8502026845088 3) 38371 Phase 3 Scenery Park, East London, East London, 5201 Idutywa Taxi Association 4) New OL 5) 1 x 15 (Seating) 6) Gazette Number: G201703 7.1.) Proposed List of Routes – ANNEXURE IDTA 7.1.1.) Minibus taxi-type service

ANNEXURE IDUTA

- 1. Idutywa (Origin), Port Elizabeth (Destination) ecbrcad161(31008B3100NP10044977)From authorized Idutywa Rank, along N2 to East London, join R72 via Port Alfred, join N2 to authorized Port Elizabeth Rank and return.
- 2. Idutywa (Origin), Port Elizabeth (Destination) ecbrcad162(31008B3100NP10044978)From authorized Idutywa Rank, along N2 to Komga, join R63 via King Williams Town, along N2 to authorized Port Elizabeth Rank and return.
- 3. Idutywa (Origin), Cape Town Taxi Rank(Cape Town) (Destination) ecbrcad163(31008B4000WB10044979)From authorized Idutywa Rank, along N2 to East London, join R72 via Port Alfred, join N2 via Port Elizabeth, Plettenberg Bay,Knysna,by-pass George, Mossel Bay, and Somerset West to Cape Town Taxi Rank and return.
- 4. Idutywa (Origin), Idutywa AA (Idutywa) (Destination) ecbrcad0173(31008B3203Y100209225) From Idutywa taxi rank to Doti,Colosa, Govan Mbeki,drop and pickup, Timane,Xhomo, Mazwai,Candy,Mthentu drop and pickup, chizele, Collywobbles or towards Goodhope, Sofute,Ngcingwana drop and pickup, Malingatshoni,Taleni,Bobenior towards Ngxakaxa, Wakeni Emgcwe, Sinqumeni,Hlobo, Mbewuleni Ziwundwane drop and pickup, Khethu,Sikhobeni,Lindini,Mqonci drop and pickup,Ngonyama, Tshazibana, Khothana,Gwadana drop and pickup Dodamba, Clarkbury or towards Bende,Fort Malan,Auckland, Lubomvini drop and pickup and return on the same route
- 5. Idutywa (Origin), Klerksdorp (Destination) ecbrcad0169(31008B61009S10209218)From Idutywa taxi rank along R408to Engcobo and joinR393 to Elliot take R58 to Barkly East, proceed to Aliwal North join N6 to Rouxville,Smithfield,Reddersburg to Bloemfontein drop and pickup, join N1 and take R30 to Brandfort,Thennissen,Virginia to Welkom proceed to Odendaalsrus along R30 to Orkney proceed to R30 to Klerksdorp pick and drop and return at the same route.
- 6. Idutywa (Origin), Rustenburg (Destination) ecbrcad0165(31008B6100IN10209213)From Idutywa taxi rank along R408 to Engcobo join R393 at Cala junction to Elliot,take R58 to Barkly East proceed to Aliwal North, join N6 to Rouxville,Smithfield,Reddersburg,to Bloemfontein drop and pickup take N1 by-pass join R30 to Karee, Brandfort,Thennissen,Virginia to Virginia to Welkom,take R70 to Reebeckstad,proceed to R30 to Odendaalsrus,Bothaville along R30 to Orkney to Klerksdorp proceed to R30 to Brakspruit,bypass N14 to Ventersdorp,Swartplaas, Derby cross R509 to Rustenburg, join R510 to Northam drop and pickup and return on the same route
- 7. Idutywa (Origin), Johannesburg South (Destination) ecbrcad0168(31008B11008Z10209217)From Idutywa taxi rank along R408 to Engcobo, proceed to Cala junction join R58 to Elliot, proceed to R508 tp Barkly East,Aliwal North, join N6 to Rouxville,Smithfiels, Reddrsburg to Bloemfontein join R30 tp Brandford, Thennissen, Virginia, proceed to R30 Welkom, Reenecstad and join R721 to Vredefort and join R59 to Parys and join R500 to Foschville and join N12 to Johannesburg drop and pickup and return on the same route. Or From Idutywa taxi along N2 to Butterworth join R409 to Nqamakwe, Tsomo join R61 to Cofimvaba join N6 to Queenstown proceed to N6 Jamestown,Aliwal North Rouxville,Smithfield, Redderburg to Bloemfontein and join Ventersburg,Kroonstad to Johannesburg drop and pickup and return on the same route
- Idutywa (Origin), Carletonville (Destination) ecbrcad0167(31008B11002P10209215)From Idutywa taxi rank along r408 to Engcobo proceed to r393 at Cala join r56 tp Elliot. Take R58 to Barkly East proceed to Aliwal North join N6 to Rouxville,Smithfield,Reddersburg to Bloemfontein take N1 by-passing join R30 tp Karee,Brandfort Thennissen, Virginia to Kroonstad join r721 to Vredefort join R59 to Parys.take R500 tp Foschivlle to Carletonville drop and pickup and return on the same route
- 9. Idutywa (Origin), Johannesburg Taxi Rank (Destination) ecbrcad0156(31008B1000Z310186185)From Dutywa Taxi Rank along R408 towards Ngcobo and join R61 via Cofimvaba, Queenstown, join N6 via Jamestown, Aliwal North, Rouxbille, Smithfield, Reddersburg, Bloemfontein, join N1 via Kroonstad or join R721 via Parys, join R500 via Fochville, Carletonville, join N12 or join R30 via Brandfort, Theunissen, Virginia, Welkom, Odendaalsrus, Bothaville, Orkney, Klerksdorp, Ventersdorp, Derby, Rustenburg, join R510 via Northam, join N12 via Klerksdorp, Potchefstroom or via Rouxville along R26 via Zastron, Wepenaar, Hobhouse, join N8 towards Ladybrand, via Bethlehem, join R714 towards Warden, along N3 join R103 towards Vrede join R546 via Standerton, Secuunda, join N17 or along N2 via Mthatha, Mount Frere, Kokstad, join R617,via Franklin, Underberg, Bulwer, join N3 via Howick, Mooi River, Escourt, Van Reenen, Harrismith, Warden, Villiers or along R393 towards Elliot via Barkly East, join R58 and turn off along R392 towards Sterkspruit, join R726 towards Zastron or along N1, join N5 via Winburg, Senekal, Bethlehem to Johannesburg Taxi Rank and return either way on the same routes.

- Idutywa (Origin), Durban Taxi Rank (Destination) ecbrcad0155(31008B20018410186184)From Dutywa Taxi Rank along N2 via Mthatha, Tsolo, Qumbu, Mount Frere, Mount Ayliff, Kokstad, Harding, Port Shepstone or along R61 via Port st. Johns, Lusikisiki, Flagstaff, Bizana, Port Edward or along R56 via Umzimkhulu, Ixopo, Richmond, Pietermaritzburg, join N3 to Durban and return either way on the same routes.
- 11. Idutywa (Origin), Willowvale (Destination) ecbrcad0157(31008B3100MS00209127)From Dutywa Taxi Rank along unmarked road to Willowvale Taxi Rank and return the same route.
- 12. Idutywa (Origin), East London (Destination) ecbrcad0159(31008B31004U10209196)From Idutywa taxi along N2 to Butterworth join North East Expres to East London drop and pick up and return on the same route.
- Idutywa (Origin), Elliotdale (Destination) ecbrcad0158(31008B31005500209128)From Dutywa Taxi Rank join N2 via Viedgesville, Mqanduli or turn right at Bityi Junction to Elliotdale Taxi Rank, drop off and pick up and return either way on the same routes.
- 14. Idutywa (Origin), Durban Metro (Destination) ecbrcad0161(31008B21004R10209201)from Idutywa taxi rank along N2 to Umtata,Tsolo Qumbu,Mt.Frere,Mt.Ayliff,Kokstad Harding, Port Shepstone or along R1 tp Port St. Johns, Lusikisiki,Flagstaff,Bizana, Port Edward or along R56 to Mzimkhulu,Ixopo,Richmond,Pietermaritzburg,join N3 to Durban drop and pickup and return on the same route
- Idutywa (Origin), Port Elizabeth (Destination) ecbrcad0163(31008B3100NP10209210)From Idutywa taxi rank along N2 to Butterworth,East London join N2 at Ncanara,Colchester,Cogega to Port Elizabeth drop and pick up and return on the same route
- Idutywa (Origin), Port Elizabeth (Destination) ecbrcad0164(31008B3100NP10209211)From Idutywa taxi rank along N2 to Butterworth,join R63 to Komga, Bisho,King Williamstown, join N2 to Peddie, Grahamstown,Colchester,Coega to Port Elizabeth drop and pickup and return on the same route
- 17. Idutywa (Origin), King Williams Town (Destination) ecbrcad0162(31008B31009P10209209)From Idutywa taxi rank along N2 to Butterworth turn off R63 to Komga, King Williamstown drop and pickup and return on the same route
- Idutywa (Origin), Elliotdale (Destination) ecbrcad0160(31008B31005500209197)From Idutywa taxi rand along N2 to by passing to Elliotdale drop and pickup and return on the same route
- 19. Idutywa (Origin), Mbhashe Rural (Destination) ecbrcad154a(31008B3100DA00162690)From authorized Idutywa Rank to Locations within 15 km, as well as to Xhora(Elliotdale),Coughlan, Weza, Gwadana, Cizele and Mputi and return.
- 20. Idutywa (Origin), Cape Town Taxi Rank(Cape Town) (Destination) ecbrcad164(31008B4000WB10044981)From Idutywa Taxi Rank, join N2 towards Butterworth, turn right at Ndabakazi at the junction towards Ngqamakwe, pass Tsomo, join R61 towards Queenstown, along R61 towards Tarkastad, Cradock, Graaf-Reinet, Aberdeen,join N1 at Beaufort West, pass through Laingsburg, Worcester, Paarl to Cape Town Taxi Rank and return the same route.
- 21. Idutywa (Origin), Johannesburg Taxi Rank (Destination) ecbrcad165(31008B1000Z310044982)From authorized Idutywa Rank, turn-off via Nqamakwe and Tsomo to R61, along R61, join N6 via Queenstown, join N1 bypassing Bloemfontein via Kroonstad to authorized Johannesburg Rank and return.
- 22. Idutywa AA (Idutywa) (Origin), Idutywa (Destination) ecbrcad0153(3203Y131008B00186182)From Doti,Colosa, Govan Mbeki, Timane, Xhomo, Mazwayi, Candu, Mtentu, Chizele, Collywobles or towards Good Hope, Sofute, Ngcingwana, Malingatshoni, Taleni, Bobeni, or towards Ngxakaxa, Wakeni, emgcwe, Sinqumeni, Hlobo, Mbewuleni, Ziwundwana, Kukhethi, Sikhobeni, Kulindini, Mqonci, Ngonyama, Tshazibana, Khothana, Gwadand, Dadamba, Clarkebury, or towards Bende, Fort Malan, Dakland, Lubomvini to Dutywa Taxi Rank and return either way on the same routes.
- 23. Idutywa (Origin), Cape Town Taxi Rank(Cape Town) (Destination) ecbrcad0154(31008B4000WB10186183)From Dutywa Taxi Rank along N2 via Butterworth, East London, join R72 via Port Alfred, Alexandria, join N2 via Port Elizabeth, Humansdorp, Plettenberg Bay, Knysna, George, Mossel Bay, Albertinia, Riversdale, Heidelberg, Swellendam, Riverssonderend, Caledon, Botrivier, Grabouw, Strand, Somerset West, Khayelitsha or via Hermanus along R320 or alond N2 join R60 via Ashton, Robertson, Worceter, or along R43 via Villiesdorp or along N2 jon R63 via Komga, King William's Town, Alice, Fort Beautfort, Adelaide, Bedford, Cookhouse, Somerset East, Pearston, Graaff-Reinet, join N9 towards Aberdee, join R61 towards Beaufort West, join N1 via Lainsburg, Touws Rivier, Worcerter, Paarl, Bellville, or along N2 via Peddie, Grahamstown or towards Ndabakazi Junction join R409 via Ngqamakhwe, Tsomo, join R61 via Queenstown, Tarkastad, Cradock, join N10 and take R61 and join N9 to Cape Town Taxi Rank and return either way on the same routes.
- 24. Idutywa (Origin), Durban Taxi Rank (Destination) ecbrcad166(31008B20018410044984)From authorized Idutywa Rank, along N2 to authorized Durban Rank and return.
- 25. Idutywa (Origin), Engcobo (Destination) ecbrcad0170(31008B31005D10209219)From Idutywa taxi rank along R61 to Engcobo drop and pick up and return on the same route
- 26. Idutywa (Origin), Secunda Taxi Rank(Secunda) (Destination) ecbrcad0172(31008B8000RL10209224)From Idutywa taxi rank take R408 to Engcobo and proceed to join R393 to Elliot,take R58 t[Barkly East,Aliwal North, Take N6 to Rouxville,take r26 and join N8 to Ladybrand proceed along R26 to Ficksburg,Fourisburg to Bethelehem take R714 to Kransfontein proceed to Warden join R103 and proceed to Vrede,take R546 to Mayorville,Standerton,Charlescillirs to Secunda drop and pickup and return on the same route. Or From Idutywa taxi rank take r408 to Engcobo proceed along R408 and join R393 to Elliot.From Elliot take R58 tp Barkly East and proceed Lady Grey, Hersche,Blue Gums, Sterkspruit,proceed to R726 to Zastron,join R26 to Vanstandensrus Wepener, Hobhouse proceed along R26 to Ficksburg,Fourisburg to Bethlehem,take R741 to Kransfontein proceed to Warden along N3 from WardenjoinR103 and turn to Vrede,take R546 to Mayorville,Standerton,Charlescillirs to Secunda drop and pickup and return on the same route.

- Idutywa (Origin), Willowvale (Destination) ecbrcad0171(31008B3100MS00209220)From Idutywa taxi rank along unmarked road to Willowvale drop and pickup and return on the same route.
- Idutywa (Origin), Idutywa (Destination) ecbrcad153(31008B31008B00044928)From authorized Idutywa Rank to any point within Idutywa and return.
- Idutywa (Origin), Willowvale AA (Willowvale) (Destination) ecbrcad155(31008B3203XT00044930)From authorized Idutywa Rank, along unmarked road to Willowvale Rank and return.
- Idutywa (Origin), Butterworth (Destination) ecbrcad156(31008B31002F10044931)From authorized Idutywa Rank, along N2 to Butterworth Rank and return.
- Idutywa (Origin), King Williams Town (Destination) ecbrcad157(31008B31009P10044932)From authorized Idutywa Rank, along N2 to Komga, along R63 via Kei Road to authorized King Williams Town Rank and return.
- 32. Idutywa (Origin), East London Taxi Rank (Destination) ecbrcad158(31008B30012M10044933)From authorized Idutywa Rank, along N2, join Northeast Expressway to authorized East London Rank and return.
- Idutywa (Origin), Siwalala Taxi Rank (Destination) ecbrcad159(31008B30014I10044934)From authorized Idutywa Rank, along N2 to authorized Umtata Rank and return.
- Idutywa (Origin), Engcobo (Destination) ecbrcad160(31008B31005D10044935)From Idutywa Rank, along N2, right along R409 via Ngqamakwe to R61, along R61 to Engcobo Rank and return.

1) AOECALB135100 2) WANI QEKELESHE 6103185764087 3) P.O. BOX 199, IDUTYWA, 5000 IDUTYWA Uncedo Service Taxi Association 4) New OL 5) 1 x 15 (Seating) 6) IDUTYWA Uncedo Service Taxi Association P.O Box 125, Idutywa, 5000 Gazette Number: G201703 7.1.) Proposed List of Routes – ANNEXURE IDUTA

7.1.1.) Minibus taxi-type service

1) AOECALB135109 2) ZAKELE NKONYANA 5701035812088 3) P.O. BOX 252, IDUTYWA, 5000 IDUTYWA Uncedo Service Taxi Association 4) New OL 5) 1 x 6 (Seating) 6) Gazette Number: G201703

7.1.) Proposed List of Routes – ANNEXURE IDUTA

7.1.1.) Minibus taxi-type service

1) AOECALB135110 2) ZAKELE NKONYANA 5701035812088 3) P.O. BOX 252, IDUTYWA, 5000 IDUTYWA Uncedo Service Taxi Association 4) New OL 5) 1 x 15 (Seating) 6) Gazette Number: G201703

7.1.) Proposed List of Routes - ANNEXUR IDUTA

7.1.1.) Minibus taxi-type service

1) AOECALB135193 2) MONDE MNGWETA 8308125969088 3) P.O. BOX 163, IDUTYWA, 5000 IDUTYWA Uncedo Service Taxi Association 4) New OL 5) 1 x 6 (Seating) 6) IDUTYWA Uncedo Service Taxi Association P.O Box 125, Idutywa, 5000 Gazette Number: G201703 7.1.) Proposed List of Routes – ANNEXURE IDUTA

7.1.1.) Minibus taxi-type service

1) AOECALB135456 2) S NOTSHOKOVU 8110106405086 3) P.O. BOX 2506, IDUTYWA, 5000 IDUTYWA Uncedo Service Taxi Association 4) New OL 5) 1 x 15 (Seating) 6) IDUTYWA Uncedo Service Taxi Association P.O Box 125, Idutywa, 5000 Gazette Number: G201703 7.1.) Proposed List of Routes – ANNEXURE IDUTA

7.1.1.) Minibus taxi-type service

ANNEXURE IVTA

- King Williams Town (Origin), Carletonville (Destination) ecbrcad228(31009P11002P10045063)From authorized King Williams Town Rank, along R346 to join N6, along the N6 to Bloemfontein, join R30 to Klerksdorp, join N12 to Potchefstroom, turn right to authorized Carletonville Rank and return.
- King Williams Town (Origin), Johannesburg Taxi Rank (Destination) ecbrcad231(31009P1000Z310045066)From authorized King Williams Town Rank, along R346 to join N6, along the N6 to Bloemfontein, join R30 to Klerksdorp, join N12 to Potchefstroom, turn right to Carletonville, then right to authorized Johannesburg Rank and return.
- King Williams Town (Origin), Johannesburg Taxi Rank (Destination) ecbrcad233(31009P1000Z310045068)From authorized King Williams Town Rank, along R346 to Stutterheim, along N6 to Bloemfontein, join N1 via Kroonstad to authorized Johannesburg Rank and return.
- 4. King Williams Town (Origin), Pretorius & Van Der Waldt (Pretorius & Van Der Waldt) (Destination) ecbrcad234(31009P1000L810045069)From authorized King Williams Town Rank, along R346 to join N6, along the N6 to Bloemfontein, join R30 to Klerksdorp, join N12 to Potchefstroom, turn right to Carletonville and Johannesburg, along N1 to authorized Pretoria Rank and return.
- 5. King Williams Town (Origin), Pietersburg (Destination) ecbrcad235(31009P5100H410045070)From authorized King Williams Town Rank, along R346 to join N6, along the N6 to Bloemfontein, join R30 to Klerksdorp, join N12 to Potchefstroom, turn right to Carletonville and Johannesburg, along N1 via Pretoria and Potgietersrus to authorized Pietersburg Rank and return.
- 6. King Williams Town (Origin), Siwalala Taxi Rank (Destination) ecbrcad236(31009P30014I10045071)From authorized King Williams Town Rank, along R63 via Komga to join N2, along N2 authorized Umtata Rank and return.

- King Williams Town (Origin), Durban Taxi Rank (Destination) ecbrcad237(31009P20018410045072)From authorized King Williams Town Rank, along R63 via Komga to join N2, along N2 authorized Durban Rank and return.
- 8. Berlin (East London) (Origin), Buffalo City Rural (Destination) ecbrcad077a(3204K531002A00162682)From Berlin Rank to locations along R102, incl. Dongwe, Nkqonkqweni, Mncotsho and Pakamisa and return.
- 9. Border Technikon (East London) (Origin), Buffalo City Rural (Destination) ecbrcad086a(320AFK31002A00162687)From Border Technikon to locations along R102, incl. Dongwe, Nkqonkqweni, Mncotsho and Pakamisa and return.
- King Williams Town (Origin), Mdantsane (East London) (Destination) ecbrcad203(31009P3204IW00045033)From authorized King Williams Town Rank, along R102 to authorized Mdantsane Rank and return.
- Ilitha Township (Buffalo City Rural) (Origin), Mdantsane (East London) (Destination) ecbrcad172(3204K43204IW00044990)From authorized Ilitha-Ndevana Rank, along R102 to authorized Mdantsane Rank and return.
- Ilitha Township (Buffalo City Rural) (Origin), King Williams Town (Destination) ecbrcad171(3204K431009P00044989)From authorized Ilitha-Ndevana Rank, along R346, along Buffalo Road to authorized King Williams Town Rank and return.
- Ilitha Township (Buffalo City Rural) (Origin), East London Taxi Rank (Destination) ecbrcad170(3204K430012M00044988)From authorized Ilitha-Ndevana Rank, along N2 and Western Ave to authorized East London Rank and return.
- Ilitha Township (Buffalo City Rural) (Origin), Berlin (East London) (Destination) ecbrcad169(3204K43204K500044987)From authorized Ilitha-Ndevana Rank, along R346, along N2 up to Berlin.
- Ilitha Township (Buffalo City Rural) (Origin), Phakamisa (Buffalo City Rural) (Destination) ecbrcad168(3204K43204DU00044986)From authorized Ilitha-Ndevana Rank to Tshabo, Mncotsho, Fort Maree and along R346 to Phakamisa and return.
- Ilitha Township (Buffalo City Rural) (Origin), Ilitha Township (Buffalo City Rural) (Destination) ecbrcad167(3204K43204K400044985)From authorized Ilitha-Ndevana Rank to any point within Ilitha-Ndevana and return.
- 17. Border Technikon (Buffalo City Rural) (Origin), Bisho (Destination) ecbrcad091(3204KD3100NQ00044824)From Border Technikon, along N2 and R63 to authorized Bisho Rank and return.
- Border Technikon (Buffalo City Rural) (Origin), King Williams Town (Destination) ecbrcad090(3204KD31009P00044822)From Border Techikon, along N2 to authorized King Williams Town Rank and return.
- Border Technikon (Buffalo City Rural) (Origin), East London Taxi Rank (Destination) ecbrcad089(3204KD30012M00044821)From Border Technikon, along N2 and Western Ave to authorized East London Rank and return.
- Border Technikon (Buffalo City Rural) (Origin), Mdantsane (East London) (Destination) ecbrcad088(3204KD3204IW00044820)From Border Technikon, along N2 to authorized Mdantsane Rank and return.
- 21. Border Technikon (Buffalo City Rural) (Origin), Potsdam (East London) (Destination) ecbrcad087(3204KD320AFC00044815)From Border Technikon, along R102 to Potsdam and return.
- Berlin (East London) (Origin), Bisho (Destination) ecbrcad082(3204K53100NQ00044807)From authorized Berlin Rank, along N2 and R63 to authorized Bisho Rank and return.
- 23. Berlin (East London) (Origin), King Williams Town Taxi Rank (Destination) ecbrcad081(3204K530012U00044806)From authorized Berlin Rank, along N2 to authorized King Williams Town Rank and return.
- 24. Berlin (East London) (Origin), East London Taxi Rank (Destination) ecbrcad080(3204K530012M00044805)From authorized Berlin Rank, along N2 and Western Ave to authorized East London Rank and return.
- Berlin (East London) (Origin), Mdantsane Taxi Rank (Destination) ecbrcad079(3204K530014X00044804)From authorized Berlin Rank, along N2 to authorized Mdantsane Rank and return.
- 26. Berlin (East London) (Origin), Potsdam (East London) (Destination) ecbrcad078(3204K5320AFC00044802)From Berlin Rank, along R102 to Potsdam and return.
- King Williams Town (Origin), East London Taxi Rank (Destination) ecbrcad204(31009P30012M00045034)From authorized King Williams Town Rank along N2 to authorized East London Rank and return.
- King Williams Town (Origin), East London Taxi Rank (Destination) ecbrcad205(31009P30012M00045035)From authorized King Williams Town Rank, along N2 to Berlin, then proceed along N2 to authorized East London Rank and return.
- 29. King Williams Town (Origin), Stutterheim (Destination) ecbrcad210(31009P3100KA10045042)From authorized King Williams Town Rank, along R346 to join N6, continue to authorized Stutterheim Rank and return.
- King Williams Town (Origin), Queenstown Taxi Rank (Destination) ecbrcad213(31009P30012K10045046)From authorized King Williams Town Rank, along R346 to join N6, continue via Stutterheim and Cathcart to authorized Queenstown Rank and return.

- 31. King Williams Town (Origin), Queenstown Taxi Rank (Destination) ecbrcad214(31009P30012K10045048)From authorized King Williams Town Rank, along R346 to join N6, continue via Stutterheim and Cathcart, turn left into R345 to Whittlesea, along R67 to authorized Queenstown Rank and return.
- King Williams Town (Origin), Butterworth (Destination) ecbrcad215(31009P31002F10045049)From authorized King Williams Town Rank, along R63 to Komga, along N2 to authorized Butterworth Rank and return.
- 33. King Williams Town (Origin), Port Elizabeth (Destination) ecbrcad222(31009P3100NP10045057)From authorized King Williams Town Rank, along N2 via Grahamstown to authorized Port Elizabeth Rank and return.
- 34. King Williams Town (Origin), Cape Town Taxi Rank(Cape Town) (Destination) ecbrcad223(31009P4000WB10045058)From authorized King Williams Town Rank, along N2 via Port Elizabeth, George, Riversdale and Somerset West to authorized Cape Town Rank and return.
- 35. King Williams Town (Origin), Cape Town Taxi Rank(Cape Town) (Destination) ecbrcad224(31009P4000WB10045059)From authorized King Williams Town Rank, join R63, continue along R63 via Fort Beaufort, Cookhouse and Somerset East to N9, along N9 to Aberdeen, along R61 to Beaufort West, along N1 through Laingsburg and Paarl to authorized Cape Town Rank and return.
- King Williams Town (Origin), Bloemfontein (Destination) ecbrcad225(31009P71001G10045060)From authorized King Williams Town Rank, along R346 to join N6, along the N6 to authorized Bloemfontein Rank and return.
- King Williams Town (Origin), Welkom (Destination) ecbrcad226(31009P7100MF10045061)From authorized King Williams Town Rank, along R346 to join N6, along the N6 to Bloemfontein, join R30 to authorized Welkom Rank and return.

1) AOECALB136071 2) S MOGONGO 7210015544180 3) 130 MTHOBENI, NDEVANA LOCATION, BERLIN,5660 ILITHA NDEVANA TAXI ASSOCIATION 4) New OL 5) 1 x 15 (Seating) 6) Gazette Number: G201703 7.1.) Proposed List of Routes – ANNEXURE IVTA 7.1.1.) Minibus taxi-type service

ANNEXURE KTTA

- Kentane Taxi Rank (Origin), Cape Town Taxi Rank(Cape Town) (Destination) ecbrcad0184(3001BZ4000WB10192928)From authorized Kentane Rank to Cape Town, towards Butterworth, join N2 towards East London, join R72 towards Port Alfred, Alexandria, or towards Komga, King William's town,Peddie, Grahamstown, Port Elizabeth, Humansdorp, Storms River, Plettenburg bay, Knysna, George, or towards Alice, Fort Beaufort, Bedford, Adelaide, Somerset East, or towards Ngqamakhwe, Tsomo, Cofimvaba, Queenstown,Tarkastad, Cradock,Graaf Reinet, Aberdeen, Pearston, Mosselbay, Riversdale, Swellendam, Somerset West or Laingsburg, Worcester, Robertson, Paarl, Stellenbosch, Belville, Khayelitsha,Nyanga, Phillipi, Langa,to Cape Town and return either way.
- Kentane Taxi Rank (Origin), Durban Taxi Rank (Destination) ecbrcad0183(3001BZ20018410192927)From authorized Kentane rank to Durban join N2 towards Umtata, join R61 towards Libode, Port st Johns, Lusikisiki, Flagstaff, via Emagusheni junction towards Bizana, Margate, Port Edward, or join N2 towards Qumbu, Mount Frere, Mount Ayliff, Kokstad, Harding, Port-Shepstone, Scottsburgh, Amanzimtoti or Umzimkhulu, Ixopo, Richmond, Pietermaritzburg, Pine Town to Durban Taxi Rank and return either way.
- 3. Kentani (Origin), Rustenburg Taxi Rank(Rustenburg) (Destination) ecbrcad0182(31009G6000YJ10192926)From authorized Kentane Taxi Rank to Rustenburg along T34 towards Butterworth turn left join N2 towards Dutywa, turn left towards Engcobo, join R50 via Elliot, Barkly East, Sterkspruit, Zastron, Wepenaar, Lady Brand, Clocolan, Marquad, or towards Nqamakwe, Tsomo, Cofimvaba, Queenstown along N6 towards Jamestown, Alwal North, Rouxville, Smithfield, Reddersburg, Bloemfontein via Kroonstad, Helbron,Koppies, Vredefort, Parys, Sasolburg, Vanderbjlpark, Vereeniging, Foschiville, Carltonville Evaton, Heidelberg, Nigel,Germiston, Springs, Johannesburg, Krugersdorp, OR towards Brandfort, Theunessen, Virginia, Welkom, Odendaalrus, Bothaville, Wolmaranstad, Orkney, Klerksdorp, Stilfontein, Potchefstroom, Ventersdorp, Koster to Rustenburg mines and return etheir way.
- 4. Kentani (Origin), Kentani (Destination) ecbrcad0181(31009G31009G00192925)From Wavecrest, Nguzela, Ncerana, Qolora, Nombanjana, Cebe, Tafalofefe, Qombolo, Qina, Xobani, Teko-Fihla, Nkondwane, Fama, Feni, Gqunqe, Mazepha, Gobe, Ngunduza, Rwantsana, Teko Springs, Qobo-Qobo, Holela, Himile, Msintsana, Centuli, Teko-kona to authorised Kentane Taxi Rank and return.
- Kentane Taxi Rank (Origin), Rustenburg Taxi Rank(Rustenburg) (Destination) ecbrcad0198(3001BZ6000YJ10192907)From authorized Taxi Rank, join N2, join N6 via Bloemfontein, join R30 via Welkom, Klerksdorp, Ventersburg to authorized Rustenburb Taxi Rank and return.
- Kentani (Origin), Durban Taxi Rank (Destination) ecbrcad197(31009G20018410045026)From authorized Kentani Rank, along gravel road to Butterworth, along N2 to authorized Durban Rank and return.
- 7. Kentani (Origin), Kokstad Taxi Rank (Destination) ecbrcad196(31009G20018910045025)From authorized Kentani Rank, along gravel road to Butterworth, along N2 via Mount Frere, join R56 to authorized Kokstad Rank and return.
- Kentani (Origin), Rustenburg (Destination) ecbrcad195(31009G6100IN10045023)From authorized Kentani Rank, along gravel road to Butterworth, along N2, join R409 via Nqamakwe, along R61, join N6 to Bloemfontein, join R30 via Klerksdorp and Ventersburg to authorized Rustenburg Rank and return.

- Kentani (Origin), Johannesburg Taxi Rank (Destination) ecbrcad194(31009G1000Z310045022)From authorized Kentani Rank, along gravel road to Butterworth, along N2, join R409 via Nqamakwe, along R61, join N6 via Queenstown, join N1 bypassing Bloemfontein via Kroonstad to authorized Johannesburg Rank and return.
- Kentani (Origin), Bloemfontein (Destination) ecbrcad193(31009G71001G10045021)From authorized Kentani Rank, along gravel road to Butterworth, along N2, join R409 via via Nqamakwe, along R61, join N6 to authorized Bloemfontein Rank and return.
- Kentani (Origin), Cape Town Taxi Rank(Cape Town) (Destination) ecbrcad192(31009G4000WB10045020)From authorized Kentani Rank, along gravel road to Butterworth, along N2 to Komga, join R63 via King Williams Town and Pearston, join R75, join N9 to Aberdeen, along R61 to Beaufort West, along N1 via Paarl to authorized Cape Town Rank and return.
- 12. Kentani (Origin), Port Elizabeth (Destination) ecbrcad191(31009G3100NP10045019)From authorized Kentani Rank, along gravel road to Butterworth, along N2 to Komga, join R63 via King Williams Town, along N2 via Grahamstown to authorized Port Elizabeth Rank and return.
- Kentani (Origin), East London Taxi Rank (Destination) ecbrcad190(31009G30012M10045018)From authorized Kentani Rank, along gravel road to Butterworth, along N2, join Northeast Expressway to authorized East London Rank and return.
- Kentani (Origin), King Williams Town (Destination) ecbrcad189(31009G31009P10045017)From authorized Kentani Rank, along gravel road to Butterworth, along N2 to Komga, along R63 via Kei Road to authorized King Williams Town Rank and return.
- Kentani (Origin), Queenstown (Destination) ecbrcad188(31009G3100HT10045016)From authorized Kentani Rank, along gravel road to Butterworth, along N2, join R409 via Nqamakwe, join R61, join N6 to authorized Queenstown Rank and return.
- 16. Kentani (Origin), Engcobo (Destination) ecbrcad187(31009G31005D10045014)From authorized Kentani Rank, along unmarked road to Butterworth, along N2, join R409 via Nqamakwe, join R61 to Engcobo Rank and return.
- 17. Kentani (Origin), Tsomo (Destination) ecbrcad186(31009G3100L210045013)From authorized Kentani Rank, along gravel road to Butterworth, along N2, join R409 via Nqamakwe to Tsomo and return.
- Kentani (Origin), Nqamakwe (Destination) ecbrcad185(31009G3100FQ00045012)From authorized Kentani Rank, along gravel road to Butterworth, along N2, join R409 to Nqamakwe Rank and return.
- 19. Kentani (Origin), Siwalala Taxi Rank (Destination) ecbrcad184(31009G30014I10045011)From authorized Kentani Rank, along gravel road to Butterworth, along N2 to authorized Umtata Rank and return.
- 20. Kentani (Origin), Idutywa (Destination) ecbrcad183(31009G31008B10045010)From authorized Kentani Rank, along gravel road to Butterworth, along N2 to Idutywa Rank and return.
- 21. Kentani (Origin), Butterworth (Destination) ecbrcad182(31009G31002F00045009)From Kentani Rank, along unmarked gravel road to authorized Butterworth Rank and return.
- 22. Kentani (Origin), Kentani (Destination) ecbrcad181(31009G31009G00045008)From Kentani Rank, along unmarked gravel roads to Wavecrest, Nguzela, Nombanjana, Nurana, Qolora, Cebe, Tafalofefe, Qombolo and Fama and return.
- 23. Kentane Taxi Rank (Origin),Port Elizabeth (Blue Horizon Bay) (Destination) -ecbrcad018192 (001BZ32001H10221914) From authorized Kentani Taxi Rank along tared road to Butterworth, join N2 to Komga, join R63 to King William's Town, along N2 via Grahamstown to authorized Port Elizabeth Taxi Rank drop off and pick up and return, or from kentani Taxi Rank along tared road to Butterworth, join N2 to East London via Port Alfred, Alexandria to Port Elizabeth and return.
- Kentane Taxi Rank (Origin), East London Taxi Rank (Destination) ecbrcad018194 (3001BZ30012M10221917) From Kentane Taxi Rank, along unmarked gravel road to Kei-Mouth Cross "Puntoo" to Haga-Haga, join N2 to North East Express way to authorized East London Taxi Rank and return.
- 25. Kentane Taxi Rank (Origin), Guguletu Taxi Rank (Destination) ecbrcad01811 (3001BZ40015910221868) From authorized Kentane Taxi Rank along tared road to Butterworth along N2 join R409 to Ngqamakwe via Tsomo, join R61 join N6 to Cofimvaba, Queenstown, Tarkastad, Cradock, Graaff-Reinet, Aberdeen, Pearston, Mosselbay, Riversdale, Swellendam, Somerset West, or via Laingsburg, Worcester, Robertson, Paarl, drop off and pick up, Stellenbosch, Bellville, turn right along N2, Borchers Query and turn right NY6 to Eyona Taxi Rank and turn left NY108 and return.
- 26. Kentane Taxi Rank (Origin), Saldanha Taxi Rank(Saldanha Road) (Destination) ecbrcad018193 (3001BZ40014G10221916) From Kentane Taxi Rank along tarred road to butterworth along N2 to Komga, join R63 via King William's Town, Pearston, join R75, join N9 to Aberdeen, along R61 to Beaufort West, Leeu-Gamka, Laingsburg, Touwsriver, to N1 Worcester, Wolsley, Ceres, Riebeeck-West, Mooreesburg, Hopefield, Langebaaweg, main road to Vredenburg, left to Mark Street to Vredenburg Taxi Rank drop off and pick up to Saldanha and return.
- 27. Kentane Taxi Rank (Origin), Saldanha (West Coast Peninsula) (Destination) ecbrcad01813 (3001BZ4200IP10221873) From Authorized Kentane Taxi Rank along tarred road to Butterworth, along N2 to Komga, along R63 via Kei-Road to King William's Town, Peddie, Grahamstown, Port Elizabeth, Plettenberg Bay, Knysna, George, Riversdale, Caledon, Swellendam, Grabouw, along M2 to Strand, along R27 Road to Melkbosstrand, Vredenburg Taxi Rank pick up and drop off to Saldanha and return.
- 28. Kentane Taxi Rank (Origin), Langa Taxi Rank (Destination) ecbrcad01818 (3001BZ40013910221881) From Authorized Kentane Taxi Rank along tarred road to Butterworth, join N2 towards East London, join R72 towards Port Alfred, Alexandria, join N1 towards Vanguard Drive, left Washington Street into Langa Taxi Rank drop off and pick up and return.

- 29. Kentane Taxi Rank (Origin), Khayelitsha taxi rank (Site C) (Destination) ecbrcad01812 (3001BZ4000QV10221869) From Authorized Kentane Taxi Rank along tarred road to Butterworth, along N2 to Komga, along r63 via Kei-Road to King William's Town, along N2 via Grahamstown to Port Elizabeth, Humansdorp, Storms River, Plettenberg Bay, Knysna, George, from R300 right into N2 and turn left New Way and left to Traffic Signals and turn left into Japhta Masemolo Road and turn left Solomon Tshuku towards Site C Taxi Rank and return.
- 30. Kentane Taxi Rank (Origin), JOHANNESBURG PARK CITY MAIN TAXI RANK (Destination) ecbrcad018191 (3001BZ1001S010221913) From Authorized Kentane Taxi Rank along tarred road to Butterworth, take N2 to Ndabakazi, turn right join R409 to Nqamakwe, Tsomo, join R61 to Cofimvaba, join N6 to Queenstown, drop off and pick up to Jamestown, Aliwal North, Rouxville, Smithfield, to Reddersburg, Bloemfontein, drop off and pick up, join N1 to Toll Plaza past Winburg to Ventersburg, Kroonstad Vaal Toll Plaza, join R59 to Salsolburg, Sebokeng, Vereeniging drop off and pick up join R553 to Heidelburg, then Off Ramp to Greenfield, Phola Park, join Khumalo Street to Tokoza drop off and pick up to Natalspruit, Germiston drop off and pick up join M2 to Johannesburg Park Station drop off and return same route of proceed to Tembisa Taxi Rank and return.
- 31. Kentane Taxi Rank (Origin), Port Elizabeth (Destination) -ecbrcad018167 (3001BZ3100NP10221877) From Authorized Kentane Taxi Rank along tarred road to Butterworth, join N2 to Komga, join R63 to King William's Town, along N2 via Grahamstown to Authorized Port Elizabeth Taxi Rank and return drop off and pick up or from Kentane Taxi Rank along tarred road to Butterworth, join N2 to East London via Port Alfred, Alexandria to Port Elizabeth (drop off and pick up) and return.
- 32. Kentane Taxi Rank (Origin), Cape Town CBD (City of Cape Town) (Destination) ecbrcad01817 (3001BZ4209SS10221880) From Authorized Kentane Taxi Rank along tarred road to Butterworth, join N2 to komga, join R63 via King William's Town and Pearston, join R75, join N9 to Aberdeen along R61 to Beaufort West, along N1 via Paarl, Stellenbosch, Langa to Cape Town and return or from Kentane along N2 join R409 to R61 via Queenstown, Tarkastad, Cradock, Graff-Reinet, via Beaufort West or from kentane to N2 via Humansdorp, George, Riversdale, Swellendam, Somerset West, Khayelitsha, Nyanga to Cape Town drop off and pick up and return.
- 33. Kentane Taxi Rank (Origin), Durban Taxi Rank (Destination) ecbrcad01814 (3001BZ20018410221874) From Authorized Kentane Taxi Rank along tarred road to Butterworth, along N2 via Kokstad, UMzimkhulu, Ixopo,Richmond, Petermaritzburg, via Pine Town, to Durban or via Umthatha, Libode, join R61 via Port St Johns, Lusikisiki, Bizana, Port Edward, Port-Shepstone to Durban Taxi Rank drop off and pick up and return.
- 34. Kentane Taxi Rank (Origin), Kentani AA (Kentani) (Destination) ecbrcad01810 (3001BZ3203YW00221865) From Authorized Kentane Rank along unmarked gravel road to Wavecrest, Ngcizela, Ncerana, Qolora, Nombanjana, Cebe, Tafalofefe, Qombolo, Qina, Xobani, Teko-Fihla, Nkondwane, Fama, Feni, Gqunqe, Mazepha, Gobe, Ngunduza, Rwantsana, Teko Springs, Qobo-Qobo, Holela, Himile, Msintsana, Centuli, Teko-Kona and return also to Butterworth and return.
- 35. Kentane Taxi Rank (Origin), Queenstown Taxi Rank (Destination) ecbrcad01815 (3001BZ30012K10221875) From Authorized Kentane Taxi Rank along tarred road to Butterworth, along N2, join R409 via Nqamakwe, Tsomo, join R61 via Cofimvaba, join N6 to authorized Queenstown Taxi Rank and return.
- 36. Kentane Taxi Rank (Origin), Umtata Main Rank (Destination) ecbrcad01819 (3001BZ30014B10221909) From Authorized Kentane Taxi Rank along tarred road to Butterworth, join N2 via Idutywa to Umthatha Taxi Rank drop off and pick up and return.
- 37. Kentane Taxi Rank (Origin), Johannesburg Taxi Rank (Destination) ecbrcad01816 (3001BZ1000Z310221876) From authorized Kentane Taxi Rank along tarred road to Butterworth, along N2, join R409, via Queenstown, join N6 to N1 Kroonstad to authorized Johannesburg Taxi Rank and return or from Kentane Taxi Rank along N2, turn right to Idutywa, turn left to Engcobo, join R50 to Elliot Barkly East, Sterkspruit, Zastron, Wepener, Lady Brand, Clocolan, Marquad, Hilbron, Vereeniging to Johannesburg Taxi Rank (drop off and pick up) and return.
- 38. Kentane Taxi Rank (Origin), Rustenburg Taxi Rank(Rustenburg) (Destination) ecbrcad018190 (3001BZ6000YJ10221910) From authorized Kentane Taxi Rank along tarred road to Butterworth, join N2, along R409 via Nqamakwe along R61, join N6 to Bloemfontein, join R30 via Welkom, Klerksdorp, Ventersburg to authorized Rustenburg Taxi Rank (drop off and pick up) and return.
- 1) AOECALB135972 2) S Ncukana 6807156299085 3) P.O.Box 31, Kentane, 4980 KENTANE TAXI ASSOCIATION
- 4) New OL 5) 1 x 15 (Seating) 6) Gazette Number: G201703
- 7.1.) Proposed List of Routes ANNEXURE KTTA
- 7.1.1.) Minibus taxi-type service

ANNEXURE KTUTA

- Kentane Taxi Rank (Origin), Durban Taxi Rank (Destination) ecbrcad0372(3001BZ20018410192933)From authorized Kentane Taxi Rank to Durban join N2 towards mthatha, join R61 towards Libode, Port st Johns, Lusikisiki, Flagstaff, via Emagusheni Junction towards Bizana, Mzamba, Margate, Port Edward, or N2 towards Qumbu, Mt Frere, Mt Ayliff, Kokstad, Umzimkhulu, IXopo, Richmond, Pietermaritzburg, Pine Town to Durban Taxi Rank and return either way.
- 2. Kentane Taxi Rank (Origin), Cape Town Taxi Rank(Cape Town) (Destination) ecbrcad0371(3001BZ4000WB10192932)From authorized Kentane Taxi Rank to Cape Town towards Butterworth, join N2 towrds East London, join R72 towards Port Alfred, Alexandria, or towards Komga, King William's Town, Peddie, Grahamstown, Port elizabeth, Humansdorp, Storms River, Plettenburg Bay, Knysna, George, or towards Alice, Fort Beautfort, Bedford, Adealaide, Somerset East, or towards Ngqamakwe, Tsomo, Cofimvaba, Queenstown, Tarkastad, Cradock, Graaf Reinet, Aberdeen, Pearston, Mosselbay, Riversdale, Swellendam, Somerset West or Leinsburg, Worceter, Robertson, Paarl, Stellenbosch, Belville, Khayelitsha, Nyanga, Phillipi, Langa, to Cape Town and return either way.

- Kentane Taxi Rank (Origin), Rustenburg Taxi Rank(Rustenburg) (Destination) -3. ecbrcad0370(3001BZ6000YJ10192930)From authorized Kentane Taxi Rank to Rustenburg along T34 towards Butterworth turn left join N2 towards Dutywa, turn left towards Engcobo, join R50 via Elliot, Barkly East, Sterkspruit, Zastron, Wepenaar, Lady Brand, Clocolan, Marquad, or towards Ngqamakwe, Tsomo, Cofimvaba, Queenstown, along N6 towards Jamestown, Aliwal North, Rouxville, Smithfield, Reddersburg, Bloemfontein via Kroonstad, Heidelberg, Nigel, Germiston, Springs, Johannesburg, Krugersdorp, or towrds Brandfort, Theunessen, Virginia, Welkom, Odendaalrus, Bothaville, Wolmaranstad, Orkney, Klerksdorp, Stilfontein, Potchefstroom, Ventersdorp to Rustenburg mines and return either way .
- Kentani (Origin), Kentani (Destination) ecbrcad0361(31009G31009G00192929)From Wavecrest, Nguzele, Ncirhana, 4. Nombanjana, Qolora, Cebe, Tafalofefe, Qombolo, Qina, Teko-Fihla, Nkondwana, Xobani, Fama, Feni, Mazeppa, Rwantsana, Teko-Springs, Qobo-Qobo, Gobe, Ngunduza, Centule, Holela, Gqunge, Msintsana, Himile, Teko-Kona to authorized Kentane Taxi Rank and return.
- Kentani (Origin), Butterworth (Via Point 1), Umtata (Via Point 2), Port Shepstone (Via Point 3), Durban Taxi Rank 5. (Destination) - ecbrcad371(31009G20018410048166)From Kentani Rank, along gravel road to Butterworth, along N2 via Umtata and Port Shepstone to authorized Durban Rank and return.
- Kentani (Origin), Butterworth (Via Point 1), Tsomo (Via Point 2), Queenstown (Via Point 3), Kroonstad (Via Point 4), 6. Johannesburg Taxi Rank (Destination) - ecbrcad370(31009G1000Z310048165)From Kentani Rank, along gravel road to Butterworth, along N2, along R409 via Nqamakwe and Tsomo to R61, along R61, join N6 via Queenstown, join N1 bypassing Bloemfontein via Kroonstad to authorized Johannesburg Rank and return.
- Kentani (Origin), Butterworth (Via Point 1), Tsomo (Via Point 2), Queenstown (Via Point 3), Aliwal North (Via Point 4), Bloemfontein (Via Point 5), Theunissen (Via Point 6), Welkom (Destination) -7. ecbrcad369(31009G7100MF10048163)From Kentani Rank, along gravel road to Butterworth, along N2, along R409 via Nqamakwe and Tsomo to R61, along R61, along N6 via Queenstown and Aliwal North to Bloemfontein, join R30, continue through Theunissen to authorized Welkom Rank and return.
- 8. Kentani (Origin), Komga (Via Point 1), King Williams Town (Via Point 2), Grahamstown (Via Point 3), Port Elizabeth (Destination) - ecbrcad368(31009G3100NP10048162)From Kentani Rank, along gravel road to Butterworth, along N2 to Komga, join R63 via King Williams Town, along N2 via Grahamstown to authorized Port Elizabeth Rank and return.
- 9. Kentani (Origin), East London (Destination) - ecbrcad367(31009G31004U10048161)From Kentani Rank, along gravel road to Butterworth, along N2, join Northeast Expressway to authorized East London Rank and return.
- 10. Kentani (Origin), Butterworth (Via Point 1), Komga (Via Point 2), King Williams Town (Destination) ecbrcad366(31009G31009P10048160)From Kentani Rank, along gravel road to Butterworth, along N2 to Komga, along R63 via Kei Road to authorized King Williams Town Rank and return.
- 11. Kentani (Origin), Tsomo (Via Point 1), Queenstown (Destination) ecbrcad365(31009G3100HT10048159)From Kentani Rank, along gravel road to Butterworth, along N2, along R409 via Nqamakwe and Tsomo, along R61, along N6 to authorized Queenstown Rank and return
- 12. Kentani (Origin), Siwalala Taxi Rank (Destination) ecbrcad364(31009G30014I10048157)From Kentani Rank, along gravel road to Butterworth, along N2 to Umtata Rank and return.
- 13. Kentani (Origin), Idutywa (Destination) ecbrcad363(31009G31008B10048156)From Kentani Rank, along gravel road to Butterworth, along N2 to Idutywa Rank and return.
- 14. Kentani (Origin), Butterworth (Destination) ecbrcad362(31009G31002F00048155)From Kentani Rank, along unmarked gravel road to Butterworth Rank and return
- 15. Kentani (Origin), Qobo-Qobo AA (Mnquma Rural) (Destination) ecbrcad361(31009G3204H000048154)From Kentani Rank, along unmarked gravel roads to Qolora, Ngcizele, Cere, Qombolo, Tafalofefe, Sigangala, Qina, Qobo-qobo or Teko Springs and return.

1) AOECALB135964 2) NTUTHUZELO NTEBE 57092358670833) P.O. Box 54, CENTANE, 4980 KENTANE UNCEDO SERVICE TAXI ASSOCIATION 4) New OL 5) 1 x 14 (Seating) 6) Gazette Number: G201703 7.1.) Proposed List of Routes - ANNEXURE KTUTA

7.1.1.) Minibus taxi-type service

1) AOECALB135967 2) F DIPHINI 6407155943088 3) P.O BOX QOLORHA, KENTANE, KENTANE, 4980 KENTANE UNCEDO SERVICE TAXI ASSOCIATION 4) New OL 5) 1 x 15 (Seating) 6) Gazette Number: G201703 7.1.) Proposed List of Routes – ANNEXURE KTUTA

7.1.1.) Minibus taxi-type service

ANNEXURE KWUTA

- 1. King Williams Town (Origin), King Williams Town (Destination) ecbrcad198(31009P31009P00045028)From authorized King Williams Town Rank to any designated Taxi Stop/Rank within King Williams Town and return.
- King Williams Town (Origin), King Williams Town (Destination) ecbrcad199(31009P31009P00045029)From authorized King Williams Town Rank to Ndakana, Peelton, Skobeni, Rhamyiba, Luphondweni, Cwengcwe, Kwamxhalanga, Mxhalanga, Zinyoka, Kwanyande, Balazi, Ethembeni, Liefeld, Nkqantosi, Debe Nek, Gubevu, Bulembu, Kwaqwele, Mamata, Handasi, Masingata, Pirrie, Modaka, Zigodlo, Bonke, Godidi, Kwajubisa, Zimbaba, Mtyolo, Kwalini, Rhayi, Noncampa, Gwaba, Gxwalane, Bhele, Qaga, Masele, Qugqwala, Tyata, Kalana, Tamarha, Dolomba, Zalarha, Mtati, Dubu, Zwelitsha, Machibini, Mimosa Park, Welcome Wood, Gwili-Gwili, Qongqotha, Gwethu, Twecu, Mlakalaka, Phakamisa, Breidbach, Mount Coke and Ndileka return.
- King Williams Town (Origin), Berlin (East London) (Destination) ecbrcad200(31009P3204K500045030)From authorized King Williams Town Rank, along N2 to Berlin Rank and return.
- 4. King Williams Town (Origin), Border Technikon (East London) (Destination) ecbrcad201(31009P320AFK00045031)From authorized King Williams Town Rank, along N2 to Border Technikon, Berlin and return.
- King Williams Town (Origin), Mdantsane (East London) (Destination) ecbrcad203(31009P3204IW00045033)From authorized King Williams Town Rank, along R102 to authorized Mdantsane Rank and return.
- King Williams Town (Origin), East London Taxi Rank (Destination) ecbrcad204(31009P30012M00045034)From authorized King Williams Town Rank along N2 to authorized East London Rank and return.
- 7. King Williams Town (Origin), Bisho (Destination) ecbrcad206(31009P3100NQ00045037)From authorized King Williams Town Rank, along Maitland Road into R63 to authorized Bisho Rank and return.
- King Williams Town (Origin), Queenstown Taxi Rank (Destination) ecbrcad213(31009P30012K10045046)From authorized King Williams Town Rank, along R346 to join N6, continue via Stutterheim and Cathcart to authorized Queenstown Rank and return.
- 9. King Williams Town (Origin), Butterworth (Destination) ecbrcad215(31009P31002F10045049)From authorized King Williams Town Rank, along R63 to Komga, along N2 to authorized Butterworth Rank and return.
- 10. King Williams Town Taxi Rank (Origin), Pietermaritzburg Taxi Rank (Destination) ecbrcad23318(30012U20018310207739)From KING WILLIAMSTOWN TAXI RANK R63 to Bisho pick and drop to Komga join N2 to Butterworth drop and pickup to Umtata drop and pickup to Tsolo drop and pickup Qumbu, drop and pickup Mt.Frere, drop and pickup Mt. Ayliff, drop and pickup Kokstad, drop and pickup Harding, drop and pickup PORT SHEPSTONE,drop and pickup AMANZIMTOTI,drop and pickup PORT EDWARD, drop and pickup DURBAN, drop and pickup STANGER,drop and pickup MPANGENI,drop and pickup at RICHARDS BAY,drop and pickup HLUHLUWE, drop and pickup BHAYELA, drop and pickup join R66 to LUNDI drop and pickup NONGOMA drop and pickup Vryheid join R33 and join N2 to PIET RETIEF, and back in the same route or from KOMGA TAXI RANK R63 join N2 to Butterworth Idutywa, Umtata, Qumbu, Tsolo, Mt. Frere, Mt.Ayliff,Kokstad,drop and pickup proceed to Harding, Port Shepstone,Durban,drop and pickup join zn3 to Pietermaritzburg drop and pickup and return in the same route
- 11. Komga (Origin), Rustenburg (Destination) ecbrcad23319(3100A36100IN10207748)From KING WILLIAMS TOWN TAXI RANK,join R346 to Stutterheim drop and pickup to join N6 to Cathcart, drop and pickup to Queenstown, drop and pickup to Jamestown drop and pickup to AliwalNorth drop and pickup to ROUXVILLE, drop and pickup to SMITHFIELD drop and pickup to REDDERSBURG, drop and pickup to BLOEMFONTEIN drop and pickup to MANDELA DRIVE drop and pickup to join N1 to WINBURG, drop and pickup to VENTERSBURG, drop and pickup to KROONSTAD drop and pickup to SASOLBURG, drop and pickup to SOWETO, drop and pickup to VEREENIGING, drop and pickup to GERMISTON, drop and pickup to JOHANNESBURG PARK STATION, and back on the same route. or from the AUTHORISED RANK IN KOMGA R63,join N6 Stutterheim ,Cathcart, Queenstown ,Jamestown, Aliwal North, Rouxville, Smithfield, Edenburg, Reddersburg, join N1 BLOEMFONTEIN, join church street drop and pick, proceed to M30 via Kroonstad, or join R30 via Brankford,Theussen, Virginia, WELKOM drop and pickup and proceed to Codendaal, Bothaville, Orkney, Klerkstorp, VENTERSDORP drop and pickup to Derby, RUSTENBURG and return on the same route to Komga
- 12. Komga (Origin), Pretoria (Destination) ecbrcad23320(3100A31100HM10207750)From KOMGA TAXI RANK at R63 join N6 Stutterheim Cathcart, Queenstown Jamestown, Aliwal North, Rouxville, Smithfield, Edenburg, Reddensburg join N1 to BLOEMFONTEIN join church street drop and pickup proceed to M30 via Kroonstad join R30 via Brandfort, Theunissen,Virginia, WELKOM, drop and pickup proceed to Odensdaal, Bothaville, Orkney, Klerksdorp, VENTERSDORP drop and pickup in Derby, RUSTENBURG drop and pickup join N4 to PRETORIA and return on the same route
- 13. Komga (Origin), Ventersdorp (Destination) ecbrcad23321(3100A36100AM10207752)From KOMGA TAXI RANK at R63 join N6 Stutterheim Cathcart, Queenstown Jamestown, Aliwal North, Rouxville, Smithfield , Edenburg, Reddensburg join N1 to BLOEMFONTEIN join church street drop and pickup proceed to M30 via Kroonstad join R30 via Brandfort, Theunissen, Virginia, WELKOM, drop and pickup proceed to Odensdaal , Bothaville, Orkney, Klerksdorp, VENTERSDORP drop and pickup in Derby, RUSTENBURG drop and pickup join N4 to PRETORIA and return on the same route
- 14. Komga (Origin), Kei Mouth (Destination) ecbrcad23322(3100A331009A00207754)From KOMGA TAXI RANK r63 join N2 drop and pickup Else, drop and pickup Bullbent, drop and pick up Jou Haart, Ngwenkala,Pick Waterfalls, drop and pickup Seje, Mzwini, Makhazi,drop and pickup Ngxingxolo, Cefane,Slatsha, Magrangxeni, drop and pickup Nomacuntsu, Diphini, drop and pickup Lusizini, Nyara drop and pickup Nyara, Bola, Stungu, drop and pickup Sotho, Belekumntwana,drop and pickup Loyd,Lusasa, Mangqukela drop and pickup, Quko,Price,Maweleni,Gugura,drop and pickup Farndale, Morgana Bay, Haga-haga,drop and pickup Hartland,Ocean View, drop and pickup Mlimane, Kie Mouth and return in the same route
- 15. Komga (Origin), Umtata Main Rank (Destination) ecbrcad23323(3100A330014B10207755)From Komga taxi rank R63 join N2 drop and pickup in Crossway drop and pickup in Tyityaba drop and pickup in Kei bridge drop and pickup in Manqulo drop and pickup in Ndabakazi drop and pickup in Butterworth drop and pickup in Centane drop and pickup in

Idutywa drop and pickup in Willowvale, drop and pickup in Viegsville drop and pickup in Mqanduli, drop and pickup in Umtata and back in the same route

- 16. Komga (Origin), Port Alfred (Destination) ecbrcad23324(3100A33100HC10207756)From Komga taxi rank R63 kpom N2 drop and pickup at Mooiplaas drop and pickup and Kwelera drop and pickup at Bulura, drop and pickup at Tsitolisi, drop and pickup at Niekerk drop and pickup at Byletts drop and pickup at Yempi drop and pickup at Ntushu drop and pickup at Nkwezana, drop and pickup at Sunrise, drop and pickup at Swines Mayeza, drop and pickup at Nondyalo,drop and pickup at Selibise, drop and pickup at Abbotsford drop and pickup at Nahoon drop and pickup in East London drop and pickup in Ncera drop and pickup in Tsholomqa, drop and pickup at Lovers Twist, drop and pickup at Fishriver drop and pickup at Port Alfred and return back in the same route. or from King Williams Town taxi rank join N2 to Peddie join R72 to Port Alfred drop and pickup and return in the same route.
- 17. King Williams Town (Origin), Fort Beaufort (Destination) ecbrcad218(31009P31005Q10045052)From authorized King Williams Town Rank, along R63 via Alice to authorized Fort Beaufort Rank and return.
- King Williams Town (Origin), Middeldrift (Middeldrift) (Destination) ecbrcad219(31009P3204EF10045053)From authorized King Williams Town Rank, along R63 to Middledrift and return.
- 19. King Williams Town (Origin), Grahamstown (Destination) ecbrcad221(31009P31006E10045056)From authorized King Williams Town Rank, along N2 via Peddie to authorized Grahamstown Rank and return.
- 20. King Williams Town (Origin), Port Elizabeth (Destination) ecbrcad222(31009P3100NP10045057)From authorized King Williams Town Rank, along N2 via Grahamstown to authorized Port Elizabeth Rank and return.
- King Williams Town (Origin), Cape Town Taxi Rank(Cape Town) (Destination) ecbrcad223(31009P4000WB10045058)From authorized King Williams Town Rank, along N2 via Port Elizabeth, George, Riversdale and Somerset West to authorized CAPE TOWN RANK and return.
- 22. King Williams Town (Origin), Cape Town Taxi Rank(Cape Town) (Destination) ecbrcad224(31009P4000WB10045059)From authorized King Williams Town Rank, join R63, continue along R63 via Fort Beaufort, Cookhouse and Somerset East to N9, along N9 to Aberdeen, along R61 to Beaufort West, along N1 through Laingsburg and Paarl to authorized CAPE TOWN RANK and return.
- King Williams Town (Origin), Welkom (Destination) ecbrcad226(31009P7100MF10045061)From authorized King Williams Town Rank, along R346 to join N6, along the N6 to Bloemfontein, join R30 to authorized WELKOM RANK and return.
- King Williams Town (Origin), Klerksdorp Taxi Rank(Klerksdorp) (Destination) ecbrcad227(31009P6000XZ10045062)From authorized King Williams Town Rank, along R346 to join N6, along the N6 to Bloemfontein, join R30 to authorized KLERKSDORP RANK and return.
- 25. King Williams Town (Origin), Carletonville (Destination) ecbrcad228(31009P11002P10045063)From authorized King Williams Town Rank, along R346 to join N6, along the N6 to Bloemfontein, join R30 to Klerksdorp, join N12 to Potchefstroom, turn right to authorized CARLETONVILLE RANK and return.
- 26. King Williams Town (Origin), Johannesburg Taxi Rank (Destination) ecbrcad231(31009P1000Z310045066)From authorized King Williams Town Rank, along R346 to join N6, along the N6 to Bloemfontein, join R30 to Klerksdorp, join N12 to Potchefstroom, turn right to Carletonville, then right to authorized JOHANNESBURG RANK and return.
- King Williams Town (Origin), Johannesburg Taxi Rank (Destination) ecbrcad233(31009P1000Z310045068)From authorized King Williams Town Rank, along R346 to Stutterheim, along N6 to Bloemfontein, join N1 via Kroonstad to authorized JOHANNESBURG RANK and return.
- King Williams Town (Origin), Siwalala Taxi Rank (Destination) ecbrcad236(31009P30014I10045071)From authorized King Williams Town Rank, along R63 via Komga to join N2, along N2 authorized Umtata Rank and return.
- 29. King Williams Town (Origin), Secunda (Highveld Ridge) (Destination) ecbrcad229(31009P12059J10047709)From authorized King Williams Town Rank, along R346 to join N6, along the N6 to Bloemfontein, join R30 to Klerksdorp, join N12 to Potchefstroom, turn right to Carletonville and Johannesburg, join N3 to authorized SECUNDA RANK and return.
- 30. King Williams Town (Origin), Bloemfontein (Destination) ecbrcad2334(31009P71001G10207587)From King Williamstown taxi rank join R346 to Stutterheim drop and pickup, join N6 to Cathcart drop and pickup, to Queenstown drop and pickup to Jamestown drop and pickup to Aliwal North drop and pickup to ROUXVILLE drop and pickup to REDDERSBURG drop and pickup to BLOEMFONTEIN drop and pickup and return on the same route.
- 31. King Williams Town Taxi Rank (Origin), Johannesburg CBD (Central Region) (Destination) ecbrcad2335(30012U1205GJ10207589)From King Williamstown taxi rank to join R346 to Stutterheim join N6 to Cathcart drop and pickup,proceed to Queenstown drop and pickup to Jamestown drop and pickup to Aliwal North drop and pickup to ROUXVILLE drop and pickup to SMITHFIELD drop and pickup to EDENBURG drop and pickup to BLOEMFONTEIN drop and pickup, then join R30 to BRANDFORT drop and pickup proceed to THEUNISSEN drop and pickup to VIRGINIA, drop and pickup to WELKOM drop and pickup to BOTHAVILE drop and pickup to ORKNEY drop and pickup to KLERKSDORP drop and pickup to join N12 to POTCHEFSTROOM drop and pickup to CARLETONVILLE drop and pickup to join N1 to JOHANNESBURG drop and pickup return to King Williams Town taxi rank.
- 32. King Williams Town Taxi Rank (Origin), Durban Metro (Destination) ecbrcad2336(30012U21004R10207608)From KingWilliamstown rank along R63 to Bisho drop and pickup to Komga drop and pickup to join N2 to Butterworth drop and pickup to Idutywa,drop and pickup to Umtata,drop and pickup to Qumbu drop and pickup to Mount Frere, drop and pickup to Mt.Ayliff, drop and pickup to Kokstad,drop and pickup to HARDING,drop and pickup to join R56 to MZIMKHULU drop and

pickup to XOPO drop and pickup to QUEENSBURG, drop and pickup to PIETERSMARITZBURG, drop and pickup and join N3 to HOWICK, drop and pickup to MOOI RIVER drop and pickup to ESCOURT, drop and pickup to join N11 LADYSMITH, drop and pickup to GLENCOE, drop and pickup to NEWCASTLE, drop and pickup and join N3 to HARRISMITH drop and pickup and return back on the same route.

- 33. King Williams Town Taxi Rank (Origin), East London (Destination) ecbrcad2337(30012U31004U00207613)From KingWilliamstown taxi rank join N2 to Berlin drop and pickup to Posdam drop and pickup to Mdantsane drop and pickup to Cambridge drop and pickup to Vincent drop and pickup to East London and return back in the same route.
- 34. King Williams Town Taxi Rank (Origin), Uitenhage (Destination) ecbrcad2338(30012U3100L910207639)From KingWilliamstown taxi rank join N2 to Peddie drop and pickup to Grahamstown drop and pickup to Swartkops drop and pickup to Dispatch, drop and pickup to Nobuhle, drop and pickup to Uitenhage drop and pickup and return to the same route.
- 35. King Williams Town Taxi Rank (Origin), Port Elizabeth (Destination) ecbrcad2339(30012U3100NP10207640)From King Williams Town taxi rank join N2 to Peddie drop and pickup to Grahamstown drop and pickup to Swartkops drop and pickup to Motherwell, drop and pickup to Njoli,drop and pickup to Dwesi, drop and pickup to Magxaki, drop and pickup to Terminus taxi rank,drop and pickup to Port Elizabeth CBD drop and pickup and return to the same route in King Williamstown or Komga
- 36. King Williams Town Taxi Rank (Origin), Cape Town Taxi Rank(Cape Town) (Destination) ecbrcad23310(30012U4000WB10207644)From KING WILLIAMS TOWN TAXI RANK join N2 to Peddie drop and pickup to Grahamstown drop and pickup to Swartkops drop and pickup to Port Elizabeth drop and pickup to Motherwell drop and pickup to Njoli, drop and pickup to Dwesi drop and pickup to Magxaki drop and pickup to Terminus taaxi rank, drop and pickup to Jeffreysbay, drop and pickup to KNYSNA, drop and pickup to PLETTENBERG BAY, drop and pickup to MOSSELBAY, drop and pickup to RIVERSDALE drop and pickup to HIEDELBERG drop and pickup to SWELLENDAM,drop and pickup to RIVIERSONDEREND drop and pickup to CALEDON,drop and pickup to STRAND, drop and pickup to SOMERSET WEST,drop and pickup to DELETT, drop and pickup at MFULENI, drop and pickup at KHAYELITSHA, LWANDLE, drop and pickup at STELLENBOSCH TAXI RANK, drop and pickup then join N7 to MALMESBURY,drop and pickup at KAMIESKROON drop and pickup at SPRINGBOK and return at the same route.

Or

From the AUTHORISED RANK IN KOMGA join R63 to King Williamstown to Alice, drop and pickup,to FortBeaufort,drop and pickup,Adelaide drop and pickup, Bedford drop and pickup, Cookhouse, along R10 to Somerset East,Pearston join N9 to Graaf Reinet,Aberdeen, join R61 to Beaufort West,join N1 Prince Albert,via Langsburg,Touws River,Worcester,drop and pickup,in Bellville taxi rank to CAPE TOWN drop and pickup, to NYANGA, drop and pickup, to Langa drop and pickup,drop and pickup to STOCKROAD,drop and pickup to Crossroad drop and pickup at DELFT TAXI RANK,dropo and pickup at Khayelitsha taxi rank, drop and pickup at Lwandle drop and pickup at Stellenbosch, drop and pickup at Khayamnandi return to Komga or KingWilliamstown on the same route. Or from the authorised taxi rank in

Komga R63, join N2 to East London, join Port Alfred R72, proceed to Grahamstown, join N2 Swartkops, drop and pickup at Njoli, proceed to Port Elizabeth, drop and pickup at Jeffreys Bay, PLETTENBURG BAY, KNYSNA, GEORGE, MOSSELBAY, RIVERSDALE, HEIDENBERG, SWELLENDAM, RIVERSONDEREND, CALEDON, BOTHERVILLE, GRABOU, LANGA TAXI RANK, drop and pickup, proceed to Strand, Somerset West to KHAYELITSHA drop and pickup, Hermanus along R320, along N2, join R60 via Ashton, Ronertson Worcester along R43 VILLERSDORP and return to Komga or King Williams Town on the same route

- 37. King Williams Town Taxi Rank (Origin), Thabazimbi (Destination) ecbrcad23311(30012U5100KO10207645)From King Williams Town taxi rank join R346 to Stutterheim drop and pickup join N6 to Cathcart drop and pickup to Queenstown drop and pickup to Jamestown drop and pickup to Aliwal North drop and pickup to ROUXVILLE drop and pickup to SMITHFIELD drop and pickup to EDENBURG drop and pickup to REDDERSBURG drop and pickup to BLOEMFONTEIN drop and pickup to join R30 to BRANDFORT drop and pickup to THEUNISSEN drop and pickup to WELKOM drop and pickup to BOTHAVILLE drop and pickup to BOTHAVILLE drop and pickup to REDDERSBURG drop and pickup to BOTHAVILLE drop and pickup to BOTHAVILLE drop and pickup to BRANDFORT drop and pickup to THEUNISSEN drop and pickup to VELKOM drop and pickup to DERBY drop and pickup to REDDERSBURG drop and pickup to DERBY drop and pickup to THEUNISSEN drop and pickup to VENTERSDORP drop and pickup to DERBY drop and pickup to THAVILLE drop and pickup to Join R24 to join N4 to RUSTENBURG drop and pickup to join R510 to NORTHAM drop and pickup to THABAZIMBI and return in the same route
- 38. King Williams Town Taxi Rank (Origin), Bloemfontein (Destination) ecbrcad23312(30012U71001G10207649)From King Williams Town taxi rank join R346 to Stutterheim drop and pickup to join N6 Cathcart drop and pickup to Queenstown drop and pickup to Jamestown drop and pickup to Aliwal Nort, drop and pickup to ROUXVILLE drop and pickup to SMITHFIELD, drop and pickup to REDDERSBURG, drop and pickup to BLOEMFONTEIN drop and pickup to join N8 to KIMBERLY drop and pickup join N12 to TAUNG along R49 join N18 to MAFIKENG and return in the same route
- 39. King Williams Town Taxi Rank (Origin), Nelspruit (Destination) ecbrcad23313(30012U8100F310207650)From KingWilliamstown taxi rank join R346 to Stutterheim, drop and pickup to Cathcart drop and picku to Queenstown drop and pickup to Jamestown, drop and pickup Rouxville, join R26 to WEPENER drop and pickup to HOBHOUSE drop and pickup to LADYBRAND drop and pickup to Fouriesburg join R70 then join N5 BETHLEHEM drop and pickup back to WARDEN, drop and pickup to Vrede, join R34 to STANDERTON drop and pickup to SECUNDA, drop and pickup to WITBANK drop and pickup to Middleburg, join N4 to NELSPRUIT drop and pickup and return in the same route.
- 40. King Williams Town Taxi Rank (Origin), Rustenburg (Destination) ecbrcad23314(30012U6100IN10207705)From King Williams Town taxi rank join R346 to Stutterheim drop and pickup join N6 to Cathcart drop and pickup to Aliwal North drop and pickup to Jamestown drop and pickup to SMITHFIELD drop and pickup REDDERSBERG drop and pickup join N1 to join R30 BRANDFORT drop and pickup to THEUNISSEN drop and pickup to WELKOM drop and pickup to BOTHAVILLE drop and pickup to ORKNEY drop and pickup to KLERKSDORP drop and pickup to VENTERSDORP, drop and pickup to DERBY drop and pickup to join R24 to N4 to RUSTENBURG drop and pickup to ZEERUS drop and pickup to join N18 to MAFIKENG drop and pickup to VRYBURG, drop and pickup to join N14 to UPINGTON drop and pickup and return to the same route.
- 41. King Williams Town Taxi Rank (Origin), Queenstown Taxi Rank (Destination) ecbrcad23316(30012U30012K10207708)From King Williams Town Taxi Rank join R346 tp Stutterheim drop and pickup to Cathcart drop and pickup join N6 to Queenstown drop and pickup join N6 to Queenstown drop and pickup and back in

the same route or join R63 drop and pickup at Siviwe township drop and pickup at Draaibosch or drop and pickup at Kei Road drop and pickup at Cathcart drop and pickup at Queenstown and return back to Komga

42. King Williams Town Taxi Rank (Origin), Upington (Destination) - ecbrcad23317(30012U9100LS10207709)From King Williams Town taxi rank join R63 to Alice drop and pickup at Fort Beaufort drop and pickup at Bedford, drop and pickup join N10 to Cradock,drop and pickup in Middleburg drop and pickup join N9 to HANOVER drop and pickup join N10 to DE AAR, drop and pickup in PRIESKA drop and pickup in UITVLUG, drop and pickup in UPINGTON drop and pickup and return to the same route.

1) AOECALB135731 2) NE ZOZI 5712065551082 3) PO BOX 893, KING WILLIAMS TOWN, KING WILLIAMS TOWN, 5600 KING WILLIAMS TOWN UNCEDO TAXI ASSOCIATION 4) New OL 5) 1 x 8 (Seating) 6) Gazette Number: G201703 7.1.) Proposed List of Routes – ANNEXURE KWUTA 7.1.1.) Minibus taxi-type service

1) AOECALB135962 2) MS MZANA 7106166335081 3) 220140 TAMARA LOCATION, KING WILLIAM'S TOWN, 5600 KING WILLIAMS TOWN UNCEDO TAXI ASSOCIATION 4) New OL 5) 1 x 13 (Seating) 6) Gazette Number: G201703 7.1.) Proposed List of Routes – ANNEXURE KWUTA 7.1.1.) Minibus taxi-type service

1) AOECALB135997 2) N FRANCE 7106066898089 3) P O Box 226, Quzini, King Williams Town, 5600 KING WILLIAMS TOWN UNCEDO TAXI ASSOCIATION 4) New OL 5) 1 x 9 (Seating) 6) Gazette Number: G201703 7.1.) Proposed List of Routes – ANNEXURE KWUTA 7.1.1.) Minibus taxi-type service

ANNEXURE MELTA

- 1. East London Taxi Rank (Origin), Mooiplaas (Great Kei Rural) (Destination) ecbrcad011(30012M3204DA10043045)From authorized East London Rank, along Northeast Expressway, join N2 to Mooiplaas and return.
- 2. East London Taxi Rank (Origin), Peddie (Destination) ecbrcad022(30012M3100GP10043043)From authorized East London Rank, along R72 to Peddie Rank and return.
- East London Taxi Rank (Origin), Queenstown Taxi Rank (Destination) ecbrcad018(30012M30012K10043033)From authorized East London Rank to Western Ave, left into Grenville Road, right onto the N2 to King Williams Town, along R346 to join N6, continue via Stutterheim and Cathcart to authorized Queenstown Rank and return.
- 4. East London Taxi Rank (Origin), Idutywa (Destination) ecbrcad015(30012M31008B10043030)From authorized East London Rank, along Commercial Road, join Northeast Expressway, along N2 to Butterworth to Idutywa Rank and return.
- 5. East London Taxi Rank (Origin), East London Taxi Rank (Destination) ecbrcad009(30012M30012M00043003)From authorized East London Rank, along N2 to authorized King Williams Town Rank and return.
- East London Taxi Rank (Origin), N2 (East London) (Via Point 1), Kei Mouth (East London) (Destination) ecbrcad012(30012M320AEV00043023)From authorized East London Rank, along N2 to Kei Mouth and return.
- East London Taxi Rank (Origin), COMMERCIAL (Quigney) (Via Point 1), North East Expressway (East London) (Via Point 2), N2 (East London) (Via Point 3), Butterworth (Via Point 4), Kentani (Destination) ecbrcad014(30012M31009G10043029)From authorized East London Rank, along Commercial Road, join Northeast Expressway, along N2 to Butterworth, along Kentani Road to Kentani Rank and return.
- East London Taxi Rank (Origin), COMMERCIAL (Quigney) (Via Point 1), North East Expressway (East London) (Via Point 2), N2 (East London) (Via Point 3), Butterworth (Destination) - ecbrcad013(30012M31002F10043027)From authorized East London Rank, along Commercial Road, join Northeast Expressway, along N2 to Butterworth Taxi Rank and return
- 9. East London Taxi Rank (Origin), East London (Destination) ecbrcad004(30012M31004U00042998)From authorized East London Rank, along Settlersway and R72 to Ncera and/or Chalumna and return.
- 10. East London Taxi Rank (Origin), East London Taxi Rank (Destination) ecbrcad006(30012M30012M00043000)From authorized East London Rank, along Ziphunzana Bypass to Mdantsane Rank and return
- 11. East London Taxi Rank (Origin), East London (Destination) ecbrcad005(30012M31004U00042999)From authorized East London Rank, along Mdantsane Access Road to Mdantsane Rank and return.
- 12. East London Taxi Rank (Origin), East London Taxi Rank (Destination) ecbrcad007(30012M30012M00043001)From authorized East London Rank, along Amalinda Main Road and Voortrekker Road, join R102 to Mdantsane Rank and return.
- 13. Mdantsane (East London) (Origin), Durban Taxi Rank (Destination) ecbrcad268(3204IW20018410045112)From Mdantsane Rank, along R102 to Voortrekker Road, along N2 to authorized Durban Rank and return.
- Mdantsane (East London) (Origin), Johannesburg Taxi Rank (Destination) ecbrcad269(3204IW1000Z310045113)From Mdantsane Rank, along N2 to King Williams Town, along R346 to Stutterheim, along N6 to Bloemfontein, join N1 to authorized Johannesburg Rank and return.
- 15. East London (Origin), Buffalo City Rural (Destination) ECBRCAD002a(31004U31002A00162660)From authorized East

London Rank any Location/Squater Camp within 20 km of East London, incl. Kwelera, Esanthini, Kwetyana, Grey Hospital, Needs Camp, Mount Coke and Newlands and return.

- 16. Berlin (East London) (Origin), Buffalo City Rural (Destination) ecbrcad077a(3204K531002A00162682)From Berlin Rank to locations along R102, incl. Dongwe, Nkqonkqweni, Mncotsho and Pakamisa and return.
- 17. Gonubie (East London) (Origin), Buffalo City Rural (Destination) ecbrcad152a(3204CX31002A00162689)From any designated Taxi Stop in Gonubie to locations/resorts within 20 km and return.
- Border Technikon (East London) (Origin), Buffalo City Rural (Destination) ecbrcad086a(320AFK31002A00162687)From Border Technikon to locations along R102, incl. Dongwe, Nkqonkqweni, Mncotsho and Pakamisa and return.
- Mdantsane (East London) (Origin), Cape Town Taxi Rank(Cape Town) (Destination) ecbrcad266(3204IW4000WB10045110)From Mdantsane Rank, along N2 to King Williams Town, join R63 via Somerset East, along R75, join N9 to Aberdeen, along R61 to Beaufort West, along N1 through Paarl to authorized Taxi Rank in Cape Town and return.
- Mdantsane (East London) (Origin), Siwalala Taxi Rank (Destination) ecbrcad267(3204IW30014I10045111)From Mdantsane Rank, along R102 to Voortrekker Road, along N2 to Umtata Rank and return.
- Mdantsane (East London) (Origin), Cape Town Taxi Rank(Cape Town) (Destination) ecbrcad265(3204IW4000WB10045109)From Mdantsane Rank, along N2 via King Williams Town and Somerset West to authorized Taxi Rank in Cape Town and return.
- Mdantsane (East London) (Origin), Port Elizabeth (Destination) ecbrcad264(3204IW3100NP10045106)From Mdantsane Rank, along N2 to authorized Taxi Rank in Port Elizabeth and return.
- Mdantsane (East London) (Origin), Kentani (Destination) ecbrcad262(3204IW31009G10045104)From Mdantsane Rank, along R102 to Voortrekker Road, along N2 to Butterworth, along Kentani Road to Kentani Taxi Rank and return.
- Mdantsane (East London) (Origin), Idutywa (Destination) ecbrcad263(3204IW31008B10045105)From Mdantsane Rank, along R102 to Voortrekker Road, along N2 to Idutywa Taxi Rank and return.
- Mdantsane (East London) (Origin), Queenstown (Destination) ecbrcad260(3204IW3100HT10045102)From authorized Mdantsane Rank, along N2 to King Williams Town, along R346 to Stutterheim, along N6 to authorized Queenstown Rank and return.
- Mdantsane (East London) (Origin), Butterworth (Destination) ecbrcad261(3204IW31002F10045103)From Mdantsane Rank, along R102 to Voortrekker Road, along N2 to Butterworth Taxi Rank and return.
- Mdantsane (East London) (Origin), Ilitha Township (Buffalo City Rural) (Destination) ecbrcad256(3204IW3204K400045097)From authorized Mdantsane Rank, along R102 to llitha/Ndevana and return.
- Mdantsane (East London) (Origin), Berlin (East London) (Destination) ecbrcad257(3204IW3204K500045099)From authorized Mdantsane Rank, along N2 to Berlin Rank/Border Technikon and return.
- Mdantsane (East London) (Origin), King Williams Town (Destination) ecbrcad259(3204IW31009P00045101)From authorized Mdantsane Rank, along R102 and N2 to authorized Taxi Rank in King Williams Town and return.
- East London Taxi Rank (Origin), Siwalala Taxi Rank (Destination) ecbrcad029(30012M30014I10043051)From authorized East London Rank to Commercial Road, left into North East Expressway, right onto the N2 to authorized Umtata Rank and return.
- East London Taxi Rank (Origin), Port Elizabeth (Destination) ecbrcad025(30012M3100NP10043047)From authorized East London Rank to Western Ave, left into Grenville Road, right onto the N2 to authorized Port Elizabeth Rank and return.
- East London Taxi Rank (Origin), East London (Stopping Point 1), East London (Destination) ecbrcad001(30012M31004U00042984)From authorized East London Rank to any designated Taxi Stops within East London and return.
- Mdantsane (East London) (Origin), Mdantsane (East London) (Destination) ecbrcad238(3204IW3204IW00045073)From authorized Mdantsane Rank to any point within Mdantsane and return.
- 34. Mdantsane (East London) (Origin), Mdantsane (East London) (Destination) ecbrcad239(3204IW3204IW00045075)From Mdantsane Rank to any location within 20 km, incl. Emncotsho, Noncedo, Liberty, Mount Ruth, Kewuti and Newlands.
- Mdantsane (East London) (Origin), East London (Destination) ecbrcad247(3204IW31004U00045084)From authorized Mdantsane Rank, along Ziphunzana Bypass to any authorized Taxi Rank/Taxi Stop in East London and return.
- Mdantsane (East London) (Origin), Mdantsane (East London) (Destination) ecbrcad246(3204IW3204IW00045083)From authorized Mdantsane Rank, along Mdantsane Access Road to any authorized Taxi Rank/Taxi Stop in East London and return.
- Mdantsane (East London) (Origin), East London (Destination) ecbrcad248(3204IW31004U00045085)From authorized Mdantsane Rank, along R102 to any authorized Taxi Rank/Taxi Stop in East London and return.
- Mdantsane (East London) (Origin), Gonubie (East London) (Destination) ecbrcad250(3204IW3204CX00045088)From authorized Mdantsane Rank, along R102, Western Ave. and N2 to Gonubie Main Road to authorized Taxi Rank/Taxi Stop in Gonubie and return.

1) AOECALB135077 2) PATRICK, MLINDELI NONGABE 7602235164080 3) 33 Vulindlela Road NU.13, MDANTSANE, EAST LONDON, 5219 4) New OL 5) 1 x 6 (Seating) 6) Gazette Number: G201703

7.1.) Proposed List of Routes - ANNEXURE MELTA

7.1.1.) Minibus taxi-type service

1) AOECALB135091 2) N Mkhanzana 7407030449086 3) 4 Lobelia Place, Sunnyridge, East London, 5201 MDANTSANE EAST LONDON AND DISTRICTS TAXI ASSOCIATION 4) New OL 5) 1 x 14 (Seating) 6) MDANTSANE EAST LONDON AND DISTRICTS TAXI ASSOCIATION 117 OXFORD STREET, EAST LONDON, 5200 Gazette Number: G201703

7.1.) Proposed List of Routes – ANNEXURE MELTA

7.1.1.) Minibus taxi-type service

1) AOECALB135188 2) Nceba Sisa Sirayi 8110106326084 3) NO.108 MOYA FLATS, BEACON BAY, EAST LONDON, 5200 MDANTSANE EAST LONDON AND DISTRICTS TAXI ASSOCIATION 4) New OL 5) 1 x 15 (Seating) 6) Gazette Number: G201703 7.1.) Proposed List of Routes - ANNEXURE MELTA

7.1.1.) Minibus taxi-type service

1) AOECALB135228 2) ANDILE MALIZO JONGIZULU 6311235940082 3) 1016 NU 16, MDANTSANE, 5201 MDANTSANE EAST LONDON AND DISTRICTS TAXI ASSOCIATION 4) New OL 5) 1 x 15 (Seating) 6) Gazette Number: G201703 7.1.) Proposed List of Routes - ANNEXURE MELTA

7.1.1.) Minibus taxi-type service

1) AOECALB135784 2) D H Hermans 5904255435081 3) 737 NU1, Mdantsane, EAST LONDON, 5219 MDANTSANE EAST LONDON AND DISTRICTS TAXI ASSOCIATION

4) New OL 5) 1 x 6 (Seating) 6) Gazette Number: G201703 7.1.) Proposed List of Routes – ANNEXURE MELTA

7.1.1.) Minibus taxi-type service

1) AOECALB135971 2) PORTIA ZUKISWA MDLOKOVU 8105160623087 3) 23 RAINBO PARK, WEST BANK, EAST LONDON, 5601 MDANTSANE EAST LONDON AND DISTRICTS TAXI ASSOCIATION 4) New OL 5) 1 x 6 (Seating) 6) Gazette Number: G201703 7.1.) Proposed List of Routes - ANNEXURE MELTA

7.1.1.) Minibus taxi-type service

1) AOECALB135974 2) MASIXOLE NTOZINI 8108015692083 3) 608 F SECTION, NEEDS CAMP, EAST LONDON, 5201 MDANTSANE EAST LONDON AND DISTRICTS TAXI ASSOCIATION 4) New OL 5) 1 x 15 (Seating) 6) Gazette Number: G201703 7.1.) Proposed List of Routes - ANNEXURE MELTA

7.1.1.) Minibus taxi-type service

1) AOECALB136002 2) Vuyisa, Veronica Nangu 59032801740873) 3 Berendts Road, Amalinda, East London, 5219 MDANTSANE EAST LONDON AND DISTRICTS TAXI ASSOCIATION 4) New OL 5) 1 x 15 (Seating) 6) Gazette Number: G201703 7.1.) Proposed List of Routes - ANNEXURE MELTÁ 7.1.1.) Minibus taxi-type service

1) AOECALB136029 2) M.T. SIGENU 6411195074086 3) NO.3 WINDSWEAL DRIVE, REGERTON PARK, GONUBIE, 5257 MDANTSANE EAST LONDON AND DISTRICTS TAXI ASSOCIATION 4) New OL 5) 1 x 15 (Seating) 6) Gazette Number: G201703 7.1.) Proposed List of Routes - ANNEXURE MELTA 7.1.1.) Minibus taxi-type service

ANNEXURE META

- East London Taxi Rank (Origin), Cape Town Taxi Rank(Cape Town) (Destination) ecbrcad026(30012M4000WB10043048)From 1 authorized East London Rank, along R72 via Port Alfred, then along N2 via Port Elizabeth and Somerset West to authorized Cape Town Rank and return.
- East London Taxi Rank (Origin), Cape Town Taxi Rank(Cape Town) (Destination) ecbrcad027(30012M4000WB10043049)From 2 authorized East London Rank to Western Ave, left into Grenville Road, right onto the N2 via King Williams Town and Somerset West to authorized Cape Town Rank and return.
- East London Taxi Rank (Origin), Durban Taxi Rank (Destination) ecbrcad030(30012M20018410043052)From authorized East 3. London Rank to Commercial Road, left into North East Expressway, right onto the N2 to authorized Durban Rank and return.
- East London Taxi Rank (Origin), Bloemfontein (Destination) ecbrcad031(30012M71001G10043053)From authorized East London 4. Rank to Commercial Road, left onto the North East Expressway, left at the Traffic Circle, along the N6 to authorized Bloemfontein Rank and return.
- East London Taxi Rank (Origin), Johannesburg Taxi Rank (Destination) ecbrcad035(30012M1000Z310043057)From 5. authorized East London Rank to Commercial Road, left onto the North East Expressway, left at the Traffic Circle, along the N6 to Bloemfontein, join R30 through Welkom to Klerksdorp, join N12 via Potchefstroom, turn right to Carletonville, then right to authorized Johannesburg Rank and return.
- 6. Mdantsane (East London) (Origin), East London (Destination) - ecbrcad248(3204IW31004U00045085)From authorized Mdantsane Rank, along R102 to any authorized Taxi Rank/Taxi Stop in East London and return.
- Berlin (East London) (Origin), Buffalo City Rural (Destination) ecbrcad077a(3204K531002A00162682)From Berlin Rank 7. to locations along R102, incl. Dongwe, Nkgonkgweni, Mncotsho and Pakamisa and return.

- 8. Border Technikon (East London) (Origin), Buffalo City Rural (Destination) ecbrcad086a(320AFK31002A00162687)From Border Technikon to locations along R102, incl. Dongwe, Nkqonkqweni, Mncotsho and Pakamisa and return.
- 9. Gonubie (East London) (Origin), Buffalo City Rural (Destination) ecbrcad152a(3204CX31002A00162689)From any designated Taxi Stop in Gonubie to locations/resorts within 20 km and return.
- East London Taxi Rank (Origin), COMMERCIAL (Quigney) (Via Point 1), North East Expressway (East London) (Via Point 2), N2 (East London) (Via Point 3), Butterworth (Destination) - ecbrcad013(30012M31002F10043027)From authorized East London Rank, along Commercial Road, join Northeast Expressway, along N2 to Butterworth Taxi Rank and return
- East London Taxi Rank (Origin), Queenstown Taxi Rank (Destination) ecbrcad016(30012M30012K10043031)From authorized East London Rank to Commercial Road, left onto the North East Expressway, left at the Traffic Circle, along the N6 to authorized Queenstown Rank and return.
- 12. East London Taxi Rank (Origin), Port Elizabeth (Destination) ecbrcad024(30012M3100NP10043046)From authorized East London Rank, along R72 via Port Alfred, then along N2 to authorized Port Elizabeth Rank and return.
- East London Taxi Rank (Origin), Port Elizabeth (Destination) ecbrcad025(30012M3100NP10043047)From authorized East London Rank to Western Ave, left into Grenville Road, right onto the N2 to authorized Port Elizabeth Rank and return.
- East London Taxi Rank (Origin), Siwalala Taxi Rank (Destination) ecbrcad029(30012M30014I10043051)From authorized East London Rank to Commercial Road, left into North East Expressway, right onto the N2 to authorized Umtata Rank and return.
- return. ecbrcad077(EC0ecbrcad0770044800)From Berlin Rank to locations along R102, incl. Dongwe, Nkqonkqweni, Mncotsho and Pakamisa and return.
- 16. Area of Operation From any designated Taxi Stop in Gonubie to locations/resorts within 20 km and return. ecbrcad152(EC0ecbrcad1520044927)From any designated Taxi Stop in Gonubie to locations/resorts within 20 km and return.
- Mdantsane (East London) (Origin), Mdantsane (East London) (Destination) ecbrcad238(3204IW3204IW00045073)From authorized Mdantsane Rank to any point within Mdantsane and return.
- Mdantsane (East London) (Origin), Mdantsane (East London) (Destination) ecbrcad239(3204IW3204IW00045075)From Mdantsane Rank to any location within 20 km, incl. Emncotsho, Noncedo, Liberty, Mount Ruth, Kewuti and Newlands.
- Mdantsane (East London) (Origin), Mdantsane (East London) (Destination) ecbrcad240(3204IW3204IW00045076)From authorized Mdantsane Rank, along Mdantsane Access Road to East London, join Buffalo Street, Parkgates Road, Settlersway and R72 to Gulu, Kidds Beach, Charlton Kiwane Shelford, Sandile, Ncera, Tyushu, Bodiam, Hamburg, Openshaw, Xesi-B, Twecana, Mpongo, Tsaba, Twecu, Cwecweni-B, Thafeni, Altile, Hill, Gqala, Enkampini, Xhama, Zikhova, Ngqinisa, Mazikhanya, Dow, Dyam Dyam and KwaPhozi and return.
- 20. Mdantsane (East London) (Origin), Potsdam (East London) (Destination) ecbrcad241(3204IW320AFC00045077)From Mdantsane Rank, along R102 to Potsdam and return.
- Mdantsane (East London) (Origin), Fort Jackson (East London) (Destination) ecbrcad242(3204IW3204IS00045078)From Mdantsane Rank, along R102 and N2 to Fort Jackson and return.
- 22. Mdantsane (East London) (Origin), Da Gama (East London) (Destination) ecbrcad243(3204IW320AFX00045080)From Mdantsane Rank, along R102 to Da Gama and return.
- Mdantsane (East London) (Origin), Mouberg (East London) (Destination) ecbrcad244(3204IW320AFY00045081)From Mdantsane Rank, along R102 to Mouberg and return.
- Mdantsane (East London) (Origin), Embekweni (King Williams Town) (Destination) ecbrcad245(3204IW320AFZ00045082)From Mdantsane Rank, along N2 to King Williams Town, join R63 to Embekweni and return.
- Mdantsane (East London) (Origin), Mdantsane (East London) (Destination) ecbrcad246(3204IW3204IW00045083)From authorized Mdantsane Rank, along Mdantsane Access Road to any authorized Taxi Rank/Taxi Stop in East London and return.
- 26. Mdantsane (East London) (Origin), East London (Destination) ecbrcad249(3204IW31004U00045086)From authorized Mdantsane Rank, along N2 to any authorized Taxi Rank/Taxi Stop in East London and return.
- Mdantsane (East London) (Origin), Gonubie (East London) (Destination) ecbrcad250(3204IW3204CX00045088)From authorized Mdantsane Rank, along R102, Western Ave. and N2 to Gonubie Main Road to authorized Taxi Rank/Taxi Stop in Gonubie and return.
- Mdantsane (East London) (Origin), Gonubie (East London) (Destination) ecbrcad251(3204IW3204CX00045089)From authorized Mdantsane Rank, along R102, Western Ave., N2, Northeast Expressway, Old Transkei Road, which becomes Gonubie Main Road to authorized Taxi Rank/Taxi Stop in Gonubie and return.
- Mdantsane (East London) (Origin), Chalumna (Buffalo City Rural) (Destination) ecbrcad252(3204IW32048L00045090)From authorized Mdantsane Rank, along Mdantsane Access Road to Settlersway, proceed to Chalumna and return.

- Mdantsane (East London) (Origin), Macleantown (Buffalo City Rural) (Destination) ecbrcad253(3204IW3204KJ00045093)From authorized Mdantsane Rank, along N6 to Macleantown/Kwetyana and return.
- Mdantsane (East London) (Origin), Mooiplaas (Great Kei Rural) (Destination) ecbrcad254(3204IW3204DA10045095)From authorized Mdantsane Rank, along R102 and N2 to Mooiplaas and return.
- 32. Mdantsane (East London) (Origin), Mdantsane (East London) (Destination) ecbrcad255(3204IW3204IW00045096)From authorized Mdantsane Rank, along R102 and N2 to East Coast resorts/locations and return.
- Mdantsane (East London) (Origin), Ilitha Township (Buffalo City Rural) (Destination) ecbrcad256(3204IW3204K400045097)From authorized Mdantsane Rank, along R102 to Ilitha/Ndevana and return.
- Mdantsane (East London) (Origin), Berlin (East London) (Destination) ecbrcad257(3204IW3204K500045099)From authorized Mdantsane Rank, along N2 to Berlin Rank/Border Technikon and return.
- 35. Mdantsane (East London) (Origin), Berlin (East London) (Destination) ecbrcad258(3204IW3204K500045100)From authorized Mdantsane Rank, along R102 to Berlin Rank/Border Technikon and return.
- Mdantsane (East London) (Origin), King Williams Town (Destination) ecbrcad259(3204IW31009P00045101)From authorized Mdantsane Rank, along R102 and N2 to authorized Taxi Rank in King Williams Town and return.

1) AOECALB135101 2) MAGEBHULA WIFE AND SONS TRADING 2017/198661/07 3) 3 WEARE ROAD, CAMBRIDGE WEST, EAST LONDON, 5247 Mdantsane East London taxi Association 4) New OL 5) 1 x 15 (Seating) 6) Mdantsane East London taxi Association Enothole Building, Room 6 Mdantsane Highway, Mdantsane, 5219 Gazette Number: G201703 7.1.) Proposed List of Routes – ANNEXURE META

7.1.1.) Minibus taxi-type service

1) AOECALB135105 2) VG MATOMELA 4511185465087 3) 855 NU 13, MDANTSANE, MDANTSANE, 5219 Mdantsane East London taxi Association 4) New OL 5) 1 x 13 (Seating) 6) Gazette Number: G201703 7.1.) Proposed List of Routes – ANNEXURE META

7.1.1.) Minibus taxi-type service

1) AOECALB135133 2) NOMPELO ETHEL NTSHOKO 6403070894084 3) 1081 NU 4, MDANTSANE, MDANTSANE, 5219 Mdantsane East London taxi Association 4) New OL 5) 1 x 15 (Seating) 6) Mdantsane East London taxi Association Enothole Building, Room 6 Mdantsane Highway, Mdantsane, 5219 Gazette Number: G201703 7.1.) Proposed List of Routes – ANNEXURE META

7.1.1.) Minibus taxi-type service

1) AOECALB135253 2) DUMA SAM 4902095196088 3) 1245 NU 14, MDANTSANE, MDANTSANE, 5219 Mdantsane East London taxi Association 4) New OL 5) 1 x 6 (Seating) 6) Mdantsane East London taxi Association Enothole Building, Room 6 Mdantsane Highway, Mdantsane, 5219 Gazette Number: G201703 7.1.) Proposed List of Routes – ANNEXURE META

7.1.1.) Minibus taxi-type service

1) AOECALB135258 2) MC NTLEKI 5303105332087 3) 15 Sunbird Place, Amalinda, EAST LONDON, 5247 Mdantsane East London taxi Association 4) LECOLBEC7163 Transfer of OL 5) 1 x 14 (Seating) 6) Gazette Number: G201703 7.1.) Proposed List of Routes – AS PER EXISTING ROUTES OF META 7.1.) Winiburg taxing t

7.1.1.) Minibus taxi-type service

1) AOECALB135293 2) BONISILE SOMLOTHA 61061157760893) 18 KIPLING STREET, CAMBRIDGE, EAST LONDON, 5200 Mdantsane East London taxi Association 4) New OL 5) 1 x 15 (Seating) 6) Gazette Number: G201703 7.1.) Proposed List of Routes – ANNEXURE META 7.4.1) Ministrum taxing taxes are provided.

7.1.1.) Minibus taxi-type service

1) AOECALB135367 2) ZAMA DINDO 7602125960084 3) NCERA VILLAGER, KIDDS BEACH, EAST LONDON, 5219 Mdantsane East London taxi Association 4) New OL 5) 1 x 15 (Seating) 6) Mdantsane East London taxi Association Enothole Building, Room 6 Mdantsane Highway, Mdantsane, 5219 Gazette Number: G201703

7.1.) Proposed List of Routes – ANNEXURE META

7.1.1.) Minibus taxi-type service

1) AOECALB135417 2) TE MANYOLI 5412195507084 3) 496 NU 15, MDANTSANE, 5219 Mdantsane East London taxi Association 4) LECOLBEC5896 Additional Authority 5) 1 x 13 (Seating) 6) Mdantsane East London taxi Association Enothole Building, Room 6 Mdantsane Highway, Mdantsane, 5219 Gazette Number: G201703

7.1.) Proposed List of Routes - ANNEXURE META

7.1.1.) Minibus taxi-type service

7.2.) Current List of Routes

7.2.1.) Minibus taxi-type service

Area of Operation - From Berlin Rank to locations along R102, incl. Dongwe, Nkqonkqweni, Mncotsho and Pakamisa and return. - ecbrcad077(EC0ecbrcad0770044800)From Berlin Rank to locations along R102, incl. Dongwe, Nkqonkqweni, Mncotsho and Pakamisa and return.

7.2.1.1. Area of Operation - From any designated Taxi Stop in Gonubie to locations/resorts within 20 km and return. - ecbrcad152(EC0ecbrcad1520044927)From any designated Taxi Stop in Gonubie to locations/resorts within 20 km and return.

7.2.1.2. Mdantsane (East London) (Origin), Mdantsane (East London) (Destination) - ecbrcad238(3204IW3204IW00045073)From authorized Mdantsane Rank to any point within Mdantsane and return.

7.2.1.3. Mdantsane (East London) (Origin), Potsdam (East London) (Destination) - ecbrcad241(3204IW320AFC00045077)From Mdantsane Rank, along R102 to Potsdam and return.

7.2.1.4. Mdantsane (East London) (Origin), Fort Jackson (East London) (Destination) -

ecbrcad242(3204IW3204IS00045078)From Mdantsane Rank, along R102 and N2 to Fort Jackson and return. 7.2.1.5. Mdantsane (East London) (Origin), Mdantsane (East London) (Destination) - ecbrcad239(3204IW3204IW00045075)From Mdantsane Rank to any location within 20 km, incl. Emncotsho, Noncedo, Liberty, Mount Ruth, Kewuti and Newlands.

7.2.1.6. Mdantsane (East London) (Origin), Mdantsane (East London) (Destination) - ecbrcad240(3204IW3204IW00045076)From authorized Mdantsane Rank, along Mdantsane Access Road to East London, join Buffalo Street, Parkgates Road,

Settlersway and R72 to Gulu, Kidds Beach, Charlton Kiwane Shelford, Sandile, Ncera, Tyushu, Bodiam, Hamburg,

Openshaw, Xesi-B, Twecana, Mpongo, Tsaba, Twecu, Cwecweni-B, Thafeni, Altile, Hill, Gqala, Enkampini, Xhama,

Zikhova, Ngqinisa, Mazikhanya, Dow, Dyam Dyam and KwaPhozi and return.

7.2.1.7. Mdantsane (East London) (Origin), Berlin (East London) (Destination) - ecbrcad257(3204IW3204K500045099)From authorized Mdantsane Rank, along N2 to Berlin Rank/Border Technikon and return.

7.2.1.8. Mdantsane (East London) (Origin), Berlin (East London) (Destination) - ecbrcad258(3204IW3204K500045100)From authorized Mdantsane Rank, along R102 to Berlin Rank/Border Technikon and return.

7.2.1.9. Mdantsane (East London) (Origin), King Williams Town (Destination) - ecbrcad259(3204IW31009P00045101)From authorized Mdantsane Rank, along R102 and N2 to authorized Taxi Rank in King Williams Town and return.

7.2.1.1 Mdantsane (East London) (Origin), Da Gama (East London) (Destination) - ecbrcad243(3204IW320AFX00045080)From Mdantsane Rank, along R102 to Da Gama and return.

Mdantsane (East London) (Origin), Mouberg (East London) (Destination) - ecbrcad244(3204IW320AFY00045081)From Mdantsane Rank, along R102 to Mouberg and return.

7.2.1.1 Mdantsane (East London) (Origin), Embekweni (King Williams Town) (Destination) -

ecbrcad245(3204IW320AFZ00045082)From Mdantsane Rank, along N2 to King Williams Town, join R63 to Embekweni and return.

7.2.1.1 Mdantsane (East London) (Origin), Mdantsane (East London) (Destination) - ecbrcad246(3204IW3204IW00045083)From authorized Mdantsane Rank, along Mdantsane Access Road to any authorized Taxi Rank/Taxi Stop in East London and return

7.2.1.1 Mdantsane (East London) (Origin), East London (Destination) - ecbrcad248(3204IW31004U00045085)From authorized Mdantsane Rank, along R102 to any authorized Taxi Rank/Taxi Stop in East London and return.

7.2.1.1 Mdantsane (East London) (Origin), East London (Destination) - ecbrcad249(3204IW31004U00045086)From authorized Mdantsane Rank, along N2 to any authorized Taxi Rank/Taxi Stop in East London and return.

7.2.1.1 Mdantsane (East London) (Origin), Gonubie (East London) (Destination) - ecbrcad250(3204IW3204CX00045088)From authorized Mdantsane Rank, along R102, Western Ave. and N2 to Gonubie Main Road to authorized Taxi Rank/Taxi Stop in Gonubie and return.

7.2.1.1 Mdantsane (East London) (Origin), Gonubie (East London) (Destination) - ecbrcad251(3204IW3204CX00045089)From authorized Mdantsane Rank, along R102, Western Ave., N2, Northeast Expressway, Old Transkei Road, which becomes Gonubie Main Road to authorized Taxi Rank/Taxi Stop in Gonubie and return.

7.2.1.1 Mdantsane (East London) (Origin), Chalumna (Buffalo City Rural) (Destination) -

ecbrcad252(3204IW32048L00045090)From authorized Mdantsane Rank, along Mdantsane Access Road to Settlersway, proceed to Chalumna and return.

7.2.1.1 Mdantsane (East London) (Origin), Macleantown (Buffalo City Rural) (Destination) -

ecbrcad253(3204IW3204KJ00045093)From authorized Mdantsane Rank, along N6 to Macleantown/Kwetyana and return

7.2.1.2 Mdantsane (East London) (Origin), Mooiplaas (Great Kei Rural) (Destination) - ecbrcad254(3204IW3204DA10045095)From authorized Mdantsane Rank, along R102 and N2 to Mooiplaas and return.

7.2.1.2 Mdantsane (East London) (Origin), Mdantsane (East London) (Destination) - ecbrcad255(3204IW3204IW00045096)From authorized Mdantsane Rank, along R102 and N2 to East Coast resorts/locations and return.

7.2.1.2 Mdantsane (East London) (Origin), Ilitha Township (Buffalo City Rural) (Destination)

ecbrcad256(3204IW3204K400045097) From authorized Mdantsane Rank, along R102 to Ilitha/Ndevana and return.

1) AOECALB135461 2) DANISILE KEWUTI 6704085680081 3) SANDILE LOCATION, CHALMNA, EAST LONDON, 5201 Mdantsane East London taxi Association 4) New OL 5) 1 x 15 (Seating) 6) Mdantsane East London taxi Association Enothole Building, Room 6 Mdantsane Highway, Mdantsane, 5219 Gazette Number: G201703

7.1.) Proposed List of Routes - ANNEXURE META

7.1.1.) Minibus taxi-type service

1) AOECALB135595 2) DD THISO 5311275478085 3) 1404 NU 10, MDANTSANE, 5219 Mdantsane East London taxi Association 4) New OL 5) 1 x 14 (Seating) 6) Mdantsane East London taxi Association Enothole Building, Room 6 Mdantsane Highway, Mdantsane, 5219 Gazette Number: G201703

7.1.) Proposed List of Routes - ANNEXURE META

7.1.1.) Minibus taxi-type service

1) AOECALB135732 2) STELLA LUBANGA 6209130962088 3) PO Box 494, Kidds Beach, EAST LONDON, 4710 Mdantsane East London taxi Association 4) New OL 5) 1 x 6 (Seating) 6) Gazette Number: G201703 7.1.) Proposed List of Routes – ANNEXURE META

7.1.1.) Minibus taxi-type service

1) AOECALB135968 2) VUYISWA EUGINIA MRWEBI 7212270865086 3) 85 NU 17, MDANTSANE, MDANTSANE, 5219 Mdantsane East London taxi Association 4) New OL 5) 1 x 15 (Seating) 6) Gazette Number: G201703 7.1.) Proposed List of Routes – ANNEXURE META

7.1.1.) Minibus taxi-type service

ANNEXURE MUSTA

- East London (Origin), Cape Town CBD (City of Cape Town) (Destination) ecbrcad373(31004U4209SS10049924)From authorized East London Rank to Western Ave, left into Grenville Road, right onto the N2 via King Williams Town, Port Elizabeth, George, Riversdale and Somerset West to authorized Cape Town Rank and return.
- East London Taxi Rank (Origin), COMMERCIAL (Quigney) (Via Point 1), North East Expressway (East London) (Via Point 2), N2 (East London) (Via Point 3), Butterworth (Destination) - ecbrcad013(30012M31002F10043027)From authorized East London Rank, along Commercial Road, join Northeast Expressway, along N2 to Butterworth Taxi Rank and return
- East London (Origin), Cape Town CBD (City of Cape Town) (Destination) ecbrcad372(31004U4209SS10049923)From authorized East London Rank, along R72 via Port Alfred, then along N2 via Port Elizabeth, George, Riversdale and Somerset West to authorized Cape Town Rank and return.
- Mdantsane (East London) (Origin), Berlin (East London) (Destination) ecbrcad258(3204IW3204K500045100)From authorized Mdantsane Rank, along R102 to Berlin Rank/Border Technikon and return.
- Mdantsane (East London) (Origin), King Williams Town (Destination) ecbrcad259(3204IW31009P00045101)From authorized Mdantsane Rank, along R102 and N2 to authorized Taxi Rank in King Williams Town and return.
- 6. Mdantsane (East London) (Origin), Potsdam (East London) (Destination) ecbrcad241(3204IW320AFC00045077)From Mdantsane Rank, along R102 to Potsdam and return.
- Mdantsane (East London) (Origin), Fort Jackson (East London) (Destination) ecbrcad242(3204IW3204IS00045078)From Mdantsane Rank, along R102 and N2 to Fort Jackson and return.
- Mdantsane (East London) (Origin), Embekweni (King Williams Town) (Destination) ecbrcad245(3204IW320AFZ00045082)From Mdantsane Rank, along N2 to King Williams Town, join R63 to Embekweni and return.
- Mdantsane (East London) (Origin), Mdantsane (East London) (Destination) ecbrcad246(3204IW3204IW00045083)From authorized Mdantsane Rank, along Mdantsane Access Road to any authorized Taxi Rank/Taxi Stop in East London and return.
- Mdantsane (East London) (Origin), Ilitha Township (Buffalo City Rural) (Destination) ecbrcad256(3204IW3204K400045097)From authorized Mdantsane Rank, along R102 to Ilitha/Ndevana and return.
- 11. Mdantsane (East London) (Origin), Mdantsane (East London) (Destination) ecbrcad238(3204IW3204IW00045073)From authorized Mdantsane Rank to any point within Mdantsane and return.
- 12. Mdantsane (East London) (Origin), Mdantsane (East London) (Destination) ecbrcad239(3204IW3204IW00045075)From Mdantsane Rank to any location within 20 km, incl. Emncotsho, Noncedo, Liberty, Mount Ruth, Kewuti and Newlands.
- East London Taxi Rank (Origin), Johannesburg Taxi Rank (Destination) ecbrcad035(30012M1000Z310043057)From authorized East London Rank to Commercial Road, left onto the North East Expressway, left at the Traffic Circle, along the N6 to Bloemfontein, join R30 through Welkom to Klerksdorp, join N12 via Potchefstroom, turn right to Carletonville, then right to authorized Johannesburg Rank and return.
- 14. East London Taxi Rank (Origin), Fort Beaufort (Destination) ecbrcad020(30012M31005Q10043041)From authorized East London Rank to Western Ave, left into Grenville Road, right onto the N2 to King Williams Town, join R63 to authorized Fort Beaufort Rank and return.
- 15. East London Taxi Rank (Origin), Peddie (Destination) ecbrcad021(30012M3100GP10043042)From authorized East London Rank, along N2 to Peddie Rank and return.
- 16. East London Taxi Rank (Origin), Grahamstown (Destination) ecbrcad023(30012M31006E10043044)From authorized East London Rank to Western Ave, left into Grenville Road, right onto the N2 to authorized Grahamstown Rank and return.
- 17. East London Taxi Rank (Origin), Port Elizabeth (Destination) ecbrcad024(30012M3100NP10043046)From authorized East London Rank, along R72 via Port Alfred, then along N2 to authorized Port Elizabeth Rank and return.
- East London Taxi Rank (Origin), Port Elizabeth (Destination) ecbrcad025(30012M3100NP10043047)From authorized East London Rank to Western Ave, left into Grenville Road, right onto the N2 to authorized Port Elizabeth Rank and return.
- East London Taxi Rank (Origin), Cape Town Taxi Rank(Cape Town) (Destination) ecbrcad028(30012M4000WB10043050)From authorized East London Rank to Western Ave, left into Grenville Road, right onto the N2 to King Williams Town, join R63 via Fort Beaufort and Somerset East to N9, along N9 to Aberdeen, along R61 to Beaufort West, along N1 through Laingsburg and Paarl to authorized Cape Town Rank and return.
- 20. East London Taxi Rank (Origin), Siwalala Taxi Rank (Destination) ecbrcad029(30012M30014I10043051)From authorized East London Rank to Commercial Road, left into North East Expressway, right onto the N2 to authorized Umtata Rank and return.
- 21. East London Taxi Rank (Origin), Durban Taxi Rank (Destination) ecbrcad030(30012M20018410043052)From authorized East London Rank to Commercial Road, left into North East Expressway, right onto the N2 to authorized Durban Rank and return.

- 22. East London Taxi Rank (Origin), Bloemfontein (Destination) ecbrcad031(30012M71001G10043053)From authorized East London Rank to Commercial Road, left onto the North East Expressway, left at the Traffic Circle, along the N6 to authorized Bloemfontein Rank and return.
- East London Taxi Rank (Origin), Bloemfontein (Destination) ecbrcad032(30012M71001G10043054)From authorized East London Rank to Western Ave, left into Grenville Road, right onto the N2 to King Williams Town, along R346 to join N6, continue via Stutterheim to authorized Bloemfontein Rank and return.
- 24. East London Taxi Rank (Origin), Welkom (Destination) ecbrcad033(30012M7100MF10043055)From authorized East London Rank to Commercial Road, left onto the North East Expressway, left at the Traffic Circle, along the N6 to Bloemfontein, join R30 through Theunissen to authorized Welkom Rank and return.
- 25. East London Taxi Rank (Origin), Idutywa (Destination) ecbrcad015(30012M31008B10043030)From authorized East London Rank, along Commercial Road, join Northeast Expressway, along N2 to Butterworth to Idutywa Rank and return.
- East London Taxi Rank (Origin), Queenstown Taxi Rank (Destination) ecbrcad016(30012M30012K10043031)From authorized East London Rank to Commercial Road, left onto the North East Expressway, left at the Traffic Circle, along the N6 to authorized Queenstown Rank and return.
- 27. East London Taxi Rank (Origin), Queenstown Taxi Rank (Destination) ecbrcad017(30012M30012K10043032)From authorized East London Rank to Western Ave, left into Grenville Road, right onto the N2 to King Williams Town, along R346 to join N6, continue via Stutterheim and Cathcart, turn left into R345 to Whittlesea, along R67 to authorized Queenstown Rank and return.
- East London Taxi Rank (Origin), Queenstown Taxi Rank (Destination) ecbrcad018(30012M30012K10043033)From authorized East London Rank to Western Ave, left into Grenville Road, right onto the N2 to King Williams Town, along R346 to join N6, continue via Stutterheim and Cathcart to authorized Queenstown Rank and return.
- 29. East London Taxi Rank (Origin), Port Alfred (Destination) ecbrcad019(30012M3100HC10043034)From authorized East London Rank, along R72 to authorized Port Alfred Rank and return.

1) AOECALB135074 2) S. Gamnca 6405235807083 3) No.15 Nu.14, Mdantsane, Mdantsane, 5219 MDANTSANE UNCEDO SERVICE TAXI ASSOCIATION 4) New OL 5) 1 x 15 (Seating) 6) Gazette Number: G201703 7.1.) Proposed List of Routes – ANNEXURE MUSTA 7.1.1.) Minibus taxi-type service

1) AOECALB135311 2) M. QONDO 7006245799085 3) P.O. BOX 241, MBOLOMPENI LOCATION, BERLIN, 5200 MDANTSANE UNCEDO SERVICE TAXI ASSOCIATION 4) New OL 5) 1 x 15 (Seating) 6) MDANTSANE UNCEDO SERVICE TAXI ASSOCIATION ROOM I 4TH FLOOR, MDANTSANE, MDANTSANE, 5219 Gazette Number: G201703 7.1.) Proposed List of Routes – ANNEXURE MUSTA 7.1.1.) Minibus taxi-type service

1) AOECALB135563 2) N.C. GOBA 6612230871085 3) 1582 NU17, MDANTSANE, MDANTSANE, 5219 MDANTSANE UNCEDO SERVICE TAXI ASSOCIATION 4) New OL 5) 1 x 13 (Seating) 6) MDANTSANE UNCEDO SERVICE TAXI ASSOCIATION ROOM I 4TH FLOOR, MDANTSANE, MDANTSANE, 5219 Gazette Number: G201703 7.1.) Proposed List of Routes – ANNEXURE MUSTA 7.1.1 Winking to the provide

7.1.1.) Minibus taxi-type service

1) AOECALB135598 2) Lennox Malibongwe Mashalaba 6405215411088 3) 13 McDonald Street, Amalinda, EAST LONDON, 5201 MDANTSANE UNCEDO SERVICE TAXI ASSOCIATION 4) New OL 5) 1 x 9 (Seating) 6) MDANTSANE UNCEDO SERVICE TAXI ASSOCIATION ROOM I 4TH FLOOR, MDANTSANE, MDANTSANE, 5219 Gazette Number: G201703 7.1.) Proposed List of Routes – ANNEXURE MUSTA

7.1.1.) Minibus taxi-type service

1) AOECALB135602 2) Lennox Malibongwe Mashalaba 6405215411088 3) 13 McDonald Street, Amalinda, EAST LONDON, 5201 MDANTSANE UNCEDO SERVICE TAXI ASSOCIATION 4) New OL 5) 1 x 15 (Seating) 6) MDANTSANE UNCEDO SERVICE TAXI ASSOCIATION ROOM I 4TH FLOOR, MDANTSANE, MDANTSANE, 5219 Gazette Number: G201703 7.1.) Proposed List of Routes – ANNEXURE MUSTA 7.1.1.) Minibus taxi-type service

1) AOECALB135664 2) M. FUNISELO 8903165695088 3) 150 Alphant Road, Buffalo Flats, EAST LONDON, 5200 MDANTSANE UNCEDO SERVICE TAXI ASSOCIATION 4) New OL 5) 1 x 15 (Seating) 6) Gazette Number: G201703 7.1.) Proposed List of Routes – ANNEXURE MUSTA 7.1.1.) Minibus taxi-type service

1) AOECALB136067 2) GEORGE SOKUPA 5907065715089 3) 3597 NU 12, MDANTSANE, MDANTSANE, 5219 MDANTSANE UNCEDO SERVICE TAXI ASSOCIATION 4) New OL 5) 1 x 14 (Seating) 6) Gazette Number: G201703 7.1.) Proposed List of Routes – ANNEXURE MUSTA 7.1.1.) Minibus taxi-type service

1) AOECALB136068 2) LUZUKO BERCIVAL MBUSI 7506065424086 3) 4 Hopkins Place, Haven Hills, EAST LONDON, 5247 MDANTSANE UNCEDO SERVICE TAXI ASSOCIATION 4) New OL 5) 1 x 14 (Seating) 6) Gazette Number: G201703 7.1.) Proposed List of Routes – ANNEXURE MUSTA

7.1.1.) Minibus taxi-type service

<u>ANNEXURE PDTA</u>

- Peddie (Origin), Cape Town Taxi Rank(Cape Town) (Destination) ecbrcad302(3100GP4000WB10045185)From 1. authorized Peddie Rank, along N2 via Port Elizabeth and Somerset West to authorized Cape Town Rank and return.
- Peddie (Origin), Johannesburg Taxi Rank (Destination) ecbrcad309(3100GP1000Z310045193)From authorized Peddie 2. Rank, along N2 to King Williams Town Rank, along R346 to join N6 via Queenstown, join N1 bypassing Bloemfontein via Kroonstad to authorized Johannesburg Rank and return.
- Peddie (Origin), Johannesburg Taxi Rank (Destination) ecbrcad310(3100GP1000Z310045194)From authorized Peddie 3. Rank, along N2 to King Williams Town, along R346, along N6 to Bloemfontein, join R30 to Klerksdorp, join N12 to Potchefstroom, turn right to Carletonville, then right to authorized Johannesburg Rank and return.
- 4. Peddie (Origin), Durban Taxi Rank (Destination) - ecbrcad314(3100GP20018410045200)From authorized Peddie Rank, along N2 to King Williams Town Rank, along R63 via Komga, join N2 to authorized Durban Rank and return.
- Peddie (Origin), Cape Town Taxi Rank(Cape Town) (Destination) ecbrcad303(3100GP4000WB10045186)From authorized Peddie Rank, along N2, join R67 to Fort Beaufort, along R63 via Cookhouse and Somerset East, join N9 to Aberdeen, along R61 to Beaufort West, along N1 via Paarl to authorized Cape Town Rank and return. 5
- Peddie (Origin), King Williams Town (Destination) ecbrcad297(3100GP31009P10045178)From authorized Peddie 6. Rank, along N2 to King Williams Town and return.
- 7. Peddie (Origin), Peddie (Destination) - ecbrcad294(3100GP3100GP00045175)From authorized Peddie Rank to Jaman Village, Runlets, Hlosini, Mqwashu, Mankone, Horton, Rufa, Lubalele, Breadfast Vley, Qomnyena, Baltein, Gciniso, Lewiswood, Qeto, Lower, Gwalana, Mpeko, Mgebaba, Prudhoe, Sigingqini, Ngqowa, Nyeleni, Tuba, Benton, Soweto, Neer, Mahlubini, Dabane, Feni, Nompumelelo Hosp., Nobumba, Lewiswood, Woodlands, Pikoli, Ndalmbe, Ndweyana, Glenmore, Ntoloko, Moxhegweni, Ntshamanzi, Lujiko, Mission, Cisirha, Crossmana, Ngqwenerhana, NtsinekanaTuku and Wesley and return.

1) AOECALB135425 2) Z. MHLOPHE 7612285606088 3) CROSSMANA LOCATION, BOX 444, PEDDIE, 5640 PEDDIE TAXI ASSOCIATION 4) New OL 5) 1 x 15 (Seating) 6) Gazette Number: G201703 7.1.) Proposed List of Routes – ANNEXURE PDTA

7.1.1.) Minibus taxi-type service

ANNEXURE PDUTA

- Peddie (Origin), Cape Town Taxi Rank(Cape Town) (Destination) ecbrcad302(3100GP4000WB10045185)From 1. authorized Peddie Rank, along N2 via Port Elizabeth and Somerset West to authorized Cape Town Rank and return.
- Peddie (Origin), Cape Town Taxi Rank(Cape Town) (Destination) ecbrcad303(3100GP4000WB10045186)From authorized Peddie Rank, along N2, join R67 to Fort Beaufort, along R63 via Cookhouse and Somerset East, join N9 to 2. Aberdeen, along R61 to Beaufort West, along N1 via Paarl to authorized Cape Town Rank and return.
- Peddie (Origin), Bloemfontein (Destination) ecbrcad304(3100GP71001G10045187)From authorized Peddie Rank, 3. along N2 to King Williams Town Rank, along R346, along N6 to authorized Bloemfontein Rank and return.
- Peddie (Origin), Bethlehem (Destination) ecbrcad305(3100GP71001B10045188)From authorized Peddie Rank, along 4. N2 to King Williams Town, along R346 to join N6, along the N6 via Aliwal North, join N1 bypassing Bloemfontein as far as Winburg, join N5 to authorized Bethlehem Rank and return.
- 5. Peddie (Origin), Welkom (Destination) - ecbrcad306(3100GP7100MF10045189)From authorized Peddie Rank, along N2 to King Williams Town Rank, along R346, along N6 to Bloemfontein, join R30 to authorized Welkom Rank and return.
- Peddie (Origin), Rustenburg (Destination) ecbrcad307(3100GP6100IN10045190)From authorized Peddie Rank, along 6. N2 to King Williams Town, along R346, along to Bloemfontein, join R30 to Klerksdorp, join N12 to Potchefstroom to Johannesburg, along N1 to Pretoria, along N4 to authorized Rustenburg Rank and return.
- Peddie (Origin), Carletonville (Destination) ecbrcad308(3100GP11002P10045192)From authorized Peddie Rank, along 7. N2 to King Williams Town Rank, along R346, along N6 to Bloemfontein, join R30 to Klerksdorp, along N12 via Potchefstroom to authorized Carletonville Rank and return.
- Peddie (Origin), Johannesburg Taxi Rank (Destination) ecbrcad309(3100GP1000Z310045193)From authorized Peddie 8 Rank, along N2 to King Williams Town Rank, along R346 to join N6 via Queenstown, join N1 bypassing Bloemfontein via Kroonstad to authorized Johannesburg Rank and return.
- Peddie (Origin), Johannesburg Taxi Rank (Destination) ecbrcad310(3100GP1000Z310045194)From authorized Peddie Rank, along N2 to King Williams Town, along R346, along N6 to Bloemfontein, join R30 to Klerksdorp, join N12 to 9. Potchefstroom, turn right to Carletonville, then right to authorized Johannesburg Rank and return.
- 10. Peddie (Origin), Johannesburg Taxi Rank (Destination) ecbrcad311(3100GP1000Z310045196)From authorized Peddie Rank, along N2 to King Williams Town, along R346, along N6 to Bloemfontein, join R30 to Klerksdorp, join N12 to Potchefstroom to Johannesburg, along N1 to authorized Pretoria Rank and return.
- 11. Peddie (Origin), Siwalala Taxi Rank (Destination) ecbrcad313(3100GP30014l10045199)From authorized Peddie Rank, along N2 to King Williams Town Rank, along R63 via Komga, join N2 to authorized Umtata Rank and return.

- 12. Peddie (Origin), Pietersburg (Destination) ecbrcad312(3100GP5100H410045198)From authorized Peddie Rank, along N2 to King Williams Town, along R346, along N6 to Bloemfontein, join R30 to Klerksdorp, join N12 to Potchefstroom to Johannesburg, along N1 via Pretoria and Potgietersrus to authorized Pietersburg Rank and return.
- 13. Peddie (Origin), Durban Taxi Rank (Destination) ecbrcad314(3100GP20018410045200)From authorized Peddie Rank, along N2 to King Williams Town Rank, along R63 via Komga, join N2 to authorized Durban Rank and return.
- Peddie (Origin), Pietermaritzburg Taxi Rank (Destination) ecbrcad315(3100GP20018310045201)From authorized 14. Peddie Rank, along N2 to King Williams Town Rank, along R63 via Komga, join N2 to Durban, along N3 to authorized Pietermaritzburg Rank and return.
- Peddie (Origin), Newcastle (Destination) ecbrcad317(3100GP2100F510045203)From authorized Peddie Rank, along 15. N2 to King Williams Town Rank, along R63 via Komga, join N2 via Mount Frere, join R56 to Pietermaritzburg, along N3 to N11, along N11 to authorized Newcastle Rank and return.
- 16. Peddie (Origin), Fort Beaufort (Destination) ecbrcad344(3100GP31005Q10047263)From authorised Peddie rank, along N2, along R67 to authorised Fort Beaufort rank and return.
- 17. Peddie (Origin), Cradock (Destination) ecbrcad345(3100GP31003H10047265)From authorised Peddie Rank, along N2, along R67 fot Fort Beaufort, along R63 via Adelaide to N10, along N10 to authorised Cradock Rank and return
- 18. Peddie (Origin), East London (Destination) ecbrcad346(3100GP31004U10047266)From authorised Peddie Rank, along R345, join R72 to authorised East London rank and return.
- Peddie (Origin), Pietermaritzburg Taxi Rank (Destination) ecbrcad316(3100GP20018310045202)From authorized 19. Peddie Rank, along N2 to King Williams Town Rank, along R63 via Komga, join N2 via Mount Frere, join R56 via Richmond to authorized Pietermaritzburg Rank and return.
- Peddie (Origin), Butterworth (Destination) ecbrcad347(3100GP31002F10047267)From authorised Peddie rank, along 20. N2 to King William's Town rank, along R63 via Komga, join N2 to authorised Butterworth rank and return.
- 21. Peddie (Origin), Peddie (Destination) ecbrcad293(3100GP3100GP00045174)From Peddie Rank to any point whithin Peddie, including Peddie Extension and return.
- Peddie (Origin), Peddie (Destination) ecbrcad294(3100GP3100GP00045175)From authorized Peddie Rank to Jaman Village, Runlets, Hlosini, Mqwashu, Mankone, Horton, Rufa, Lubalele, Breadfast Vley, Qomnyena, Baltein, Gciniso, Lewiswood, Qeto, Lower, Gwalana, Mpeko, Mgebaba, Prudhoe, Sigingqini, Ngqowa, Nyeleni, Tuba, Benton, Soweto, Neer, Mahlubini, Dabane, Feni, Nompumelelo Hosp., Nobumba, Lewiswood, Woodlands, Pikoli, Ndalmbe, Ndweyana, Glenmore, Ntoloko, Moxhegweni, Ntshamanzi, Lujiko, Mission, Cisirha, Crossmana, Ngqwenerhana, NtsinekanaTuku and Wesley and return.
- 23. Peddie (Origin), Hamburg (Destination) ecbrcad295(3100GP31007100045176)From authorized Peddie Rank, along R345 to Hamburg and return.
- 24. Peddie (Origin), Port Alfred (Destination) ecbrcad296(3100GP3100HC10045177)From authorized Peddie Rank, along N2, join R345 to R72, along R72 to authorized Port Alfred Rank and return.
- 25. Peddie (Origin), Port Elizabeth (Destination) ecbrcad299(3100GP3100NP10045180)From authorized Peddie Rank, along N2 via Grahamstown to authorized Port Elizabeth Rank and return.
- 26. Peddie (Origin), Queenstown Taxi Rank (Destination) - ecbrcad300(3100GP30012K10045182)From authorized Peddie Rank, along N2 to King Williams Town Rank, along R346 to join N6 via Stutterheim to authorized Queenstown Rank and return.
- 27. Peddie (Origin), Grahamstown (Destination) ecbrcad298(3100GP31006E10045179)From authorized Peddie Rank, along N2 to authorized Grahamstown Rank and return.
- 28. Peddie (Origin), George (Destination) ecbrcad301(3100GP41006410045184)From authorized Peddie Rank, along N2 via Grahamstown and Port Elizabeth to authorized George Rank and return.

1) AOECALB135440 2) SL Ngcaba 6809045840087 3) P.O. Box 92, PEDDIE, 5640 Peddie Uncedo Service Taxi Association 4) New OL 5) 1 x 15 (Seating) 6) Gazette Number: G201703 7.1.) Proposed List of Routes – ANNEXURE PDUTA

7.1.1.) Minibus taxi-type service

ANNEXURE SHTA

- Stutterheim (Origin), Stutterheim (Destination) ecbrcad318(3100KA3100KA00045204)From authorized Stutterheim 1. Rank, Freshwater, Stanhope, Jersyvalle, Ezizeni, Ndlovini, Ndumangeni, Bamvana, Bongweni, Rawini, Ngganda, Dohne, Heckel Villages, Joe Lentz Forest Products, Izidengu New Sites, Kubusie and Nothenga Villages and return.
- 2. Stutterheim (Origin), Cathcart (Destination) - ecbrcad319(3100KA31002T00045206)From authorized Stutterheim Rank, along N6 to Cathcart Rank and return.
- Stutterheim (Origin), Queenstown Taxi Rank (Destination) ecbrcad320(3100KA30012K10045207)From authorized 3. Stutterheim Rank, along N6 to authorized Queenstown Rank and return.

- Stutterheim (Origin), King Williams Town (Destination) ecbrcad321(3100KA31009P10045208)From authorized 4. Stutterheim Rank, along R346 to authorized King Williams Town Rank and return.
- Stutterheim (Origin), East London Taxi Rank (Destination) ecbrcad322(3100KA30012M10045210)From authorized 5. Stutterheim Rank, along N6, join Northeast Expressway to authorized East London Rank and return.
- Stutterheim (Origin), Grahamstown (Destination) ecbrcad323(3100KA31006E10045211)From authorized Stutterheim 6. Rank, along R346 to King Williams Town Rank, along N2 to authorized Grahamstown Rank and return.
- Stutterheim (Origin), Port Elizabeth (Destination) ecbrcad324(3100KA3100NP10045212)From authorized Stutterheim 7. Rank, along R346 to King Williams Town, along N2 to authorized Port Elizabeth Rank and return.
- 8. Stutterheim (Origin), George (Destination) - ecbrcad325(3100KA41006410045213)From authorized Stutterheim Rank, along R346 to King Williams Town, along N2 via Port Elizabeth to authorized George Rank and return.
- 9 Stutterheim (Origin), Cape Town Taxi Rank(Cape Town) (Destination) - ecbrcad326(3100KA4000WB10045215)From authorized Stutterheim Rank, along R346 to King Williams Town, along N2 via Port Elizabeth and Somerset West to authorized Cape Town Rank and return.
- 10. Stutterheim (Origin), Aliwal North (Destination) ecbrcad327(3100KA31000D10045216)From authorized Stutterheim Rank, along N6 to authorized Aliwal North Rank and return.
- 11. Stutterheim (Origin), Bloemfontein (Destination) ecbrcad328(3100KA71001G10045217)From authorized Stutterheim Rank, along N6 to authorized Bloemfontein Rank and return.
- 12. Stutterheim (Origin), Welkom (Destination) ecbrcad329(3100KA7100MF10045218)From authorized Stutterheim Rank, along N6 via to Bloemfontein, join N1, along R30 to authorized Welkom Rank and return.
- 13. Stutterheim (Origin), Johannesburg Taxi Rank (Destination) ecbrcad330(3100KA1000Z310045220) From authorized Stutterheim Rank, along N6 towards Bloemfontein, join the N1 and bypass Bloemfontein, along N1 via Kroonstad and the Kroonval Toll Gate to authorized Johannesburg Rank and return.
- 14. Stutterheim (Origin), Johannesburg Taxi Rank (Destination) ECBRC1129(3100KA1000Z310207759)From Stutterheim taxi rank along N6 to Cathcart, Queenstown, Jamestown, Aliwal North, Rouxville, Smithfield, Reddensburg, via Bloemfontein drop and pickup join N1 to Kroonstad, Parys, Sasolburg drop and pickup, Klerksdorp, drop and pickup,Portchefstroom drop and pickup, Caltonville,drop and pickup,to Johannesburg Park Station, drop and pickup and return on the same route
- 15. Stutterheim (Origin), Rustenburg Taxi Rank(Rustenburg) (Destination) ECBRC11221(3100KA6000YJ10207760)From Stutterheim taxi rank join N6 to Cathcart, Queenstown, Jamestown Aliwal North, drop and pickup, Rouxville, Smithfield, Reddensburg, via Bloemfontein, Randfort, Theunissen, Welkom, Odendaalsrus, drop and pickup, Bothaville, Orkney, drop and pickup, Klerksdorp, Ventersdorp, drop and pickup, derby, join R24 to N4 to Rustenburg drop and pickup and return in the same route
- 16. Stutterheim (Origin), Cape Town Taxi Rank(Cape Town) (Destination) ECBRC11222(3100KA4000WB10207761)From Stutterheim taxi rank join R346 to KingWilliamstown,join N2 to Peddie,Grahamstown,Port Elizabeth taxi rank,drop and pickup,Hermanus, JeffreysBay,Knysna, Plettenburg Bay drop and pickup,Mosselbay drop and pickup,Riversdale, Hieldeburg, Swellendam, Riviersonderend, Caledon drop and pickup, Strand, Somerset west, drop and pickup, to Cape Town taxi rank drop and pickup and return in the same route
- 17. Stutterheim (Origin), Durban Taxi Rank (Destination) ECBRC11223(3100KA20018410207762)From Stutterheim taxi rank join R63 to Komga join N2 to Butterworth, drop and pickup, Idutywa, Umtata, drop and pickup, Tsolo, Qumbu, drop and pickup, Mt.Frere, Mt.Ayliff,Kokstad drop and pickup,Harding, PortSherpston drop and pickup,Scottburg, drop and pickup, Amanzimtoti, drop and pickup, Port Edward, drop and pickup, to Durban taxi rank drop and pickup to Stanger, drop and pickup to Mpangeni drop and pickup to RichardsBay, drop and pickup to Hluhluwe, drop and pickup to Bhayela, drop and pickup join R66 to Lundi drop and pickup to Nongoma drop and pickup to Nongoma drop and pickup to Vryheid, drop and pickup to join R33 and join N2 to Piet Retief drop and pickup and return in the same route

1) AOECALB135438 2) GARETH MKULULI 5809065838087 3) P.O. BOX 22, STUTTERHEIM, 4930 Stutterheim Taxi Association 4) New OL 5) 1 x 15 (Seating) 6) Gazette Number: G201703

7.1.) Proposed List of Routes - ANNEXURE SHTA

7.1.1.) Minibus taxi-type service

1) AOECALB135669 2) Samfumfu MANYISANA 56122754720893) P.O. Box 675, STUTTERHIEM, 4930 Stutterheim Taxi Association 4) New OL 5) 1 x 9 (Seating) 6) Stutterheim Taxi Association P.O Box 249, Stutterheim, 4930 Gazette Number: G201703

7.1.) Proposed List of Routes - ANNEXURE SHTA

7.1.1.) Minibus taxi-type service

1) AOECALB135757 2) AYAKHA MCAPUKISI 8908165410081 3) P.O. BOX 881, STUTTERHEIM, 4930 Stutterheim Taxi Association 4) New OL 5) 1 x 15 (Seating) 6) Gazette Number: G201703

7.1.) Proposed List of Routes - ANNEXURE SHTA

7.1.1.) Minibus taxi-type service

1) AOECALB135814 2) NF MAHANJANE 5402010722083 3) P.O.Box 393, STUTTERHEIM, 4930 Stutterheim Taxi Association 4) New OL 5) 1 x 9 (Seating) 6) Gazette Number: G201703

7.1.) Proposed List of Routes - ANNEXURE SHTA

7.1.1.) Minibus taxi-type service

- 1) AOECALB135976 2) LULAMA VALENCIA NDEVU 6905280536081 3) P.O. Box 736, STUTTERHEM, 4930 Stutterheim Taxi Association
- 4) New OL 5) 1 x 15 (Seating) 6) Gazette Number: G201703 7.1.) Proposed List of Routes – ANNEXURE SHTA

7.1.1.) Minibus taxi-type service

1) AOECALB136066 2) Samfumfu MANYISANA 56122754720893) P.O. Box 675, STUTTERHIEM, 4930 Stutterheim Taxi Association 4) New OL 5) 1 x 15 (Seating) 6) Gazette Number: G201703

7.1.) Proposed List of Routes - ANNEXURE SHTA

7.1.1.) Minibus taxi-type service

ANNEXURE VETA

- Alice (Origin), Alice (Destination) ecbrcad050(31000B31000B00044759)From Alice Rank to Tyali, Amakuze, 1. Ntselamanzi, Ngqele, Gaga and Sheshegu and return.
- Alice (Origin), Fort Beaufort (Destination) ecbrcad051(31000B31005Q00044760)From Alice Rank, along R63 to 2. authorized Fort Beaufort Rank and return.
- Alice (Origin), Port Elizabeth (Destination) ecbrcad052(31000B3100NP10044771)From Victoria East Taxi Rank, Alice, 3. along R63, join N10 via Cookhouse, join N2 to authorized Port Elizabeth Rank and return.
- 4. Alice (Origin), Port Elizabeth (Destination) - ecbrcad053(31000B3100NP10044772)From Victoria East Taxi Rank, Alice, along R63 to Fort Beaufort Rank, along R67, join N2 via Grahamstown to authorized Port Elizabeth Rank and return.
- Alice (Origin), King Williams Town (Destination) ecbrcad054(31000B31009P10044773)From Alice Rank, along R63 to 5. authorized King Williams Town Rank and return.
- 6. Alice (Origin), Queenstown Taxi Rank (Destination) - ecbrcad055(31000B30012K10044774)From Alice Rank, along R67 via Whittlesea, join R61 to authorized Queenstown Rank and return.
- Alice (Origin), Cape Town Taxi Rank(Cape Town) (Destination) ecbrcad056(31000B4000WB10044775)From Victoria 7. East Taxi Rank, Alice, along R63 to Fort Beaufort, along R67, along N2 via Port Elizabeth and Somerset West to authorized Cape Town Rank and return.
- Alice (Origin), Cape Town Taxi Rank(Cape Town) (Destination) ecbrcad057(31000B4000WB10044776)From Victoria 8 East Taxi Rank, Alice, along R63 via Somerset East, right into the R75 to Graaff Reinet, along N9 via Aberdeen and Uniondale, join N12 to George, along N2 via Somerset West to authorized Cape Town Rank and return.
- Alice (Origin), Cape Town Taxi Rank(Cape Town) (Destination) ecbrcad058(31000B4000WB10044777)From Victoria 9. East Taxi Rank, Alice, along R63 via Somerset East, right into the R75 to Graaff Reinet, along N9 to Aberdeen, along R61 to Beaufort West, along N1 via Paarl to authorized Cape Town Rank and return.
- 10. Alice (Origin), Johannesburg Taxi Rank (Destination) - ecbrcad059(31000B1000Z310044778)From Victoria East Taxi Rank, Alice, along R67, join R61 to Queenstown, along N6, join N1 bypassing Bloemfontein via Kroonstad and Vanderbijlpark to authorized Johannesburg Rank and return.
- 11. Alice (Origin), Johannesburg Taxi Rank (Destination) ecbrcad060(31000B1000Z310044779)From Victoria East Taxi Rank, Alice, along R67, join R61 to Queenstown, along N6 to Bloemfontein, join the R30 to Klerksdorp, along N12 via Potchefstroom to authorized Johannesburg Rank and return.
- 12. Alice (Origin), Cape Town Taxi Rank(Cape Town) (Destination) ecbrcad0560(31000B4000WB10200452)From Alice Taxi Rank join R63 via Fort Beaufort, take N10 via Adelaide, Bedford, Cookhouse, Somerset East, Aberdeen, Willowmore, Uniondale, De Rust, Oudtshoorn, or join R61 via Beafort West, or join N1 via Leew Gamka, Prince Albert, Laingsburg, Tows River, De Doorings, Worcester, Robertson, Paarl, Stellenbosch, Bellville, or via Middledrift, King William's Town, join N2 via Peddie, or via East London, Port Alfred, Alexandria, Grahamstown, Port Elizabeth, Humansdorp, Tsitsikama, Plettenberg, Swellandam, Riviersonderend, Caledon, Somerset West, Strand, Grabow, Khayelitsha, Nyanga, Phillipi, Langa to Cape Town and return either way.
- 13. Alice (Origin), MESSINA TAXI RANK (Destination) ecbrcad0561(31000B5001CQ10200475)From Alice Taxi Rank via King William's Town towards Stutterheim, Cath Cart or join R67 via Seymour, Whittlesea, join N6 via Queenstown, Jamestown, Aliwal North, Rouxville, Smithfield, Redderburg, Kroonstad, or join R26 via Zastron, Wepener, join R707 via Dewetsdorp or join R26 via Hobhouse, Tweespruit, Senekal, Petrustein, Helbron, Vereeniging, Meyerton, Alberton, Germiston, Boksburg, Benoni, Brakpan, Springs, Kemptonpark, Tembisa, Sandton, Randburg, Krugersdorp, Randfontein, Johannesburg or join R30 via Virginia, Welkom, Odendaalsrus, Bothaville, Theunissen, Orkney, Stilfontein, Klerksdorp, Potchefstroom, Sasolburg, Sebokeng, Vanderbeilpark, Lichtenburg, Swartruggens, Pretoria, or join R26 via Hobhouse, Lady Brand, Ficksburg, Fouriesburg, Bethlehem, Harrismith, Vrede, Standerton, Emelo, join N17, via Bethal, Secunda, Middleburg, join N4 via Komatipoort, or join N2 towards Butterworth, Idutywa, Umtata, Qumbu, Mount Frere, Mount Ayliff, Kokstad, Harding, Port Shepstone, Umzimkulu, Umzinto, Amanzimtoti, Isipingo, Durban, Ixopo, take N3 via Pietermaritzburg, Howick, Mooi River, Escourt, Ladysmith, Newcastle, Volksrus, Standerton, Secunda, Ermelo, Bethal, Ogies, Witbank, or via Marikana, Brits, Ga-Rankuwa, Mabopane, Soshanguve, Temba, Bela-Bela, Modimolle, Mookgophong, Mokopane, Polokwane to Musina and return either way.
- 14. Alice (Origin), King Williams Town Taxi Rank (Destination) ecbrcad0562(31000B30012U10209492)Fom Alice taxi rank along R63 to Middledrift, Debe nek, Dimbaza to King Williamstown, drop and pickup and return on the same route.

- 15. Alice (Origin), Cape Town Taxi Rank(Cape Town) (Destination) ecbrcad0563(31000B4000WB10209493)From Alice taxi rank along R63 to Fort Beaufort, join R67 along N2, Port Elizabeth, Humansdorp, Tsitsikama, Plettenburg Bay, Knysna, drop and pickup, George drop and pickup, Mosselbay drop and pickup, Riversdale drop and pickup, Riversonder, Caledon, Somerset West, Strand drop and pickup, Grabouw drop and pickup, Khayelitsha, drop and pickup, Nyanga drop and pickup, Phillip drop and pickup, Gugulethu drop and pickup, Fishoek drop and pickup, Langa drop and pickup to Cape Town and return on the same route
- 16. Alice (Origin), Port Elizabeth (Destination) ecbracad0564(31000B3100NP10209494)From Alice taxi rank along R67 join R61 to Queenstown along N6 join N1 OR from Alice taxi rank along R63 to Adelaide, Bedfrot, Alicedale,then join N10 via Cookhouse,join N2 to Port Elizabeth taxi rank and return on the route.
- 17. Alice (Origin), Johannesburg Taxi Rank (Destination) ecbrcad0565(31000B1000Z310209495)From Victoria East taxi rank along R67 join R61 to Queenstown,Proceed to N6 to Jamestown,Aliwal, Reedersberg, Rouxville,to Bloemfontein taxi rank drop and pickup, then proceed to Klerksdorp, along N12 via Potcherstroom to authorised Johannesburg taxi rank drop and pickup and return on the same route.

1) AOECALB135764 2) D M Hiti 6406076099087 3) P.O. Box 869, ALICE, 5700 Victoria East Taxi Association 4) LECOLBEC5819 Additional Authority 5) 1 x 15 (Seating) 6) Victoria East Taxi Association P O BOX 1111, ALICE, 5700 Gazette Number: G201703 7.1.) Proposed List of Routes – ANNEXURE VETA

7.1.1.) Minibus taxi-type service

7.2.) Current List of Routes

7.2.1.) Minibus taxi-type service

Alice (Origin), Alice (Destination) - ecbrcad050(31000B31000B00044759)From Alice Rank to Tyali, Amakuze,

Ntselamanzi, Ngqele, Gaga and Sheshegu and return.

Alice (Origin), Fort Beaufort (Destination) - ecbrcad051(31000B31005Q00044760)From Alice Rank, along R63 to authorized Fort Beaufort Rank and return.

7.2.1.2. Alice (Origin), Port Elizabeth (Destination) - ecbrcad052(31000B3100NP10044771)From Victoria East Taxi Rank, Alice, along R63, join N10 via Cookhouse, join N2 to authorized Port Elizabeth Rank and return.

7.2.1.3. Alice (Origin), Port Elizabeth (Destination) - ecbrcad053(31000B3100NP10044772)From Victoria East Taxi Rank, Alice, along R63 to Fort Beaufort Rank, along R67, join N2 via Grahamstown to authorized Port Elizabeth Rank and return.

7.2.1.4. Alice (Origin), King Williams Town (Destination) - ecbrcad054(31000B31009P10044773)From Alice Rank, along R63 to authorized King Williams Town Rank and return.

7.2.1.5. Alice (Origin), Johannesburg Taxi Rank (Destination) - ecbrcad059(31000B1000Z310044778)From Victoria East Taxi Rank, Alice, along R67, join R61 to Queenstown, along N6, join N1 bypassing Bloemfontein via Kroonstad and Vanderbijlpark to authorized Johannesburg Rank and return.

7.2.1.6. Alice (Origin), Johannesburg Taxi Rank (Destination) - ecbrcad060(31000B1000Z310044779)From Victoria East Taxi Rank, Alice, along R67, join R61 to Queenstown, along N6 to Bloemfontein, join the R30 to Klerksdorp, along N12 via Potchefstroom to authorized Johannesburg Rank and return.

7.2.1.7. Alice (Origin), Queenstown Taxi Rank (Destination) - ecbrcad055(31000B30012K10044774)From Alice Rank, along R67 via Whittlesea, join R61 to authorized Queenstown Rank and return.

7.2.1.8. Alice (Órigin), Cape Town Taxi Rank(Cape Town) (Destination) - ecbrcad056(31000B4000WB10044775)From Victoria East Taxi Rank, Alice, along R63 to Fort Beaufort, along R67, along N2 via Port Elizabeth and Somerset West to authorized Cape Town Rank and return.

7.2.1.9. Alice (Origin), Cape Town Taxi Rank(Cape Town) (Destination) - ecbrcad057(31000B4000WB10044776)From Victoria East Taxi Rank, Alice, along R63 via Somerset East, right into the R75 to Graaff Reinet, along N9 via Aberdeen and Uniondale, join N12 to George, along N2 via Somerset West to authorized Cape Town Rank and return.

7.2.1.1 Alice (Origin), Cape Town Taxi Rank(Cape Town) (Destination) - ecbrcad058(31000B4000WB10044777)From Victoria East Taxi Rank, Alice, along R63 via Somerset East, right into the R75 to Graaff Reinet, along N9 to Aberdeen, along R61 to Beaufort West, along N1 via Paarl to authorized Cape Town Rank and return.

1) AOECALB136069 2) Mvano Nelson Sopazi 7501065664088 3) P.O. Box 966, Msobomvu Location, Alice, 5700 Victoria East Taxi Association 4) LECOLBEC5205 Additional Authority 5) 1 x 13 (Seating) 6) Gazette Number: G201703

7.1.) Proposed List of Routes – ANNEXURE VETA

7.1.1.) Minibus taxi-type service

7.2.) Current List of Routes

7.2.1.) Minibus taxi-type service

Alice (Origin), Cape Town Taxi Rank(Cape Town) (Destination) - ecbrcad058(31000B4000WB10044777)From Victoria East Taxi Rank, Alice, along R63 via Somerset East, right into the R75 to Graaff Reinet, along N9 to Aberdeen, along R61 to Beaufort West, along N1 via Paarl to authorized Cape Town Rank and return.

Alice (Origin), Johannesburg Taxi Rank (Destination) - ecbrcad059(31000B1000Z310044778)From Victoria East Taxi Rank, Alice, along R67, join R61 to Queenstown, along N6, join N1 bypassing Bloemfontein via Kroonstad and Vanderbijlpark to authorized Johannesburg Rank and return.

7.2.1.2 Alice (Origin), Cape Town Taxi Rank(Cape Town) (Destination) - ecbrcad056(31000B4000WB10044775)From Victoria East Taxi Rank, Alice, along R63 to Fort Beaufort, along R67, along N2 via Port Elizabeth and Somerset West to authorized Cape Town Rank and return.

7.2.1.3. Alice (Origin), Cape Town Taxi Rank(Cape Town) (Destination) - ecbrcad057(31000B4000WB10044776)From Victoria East Taxi Rank, Alice, along R63 via Somerset East, right into the R75 to Graaff Reinet, along N9 via Aberdeen and Uniondale, join N12 to George, along N2 via Somerset West to authorized Cape Town Rank and return.

7.2.1.4. Alice (Origin), Johannesburg Taxi Rank (Destination) - ecbrcad060(31000B1000Z310044779)From Victoria East Taxi Rank, Alice, along R67, join R61 to Queenstown, along N6 to Bloemfontein, join the R30 to Klerksdorp, along N12 via Potchefstroom to authorized Johannesburg Rank and return.

7.2.1.5. Alice (Origin), King Williams Town (Destination) - ecbrcad054(31000B31009P10044773)From Alice Rank, along R63 to authorized King Williams Town Rank and return.

7.2.1.6. Alice (Origin), Queenstown Taxi Rank (Destination) - ecbrcad055(31000B30012K10044774)From Alice Rank, along R67 via Whittlesea, join R61 to authorized Queenstown Rank and return.

7.2.1.7. Alice (Origin), Port Elizabeth (Destination) - ecbrcad052(31000B3100NP10044771)From Victoria East Taxi Rank, Alice, along R63, join N10 via Cookhouse, join N2 to authorized Port Elizabeth Rank and return.

7.2.1.8. Alice (Origin), Port Elizabeth (Destination) - ecbrcad053(31000B3100NP10044772)From Victoria East Taxi Rank, Alice, along R63 to Fort Beaufort Rank, along R67, join N2 via Grahamstown to authorized Port Elizabeth Rank and return. 7.2.1.9. Alice (Origin), Alice (Destination) - ecbrcad050(31000B31000B00044759)From Alice Rank to Tyali, Amakuze, Ntselamanzi, Ngqele, Gaga and Sheshegu and return. 7.2.1.1 Alice (Origin), Fort Beaufort (Destination) - ecbrcad051(31000B31005Q00044760)From Alice Rank, along R63 to authorized Fort Beaufort Rank and return.

ANNEXURE WVUTA

- Willowvale (Origin), Johannesburg Taxi Rank (Destination) ecbrcad341(3100MS1000Z310045232)From Willowvale 1. Rank, along R408 to Idutywa, along N2 via Butterworth, along R409 via Ngamakwe, along R61 to Engcobo, along road via Cala Pass to Elliot, along R58 via Barkly East and Lady Grey, along R392 via Sterkspruit, along R726 via Zastron, along R26 via Wepener, Hobhouse, Lady Brand to Clocolan, along R708 to Marguard, along R707 to Senekal, along R720 via Steynsrus, along R34 to Heilbron, along R57 to authorized Johannesburg Rank and return.
- Idutywa (Origin), Pretorius & Van Der Waldt (Pretorius & Van Der Waldt) (Destination) -2. ecbrcad342(31008B1000L81004523)From Willowvale Rank, along R408 to Idutywa, along N2 via Butterworth, right along R409 via Ngamakwe, along R61, along N6 via Queenstown, bypass Bloemfontein along N1 to Kroonstad, along R76 via Orkney to Klerksdorp, along N12 via Potchefstroom to Johannesburg, along N1 to authorized Pretoria Rank and return.
- Willowvale (Origin), Durban Taxi Rank (Destination) ecbrcad343(3100MS20018410045236)From Willowvale Rank, 3. along R408 to Idutywa, along N2 via Mount Frere, along R56 via Richmond to Pietermaritzburg, along N3 to authorized Durban Rank and return.
- Willowvale (Origin), Willowvale (Destination) ecbrcad331(3100MS3100MS00045221)From Willowvale Rank to any point within 4. Willowvale and return.
- 5. Willowvale (Origin), Willowvale (Destination) - ecbrcad332(3100MS3100MS00045222)From Willowvale Rank to Locations within the Mbashe/Mnquma Municipal area and return.
- Willowvale (Origin), Butterworth (Destination) ecbrcad333(3100MS31002F10045223)From Willowvale Rank, along 6. R408 to Idutywa, along N2 to Butterworth Rank and return.
- Willowvale (Origin), Butterworth (Destination) ecbrcad334(3100MS31002F10045224)From Willowvale Rank, along 7. unmarked roads via Weza, Nqadu, Quaninge, Cofutweni, Qora, Magalakengqe and Bika to Butterowrth Rank and return.
- Willowvale (Origin), Port Elizabeth (Destination) ecbrcad337(3100MS3100NP10045227)From Willowvale Rank. along 8 R408 to Idutywa, along N2 to Komga, join R63 via King Williams Town, along N2 to authorized Port Elizabeth Rank and return
- Willowvale (Origin), Cape Town Taxi Rank(Cape Town) (Destination) ecbrcad338(3100MS4000WB10045228)From 9 Willowvale Rank, along R408 to Idutywa, along N2 to Komga, along R63 to King Williams Town, along N2 via Port Elizabeth and Somerset West to authorized Cape Town Rank and return.
- 10. Willowvale (Origin), King Williams Town (Destination) ecbrcad336(3100MS31009P10045226)From Willowvale Rank, along R408 to Idutywa, along N2 to Komga, along R63 via Kei Road to authorized King Williams Town Rank and return.
- 11. Willowvale (Origin), Idutywa (Destination) ecbrcad335(3100MS31008B00045225)From Willowvale Rank, along R408 via Townships to Idutywa Rank and return.
- 12. Willowvale (Origin), Cape Town Taxi Rank(Cape Town) (Destination) ecbrcad339(3100MS4000WB10045229)From Willowvale Rank, along R408 to Idutywa, along N2 via Butterworth, right along R409 via Ngamakwe, along R61, along N6 to Queenstown, along R61 via Cradock, along N9 to Aberdeen, along R61 to Beaufort West, along N1 via Paarl to authorized Cape Town Rank and return.
- 13. Willowvale (Origin), Saldanha Taxi Rank(Saldanha Road) (Destination) ecbrcad340(3100MS40014G10045231)From Willowvale Rank, along R408 to Idutywa, along N2 to Komga, along R63 to King Williams Town, along N2 via Port Elizabeth and Somerset West to Cape Town, along N7 to Malmesbury, along R45 to Vredenburg, along R27 to authorized Saldanha Bay Rank and return.

1) AOECALB135782 2) LUNCEDO NTONZIMA 95092561660843) P.O. BOX 81, WILLOWVALE, WILLOWVALE, 5040 WILLOWVALE UNCEDO SERVICE TAXI ASSOCIATION 4) New OL 5) 1 x 15 (Seating) 6) Gazette Number: G201703 7.1.) Proposed List of Routes - ANNEXURE WVUTA 7.1.1.) Minibus taxi-type service

1) AOECALB135785 2) ZIMASEKILE SKOLO 7702065909081 3) P.O. BOX 81, WILLOWVALE, WILLOWVALE, 5040 WILLOWVALE UNCEDO SERVICE TAXI ASSOCIATION 4) New OL 5) 1 x 15 (Seating) 6) WILLOWVALE UNCEDO SERVICE TAXI ASSOCIATION PO BOX 19, WILLOWVALE, 5040 Gazette Number: G201703 7.1.) Proposed List of Routes - ANNEXURE WVUTA

7.1.1.) Minibus taxi-type service

1) AOECALB136083 2) FUNDILE ZONKE 6109255782081 3) P.O. BOX 865, WILLOWVALE, 5040 WILLOWVALE UNCEDO SERVICE TAXI ASSOCIATION 4) New OL 5) 1 x 6 (Seating) 6) Gazette Number: G201703 7.1.) Proposed List of Routes – ANNEXURE WVUTA

7.1.1.) Minibus taxi-type service

ANNEXURE XDTA

- 1. Middeldrift (Middeldrift) (Origin), Port Elizabeth (Destination) ecbrcad276(3204EF3100NP10045121)From Middeldrift Rank, along R63 to Fort Beaufort Rank, along R67, along N2 via Grahamstown to authorized Port Elizabeth Rank and return.
- Middeldrift (Middeldrift) (Origin), Queenstown Taxi Rank (Destination) ecbrcad273(3204EF30012K10045118)From Middeldrift Rank, along R63 to Fort Beaufort, along R67 via Whittlesea, along R61 to authorized Queenstown Rank and return.
- Middeldrift (Middeldrift) (Origin), Queenstown Taxi Rank (Destination) ecbrcad274(3204EF30012K10045119)From Middeldrift Rank, along R63 to King Williams Town, along R346 to Stutterheim, along N6 to authorized Queenstown Rank and return.
- Middeldrift (Middeldrift) (Origin), Middeldrift (Middeldrift) (Destination) ecbrcad270(3204EF3204EF00045114)From Middeldrift Rank, along R63 and unmarked gravel roads to Cildara, Burnshill, Amatola Basin, Ngcabasa, Debe Marele, Gqadushe, Cwaru, Ngcwazi, Dikidikana and Saki Villages and return.
- 5. Middeldrift (Middeldrift) (Origin), Alice (Destination) ecbrcad271(3204EF31000B00045115)From Middeldrift Rank, along R63 to Alice Rank and return.
- Middeldrift (Middeldrift) (Origin), King Williams Town (Destination) ecbrcad272(3204EF31009P10045116)From Middeldrift Rank, along R63 to authorized King Williams Town Rank and return.
- 7. Middeldrift (Middeldrift) (Origin), Durban Taxi Rank (Destination) ecbrcad281(3204EF20018410045129)From Middeldrift Rank, along R63 via King Williams Town and Kei Road to Komga, along N2 to authorized Durban Rank and return.
- 8. Middeldrift (Middeldrift) (Origin), Port Elizabeth (Destination) ecbrcad275(3204EF3100NP10045120)From Middeldrift Rank, along R63, along N10 via Cookhouse, along N2 to authorized Port Elizabeth Rank and return.
- Middeldrift (Middeldrift) (Origin), Cape Town Taxi Rank(Cape Town) (Destination) ecbrcad277(3204EF4000WB10045122)From Middeldrift Rank, along R63 to Fort Beaufort, along R67, along N2 via Grahamstown and Somerset West to authorized Cape Town Rank and return.
- Middeldrift (Middeldrift) (Origin), Cape Town Taxi Rank(Cape Town) (Destination) ecbrcad278(3204EF4000WB10045124)From Middeldrift Rank, along R63, along N10 via Cookhouse, along N2 via Port Elizabeth and Somerset West to authorized Cape Town Rank and return.
- Middeldrift (Middeldrift) (Origin), Johannesburg Taxi Rank (Destination) ecbrcad279(3204EF1000Z310045125)From Middeldrift Rank, R63 to Alice, along R67, along R61 to Queenstown, along N6 via Aliwal North, along N1 bypassing Bloemfontein via Kroonstad and Vanderbijlpark to authorized Johannesburg Rank and return.
- 12. Middeldrift (Middeldrift) (Origin), Siwalala Taxi Rank (Destination) ecbrcad280(3204EF30014I10045128)From Middeldrift Rank, along R63 via King Williams Town to Komga, along N2 to authorized Umtata Rank and return.

1) AOECALB135104 2) M F KOM 6711115693083 3) P.O. BOX 3965, MIDDLEDRIFT, 5604 XESI DEBE TAXI ASSOCIATION 4) New OL 5) 1 x 15 (Seating) 6) Gazette Number: G201703

7.1.) Proposed List of Routes – ANNEXURE XDTA

7.1.1.) Minibus taxi-type service

OTHER SERVICE TYPES

1) AOECALB135552 2) GATYANE TAXI ASSOCIATION PRIMARY CO-OPERATIVE LIMITED F080125990078 3) P.O. Box 220, WILLOWVALE, 5040 4) New OL 5) 1 x 15 (Seating) 6) Gazette Number: G201703

7.1.) Proposed List of Routes

7.1.1.) Unscheduled service

Willowvale (Origin), Dutywa (Destination) - ecbrcadunsch01(1100MS1100P400253923)PASSENGERS AND THEIR PERSONAL EFFECTS FROM WILLOWVALE RANK PROCEED ALONG R408 TO IDUTYWA RANK & RETURN. 7.1.1.1. Willowvale (Origin), Butterworth (Destination) - ecbrcadunsch02(1100MS11002F10253924)PASSENGERS AND THEIR PERSONAL EFFECTS FROM WILLOWVALE RANK PROCEED ALONG MAGALAKANGQA TO BUTTERWORTH RANK AND RETURN

7.1.1.2. Willowvale (Origin), Butterworth (Destination) - ecbrcadunsch03(1100MS11002F10253925)PASSENGERS AND THEIR PERSONAL EFFECTS FROM WILLOWVALE RANK, VIA DUTYWA ALONG THE N2 TO BUTTERWORTH RANK AND RETURN

7.1.1.3. Willowvale (Origin), East London (Destination) - ecbrcadunsch04(1100MS11004U10253926)PASSENGERS AND THEIR PERSONAL EFFECTS FROM WILLOWVALE RANK VIA DUTYWA, BUTTERWORTH ALONG N2 NORTH EAST EXPRESSWAY TO EAST LONDON RANK AND RETURN.

7.1.1.4. Willowvale (Origin), Mthatha (Destination) - ecbrcadunsch05(1100MS1100P210253927)PASSENGERS AND THEIR PERSONAL EFFECTS FROM WILLOWVALE RANK VIA DUTYWA ALONG SIWALALA N2 TO UMTATA RANK AND RETURN.

7.1.1.5. Willowvale (Origin), Engcobo (Destination) - ecbrcadunsch06(1100MS11005D10253928)PASSENGERS AND THEIR PERSONAL EFFECTS FROM WILLOWVALE RANK VIA DUTYWA ALONG N2 TURN RIGHT ALONG R409 VIA NGQAMAKWE TO R61 ALONG R61 TO ENGCOBO TAXI RANK AND RETURN.

7.1.1.6. Willowvale (Origin), Khayelitsha (Khayelitsha) (Destination) - ecbrcadunsch07(1100MS1200P910253929)PASSENGERS AND THEIR PERSONAL EFFECTS FROM WILLOWVALE RANK VIA DUTYWA ALONG N2 TO EAST LONDON, JOIN R72 VIA PORT ALFRED JOIN N2 VIA PORT ELIZABETH, PLETTERBURG BAY, KNYSNA, BY PASS GEORGE,

MOSELBAY, AND SOMERSET TO CAPE TOWN, MFULENI RANK, DEFLT RANK, LANDSDAWN RANK, BP GARAGE RANK, NYANGA RANK, GUGULETHU RANK, EYONA RANK, STORK ROAD RANK, ACCASIA RANK AND KHAYELITSHA MALL RANK AND RETURN. 7.1.1.7. Willowvale (Origin), Khayelitsha (Khayelitsha) (Destination) - ecbrcadunsch08(1100MS1200P910253930)PASSENGERS AND THEIR PERSONAL EFFECTS FROM WILLOWVALE RANK, VIA DUTYWA, JOIN N2 TOWARDS AND THEIR PERSONAL EFFECTS FROM WILLOW VALE RAINS, WA DOTTWA, JOINT & TOWARDS TOWARDS TO AND THE TOWARDS TOWARDS TOWARDS AND THE TOWARDS TOWARDS AND THE TOWARDS AND THE TOWARDS TOWARDS TO AND TO AND TOWARDS TO AND TO AND TOWARDS TO AND TO AT BEAUFORT WEST PASS THROUGH LEIGNSBARG WORCESTER, PAARL TO CAPE TOWN, MFULENI RANK, DEFLT RANK, LANDSDAWN RANK, BP GARAGE RANK, NYANGA RANK, GUGULETHU RANK, EYONA RANK, STORK ROAD RANK, ACCASIA RANK AND KHAYELITSHA MALL RANK AND RETURN. 7.1.1.8. Willowvale (Origin), Johannesburg CBD (Central Region) (Destination) ecbrcadunsch09(1100MS1205GJ10253931)PASSENGERS AND THEIR PERSONAL EFFECTS FROM WILLOWVALE RANK, VIA DUTYWA, NGQAMAKWE AND TSOMO TO R61 ALONG R61, JOIN N6 VIA QUEENSTOWN, JOIN N1 BY PASSING BLOEMFONTEIN VIA KROONSTAD TO JOHANNESBURG RANK AND RETURN. 7.1.1.9. Willowvale (Origin), Durban Metro (Destination) - ecbrcadunsch10(1100MS11004R10253932)PASSENGERS AND THEIR PERSONAL EFFECTS FROM WILLOWVALE RANK VIA DUTYWA ALONG N2 TO AUTHORISED DURBAN RANK AND RETURN. 7.1.1.1 Willowvale (Origin), Khayelitsha (Khayelitsha) (Destination) - ecbrcadunsch11(1100MS1200P910253933)PASSENGERS AND THEIR PERSONAL EFFECTS FROM WILLOWVALE RANK VIA DUTYWA JOIN N2 VIA BUTTERWORTH, EAST LONDON, JOIN R72 VIA PORT ALFRED, ALEXANDRA, JOIN N2 VIA PORT ELIZABETH, HUMANSDORP PLETTENBURG BAY, KNYSNA, GEORGE, MOSSELBAY, ALBERTINA, RIVERDALE, HEDELBARG, SWELLENDAM, RIVERSONDEREND, CALADON, BOTRIVER, GRABOUW, STRAND, SOMERSET WEST, KHAYELITSHA OR VIA HARMAMANUS ALONG R320 OR ALONG N2 JOIN R60 VIA ROBERTSON, WORCESTER, OR ALONG R43 VIA VILLSDORP OR ALONG N2 JOIN R63 VIA KOMGA, KING WILLIAMSTOWN, ALICE, FORT BEAUFORT, ADELAIDE, BADFORD, COOKHOUSE, SOMERSET EAST, PEASTON, GRAAF REINET, JOIN N9 TOWARDS ABAEDEEN, JOIN R61 TOWARDS BEAUFORTWEST JOIN N1 LAINSBURG, TOWNS RIVER, WORCESTER, PAARL, BELLVILLE OR ALONG N2, VIA PEDDIE, GRAHAMSTOWN OR AT NDABAKAZI JUNCTION JOIN R409 VIA NGQAMAKWE, TSOMO, JOIN R61 VIA QUEENSTOWN, TAKESTAND, CRADOCK, JOIN N10 TAKE R61 ANFD JOIN N9 TOWARDS GRAAFREINET TO CAPE TOWN MFULENI RANK, DEFLT RANK, LANDSDAWN RANK, BP GARAGE RANK NYANGA RANK, GUGULETHU RANK, EYONA RANK, STORK ROAD RANK, ACCASIA RANK AND KHAYELITSHA MALL RANK AND RETURN. Willowvale (Origin), Elliotdale (Destination) - ecbrcadunsch12(1100MS11005510253934)PASSENGERS AND THEIR PERSONAL EFFECTS FROM WILLOWVALE RANK TO ELLIOTDALE VIA DUTYWA JOIN N2 VIA VIEDGESVILLEY, MQANDULI OR ALONG N2 TURN RIGHT BITYI JUNCTION TO ELLIOTDALE RANK AND RETURN. 7.1.1.1 Willowvale (Origin), Johannesburg CBD (Central Region) (Destination) ecbrcadunsch13(1100MS1205GJ10253935)PASSENGERS AND THEIR PERSONAL EFFECTS FROM WILLOWVALE RANK VIA DUTYWA JOIN R408 TOWARD NGCOBO, JOIN R61 VIA COFIMVABA, QUEENSTOWN JOIN N6 VIA JAMESTOWN, ALWAL NORTH, ROUXVILLE, SMITHVIELD, REDDER BURG, BLOEMFONTEIN, JOIN NN1 KROONSSTED VIA PARYS, JOIN R500 VIA FOCH VILLE, CARLETONVILE, JOIN N12 OR JOIN R30 VIA BRANDFORT THEUNISSE VIRGINIA, WELKOM, ODENDAALRUS, BATHAVILLE, ORKNEY, KLERKSDORP, DERBY, RUSTERNBURG, JOIN R510. NORTHAN, JOIN N12 OR VIA KLERKSDORP, JOIN N12 VIA POCHEFSTROOM, VIA RONXVILLE ALONG R26 VIA ZASTRON, WEPENER, HOBHO JOIN N8 TOWARDS HADYBRAND VIA BETHLEHEM, JOIN R714 TOWARDS WARDEN ALONG N3, R103 TOWARDS VREDE JOIN R546 VIA STANDATON, SECCUNDA, JOIN N17 OR ALONG N2 MTATA, MOUNTFRERE, KOKSTAD JOIN R617 VIA FRANKLIN UNDERBERG, BULWER, JOIN HOWKK MOOI RIVER ESCOURT, VAN REENEN, HARRISMITH, WARDEN, VILLIERS OR R393 TOWARDS ELLIOT VIA BARKELY EAST ALONG R58 TURN OFF E392 TOWARDS STERKPRUIT JOIN R726 TOWARDS ZASTRON OR ALONG N1 JOIN N5 VIA WINBURG, SENEKAL, BETHLEHEM TO JOHANNESBURG PARK STATION RANK AND RETURN 7.1.1.1 Willowvale (Origin), Durban Metro (Destination) - ecbrcadunsch14(1100MS11004R10253936)PASSENGERS AND THEIR PERSONAL EFFECTS FROM WILLOVALE RANK VIA DUTYWA JOIN N2 VIA MTHATHA, TSOLO, QUMBU, MOUNT FRERE, MOUNT AYNFF, KOKSTAD, HARDING, PORT SHEPSTONE OR ALONG R 61 VIA PORT ST JOHNS, LUSIKISIKI FLAGSTAFF, BIZANA,,,PORT EDWARD, OR ALONG R56 VIA MZIMKHULU, IXOPO, RICHMOND, PIETERMARITZBURG, JOIN N3 TO DURBAN RANK AND RETURN. 7.1.1.1 Willowvale (Origin), Ncedana AA (Mbhashe Rural) (Destination) ecbrcadunsch15(1100MS1203XP00253960)PASSENGERS AND THEIR PERSONAL EFFECTS FROM WILLIOWVALE RANK TO DWESA, MENDU, MPUME, MPÓZOLO, LURWAYIZO, MBHANGCOLO, RHAMRHJA, LOWER GWADU, NQABARHA, SHIXINI, BADI, UPPER GWADU, LUBOMVINI, BIKANE, XONYENI ĆIKO, BADIMAHASANA DUMALISILE, NGADLA, NTLAHLANE, LUVUNDU VIA MBOZI, NYOIKANE, QWELE, QWANINGA, QORHA, BOJENI, JUJURHA, MENTE MHLAHLANE, MTSHAYELWENI, NKANGA, DADAMBA, MNXANXASHE, THALENI, NQADU,

NCEDANE RANK AND RETURN. 7.1.1.1 Willowvale (Origin), Kentani (Destination) - ecbrcadunsch16(1100MS11009G10253962)PASSENGERS AND THEIR PERSONAL EFFECTSFROM WILLOWVALE RANK TO TAFALOFEFE AND CENTANE TAXI RANK AND RETURN.

1) AOECALB134958 2) Khombela Tours (PTY) LTD F171851260016 3) 71 St Georges Street, Southernwood, EAST LONDON, 5201 4) New OL 5) 1 x 4 (Seating) 6) Gazette Number: G201703

7.1.) Proposed List of Routes

7.1.1.) Metered taxi

Area of Operation - Conveyance of persons and their personal effects in a meter taxi on a call-out basis from place of residence within Buffalo City to points within Buffalo City. - ecbrcadmtaxi0105(ECecbrcadmtax0201836)Conveyance of persons and their personal effects in a meter taxi on a call-out basis from place of residence within Buffalo City to points within Buffalo City.

1) AOECALB135674 2) PB NGCOBO 6005255631080 3) P.O. Box 1821, DUTYWA, 5000 4) New OL 5) 1 x 21 (Seating) 6) Gazette Number: G201703

7.1.) Proposed List of Routes

7.1.1.) Scheduled service - Idutywa AA (Idutywa) (Origin), Baragwanath (Diepkloof / Meadowlands) (Destination) - ecbrcadbus0121(3203Y112059610201498)Persons on a particular bus route and their personal effects from Idutywa Bus Rank, along N2 to Butterworth, along R68 to Nqamakwe, along R409 to Tsomo, continue and join R61 to Cofimbava, continue and join N6 to Queenstown, continue via Aliwal North to Bloemfontein. Join N1 via Kroonstad towards Johannesburg, join Golden Highway Street to Baragwanath Hospital Rank. Return along the same route in reverse

direction.

7.1.1.1. Idutywa AA (Idutywa) (Origin), Rustenburg (Rustenburg) (Destination) -

ecbrcadbus138(3203Y16204YI10210487)Persons and their personal effects on a particular bus route from Dutywa Bus

Rank, along N2 to Butterworth, join R68 to Nqamakwe, along R409 to Tsomo, along R61 to Cofimvaba, join N6 via Queenstown and Aliwal North towards Bloemfontein, join R30 via Brandfort, Virginia, Welkom, Klerksdorp and

Ventersdorp to Rustenburg Bus Rank. Return along same route in reverse direction. 1) AOECALB135223 2) Mvuleni Samuel Siko 5203105237080 3) P.O. Box 640, ALICE, 5700 4) not available New OL 5) 1 x 21 (Seating)

6) Gazette Number: G201703

7.1.) Proposed List of Routes

7.1.1.) Scheduled service - Alice (Alice) (Origin), Philippi (City of Cape Town) (Destination) - ecbrcadbus0084(3203S54209J210154740)Persons and their personal effects on a particular bus route from Alice, along R63 through Fort Beaufort, Adelaide, Bedford, Somerset East, Graaff Reinet, then turn left onto the N9 to Aberdeen. At Aberdeen continue onto the R61 to Baufort West then proceed along the N1 to Paarl and proceed to the R300 freeway and continue to the Joe Gqabi Interchange in Stock Road, Phillippi. Return along the same route in the opposite direction.

7.1.1.1. Alice (Alice) (Origin), Phillipi (Mitchells Plain) (Destination) - ecbrcadbus0085(3203S54200N210154741)Persons and their personal effects on a particular bus route from Alice, along R67, join N2 via Grahamstown via Port Elizabeth directly to Cape town, proceed to the R300 freeway and continue to the Joe Gqabi Interchange in Stock Road, Phillippi. Return along the same route in the opposite direction.

7.1.2.) Charter service

Alice (Origin), Alice (Destination) - ecbrcadchar0012(31000B31000B00126465)The conveyence of persons and their personal effect on pre-arranged trips from Alice to points situated within the Republic of South Africa and return with the same persons, subject to specified conditions.

1) AOECALB135224 2) Mvuleni Samuel Siko 5203105237080 3) P.O. Box 640, ALICE, 5700 4) New OL 5) 1 x 17 (Seating) 6) Gazette Number: G201703

7.1.) Proposed List of Routes

7.1.1.) Scheduled service

Alice (Alice) (Origin), Philippi (City of Cape Town) (Destination) - ecbrcadbus0084(3203S54209J210154740)Persons and their personal effects on a particular bus route from Alice, along R63 through Fort Beaufort, Adelaide, Bedford, Somerset East, Graaff Reinet, then turn left onto the N9 to Aberdeen. At Aberdeen continue onto the R61 to Baufort West then proceed along the N1 to Paarl and proceed to the R300 freeway and continue to the Joe Gqabi Interchange in Stock Road, Phillippi. Return along the same route in the opposite direction.

7.1.1.1. Alice (Alice) (Origin), Phillipi (Mitchells Plain) (Destination) - ecbrcadbus0085(3203S54200N210154741)Persons and their personal effects on a particular bus route from Alice, along R67, join N2 via Grahamstown via Port Elizabeth directly to Cape town, proceed to the R300 freeway and continue to the Joe Ggabi Interchange in Stock Road, Phillippi. Return along the same route in the opposite direction.

7.1.2.) Charter service

Alice (Origin), Alice (Destination) - ecbrcadchar0012(31000B31000B00126465)The conveyence of persons and their personal effect on pre-arranged trips from Alice to points situated within the Republic of South Africa and return with the same persons, subject to specified conditions.

1) AOECALB135281 2) PHUMZILE WELLINGTON JONI 5802045518085 3) P.O. Box 4413, KING WILLIAMS TOWN, 5600 4) New OL 5) 1 x 35 (Seating) 6) Gazette Number: G201703

7.1.) Proposed List of Routes

7.1.1.) Scheduled service

Tshabo (Buffalo City Rural) (Origin), King Williams Town (Destination) -

ecbrcadbus151(1203KU11009P00238398)Persons and their personal effects on a particular bus route from Tshabo Village 3 follow the unmarked gravel Road through village 2 and 1, join R102 at llitha turn left, go straight through Ndevana to Phakamisa, turn right at the junction from Mt Coke onto the R46 to King Williams Town. Join Buffalo Road and continue until the robot at Victoria Grounds and turn left into Ayliff Street and continue to the King Williams Town Bus Rank. Return journey from King Williams Town Bus Rank turn left into Wellington Street until the robot at Cathcart Street continue along the same route in reverse direction

7.1.2.) Charter service

Tshabo (Buffalo City Rural) (Origin), Tshabo (Buffalo City Rural) (Destination) -

ecbrcadchar0405(1203KU1203KU00238393)The conveyance of persons and their personal effects on a pre-arranged trip from Tshabo to points in the Republic of South Africa and return with the same passengers, subject to specified conditions.

1) AOECALB135098 2) CITY COACHES 9969334230014 3) P.O. Box 19011, Tecoma, EAST LONDON, 5214 4) New OL 5) 1 x 21 (Seating) 6) Gazette Number: G201703

7.1.) Proposed List of Routes

7.1.1.) Educational Transport

Buffalo City (Origin), Buffalo City (Destination) - ecbrcadle166(3100OZ3100OZ00146021)Conveyence of Learners and Educators and their personal effects from places of residence/institutions within Buffalo City to Schools/Universities within Buffalo City, as per Contract and conditions attached.

7.1.2.) Charter service

East London (Origin), East London (Destination) - ecbrcadchar0005(31004U31004U00125825)The conveyence of persons and their personal effect on pre-arranged trips from East London to points situated within the Republic of South Africa and return with the same persons, subject to specified conditions.

1) AOECALB135131 2) PIET FRED WARRENS 66102151490893) 7490 Unit P, MDANTSANE, 5219 4) New OL 5) 1 x 14 (Seating) 6) Gazette Number: G201703

7.1.) Proposed List of Routes

7.1.1.) Educational Transport

East London (Origin), East London (Destination) - ecbrcadl-e009(31004U31004U00124767)Conveyence of Learners and Educators and their personal effects from Mdantsane and East London to schools situated within the said area and return 7.1.2.) Charter service

East London (Origin), East London (Destination) - ecbrcadchar0005(31004U31004U00125825)The conveyence of persons and their personal effect on pre-arranged trips from East London to points situated within the Republic of South Africa and return with the same persons, subject to specified conditions.

1) AOECALB136070 2) TIDEWATERS TRANSPORT SERVICE F152691320012 3) 1 Tidewaters Drive, Gonubie, EAST LONDON, 5257 4) New OL 5) 1 x 7 (Seating) 6) Gazette Number: G201703

7.1.) Proposed List of Routes

7.1.1.) Charter service

East London (Origin), East London (Destination) - ecbrcadchar0005(31004U31004U00125825)The conveyence of persons and their personal effect on pre-arranged trips from East London to points situated within the Republic of South Africa and return with the same persons, subject to specified conditions.

1) AOECALB135097 2) PHUMLA REGINA GOJE 6408220066087 3) P.O. Box 596, EAST LONDON, 5200 4) New OL 5) 1 x 22 (Seating)

6) Gazette Number: G201703

7.1.) Proposed List of Routes

7.1.1.) Charter service

Mdantsane (East London) (Origin), Mdantsane (East London) (Destination) -

ecbrcadchar0014(3204IW3204IW00126464)The conveyence of persons and their personal effect on pre-arranged trips from Mdantsane to points situated within the Republic of South Africa and return with the same persons, subject to specified conditions.

1) AOECALB135254 2) Bonisile Moshani 5004035485082 3) 672 NU 15, MDANTSANE, MDANTSANE, 5219 4) New OL 5) 1 x 65 (Seating) 6) Gazette Number: G201703

7.1.) Proposed List of Routes

7.1.1.) Charter service

Mdantsane (East London) (Origin), Mdantsane (East London) (Destination) -

ecbrcadchar0014(3204IW3204IW00126464)The conveyence of persons and their personal effect on pre-arranged trips from Mdantsane to points situated within the Republic of South Africa and return with the same persons, subject to specified conditions.

1) AOECALB135283 2) S Vukubi 7603265850085 3) 439 NU 15, MDANTSANE, 5230 4) New OL 5) 1 x 21 (Seating) 6) Gazette Number: G201703

7.1.) Proposed List of Routes

7.1.1.) Charter service

Mdantsane (East London) (Origin), Mdantsane (East London) (Destination) -

ecbrcadchar0014(3204IW3204IW00126464)The conveyence of persons and their personal effect on pre-arranged trips from Mdantsane to points situated within the Republic of South Africa and return with the same persons, subject to specified conditions.

1) AOECALB135305 2) Sizisa Ukhanyo Trading 389 CC Z050284440017 3) 11 Hawkes Head Drive, Beacon Bay, EAST LONDON, 5241 4) New OL 5) 1 x 65 (Seating) 6) Gazette Number: G201703

7.1.) Proposed List of Routes

7.1.1.) Charter service

East London (Origin), East London (Destination) - ecbrcadchar0005(31004U31004U00125825)The conveyence of persons and their personal effect on pre-arranged trips from East London to points situated within the Republic of South Africa and return with the same persons, subject to specified conditions.

1) AOECALB135368 2) NTSIKA LINDOKUHLE BOMELA 9604226308088 3) P.O. Box 94, WILLOWVALE, 5040 4) New OL 5) 1 x 11 (Seating) 6) Gazette Number: G201703

7.1.) Proposed List of Routes

7.1.1.) Charter service

Willowvale (Origin), Willowvale (Destination) - ecbrcadchar0004(3100MS3100MS00125196)The conveyence of persons and their personal effect on pre-arranged trips from Willowvale to points situated within the Republic of South Africa and return with the same persons, subject to specified conditions.

1) AOECALB135369 2) NTSIKA LINDOKUHLE BOMELA 9604226308088 3) P.O. Box 94, WILLOWVALE, 5040 4) New OL 5) 1 x 21 (Seating) 6) Gazette Number: G201703

7.1.) Proposed List of Routes

7.1.1.) Charter service

7.1.1.1 Willowvale (Origin), Willowvale (Destination) - ecbrcadchar0004(3100MS3100MS00125196)The conveyence of persons and their personal effect on pre-arranged trips from Willowvale to points situated within the Republic of South Africa and return with the same persons, subject to specified conditions.

1) AOECALB135569 2) BARLOWORLD MOTOR (PTY) LTD E460216610226 3) P.O Box 464, EAST LONDON, 5201 4) New OL 5) 1 x 4 (Seating) 6) Gazette Number: G201703

7.1.) Proposed List of Routes

7.1.1.) Charter service

East London (Origin), East London (Destination) - ecbrcadchar0005(31004U31004U00125825)The conveyence of persons and their personal effect on pre-arranged trips from East London to points situated within the Republic of South Africa and return with the same persons, subject to specified conditions.

1) AOECALB135711 2) ARMSTRONG LANGA 6206055493081 3) P.O. Box 160, DIMBAZA, 5671 4) New OL 5) 1 x 32 (Seating) 6) Gazette Number: G201703

7.1.) Proposed List of Routes

7.1.1.) Charter service

King Williams Town (Origin), King Williams Town (Destination) - ecbrcadchar0009(31009P31009P00125875)The conveyence of persons and their personal effect on pre-arranged trips from King William's Town to points situated within the Republic of South Africa and return with the same persons, subject to specified conditions.

1) AOECALB135786 2) NTSIKA LINDOKUHLE BOMELA 9604226308088 3) P.O. Box 94, WILLOWVALE, 5040

4) New OL 5) 1 x 15 (Seating) 6) Gazette Number: G201703 7.1.) Proposed List of Routes

7.1.1.) Charter service

Willowvale (Origin), Willowvale (Destination) - ecbrcadchar0004(3100MS3100MS00125196)The conveyence of persons and their personal effect on pre-arranged trips from Willowvale to points situated within the Republic of South Africa and return with the same persons, subject to specified conditions.

1) AOECALB136072 2) K NXAFANI 6306025856084 3) 1837 NU 11 A, MDANTSANE, EAST LONDON, 5219 4) New OL 5) 1 x 21 (Seating) 6) Gazette Number: G201703

7.1.) Proposed List of Routes

7.1.1.) Charter service

East London (Origin), East London (Destination) - ecbrcadchar0005(31004U31004U00125825)The conveyence of persons and their personal effect on pre-arranged trips from East London to points situated within the Republic of South Africa and return with the same persons, subject to specified conditions.

JOHANNESBURG

Address to which representations must be submitted: The Secretary, Local Road Transportation Board, Private Bag X12, Johannesburg, 2000, and the respective applicant.

Adres waarheen vertoë gerig moet word: Die Sekretaris, Plaaslike Padvervoerraad, Privaat Sak X12, Johannesburg, 2000, en die betrokke applikant.

Full particulars in respect of each application are open to inspection at the Local Road Transportation Board's office.

Volle besonderhede ten opsigte van elke aansoek lê ter insae by die Plaaslike Padvervoerraad se kantoor.

GPGTSHW816

Association

5) 1 x 15 (Seating)

3) 378 MPHOKENG DRIVE, MAMELODI SUB VALLEY,

Gazette Number: GPGTSHW816 (13 Dec 2016)

TSHWANE, 0122 Pretoria United Long Distance Taxi

- 1) AOGPGP0120810 2) K.S MASANABO 5405075508081 5
- 4) not available New OL

6)

- 7.1.) Proposed List of Routes
- 7.1.1.) Minibus taxi-type service
- 7.1.1.1. DR SAVAGE MAIN TAXI RANK. (Origin), Nelspruit (Destination) -
 - GPTSH(PULDTA)3101.INP(1001Ù48100F310169195)FROM PRETORIA DR SAVAGE TAXI RANK LOAD, TUTN RIGHT INTO PRINSLOO STREET, TURN LEFT INTO SCHOEMAN STREET, PROCEED INTO N14 EAST, PROCEED AND TURN LEFT INTO R33, TURN RIGHT INTO BELFAST TAXI RANK, OFFFLOAD, TURN LEFT INTO R33, TURN LEFT INTO N4, PROCEED AND STRAIGHT INTO ANDREW STREET PROCEED AND ENTERE NELSPRUIT MAIN TAXI RANK OFFLOAD AND LOAD

RETURN ROUTE

PROCEED WITH THE SAME ROUTE BACK TO PRETORIA, UP UNTIL N4 WEST ,PROCEED STRAIGHT INTO PRETORIUS STREET, TURN RIGHT INTO BEATRIX STREET TURN LEFT INTO SOUTPANSBERG ROAD ,PROCEEED INTO DR SAVAGE STREET ,TURN RIGHT INTO DR SAVAGE INFORMAL TAXI RANK

- 7.1.1.2. DR SAVAGE MAIN TAXI RANK. (Origin), Nelspruit NU (Mbombela Rural) (Destination) -GPTSH(PULDTA)3101A.INP(1001U48207R610169198)FROM PRETORIA DR SAVAGE TAXI RANK LOAD, TURN RIGHT INTO PRINSLOO STREET, TURN LEFT INTO SCHOEMAN STREET, PROCEED INTO N4 EAST . OFFRAMP AND TURN RIGHT INTO R33, TURN LEFT INTO R38 PROCEED TP BADPLASS MINERAL SPRING, OFFLOAD ,PROCEEED TO NHLAZATSHE TAXI RANK ,OFFLOAD ,TURN RIGHT INTO R38, TURN RIGHT INTO BARBERTON ROAD ,TURN LEFT INTO OLD PRETORIA ROAD,PROCEED TO ANDREW STREET,PROCEED STRAIGHT INTO NELSPRUIT MAIN TAXI RANK ,OFFLOAD AND LOAD
- 7.1.1.3. DR SAVAGE MAIN TAXI RANK. (Origin), Witbank (Destination) -GPTSH(PULDTA)3103.INP(1001U48100MX10169529)FROM PRETORIA DOCTOR SAVAGE TAXI RANK,LOAD .TURN LEFT INTO DU -TOIT STREET, TURN RIGHT INTO MANDELA DRIVE, TURN LEFT INTO SCHOEMAN STREET, PROCEED STRAIGHT INTO N4 EAST, OFFRAMP AND TURN LEFT INTO EDDIE STREET, TURN RIGHT INTO WITBANK MAIN TAXI RANK, OFFLOAD AND LOAD

RETURN ROUTE

FROM WITBANK MAIN TAXI RANK ,LOAD ,TURN LEFT INTO EDDIE STREET ,TURN RIGHT INTO N4 WEST, PROCEED STRAIGHT INTO PRETORIUS STREET,TURN RIGHT INTO BEATRIX STREET ,TURN LEFT INTO SOTPANSBERG ROAD ,PROCEED STRAIGHT INTO DR SAVAGE STREET ,TURN RIGHT INTO DR SAVAGE INFORMAL TAXI RANK, OFFLOAD AND LOAD

7.1.1.4. DR SAVAGE MAIN TAXI RANK. (Origin), Middelburg - MP (Destination) -GPTSH(PULDTA)3104.INP(1001U48100DN10169530)FROM PRETORIA DR SAVAGE TAXI RANK LOAD ,TURN RIGHT INTO SOUTPANSBERG ROAD,TURN RIGHT INTO HAMMILTON STREET ,TURN LEFT INTO SCHOEMAN STREET ,PROCEED STRAIGHT INTO N4 EAST ,OFFRAMP LEFT INTO VAN DYK ROAD ,TURN RIGHT INTO R555,TURN RIGHT INTO VAN RIEBEEK STREET,TURN LEFT INTO MEYER STREET ,TURN RIGHT INTO MIDDLEBURG MAIN TAXI RANK OFFLOAD AND LOAD

RETURN ROUTE

FROM MIDDLEBURG MAI ATXI RANK ,LOAD ,TURN LEFT INTO MEYER STREET ,TURN RIGHT INTO VAN RIEBEEK ROAD ,TURN LEFT INTO R555, TURN LEFT INTO VAN DYK ROAD ,TURN RIGHT INTO N4 WEST PROCEED STRAIGHT INTO PRETORIA STREET TURN RIGHT INTO BEATRIX STREET ,TURN LEFT INTO SOUTPANSBERG ROAD ,PROCEED STRAIGHT INTO DOCTOR SAVAGE STREET ,TURN RIGHT INTO DOCTOR SAVAGE TAXI RANK, OFGFLOAD AND LOAD

- 7.1.1.5. DR SAVAGE MAIN TAXI RANK. (Origin), Kwamahlanga (Destination) -GPTSH(PULDTA)3105.INP(1001U48100BA10169531)FROM PRETORIA DR SAVAGE TAXI RANK,LOAD ,TURN RIGHT INTO SOUTPANSBERG ROAD TURN LEFT INTO C.R SWART ROAD ,PROCEED STRAIGHT AND TURN RIGHT INTO STORMVOEL ROAD ,TURN LEFT INTO BAVIANSPOORT ROAD PROCEED STRAIGHT INTO R573 (MOLOTO ROAD) PROCEED STRAIGHT AND TURN LEFT INTO R568, TURN RIGHT INTO KWA –MHLANGA MAIN TAXI RANK OFFLOAD AND LOAD.RETURN USING THE SAME ROUTE.
- 7.1.1.6. STRUBEN (Pretoria CBD) (Origin), EKANGALA TEMPORARY ALLOCATED TAXI RANK (Destination) -GPTSH(PULDTA)3108.INP(136UMC1001Q110169542)FROM PRETORIA STREUBEN STREET TAXI RANK ,LOAD ,PROCEED WITH STREUBEN STREET, TURN RIGHT INTO MANDELA DRIVE, TURN LEFT INTO SCHOEMAN STREET ,PROCEED STRAIGHT INTO N4 EAST , PROCEED AND OFF RAMP LEFT INTO R568 TURN RIGHT INTO CHURCH STREET, TURN LEFT INTO BRONKHOSPRUIT TAXI RANK ,OFFLOAD ONLY , PROCEED AND TURN LEFT INTO BRONKHOSPRUIT INDUSTRIAL ROAD , PROCEED STRAIGHT INTO R568, PROCEED AND TURN RIGHT INTO ENKANGALA TAXI RANK, OFFLOAD AND LOAD

RETURN ROUTE

FROM ENKANGALA MAIN TAXI RANK, LOAD , TURN LEFT INTO R568, TURN RIGHT INTO R513 (CULLINAN ROAD) PROCEED AND TURN LEFT INTO R573, TURN LEFT INTO BAVIANSPOORT ROAD , PROCEED AND TURN RIGHT INTO STORMVOEL ROAD , TURN LEFT INTO C.R SWART ROAD , TURN RIGHT INTO SOUTPANSBERG ROAD , TURN LEFT INTO HAMMILTON STREET , TURN RIGHT INTO VA DER WALT , TURN RIGHT INTO STREUBEN STREET TAXI RANK, OFFLOAD AND LOAD

7.1.1.7. DR SAVAGE MAIN TAXI RANK. (Origin), Marblehall (Destination) -

GPTSH(PULDTA)3107.INP(1001U45100CX10169544)FROM DR SAVAGE MAIN TAXI RANK ,LOAD,TURN RIGHT INTO SOUTPANSBERRG ROAD ,TURN LEFT INTO CR SWART , ROAD,STRAIGHT INTO MOREGLOED CIRCLE ,TURN RIGHT INTO STORMVOEL WEG JOIN BAVIAANSPOORT WEG, JOIN MOLOTO ROAD ,(R573), TURN LEFT INTO R568, PROCEED AND JOIN, R573, TURN LEFT INTO MABLE HALL MAIN TAXI RANK DROP OFF , PROCEED AND TURN LEFT INTO N11 TO MARBLE HALL COMPLEX, TURN LEFT INTO TOMPI SELEKA ROAD, PROCEED STRAIGHT TO PIET GOUWS DAM FOLLOWING TOMPI SELEKA TO MEHLARENG MAIN TAXI RANK TO ZEBEDIELA ROAD R519,, TURN RIGHT INTO MEHLARENG TAXI RANK, OFF-LOAD AND LOAD, BACK TO MABLE HALL TAXI RANK LOAD.

RETURN ROUTE

FROM MABLE HALL MAIN TAXI RANK, LOAD , TURN LEFT INTO CULLINAN ROAD , TURN RIGHT INTO , TSAMAYA ROAD ,TURN LEFT INTO DENEBOOM STATION DROP OFF ONLY TURN LEFT INTO STORMVOEL WEG ,TURNLEFT INTO CR SWART ROAD TURN RIGHT INTO SOUTPANSBERG ROAD ,JOIN DR SAVAGE STREET, TURN RIGHT INTO BLOED STREET, TURN RIGHT INTO JERUSALEM STREET, DROP OFF ONLY, TURN RIGHT INTO BOOM STREET ENTER DR SAVAGE MAIN TAXI RANK.

7.1.1.8. DR SAVAGE MAIN TAXI RANK. (Origin), Bethal NU (Highveld East Rural) (Destination) -

GPTSH(PULDTA)3109.INP(1001U482025M10169546)FROM DR SAVAGE MAIN TAXI RANK, LOAD, TURN RIGHT INTO DR SAVAGE STREET, TURN RIGHT INTO PRINSLOO STREET, JOIN JAN SMUTS AVENUE, TURN LEFT INTOELANDOS PARK ROAD, PROCEED INTO BABSFONTTEIN ROAD TURN RIGHT INTO DELMAS ROAD, TURN LEFT INTO LESLY ROAD, PASS KNGGROSS STREET, TURN RIGHT INTO BETHAL MAIN TAXI RANK. DROP OFF AND LOAD

RETURN ROUTE

FROM BETHAL MAIN TAXI RANK ,LOAD, TURN RIGHT INTO N17 ,PROCEEED AND TURN RIGHT INTO ERMELO TAXI RANK, OFFLOAD AND LOAD, TURN RIGHT INTO N11 OR TURN LEFT INTO R545, PASS OGIES ROAD, TURN LEFT INTO N4 ,JOIN PRETORIUS STREET, TURN RIGHT INTO BETRIX STREET, TURN LEFT INTO SOUTPANSBERG ROAD , JOIN DR SAVAGE STREET ,TURN RIGHT INTO DR SAVAGE MAIN TAXI RANK DROP OFF AND LOAD

7.1.1.9. DR SAVAGE MAIN TAXI RANK. (Origin), Burgersfort Taxi Rank (Destination) -GPTSH(PULDTA)3102.INP(1001U45000ZA10169524)FROM PRETORIA DOCTOR SAVAGE TAXI RANK ,LOAD TURN RIGHT INTO DOCTOR SAVAGE STREET , PROCEED STRAIGHT INTO PRINSLOO STREET ,TURN LEFT INTO SCHOEMAN STREET PROCEED STRAIGHT INTO N4 ,PROCEED AND OFFRAMP LEFT INTO BETHAL ROAD ,TURN RIGHT INTO VAN RIEBEEK STREET ,TURN LEFT INTO MEYER STREET ,PROCEED STRAIGHT INTO R555 ,PROCEED AND TURN RIGHT INTO ROSSENEKAAL ROAD PROCEED TO STEELPOORT, OFFLOAD , PROCEED AND TURN RIGHT INTO R37 ,TURN LEFT INTO BURGESFORD MAIN TAXI RANK

RETURN ROUTE

FROM BUGERSFORT MAIN TAXI RANK ,LOAD ,TURN RIGHT INTO R37 ROAD ,TURN LEFT INTO R555, PROCEED AND TURN RIGHT INTO VAN RIEBEEK STREET ,TURN LEFT INTO BETHAL ROAD ,TURN RIGHT INTO N4 WEST ,PROCEED STRAIGHT INTO PRETORIUS STREET,TURN RIGHT INTO BEATRIX STREET ,TURN LEFT INTO SOUTPANSBERG ROAD PROCEED STRAIGHT INTO DR SAVAGE STREET TURN RIGHT INTO BLOED STREET ,TURN LEFT INTO ANDRIES STREET ,TURN RIGHT INTO SCHEDING STREET ,OFFLOAD ,PROCEED AND TURN RIGHT INTO BOSMAN STREET ,TURN LEFT INTO BLOED STREET TURN ,TURN RIGHT INTO JERUSALEM STREET,OFFLOAD, TURN RIGHT INTO BOOM STREET ,PROCEED AND ENTER DR SAVAGE TAXI RANK,OFFLOAD AND LOAD

7.1.1.1 DR SAVAGE MAIN TAXI RANK. (Origin), Motetema (Greater Groblersdal Rural) (Destination) -GPTSH(PULDTA)3106.INP(1001U45201OA10169547)FROM DR SAVAGE TAXI RANK, LOAD, TURN RIGHT INTO SOUTPANSBERG ROAD, TURN LEFT INTO CR SWART, ROAD, STRAIGHT INTO MOREGLOED CIRCLE, TURN RIGHT INTO STORMVOEL WEG JOIN BAVIAANSPOORT WEG, JOIN MOLOTO ROAD, (R573), TURN RIGHT INTO MOTETI ROAD, DROP OFF AND LOAD, TURN LEFT INTO R25, TURN RIGHT INTO R23, JOIN VANRIEBERG STREET, TURN RIGHT INTO R11, TURN LEFT INTO KLIP STREET, TURN LEFT INTO GROBLERSDAL MAIN TAXI RANK, DROP OFF AND LOAD, TURN RIGHT INTO R33 JOIN MOTETEMA ROAD, TURN RIGHT INTO R579, TURN RIGHT INTO MONSTERLOOS MAIN TAXI RANK, DROP OFF AND LOAD, RETURN BACK USING THE SAME ROUTE

1) AOGPGP0120810 2) S.J SKOSANA 5301175312088 6 4) not available New OL

5) 1 x 15 (Seating) Gazette Number: GPGTSHW816 (13 Dec 2016)

7.1.) Proposed List of Routes

6)

7.1.1.) Minibus taxi-type service

7.1.1.1. DR SAVAGE MAIN TAXI RANK. (Origin), Witbank (Destination) -

GPTSH(PULDTA)3103.INP(1001U48100MX10169529)FROM PRETORIA DOCTOR SAVAGE TAXI RANK,LOAD .TURN LEFT INTO DU -TOIT STREET , TURN RIGHT INTO MANDELA DRIVE , TURN LEFT INTO SCHOEMAN STREET, PROCEED STRAIGHT INTO N4 EAST, OFFRAMP AND TURN LEFT INTO EDDIE STREET ,TURN RIGHT INTO WITBANK MAIN TAXI RANK , OFFLOAD AND LOAD

RETURN ROUTE

FROM WITBANK MAIN TAXI RANK ,LOAD ,TURN LEFT INTO EDDIE STREET ,TURN RIGHT INTO N4 WEST, PROCEED STRAIGHT INTO PRETORIUS STREET,TURN RIGHT INTO BEATRIX STREET ,TURN LEFT INTO SOTPANSBERG ROAD ,PROCEED STRAIGHT INTO DR SAVAGE STREET ,TURN RIGHT INTO DR SAVAGE INFORMAL TAXI RANK, OFFLOAD AND LOAD

7.1.1.2. DR SAVAGE MAIN TAXI RANK. (Origin), Bethal NU (Highveld East Rural) (Destination) -GPTSH(PULDTA)3109.INP(1001U482025M10169546)FROM DR SAVAGE MAIN TAXI RANK, LOAD, TURN RIGHT INTO DR SAVAGE STREET,TURN RIGHT INTO PRINSLOO STREET ,JOIN JAN SMUTS AVENUE ,TURN LEFT INTOELANDOS PARK ROAD, PROCEED INTO BABSFONTTEIN ROAD TURN RIGHT INTO DELMAS ROAD , TURN LEFT INTO LESLY ROAD, PASS KNGGROSS STREET, TURN RIGHT INTO BETHAL MAIN TAXI RANK. DROP OFF AND LOAD

RETURN ROUTE

FROM BETHAL MAIN TAXI RANK ,LOAD, TURN RIGHT INTO N17 ,PROCEEED AND TURN RIGHT INTO ERMELO TAXI RANK, OFFLOAD AND LOAD, TURN RIGHT INTO N11 OR TURN LEFT INTO R545, PASS OGIES ROAD, TURN LEFT INTO N4 ,JOIN PRETORIUS STREET, TURN RIGHT INTO BETRIX STREET, TURN LEFT INTO SOUTPANSBERG ROAD , JOIN DR SAVAGE STREET ,TURN RIGHT INTO DR SAVAGE MAIN TAXI RANK DROP OFF AND LOAD

- 7.1.1.3. DR SAVAGE MAIN TAXI RANK. (Origin), Motetema (Greater Groblersdal Rural) (Destination) -GPTSH(PULDTA)3106.INP(1001U45201OA10169547)FROM DR SAVAGE TAXI RANK ,LOAD ,TURN RIGHT INTO SOUTPANSBERG ROAD ,TURN LEFT INTO CR SWART,ROAD,STRAIGHT INTO MOREGLOED CIRCLE,TURN RIGHT INTO STORMVOEL WEG JOIN BAVIAANSPOORT WEG ,JOIN MOLOTO ROAD ,(R573),TURN RIGHT INTO MOTETI ROAD, DROP OFF AND LOAD, TURN LEFT INTO R25, TURN RIGHT INTO R23 ,JOIN VANRIEBERG STREET ,TURN RIGHT INTO R11, TURN LEFT INTO KLIP STREET ,TURN LEFT INTO GROBLERSDAL MAIN TAXI RANK, DROP OFF AND LOAD ,TURN RIGHT INTO R33 JOIN MOTETEMA ROAD ,TURN RIGHT INTO R579, TURN RIGHT INTO MONSTERLOOS MAIN TAXI RANK,DROP OFF AND LOAD ,RETURN BACK USING THE SAME ROUTE
- 7.1.1.4. STRUBEN (Pretoria CBD) (Origin), EKANGALA TEMPORARY ALLOCATED TAXI RANK (Destination) -GPTSH(PULDTA)3108.INP(136UMC1001Q110169542)FROM PRETORIA STREUBEN STREET TAXI RANK ,LOAD ,PROCEED WITH STREUBEN STREET, TURN RIGHT INTO MANDELA DRIVE, TURN LEFT INTO SCHOEMAN STREET ,PROCEED STRAIGHT INTO N4 EAST , PROCEED AND OFF RAMP LEFT INTO R568 TURN RIGHT INTO CHURCH STREET, TURN LEFT INTO BRONKHOSPRUIT TAXI RANK ,OFFLOAD ONLY , PROCEED AND TURN LEFT INTO BRONKHOSPRUIT INDUSTRIAL ROAD , PROCEED STRAIGHT INTO R568, PROCEED AND TURN RIGHT INTO ENKANGALA TAXI RANK, OFFLOAD AND LOAD

RETURN ROUTE

FROM ENKANGALA MAIN TAXI RANK, LOAD , TURN LEFT INTO R568, TURN RIGHT INTO R513 (CULLINAN ROAD) PROCEED AND TURN LEFT INTO R573, TURN LEFT INTO BAVIANSPOORT ROAD , PROCEED AND TURN RIGHT INTO STORMVOEL ROAD , TURN LEFT INTO C.R SWART ROAD , TURN RIGHT INTO SOUTPANSBERG ROAD , TURN LEFT INTO HAMMILTON STREET , TURN RIGHT INTO VA DER WALT , TURN RIGHT INTO STREUBEN STREET TAXI RANK, OFFLOAD AND LOAD

7.1.1.5. DR SAVAGE MAIN TAXI RANK. (Origin), Marblehall (Destination) -

GPTSH(PULDTA)3107.INP(1001U45100CX10169544)FROM DR SAVAGE MAIN TAXI RANK, LOAD, TURN RIGHT INTO SOUTPANSBERRG ROAD, TURN LEFT INTO CR SWART, ROAD, STRAIGHT INTO MOREGLOED CIRCLE ,TURN RIGHT INTO STORMVOEL WEG JOIN BAVIAANSPOORT WEG, JOIN MOLOTO ROAD, (R573), TURN LEFT INTO R568, PROCEED AND JOIN, R573, TURN LEFT INTO MABLE HALL MAIN TAXI RANK DROP OFF, PROCEED AND TURN LEFT INTO N11 TO MARBLE HALL COMPLEX, TURN LEFT INTO TOMPI SELEKA ROAD, PROCEED STRAIGHT TO PIET GOUWS DAM FOLLOWING TOMPI SELEKA TO MEHLARENG MAIN TAXI RANK TO ZEBEDIELA ROAD R519,, TURN RIGHT INTO MEHLARENG TAXI RANK, OFF-LOAD AND LOAD, BACK TO MABLE HALL TAXI RANK LOAD.

RETURN ROUTE

FROM MABLE HALL MAIN TAXI RANK, LOAD , TURN LEFT INTO CULLINAN ROAD , TURN RIGHT INTO , TSAMAYA ROAD ,TURN LEFT INTO DENEBOOM STATION DROP OFF ONLY TURN LEFT INTO STORMVOEL WEG

,TURNLEFT INTO CR SWART ROAD TURN RIGHT INTO SOUTPANSBERG ROAD ,JOIN DR SAVAGE STREET, TURN RIGHT INTO BLOED STREET, TURN RIGHT INTO JERUSALEM STREET, DROP OFF ONLY, TURN RIGHT INTO BOOM STREET ENTER DR SAVAGE MAIN TAXI RANK.

7.1.1.6. DR SAVAGE MAIN TAXI RANK. (Origin), Nelspruit (Destination) -

GPTSH(PULDTA)3101.INP(1001Ù48100F310169195)FROM PRETORIA DR SAVAGE TAXI RANK LOAD, TUTN RIGHT INTO PRINSLOO STREET, TURN LEFT INTO SCHOEMAN STREET, PROCEED INTO N14 EAST, PROCEED AND TURN LEFT INTO R33, TURN RIGHT INTO BELFAST TAXI RANK, OFFFLOAD, TURN LEFT INTO R33, TURN LEFT INTO N4, PROCEED AND STRAIGHT INTO ANDREW STREET PROCEED AND ENTERE NELSPRUIT MAIN TAXI RANK OFFLOAD AND LOAD

RETURN ROUTE

PROCEED WITH THE SAME ROUTE BACK TO PRETORIA, UP UNTIL N4 WEST ,PROCEED STRAIGHT INTO PRETORIUS STREET, TURN RIGHT INTO BEATRIX STREET TURN LEFT INTO SOUTPANSBERG ROAD ,PROCEEED INTO DR SAVAGE STREET ,TURN RIGHT INTO DR SAVAGE INFORMAL TAXI RANK

7.1.1.7. DR SAVAGE MAIN TAXI RANK. (Origin), Middelburg - MP (Destination) -

GPTSH(PULDTA)3104.INP(1001U48100DN10169530)FROM PRETORIA DR SAVAGE TAXI RANK LOAD ,TURN RIGHT INTO SOUTPANSBERG ROAD,TURN RIGHT INTO HAMMILTON STREET ,TURN LEFT INTO SCHOEMAN STREET ,PROCEED STRAIGHT INTO N4 EAST ,OFFRAMP LEFT INTO VAN DYK ROAD ,TURN RIGHT INTO R555,TURN RIGHT INTO VAN RIEBEEK STREET,TURN LEFT INTO MEYER STREET ,TURN RIGHT INTO MIDDLEBURG MAIN TAXI RANK OFFLOAD AND LOAD

RETURN ROUTE

FROM MIDDLEBURG MAI ATXI RANK ,LOAD ,TURN LEFT INTO MEYER STREET ,TURN RIGHT INTO VAN RIEBEEK ROAD ,TURN LEFT INTO R555, TURN LEFT INTO VAN DYK ROAD ,TURN RIGHT INTO N4 WEST PROCEED STRAIGHT INTO PRETORIA STREET TURN RIGHT INTO BEATRIX STREET ,TURN LEFT INTO SOUTPANSBERG ROAD ,PROCEED STRAIGHT INTO DOCTOR SAVAGE STREET ,TURN RIGHT INTO DOCTOR SAVAGE TAXI RANK, OFGFLOAD AND LOAD

7.1.1.8. DR SAVAGE MAIN TAXI RANK. (Origin), Kwamahlanga (Destination) -GPTSH(PULDTA)3105.INP(1001U48100BA10169531)FROM PRETORIA DR SAVAGE TAXI RANK,LOAD ,TURN RIGHT INTO SOUTPANSBERG ROAD TURN LEFT INTO C.R SWART ROAD ,PROCEED STRAIGHT AND TURN RIGHT INTO STORMVOEL ROAD ,TURN LEFT INTO BAVIANSPOORT ROAD PROCEED STRAIGHT INTO R573 (MOLOTO ROAD) PROCEED STRAIGHT AND TURN LEFT INTO R568, TURN RIGHT INTO KWA –MHLANGA MAIN TAXI RANK OFFLOAD AND LOAD.RETURN USING THE SAME ROUTE.

7.1.1.9. DR SAVAGE MAIN TAXI RANK. (Origin), Nelspruit NU (Mbombela Rural) (Destination) -GPTSH(PULDTA)3101A.INP(1001U48207R610169198)FROM PRETORIA DR SAVAGE TAXI RANK LOAD, TURN RIGHT INTO PRINSLOO STREET, TURN LEFT INTO SCHOEMAN STREET, PROCEED INTO N4 EAST . OFFRAMP AND TURN RIGHT INTO R33, TURN LEFT INTO R38 PROCEED TP BADPLASS MINERAL SPRING, OFFLOAD ,PROCEEED TO NHLAZATSHE TAXI RANK ,OFFLOAD ,TURN RIGHT INTO R38, TURN RIGHT INTO BARBERTON ROAD ,TURN LEFT INTO OLD PRETORIA ROAD,PROCEED TO ANDREW STREET,PROCEED STRAIGHT INTO NELSPRUIT MAIN TAXI RANK ,OFFLOAD AND LOAD

7.1.1.1 DR SAVAGE MAIN TAXI RANK. (Origin), Burgersfort Taxi Rank (Destination) -GPTSH(PULDTA)3102.INP(1001U45000ZA10169524)FROM PRETORIA DOCTOR SAVAGE TAXI RANK ,LOAD TURN RIGHT INTO DOCTOR SAVAGE STREET , PROCEED STRAIGHT INTO PRINSLOO STREET ,TURN LEFT INTO SCHOEMAN STREET PROCEED STRAIGHT INTO N4 ,PROCEED AND OFFRAMP LEFT INTO BETHAL ROAD ,TURN RIGHT INTO VAN RIEBEEK STREET ,TURN LEFT INTO MEYER STREET ,PROCEED STRAIGHT INTO R555 ,PROCEED AND TURN RIGHT INTO ROSSENEKAAL ROAD PROCEED TO STEELPOORT, OFFLOAD , PROCEED AND TURN RIGHT INTO R37 ,TURN LEFT INTO BURGESFORD MAIN TAXI RANK

RETURN ROUTE

FROM BUGERSFORT MAIN TAXI RANK ,LOAD ,TURN RIGHT INTO R37 ROAD ,TURN LEFT INTO R555, PROCEED AND TURN RIGHT INTO VAN RIEBEEK STREET ,TURN LEFT INTO BETHAL ROAD ,TURN RIGHT INTO N4 WEST ,PROCEED STRAIGHT INTO PRETORIUS STREET,TURN RIGHT INTO BEATRIX STREET ,TURN LEFT INTO SOUTPANSBERG ROAD PROCEED STRAIGHT INTO DR SAVAGE STREET TURN RIGHT INTO BLOED STREET ,TURN LEFT INTO ANDRIES STREET ,TURN RIGHT INTO SCHEDING STREET ,OFFLOAD ,PROCEED AND TURN RIGHT INTO BOSMAN STREET ,TURN LEFT INTO BLOED STREET TURN ,TURN RIGHT INTO JERUSALEM STREET,OFFLOAD, TURN RIGHT INTO BOOM STREET ,PROCEED AND ENTER DR SAVAGE TAXI RANK,OFFLOAD AND LOAD

1) AOGPGP0120811 2) Delila Africa Shirinda 4803265398084	 Box 476, Hammanskraal, HAMMANSKRAAL, 0407
1	Stinkwater Eersterus Taxi Association
4) not available New OL	5) 1 x 15 (Seating)
6)	Gazette Number: GPGTSHW816 (13 Dec 2016)
0)	

7.1.) Proposed List of Routes

7.1.1.) Minibus taxi-type service

7.1.1.1. Kopanong (Kopanong Center(Ruth First Rd)) (Origin), MABOPANE STATION MAIN TAXI RANK (Destination) -GPTSH(SETA)3901(1000NT1001T900151749)FROM KOPANONG SHOPPING COMPLEX TURN LEFT INTO R101, TURN LEFT INTO KUDUBE ROAD. PROCEED AND PASS KANANA OFFLOAD & LOAD. PROCEED AND JOIN DURABUILD ROAD AND PROCEED TO TEMBA MAGISTRATE COURT OFFLOAD AND LOAD, PROCEED TO TEMBA VILLAGE, OFFLOAD AND LOAD, PROCEED TO SEKAMPANENG OFFLODING AND LOAD, PROCEED PASS UNIT 7 DROP OFF AND LOAD, PROCEED TO UNIT D OUTLINE DROP OFF AND LOAD PROCEED STRAIGHT TO UNIT 5, SURUMANE PASS DILOPYE, STINKWATER, REFENTSE RDP HOUSES, DROP OFF AND LOAD, PROCEED TO MOGOGELO VILLAGE DROP OFF AND LOAD, PROCEED TO EERSTIRUS VILLAGE DROP OFF AND LOAD, PROCEED STRAIGHT TO F4 VILLAGE DROP OFF AND LOAD, PASS SOUTPAN ROAD, PROCEED DROP OFF @ BLOCK V, BLOCK R DROP OFF ONLY, PROCEED INTO BLOCK FF OUTLINE TURN LEFT INTO SHELL GARAGE DROP OFF PASS BLOCK FF DROP OFF PASS BLOCK GG DROP OFF, TURN RIGHT INTO BLOCK DD DROP OFF, PROCEED TO MASHAMAITE, LEFT TO MANGOPE HIGHWAY TO MABOPANE 7.1.1.2. Kopanong (Kopanong Center(Ruth First Rd)) (Origin), MABOPANE STATION MAIN TAXI RANK (Destination) -GPTSH(SETA)3901A1(1000NT1001T900151750)MAIN TAXI RANK FROM KOPANONG SHOPPING COMPLEX TURN LEFT INTO R101, TURN LEFT INTO KUDUBE ROAD PROCEED TO KANANA VILLAGE DROP OF AND LOAD

- LEFT INTO R101,TURN LEFT INTO KUDUBE ROAD PROCEED TO KANANA VILLAGE DROP OF AND LOAD , PROCEED STRAIGHT TO SURUMANE VILLAGE PASS DILOPYE ,STINKWATER VILLAGE ,REFENTSE RDP HOUSES, DROP OFF AND LOAD PROCEED TO MOGOGELO VILLAGE DROP OFF AND LOAD, PROCEED TO EERSTERUST VILLAGE DROP OFF AND LOAD ,PROCEED STRAIGHT TO F4 VILLAGE DROP OF AND LOAD, PASS SOUTPAN VILLAGE DROP OFF AND LOAD ,TURN LEFT INTO SOUTPAN ROAD PROCEED STRAIGHT DROP OFF BLOCK V, BLOCK R DROP OFF, TURN RIGHT INTO BLOCK KK DROP OFF PROCEED STRAIGHT TO BLOCK DD DROP OFF BLOCK BB DROP OFF AND TURN LEFT INTO MANGOPE HIGHWAY DROP OFF PROCEED TO MABOPANE RAILWAY MAIN TAXI RANK. RETURN BACK SAME WAY TO KOPANONG SHOPPING COMPLEX
- 7.1.1.3. Kopanong (Kopanong Center(Ruth First Rd)) (Origin), Rosslyn(Main Rank) (Piet Pretorius) (Destination) -GPTSH(SETA)3902(1000NT1000MV00151751)FROM KOPANONG SHOPPING COMPLEX TURN LEFT INTO R101,TURN LEFT INTO KUDUBE ROAD PROCEED TO KANANA VILLAGE DROP OF AND LOAD, PROCEED STRAIGHT TO SUURMAN VILLAGE PASS DILOPYE, STINKWATER VILLAGE, REFENTSE RDP HOUSES, DROP OFF AND LOAD PROCEED TO MOGOGELO VILLAGE DROP OFF AND LOAD, PROCEED TO EERSTERUST VILLAGE DROP OFF AND LOAD, PROCEED STRAIGHT TO F4 VILLAGE DROP OF AND LOAD, PASS SOUTPAN VILLAGE DROP OFF AND LOAD, JURN LEFT INTO SOUTPAN ROAD PROCEED STRAIGHT DROP OFF BLOCK V, BLOCK R DROP OFF, TURN LEFT INTO SOUTPAN ROAD PROCEED STRAIGHT INTO SOSHANGUVE HIGHWAYDROP OFF TURN RIGHT INTO ROSSLYN PIET PRETORIUS MAIN TAXI RANK RETURN BACK SAME WAY TO KOPANONG SHOPPING COMPLEX HAMANKRAAL
- 7.1.1.4. Kopanong (Kopanong Center(Ruth First Rd)) (Origin), Mafikeng Taxi Rank (Destination) -GPTSH(SETA)3903A1(1000NT6000YX10151752)FROM KOPANONG SHOPPING COMPLEX TURN LEFT INTO R101,TURN LEFT INTO KUDUBE ROAD PROCEED TO KANANA VILLAGE DROP OF AND LOAD, PROCEED STRAIGHT TO SUURMAN VILLAGE PASS DILOPYE, STINKWATER VILLAGE, REFENTSE RDP HOUSES, DROP OFF AND LOAD PROCEED TO MOGOGELO VILLAGE DROP OFF AND LOAD, PROCEED TO EERSTERUS VILLAGE DROP OFF AND LOAD, PROCEED STRAIGHT TO F4 VILLAGE DROP OF AND LOAD, PASS SOUTPAN VILLAGE DROP OFF AND LOAD, TURN LEFT INTO SOUTPAN ROAD PROCEED STRAIGHT DROP OFF BLOCK V, BLOCK R DROP OFF, TURN LEFT INTO SOUTPAN ROAD PROCEED STRAIGHT INTO SOSHANGUVE HIGHWAY TURN RIGHT INTO ROSSLYN PROCEED STRAIGHT TO BRITS (R526) DROP OFF, PROCEED STRAIGHT TO N4 IN RUSTENBURG DROP OFF PROCEED AND TURN LEFT INTO MANDELA DRIVE IN MAFIKENG TURN LEFT INTO HATCHARD STREET PROCEED INTO MAFIKENG MAIN TAXI RANK RETURN BACK SAME ROUTE
- 7.1.1.5. Kopanong (Kopanong Center(Ruth First Rd)) (Origin), Mafikeng Taxi Rank (Destination) -GPTSH(SETA)3903(1000NT6000YX10151753)KOPANONG SHOPPING COMPLEX TURN LEFT INTO R101,TURN LEFT INTO KUDUBE ROAD PROCEED TO KANANA VILLAGE DROP OF AND LOAD, PROCEED STRAIGHT TO SUURMAN VILLAGE PASS DILOPYE ,STINKWATER VILLAGE ,REFENTSE RDP HOUSES, DROP OFF AND LOAD PROCEED TO MOGOGELO VILLAGE DROP OFF AND LOAD, PROCEED TO EERSTERUST VILLAGE DROP OFF AND LOAD ,PROCEED STRAIGHT TO F4 VILLAGE DROP OF AND LOAD, PASS SOUTPAN VILLAGE DROP OFF AND LOAD ,TURN LEFT INTO SOUTPAN ROAD PROCEED STRAIGHT DROP OFF BLOCK V, BLOCK R DROP OFF, TURN LEFT INTO SOUTPAN ROAD PROCEED STRAIGHT INTO SOSHANGUVE HIGHWAY TURN RIGHT INTO ROSSLYN PROCEED STRAIGHT TO BRITS (R526) DROP OFF, PROCEED STRAIGHT TO N4 IN RUSTENBURG DROP OFF PASS SWARTREGENS DROP OFF,PASS ZEERUST DROP OFF, TURN LEFT INTO HATCHARD STREET PROCEED INTO MAFIKENG MAIN TAXI RANK RETURN BACK SAME WAY TO KOPANONG SHOPPING COMPLEX (HAMMANSKRAAL)
- 7.1.1.6. STINKWATER (Origin), BLOED STREET TAXI RANK (Destination) -GPTSH(SETA)3904(1001T510010500151754)FROM STINKWATER TEMPORARY ALLOCATION TURN RIGHT INTO

MASHIGO GARAGE PROCEED STRAIGHT TO RDP REFENTSE DROP OFF AND LOAD, PASS MOGOGELO DROP OFF AND LOAD, PASS EERSTERUST DROP OFF AND LOAD, F4 DROP OFF AND LOAD, PASS SOUTPAN VILLAGE DROP OFF AND LOAD, PASS SOUTPAN ROAD, PROCEED STRAIGHT INTO PAUL KRUGER STREET DROP OFF, TURN LEFT INTO ANDRIES STREET DROP OFF TURN LEFT INTO VERMUELEN STREET TURN LEFT INTO BEATRIX STREET, TURN LEFT INTO SOUTPANSBERG- WEG ROAD PROCEED STRAIGHT INTO BLOED MAIN TAXI RANK, RETURN BACK SAME ROUTE TO STINKWATER TEMPORARY ALLOCATION

- 7.1.1.7. STINKWATER (Origin), BLOED STREET TAXI RANK (Destination) GPTSH(SETA)3904 A1(1001T510010500151755)FROM STINKWATER TEMPORARY ALLOCATION TURN RIGHT INTO MASHIGO GARAGE PROCEED STRAIGHT TO RDP REFENTSE DROP OFF AND LOAD PROCEED STRAIGHT TO DILOPYE VILLAGE LOAD PASS SUURMAN VILLAGE LOAD,SEKAMPANENG VILLAGE LOAD,THAMBO VILLE LOAD ,TURN RIGHT INTO DURABUILD ROAD LOAD,PROCEED AND TURN RIGHT INTO KANANA VILLAGE LOAD, PROCEED TO R101 ROAD DROP OFF ONLY, TURN RIGHT INTO PAUL KRUGER DROP OFF TURN LEFT INTO BOOM STREET DROP OFF, TURN RIGHT INTO SURBTH STREET, TURN LEFT INTO VERMUELEN DROP OFF ONLY,TURN LEFT INTO DU-TOIT STREET TURN LEFT INTO BLOED STREET TURN RIGHT INTO POTGIETER STREET, PROCEED STRAIGHT INTO
- 7.1.1.8. STINKWATER (Origin), BELLE OMBRE MAIN TAXI RANK (Destination) -GPTSH(SETA)3905(1001T51001R900151757)FROM STINKWATER TEMPORARY ALLOCATION TURN RIGHT INTO MASHIGO GARAGE PROCEED STRAIGHT TO RDP REFENTSE DROP OFF AND LOAD PROCEED STRAIGHT TO DILOPYE VILLAGE LOAD PASS SUURMAN VILLAGE LOAD,SEKAMPANENG VILLAGE LOAD,THAMBO VILLE LOAD ,TURN RIGHT INTO DURABUILD ROAD LOAD,PROCEED AND TURN RIGHT INTO KANANA VILLAGE LOAD, PROCEED TO R101 ROAD DROP OFF ONLY, TURN RIGHT INTO PAUL KRUGER DROP OFF TURN LEFT INTO BOOM STREET DROP OFF, TURN RIGHT INTO SURBTH STREET, TURN LEFT INTO VERMUELEN DROP OFF ONLY,TURN LEFT DU-TOIT STREET TURN LEFT INTO BLOED STREET AND BLOED STREET TAXI RANK TURN RIGHT INTO POTGIETER STREET,INTO BELLE OMBRE TAXI RANK AND RETURN THE SAME ROUTE TO STINKWATER.
- 7.1.1.9. Kopanong Shopping Complex (Origin), Rosslyn(Main Rank) (Piet Pretorius) (Destination) -BRCNWSETA02(6001DE1000MV10050877)FROM KOPANONG TAXI RANK IN HAMMANSKRAAL THROUGH KANANA DURABILD ROAD, TEMBA MAGISTRATE COURT, TAMBO VILLAGE ,SKAMPANENG ,UNIT 7 ,5 SUUR AN, DILOPYE, REFENTSE. MOGOGELO, EERSTERUS, F4, TURN LEFT INTO SOUTPAN ROUTE AND PROCEED STRAIGHT AND TURN RIGHT INTO ROSSLYN TAXI RANK AND BACK WITH THE SAME ROUTE.
- 7.1.1.1 Kopanong Shopping Complex (Origin), Mabopane (Destination) BRCNWSETA01(6001DE1100CC10046914)From Kopanong through Kanana, Durabuild road, Temba Magistrate court, Sekampaneng,Tambo village,unit 7,unit 5,Suurman, Dilopye, Stinkwater, Refentse,Mogogelo, Eersterus, F4 and Soutpan to Mabopane Railway station and back with the same route.

1) AOGPGP0120811 2) 4	Delila Africa Shirinda 4803265398084	, ,	anskraal, HAMMANSKRAAL, 0407 terus Taxi Association
4) not available Ne	ew OL	5) 1 x 15 (Seating)	
6)		Gazette Number:	GPGTSHW816 (13 Dec 2016)

7.1.) Proposed List of Routes

7.1.1.) Minibus taxi-type service

- 7.1.1.1. Kopanong Shopping Complex (Origin), Rosslyn(Main Rank) (Piet Pretorius) (Destination) -BRCNWSETA02(6001DE1000MV10050877)FROM KOPANONG TAXI RANK IN HAMMANSKRAAL THROUGH KANANA DURABILD ROAD,TEMBA MAGISTRATE COURT,TAMBO VILLAGE ,SKAMPANENG ,UNIT 7 ,5 SUUR AN,DILOPYE,REFENTSE.MOGOGELO,EERSTERUS,F4,TURN LEFT INTO SOUTPAN ROUTE AND PROCEED STRAIGHT AND TURN RIGHT INTO ROSSLYN TAXI RANK AND BACK WITH THE SAME ROUTE.
- 7.1.1.2. Kopanong Shopping Complex (Origin), Mabopane (Destination) BRCNWSETA01(6001DE1100CC10046914)From Kopanong through Kanana, Durabuild road, Temba Magistrate court, Sekampaneng,Tambo village,unit 7,unit 5,Suurman, Dilopye, Stinkwater, Refentse,Mogogelo, Eersterus, F4 and Soutpan to Mabopane Railway station and back with the same route.
- 7.1.1.3. STINKWATER (Origin), BELLE OMBRE MAIN TAXI RANK (Destination) -GPTSH(SETA)3905(1001T51001R900151757)FROM STINKWATER TEMPORARY ALLOCATION TURN RIGHT INTO MASHIGO GARAGE PROCEED STRAIGHT TO RDP REFENTSE DROP OFF AND LOAD PROCEED STRAIGHT TO DILOPYE VILLAGE LOAD PASS SUURMAN VILLAGE LOAD,SEKAMPANENG VILLAGE LOAD,THAMBO VILLE LOAD ,TURN RIGHT INTO DURABUILD ROAD LOAD,PROCEED AND TURN RIGHT INTO KANANA VILLAGE LOAD, PROCEED TO R101 ROAD DROP OFF ONLY, TURN RIGHT INTO PAUL KRUGER DROP OFF TURN LEFT INTO

BOOM STREET DROP OFF, TURN RIGHT INTO SURBTH STREET, TURN LEFT INTO VERMUELEN DROP OFF ONLY,TURN LEFT DU-TOIT STREET TURN LEFT INTO BLOED STREET AND BLOED STREET TAXI RANK TURN RIGHT INTO POTGIETER STREET,INTO BELLE OMBRE TAXI RANK AND RETURN THE SAME ROUTE TO STINKWATER.

- 7.1.1.4. STINKWATER (Origin), BLOED STREET TAXI RANK (Destination) -GPTSH(SETA)3904(1001T510010500151754)FROM STINKWATER TEMPORARY ALLOCATION TURN RIGHT INTO MASHIGO GARAGE PROCEED STRAIGHT TO RDP REFENTSE DROP OFF AND LOAD,PASS MOGOGELO DROP OFF AND LOAD, PASS EERSTERUST DROP OFF AND LOAD,F4 DROP OFF AND LOAD,PASS SOUTPAN VILLAGE DROP OFF AND LOAD, PASS SOUTPAN ROAD, PROCEED STRAIGHT INTO PAUL KRUGER STREET DROP OFF, TURN LEFT INTO ANDRIES STREET DROP OFF TURN LEFT INTO VERMUELEN STREET TURN LEFT INTO BEATRIX STREET, TURN LEFT INTO SOUTPANSBERG- WEG ROAD PROCEED STRAIGHT INTO BLOED MAIN TAXI RANK, RETURN BACK SAME ROUTE TO STINKWATER TEMPORARY ALLOCATION
- 7.1.1.5. STINKWATER (Origin), BLOED STREET TAXI RANK (Destination) GPTSH(SETA)3904 A1(1001T510010500151755)FROM STINKWATER TEMPORARY ALLOCATION TURN RIGHT INTO MASHIGO GARAGE PROCEED STRAIGHT TO RDP REFENTSE DROP OFF AND LOAD PROCEED STRAIGHT TO DILOPYE VILLAGE LOAD PASS SUURMAN VILLAGE LOAD,SEKAMPANENG VILLAGE LOAD,THAMBO VILLE LOAD ,TURN RIGHT INTO DURABUILD ROAD LOAD,PROCEED AND TURN RIGHT INTO KANANA VILLAGE LOAD, PROCEED TO R101 ROAD DROP OFF ONLY, TURN RIGHT INTO PAUL KRUGER DROP OFF TURN LEFT INTO BOOM STREET DROP OFF, TURN RIGHT INTO SURBTH STREET, TURN LEFT INTO VERMUELEN DROP OFF ONLY,TURN LEFT INTO DU-TOIT STREET TURN LEFT INTO BLOED STREET TURN RIGHT INTO POTGIETER STREET, PROCEED STRAIGHT INTO
- 7.1.1.6. Kopanong (Kopanong Center(Ruth First Rd)) (Origin), Mafikeng Taxi Rank (Destination) -GPTSH(SETA)3903A1(1000NT6000YX10151752)FROM KOPANONG SHOPPING COMPLEX TURN LEFT INTO R101,TURN LEFT INTO KUDUBE ROAD PROCEED TO KANANA VILLAGE DROP OF AND LOAD , PROCEED STRAIGHT TO SUURMAN VILLAGE PASS DILOPYE, STINKWATER VILLAGE , REFENTSE RDP HOUSES, DROP OFF AND LOAD PROCEED TO MOGOGELO VILLAGE DROP OFF AND LOAD, PROCEED TO EERSTERUS VILLAGE DROP OFF AND LOAD ,PROCEED STRAIGHT TO F4 VILLAGE DROP OF AND LOAD, PASS SOUTPAN VILLAGE DROP OFF AND LOAD ,TURN LEFT INTO SOUTPAN ROAD PROCEED STRAIGHT DROP OFF BLOCK V, BLOCK R DROP OFF, TURN LEFT INTO SOUTPAN ROAD PROCEED STRAIGHT INTO SOSHANGUVE HIGHWAY TURN RIGHT INTO ROSSLYN PROCEED STRAIGHT TO BRITS (R526) DROP OFF, PROCEED STRAIGHT TO N4 IN RUSTENBURG DROP OFF PROCEED AND TURN LEFT INTO MANDELA DRIVE IN MAFIKENG TURN LEFT INTO HATCHARD STREET PROCEED INTO MAFIKENG MAIN TAXI RANK RETURN BACK SAME ROUTE
- 7.1.1.7. Kopanong (Kopanong Center(Ruth First Rd)) (Origin), Mafikeng Taxi Rank (Destination) -GPTSH(SETA)3903(1000NT6000YX10151753)KOPANONG SHOPPING COMPLEX TURN LEFT INTO R101,TURN LEFT INTO KUDUBE ROAD PROCEED TO KANANA VILLAGE DROP OF AND LOAD, PROCEED STRAIGHT TO SUURMAN VILLAGE PASS DILOPYE ,STINKWATER VILLAGE ,REFENTSE RDP HOUSES, DROP OFF AND LOAD PROCEED TO MOGOGELO VILLAGE DROP OFF AND LOAD, PROCEED TO EERSTERUST VILLAGE DROP OFF AND LOAD ,PROCEED STRAIGHT TO F4 VILLAGE DROP OF AND LOAD, PASS SOUTPAN VILLAGE DROP OFF AND LOAD ,TURN LEFT INTO SOUTPAN ROAD PROCEED STRAIGHT DROP OFF BLOCK V, BLOCK R DROP OFF, TURN LEFT INTO SOUTPAN ROAD PROCEED STRAIGHT INTO SOSHANGUVE HIGHWAY TURN RIGHT INTO ROSSLYN PROCEED STRAIGHT TO BRITS (R526) DROP OFF, PROCEED STRAIGHT TO N4 IN RUSTENBURG DROP OFF PASS SWARTREGENS DROP OFF,PASS ZEERUST DROP OFF, TURN LEFT INTO NA MAFIKENG DROP OFF TURN RIGHT INTO MANDELA DRIVEDROP OFF TURN LEFT INTO HATCHARD STREET PROCEED INTO MAFIKENG MAIN TAXI RANK RETURN BACK SAME WAY TO KOPANONG SHOPPING COMPLEX (HAMMANSKRAAL)
- 7.1.1.8. Kopanong (Kopanong Center(Ruth First Rd)) (Origin), MABOPANE STATION MAIN TAXI RANK (Destination) -GPTSH(SETA)3901A1(1000NT1001T900151750)MAIN TAXI RANK FROM KOPANONG SHOPPING COMPLEX TURN LEFT INTO R101,TURN LEFT INTO KUDUBE ROAD PROCEED TO KANANA VILLAGE DROP OF AND LOAD , PROCEED STRAIGHT TO SURUMANE VILLAGE PASS DILOPYE ,STINKWATER VILLAGE ,REFENTSE RDP HOUSES, DROP OFF AND LOAD PROCEED TO MOGOGELO VILLAGE DROP OFF AND LOAD, PROCEED TO EERSTERUST VILLAGE DROP OFF AND LOAD ,PROCEED STRAIGHT TO F4 VILLAGE DROP OFF AND LOAD, PASS SOUTPAN VILLAGE DROP OFF AND LOAD ,TURN LEFT INTO SOUTPAN ROAD PROCEED STRAIGHT DROP OFF BLOCK V, BLOCK R DROP OFF, TURN RIGHT INTO BLOCK KK DROP OFF PROCEED STRAIGHT TO BLOCK DD DROP OFF BLOCK BB DROP OFF AND TURN LEFT INTO MANGOPE HIGHWAY DROP OFF PROCEED TO MABOPANE RAILWAY MAIN TAXI RANK. RETURN BACK SAME WAY TO KOPANONG SHOPPING COMPLEX
- 7.1.1.9. Kopanong (Kopanong Center(Ruth First Rd)) (Origin), Rosslyn(Main Rank) (Piet Pretorius) (Destination) -GPTSH(SETA)3902(1000NT1000MV00151751)FROM KOPANONG SHOPPING COMPLEX TURN LEFT INTO R101,TURN LEFT INTO KUDUBE ROAD PROCEED TO KANANA VILLAGE DROP OF AND LOAD , PROCEED STRAIGHT TO SUURMAN VILLAGE PASS DILOPYE ,STINKWATER VILLAGE ,REFENTSE RDP HOUSES, DROP

OFF AND LOAD PROCEED TO MOGOGELO VILLAGE DROP OFF AND LOAD, PROCEED TO EERSTERUST VILLAGE DROP OFF AND LOAD, PROCEED STRAIGHT TO F4 VILLAGE DROP OF AND LOAD, PASS SOUTPAN VILLAGE DROP OFF AND LOAD, TURN LEFT INTO SOUTPAN ROAD PROCEED STRAIGHT DROP OFF BLOCK V, BLOCK R DROP OFF, TURN LEFT INTO SOUTPAN ROAD PROCEED STRAIGHT INTO SOSHANGUVE HIGHWAYDROP OFF TURN RIGHT INTO ROSSLYN PIET PRETORIUS MAIN TAXI RANK RETURN BACK SAME WAY TO KOPANONG SHOPPING COMPLEX HAMANKRAAL

7.1.1.1 Kopanong (Kopanong Center(Ruth First Rd)) (Origin), MABOPANE STATION MAIN TAXI RANK (Destination) -GPTSH(SETA)3901(1000NT1001T900151749)FROM KOPANONG SHOPPING COMPLEX TURN LEFT INTO R101, TURN LEFT INTO KUDUBE ROAD, PROCEED AND PASS KANANA OFFLOAD & LOAD, PROCEED AND JOIN DURABUILD ROAD AND PROCEED TO TEMBA MAGISTRATE COURT OFFLOAD AND LOAD, PROCEED TO TEMBA VILLAGE, OFFLOAD AND LOAD, PROCEED TO SEKAMPANENG OFFLODING AND LOAD, PROCEED PASS UNIT 7 DROP OFF AND LOAD,PROCEED TO UNIT D OUTLINE DROP OFF AND LOAD PROCEED STRAIGHT TO UNIT 5,SURUMANE PASS DILOPYE,STINKWATER ,REFENTSE RDP HOUSES, DROP OFF AND LOAD, PROCEED TO MOGOGELO VILLAGE DROP OFF AND LOAD, PROCEED TO MOGOGELO VILLAGE DROP OFF AND LOAD, PROCEED TO EERSTIRUS VILLAGE DROP OFF AND LOAD, PROCEED TO EERSTIRUS VILLAGE DROP OFF AND LOAD, PROCEED DROP OFF @ BLOCK V, BLOCK R DROP OFF ONLY, PROCEED INTO BLOCK FF OUTLINE TURN LEFT INTO SHELL GARAGE DROP OFF , PASS BLOCK FF DROP OFF PASS BLOCK GG DROP OFF, TURN RIGHT INTO BLOCK DD DROP OFF, PROCEED TO MASHAMAITE, LEFT TO MANGOPE HIGHWAY TO MABOPANE

1) AOG	PGP0120815	2) TUNGWANE JOSEPH MAKETOANE	3) 36835 MAHARE	ELA STREET, EXT 6 MAMELODI
1		7903105842080	EAST, TSHWAI	NE, 0122 MAMELODI AMALGAMATED
			TAXI ASSOCIA	TION
4) not a	vailable	New OL	5) 1 x 15 (Seating))
6)			Gazette Number:	GPGTSHW816 (13 Dec 2016)
7.1.) Proposed List of Routes				

7.1.1.) Minibus taxi-type service

7.1.1.1. DENNEBOOM STATION MAIN TAXI RANK (Origin), NELLMAPIUS\EXT1,2,3,4 (Destination) -GPTSHMATA1916(1001MY1001PO00052312)FROM DENNEBOOM STATION MAIN TAXI RANK .TURN LEFT INTO MASAKHANE ROAD,JOIN SIMON VERMOOTEN ROAD,DROP OFF AND LOAD,TURN LEFT INTO PRETORIA ROAD,TURN LEFT INTO LOV DRIVE AVENUE INTO NELLMAPIUS. DROP OFF AND LOAD.

RETURN BACK THE SAME ROUTES.

7.1.1.2. DENNEBOOM STATION MAIN TAXI RANK (Origin), PRETORIA BLOED STREET MAIN TAXI RANK (Destination) -GPTSHMATA1901(1001MY1001OL00052037)FROM DENNEBOOM/MAMELODI EAST TAXI RANK, LOAD, TURN LEFT INTO TSAMAYA ROAD,PROCEED TO WATLOO ROAD, TURN RIGHT INTO OLD PRETORIA ROAD, PROCEED INTO CHURCH STREET, PROCEED AND TURN LEFT INTO PRINSLOO STREET,TURN RIGHT INTO PRETORIUS STREET, TURN RIGHT INTO VANDER WALT STREET, PROCEED AND TURN RIGHT INTO BLOED STREET TAXI RANK, OFFLOAD AND LOAD. OFFLOAD AND LOAD ALL THE WAY.

RETURN ROUTE:

FROM BLOED STREET MAIN TAXI RANK, LOAD, TURN RIGHT INTO PRINSLOO STREET, PROCEED AND TURN LEFT INTO VERMELEUN STREET, PROCEED INTO CHURCH STREET, PROCEED TO OLD PRETORIA ROAD, PROCEED AND TURN LEFT INTO WATLOO ROAD, TURN INTO ZASM STREET, TURN INTO MASAKHANE ROAD, PROCEED AND ENTER DENNEBOOM/ MAMELODI EAST TAXI RANK, OFFLOAD AND LOAD ALL THE WAY.

7.1.1.3. DENNEBOOM\MAMELODI MAIN TAXI RANK (Origin), PRETORIA CBD (Destination) -GPTSHMATA1901A1(1001MY1001OL00052038)ALTERNATIVE 1. FROM DENNEBOOM STATION MAIN TAXI RANK, PROCEED AND JOIN PRETORIUS STREET, COLBAYN, PROCEED AND TURN LEFT INTO HEMILTON ROAD, TURN RIGHT IN EASLYN STREET, PROCEED TO SUNNYSIDE, JOIN SKINNER STREET, TURN RIGHT VAN DER WALT STRET, PROCEED INTO BLOED STREET, PROCEED TO BLOED STREET MAIN TAXI RANK, OFFLOAD ONLY,

RETURN ROUTE:

FROM BLOED STREET MAIN TAXI RANK, TURN RIGHT INTO BOOM STREET, TURN RIGHT INTO PRINSLOO STREET, LOAD, PROCEED AND TURN LEFT INTO SCHOEMAN STREET, PROCEED STRAIGHT INTO N4 EAST, TURN LEFT INTO WATERMEYER STREET, PROCEED STRAIGHT INTO WATLOO ROAD, PROCEED AND TURN LEFT INTO ZASM STREET, PROCEED AND TURN RIGHT INTO MASAKHANE STREET, PROCEED AND ENTER DENNEBOOM STATION MAIN TAXI RANK. OFFLOAD AND LOAD. 7.1.1.4. DENNEBOOM STATION MAIN TAXI RANK (Origin), BOSMAN STATION TAXI RANK (Destination) -GPTSHMATA1902(1001MY1001K100052041)FROM DENNEBOOM STATION MAIN TAXI RANK, LOAD, PROCEED STRAIGHT INTO MASAKHANE ROAD, PROCEED STRAIGHT INTO WATLOO ROAD, PROCEED STRAIGHT INTO WATERMEYER ROAD, PROCEED AND TURN RIGHT INTO N4 WEST, PROCEED STRAIGHT INTO PRETORIUS STREET, PROCEED AND TURN LEFT INTO GORDON ROAD, LOAD AND OFFLOAD, PROCEED AND TURN RIGHT INTO DUNCAN STREET, OFFLOAD ONLY, PROCEED AND TURN RIGHT INTO LYNWOOD ROAD, LOAD AND OFFLOAD, PROCEED AND TURN RIGHT INTO PARK STREET, OFFLOAD, PROCEED AND PASS LOFTUS STADIUM, PROCEED AND TURN LEFT INTO ANDRIES STREET OFFLOAD PROCEED AND TURN RIGHT INTO BOSMAN STATION MAIN TAXI RANK, LOAD AND OFFLOAD.

RETURN USING SAME ROUTE:

7.1.1.5. DENNEBOOM/MAMELODI EAST TAXI RANK (Origin), MARABASTAD VIA GEZINA/SOUTPAN/CHAMBELIN (Destination) - GPTSHMATA1903(1001MY1001IF00052042)(A) FROM DENNEBOOM TAXI RANK, LOAD, TURN LEFT INTO TSAMAYA ROAD, PROCEED TO STORMVEOL ROAD, PROCEED TO MICHAEL BRINK STREET, TURN LEFT INTO D.F. MALAN, TURN RIGHT INTO H.F VERWOED DRIVE, PROCEED AND TURN RIGHT INTO DR SALVAGE ROAD, PROCEED TURN LEFT INTO BLOED STREET, PROCEED TURN RIGHT INTO JERUSALEM STREET, PROCEED AND ENTER JERUSALEM TAXI RANK, OFFLOAD AND LOAD ALL THE WAY.

RETURN ROUTE:

FROM JERUSALEM TAXI RANK, LOAD, PROCEED TO BOOM STREET, PROCEED AND TURN LEFT INTO DR SALVAGE STREET, PROCEED AND TURN LEFT INTO VOORTREKKER ROAD, PROCEED TURN RIGHT INTO FREDERIKA STREET, PROCEED AND STURN RIGHT INTO FRATES STREET, PROCED AND TURN LEFT INTO MICHAEL BRIK, PROCEED TO STORMVOEL ROAD, PROCEED AND TURN RIGHT INTO MASAKHANE ROAD, PROCEED AND TURN RIGHT INTO ZASM STREET, TURN RIGHT INTO MASAKHANE STREET, PROCEED AND ENTER DENNEBOOM TAXI RANK, OFFLOAD AND LOAD ALL THE WAY.

7.1.1.6. DENNEBOOM/MAMELODI EAST TAXI RANK (Origin), MARABASTAD VIA GEZINA/SOUTPAN/CHAMBELIN (Destination) - GPTSHMATA1903A2(1001MY1001IF00052045)FROM DENNEBOOM TAXI RANK, TURN RIGHT INTO TSAMAYA ROAD, PROCEED TO STORMVOEL ROAD,PROCEED TO MICHAEL BRINK, TURN LEFT INTO CHAMBERLIAN ROAD, PROCEED TURN RIGHT INTO SOUTPAN ROAD,PROCEED TO BLOED STREET, OFFLOAD ONLY, TURN RIGHT INTO JERUSALEM STREET, PROCEED AND ENTER JERUSALEM TAXI RANK, OFFLOAD AND LOAD ALL THE WAY.

RETURN ROUTE:

FROM JERUSALEM TAXI RANK, LOAD, TURN RIGHT INTO BOOM STREET, PROCEED TO DR SALVAGE, PROCEED TO SOUTPAN ROAD, PROCEED AND TURN LEFT INTO SOUTPAN, PROCEED TO STORMVOEL, PROCEED TO MASAKHANE ROAD, PROCEED AND TURN RIGHT INTO ZASM STREET, TURN RIGHT INTO MASAKHANE STREET, PROCEED AND ENTER DENNEBOOM TAXI RANK, OFFLOAD AND LOAD ALL THE WAY

7.1.1.7. DENNEBOOM/MAMELODI EAST TAXI RANK (Origin), MARABASTAD VIA GEZINA/SOUTPAN/CHAMBELIN (Destination) - GPTSHMATA1903A1(1001MY1001IF00052044)FROM DENNEBOOM TAXI RANK, LOAD, TURN LEFT INTO TSAMAYA ROAD, PROCEED TO STORMVOEL, PROCEED AND TURN LEFT INTO SOUTPAN ROAD, PROCEED TO BLOED STREET, OFFLOAD ONLY, TURN RIGHT INTO JERUSALEM STREET, PROCEED AND ENTER JERUSALEM TAXI RANK, OFFLOAD AND LOAD ALL THE WAY.

RETURN ROUTE:

FROM JERUSALEM TAXI RANK, LOAD, TURN RIGHT INTO BOOM STREET, PROCEED TO DR SALVAGE, PROCEED TO SOUTPAN ROAD, PROCEED AND TURN LEFT INTO SOUTPAN, PROCEED INTO MICHAEL BRINK, PROCEED TO STORMVOEL, PROCEED TO MASAKHANE ROAD, PROCEED AND TURN RIGHT INTO ZASM STREET, TURN RIGHT INTO MASAKHANE STREET, PROCEED AND ENTER DENNEBOOM TAXI RANK, OFFLOAD AND LOAD ALL THE WAY.

7.1.1.8. DENNEBOOM/MAMELODI EAST TAXI RANK (Origin), MARABASTAD VIA GEZINA/SOUTPAN/CHAMBELIN (Destination) - GPTSHMATA1903A3(1001MY1001IF00052051)FROM MAMELODI EAST TAXI RANK, LOAD, TURN LEFT INTO TSAMAYA ROAD, TURN RIGHT INTO CROSS ROAD, PROCEED INTO LEDWABA STREET, PROCEED INTO SIBANDA STREET, TURN RIGHT INTO TSAMAYA ROAD, PASS DENNEBOOM TAXI RANK, PROCEED TO STORMVEOL ROAD, PROCEED TO MICHAEL BRINK STREET, TURN LEFT INTO D.F. MALAN, TURN RIGHT INTO H.F VERWOED DRIVE, PROCEED AND TURN RIGHT INTO DR SALVAGE ROAD, PROCEED TURN LEFT INTO BLOED STREET, PROCEED TURN RIGHT INTO JERUSALEM STREET, PROCEED AND ENTER JERUSALEM TAXI RANK, OFFLOAD AND LOAD ALL THE WAY.

RETURN ROUTE:

FROM JERUSALEM TAXI RANK, LOAD, PROCEED TO BOOM STREET, PROCEED AND TURN LEFT INTO DR SALVAGE STREET, PROCEED AND TURN LEFT INTO VOORTREKKER ROAD, PROCEED TURN RIGHT INTO

FREDERIKA STREET, PROCEED AND TURN RIGHT INTO FRATES STREET, PROCEED AND TURN LEFT INTO MICHAEL BRINK, PROCEED TO STORMVOEL ROAD, PROCEED AND TURN RIGHT INTO MASAKHANE ROAD, PROCEED INTO TSAMAYA ROAD, TURN LEFT INTO SIBANDA STREET, TURN RIGHT INTO LEDWABA STREET, PROCEED INTO CROSS ROAD, PROCEED AND TURN LEFT INTO TSAMAYA ROAD, PROCEED AND ENTER MAMELODI EAST TAXI RANK, OFFLOAD AND ALL THE WAY.

7.1.1.9. DENNEBOOM/MAMELODI EAST TAXI RANK (Origin), MARABASTAD VIA GEZINA/SOUTPAN/CHAMBELIN (Destination) - GPTSHMATA1903A4(1001MY1001IF00052052)FROM MAMELODI EAST TAXI RANK, LOAD, TURN LEFT INTO TSAMAYA ROAD, TURN RIGHT INTO CROSS ROAD, PROCEED INTO LEDWABA STREET, PROCEED INTO SIBANDA STREET, TURN RIGHT INTO TSAMAYA ROAD, PASS DENNEBOOM TAXI RANK, PROCEED TO STORMVEOL ROAD, TURN LEFT INTO SOUTPAN ROAD, PROCEED TO DR SALVAGE ROAD, PROCEED STRAIGHT INTO BLOED STREET, OFFLOAD AND LOAD, PROCEED AND TURN RIGHT INTO JERUSALEM STREET, PROCEED AND ENTER MARABASTAD MAIN TAXI RANK, OFFLOAD AND LOAD.

RETURN USING SAME ROUTE

7.1.1.1 NELLMAPIUS TAXI RANK (Origin), MARABASTAD\JERUSELEM TAXI RANK (Destination) -GPTSHMATA1904(1000PO1001IF00052069)FROM NELLMAPIUS TOWNSHIP MAIN TAXI RANK, LOAD, PROCEED TO ALWYN STREET, TURN RIGHT INTO OLD PRETORIA STREET,TURN RIGHT INTO HANS STRYDOM, TURN RIGHT INTO N4 WEST,PROCEED TO PRETORIUS STREET, PROCEED AND TURN RIGHT INTO BOSMAN STREET,PROCEED TURN LEFT INTO BLOEDSTREET, PROCEED TURN RIGHT INTO JERUSALEM STREET, PROCEED AND ENTER JERUSALEM TAXI RANK, OFFLOAD AND LOAD.

RETURN ROUTE:

FROM JERUSALEM TAXI RANK, LOAD, PROCEED TO BOOM STREET, PROCEED AND TURN RIGHTY INTO ANDRIES STREET, PROCEED AND TUR NLEFT INTO SCHOEMAN STREET, PROCEED TO N2 EAST, PROCEED, TURN HANS STRYDOM STREET, PROCEED AND TURN LEFT INTO OLD PRETORIA ROAD, PROCEED AND TURN ALWYN STREET, PROCEED AND ENTER NELLMAPIUS TOWN, OFFLAOD AND LOAD ALL THE WAY.

7.1.1.1 NELLMAPIUS MAIN TAXI RANK (Origin), PRINSLOO TEMPORARY ALLOCATED TAXI RANK (Destination) -GPTSHMATA1905(1000PN1000LT00052070)FROM NELLMAPIUS MAIN TAXI RANK, LOAD, PROCEED TO ALWYN STREET, TURN RIGHT INTO OLD PRETORIA ROAD, PROCEED TO CHURCH STREET, PROCEED AND TUR NLEFT IJNTO PRINSLOO STREET, TURN RIGHT INTO PRETORIA STREET, PROCEED AND TURN RIGHT INTO VANDERWALT STREET, PROCEED TO BLOED TAXI RANK, OFFLOAD, PROCEED AND TURN RIGHT INTO BOOM STREET, PROCEED INTO PRINSLOO STREET, AND ENTER PRINSLOO STREET TEMPORARY RANK, OFFLOAD AND LOAD ALL THE WAY.

RETURN ROUTE:

FROM PRINSLOO STREET TEMPORARY TAXI RANK, LOAD, PROCEED AND TURN LEFT INTO CHURCH STREET, PROCEED TO OLD PRETORIA ROAD, PROCEED AND TURN LEFT INTO ALWYN STREET, AND ENTER NELLMAPIUS TAXI RANK, OFFLOAD AND LOAD ALL THE WAY.

7.1.1.1 NELLMAPIUS MAIN TAXI RANK (Origin), BOSMAN STATION TAXI RANK (Destination) -GPTSHMATA1906(1000PN10012J00052071)FROM NELLMAPIUS TAXI RANK, LOAD, PROCEED TO ALWYN STREET, TURN LEFT INTO LESEDI STREET, PROCEED TO OLD PRETORIA ROAD, TURN LEFT INTO SIMON VERMOTEN, PROCEED AND TURN RIGHT INTO N4, PROCEED TO PRETORIUS STREET, TURN LEFT INTO PAUL KRUGER STREET,TURN RIGHT INTO SCHIDING STREET,PROCEED TO BOSMAN STATION, OFFLOAD,

RETURN BY TURNING RIGHT INTO JACOB MAREE STREET, TURN RIGHT INTO SCHOEMAN STREET, BACK INTO N4 EAST, PROCEED TURN LEFT INTO SIMON VERMOTEN, PROCEED AND TURN RIGHT INTO OLD PRETORIA ROAD, PROCEED AND ENTER NELLMAPIUS TAXI RANK, OFFLOAD AND LOAD ALL THE WAY.

7.1.1.1 NELLMAPIUS MAIN TAXI RANK (Origin), PRETORIA BLOED STREET MAIN TAXI RANK (Destination) -GPTSHMATA1907(1000PN1001OL00052072)FROM NELLMIPIUS TAXI RANK, LOAD, PROCEED INTO ALWYN STREET, TURN RIGHT INTO OLD PRETORIA ROAD, PROCEED AND TURN LEFT INTO WATERMEYER ROAD, PROCEED AND TURN RIGHT INTO N4 WEST, PROCEED TO PRETORIA STREET, PROCEED AND TURN RIGHT INTO BEATRICE STREET, PROCEEDAND TURN LEFT INTO DR SALVAGE ROAD, PROCEED TO BLOED STREET, OFFLOAD AND LOAD ALL THE WAY.

RETURN ROUTE:

FROM BLOED STREET, LOAD, TURN RIGHT INTO BOOM STREET, PROCEED AND TURN RIGHT INTO PRINSLOO STREET, PROCEED AND TURN RIGHT INOT PRINSLOO STREET, PROCEED AND TURN LEFT INTO WATERMEYER ROAD, PROCEED AND TURN RIGHT INTO PRETORIA ROAD, PROCEED AND TURN LEFT INTO ALWYN STREET, PROCEED AND ENTER NELLMAPIUS TAXI RANK, OFFLOAD AND LOAD ALL THE WAY. 7.1.1.1 NELLMAPIUS MAIN TAXI RANK (Origin), PRETORIA BLOED STREET MAIN TAXI RANK (Destination) -GPTSHMATA1907A1(1000PN10010L00052073)FROM NELLMIPIUS TAXI RANK, LOAD, PROCEED ALWYN STREET, TURN RIGHT INTO OLD PRETORIA ROAD, PROCEED TRURN RIGHT INTO SILVERTON OAKLAND ROAD, PROCEED TO STORMVOEL ROAD, PROCEED TO MICHAEL BRINK ROAD, PROCEED AND TURN LEFT INTO H.F. VERWOED DRIVE, PROCEED AND TURN RIGHT INTO DOCTOR SAVAGE ROAD, PROCEDD TO BLOED STREET RANK OFFLOAD AND LOAD ALL THE WAY.

RETURN ROUTE:

FROM BLOED STREET TAXI RANK, TURN RIGHT INTO BOOM STREET, PROCEED TO DR SALVAGE ROAD, TURN LEFT INOT VOORTREKKER ROAD, PROCEED TURN RIGHT INTO FREDERIKA STREET, PROCEED AND TURN RIGHT INTO FRATES DRIVE, TURN LEFT INTO MICHAEL BRINK STREET, PROCEED TO STORMVOEL ROAD, PROCEED AND TURN RIGHT INTO SILVERTON AUCKLAND ROAD, PROCEED AND TURN RIGHT INTO PRETORIA ROAD, PROCEED AND TURN LEFT INTO ALWYN ROAD, PROCEED AND ENTER NELLMAPIUS TAXI RANK, OFFLOAD AND LOAD ALL THE WAY.

7.1.1.1 DENNEBOOM STATION MAIN TAXI RANK (Origin), BUFFERZONE/IKAGENG/PHOMOLONG/MAMELODI EXTENSION 6 TEMPORARY ALLOCATED TAXI RANK (Destination) -GPTSHMATA1908(1001MY1000GX00052074)FROM DENNEBOOM STATION MAIN TAXI RANK, LOAD, TURN RIGHT INTO TSAMAYA ROAD PROCEED INTO SERAPENG STREET, PASS MAMELODI DAY HOSPITAL PROCEED ,TURN LEFT INTO MOTIMALENYORA STREET, DROP OFF AND LOAD,PROCEED AND TURN RIGHT INTO POLOMETSI STREET, DROP OFF AND LOAD,TURN RIGHT INTO MOLOKOLOKO STREET DROP OFF AND LOAD ,PROCEED TURN RIGHT INTO HINTER LAND DRIVE,PROCEED AND PASS HANS STRYDOM ROAD, DROP OFF AND LOAD,PROCEED AND CHANGE INTO MOHWELERENG STREET PROCEED UP TO HANS STRYDOM ROAD DROP OFF AND LOAD.

RETURN BACK USING THE SAME ROUTES LOAD.

7.1.1.1 DENNEBOOM STATION MAIN TAXI RANK (Origin), SHELL GARAGE\PHOMOLONG\EXT 6 TEMPORARY ALLOCATED TAXI RANK (Destination) - GPTSHMATA1909(1001MY1000GX00052075)FROM DENNEBOOM STATION MAIN TAXI RANK, LOAD, TURN RIGHT INTO TSAMAYA ROAD PROCEED AND TURN RIGHT INTO HINTER LAND DRIVE PROCEED AND PASS HANS STRYDOM ROAD, DROP OFF AND LOAD,PROCEED AND CHANGE INTO MOHWELERENG STREET PROCEED UP TO HANS STRYDOM ROAD DROP OFF AND LOAD.

RETURN1:

FROM MAHWELERENG TURN LEFT INTO HANS STRYDOM ROAD, PROCEED TURN RIGHT INTO HINTER LAND DRIVE, PROCEED TURN LEFT INTO TSAMAYA ROAD PROCEED TURN LEFT INTO DENNEBOOM MAIN TAXI RANK, DROP OFF AND LOAD.

- 7.1.1.1 DENNEBOOM STATION MAIN TAXI RANK (Origin), LION BRIDGE\MOTIMALENYORA\EXT 4 TEMPORARY ALLOCATED TAXI RANK (Destination) - GPTSHMATA1910(1001MY1001MY00052076)FROM DENNEBOOM STATION MAIN TAXI RANK .TURN RIGHT INTO TSAMAYA ROAD PROCEED AND TURN RIGHT INTO PHIRI STREET PROCEED TURN LEFT INTO HINTER LAND DRIVE PROCEED AND TURN LEFT INTO BROADWAY DRIVE ,PROCEED AND JOIN PHATUDI STREET,PROCEED TURN LEFT INTO TSAMAYA ROAD ,PROCEED NAD TURN LEFT INTO THE DENNEBOOM MAIN TAXI RANK.DROP OFF AND LOAD.
- 7.1.1.1 DENNEBOOM STATION MAIN TAXI RANK (Origin), PHASE 5\RDP\LUSAKA\EXT1\EXT 5 TEMPORARY ALLOACTED TAXI RANK (Destination) - GPTSHMATA1911(1001MY1205RN00052079)FROM DENNEBOOM STATION MAIN TAXI RANK .TURN RIGHT INTO TSAMAYA ROAD PROCEED AND TURN RIGHT INTO SHILOBANE STREET DROP OFF AND LOAD,PROCEED TURN LEFT INTO HANS STRYDOM ROAD,PROCEED AND TURN RIGHT INTO HECTOR PIETERSON DRIVE DROP OFF AND LOAD.

RETURN BACK USING THE SAME ROUTES.

- 7.1.1.1 DENNEBOOM STATION MAIN TAXI RANK (Origin), MAHUBE\EXT10\EXT17 TEMPORARY ALLOCATED TAXI RANK (Destination) - GPTSHMATA1912(1001MY1000NP00052081)FROM DENNEBOOM STATION MAIN TAXI RANK .TURN RIGHT INTO TSAMAYA ROAD PROCEED AND TURN RIGHT INTO MALULEKE STREET, JOIN HANS STRYDOM,TURN LEFT IN TSAMAYA ROAD PROCEED AND TURN LEFT INTO DENNEBOOM STATION MAIN TAXI RANK.
- 7.1.1.2 DENNEBOOM STATION MAIN TAXI RANK (Origin), SANDS\MASEKO TEMPORARY ALLOCATED TAXI RANK (Destination) - GPTSHMATA1913(1001MY138EEQ00052086)FROM DENNEBOOM STATION MAIN TAXI RANK .TURN RIGHT INTO TSAMAYA ROAD PROCEED AND TURN LEFT INTO DR REBEIRO DRIVE, TURN RIGHT INTO SHABANGU STREET, AND PROCEED PASS MASEKO SHOPPING CENTRE, PROCEED AND JOIN TSOMO

STREET, TURN LEFT INTO SIBANDA STREET, DROP OFF AND LOAD PROCEED TO WATERKLOOF STREET.THEN JOIN TSAMAYA ROAD, DROP OFF AND LOAD, THE PROCEED TO DENNEBOOM STATION MAIN TAXI RANK,

RETURN BACK USING THE SAME ROUTES.

7.1.1.2 DENNEBOOM STATION MAIN TAXI RANK (Origin), SANDS\KUBONE TEMPORARY ALLOCATED TAXI RANK (Destination) - GPTSHMATA1914(1001MY138AP600052094)FROM DENNEBOOM STATION MAIN TAXI RANK .TURN LEFT INTO TSAMAYA ROAD ,TURN RIGHT INTO MAKHUBELA STREET,DROP OFF AND LOAD ,JOIN KUBONE STREET,PROCEED INTO H.M PITJE STREET,TURN LEFT INTO TSOMO STREET DROP OFF AND LOAD,PROCEED TO BALEBOGENG CENTRE,DROP OFF AND LOAD.

RETURN BACK USING THE SAME ROUTES.

7.1.1.2 DENNEBOOM STATION MAIN TAXI RANK (Origin), NEW ROAD\B3 TEMPORARY ALLOCATED TAXI RANK (Destination) - GPTSHMATA1915(1001MY13743Y00052095)FROM DENNEBOOM STATION MAIN TAXI RANK LOAD, TURN LEFT INTO TSAMAYA ROAD, TURN RIGHT INTO MAKHUBELA STREET, DROP OFF AND LOAD, TURN LEFT INTO SHABANGU STREET, DROP OFF AND LOAD, TURN RIGHT INTO SIBANDA STREET, DROP OFF AND LOAD, PROCEED AND TURN RIGHT INTO MASEHLE STREET, DROP OFF AND LOAD, TURN RIGHT INTO KUBONE STREET, DROP OFF AND LOAD,

RETURN

FROM KUBONE STREET, PROCEED INTO MAKHUBELA STREET, DROP OFF AND LOAD, PROCEED AND TURN LEFT INTO TSAMAYA ROAD, DROP OFF AND LOAD, TURN RIGHT INTO DENNEBOOM STATION MAIN TAXI RANK.DROP OFF AND LOAD.

7.1.1.2 DENNEBOOM/MAMELODI EAST TAXI RANK (Origin), WATERKLOOF VIA HYPERAMA (INFORMALTAXI RANK) (Destination) - GPTSHMATA1917(1001MY1205O400052097)FROM DENNEBOOM/MAMELODI EAST TAXI RANK LOAD, PROCEED INTO MASAKHANE ROAD, DROP OFF AND LOAD PROCEED AND JOIN WATLOO ROAD, DROP OFF AND LOAD, PROCEED AND JOIN WATER MEYER STREET, DROP OFF AND LOAD, TURN LEFT INTO GLENWOOD ROAD, DROP OFF AND LOAD PROCEED AND TURN RIGHT INTO INGERSOL ROAD DROP OFF AND LOAD, PROCEED AND JOIN LOIS AVENUE DROP OFF AND LOAD, PROCEED STRAIGHT AND TURN RIGHT INTO HYPERAMA SHOPPING CENTRE DROP OFF AND LOAD.

RETURN BACK THE SAME ROUTE TO DENNEBOOM/ MAMELODI EAST TAXI RANK DROP OFF AND LOAD.

7.1.1.2 DENNEBOOM/MAMELODI EAST TAXI RANK (Origin), WATERKLOOF VIA LYNWOOD ROAD (BROOKLYN SHOPPING CENTRE) (Destination) - GPTSHMATA1918(1001MY1205O400052098)FROM DENNEBOOM/MAMELODI EAST TAXI RANK LOAD, PROCEED INTO MASAKHANE ROAD, PROCEED AND JOIN WATLOO ROAD, PROCEED AND JOIN WATER MEYER ROAD DROP OFF AND LOAD, PROCEED AND JOIN WATER MEYER ROAD DROP OFF AND LOAD, PROCEED AND JOIN LYNBURG STREET DROP OFF AND LOAD, PROCEED AND TURN LEFT INTO GLENWOOD ROAD DROP OFF AND LOAD, TURN RIGHT INTO LYNWOOD ROAD DROP OFF AND LOAD, PROCEED STRAIGHT AND TURN LEFT INTO DUNCAN ROAD DROP OFF AND LOAD, TURN LEFT INTO CROWN STREET DROP OFF AND LOAD, PROCEED AND TURN RIGHT INTO BROOKLYN SHOPPING CENTRE DROP OFF AND LOAD.

RETURN BACK THE SAME ROUTE, DROP OFF AND LOAD.

7.1.1.2 DENNEBOOM/MAMELODI EAST TAXI RANK (Origin), ERASMUS KLOOF TAXI RANK (Destination) -GPTSHMATA1919(1001MY10011Q00052099)FROM DENNEBOOM/MAMELODI EAST TAXI RANK LOAD, PROCEED INTO MASAKHANE ROAD, TURN LEFT INTO SIMON VER MOOTEN ROAD DROP OFF AND LOAD, PROCEED STRAIGHT AND TURN LEFT INTO LYNWOOD ROAD DROP OFF AND LOAD, TURN RIGHT INTO HANS STRYDOM ROAD DROP OFF AND LOAD, PROCEED AND TURN LEFT INTO DELFY STREET DROP OFF AND LOAD, PROCEED AND TURN RIGHT INTO RUBEN STEIN ROAD DROP OFF AND LOAD, PROCEED STRAIGHT INTO ERASMUS KLOOF TAXI RANK DROP OFF AND LOAD.

RETURN BACK THE SAME ROUTE, AND DROPPING OFF AND LOAD.

7.1.1.2 DENNEBOOM/MAMELODI EAST TAXI RANK (Origin), SILVERLAKE TEMORARY ALLOCATED TAXI RANK (Destination) - GPTSHMATA1920(1001MY1000MM00052112)FROM DENNEBOOM/MAMELODI EAST TAXI RANK LOAD, PROCEED AND JOIN MASAKHANE ROAD, PROCEED AND JOIN SIMON VER MOOTEN ROAD DROP OFF AND LOAD, PROCEED AND TURN LEFT INTO LYNWOOD ROAD DROP OFF AND LOAD, PROCEED AND PASS HANSDRIJDOM ROAD, PROCEED STRAIGHT INTO SILVERLAKE TEMPORARY ALLOCATED TAXI RANK DROP OFF AND LOAD.

RETURN

FROM SILVERLAKE TEMPORARY ALLOCATED TAXI RANK LOAD, PROCEED AND JOIN LYNWOOD ROAD, PROCEED STRAIGHT AND TURN RIGHT INTO SIMON VER MOOTEN ROAD DROP OFF AND LOAD, PROCEED AND JOIN ZASAM STREET DROP OFF AND LOAD, PROCEED AND TURN RIGHT INTO MASAKHANE ROAD, PROCEED INTO DENNEBOOM/MAMELODI EAST TAXI RANK.

7.1.1.2 DENNEBOOM/MAMELODI EAST TAXI RANK (Origin), SILVERLAKE TEMORARY ALLOCATED TAXI RANK (Destination) - GPTSHMATA1920A1(1001MY1000MM00052113)FROM DENNEBOOM/MAMELODI EAST TAXI RANK LOAD, PROCEED INTO MASAKHANE ROAD, PROCEED AND JOIN SIMON VER MOOTEN ROAD DROP OFF AND LOAD, PROCEED AND TURN LEFT INTO OLD PRETORIA ROAD DROP OFF AND LOAD, PROCEED AND TURN RIGHT INTO LIBERTAS ROAD DROP OFF AND LOAD, PROCEED AND TURN LEFT INTO STELLENBERG ROAD DROP OFF AND LOAD, PROCEED AND PASS HANSDRIJDOM ROAD, PROCEED INTO TRADE CENTRE DROP OFF AND LOAD.

RETURN BACK THE SAME ROUTE, DROP OFF AND LOAD.

7.1.1.2 DENNEBOOM/MAMELODI EAST TAXI RANK (Origin), CONSTANTIA PARK TEMPORARY ALLOCATED TAXI RANK (Destination) - GPTSHMATA1921(1001MY1205OE00052114)FROM DENNEBOOM/MAMELODI EAST TAXI RANK LOAD, PROCEED AND JOIN MASAKHANE ROAD, PROCEED AND JOIN SIMON VER MOOTEN ROAD DROP OFF AND LOAD, PROCEED AND TURN RIGHT INTO LYNWOOD ROAD DROP OFF AND LOAD, PROCEED AND TURN LEFT INTO GENERAL LOUIS BOTHA AVENUE DROP OFF AND LOAD, PROCEED STRAIGHT AND TURN LEFT INTO ATTER BURY ROAD DROP OFF AND LOAD, PROCEED TURN RIGHT INTO WINDSOR DRIVE DROP OFF AND LOAD, PROCEED AND TURN RIGHT INTO JAQUELINE STREET DROP OFF AND LOAD, PROCEED TURN LEFT INTO SERENE STREET DROP OFF AND LOAD, PROCEED AND TURN LEFT INTO SERENE STREET DROP OFF AND LOAD, PROCEED AND TURN LEFT INTO ISIE SMUTS STREET DROP OFF AND LOAD, PROCEED AND TURN LEFT INTO DUVERNOY STREET DROP OFF AND LOAD, PROCEED STRAIGHT INTO CONSTANTIA PARK TEMPORARY ALLOCATED TAXI RANK DROP OFF AND LOAD.

RETURN BACK THE SAME ROUTE, DROP OFF AND LOAD.

7.1.1.2 DENNEBOOM/MAMELODI EAST TAXI RANK (Origin), ELARDUSPARK VIA MORELETA PARK TEMPORARY ALLOCATED TAXI RANK (Destination) - GPTSHMATA1922(1001MY1205MT00052115)FROM DENNEBOOM/MAMELODI EAST TAXI RANK LOAD, PROCEED AND JOIN MASAKHANE ROAD, PROCEED AND JOIN WATLOO ROAD, PROCEED AND JOIN WATER MEYER STREET DROP OFF AND LOAD, PROCEED AND TURN RIGHT INTO CUSSONIA STREET DROP OFF AND LOAD, PROCEED AND TURN LEFT INTO MEIRING NAUDE STREET DROP OFF AND LOAD, PROCEED AND CROSS LYNWOOD ROAD, PROCEED STRAIGHT INTO N1 SOUTH, PROCEED STRIAGHT AND TURN LEFT INTO DELMAS OFF RAMP, TURN RIGHT INTO ELARDUS PARK SHOPPING CENTRE DROP OFF AND LOAD.

RETURN BACK THE SAME ROUTE, DROP OFF AND LOAD.

7.1.1.3 DENNEBOOM/MAMELODI EAST TAXI RANK (Origin), WOODLOANDS/MORELETA EAST TEMPORARY ALLOCATED TAXI RANK (Destination) - GPTSHMATA1923(1001MY1205MW00052116)FROM DENNEBOOM/MAMELODI EAST TAXI RANK LOAD, PROCEED AND JOIN MASAKHANE ROAD, TURN LEFT INTO SIMON VER MOOTEN ROAD DROP OFF AND LOAD, PROCEED AND TURN LEFT INTO OLD PRETORIA ROAD DROP OFF AND LOAD, PROCEED TURN RIGHT INTO LIBERTAS ROAD DROP OFF AND LOAD, PROCEED TURN LEFT INTO STELLENBERG AVENUE DROP OFF AND LOAD, PROCEED AND TURN RIGHT INTO HANS STRYDOM ROAD DROP OFF AND LOAD, PROCEED AND TURN LEFT INTO OLYMPUS DRIVE DROP OFF AND LOAD, PROCEED AND JOIN DEVILLE BOIS MARVIL DRIVE DROP OFF AND LOAD, PROCEED AND PROSEED AND TURN LEFT INTO BOULEVARD AND GOLF COURT DROP OFF AND LOAD, PROCEED STRAIGHT UPTO OLIVEWOOD CENTRE DROP OFF AND LOAD, PROCEED STRAIGHT UPTO ELARDUS PARK SHOPPING CENTRE DROP OFF AND LOAD.

RETURN BACK THE SAME ROUTE, DROP OFF AND LOAD.

7.1.1.3 DENNEBOOM/MAMELODI EAST TAXI RANK (Origin), ONBEKEND/WELBEKEND TEMPORARY ALLOCATED TAXI RANK (Destination) - GPTSHMATA1924(1001MY1205UD00052118)FROM DENNEBOOM/MAMELODI EAST TAXI RANK LOAD, PROCEED AND JOIN MASAKHANE ROAD, PROCEED AND JOIN SIMON VER MOOTEN ROAD DROP OFF AND LOAD, PROCEED AND TURN LEFT INTO LYWOOD ROAD DROP OFF AND LOAD, PROCEED AND TURN RIGHT INTO HANS STRYDOM ROAD DROP OFF AND LOAD, PROCEED AND TURN LEFT INTO GARSFONTEIN ROAD DROP OFF AND LOAD, PROCEED AND PASS PRETORIA EAST HOSPITAL DROP OFF AND LOAD, PASS WOODLANDS BOULEVARD, MOOIKLOOF, RIETFONTIEN, GROOTFONTEIN, TIERPOORT, PROCEED AND TURN LEFT INTO R25 TO BRONKHORSPRUIT, PROCEED AND TURN LEFT INTO M6(LYNWOOD ROAD) DROP OFF AND LOAD.

RETURN BACK THE SAME ROUTE, DROP OFF AND LOAD.

7.1.1.3 DENNEBOOM/MAMELODI EAST TAXI RANK (Origin), BROOKLYN TAXI RANK (Destination) -GPTSHMATA1925(1001MY1000L300052119)FROM DENNEBOOM/MAMELODI EAST TAXI RANK LOAD, PROCEED

AND JOIN MASAKHANE ROAD, PROCEED AND JOIN SIMON VER MOOTEN ROAD DROP OFF AND LOAD, PROCEED AND TURN RIGHT INTO N4, TO PRETORIA, PROCEED AND TURN LEFT INTO GORDON ROAD DROP OFF AND LOAD, PROCEED AND JOIN DUNCAN ROAD DROP OFF AND LOAD, PROCEED UPTO BROOKLYN SHOPPING CENTRE TAXI RANK DROP OFF AND LOAD.

RETURN ROUTE:

FROM BROOKLYN SHOPPING CENTRE TAXI RANK LOAD, PROCEED INTO DUNCAN STREET, PROCEED AND TURN RIGHT INTO LYNWOOD ROAD DROP OFF AND LOAD, PROCEED AND TURN LEFT INTO LYNBURN ROAD DROP OFF AND LOAD, PROCEED TURN RIGHT INTO WATER MEYER STREET DROP OFF AND LOAD, PROCEED AND JOIN WATLOO ROAD, TURN LEFT INTO ZASM ROAD, PROCEED STRAIGHT INTO DENNEBOOM/MAMELODI EAST TAXI RANK.

7.1.1.3 DENNEBOOM/MAMELODI EAST TAXI RANK (Origin), CENTURION TAXI RANK (Destination) -

GPTSHMATA1926(1001MY1001KT00052120) FROM DENNEBOOM/MAMELODI EAST MAIN TAXI RANK, LOAD, PROCEED INTO MASAKHANE ROAD, PROCEED INTO WATLOO ROAD, PROCEED INTO WATERMEYER ROAD, PROCEED AND TURN RIGHT INTO N4 WEST, PROCEED ANDD TURN LEFT INTO N1 SOUTH, PROCEED AND OFFRAMP LEFT INTO JOHN VOSTER DRIVE, PROCEED AND TURN RIGHT INTO LENCHEN AVENUE, TURN LEFT INTO SOUTH STREET, TURN LEFT INTO CENTURION MAIN TAXI RANK, OFFLOAD AND LOAD.

RETURN TRIP.

FROM CENTURION MAIN TAXI RANK, LOAD, TURN RIGHT INTO SOUTH STREET, PROCEED AND TURN RIGHT INTO HEUEEL STREET, PROCEED AND TURN LEFT INTO JOHN VOSTER DRIVE, PROCEED AND TURN LEFT INTO N1 NORTH, PROCEED AND TURN LEFT INTO N4 EAST, PROCEED AND TURN LEFT INTO WATERMEYER ROAD, PROCEED AINTO WATLOO ROAD, TURN LEFT INTO ZASM STREET, PROCEED AND TURN RIGHT INTO MASAKHANE ROAD, PROCEED AND ENTER DENNEBOOM STATION MAIN TAXI RANK, OFFLOAD AND LOAD,

7.1.1.3 DENNEBOOM/MAMELODI EAST TAXI RANK (Origin), MIDRAND/ALEXANDRA/SANDTON CITY (Destination) -GPTSHMATA1927(1001MY1001KO10052121)FROM DENNEBOOM/MAMELODI EAST MAIN TAXI RANK, LOAD, PROCEED INTO MASAKHANE ROAD, PROCEED INTO WATLOO ROAD, PROCEED STRAIGHT INTO WATERMEYER ROAD, PROCEED AND TURN RIGHT INTO N4 WEST, PROCEED AND TURN LEFT N1 SOUTH, PROCEED AND PASS CENTURION, PROCEED TURN LEFT INTO OLD JOHANNESBURG ROAD, PROCEED AND TURN RIGHT INTO BRAKFONTEIN ROAD, PROCEED AND TURN LEFT INTO OLD JOHANNESBURG ROAD. PROCEED AND TURN RIGHT INTO R562 WEST, TURN LEFT INTO NOORDWYK LEYER ROAD, PLROCEED AND TURN LEFT INTO VODACOM BOULEVARD, OFFLOAD ONLY, TURN BACK INTO BOULEVARD ROAD, PROCEED AND TURN LEFT INTO NOORDWYK LEYER ROAD, PROCEED AND TURN LEFT INTO NEW ROAD AVENUE PROCEED AND TURN RIGHT INTO OLD PRETORIA MAIN ROAD, PROCEED AND TURN LEFT INTO SUID STREET, PROCEED INTO MIDRAND TAXI RANK, OFFLOAD ONLY, TURN RIGHT INTO SUID STREET, TURN LEFT INTO OLD PRETORIA MAIN ROAD, PROCEED AND TURN RIGHT INTO ALLENDALE ROAD, TURN LEFT MI SOUTH, PROCEED AND OFFRAMP LEFT INTO WOODMEAD ROAD, PROCEED AND TURN LEFT INTO WOODMEAD DRIVE, PROCEED AND TURN RIGHT INTO PRETORIA MAIN ROAD, PROCEED AND TURN LEFT INTO WATT AVENUE, PROCEED AND TURN LEFT INTO THIRD AVENUE, PROCEED INTO ALEXANDER MAIN TAXI RANK, OFFLOAD ONLY, PROCEED AND TURN RIGHT INTO THIRD AVENUE, PROCEED AND TURN LEFT INTO OLD PRETORIA MAIN ROAD, PROCEED AND TURN RIGHT INTO M85 (ARTRIGHT DRIVE), PROCEED AND TURN LEFT INTO KATHERINE AVENUE, TURN RIGHT SANDTON CITY MAIN TAXI RANK, OFFLOAD AND LOAD.

RETURN BACK USING SAME ROUTE.

7.1.1.3 DENNEBOOM/MAMELODI EAST TAXI RANK (Origin), HAMMANSKRAAL/KOPANONG MAIN TAXI RANK (Destination) - GPTSHMATA1928(1001MY1001N100052122)FROM DENNEBOOM STATION MAIN TAXI RANK, LOAD, TURN LEFT INTO TSAMAYA ROAD, PROCEED STRAIGHT INTO STORMVOEL STREET, PROCEED AND TURN RIGHT INTO N1 NORTH, PROCEED TURN LEFT AT WALLMANSTHAL OFF RAMP, TURN RIGHT INTO R101 NORTH, PROCEED AND CROSS DOUGLAS ROAD, PROCEED AND TURN LEFT INTO HAMMANSKRAAL/KOPANONG MAIN TAXI RANK.

FROM HAMMANSKRAAL KOPANONG MAIN TAXI RANK, LOAD, TURN RIGHT INTO HERMAN STREET, TURN RIGHT INTO R101, TURN LEFT TOWARDS WALLMANSTHAL ROAD, PROCEED AND TURN RIGHT INTO N1 SOUTH, PROCEED AND TURN LEFT INTO STORMVOEL/MAMELODI OFF RAMP, PROCEED AND TURN LEFT STORMVOEL ROAD, PROCEED AND TURN RIGHT INTO MASAKHANE ROAD, TURN RIGHT INTO ZASM STREET, PROCEE INTO DENNEBOOM MAIN TAXI RANK. OFFLOAD AND LOAD

7.1.1.3 DENNEBOOM STATION MAIN TAXI RANK (Origin), EKANGALA TEMPORARY ALLOCATED TAXI RANK (Destination)

- GPTSHMATA1929(1001MY1201D410052123)FROM DENNEBOOM STATION LOAD, TURN RIGHT INTO TSAMAYA ROAD, PROCEED AND TURN LEFT INTO BAVIAAN ROAD,PROCEED AND RIGHT INTO CULLINAN ROAD, PROCEED AND PASS CULLINAN SHOPPING CENTRE, PROCEED AND TURN LEFT INTO BRONKORSPRUIT ROAD, PROCEED AND TURN RIGHT INTO EKANGALA TAXI RANK, OFFLOAD AND LOAD.

RETURN SAME ROUTE

7.1.1.3 DENNEBOOM/MAMELODI EAST TAXI RANK (Origin), WONDERBOOM STATION/WONDERPARK/ROSSLYN (Destination) - GPTSHMATA1931(1001MY1000N800052124)FROM DENNEBOOM/MAMELODI EAST TAXI RANK LOAD, INTO TSAMAYA ROAD PROCEED AND JOIN STORMVOEL PROCEED TURN RIGHT INTO N1 TO PIETERSBURG PROCEED TURN LEFT INTO ZAMBESI DRIVE PROCEED PASS KOLONADE, SINOVILLE PROCEED AND TURN RIGHT INTO LAVENDER ROAD, TURN LEFT INTO ONDERSTEPOORT ROAD TURN LEFT INTO M1 TO PRETORIA PROCEED UPTO WONDERBOOM STATION DROP OFF AND LOAD, TURN RIGHT INTO RACHEL DE BEER STREET PROCEED PASS THERESA PARK DROP OFF, PROCEED ON RACHEL DE BEER, PROCEED AND JOIN BRITS ROAD, CROSS OVER (R80) MABOPANE HIGHWAY TURN RIGHT INTO HEINRICH AVENUE TURN RIGHT INTO WONDERPARK SHOPPING CENTRE DROP OFF AND LOAD, FROM WONDERPARK SHOPPING CENTRE TURN LEFT INTO HEINRICH AVENUE TURN LEFT INTO BRITS ROAD PROCEED AND TURN LEFT INTO R80 MABOPANE HIGHWAY PROCEED UNTIL AT ROSSLYN OFF RAMP TURN LEFT INTO BRITS ROAD PROCEED AND JOIN ROSSLYN ROAD INTO ROSSLYN SHOPPING CENTRE DROP OFF AND LOAD,

RETURN BACK SAME ROUTE TO WONDERBOOM STATION, TURN RIGHT INTO ONDERSTEPOORT ROAD PROCEED AND TURN RIGHT INTO LAVENDER ROAD PROCEED AND TURN LEFT INTO ZAMBESI ROAD PROCEED, PASS SINOVILLE, PASS KOLONADE PROCEED AND TURN RIGHT INTO N1 SOUTH PROCEED AND TURN LEFT INTO STORNVOEL / MAMELODI OFF RAMP PROCEED AND TURN LEFT STORMVOEL ROAD TURN RIGHT INTO MASAKHANE ROAD TURN RIGHT INTO ZASM STREET, TURN RIGHT INTO DENNEBOOM STATION DROP OFF.

7.1.1.3 DENNEBOOM/MAMELODI EAST TAXI RANK (Origin), WONDERBOOM STATION/WONDERPARK/ROSSLYN (Destination) - GPTSHMATA1931A1(1001MY1000N900052125)FROM DENNEBOOM/MAMELODI EAST TAXI RANK LOAD, INTO TSAMAYA ROAD PROCEED AND JOIN STORMVOEL PROCEED TURN RIGHT INTO N1 TO PIETERSBURG PROCEED TURN LEFT INTO ZAMBESI DRIVE PROCEED PASS KOLONADE, SINOVILLE PROCEED AND TURN RIGHT INTO LAVENDER ROAD, TURN LEFT INTO ONDERSTEPOORT, PROCEED AND PASS AKASIA, PROCEED AND JOIN BRITS ROAD PROCEED AND JOIN ROSSELYN ROAD, PROCEED STRAIGHT INTO ROSSLYN TAXI RANK DROP OFF AND LOAD.

RETURN BACK THE SAME ROUTE. DROP OFF AND LOAD.

7.1.1.3 DENNEBOOM/MAMELODI EAST TAXI RANK (Origin), TEMBISA OAKMOOR TAXI RANK (Destination) -GPTSHMATA1932(1001MY1001MK10052126)FROM DENNEBOOM/MAMELODI EAST TAXI RANK LOAD, PROCEED AND JOIN MASAKHANE ROAD, PROCEED AND JOIN WATLOO ROAD, PROCEED AND JOIN WATER MEYER ROAD, TURN RIGHT INTO N4 WEST, PROCEED AND TURN LEFT INTO N1 SOUTH, PROCEED TURN LEFT INTO JAN SMUTS OFF RAMP (R21) PROCEED AND TURN LEFT INTO OLIFANTSFONTEIN OFF RAMP, TURN RIGHT OLD KEMPTON PARK ROAD DROP OFF, PROCEED STRAIGHT AND TURN LEFT INTO OLD KEMPTON PARK DROP OFF ROAD, TURN RIGHT INTO TEMBISA SOUTH ROAD DROP OFF, PROCEED AND TURN LEFT INTO BRIAN MAZIBUKO STREET DROP OFF, PROCEED STRAIGHT INTO TEMBISA OAKMOOR TAXI RANK DROP OFF AND LOAD.

RETURN BACK THE SAME ROUTE.

7.1.1.4 DENNEBOOM/MAMELODI EAST TAXI RANK (Origin), TEMBISA OAKMOOR TAXI RANK (Destination) -GPTSHMATA1932A1(1001MY1001MK10052127)FROM DENNEBOOM/MAMELODI EAST TAXI RANK LOAD, PROCEED AND JOIN MASAKHANE ROAD, PROCEED AND JOIN WATLOO ROAD, PROCEED AND JOIN WATER MEYER ROAD, TURN RIGHT INTO N4 WEST, PROCEED AND TURN LEFT INTO N1 SOUTH, PROCEED TURN LEFT INTO BOTHA AVENUE, DROP OFF AT IRENE STATION, PROCEED AND JOIN IRENE ROAD, PROCEED STRAIGHT UNTIL AT OLIFANTS FONTEIN ROAD DROP OFF, PROCEED AND PASS TEMBISA HOSPITAL DROP OFF, PROCEED AND JOIN BRIAN MAZIBUKO STREET, PROCEED STRAIGHT INTO TEMBISA OAKMOOR TAXI RANK DROP OFF AND LOAD.

RETURN BACK THE SAME ROUTE.

7.1.1.4 DENNEBOOM/MAMELODI EAST TAXI RANK (Origin), Cullinan (Oak Ave & R513) (Destination) -GPTSH(MATA)1930(1001QA1000Q210120460)FROM DENNEBOOM/ MAMELODI EAST TAXI RANK LOAD, TURN RIGHT INTO TSAMAYA ROAD, PROCEED AND TURN LEFT INTO BAVIAAN ROAD, PROCEED AND RIGHT INTO CULLINAN ROAD, PROCEED STRAIGHT INTO CULLINAN SHOPPING CENTRE DROP OFF AND LOAD,AND

RETURN BACK SAME ROUTE TO DENNEBOOM /MAMELODI EAST TAXI RANK.

7.1.1.4 DENNEBOOM STATION MAIN TAXI RANK (Origin), DENNILTON MAIN TAXI RANK* (Destination) -GPSTH(MATA)1933 (1001MY10020G00170533)FROM DENNEBOOM/ MAMELODI EAST TAXI RANK LOAD, TURN RIGHT INTO TSAMAYA ROAD, PROCEED AND TURN LEFT INTO BAVIAAN ROAD, PROCEED STRAIGHT AND JOIN MOLOTO, PROCEED AND PASS MOLOTO VILLAGE, PROCEED AND TURN LEFT INTO KWAMHLANGA TAXI RANK, OFF LOAD AND RETURN BACK TO MOLOTO ROAD, PROCEED AND TURN RIGHT INTO DENNILTON ROAD, PROCEED AND OFFF LOAD AT MOTHETSI SHOPPING CENTER, PHILADELPHIA HOSPITAL, TURN RIGHT INTO VERINA ROAD, TURN LEFT INTO DENNILTON TAXI RANK, OFFLOAD AND LOAD.

RETURN BACK SAME ROUTE TO DENNEBOOM /MAMELODI EAST TAXI RANK.

- 7.1.1.4 DENNEBOOM STATION MAIN TAXI RANK (Origin), Gapamadi (Greater Groblersdal Rural) (Destination) -GPSTH(MATA)1934 (1001MY52096L10170534)DENNEBOOM /MAMELODI EAST TAXI RANK. GA-GAPANE MAIN TAXI RANK FROM DENNEBOOM/MAMELODI EAST TAXI RANK, LOAD, TURN LEFT INTO TSAMAYA ROAD, PROCEED STRAIGHT AND JOIN STORMVOEL ROAD, TURN RIGHT INTO N1 NORTH, OFFRAMP INTO TZANEEN ROAD, PROCEED AND PASS PIETERSBURG, TURN RIGHT INTO SOLOMON DALE ROAD, PROCEED AND PASS MOEKETSI RAILWAY STATION, JOIN DUIWELKLOOF ROAD, TURN LEFT INTO MODJADJI DRIVE , TURN LEFT INTO GA-KGAPANE MAIN TAXI RANK. OFF-LOAD AND LOAD. RETURN BACK SAME ROUTE TO DENNEBOOM /MAMELODI EAST TAXI RANK.
- 7.1.1.4 DENNEBOOM\MAMELODI MAIN TAXI RANK (Origin), CENTURION TAXI RANK (Destination) -GPTSH(MATA)1935(1001P91001KT00170561)ALTERNATIVE: From N1 turn left into Rigel Avenue, turn right into Rigel Avenue proceed straight and turn left into Nepture street proceed and turn left into Orion street and turn right into Muskejaad street proceed turn right into Cliff street proceed into Skilpal street proceed and turn left into Elephant street proceed and turn left into Cliff street.

Proceed and off rand into Delmas Road turn right into Hans strydom proceed and join M10 Sunderland Ridge turn left into Kruger Avenue turn right into Hofmeyer turn left into Botha Avenue proceed and turn right into M19 Cantonment Road.

Proceed and join Rabie proceed and turn left into Jean Avenue proceed and turn right into Hendrick Verwoed Avenue. Proceed and turn left into Embarkment road proceed and turn right into Gordon Hood and turn left into Heuwel Avenue proceed and turn right into Mike Crawford street proceed into Centurion taxi rank. RETURN ROUTE FROM CENTURION TO MAMELODI

Nellmapius to John Voster

From Centurion main taxi rank proceed and turn right into South street proceed and turn right into Heuwel street proceed and turn left into John Voster proceed and turn left into Nellmapius road proceed straight pass R21 proceed and turn left into Delmas Road proceed and turn right into N1 north proceed and join N4 proceed and turn left into Water Meyer proceed and join Watloo Road proceed and turn right into Tsamaya Road, proceed and turn right into Denneboom main taxi rank.

 7.1.1.4 Silverton (Old Pretoria Rd) (Origin), EASTLYN PLAZA MAIN TAXI RANK (Destination) -GPTSH(MATA)1936(1000PH1001TZ00170565)From Silverton station on Moreleta street proceed straight towards west turn right into Dykor street proceed straight, turn left into Stormvoel street proceed straight turn right into Malgas road and turn left into East Lynn taxi rank. Drop off and load all the way.
 B. From Silverton station on Moreleta street towards west proceed straight turn right into Cresswell street proceed turn

left into koedoespoort street proceed straight into Baviaanspoort road and turn left into Malgas street and turn left into East Lynn taxi tank. Drop off and load all the way.

7.1.1.4 Silverton (Old Pretoria Rd) (Origin), Silverton (Old Pretoria Rd) (Destination) -

GPTSH(MATA)1937(1000PH1000PH00170570)FROM SILVERTON RAILWAY STATION TO AROUND SILVERTON AREA

From Silverton station on Moreleta street towards west proceed straight turn left into Cresswell street proceed turn right into Pretoria Road proceed straight turn left into Cussonia street proceed straight turn left into Onida street proceed join Fakkel street proceed straight turn left into Moreleta street to Silverton station load and off load. Drop off and load all the way.

B. From Silverton station on Moreleta street toward west into Dykor street proceed straight turn left into Pretoria street proceed and turn right into Fakkel street proceed and turn left into President street proceed straight turn left into Van wyk street proceed straight turn left into Jansmyn street proceed and turn right into Fountain street proceed turn left into Moreleta street. Proceed up to Silverton station informal taxi rank, drop off and load all the way.

7.1.1.4 DENNEBOOM\MAMELODI MAIN TAXI RANK (Origin), DE LA REY (Lyttleton Manor) (Destination) -

GPTSH(MATA)1938(1001P91372YD00170574)ALTERNATIVE

From Denneboom – Simon Ver Mooten turn left proceed – drop and load on corner Hans Strydom (M10) and R104 (Bronkhorstpruit) proceed straight drop and load into Mooiplaas A.H. proceed into Pienaarspoort A.H. area drop and load proceed and turn right on R515 (R25) Kempton park.

Proceed into Bapsfontein A.H. Road. Proceed drop & load in Donkerhoek A.H. area proceed drop/load in Boschkop A.H. area proceed drop/load in Kanana informal settlement area.

Proceed and turn left into R25 drop/load on Rietfontein A.H. area proceed drop/load in Dorstfontein A.H. area proceed drop/load in Vaalbank A.H. area. Proceed and turn left into Dela Ray street proceed turn right into Lamhan street informal

taxi rank.

Return the same route drop off and load all the way.

RETURN ROUTE

From Onbekend informal taxi rank proceed straight on R25 Bronkhorstpruit Road proceed and pass corner M6 and R25 informal taxi rank proceed on R25 north and turn left into R515 (R25) proceed and turn left into R104 proceed and turn right into Hans Strydom proceed into Mamelodi East taxi rank drop off and load all the way.

7.1.1.4 DENNEBOOM/MAMELODI EAST TAXI RANK (Origin), SOSHANGUVE (SOSHANGUVE) (Destination) -GPTSH(MATA)1936A(1001QA1000MW00170899)From Denneboom Taxi Rank in Mamelodi via Stormvoel Road into N1 High way join to Bakwena Platinum Road- join Mabopane High Way (R80) – join Commissioner Street- proceed and turn right into Buitekant Street – proceed and turn left into Rietgat Taxi Rank and back to Mamelodi using the same route off loading only.

From Rietgat Taxi rank in Soshanguve- turn right into Buitekant Street- proceed into Commissioner Street – join Mabopane High Way (R80) join Bakwena Platinum Road join N1 High Way into Stormvoel Road turn right into Denneboom Taxi rank off loading only and return back to Soshanguve using the same route. ALTERNATIVE ROUTE

From Denneboom Taxi Rank in Mamelodi turn left into Stormvoel road, proceed with Stormvoel road, turn right into N1 Pietersburg High Way proceed and turn left into Walmanstal R163 road proceed and turn right into Hammanskraal R101 road, turn right into Rooival R101 road proceed and turn right into Soutpans M35 road, proceed and turn left into Soshanguve road and turn right into Commissioner road proceed and turn right into Buitekant Street proceed and turn left into Rietgat Taxi Rank in Soshanguve and return using the same route(back to denneboom taxi rank) in Mamelodi.

7.1.1.4 MAMELODI EAST TEMPORARY ALLOCATED TAXI RANK (Origin), ROSSLYN MAIN TAXI RANK (Destination) -GPTSH(MATA)1931A1(10024D1001Q600170903)From Mamelodi East informal Taxi Rank join Baviaan Road proceed and turn left into Zambezi/ cullinan Road proceed, drop and load at Baviaanspoort, kameeldrift, Zambezi Shopping mall, kolonade, Sinoville proceed and turn right into Lavender road, turn left into Onderstepoort, proceed and pass Akasia proceed and join Brits Road proceed and join Rosslyn road proceed and turn left into Rosslyn Shopping Centre proceed and turn left into Rosslyn Taxi Rank drop and load all the way.

1) AOGPGP0120818 2) Gabriel Norman Ntutu Matlou	3) 1571 Block X, Mabopane, Mabopane, 0190 Mabopane
0 7011255957086	Winterveldt Klipgat Taxi Association
4) not available New OL	5) 1 x 15 (Seating)
6)	Gazette Number: GPGTSHW816 (13 Dec 2016)

7.1.) Proposed List of Routes

- 7.1.1.) Minibus taxi-type service
- 7.1.1.1. Mabopane railway Station Taxi Rank(Brits) (Origin), Bloed Street Taxi Rank(Pretoria) (Destination) -BRCNWMAWIKTA08(6000ZC10010010047802)From various parts of Winterveldt and Mabopane through Sun Valley,M17 into Ruth First into R80 Mabopane Highway, join Wellem street ,Claremont street to Moot street, DF Malan street, Schubart street,Vermeulen street,DU Toit street,Beatrix street,Bloed street to Bloed street taxi rank and back. ALTENATIVE 1

From Mabopane to Pretoria through Sun valley,M17 into Ruth First join Bremmer street into Wellem street connecting Claremont street to Moot street,DF Malan street into Bloed street to Bloed street taxi rank and back. ALTERNATIVE 2

From Mabopane through Onderstepoort, Pretoria North into DF Malan, Boom street, Andries street, Du Toit street into Bloed street to Bloed street taxi rank.

ALTERNATIVE 3

From Mabopane through Onderstepoort into DF Malan, Boom street, PAUL kruger street, Andries street, Du Toit street into Bloed street taxi rank and back.

ALTERNATIVE 4

Mabopane railway station taxi rank through M17, Ruth First turn right into Mabopane highway,turn left into N4 through N1 turn left into Atterbury turn left Menlyn Shopping Centre.

From Mabopane railway station rank through Sun Valley,M17,Ruth First turn right to Mabopane Highway, turn left into Witbank highway N4,N1,turn into Lyn East turn off into Stormvoel street,Denneboon railway station to Mamelodi and back.

7.1.1.2. Mabopane railway Station Taxi Rank(Brits) (Origin), Brits Taxi Rank (Destination) -BRCNWMAWIKTA06(6000ZC6000Z800047428)From Mabopane Railway Station taxi rank through M17 Turn left into Rosslyn road turn right into Brits road to Brits taxi Rank.

ALTERNATIVE ROUTE

From Mabopane Railway station through Morula Sun, Hebron, Ga Rankuwa, through Zone 16, Ramogodi turn right into Brits road to Brits Taxi rank and back.

7.1.1.3. Mabopane railway Station Taxi Rank(Brits) (Origin), Klipgat (Brits Rural) (Destination) -BRCNWMAWIKTA03(6000ZC62062N00047261)From Mabopane railway station taxi rank through Odi prison to Klipgat and back.

ALTERNATIVE

From Mabopane railway station taxi rank through Ipeleng Multipurpose Centre, Morula Sun turn right to Odi hospital to Klipgat and back.

7.1.1.4. Mabopane railway Station Taxi Rank(Brits) (Origin), Winterveld (Destination) -BRCNEMAWIKTA02(6000ZC1100MW10047258)From Mabopane Railway Station Taxi Rank through Makgatho,Flats,Nkuna,Checkers to Makaunyane and back.

ALTERNATIVE 1

From Mabopane railway taxi rank through Manamelong School, Pinkies, Seloane, Mabitsela, Phalama, slovo and back.

ALTERNATIVE 2

From Mabopane ailway station taxi rank through Jakalas, Maloka, Nonyane and back

ALTERNATIVE 3

From Mabopane railway taxi rank through Cosmos,Boekenhout office,turn right at Anglican church straight toWinterveldt,Beirut,Slovo,Lebanon,Block U through Malatlheng to Terminus and back.

7.1.1.5. Mabopane railway Station Taxi Rank(Brits) (Origin), Ga-Rankuwa NU (Brits Rural) (Destination) -BRCNWMAWIKTA01(6000ZC6201FP00047255) From Mabopane railway station taxi rank through Winterveld at Ipeleng,turn left into Mangope highway to Zone Morula Sun,Hebron, Zone 16,Ramogodi,Zone 1 to George Mokhari hospital and back.

ALTERNATIVE 1

From Mabopane railway station taxi rank through Odi prison,Extention U,oDI hospital turn right into Hebron road, Zone 15,Garankuwa shopping complex, Sakkies road, Zone 2 to George Mokhari hospital and back.

ALTERNATIVE 2

From Mabopane railway station taxi rank through Soshanguve, M17 at George Mokhari hospital and back.

7.1.1.6. Mabopane railway Station Taxi Rank(Brits) (Origin), Mafikeng (Destination) -

BRCNWMAWIKTA07(6000ZC6100O)10054639)FROM MABOPANE RAILWAY STATION THROUGH M17, TURN LEFT INTO ROSSLYN ROAD AT GA RANKUWA T JUNCTION,TURN RIGHT INTO BRITS ROAD,TURN LEFT INTO HAARTEBEES ROAD TURN RIGHT INTO BAKWENA PLATINUM MINE HIGHWAY THROUGH RUSTERNBURG, SWARTRUGGENS, ZEERUST TO MAFIKENG TAXI RANK AND BACK. ALTERNATIVE ROUTE

FROM MABOPANE RAILWAY STATION TRHOUGH M17 TURN LEFT INTO ROSSLYN ROAD AT GA-RANKUWA T JUNCTION,TURN RIGHT INTO BRITS ROAD,HARTEBEES ROAD,BAKWENA PLATINUM HIGHWAY,TURN LEFT INTO OLD RUSTERNBURG ROAD,REX ROADD,TURN LEFT INTO DERBY ROAD,RIGHT INTO KOSTER ROAD THROUGH LICHTERNBURG,ROOIGROND TO MAFIKENG TAXI RANK AND BACK.

7.1.1.7. Mabopane railway Station Taxi Rank(Brits) (Origin), Rosslyn(Main Rank) (Piet Pretorius) (Destination) -BRCNWMAWIKTA05(6000ZC1000MV10047306)From Mabopane Railway Station taxi rank through M17,turn left into Rosslyn road, to Rosslyn taxi rank and back.

1) AOGPGP0120818 2) Gabriel Norman Ntutu Matlou 3 7011255957086	 1571 Block X, Mabopane, Mabopane, 0190 Mabopane Winterveldt Klipgat Taxi Association
4) not available New OL6)	5) 1 x 15 (Seating) Gazette Number: GPGTSHW816 (13 Dec 2016)

7.1.) Proposed List of Routes

7.1.1.) Minibus taxi-type service

7.1.1.1. Mabopane railway Station Taxi Rank(Brits) (Origin), Mafikeng (Destination) -

BRCNWMAWIKTA07(6000ZC61000)10054639)FROM MABOPANE RAILWAY STATION THROUGH M17, TURN LEFT INTO ROSSLYN ROAD AT GA RANKUWA T JUNCTION, TURN RIGHT INTO BRITS ROAD, TURN LEFT INTO HAARTEBEES ROAD TURN RIGHT INTO BAKWENA PLATINUM MINE HIGHWAY THROUGH RUSTERNBURG, SWARTRUGGENS, ZEERUST TO MAFIKENG TAXI RANK AND BACK. ALTERNATIVE ROUTE FROM MABOPANE RAILWAY STATION TRHOUGH M17 TURN LEFT INTO ROSSLYN ROAD AT GA-RANKUWA T JUNCTION, TURN RIGHT INTO BRITS ROAD, HARTEBEES ROAD, BAKWENA PLATINUM HIGHWAY, TURN LEFT INTO OLD RUSTERNBURG ROAD, REX ROADD, TURN LEFT INTO DERBY ROAD, RIGHT INTO KOSTER ROAD THROUGH LICHTERNBURG, ROOIGROND TO MAFIKENG TAXI RANK AND BACK.

7.1.1.2. Mabopane railway Station Taxi Rank(Brits) (Origin), Rosslyn(Main Rank) (Piet Pretorius) (Destination) -BRCNWMAWIKTA05(6000ZC1000MV10047306)From Mabopane Railway Station taxi rank through M17,turn left into Rosslyn road, to Rosslyn taxi rank and back. 7.1.1.3. Mabopane railway Station Taxi Rank(Brits) (Origin), Ga-Rankuwa NU (Brits Rural) (Destination) -BRCNWMAWIKTA01(6000ZC6201FP00047255)

From Mabopane railway station taxi rank through Winterveld at Ipeleng,turn left into Mangope highway to Zone Morula Sun,Hebron, Zone 16,Ramogodi,Zone 1 to George Mokhari hospital and back.

ALTERNATIVE 1

From Mabopane railway station taxi rank through Odi prison, Extention U,oDI hospital turn right into Hebron road, Zone 15, Garankuwa shopping complex, Sakkies road, Zone 2 to George Mokhari hospital and back.

ALTERNATIVE 2

From Mabopane railway station taxi rank through Soshanguve, M17 at George Mokhari hospital and back.

7.1.1.4. Mabopane railway Station Taxi Rank(Brits) (Origin), Klipgat (Brits Rural) (Destination) -BRCNWMAWIKTA03(6000ZC62062N00047261)From Mabopane railway station taxi rank through Odi prison to Klipgat and back. ALTERNATIVE

From Mabopane railway station taxi rank through Ipeleng Multipurpose Centre, Morula Sun turn right to Odi hospital to Klipgat and back.

7.1.1.5. Mabopane railway Station Taxi Rank(Brits) (Origin), Winterveld (Destination) -BRCNEMAWIKTA02(6000ZC1100MW10047258)From Mabopane Railway Station Taxi Rank through Makgatho,Flats,Nkuna,Checkers to Makaunyane and back.

ALTERNATIVE 1

From Mabopane railway taxi rank through Manamelong School, Pinkies, Seloane, Mabitsela, Phalama, slovo and back.

ALTERNATIVE 2

From Mabopane ailway station taxi rank through Jakalas, Maloka, Nonyane and back

ALTERNATIVE 3

From Mabopane railway taxi rank through Cosmos,Boekenhout office,turn right at Anglican church straight toWinterveldt,Beirut,Slovo,Lebanon,Block U through Malatlheng to Terminus and back.

7.1.1.6. Mabopane railway Station Taxi Rank(Brits) (Origin), Brits Taxi Rank (Destination) -BRCNWMAWIKTA06(6000ZC6000Z800047428)From Mabopane Railway Station taxi rank through M17 Turn left into Rosslyn road turn right into Brits road to Brits taxi Rank.

ALTERNATIVE ROUTE

From Mabopane Railway station through Morula Sun, Hebron, Ga Rankuwa, through Zone 16, Ramogodi turn right into Brits road to Brits Taxi rank and back.

7.1.1.7. Mabopane railway Station Taxi Rank(Brits) (Origin), Bloed Street Taxi Rank(Pretoria) (Destination) -BRCNWMAWIKTA08(6000ZC10010010047802)From various parts of Winterveldt and Mabopane through Sun Valley,M17 into Ruth First into R80 Mabopane Highway, join Wellem street ,Claremont street to Moot street, DF Malan street, Schubart street,Vermeulen street,DU Toit street,Beatrix street,Bloed street to Bloed street taxi rank and back. ALTENATIVE 1

From Mabopane to Pretoria through Sun valley,M17 into Ruth First join Bremmer street into Wellem street connecting Claremont street to Moot street,DF Malan street into Bloed street to Bloed street taxi rank and back. ALTERNATIVE 2

From Mabopane through Onderstepoort, Pretoria North into DF Malan, Boom street, Andries street, Du Toit street into Bloed street taxi rank.

ALTERNATIVE 3

From Mabopane through Onderstepoort into DF Malan, Boom street, PAUL kruger street, Andries street, Du Toit street into Bloed street taxi rank and back.

ALTERNATIVE 4

Mabopane railway station taxi rank through M17, Ruth First turn right into Mabopane highway,turn left into N4 through N1 turn left into Atterbury turn left Menlyn Shopping Centre.

From Mabopane railway station rank through Sun Valley,M17,Ruth First turn right to Mabopane Highway, turn left into Witbank highway N4,N1,turn into Lyn East turn off into Stormvoel street,Denneboon railway station to Mamelodi and back.

1) AOGPGP0120820 2) P MBOWENI 7909065485083

8

4) not available New OL

6)

3) 1043 BLOCK NN, SOSHANGUVE, TSHWANE, 0152 Mabopane Winterveldt Klipgat Taxi Association
5) 1 x 15 (Seating)
Gazette Number: GPGTSHW816 (13 Dec 2016)

7.1.) Proposed List of Routes

7.1.1.) Minibus taxi-type service

7.1.1.1. Mabopane railway Station Taxi Rank(Brits) (Origin), Bloed Street Taxi Rank(Pretoria) (Destination) -BRCNWMAWIKTA08(6000ZC10010010047802)From various parts of Winterveldt and Mabopane through Sun Valley,M17 into Ruth First into R80 Mabopane Highway, join Wellem street ,Claremont street to Moot street, DF Malan street, Schubart street,Vermeulen street,DU Toit street,Bloed street to Bloed street taxi rank and back.

ALTENATIVE 1 From Mabopane to Pretoria through Sun valley,M17 into Ruth First join Bremmer street into Wellem street connecting Claremont street to Moot street,DF Malan street into Bloed street to Bloed street taxi rank and back. ALTERNATIVE 2

From Mabopane through Onderstepoort, Pretoria North into DF Malan, Boom street, Andries street, Du Toit street into Bloed street taxi rank.

ALTERNATIVE 3

From Mabopane through Onderstepoort into DF Malan,Boom street,PAUL kruger street,Andries street,Du Toit street into Bloed street to Bloed street taxi rank and back.

ALTERNATIVE 4

Mabopane railway station taxi rank through M17, Ruth First turn right into Mabopane highway, turn left into N4 through N1 turn left into Atterbury turn left Menlyn Shopping Centre.

From Mabopane railway station rank through Sun Valley,M17,Ruth First turn right to Mabopane Highway, turn left into Witbank highway N4,N1,turn into Lyn East turn off into Stormvoel street,Denneboon railway station to Mamelodi and back.

7.1.1.2. Mabopane railway Station Taxi Rank(Brits) (Origin), Brits Taxi Rank (Destination) -BRCNWMAWIKTA06(6000ZC6000Z800047428)From Mabopane Railway Station taxi rank through M17 Turn left into Rosslyn road turn right into Brits road to Brits taxi Rank.

ALTERNATIVE ROUTE

From Mabopane Railway station through Morula Sun, Hebron, Ga Rankuwa, through Zone 16, Ramogodi turn right into Brits road to Brits Taxi rank and back.

7.1.1.3. Mabopane railway Station Taxi Rank(Brits) (Origin), Winterveld (Destination) -BRCNEMAWIKTA02(6000ZC1100MW10047258)From Mabopane Railway Station Taxi Rank through Makgatho,Flats,Nkuna,Checkers to Makaunyane and back.

ALTERNATIVE 1

From Mabopane railway taxi rank through Manamelong School, Pinkies, Seloane, Mabitsela, Phalama, slovo and back.

ALTERNATIVE 2

From Mabopane ailway station taxi rank through Jakalas, Maloka, Nonyane and back

ALTERNATIVE 3

From Mabopane railway taxi rank through Cosmos,Boekenhout office,turn right at Anglican church straight toWinterveldt,Beirut,Slovo,Lebanon,Block U through Malatlheng to Terminus and back.

- 7.1.1.4. Mabopane railway Station Taxi Rank(Brits) (Origin), Klipgat (Brits Rural) (Destination) -BRCNWMAWIKTA03(6000ZC62062N00047261)From Mabopane railway station taxi rank through Odi prison to Klipgat and back.
 - ALTERNATIVE

From Mabopane railway station taxi rank through Ipeleng Multipurpose Centre, Morula Sun turn right to Odi hospital to Klipgat and back.

- 7.1.1.5. Mabopane railway Station Taxi Rank(Brits) (Origin), Rosslyn(Main Rank) (Piet Pretorius) (Destination) -BRCNWMAWIKTA05(6000ZC1000MV10047306)From Mabopane Railway Station taxi rank through M17,turn left into Rosslyn road, to Rosslyn taxi rank and back.
- 7.1.1.6. Mabopane railway Station Taxi Rank(Brits) (Origin), Mafikeng (Destination) -BRCNWMAWIKTA07(6000ZC61000I10054639)FROM MABOPANE RAILWAY STATION THROUGH M17, TURN LEFT INTO ROSSLYN ROAD AT GA RANKUWA T JUNCTION,TURN RIGHT INTO BRITS ROAD,TURN LEFT INTO HAARTEBEES ROAD TURN RIGHT INTO BAKWENA PLATINUM MINE HIGHWAY THROUGH RUSTERNBURG, SWARTRUGGENS, ZEERUST TO MAFIKENG TAXI RANK AND BACK. ALTERNATIVE ROUTE FROM MABOPANE RAILWAY STATION TRHOUGH M17 TURN LEFT INTO ROSSLYN ROAD AT GA-RANKUWA T JUNCTION,TURN RIGHT INTO BRITS ROAD,HARTEBEES ROAD,BAKWENA PLATINUM HIGHWAY,TURN LEFT INTO OLD RUSTERNBURG ROAD,REX ROADD,TURN LEFT INTO DERBY ROAD,RIGHT INTO KOSTER ROAD THROUGH LICHTERNBURG,ROOIGROND TO MAFIKENG TAXI RANK AND BACK.
- 7.1.1.7. Mabopane railway Station Taxi Rank(Brits) (Origin), Ga-Rankuwa NU (Brits Rural) (Destination) BRCNWMAWIKTA01(6000ZC6201FP00047255)
 From Mabopane railway station taxi rank through Winterveld at Ipeleng,turn left into Mangope highway to Zone Morula
 Sun,Hebron, Zone 16,Ramogodi,Zone 1 to George Mokhari hospital and back.

ALTERNATIVE 1

From Mabopane railway station taxi rank through Odi prison, Extention U,oDI hospital turn right into Hebron road, Zone 15, Garankuwa shopping complex, Sakkies road, Zone 2 to George Mokhari hospital and back.

ALTERNATIVE 2

From Mabopane railway station taxi rank through Soshanguve, M17 at George Mokhari hospital and back.

1) AOGPGP0120824 2) S.P MAHLANGU 5904205485087	3) P O BOX 24596, INNESDALE, GEZINA, 0121 Menlyn	
2 4) not available New Ol	Taxi Association	
6)	Gazette Number: GPGTSHW816 (13 Dec 2016)	
4) not available New OL 6)	5) 1 x 21 (Seating) Gazette Number: GPGTSHW816 (13 Dec 2016)	

7.1.) Proposed List of Routes

7.1.1.) Minibus taxi-type service

7.1.1.1. BELLE OMBRE STATION MAIN TAXI RANK (Origin), CONSTANTIA PARK TAXI RANK (Destination) -GPTSHMEPTA2304(1001RA1001UK00055454)FROM BELLE-OMBRE STATION MAIN TAXI RANK, LOAD, PROCEED INTO SCHUBART STREET, TURN LEFT INTO STRUBEN STREET, PROCEED AND TURN RIGHT INTO TO PRINSLOO STREET SUB-RANK, PROCEED WITH PRINSLOO STREET, TURN LEFT INTO RISSIK STREET, LOAD AND OFF-LOAD, PROCEED WITH RISSIK STREET INTO WALKER STREET, LOAD AND OFF-LOAD, PROCEED TO CHARLES STREET, TURN RIGHT INTO FERHESEN STREET, LOAD AND OFF-LOAD AT BROOKLYN SQUARE, JOIN WATERKLOOF ROAD AND TURN LEFT INTO ALBERT STREET, TURN RIGHT INTO DELY ROAD, LOAD AND OFF-LOAD, PROCEED TO LOIS STREET AND TURN LEFT INTO ROSSLYN STREET, LOAD AND OFF-LOAD, TURN RIGHT AT GEN-LOUIS BOTHA DRIVE, TURN LEFT INTO ISSISMUTS STREET, LOAD AND OFF-LOAD, TURN LEFT INTO GARSFONTEIN ROAD, PROCEED TO DELY ROAD, ENTER CONSTANTIA PARK TAXI RANK, OFFLOAD AND LOAD,

FOLLOW THE SAME ROUTE BACK TO BELLE-OMBRE VIA VAN DER WALT STREET, TURN LEFT INTO BLOED STREET, PROCEED AND JOIN JERUSALEM STREET. PROCEED AND TURN RIGHT INTO BOOM STREET. TURN LEFT INTO POTGIETER STREET, PROCEED INTO BELLE OMBRE STATION MAIN TAXI RANK.

- 7.1.1.2. BELLE OMBRE STATION MAIN TAXI RANK (Origin), MORELETA PARK TAXI RANK (Destination) -GPTSHMEPTA2305(1001RA1001UL00055456)FROM BELLE-OMBRE STATION MAIN TAXI RANK, LOAD, JOIN SCHUBART STREET, TURN LEFT INTO STRUBEN STREET, PROCEED AND TURN RIGHT INTO TO PRINSLOO STREET SUB-RANK, PROCEED AND TURN LEFT INTO RISSIK STREET, LOAD AND OFF-LOAD PROCEED TO WALKER STREET, LOAD AND OFF-LOAD, PROCEED TO CHARLES STREET, LOAD AND OFF-LOAD, TURN RIGHT INTO ATTERBURY ROAD, LOAD AND OFF-LOAD AT MENLYN CENTRE, TURN RIGHT INTO LOIS STREET, TURN LEFT INTO GARSFONTEIN ROAD, LOAD AND OFF-LOAD, TURN RIGHT INTO RUBENSTEIN ROAD, LOAD AND OFF-LOAD, TURN LEFT INTO WEKKER STREET, LOAD AND OFF-LOAD, TURN RIGHT INTO JACQUES STREET, TURN LEFT INTO RUBENSTEIN ROAD, LOAD AND OFF-LOAD, TURN LEFT INTO HANS STRYDOM STREET, TURN LEFT INTO GEN. LOUIS BOTHA AVENUE, LOAD AND OFF-LOAD, TURN LEFT INTO GARSFONTEIN ROAD, TURN RIGHT INTO LOIS STREET, PROCEED INTO GARSFONTEIN ROAD AND OFF-LOAD, TURN LEFT INTO WEKKER, STREET, LOAD AND OFF-LOAD, TURN LEFT INTO GARSFONTEIN ROAD, LOAD AND OFF-LOAD, TURN LEFT INTO RUBENSTEIN ROAD, LOAD AND OFF-LOAD, TURN LEFT INTO HANS STRYDOM STREET, TURN LEFT INTO GEN. LOUIS BOTHA AVENUE, LOAD AND OFF-LOAD, TURN LEFT INTO GARSFONTEIN ROAD, TURN RIGHT INTO LOIS STREET, PROCEED INTO GARSFONTEIN ROAD TO MOOIKLOOF RIDGE, LOAD AND OFF-LOAD.
- 7.1.1.3. BELLE OMBRE STATION MAIN TAXI RANK (Origin), GASFONTEIN MAIN TAXI RANK (Destination) -GPTSHMEPTA2302(1001RA1001UI00055451)FROM BELLE-OMBRE STATION MAIN TAXI RANK, LOAD, PROCEED INTO SCHUBART STREET, TURN LEFT INTO STRUBEN STREET, PROCEED AND TURN RIGHT INTO PRINSLOO STREET SUB-RANK, PROCEED WITH PRINSLOO STREET AND TURN LEFT INTO SCHOEMAN STREET, JOIN PARK STREET, LOAD AND OFF-LOAD, TURN RIGHT INTO KIRKNNESS STREET, LOAD AND OFF-LOAD, TURN LEFT INTO LYNWOOD ROAD, LOAD AND OFF-LOAD, PROCEED WITH LYNWOOD ROAD AND TURN RIGHT INTO GLENWOOD, ROAD LOAD AND OFF-LOAD, JOIN JACQUELINE ROAD AND PROCEED TO GARSFONTEIN EXTENSION 10 TAXI RANK, DROP OFF AND LOAD.

RETURN USING SAME ROUTE.

7.1.1.4. BELLE OMBRE STATION MAIN TAXI RANK (Origin), FARIE GLEN MAIN TAXI RANK (Destination) -GPTSHMEPTA2303(1001RA1001UJ00055453)FROM BELLE-OMBRE STATION MAIN TAXI RANK, LOAD, PROCEED INTO SCHUBART STREET, TURN LEFT INTO STRUBEN STREET, PROCEED AND TURN RIGHT INTO PRINSLOO STREET SUB-RANK, PROCEED WITH PRINSLOO STREET AND TURN LEFT INTO SCHOEMAN STREET, JOIN PARK STREET, LOAD AND OFF-LOAD, TURN RIGHT INTO KIRKNNESS STREET, LOAD AND OFF-LOAD, TURN LEFT INTO LYNWOOD ROAD, LOAD AND OFF-LOAD, PROCEED WITH LYNWOOD ROAD AND TURN RIGHT INTO ATTERBURY ROAD, OFFLOAD AND LOAD, TURN LEFT INTO CLIFFENDALE ROAD, PROCEED TO OLD FARM

ROAD, TURN RIGHT INTO OBERON STREET, LOAD AND OFF-LOAD, TURN LEFT INTO ATTERBURY ROAD, LOAD AND OFF-LOAD, TURN RIGHT INTO HANS STRYDOM DRIVE. PROCEED AND TURN RIGHT INTO ATTEBURY ROAD. SAME ROUTE OPPOSITE TO BELLE-OMBRE

USING THE SAME ROUTE UP TO SKINNER STREET. PROCEED WITH SKINNER STREET AND TURN RIGHT INTO VAN DER WALT STREET. PROCEED AND TURN LEFT INTO BLOED STREET. PROCEED AND TURN LEFT INTO JERUSALEM STREET. PROCEED AND TURN RIGHT INTO BOOM STREET. PROCEED AND TURN LEFT INTO BELLE-OMBRE STATION MAIN TAXI RANK.

7.1.1.5. LYNWOODRIDGE SHOPPING CENTRE TAXI RANK (TEMPORARY ALLOCATED RANK) (Origin), BELLE OMBRE MAIN TAXI RANK (Destination) - GPTSHBOTA0601(1000MH1001KK00052437)FROM LYNWOODRIDGE SHOPPING CENTRE MAIN TAXI RANK, LOAD, TURN LEFT INTO KERKNESS STREET, PROCEED AND TURN LEFT INTO FRESIA STREET, TURN LEFT INTO JACOSON DRIVE, TURN RIGHT INTO LYNWOOD ROAD, PROCEED STRAIGHT, OFFLOAD AND LOAD UNTIL EASTWOOD STREET, TURN RIGHT AND LEFT INTO PARK STREET, OFFLOAD AND LOAD, PROCEED AND TURN LEFT INTO NELSON MANDELA DRIVE, PROCEED UNTIL WALKER STREET, TURN RIGHT INTO VANDER WALT STREET,(EXCHANGE PASSENGERS), PROCEED STRAIGHT UNTIL BLOED STREET, OFFLOAD AND LOAD, OTHER PROCEED LEFT WITH VISAGIE STREET, AND TURN RIGHT INTO POTGIETER STREET, TURN LEFT INTO BLOED STREET, TUR NRIGHT INTO JERUSALEM STREET, OFFLOAD AND LOAD, TURN RIGHT INTO BOOM STREET, PROCEED STRAIGHT AND TURN LEFT INTO POTGIETER STREET, PROCEED AND ENTER BELLE OMBRE TAXI RANK,OFFLOAD AND LOAD.

RETURN ROUTE:

FROM BELLE OMBRE MAIN TAXI RANK, LOAD, TURN LEFT INTO BOOM STREET, PROCEED INTO SCHUBAART STREET, LEFT INTO STREUBEN STREET, LOAD, TURN RIGHT INTO DU TOIT STREET, TURN RIGHT INTO NELSON MANDELA DRIVE, PROCEED AND TURN LEFT INTO SCHOEMAN STREET, TURN RIGHT INTO PARK STREET, OFFLOAD AND LOAD, TURN RIGHT INTO BENNET STREET, OFFLOAD AND LOAD, PROCEED AND TURN RIGHT INTO DUNKELD STREET, OFFLOAD AND LOAD, TURN RIGHT INTO DUNKELD STREET, OFFLOAD AND LOAD, TURN RIGHT INTO DUNKELD STREET, OFFLOAD AND LOAD, PROCEED AND TURN LEFT INTO LYNWOOD ROAD, OFFLOAD AND LOAD, PROCEED AND TURN RTIGHT INTO M11, TURN LEFT INTO M10, TURN LEFT INTO M6 LYNWOOD ROAD, OFFLOAD AND LOAD, TURN RIGHT INTO JACOBSON DRIVE, TURN RIGHT INTO FRESSIA AND ENTER LYNWOOD SHOPPING CENTRE MAIN TAXI RANK. DROP OFF AND LOAD.

7.1.1.6. LYNWOODRIDGE SHOPPING CENTRE TAXI RANK (TEMPORARY ALLOCATED RANK) (Origin), BOSCHKOP TEMPORARY ALLOCATED TAXI RANK (Destination) - GPTSHBOTA0602(1000MH1000MI00052438)FROM LYNWOOD TEMPORARY ALLOCATED TAXI RANK, LOAD, TURN LEFT TO FREESIE STREET, TURN LEFT INTO JACKOBSON DRIVE, TURN LEFT INTO M6 (LYNNWOOD ROAD), PROCEED STRAIGHT TO ZWAVESPORT, OFFLOAD AND LOAD ALONG THE WAY, PROCEED STRAIGHT TO TIEGERPOORT PLOTS, OFFLOAD AND LOAD, PROCEED AND TURN RIGHT INTO R25, TURN LEFT INTO GTA SHOPPING CENTRE, OFFLOAD AND LOAD,

RETURN ROUTE.

FROM BOSCHKOP TEMPORARY ALLOCATED TAXI RANK, LOAD, PROCEED INTO R25, TURN LEFT TO R515, PROCEED AND TURN LEFT INTO R631, OFFLOAD AND LOAD, PROCEED TO TIERGERPOORT PLOTS, OFFLOAD AND LOAD, PROCEED STRAIGHT TO ZWAVESPORT, OFFLOAD AND LOAD, PROCEED STRAIGHT TO BOSCHKOP POLICE STATION, OFFLOAD AND LOAD, PROCEED STRAIGHT TO MOOIPLAAS, OFFLOAD AND LOAD, PROCEED STRAIGHT TO M6 WAPADRAND, OFFLOAD AND LOAD, PROCEED STRAIGHT TO LYNNWOOD SHOPPING CENTRE, OFFLOAD AND LOAD.

7.1.1.7. LYNNWOOD TEMPORARY ALLOCATED RANK (Origin), MOOIKLOOF TEMPORARY ALLOCATED TAXI RANK (Destination) - GPTSHBOTA0603(1000MH1001MC00052439)FROM LYNNWOOD TEMPORARY ALLOCATED TAXI RANK, LOAD, TURN LEFT INTO FRASIEER STREET, TURN LEFT INTO JACKOBSON DRIVE, TURN LEFT INTO M6 LYNNWOOD ROAD, OFFLOAD AND LOAD, TURN RIGHT INTO M10 (HANS STRYDOM ROAD), OFFLOAD AND LOAD, PROCEED AND TURN LEFT INTO M11, OFFLOAD AND LOAD, PROCEED TO MOOIKLOOF, OFFLOAD AND LOAD. RETURN ROUTE

FROM MOOIKLOOF JOIN M11, PRECEDE STRAIGHT INTO M6 (LYNNWOOD ROAD), OFFLOAD AND ROAD, PROCEED AND TURN RIGHT INTO LYNNWOOD SHOPPING CENTRE.

7.1.1.8. LYNWOODRIDGE SHOPPING CENTRE TAXI RANK (TEMPORARY ALLOCATED RANK) (Origin), SILVERLAKE TEMPORARY ALLOCATED TAXI RANK (Destination) - GPTSHBOTA0604(1000MH1001PS00052440)FROM LYNNWOOD SHOPPING CENTER TEMPORARY ALLOCATED TAXI RANK, LOAD, TURN LEFT INTO FRASIEER STREET, TURN LEFT INTO JACOBSON DRIVE, TURN LEFT INTO M6, OFFLOAD ONLY, TURN LEFT INTO SIMON VERMOOTEN, OFFLOAD AND LOAD, PROCEED AND TURN RIGHT INTO FURROW WEG, OFFLOAD AND LOAD, TURN LEFT VERGELEGEN, TURN RIGHT INTO STELLBURG WEG, OFFLOAD AND LAOD, TURN LEFT INTO HANS STRIJDOM, TURN RIGHT INTO VON BACKSTROM PROCEED AND ENTER SILVER LAKES SHOPPING CENTRE, OFFLOAD AND LOAD. **RETURN ROUTE**

FROM SILVERLAKES TURN LEFT INTO M10 (HANS STRYDOM), TURN RIGHT INTO STELLEBURG WEG, TURN LEFT INTO VERGELEGEN, TURN RIGHT INTO FURROW WEG, TURN LEFT INTO SIMON VERMOTEN, TURN RIGHT INTO M6 LYNNWOOD ROAD, OFF-LOAD AND LOAD, PROCEED AND TURN RIGHT INTO JACOBSON ROAD, TURN RIGHT INTO FRASIEER STREET, PROCEED INTO LYNNWOOD SHOPPING CENTRE TEMPORARY ALLOCATED TAXI RANK, OFFLOAD AND LOAD.

7.1.1.9. BELLE OMBRE MAIN TAXI RANK (Origin), WILLOWS SHOPPING COMPLEX INFORMAL TAXI RANK (Destination) -GPTSH(MEPTA)2301(1001R91001R300058565)FROM BELLE OMBRE STATION MAINTAXI RANK, LOAD; PROCEED INTO PRINSLOO STREET SUB-RANK, PROCEED WITH PRINSLOO STREET, TURN LEFT INTO SCHOEMAN STREET, JOIN PARK STREET, LOAD AND OFF-LOAD, PROCEED WITH PARK STREET INTO BURNETT STREET OR TURN RIGHT INTO KIRKNESS STREET, LOAD AND OFF-LOAD, TURN LEFT INTO LYNWOOD STREET, LOAD AND OFF-LOAD, PROCEED WITH LYNWOOD ROAD, TURN RIGHT INTO SIMON VERMOOTEN STREET, TURN RIGHT INTO ROSSOUW STREET OR PROCEED STRAIGHT WITH LYNWOOD ROAD TO WAPADRAND.

THE SAME ROUTE BACK TO BELLE-OMBRE. USING SKINNER STREET, TURN RIGHT INTO VAN DER WALT STREET. PROCEED AND TURN LEFT INTO BLOED STREET. PROCEED INTO JERUSALEM STREET. TURN RIGHT INTO BOOM STREET AND TURN LEFT INTO POTGIETER STREET; PROCEED INTO BELLE-OMBRE STATION MAIN TAXI RANK.

1) AOGPGP0120825 2) DM RAMASEHLA 6106065455080	3) 11136, MAMELODI EAST, PRETORIA, 0122
2	MAMELODI AMALGAMATED TAXI ASSOCIATION
4) not available New OL	5) 1 x 15 (Seating)
6)	Gazette Number: GPGTSHW816 (13 Dec 2016)
,	

7.1.) Proposed List of Routes

7.1.1.) Minibus taxi-type service

7.1.1.1. DENNEBOOM\MAMELODI MAIN TAXI RANK (Origin), PRETORIA CBD (Destination) -GPTSHMATA1901A1(1001MY1001OL00052038)ALTERNATIVE 1. FROM DENNEBOOM STATION MAIN TAXI RANK, PROCEED AND JOIN PRETORIUS STREET, COLBAYN, PROCEED AND TURN LEFT INTO HEMILTON ROAD, TURN RIGHT IN EASLYN STREET, PROCEED TO SUNNYSIDE, JOIN SKINNER STREET, TURN RIGHT VAN DER WALT STRET, PROCEED INTO BLOED STREET, PROCEED TO BLOED STREET MAIN TAXI RANK, OFFLOAD ONLY,

RETURN ROUTE:

FROM BLOED STREET MAIN TAXI RANK, TURN RIGHT INTO BOOM STREET, TURN RIGHT INTO PRINSLOO STREET, LOAD, PROCEED AND TURN LEFT INTO SCHOEMAN STREET, PROCEED STRAIGHT INTO N4 EAST, TURN LEFT INTO WATERMEYER STREET, PROCEED STRAIGHT INTO WATLOO ROAD, PROCEED AND TURN LEFT INTO ZASM STREET, PROCEED AND TURN RIGHT INTO MASAKHANE STREET, PROCEED AND ENTER DENNEBOOM STATION MAIN TAXI RANK. OFFLOAD AND LOAD.

7.1.1.2. DENNEBOOM STATION MAIN TAXI RANK (Origin), PRETORIA BLOED STREET MAIN TAXI RANK (Destination) -GPTSHMATA1901(1001MY1001OL00052037)FROM DENNEBOOM/MAMELODI EAST TAXI RANK, LOAD, TURN LEFT INTO TSAMAYA ROAD,PROCEED TO WATLOO ROAD, TURN RIGHT INTO OLD PRETORIA ROAD, PROCEED INTO CHURCH STREET, PROCEED AND TURN LEFT INTO PRINSLOO STREET,TURN RIGHT INTO PRETORIUS STREET, TURN RIGHT INTO VANDER WALT STREET, PROCEED AND TURN RIGHT INTO BLOED STREET TAXI RANK, OFFLOAD AND LOAD. OFFLOAD AND LOAD ALL THE WAY.

RETURN ROUTE:

FROM BLOED STREET MAIN TAXI RANK, LOAD, TURN RIGHT INTO PRINSLOO STREET, PROCEED AND TURN LEFT INTO VERMELEUN STREET, PROCEED INTO CHURCH STREET, PROCEED TO OLD PRETORIA ROAD, PROCEED AND TURN LEFT INTO WATLOO ROAD, TURN INTO ZASM STREET, TURN INTO MASAKHANE ROAD, PROCEED AND ENTER DENNEBOOM/ MAMELODI EAST TAXI RANK, OFFLOAD AND LOAD ALL THE WAY.

7.1.1.3. DENNEBOOM STATION MAIN TAXI RANK (Origin), NELLMAPIUS\EXT1,2,3,4 (Destination) -GPTSHMATA1916(1001MY1001PO00052312)FROM DENNEBOOM STATION MAIN TAXI RANK .TURN LEFT INTO MASAKHANE ROAD,JOIN SIMON VERMOOTEN ROAD,DROP OFF AND LOAD,TURN LEFT INTO PRETORIA ROAD,TURN LEFT INTO LOV DRIVE AVENUE INTO NELLMAPIUS. DROP OFF AND LOAD.

RETURN BACK THE SAME ROUTES.

7.1.1.4. DENNEBOOM STATION MAIN TAXI RANK (Origin), SANDS\KUBONE TEMPORARY ALLOCATED TAXI RANK

(Destination) - GPTSHMATA1914(1001MY138AP600052094)FROM DENNEBOOM STATION MAIN TAXI RANK .TURN LEFT INTO TSAMAYA ROAD ,TURN RIGHT INTO MAKHUBELA STREET,DROP OFF AND LOAD ,JOIN KUBONE STREET,PROCEED INTO H.M PITJE STREET,TURN LEFT INTO TSOMO STREET DROP OFF AND LOAD,PROCEED TO BALEBOGENG CENTRE,DROP OFF AND LOAD.

RETURN BACK USING THE SAME ROUTES.

7.1.1.5. DENNEBOOM STATION MAIN TAXI RANK (Origin), SANDS\MASEKO TEMPORARY ALLOCATED TAXI RANK (Destination) - GPTSHMATA1913(1001MY138EEQ00052086)FROM DENNEBOOM STATION MAIN TAXI RANK .TURN RIGHT INTO TSAMAYA ROAD PROCEED AND TURN LEFT INTO DR REBEIRO DRIVE, TURN RIGHT INTO SHABANGU STREET, AND PROCEED PASS MASEKO SHOPPING CENTRE, PROCEED AND JOIN TSOMO STREET, TURN LEFT INTO SIBANDA STREET, DROP OFF AND LOAD PROCEED TO WATERKLOOF STREET.THEN JOIN TSAMAYA ROAD, DROP OFF AND LOAD, THE PROCEED TO DENNEBOOM STATION MAIN TAXI RANK,

RETURN BACK USING THE SAME ROUTES.

- 7.1.1.6. DENNEBOOM STATION MAIN TAXI RANK (Origin), MAHUBE\EXT10\EXT17 TEMPORARY ALLOCATED TAXI RANK (Destination) - GPTSHMATA1912(1001MY1000NP00052081)FROM DENNEBOOM STATION MAIN TAXI RANK .TURN RIGHT INTO TSAMAYA ROAD PROCEED AND TURN RIGHT INTO MALULEKE STREET, JOIN HANS STRYDOM,TURN LEFT IN TSAMAYA ROAD PROCEED AND TURN LEFT INTO DENNEBOOM STATION MAIN TAXI RANK.
- 7.1.1.7. DENNEBOOM STATION MAIN TAXI RANK (Origin), PHASE 5\RDP\LUSAKA\EXT1\EXT 5 TEMPORARY ALLOACTED TAXI RANK (Destination) - GPTSHMATA1911(1001MY1205RN00052079)FROM DENNEBOOM STATION MAIN TAXI RANK .TURN RIGHT INTO TSAMAYA ROAD PROCEED AND TURN RIGHT INTO SHILOBANE STREET DROP OFF AND LOAD,PROCEED TURN LEFT INTO HANS STRYDOM ROAD,PROCEED AND TURN RIGHT INTO HECTOR PIETERSON DRIVE DROP OFF AND LOAD.

RETURN BACK USING THE SAME ROUTES.

7.1.1.8. DENNEBOOM STATION MAIN TAXI RANK (Origin), SHELL GARAGE\PHOMOLONG\EXT 6 TEMPORARY ALLOCATED TAXI RANK (Destination) - GPTSHMATA1909(1001MY1000GX00052075)FROM DENNEBOOM STATION MAIN TAXI RANK, LOAD, TURN RIGHT INTO TSAMAYA ROAD PROCEED AND TURN RIGHT INTO HINTER LAND DRIVE PROCEED AND PASS HANS STRYDOM ROAD, DROP OFF AND LOAD,PROCEED AND CHANGE INTO MOHWELERENG STREET PROCEED UP TO HANS STRYDOM ROAD DROP OFF AND LOAD.

RETURN1:

FROM MAHWELERENG TURN LEFT INTO HANS STRYDOM ROAD, PROCEED TURN RIGHT INTO HINTER LAND DRIVE, PROCEED TURN LEFT INTO TSAMAYA ROAD PROCEED TURN LEFT INTO DENNEBOOM MAIN TAXI RANK, DROP OFF AND LOAD.

- 7.1.1.9. DENNEBOOM STATION MAIN TAXI RANK (Origin), LION BRIDGE\MOTIMALENYORA\EXT 4 TEMPORARY ALLOCATED TAXI RANK (Destination) - GPTSHMATA1910(1001MY1001MY00052076)FROM DENNEBOOM STATION MAIN TAXI RANK .TURN RIGHT INTO TSAMAYA ROAD PROCEED AND TURN RIGHT INTO PHIRI STREET PROCEED TURN LEFT INTO HINTER LAND DRIVE PROCEED AND TURN LEFT INTO BROADWAY DRIVE ,PROCEED AND JOIN PHATUDI STREET,PROCEED TURN LEFT INTO TSAMAYA ROAD ,PROCEED NAD TURN LEFT INTO THE DENNEBOOM MAIN TAXI RANK.DROP OFF AND LOAD.
- 7.1.1.1 NELLMAPIUS MAIN TAXI RANK (Origin), PRETORIA BLOED STREET MAIN TAXI RANK (Destination) -GPTSHMATA1907(1000PN1001OL00052072)FROM NELLMIPIUS TAXI RANK, LOAD, PROCEED INTO ALWYN STREET, TURN RIGHT INTO OLD PRETORIA ROAD, PROCEED AND TURN LEFT INTO WATERMEYER ROAD, PROCEED AND TURN RIGHT INTO N4 WEST, PROCEED TO PRETORIA STREET, PROCEED AND TURN RIGHT INTO BEATRICE STREET, PROCEEDAND TURN LEFT INTO DR SALVAGE ROAD, PROCEED TO BLOED STREET, OFFLOAD AND LOAD ALL THE WAY.

RETURN ROUTE:

FROM BLOED STREET, LOAD, TURN RIGHT INTO BOOM STREET, PROCEED AND TURN RIGHT INTO PRINSLOO STREET, PROCEED AND TURN RIGHT INOT PRINSLOO STREET, PROCEED AND TURN LEFT INTO WATERMEYER ROAD, PROCEED AND TURN RIGHT INTO PRETORIA ROAD, PROCEED AND TURN LEFT INTO ALWYN STREET, PROCEED AND ENTER NELLMAPIUS TAXI RANK, OFFLOAD AND LOAD ALL THE WAY.

7.1.1.1 NELLMAPIUS MAIN TAXI RANK (Origin), PRETORIA BLOED STREET MAIN TAXI RANK (Destination) -

GPTSHMATA1907A1(1000PN10010L00052073)FROM NELLMIPIUS TAXI RANK, LOAD, PROCEED ALWYN STREET, TURN RIGHT INTO OLD PRETORIA ROAD, PROCEED TRURN RIGHT INTO SILVERTON OAKLAND ROAD, PROCEED TO STORMVOEL ROAD, PROCEED TO MICHAEL BRINK ROAD, PROCEED AND TURN LEFT INTO H.F. VERWOED DRIVE, PROCEED AND TURN RIGHT INTO DOCTOR SAVAGE ROAD, PROCEDD TO BLOED STREET RANK OFFLOAD AND LOAD ALL THE WAY.

RETURN ROUTE:

FROM BLOED STREET TAXI RANK, TURN RIGHT INTO BOOM STREET, PROCEED TO DR SALVAGE ROAD, TURN LEFT INOT VOORTREKKER ROAD, PROCEED TURN RIGHT INTO FREDERIKA STREET, PROCEED AND TURN RIGHT INTO FRATES DRIVE, TURN LEFT INTO MICHAEL BRINK STREET, PROCEED TO STORMVOEL ROAD, PROCEED AND TURN RIGHT INTO SILVERTON AUCKLAND ROAD, PROCEED AND TURN RIGHT INTO PRETORIA ROAD, PROCEED AND TURN LEFT INTO ALWYN ROAD, PROCEED AND ENTER NELLMAPIUS TAXI RANK, OFFLOAD AND LOAD ALL THE WAY.

7.1.1.1 DENNEBOOM STATION MAIN TAXI RANK (Origin), BUFFERZONE/IKAGENG/PHOMOLONG/MAMELODI EXTENSION 6 TEMPORARY ALLOCATED TAXI RANK (Destination) -GPTSHMATA1908(1001MY1000GX00052074)FROM DENNEBOOM STATION MAIN TAXI RANK, LOAD, TURN RIGHT INTO TSAMAYA ROAD PROCEED INTO SERAPENG STREET, PASS MAMELODI DAY HOSPITAL PROCEED ,TURN LEFT INTO MOTIMALENYORA STREET, DROP OFF AND LOAD,PROCEED AND TURN RIGHT INTO POLOMETSI STREET, DROP OFF AND LOAD,TURN RIGHT INTO MOLOKOLOKO STREET DROP OFF AND LOAD ,PROCEED TURN RIGHT INTO HINTER LAND DRIVE,PROCEED AND PASS HANS STRYDOM ROAD, DROP OFF AND LOAD,PROCEED AND CHANGE INTO MOHWELERENG STREET PROCEED UP TO HANS STRYDOM ROAD DROP OFF AND LOAD.

RETURN BACK USING THE SAME ROUTES LOAD.

7.1.1.1 NELLMAPIUS MAIN TAXI RANK (Origin), BOSMAN STATION TAXI RANK (Destination) -GPTSHMATA1906(1000PN10012J00052071)FROM NELLMAPIUS TAXI RANK, LOAD, PROCEED TO ALWYN STREET, TURN LEFT INTO LESEDI STREET, PROCEED TO OLD PRETORIA ROAD, TURN LEFT INTO SIMON VERMOTEN, PROCEED AND TURN RIGHT INTO N4, PROCEED TO PRETORIUS STREET, TURN LEFT INTO PAUL KRUGER STREET,TURN RIGHT INTO SCHIDING STREET,PROCEED TO BOSMAN STATION, OFFLOAD,

RETURN BY TURNING RIGHT INTO JACOB MAREE STREET, TURN RIGHT INTO SCHOEMAN STREET, BACK INTO N4 EAST, PROCEED TURN LEFT INTO SIMON VERMOTEN, PROCEED AND TURN RIGHT INTO OLD PRETORIA ROAD, PROCEED AND ENTER NELLMAPIUS TAXI RANK, OFFLOAD AND LOAD ALL THE WAY.

7.1.1.1 NELLMAPIUS MAIN TAXI RANK (Origin), PRINSLOO TEMPORARY ALLOCATED TAXI RANK (Destination) -GPTSHMATA1905(1000PN1000LT00052070)FROM NELLMAPIUS MAIN TAXI RANK, LOAD, PROCEED TO ALWYN STREET, TURN RIGHT INTO OLD PRETORIA ROAD, PROCEED TO CHURCH STREET, PROCEED AND TUR NLEFT IJNTO PRINSLOO STREET, TURN RIGHT INTO PRETORIA STREET, PROCEED AND TURN RIGHT INTO VANDERWALT STREET, PROCEED TO BLOED TAXI RANK, OFFLOAD, PROCEED AND TURN RIGHT INTO BOOM STREET, PROCEED INTO PRINSLOO STREET, AND ENTER PRINSLOO STREET TEMPORARY RANK, OFFLOAD AND LOAD ALL THE WAY.

RETURN ROUTE:

FROM PRINSLOO STREET TEMPORARY TAXI RANK, LOAD, PROCEED AND TURN LEFT INTO CHURCH STREET, PROCEED TO OLD PRETORIA ROAD, PROCEED AND TURN LEFT INTO ALWYN STREET, AND ENTER NELLMAPIUS TAXI RANK, OFFLOAD AND LOAD ALL THE WAY.

7.1.1.1 NELLMAPIUS TAXI RANK (Origin), MARABASTAD\JERUSELEM TAXI RANK (Destination) -GPTSHMATA1904(1000PO1001IF00052069)FROM NELLMAPIUS TOWNSHIP MAIN TAXI RANK, LOAD, PROCEED TO ALWYN STREET, TURN RIGHT INTO OLD PRETORIA STREET,TURN RIGHT INTO HANS STRYDOM, TURN RIGHT INTO N4 WEST,PROCEED TO PRETORIUS STREET, PROCEED AND TURN RIGHT INTO BOSMAN STREET,PROCEED TURN LEFT INTO BLOEDSTREET, PROCEED TURN RIGHT INTO JERUSALEM STREET, PROCEED AND ENTER JERUSALEM TAXI RANK, OFFLOAD AND LOAD.

RETURN ROUTE:

FROM JERUSALEM TAXI RANK, LOAD, PROCEED TO BOOM STREET, PROCEED AND TURN RIGHTY INTO ANDRIES STREET, PROCEED AND TUR NLEFT INTO SCHOEMAN STREET, PROCEED TO N2 EAST, PROCEED, TURN HANS STRYDOM STREET, PROCEED AN D TURN LEFT INTO OLD PRETORIA ROAD, PROCEED AND TURN ALWYN STREET, PROCEED AND ENTER NELLMAPIUS TOWN, OFFLAOD AND LOAD ALL THE WAY.

7.1.1.1 DENNEBOOM/MAMELODI EAST TAXI RANK (Origin), MARABASTAD VIA GEZINA/SOUTPAN/CHAMBELIN (Destination) - GPTSHMATA1903A4(1001MY1001IF00052052)FROM MAMELODI EAST TAXI RANK, LOAD, TURN LEFT INTO TSAMAYA ROAD, TURN RIGHT INTO CROSS ROAD, PROCEED INTO LEDWABA STREET, PROCEED

INTO SIBANDA STREET, TURN RIGHT INTO TSAMAYA ROAD, PASS DENNEBOOM TAXI RANK, PROCEED TO STORMVEOL ROAD, TURN LEFT INTO SOUTPAN ROAD, PROCEED TO DR SALVAGE ROAD, PROCEED STRAIGHT INTO BLOED STREET, OFFLOAD AND LOAD, PROCEED AND TURN RIGHT INTO JERUSALEM STREET, PROCEED AND ENTER MARABASTAD MAIN TAXI RANK, OFFLOAD AND LOAD.

RETURN USING SAME ROUTE

7.1.1.1 DENNEBOOM/MAMELODI EAST TAXI RANK (Origin), MARABASTAD VIA GEZINA/SOUTPAN/CHAMBELIN (Destination) - GPTSHMATA1903A1(1001MY1001IF00052044)FROM DENNEBOOM TAXI RANK, LOAD, TURN LEFT INTO TSAMAYA ROAD, PROCEED TO STORMVOEL, PROCEED AND TURN LEFT INTO SOUTPAN ROAD, PROCEED TO BLOED STREET, OFFLOAD ONLY, TURN RIGHT INTO JERUSALEM STREET, PROCEED AND ENTER JERUSALEM TAXI RANK, OFFLOAD AND LOAD ALL THE WAY.

RETURN ROUTE:

FROM JERUSALEM TAXI RANK, LOAD, TURN RIGHT INTO BOOM STREET, PROCEED TO DR SALVAGE, PROCEED TO SOUTPAN ROAD, PROCEED AND TURN LEFT INTO SOUTPAN, PROCEED INTO MICHAEL BRINK, PROCEED TO STORMVOEL, PROCEED TO MASAKHANE ROAD, PROCEED AND TURN RIGHT INTO ZASM STREET, TURN RIGHT INTO MASAKHANE STREET, PROCEED AND ENTER DENNEBOOM TAXI RANK, OFFLOAD AND LOAD ALL THE WAY.

7.1.1.1 DENNEBOOM/MAMELODI EAST TAXI RANK (Origin), MARABASTAD VIA GEZINA/SOUTPAN/CHAMBELIN (Destination) - GPTSHMATA1903A2(1001MY1001IF00052045)FROM DENNEBOOM TAXI RANK, TURN RIGHT INTO TSAMAYA ROAD, PROCEED TO STORMVOEL ROAD,PROCEED TO MICHAEL BRINK, TURN LEFT INTO CHAMBERLIAN ROAD, PROCEED TURN RIGHT INTO SOUTPAN ROAD,PROCEED TO BLOED STREET, OFFLOAD ONLY, TURN RIGHT INTO JERUSALEM STREET, PROCEED AND ENTER JERUSALEM TAXI RANK, OFFLOAD AND LOAD ALL THE WAY.

RETURN ROUTE:

FROM JERUSALEM TAXI RANK, LOAD, TURN RIGHT INTO BOOM STREET, PROCEED TO DR SALVAGE, PROCEED TO SOUTPAN ROAD, PROCEED AND TURN LEFT INTO SOUTPAN, PROCEED TO STORMVOEL, PROCEED TO MASAKHANE ROAD, PROCEED AND TURN RIGHT INTO ZASM STREET, TURN RIGHT INTO MASAKHANE STREET, PROCEED AND ENTER DENNEBOOM TAXI RANK, OFFLOAD AND LOAD ALL THE WAY

7.1.1.1 DENNEBOOM/MAMELODI EAST TAXI RANK (Origin), MARABASTAD VIA GEZINA/SOUTPAN/CHAMBELIN (Destination) - GPTSHMATA1903A3(1001MY1001IF00052051)FROM MAMELODI EAST TAXI RANK, LOAD, TURN LEFT INTO TSAMAYA ROAD, TURN RIGHT INTO CROSS ROAD, PROCEED INTO LEDWABA STREET, PROCEED INTO SIBANDA STREET, TURN RIGHT INTO TSAMAYA ROAD, PASS DENNEBOOM TAXI RANK, PROCEED TO STORMVEOL ROAD, PROCEED TO MICHAEL BRINK STREET, TURN LEFT INTO D.F. MALAN, TURN RIGHT INTO H.F VERWOED DRIVE, PROCEED AND TURN RIGHT INTO DR SALVAGE ROAD, PROCEED TURN LEFT INTO BLOED STREET, PROCEED TURN RIGHT INTO JERUSALEM STREET, PROCEED AND ENTER JERUSALEM TAXI RANK, OFFLOAD AND LOAD ALL THE WAY.

RETURN ROUTE:

FROM JERUSALEM TAXI RANK, LOAD, PROCEED TO BOOM STREET, PROCEED AND TURN LEFT INTO DR SALVAGE STREET, PROCEED AND TURN LEFT INTO VOORTREKKER ROAD, PROCEED TURN RIGHT INTO FREDERIKA STREET, PROCEED AND TURN RIGHT INTO FRATES STREET, PROCEED AND TURN LEFT INTO MICHAEL BRINK, PROCEED TO STORMVOEL ROAD, PROCEED AND TURN RIGHT INTO MASAKHANE ROAD, PROCEED INTO TSAMAYA ROAD, TURN LEFT INTO SIBANDA STREET, TURN RIGHT INTO LEDWABA STREET, PROCEED INTO CROSS ROAD, PROCEED AND TURN LEFT INTO TSAMAYA ROAD, PROCEED AND ENTER MAMELODI EAST TAXI RANK, OFFLOAD AND ALL THE WAY.

7.1.1.2 DENNEBOOM/MAMELODI EAST TAXI RANK (Origin), MARABASTAD VIA GEZINA/SOUTPAN/CHAMBELIN (Destination) - GPTSHMATA1903(1001MY1001IF00052042)(A) FROM DENNEBOOM TAXI RANK, LOAD, TURN LEFT INTO TSAMAYA ROAD, PROCEED TO STORMVEOL ROAD, PROCEED TO MICHAEL BRINK STREET, TURN LEFT INTO D.F. MALAN, TURN RIGHT INTO H.F VERWOED DRIVE, PROCEED AND TURN RIGHT INTO DR SALVAGE ROAD, PROCEED TURN LEFT INTO BLOED STREET, PROCEED TURN RIGHT INTO JERUSALEM STREET, PROCEED AND ENTER JERUSALEM TAXI RANK, OFFLOAD AND LOAD ALL THE WAY.

RETURN ROUTE:

FROM JERUSALEM TAXI RANK, LOAD, PROCEED TO BOOM STREET, PROCEED AND TURN LEFT INTO DR SALVAGE STREET, PROCEED AND TURN LEFT INTO VOORTREKKER ROAD, PROCEED TURN RIGHT INTO FREDERIKA STREET, PROCEED AND STURN RIGHT INTO FRATES STREET, PROCED AND TURN LEFT INTO MICHAEL BRIK, PROCEED TO STORMVOEL ROAD, PROCEED AND TURN RIGHT INTO MASAKHANE ROAD, PROCEED AND TURN RIGHT INTO ZASM STREET, TURN RIGHT INTO MASAKHANE STREET, PROCEED AND

ENTER DENNEBOOM TAXI RANK, OFFLOAD AND LOAD ALL THE WAY.

7.1.1.2 DENNEBOOM STATION MAIN TAXI RANK (Origin), BOSMAN STATION TAXI RANK (Destination) -GPTSHMATA1902(1001MY1001K100052041)FROM DENNEBOOM STATION MAIN TAXI RANK, LOAD, PROCEED STRAIGHT INTO MASAKHANE ROAD, PROCEED STRAIGHT INTO WATLOO ROAD, PROCEED STRAIGHT INTO WATERMEYER ROAD, PROCEED AND TURN RIGHT INTO N4 WEST, PROCEED STRAIGHT INTO PRETORIUS STREET, PROCEED AND TURN LEFT INTO GORDON ROAD, LOAD AND OFFLOAD, PROCEED AND TURN RIGHT INTO DUNCAN STREET, OFFLOAD ONLY, PROCEED AND TURN RIGHT INTO LYNWOOD ROAD, LOAD AND OFFLOAD, PROCEED AND TURN RIGHT INTO PARK STREET, OFFLOAD, PROCEED AND PASS LOFTUS STADIUM, PROCEED AND TURN LEFT INTO ANDRIES STREET OFFLOAD PROCEED AND TURN RIGHT INTO BOSMAN STATION MAIN TAXI RANK, LOAD AND OFFLOAD.

RETURN USING SAME ROUTE:

- 7.1.1.2 MAMELODI EAST TEMPORARY ALLOCATED TAXI RANK (Origin), ROSSLYN MAIN TAXI RANK (Destination) -GPTSH(MATA)1931A1(10024D1001Q600170903)From Mamelodi East informal Taxi Rank join Baviaan Road proceed and turn left into Zambezi/ cullinan Road proceed, drop and load at Baviaanspoort, kameeldrift, Zambezi Shopping mall, kolonade, Sinoville proceed and turn right into Lavender road, turn left into Onderstepoort, proceed and pass Akasia proceed and join Brits Road proceed and join Rosslyn road proceed and turn left into Rosslyn Shopping Centre proceed and turn left into Rosslyn Taxi Rank drop and load all the way.
- 7.1.1.2 DENNEBOOM/MAMELODI EAST TAXI RANK (Origin), SOSHANGUVE (SOSHANGUVE) (Destination) -GPTSH(MATA)1936A(1001QA1000MW00170899)From Denneboom Taxi Rank in Mamelodi via Stormvoel Road into N1 High way join to Bakwena Platinum Road- join Mabopane High Way (R80) – join Commissioner Street- proceed and turn right into Buitekant Street – proceed and turn left into Rietgat Taxi Rank and back to Mamelodi using the same route off loading only.

From Rietgat Taxi rank in Soshanguve- turn right into Buitekant Street- proceed into Commissioner Street – join Mabopane High Way (R80) join Bakwena Platinum Road join N1 High Way into Stormvoel Road turn right into Denneboom Taxi rank off loading only and return back to Soshanguve using the same route. ALTERNATIVE ROUTE

From Denneboom Taxi Rank in Mamelodi turn left into Stormvoel road, proceed with Stormvoel road, turn right into N1 Pietersburg High Way proceed and turn left into Walmanstal R163 road proceed and turn right into Hammanskraal R101 road, turn right into Rooival R101 road proceed and turn right into Soutpans M35 road, proceed and turn left into Soshanguve road and turn right into Commissioner road proceed and turn right into Buitekant Street proceed and turn left into Rietgat Taxi Rank in Soshanguve and return using the same route(back to denneboom taxi rank) in Mamelodi.

7.1.1.2 DENNEBOOM\MAMELODI MAIN TAXI RANK (Origin), DE LA REY (Lyttleton Manor) (Destination) -

GPTSH(MATA)1938(1001P91372YD00170574)ALTERNATIVE

From Denneboom – Simon Ver Mooten turn left proceed – drop and load on corner Hans Strydom (M10) and R104 (Bronkhorstpruit) proceed straight drop and load into Mooiplaas A.H. proceed into Pienaarspoort A.H. area drop and load proceed and turn right on R515 (R25) Kempton park.

Proceed into Bapsfontein A.H. Road. Proceed drop & load in Donkerhoek A.H. area proceed drop/load in Boschkop A.H. area proceed drop/load in Kanana informal settlement area.

Proceed and turn left into R25 drop/load on Rietfontein A.H. area proceed drop/load in Dorstfontein A.H. area proceed drop/load in Vaalbank A.H. area. Proceed and turn left into Dela Ray street proceed turn right into Lamhan street informal taxi rank.

Return the same route drop off and load all the way.

RETURN ROUTE

From Onbekend informal taxi rank proceed straight on R25 Bronkhorstpruit Road proceed and pass corner M6 and R25 informal taxi rank proceed on R25 north and turn left into R515 (R25) proceed and turn left into R104 proceed and turn right into Hans Strydom proceed into Mamelodi East taxi rank drop off and load all the way.

7.1.1.2 Silverton (Old Pretoria Rd) (Origin), Silverton (Old Pretoria Rd) (Destination) -

GPTSH(MATA)1937(1000PH1000PH00170570)FROM SILVERTON RAILWAY STATION TO AROUND SILVERTON AREA

From Silverton station on Moreleta street towards west proceed straight turn left into Cresswell street proceed turn right into Pretoria Road proceed straight turn left into Cussonia street proceed straight turn left into Onida street proceed join Fakkel street proceed straight turn left into Moreleta street to Silverton station load and off load. Drop off and load all the way.

B. From Silverton station on Moreleta street toward west into Dykor street proceed straight turn left into Pretoria street proceed and turn right into Fakkel street proceed and turn left into President street proceed straight turn left into Van wyk street proceed straight turn left into Jansmyn street proceed and turn right into Fountain street proceed turn left into Moreleta street. Proceed up to Silverton station informal taxi rank, drop off and load all the way.

7.1.1.2 Silverton (Old Pretoria Rd) (Origin), EASTLYN PLAZA MAIN TAXI RANK (Destination) -

GPTSH(MATA)1936(1000PH1001TZ00170565)From Silverton station on Moreleta street proceed straight towards west turn right into Dykor street proceed straight, turn left into Stormvoel street proceed straight turn right into Malgas road and turn left into East Lynn taxi rank. Drop off and load all the way.

B. From Silverton station on Moreleta street towards west proceed straight turn right into Cresswell street proceed turn

left into koedoespoort street proceed straight into Baviaanspoort road and turn left into Malgas street and turn left into East Lynn taxi tank. Drop off and load all the way.

7.1.1.2 DENNEBOOM/MAMELODI MAIN TAXI RANK (Origin), CENTURION TAXI RANK (Destination) -

GPTSH(MATA)1935(1001P91001KT00170561)ALTERNATIVE: From N1 turn left into Rigel Avenue, turn right into Rigel Avenue proceed straight and turn left into Nepture street proceed and turn left into Orion street and turn right into Muskejaad street proceed turn right into Cliff street proceed into Skilpal street proceed and turn left into Elephant street proceed and turn left into Cliff street.

Proceed and off rand into Delmas Road turn right into Hans strydom proceed and join M10 Sunderland Ridge turn left into Kruger Avenue turn right into Hofmeyer turn left into Botha Avenue proceed and turn right into M19 Cantonment Road.

Proceed and join Rabie proceed and turn left into Jean Avenue proceed and turn right into Hendrick Verwoed Avenue. Proceed and turn left into Embarkment road proceed and turn right into Gordon Hood and turn left into Heuwel Avenue proceed and turn right into Mike Crawford street proceed into Centurion taxi rank. RETURN ROUTE FROM CENTURION TO MAMELODI

Nellmapius to John Voster.

From Centurion main taxi rank proceed and turn right into South street proceed and turn right into Heuwel street proceed and turn left into John Voster proceed and turn left into Nellmapius road proceed straight pass R21 proceed and turn left into Delmas Road proceed and turn right into N1 north proceed and join N4 proceed and turn left into Water Meyer proceed and join Watloo Road proceed and turn right into Tsamaya Road, proceed and turn right into Denneboom main taxi rank.

- 7.1.1.2 DENNEBOOM STATION MAIN TAXI RANK (Origin), Gapamadi (Greater Groblersdal Rural) (Destination) -GPSTH(MATA)1934 (1001MY52096L10170534)DENNEBOOM /MAMELODI EAST TAXI RANK. GA-GAPANE MAIN TAXI RANK FROM DENNEBOOM/MAMELODI EAST TAXI RANK, LOAD, TURN LEFT INTO TSAMAYA ROAD, PROCEED STRAIGHT AND JOIN STORMVOEL ROAD, TURN RIGHT INTO N1 NORTH, OFFRAMP INTO TZANEEN ROAD, PROCEED AND PASS PIETERSBURG, TURN RIGHT INTO SOLOMON DALE ROAD, PROCEED AND PASS MOEKETSI RAILWAY STATION, JOIN DUIWELKLOOF ROAD, TURN LEFT INTO MODJADJI DRIVE , TURN LEFT INTO GA-KGAPANE MAIN TAXI RANK. OFF-LOAD AND LOAD. RETURN BACK SAME ROUTE TO DENNEBOOM /MAMELODI EAST TAXI RANK.
- 7.1.1.2 DENNEBOOM STATION MAIN TAXI RANK (Origin), DENNILTON MAIN TAXI RANK* (Destination) -GPSTH(MATA)1933 (1001MY10020G00170533)FROM DENNEBOOM/ MAMELODI EAST TAXI RANK LOAD, TURN RIGHT INTO TSAMAYA ROAD, PROCEED AND TURN LEFT INTO BAVIAAN ROAD, PROCEED STRAIGHT AND JOIN MOLOTO, PROCEED AND PASS MOLOTO VILLAGE, PROCEED AND TURN LEFT INTO KWAMHLANGA TAXI RANK, OFF LOAD AND RETURN BACK TO MOLOTO ROAD, PROCEED AND TURN RIGHT INTO DENNILTON ROAD, PROCEED AND OFFF LOAD AT MOTHETSI SHOPPING CENTER, PHILADELPHIA HOSPITAL, TURN RIGHT INTO VERINA ROAD, TURN LEFT INTO DENNILTON TAXI RANK, OFFLOAD AND LOAD.

RETURN BACK SAME ROUTE TO DENNEBOOM /MAMELODI EAST TAXI RANK.

- 7.1.1.3 DENNEBOOM/MAMELODI EAST TAXI RANK (Origin), Cullinan (Oak Ave & R513) (Destination) -GPTSH(MATA)1930(1001QA1000Q210120460)FROM DENNEBOOM/ MAMELODI EAST TAXI RANK LOAD, TURN RIGHT INTO TSAMAYA ROAD, PROCEED AND TURN LEFT INTO BAVIAAN ROAD, PROCEED AND RIGHT INTO CULLINAN ROAD, PROCEED STRAIGHT INTO CULLINAN SHOPPING CENTRE DROP OFF AND LOAD, AND RETURN BACK SAME ROUTE TO DENNEBOOM /MAMELODI EAST TAXI RANK.
- 7.1.1.3 DENNEBOOM/MAMELODI EAST TAXI RANK (Origin), TEMBISA OAKMOOR TAXI RANK (Destination) -GPTSHMATA1932A1(1001MY1001MK10052127)FROM DENNEBOOM/MAMELODI EAST TAXI RANK LOAD, PROCEED AND JOIN MASAKHANE ROAD, PROCEED AND JOIN WATLOO ROAD, PROCEED AND JOIN WATER MEYER ROAD, TURN RIGHT INTO N4 WEST, PROCEED AND TURN LEFT INTO N1 SOUTH, PROCEED TURN LEFT INTO BOTHA AVENUE, DROP OFF AT IRENE STATION, PROCEED AND JOIN IRENE ROAD, PROCEED STRAIGHT UNTIL AT OLIFANTS FONTEIN ROAD DROP OFF, PROCEED AND PASS TEMBISA HOSPITAL DROP OFF, PROCEED AND JOIN BRIAN MAZIBUKO STREET, PROCEED STRAIGHT INTO TEMBISA OAKMOOR TAXI RANK DROP OFF AND LOAD.

RETURN BACK THE SAME ROUTE.

7.1.1.3 DENNEBOOM/MAMELODI EAST TAXI RANK (Origin), TEMBISA OAKMOOR TAXI RANK (Destination) -GPTSHMATA1932(1001MY1001MK10052126)FROM DENNEBOOM/MAMELODI EAST TAXI RANK LOAD, PROCEED AND JOIN MASAKHANE ROAD, PROCEED AND JOIN WATLOO ROAD, PROCEED AND JOIN WATER MEYER ROAD, TURN RIGHT INTO N4 WEST, PROCEED AND TURN LEFT INTO N1 SOUTH, PROCEED TURN LEFT INTO JAN SMUTS OFF RAMP (R21) PROCEED AND TURN LEFT INTO OLIFANTSFONTEIN OFF RAMP, TURN RIGHT OLD KEMPTON PARK ROAD DROP OFF, PROCEED STRAIGHT AND TURN LEFT INTO OLD KEMPTON PARK DROP OFF ROAD, TURN RIGHT INTO TEMBISA SOUTH ROAD DROP OFF, PROCEED AND TURN LEFT INTO BRIAN MAZIBUKO STREET DROP OFF, PROCEED STRAIGHT INTO TEMBISA OAKMOOR TAXI RANK DROP OFF AND LOAD. RETURN BACK THE SAME ROUTE.

7.1.1.3 DENNEBOOM/MAMELODI EAST TAXI RANK (Origin), WONDERBOOM STATION/WONDERPARK/ROSSLYN (Destination) - GPTSHMATA1931A1(1001MY1000N900052125)FROM DENNEBOOM/MAMELODI EAST TAXI RANK LOAD, INTO TSAMAYA ROAD PROCEED AND JOIN STORMVOEL PROCEED TURN RIGHT INTO N1 TO PIETERSBURG PROCEED TURN LEFT INTO ZAMBESI DRIVE PROCEED PASS KOLONADE, SINOVILLE PROCEED AND TURN RIGHT INTO LAVENDER ROAD, TURN LEFT INTO ONDERSTEPOORT, PROCEED AND PASS AKASIA, PROCEED AND JOIN BRITS ROAD PROCEED AND JOIN ROSSELYN ROAD, PROCEED STRAIGHT INTO ROSSLYN TAXI RANK DROP OFF AND LOAD.

RETURN BACK THE SAME ROUTE. DROP OFF AND LOAD.

7.1.1.3 DENNEBOOM/MAMELODI EAST TAXI RANK (Origin), WONDERBOOM STATION/WONDERPARK/ROSSLYN (Destination) - GPTSHMATA1931(1001MY1000N800052124)FROM DENNEBOOM/MAMELODI EAST TAXI RANK LOAD, INTO TSAMAYA ROAD PROCEED AND JOIN STORMVOEL PROCEED TURN RIGHT INTO N1 TO PIETERSBURG PROCEED TURN LEFT INTO ZAMBESI DRIVE PROCEED PASS KOLONADE, SINOVILLE PROCEED AND TURN RIGHT INTO LAVENDER ROAD, TURN LEFT INTO ONDERSTEPOORT ROAD TURN LEFT INTO M1 TO PRETORIA PROCEED UPTO WONDERBOOM STATION DROP OFF AND LOAD, TURN RIGHT INTO RACHEL DE BEER STREET PROCEED PASS THERESA PARK DROP OFF, PROCEED ON RACHEL DE BEER, PROCEED AND JOIN BRITS ROAD, CROSS OVER (R80) MABOPANE HIGHWAY TURN RIGHT INTO HEINRICH AVENUE TURN RIGHT INTO WONDERPARK SHOPPING CENTRE DROP OFF AND LOAD, FROM WONDERPARK SHOPPING CENTRE TURN LEFT INTO HEINRICH AVENUE TURN LEFT INTO BRITS ROAD PROCEED AND TURN LEFT INTO R80 MABOPANE HIGHWAY PROCEED UNTIL AT ROSSLYN OFF RAMP TURN LEFT INTO BRITS ROAD PROCEED AND JOIN ROSSLYN ROAD INTO ROSSLYN SHOPPING CENTRE DROP OFF AND LOAD,

RETURN BACK SAME ROUTE TO WONDERBOOM STATION, TURN RIGHT INTO ONDERSTEPOORT ROAD PROCEED AND TURN RIGHT INTO LAVENDER ROAD PROCEED AND TURN LEFT INTO ZAMBESI ROAD PROCEED, PASS SINOVILLE, PASS KOLONADE PROCEED AND TURN RIGHT INTO N1 SOUTH PROCEED AND TURN LEFT INTO STORNVOEL / MAMELODI OFF RAMP PROCEED AND TURN LEFT STORMVOEL ROAD TURN RIGHT INTO MASAKHANE ROAD TURN RIGHT INTO ZASM STREET, TURN RIGHT INTO DENNEBOOM STATION DROP OFF.

7.1.1.3 DENNEBOOM STATION MAIN TAXI RANK (Origin), EKANGALA TEMPORARY ALLOCATED TAXI RANK (Destination) - GPTSHMATA1929(1001MY1201D410052123)FROM DENNEBOOM STATION LOAD, TURN RIGHT INTO TSAMAYA ROAD, PROCEED AND TURN LEFT INTO BAVIAAN ROAD,PROCEED AND RIGHT INTO CULLINAN ROAD, PROCEED AND PASS CULLINAN SHOPPING CENTRE, PROCEED AND TURN LEFT INTO BRONKORSPRUIT ROAD, PROCEED AND TURN RIGHT INTO EKANGALA TAXI RANK, OFFLOAD AND LOAD.

RETURN SAME ROUTE

7.1.1.3 DENNEBOOM/MAMELODI EAST TAXI RANK (Origin), CENTURION TAXI RANK (Destination) -GPTSHMATA1926(1001MY1001KT00052120)FROM DENNEBOOM/MAMELODI EAST MAIN TAXI RANK, LOAD, PROCEED INTO MASAKHANE ROAD, PROCEED INTO WATLOO ROAD, PROCEED INTO WATERMEYER ROAD, PROCEED AND TURN RIGHT INTO N4 WEST, PROCEED ANDD TURN LEFT INTO N1 SOUTH, PROCEED AND OFFRAMP LEFT INTO JOHN VOSTER DRIVE, PROCEED AND TURN RIGHT INTO LENCHEN AVENUE, TURN LEFT INTO SOUTH STREET, TURN LEFT INTO CENTURION MAIN TAXI RANK, OFFLOAD AND LOAD.

RETURN TRIP.

FROM CENTURION MAIN TAXI RANK, LOAD, TURN RIGHT INTO SOUTH STREET, PROCEED AND TURN RIGHT INTO HEUEEL STREET, PROCEED AND TURN LEFT INTO JOHN VOSTER DRIVE, PROCEED AND TURN LEFT INTO N1 NORTH, PROCEED AND TURN LEFT INTO N4 EAST, PROCEED AND TURN LEFT INTO WATERMEYER ROAD, PROCEED AINTO WATLOO ROAD, TURN LEFT INTO ZASM STREET, PROCEED AND TURN RIGHT INTO MASAKHANE ROAD, PROCEED AND ENTER DENNEBOOM STATION MAIN TAXI RANK, OFFLOAD AND LOAD,

7.1.1.3 DENNEBOOM/MAMELODI EAST TAXI RANK (Origin), MIDRAND/ALEXANDRA/SANDTON CITY (Destination) -GPTSHMATA1927(1001MY1001KO10052121)FROM DENNEBOOM/MAMELODI EAST MAIN TAXI RANK, LOAD, PROCEED INTO MASAKHANE ROAD, PROCEED INTO WATLOO ROAD, PROCEED STRAIGHT INTO WATERMEYER ROAD, PROCEED AND TURN RIGHT INTO N4 WEST, PROCEED AND TURN LEFT N1 SOUTH, PROCEED AND PASS CENTURION, PROCEED TURN LEFT INTO OLD JOHANNESBURG ROAD, PROCEED AND TURN RIGHT INTO BRAKFONTEIN ROAD, PROCEED AND TURN LEFT INTO OLD JOHANNESBURG ROAD, PROCEED AND TURN RIGHT INTO R562 WEST, TURN LEFT INTO NOORDWYK LEYER ROAD, PLROCEED AND TURN LEFT INTO VODACOM BOULEVARD, OFFLOAD ONLY, TURN BACK INTO BOULEVARD ROAD, PROCEED

AND TURN LEFT INTO NOORDWYK LEYER ROAD, PROCEED AND TURN LEFT INTO NEW ROAD AVENUE, PROCEED AND TURN RIGHT INTO OLD PRETORIA MAIN ROAD, PROCEED AND TURN LEFT INTO SUID STREET, PROCEED INTO MIDRAND TAXI RANK, OFFLOAD ONLY, TURN RIGHT INTO SUID STREET, TURN LEFT INTO OLD PRETORIA MAIN ROAD, PROCEED AND TURN RIGHT INTO ALLENDALE ROAD, TURN LEFT MI SOUTH, PROCEED AND OFFRAMP LEFT INTO WOODMEAD ROAD, PROCEED AND TURN LEFT INTO WOODMEAD DRIVE, PROCEED AND TURN RIGHT INTO PRETORIA MAIN ROAD, PROCEED AND TURN LEFT INTO WATT AVENUE, PROCEED AND TURN RIGHT INTO PRETORIA MAIN ROAD, PROCEED AND TURN LEFT INTO WATT AVENUE, PROCEED AND TURN LEFT INTO THIRD AVENUE, PROCEED INTO ALEXANDER MAIN TAXI RANK, OFFLOAD ONLY, PROCEED AND TURN RIGHT INTO THIRD AVENUE, PROCEED AND TURN LEFT INTO OLD PRETORIA MAIN ROAD, PROCEED AND TURN RIGHT INTO M85 (ARTRIGHT DRIVE), PROCEED AND TURN LEFT INTO KATHERINE AVENUE, TURN RIGHT SANDTON CITY MAIN TAXI RANK, OFFLOAD AND LOAD.

RETURN BACK USING SAME ROUTE.

7.1.1.3 DENNEBOOM/MAMELODI EAST TAXI RANK (Origin), HAMMANSKRAAL/KOPANONG MAIN TAXI RANK (Destination) - GPTSHMATA1928(1001MY1001N100052122)FROM DENNEBOOM STATION MAIN TAXI RANK, LOAD, TURN LEFT INTO TSAMAYA ROAD, PROCEED STRAIGHT INTO STORMVOEL STREET, PROCEED AND TURN RIGHT INTO N1 NORTH, PROCEED TURN LEFT AT WALLMANSTHAL OFF RAMP, TURN RIGHT INTO R101 NORTH, PROCEED AND CROSS DOUGLAS ROAD, PROCEED AND TURN LEFT INTO HAMMANSKRAAL/KOPANONG MAIN TAXI RANK.

FROM HAMMANSKRAAL KOPANONG MAIN TAXI RANK, LOAD, TURN RIGHT INTO HERMAN STREET, TURN RIGHT INTO R101, TURN LEFT TOWARDS WALLMANSTHAL ROAD, PROCEED AND TURN RIGHT INTO N1 SOUTH, PROCEED AND TURN LEFT INTO STORMVOEL/MAMELODI OFF RAMP, PROCEED AND TURN LEFT STORMVOEL ROAD, PROCEED AND TURN RIGHT INTO MASAKHANE ROAD, TURN RIGHT INTO ZASM STREET, PROCEE INTO DENNEBOOM MAIN TAXI RANK. OFFLOAD AND LOAD

7.1.1.3 DENNEBOOM/MAMELODI EAST TAXI RANK (Origin), ONBEKEND/WELBEKEND TEMPORARY ALLOCATED TAXI RANK (Destination) - GPTSHMATA1924(1001MY1205UD00052118)FROM DENNEBOOM/MAMELODI EAST TAXI RANK LOAD, PROCEED AND JOIN MASAKHANE ROAD, PROCEED AND JOIN SIMON VER MOOTEN ROAD DROP OFF AND LOAD, PROCEED AND TURN LEFT INTO LYWOOD ROAD DROP OFF AND LOAD, PROCEED AND TURN RIGHT INTO HANS STRYDOM ROAD DROP OFF AND LOAD, PROCEED AND TURN LEFT INTO GARSFONTEIN ROAD DROP OFF AND LOAD, PROCEED AND PASS PRETORIA EAST HOSPITAL DROP OFF AND LOAD, PASS WOODLANDS BOULEVARD, MOOIKLOOF, RIETFONTIEN, GROOTFONTEIN, TIERPOORT, PROCEED AND TURN LEFT INTO R25 TO BRONKHORSPRUIT, PROCEED AND TURN LEFT INTO M6(LYNWOOD ROAD) DROP OFF AND LOAD.

RETURN BACK THE SAME ROUTE, DROP OFF AND LOAD.

7.1.1.4 DENNEBOOM/MAMELODI EAST TAXI RANK (Origin), BROOKLYN TAXI RANK (Destination) -GPTSHMATA1925(1001MY1000L300052119)FROM DENNEBOOM/MAMELODI EAST TAXI RANK LOAD, PROCEED AND JOIN MASAKHANE ROAD, PROCEED AND JOIN SIMON VER MOOTEN ROAD DROP OFF AND LOAD, PROCEED AND TURN RIGHT INTO N4, TO PRETORIA, PROCEED AND TURN LEFT INTO GORDON ROAD DROP OFF AND LOAD, PROCEED AND JOIN DUNCAN ROAD DROP OFF AND LOAD, PROCEED UPTO BROOKLYN SHOPPING CENTRE TAXI RANK DROP OFF AND LOAD.

RETURN ROUTE:

FROM BROOKLYN SHOPPING CENTRE TAXI RANK LOAD, PROCEED INTO DUNCAN STREET, PROCEED AND TURN RIGHT INTO LYNWOOD ROAD DROP OFF AND LOAD, PROCEED AND TURN LEFT INTO LYNBURN ROAD DROP OFF AND LOAD, PROCEED TURN RIGHT INTO WATER MEYER STREET DROP OFF AND LOAD, PROCEED AND JOIN WATLOO ROAD, TURN LEFT INTO ZASM ROAD, PROCEED STRAIGHT INTO DENNEBOOM/MAMELODI EAST TAXI RANK.

7.1.1.4 DENNEBOOM/MAMELODI EAST TAXI RANK (Origin), ELARDUSPARK VIA MORELETA PARK TEMPORARY ALLOCATED TAXI RANK (Destination) - GPTSHMATA1922(1001MY1205MT00052115)FROM DENNEBOOM/MAMELODI EAST TAXI RANK LOAD, PROCEED AND JOIN MASAKHANE ROAD, PROCEED AND JOIN WATLOO ROAD, PROCEED AND JOIN WATER MEYER STREET DROP OFF AND LOAD, PROCEED AND TURN RIGHT INTO CUSSONIA STREET DROP OFF AND LOAD, PROCEED AND TURN LEFT INTO MEIRING NAUDE STREET DROP OFF AND LOAD, PROCEED AND CROSS LYNWOOD ROAD, PROCEED STRAIGHT INTO N1 SOUTH, PROCEED STRIAGHT AND TURN LEFT INTO DELMAS OFF RAMP, TURN RIGHT INTO ELARDUS PARK SHOPPING CENTRE DROP OFF AND LOAD.

RETURN BACK THE SAME ROUTE, DROP OFF AND LOAD.

7.1.1.4 DENNEBOOM/MAMELODI EAST TAXI RANK (Origin), WOODLOANDS/MORELETA EAST TEMPORARY ALLOCATED TAXI RANK (Destination) - GPTSHMATA1923(1001MY1205MW00052116)FROM DENNEBOOM/MAMELODI EAST TAXI RANK LOAD, PROCEED AND JOIN MASAKHANE ROAD, TURN LEFT INTO SIMON VER MOOTEN ROAD

DROP OFF AND LOAD, PROCEED AND TURN LEFT INTO OLD PRETORIA ROAD DROP OFF AND LOAD, PROCEED TURN RIGHT INTO LIBERTAS ROAD DROP OFF AND LOAD, PROCEED TURN LEFT INTO STELLENBERG AVENUE DROP OFF AND LOAD, PROCEED AND TURN RIGHT INTO HANS STRYDOM ROAD DROP OFF AND LOAD, PROCEED AND TURN LEFT INTO OLYMPUS DRIVE DROP OFF AND LOAD, PROCEED AND JOIN DEVILLE BOIS MARVIL DRIVE DROP OFF AND LOAD, PROCEED AND PASS WOOD LANDS BOULEVARD AND GOLF COURT DROP OFF AND LOAD, PROCEED STRAIGHT UPTO OLIVEWOOD CENTRE DROP OFF AND LOAD, PROCEED STRAIGHT UPTO ELARDUS PARK SHOPPING CENTRE DROP OFF AND LOAD.

RETURN BACK THE SAME ROUTE, DROP OFF AND LOAD.

7.1.1.4 DENNEBOOM/MAMELODI EAST TAXI RANK (Origin), SILVERLAKE TEMORARY ALLOCATED TAXI RANK (Destination) - GPTSHMATA1920A1(1001MY1000MM00052113)FROM DENNEBOOM/MAMELODI EAST TAXI RANK LOAD, PROCEED INTO MASAKHANE ROAD, PROCEED AND JOIN SIMON VER MOOTEN ROAD DROP OFF AND LOAD, PROCEED AND TURN LEFT INTO OLD PRETORIA ROAD DROP OFF AND LOAD, PROCEED AND TURN RIGHT INTO LIBERTAS ROAD DROP OFF AND LOAD, PROCEED AND TURN LEFT INTO STELLENBERG ROAD DROP OFF AND LOAD, PROCEED AND PASS HANSDRIJDOM ROAD, PROCEED INTO TRADE CENTRE DROP OFF AND LOAD.

RETURN BACK THE SAME ROUTE, DROP OFF AND LOAD.

7.1.1.4 DENNEBOOM/MAMELODI EAST TAXI RANK (Origin), CONSTANTIA PARK TEMPORARY ALLOCATED TAXI RANK (Destination) - GPTSHMATA1921(1001MY1205OE00052114)FROM DENNEBOOM/MAMELODI EAST TAXI RANK LOAD, PROCEED AND JOIN MASAKHANE ROAD, PROCEED AND JOIN SIMON VER MOOTEN ROAD DROP OFF AND LOAD, PROCEED AND TURN RIGHT INTO LYNWOOD ROAD DROP OFF AND LOAD, PROCEED AND TURN LEFT INTO GENERAL LOUIS BOTHA AVENUE DROP OFF AND LOAD, PROCEED STRAIGHT AND TURN LEFT INTO ATTER BURY ROAD DROP OFF AND LOAD, PROCEED TURN RIGHT INTO JAQUELINE STREET DROP OFF AND LOAD, PROCEED TURN LEFT INTO SERENE STREET DROP OFF AND LOAD, PROCEED AND TURN LEFT INTO SERENE STREET DROP OFF AND LOAD, PROCEED AND TURN STREET DROP OFF AND LOAD, PROCEED AND TURN RIGHT INTO SERENE STREET DROP OFF AND LOAD, PROCEED AND TURN LEFT INTO SERENE STREET DROP OFF AND LOAD, PROCEED AND TURN LEFT INTO SERENE STREET DROP OFF AND LOAD, PROCEED AND TURN LEFT INTO SERENE STREET DROP OFF AND LOAD, PROCEED AND TURN LEFT INTO SERENE STREET DROP OFF AND LOAD, PROCEED AND TURN LEFT INTO SERENE STREET DROP OFF AND LOAD, PROCEED AND TURN LEFT INTO SERENE STREET DROP OFF AND LOAD, PROCEED AND TURN LEFT INTO DUVERNOY STREET DROP OFF AND LOAD, PROCEED AND TURN LEFT INTO DUVERNOY STREET DROP OFF AND LOAD, PROCEED STRAIGHT INTO CONSTANTIA PARK TEMPORARY ALLOCATED TAXI RANK DROP OFF AND LOAD.

RETURN BACK THE SAME ROUTE, DROP OFF AND LOAD.

7.1.1.4 DENNEBOOM/MAMELODI EAST TAXI RANK (Origin), SILVERLAKE TEMORARY ALLOCATED TAXI RANK (Destination) - GPTSHMATA1920(1001MY1000MM00052112)FROM DENNEBOOM/MAMELODI EAST TAXI RANK LOAD, PROCEED AND JOIN MASAKHANE ROAD, PROCEED AND JOIN SIMON VER MOOTEN ROAD DROP OFF AND LOAD, PROCEED AND TURN LEFT INTO LYNWOOD ROAD DROP OFF AND LOAD, PROCEED AND PASS HANSDRIJDOM ROAD, PROCEED STRAIGHT INTO SILVERLAKE TEMPORARY ALLOCATED TAXI RANK DROP OFF AND LOAD.

RETURN

FROM SILVERLAKE TEMPORARY ALLOCATED TAXI RANK LOAD, PROCEED AND JOIN LYNWOOD ROAD, PROCEED STRAIGHT AND TURN RIGHT INTO SIMON VER MOOTEN ROAD DROP OFF AND LOAD, PROCEED AND JOIN ZASAM STREET DROP OFF AND LOAD, PROCEED AND TURN RIGHT INTO MASAKHANE ROAD, PROCEED INTO DENNEBOOM/MAMELODI EAST TAXI RANK.

7.1.1.4 DENNEBOOM/MAMELODI EAST TAXI RANK (Origin), ERASMUS KLOOF TAXI RANK (Destination) -GPTSHMATA1919(1001MY10011Q00052099)FROM DENNEBOOM/MAMELODI EAST TAXI RANK LOAD, PROCEED INTO MASAKHANE ROAD, TURN LEFT INTO SIMON VER MOOTEN ROAD DROP OFF AND LOAD, PROCEED STRAIGHT AND TURN LEFT INTO LYNWOOD ROAD DROP OFF AND LOAD, TURN RIGHT INTO HANS STRYDOM ROAD DROP OFF AND LOAD, PROCEED AND TURN LEFT INTO DELFY STREET DROP OFF AND LOAD, PROCEED AND TURN RIGHT INTO RUBEN STEIN ROAD DROP OFF AND LOAD, PROCEED STRAIGHT INTO ERASMUS KLOOF TAXI RANK DROP OFF AND LOAD.

RETURN BACK THE SAME ROUTE, AND DROPPING OFF AND LOAD.

7.1.1.4 DENNEBOOM/MAMELODI EAST TAXI RANK (Origin), WATERKLOOF VIA LYNWOOD ROAD (BROOKLYN SHOPPING CENTRE) (Destination) - GPTSHMATA1918(1001MY1205O400052098)FROM DENNEBOOM/MAMELODI EAST TAXI RANK LOAD, PROCEED INTO MASAKHANE ROAD, PROCEED AND JOIN WATLOO ROAD, PROCEED AND JOIN WATER MEYER ROAD DROP OFF AND LOAD, PROCEED AND JOIN LYNBURG STREET DROP OFF AND LOAD, PROCEED AND TURN LEFT INTO GLENWOOD ROAD DROP OFF AND LOAD, TURN RIGHT INTO LYNWOOD ROAD DROP OFF AND LOAD, PROCEED STRAIGHT AND TURN LEFT INTO DUNCAN ROAD DROP OFF AND LOAD, TURN LEFT INTO CROWN STREET DROP OFF AND LOAD, PROCEED AND TURN RIGHT INTO BROOKLYN SHOPPING CENTRE DROP OFF AND LOAD. RETURN BACK THE SAME ROUTE, DROP OFF AND LOAD.

7.1.1.4 DENNEBOOM STATION MAIN TAXI RANK (Origin), NEW ROAD\B3 TEMPORARY ALLOCATED TAXI RANK (Destination) - GPTSHMATA1915(1001MY13743Y00052095)FROM DENNEBOOM STATION MAIN TAXI RANK LOAD, TURN LEFT INTO TSAMAYA ROAD ,TURN RIGHT INTO MAKHUBELA STREET, DROP OFF AND LOAD,TURN LEFT INTO SHABANGU STREET, DROP OFF AND LOAD, TURN RIGHT INTO SIBANDA STREET, DROP OFF AND LOAD, PROCEED AND TURN RIGHT INTO MASEHLE STREET, DROP OFF AND LOAD, TURN RIGHT INTO KUBONE STREET, DROP OFF AND LOAD,

RETURN

FROM KUBONE STREET, PROCEED INTO MAKHUBELA STREET, DROP OFF AND LOAD, PROCEED AND TURN LEFT INTO TSAMAYA ROAD, DROP OFF AND LOAD, TURN RIGHT INTO DENNEBOOM STATION MAIN TAXI RANK.DROP OFF AND LOAD.

7.1.1.4 DENNEBOOM/MAMELODI EAST TAXI RANK (Origin), WATERKLOOF VIA HYPERAMA (INFORMALTAXI RANK) (Destination) - GPTSHMATA1917(1001MY1205O400052097)FROM DENNEBOOM/MAMELODI EAST TAXI RANK LOAD, PROCEED INTO MASAKHANE ROAD, DROP OFF AND LOAD PROCEED AND JOIN WATLOO ROAD, DROP OFF AND LOAD, PROCEED AND JOIN WATER MEYER STREET, DROP OFF AND LOAD, TURN LEFT INTO GLENWOOD ROAD, DROP OFF AND LOAD PROCEED AND TURN RIGHT INTO INGERSOL ROAD DROP OFF AND LOAD, PROCEED AND JOIN LOIS AVENUE DROP OFF AND LOAD, PROCEED STRAIGHT AND TURN RIGHT INTO HYPERAMA SHOPPING CENTRE DROP OFF AND LOAD.

RETURN BACK THE SAME ROUTE TO DENNEBOOM/ MAMELODI EAST TAXI RANK DROP OFF AND LOAD.

1) AOGPGP0120825 2) DM RAMASEHLA 6106065455080	3) 11136, MAMELODI EAST, PRETORIA, 0122
3	MAMELODI AMALGAMATED TAXI ASSOCIATION
4) not available New OL6)	5) 1 x 15 (Seating) Gazette Number: GPGTSHW816 (13 Dec 2016)

7.1.) Proposed List of Routes

- 7.1.1.) Minibus taxi-type service
- 7.1.1.1. DENNEBOOM STATION MAIN TAXI RANK (Origin), NEW ROAD\B3 TEMPORARY ALLOCATED TAXI RANK (Destination) - GPTSHMATA1915(1001MY13743Y00052095)FROM DENNEBOOM STATION MAIN TAXI RANK LOAD, TURN LEFT INTO TSAMAYA ROAD, TURN RIGHT INTO MAKHUBELA STREET, DROP OFF AND LOAD, TURN LEFT INTO SHABANGU STREET, DROP OFF AND LOAD, TURN RIGHT INTO SIBANDA STREET, DROP OFF AND LOAD, PROCEED AND TURN RIGHT INTO MASEHLE STREET, DROP OFF AND LOAD, TURN RIGHT INTO KUBONE STREET, DROP OFF AND LOAD,

RETURN

FROM KUBONE STREET, PROCEED INTO MAKHUBELA STREET, DROP OFF AND LOAD, PROCEED AND TURN LEFT INTO TSAMAYA ROAD, DROP OFF AND LOAD, TURN RIGHT INTO DENNEBOOM STATION MAIN TAXI RANK.DROP OFF AND LOAD.

7.1.1.2. DENNEBOOM/MAMELODI EAST TAXI RANK (Origin), WATERKLOOF VIA LYNWOOD ROAD (BROOKLYN SHOPPING CENTRE) (Destination) - GPTSHMATA1918(1001MY1205O400052098)FROM DENNEBOOM/MAMELODI EAST TAXI RANK LOAD, PROCEED INTO MASAKHANE ROAD, PROCEED AND JOIN WATLOO ROAD, PROCEED AND JOIN WATER MEYER ROAD DROP OFF AND LOAD, PROCEED AND JOIN LYNBURG STREET DROP OFF AND LOAD, PROCEED AND TURN LEFT INTO GLENWOOD ROAD DROP OFF AND LOAD, TURN RIGHT INTO LYNWOOD ROAD DROP OFF AND LOAD, PROCEED STRAIGHT AND TURN LEFT INTO DUNCAN ROAD DROP OFF AND LOAD, TURN LEFT INTO CROWN STREET DROP OFF AND LOAD, PROCEED AND TURN RIGHT INTO BROOKLYN SHOPPING CENTRE DROP OFF AND LOAD.

RETURN BACK THE SAME ROUTE, DROP OFF AND LOAD.

7.1.1.3. DENNEBOOM/MAMELODI EAST TAXI RANK (Origin), WATERKLOOF VIA HYPERAMA (INFORMALTAXI RANK) (Destination) - GPTSHMATA1917(1001MY1205O400052097)FROM DENNEBOOM/MAMELODI EAST TAXI RANK LOAD, PROCEED INTO MASAKHANE ROAD, DROP OFF AND LOAD PROCEED AND JOIN WATLOO ROAD, DROP OFF AND LOAD, PROCEED AND JOIN WATER MEYER STREET, DROP OFF AND LOAD, TURN LEFT INTO GLENWOOD ROAD, DROP OFF AND LOAD PROCEED AND TURN RIGHT INTO INGERSOL ROAD DROP OFF AND LOAD, PROCEED AND JOIN LOIS AVENUE DROP OFF AND LOAD, PROCEED STRAIGHT AND TURN RIGHT INTO

HYPERAMA SHOPPING CENTRE DROP OFF AND LOAD.

RETURN BACK THE SAME ROUTE TO DENNEBOOM/ MAMELODI EAST TAXI RANK DROP OFF AND LOAD.

7.1.1.4. DENNEBOOM/MAMELODI EAST TAXI RANK (Origin), ERASMUS KLOOF TAXI RANK (Destination) -GPTSHMATA1919(1001MY10011Q00052099)FROM DENNEBOOM/MAMELODI EAST TAXI RANK LOAD, PROCEED INTO MASAKHANE ROAD, TURN LEFT INTO SIMON VER MOOTEN ROAD DROP OFF AND LOAD, PROCEED STRAIGHT AND TURN LEFT INTO LYNWOOD ROAD DROP OFF AND LOAD, TURN RIGHT INTO HANS STRYDOM ROAD DROP OFF AND LOAD, PROCEED AND TURN LEFT INTO DELFY STREET DROP OFF AND LOAD, PROCEED AND TURN RIGHT INTO RUBEN STEIN ROAD DROP OFF AND LOAD, PROCEED STRAIGHT INTO ERASMUS KLOOF TAXI RANK DROP OFF AND LOAD.

RETURN BACK THE SAME ROUTE, AND DROPPING OFF AND LOAD.

7.1.1.5. DENNEBOOM/MAMELODI EAST TAXI RANK (Origin), SILVERLAKE TEMORARY ALLOCATED TAXI RANK (Destination) - GPTSHMATA1920(1001MY1000MM00052112)FROM DENNEBOOM/MAMELODI EAST TAXI RANK LOAD, PROCEED AND JOIN MASAKHANE ROAD, PROCEED AND JOIN SIMON VER MOOTEN ROAD DROP OFF AND LOAD, PROCEED AND TURN LEFT INTO LYNWOOD ROAD DROP OFF AND LOAD, PROCEED AND PASS HANSDRIJDOM ROAD, PROCEED STRAIGHT INTO SILVERLAKE TEMPORARY ALLOCATED TAXI RANK DROP OFF AND LOAD.

RETURN

FROM SILVERLAKE TEMPORARY ALLOCATED TAXI RANK LOAD, PROCEED AND JOIN LYNWOOD ROAD, PROCEED STRAIGHT AND TURN RIGHT INTO SIMON VER MOOTEN ROAD DROP OFF AND LOAD, PROCEED AND JOIN ZASAM STREET DROP OFF AND LOAD, PROCEED AND TURN RIGHT INTO MASAKHANE ROAD, PROCEED INTO DENNEBOOM/MAMELODI EAST TAXI RANK.

7.1.1.6. DENNEBOOM/MAMELODI EAST TAXI RANK (Origin), CONSTANTIA PARK TEMPORARY ALLOCATED TAXI RANK (Destination) - GPTSHMATA1921(1001MY1205OE00052114)FROM DENNEBOOM/MAMELODI EAST TAXI RANK LOAD, PROCEED AND JOIN MASAKHANE ROAD, PROCEED AND JOIN SIMON VER MOOTEN ROAD DROP OFF AND LOAD, PROCEED AND TURN RIGHT INTO LYNWOOD ROAD DROP OFF AND LOAD, PROCEED AND TURN LEFT INTO GENERAL LOUIS BOTHA AVENUE DROP OFF AND LOAD, PROCEED STRAIGHT AND TURN LEFT INTO ATTER BURY ROAD DROP OFF AND LOAD, PROCEED TURN RIGHT INTO WINDSOR DRIVE DROP OFF AND LOAD, PROCEED AND TURN RIGHT INTO JAQUELINE STREET DROP OFF AND LOAD, PROCEED TURN LEFT INTO SERENE STREET DROP OFF AND LOAD, PROCEED AND TURN LEFT INTO SERENE STREET DROP OFF AND LOAD, PROCEED AND TURN LEFT INTO SERENE STREET DROP OFF AND LOAD, PROCEED AND TURN LEFT INTO SERENE STREET DROP OFF AND LOAD, PROCEED AND TURN LEFT INTO SERENE STREET DROP OFF AND LOAD, PROCEED AND TURN LEFT DROP OFF AND LOAD, PROCEED AND TURN LEFT INTO DUVERNOY STREET DROP OFF AND LOAD, PROCEED STRAIGHT INTO CONSTANTIA PARK TEMPORARY ALLOCATED TAXI RANK DROP OFF AND LOAD.

RETURN BACK THE SAME ROUTE, DROP OFF AND LOAD.

7.1.1.7. DENNEBOOM/MAMELODI EAST TAXI RANK (Origin), SILVERLAKE TEMORARY ALLOCATED TAXI RANK (Destination) - GPTSHMATA1920A1(1001MY1000MM00052113)FROM DENNEBOOM/MAMELODI EAST TAXI RANK LOAD, PROCEED INTO MASAKHANE ROAD, PROCEED AND JOIN SIMON VER MOOTEN ROAD DROP OFF AND LOAD, PROCEED AND TURN LEFT INTO OLD PRETORIA ROAD DROP OFF AND LOAD, PROCEED AND TURN RIGHT INTO LIBERTAS ROAD DROP OFF AND LOAD, PROCEED AND TURN LEFT INTO STELLENBERG ROAD DROP OFF AND LOAD, PROCEED AND PASS HANSDRIJDOM ROAD, PROCEED INTO TRADE CENTRE DROP OFF AND LOAD.

RETURN BACK THE SAME ROUTE, DROP OFF AND LOAD.

7.1.1.8. DENNEBOOM/MAMELODI EAST TAXI RANK (Origin), WOODLOANDS/MORELETA EAST TEMPORARY ALLOCATED TAXI RANK (Destination) - GPTSHMATA1923(1001MY1205MW00052116)FROM DENNEBOOM/MAMELODI EAST TAXI RANK LOAD, PROCEED AND JOIN MASAKHANE ROAD, TURN LEFT INTO SIMON VER MOOTEN ROAD DROP OFF AND LOAD, PROCEED AND TURN LEFT INTO OLD PRETORIA ROAD DROP OFF AND LOAD, PROCEED TURN RIGHT INTO LIBERTAS ROAD DROP OFF AND LOAD, PROCEED TURN LEFT INTO STELLENBERG AVENUE DROP OFF AND LOAD, PROCEED AND TURN RIGHT INTO HANS STRYDOM ROAD DROP OFF AND LOAD, PROCEED AND TURN LEFT INTO OLYMPUS DRIVE DROP OFF AND LOAD, PROCEED AND JOIN DEVILLE BOIS MARVIL DRIVE DROP OFF AND LOAD, PROCEED AND PROCEED AND PROCEED BOULEVARD AND GOLF COURT DROP OFF AND LOAD, PROCEED STRAIGHT UPTO OLIVEWOOD CENTRE DROP OFF AND LOAD, PROCEED STRAIGHT UPTO ELARDUS PARK SHOPPING CENTRE DROP OFF AND LOAD.

RETURN BACK THE SAME ROUTE, DROP OFF AND LOAD.

7.1.1.9. DENNEBOOM/MAMELODI EAST TAXI RANK (Origin), ELARDUSPARK VIA MORELETA PARK TEMPORARY

ALLOCATED TAXI RANK (Destination) - GPTSHMATA1922(1001MY1205MT00052115)FROM DENNEBOOM/MAMELODI EAST TAXI RANK LOAD, PROCEED AND JOIN MASAKHANE ROAD, PROCEED AND JOIN WATLOO ROAD, PROCEED AND JOIN WATER MEYER STREET DROP OFF AND LOAD, PROCEED AND TURN RIGHT INTO CUSSONIA STREET DROP OFF AND LOAD, PROCEED AND TURN LEFT INTO MEIRING NAUDE STREET DROP OFF AND LOAD, PROCEED AND CROSS LYNWOOD ROAD, PROCEED STRAIGHT INTO N1 SOUTH, PROCEED STRIAGHT AND TURN LEFT INTO DELMAS OFF RAMP, TURN RIGHT INTO ELARDUS PARK SHOPPING CENTRE DROP OFF AND LOAD.

RETURN BACK THE SAME ROUTE, DROP OFF AND LOAD.

7.1.1.1 DENNEBOOM/MAMELODI EAST TAXI RANK (Origin), BROOKLYN TAXI RANK (Destination) -

GPTSHMATA1925(1001MY1000L300052119)FROM DENNEBOOM/MAMELODI EAST TAXI RANK LOAD, PROCEED AND JOIN MASAKHANE ROAD, PROCEED AND JOIN SIMON VER MOOTEN ROAD DROP OFF AND LOAD, PROCEED AND TURN RIGHT INTO N4, TO PRETORIA, PROCEED AND TURN LEFT INTO GORDON ROAD DROP OFF AND LOAD, PROCEED AND JOIN DUNCAN ROAD DROP OFF AND LOAD, PROCEED UPTO BROOKLYN SHOPPING CENTRE TAXI RANK DROP OFF AND LOAD.

RETURN ROUTE:

FROM BROOKLYN SHOPPING CENTRE TAXI RANK LOAD, PROCEED INTO DUNCAN STREET, PROCEED AND TURN RIGHT INTO LYNWOOD ROAD DROP OFF AND LOAD, PROCEED AND TURN LEFT INTO LYNBURN ROAD DROP OFF AND LOAD, PROCEED TURN RIGHT INTO WATER MEYER STREET DROP OFF AND LOAD, PROCEED AND JOIN WATLOO ROAD, TURN LEFT INTO ZASM ROAD, PROCEED STRAIGHT INTO DENNEBOOM/MAMELODI EAST TAXI RANK.

7.1.1.1 DENNEBOOM/MAMELODI EAST TAXI RANK (Origin), ONBEKEND/WELBEKEND TEMPORARY ALLOCATED TAXI RANK (Destination) - GPTSHMATA1924(1001MY1205UD00052118)FROM DENNEBOOM/MAMELODI EAST TAXI RANK LOAD, PROCEED AND JOIN MASAKHANE ROAD, PROCEED AND JOIN SIMON VER MOOTEN ROAD DROP OFF AND LOAD, PROCEED AND TURN LEFT INTO LYWOOD ROAD DROP OFF AND LOAD, PROCEED AND TURN RIGHT INTO HANS STRYDOM ROAD DROP OFF AND LOAD, PROCEED AND TURN LEFT INTO GARSFONTEIN ROAD DROP OFF AND LOAD, PROCEED AND PASS PRETORIA EAST HOSPITAL DROP OFF AND LOAD, PASS WOODLANDS BOULEVARD, MOOIKLOOF, RIETFONTIEN, GROOTFONTEIN, TIERPOORT, PROCEED AND TURN LEFT INTO R25 TO BRONKHORSPRUIT, PROCEED AND TURN LEFT INTO M6(LYNWOOD ROAD) DROP OFF AND LOAD.

RETURN BACK THE SAME ROUTE, DROP OFF AND LOAD.

7.1.1.1 DENNEBOOM/MAMELODI EAST TAXI RANK (Origin), MIDRAND/ALEXANDRA/SANDTON CITY (Destination) -GPTSHMATA1927(1001MY1001KO10052121)FROM DENNEBOOM/MAMELODI EAST MAIN TAXI RANK, LOAD, PROCEED INTO MASAKHANE ROAD, PROCEED INTO WATLOO ROAD, PROCEED STRAIGHT INTO WATERMEYER ROAD, PROCEED AND TURN RIGHT INTO N4 WEST, PROCEED AND TURN LEFT N1 SOUTH, PROCEED AND PASS CENTURION, PROCEED TURN LEFT INTO OLD JOHANNESBURG ROAD, PROCEED AND TURN RIGHT INTO BRAKFONTEIN ROAD, PROCEED AND TURN LEFT INTO OLD JOHANNESBURG ROAD, PROCEED AND TURN RIGHT INTO R562 WEST, TURN LEFT INTO NOORDWYK LEYER ROAD, PLROCEED AND TURN LEFT INTO VODACOM BOULEVARD, OFFLOAD ONLY, TURN BACK INTO BOULEVARD ROAD, PROCEED AND TURN LEFT INTO NOORDWYK LEYER ROAD, PROCEED AND TURN LEFT INTO NEW ROAD AVENUE. PROCEED AND TURN RIGHT INTO OLD PRETORIA MAIN ROAD, PROCEED AND TURN LEFT INTO SUID STREET, PROCEED INTO MIDRAND TAXI RANK, OFFLOAD ONLY, TURN RIGHT INTO SUID STREET, TURN LEFT INTO OLD PRETORIA MAIN ROAD, PROCEED AND TURN RIGHT INTO ALLENDALE ROAD, TURN LEFT MI SOUTH, PROCEED AND OFFRAMP LEFT INTO WOODMEAD ROAD, PROCEED AND TURN LEFT INTO WOODMEAD DRIVE, PROCEED AND TURN RIGHT INTO PRETORIA MAIN ROAD, PROCEED AND TURN LEFT INTO WATT AVENUE, PROCEED AND TURN LEFT INTO THIRD AVENUE, PROCEED INTO ALEXANDER MAIN TAXI RANK, OFFLOAD ONLY, PROCEED AND TURN RIGHT INTO THIRD AVENUE, PROCEED AND TURN LEFT INTO OLD PRETORIA MAIN ROAD, PROCEED AND TURN RIGHT INTO M85 (ARTRIGHT DRIVE), PROCEED AND TURN LEFT INTO KATHERINE AVENUE. TURN RIGHT SANDTON CITY MAIN TAXI RANK. OFFLOAD AND LOAD.

RETURN BACK USING SAME ROUTE.

7.1.1.1 DENNEBOOM/MAMELODI EAST TAXI RANK (Origin), CENTURION TAXI RANK (Destination) -GPTSHMATA1926(1001MY1001KT00052120)FROM DENNEBOOM/MAMELODI EAST MAIN TAXI RANK, LOAD, PROCEED INTO MASAKHANE ROAD, PROCEED INTO WATLOO ROAD, PROCEED INTO WATERMEYER ROAD, PROCEED AND TURN RIGHT INTO N4 WEST, PROCEED ANDD TURN LEFT INTO N1 SOUTH, PROCEED AND OFFRAMP LEFT INTO JOHN VOSTER DRIVE, PROCEED AND TURN RIGHT INTO LENCHEN AVENUE, TURN LEFT INTO SOUTH STREET, TURN LEFT INTO CENTURION MAIN TAXI RANK, OFFLOAD AND LOAD.

RETURN TRIP.

FROM CENTURION MAIN TAXI RANK, LOAD, TURN RIGHT INTO SOUTH STREET, PROCEED AND TURN RIGHT INTO HEUEEL STREET, PROCEED AND TURN LEFT INTO JOHN VOSTER DRIVE, PROCEED AND TURN LEFT

INTO N1 NORTH, PROCEED AND TURN LEFT INTO N4 EAST, PROCEED AND TURN LEFT INTO WATERMEYER ROAD, PROCEED AINTO WATLOO ROAD, TURN LEFT INTO ZASM STREET, PROCEED AND TURN RIGHT INTO MASAKHANE ROAD, PROCEED AND ENTER DENNEBOOM STATION MAIN TAXI RANK, OFFLOAD AND LOAD,

7.1.1.1 DENNEBOOM STATION MAIN TAXI RANK (Origin), EKANGALA TEMPORARY ALLOCATED TAXI RANK (Destination) - GPTSHMATA1929(1001MY1201D410052123)FROM DENNEBOOM STATION LOAD, TURN RIGHT INTO TSAMAYA ROAD, PROCEED AND TURN LEFT INTO BAVIAAN ROAD,PROCEED AND RIGHT INTO CULLINAN ROAD, PROCEED AND PASS CULLINAN SHOPPING CENTRE, PROCEED AND TURN LEFT INTO BRONKORSPRUIT ROAD, PROCEED AND TURN RIGHT INTO EKANGALA TAXI RANK, OFFLOAD AND LOAD.

RETURN SAME ROUTE

7.1.1.1 DENNEBOOM/MAMELODI EAST TAXI RANK (Origin), HAMMANSKRAAL/KOPANONG MAIN TAXI RANK (Destination) - GPTSHMATA1928(1001MY1001N100052122)FROM DENNEBOOM STATION MAIN TAXI RANK, LOAD, TURN LEFT INTO TSAMAYA ROAD, PROCEED STRAIGHT INTO STORMVOEL STREET, PROCEED AND TURN RIGHT INTO N1 NORTH, PROCEED TURN LEFT AT WALLMANSTHAL OFF RAMP, TURN RIGHT INTO R101 NORTH, PROCEED AND CROSS DOUGLAS ROAD, PROCEED AND TURN LEFT INTO HAMMANSKRAAL/KOPANONG MAIN TAXI RANK.

FROM HAMMANSKRAAL KOPANONG MAIN TAXI RANK, LOAD, TURN RIGHT INTO HERMAN STREET, TURN RIGHT INTO R101, TURN LEFT TOWARDS WALLMANSTHAL ROAD, PROCEED AND TURN RIGHT INTO N1 SOUTH, PROCEED AND TURN LEFT INTO STORMVOEL/MAMELODI OFF RAMP, PROCEED AND TURN LEFT STORMVOEL ROAD, PROCEED AND TURN RIGHT INTO MASAKHANE ROAD, TURN RIGHT INTO ZASM STREET, PROCEE INTO DENNEBOOM MAIN TAXI RANK. OFFLOAD AND LOAD

7.1.1.1 DENNEBOOM/MAMELODI EAST TAXI RANK (Origin), WONDERBOOM STATION/WONDERPARK/ROSSLYN (Destination) - GPTSHMATA1931(1001MY1000N800052124)FROM DENNEBOOM/MAMELODI EAST TAXI RANK LOAD, INTO TSAMAYA ROAD PROCEED AND JOIN STORMVOEL PROCEED TURN RIGHT INTO N1 TO PIETERSBURG PROCEED TURN LEFT INTO ZAMBESI DRIVE PROCEED PASS KOLONADE, SINOVILLE PROCEED AND TURN RIGHT INTO LAVENDER ROAD, TURN LEFT INTO ONDERSTEPOORT ROAD TURN LEFT INTO M1 TO PRETORIA PROCEED UPTO WONDERBOOM STATION DROP OFF AND LOAD, TURN RIGHT INTO RACHEL DE BEER STREET PROCEED PASS THERESA PARK DROP OFF, PROCEED ON RACHEL DE BEER, PROCEED AND JOIN BRITS ROAD, CROSS OVER (R80) MABOPANE HIGHWAY TURN RIGHT INTO HEINRICH AVENUE TURN RIGHT INTO WONDERPARK SHOPPING CENTRE DROP OFF AND LOAD, FROM WONDERPARK SHOPPING CENTRE TURN LEFT INTO HEINRICH AVENUE TURN LEFT INTO BRITS ROAD PROCEED AND TURN LEFT INTO R80 MABOPANE HIGHWAY PROCEED UNTIL AT ROSSLYN OFF RAMP TURN LEFT INTO BRITS ROAD PROCEED AND JOIN ROSSLYN ROAD INTO ROSSLYN SHOPPING CENTRE DROP OFF AND LOAD,

RETURN BACK SAME ROUTE TO WONDERBOOM STATION, TURN RIGHT INTO ONDERSTEPOORT ROAD PROCEED AND TURN RIGHT INTO LAVENDER ROAD PROCEED AND TURN LEFT INTO ZAMBESI ROAD PROCEED, PASS SINOVILLE, PASS KOLONADE PROCEED AND TURN RIGHT INTO N1 SOUTH PROCEED AND TURN LEFT INTO STORNVOEL / MAMELODI OFF RAMP PROCEED AND TURN LEFT STORMVOEL ROAD TURN RIGHT INTO MASAKHANE ROAD TURN RIGHT INTO ZASM STREET, TURN RIGHT INTO DENNEBOOM STATION DROP OFF.

7.1.1.1 DENNEBOOM/MAMELODI EAST TAXI RANK (Origin), WONDERBOOM STATION/WONDERPARK/ROSSLYN (Destination) - GPTSHMATA1931A1(1001MY1000N900052125)FROM DENNEBOOM/MAMELODI EAST TAXI RANK LOAD, INTO TSAMAYA ROAD PROCEED AND JOIN STORMVOEL PROCEED TURN RIGHT INTO N1 TO PIETERSBURG PROCEED TURN LEFT INTO ZAMBESI DRIVE PROCEED PASS KOLONADE, SINOVILLE PROCEED AND TURN RIGHT INTO LAVENDER ROAD, TURN LEFT INTO ONDERSTEPOORT, PROCEED AND PASS AKASIA, PROCEED AND JOIN BRITS ROAD PROCEED AND JOIN ROSSELYN ROAD, PROCEED STRAIGHT INTO ROSSLYN TAXI RANK DROP OFF AND LOAD.

RETURN BACK THE SAME ROUTE. DROP OFF AND LOAD.

7.1.1.1 DENNEBOOM/MAMELODI EAST TAXI RANK (Origin), TEMBISA OAKMOOR TAXI RANK (Destination) -GPTSHMATA1932(1001MY1001MK10052126)FROM DENNEBOOM/MAMELODI EAST TAXI RANK LOAD, PROCEED AND JOIN MASAKHANE ROAD, PROCEED AND JOIN WATLOO ROAD, PROCEED AND JOIN WATER MEYER ROAD, TURN RIGHT INTO N4 WEST, PROCEED AND TURN LEFT INTO N1 SOUTH, PROCEED TURN LEFT INTO JAN SMUTS OFF RAMP (R21) PROCEED AND TURN LEFT INTO OLIFANTSFONTEIN OFF RAMP, TURN RIGHT OLD KEMPTON PARK ROAD DROP OFF, PROCEED STRAIGHT AND TURN LEFT INTO OLD KEMPTON PARK DROP OFF ROAD, TURN RIGHT INTO TEMBISA SOUTH ROAD DROP OFF, PROCEED AND TURN LEFT INTO BRIAN MAZIBUKO STREET DROP OFF, PROCEED STRAIGHT INTO TEMBISA OAKMOOR TAXI RANK DROP OFF

AND LOAD.

RETURN BACK THE SAME ROUTE.

7.1.1.1 DENNEBOOM/MAMELODI EAST TAXI RANK (Origin), TEMBISA OAKMOOR TAXI RANK (Destination) -GPTSHMATA1932A1(1001MY1001MK10052127)FROM DENNEBOOM/MAMELODI EAST TAXI RANK LOAD, PROCEED AND JOIN MASAKHANE ROAD, PROCEED AND JOIN WATLOO ROAD, PROCEED AND JOIN WATER MEYER ROAD, TURN RIGHT INTO N4 WEST, PROCEED AND TURN LEFT INTO N1 SOUTH, PROCEED TURN LEFT INTO BOTHA AVENUE, DROP OFF AT IRENE STATION, PROCEED AND JOIN IRENE ROAD, PROCEED STRAIGHT UNTIL AT OLIFANTS FONTEIN ROAD DROP OFF, PROCEED AND PASS TEMBISA HOSPITAL DROP OFF, PROCEED AND JOIN BRIAN MAZIBUKO STREET, PROCEED STRAIGHT INTO TEMBISA OAKMOOR TAXI RANK DROP OFF AND LOAD.

RETURN BACK THE SAME ROUTE.

- 7.1.1.2 DENNEBOOM/MAMELODI EAST TAXI RANK (Origin), Cullinan (Oak Ave & R513) (Destination) -GPTSH(MATA)1930(1001QA1000Q210120460)FROM DENNEBOOM/ MAMELODI EAST TAXI RANK LOAD, TURN RIGHT INTO TSAMAYA ROAD, PROCEED AND TURN LEFT INTO BAVIAAN ROAD, PROCEED AND RIGHT INTO CULLINAN ROAD, PROCEED STRAIGHT INTO CULLINAN SHOPPING CENTRE DROP OFF AND LOAD, AND RETURN BACK SAME ROUTE TO DENNEBOOM /MAMELODI EAST TAXI RANK.
- 7.1.1.2 DENNEBOOM STATION MAIN TAXI RANK (Origin), DENNILTON MAIN TAXI RANK* (Destination) -GPSTH(MATA)1933 (1001MY10020G00170533)FROM DENNEBOOM/ MAMELODI EAST TAXI RANK LOAD, TURN RIGHT INTO TSAMAYA ROAD, PROCEED AND TURN LEFT INTO BAVIAAN ROAD, PROCEED STRAIGHT AND JOIN MOLOTO, PROCEED AND PASS MOLOTO VILLAGE, PROCEED AND TURN LEFT INTO KWAMHLANGA TAXI RANK, OFF LOAD AND RETURN BACK TO MOLOTO ROAD, PROCEED AND TURN RIGHT INTO DENNILTON ROAD, PROCEED AND OFFF LOAD AT MOTHETSI SHOPPING CENTER, PHILADELPHIA HOSPITAL, TURN RIGHT INTO VERINA ROAD, TURN LEFT INTO DENNILTON TAXI RANK, OFFLOAD AND LOAD.

RETURN BACK SAME ROUTE TO DENNEBOOM /MAMELODI EAST TAXI RANK.

7.1.1.2 DENNEBOOM STATION MAIN TAXI RANK (Origin), Gapamadi (Greater Groblersdal Rural) (Destination) -GPSTH(MATA)1934 (1001MY52096L10170534)DENNEBOOM /MAMELODI EAST TAXI RANK. GA-GAPANE MAIN TAXI RANK FROM DENNEBOOM/MAMELODI EAST TAXI RANK, LOAD, TURN LEFT INTO TSAMAYA ROAD, PROCEED STRAIGHT AND JOIN STORMVOEL ROAD, TURN RIGHT INTO N1 NORTH, OFFRAMP INTO TZANEEN ROAD, PROCEED AND PASS PIETERSBURG, TURN RIGHT INTO SOLOMON DALE ROAD, PROCEED AND PASS MOEKETSI RAILWAY STATION, JOIN DUIWELKLOOF ROAD, TURN LEFT INTO MODJADJI DRIVE , TURN LEFT INTO GA-KGAPANE MAIN TAXI RANK. OFF-LOAD AND LOAD. RETURN BACK SAME ROUTE TO DENNEBOOM /MAMELODI EAST TAXI RANK.

7.1.1.2 DENNEBOOM\MAMELODI MAIN TAXI RANK (Origin), CENTURION TAXI RANK (Destination) -GPTSH(MATA)1935(1001P91001KT00170561)ALTERNATIVE: From N1 turn left into Rigel Avenue, turn right into Rigel Avenue proceed straight and turn left into Nepture street proceed and turn left into Orion street and turn right into Muskejaad street proceed turn right into Cliff street proceed into Skilpal street proceed and turn left into Elephant street proceed and turn left into Cliff street.

Proceed and off rand into Delmas Road turn right into Hans strydom proceed and join M10 Sunderland Ridge turn left into Kruger Avenue turn right into Hofmeyer turn left into Botha Avenue proceed and turn right into M19 Cantonment Road.

Proceed and join Rabie proceed and turn left into Jean Avenue proceed and turn right into Hendrick Verwoed Avenue. Proceed and turn left into Embarkment road proceed and turn right into Gordon Hood and turn left into Heuwel Avenue proceed and turn right into Mike Crawford street proceed into Centurion taxi rank. RETURN ROUTE FROM CENTURION TO MAMELODI

Nellmapius to John Voster.

From Centurion main taxi rank proceed and turn right into South street proceed and turn right into Heuwel street proceed and turn left into John Voster proceed and turn left into Nellmapius road proceed straight pass R21 proceed and turn left into Delmas Road proceed and turn right into N1 north proceed and join N4 proceed and turn left into Water Meyer proceed and join Watloo Road proceed and turn right into Tsamaya Road, proceed and turn right into Denneboom main taxi rank.

7.1.1.2 Silverton (Old Pretoria Rd) (Origin), EASTLYN PLAZA MAIN TAXI RANK (Destination) -

GPTSH(MATA)1936(1000PH1001TZ00170565)From Silverton station on Moreleta street proceed straight towards west turn right into Dykor street proceed straight, turn left into Stormvoel street proceed straight turn right into Malgas road and turn left into East Lynn taxi rank. Drop off and load all the way.

B. From Silverton station on Moreleta street towards west proceed straight turn right into Cresswell street proceed turn left into koedoespoort street proceed straight into Baviaanspoort road and turn left into Malgas street and turn left into East Lynn taxi tank. Drop off and load all the way.

- 7.1.1.2 DENNEBOOM/MAMELODI MAIN TAXI RANK (Origin), DE LA REY (Lyttleton Manor) (Destination) -
 - GPTSH(MATA)1938(1001P91372YD00170574)ALTERNATIVE

From Denneboom – Simon Ver Mooten turn left proceed – drop and load on corner Hans Strydom (M10) and R104 (Bronkhorstpruit) proceed straight drop and load into Mooiplaas A.H. proceed into Pienaarspoort A.H. area drop and load proceed and turn right on R515 (R25) Kempton park.

Proceed into Bapsfontein A.H. Road. Proceed drop & load in Donkerhoek A.H. area proceed drop/load in Boschkop A.H. area proceed drop/load in Kanana informal settlement area.

Proceed and turn left into R25 drop/load on Rietfontein A.H. area proceed drop/load in Dorstfontein A.H. area proceed drop/load in Vaalbank A.H. area. Proceed and turn left into Dela Ray street proceed turn right into Lamhan street informal taxi rank.

Return the same route drop off and load all the way.

RETURN ROUTE

From Onbekend informal taxi rank proceed straight on R25 Bronkhorstpruit Road proceed and pass corner M6 and R25 informal taxi rank proceed on R25 north and turn left into R515 (R25) proceed and turn left into R104 proceed and turn right into Hans Strydom proceed into Mamelodi East taxi rank drop off and load all the way.

7.1.1.2 Silverton (Old Pretoria Rd) (Origin), Silverton (Old Pretoria Rd) (Destination) -

GPTSH(MATA)1937(1000PH1000PH00170570)FROM SILVERTON RAILWAY STATION TO AROUND SILVERTON AREA

From Silverton station on Moreleta street towards west proceed straight turn left into Cresswell street proceed turn right into Pretoria Road proceed straight turn left into Cussonia street proceed straight turn left into Onida street proceed join Fakkel street proceed straight turn left into Moreleta street to Silverton station load and off load. Drop off and load all the way.

B. From Silverton station on Moreleta street toward west into Dykor street proceed straight turn left into Pretoria street proceed and turn right into Fakkel street proceed and turn left into President street proceed straight turn left into Van wyk street proceed straight turn left into Jansmyn street proceed and turn right into Fountain street proceed turn left into Moreleta street. Proceed up to Silverton station informal taxi rank, drop off and load all the way.

7.1.1.2 DENNEBOOM/MAMELODI EAST TAXI RANK (Origin), SOSHANGUVE (SOSHANGUVE) (Destination) -

GPTSH(MATA)1936A(1001QA1000MW00170899)From Denneboom Taxi Rank in Mamelodi via Stormvoel Road into N1 High way join to Bakwena Platinum Road- join Mabopane High Way (R80) – join Commissioner Street- proceed and turn right into Buitekant Street – proceed and turn left into Rietgat Taxi Rank and back to Mamelodi using the same route off loading only.

From Rietgat Taxi rank in Soshanguve- turn right into Buitekant Street- proceed into Commissioner Street – join Mabopane High Way (R80) join Bakwena Platinum Road join N1 High Way into Stormvoel Road turn right into Denneboom Taxi rank off loading only and return back to Soshanguve using the same route. ALTERNATIVE ROUTE

From Denneboom Taxi Rank in Mamelodi turn left into Stormvoel road, proceed with Stormvoel road, turn right into N1 Pietersburg High Way proceed and turn left into Walmanstal R163 road proceed and turn right into Hammanskraal R101 road, turn right into Rooival R101 road proceed and turn right into Soutpans M35 road, proceed and turn left into Soshanguve road and turn right into Commissioner road proceed and turn right into Buitekant Street proceed and turn left into Rietgat Taxi Rank in Soshanguve and return using the same route(back to denneboom taxi rank) in Mamelodi.

- 7.1.1.2 MAMELODI EAST TEMPORARY ALLOCATED TAXI RANK (Origin), ROSSLYN MAIN TAXI RANK (Destination) -GPTSH(MATA)1931A1(10024D1001Q600170903)From Mamelodi East informal Taxi Rank join Baviaan Road proceed and turn left into Zambezi/ cullinan Road proceed, drop and load at Baviaanspoort, kameeldrift, Zambezi Shopping mall, kolonade, Sinoville proceed and turn right into Lavender road, turn left into Onderstepoort, proceed and pass Akasia proceed and join Brits Road proceed and join Rosslyn road proceed and turn left into Rosslyn Shopping Centre proceed and turn left into Rosslyn Taxi Rank drop and load all the way.
- 7.1.1.2 DENNEBOOM STATION MAIN TAXI RANK (Origin), BOSMAN STATION TAXI RANK (Destination) -GPTSHMATA1902(1001MY1001K100052041)FROM DENNEBOOM STATION MAIN TAXI RANK, LOAD, PROCEED STRAIGHT INTO MASAKHANE ROAD, PROCEED STRAIGHT INTO WATLOO ROAD, PROCEED STRAIGHT INTO WATERMEYER ROAD, PROCEED AND TURN RIGHT INTO N4 WEST, PROCEED STRAIGHT INTO PRETORIUS STREET, PROCEED AND TURN LEFT INTO GORDON ROAD, LOAD AND OFFLOAD, PROCEED AND TURN RIGHT INTO DUNCAN STREET, OFFLOAD ONLY, PROCEED AND TURN RIGHT INTO LYNWOOD ROAD, LOAD AND OFFLOAD, PROCEED AND TURN RIGHT INTO PARK STREET, OFFLOAD, PROCEED AND PASS LOFTUS STADIUM, PROCEED AND TURN LEFT INTO ANDRIES STREET OFFLOAD PROCEED AND TURN RIGHT INTO BOSMAN STATION MAIN TAXI RANK, LOAD AND OFFLOAD.

RETURN USING SAME ROUTE:

7.1.1.3 DENNEBOOM/MAMELODI EAST TAXI RANK (Origin), MARABASTAD VIA GEZINA/SOUTPAN/CHAMBELIN (Destination) - GPTSHMATA1903(1001MY1001IF00052042)(A) FROM DENNEBOOM TAXI RANK, LOAD, TURN LEFT INTO TSAMAYA ROAD, PROCEED TO STORMVEOL ROAD, PROCEED TO MICHAEL BRINK STREET, TURN LEFT INTO D.F. MALAN, TURN RIGHT INTO H.F VERWOED DRIVE, PROCEED AND TURN RIGHT INTO DR SALVAGE ROAD, PROCEED TURN LEFT INTO BLOED STREET, PROCEED TURN RIGHT INTO JERUSALEM STREET, PROCEED AND ENTER JERUSALEM TAXI RANK, OFFLOAD AND LOAD ALL THE WAY.

RETURN ROUTE:

FROM JERUSALEM TAXI RANK, LOAD, PROCEED TO BOOM STREET, PROCEED AND TURN LEFT INTO DR SALVAGE STREET, PROCEED AND TURN LEFT INTO VOORTREKKER ROAD, PROCEED TURN RIGHT INTO FREDERIKA STREET, PROCEED AND STURN RIGHT INTO FRATES STREET, PROCED AND TURN LEFT INTO MICHAEL BRIK, PROCEED TO STORMVOEL ROAD, PROCEED AND TURN RIGHT INTO MASAKHANE ROAD, PROCEED AND TURN RIGHT INTO ZASM STREET, TURN RIGHT INTO MASAKHANE STREET, PROCEED AND ENTER DENNEBOOM TAXI RANK, OFFLOAD AND LOAD ALL THE WAY.

7.1.1.3 DENNEBOOM/MAMELODI EAST TAXI RANK (Origin), MARABASTAD VIA GEZINA/SOUTPAN/CHAMBELIN (Destination) - GPTSHMATA1903A3(1001MY1001IF00052051)FROM MAMELODI EAST TAXI RANK, LOAD, TURN LEFT INTO TSAMAYA ROAD, TURN RIGHT INTO CROSS ROAD, PROCEED INTO LEDWABA STREET, PROCEED INTO SIBANDA STREET, TURN RIGHT INTO TSAMAYA ROAD, PASS DENNEBOOM TAXI RANK, PROCEED TO STORMVEOL ROAD, PROCEED TO MICHAEL BRINK STREET, TURN LEFT INTO D.F. MALAN, TURN RIGHT INTO H.F VERWOED DRIVE, PROCEED AND TURN RIGHT INTO DR SALVAGE ROAD, PROCEED TURN LEFT INTO BLOED STREET, PROCEED TURN RIGHT INTO JERUSALEM STREET, PROCEED AND ENTER JERUSALEM TAXI RANK, OFFLOAD AND LOAD ALL THE WAY.

RETURN ROUTE:

FROM JERUSALEM TAXI RANK, LOAD, PROCEED TO BOOM STREET, PROCEED AND TURN LEFT INTO DR SALVAGE STREET, PROCEED AND TURN LEFT INTO VOORTREKKER ROAD, PROCEED TURN RIGHT INTO FREDERIKA STREET, PROCEED AND TURN RIGHT INTO FRATES STREET, PROCEED AND TURN LEFT INTO MICHAEL BRINK, PROCEED TO STORMVOEL ROAD, PROCEED AND TURN RIGHT INTO MASAKHANE ROAD, PROCEED INTO TSAMAYA ROAD, TURN LEFT INTO SIBANDA STREET, TURN RIGHT INTO LEDWABA STREET, PROCEED INTO CROSS ROAD, PROCEED AND TURN LEFT INTO TSAMAYA ROAD, PROCEED AND ENTER MAMELODI EAST TAXI RANK, OFFLOAD AND ALL THE WAY.

7.1.1.3 DENNEBOOM/MAMELODI EAST TAXI RANK (Origin), MARABASTAD VIA GEZINA/SOUTPAN/CHAMBELIN (Destination) - GPTSHMATA1903A1(1001MY1001IF00052044)FROM DENNEBOOM TAXI RANK, LOAD, TURN LEFT INTO TSAMAYA ROAD, PROCEED TO STORMVOEL, PROCEED AND TURN LEFT INTO SOUTPAN ROAD, PROCEED TO BLOED STREET, OFFLOAD ONLY, TURN RIGHT INTO JERUSALEM STREET, PROCEED AND ENTER JERUSALEM TAXI RANK, OFFLOAD AND LOAD ALL THE WAY.

RETURN ROUTE:

FROM JERUSALEM TAXI RANK, LOAD, TURN RIGHT INTO BOOM STREET, PROCEED TO DR SALVAGE, PROCEED TO SOUTPAN ROAD, PROCEED AND TURN LEFT INTO SOUTPAN, PROCEED INTO MICHAEL BRINK, PROCEED TO STORMVOEL, PROCEED TO MASAKHANE ROAD, PROCEED AND TURN RIGHT INTO ZASM STREET, TURN RIGHT INTO MASAKHANE STREET, PROCEED AND ENTER DENNEBOOM TAXI RANK, OFFLOAD AND LOAD ALL THE WAY.

7.1.1.3 DENNEBOOM/MAMELODI EAST TAXI RANK (Origin), MARABASTAD VIA GEZINA/SOUTPAN/CHAMBELIN (Destination) - GPTSHMATA1903A2(1001MY1001IF00052045)FROM DENNEBOOM TAXI RANK, TURN RIGHT INTO TSAMAYA ROAD, PROCEED TO STORMVOEL ROAD,PROCEED TO MICHAEL BRINK, TURN LEFT INTO CHAMBERLIAN ROAD, PROCEED TURN RIGHT INTO SOUTPAN ROAD,PROCEED TO BLOED STREET, OFFLOAD ONLY, TURN RIGHT INTO JERUSALEM STREET, PROCEED AND ENTER JERUSALEM TAXI RANK, OFFLOAD AND LOAD ALL THE WAY.

RETURN ROUTE:

FROM JERUSALEM TAXI RANK, LOAD, TURN RIGHT INTO BOOM STREET, PROCEED TO DR SALVAGE, PROCEED TO SOUTPAN ROAD, PROCEED AND TURN LEFT INTO SOUTPAN, PROCEED TO STORMVOEL, PROCEED TO MASAKHANE ROAD, PROCEED AND TURN RIGHT INTO ZASM STREET, TURN RIGHT INTO MASAKHANE STREET, PROCEED AND ENTER DENNEBOOM TAXI RANK, OFFLOAD AND LOAD ALL THE WAY

7.1.1.3 DENNEBOOM/MAMELODI EAST TAXI RANK (Origin), MARABASTAD VIA GEZINA/SOUTPAN/CHAMBELIN (Destination) - GPTSHMATA1903A4(1001MY1001IF00052052)FROM MAMELODI EAST TAXI RANK, LOAD, TURN LEFT INTO TSAMAYA ROAD, TURN RIGHT INTO CROSS ROAD, PROCEED INTO LEDWABA STREET, PROCEED INTO SIBANDA STREET, TURN RIGHT INTO TSAMAYA ROAD, PASS DENNEBOOM TAXI RANK, PROCEED TO STORMVEOL ROAD, TURN LEFT INTO SOUTPAN ROAD, PROCEED TO DR SALVAGE ROAD, PROCEED STRAIGHT INTO BLOED STREET, OFFLOAD AND LOAD, PROCEED AND TURN RIGHT INTO JERUSALEM STREET, PROCEED AND ENTER MARABASTAD MAIN TAXI RANK, OFFLOAD AND LOAD.

RETURN USING SAME ROUTE

7.1.1.3 NELLMAPIUS TAXI RANK (Origin), MARABASTAD\JERUSELEM TAXI RANK (Destination) -

GPTSHMATA1904(1000PO1001IF00052069)FROM NELLMAPIUS TOWNSHIP MAIN TAXI RANK, LOAD, PROCEED TO ALWYN STREET, TURN RIGHT INTO OLD PRETORIA STREET, TURN RIGHT INTO HANS STRYDOM, TURN RIGHT INTO N4 WEST, PROCEED TO PRETORIUS STREET, PROCEED AND TURN RIGHT INTO BOSMAN STREET, PROCEED TURN LEFT INTO BLOEDSTREET, PROCEED TURN RIGHT INTO JERUSALEM STREET, PROCEED AND ENTER JERUSALEM TAXI RANK, OFFLOAD AND LOAD.

RETURN ROUTE:

FROM JERUSALEM TAXI RANK, LOAD, PROCEED TO BOOM STREET, PROCEED AND TURN RIGHTY INTO ANDRIES STREET, PROCEED AND TUR NLEFT INTO SCHOEMAN STREET, PROCEED TO N2 EAST, PROCEED, TURN HANS STRYDOM STREET, PROCEED AN D TURN LEFT INTO OLD PRETORIA ROAD, PROCEED AND TURN ALWYN STREET, PROCEED AND ENTER NELLMAPIUS TOWN, OFFLAOD AND LOAD ALL THE WAY.

7.1.1.3 NELLMAPIUS MAIN TAXI RANK (Origin), PRINSLOO TEMPORARY ALLOCATED TAXI RANK (Destination) -GPTSHMATA1905(1000PN1000LT00052070)FROM NELLMAPIUS MAIN TAXI RANK, LOAD, PROCEED TO ALWYN STREET, TURN RIGHT INTO OLD PRETORIA ROAD, PROCEED TO CHURCH STREET, PROCEED AND TUR NLEFT IJNTO PRINSLOO STREET, TURN RIGHT INTO PRETORIA STREET, PROCEED AND TURN RIGHT INTO VANDERWALT STREET, PROCEED TO BLOED TAXI RANK, OFFLOAD, PROCEED AND TURN RIGHT INTO BOOM STREET, PROCEED INTO PRINSLOO STREET, AND ENTER PRINSLOO STREET TEMPORARY RANK, OFFLOAD AND LOAD ALL THE WAY.

RETURN ROUTE:

FROM PRINSLOO STREET TEMPORARY TAXI RANK, LOAD, PROCEED AND TURN LEFT INTO CHURCH STREET, PROCEED TO OLD PRETORIA ROAD, PROCEED AND TURN LEFT INTO ALWYN STREET, AND ENTER NELLMAPIUS TAXI RANK, OFFLOAD AND LOAD ALL THE WAY.

7.1.1.3 NELLMAPIUS MAIN TAXI RANK (Origin), BOSMAN STATION TAXI RANK (Destination) -GPTSHMATA1906(1000PN10012J00052071)FROM NELLMAPIUS TAXI RANK, LOAD, PROCEED TO ALWYN STREET, TURN LEFT INTO LESEDI STREET, PROCEED TO OLD PRETORIA ROAD, TURN LEFT INTO SIMON VERMOTEN, PROCEED AND TURN RIGHT INTO N4, PROCEED TO PRETORIUS STREET, TURN LEFT INTO PAUL KRUGER STREET,TURN RIGHT INTO SCHIDING STREET,PROCEED TO BOSMAN STATION, OFFLOAD,

RETURN BY TURNING RIGHT INTO JACOB MAREE STREET, TURN RIGHT INTO SCHOEMAN STREET, BACK INTO N4 EAST, PROCEED TURN LEFT INTO SIMON VERMOTEN, PROCEED AND TURN RIGHT INTO OLD PRETORIA ROAD, PROCEED AND ENTER NELLMAPIUS TAXI RANK, OFFLOAD AND LOAD ALL THE WAY.

7.1.1.3 NELLMAPIUS MAIN TAXI RANK (Origin), PRETORIA BLOED STREET MAIN TAXI RANK (Destination) -GPTSHMATA1907A1(1000PN10010L00052073)FROM NELLMIPIUS TAXI RANK, LOAD, PROCEED ALWYN STREET, TURN RIGHT INTO OLD PRETORIA ROAD, PROCEED TRURN RIGHT INTO SILVERTON OAKLAND ROAD, PROCEED TO STORMVOEL ROAD, PROCEED TO MICHAEL BRINK ROAD, PROCEED AND TURN LEFT INTO H.F. VERWOED DRIVE, PROCEED AND TURN RIGHT INTO DOCTOR SAVAGE ROAD, PROCEDD TO BLOED STREET RANK OFFLOAD AND LOAD ALL THE WAY.

RETURN ROUTE:

FROM BLOED STREET TAXI RANK, TURN RIGHT INTO BOOM STREET, PROCEED TO DR SALVAGE ROAD, TURN LEFT INOT VOORTREKKER ROAD, PROCEED TURN RIGHT INTO FREDERIKA STREET, PROCEED AND TURN RIGHT INTO FRATES DRIVE, TURN LEFT INTO MICHAEL BRINK STREET, PROCEED TO STORMVOEL ROAD, PROCEED AND TURN RIGHT INTO SILVERTON AUCKLAND ROAD, PROCEED AND TURN RIGHT INTO PRETORIA ROAD, PROCEED AND TURN LEFT INTO ALWYN ROAD, PROCEED AND ENTER NELLMAPIUS TAXI RANK, OFFLOAD AND LOAD ALL THE WAY.

7.1.1.3 NELLMAPIUS MAIN TAXI RANK (Origin), PRETORIA BLOED STREET MAIN TAXI RANK (Destination) -GPTSHMATA1907(1000PN1001OL00052072)FROM NELLMIPIUS TAXI RANK, LOAD, PROCEED INTO ALWYN STREET, TURN RIGHT INTO OLD PRETORIA ROAD, PROCEED AND TURN LEFT INTO WATERMEYER ROAD, PROCEED AND TURN RIGHT INTO N4 WEST, PROCEED TO PRETORIA STREET, PROCEED AND TURN RIGHT INTO BEATRICE STREET, PROCEEDAND TURN LEFT INTO DR SALVAGE ROAD, PROCEED TO BLOED STREET, OFFLOAD AND LOAD ALL THE WAY.

RETURN ROUTE:

FROM BLOED STREET, LOAD, TURN RIGHT INTO BOOM STREET, PROCEED AND TURN RIGHT INTO PRINSLOO STREET, PROCEED AND TURN RIGHT INOT PRINSLOO STREET, PROCEED AND TURN LEFT INTO WATERMEYER ROAD, PROCEED AND TURN RIGHT INTO PRETORIA ROAD, PROCEED AND TURN LEFT INTO ALWYN STREET, PROCEED AND ENTER NELLMAPIUS TAXI RANK, OFFLOAD AND LOAD ALL THE WAY.

7.1.1.4 DENNEBOOM STATION MAIN TAXI RANK (Origin), LION BRIDGE\MOTIMALENYORA\EXT 4 TEMPORARY ALLOCATED TAXI RANK (Destination) - GPTSHMATA1910(1001MY1001MY00052076)FROM DENNEBOOM STATION

MAIN TAXI RANK .TURN RIGHT INTO TSAMAYA ROAD PROCEED AND TURN RIGHT INTO PHIRI STREET PROCEED TURN LEFT INTO HINTER LAND DRIVE PROCEED AND TURN LEFT INTO BROADWAY DRIVE ,PROCEED AND JOIN PHATUDI STREET,PROCEED TURN LEFT INTO TSAMAYA ROAD ,PROCEED NAD TURN LEFT INTO THE DENNEBOOM MAIN TAXI RANK.DROP OFF AND LOAD.

7.1.1.4 DENNEBOOM STATION MAIN TAXI RANK (Origin), SHELL GARAGE\PHOMOLONG\EXT 6 TEMPORARY ALLOCATED TAXI RANK (Destination) - GPTSHMATA1909(1001MY1000GX00052075)FROM DENNEBOOM STATION MAIN TAXI RANK, LOAD, TURN RIGHT INTO TSAMAYA ROAD PROCEED AND TURN RIGHT INTO HINTER LAND DRIVE PROCEED AND PASS HANS STRYDOM ROAD, DROP OFF AND LOAD,PROCEED AND CHANGE INTO MOHWELERENG STREET PROCEED UP TO HANS STRYDOM ROAD DROP OFF AND LOAD.

RETURN1:

FROM MAHWELERENG TURN LEFT INTO HANS STRYDOM ROAD, PROCEED TURN RIGHT INTO HINTER LAND DRIVE, PROCEED TURN LEFT INTO TSAMAYA ROAD PROCEED TURN LEFT INTO DENNEBOOM MAIN TAXI RANK, DROP OFF AND LOAD.

7.1.1.4 DENNEBOOM STATION MAIN TAXI RANK (Origin), BUFFERZONE/IKAGENG/PHOMOLONG/MAMELODI EXTENSION 6 TEMPORARY ALLOCATED TAXI RANK (Destination) -GPTSHMATA1908(1001MY1000GX00052074)FROM DENNEBOOM STATION MAIN TAXI RANK, LOAD, TURN RIGHT INTO TSAMAYA ROAD PROCEED INTO SERAPENG STREET, PASS MAMELODI DAY HOSPITAL PROCEED ,TURN LEFT INTO MOTIMALENYORA STREET, DROP OFF AND LOAD,PROCEED AND TURN RIGHT INTO POLOMETSI STREET, DROP OFF AND LOAD,TURN RIGHT INTO MOLOKOLOKO STREET DROP OFF AND LOAD ,PROCEED TURN RIGHT INTO HINTER LAND DRIVE,PROCEED AND PASS HANS STRYDOM ROAD, DROP OFF AND LOAD,PROCEED AND CHANGE INTO MOHWELERENG STREET PROCEED UP TO HANS STRYDOM ROAD DROP OFF AND LOAD.

RETURN BACK USING THE SAME ROUTES LOAD.

7.1.1.4 DENNEBOOM STATION MAIN TAXI RANK (Origin), PHASE 5\RDP\LUSAKA\EXT1\EXT 5 TEMPORARY ALLOACTED TAXI RANK (Destination) - GPTSHMATA1911(1001MY1205RN00052079)FROM DENNEBOOM STATION MAIN TAXI RANK .TURN RIGHT INTO TSAMAYA ROAD PROCEED AND TURN RIGHT INTO SHILOBANE STREET DROP OFF AND LOAD,PROCEED TURN LEFT INTO HANS STRYDOM ROAD,PROCEED AND TURN RIGHT INTO HECTOR PIETERSON DRIVE DROP OFF AND LOAD.

RETURN BACK USING THE SAME ROUTES.

- 7.1.1.4 DENNEBOOM STATION MAIN TAXI RANK (Origin), MAHUBE\EXT10\EXT17 TEMPORARY ALLOCATED TAXI RANK (Destination) - GPTSHMATA1912(1001MY1000NP00052081)FROM DENNEBOOM STATION MAIN TAXI RANK .TURN RIGHT INTO TSAMAYA ROAD PROCEED AND TURN RIGHT INTO MALULEKE STREET, JOIN HANS STRYDOM,TURN LEFT IN TSAMAYA ROAD PROCEED AND TURN LEFT INTO DENNEBOOM STATION MAIN TAXI RANK.
- 7.1.1.4 DENNEBOOM STATION MAIN TAXI RANK (Origin), SANDS\MASEKO TEMPORARY ALLOCATED TAXI RANK (Destination) - GPTSHMATA1913(1001MY138EEQ00052086)FROM DENNEBOOM STATION MAIN TAXI RANK .TURN RIGHT INTO TSAMAYA ROAD PROCEED AND TURN LEFT INTO DR REBEIRO DRIVE, TURN RIGHT INTO SHABANGU STREET, AND PROCEED PASS MASEKO SHOPPING CENTRE, PROCEED AND JOIN TSOMO STREET, TURN LEFT INTO SIBANDA STREET, DROP OFF AND LOAD PROCEED TO WATERKLOOF STREET.THEN JOIN TSAMAYA ROAD, DROP OFF AND LOAD, THE PROCEED TO DENNEBOOM STATION MAIN TAXI RANK,

RETURN BACK USING THE SAME ROUTES.

7.1.1.4 DENNEBOOM STATION MAIN TAXI RANK (Origin), SANDS\KUBONE TEMPORARY ALLOCATED TAXI RANK (Destination) - GPTSHMATA1914(1001MY138AP600052094)FROM DENNEBOOM STATION MAIN TAXI RANK .TURN LEFT INTO TSAMAYA ROAD ,TURN RIGHT INTO MAKHUBELA STREET,DROP OFF AND LOAD ,JOIN KUBONE STREET,PROCEED INTO H.M PITJE STREET,TURN LEFT INTO TSOMO STREET DROP OFF AND LOAD,PROCEED TO BALEBOGENG CENTRE,DROP OFF AND LOAD.

RETURN BACK USING THE SAME ROUTES.

7.1.1.4 DENNEBOOM STATION MAIN TAXI RANK (Origin), NELLMAPIUS\EXT1,2,3,4 (Destination) -GPTSHMATA1916(1001MY1001PO00052312)FROM DENNEBOOM STATION MAIN TAXI RANK .TURN LEFT INTO MASAKHANE ROAD,JOIN SIMON VERMOOTEN ROAD,DROP OFF AND LOAD,TURN LEFT INTO PRETORIA

ROAD, TURN LEFT INTO LOV DRIVE AVENUE INTO NELLMAPIUS. DROP OFF AND LOAD.

RETURN BACK THE SAME ROUTES.

7.1.1.4 DENNEBOOM STATION MAIN TAXI RANK (Origin), PRETORIA BLOED STREET MAIN TAXI RANK (Destination) -GPTSHMATA1901(1001MY1001OL00052037)FROM DENNEBOOM/MAMELODI EAST TAXI RANK, LOAD, TURN LEFT INTO TSAMAYA ROAD,PROCEED TO WATLOO ROAD, TURN RIGHT INTO OLD PRETORIA ROAD, PROCEED INTO CHURCH STREET, PROCEED AND TURN LEFT INTO PRINSLOO STREET,TURN RIGHT INTO PRETORIUS STREET, TURN RIGHT INTO VANDER WALT STREET, PROCEED AND TURN RIGHT INTO BLOED STREET TAXI RANK, OFFLOAD AND LOAD. OFFLOAD AND LOAD ALL THE WAY.

RETURN ROUTE:

FROM BLOED STREET MAIN TAXI RANK, LOAD, TURN RIGHT INTO PRINSLOO STREET, PROCEED AND TURN LEFT INTO VERMELEUN STREET, PROCEED INTO CHURCH STREET, PROCEED TO OLD PRETORIA ROAD, PROCEED AND TURN LEFT INTO WATLOO ROAD, TURN INTO ZASM STREET, TURN INTO MASAKHANE ROAD, PROCEED AND ENTER DENNEBOOM/ MAMELODI EAST TAXI RANK, OFFLOAD AND LOAD ALL THE WAY.

7.1.1.4 DENNEBOOM\MAMELODI MAIN TAXI RANK (Origin), PRETORIA CBD (Destination) -GPTSHMATA1901A1(1001MY1001OL00052038)ALTERNATIVE 1. FROM DENNEBOOM STATION MAIN TAXI RANK, PROCEED AND JOIN PRETORIUS STREET, COLBAYN, PROCEED AND TURN LEFT INTO HEMILTON ROAD, TURN RIGHT IN EASLYN STREET, PROCEED TO SUNNYSIDE, JOIN SKINNER STREET, TURN RIGHT VAN DER WALT STRET, PROCEED INTO BLOED STREET, PROCEED TO BLOED STREET MAIN TAXI RANK, OFFLOAD ONLY,

RETURN ROUTE:

FROM BLOED STREET MAIN TAXI RANK, TURN RIGHT INTO BOOM STREET, TURN RIGHT INTO PRINSLOO STREET, LOAD, PROCEED AND TURN LEFT INTO SCHOEMAN STREET, PROCEED STRAIGHT INTO N4 EAST, TURN LEFT INTO WATERMEYER STREET, PROCEED STRAIGHT INTO WATLOO ROAD, PROCEED AND TURN LEFT INTO ZASM STREET, PROCEED AND TURN RIGHT INTO MASAKHANE STREET, PROCEED AND ENTER DENNEBOOM STATION MAIN TAXI RANK. OFFLOAD AND LOAD.

- 1) AOGPGP0120831 2) PULENG PHILLEMON LEGABI
3 89062063920863) 07285, SOSHANGUVE EAST EXT 4, TSHWANE, 0152
Soshanguve Taxi Owners Association4) not availableNew OL5) 1 x 15 (Seating)6)Gazette Number:GPGTSHW816 (13 Dec 2016)
- 7.1.) Proposed List of Routes
- 7.1.1.) Minibus taxi-type service
- 7.1.1.1. SOSHANGUVE TRANSFER TEMPORARY TAXI RANK (Origin), WINTERVELD CHECKERS SHOPPING CENTRE (Destination) GPTSHSOTOA3602(10010M12056F00052053)FROM SOSHANGUVE TRANSFER TEMPORARY TAXI RANK, LOAD, PROCEED STRAIGHT INTO COMMISSIONER STREET, OFFLOAD AND LOAD, PROCEED TO WALTER, OFFLOAD AND LOAD,PROCEED ALONG BLOCK E AND LEWATE POLICE STATION, OFFLOAD AND LOAD, PROCEED TO MAGATOE, OFFLOAD AND LOAD, PROCEED INTO CHECKERS SHOPPING CENTRE, OFFLOAD AND LOAD.

RETURN BACK USING THE SAME ROUTE.

7.1.1.2. SOSHANGUVE RIETGAT MAIN TAXI RANK (Origin), PRETORIA BLOED STREET MAIN TAXI RANK (Destination) -GPTSHSOTOA3601A3(1000MW1001MX00051947)ALTERNATIVE ROUTE: A3 FROM SOSHANGUVE RIETGAT MAIN TAXI RANK, LOAD, TURN RIGHT INTO BUITEKANT STREET, PROCEED AND PASS COMMISSIONER STREET, TURN RIGHT INTO RUTH FIRST STREET, OFFLOAD AND LOAD, TURN LEFT INTO M17, OFFLOAD AND LOAD, PROCEED AND TURN LEFT INTO M20, PROCEED TO BLOCK XX, LOAD AND OFFLOAD, AND TURN LEFT INTO R80, PROCEED AND TURN LEFT INTO BREMMER STREET, OFFLOAD ONLY, TURN LEFT INTO WILHELEM STREET, OFFLOAD ONLY, TURN LEFT INTO CLEREMONT STREET, OFFLOAD ONLY, TURN RIGHT INTO MOET STREET, OFFLOAD, TURN RIGHT INTO D.F MALAN STREET, OFFLOAD, TURN LEFT INTO BOOM STREET, OFFLOAD AND LOAD, PROCEED AND TURN RIGHT INTO BLOE STREET, PROCEED AND TURN RIGHT INTO BLOED STREET MAIN TAXI RANK, OFFLOAD AND LOAD.

RETURN ROUTE:

FORM PRETORIA BLOED STREET MAIN TAXI RANK, LOAD, TURN RIGHT INTO BLOED STREET, TURN RIGHT INTO D.F MALAN STREET,.....PROCEED ON THE SOME ROUTE AS TAKEN WHEN COMING, UP UNTIL SOSHANGUVE REITGAT MAIN TAXI RANK,

7.1.1.3. SOSHANGUVE RIETGAT MAIN TAXI RANK (Origin), PRETORIA BLOED STREET MAIN TAXI RANK (Destination) -

GPTSHSOTOA3601A2(1000MW1001MX00051948)ALTERNATIVE ROUTE A2:

FROM SOSHANGUVE RIETGAT MAIN TAXI RANK, LOAD, TURN RIGHT INTO BUITEKANT STREET, PROCEED AND PASS COMMISSIONER STREET, PROCEED ALONG SIDE BLOCK M, OFFLOAD AND LOAD, TURN RIGHT INTO RUTH FIRST, OFFLOAD AND LOAD, TURN LEFT INTO M17 CENTRAL HOUSE ROAD, OFF LOAD AND LOAD, PROCEEDAND TURN LEFT INTO M20 BETWEEN EXT.8 AND 3, PROCEED AND TURN RIGHT INTO M20, BETWEEN EXT.4,5, AND 9, PROCEED STRAIGHT INTO ROSSLYN, PASS R566 INTO DOREEN STREET, OFFLOAD AND LOAD, TURN LEFT INTO FIRST ROAD, TURN RIGHT INTO HENDRICH STREET, PROCEED AND ENTER WONERPARK SHOPPING COMPLEX, OFFLOAD AND LOAD, TURN LEFT INTO HENDRICH STREET, PROCEED AND TURN LEFT INTO R513, PROCEED STRAIGHT INTO PRETORIA NORTH, OFFLOAD AND LOAD, TURN LEFT DAN DE WIT NEL, OFFLOAD AND LOAD, TURN RIGHT INTO GERT MARITZ STREET, LOAD AND OFFLOAD, TURN LEFT INTO EMILY HOPHOUSE STREET, TURN RIGHT PRETORIA NORTH SHOPRITE CHECKERS TEMPORARY ALLOCATED TAXI RANK, OFFLOAD AND LOAD, TURN LEFT INTO FERT MARITZ STREET, TURN RIGHT INTO KOOS DE LA REY STREET, OFFLOAD AND LOAD, TURN LEFT INTO RACHEL DE BEER, PROCEED STRAIGHT INTO WONDERBOOM INFORMAL TAXI RANK, DROP OFF AND LOAD, PROCEED INTO PAUL KRUGER STREET, TURN LEFT INTO BOOM STREET, OFFLOAD ONLY, TURN RIGHT INTO ADRIES STREET, OFFLOAD ONLY, LEFT INTO VERMUELEN, OFFFLOAD ONLY, TURN LEFT INTO VAN DER WALT STREET, OFFLOAD ONLY, TURN RIGHT INTO BOOM STREET, OFFLOAD ONLY, TURN RIGHT INTO BLOED STREET, PROCEED AND TURN RIGHT INTO BLOED STREET TAXI RANK, OFFLOAD AND LOAD,

RETURN ROUTE:

FROM BLOED STREET MAIN TAXI RANK, LOAD, TURN RIGHT INTO BLOED STREET, TURN RIGHT INTO PAUL KRUGER STREET, PROCEED ON SAME ROUTE AS TAKEN WHEN COMING, UP UNTIL SOSHANGUVE REITGAT MAIN TAXI RANK.

- 7.1.1.4. SOSHANGUVE RIETGAT MAIN TAXI RANK (Origin), ALL LOCAL OPERATIONS (Destination) -GPTSH(SOTOA)3608(1001OK1001UN00055571)FROM ALL SECTIONS OF SOSHNGUVE i.e. BLOCKS AA, BB, CC, DD, FF, GG, HH, JJ, KK, MM, NN, SS, TT, XX, UU, YY, WW, F, G, L, M, N, P, R, S, T, U, V, W, X, Y AND EXTENSIONS 1 – 13 AND ALL FUTURE EXTENSIONS AND RETURN.
- 7.1.1.5. SOSHANGUVE RIETGAT MAIN TAXI RANK (Origin), WONDERPARK SHOPPING COMPLEX TAXI RANK (Destination) - GPTSH(SOTOA)3607.A1(10010K1001UM00055570)FROM SOSHANGUVE RIETGAT MAIN TAXI RANK, LOAD, TURN RIGHT INTO BUITEKANT STREET, PROCEED AND PASS COMMISSIONER STREET, PROCEED ALONG SIDE BLOCK M, OFFLOAD AND LOAD, PROCEED STAIGHT BETWENN BLOCK UU AND WW, OFFLOAD AND LOAD. TURN LEFT INTO M20, TURN RIGHT INTO BLOCK XX, PROCEED INTO BLOCK XX INFORMAL TAXI RANK, LOAD AND OFFLOAD, PROCEED AND TURN LEFT INTO M20, TURN LEFT INTO M20 BETWEEN EXT.4,5, AND 9, PROCEED STRAIGHT INTO TURN RIGHT INTO PIET PRETORIUS STREET, TURN RIGHT INTO ROSSLYN TAXI RANK, LOAD AND OFFLOAD, PROCEED AND TURN RIGHT INTO PIET PRETORIUS STREET, TURN RIGHT INTO ROSSLYN TAXI RANK, LOAD AND OFFLOAD, PROCEED AND TURN RIGHT INTO PIET PRETORIUS STREET, TURN LEFT INTO R566, TURN RIGHT INTO DOREEN STREET, OFFLOAD AND LOAD, TURN LEFT INTO FIRST ROAD, TURN RIGHT INTO HENDRICH STREET, PROCEED AND ENTER WONERPARK SHOPPING COMPLEX INFORMAL TAXI RANK. OFFLOAD AND LOAD.

RETURN USING SAME ROUTE

7.1.1.6. SOSHANGUVE RIETGAT MAIN TAXI RANK (Origin), GA-RANKUWA GEORGE MUKHARI HOSPITAL TAXI RANK (Destination) - GPTSHSOTOA3604(1000MW1000MP00051942)FROM SOSHANGUVE TRANSFER TAXI RANK, LOAD, TURN RIGHT INTO BUITEKANT STREET,TURN RIGHT INTO RUTH FIRST STREET, LEFT INTO M17, PROCEED STRAIGHT BETWEEN BLOCK TT AND EXT 1, PASS M20, PROCEED STRAIGHT BETWEEN EXT 8 AND 11, AND FUTURE EXT 15, OFFLOAD AND LOAD ALL THE WAY, TURN RIGHT INTO GA-RANKUWA/ GEORGE MUKHARI HOSPITAL TAXI RANK, OFFLOAD AND LOAD.

RETURN BACK THE SAME ROUTE ... UP UNTIL SOSHANGUVE RIETGAT MAIN TAXI RANK.

7.1.1.7. SOSHANGUVE RIETGAT MAIN TAXI RANK (Origin), PRETORIA BLOED STREET MAIN TAXI RANK (Destination) -GPTSHSOTOA3601(1000MW1001FJ00051943)FROM SOSHANGUVE RIETGART MAIN TAXI RANK, LOAD, TURN RIGHT INTO BUITEKANT STREET, PROCEED AND TURN LEFT INTO COMMISSIONER STREET, LOAD, PROCEED INTO R80, PROCEED AND WONDERPARK SHOPPING COMPLEX, PROCEED AND TURN RIGHT INTO D.F MALAN ROAD, LOAD AND OFFLOD, TURN LEFT INTO BOOM STREET, LOAD AND OFFLOAD, PROCEED AND TURN RIGHT INTO SCHUBBART STREET, LOAD AND OFFLOAD, TURN LEFT INTO VERMUELEN STREET, OFFLOAD AND LOAD, TURN LEFT INTO DU TOIT STREET, OFFLOAD AND LOAD, TURN RIGHT INTO BLOED STREET MAIN TAXI RANK. DROP OFF AND LOAD.

RETURN ROUTE

FROM PRETORIA BLOED STREET MAIN TAXI RANK, LOAD, TURN RIGHT INTO BLOED STREET, RIGHT INTO D.F. MALAN, PROCEED ON THE SAME ROUTE AS TAKEN ON FORWARD JOURNEY.

7.1.1.8. SOSHANGUVE RIETGAT MAIN TAXI RANK (Origin), GA-RANKUWA GEORGE MUKHARI HOSPITAL TAXI RANK

(Destination) - GPTSHSOTOA3603(1000MW1000MP00051941)FROM SOSHANGUVE TRANSFER TAXI RANK, LOAD, PROCEED INTO COMMISSIONER STREET, PASS BUITEKANT STREET, PROCEED AND TURN LEFT AT WALTER'S GARAGE, LOAD AND OFFLOAD ALL THE WAY, TURN LEFT INTO LOVEDAY STREET, TURN RIGHT IN BETWEEN BLOCK C AND UX, PROCEED AND TURN LEFT INTO LUCAS MANGOPE HIGHWAY, PROCEED STRAIGHT INTO ZONE 16, PROCEED AND TURN LEFT INTO ZONE 1, TURN LEFT INTO GA-RANKUWA GEORGE MUKHARI HOSPITAL TAXI RANK, OFFLOAD AND LOAD.

RETURN BACK USING THE SAME ROUTE.....UP UNTIL SOSHANGUVE TRANSFER TEMPORARY TAXI RANK.

7.1.1.9. SOSHANGUVE RIETGAT MAIN TAXI RANK (Origin), PRETORIA BLOED STREET MAIN TAXI RANK (Destination) -GPTSHSOTOA3601A4(1000MW1001MX00051945)FROM SOSHANGUVE REIGART MAIN TAXI RANK, LOAD, TURN LEFT INTO BUITEKANT STREET, PROCEED TO BLOCK BB, OFF LOAD AND LOAD, PROCEED TO BLOCK FF, LOAD AND OFF LOAD, PROCEED TO BLOCK NN, OFFLOAD AND LOAD, PROCEED TO BLOCK GG AND LL, OFFLOAD AND LOAD, PROCEED AND PASS MANGOPE HIGHWAY, PROCEED TO BLOCK JJ AND HH, LOAD AND OFFLOAD, PROCEED STRAIGHT BETWEEN APLA AND BLOCK HH, OFFLOAD AND LOAD, PROCEED STRAIGHT ALONGSIDE BLOCK HH AND ACA JOE, OFFLOAD AND LOAD, PROCEED TO KOPANONG POLICE STATION, OFFLOAD AND LOAD, PROCEED STRAIGHT ALONG BLOCK GG, OFFLOAD AND LOAD, PROCEED ALONG BLOCK FF, OFFLOAD AND LOAD, PROCEED ALONG BLOCK BB AND BLOCK DD, OFFLOAD AND LOAD, PROCEED STRAIGHT BETWEEN BLOCK AA AND CC, OFFLOAD AND LOAD, PROCEED TO BLOCK G AND F, OFFLOAD AND LOAD, PROCEED BETWEEN BLOCK F ND H, OFFLOAD AND LOAD, TURN LEFT INTO TOTAL GARAGE, OFF LOAD AND LOAD, TURN LEFT INTO COMMISSIONER STREET, OFFLOAD AND LOAD, PROCEED TO TRANSFER TAXI RANK . OFFLOAD AND LOAD, TURN RIGHT INTO R80, PROCEED AND PASS WONDERPARK SHOPPING COMPLEX, PROCEED AND TURN RIGHT INTO D.F MALAN ROAD, LOAD AND OFFLOD, TURN LEFT INTO BOOM STREET. LOAD AND OFFLOAD, PROCEED AND TURN RIGHT INTO SCHUBBART STREET, LOAD AND OFFLOAD, TURN LEFT INTO VERMUELEN STREET, OFFLOAD AND LOAD, PROCEED STRAIGHT AND TURN LEFT INTO BEATRICE STREET, OFFLOAD AND LOAD, TURN LEFT INTO SOUTSPANBERG ROAD, OFFLOAD AND LOAD, PROCEED INTO DR SALVAGE ROAD, TURN RIGHT INTO BLOED STREET, PROCEED AND TURN RIGHT INTO PRETORIA BLOED STREET MAIN TAXI RANK OFF LOAD AND LOAD.

RETURN ROUTE:

FROM PRETORIA BLOED STREETMAIN TAXI RANK, LOAD, TURN RIGHT INTO BLOED STREET, PROCEED AND TURN RIGHT INTO DF MALAN DRIVE, PROCEED ON SAME ROUTE AS TAKEN WHEN COMING, UP TO RIETGAT TAXI RANK.

7.1.1.1 SOSHANGUVE RIETGAT MAIN TAXI RANK (Origin), PRETORIA BLOED STREET MAIN TAXI RANK (Destination) -GPTSHSOTOA3601A1(1000MW1001MX00051946)ALTERNATIVE ROUTE:A1 FROM MABOPANE STATION REITGART TAXI RANK, LOAD, TURN LEFT INTO BUITEKANT STREET, TURN RIGHT INTO MASHAMAITE FOURWAY STOP, PROCEED TO BLOCK BB AND FF, LOAD AND OFFLOAD, PROCEED TO BLOCK KK, LOAD AND OFFLOAD, TURN LEFT INTO SOUTPAN ROAD,LOAD AND OFFLOAD, PROCEED AND TURN RIGHT INTO SOSHANGUVE BLOCK T, LOAD AND OFFLOAD, PROCEED TO BLOCK V, LOAD AND OFFLOAD, TURN RIGHT INTO LUCAS MANGOPE HIGHWAY, TURN LEFT INTO BLOCK W AND BLOCK S, PROCEED STRAIGHT BETWEEN BLOCK X AND BLOCK R, LOAD AND OFFLOAD, PROCEED TO BLOCK Y AND BLOCK P, LOAD AND OFFLOAD, TURN RIGHT BETWEEN BLOCK MM AND BLOCK P, LOAD AND OFFLOAD, TURN LEFT INTO M35 (SOUTPAN ROAD), LOAD AND OFFLOAD, PROCEED AND TURN LEFT INTO R566, LOAD AND OFFLOAD, TURN RIGHT INTO LAVENDER STREET, LOAD AND OFFLOAD, TURN LEFT INTO VOORTREKKER STREET, LOAD AND OFFLOAD, TURN RIGHT INTO DOCTOR SAVAGE ROAD, OFFLOAD AND LOAD, TURN RIGHT INTO PRETORIA BLOED STREET MAIN TAXI RANK. LOAD AND OFFLOAD.

RETURN ROUTE

FROM BLOED STREET MAIN TAXI RANK. LOAD, TURN RIGHT INTO BLOED STREET, TURN RIGHT INTO VAN DER WALT STREET, TURN RIGHT INTO BOOM STREET, TURN LEFT INTO DOCTOR SAVAGE STREET, CONTINUE ON SAME ROUTE AS TAKEN WHEN COMING LOADING AND OFFLOADING FROM THIS POINT.

1) AOGPGP0120831 2) MP MASEKELA 5608110201089	 343 Unit D, Temba, hammanskraal, 0040 KENTUCKY
5	UNITED TAXI ASSOCIATION
4) not available New OL	5) 1 x 15 (Seating)
6)	Gazette Number: GPGTSHW816 (13 Dec 2016)
7.1.) Proposed List of Routes	

7.1.1.) Minibus taxi-type service

7.1.1.1. DIEPSLOOT MAIN TAXI RANK (Origin), HAMMANSKRAAL/KOPANONG MAIN TAXI RANK (Destination) -GPCOJ(KUTA)7602(1001RE1001Q010120782)FROM DIEPSLOOT TAXI RANK LOAD, TURN RIGHT INTO R511 PROCEED AND JOIN WILLIAM NICOL DRIVE, TURN RIGHT INTO JAN SMUTS AVENUE, TURN RIGHT INTO RANDBURG MALL TAXI RANK LOAD, TURN LEFT INTO JAN SMUTS AVENUE, TURN LEFT INTO WILLIAHM NICOL

DRIVE PROCEED AND JOIN R511, TURN RIGHT INTO R28 KRUGERSDORP HIGHWAY PROCEED STRAIGHT AND JOIN N1 NORTH PROCEED AND TURN LEFT INTO DOUGLAS RENDS STREET ALONG THE ROUTE DROP OFF, PROCEED STRAIGHT INTO HAMMANSKRAAL KOPANG TAXI RANK DROP OFF AND LOAD, RETURN BACK THE SAME ROUTE TO DIEPSLOOT TAXI RANK.

- 7.1.1.2. JOHANNESBURG PARK CITY MAIN TAXI RANK (Origin), HAMMANSKRAAL/KOPANONG MAIN TAXI RANK (Destination) GPCOJ(KUTA)7601(1001S01001Q010120783)FROM JOHANNESBURG PARK CITY TAXI RANK LOAD, TURN RIGHT INTO WANDERERS, TURN RIGHT INTO DE VILLIERS STREET, TURN RIGHT INTO RISSIK STREET, PROCEED AND TURN RIGHT INTO SMITH STREET, TURN LEFT INTO KLEIN STREET, PROCEED AND JOIN CLAREDON STREET, TURN LEFT INTO JOE SLOVO DRIVE, PROCEED AND JOIN BEN SCHOEMAN M1 PROCEED TURN RIGHT INTO CORLETT DRIVE, TURN LEFT INTO LOUIS BOTH AVENUE, TURN RIGHT INTO WATT STREET, PROCEED STRAIGHT INTO ALEXANDRA PAN AFRICA TAXI RANK LOAD, TURN LEFT INTO 1ST AVENUE, TURN RIGHT INTO OLD PRETORIA ROAD PROCEED STRAIGHT AND TURN LEFT INTO MALBORO DRIVE, TURN RIGHT INTO BEN SCHOEMAN M1 NORTH, PROCEED AND TURN RIGHT INTO ALLANDALE ROAD PROCEED AND TURN RIGHT INTO BEN SCHOEMAN M1 NORTH, PROCEED AND TURN RIGHT INTO ALLANDALE ROAD PROCEED AND TURN LEFT INTO MALBORO DRIVE, TURN RIGHT INTO MAIN PRETORIA ROAD, TURN RIGHT INTO MARKET STREET AND TURN LEFT INTO BOULDESS TAXI RANK LOAD, RETURN BACK TO MARKET STREET, TURN RIGHT INTO OLD PRETORIA ROAD, TURN RIGHT INTO MARKET STREET AND TURN LEFT INTO BOULDESS TAXI RANK LOAD, RETURN BACK TO MARKET STREET, TURN RIGHT INTO OLD PRETORIA ROAD, TURN RIGHT M1 NORTH, PROCEED AND JOIN N1 PROCEED STRAIGHT AND TURN LEFT INTO DOULDESS TAXI RANK LOAD, RETURN BACK TO MARKET STREET, TURN RIGHT INTO OLD PRETORIA ROAD, TURN LEFT INTO NEW ROAD PROCEED AND TURN RIGHT M1 NORTH, PROCEED AND JOIN N1 PROCEED STRAIGHT AND TURN LEFT INTO DUUGLAS RENDS STREET ALONG THE ROUTE DROP OFF, PROCEED STRAIGHT INTO HAMMANSKRAAL KOPANONG TAXI RANK DROP OFF AND LOAD, RETURN BACK THE SAME ROUTE TO JOHANNESBURG PARK CITY TAXI RANK.
- 7.1.1.3. JOHANNESBURG PARK CITY MAIN TAXI RANK (Origin), HAMMANSKRAAL/KOPANONG MAIN TAXI RANK (Destination) - GPCOJ(KUTA)7601.A1(1001S01001Q010120784)FROM JOHNNESBURG PARK CITY TAXI RAN LOAD, TURN RIGHT INTO WANDERERS, TURN RIGHT INTO DE VILLIERS STREET, TURN RIGHT INTO RISSIK STREET, PROCEED AND TURN RIGHT INTO SMITH STREET, PROCEED AND JOIN SARATOGA AVENUE, PROCEED AND JOIN CHARLETON TERRACE AVENUE, PROCEED AND JOIN BETRAM ROAD, PROCEED AND TURN LEFT INTO BEZUIDENHOUT STREET, TURN LEFT INTO KICHENER ROAD, PROCEED AND JOIN BROADWAY AVENUE, PROCEED AND JOIN R22, PROCEED AND JOIN R24, PROCEED AND JOIN BROADWAY AVENUE, PROCEED AND JOIN R22, PROCEED AND JOIN R24, PROCEED AND JOIN R21 PROCEED STRAIGHT AND TURN LEFT INTO OLIFANTSFONTEIN ROAD, TURN LEFT INTO PRETORIA TURN RIGHT INTO OAKMOOR EAST TAXI RANK LOAD, RETURN BACK TO R21 PROCEED STRAIGHT AND TURN RIGHT INTO N1 PROCEED STRAIGHT AND TURN LEFT INTO DOUGLAS RENDS STREET ALONG THE ROUTE DROP OFF, PROCEED STRAIGHT INTO HAMMANSKRAAL KOPANONG TAXI RANK DROP OFF AND LOAD, RETURN BACK THE SAME ROUTE TO JOHANNESBURG PARK CITY TAXI RANK.

1) AOGPGP0120832 2) SE MOTAU 5809185396081 6	3) P O BOX 81161, MAMELODI EAST, PREETORIA, 0122 MAMELODI AMALGAMATED TAXI ASSOCIATION
4) not available New OL6)	5) 1 x 15 (Seating) Gazette Number: GPGTSHW816 (13 Dec 2016)

7.1.) Proposed List of Routes

7.1.1.) Minibus taxi-type service

7.1.1.1. DENNEBOOM STATION MAIN TAXI RANK (Origin), PRETORIA BLOED STREET MAIN TAXI RANK (Destination) -GPTSHMATA1901(1001MY1001OL00052037)FROM DENNEBOOM/MAMELODI EAST TAXI RANK, LOAD, TURN LEFT INTO TSAMAYA ROAD,PROCEED TO WATLOO ROAD, TURN RIGHT INTO OLD PRETORIA ROAD, PROCEED INTO CHURCH STREET, PROCEED AND TURN LEFT INTO PRINSLOO STREET,TURN RIGHT INTO PRETORIUS STREET, TURN RIGHT INTO VANDER WALT STREET, PROCEED AND TURN RIGHT INTO BLOED STREET TAXI RANK, OFFLOAD AND LOAD. OFFLOAD AND LOAD ALL THE WAY.

RETURN ROUTE: FROM BLOED STREET MAIN TAXI RANK, LOAD, TURN RIGHT INTO PRINSLOO STREET, PROCEED AND TURN LEFT INTO VERMELEUN STREET, PROCEED INTO CHURCH STREET, PROCEED TO OLD PRETORIA ROAD, PROCEED AND TURN LEFT INTO WATLOO ROAD, TURN INTO ZASM STREET, TURN INTO MASAKHANE ROAD, PROCEED AND ENTER DENNEBOOM/ MAMELODI EAST TAXI RANK, OFFLOAD AND LOAD ALL THE WAY.

7.1.1.2. DENNEBOOM\MAMELODI MAIN TAXI RANK (Origin), PRETORIA CBD (Destination) -GPTSHMATA1901A1(1001MY1001OL00052038)ALTERNATIVE 1. FROM DENNEBOOM STATION MAIN TAXI RANK, PROCEED AND JOIN PRETORIUS STREET, COLBAYN, PROCEED AND TURN LEFT INTO HEMILTON ROAD, TURN RIGHT IN EASLYN STREET, PROCEED TO SUNNYSIDE, JOIN SKINNER STREET, TURN RIGHT VAN DER WALT STRET, PROCEED INTO BLOED STREET, PROCEED TO BLOED STREET MAIN TAXI RANK, OFFLOAD ONLY,

RETURN ROUTE:

FROM BLOED STREET MAIN TAXI RANK, TURN RIGHT INTO BOOM STREET, TURN RIGHT INTO PRINSLOO STREET, LOAD, PROCEED AND TURN LEFT INTO SCHOEMAN STREET, PROCEED STRAIGHT INTO N4 EAST, TURN LEFT INTO WATERMEYER STREET, PROCEED STRAIGHT INTO WATLOO ROAD, PROCEED AND TURN LEFT INTO ZASM STREET, PROCEED AND TURN RIGHT INTO MASAKHANE STREET, PROCEED AND ENTER DENNEBOOM STATION MAIN TAXI RANK. OFFLOAD AND LOAD.

7.1.1.3. DENNEBOOM STATION MAIN TAXI RANK (Origin), NELLMAPIUS\EXT1,2,3,4 (Destination) -GPTSHMATA1916(1001MY1001PO00052312)FROM DENNEBOOM STATION MAIN TAXI RANK .TURN LEFT INTO MASAKHANE ROAD,JOIN SIMON VERMOOTEN ROAD,DROP OFF AND LOAD,TURN LEFT INTO PRETORIA ROAD,TURN LEFT INTO LOV DRIVE AVENUE INTO NELLMAPIUS. DROP OFF AND LOAD.

RETURN BACK THE SAME ROUTES.

7.1.1.4. DENNEBOOM STATION MAIN TAXI RANK (Origin), NEW ROAD\B3 TEMPORARY ALLOCATED TAXI RANK (Destination) - GPTSHMATA1915(1001MY13743Y00052095)FROM DENNEBOOM STATION MAIN TAXI RANK LOAD, TURN LEFT INTO TSAMAYA ROAD ,TURN RIGHT INTO MAKHUBELA STREET, DROP OFF AND LOAD,TURN LEFT INTO SHABANGU STREET, DROP OFF AND LOAD, TURN RIGHT INTO SIBANDA STREET, DROP OFF AND LOAD, PROCEED AND TURN RIGHT INTO MASEHLE STREET, DROP OFF AND LOAD, TURN RIGHT INTO KUBONE STREET, DROP OFF AND LOAD,

RETURN

FROM KUBONE STREET, PROCEED INTO MAKHUBELA STREET, DROP OFF AND LOAD, PROCEED AND TURN LEFT INTO TSAMAYA ROAD, DROP OFF AND LOAD, TURN RIGHT INTO DENNEBOOM STATION MAIN TAXI RANK.DROP OFF AND LOAD.

7.1.1.5. DENNEBOOM STATION MAIN TAXI RANK (Origin), SANDS\KUBONE TEMPORARY ALLOCATED TAXI RANK (Destination) - GPTSHMATA1914(1001MY138AP600052094)FROM DENNEBOOM STATION MAIN TAXI RANK .TURN LEFT INTO TSAMAYA ROAD ,TURN RIGHT INTO MAKHUBELA STREET,DROP OFF AND LOAD ,JOIN KUBONE STREET,PROCEED INTO H.M PITJE STREET,TURN LEFT INTO TSOMO STREET DROP OFF AND LOAD,PROCEED TO BALEBOGENG CENTRE,DROP OFF AND LOAD.

RETURN BACK USING THE SAME ROUTES.

- 7.1.1.6. DENNEBOOM STATION MAIN TAXI RANK (Origin), MAHUBE\EXT10\EXT17 TEMPORARY ALLOCATED TAXI RANK (Destination) - GPTSHMATA1912(1001MY1000NP00052081)FROM DENNEBOOM STATION MAIN TAXI RANK .TURN RIGHT INTO TSAMAYA ROAD PROCEED AND TURN RIGHT INTO MALULEKE STREET, JOIN HANS STRYDOM,TURN LEFT IN TSAMAYA ROAD PROCEED AND TURN LEFT INTO DENNEBOOM STATION MAIN TAXI RANK.
- 7.1.1.7. DENNEBOOM STATION MAIN TAXI RANK (Origin), SANDS\MASEKO TEMPORARY ALLOCATED TAXI RANK (Destination) - GPTSHMATA1913(1001MY138EEQ00052086)FROM DENNEBOOM STATION MAIN TAXI RANK .TURN RIGHT INTO TSAMAYA ROAD PROCEED AND TURN LEFT INTO DR REBEIRO DRIVE, TURN RIGHT INTO SHABANGU STREET, AND PROCEED PASS MASEKO SHOPPING CENTRE, PROCEED AND JOIN TSOMO STREET, TURN LEFT INTO SIBANDA STREET, DROP OFF AND LOAD PROCEED TO WATERKLOOF STREET.THEN JOIN TSAMAYA ROAD, DROP OFF AND LOAD, THE PROCEED TO DENNEBOOM STATION MAIN TAXI RANK,

RETURN BACK USING THE SAME ROUTES.

7.1.1.8. DENNEBOOM STATION MAIN TAXI RANK (Origin), PHASE 5\RDP\LUSAKA\EXT1\EXT 5 TEMPORARY ALLOACTED TAXI RANK (Destination) - GPTSHMATA1911(1001MY1205RN00052079)FROM DENNEBOOM STATION MAIN TAXI RANK .TURN RIGHT INTO TSAMAYA ROAD PROCEED AND TURN RIGHT INTO SHILOBANE STREET DROP OFF AND LOAD,PROCEED TURN LEFT INTO HANS STRYDOM ROAD,PROCEED AND TURN RIGHT INTO HECTOR PIETERSON DRIVE DROP OFF AND LOAD.

RETURN BACK USING THE SAME ROUTES.

7.1.1.9. DENNEBOOM STATION MAIN TAXI RANK (Origin), LION BRIDGE\MOTIMALENYORA\EXT 4 TEMPORARY ALLOCATED TAXI RANK (Destination) - GPTSHMATA1910(1001MY1001MY00052076)FROM DENNEBOOM STATION MAIN TAXI RANK .TURN RIGHT INTO TSAMAYA ROAD PROCEED AND TURN RIGHT INTO PHIRI STREET PROCEED TURN LEFT INTO HINTER LAND DRIVE PROCEED AND TURN LEFT INTO BROADWAY DRIVE ,PROCEED AND JOIN PHATUDI STREET,PROCEED TURN LEFT INTO TSAMAYA ROAD ,PROCEED NAD TURN LEFT INTO THE DENNEBOOM MAIN TAXI RANK.DROP OFF AND LOAD.

7.1.1.1 DENNEBOOM STATION MAIN TAXI RANK (Origin), SHELL GARAGE\PHOMOLONG\EXT 6 TEMPORARY ALLOCATED TAXI RANK (Destination) - GPTSHMATA1909(1001MY1000GX00052075)FROM DENNEBOOM STATION MAIN TAXI RANK, LOAD, TURN RIGHT INTO TSAMAYA ROAD PROCEED AND TURN RIGHT INTO HINTER LAND DRIVE PROCEED AND PASS HANS STRYDOM ROAD, DROP OFF AND LOAD,PROCEED AND CHANGE INTO MOHWELERENG STREET PROCEED UP TO HANS STRYDOM ROAD DROP OFF AND LOAD.

RETURN1:

FROM MAHWELERENG TURN LEFT INTO HANS STRYDOM ROAD, PROCEED TURN RIGHT INTO HINTER LAND DRIVE, PROCEED TURN LEFT INTO TSAMAYA ROAD PROCEED TURN LEFT INTO DENNEBOOM MAIN TAXI RANK, DROP OFF AND LOAD.

7.1.1.1 DENNEBOOM STATION MAIN TAXI RANK (Origin), BUFFERZONE/IKAGENG/PHOMOLONG/MAMELODI EXTENSION 6 TEMPORARY ALLOCATED TAXI RANK (Destination) -GPTSHMATA1908(1001MY1000GX00052074)FROM DENNEBOOM STATION MAIN TAXI RANK, LOAD, TURN RIGHT INTO TSAMAYA ROAD PROCEED INTO SERAPENG STREET, PASS MAMELODI DAY HOSPITAL PROCEED ,TURN LEFT INTO MOTIMALENYORA STREET, DROP OFF AND LOAD,PROCEED AND TURN RIGHT INTO POLOMETSI STREET, DROP OFF AND LOAD,TURN RIGHT INTO MOLOKOLOKO STREET DROP OFF AND LOAD,PROCEED TURN RIGHT INTO HINTER LAND DRIVE,PROCEED AND PASS HANS STRYDOM ROAD, DROP OFF AND LOAD,PROCEED AND CHANGE INTO MOHWELERENG STREET PROCEED UP TO HANS STRYDOM ROAD DROP OFF AND LOAD.

RETURN BACK USING THE SAME ROUTES LOAD.

7.1.1.1 NELLMAPIUS MAIN TAXI RANK (Origin), PRETORIA BLOED STREET MAIN TAXI RANK (Destination) -GPTSHMATA1907A1(1000PN10010L00052073)FROM NELLMIPIUS TAXI RANK, LOAD, PROCEED ALWYN STREET, TURN RIGHT INTO OLD PRETORIA ROAD, PROCEED TRURN RIGHT INTO SILVERTON OAKLAND ROAD, PROCEED TO STORMVOEL ROAD, PROCEED TO MICHAEL BRINK ROAD, PROCEED AND TURN LEFT INTO H.F. VERWOED DRIVE, PROCEED AND TURN RIGHT INTO DOCTOR SAVAGE ROAD, PROCEDD TO BLOED STREET RANK OFFLOAD AND LOAD ALL THE WAY.

RETURN ROUTE:

FROM BLOED STREET TAXI RANK, TURN RIGHT INTO BOOM STREET, PROCEED TO DR SALVAGE ROAD, TURN LEFT INOT VOORTREKKER ROAD, PROCEED TURN RIGHT INTO FREDERIKA STREET, PROCEED AND TURN RIGHT INTO FRATES DRIVE, TURN LEFT INTO MICHAEL BRINK STREET, PROCEED TO STORMVOEL ROAD, PROCEED AND TURN RIGHT INTO SILVERTON AUCKLAND ROAD, PROCEED AND TURN RIGHT INTO PRETORIA ROAD, PROCEED AND TURN LEFT INTO ALWYN ROAD, PROCEED AND ENTER NELLMAPIUS TAXI RANK, OFFLOAD AND LOAD ALL THE WAY.

7.1.1.1 NELLMAPIUS MAIN TAXI RANK (Origin), PRETORIA BLOED STREET MAIN TAXI RANK (Destination) -GPTSHMATA1907(1000PN1001OL00052072)FROM NELLMIPIUS TAXI RANK, LOAD, PROCEED INTO ALWYN STREET, TURN RIGHT INTO OLD PRETORIA ROAD, PROCEED AND TURN LEFT INTO WATERMEYER ROAD, PROCEED AND TURN RIGHT INTO N4 WEST, PROCEED TO PRETORIA STREET, PROCEED AND TURN RIGHT INTO BEATRICE STREET, PROCEEDAND TURN LEFT INTO DR SALVAGE ROAD, PROCEED TO BLOED STREET, OFFLOAD AND LOAD ALL THE WAY.

RETURN ROUTE:

FROM BLOED STREET, LOAD, TURN RIGHT INTO BOOM STREET, PROCEED AND TURN RIGHT INTO PRINSLOO STREET, PROCEED AND TURN RIGHT INOT PRINSLOO STREET, PROCEED AND TURN LEFT INTO WATERMEYER ROAD, PROCEED AND TURN RIGHT INTO PRETORIA ROAD, PROCEED AND TURN LEFT INTO ALWYN STREET, PROCEED AND ENTER NELLMAPIUS TAXI RANK, OFFLOAD AND LOAD ALL THE WAY.

7.1.1.1 NELLMAPIUS MAIN TAXI RANK (Origin), BOSMAN STATION TAXI RANK (Destination) -GPTSHMATA1906(1000PN10012J00052071)FROM NELLMAPIUS TAXI RANK, LOAD, PROCEED TO ALWYN STREET, TURN LEFT INTO LESEDI STREET, PROCEED TO OLD PRETORIA ROAD, TURN LEFT INTO SIMON VERMOTEN, PROCEED AND TURN RIGHT INTO N4, PROCEED TO PRETORIUS STREET, TURN LEFT INTO PAUL KRUGER STREET,TURN RIGHT INTO SCHIDING STREET,PROCEED TO BOSMAN STATION, OFFLOAD,

RETURN BY TURNING RIGHT INTO JACOB MAREE STREET, TURN RIGHT INTO SCHOEMAN STREET, BACK INTO N4 EAST, PROCEED TURN LEFT INTO SIMON VERMOTEN, PROCEED AND TURN RIGHT INTO OLD PRETORIA ROAD, PROCEED AND ENTER NELLMAPIUS TAXI RANK, OFFLOAD AND LOAD ALL THE WAY.

7.1.1.1 NELLMAPIUS MAIN TAXI RANK (Origin), PRINSLOO TEMPORARY ALLOCATED TAXI RANK (Destination) -GPTSHMATA1905(1000PN1000LT00052070)FROM NELLMAPIUS MAIN TAXI RANK, LOAD, PROCEED TO ALWYN

STREET, TURN RIGHT INTO OLD PRETORIA ROAD, PROCEED TO CHURCH STREET, PROCEED AND TUR NLEFT IJNTO PRINSLOO STREET, TURN RIGHT INTO PRETORIA STREET, PROCEED AND TURN RIGHT INTO VANDERWALT STREET, PROCEED TO BLOED TAXI RANK, OFFLOAD, PROCEED AND TURN RIGHT INTO BOOM STREET, PROCEED INTO PRINSLOO STREET, AND ENTER PRINSLOO STREET TEMPORARY RANK, OFFLOAD AND LOAD ALL THE WAY.

RETURN ROUTE:

FROM PRINSLOO STREET TEMPORARY TAXI RANK, LOAD, PROCEED AND TURN LEFT INTO CHURCH STREET, PROCEED TO OLD PRETORIA ROAD, PROCEED AND TURN LEFT INTO ALWYN STREET, AND ENTER NELLMAPIUS TAXI RANK, OFFLOAD AND LOAD ALL THE WAY.

7.1.1.1 NELLMAPIUS TAXI RANK (Origin), MARABASTAD\JERUSELEM TAXI RANK (Destination) -GPTSHMATA1904(1000PO1001IF00052069)FROM NELLMAPIUS TOWNSHIP MAIN TAXI RANK, LOAD, PROCEED TO ALWYN STREET, TURN RIGHT INTO OLD PRETORIA STREET,TURN RIGHT INTO HANS STRYDOM, TURN RIGHT INTO N4 WEST,PROCEED TO PRETORIUS STREET, PROCEED AND TURN RIGHT INTO BOSMAN STREET,PROCEED TURN LEFT INTO BLOEDSTREET, PROCEED TURN RIGHT INTO JERUSALEM STREET, PROCEED AND ENTER JERUSALEM TAXI RANK, OFFLOAD AND LOAD.

RETURN ROUTE:

FROM JERUSALEM TAXI RANK, LOAD, PROCEED TO BOOM STREET, PROCEED AND TURN RIGHTY INTO ANDRIES STREET, PROCEED AND TUR NLEFT INTO SCHOEMAN STREET, PROCEED TO N2 EAST, PROCEED, TURN HANS STRYDOM STREET, PROCEED AN D TURN LEFT INTO OLD PRETORIA ROAD, PROCEED AND TURN ALWYN STREET, PROCEED AND ENTER NELLMAPIUS TOWN, OFFLAOD AND LOAD ALL THE WAY.

7.1.1.1 DENNEBOOM/MAMELODI EAST TAXI RANK (Origin), MARABASTAD VIA GEZINA/SOUTPAN/CHAMBELIN (Destination) - GPTSHMATA1903A3(1001MY1001IF00052051)FROM MAMELODI EAST TAXI RANK, LOAD, TURN LEFT INTO TSAMAYA ROAD, TURN RIGHT INTO CROSS ROAD, PROCEED INTO LEDWABA STREET, PROCEED INTO SIBANDA STREET, TURN RIGHT INTO TSAMAYA ROAD, PASS DENNEBOOM TAXI RANK, PROCEED TO STORMVEOL ROAD, PROCEED TO MICHAEL BRINK STREET, TURN LEFT INTO D.F. MALAN, TURN RIGHT INTO H.F VERWOED DRIVE, PROCEED AND TURN RIGHT INTO DR SALVAGE ROAD, PROCEED TURN LEFT INTO BLOED STREET, PROCEED TURN RIGHT INTO JERUSALEM STREET, PROCEED AND ENTER JERUSALEM TAXI RANK, OFFLOAD AND LOAD ALL THE WAY.

RETURN ROUTE:

FROM JERUSALEM TAXI RANK, LOAD, PROCEED TO BOOM STREET, PROCEED AND TURN LEFT INTO DR SALVAGE STREET, PROCEED AND TURN LEFT INTO VOORTREKKER ROAD, PROCEED TURN RIGHT INTO FREDERIKA STREET, PROCEED AND TURN RIGHT INTO FRATES STREET, PROCEED AND TURN LEFT INTO MICHAEL BRINK, PROCEED TO STORMVOEL ROAD, PROCEED AND TURN RIGHT INTO MASAKHANE ROAD, PROCEED INTO TSAMAYA ROAD, TURN LEFT INTO SIBANDA STREET, TURN RIGHT INTO LEDWABA STREET, PROCEED INTO CROSS ROAD, PROCEED AND TURN LEFT INTO TSAMAYA ROAD, PROCEED AND ENTER MAMELODI EAST TAXI RANK, OFFLOAD AND ALL THE WAY.

7.1.1.1 DENNEBOOM/MAMELODI EAST TAXI RANK (Origin), MARABASTAD VIA GEZINA/SOUTPAN/CHAMBELIN (Destination) - GPTSHMATA1903A4(1001MY1001IF00052052)FROM MAMELODI EAST TAXI RANK, LOAD, TURN LEFT INTO TSAMAYA ROAD, TURN RIGHT INTO CROSS ROAD, PROCEED INTO LEDWABA STREET, PROCEED INTO SIBANDA STREET, TURN RIGHT INTO TSAMAYA ROAD, PASS DENNEBOOM TAXI RANK, PROCEED TO STORMVEOL ROAD, TURN LEFT INTO SOUTPAN ROAD, PROCEED TO DR SALVAGE ROAD, PROCEED STRAIGHT INTO BLOED STREET, OFFLOAD AND LOAD, PROCEED AND TURN RIGHT INTO JERUSALEM STREET, PROCEED AND ENTER MARABASTAD MAIN TAXI RANK, OFFLOAD AND LOAD.

RETURN USING SAME ROUTE

7.1.1.1 DENNEBOOM/MAMELODI EAST TAXI RANK (Origin), MARABASTAD VIA GEZINA/SOUTPAN/CHAMBELIN (Destination) - GPTSHMATA1903A1(1001MY1001IF00052044)FROM DENNEBOOM TAXI RANK, LOAD, TURN LEFT INTO TSAMAYA ROAD, PROCEED TO STORMVOEL, PROCEED AND TURN LEFT INTO SOUTPAN ROAD, PROCEED TO BLOED STREET, OFFLOAD ONLY, TURN RIGHT INTO JERUSALEM STREET, PROCEED AND ENTER JERUSALEM TAXI RANK, OFFLOAD AND LOAD ALL THE WAY.

RETURN ROUTE:

FROM JERUSALEM TAXI RANK, LOAD, TURN RIGHT INTO BOOM STREET, PROCEED TO DR SALVAGE, PROCEED TO SOUTPAN ROAD, PROCEED AND TURN LEFT INTO SOUTPAN, PROCEED INTO MICHAEL BRINK, PROCEED TO STORMVOEL, PROCEED TO MASAKHANE ROAD, PROCEED AND TURN RIGHT INTO ZASM STREET, TURN RIGHT INTO MASAKHANE STREET, PROCEED AND ENTER DENNEBOOM TAXI RANK, OFFLOAD AND LOAD ALL THE WAY. 7.1.1.2 DENNEBOOM/MAMELODI EAST TAXI RANK (Origin), MARABASTAD VIA GEZINA/SOUTPAN/CHAMBELIN (Destination) - GPTSHMATA1903A2(1001MY1001IF00052045)FROM DENNEBOOM TAXI RANK, TURN RIGHT INTO TSAMAYA ROAD, PROCEED TO STORMVOEL ROAD,PROCEED TO MICHAEL BRINK, TURN LEFT INTO CHAMBERLIAN ROAD, PROCEED TURN RIGHT INTO SOUTPAN ROAD,PROCEED TO BLOED STREET, OFFLOAD ONLY, TURN RIGHT INTO JERUSALEM STREET, PROCEED AND ENTER JERUSALEM TAXI RANK, OFFLOAD AND LOAD ALL THE WAY.

RETURN ROUTE:

FROM JERUSALEM TAXI RANK, LOAD, TURN RIGHT INTO BOOM STREET, PROCEED TO DR SALVAGE, PROCEED TO SOUTPAN ROAD, PROCEED AND TURN LEFT INTO SOUTPAN, PROCEED TO STORMVOEL, PROCEED TO MASAKHANE ROAD, PROCEED AND TURN RIGHT INTO ZASM STREET, TURN RIGHT INTO MASAKHANE STREET, PROCEED AND ENTER DENNEBOOM TAXI RANK, OFFLOAD AND LOAD ALL THE WAY

7.1.1.2 DENNEBOOM/MAMELODI EAST TAXI RANK (Origin), MARABASTAD VIA GEZINA/SOUTPAN/CHAMBELIN (Destination) - GPTSHMATA1903(1001MY1001IF00052042)(A) FROM DENNEBOOM TAXI RANK, LOAD, TURN LEFT INTO TSAMAYA ROAD, PROCEED TO STORMVEOL ROAD, PROCEED TO MICHAEL BRINK STREET, TURN LEFT INTO D.F. MALAN, TURN RIGHT INTO H.F VERWOED DRIVE, PROCEED AND TURN RIGHT INTO DR SALVAGE ROAD, PROCEED TURN LEFT INTO BLOED STREET, PROCEED TURN RIGHT INTO JERUSALEM STREET, PROCEED AND ENTER JERUSALEM TAXI RANK, OFFLOAD AND LOAD ALL THE WAY.

RETURN ROUTE:

FROM JERUSALEM TAXI RANK, LOAD, PROCEED TO BOOM STREET, PROCEED AND TURN LEFT INTO DR SALVAGE STREET, PROCEED AND TURN LEFT INTO VOORTREKKER ROAD, PROCEED TURN RIGHT INTO FREDERIKA STREET, PROCEED AND STURN RIGHT INTO FRATES STREET, PROCED AND TURN LEFT INTO MICHAEL BRIK, PROCEED TO STORMVOEL ROAD, PROCEED AND TURN RIGHT INTO MASAKHANE ROAD, PROCEED AND TURN RIGHT INTO ZASM STREET, TURN RIGHT INTO MASAKHANE STREET, PROCEED AND ENTER DENNEBOOM TAXI RANK, OFFLOAD AND LOAD ALL THE WAY.

7.1.1.2 DENNEBOOM STATION MAIN TAXI RANK (Origin), BOSMAN STATION TAXI RANK (Destination) -GPTSHMATA1902(1001MY1001K100052041)FROM DENNEBOOM STATION MAIN TAXI RANK, LOAD, PROCEED STRAIGHT INTO MASAKHANE ROAD, PROCEED STRAIGHT INTO WATLOO ROAD, PROCEED STRAIGHT INTO WATERMEYER ROAD, PROCEED AND TURN RIGHT INTO N4 WEST, PROCEED STRAIGHT INTO PRETORIUS STREET, PROCEED AND TURN LEFT INTO GORDON ROAD, LOAD AND OFFLOAD, PROCEED AND TURN RIGHT INTO DUNCAN STREET, OFFLOAD ONLY, PROCEED AND TURN RIGHT INTO LYNWOOD ROAD, LOAD AND OFFLOAD, PROCEED AND TURN RIGHT INTO PARK STREET, OFFLOAD, PROCEED AND PASS LOFTUS STADIUM, PROCEED AND TURN LEFT INTO ANDRIES STREET OFFLOAD PROCEED AND TURN RIGHT INTO BOSMAN STATION MAIN TAXI RANK, LOAD AND OFFLOAD.

RETURN USING SAME ROUTE:

- 7.1.1.2 MAMELODI EAST TEMPORARY ALLOCATED TAXI RANK (Origin), ROSSLYN MAIN TAXI RANK (Destination) -GPTSH(MATA)1931A1(10024D1001Q600170903)From Mamelodi East informal Taxi Rank join Baviaan Road proceed and turn left into Zambezi/ cullinan Road proceed, drop and load at Baviaanspoort, kameeldrift, Zambezi Shopping mall, kolonade, Sinoville proceed and turn right into Lavender road, turn left into Onderstepoort, proceed and pass Akasia proceed and join Brits Road proceed and join Rosslyn road proceed and turn left into Rosslyn Shopping Centre proceed and turn left into Rosslyn Taxi Rank drop and load all the way.
- 7.1.1.2 DENNEBOOM/MAMELODI EAST TAXI RANK (Origin), SOSHANGUVE (SOSHANGUVE) (Destination) -GPTSH(MATA)1936A(1001QA1000MW00170899)From Denneboom Taxi Rank in Mamelodi via Stormvoel Road into N1 High way join to Bakwena Platinum Road- join Mabopane High Way (R80) – join Commissioner Street- proceed and turn right into Buitekant Street – proceed and turn left into Rietgat Taxi Rank and back to Mamelodi using the same route off loading only.

From Rietgat Taxi rank in Soshanguve- turn right into Buitekant Street- proceed into Commissioner Street – join Mabopane High Way (R80) join Bakwena Platinum Road join N1 High Way into Stormvoel Road turn right into Denneboom Taxi rank off loading only and return back to Soshanguve using the same route. ALTERNATIVE ROUTE

From Denneboom Taxi Rank in Mamelodi turn left into Stormvoel road, proceed with Stormvoel road, turn right into N1 Pietersburg High Way proceed and turn left into Walmanstal R163 road proceed and turn right into Hammanskraal R101 road, turn right into Rooival R101 road proceed and turn right into Soutpans M35 road, proceed and turn left into Soshanguve road and turn right into Commissioner road proceed and turn right into Buitekant Street proceed and turn left into Rietgat Taxi Rank in Soshanguve and return using the same route(back to denneboom taxi rank) in Mamelodi.

7.1.1.2 Silverton (Old Pretoria Rd) (Origin), Silverton (Old Pretoria Rd) (Destination) -GPTSH(MATA)1937(1000PH1000PH00170570)FROM SILVERTON RAILWAY STATION TO AROUND SILVERTON AREA

From Silverton station on Moreleta street towards west proceed straight turn left into Cresswell street proceed turn right

into Pretoria Road proceed straight turn left into Cussonia street proceed straight turn left into Onida street proceed join Fakkel street proceed straight turn left into Moreleta street to Silverton station load and off load. Drop off and load all the way.

B. From Silverton station on Moreleta street toward west into Dykor street proceed straight turn left into Pretoria street proceed and turn right into Fakkel street proceed and turn left into President street proceed straight turn left into Van wyk street proceed straight turn left into Jansmyn street proceed and turn right into Fountain street proceed turn left into Moreleta street. Proceed up to Silverton station informal taxi rank, drop off and load all the way.

7.1.1.2 DENNEBOOM\MAMELODI MAIN TAXI RANK (Origin), DE LA REY (Lyttleton Manor) (Destination) -

GPTSH(MATA)1938(1001P91372YD00170574)ALTERNATIVE

From Denneboom – Simon Ver Mooten turn left proceed – drop and load on corner Hans Strydom (M10) and R104 (Bronkhorstpruit) proceed straight drop and load into Mooiplaas A.H. proceed into Pienaarspoort A.H. area drop and load proceed and turn right on R515 (R25) Kempton park. Proceed into Bapsfontein A.H. Road. Proceed drop & load in Donkerhoek A.H. area proceed drop/load in Boschkop A.H.

Proceed into Bapsfontein A.H. Road. Proceed drop & load in Donkerhoek A.H. area proceed drop/load in Boschkop A.H. area proceed drop/load in Kanana informal settlement area.

Proceed and turn left into R25 drop/load on Rietfontein A.H. area proceed drop/load in Dorstfontein A.H. area proceed drop/load in Vaalbank A.H. area. Proceed and turn left into Dela Ray street proceed turn right into Lamhan street informal taxi rank.

Return the same route drop off and load all the way.

RETURN ROUTE

From Onbekend informal taxi rank proceed straight on R25 Bronkhorstpruit Road proceed and pass corner M6 and R25 informal taxi rank proceed on R25 north and turn left into R515 (R25) proceed and turn left into R104 proceed and turn right into Hans Strydom proceed into Mamelodi East taxi rank drop off and load all the way.

7.1.1.2 DENNEBOOM/MAMELODI MAIN TAXI RANK (Origin), CENTURION TAXI RANK (Destination) -

GPTSH(MATA)1935(1001P91001KT00170561)ALTERNATIVE: From N1 turn left into Rigel Avenue, turn right into Rigel Avenue proceed straight and turn left into Nepture street proceed and turn left into Orion street and turn right into Muskejaad street proceed turn right into Cliff street proceed into Skilpal street proceed and turn left into Elephant street proceed and turn left into Cliff street.

Proceed and off rand into Delmas Road turn right into Hans strydom proceed and join M10 Sunderland Ridge turn left into Kruger Avenue turn right into Hofmeyer turn left into Botha Avenue proceed and turn right into M19 Cantonment Road.

Proceed and join Rabie proceed and turn left into Jean Avenue proceed and turn right into Hendrick Verwoed Avenue. Proceed and turn left into Embarkment road proceed and turn right into Gordon Hood and turn left into Heuwel Avenue proceed and turn right into Mike Crawford street proceed into Centurion taxi rank.

RETURN ROUTE FROM CENTURION TO MAMELODI

Nellmapius to John Voster.

From Centurion main taxi rank proceed and turn right into South street proceed and turn right into Heuwel street proceed and turn left into John Voster proceed and turn left into Nellmapius road proceed straight pass R21 proceed and turn left into Delmas Road proceed and turn right into N1 north proceed and join N4 proceed and turn left into Water Meyer proceed and join Watloo Road proceed and turn right into Tsamaya Road, proceed and turn right into Denneboom main taxi rank.

7.1.1.2 Silverton (Old Pretoria Rd) (Origin), EASTLYN PLAZA MAIN TAXI RANK (Destination) -

GPTSH(MATA)1936(1000PH1001TZ00170565)From Silverton station on Moreleta street proceed straight towards west turn right into Dykor street proceed straight, turn left into Stormvoel street proceed straight turn right into Malgas road and turn left into East Lynn taxi rank. Drop off and load all the way.

B. From Silverton station on Moreleta street towards west proceed straight turn right into Cresswell street proceed turn left into koedoespoort street proceed straight into Baviaanspoort road and turn left into Malgas street and turn left into East Lynn taxi tank. Drop off and load all the way.

7.1.1.2 DENNEBOOM STATION MAIN TAXI RANK (Origin), DENNILTON MAIN TAXI RANK* (Destination) -GPSTH(MATA)1933 (1001MY10020G00170533)FROM DENNEBOOM/ MAMELODI EAST TAXI RANK LOAD, TURN RIGHT INTO TSAMAYA ROAD, PROCEED AND TURN LEFT INTO BAVIAAN ROAD, PROCEED STRAIGHT AND JOIN MOLOTO, PROCEED AND PASS MOLOTO VILLAGE, PROCEED AND TURN LEFT INTO KWAMHLANGA TAXI RANK, OFF LOAD AND RETURN BACK TO MOLOTO ROAD, PROCEED AND TURN RIGHT INTO DENNILTON ROAD, PROCEED AND OFFF LOAD AT MOTHETSI SHOPPING CENTER, PHILADELPHIA HOSPITAL, TURN RIGHT INTO VERINA ROAD, TURN LEFT INTO DENNILTON TAXI RANK, OFFLOAD AND LOAD.

RETURN BACK SAME ROUTE TO DENNEBOOM /MAMELODI EAST TAXI RANK.

7.1.1.3 DENNEBOOM STATION MAIN TAXI RANK (Origin), Gapamadi (Greater Groblersdal Rural) (Destination) -GPSTH(MATA)1934 (1001MY52096L10170534)DENNEBOOM /MAMELODI EAST TAXI RANK. GA-GAPANE MAIN TAXI RANK FROM DENNEBOOM/MAMELODI EAST TAXI RANK, LOAD, TURN LEFT INTO TSAMAYA ROAD, PROCEED STRAIGHT AND JOIN STORMVOEL ROAD, TURN RIGHT INTO N1 NORTH, OFFRAMP INTO TZANEEN ROAD, PROCEED AND PASS PIETERSBURG, TURN RIGHT INTO SOLOMON DALE ROAD, PROCEED AND PASS MOEKETSI RAILWAY STATION, JOIN DUIWELKLOOF ROAD, TURN LEFT INTO MODJADJI DRIVE , TURN LEFT INTO GA-KGAPANE MAIN TAXI RANK. OFF-LOAD AND LOAD. RETURN BACK SAME ROUTE TO DENNEBOOM /MAMELODI EAST TAXI RANK.

- 7.1.1.3 DENNEBOOM/MAMELODI EAST TAXI RANK (Origin), Cullinan (Oak Ave & R513) (Destination) -GPTSH(MATA)1930(1001QA1000Q210120460)FROM DENNEBOOM/ MAMELODI EAST TAXI RANK LOAD, TURN RIGHT INTO TSAMAYA ROAD, PROCEED AND TURN LEFT INTO BAVIAAN ROAD, PROCEED AND RIGHT INTO CULLINAN ROAD, PROCEED STRAIGHT INTO CULLINAN SHOPPING CENTRE DROP OFF AND LOAD,AND RETURN BACK SAME ROUTE TO DENNEBOOM /MAMELODI EAST TAXI RANK.
- 7.1.1.3 DENNEBOOM/MAMELODI EAST TAXI RANK (Origin), TEMBISA OAKMOOR TAXI RANK (Destination) -GPTSHMATA1932(1001MY1001MK10052126)FROM DENNEBOOM/MAMELODI EAST TAXI RANK LOAD, PROCEED AND JOIN MASAKHANE ROAD, PROCEED AND JOIN WATLOO ROAD, PROCEED AND JOIN WATER MEYER ROAD, TURN RIGHT INTO N4 WEST, PROCEED AND TURN LEFT INTO N1 SOUTH, PROCEED TURN LEFT INTO JAN SMUTS OFF RAMP (R21) PROCEED AND TURN LEFT INTO OLIFANTSFONTEIN OFF RAMP, TURN RIGHT OLD KEMPTON PARK ROAD DROP OFF, PROCEED STRAIGHT AND TURN LEFT INTO OLD KEMPTON PARK DROP OFF ROAD, TURN RIGHT INTO TEMBISA SOUTH ROAD DROP OFF, PROCEED AND TURN LEFT INTO BRIAN MAZIBUKO STREET DROP OFF, PROCEED STRAIGHT INTO TEMBISA OAKMOOR TAXI RANK DROP OFF AND LOAD.

RETURN BACK THE SAME ROUTE.

7.1.1.3 DENNEBOOM/MAMELODI EAST TAXI RANK (Origin), TEMBISA OAKMOOR TAXI RANK (Destination) -GPTSHMATA1932A1(1001MY1001MK10052127)FROM DENNEBOOM/MAMELODI EAST TAXI RANK LOAD, PROCEED AND JOIN MASAKHANE ROAD, PROCEED AND JOIN WATLOO ROAD, PROCEED AND JOIN WATER MEYER ROAD, TURN RIGHT INTO N4 WEST, PROCEED AND TURN LEFT INTO N1 SOUTH, PROCEED TURN LEFT INTO BOTHA AVENUE, DROP OFF AT IRENE STATION, PROCEED AND JOIN IRENE ROAD, PROCEED STRAIGHT UNTIL AT OLIFANTS FONTEIN ROAD DROP OFF, PROCEED AND PASS TEMBISA HOSPITAL DROP OFF, PROCEED AND JOIN BRIAN MAZIBUKO STREET, PROCEED STRAIGHT INTO TEMBISA OAKMOOR TAXI RANK DROP OFF AND LOAD.

RETURN BACK THE SAME ROUTE.

7.1.1.3 DENNEBOOM/MAMELODI EAST TAXI RANK (Origin), WONDERBOOM STATION/WONDERPARK/ROSSLYN (Destination) - GPTSHMATA1931(1001MY1000N800052124)FROM DENNEBOOM/MAMELODI EAST TAXI RANK LOAD, INTO TSAMAYA ROAD PROCEED AND JOIN STORMVOEL PROCEED TURN RIGHT INTO N1 TO PIETERSBURG PROCEED TURN LEFT INTO ZAMBESI DRIVE PROCEED PASS KOLONADE, SINOVILLE PROCEED AND TURN RIGHT INTO LAVENDER ROAD, TURN LEFT INTO ONDERSTEPOORT ROAD TURN LEFT INTO M1 TO PRETORIA PROCEED UPTO WONDERBOOM STATION DROP OFF AND LOAD, TURN RIGHT INTO RACHEL DE BEER STREET PROCEED PASS THERESA PARK DROP OFF, PROCEED ON RACHEL DE BEER, PROCEED AND JOIN BRITS ROAD, CROSS OVER (R80) MABOPANE HIGHWAY TURN RIGHT INTO HEINRICH AVENUE TURN RIGHT INTO WONDERPARK SHOPPING CENTRE DROP OFF AND LOAD, FROM WONDERPARK SHOPPING CENTRE TURN LEFT INTO HEINRICH AVENUE TURN LEFT INTO BRITS ROAD PROCEED AND TURN LEFT INTO R80 MABOPANE HIGHWAY PROCEED UNTIL AT ROSSLYN OFF RAMP TURN LEFT INTO BRITS ROAD PROCEED AND JOIN ROSSLYN ROAD INTO ROSSLYN SHOPPING CENTRE DROP OFF AND LOAD,

RETURN BACK SAME ROUTE TO WONDERBOOM STATION, TURN RIGHT INTO ONDERSTEPOORT ROAD PROCEED AND TURN RIGHT INTO LAVENDER ROAD PROCEED AND TURN LEFT INTO ZAMBESI ROAD PROCEED, PASS SINOVILLE, PASS KOLONADE PROCEED AND TURN RIGHT INTO N1 SOUTH PROCEED AND TURN LEFT INTO STORNVOEL / MAMELODI OFF RAMP PROCEED AND TURN LEFT STORMVOEL ROAD TURN RIGHT INTO MASAKHANE ROAD TURN RIGHT INTO ZASM STREET, TURN RIGHT INTO DENNEBOOM STATION DROP OFF.

7.1.1.3 DENNEBOOM/MAMELODI EAST TAXI RANK (Origin), WONDERBOOM STATION/WONDERPARK/ROSSLYN (Destination) - GPTSHMATA1931A1(1001MY1000N900052125)FROM DENNEBOOM/MAMELODI EAST TAXI RANK LOAD, INTO TSAMAYA ROAD PROCEED AND JOIN STORMVOEL PROCEED TURN RIGHT INTO N1 TO PIETERSBURG PROCEED TURN LEFT INTO ZAMBESI DRIVE PROCEED PASS KOLONADE, SINOVILLE PROCEED AND TURN RIGHT INTO LAVENDER ROAD, TURN LEFT INTO ONDERSTEPOORT, PROCEED AND PASS AKASIA, PROCEED AND JOIN BRITS ROAD PROCEED AND JOIN ROSSELYN ROAD, PROCEED STRAIGHT INTO ROSSLYN TAXI RANK DROP OFF AND LOAD.

RETURN BACK THE SAME ROUTE. DROP OFF AND LOAD.

7.1.1.3 DENNEBOOM/MAMELODI EAST TAXI RANK (Origin), HAMMANSKRAAL/KOPANONG MAIN TAXI RANK (Destination) - GPTSHMATA1928(1001MY1001N100052122)FROM DENNEBOOM STATION MAIN TAXI RANK, LOAD, TURN LEFT INTO TSAMAYA ROAD, PROCEED STRAIGHT INTO STORMVOEL STREET, PROCEED AND TURN RIGHT INTO N1 NORTH, PROCEED TURN LEFT AT WALLMANSTHAL OFF RAMP, TURN RIGHT INTO R101 NORTH, PROCEED AND CROSS DOUGLAS ROAD, PROCEED AND TURN LEFT INTO HAMMANSKRAAL/KOPANONG

MAIN TAXI RANK.

FROM HAMMANSKRAAL KOPANONG MAIN TAXI RANK, LOAD, TURN RIGHT INTO HERMAN STREET, TURN RIGHT INTO R101, TURN LEFT TOWARDS WALLMANSTHAL ROAD, PROCEED AND TURN RIGHT INTO N1 SOUTH, PROCEED AND TURN LEFT INTO STORMVOEL/MAMELODI OFF RAMP, PROCEED AND TURN LEFT STORMVOEL ROAD, PROCEED AND TURN RIGHT INTO MASAKHANE ROAD, TURN RIGHT INTO ZASM STREET, PROCEE INTO DENNEBOOM MAIN TAXI RANK. OFFLOAD AND LOAD

7.1.1.3 DENNEBOOM STATION MAIN TAXI RANK (Origin), EKANGALA TEMPORARY ALLOCATED TAXI RANK (Destination) - GPTSHMATA1929(1001MY1201D410052123)FROM DENNEBOOM STATION LOAD, TURN RIGHT INTO TSAMAYA ROAD, PROCEED AND TURN LEFT INTO BAVIAAN ROAD,PROCEED AND RIGHT INTO CULLINAN ROAD, PROCEED AND PASS CULLINAN SHOPPING CENTRE, PROCEED AND TURN LEFT INTO BRONKORSPRUIT ROAD, PROCEED AND TURN RIGHT INTO EKANGALA TAXI RANK, OFFLOAD AND LOAD.

RETURN SAME ROUTE

7.1.1.3 DENNEBOOM/MAMELODI EAST TAXI RANK (Origin), CENTURION TAXI RANK (Destination) -GPTSHMATA1926(1001MY1001KT00052120)FROM DENNEBOOM/MAMELODI EAST MAIN TAXI RANK, LOAD, PROCEED INTO MASAKHANE ROAD, PROCEED INTO WATLOO ROAD, PROCEED INTO WATERMEYER ROAD, PROCEED AND TURN RIGHT INTO N4 WEST, PROCEED ANDD TURN LEFT INTO N1 SOUTH, PROCEED AND OFFRAMP LEFT INTO JOHN VOSTER DRIVE, PROCEED AND TURN RIGHT INTO LENCHEN AVENUE, TURN LEFT INTO SOUTH STREET, TURN LEFT INTO CENTURION MAIN TAXI RANK, OFFLOAD AND LOAD.

RETURN TRIP.

FROM CENTURION MAIN TAXI RANK, LOAD, TURN RIGHT INTO SOUTH STREET, PROCEED AND TURN RIGHT INTO HEUEEL STREET, PROCEED AND TURN LEFT INTO JOHN VOSTER DRIVE, PROCEED AND TURN LEFT INTO N1 NORTH, PROCEED AND TURN LEFT INTO N4 EAST, PROCEED AND TURN LEFT INTO WATERMEYER ROAD, PROCEED AINTO WATLOO ROAD, TURN LEFT INTO ZASM STREET, PROCEED AND TURN RIGHT INTO MASAKHANE ROAD, PROCEED AND ENTER DENNEBOOM STATION MAIN TAXI RANK, OFFLOAD AND LOAD,

7.1.1.3 DENNEBOOM/MAMELODI EAST TAXI RANK (Origin), MIDRAND/ALEXANDRA/SANDTON CITY (Destination) -GPTSHMATA1927(1001MY1001KO10052121)FROM DENNEBOOM/MAMELODI EAST MAIN TAXI RANK, LOAD, PROCEED INTO MASAKHANE ROAD, PROCEED INTO WATLOO ROAD, PROCEED STRAIGHT INTO WATERMEYER ROAD, PROCEED AND TURN RIGHT INTO N4 WEST, PROCEED AND TURN LEFT N1 SOUTH, PROCEED AND PASS CENTURION, PROCEED TURN LEFT INTO OLD JOHANNESBURG ROAD, PROCEED AND TURN RIGHT INTO BRAKFONTEIN ROAD, PROCEED AND TURN LEFT INTO OLD JOHANNESBURG ROAD. PROCEED AND TURN RIGHT INTO R562 WEST, TURN LEFT INTO NOORDWYK LEYER ROAD, PLROCEED AND TURN LEFT INTO VODACOM BOULEVARD, OFFLOAD ONLY, TURN BACK INTO BOULEVARD ROAD, PROCEED AND TURN LEFT INTO NOORDWYK LEYER ROAD, PROCEED AND TURN LEFT INTO NEW ROAD AVENUE, PROCEED AND TURN RIGHT INTO OLD PRETORIA MAIN ROAD, PROCEED AND TURN LEFT INTO SUID STREET, PROCEED INTO MIDRAND TAXI RANK, OFFLOAD ONLY, TURN RIGHT INTO SUID STREET, TURN LEFT INTO OLD PRETORIA MAIN ROAD, PROCEED AND TURN RIGHT INTO ALLENDALE ROAD, TURN LEFT MI SOUTH, PROCEED AND OFFRAMP LEFT INTO WOODMEAD ROAD, PROCEED AND TURN LEFT INTO WOODMEAD DRIVE, PROCEED AND TURN RIGHT INTO PRETORIA MAIN ROAD, PROCEED AND TURN LEFT INTO WATT AVENUE, PROCEED AND TURN LEFT INTO THIRD AVENUE, PROCEED INTO ALEXANDER MAIN TAXI RANK, OFFLOAD ONLY, PROCEED AND TURN RIGHT INTO THIRD AVENUE, PROCEED AND TURN LEFT INTO OLD PRETORIA MAIN ROAD, PROCEED AND TURN RIGHT INTO M85 (ARTRIGHT DRIVE), PROCEED AND TURN LEFT INTO KATHERINE AVENUE, TURN RIGHT SANDTON CITY MAIN TAXI RANK, OFFLOAD AND LOAD.

RETURN BACK USING SAME ROUTE.

7.1.1.4 DENNEBOOM/MAMELODI EAST TAXI RANK (Origin), ONBEKEND/WELBEKEND TEMPORARY ALLOCATED TAXI RANK (Destination) - GPTSHMATA1924(1001MY1205UD00052118)FROM DENNEBOOM/MAMELODI EAST TAXI RANK LOAD, PROCEED AND JOIN MASAKHANE ROAD, PROCEED AND JOIN SIMON VER MOOTEN ROAD DROP OFF AND LOAD, PROCEED AND TURN LEFT INTO LYWOOD ROAD DROP OFF AND LOAD, PROCEED AND TURN RIGHT INTO HANS STRYDOM ROAD DROP OFF AND LOAD, PROCEED AND TURN LEFT INTO GARSFONTEIN ROAD DROP OFF AND LOAD, PROCEED AND PASS PRETORIA EAST HOSPITAL DROP OFF AND LOAD, PASS WOODLANDS BOULEVARD, MOOIKLOOF, RIETFONTIEN, GROOTFONTEIN, TIERPOORT, PROCEED AND TURN LEFT INTO R25 TO BRONKHORSPRUIT, PROCEED AND TURN LEFT INTO M6(LYNWOOD ROAD) DROP OFF AND LOAD.

RETURN BACK THE SAME ROUTE, DROP OFF AND LOAD.

7.1.1.4 DENNEBOOM/MAMELODI EAST TAXI RANK (Origin), BROOKLYN TAXI RANK (Destination) -

GPTSHMATA1925(1001MY1000L300052119)FROM DENNEBOOM/MAMELODI EAST TAXI RANK LOAD, PROCEED AND JOIN MASAKHANE ROAD, PROCEED AND JOIN SIMON VER MOOTEN ROAD DROP OFF AND LOAD, PROCEED AND TURN RIGHT INTO N4, TO PRETORIA, PROCEED AND TURN LEFT INTO GORDON ROAD DROP OFF AND LOAD, PROCEED AND JOIN DUNCAN ROAD DROP OFF AND LOAD, PROCEED UPTO BROOKLYN SHOPPING CENTRE TAXI RANK DROP OFF AND LOAD.

RETURN ROUTE:

FROM BROOKLYN SHOPPING CENTRE TAXI RANK LOAD, PROCEED INTO DUNCAN STREET, PROCEED AND TURN RIGHT INTO LYNWOOD ROAD DROP OFF AND LOAD, PROCEED AND TURN LEFT INTO LYNBURN ROAD DROP OFF AND LOAD, PROCEED TURN RIGHT INTO WATER MEYER STREET DROP OFF AND LOAD, PROCEED AND JOIN WATLOO ROAD, TURN LEFT INTO ZASM ROAD, PROCEED STRAIGHT INTO DENNEBOOM/MAMELODI EAST TAXI RANK.

7.1.1.4 DENNEBOOM/MAMELODI EAST TAXI RANK (Origin), ELARDUSPARK VIA MORELETA PARK TEMPORARY ALLOCATED TAXI RANK (Destination) - GPTSHMATA1922(1001MY1205MT00052115)FROM DENNEBOOM/MAMELODI EAST TAXI RANK LOAD, PROCEED AND JOIN MASAKHANE ROAD, PROCEED AND JOIN WATLOO ROAD, PROCEED AND JOIN WATER MEYER STREET DROP OFF AND LOAD, PROCEED AND TURN RIGHT INTO CUSSONIA STREET DROP OFF AND LOAD, PROCEED AND TURN LEFT INTO MEIRING NAUDE STREET DROP OFF AND LOAD, PROCEED AND CROSS LYNWOOD ROAD, PROCEED STRAIGHT INTO N1 SOUTH, PROCEED STRIAGHT AND TURN LEFT INTO DELMAS OFF RAMP, TURN RIGHT INTO ELARDUS PARK SHOPPING CENTRE DROP OFF AND LOAD.

RETURN BACK THE SAME ROUTE, DROP OFF AND LOAD.

7.1.1.4 DENNEBOOM/MAMELODI EAST TAXI RANK (Origin), WOODLOANDS/MORELETA EAST TEMPORARY ALLOCATED TAXI RANK (Destination) - GPTSHMATA1923(1001MY1205MW00052116)FROM DENNEBOOM/MAMELODI EAST TAXI RANK LOAD, PROCEED AND JOIN MASAKHANE ROAD, TURN LEFT INTO SIMON VER MOOTEN ROAD DROP OFF AND LOAD, PROCEED AND TURN LEFT INTO OLD PRETORIA ROAD DROP OFF AND LOAD, PROCEED TURN RIGHT INTO LIBERTAS ROAD DROP OFF AND LOAD, PROCEED TURN LEFT INTO STELLENBERG AVENUE DROP OFF AND LOAD, PROCEED AND TURN LEFT INTO OLYMPUS DRIVE DROP OFF AND LOAD, PROCEED AND TURN LEFT INTO OLYMPUS DRIVE DROP OFF AND LOAD, PROCEED AND JOIN DEVILLE BOIS MARVIL DRIVE DROP OFF AND LOAD, PROCEED AND PROCEED AND PROCEED AND PROCEED AND SOULEVARD AND GOLF COURT DROP OFF AND LOAD, PROCEED STRAIGHT UPTO OLIVEWOOD CENTRE DROP OFF AND LOAD, PROCEED STRAIGHT UPTO OLIVEWOOD CENTRE

RETURN BACK THE SAME ROUTE, DROP OFF AND LOAD.

7.1.1.4 DENNEBOOM/MAMELODI EAST TAXI RANK (Origin), SILVERLAKE TEMORARY ALLOCATED TAXI RANK (Destination) - GPTSHMATA1920A1(1001MY1000MM00052113)FROM DENNEBOOM/MAMELODI EAST TAXI RANK LOAD, PROCEED INTO MASAKHANE ROAD, PROCEED AND JOIN SIMON VER MOOTEN ROAD DROP OFF AND LOAD, PROCEED AND TURN LEFT INTO OLD PRETORIA ROAD DROP OFF AND LOAD, PROCEED AND TURN RIGHT INTO LIBERTAS ROAD DROP OFF AND LOAD, PROCEED AND TURN LEFT INTO STELLENBERG ROAD DROP OFF AND LOAD, PROCEED AND PASS HANSDRIJDOM ROAD, PROCEED INTO TRADE CENTRE DROP OFF AND LOAD.

RETURN BACK THE SAME ROUTE, DROP OFF AND LOAD.

7.1.1.4 DENNEBOOM/MAMELODI EAST TAXI RANK (Origin), CONSTANTIA PARK TEMPORARY ALLOCATED TAXI RANK (Destination) - GPTSHMATA1921(1001MY1205OE00052114)FROM DENNEBOOM/MAMELODI EAST TAXI RANK LOAD, PROCEED AND JOIN MASAKHANE ROAD, PROCEED AND JOIN SIMON VER MOOTEN ROAD DROP OFF AND LOAD, PROCEED AND TURN RIGHT INTO LYNWOOD ROAD DROP OFF AND LOAD, PROCEED AND TURN LEFT INTO GENERAL LOUIS BOTHA AVENUE DROP OFF AND LOAD, PROCEED STRAIGHT AND TURN LEFT INTO ATTER BURY ROAD DROP OFF AND LOAD, PROCEED TURN RIGHT INTO WINDSOR DRIVE DROP OFF AND LOAD, PROCEED AND TURN RIGHT INTO JAQUELINE STREET DROP OFF AND LOAD, PROCEED TURN LEFT INTO SERENE STREET DROP OFF AND LOAD, PROCEED AND TURN LEFT INTO SERENE STREET DROP OFF AND LOAD, PROCEED AND TURN LEFT INTO SERENE STREET DROP OFF AND LOAD, PROCEED AND TURN LEFT INTO DUVERNOY STREET DROP OFF AND LOAD, PROCEED STRAIGHT INTO CONSTANTIA PARK TEMPORARY ALLOCATED TAXI RANK DROP OFF AND LOAD.

RETURN BACK THE SAME ROUTE, DROP OFF AND LOAD.

7.1.1.4 DENNEBOOM/MAMELODI EAST TAXI RANK (Origin), SILVERLAKE TEMORARY ALLOCATED TAXI RANK (Destination) - GPTSHMATA1920(1001MY1000MM00052112)FROM DENNEBOOM/MAMELODI EAST TAXI RANK LOAD, PROCEED AND JOIN MASAKHANE ROAD, PROCEED AND JOIN SIMON VER MOOTEN ROAD DROP OFF AND LOAD, PROCEED AND TURN LEFT INTO LYNWOOD ROAD DROP OFF AND LOAD, PROCEED AND PASS HANSDRIJDOM ROAD, PROCEED STRAIGHT INTO SILVERLAKE TEMPORARY ALLOCATED TAXI RANK DROP

OFF AND LOAD.

RETURN

FROM SILVERLAKE TEMPORARY ALLOCATED TAXI RANK LOAD, PROCEED AND JOIN LYNWOOD ROAD, PROCEED STRAIGHT AND TURN RIGHT INTO SIMON VER MOOTEN ROAD DROP OFF AND LOAD, PROCEED AND JOIN ZASAM STREET DROP OFF AND LOAD, PROCEED AND TURN RIGHT INTO MASAKHANE ROAD, PROCEED INTO DENNEBOOM/MAMELODI EAST TAXI RANK.

7.1.1.4 DENNEBOOM/MAMELODI EAST TAXI RANK (Origin), ERASMUS KLOOF TAXI RANK (Destination) -GPTSHMATA1919(1001MY10011Q00052099)FROM DENNEBOOM/MAMELODI EAST TAXI RANK LOAD, PROCEED INTO MASAKHANE ROAD, TURN LEFT INTO SIMON VER MOOTEN ROAD DROP OFF AND LOAD, PROCEED STRAIGHT AND TURN LEFT INTO LYNWOOD ROAD DROP OFF AND LOAD, TURN RIGHT INTO HANS STRYDOM ROAD DROP OFF AND LOAD, PROCEED AND TURN LEFT INTO DELFY STREET DROP OFF AND LOAD, PROCEED AND TURN RIGHT INTO RUBEN STEIN ROAD DROP OFF AND LOAD, PROCEED STRAIGHT INTO ERASMUS KLOOF TAXI RANK DROP OFF AND LOAD.

RETURN BACK THE SAME ROUTE, AND DROPPING OFF AND LOAD.

7.1.1.4 DENNEBOOM/MAMELODI EAST TAXI RANK (Origin), WATERKLOOF VIA LYNWOOD ROAD (BROOKLYN SHOPPING CENTRE) (Destination) - GPTSHMATA1918(1001MY1205O400052098)FROM DENNEBOOM/MAMELODI EAST TAXI RANK LOAD, PROCEED INTO MASAKHANE ROAD, PROCEED AND JOIN WATLOO ROAD, PROCEED AND JOIN WATER MEYER ROAD DROP OFF AND LOAD, PROCEED AND JOIN LYNBURG STREET DROP OFF AND LOAD, PROCEED AND TURN LEFT INTO GLENWOOD ROAD DROP OFF AND LOAD, TURN RIGHT INTO LYNWOOD ROAD DROP OFF AND LOAD, PROCEED STRAIGHT AND TURN LEFT INTO DUNCAN ROAD DROP OFF AND LOAD, TURN LEFT INTO CROWN STREET DROP OFF AND LOAD, PROCEED AND TURN RIGHT INTO BROOKLYN SHOPPING CENTRE DROP OFF AND LOAD.

RETURN BACK THE SAME ROUTE, DROP OFF AND LOAD.

7.1.1.4 DENNEBOOM/MAMELODI EAST TAXI RANK (Origin), WATERKLOOF VIA HYPERAMA (INFORMALTAXI RANK) (Destination) - GPTSHMATA1917(1001MY1205O400052097)FROM DENNEBOOM/MAMELODI EAST TAXI RANK LOAD, PROCEED INTO MASAKHANE ROAD, DROP OFF AND LOAD PROCEED AND JOIN WATLOO ROAD, DROP OFF AND LOAD, PROCEED AND JOIN WATER MEYER STREET, DROP OFF AND LOAD, TURN LEFT INTO GLENWOOD ROAD, DROP OFF AND LOAD PROCEED AND TURN RIGHT INTO INGERSOL ROAD DROP OFF AND LOAD, PROCEED AND JOIN LOIS AVENUE DROP OFF AND LOAD, PROCEED STRAIGHT AND TURN RIGHT INTO HYPERAMA SHOPPING CENTRE DROP OFF AND LOAD.

RETURN BACK THE SAME ROUTE TO DENNEBOOM/ MAMELODI EAST TAXI RANK DROP OFF AND LOAD.

1) AOGPGP0120832 2) SE MOTAU 5809185396081 7	3) P O BOX 81161, MAMELODI EAST, PREETORIA, 0122 MAMELODI AMALGAMATED TAXI ASSOCIATION
4) not available New OL	5) 1 x 15 (Seating)
6)	Gazette Number: GPGTSHW816 (13 Dec 2016)

7.1.) Proposed List of Routes

7.1.1.) Minibus taxi-type service

7.1.1.1. DENNEBOOM/MAMELODI EAST TAXI RANK (Origin), WATERKLOOF VIA LYNWOOD ROAD (BROOKLYN SHOPPING CENTRE) (Destination) - GPTSHMATA1918(1001MY1205O400052098)FROM DENNEBOOM/MAMELODI EAST TAXI RANK LOAD, PROCEED INTO MASAKHANE ROAD, PROCEED AND JOIN WATLOO ROAD, PROCEED AND JOIN WATER MEYER ROAD DROP OFF AND LOAD, PROCEED AND JOIN LYNBURG STREET DROP OFF AND LOAD, PROCEED AND TURN LEFT INTO GLENWOOD ROAD DROP OFF AND LOAD, TURN RIGHT INTO LYNWOOD ROAD DROP OFF AND LOAD, PROCEED STRAIGHT AND TURN LEFT INTO DUNCAN ROAD DROP OFF AND LOAD, TURN LEFT INTO CROWN STREET DROP OFF AND LOAD, PROCEED AND TURN RIGHT INTO BROOKLYN SHOPPING CENTRE DROP OFF AND LOAD.

RETURN BACK THE SAME ROUTE, DROP OFF AND LOAD.

7.1.1.2. DENNEBOOM/MAMELODI EAST TAXI RANK (Origin), WATERKLOOF VIA HYPERAMA (INFORMALTAXI RANK) (Destination) - GPTSHMATA1917(1001MY1205O400052097)FROM DENNEBOOM/MAMELODI EAST TAXI RANK LOAD, PROCEED INTO MASAKHANE ROAD, DROP OFF AND LOAD PROCEED AND JOIN WATLOO ROAD, DROP OFF AND LOAD, PROCEED AND JOIN WATER MEYER STREET, DROP OFF AND LOAD, TURN LEFT INTO

GLENWOOD ROAD, DROP OFF AND LOAD PROCEED AND TURN RIGHT INTO INGERSOL ROAD DROP OFF AND LOAD, PROCEED AND JOIN LOIS AVENUE DROP OFF AND LOAD, PROCEED STRAIGHT AND TURN RIGHT INTO HYPERAMA SHOPPING CENTRE DROP OFF AND LOAD.

RETURN BACK THE SAME ROUTE TO DENNEBOOM/ MAMELODI EAST TAXI RANK DROP OFF AND LOAD.

7.1.1.3. DENNEBOOM/MAMELODI EAST TAXI RANK (Origin), SILVERLAKE TEMORARY ALLOCATED TAXI RANK (Destination) - GPTSHMATA1920(1001MY1000MM00052112)FROM DENNEBOOM/MAMELODI EAST TAXI RANK LOAD, PROCEED AND JOIN MASAKHANE ROAD, PROCEED AND JOIN SIMON VER MOOTEN ROAD DROP OFF AND LOAD, PROCEED AND TURN LEFT INTO LYNWOOD ROAD DROP OFF AND LOAD, PROCEED AND PASS HANSDRIJDOM ROAD, PROCEED STRAIGHT INTO SILVERLAKE TEMPORARY ALLOCATED TAXI RANK DROP OFF AND LOAD.

RETURN

FROM SILVERLAKE TEMPORARY ALLOCATED TAXI RANK LOAD, PROCEED AND JOIN LYNWOOD ROAD, PROCEED STRAIGHT AND TURN RIGHT INTO SIMON VER MOOTEN ROAD DROP OFF AND LOAD, PROCEED AND JOIN ZASAM STREET DROP OFF AND LOAD, PROCEED AND TURN RIGHT INTO MASAKHANE ROAD, PROCEED INTO DENNEBOOM/MAMELODI EAST TAXI RANK.

7.1.1.4. DENNEBOOM/MAMELODI EAST TAXI RANK (Origin), ERASMUS KLOOF TAXI RANK (Destination) -GPTSHMATA1919(1001MY10011Q00052099)FROM DENNEBOOM/MAMELODI EAST TAXI RANK LOAD, PROCEED INTO MASAKHANE ROAD, TURN LEFT INTO SIMON VER MOOTEN ROAD DROP OFF AND LOAD, PROCEED STRAIGHT AND TURN LEFT INTO LYNWOOD ROAD DROP OFF AND LOAD, TURN RIGHT INTO HANS STRYDOM ROAD DROP OFF AND LOAD, PROCEED AND TURN LEFT INTO DELFY STREET DROP OFF AND LOAD, PROCEED AND TURN RIGHT INTO RUBEN STEIN ROAD DROP OFF AND LOAD, PROCEED STRAIGHT INTO ERASMUS KLOOF TAXI RANK DROP OFF AND LOAD.

RETURN BACK THE SAME ROUTE, AND DROPPING OFF AND LOAD.

7.1.1.5. DENNEBOOM/MAMELODI EAST TAXI RANK (Origin), SILVERLAKE TEMORARY ALLOCATED TAXI RANK (Destination) - GPTSHMATA1920A1(1001MY1000MM00052113)FROM DENNEBOOM/MAMELODI EAST TAXI RANK LOAD, PROCEED INTO MASAKHANE ROAD, PROCEED AND JOIN SIMON VER MOOTEN ROAD DROP OFF AND LOAD, PROCEED AND TURN LEFT INTO OLD PRETORIA ROAD DROP OFF AND LOAD, PROCEED AND TURN RIGHT INTO LIBERTAS ROAD DROP OFF AND LOAD, PROCEED AND TURN LEFT INTO STELLENBERG ROAD DROP OFF AND LOAD, PROCEED AND PASS HANSDRIJDOM ROAD, PROCEED INTO TRADE CENTRE DROP OFF AND LOAD.

RETURN BACK THE SAME ROUTE, DROP OFF AND LOAD.

7.1.1.6. DENNEBOOM/MAMELODI EAST TAXI RANK (Origin), CONSTANTIA PARK TEMPORARY ALLOCATED TAXI RANK (Destination) - GPTSHMATA1921(1001MY1205OE00052114)FROM DENNEBOOM/MAMELODI EAST TAXI RANK LOAD, PROCEED AND JOIN MASAKHANE ROAD, PROCEED AND JOIN SIMON VER MOOTEN ROAD DROP OFF AND LOAD, PROCEED AND TURN RIGHT INTO LYNWOOD ROAD DROP OFF AND LOAD, PROCEED AND TURN LEFT INTO GENERAL LOUIS BOTHA AVENUE DROP OFF AND LOAD, PROCEED STRAIGHT AND TURN LEFT INTO ATTER BURY ROAD DROP OFF AND LOAD, PROCEED TURN RIGHT INTO JAQUELINE STREET DROP OFF AND LOAD, PROCEED TURN LEFT INTO SERENE STREET DROP OFF AND LOAD, PROCEED AND TURN LEFT INTO SERENE STREET DROP OFF AND LOAD, PROCEED AND TURN LEFT INTO SERENE STREET DROP OFF AND LOAD, PROCEED AND TURN LEFT INTO SERENE STREET DROP OFF AND LOAD, PROCEED AND TURN LEFT INTO SERENE STREET DROP OFF AND LOAD, PROCEED AND TURN LEFT INTO SERENE STREET DROP OFF AND LOAD, PROCEED AND TURN LEFT INTO SERENE STREET DROP OFF AND LOAD, PROCEED AND TURN LEFT INTO SERENE STREET DROP OFF AND LOAD, PROCEED AND TURN LEFT INTO SERENE STREET DROP OFF AND LOAD, PROCEED AND TURN LEFT INTO DUVERNOY STREET DROP OFF AND LOAD, PROCEED AND TURN LEFT INTO DUVERNOY STREET DROP OFF AND LOAD, PROCEED AND TURN LEFT INTO CONSTANTIA PARK TEMPORARY ALLOCATED TAXI RANK DROP OFF AND LOAD.

RETURN BACK THE SAME ROUTE, DROP OFF AND LOAD.

7.1.1.7. DENNEBOOM/MAMELODI EAST TAXI RANK (Origin), ELARDUSPARK VIA MORELETA PARK TEMPORARY ALLOCATED TAXI RANK (Destination) - GPTSHMATA1922(1001MY1205MT00052115)FROM DENNEBOOM/MAMELODI EAST TAXI RANK LOAD, PROCEED AND JOIN MASAKHANE ROAD, PROCEED AND JOIN WATLOO ROAD, PROCEED AND JOIN WATER MEYER STREET DROP OFF AND LOAD, PROCEED AND TURN RIGHT INTO CUSSONIA STREET DROP OFF AND LOAD, PROCEED AND TURN LEFT INTO MEIRING NAUDE STREET DROP OFF AND LOAD, PROCEED AND CROSS LYNWOOD ROAD, PROCEED STRAIGHT INTO N1 SOUTH, PROCEED STRIAGHT AND TURN LEFT INTO DELMAS OFF RAMP, TURN RIGHT INTO ELARDUS PARK SHOPPING CENTRE DROP OFF AND LOAD.

RETURN BACK THE SAME ROUTE, DROP OFF AND LOAD.

7.1.1.8. DENNEBOOM/MAMELODI EAST TAXI RANK (Origin), WOODLOANDS/MORELETA EAST TEMPORARY ALLOCATED

TAXI RANK (Destination) - GPTSHMATA1923(1001MY1205MW00052116)FROM DENNEBOOM/MAMELODI EAST TAXI RANK LOAD, PROCEED AND JOIN MASAKHANE ROAD, TURN LEFT INTO SIMON VER MOOTEN ROAD DROP OFF AND LOAD, PROCEED AND TURN LEFT INTO OLD PRETORIA ROAD DROP OFF AND LOAD, PROCEED TURN RIGHT INTO LIBERTAS ROAD DROP OFF AND LOAD, PROCEED TURN LEFT INTO STELLENBERG AVENUE DROP OFF AND LOAD, PROCEED AND TURN RIGHT INTO HANS STRYDOM ROAD DROP OFF AND LOAD, PROCEED AND TURN LEFT INTO OLYMPUS DRIVE DROP OFF AND LOAD, PROCEED AND JOIN DEVILLE BOIS MARVIL DRIVE DROP OFF AND LOAD, PROCEED AND PASS WOOD LANDS BOULEVARD AND GOLF COURT DROP OFF AND LOAD, PROCEED STRAIGHT UPTO OLIVEWOOD CENTRE DROP OFF AND LOAD, PROCEED STRAIGHT UPTO ELARDUS PARK SHOPPING CENTRE DROP OFF AND LOAD.

RETURN BACK THE SAME ROUTE, DROP OFF AND LOAD.

7.1.1.9. DENNEBOOM/MAMELODI EAST TAXI RANK (Origin), BROOKLYN TAXI RANK (Destination) -GPTSHMATA1925(1001MY1000L300052119)FROM DENNEBOOM/MAMELODI EAST TAXI RANK LOAD, PROCEED AND JOIN MASAKHANE ROAD, PROCEED AND JOIN SIMON VER MOOTEN ROAD DROP OFF AND LOAD, PROCEED AND TURN RIGHT INTO N4, TO PRETORIA, PROCEED AND TURN LEFT INTO GORDON ROAD DROP OFF AND LOAD, PROCEED AND JOIN DUNCAN ROAD DROP OFF AND LOAD, PROCEED UPTO BROOKLYN SHOPPING CENTRE TAXI RANK DROP OFF AND LOAD.

RETURN ROUTE:

FROM BROOKLYN SHOPPING CENTRE TAXI RANK LOAD, PROCEED INTO DUNCAN STREET, PROCEED AND TURN RIGHT INTO LYNWOOD ROAD DROP OFF AND LOAD, PROCEED AND TURN LEFT INTO LYNBURN ROAD DROP OFF AND LOAD, PROCEED TURN RIGHT INTO WATER MEYER STREET DROP OFF AND LOAD, PROCEED AND JOIN WATLOO ROAD, TURN LEFT INTO ZASM ROAD, PROCEED STRAIGHT INTO DENNEBOOM/MAMELODI EAST TAXI RANK.

7.1.1.1 DENNEBOOM/MAMELODI EAST TAXI RANK (Origin), ONBEKEND/WELBEKEND TEMPORARY ALLOCATED TAXI RANK (Destination) - GPTSHMATA1924(1001MY1205UD00052118)FROM DENNEBOOM/MAMELODI EAST TAXI RANK LOAD, PROCEED AND JOIN MASAKHANE ROAD, PROCEED AND JOIN SIMON VER MOOTEN ROAD DROP OFF AND LOAD, PROCEED AND TURN LEFT INTO LYWOOD ROAD DROP OFF AND LOAD, PROCEED AND TURN RIGHT INTO HANS STRYDOM ROAD DROP OFF AND LOAD, PROCEED AND TURN LEFT INTO GARSFONTEIN ROAD DROP OFF AND LOAD, PROCEED AND PASS PRETORIA EAST HOSPITAL DROP OFF AND LOAD, PASS WOODLANDS BOULEVARD, MOOIKLOOF, RIETFONTIEN, GROOTFONTEIN, TIERPOORT, PROCEED AND TURN LEFT INTO R25 TO BRONKHORSPRUIT, PROCEED AND TURN LEFT INTO M6(LYNWOOD ROAD) DROP OFF AND LOAD.

RETURN BACK THE SAME ROUTE, DROP OFF AND LOAD.

7.1.1.1 DENNEBOOM/MAMELODI EAST TAXI RANK (Origin), MIDRAND/ALEXANDRA/SANDTON CITY (Destination) -GPTSHMATA1927(1001MY1001KO10052121)FROM DENNEBOOM/MAMELODI EAST MAIN TAXI RANK, LOAD, PROCEED INTO MASAKHANE ROAD, PROCEED INTO WATLOO ROAD, PROCEED STRAIGHT INTO WATERMEYER ROAD, PROCEED AND TURN RIGHT INTO N4 WEST, PROCEED AND TURN LEFT N1 SOUTH, PROCEED AND PASS CENTURION, PROCEED TURN LEFT INTO OLD JOHANNESBURG ROAD, PROCEED AND TURN RIGHT INTO BRAKFONTEIN ROAD, PROCEED AND TURN LEFT INTO OLD JOHANNESBURG ROAD, PROCEED AND TURN RIGHT INTO R562 WEST, TURN LEFT INTO NOORDWYK LEYER ROAD, PLROCEED AND TURN LEFT INTO VODACOM BOULEVARD, OFFLOAD ONLY, TURN BACK INTO BOULEVARD ROAD, PROCEED AND TURN LEFT INTO NOORDWYK LEYER ROAD, PROCEED AND TURN LEFT INTO NEW ROAD AVENUE, PROCEED AND TURN RIGHT INTO OLD PRETORIA MAIN ROAD, PROCEED AND TURN LEFT INTO SUID STREET, PROCEED INTO MIDRAND TAXI RANK, OFFLOAD ONLY, TURN RIGHT INTO SUID STREET, TURN LEFT INTO OLD PRETORIA MAIN ROAD, PROCEED AND TURN RIGHT INTO ALLENDALE ROAD, TURN LEFT MI SOUTH, PROCEED AND OFFRAMP LEFT INTO WOODMEAD ROAD, PROCEED AND TURN LEFT INTO WOODMEAD DRIVE. PROCEED AND TURN RIGHT INTO PRETORIA MAIN ROAD, PROCEED AND TURN LEFT INTO WATT AVENUE, PROCEED AND TURN LEFT INTO THIRD AVENUE, PROCEED INTO ALEXANDER MAIN TAXI RANK, OFFLOAD ONLY, PROCEED AND TURN RIGHT INTO THIRD AVENUE, PROCEED AND TURN LEFT INTO OLD PRETORIA MAIN ROAD, PROCEED AND TURN RIGHT INTO M85 (ARTRIGHT DRIVE), PROCEED AND TURN LEFT INTO KATHERINE AVENUE, TURN RIGHT SANDTON CITY MAIN TAXI RANK, OFFLOAD AND LOAD.

RETURN BACK USING SAME ROUTE.

7.1.1.1 DENNEBOOM/MAMELODI EAST TAXI RANK (Origin), CENTURION TAXI RANK (Destination) -GPTSHMATA1926(1001MY1001KT00052120)FROM DENNEBOOM/MAMELODI EAST MAIN TAXI RANK, LOAD, PROCEED INTO MASAKHANE ROAD, PROCEED INTO WATLOO ROAD, PROCEED INTO WATERMEYER ROAD, PROCEED AND TURN RIGHT INTO N4 WEST, PROCEED ANDD TURN LEFT INTO N1 SOUTH, PROCEED AND OFFRAMP LEFT INTO JOHN VOSTER DRIVE, PROCEED AND TURN RIGHT INTO LENCHEN AVENUE, TURN LEFT INTO SOUTH STREET, TURN LEFT INTO CENTURION MAIN TAXI RANK, OFFLOAD AND LOAD.

RETURN TRIP.

FROM CENTURION MAIN TAXI RANK, LOAD, TURN RIGHT INTO SOUTH STREET, PROCEED AND TURN RIGHT INTO HEUEEL STREET, PROCEED AND TURN LEFT INTO JOHN VOSTER DRIVE, PROCEED AND TURN LEFT INTO N1 NORTH, PROCEED AND TURN LEFT INTO N4 EAST, PROCEED AND TURN LEFT INTO WATERMEYER ROAD, PROCEED AINTO WATLOO ROAD, TURN LEFT INTO ZASM STREET, PROCEED AND TURN RIGHT INTO MASAKHANE ROAD, PROCEED AND ENTER DENNEBOOM STATION MAIN TAXI RANK, OFFLOAD AND LOAD,

7.1.1.1 DENNEBOOM STATION MAIN TAXI RANK (Origin), EKANGALA TEMPORARY ALLOCATED TAXI RANK (Destination) - GPTSHMATA1929(1001MY1201D410052123)FROM DENNEBOOM STATION LOAD, TURN RIGHT INTO TSAMAYA ROAD, PROCEED AND TURN LEFT INTO BAVIAAN ROAD,PROCEED AND RIGHT INTO CULLINAN ROAD, PROCEED AND PASS CULLINAN SHOPPING CENTRE, PROCEED AND TURN LEFT INTO BRONKORSPRUIT ROAD, PROCEED AND TURN RIGHT INTO EKANGALA TAXI RANK, OFFLOAD AND LOAD.

RETURN SAME ROUTE

7.1.1.1 DENNEBOOM/MAMELODI EAST TAXI RANK (Origin), HAMMANSKRAAL/KOPANONG MAIN TAXI RANK (Destination) - GPTSHMATA1928(1001MY1001N100052122)FROM DENNEBOOM STATION MAIN TAXI RANK, LOAD, TURN LEFT INTO TSAMAYA ROAD, PROCEED STRAIGHT INTO STORMVOEL STREET, PROCEED AND TURN RIGHT INTO N1 NORTH, PROCEED TURN LEFT AT WALLMANSTHAL OFF RAMP, TURN RIGHT INTO R101 NORTH, PROCEED AND CROSS DOUGLAS ROAD, PROCEED AND TURN LEFT INTO HAMMANSKRAAL/KOPANONG MAIN TAXI RANK.

FROM HAMMANSKRAAL KOPANONG MAIN TAXI RANK, LOAD, TURN RIGHT INTO HERMAN STREET, TURN RIGHT INTO R101, TURN LEFT TOWARDS WALLMANSTHAL ROAD, PROCEED AND TURN RIGHT INTO N1 SOUTH, PROCEED AND TURN LEFT INTO STORMVOEL/MAMELODI OFF RAMP, PROCEED AND TURN LEFT STORMVOEL ROAD, PROCEED AND TURN RIGHT INTO MASAKHANE ROAD, TURN RIGHT INTO ZASM STREET, PROCEE INTO DENNEBOOM MAIN TAXI RANK. OFFLOAD AND LOAD

7.1.1.1 DENNEBOOM/MAMELODI EAST TAXI RANK (Origin), WONDERBOOM STATION/WONDERPARK/ROSSLYN (Destination) - GPTSHMATA1931A1(1001MY1000N900052125)FROM DENNEBOOM/MAMELODI EAST TAXI RANK LOAD, INTO TSAMAYA ROAD PROCEED AND JOIN STORMVOEL PROCEED TURN RIGHT INTO N1 TO PIETERSBURG PROCEED TURN LEFT INTO ZAMBESI DRIVE PROCEED PASS KOLONADE, SINOVILLE PROCEED AND TURN RIGHT INTO LAVENDER ROAD, TURN LEFT INTO ONDERSTEPOORT, PROCEED AND PASS AKASIA, PROCEED AND JOIN BRITS ROAD PROCEED AND JOIN ROSSELYN ROAD, PROCEED STRAIGHT INTO ROSSLYN TAXI RANK DROP OFF AND LOAD.

RETURN BACK THE SAME ROUTE. DROP OFF AND LOAD.

7.1.1.1 DENNEBOOM/MAMELODI EAST TAXI RANK (Origin), WONDERBOOM STATION/WONDERPARK/ROSSLYN (Destination) - GPTSHMATA1931(1001MY1000N800052124)FROM DENNEBOOM/MAMELODI EAST TAXI RANK LOAD, INTO TSAMAYA ROAD PROCEED AND JOIN STORMVOEL PROCEED TURN RIGHT INTO N1 TO PIETERSBURG PROCEED TURN LEFT INTO ZAMBESI DRIVE PROCEED PASS KOLONADE, SINOVILLE PROCEED AND TURN RIGHT INTO LAVENDER ROAD, TURN LEFT INTO ONDERSTEPOORT ROAD TURN LEFT INTO M1 TO PRETORIA PROCEED UPTO WONDERBOOM STATION DROP OFF AND LOAD, TURN RIGHT INTO RACHEL DE BEER STREET PROCEED PASS THERESA PARK DROP OFF, PROCEED ON RACHEL DE BEER, PROCEED AND JOIN BRITS ROAD, CROSS OVER (R80) MABOPANE HIGHWAY TURN RIGHT INTO HEINRICH AVENUE TURN RIGHT INTO WONDERPARK SHOPPING CENTRE DROP OFF AND LOAD, FROM WONDERPARK SHOPPING CENTRE TURN LEFT INTO HEINRICH AVENUE TURN LEFT INTO BRITS ROAD PROCEED AND TURN LEFT INTO R80 MABOPANE HIGHWAY PROCEED UNTIL AT ROSSLYN OFF RAMP TURN LEFT INTO BRITS ROAD PROCEED AND JOIN ROSSLYN ROAD INTO ROSSLYN SHOPPING CENTRE DROP OFF AND LOAD,

RETURN BACK SAME ROUTE TO WONDERBOOM STATION, TURN RIGHT INTO ONDERSTEPOORT ROAD PROCEED AND TURN RIGHT INTO LAVENDER ROAD PROCEED AND TURN LEFT INTO ZAMBESI ROAD PROCEED, PASS SINOVILLE, PASS KOLONADE PROCEED AND TURN RIGHT INTO N1 SOUTH PROCEED AND TURN LEFT INTO STORNVOEL / MAMELODI OFF RAMP PROCEED AND TURN LEFT STORMVOEL ROAD TURN RIGHT INTO MASAKHANE ROAD TURN RIGHT INTO ZASM STREET, TURN RIGHT INTO DENNEBOOM STATION DROP OFF.

7.1.1.1 DENNEBOOM/MAMELODI EAST TAXI RANK (Origin), TEMBISA OAKMOOR TAXI RANK (Destination) -GPTSHMATA1932A1(1001MY1001MK10052127)FROM DENNEBOOM/MAMELODI EAST TAXI RANK LOAD, PROCEED AND JOIN MASAKHANE ROAD, PROCEED AND JOIN WATLOO ROAD, PROCEED AND JOIN WATER MEYER ROAD, TURN RIGHT INTO N4 WEST, PROCEED AND TURN LEFT INTO N1 SOUTH, PROCEED TURN LEFT INTO BOTHA AVENUE, DROP OFF AT IRENE STATION, PROCEED AND JOIN IRENE ROAD, PROCEED STRAIGHT UNTIL AT OLIFANTS FONTEIN ROAD DROP OFF, PROCEED AND PASS TEMBISA HOSPITAL DROP OFF,

PROCEED AND JOIN BRIAN MAZIBUKO STREET, PROCEED STRAIGHT INTO TEMBISA OAKMOOR TAXI RANK DROP OFF AND LOAD.

RETURN BACK THE SAME ROUTE.

7.1.1.1 DENNEBOOM/MAMELODI EAST TAXI RANK (Origin), TEMBISA OAKMOOR TAXI RANK (Destination) -GPTSHMATA1932(1001MY1001MK10052126)FROM DENNEBOOM/MAMELODI EAST TAXI RANK LOAD, PROCEED AND JOIN MASAKHANE ROAD, PROCEED AND JOIN WATLOO ROAD, PROCEED AND JOIN WATER MEYER ROAD, TURN RIGHT INTO N4 WEST, PROCEED AND TURN LEFT INTO N1 SOUTH, PROCEED TURN LEFT INTO JAN SMUTS OFF RAMP (R21) PROCEED AND TURN LEFT INTO OLIFANTSFONTEIN OFF RAMP, TURN RIGHT OLD KEMPTON PARK ROAD DROP OFF, PROCEED STRAIGHT AND TURN LEFT INTO OLD KEMPTON PARK DROP OFF ROAD, TURN RIGHT INTO TEMBISA SOUTH ROAD DROP OFF, PROCEED AND TURN LEFT INTO BRIAN MAZIBUKO STREET DROP OFF, PROCEED STRAIGHT INTO TEMBISA OAKMOOR TAXI RANK DROP OFF AND LOAD.

RETURN BACK THE SAME ROUTE.

- 7.1.1.1 DENNEBOOM/MAMELODI EAST TAXI RANK (Origin), Cullinan (Oak Ave & R513) (Destination) -GPTSH(MATA)1930(1001QA1000Q210120460)FROM DENNEBOOM/ MAMELODI EAST TAXI RANK LOAD, TURN RIGHT INTO TSAMAYA ROAD, PROCEED AND TURN LEFT INTO BAVIAAN ROAD, PROCEED AND RIGHT INTO CULLINAN ROAD, PROCEED STRAIGHT INTO CULLINAN SHOPPING CENTRE DROP OFF AND LOAD, AND RETURN BACK SAME ROUTE TO DENNEBOOM /MAMELODI EAST TAXI RANK.
- 7.1.1.2 DENNEBOOM STATION MAIN TAXI RANK (Origin), DENNILTON MAIN TAXI RANK* (Destination) -GPSTH(MATA)1933 (1001MY10020G00170533)FROM DENNEBOOM/ MAMELODI EAST TAXI RANK LOAD, TURN RIGHT INTO TSAMAYA ROAD, PROCEED AND TURN LEFT INTO BAVIAAN ROAD, PROCEED STRAIGHT AND JOIN MOLOTO, PROCEED AND PASS MOLOTO VILLAGE, PROCEED AND TURN LEFT INTO KWAMHLANGA TAXI RANK, OFF LOAD AND RETURN BACK TO MOLOTO ROAD, PROCEED AND TURN RIGHT INTO DENNILTON ROAD, PROCEED AND OFFF LOAD AT MOTHETSI SHOPPING CENTER, PHILADELPHIA HOSPITAL, TURN RIGHT INTO VERINA ROAD, TURN LEFT INTO DENNILTON TAXI RANK, OFFLOAD AND LOAD.

RETURN BACK SAME ROUTE TO DENNEBOOM /MAMELODI EAST TAXI RANK.

7.1.1.2 DENNEBOOM STATION MAIN TAXI RANK (Origin), Gapamadi (Greater Groblersdal Rural) (Destination) -GPSTH(MATA)1934 (1001MY52096L10170534)DENNEBOOM /MAMELODI EAST TAXI RANK. GA-GAPANE MAIN TAXI RANK FROM DENNEBOOM/MAMELODI EAST TAXI RANK, LOAD, TURN LEFT INTO TSAMAYA ROAD, PROCEED STRAIGHT AND JOIN STORMVOEL ROAD, TURN RIGHT INTO N1 NORTH, OFFRAMP INTO TZANEEN ROAD, PROCEED AND PASS PIETERSBURG, TURN RIGHT INTO SOLOMON DALE ROAD, PROCEED AND PASS MOEKETSI RAILWAY STATION, JOIN DUIWELKLOOF ROAD, TURN LEFT INTO MODJADJI DRIVE , TURN LEFT INTO GA-KGAPANE MAIN TAXI RANK. OFF-LOAD AND LOAD. RETURN BACK SAME ROUTE TO DENNEBOOM /MAMELODI EAST TAXI RANK.

7.1.1.2 DENNEBOOM\MAMELODI MAIN TAXI RANK (Origin), CENTURION TAXI RANK (Destination) -GPTSH(MATA)1935(1001P91001KT00170561)ALTERNATIVE: From N1 turn left into Rigel Avenue, turn right into Rigel Avenue proceed straight and turn left into Nepture street proceed and turn left into Orion street and turn right into Muskejaad street proceed turn right into Cliff street proceed into Skilpal street proceed and turn left into Elephant street proceed and turn left into Cliff street.

Proceed and off rand into Delmas Road turn right into Hans strydom proceed and join M10 Sunderland Ridge turn left into Kruger Avenue turn right into Hofmeyer turn left into Botha Avenue proceed and turn right into M19 Cantonment Road.

Proceed and join Rabie proceed and turn left into Jean Avenue proceed and turn right into Hendrick Verwoed Avenue. Proceed and turn left into Embarkment road proceed and turn right into Gordon Hood and turn left into Heuwel Avenue proceed and turn right into Mike Crawford street proceed into Centurion taxi rank. RETURN ROUTE FROM CENTURION TO MAMELODI

Nellmanius to John Voster

From Centurion main taxi rank proceed and turn right into South street proceed and turn right into Heuwel street proceed and turn left into John Voster proceed and turn left into Nellmapius road proceed straight pass R21 proceed and turn left into Delmas Road proceed and turn right into N1 north proceed and join N4 proceed and turn left into Water Meyer proceed and join Watloo Road proceed and turn right into Tsamaya Road, proceed and turn right into Denneboom main taxi rank.

7.1.1.2 Silverton (Old Pretoria Rd) (Origin), EASTLYN PLAZA MAIN TAXI RANK (Destination) -

GPTSH(MATA)1936(1000PH1001TZ00170565)From Silverton station on Moreleta street proceed straight towards west turn right into Dykor street proceed straight, turn left into Stormvoel street proceed straight turn right into Malgas road and turn left into East Lynn taxi rank. Drop off and load all the way.

B. From Silverton station on Moreleta street towards west proceed straight turn right into Cresswell street proceed turn

left into koedoespoort street proceed straight into Baviaanspoort road and turn left into Malgas street and turn left into East Lynn taxi tank. Drop off and load all the way.

7.1.1.2 DENNEBOOM\MAMELODI MAIN TAXI RANK (Origin), DE LA REY (Lyttleton Manor) (Destination) -

GPTSH(MATA)1938(1001P91372YD00170574)ALTERNATIVE

From Denneboom – Simon Ver Mooten turn left proceed – drop and load on corner Hans Strydom (M10) and R104 (Bronkhorstpruit) proceed straight drop and load into Mooiplaas A.H. proceed into Pienaarspoort A.H. area drop and load proceed and turn right on R515 (R25) Kempton park.

Proceed into Bapsfontein A.H. Road. Proceed drop & load in Donkerhoek A.H. area proceed drop/load in Boschkop A.H. area proceed drop/load in Kanana informal settlement area.

Proceed and turn left into R25 drop/load on Rietfontein A.H. area proceed drop/load in Dorstfontein A.H. area proceed drop/load in Vaalbank A.H. area. Proceed and turn left into Dela Ray street proceed turn right into Lamhan street informal taxi rank.

Return the same route drop off and load all the way.

RETURN ROUTE

From Onbekend informal taxi rank proceed straight on R25 Bronkhorstpruit Road proceed and pass corner M6 and R25 informal taxi rank proceed on R25 north and turn left into R515 (R25) proceed and turn left into R104 proceed and turn right into Hans Strydom proceed into Mamelodi East taxi rank drop off and load all the way.

7.1.1.2 Silverton (Old Pretoria Rd) (Origin), Silverton (Old Pretoria Rd) (Destination) -

GPTSH(MATA)1937(1000PH1000PH00170570)FROM SILVERTON RAILWAY STATION TO AROUND SILVERTON AREA

From Silverton station on Moreleta street towards west proceed straight turn left into Cresswell street proceed turn right into Pretoria Road proceed straight turn left into Cussonia street proceed straight turn left into Onida street proceed join Fakkel street proceed straight turn left into Moreleta street to Silverton station load and off load. Drop off and load all the way.

B. From Silverton station on Moreleta street toward west into Dykor street proceed straight turn left into Pretoria street proceed and turn right into Fakkel street proceed and turn left into President street proceed straight turn left into Van wyk street proceed straight turn left into Jansmyn street proceed and turn right into Fountain street proceed turn left into Moreleta street. Proceed up to Silverton station informal taxi rank, drop off and load all the way.

7.1.1.2 DENNEBOOM/MAMELODI EAST TAXI RANK (Origin), SOSHANGUVE (SOSHANGUVE) (Destination) -

GPTSH(MATA)1936A(1001QA1000MW00170899) From Denneboom Taxi Rank in Mamelodi via Stormvoel Road into N1 High way join to Bakwena Platinum Road- join Mabopane High Way (R80) – join Commissioner Street- proceed and turn right into Buitekant Street – proceed and turn left into Rietgat Taxi Rank and back to Mamelodi using the same route off loading only.

From Rietgat Taxi rank in Soshanguve- turn right into Buitekant Street- proceed into Commissioner Street – join Mabopane High Way (R80) join Bakwena Platinum Road join N1 High Way into Stormvoel Road turn right into Denneboom Taxi rank off loading only and return back to Soshanguve using the same route. ALTERNATIVE ROUTE

From Denneboom Taxi Rank in Mamelodi turn left into Stormvoel road, proceed with Stormvoel road, turn right into N1 Pietersburg High Way proceed and turn left into Walmanstal R163 road proceed and turn right into Hammanskraal R101 road, turn right into Rooival R101 road proceed and turn right into Soutpans M35 road, proceed and turn left into Soshanguve road and turn right into Commissioner road proceed and turn right into Buitekant Street proceed and turn left into Rietgat Taxi Rank in Soshanguve and return using the same route(back to denneboom taxi rank) in Mamelodi.

- 7.1.1.2 MAMELODI EAST TEMPORARY ALLOCATED TAXI RANK (Origin), ROSSLYN MAIN TAXI RANK (Destination) -GPTSH(MATA)1931A1(10024D1001Q600170903)From Mamelodi East informal Taxi Rank join Baviaan Road proceed and turn left into Zambezi/ cullinan Road proceed, drop and load at Baviaanspoort, kameeldrift, Zambezi Shopping mall, kolonade, Sinoville proceed and turn right into Lavender road, turn left into Onderstepoort, proceed and pass Akasia proceed and join Brits Road proceed and join Rosslyn road proceed and turn left into Rosslyn Shopping Centre proceed and turn left into Rosslyn Taxi Rank drop and load all the way.
- 7.1.1.2 DENNEBOOM STATION MAIN TAXI RANK (Origin), BOSMAN STATION TAXI RANK (Destination) -GPTSHMATA1902(1001MY1001K100052041)FROM DENNEBOOM STATION MAIN TAXI RANK, LOAD, PROCEED STRAIGHT INTO MASAKHANE ROAD, PROCEED STRAIGHT INTO WATLOO ROAD, PROCEED STRAIGHT INTO WATERMEYER ROAD, PROCEED AND TURN RIGHT INTO N4 WEST, PROCEED STRAIGHT INTO PRETORIUS STREET, PROCEED AND TURN LEFT INTO GORDON ROAD, LOAD AND OFFLOAD, PROCEED AND TURN RIGHT INTO DUNCAN STREET, OFFLOAD ONLY, PROCEED AND TURN RIGHT INTO LYNWOOD ROAD, LOAD AND OFFLOAD, PROCEED AND TURN RIGHT INTO PARK STREET, OFFLOAD, PROCEED AND PASS LOFTUS STADIUM, PROCEED AND TURN LEFT INTO ANDRIES STREET OFFLOAD PROCEED AND TURN RIGHT INTO BOSMAN STATION MAIN TAXI RANK, LOAD AND OFFLOAD.

RETURN USING SAME ROUTE:

7.1.1.2 DENNEBOOM/MAMELODI EAST TAXI RANK (Origin), MARABASTAD VIA GEZINA/SOUTPAN/CHAMBELIN (Destination) - GPTSHMATA1903(1001MY1001IF00052042)(A) FROM DENNEBOOM TAXI RANK, LOAD, TURN LEFT INTO TSAMAYA ROAD, PROCEED TO STORMVEOL ROAD, PROCEED TO MICHAEL BRINK STREET, TURN LEFT INTO D.F. MALAN, TURN RIGHT INTO H.F VERWOED DRIVE, PROCEED AND TURN RIGHT INTO DR SALVAGE ROAD, PROCEED TURN LEFT INTO BLOED STREET,

PROCEED TURN RIGHT INTO JERUSALEM STREET, PROCEED AND ENTER JERUSALEM TAXI RANK, OFFLOAD AND LOAD ALL THE WAY.

RETURN ROUTE:

FROM JERUSALEM TAXI RANK, LOAD, PROCEED TO BOOM STREET, PROCEED AND TURN LEFT INTO DR SALVAGE STREET, PROCEED AND TURN LEFT INTO VOORTREKKER ROAD, PROCEED TURN RIGHT INTO FREDERIKA STREET, PROCEED AND STURN RIGHT INTO FRATES STREET, PROCED AND TURN LEFT INTO MICHAEL BRIK, PROCEED TO STORMVOEL ROAD, PROCEED AND TURN RIGHT INTO MASAKHANE ROAD, PROCEED AND TURN RIGHT INTO ZASM STREET, TURN RIGHT INTO MASAKHANE STREET, PROCEED AND ENTER DENNEBOOM TAXI RANK, OFFLOAD AND LOAD ALL THE WAY.

7.1.1.3 DENNEBOOM/MAMELODI EAST TAXI RANK (Origin), MARABASTAD VIA GEZINA/SOUTPAN/CHAMBELIN (Destination) - GPTSHMATA1903A2(1001MY1001IF00052045)FROM DENNEBOOM TAXI RANK, TURN RIGHT INTO TSAMAYA ROAD, PROCEED TO STORMVOEL ROAD,PROCEED TO MICHAEL BRINK, TURN LEFT INTO CHAMBERLIAN ROAD, PROCEED TURN RIGHT INTO SOUTPAN ROAD,PROCEED TO BLOED STREET, OFFLOAD ONLY, TURN RIGHT INTO JERUSALEM STREET, PROCEED AND ENTER JERUSALEM TAXI RANK, OFFLOAD AND LOAD ALL THE WAY.

RETURN ROUTE:

FROM JERUSALEM TAXI RANK, LOAD, TURN RIGHT INTO BOOM STREET, PROCEED TO DR SALVAGE, PROCEED TO SOUTPAN ROAD, PROCEED AND TURN LEFT INTO SOUTPAN, PROCEED TO STORMVOEL, PROCEED TO MASAKHANE ROAD, PROCEED AND TURN RIGHT INTO ZASM STREET, TURN RIGHT INTO MASAKHANE STREET, PROCEED AND ENTER DENNEBOOM TAXI RANK, OFFLOAD AND LOAD ALL THE WAY

7.1.1.3 DENNEBOOM/MAMELODI EAST TAXI RANK (Origin), MARABASTAD VIA GEZINA/SOUTPAN/CHAMBELIN (Destination) - GPTSHMATA1903A1(1001MY1001IF00052044)FROM DENNEBOOM TAXI RANK, LOAD, TURN LEFT INTO TSAMAYA ROAD, PROCEED TO STORMVOEL, PROCEED AND TURN LEFT INTO SOUTPAN ROAD, PROCEED TO BLOED STREET, OFFLOAD ONLY, TURN RIGHT INTO JERUSALEM STREET, PROCEED AND ENTER JERUSALEM TAXI RANK, OFFLOAD AND LOAD ALL THE WAY.

RETURN ROUTE:

FROM JERUSALEM TAXI RANK, LOAD, TURN RIGHT INTO BOOM STREET, PROCEED TO DR SALVAGE, PROCEED TO SOUTPAN ROAD, PROCEED AND TURN LEFT INTO SOUTPAN, PROCEED INTO MICHAEL BRINK, PROCEED TO STORMVOEL, PROCEED TO MASAKHANE ROAD, PROCEED AND TURN RIGHT INTO ZASM STREET, TURN RIGHT INTO MASAKHANE STREET, PROCEED AND ENTER DENNEBOOM TAXI RANK, OFFLOAD AND LOAD ALL THE WAY.

7.1.1.3 DENNEBOOM/MAMELODI EAST TAXI RANK (Origin), MARABASTAD VIA GEZINA/SOUTPAN/CHAMBELIN (Destination) - GPTSHMATA1903A4(1001MY1001IF00052052)FROM MAMELODI EAST TAXI RANK, LOAD, TURN LEFT INTO TSAMAYA ROAD, TURN RIGHT INTO CROSS ROAD, PROCEED INTO LEDWABA STREET, PROCEED INTO SIBANDA STREET, TURN RIGHT INTO TSAMAYA ROAD, PASS DENNEBOOM TAXI RANK, PROCEED TO STORMVEOL ROAD, TURN LEFT INTO SOUTPAN ROAD, PROCEED TO DR SALVAGE ROAD, PROCEED STRAIGHT INTO BLOED STREET, OFFLOAD AND LOAD, PROCEED AND TURN RIGHT INTO JERUSALEM STREET, PROCEED AND ENTER MARABASTAD MAIN TAXI RANK, OFFLOAD AND LOAD.

RETURN USING SAME ROUTE

7.1.1.3 DENNEBOOM/MAMELODI EAST TAXI RANK (Origin), MARABASTAD VIA GEZINA/SOUTPAN/CHAMBELIN (Destination) - GPTSHMATA1903A3(1001MY1001IF00052051)FROM MAMELODI EAST TAXI RANK, LOAD, TURN LEFT INTO TSAMAYA ROAD, TURN RIGHT INTO CROSS ROAD, PROCEED INTO LEDWABA STREET, PROCEED INTO SIBANDA STREET, TURN RIGHT INTO TSAMAYA ROAD, PASS DENNEBOOM TAXI RANK, PROCEED TO STORMVEOL ROAD, PROCEED TO MICHAEL BRINK STREET, TURN LEFT INTO D.F. MALAN, TURN RIGHT INTO H.F VERWOED DRIVE, PROCEED AND TURN RIGHT INTO DR SALVAGE ROAD, PROCEED TURN LEFT INTO BLOED STREET, PROCEED TURN RIGHT INTO JERUSALEM STREET, PROCEED AND ENTER JERUSALEM TAXI RANK, OFFLOAD AND LOAD ALL THE WAY.

RETURN ROUTE:

FROM JERUSALEM TAXI RANK, LOAD, PROCEED TO BOOM STREET, PROCEED AND TURN LEFT INTO DR SALVAGE STREET, PROCEED AND TURN LEFT INTO VOORTREKKER ROAD, PROCEED TURN RIGHT INTO FREDERIKA STREET, PROCEED AND TURN RIGHT INTO FRATES STREET, PROCEED AND TURN LEFT INTO MICHAEL BRINK, PROCEED TO STORMVOEL ROAD, PROCEED AND TURN RIGHT INTO MASAKHANE ROAD, PROCEED INTO TSAMAYA ROAD, TURN LEFT INTO SIBANDA STREET, TURN RIGHT INTO LEDWABA STREET, PROCEED INTO CROSS ROAD, PROCEED AND TURN LEFT INTO TSAMAYA ROAD, PROCEED AND ENTER MAMELODI EAST TAXI RANK, OFFLOAD AND ALL THE WAY.

7.1.1.3 NELLMAPIUS TAXI RANK (Origin), MARABASTAD\JERUSELEM TAXI RANK (Destination) -

GPTSHMATA1904(1000PO10011F00052069)FROM NELLMAPIUS TOWNSHIP MAIN TAXI RANK, LOAD, PROCEED TO ALWYN STREET, TURN RIGHT INTO OLD PRETORIA STREET, TURN RIGHT INTO HANS STRYDOM, TURN RIGHT INTO N4 WEST, PROCEED TO PRETORIUS STREET, PROCEED AND TURN RIGHT INTO BOSMAN STREET, PROCEED TURN LEFT INTO BLOEDSTREET, PROCEED TURN RIGHT INTO JERUSALEM STREET, PROCEED AND ENTER JERUSALEM TAXI RANK, OFFLOAD AND LOAD.

RETURN ROUTE:

FROM JERUSALEM TAXI RANK, LOAD, PROCEED TO BOOM STREET, PROCEED AND TURN RIGHTY INTO ANDRIES STREET, PROCEED AND TUR NLEFT INTO SCHOEMAN STREET, PROCEED TO N2 EAST, PROCEED, TURN HANS STRYDOM STREET, PROCEED AND TURN LEFT INTO OLD PRETORIA ROAD, PROCEED AND TURN ALWYN STREET, PROCEED AND ENTER NELLMAPIUS TOWN, OFFLAOD AND LOAD ALL THE WAY.

7.1.1.3 NELLMAPIUS MAIN TAXI RANK (Origin), PRINSLOO TEMPORARY ALLOCATED TAXI RANK (Destination) -GPTSHMATA1905(1000PN1000LT00052070)FROM NELLMAPIUS MAIN TAXI RANK, LOAD, PROCEED TO ALWYN STREET, TURN RIGHT INTO OLD PRETORIA ROAD, PROCEED TO CHURCH STREET, PROCEED AND TUR NLEFT IJNTO PRINSLOO STREET, TURN RIGHT INTO PRETORIA STREET, PROCEED AND TURN RIGHT INTO VANDERWALT STREET, PROCEED TO BLOED TAXI RANK, OFFLOAD, PROCEED AND TURN RIGHT INTO BOOM STREET, PROCEED INTO PRINSLOO STREET, AND ENTER PRINSLOO STREET TEMPORARY RANK, OFFLOAD AND LOAD ALL THE WAY.

RETURN ROUTE:

FROM PRINSLOO STREET TEMPORARY TAXI RANK, LOAD, PROCEED AND TURN LEFT INTO CHURCH STREET, PROCEED TO OLD PRETORIA ROAD, PROCEED AND TURN LEFT INTO ALWYN STREET, AND ENTER NELLMAPIUS TAXI RANK, OFFLOAD AND LOAD ALL THE WAY.

7.1.1.3 NELLMAPIUS MAIN TAXI RANK (Origin), BOSMAN STATION TAXI RANK (Destination) -GPTSHMATA1906(1000PN10012J00052071)FROM NELLMAPIUS TAXI RANK, LOAD, PROCEED TO ALWYN STREET, TURN LEFT INTO LESEDI STREET, PROCEED TO OLD PRETORIA ROAD, TURN LEFT INTO SIMON VERMOTEN, PROCEED AND TURN RIGHT INTO N4, PROCEED TO PRETORIUS STREET, TURN LEFT INTO PAUL KRUGER STREET,TURN RIGHT INTO SCHIDING STREET,PROCEED TO BOSMAN STATION, OFFLOAD,

RETURN BY TURNING RIGHT INTO JACOB MAREE STREET, TURN RIGHT INTO SCHOEMAN STREET, BACK INTO N4 EAST, PROCEED TURN LEFT INTO SIMON VERMOTEN, PROCEED AND TURN RIGHT INTO OLD PRETORIA ROAD, PROCEED AND ENTER NELLMAPIUS TAXI RANK, OFFLOAD AND LOAD ALL THE WAY.

7.1.1.3 NELLMAPIUS MAIN TAXI RANK (Origin), PRETORIA BLOED STREET MAIN TAXI RANK (Destination) -GPTSHMATA1907A1(1000PN10010L00052073)FROM NELLMIPIUS TAXI RANK, LOAD, PROCEED ALWYN STREET, TURN RIGHT INTO OLD PRETORIA ROAD, PROCEED TRURN RIGHT INTO SILVERTON OAKLAND ROAD, PROCEED TO STORMVOEL ROAD, PROCEED TO MICHAEL BRINK ROAD, PROCEED AND TURN LEFT INTO H.F. VERWOED DRIVE, PROCEED AND TURN RIGHT INTO DOCTOR SAVAGE ROAD, PROCEDD TO BLOED STREET RANK OFFLOAD AND LOAD ALL THE WAY.

RETURN ROUTE:

FROM BLOED STREET TAXI RANK, TURN RIGHT INTO BOOM STREET, PROCEED TO DR SALVAGE ROAD, TURN LEFT INOT VOORTREKKER ROAD, PROCEED TURN RIGHT INTO FREDERIKA STREET, PROCEED AND TURN RIGHT INTO FRATES DRIVE, TURN LEFT INTO MICHAEL BRINK STREET, PROCEED TO STORMVOEL ROAD, PROCEED AND TURN RIGHT INTO SILVERTON AUCKLAND ROAD, PROCEED AND TURN RIGHT INTO PRETORIA ROAD, PROCEED AND TURN LEFT INTO ALWYN ROAD, PROCEED AND ENTER NELLMAPIUS TAXI RANK, OFFLOAD AND LOAD ALL THE WAY.

7.1.1.3 NELLMAPIUS MAIN TAXI RANK (Origin), PRETORIA BLOED STREET MAIN TAXI RANK (Destination) -GPTSHMATA1907(1000PN1001OL00052072)FROM NELLMIPIUS TAXI RANK, LOAD, PROCEED INTO ALWYN STREET, TURN RIGHT INTO OLD PRETORIA ROAD, PROCEED AND TURN LEFT INTO WATERMEYER ROAD, PROCEED AND TURN RIGHT INTO N4 WEST, PROCEED TO PRETORIA STREET, PROCEED AND TURN RIGHT INTO BEATRICE STREET, PROCEEDAND TURN LEFT INTO DR SALVAGE ROAD, PROCEED TO BLOED STREET, OFFLOAD AND LOAD ALL THE WAY.

RETURN ROUTE:

FROM BLOED STREET, LOAD, TURN RIGHT INTO BOOM STREET, PROCEED AND TURN RIGHT INTO PRINSLOO STREET, PROCEED AND TURN RIGHT INOT PRINSLOO STREET, PROCEED AND TURN LEFT INTO WATERMEYER ROAD, PROCEED AND TURN RIGHT INTO PRETORIA ROAD, PROCEED AND TURN LEFT INTO ALWYN STREET, PROCEED AND ENTER NELLMAPIUS TAXI RANK, OFFLOAD AND LOAD ALL THE WAY. 7.1.1.3 DENNEBOOM STATION MAIN TAXI RANK (Origin), SHELL GARAGE\PHOMOLONG\EXT 6 TEMPORARY ALLOCATED TAXI RANK (Destination) - GPTSHMATA1909(1001MY1000GX00052075)FROM DENNEBOOM STATION MAIN TAXI RANK, LOAD, TURN RIGHT INTO TSAMAYA ROAD PROCEED AND TURN RIGHT INTO HINTER LAND DRIVE PROCEED AND PASS HANS STRYDOM ROAD, DROP OFF AND LOAD,PROCEED AND CHANGE INTO MOHWELERENG STREET PROCEED UP TO HANS STRYDOM ROAD DROP OFF AND LOAD.

RETURN1:

FROM MAHWELERENG TURN LEFT INTO HANS STRYDOM ROAD, PROCEED TURN RIGHT INTO HINTER LAND DRIVE, PROCEED TURN LEFT INTO TSAMAYA ROAD PROCEED TURN LEFT INTO DENNEBOOM MAIN TAXI RANK, DROP OFF AND LOAD.

7.1.1.4 DENNEBOOM STATION MAIN TAXI RANK (Origin), BUFFERZONE/IKAGENG/PHOMOLONG/MAMELODI EXTENSION 6 TEMPORARY ALLOCATED TAXI RANK (Destination) -GPTSHMATA1908(1001MY1000GX00052074)FROM DENNEBOOM STATION MAIN TAXI RANK, LOAD, TURN RIGHT INTO TSAMAYA ROAD PROCEED INTO SERAPENG STREET, PASS MAMELODI DAY HOSPITAL PROCEED ,TURN LEFT INTO MOTIMALENYORA STREET, DROP OFF AND LOAD,PROCEED AND TURN RIGHT INTO POLOMETSI STREET, DROP OFF AND LOAD,TURN RIGHT INTO MOLOKOLOKO STREET DROP OFF AND LOAD,PROCEED TURN RIGHT INTO HINTER LAND DRIVE,PROCEED AND PASS HANS STRYDOM ROAD, DROP OFF AND LOAD,PROCEED AND CHANGE INTO MOHWELERENG STREET PROCEED UP TO HANS STRYDOM ROAD DROP OFF AND LOAD.

RETURN BACK USING THE SAME ROUTES LOAD.

- 7.1.1.4 DENNEBOOM STATION MAIN TAXI RANK (Origin), LION BRIDGE\MOTIMALENYORA\EXT 4 TEMPORARY ALLOCATED TAXI RANK (Destination) - GPTSHMATA1910(1001MY1001MY00052076)FROM DENNEBOOM STATION MAIN TAXI RANK .TURN RIGHT INTO TSAMAYA ROAD PROCEED AND TURN RIGHT INTO PHIRI STREET PROCEED TURN LEFT INTO HINTER LAND DRIVE PROCEED AND TURN LEFT INTO BROADWAY DRIVE ,PROCEED AND JOIN PHATUDI STREET,PROCEED TURN LEFT INTO TSAMAYA ROAD ,PROCEED NAD TURN LEFT INTO THE DENNEBOOM MAIN TAXI RANK.DROP OFF AND LOAD.
- 7.1.1.4 DENNEBOOM STATION MAIN TAXI RANK (Origin), PHASE 5\RDP\LUSAKA\EXT1\EXT 5 TEMPORARY ALLOACTED TAXI RANK (Destination) - GPTSHMATA1911(1001MY1205RN00052079)FROM DENNEBOOM STATION MAIN TAXI RANK .TURN RIGHT INTO TSAMAYA ROAD PROCEED AND TURN RIGHT INTO SHILOBANE STREET DROP OFF AND LOAD,PROCEED TURN LEFT INTO HANS STRYDOM ROAD,PROCEED AND TURN RIGHT INTO HECTOR PIETERSON DRIVE DROP OFF AND LOAD.

RETURN BACK USING THE SAME ROUTES.

- 7.1.1.4 DENNEBOOM STATION MAIN TAXI RANK (Origin), MAHUBE\EXT10\EXT17 TEMPORARY ALLOCATED TAXI RANK (Destination) - GPTSHMATA1912(1001MY1000NP00052081)FROM DENNEBOOM STATION MAIN TAXI RANK .TURN RIGHT INTO TSAMAYA ROAD PROCEED AND TURN RIGHT INTO MALULEKE STREET, JOIN HANS STRYDOM,TURN LEFT IN TSAMAYA ROAD PROCEED AND TURN LEFT INTO DENNEBOOM STATION MAIN TAXI RANK.
- 7.1.1.4 DENNEBOOM STATION MAIN TAXI RANK (Origin), SANDS\MASEKO TEMPORARY ALLOCATED TAXI RANK (Destination) - GPTSHMATA1913(1001MY138EEQ00052086)FROM DENNEBOOM STATION MAIN TAXI RANK .TURN RIGHT INTO TSAMAYA ROAD PROCEED AND TURN LEFT INTO DR REBEIRO DRIVE, TURN RIGHT INTO SHABANGU STREET, AND PROCEED PASS MASEKO SHOPPING CENTRE, PROCEED AND JOIN TSOMO STREET, TURN LEFT INTO SIBANDA STREET, DROP OFF AND LOAD PROCEED TO WATERKLOOF STREET.THEN JOIN TSAMAYA ROAD, DROP OFF AND LOAD, THE PROCEED TO DENNEBOOM STATION MAIN TAXI RANK,

RETURN BACK USING THE SAME ROUTES.

7.1.1.4 DENNEBOOM STATION MAIN TAXI RANK (Origin), NEW ROAD\B3 TEMPORARY ALLOCATED TAXI RANK (Destination) - GPTSHMATA1915(1001MY13743Y00052095)FROM DENNEBOOM STATION MAIN TAXI RANK LOAD, TURN LEFT INTO TSAMAYA ROAD ,TURN RIGHT INTO MAKHUBELA STREET, DROP OFF AND LOAD,TURN LEFT INTO SHABANGU STREET, DROP OFF AND LOAD, TURN RIGHT INTO SIBANDA STREET, DROP OFF AND LOAD, PROCEED AND TURN RIGHT INTO MASEHLE STREET, DROP OFF AND LOAD, TURN RIGHT INTO KUBONE STREET, DROP OFF AND LOAD,

RETURN

FROM KUBONE STREET, PROCEED INTO MAKHUBELA STREET, DROP OFF AND LOAD, PROCEED AND TURN LEFT INTO TSAMAYA ROAD, DROP OFF AND LOAD, TURN RIGHT INTO DENNEBOOM STATION MAIN TAXI

RANK.DROP OFF AND LOAD.

7.1.1.4 DENNEBOOM STATION MAIN TAXI RANK (Origin), SANDS\KUBONE TEMPORARY ALLOCATED TAXI RANK (Destination) - GPTSHMATA1914(1001MY138AP600052094)FROM DENNEBOOM STATION MAIN TAXI RANK .TURN LEFT INTO TSAMAYA ROAD ,TURN RIGHT INTO MAKHUBELA STREET,DROP OFF AND LOAD ,JOIN KUBONE STREET,PROCEED INTO H.M PITJE STREET,TURN LEFT INTO TSOMO STREET DROP OFF AND LOAD,PROCEED TO BALEBOGENG CENTRE,DROP OFF AND LOAD.

RETURN BACK USING THE SAME ROUTES.

7.1.1.4 DENNEBOOM STATION MAIN TAXI RANK (Origin), PRETORIA BLOED STREET MAIN TAXI RANK (Destination) -GPTSHMATA1901(1001MY1001OL00052037)FROM DENNEBOOM/MAMELODI EAST TAXI RANK, LOAD, TURN LEFT INTO TSAMAYA ROAD,PROCEED TO WATLOO ROAD, TURN RIGHT INTO OLD PRETORIA ROAD, PROCEED INTO CHURCH STREET, PROCEED AND TURN LEFT INTO PRINSLOO STREET,TURN RIGHT INTO PRETORIUS STREET, TURN RIGHT INTO VANDER WALT STREET, PROCEED AND TURN RIGHT INTO BLOED STREET TAXI RANK, OFFLOAD AND LOAD. OFFLOAD AND LOAD ALL THE WAY.

RETURN ROUTE: FROM BLOED STREET MAIN TAXI RANK, LOAD, TURN RIGHT INTO PRINSLOO STREET, PROCEED AND TURN LEFT INTO VERMELEUN STREET, PROCEED INTO CHURCH STREET, PROCEED TO OLD PRETORIA ROAD, PROCEED AND TURN LEFT INTO WATLOO ROAD, TURN INTO ZASM STREET, TURN INTO MASAKHANE ROAD, PROCEED AND ENTER DENNEBOOM/ MAMELODI EAST TAXI RANK, OFFLOAD AND LOAD ALL THE WAY.

7.1.1.4 DENNEBOOM STATION MAIN TAXI RANK (Origin), NELLMAPIUS\EXT1,2,3,4 (Destination) -GPTSHMATA1916(1001MY1001PO00052312)FROM DENNEBOOM STATION MAIN TAXI RANK .TURN LEFT INTO MASAKHANE ROAD,JOIN SIMON VERMOOTEN ROAD,DROP OFF AND LOAD,TURN LEFT INTO PRETORIA ROAD,TURN LEFT INTO LOV DRIVE AVENUE INTO NELLMAPIUS. DROP OFF AND LOAD.

RETURN BACK THE SAME ROUTES.

7.1.1.4 DENNEBOOM\MAMELODI MAIN TAXI RANK (Origin), PRETORIA CBD (Destination) -GPTSHMATA1901A1(1001MY1001OL00052038)ALTERNATIVE 1. FROM DENNEBOOM STATION MAIN TAXI RANK, PROCEED AND JOIN PRETORIUS STREET, COLBAYN, PROCEED AND TURN LEFT INTO HEMILTON ROAD, TURN RIGHT IN EASLYN STREET, PROCEED TO SUNNYSIDE, JOIN SKINNER STREET, TURN RIGHT VAN DER WALT STRET, PROCEED INTO BLOED STREET, PROCEED TO BLOED STREET MAIN TAXI RANK, OFFLOAD ONLY,

RETURN ROUTE:

FROM BLOED STREET MAIN TAXI RANK, TURN RIGHT INTO BOOM STREET, TURN RIGHT INTO PRINSLOO STREET, LOAD, PROCEED AND TURN LEFT INTO SCHOEMAN STREET, PROCEED STRAIGHT INTO N4 EAST, TURN LEFT INTO WATERMEYER STREET, PROCEED STRAIGHT INTO WATLOO ROAD, PROCEED AND TURN LEFT INTO ZASM STREET, PROCEED AND TURN RIGHT INTO MASAKHANE STREET, PROCEED AND ENTER DENNEBOOM STATION MAIN TAXI RANK. OFFLOAD AND LOAD.

1) AOGPGP012083 8	32 2) MORAKANENG ERNEST MOGOANE 7701135680086	 3736 MAHUBE VALLEY EXT 03, MAMELODI EAST, TSHWANE, 0122 Mamelodi Local Long Distance Taxi Association
4) not available	New OL	5) 1 x 15 (Seating)
6)		Gazette Number: GPGTSHW816 (13 Dec 2016)
71) Drependlist	of Doutoo	

- 7.1.) Proposed List of Routes
- 7.1.1.) Minibus taxi-type service
- 7.1.1.1. Eerste Fabrieke (Eerste Fabrieke Station) (Origin), NELLMAPIUS MAIN TAXI RANK (Destination) -GPTSH(MALLDTA)2116(1000PP1001Q900195635)EERSTE FABRIEKE TAXI RANK TO LUSAKA VIA NELLMAPUIS From Eerste Fabrieke Taxi rank proceed turn left into Alwyn Street load and offload proceed into Traffic circle load and offload turn left into Hanstrydom road load and offload proceed turn right into Hatherley road load and offload proceed into Hatherley Cemetry and surrounding sections (Areas) load and offload turn and return back to Hanstrydom turn right proceed load and offload proceed turn right into Mohwelere Street load and offload proceed turn right to Hanstrydom
 - proceed load and offload into Mahube Valley Maxcity proceed to StoffelPark load and offload return using the same route to Eerste Fabrieke Station.

7.1.1.2. DENNEBOOM STATION MAIN TAXI RANK (Origin), CENTURION CBD MAIN TAXI RANK (Destination) -GPTSH(MALLDTA)2117(1001MY1001U900195637)From DenneboomTaxi rank turn left into Tsamaya Road proceed at Masakhane Bridge ¡V turn left into Watloo road proceed and join Watermeyer road, turn right into N4 highway proceed and turn left into N1 Johannesburg highway ¡V proceed until John Vorster Drive offramp ¡V proceed until Lenchen Avenue North ¡V turn right and turn left into Centurion Taxi Rank and return (Back to Denneboom) turn into South street and turn left into Hendrick Verwoed (R25)street change into John Vorster drive Witbank and proceed / turn left into Watermeyer road ¡V change into Watloo road and turn left into Zasm road into Denneboom Taxi Rank. fæ ALTENATIVE ROAD FROM DENNEBOOM TO CENTURION TAXI RANK

From Denneboom Taxi rank turn left to Tsamaya road, proceed straight to Sternvoort Road iV turn left into Petrolium road, proceed, turn right to Watloo Road, turn left into Pretoria Road proceed and turn right into Hans Strydjom road iV proceed straight and join Delmas road join Littleton road iV turn right into Centurion Taxi rank iV offload and load turn right into Botha street, again go back to Denneboom Taxi Rank in Mamelodi using the same route. fæ ALTENATIVE ROAD FROM CENTURION TO DENNEBOOM TAXI RANK

Turn left into Botha Ave, proceed turn right into M10, left into Sunderland Ridge, proceed to M10 Garsfontein, proceed pass R21, proceed pass M29 proceed pass M57, proceed pass M50 Delmas Road, proceed pass M33 into Lynwood Ridge, proceed pass M30 into Menlyn proceed pass Gildah Street proceed pass S. T. Barnard Road proceed pass M11 Atterbury Road proceed pass M6 Onbekend Road, proceed pass Silverlake, proceed to Circle pass over N4 Witbank Highway turn into Pretoria Road, proceed turn left into Simon Vermoeten Road ¡V proceed into Watlooo Road and turn into right into Tsamaya Road into Denneboom Taxi Rank.

7.1.1.3. DENNEBOOM STATION MAIN TAXI RANK (Origin), BRONKHORSPRUIT MAIN TAXI RANK (Destination) -GPTSH(MALLDTA)2010.INP(1001MY10020800056761)FROM DENNEBOOM STATION MAIN TAXI RANK, LOAD, TURN LEFT INTO MASAKHANE ROAD, PROCEED STRAIGHT INTO WATLOO ROAD, TURN LEFT INTO CHURCH STREET, PROCEED SILVERTON, PROCEED INTO PRETORIA STREET, LOAD, PROCEED AND TURN LEFT INTO KRUGER STREET, PROCEED AND TURN RIGHT INTO BRONKHOSPRUIT MAIN TAXI RANK, OFFLAOD AND LOAD,

RETURN USING THE SAME ROUTE.

7.1.1.4. DENNEBOOM STATION MAIN TAXI RANK (Origin), BELLE OMBRE MAIN TAXI RANK (Destination) -GPTSH(MALLDTA)2001.A1(1001MY1001R900056746)FROM DENNEBOOM STATION MAIN TAXI RANK, LOAD, TURN LEFT INTO TSAMAYA ROAD, PROCEED INTO STORMVOEL ROAD, PROCEED TO WATLOO STATION, OFFLOAD AND LOAD, PROCEED TO EERSTERUS STATION, OFFLOAD AND LOAD, PROCEED TO EASTLY SHOPPING CENTER, OFFLOAD AND LOAD, PROCEED AND TURN LEFT INTO C.R SWART AVENUE, PROCEED INTO MICHEAL BRINK STREET, PROCEED TO VILLERIA, DROP OFF AN DLOAD, PROCEED TO GEZINA, DROP OFF AND LOAD, PROCEED AND TURN LEFT INTO HF VERWOERD 9TH AVENUE, DROP OFF AND LOAD, TURN RIGHT INTO DOCTOR SAVAGE ROAD, PROCEED TO HF VERWOERD HOSPITAL, DROP OFF AND LOAD, PROCEED AND TURN RIGHT INTO BLOED STREET, PROCEED TO PRINSLOO TAXI RANK, OFFLOA, PROCEED AND TURN RIGHT INTO JERUSALEM STREET, PROCEED AND TURN RIGHT INTO BOOM STREET, OFFLOAD, PROCEED TO MARABASTAD/BELLE OMBRE MAIN TAXI RANK, OFFLOAD AND LOAD,

RETURN ROUTE:

FROM MARABASTAD/BELLE OMBRE MAIN TAXI RANK, LOAD, TURN LEFT INTO BOOM STREET, TURN LEFT INTO VOORTEKKER ROAD, PROCEED AND TURN RIGHT INTO FREDERIKA STREET, OFFLOAD AND LOAD, TURN RIGHT INTO FRATES STRET, PROCEED AND TURN LEFT INTO MICHAEL BRINK STREET, OFFLOAD AND LOAD,...CONTINUE USING SAME ROUTE AS TAKEN WHEN COMING TO BELLE OMBRE, ALL THE WAY BACK TO DENNEBOOM STATIO MAIN TAXI RANK.

7.1.1.5. DENNEBOOM STATION MAIN TAXI RANK (Origin), Pretorius & Van Der Waldt (Pretorius & Van Der Waldt) (Destination) - GPTSH(MALLDTA)2002(1001MY1000L800056748)FROM DENNEBOOM STATION MAIN TAXI RANK, LOAD, TURN LEFT INTO MASAKHANE ROAD, PROCEED STRAIGHT INTO WATLOO ROAD, TURN RIGHT INTO PRETORIA STREET, PROCEED TO SILVERTON, OFFLOAD AND LOAD, PROCEED STRAIGHT INTO CHURCH STREET, OFFLOAD AND LOAD, PROCEED AND TURN RIGHT INTO VAN DER WALT STREET, OFFLOAD AND LOAD.

RETURN ROUTE:

FROM PRETORIA VAN DER WALT STREET INFORMAL TAXI, LOAD, TURN RIGHT INTO BOOM STREET, TURN RIGHT INTO PRINSLOO STREET, PROCEED AND TURN LEFT INTO CHURCH STREET,...PROCEED USING THE SAME ROUTE BACK TO DENNEBOOM STATION MAIN TAXI RANK.

7.1.1.6. DENNEBOOM STATION MAIN TAXI RANK (Origin), MAMELODI DENNEBOOM TAXI RANK (Destination) -GPTSH(MALLDTA)2003(1001MY1001KB00056749)FROM DENNEBOOM TAXI RANK LOAD AND PROCEED AND TURN RIGHT INTO TSAMAYA, PROCEED AND TURN RIGHT INTO BUFFERZONE SECTION, OFFLOAD AND LOAD, PROCEED TO IKAGENG SECTION, OFFLOAD AND LOAD, PROCEED TO EXTENTION 6, OFFLOAD AND LOAD ALL THE WAY, PROCEED TO EXTENTION 5, OFFLOAD AND LOAD.

RETURN ROUTE, FROM EXTENTION 5 TO DENNEBOOOM, FROM EXTENTION FIVE LOAD, RETURN USING THE SAME ROUTE, LOADING AND OFFLOADNG ALL THE WAY.

7.1.1.7. DENNEBOOM STATION MAIN TAXI RANK (Origin), MAMELODI DENNEBOOM TAXI RANK (Destination) -GPTSH(MALLDTA)2004(1001MY1001KB00056750)FROM DENNEBOOM TAXI RANK , LOAD AND TURN RIGHT INTO TSAMAYA ROAD , OFFLOAD AND LOAD , PROCEED TO MAHUBE VALLEY , TURN RIGHT INTO BOKAMOSO ROAD , OFFLOAD AND LOAD , PROCEED AND TURN RIGHT INTO HECTOR PETERSON STREET , OFFLOAD AND LOAD , PROCEED AND TURN LEFT INTO TSAMAYA ROAD , OFFLOADN AND LOAD ALONG THE WAY ,AND TURN LEFT INTO DENNEBOOM TAXI RANK , OFFLOAD AND LOAD.

RETURN USING SAME ROUTE

- 7.1.1.8. DENNEBOOM STATION MAIN TAXI RANK (Origin), MAMELODI DENNEBOOM TAXI RANK (Destination) -GPTSH(MALLDTA)2005(1001MY1001KB00056751)FROM DENNEBOOM TAXI RANK TURN RIGHT INTO TSAMAYA ROAD, PROCEED AND TURN RIGHT INTO SHILOVANE STREET, PROCEED AND TURN LEFT INTO HANS STRYDOM STREET, PROCEED AND TURN RIGHT INTO HECTOR PETERSON, PROCEED AND PASS PHASE 5 SECTION, PROCEED TO SECTION 11, OFFLOAD AND LOAD, PROCEED TO SECTION EXTENTION 22, OFFLOAD AND LOAD AFTER TRAFFIC CIRCLE MAKE A U-TURN INTO HECTOR PETERSON AND RETURN USING THE SAME ROUTE.
- 7.1.1.9. DENNEBOOM STATION MAIN TAXI RANK (Origin), MACHIDING MAIN TAXI RANK* (Destination) -GPTSH(MALLDTA)2006.INP(1001MY10021Q00056755)FROM DENNEBOOM STATION MAIN TAXI RANK, LOAD, TURN RIGHT INTO TSAMAYA ROAD, TURN LEFT INTO HANS STRYDOM ROAD, PROCEED STRAIGHT INTO R573, PROCEED AND TURN RIGHT INTO MOLOTO ROAD, PROCEED AND PASS KWA MHLANGA, PROCEED AND TURN RIGHT INTO DENILTON TAXI RANK, OFFLOAD ONLY, PROCEED AND TURN RIGHT INTO MOLOTO ROAD, PROCEED AND TURN LEFT INTO MACHIDING ROAD, PROCEED AND TURN RIGHT INTO MACHIDING MAIN TAXI RANK, OFFLOAD AND LOAD.

RETURN BACK USING SAME ROUTE:

7.1.1.1 DENNEBOOM STATION MAIN TAXI RANK (Origin), KWANDEBELE – KWA MHLANGA MAIN TAXI RANK* (Destination) - GPTSH(MALLDTA)2007.INP(1001MY10021R00056758)FROM DENNEBOOM STATION MAIN TAXI RANK, LOAD, TURN RIGHT INTO TSAMAYA ROAD, PROCEED AND TURN LEFT INTO HANS STRYDOM ROAD, PROCEED STRAIGHT R573, PROCEED AND TURN RIGHT INTO MOLOTO ROAD, PROCEED AND TURN LEFT INTO KWA MHLANGA TAXI RANK, OFFLOAD AND LOAD.

RETURN BACK USING SAME ROUTE.

7.1.1.1 DENNEBOOM STATION MAIN TAXI RANK (Origin), FALBANK MAIN TAXI RANK* (Destination) -GPTSH(MALLDTA)2008.INP(1001MY10021S00056759)FROM DENNEBOOM STATION MAIN TAXI RANK, LOAD, TURN RIGHT INTO TSAMAYA ROAD, PROCEED AND TURN LEFT INTO HANS STRYDOM STREET, PROCEED STRAIGHT INTO R573, PROCEED AND TURN RIGHT INTO MOLOTO ROAD, PROCEED TO MOLOTO VILLAGE, OFFLOAD, PROCEED AND TURN INTO R568, PROCEED AND TURN LEFT INTO VALBANK ROAD, PROCEED AND TURN RIGHT INTO VALBANK MAIN TAXI RANK. OFFLOAD AND LOAD.

RETURN BACK USING SAME ROUTE

- 7.1.1.1 DENNEBOOM STATION MAIN TAXI RANK (Origin), BELLE OMBRE MAIN TAXI RANK (Destination) -GPTSH(MALLDTA)2001(1001MY1001R900056743)FROM DENNEBOOM STATION MAIN TAXI RANK, LOAD, TURN LEFT INTO TSAMAYA ROAD, PROCEED INTO STORMVOEL ROAD, PROCEED TO WATLOO STATION, OFFLOAD AND LOAD, PROCEED TO EERSTERUS STATION, OFFLOAD AND LOAD, PROCEED TO EASTLY SHOPPING CENTER, OFFLOAD AND LOAD, PROCEED AND TURN LEFT INTO C.R SWART AVENUE, PROCEED TO KILNER PARK SHOPPING CENTER, OFFLOAD AND LOAD, PROCEED AND TURN RIGHT INTO SOUTPANSBERG ROAD, OFFLOAD AND LOAD, PROCEED TO QUEENSWOOD SHOPPING CENTER, OFFLOAD AND LOAD, PROCEED TO RIETEN DALE OLD AGE HOSPITAL, OFFLOAD AND LOAD, PROCEED STRAIGHT INTO DOCTOR SAVAGE ROAD, TURN RIGHT INTO BLOED STREET, PROCEED TO BLOED STREET TAXI RANK, OFFLOAD, PROCEED AND TURN RIGHT INTO JERUSALEM STREET, OFFLOAD, TURN RIGHT INTO BOOM STREET, OFFLOAD, PROCEED TO MARABASTAD/BELLE OMBRE MAIN TAXI RANK, OFFLOAD AND LOAD, RETURN BACK USING THE SAME ROUTE.
- 7.1.1.1 DENNEBOOM STATION MAIN TAXI RANK (Origin), Monsterloos (Greater Groblersdal Rural) (Destination) -GPTSH(MALLDTA)2011(1001MY520B5S10170127)FROM DENNEBOOM TAXI RANK VIA TSAMAYA ROAD, TURN LEFT AT HANS STRYDJOM ROAD, PROCEED AND JOIN R573 ROAD, TURN RIGHT AT MOLOTO ROAD, PROCEED STRAIGHT PAST

KWAMHLANGA, TURN RIGHT AT MOTETI ROAD PAST PHILADELPHIA HOSPITAL. TURN LEFT AT R25 ROAD, PROCEED RIGHT AT R33 ROAD AND PROCEED PAST GROBLERSOAL THROUGH JAN VAN RIEBECK STREET, TURN LEFT AT MOTETEMA ROAD, PROCEED PAST MOTETEMA, PROCEED PAST TAFELKOP, TURN RIGHT AT R759 ROAD PROCEED AND GET INTO MONSERLUS TAXI RANK, OFFLOAD AND LOAD RETURN BACK TO DENNEBOOM TAXI RANK USING THE SAME ROUTE.

7.1.1.1 MAMELODI DENNEBOOM TAXI RANK (Origin), Akasia (Northern Pretoria) (Destination) -GPTSH(MALLDTA)2012(1001KB1201GG00170129)MAMELODI TO WONDERPARK FROM MAMELODI EAST TAXI RANK(MAHUBE) TURN RIGHT INTO HANS STRYDJOM, TURN LEFT INTO BAVIAANSPOORT WEG, PROCEED INTO ZAMBESI DRIVE, PROCEED PASS KOLONADE SHOPPING COMPLEX OFFLOADING, PROCEED PASS SINOVILLE. OFFLOAD AND PROCEED PASS WONDERBOOM STATION, OFFLOAD AND TURN LEFT INTO GERITZ MARITZ STREET, PROCEED AND TURN LEFT INTO BRITS ROAD, PROCEED AND TURN RIGHT INTO WONDERPARK SHOPPING CENTRE. OFFLOAD AND LOAD, RETURN BACK TO MAMELODI EAST (MAHUBE) TAXI RANK USING THE SAME ROUTE.

7.1.1.1 MAMELODI DENNEBOOM TAXI RANK (Origin), Daveyton Square (Daveyton Square) (Destination) -GPTSH(MALLDTA) 2113(1001KB1000P610195630)From Mahube Maxcity Taxi Rank turn left into M8 proceed to Hans Strydom (Solomon Mahlangu) M10 road load and offload, pass Vista University load and offload proceed to Nellmaphius load and offload proceed to Trade Centre Six Fountains load and offload , proceed turn left into Graham road M6 (Onbekend), proceed pass Silverlakes offload and turn into R25 load and offload , proceed pass Wellbekend Police Station load and offload, turn left into R50 Delmas road proceed and turn right into Hollfontein road proceed into Ethwathwa proceed into Esselen street load and offload, proceed into the Circle turn left and proceed into SquareTaxi Rank load and offload using the same route back to Mamelodi Maxcity Taxi Rank.

On return:From Square Mall Taxi Rank turn right into Esselen street straight to the Circle Jan Heald street proceed straight to Kingsway road and turn right into Pretoria R51, proceed straight into M44 Bronkhorspruit road and turn left into Pamona M32, proceed straight into R24 and turn right, proceed into R21 to N1 North, proceed into N4 East ramp, proceed into Watermeyer off ramp North, proceed straight into Watloo road over Masakhane Bridge into Tsamaya turn right into Denneboom Taxi Rank load and offload, proceed into Tsamaya turn right and proceed to Mahube Maxcity Taxi Rank, turn back using the same route to Daveyton Square Taxi Rank.

From Square Mall Taxi Rank turn right into Esselen street straight to the Circle Jan Heald street proceed straight to Kingsway road and turn right straight to Springs road R51 turn right into M44 Bronkhorspruit road, turn left into M32 Pamona road, proceed into R23 and proceed into R21 to N1 North, proceed into Stormvoel offramp, proceed and turn right into Stormvoel road, proceed into baviaanspoort and turn left and proceed turn right into Eastlynn Satelite Taxi rank load and offload, proceed into Stormvoel road proceed load and offload pass Eersterust load and offload, proceed into Denlyn Satelite Taxi Rank load and offload, proceed into Tsamaya road turn right into Denneboom Taxi Rank load and offload, proceed to Mahube Maxcity Taxi Rank.

7.1.1.1 MAHUBE VALLEY (MAMELODI EAST) (Origin), CENTURION CBD MAIN TAXI RANK (Destination) -GPTSH(MALLDTA)2114(1000PR1001U900195631)From Mahube Maxcity Taxi Rank turn left to Hans Strydjom Road proceed turn left into Hector Peterson Avenue proceed to Lusaka at Trafic Circle on Konyane Street offload and load and get back to Hector Peterson Road proceed into Hector Peterson Avenue proceed past Kgarara Avenue on the left proceed past Tepanyeko Avenue on the right proceed pick - up at corner at Tshukudu street next to Victory General Dealer proceed past Meetsee - A - Bophelo Primary School on the right proceed past Benjamin Seema street proceed past Maswanganye street proceed past Benjamin Seema street on the right proceed Shubane Street on the left past Napasadi Street on the right proceed past the clinic on the left past Ndwandwa Street on the right past Rev. Smith Street on the right turn left into Hans Strydjom proceed past Shilovane Street proceed past Mohwelere street / Hintercand Avenue and Vista University Campus on the right proceed past Hartherland Landfill Road on the left proceed past Nellmapuis on the right proceed past Alwyn street on the right proceed past Pretoria road (104) proceed and turn right into the N4 Pretoria highway past Gateway industrial park on the right proceed to Simon Vermooten drive off- ramp on the left past Rousseau road off - ramp on the left past Watermeyer street off -ramp on the left proceed past CSIR on the left and turn left into the (N1) Johannesburg proceed past the King highway bridge proceed past Meiring Nause (M6) off - ramp on the laft proceed past Lynnwood road off- ramp on the left past Garsfontein road bridge (M10) proceed past Rigel Avenue off-ramp on the left proceed past OR Tambo International Airport (21) proceed at (M18) Botha Avenue. From (N1) Johannesburg South proceed on (M18) Botha Avenue and turn right into Alexandra roads proceed past Jean Avenue proceed past Agri company offices on the right offload and load proceed and turn left into john Vooster Drive (M17) proceed past the engine garage on the right proceed past the highveld Spar shopping centre on the right offload and load proceed past Golf Estate on the left offload and load proceed past Golf Estate on the left offload and load past Damelin College on the right on the right and proceed past Nellmapius Raod and turn right into South downs Mall drop off and load proceed and back with John Vooster Drive (M17) to the CBD Taxi Rank, Centurion Drop Off. RETURN JOURNEY

Pick- up from the CBD Taxi Rank in Centurion turn right into Lechen Avenue and turn right into South Street past Continental Tyres and Tiger Wheel and tyre and turn right into Heuwel Street proceed and turn left into John Vooster Drive 0(M17) proceed past the Centurion gate Mall and turn left into (N1) Polokwane Highway and proceed in the same route in reverse and drop – off Lusaka at the Traffic Circle on Kenyana street.

7.1.1.1 MAHUBE VALLEY (MAMELODI EAST) (Origin), Akasia (Northern Pretoria) (Destination) -GPTSH(MALLDTA)2012A1(1000PR1201GG00195633)From Mamelodi East Taxi Rank (Mahube) turn left into Tsamaya Drive proceed at Balebogeng turn right into Cross Street proceed turn left into Ledwaba street proceed turn left into

Sibande street proceed turn left into Tsomo Street proceed at the Traffic Circle turn left into Shabangu Street proceed at Maseko temporary allocated Taxi Rank load and turn right into Pitje Street proceed at Traffic Circle turn left into Sekhukhune Street proceed at Traffic Circle turn left into Maphalla Street proceed at Traffic Circle load and turn left into Denneboom Drive proceed turn right at Stormvoel Road proceed turn right Jan Cotzee Street proceed at Spar Shopping Centre offload proceed at Baviaan Road turn right proceed turn left into Zambezi Drive using our original Road to Akasia and back.

7.1.1.1 DENNEBOOM/MAMELODI EAST TAXI RANK (Origin), DENNEBOOM/MAMELODI MAIN TAXI RANK (Destination) -GPTSH(MALLDTA)2115(1001QA1001P900195634)Dennboom into Tsamaya road and turn left and proceed into Stormvoel road proceed and pass Eersterus load and offload and proceed straight to East Lynn load and offload and proceed into Traffic Circle turn right into Fry Street proceed and turn left into Benswart Street proceed into Cordonia street offload and load proceed into Waverley Mall load and offload turn left into Heritzog proceed into Frates road and turn left load and offload proceed into Benswart Street turn right load and offload proceed into Voortrekker road load and offload proceed into Lavender road pass Wonderboom Junction load and offload proceed into D. F. Malan Drive proceed into Mayville mall load and offload using Van Rensberg road turn right Mansfield Ave proceed into Fred Nicholson Street load and offload proceed pass Eugen Marais Hospital load and offload proceed cross Voortrekker road load and offload turn right into Hendrick Verwoed Drive proceed and turn left into Benswart road load and offload proceed and turn left into Stormvoel road load and offload proceed pass EastLynn load and offload pass Eersterus load and offload proceed into Denneboom.

1) AOGPGP0120832 9	2 2) MORAKANENG ERNEST MOGOANE 7701135680086	 3736 MAHUBE VALLEY EXT 03, MAMELODI EAST, TSHWANE, 0122 Mamelodi Local Long Distance Taxi Association
4) not available 6)	New OL	5) 1 x 15 (Seating) Gazette Number: GPGTSHW816 (13 Dec 2016)

- 7.1.) Proposed List of Routes
- 7.1.1.) Minibus taxi-type service
- 7.1.1.1. DENNEBOOM/MAMELODI EAST TAXI RANK (Origin), DENNEBOOM/MAMELODI MAIN TAXI RANK (Destination) -GPTSH(MALLDTA)2115(1001QA1001P900195634)Dennboom into Tsamaya road and turn left and proceed into Stormvoel road proceed and pass Eersterus load and offload and proceed straight to East Lynn load and offload and proceed into Traffic Circle turn right into Fry Street proceed and turn left into Benswart Street proceed into Cordonia street offload and load proceed into Waverley Mall load and offload turn left into Heritzog proceed into Frates road and turn left load and offload proceed into Benswart Street turn right load and offload proceed into D. F. Malan Drive proceed into Mayville mall load and offload using Van Rensberg road turn right Mansfield Ave proceed into Fred Nicholson Street load and offload proceed pass Eugen Marais Hospital load and offload proceed cross Voortrekker road load and offload turn right into Hendrick Verwoed Drive proceed and turn left into Benswart road load and offload proceed into turn left into Stormvoel road load and offload proceed pass EastLynn load and offload pass Eersterus load and offload proceed into Denneboom.
- 7.1.1.2. MAMELODI DENNEBOOM TAXI RANK (Origin), Daveyton Square (Daveyton Square) (Destination) -GPTSH(MALLDTA) 2113(1001KB1000P610195630)From Mahube Maxcity Taxi Rank turn left into M8 proceed to Hans Strydom (Solomon Mahlangu) M10 road load and offload, pass Vista University load and offload proceed to Nellmaphius load and offload proceed to Trade Centre Six Fountains load and offload , proceed turn left into Graham road M6 (Onbekend), proceed pass Silverlakes offload and turn into R25 load and offload , proceed pass Wellbekend Police Station load and offload, turn left into R50 Delmas road proceed and turn right into Hollfontein road proceed into Ethwathwa proceed into Esselen street load and offload, proceed into the Circle turn left and proceed into SquareTaxi Rank load and offload using the same route back to Mamelodi Maxcity Taxi Rank.

On return:From Square Mall Taxi Rank turn right into Esselen street straight to the Circle Jan Heald street proceed straight to Kingsway road and turn right into Pretoria R51, proceed straight into M44 Bronkhorspruit road and turn left into Pamona M32, proceed straight into R24 and turn right, proceed into R21 to N1 North, proceed into N4 East ramp, proceed into Watermeyer off ramp North, proceed straight into Watloo road over Masakhane Bridge into Tsamaya turn right into Denneboom Taxi Rank load and offload, proceed into Tsamaya turn right and proceed to Mahube Maxcity Taxi Rank, turn back using the same route to Daveyton Square Taxi Rank.

From Square Mall Taxi Rank turn right into Esselen street straight to the Circle Jan Heald street proceed straight to Kingsway road and turn right straight to Springs road R51 turn right into M44 Bronkhorspruit road, turn left into M32 Pamona road, proceed into R23 and proceed into R21 to N1 North, proceed into Stormvoel offramp, proceed and turn right into Stormvoel road, proceed into baviaanspoort and turn left and proceed turn right into Eastlynn Satelite Taxi rank load and offload, proceed into Stormvoel road proceed load and offload pass Eersterust load and offload, proceed into Denlyn Satelite Taxi Rank load and offload, proceed into Tsamaya road turn right into Denneboom Taxi Rank load and offload, proceed to Mahube Maxcity Taxi Rank.

7.1.1.3. MAHUBE VALLEY (MAMELODI EAST) (Origin), Akasia (Northern Pretoria) (Destination) -

GPTSH(MALLDTA)2012A1(1000PR1201GG00195633)From Mamelodi East Taxi Rank (Mahube) turn left into Tsamaya Drive proceed at Balebogeng turn right into Cross Street proceed turn left into Ledwaba street proceed turn left into

Sibande street proceed turn left into Tsomo Street proceed at the Traffic Circle turn left into Shabangu Street proceed at Maseko temporary allocated Taxi Rank load and turn right into Pitje Street proceed at Traffic Circle turn left into Sekhukhune Street proceed at Traffic Circle turn left into Maphalla Street proceed at Traffic Circle load and turn left into Denneboom Drive proceed turn right at Stormvoel Road proceed turn right Jan Cotzee Street proceed at Spar Shopping Centre offload proceed at Baviaan Road turn right proceed turn left into Zambezi Drive using our original Road to Akasia and back.

7.1.1.4. MAHUBE VALLEY (MAMELODI EAST) (Origin), CENTURION CBD MAIN TAXI RANK (Destination) -

GPTSH(MALLDTA)2114(1000PR1001U900195631)From Mahube Maxcity Taxi Rank turn left to Hans Strydjom Road proceed turn left into Hector Peterson Avenue proceed to Lusaka at Trafic Circle on Konyane Street offload and load and get back to Hector Peterson Road proceed into Hector Peterson Avenue proceed past Kgarara Avenue on the left proceed past Tepanyeko Avenue on the right proceed pick - up at corner at Tshukudu street next to Victory General Dealer proceed past Meetsee - A - Bophelo Primary School on the right proceed past Benjamin Seema street proceed past Maswanganye street proceed past Benjamin Seema street on the right proceed Shubane Street on the left past Napasadi Street on the right proceed past the clinic on the left past Ndwandwa Street on the right past Rev. Smith Street on the right turn left into Hans Strydjom proceed past Shilovane Street proceed past Mohwelere street / Hintercand Avenue and Vista University Campus on the right proceed past Hartherland Landfill Road on the left proceed past Nellmapuis on the right proceed past Alwyn street on the right proceed past Pretoria road (104) proceed and turn right into the N4 Pretoria highway past Gateway industrial park on the right proceed to Simon Vermooten drive off- ramp on the left past Rousseau road off - ramp on the left past Watermeyer street off -ramp on the left proceed past CSIR on the left and turn left into the (N1) Johannesburg proceed past the King highway bridge proceed past Meiring Nause (M6) off - ramp on the laft proceed past Lynnwood road off- ramp on the left past Garsfontein road bridge (M10) proceed past Rigel Avenue off-ramp on the left proceed past OR Tambo International Airport (21) proceed at (M18) Botha Avenue. From (N1) Johannesburg South proceed on (M18) Botha Avenue and turn right into Alexandra roads proceed past Jean Avenue proceed past Agri company offices on the right offload and load proceed and turn left into john Vooster Drive (M17) proceed past the engine garage on the right proceed past the highveld Spar shopping centre on the right offload and load proceed past Golf Estate on the left offload and load proceed past Golf Estate on the left offload and load past Damelin College on the right on the right and proceed past Nellmapius Raod and turn right into South downs Mall drop off and load proceed and back with John Vooster Drive (M17) to the CBD Taxi Rank, Centurion Drop Off. RETURN JOURNEY

Pick- up from the CBD Taxi Rank in Centurion turn right into Lechen Avenue and turn right into South Street past Continental Tyres and Tiger Wheel and tyre and turn right into Heuwel Street proceed and turn left into John Vooster Drive 0(M17) proceed past the Centurion gate Mall and turn left into (N1) Polokwane Highway and proceed in the same route in reverse and drop – off Lusaka at the Traffic Circle on Kenyana street.

- 7.1.1.5. MAMELODI DENNEBOOM TAXI RANK (Origin), Akasia (Northern Pretoria) (Destination) -GPTSH(MALLDTA)2012(1001KB1201GG00170129)MAMELODI TO WONDERPARK FROM MAMELODI EAST TAXI RANK(MAHUBE) TURN RIGHT INTO HANS STRYDJOM, TURN LEFT INTO BAVIAANSPOORT WEG, PROCEED INTO ZAMBESI DRIVE, PROCEED PASS KOLONADE SHOPPING COMPLEX OFFLOADING, PROCEED PASS SINOVILLE. OFFLOAD AND PROCEED PASS WONDERBOOM STATION, OFFLOAD AND TURN LEFT INTO GERITZ MARITZ STREET, PROCEED AND TURN LEFT INTO BRITS ROAD, PROCEED AND TURN RIGHT INTO WONDERPARK SHOPPING CENTRE. OFFLOAD AND LOAD, RETURN BACK TO MAMELODI EAST (MAHUBE) TAXI RANK USING THE SAME ROUTE.
- 7.1.1.6. DENNEBOOM STATION MAIN TAXI RANK (Origin), Monsterloos (Greater Groblersdal Rural) (Destination) -GPTSH(MALLDTA)2011(1001MY520B5S10170127)FROM DENNEBOOM TAXI RANK VIA TSAMAYA ROAD, TURN LEFT AT HANS STRYDJOM ROAD, PROCEED AND JOIN R573 ROAD, TURN RIGHT AT MOLOTO ROAD, PROCEED STRAIGHT PAST KWAMHLANGA, TURN RIGHT AT MOTETI ROAD PAST PHILADELPHIA HOSPITAL. TURN LEFT AT R25 ROAD, PROCEED RIGHT AT R33 ROAD AND PROCEED PAST GROBLERSOAL THROUGH JAN VAN RIEBECK STREET, TURN LEFT AT MOTETEMA ROAD, PROCEED PAST MOTETEMA, PROCEED PAST TAFELKOP, TURN RIGHT AT R759 ROAD PROCEED AND GET INTO MONSERLUS TAXI RANK, OFFLOAD AND LOAD RETURN BACK TO DENNEBOOM TAXI RANK USING THE SAME ROUTE.
- 7.1.1.7. DENNEBOOM STATION MAIN TAXI RANK (Origin), BELLE OMBRE MAIN TAXI RANK (Destination) -GPTSH(MALLDTA)2001(1001MY1001R900056743)FROM DENNEBOOM STATION MAIN TAXI RANK, LOAD, TURN LEFT INTO TSAMAYA ROAD, PROCEED INTO STORMVOEL ROAD, PROCEED TO WATLOO STATION, OFFLOAD AND LOAD, PROCEED TO EERSTERUS STATION, OFFLOAD AND LOAD, PROCEED TO EASTLY SHOPPING CENTER, OFFLOAD AND LOAD, PROCEED AND TURN LEFT INTO C.R SWART AVENUE, PROCEED TO KILNER PARK SHOPPING CENTER, OFFLOAD AND LOAD, PROCEED AND TURN RIGHT INTO SOUTPANSBERG ROAD, OFFLOAD AND LOAD, PROCEED TO QUEENSWOOD SHOPPING CENTER, OFFLOAD AND LOAD, PROCEED TO RIETEN DALE OLD AGE HOSPITAL, OFFLOAD AND LOAD, PROCEED STRAIGHT INTO DOCTOR SAVAGE ROAD, TURN RIGHT INTO BLOED STREET, PROCEED TO BLOED STREET TAXI RANK, OFFLOAD, PROCEED AND TURN RIGHT INTO JERUSALEM STREET, OFFLOAD, TURN RIGHT INTO BOOM STREET, OFFLOAD, PROCEED TO MARABASTAD/BELLE OMBRE MAIN TAXI RANK, OFFLOAD AND LOAD, RETURN BACK USING THE SAME ROUTE.

7.1.1.8. DENNEBOOM STATION MAIN TAXI RANK (Origin), FALBANK MAIN TAXI RANK* (Destination) -

GPTSH(MALLDTA)2008.INP(1001MY10021S00056759)FROM DENNEBOOM STATION MAIN TAXI RANK, LOAD, TURN RIGHT INTO TSAMAYA ROAD, PROCEED AND TURN LEFT INTO HANS STRYDOM STREET, PROCEED STRAIGHT INTO R573, PROCEED AND TURN RIGHT INTO MOLOTO ROAD, PROCEED TO MOLOTO VILLAGE, OFFLOAD, PROCEED AND TURN INTO R568, PROCEED AND TURN LEFT INTO VALBANK ROAD, PROCEED AND TURN RIGHT INTO VALBANK MAIN TAXI RANK. OFFLOAD AND LOAD.

RETURN BACK USING SAME ROUTE

7.1.1.9. DENNEBOOM STATION MAIN TAXI RANK (Origin), KWANDEBELE – KWA MHLANGA MAIN TAXI RANK* (Destination) - GPTSH(MALLDTA)2007.INP(1001MY10021R00056758)FROM DENNEBOOM STATION MAIN TAXI RANK, LOAD, TURN RIGHT INTO TSAMAYA ROAD, PROCEED AND TURN LEFT INTO HANS STRYDOM ROAD, PROCEED STRAIGHT R573, PROCEED AND TURN RIGHT INTO MOLOTO ROAD, PROCEED AND TURN LEFT INTO KWA MHLANGA TAXI RANK, OFFLOAD AND LOAD.

RETURN BACK USING SAME ROUTE.

- 7.1.1.1 DENNEBOOM STATION MAIN TAXI RANK (Origin), MAMELODI DENNEBOOM TAXI RANK (Destination) -GPTSH(MALLDTA)2005(1001MY1001KB00056751)FROM DENNEBOOM TAXI RANK TURN RIGHT INTO TSAMAYA ROAD , PROCEED AND TURN RIGHT INTO SHILOVANE STREET , PROCEED AND TURN LEFT INTO HANS STRYDOM STREET , PROCEED AND TURN RIGHT INTO HECTOR PETERSON , PROCEED AND PASS PHASE 5 SECTION , PROCEED TO SECTION 11 ,OFFLOAD AND LOAD , PROCEED TO SECTION EXTENTION 22 , OFFLOAD AND LOAD AFTER TRAFFIC CIRCLE MAKE A U-TURN INTO HECTOR PETERSON AND RETURN USING THE SAME ROUTE.
- 7.1.1.1 DENNEBOOM STATION MAIN TAXI RANK (Origin), MACHIDING MAIN TAXI RANK* (Destination) -GPTSH(MALLDTA)2006.INP(1001MY10021Q00056755)FROM DENNEBOOM STATION MAIN TAXI RANK, LOAD, TURN RIGHT INTO TSAMAYA ROAD, TURN LEFT INTO HANS STRYDOM ROAD, PROCEED STRAIGHT INTO R573, PROCEED AND TURN RIGHT INTO MOLOTO ROAD, PROCEED AND PASS KWA MHLANGA, PROCEED AND TURN RIGHT INTO DENILTON TAXI RANK, OFFLOAD ONLY, PROCEED AND TURN RIGHT INTO MOLOTO ROAD, PROCEED AND TURN LEFT INTO MACHIDING ROAD, PROCEED AND TURN RIGHT INTO MACHIDING MAIN TAXI RANK, OFFLOAD AND LOAD.

RETURN BACK USING SAME ROUTE:

7.1.1.1 DENNEBOOM STATION MAIN TAXI RANK (Origin), MAMELODI DENNEBOOM TAXI RANK (Destination) -GPTSH(MALLDTA)2004(1001MY1001KB00056750)FROM DENNEBOOM TAXI RANK , LOAD AND TURN RIGHT INTO TSAMAYA ROAD , OFFLOAD AND LOAD , PROCEED TO MAHUBE VALLEY , TURN RIGHT INTO BOKAMOSO ROAD , OFFLOAD AND LOAD , PROCEED AND TURN RIGHT INTO HECTOR PETERSON STREET , OFFLOAD AND LOAD , PROCEED AND TURN LEFT INTO TSAMAYA ROAD , OFFLOADN AND LOAD ALONG THE WAY ,AND TURN LEFT INTO DENNEBOOM TAXI RANK , OFFLOAD AND LOAD.

RETURN USING SAME ROUTE

7.1.1.1 DENNEBOOM STATION MAIN TAXI RANK (Origin), MAMELODI DENNEBOOM TAXI RANK (Destination) -GPTSH(MALLDTA)2003(1001MY1001KB00056749)FROM DENNEBOOM TAXI RANK LOAD AND PROCEED AND TURN RIGHT INTO TSAMAYA, PROCEED AND TURN RIGHT INTO BUFFERZONE SECTION, OFFLOAD AND LOAD, PROCEED TO IKAGENG SECTION, OFFLOAD AND LOAD, PROCEED TO EXTENTION 6, OFFLOAD AND LOAD ALL THE WAY, PROCEED TO EXTENTION 5, OFFLOAD AND LOAD.

RETURN ROUTE, FROM EXTENTION 5 TO DENNEBOOOM, FROM EXTENTION FIVE LOAD, RETURN USING THE SAME ROUTE, LOADING AND OFFLOADNG ALL THE WAY.

7.1.1.1 DENNEBOOM STATION MAIN TAXI RANK (Origin), Pretorius & Van Der Waldt (Pretorius & Van Der Waldt) (Destination) - GPTSH(MALLDTA)2002(1001MY1000L800056748)FROM DENNEBOOM STATION MAIN TAXI RANK, LOAD, TURN LEFT INTO MASAKHANE ROAD, PROCEED STRAIGHT INTO WATLOO ROAD, TURN RIGHT INTO PRETORIA STREET, PROCEED TO SILVERTON, OFFLOAD AND LOAD, PROCEED STRAIGHT INTO CHURCH STREET, OFFLOAD AND LOAD, PROCEED AND TURN RIGHT INTO VAN DER WALT STREET, OFFLOAD AND LOAD.

RETURN ROUTE:

FROM PRETORIA VAN DER WALT STREET INFORMAL TAXI, LOAD, TURN RIGHT INTO BOOM STREET, TURN RIGHT INTO PRINSLOO STREET, PROCEED AND TURN LEFT INTO CHURCH STREET,...PROCEED USING THE SAME ROUTE BACK TO DENNEBOOM STATION MAIN TAXI RANK.

7.1.1.1 DENNEBOOM STATION MAIN TAXI RANK (Origin), BELLE OMBRE MAIN TAXI RANK (Destination) -GPTSH(MALLDTA)2001.A1(1001MY1001R900056746)FROM DENNEBOOM STATION MAIN TAXI RANK, LOAD, TURN LEFT INTO TSAMAYA ROAD, PROCEED INTO STORMVOEL ROAD, PROCEED TO WATLOO STATION, OFFLOAD AND LOAD, PROCEED TO EERSTERUS STATION, OFFLOAD AND LOAD, PROCEED TO EASTLY SHOPPING CENTER, OFFLOAD AND LOAD, PROCEED AND TURN LEFT INTO C.R SWART AVENUE, PROCEED INTO MICHEAL BRINK STREET, PROCEED TO VILLERIA, DROP OFF AN DLOAD, PROCEED TO GEZINA, DROP OFF AND LOAD, PROCEED AND TURN LEFT INTO HF VERWOERD 9TH AVENUE, DROP OFF AND LOAD, TURN RIGHT INTO DOCTOR SAVAGE ROAD, PROCEED TO HF VERWOERD HOSPITAL, DROP OFF AND LOAD, PROCEED AND TURN RIGHT INTO BLOED STREET, PROCEED TO PRINSLOO TAXI RANK, OFFLOA, PROCEED AND TURN RIGHT INTO JERUSALEM STREET, PROCEED AND TURN RIGHT INTO BOOM STREET, OFFLOAD, PROCEED TO MARABASTAD/BELLE OMBRE MAIN TAXI RANK, OFFLOAD AND LOAD,

RETURN ROUTE:

FROM MARABASTAD/BELLE OMBRE MAIN TAXI RANK, LOAD, TURN LEFT INTO BOOM STREET, TURN LEFT INTO VOORTEKKER ROAD, PROCEED AND TURN RIGHT INTO FREDERIKA STREET, OFFLOAD AND LOAD, TURN RIGHT INTO FRATES STRET, PROCEED AND TURN LEFT INTO MICHAEL BRINK STREET, OFFLOAD AND LOAD,...CONTINUE USING SAME ROUTE AS TAKEN WHEN COMING TO BELLE OMBRE, ALL THE WAY BACK TO DENNEBOOM STATIO MAIN TAXI RANK.

7.1.1.1 DENNEBOOM STATION MAIN TAXI RANK (Origin), BRONKHORSPRUIT MAIN TAXI RANK (Destination) -GPTSH(MALLDTA)2010.INP(1001MY10020800056761)FROM DENNEBOOM STATION MAIN TAXI RANK, LOAD, TURN LEFT INTO MASAKHANE ROAD, PROCEED STRAIGHT INTO WATLOO ROAD, TURN LEFT INTO CHURCH STREET, PROCEED SILVERTON, PROCEED INTO PRETORIA STREET, LOAD, PROCEED AND TURN LEFT INTO KRUGER STREET, PROCEED AND TURN RIGHT INTO BRONKHOSPRUIT MAIN TAXI RANK, OFFLAOD AND LOAD,

RETURN USING THE SAME ROUTE.

- 7.1.1.1 Eerste Fabrieke (Eerste Fabrieke Station) (Origin), NELLMAPIUS MAIN TAXI RANK (Destination) -GPTSH(MALLDTA)2116(1000PP1001Q900195635)EERSTE FABRIEKE TAXI RANK TO LUSAKA VIA NELLMAPUIS From Eerste Fabrieke Taxi rank proceed turn left into Alwyn Street load and offload proceed into Traffic circle load and offload turn left into Hanstrydom road load and offload proceed turn right into Hatherley road load and offload proceed into Hatherley Cemetry and surrounding sections (Areas) load and offload turn and return back to Hanstrydom turn right proceed load and offload proceed turn right into Mohwelere Street load and offload proceed turn right to Hanstrydom proceed load and offload into Mahube Valley Maxcity proceed to StoffelPark load and offload return using the same route to Eerste Fabrieke Station.
- 7.1.1.1 DENNEBOOM STATION MAIN TAXI RANK (Origin), CENTURION CBD MAIN TAXI RANK (Destination) -GPTSH(MALLDTA)2117(1001MY1001U900195637)From DenneboomTaxi rank turn left into Tsamaya Road proceed at Masakhane Bridge ¡V turn left into Watloo road proceed and join Watermeyer road, turn right into N4 highway proceed and turn left into N1 Johannesburg highway iV proceed until John Vorster Drive offramp iV proceed until Lenchen Avenue North iV turn right and turn left into Centurion Taxi Rank and return (Back to Denneboom) turn into South street and turn left into Hendrick Verwoed (R25)street change into John Vorster drive Witbank and proceed / turn left into Watermeyer road iV change into Watloo road and turn left into Zasm road into Denneboom Taxi Rank. ALTENATIVE ROAD FROM DENNEBOOM TO CENTURION TAXI RANK fæ From Denneboom Taxi rank turn left to Tsamaya road, proceed straight to Sternvoort Road ¡V turn left into Petrolium road, proceed, turn right to Watloo Road, turn left into Pretoria Road proceed and turn right into Hans Strydjom road jV proceed straight and join Delmas road join Littleton road iV turn right into Centurion Taxi rank iV offload and load turn right into Botha street, again go back to Denneboom Taxi Rank in Mamelodi using the same route. ALTENATIVE ROAD FROM CENTURION TO DENNEBOOM TAXI RANK fæ Turn left into Botha Ave, proceed turn right into M10, left into Sunderland Ridge, proceed to M10 Garsfontein, proceed pass R21, proceed pass M29 proceed pass M57, proceed pass M50 Delmas Road, proceed pass M33 into Lynwood Ridge, proceed pass M30 into Menlyn proceed pass Gildah Street proceed pass S. T. Barnard Road proceed pass M11 Atterbury Road proceed pass M6 Onbekend Road, proceed pass Silverlake, proceed to Circle pass over N4 Witbank Highway turn into Pretoria Road, proceed turn left into Simon Vermoeten Road iV proceed into Watlooo Road and turn

1)	AOGPGP0120835	2) SHADRACK NGOBENI 720426560408	33) STAND NO 181	2- BLOCK HH, SOSHANGUVE,
	6		TSHWANE, 01	52 Soshanguve Taxi Owners
			Association	-
4)	not available	New OL	5) 1 x 15 (Seating))
6)			Gazette Number:	GPGTSHW816 (13 Dec 2016)

into right into Tsamaya Road into Denneboom Taxi Rank.

7.1.) Proposed List of Routes

- 7.1.1.) Minibus taxi-type service
- 7.1.1.1. SOSHANGUVE TRANSFER TEMPORARY TAXI RANK (Origin), WINTERVELD CHECKERS SHOPPING CENTRE (Destination) - GPTSHSOTOA3602(10010M12056F00052053)FROM SOSHANGUVE TRANSFER TEMPORARY TAXI RANK, LOAD, PROCEED STRAIGHT INTO COMMISSIONER STREET, OFFLOAD AND LOAD, PROCEED TO WALTER, OFFLOAD AND LOAD,PROCEED ALONG BLOCK E AND LEWATE POLICE STATION, OFFLOAD AND LOAD, PROCEED TO MAGATOE, OFFLOAD AND LOAD, PROCEED INTO CHECKERS SHOPPING CENTRE, OFFLOAD AND LOAD.

RETURN BACK USING THE SAME ROUTE.

- 7.1.1.2. SOSHANGUVE RIETGAT MAIN TAXI RANK (Origin), ALL LOCAL OPERATIONS (Destination) -GPTSH(SOTOA)3608(1001OK1001UN00055571)FROM ALL SECTIONS OF SOSHNGUVE i.e. BLOCKS AA, BB, CC, DD, FF, GG, HH, JJ, KK, MM, NN, SS, TT, XX, UU, YY, WW, F, G, L, M, N, P, R, S, T, U, V, W, X, Y AND EXTENSIONS 1 – 13 AND ALL FUTURE EXTENSIONS AND RETURN.
- 7.1.1.3. SOSHANGUVE RIETGAT MAIN TAXI RANK (Origin), PRETORIA BLOED STREET MAIN TAXI RANK (Destination) -GPTSHSOTOA3601A2(1000MW1001MX00051948)ALTERNATIVE ROUTE A2: FROM SOSHANGUVE RIETGAT MAIN TAXI RANK, LOAD, TURN RIGHT INTO BUITEKANT STREET, PROCEED AND PASS COMMISSIONER STREET. PROCEED ALONG SIDE BLOCK M. OFFLOAD AND LOAD. TURN RIGHT INTO RUTH FIRST, OFFLOAD AND LOAD, TURN LEFT INTO M17 CENTRAL HOUSE ROAD, OFF LOAD AND LOAD, PROCEEDAND TURN LEFT INTO M20 BETWEEN EXT.8 AND 3, PROCEED AND TURN RIGHT INTO M20, BETWEEN EXT.4.5, AND 9, PROCEED STRAIGHT INTO ROSSLYN, PASS R566 INTO DOREEN STREET, OFFLOAD AND LOAD, TURN LEFT INTO FIRST ROAD, TURN RIGHT INTO HENDRICH STREET, PROCEED AND ENTER WONERPARK SHOPPING COMPLEX, OFFLOAD AND LOAD, TURN LEFT INTO HENDRICH STREET, PROCEED AND TURN LEFT INTO R513, PROCEED STRAIGHT INTO PRETORIA NORTH, OFFLOAD AND LOAD, TURN LEFT DAN DE WIT NEL, OFFLOAD AND LOAD, TURN RIGHT INTO GERT MARITZ STREET, LOAD AND OFFLOAD, TURN LEFT INTO EMILY HOPHOUSE STREET, TURN RIGHT PRETORIA NORTH SHOPRITE CHECKERS TEMPORARY ALLOCATED TAXI RANK, OFFLOAD AND LOAD, TURN LEFT INTO FERT MARITZ STREET, TURN RIGHT INTO KOOS DE LA REY STREET, OFFLOAD AND LOAD, TURN LEFT INTO RACHEL DE BEER, PROCEED STRAIGHT INTO WONDERBOOM INFORMAL TAXI RANK, DROP OFF AND LOAD, PROCEED INTO PAUL KRUGER STREET, TURN LEFT INTO BOOM STREET, OFFLOAD ONLY, TURN RIGHT INTO ADRIES STREET, OFFLOAD ONLY, LEFT INTO VERMUELEN, OFFFLOAD ONLY, TURN LEFT INTO VAN DER WALT STREET, OFFLOAD ONLY, TURN RIGHT INTO BOOM STREET, OFFLOAD ONLY, TURN RIGHT INTO BLOED STREET, PROCEED AND TURN RIGHT INTO BLOED STREET TAXI RANK, OFFLOAD AND LOAD,

RETURN ROUTE:

FROM BLOED STREET MAIN TAXI RANK, LOAD, TURN RIGHT INTO BLOED STREET, TURN RIGHT INTO PAUL KRUGER STREET, PROCEED ON SAME ROUTE AS TAKEN WHEN COMING, UP UNTIL SOSHANGUVE REITGAT MAIN TAXI RANK.

7.1.1.4. SOSHANGUVE RIETGAT MAIN TAXI RANK (Origin), WONDERPARK SHOPPING COMPLEX TAXI RANK (Destination) - GPTSH(SOTOA)3607.A1(10010K1001UM00055570)FROM SOSHANGUVE RIETGAT MAIN TAXI RANK, LOAD, TURN RIGHT INTO BUITEKANT STREET, PROCEED AND PASS COMMISSIONER STREET, PROCEED ALONG SIDE BLOCK M, OFFLOAD AND LOAD, PROCEED STAIGHT BETWENN BLOCK UU AND WW, OFFLOAD AND LOAD. TURN LEFT INTO M20, TURN RIGHT INTO BLOCK XX, PROCEED INTO BLOCK XX INFORMAL TAXI RANK, LOAD AND OFFLOAD, PROCEED AND TURN LEFT INTO M20, TURN LEFT INTO M20 BETWEEN EXT.4,5, AND 9, PROCEED STRAIGHT INTO TURN RIGHT INTO PIET PRETORIUS STREET, TURN RIGHT INTO ROSSLYN TAXI RANK, LOAD AND OFFLOAD, PROCEED AND TURN RIGHT INTO PIET PRETORIUS STREET, TURN LEFT INTO R566, TURN RIGHT INTO DOREEN STREET, OFFLOAD AND LOAD, TURN LEFT INTO FIRST ROAD, TURN RIGHT INTO HENDRICH STREET, PROCEED AND ENTER WONERPARK SHOPPING COMPLEX INFORMAL TAXI RANK. OFFLOAD AND LOAD.

RETURN USING SAME ROUTE

7.1.1.5. SOSHANGUVE RIETGAT MAIN TAXI RANK (Origin), PRETORIA BLOED STREET MAIN TAXI RANK (Destination) -GPTSHSOTOA3601A3(1000MW1001MX00051947)ALTERNATIVE ROUTE: A3 FROM SOSHANGUVE RIETGAT MAIN TAXI RANK, LOAD, TURN RIGHT INTO BUITEKANT STREET, PROCEED AND PASS COMMISSIONER STREET, TURN RIGHT INTO RUTH FIRST STREET, OFFLOAD AND LOAD, TURN LEFT INTO M17, OFFLOAD AND LOAD, PROCEED AND TURN LEFT INTO M20, PROCEED TO BLOCK XX, LOAD AND OFFLOAD, AND TURN LEFT INTO R80, PROCEED AND TURN LEFT INTO BREMMER STREET, OFFLOAD ONLY, TURN LEFT INTO WILHELEM STREET, OFFLOAD ONLY, TURN LEFT INTO CLEREMONT STREET, OFFLOAD ONLY, TURN RIGHT INTO MOET STREET, OFFLOAD, TURN RIGHT INTO D.F MALAN STREET, OFFLOAD, TURN LEFT INTO BOOM STREET, OFFLOAD AND LOAD, PROCEED AND TURN RIGHT INTO BLOE STREET, PROCEED AND TURN RIGHT INTO BLOED STREET MAIN TAXI RANK, OFFLOAD AND LOAD.

RETURN ROUTE:

FORM PRETORIA BLOED STREET MAIN TAXI RANK, LOAD, TURN RIGHT INTO BLOED STREET, TURN RIGHT INTO D.F MALAN STREET,.....PROCEED ON THE SOME ROUTE AS TAKEN WHEN COMING, UP UNTIL SOSHANGUVE REITGAT MAIN TAXI RANK,

7.1.1.6. SOSHANGUVE RIETGAT MAIN TAXI RANK (Origin), PRETORIA BLOED STREET MAIN TAXI RANK (Destination) -GPTSHSOTOA3601A1(1000MW1001MX00051946)ALTERNATIVE ROUTE:A1 FROM MABOPANE STATION REITGART TAXI RANK, LOAD, TURN LEFT INTO BUITEKANT STREET, TURN RIGHT INTO MASHAMAITE FOURWAY STOP, PROCEED TO BLOCK BB AND FF, LOAD AND OFFLOAD, PROCEED TO BLOCK KK, LOAD AND OFFLOAD, TURN LEFT INTO SOUTPAN ROAD,LOAD AND OFFLOAD, PROCEED AND TURN RIGHT INTO SOSHANGUVE BLOCK T, LOAD AND OFFLOAD, PROCEED TO BLOCK V, LOAD AND OFFLOAD, TURN RIGHT INTO LUCAS MANGOPE HIGHWAY, TURN LEFT INTO BLOCK W AND BLOCK P, LOAD AND OFFLOAD, TURN RIGHT BETWEEN BLOCK R, LOAD AND OFFLOAD, PROCEED TO BLOCK Y AND BLOCK P, LOAD AND OFFLOAD, TURN RIGHT BETWEEN BLOCK MM AND BLOCK P, LOAD AND OFFLOAD, TURN LEFT INTO M35 (SOUTPAN ROAD), LOAD AND OFFLOAD, PROCEED AND TURN LEFT INTO R566, LOAD AND OFFLOAD, TURN RIGHT INTO LAVENDER STREET, LOAD AND OFFLOAD, TURN LEFT INTO VOORTREKKER STREET, LOAD AND OFFLOAD, TURN RIGHT INTO DOCTOR SAVAGE ROAD, OFFLOAD AND LOAD, TURN RIGHT INTO PRETORIA BLOED STREET MAIN TAXI RANK. LOAD AND OFFLOAD.

RETURN ROUTE

FROM BLOED STREET MAIN TAXI RANK. LOAD, TURN RIGHT INTO BLOED STREET, TURN RIGHT INTO VAN DER WALT STREET, TURN RIGHT INTO BOOM STREET, TURN LEFT INTO DOCTOR SAVAGE STREET, CONTINUE ON SAME ROUTE AS TAKEN WHEN COMING LOADING AND OFFLOADING FROM THIS POINT.

7.1.1.7. SOSHANGUVE RIETGAT MAIN TAXI RANK (Origin), GA-RANKUWA GEORGE MUKHARI HOSPITAL TAXI RANK (Destination) - GPTSHSOTOA3604(1000MW1000MP00051942)FROM SOSHANGUVE TRANSFER TAXI RANK, LOAD, TURN RIGHT INTO BUITEKANT STREET,TURN RIGHT INTO RUTH FIRST STREET, LEFT INTO M17, PROCEED STRAIGHT BETWEEN BLOCK TT AND EXT 1, PASS M20, PROCEED STRAIGHT BETWEEN EXT 8 AND 11, AND FUTURE EXT 15, OFFLOAD AND LOAD ALL THE WAY, TURN RIGHT INTO GA-RANKUWA/ GEORGE MUKHARI HOSPITAL TAXI RANK, OFFLOAD AND LOAD.

RETURN BACK THE SAME ROUTE ... UP UNTIL SOSHANGUVE RIETGAT MAIN TAXI RANK.

7.1.1.8. SOSHANGUVE RIETGAT MAIN TAXI RANK (Origin), PRETORIA BLOED STREET MAIN TAXI RANK (Destination) -GPTSHSOTOA3601A4(1000MW1001MX00051945)FROM SOSHANGUVE REIGART MAIN TAXI RANK, LOAD, TURN LEFT INTO BUITEKANT STREET, PROCEED TO BLOCK BB, OFF LOAD AND LOAD, PROCEED TO BLOCK FF, LOAD AND OFF LOAD, PROCEED TO BLOCK NN, OFFLOAD AND LOAD, PROCEED TO BLOCK GG AND LL, OFFLOAD AND LOAD, PROCEED AND PASS MANGOPE HIGHWAY, PROCEED TO BLOCK JJ AND HH, LOAD AND OFFLOAD, PROCEED STRAIGHT BETWEEN APLA AND BLOCK HH, OFFLOAD AND LOAD, PROCEED STRAIGHT ALONGSIDE BLOCK HH AND ACA JOE, OFFLOAD AND LOAD, PROCEED TO KOPANONG POLICE STATION, OFFLOAD AND LOAD, PROCEED STRAIGHT ALONG BLOCK GG, OFFLOAD AND LOAD, PROCEED ALONG BLOCK FF, OFFLOAD AND LOAD, PROCEED ALONG BLOCK BB AND BLOCK DD, OFFLOAD AND LOAD, PROCEED STRAIGHT BETWEEN BLOCK AA AND CC, OFFLOAD AND LOAD, PROCEED TO BLOCK G AND F, OFFLOAD AND LOAD, PROCEED BETWEEN BLOCK F ND H, OFFLOAD AND LOAD, TURN LEFT INTO TOTAL GARAGE, OFF LOAD AND LOAD, TURN LEFT INTO COMMISSIONER STREET, OFFLOAD AND LOAD, PROCEED TO TRANSFER TAXI RANK, OFFLOAD AND LOAD, TURN RIGHT INTO R80, PROCEED AND PASS WONDERPARK SHOPPING COMPLEX, PROCEED AND TURN RIGHT INTO D.F MALAN ROAD, LOAD AND OFFLOD, TURN LEFT INTO BOOM STREET, LOAD AND OFFLOAD, PROCEED AND TURN RIGHT INTO SCHUBBART STREET, LOAD AND OFFLOAD, TURN LEFT INTO VERMUELEN STREET, OFFLOAD AND LOAD, PROCEED STRAIGHT AND TURN LEFT INTO BEATRICE STREET, OFFLOAD AND LOAD, TURN LEFT INTO SOUTSPANBERG ROAD, OFFLOAD AND LOAD, PROCEED INTO DR SALVAGE ROAD, TURN RIGHT INTO BLOED STREET, PROCEED AND TURN RIGHT INTO PRETORIA BLOED STREET MAIN TAXI RANK OFF LOAD AND LOAD.

RETURN ROUTE:

FROM PRETORIA BLOED STREETMAIN TAXI RANK, LOAD, TURN RIGHT INTO BLOED STREET, PROCEED AND TURN RIGHT INTO DF MALAN DRIVE, PROCEED ON SAME ROUTE AS TAKEN WHEN COMING, UP TO RIETGAT TAXI RANK.

7.1.1.9. SOSHANGUVE RIETGAT MAIN TAXI RANK (Origin), GA-RANKUWA GEORGE MUKHARI HOSPITAL TAXI RANK (Destination) - GPTSHSOTOA3603(1000MW1000MP00051941)FROM SOSHANGUVE TRANSFER TAXI RANK, LOAD, PROCEED INTO COMMISSIONER STREET, PASS BUITEKANT STREET, PROCEED AND TURN LEFT AT WALTER'S GARAGE, LOAD AND OFFLOAD ALL THE WAY, TURN LEFT INTO LOVEDAY STREET, TURN RIGHT IN BETWEEN BLOCK C AND UX, PROCEED AND TURN LEFT INTO LUCAS MANGOPE HIGHWAY, PROCEED STRAIGHT INTO ZONE 16, PROCEED AND TURN LEFT INTO ZONE 1, TURN LEFT INTO GA-RANKUWA GEORGE MUKHARI HOSPITAL TAXI RANK, OFFLOAD AND LOAD.

RETURN BACK USING THE SAME ROUTE.....UP UNTIL SOSHANGUVE TRANSFER TEMPORARY TAXI RANK.

7.1.1.1 SOSHANGUVE RIETGAT MAIN TAXI RANK (Origin), PRETORIA BLOED STREET MAIN TAXI RANK (Destination) -GPTSHSOTOA3601(1000MW1001FJ00051943)FROM SOSHANGUVE RIETGART MAIN TAXI RANK, LOAD, TURN RIGHT INTO BUITEKANT STREET, PROCEED AND TURN LEFT INTO COMMISSIONER STREET, LOAD, PROCEED INTO R80, PROCEED AND WONDERPARK SHOPPING COMPLEX, PROCEED AND TURN RIGHT INTO D.F MALAN ROAD, LOAD AND OFFLOD, TURN LEFT INTO BOOM STREET, LOAD AND OFFLOAD, PROCEED AND TURN RIGHT INTO SCHUBBART STREET, LOAD AND OFFLOAD, TURN LEFT INTO VERMUELEN STREET, OFFLOAD AND LOAD, TURN LEFT INTO DU TOIT STREET, OFFLOAD AND LOAD, TURN RIGHT INTO BLOED STREET MAIN TAXI RANK. DROP OFF AND LOAD.

RETURN ROUTE

FROM PRETORIA BLOED STREET MAIN TAXI RANK, LOAD, TURN RIGHT INTO BLOED STREET, RIGHT INTO D.F. MALAN, PROCEED ON THE SAME ROUTE AS TAKEN ON FORWARD JOURNEY.

1) AOGPGP012083	5 2) SHADRACK NGOBENI 72042656040	833) STAND NO 1812- BLOCK HH, SOSHANGUVE,	
9		TSHWANE, 0152 Soshanguve Taxi Owners	
		Association	
not available	New OL	5) 1 x 15 (Seating)	
6)		Gazette Number: GPGTSHW816 (13 Dec 2016)	

6)

7.1.) Proposed List of Routes

- 7.1.1.) Minibus taxi-type service
- 7.1.1.1. SOSHANGUVE RIETGAT MAIN TAXI RANK (Origin), PRETORIA BLOED STREET MAIN TAXI RANK (Destination) -GPTSHSOTOA3601(1000MW1001FJ00051943)FROM SOSHANGUVE RIETGART MAIN TAXI RANK, LOAD, TURN RIGHT INTO BUITEKANT STREET, PROCEED AND TURN LEFT INTO COMMISSIONER STREET, LOAD, PROCEED INTO R80, PROCEED AND WONDERPARK SHOPPING COMPLEX, PROCEED AND TURN RIGHT INTO D.F MALAN ROAD, LOAD AND OFFLOD, TURN LEFT INTO BOOM STREET, LOAD AND OFFLOAD, PROCEED AND TURN RIGHT INTO SCHUBBART STREET, LOAD AND OFFLOAD, TURN LEFT INTO VERMUELEN STREET, OFFLOAD AND LOAD, TURN LEFT INTO DU TOIT STREET, OFFLOAD AND LOAD, TURN RIGHT INTO BLOED STREET MAIN TAXI RANK. DROP OFF AND LOAD.

RETURN ROUTE FROM PRETORIA BLOED STREET MAIN TAXI RANK, LOAD, TURN RIGHT INTO BLOED STREET, RIGHT INTO D.F. MALAN, PROCEED ON THE SAME ROUTE AS TAKEN ON FORWARD JOURNEY.

7.1.1.2. SOSHANGUVE RIETGAT MAIN TAXI RANK (Origin), GA-RANKUWA GEORGE MUKHARI HOSPITAL TAXI RANK (Destination) - GPTSHSOTOA3603(1000MW1000MP00051941)FROM SOSHANGUVE TRANSFER TAXI RANK, LOAD, PROCEED INTO COMMISSIONER STREET, PASS BUITEKANT STREET, PROCEED AND TURN LEFT AT WALTER'S GARAGE, LOAD AND OFFLOAD ALL THE WAY, TURN LEFT INTO LOVEDAY STREET, TURN RIGHT IN BETWEEN BLOCK C AND UX, PROCEED AND TURN LEFT INTO LUCAS MANGOPE HIGHWAY, PROCEED STRAIGHT INTO ZONE 16, PROCEED AND TURN LEFT INTO ZONE 1, TURN LEFT INTO GA-RANKUWA GEORGE MUKHARI HOSPITAL TAXI RANK, OFFLOAD AND LOAD.

RETURN BACK USING THE SAME ROUTE.....UP UNTIL SOSHANGUVE TRANSFER TEMPORARY TAXI RANK.

7.1.1.3. SOSHANGUVE RIETGAT MAIN TAXI RANK (Origin), PRETORIA BLOED STREET MAIN TAXI RANK (Destination) GPTSHSOTOA3601A4(1000MW1001MX00051945)FROM SOSHANGUVE REIGART MAIN TAXI RANK, LOAD, TURN LEFT INTO BUITEKANT STREET, PROCEED TO BLOCK BB, OFF LOAD AND LOAD, PROCEED TO BLOCK FF, LOAD AND OFF LOAD, PROCEED TO BLOCK NN, OFFLOAD AND LOAD, PROCEED TO BLOCK GG AND LL, OFFLOAD AND LOAD, PROCEED AND PASS MANGOPE HIGHWAY, PROCEED TO BLOCK JJ AND HH, LOAD AND OFFLOAD, PROCEED STRAIGHT BETWEEN APLA AND BLOCK HH, OFFLOAD AND LOAD, PROCEED STRAIGHT ALONGSIDE BLOCK HH AND ACA JOE, OFFLOAD AND LOAD, PROCEED TO KOPANONG POLICE STATION, OFFLOAD AND LOAD, PROCEED STRAIGHT ALONG BLOCK GG, OFFLOAD AND LOAD, PROCEED ALONG BLOCK FF, OFFLOAD AND LOAD, PROCEED ALONG BLOCK BB AND BLOCK DD, OFFLOAD AND LOAD, PROCEED STRAIGHT BETWEEN BLOCK AA AND CC, OFFLOAD AND LOAD, PROCEED TO BLOCK G AND F, OFFLOAD AND LOAD, PROCEED BETWEEN BLOCK F ND H, OFFLOAD AND LOAD, TURN LEFT INTO TOTAL GARAGE, OFF LOAD AND LOAD, TURN LEFT INTO COMMISSIONER STREET, OFFLOAD AND LOAD, PROCEED TO TRANSFER TAXI RANK, OFFLOAD AND LOAD, TURN RIGHT INTO R80, PROCEED AND PASS WONDERPARK SHOPPING COMPLEX, PROCEED AND TURN RIGHT INTO D.F MALAN ROAD, LOAD AND OFFLOD, TURN LEFT INTO BOOM STREET, LOAD AND OFFLOAD, PROCEED AND TURN RIGHT INTO SCHUBBART STREET, LOAD AND OFFLOAD, TURN LEFT INTO VERMUELEN STREET, OFFLOAD AND LOAD, PROCEED STRAIGHT AND TURN LEFT INTO BEATRICE STREET, OFFLOAD AND LOAD, TURN LEFT INTO SOUTSPANBERG ROAD, OFFLOAD AND LOAD, PROCEED INTO DR SALVAGE ROAD, TURN RIGHT INTO BLOED STREET, PROCEED AND TURN RIGHT INTO PRETORIA BLOED STREET MAIN TAXI RANK OFF LOAD AND LOAD.

RETURN ROUTE:

FROM PRETORIA BLOED STREETMAIN TAXI RANK, LOAD, TURN RIGHT INTO BLOED STREET, PROCEED AND TURN RIGHT INTO DF MALAN DRIVE, PROCEED ON SAME ROUTE AS TAKEN WHEN COMING, UP TO RIETGAT TAXI RANK.

7.1.1.4. SOSHANGUVE RIETGAT MAIN TAXI RANK (Origin), GA-RANKUWA GEORGE MUKHARI HOSPITAL TAXI RANK (Destination) - GPTSHSOTOA3604(1000MW1000MP00051942)FROM SOSHANGUVE TRANSFER TAXI RANK, LOAD, TURN RIGHT INTO BUITEKANT STREET,TURN RIGHT INTO RUTH FIRST STREET, LEFT INTO M17, PROCEED STRAIGHT BETWEEN BLOCK TT AND EXT 1, PASS M20, PROCEED STRAIGHT BETWEEN EXT 8 AND 11, AND FUTURE EXT 15, OFFLOAD AND LOAD ALL THE WAY, TURN RIGHT INTO GA-RANKUWA/ GEORGE MUKHARI HOSPITAL TAXI RANK, OFFLOAD AND LOAD.

RETURN BACK THE SAME ROUTE ... UP UNTIL SOSHANGUVE RIETGAT MAIN TAXI RANK.

7.1.1.5. SOSHANGUVE RIETGAT MAIN TAXI RANK (Origin), PRETORIA BLOED STREET MAIN TAXI RANK (Destination) -GPTSHSOTOA3601A1(1000MW1001MX00051946)ALTERNATIVE ROUTE:A1 FROM MABOPANE STATION REITGART TAXI RANK, LOAD, TURN LEFT INTO BUITEKANT STREET, TURN RIGHT INTO MASHAMAITE FOURWAY STOP, PROCEED TO BLOCK BB AND FF, LOAD AND OFFLOAD, PROCEED TO BLOCK KK, LOAD AND OFFLOAD, TURN LEFT INTO SOUTPAN ROAD,LOAD AND OFFLOAD, PROCEED AND TURN RIGHT INTO SOSHANGUVE BLOCK T, LOAD AND OFFLOAD, PROCEED TO BLOCK V, LOAD AND OFFLOAD, TURN RIGHT INTO LUCAS MANGOPE HIGHWAY, TURN LEFT INTO BLOCK W AND BLOCK P, LOAD AND OFFLOAD, TURN RIGHT BETWEEN BLOCK R, LOAD AND OFFLOAD, PROCEED TO BLOCK Y AND BLOCK P, LOAD AND OFFLOAD, TURN RIGHT BETWEEN BLOCK MM AND BLOCK P, LOAD AND OFFLOAD, TURN LEFT INTO M35 (SOUTPAN ROAD), LOAD AND OFFLOAD, PROCEED AND TURN LEFT INTO R566, LOAD AND OFFLOAD, TURN RIGHT INTO LAVENDER STREET, LOAD AND OFFLOAD, TURN LEFT INTO VOORTREKKER STREET, LOAD AND OFFLOAD, TURN RIGHT INTO DOCTOR SAVAGE ROAD, OFFLOAD AND LOAD, TURN RIGHT INTO PRETORIA BLOED STREET MAIN TAXI RANK. LOAD AND OFFLOAD.

RETURN ROUTE

FROM BLOED STREET MAIN TAXI RANK. LOAD, TURN RIGHT INTO BLOED STREET, TURN RIGHT INTO VAN DER WALT STREET, TURN RIGHT INTO BOOM STREET, TURN LEFT INTO DOCTOR SAVAGE STREET, CONTINUE ON SAME ROUTE AS TAKEN WHEN COMING LOADING AND OFFLOADING FROM THIS POINT.

7.1.1.6. SOSHANGUVE RIETGAT MAIN TAXI RANK (Origin), PRETORIA BLOED STREET MAIN TAXI RANK (Destination) -GPTSHSOTOA3601A3(1000MW1001MX00051947)ALTERNATIVE ROUTE: A3 FROM SOSHANGUVE RIETGAT MAIN TAXI RANK, LOAD, TURN RIGHT INTO BUITEKANT STREET, PROCEED AND PASS COMMISSIONER STREET, TURN RIGHT INTO RUTH FIRST STREET, OFFLOAD AND LOAD, TURN LEFT INTO M17, OFFLOAD AND LOAD, PROCEED AND TURN LEFT INTO M20, PROCEED TO BLOCK XX, LOAD AND OFFLOAD, AND TURN LEFT INTO R80, PROCEED AND TURN LEFT INTO BREMMER STREET, OFFLOAD ONLY, TURN LEFT INTO WILHELEM STREET, OFFLOAD ONLY, TURN LEFT INTO CLEREMONT STREET, OFFLOAD ONLY, TURN RIGHT INTO MOET STREET, OFFLOAD, TURN RIGHT INTO D.F MALAN STREET, OFFLOAD, TURN LEFT INTO BOOM STREET, OFFLOAD AND LOAD, PROCEED AND TURN RIGHT INTO BLOE STREET, PROCEED AND TURN RIGHT INTO BLOED STREET MAIN TAXI RANK, OFFLOAD AND LOAD.

RETURN ROUTE:

FORM PRETORIA BLOED STREET MAIN TAXI RANK, LOAD, TURN RIGHT INTO BLOED STREET, TURN RIGHT INTO D.F MALAN STREET,.....PROCEED ON THE SOME ROUTE AS TAKEN WHEN COMING, UP UNTIL SOSHANGUVE REITGAT MAIN TAXI RANK,

7.1.1.7. SOSHANGUVE RIETGAT MAIN TAXI RANK (Origin), PRETORIA BLOED STREET MAIN TAXI RANK (Destination) -GPTSHSOTOA3601A2(1000MW1001MX00051948)ALTERNATIVE ROUTE A2: FROM SOSHANGUVE RIETGAT MAIN TAXI RANK, LOAD, TURN RIGHT INTO BUITEKANT STREET, PROCEED AND PASS COMMISSIONER STREET, PROCEED ALONG SIDE BLOCK M, OFFLOAD AND LOAD, TURN RIGHT INTO RUTH FIRST, OFFLOAD AND LOAD, TURN LEFT INTO M17 CENTRAL HOUSE ROAD, OFF LOAD AND LOAD, PROCEEDAND TURN LEFT INTO M20 BETWEEN EXT.8 AND 3, PROCEED AND TURN RIGHT INTO M20, BETWEEN EXT.4,5, AND 9, PROCEED STRAIGHT INTO ROSSLYN, PASS R566 INTO DOREEN STREET, OFFLOAD AND LOAD, TURN LEFT INTO FIRST ROAD, TURN RIGHT INTO HENDRICH STREET, PROCEED AND ENTER WONERPARK SHOPPING COMPLEX, OFFLOAD AND LOAD, TURN LEFT INTO HENDRICH STREET, PROCEED AND TURN LEFT INTO R513, PROCEED STRAIGHT INTO PRETORIA NORTH, OFFLOAD AND LOAD, TURN LEFT DAN DE WIT NEL, OFFLOAD AND LOAD, TURN RIGHT INTO GERT MARITZ STREET, LOAD AND OFFLOAD, TURN LEFT INTO EMILY HOPHOUSE STREET, TURN RIGHT PRETORIA NORTH SHOPRITE CHECKERS TEMPORARY ALLOCATED TAXI RANK, OFFLOAD AND LOAD, TURN LEFT INTO FERT MARITZ STREET, TURN RIGHT INTO KOOS DE LA REY STREET, OFFLOAD AND LOAD, TURN LEFT INTO RACHEL DE BEER, PROCEED STRAIGHT INTO WONDERBOOM INFORMAL TAXI RANK, DROP OFF AND LOAD, PROCEED INTO PAUL KRUGER STREET, TURN LEFT INTO BOOM STREET, OFFLOAD ONLY, TURN RIGHT INTO ADRIES STREET, OFFLOAD ONLY, LEFT INTO VERMUELEN, OFFFLOAD ONLY, TURN LEFT INTO VAN DER WALT STREET, OFFLOAD ONLY, TURN RIGHT

INTO BOOM STREET, OFFLOAD ONLY, TURN RIGHT INTO BLOED STREET, PROCEED AND TURN RIGHT INTO BLOED STREET TAXI RANK, OFFLOAD AND LOAD,

RETURN ROUTE:

FROM BLOED STREET MAIN TAXI RANK, LOAD, TURN RIGHT INTO BLOED STREET, TURN RIGHT INTO PAUL KRUGER STREET, PROCEED ON SAME ROUTE AS TAKEN WHEN COMING, UP UNTIL SOSHANGUVE REITGAT MAIN TAXI RANK.

- 7.1.1.8. SOSHANGUVE RIETGAT MAIN TAXI RANK (Origin), ALL LOCAL OPERATIONS (Destination) -GPTSH(SOTOA)3608(10010K1001UN00055571)FROM ALL SECTIONS OF SOSHNGUVE i.e. BLOCKS AA, BB, CC, DD, FF, GG, HH, JJ, KK, MM, NN, SS, TT, XX, UU, YY, WW, F, G, L, M, N, P, R, S, T, U, V, W, X, Y AND EXTENSIONS 1 – 13 AND ALL FUTURE EXTENSIONS AND RETURN.
- 7.1.1.9. SOSHANGUVE TRANSFER TEMPORARY TAXI RANK (Origin), WINTERVELD CHECKERS SHOPPING CENTRE (Destination) GPTSHSOTOA3602(10010M12056F00052053)FROM SOSHANGUVE TRANSFER TEMPORARY TAXI RANK, LOAD, PROCEED STRAIGHT INTO COMMISSIONER STREET, OFFLOAD AND LOAD, PROCEED TO WALTER, OFFLOAD AND LOAD,PROCEED ALONG BLOCK E AND LEWATE POLICE STATION, OFFLOAD AND LOAD, PROCEED TO MAGATOE, OFFLOAD AND LOAD, PROCEED INTO CHECKERS SHOPPING CENTRE, OFFLOAD AND LOAD.

RETURN BACK USING THE SAME ROUTE.

7.1.1.1 SOSHANGUVE RIETGAT MAIN TAXI RANK (Origin), WONDERPARK SHOPPING COMPLEX TAXI RANK (Destination) - GPTSH(SOTOA)3607.A1(10010K1001UM00055570)FROM SOSHANGUVE RIETGAT MAIN TAXI RANK, LOAD, TURN RIGHT INTO BUITEKANT STREET, PROCEED AND PASS COMMISSIONER STREET, PROCEED ALONG SIDE BLOCK M, OFFLOAD AND LOAD, PROCEED STAIGHT BETWENN BLOCK UU AND WW, OFFLOAD AND LOAD. TURN LEFT INTO M20, TURN RIGHT INTO BLOCK XX, PROCEED INTO BLOCK XX INFORMAL TAXI RANK, LOAD AND OFFLOAD, PROCEED AND TURN LEFT INTO M20, TURN LEFT INTO M20 BETWEEN EXT.4,5, AND 9, PROCEED STRAIGHT INTO TURN RIGHT INTO PIET PRETORIUS STREET, TURN RIGHT INTO ROSSLYN TAXI RANK, LOAD AND OFFLOAD, PROCEED AND TURN RIGHT INTO PIET PRETORIUS STREET, TURN LEFT INTO R566, TURN RIGHT INTO DOREEN STREET, OFFLOAD AND LOAD, TURN LEFT INTO FIRST ROAD, TURN RIGHT INTO HENDRICH STREET, PROCEED AND ENTER WONERPARK SHOPPING COMPLEX INFORMAL TAXI RANK. OFFLOAD AND LOAD.

RETURN USING SAME ROUTE

1) AOGPGP01208	36 2) ZOBAPHI SIKHAKHANE	E 6306275395088) P O BOX 172, DENNILTON, MPUMALANGA, 3839
5		SIMUNYE TAXI ASSOCIATION
not available	New OL	5) 1 x 15 (Seating)
6)		Gazette Number: GPGTSHW816 (13 Dec 2016)

7.1.) Proposed List of Routes

7.1.1.) Minibus taxi-type service

- 7.1.1.1. BELLE OMBRE MAIN TAXI RANK (Origin), Burgersfort Taxi Rank (Destination) -
 - GPTSH(SITA)3401(1001R95000ZA10120851)FROM BELLE OMBRE RANK LOAD, TURN RIGHT INTO SHUBART STREET, TURN LEFT INTO SCHOEMAN STREET AND JOIN N4, PROCEED STRAIGHTAND OFF RAMP IN MIDDLEBURG R35, TURN RIGHT INTO ROSENEKAL OFF LOAD, PROCEED STRAIGHT ON R555, TO STEEL POORT OFF LOAD, TURN RIGHT INTO R37, PROCEED STRAIGHT AND TURN LEFT INTO BURGERSFORT TAXI RANK DROP OFF AND LOAD AND RETURN BACK SAME ROUTE STRAIGHT INTO PRETORUIS STREET TURN LEFT INTO MANDELA STREET AND TURN RIGHT INTO SKINNER STREET , AND TURN RIGHT INTO ANDRIES STREET, TURN RIGHT INTO SCHEIDING STREET,AND TURN RIGHT INTO BOSMAN STREET, OFF LOAD AND TURN LEFT INTO PRETORIUS STREET, TURN RIGHT INTO POTGIETER STREET AND PROCEED STRAIGHT INTO POTGIETER STREET AND PROCEED STRAIGHT INTO BELLE OMBRE TAXI RANK
- 7.1.1.2. BELLE OMBRE MAIN TAXI RANK (Origin), Giyani Taxi Rank (Destination) -


GPTSH(SITA)3402(1001R95001EP10120852)FROM GIYANE TAXI RANK LOAD, TURN RIGHT INTO SHIRBART STREET, TURN LEFT INTO SCHOEMAN STREET, JOIN N1 NORTH, PROCEED STRAIGHT INTO BAKWENA PLAZA TOLL GATE, PROCEED STRAIGHT INTO CAROUSEL PLAZA, TURN LEFT INTO R101 IN VAN RENSBURG, PROCEED STRAIGHT INTO PHIPHIRUST, PROCEED ON N1 THROUGH PIETERSBURG, OFF RAMP INTO GROBLERS STREET TURN LEFT INTO MARKET STEET, JOIN N1 STREET TO MATOKS, OFF LOAD AT MASUBELELE TAXI RANK PROCEED STRAIGHT INTO RAMOKGOPA ROAD, OFF RAMP INTO MOEKETSI ROAD, JOIN R81, PROCEED STRAIGHT INTO GIYANE SHELL GARAGE AND PROCEED STRAIGHT INTO GIYANE TAXI RANK OFF LOAD AND LOAD AND RETURN BACK SAME ROUTE UNTIL N1, JOIN N2 NORTH PRETORIA STREET

AND TURN LEFT INTO NELSON MANDELA DRIVE, TURN RIGHT INTO SKINNER STREET, TURN LEFT INTO ANDRIES STREET, TURN RIGHT INTO SCHEIDING STREET, TURN RIGH INTO BOSMAN STREET OFF LOAD, TURN LEFT INTO PRETIORIUS STREET, TURN RIGHT INTO POTGIETER STREET, OFF LOAD AT BELLE OMBRE TAXI RANK.

- 7.1.1.3. PRETORIA BLOED STREET MAIN TAXI RANK (Origin), Marapyane (Dr J S Moroka Rural) (Destination) -GPTSH(SITA)3403(10010L8201M610120853)FROM PRETORIA BLOED WEST TAXI RANK LOAD, TURN LEFT INTO VAN DER WALT AND TURN RIGHT INTO BOOM STREET, TURN LEFT INTO DR SALVAGE, PROCEED STRAIGHT INTO SOUTPAN ROAD, TURN LEFT INTO C.R. SWART AVENUE, TURN RIGHT INTO STORMVOEL, TURN LEFT INTO N1 NORTH, OFF RAMP INTO PIENAARS RIVER TURN RIGHT INTO RUST DER VENTER, TURN LEFT INTO PANKOP VILLAGE, OFF LOAD, PROCEED STRAIGHT UNTIL PHAKE VILLAGE, OFF LOAD PROCEED STRAIGHT UNTIL MAMEHLAKE VILLAGE, OFF LOAD PROCEED STRAIGHT UNTIL NOKANENG VILLAGE OFF LOAD, PROCEED UNTIL SIABE VILLAGE OFF LOAD PROCEED STRAIGHT UNTIL NOKANENG VILLAGE OFF LOAD, PROCEED UNTIL SIABE VILLAGE OFF LOAD PROCEED STRAIGHT UNTIL PHAKE VINTUR RIGHT INTO MARAPIYANE TAXI RANK, OFF LOAD AND LAOD AND RETURN BACK THE SAME ROUT UNTIL PRINSLOO STREET. TURN RIGHT INTO BLOED STREET TURN RIGHT INTO RIET STREET, TURN RIGHTI INTO WALKER STREET TURN INTO SCHEIDING STREET AND PROCEED STRAIGHT INTO BOSMAN STREET OFF LOAD AND TURN LEFT INTO BLOED STREET PROCEED STRAIGHT AND TURN RIGHT INTO JERUSALEM STREET OFF LOAD AND TURN RIGHT INTO BOOM STRRET TURN LEFT INTO POTGIETER STREET, PROCEED INTO BELL OMBRE STREET OFF LOAD AND RETURN TO BOOM STREET TURN RIGHT INTO BLOEDWEST TAXI RANK.
- 7.1.1.4. BELLE OMBRE MAIN TAXI RANK (Origin), Hoedspruit (Drakensberg Rural) (Destination) -GPTSH(SITA)3302(1001R95209C510195973)FROM BELLE OMBRE TAXI RANK LOAD,TURN LEFT INTO BOOM STREET, PROCEED AND JOIN EDMOND STREET, TURN RIGHT INTO MANDELA DRIVE, TURN LEFT INTO SCHOEMAN STREET AD JOIN N14 HIGH WAY TOWARDS WITBANK AND TURN LEFT INTO BELLFAST AND RIHGT INTO DULLSTROOM ROAD AND PROCEED LYDENBURG, PROCEED TO OHRIGSTAD, PROCEED AND PASS THROUGH JG STRYDOM TUNNEL AND LEFT INTO TZANEEN ROAD, TURN LEFT INTO THE OAKS TAXI RANK FOOLOAD AND LOAD, RETURN THE SAME ROUTE UNTIL N4 AND JOIN PRETORIA STREET, TURN LEFT INTO PRISLOO STREET, TURN RIHGT NITO READ STREET, TURN RIGHT INTO WALKER STREET STREET THEN PROCEED INTO AND RIGHT INTO SCHEDING STREET, PROCEED INTO BOSMAN STREET, OFFLOAD AND TURN LEFT INTOBLOED STREET AND RIGHT INTO JERUSALEM STREET, OFFLOAD AND TURN RIGHT INTO BOOM STREET, TURN LEFT INTO POTGIETER STREET AND STRAIGHT INTO BELLE OMBRE TAXI RANK OFFLOAD AND LOAD.
- 7.1.1.5. BELLE OMBRE MAIN TAXI RANK (Origin), Giyani Taxi Rank (Destination) -GPTSH(SITA)3305(1001R95001EP10195971)FROM BELLE OMBRE TAXI RANK LOAD, TURN RIGHT INTO SCHUBART STREET, TURN LEFT INTO SCHOEMAN STREET, PROCEED STRAIGHT AND JOIN N1 NORTH, PROCEED STRAIGHT INTO BAKWENA PLAZA TOLL GATE, PROCEED STAIGHT INTO CAROUSEL PLAZA, TURNLEFT INMTO R101, IN VAN RENSBURG, PROCEED STRAIGHT INTO PHIPHIRUST, PROCEED STRAIGHT ON N1 THROUGH PIETERSBURG, OFF RAMP INTO GROBLERS STREET, TURTNNLEFT INTO MARKET STREET, PROCEED STAIGHT AND JOIN N1, TO MATOKS DROP OFF, AT MASUBELELE TAXI RANK, PROCEED STRAIGHT WITH RAMPOKGOPA ROAD. OFF RAMP INTO MOEKETSI ROAD PROCEED STRAIGHT AND JOIN R81, PROCEED STRAIGHT INTO GIYANE SHELL GARAGE DROP OFF, PROCEED STRAIGHT INTO GIYANE TAXI RANK DROP OFF AND LOAD.
 RETURN ROUTE: RETURN BACK SAME ROUTE UNTIL N1, PROCEED STRAIGHT AND JOIN N1, PROCEED STRAIGHT AND JOIN TO BELLE NM2 NORTH, NORTH PRETORIA STREET, TURN LEFT INTYO NELSON MANDELA DRIVE, TURN RIGHT INTO SKINNERT STREET, TURN LEFT INTO ANDRIES STREET, TURN RIGHT INTO
- SCHEIDING STREET, TURN RIGHT INTO BOSMAN STREET, DROP OFF, TURN LEFT INTO PRETOIUS STREET, TURN RIGHT INTO POT GIETER STREET, DROP OFF AT BELLE OMBRE TAXI RANK.
 7.1.1.6. HAMMANSKRAAL/KOPANONG MAIN TAXI RANK (Origin), Marapyane (Dr J S Moroka Rural) (Destination) -GPTSH(SITA)3304(1001Q08201M610195969)FROM HAMMANSKRAAL TAXI RANK TURN LEFT INTO MAMAKARA ROAD. TURN LEFT INTO RUSTE IWTER ROAD, TURN RIGHT INTO PANKOP ROAD, OFFLOAD AND PROCEED AND OFFLOAD IN PHAKE. PROCEED TO MAMETHI AKE AND OFFLOAD PROCEED TO NOVENIC AND OFFLOAD
- AND OFFLOAD IN PHAKE, PROCEED TO MAMETHLAKE AND OFFLOAD, PROCEED TO NOKENG AND OFFLOAD, TURN LEFT TOWARDS GA-SEABE AND OFFLOAD, TURN RIGHT TOWARDS GREENSIDE OFFLOAD AND PROCEED TO MARAPYANE, TURN RIGHT INTO MARAPYANE TAXI RANK OOFLOAD AND LOAD. RETURN THE SAME WAY BACK TO HAMMANSKRAAL TAXI RANK.
- 7.1.1.7. HAMMANSKRAAL/KOPANONG MAIN TAXI RANK (Origin), Marapyane (Dr J S Moroka Rural) (Destination) -GPTSH(SITA)3304A(1001Q08201M610196053)FROM HAMMANSKRAAL TAXI RANK TURN LEFT INTO MAMAKARA ROAD. TURN RIGHT INTO R101, PROCEED STRAIGHT AND JOIN PIENAARS, TURN RIGHT INTO RUST DE WINTER ROAD, TURN LEFT INTO PANKOP ROAD, PROCEED STRAIGHT OFF LOADING AND LOAD ALL THE WAY UNTIL MARAPYANE TAXI RANK OFF-LOAD AND LOAD AND BACK THE SAME ROUTE.
- 7.1.1.8. BLOED STREET TAXI RANK (Origin), NATALSPRUIT HOSPITAL TAXI RANK (Destination) -GTSH(SITA)3306(10010510024510197754)FROM BLOED MALL TAXI RANK TURN RIGHT INTO BLOED STR, AND TURN LEFT INTO THABO SEHUME (ANDRIES) STR. PROCEED INTO NELSON MANDELA DRIVE, JOIN M3, JOIN N14 AT THE TRAFFIC LIGHTS TURN RIGHT, IMMEDIATELY TURN LEFT INTO N14. PROCEED INTO N1(JHB) PROCEED ALONG N1 (JHB) INTO N3, TURN LEFT INTO OLD HEIDELBURG RD, AND TURN RIGHT INTO BLACK

CONTINUES ON PAGE 130 - PART 2

This gazette is also available free online at www.gpwonline.co.za



REEF RD. TURN RIGHT, PROCEED WITH BLACK REEF RD. JOIN KGOTSO STR, PROCEED INTO NATALSPRUIT TAXI RANK DROP –OFF AND LOAD. RETURN THE SAME ROUTE.

ALTERNATIVE ROUTE: FROM BLOED MALL TAXI RANK TURN RIGHT INTO BLOED STR, AND LEFT INTO THABO SEHUME (ANDRIES) STR. PROCEED INTO NELSON MANDELA DRIVE, JOIN R21. PROCEED AND JOIN R24 (JHB) JOIN N3. TURN LEFT INTO OLD HEIDELBURG RD, AND TURN RIGHT INTO BLACK REEF RD, TURN RIGHT . PROCEED WITH BLACK REEF RD. JOIN KGOTSO STR, PROCEED INTO NATALSPRUIT TAXI RANK DROP-OFF AND LOAD.

7.1.1.9. BLOED STREET TAXI RANK (Origin), Esangweni (Esangweni) (Destination) -GTSH(SITA)3307(1001051000JB10197755)FROM BLOED MALL TAXI RANK TURN RIGHT INTO BLOED STR, AND TURN LEFT INTO SCHUBART STR. PROCEED TO CORRECTIONAL SERVICES. PROCEED WITH BEN SCHOEMAN HIGHWAY. JOIN N14, PROCEED INTO N1(JHB) OFF –RAMP INTO ALLAN ROAD. PROCEED INTO MODDERFONTEIN RD. PROCEED AND TURN LEFT INTO E.T MDAKA AVENUE, TURN LEFT INTO MADUNA DRIVE. TURN LEFT INTO NYATHI STR. TURN LEFT INTO ANDREW MAPHETO DRIVE. TURN RIGHT INTO BENDI STR. TURN LEFT INTO THITENG / ESANGWENI TAXI RANK. DROP-OFF AND LOAD.RETURN THE SAME ROUTE.

FROM BLOED TAXI RANK TURN RIGHT INTO BLOED STR, TURN LEFT INTO ANDRIES STR. PROCEED AND TURN RIGHT INTO NELSON MANDELA DRIVE. PROCEED INTO M18 (CENTURION). TURN RIGHT INTO EUFEES RD (M7) IMMEDIATELY TURN LEFT INTO M14. PROCEED INTO N1 (JHB) OFF-RAMP INTO ERASMUS (OLD JHB RD). PROCEED AND TURN RIGHT INTO BRAKFONTEIN RD. (R562). PROCEED AND TURN RIGHT INTO MODDERFONTEIN RD. PROCEED AND TURN LEFT INTO E.T MDAKA AVENUE. TURN LEFT INTO MADUNA DRIVE . TURN LEFT INTO NYATHI STR. TURN LEFT INTO ANDREW MAPHETO DRIVE . TURN RIGHT INTO BENDI STR. TURN LEFT INTO THITENG / ESANGWENI TAXI RANK DROP –OFF AND LOAD.

ALTERNATIVE ROUTE: FROM BLOED MALL TAXI RANK TURN RIGHT INTO BLOED STR, TURN LEFT INTO THABO SEHUME (ANDRIES) STR. PROCEED TO M18 (OLIFANTSFONTEIN RD) TURN RIGHT INTO R562 (MIDRAND). PROCEED AND TURN LEFT INTO INDUSTRIAL RD. PROCEED INTO RTJ NAMANE DR. PROCEED AND RIGHT INTO ANDREW MAPHETO DR. PROCEED AND TURN LEFT INTO BENJAMIN STR. PROCEED AND TURN LEFT INTO THITENG TAXI RANK DROP-OFF AND LOAD.

1) AOGPGP0120838 2) MADODA JOHANNES SIBA	NYONI 3) 7321 UNIT 01, TAAIMAN GOLF VIEW, TSHWANE,
2 6612095481087	0200 Pretoria Mabopane Pietersburg Taxi Association
4) not available New OL6)	5) 1 x 21 (Seating) Gazette Number: GPGTSHW816 (13 Dec 2016)

7.1.) Proposed List of Routes

7.1.1.) Minibus taxi-type service

7.1.1.1. Dairy Mall (Bosmam Str) (Origin), Ellisras (Ellisras) (Destination) -

GPTSH(PMPTA)2706(1000L05201KK10141968)FROM DAIRY MALL CENTRE INTO BOSMAN ST & RIGHT INTO SCHOEMAN ST, TURN LEFT TO N1 NORTH TURN LEFT INTO R33 INTO MODIMOLLE ON POTGIETER ST & PROCEED R33 TO VAALWATER PROCEED AGAIN ON R33 TO ELLISRUS TURN RIGHT INTO R517 LEFT INTO ELLISRUS LONG DIST TAXI RANK. BACK ON THE SAME ROUTE TO PRETORIA & RIGHT INTO STORMVOEL RD (M8). LEFT INTO C.R. SWART HIGHWAY & TURN RIGHT INTO M5 SOUTPANBURG RD, PROCEED STRAIGHT INTO BLOED ST, TURN LEFT INTO ANDRIES ST & RJGHT INTO SCHEIDING ST, TURN RIGHT INTO BOSMAN ST & LEFT INTO THE DAIRY MALL CENTRE TAXI RANK. THE PURPOSE FOR DRIVING THROUGH THE STREETS IS TO OFFLOAD.

7.1.1.2. Dairy Mall (Bosmam Str) (Origin), Vryburg (Vryburg) (Destination) -

GPTSH(PMPTA)2708(1000L062015Y10141969)START AT DAIRY MALL CENTRE SITUATED ON C/O BOSMAN STREET AND JACOB MARE STREET. DRIVE INTO BOSMAN STREET TURN LEFT INTO JACOB MARE STREET THEN TURN LEFT AGAIN INTO R101 SCHUBART STREET. IT WILL AUTOMATICALLY TURN INTO R28 – BEN SCHOEMAN HIGHWAY OFFRAMP TO JOIN N14 TO THE EASTERN DIRECTION TILL YOU TURN RIGHT ON N14 TO VENTERSDORPL PASS THE FOLLOWING TOWNS ON THE SAME ROUTE: COLIGNY, BESIESVLEI, SANNIESHOF, AND DELAREYVILLE. STILL ON THE SAME ROUTE UNTIL YOU REACH A T-JUNCTION TURN RIGHT INTO R34 INTO VRYBURG. TURN LEFT INTO MOLOPE ROAD THEN RIGHT INTO THE TAXI RANK. PASSENGERS MAY BE OFFLOADED ONT ROUTE AND NO PASSENGERS MAY BE LOADED ON THE ROUTE. LOAD AND RETURN ON THE SAME ROUTE BACK TO PRETORIA, ENTER THE TOWN WITH R101- POTGIETER STREET. TURN RIGHT ON BOOM STREET TO THE EAST, TURN RIGHT INTO BLOED STREET. DRIVE INTO THE RANK TO OFF-LOAD AND BACK INTO BLOED STREET TURN LEFT INTO ANDRIES STREET. TURN RIGHT INTO SCHEIDING STREET THEN TURN RIGHT INTO JACOB MARE STREET. BOSMAN STREET AND LEFT INTO THE RANK.

ALTERNATIVE ROUTE TO VRYBURG

START AT DAIRY MALL CENTRE SITUATED ON THE C/O BOSMAN STREET AND JACOB MARE STREET. DRIVE INTO BOSMAN STREET TURN LEFT ON R104-CHURCH STREET TO THE EAST. PROCEED STRAIGHT ON THE SAME ROUTE INTO R27. TURN LEFT INTO R560. TURN LEFT ON R24 INTO MAGALIES TURN RIGHT INTO P47-2 TO DERBY AND PROCEED STRAIGHT THROUGH P47-2 TO KOSTER. TURN LEFT INTO R52 TO LITCHENBURG. TURN LEFT INTO R505 AND RIGHT BACK TO R52 PROCEED TO BESIESVLEI. TURN RIGHT INTO N14 PASSING THE SANNIESHOF & DELAREYVILLE ON THAT ROUTE. STILL ON THE SAME ROUTE UNTIL YOU REACH A T-JUNCTION TURN RIGHT INTO R34 INTO VRYBURG. TURN LEFT INTO MOLOPE ROAD THEN RIGHT INTO THE TAXI RANK. LOAD AND RETURN ON THE SAME ROUTE BACK TO PRETORIA, ENTER THE TOWN WITH R104 -CHURCH STREET TURN LEFT INTO DF MALAN DRIVE . TURN RIGHT ON BOOM STREET TURN LEFT INTO DF MALAN DRIVE. TURN RIGHT ON BOOM STREET TO THE EAST, TURN RIGHT INTO BLOED STREET. DRIVE INTO THE RANK TO OFF-LOAD AND BACK INTO BLOED STREET TURN LEFT INTO ANDRIES STREET. TURN RIGHT INTO SCHEIDING STREET THEN TURN RIGHT BOSMAN STREET AND LEFT INTO THE RANK.

7.1.1.3. Dairy Mall (Bosmam Str) (Origin), Fetakgomo Rural (Destination) -

GPTSH(PMPTA)2709(1000L051005L10141971)BOSMAN (DAIRY MALL TAXI RANK) APPEL/GA-NKOANA FROM DAIRY MALL CENTRE INTO BOSMAN ST & RÍGHT INTO SCHOEMAN ST, TURN LÉFT TO N1 NORTH RIGHT TO ZAMBEZI DR LEFT TO MOLOTO RD (R573) PASS MOLOTO ,KWA-MHLANGA, KWAGGAFONTEIN,SIYABUSWA. PROCEED STRAIGHT THROUGH MARBLE HALL PROCEED INTO 1ST ST TURN RIGHT FICUSS ST PROCEED STRAIGHT ON THE GRAVEL ROAD TO APEL (GA-NKOANA) VILLAGE TAXI RANK. BACK ON THE SAME ROUTE TO PRETORIA & RIGHT INTO STORMVOEL RD (M8). LEFT INTO C.R. SWART HIGHWAY & TURN RIGHT INTO M5 SOUTPANBURG RD, PROCEED STRAIGHT INTO BLOED ST, TURN LEFT INTO ANDRIES ST & RJGHT INTO SCHEIDING ST, TURN RIGHT INTO BOSMAN ST & LEFT INTO THE DAIRY MALL CENTRE TAXI RANK. THE PURPOSE FOR DRIVING THROUGH THE STREETS IS TO OFFLOAD.

7.1.1.4. Dairy Mall (Bosmam Str) (Origin), Kimberley Taxi Rank (Destination) -GPTSH(PMPTA)2710(1000L090011V10141972)FROM DAIRY MALL CENTRE INTO BOSMAN ST TURN LEFT INTO JACOB MARE ST LEFT AGAIN INTO SCHUBART (R101). IT WILL AUTOMATICALLY TURN INTO BEN SCHOEMAN HIGHWAY (R28), OFF RAMP INTO N14 TO THE WEST. INTO R28 PAARDEKRAAL DR. THEN TURN RIGHT INTO MAIN REEF ROAD TTHROUGH RANDFONTEIN TURN RIGHT INTO N12 PASSING THROUGH POTCHESTROOM, KLERKSDORP WOLMARANSSTAD.BLOEMHOF.CHRISTIANA. WARRENTON INTO KIMBERLY USING THE EASIEST STREETS

TO THE LONG DISTANCE TAXI RANK. BACK ON THE SAME ROUTE TO PRETORIA.

7.1.1.5. Dairy Mall (Bosmam Str) (Origin), Tzaneen (Tzaneen) (Destination) -

GPTSH(PMPTA)2711(1000L05208Q010141973)FROM DAIRY MALL CENTRE TURN LEFT INTO BOSMAN STREET AND RIGHT INTO SCHOEMAN STREET, TURN LEFT INTO N1 TO MOKOPANE (POTGIETERSRUS), PASS MAKOPANE TOWN INTO POLOKWANE THROUHG N1, PROCEED INTO GROBLER STREET, PROCEED INTO R71, PROCEED INTO BOYNE, OFF LOAD AND PROCEED TO HANNEBURG OFFLOAD AND PROCEED INTO MAKGOBASKLOOF, PROCEEED STRAIGHT THROUGH R71 TO TZANEEN AND TURN LEFT INTO AGATTA STREET, TURN RIHGT INTO CLAUDE WEATLEY STREET, TURN RIHGT INTO PICK N' PAY PUSELA TAXI RANK. OFF LOAD AND RETURN BACK THE SAME UNTIL TURN RIHGT INTO M8 STORMVOEL ROAD PRETORIA, TURN LEFT INTO CR SWART HIGH WAY AND TURN RIHGT INTO M5 SOUTPANSBURG, PROCEED STRAIHGT INTO DR. SAVAGE STREET AND RIGHT INTO BLOED STREET, TURN LEFT INTO ANDRIES STREET AND TURN RIGHT INTO SCHEIDING STREET, TURN RIGHT INTO BOSMAN AND LEFT INTO BOSMAN TAXI RANK

ALTERNATIVE ROUTE

FROM DAIRY MALL CENTER TURN LEFT INTO BOSMAN STREET AND RIGHT INTO SCHOEMAN STREET, TURN LEFT INTO N1 NORTH FREE WAY AND PROCEED STRAIGHT, TURN LEFT INTO NABOOMSPRUIT, DRIVE THROUGH N1 TO MOKOPANE PREVIOUSLY CALLED POTGIETERSRUS. PASS MOKOPANE TOWN INTO POLOKWANE THROUGH N1 AND INTO GLOBERLAAR STREET, PROCEED STRAIGHT INTO R56, PROCEED STRAIGHT AND DROP OFF AT GA-SEKGOPO VILLAGE, PROCEED STRAIGHT INTO MOEKETSI VILLAGE, PROCEED STRAIGHT AND TURN LEFT INTO MODJADJI'S KRILL ROUTE, PROCEED AND TURN LEFT INTO GAKGAPANE VILLAGE, DROP OFF, RETURN TO MODJADJI'S KRAAL ROUTE AND PROCEED TO TURN LEFT INTO R526, PROCEED SOUTH WARDS INTO MODJADJI'S KLOOF, PROCEED STRAIGHT AND TURN LEFT INTO DANNIE JOUBERT STREET IN TZANEEN, TURN LEFT INTO AGATHA STREET PROCEED NORTHWARDS, AND TURN RIGHT INTO CLAUDE WHEATLEY STREET, AND TURN INTO PICK N PAY PUSELA TAXI RANK, OFF LOAD AND RETURN BACK THE SAME ROUTE TO PRETORIA AND TURN RIGHT INTO M8 STORMVOEL ROAD, LEFT INTO C.R SWART HIGH WAY AND TURN RIGHT INTO M5 SOUTPANSBURG, PROCEED STRAIGHT INTO DR. SAVAGE STREET AND RIGHT INTO BLOED STREET, TURN LEFT INTO ANDRIES STREET AND RIGHT INTO SCHEIDING STREET, TURN RIGHT INTO BOSMAN STREET AND TURN LEFT INTO BOSMAN TAXI RANK. THE PURPOSE OF DRIVING THROUGH THE ABOVE

7.1.1.6. Dairy Mall (Bosmam Str) (Origin), Bushbuckridge (Bushbuckridge Rural) (Destination) -GPTSH(PMPTA)2712(1000L0820AMP10141974) FROM DAIRY MALL CENTRE TURN LEFT INTO BOSMAN STREET AND RIGHT INTO SCHOEMAN STREET, PROCEED STRAIGHT AND PASS THE FOLLOWING TOWNS

BROKONSPRUIT, WITBANK, MIDDLEBURG, BELFAST, WATERVAL BOVEN, INTO NELSPRUIT THROUGH N4 AND TURN LEFT INTO GENERAL DAN PIENAAR(R40) AND TURN RIGHT INTO ANDREW STREET AND INTO HERSHAL STREET AND PROCEED INTO ANDREW STREET AND RIGHT INTO GENERAL DAN PIENAAR (R40) INTO WHITE RIVER PROCEED INTO KRUGER PARK STREET AND TURN RIGHT INTO THEO KLEINHANS STREET AND RIGHT INTO THE TAXI RANK. OFFLOAD AND BACK TO THEO KLEINHANS STREET (R538) PROCEED STRAIGHT INTO HAZYVIEW AND THE ROAD TURNS TO R40 AND PROCEED STRAIGHT WITH R40 PASS MARITI ON THE SAME ROUTE INTO BUSHBUCKRIDGE ON THAT ROUTE AND TURN LEFT INTO MAHIA TAXI RANK. PROCEED THROUGH R40 TO ACKON HOEK OFFLOAD AND LOAD BACK.

FROM BUSHBUCKRIDGE

INTO R40 VIA THE SAME ROUTE INTO WHITE RIVER TIL MIDDLEBURG TURN RIGHT TO FONTEIN ROAD. TURN LEFT INTO R555 AND OFFLOAD. TURN LEFT INTO KERK STREET AND PROCEED ON MIDDLEBURG ROAD R555 THEN INTO VOORTREKKER ROAD TURN RIGHT INTO MAIN STREET TURN RIGHT INTO EADIE STREET INTO THE TAXI RANK. BACK ON EADIE STREET AND PROCEED ON R555 INTO N4 TO THE WEST OF PRETORIA. OFFRAM ON R25 TO THE RIGHT. TURN LEFT INTO R104 –CHRUCH STREET AND OFFLOAD INSIDE THE TAXI RANK. PROCEED WITH R104 (CHURCH STREET) THEN TURN LEFT TO N4 INTO PRETORIUS STREET. TURN RIGHT INTO VAN DER WALT STREET OFFLOAD ON THE CORNER OF BLOED STREET AND TURN LEFT INTO BLOED STREET. TURN LEFT INTO SCHUBART STREET AND LEFT INTO JACOB MARE, RIGHT INTO DAIRY MALL TAXI RANK.

ALTERNATIVE ROUTE

FROM BUSHBUCKRIDGE ON R533 AND INTO GRASKOP AND ROCKY RAPID STREET OUT ON R533. TURN LEFT INTO R36 LYDENBURG WITH VILJOEN STREET BACK INTO R36 LYDENBURG WITH VILJOEN STREET BACK INTO R36 LYDENBURG WITH VILJOEN STREET BACK INTO R36 TURN RIGHT R540 TO DULLSTROOM AND ON THE SAME ROUTE TO BELFAST IN VOORTREKKER STREET AND TURN LEFT INTO VERMOOTER STREET (R33) AND RIGHT INTO N4.

- 7.1.1.7. Dairy Mall (Bosmam Str) (Origin), Lebowakgomo (Lepelle-Nkumpi Rural) (Destination) -GPTSH(PMPTA)2713(1000L052097V10141976)FROM DAIRY MALL CENTRE INTO BOSMAN ST TURN RIGHT INTO SCHOEMAN ST, TURN LEFT INTO N1 NORTH & PROCEED STRAIGHT TURN RIGHT R55 TO CONDRINGTON PASSING SETTLERS, TUINPLAAS, ROEDTAN, OFFLOAD ZEBIDIELA TAXI RANK. PROCEED TO LEBOWAKGOMO[ZONE F] TAXI RANK OFFLOAD & PROCEED TO[ZONEO A] TAXI RANK. BACK ON THE SAME ROUTE TO PRETORIA & RIGHT INTO STORMVOEL RD (M8). LEFT INTO C.R. SWART HIGHWAY & TURN RIGHT INTO M5 SOUTPANBURG RD, PROCEED STRAIGHTINTO BLOED ST, TURN LEFT INTO ANDRIES ST & RJGHT INTO SCHEIDING ST, TURN RIGHT INTO BOSMAN ST & LEFT INTO THE DAIRY MALL CENTRE TAXI RANK. THE PURPOSE FOR DRIVING THROUGH THE STREETS IS TO OFFLOAD.
- 7.1.1.8. Dairy Mall (Bosmam Str) (Origin), Giyani Taxi Rank (Destination) -

GPTSH(PMPTA)2715(1000L05001EP10141977)FROM DAIRY MALL CENTRE TURN INTO BOSMAN STREET & RIGHT INTO SCHOEMAN STREET, TURN LEFT INTO N1 NORTH FREEWAY & PRCEED STRAIGHT, TURN LEFT INTO NABOOMSPRUIT, DRIVE THROUGH N1 TO MOKOPANE (POTGIETERSRUS). PASS MOKOPANE TOWN TO POLOKWANE ON N1 STILL. INTO GROBELAAR STREET, TURN LEFT INTO R81 PROCEED STRAIGHT INTO THABAMOOPO, TURN RIGHT TO R36 & LEFT TO R81. STRAIGHT TO GIYANI TOWN TURN RIGHT INTO MAIN STREET RIGHT INTO THE GIYANI TAXI RANK. BACK ON THE SAME ROUTE TO PRETORIA & RIGHT INTO STORMVOEL RD (M8). LEFT INTO C.R. SWART HIGHWAY & TURN RIGHT INTO M5 SOUTPANBURG RD, PROCEED STRAIGHTINTO BLOED ST, TURN LEFT INTO ANDRIES ST & RJGHT INTO SCHEIDING ST, TURN RIGHT INTO BOSMAN ST & LEFT INTO THE DAIRY MALL CENTRE TAXI RANK. THE PURPOSE FOR DRIVING THROUGH THE STREETS IS TO OFFLOAD.

7.1.1.9. Dairy Mall (Bosmam Str) (Origin), Ladybrand (Ladybrand) (Destination) -

GPTSH(PMPTA)2716(1000L072012T10141978)BOSMAN (DAIRY MALL TAXI RANK)- FICKSBURG START AT DAIRY MALL CENTRE SITUATED ON C/O BOSMAN STREET AND JACOB MARE STREET. DRIVE INTO BOSMAN STREET TURN LEFT INTO JACOB MARE STREET THEN TURN LEFT AGAIN INTO R101 0 SCHUBART STREET. IT WILL AUTOMATICALLY TURN INTO R28 – BEN SCHOEMAN HIGHWAY TURN LEFT INTO N3 AND TURN RIGHT INTO N12 AND TURN LEFT INTO R59 PROCEED STRAIGHT PASS VEREENIGING AND TURN LEFT INTO R716, TURN RIGHT INTO R82, THEN LEFT INTO R57 PASS HEILBRON TO PIETERSTEIN AND RIGHT INTO R707 PASS LENDLEY AND ARLINGTON INTO N5 AND RIGHT INTO F70 TO ROSENDAAL TAOWN RIGHT INTO R26 AND TURN LEFT INTO BINDE STREET AND LEFT INTO FICKSBURG TAXI RANK. OFFLOAD AND LOADBACK ON THE SAME ROUTE BACK TO PRETORIA, ENTER THE TOWN WITH R101 – POTGIETER STREET. TURN RIGHT INTO BOOM STREET TURN LEFT INTO BLOED STREET TURN LEFT INTO BLOED STREET THEN TURN LEFT INTO BLOED STREET THEN TURN RIGHT INTO THE TAXI RANK.

ALTERNATIVE ROUTE

FROM PETURS STEYN PROCEED ON R57 REITZ AND TURN RIGHT INTO R26 TO BETHLEHAEM THEN PROCEED THROUGH KLOOF ROAD TO R26 INTO FOURIESBURG. PASS FOURISBURG THROUGH R26 TO FICKSBURG. ALTERNATIVE:

START AT DAIRY MALL CENTER SITUATED ON BOSMAN STREET AND JACOB MARE STREET. DRIVE INTO BOSMAN STREET TURN LEFT INTO JACOB MARE STREET AND TURN LEFT AGAIN INTO R101 SCHUBART STREET.

IT WILL AUTOMATICALLY TURN INTO R28-BEN SCHOEMAN HIGH WAY THEN TURN LEFT INTO N3 AND TURN RIGHT INTO N12 AND TURN LEFT INTO R59 PROCEED STRAIGHT AND PASS VEREENIGING AND TURN LEFT INTO R716, TURN RIGHT INTO R82, THEN LEFT INTO R57 PASS HEILBRON TO PIETER STEIN AND RIGHT INTO R707 PASS LENDLEY AND ARLINGTON INTO N5 AND RIGHT INTO R70 TO ROSENDAAL TOWN AND TURN RIGHT INTO R26 AND TURN LEFT INTO EINDE STREET AND LEFT INTO FICKSBURG TAXI RANK. OFF LOAD AND LOAD BACK ON THE SAME ROUTE BACK TO PRETORIA, ENTER THE TOWN WITH THE R101 POTGIETER STREET. TURN RIGHT ON BOOM STREET TO THE EAST, TURN RIGHT INTO BLOED STREET. DRIVE INTO THE RANK TO OFF LOAD AND BACK TO BLOED STREET TURN LEFT INTO ANDRIES STREET. TURN RIGHT INTO SCHEINDING STREET THEN TURN RIGHT INTO BOSMAN STREET AND LEFT INTO THE RANK.

ALTERNATIVE:

FROM PETRUS STEYN PROCEED ONR57 REITZ AND TURN RIGHT INTO R26 TO BETHLEHEM THEN PROCEED THROUGH KLOOF ROAD TO R26 INTO FOURIESBURG. PASS FOURIESBURG THROUGH R26 TO FICKSBURG.

- 7.1.1.1 Dairy Mall (Bosmam Str) (Origin), GERMISTON STATION MAIN TAXI RANK (Destination) -GPTSH(PMPTA)2703(1000L01001N310141980)FROM DAIRY MALL CENTRE INTO BOSMAN ST TURN LEFT INTO JACOB MARE ST LEFT AGAIN INTO SCHUBART (R101). IT WILL AUTOMATICALLY TURN INTO BEN SCHOEMAN HIGHWAY (R28), OFF RAMP INTO N3 & OFFRAMP TO M2. TURN RIGHT INTO REFINERY RD TURN LEFT INTO JACK ST & WILL PROCEED INTO PARK AVE & TURN RIGHT INTO RAILWAY ST & LEFT INTO GERMISTON TAXI RANK. RETURN BACK TO PRETORIA. INTO 1ST AVE TURN RIGHT INTO LELLPOIDT ST TURN LEFT INTO PARK PROCEED INTO JACK ST INTO M2 THEN INTO N3 NORTH. JOIN N1 NORHT INTO R28(BEN SCHOEMAN HIGHWAY) INTO R101 POTGIETER ST, TURN RIGHT INTO BOSMAN ST & LEFT INTO BAIRY MALL TAXI RANK.
- 7.1.1.1 Dairy Mall (Bosmam Str) (Origin), Pietersburg Industrial (Pietersburg) (Destination) -GPTSH(PMPTA)2701(1000L052083S10138202)FROM DAIRY MALL CENTRE TURN INTO BOSMAN STREET & RIGHT INTO SCHOEMAN STREET, TURN LEFT INTO N1 NORTH FREEWAY & PRCEED STRAIGHT, TURN LEFT INTO NABOOMSPRUIT, DRIVE THROUGH N1 TO MOKOPANE (POTGIETERSRUS). PASS MOKOPANE TOWN TO POLOKWANE ON N1 STILL. INTO GROBELAAR STREET, TURN LEFT INTO DAHL ST & RIGHT INTO EXCELSIOR ST, OFFLOAD & PROCEED ON THE SAME STREET, TURN RIGHT INTO PRESIDENT KRUGER ST TO THE RANK TO OFFLOAD. BACK ON THE SAME ROUTE TO PRETORIA & RIGHT INTO STORMVOEL RD (M8). LEFT INTO C.R. SWART HIGHWAY & TURN RIGHT INTO M5 SOUTPANBURG RD, PROCEED STRAIGHT INTO BLOED ST, TURN LEFT INTO ANDRIES ST & RJGHT INTO SCHEIDING ST, TURN RIGHT INTO BOSMAN ST & LEFT INTO THE DAIRY MALL CENTRE TAXI RANK. THE PURPOSE FOR DRIVING THROUGH THE STREETS IS TO OFFLOAD.
- 7.1.1.1 BOSMAN STREET/ DAIRY MALL TAXI RANK (Origin), Komatipoort (Komatiepoort) (Destination) -GPTSH(PMPTA)2723(1001XR8201E110141488)BOSMAN (DAIRY MALL TAXI RANK) - KOMATIPOORT KOMATIPOORTFROM DAIRY MALL CENTRE TURN LEFT INTO BOSMAN STREET AND RIGHT INTO SCHOEMAN STREET, PROCEED STRAIGHT INTO N4 PASS THE FOLLOWING TOWNS BROKONSPRUIT, WITBANK, MIDDLEBURG, BELFAST, WATERVAL BOVEN, NELSPRUIT ,KWANYAMAZANE, MATSULU, MALELANE & HECTORSPRUIT INTO KOMATIPOORT TURN LEFT INTO THE TAXI RANK. RETURN TO PRETORIA ON THE SAME ROUTE.
- 7.1.1.1 BOSMAN STREET/ DAIRY MALL TAXI RANK (Origin), DAVEYTON MAIN TAXI RANK (Destination) -GPTSH(PMPTA)2909(1001XR1001K010141489)BOSMAN (DAIRY MALL TAXI RANK)DAVEYTON START AT DAIRY MALL CENTRE SITUATED ON C/O BOSMAN STREET AND JACOB MARE STREET. DRIVE INTO BOSMAN STREET TURN RIGHT INTO JACOB MARE STREET THEN TURN RIGHT AGAIN INTO ANDRIES STREET. TURN RIGHT INTO VAN BOESHOTEN AVENUE, PROCEED INTO R21 (JAN SMUTS HIGHWAY). OFF-RAMP INTO R23 (OLIFANTSFORNTEIN ROAD), TURN INTO ELMA STREET, BIRCH ROAD, M32 ZESFONTEIN ROAD, PRETORIA ROAD, GERDENHUIS ROAD, KERK STREET, LURIE ROAD, TUNTON ROAD, EISLEN STREET INTO DAVEYTON TAXI RANK. BACK TO PRETORIA ON THE SAME ROUTE INTO V/D WALT ST INTO BLOED ST TURN LEFT INTO ANDRIES ST. TURN RIGHT INTO SCHEIDING ST THEN RIGHT INTO BOSMAN ST & LEFT INTO DAIRY MALL TAXI RANK.
- 7.1.1.1 MABOPANE STATION MAIN TAXI RANK (Origin), Rustenburg Taxi Rank(Rustenburg) (Destination) -GPTSH(PMPTA)2722(1001T96000YJ10141490)FROM MABOPANE STATION INTO M17 TURN LEFT INTO HOSPITAL ROAD THEN RIGHT INTO R566. TURN LEFT INTO R512 THEN RIGHT INTO N4 FREEWAY TO THE WEST, OFFRAMP ON R24 TO THE RIGHT THEN TURNS LEFT INTO NELSON MANDELA DRIVE. DRIVE THROUGH THE TOWN ON THAT STREET TURN RIGHT INTO BETHLEHEM DRIVE THEN TURN LEFT INTO THE RANK AND OFFLOAD.

RETURN TO MABOPANE: - TURN LEFT INTO BETHLEHEM DRIVE THEN RIGHT INTO OLIVER TAMBO DRIVE. TURN RIGHT INTO BOSCH STREET, TURN LEFT INTO FATIMA BAYAT DRIVE AND TURN RIGHT INTO R24 TO KRUGERSDORP. TURN LEFT INTO N4 TO THE EASTERN DIRECTION. OFFRAMP TO R512 THEN TURN RIGHT INTO 566. TURN LEFT INTO HOSPITAL ROAD THEN RIGHT INTO M17 TO MABOPANE STATION TAXI RANK.

- 7.1.1.1 MABOPANE STATION MAIN TAXI RANK (Origin), polokwane pick `n pay taxi rank (Pietersburg) (Destination) -GPTSH(PMPTA)2721(1001T9520AJX10141809)MABOPANE PIETERSBURG FROM MABOPANE TO HAMMANSKRAAL TURN LEFT INTO R101 TO PIENAARSRIVIER TO JOIN N1 TO THE NORTH & PRCEED STRAIGHT, TURN LEFT INTO NABOOMSPRUIT, DRIVE THROUGH N1 TO MOKOPANE (POTGIETERSRUS). PASS MOKOPANE TOWN TO POLOKWANE [VEHICLE MAY USE N1 FREEWAY PENDING ON PASENGERS OFFLOADING] . INTO GROBELAAR STREET, TURN LEFT INTO DAHL ST & RIGHT INTO EXCELSIOR ST, OFFLOAD & PROCEED ON THE SAME STREET, TURN RIGHT INTO PRESIDENT KRUGER ST TO THE RANK TO OFFLOAD. BACK ON THE SAME ROUTE TO MABOPANE STATION .
- 7.1.1.1 BOSMAN STATION TAXI RANK (Origin), Makhado (Louis Trichardt Rural) (Destination) -GPTSH(PMPTA)2719(1001PF5209EZ10141813)FROM DAIRYMALL CENTRE TURN LEFT INTO BOSMAN STREETAND RIGHT INTO SCHOEMAN STREET, TURN LEFT INTO N1 NORTH FREE WAY AND PROCEED STRAIGHT, TURN LEFT INTO NABOOMSPRUIT, DRIVE THROUGH N1 TO MOKOPANE PREVIOUSLY CALLED POTGIETERSRUS. PASS MOKOPANE TOWN INTO POLOKWANE THROUGH N1 AND INTO GROBELAAR STREET, TURN LEFT INTO LANDROS MAREE STREET AND REJOINT N1 TO THE NORTH, PASS MATOKS INTO MAKHADO.

TURN RIGHT INTO KINGFISHER STREET ANED LEFT INTO BONGENI TAXI RANK OFFLOADAND LOAD BACK THE SAME ROUTE TO TSHEWANE AND RIGHT INTO M8 STORMVOEL ROAD, LEFT INTO C.R SWART HIGHWAY AND TURN RIGHT INTO M5 SOUTPANSBURG, PROCEED STRAIGHT INTO DR SAVAGE STREET AND RIGHT INTO BLOED STREET, TURN LEFT INTO ANDREIES STREET AND RIGHT INTO SCHEIDING STREET, TURN RIGHT INTO BOSMAN STREET ANS LEFT INTO BOSMAN TAXI RANK.

- 7.1.1.1 Dairy Mall (Bosmam Str) (Origin), RANDFONTEIN MAIN TAXI RANK (Destination) -GPTSH(PMPTA)2702(1000L01001G510141960)FROM DAIRY MALL CENTRE INTO BOSMAN ST TURN LEFT INTO JACOB MARE ST LEFT AGAIN INTO SCHUBART (R101). IT WILL AUTOMATICALLY TURN INTO BEN SCHOEMAN HIGHWAY (R28), OFF RAMP INTO N14 TO THE WEST. INTO R28 PAARDEKRAAL DR. TURN LEFT INTO VOORTREKKER RD THEN RIGHT INTO FREDERICK COOPER DR, PROCEED INTO CHAMDOR RD THEN RIGHT INTO ERASMUS ST & INTO LEOPARDVLEI TAXI RANK TO OFFLOAD. BACK ON THE SAME ROUTE INTO R28 PAARDEKRAAL DR. PROCEED INTO MARKET ST & TURN RIGHT INTO KRUGERSDORP TAXI RANK TO OFFLOAD. BACK ON MARKET ST TURN RIGHT INTOMAIN REEF RD. TURN RIGHT INTO CEMETERY ROAD THEN TURN LEFT INTO RAILWAY ST RIGHT INTO 6TH ST THEN RIGHT INTO STATION ST AND TURN RIGHT INTO SUTHERLAND AVE INTO THE RANDFONTEIN TAXI RANK. RETURN BACK TO PRETORIA ON THE SAME ROUTE, ENTER THE TOWN WITH R101 POTGIETER ST. TURN RIGHT INTO BOOM ST INTO BLOED ST TURN LEFT INTO ANDRIES ST. TURN RIGHT INTO SCHEIDING ST THEN RIGHT INTO BOSMAN ST & LEFT INTO DAIRY MALL TAXI RANK.
- 7.1.1.1 Dairy Mall (Bosmam Str) (Origin), BENONI STATION TAXI RANK (Destination) -GPTSH(PMPTA)2704(1000L01000P110141961)FROM DAIRY MALL CENTRE INTO BOSMAN ST TURN RIGHT INTO JACOB MARE ST RIGHT INTO ANDRIES ST TURN RIGHT INTO VAN BOESHOTENST AVE, PROCEED INTO R21 JAN SMUTS HIGHWAY. OFF RAMP INTO R25 THEN HIGH RD , GREAT NORTH RD BUNYANE ST , ST HARPUR AVE, LIVERPOOL ST LUTTON RD , INTO BENONI TAXI RANK. BACK TO PTA ON THE SAME ROUTE INTO V/D WALT ST INTO BLOED ST TURN LEFT INTO ANDRIES ST. TURN RIGHT INTO SCHEIDING ST THEN RIGHT INTO BOSMAN ST & LEFT INTO DAIRY MALL TAXI RANK.

1) AOGPGP0120838 2) MADO	DA JOHANNES SIBANYONI	3) 7321 UNIT 0	1, TAAIMAN GOLF VIEW, TSHWANE,
3 661209	95481087	0200 Pretori	a Mabopane Pietersburg Taxi Association
4) not available New OL		5) 1 x 21 (Seati	ng)
6)		Gazette Numbe	r: GPGTSHW816 (13 Dec 2016)

- 7.1.) Proposed List of Routes
- 7.1.1.) Minibus taxi-type service
- 7.1.1.1. Dairy Mall (Bosmam Str) (Origin), RANDFONTEIN MAIN TAXI RANK (Destination) -

GPTSH(PMPTA)2702(1000L01001G510141960)FROM DAIRY MALL CENTRE INTO BOSMAN ST TURN LEFT INTO JACOB MARE ST LEFT AGAIN INTO SCHUBART (R101). IT WILL AUTOMATICALLY TURN INTO BEN SCHOEMAN HIGHWAY (R28), OFF RAMP INTO N14 TO THE WEST. INTO R28 PAARDEKRAAL DR. TURN LEFT INTO VOORTREKKER RD THEN RIGHT INTO FREDERICK COOPER DR, PROCEED INTO CHAMDOR RD THEN RIGHT INTO ERASMUS ST & INTO LEOPARDVLEI TAXI RANK TO OFFLOAD. BACK ON THE SAME ROUTE INTO R28 PAARDEKRAAL DR. PROCEED INTO MARKET ST & TURN RIGHT INTO KRUGERSDORP TAXI RANK TO OFFLOAD. BACK ON MARKET ST TURN RIGHT INTOMAIN REEF RD. TURN RIGHT INTO CEMETERY ROAD THEN TURN LEFT INTO RAILWAY ST RIGHT INTO 6TH ST THEN RIGHT INTO STATION ST AND TURN RIGHT INTO SUTHERLAND AVE INTO THE RANDFONTEIN TAXI RANK. RETURN BACK TO PRETORIA ON THE SAME ROUTE,

ENTER THE TOWN WITH R101 POTGIETER ST. TURN RIGHT INTO BOOM ST INTO BLOED ST TURN LEFT INTO ANDRIES ST. TURN RIGHT INTO SCHEIDING ST THEN RIGHT INTO BOSMAN ST & LEFT INTO DAIRY MALL TAXI RANK.

7.1.1.2. BOSMAN STATION TAXI RANK (Origin), Makhado (Louis Trichardt Rural) (Destination) -GPTSH(PMPTA)2719(1001PF5209EZ10141813)FROM DAIRYMALL CENTRE TURN LEFT INTO BOSMAN STREETAND RIGHT INTO SCHOEMAN STREET, TURN LEFT INTO N1 NORTH FREE WAY AND PROCEED STRAIGHT, TURN LEFT INTO NABOOMSPRUIT, DRIVE THROUGH N1 TO MOKOPANE PREVIOUSLY CALLED POTGIETERSRUS. PASS MOKOPANE TOWN INTO POLOKWANE THROUGH N1 AND INTO GROBELAAR STREET, TURN LEFT INTO LANDROS MAREE STREET AND REJOINT N1 TO THE NORTH, PASS MATOKS INTO MAKHADO.

TURN RIGHT INTO KINGFISHER STREET ANED LEFT INTO BONGENI TAXI RANK OFFLOADAND LOAD BACK THE SAME ROUTE TO TSHEWANE AND RIGHT INTO M8 STORMVOEL ROAD, LEFT INTO C.R SWART HIGHWAY AND TURN RIGHT INTO M5 SOUTPANSBURG, PROCEED STRAIGHT INTO DR SAVAGE STREET AND RIGHT INTO BLOED STREET, TURN LEFT INTO ANDREIES STREET AND RIGHT INTO SCHEIDING STREET, TURN RIGHT INTO BOSMAN STREET ANS LEFT INTO BOSMAN TAXI RANK.

- 7.1.1.3. MABOPANE STATION MAIN TAXI RANK (Origin), polokwane pick `n pay taxi rank (Pietersburg) (Destination) -GPTSH(PMPTA)2721(1001T9520AJX10141809)MABOPANE PIETERSBURG FROM MABOPANE TO HAMMANSKRAAL TURN LEFT INTO R101 TO PIENAARSRIVIER TO JOIN N1 TO THE NORTH & PRCEED STRAIGHT, TURN LEFT INTO NABOOMSPRUIT, DRIVE THROUGH N1 TO MOKOPANE (POTGIETERSRUS). PASS MOKOPANE TOWN TO POLOKWANE [VEHICLE MAY USE N1 FREEWAY PENDING ON PASENGERS OFFLOADING]. INTO GROBELAAR STREET, TURN LEFT INTO DAHL ST & RIGHT INTO EXCELSIOR ST, OFFLOAD & PROCEED ON THE SAME STREET, TURN RIGHT INTO PRESIDENT KRUGER ST TO THE RANK TO OFFLOAD. BACK ON THE SAME ROUTE TO MABOPANE STATION.
- 7.1.1.4. MABOPANE STATION MAIN TAXI RANK (Origin), Rustenburg Taxi Rank(Rustenburg) (Destination) -GPTSH(PMPTA)2722(1001T96000YJ10141490)FROM MABOPANE STATION INTO M17 TURN LEFT INTO HOSPITAL ROAD THEN RIGHT INTO R566. TURN LEFT INTO R512 THEN RIGHT INTO N4 FREEWAY TO THE WEST, OFFRAMP ON R24 TO THE RIGHT THEN TURNS LEFT INTO NELSON MANDELA DRIVE. DRIVE THROUGH THE TOWN ON THAT STREET TURN RIGHT INTO BETHLEHEM DRIVE THEN TURN LEFT INTO THE RANK AND OFFLOAD.

RETURN TO MABOPANE: - TURN LEFT INTO BETHLEHEM DRIVE THEN RIGHT INTO OLIVER TAMBO DRIVE. TURN RIGHT INTO BOSCH STREET, TURN LEFT INTO FATIMA BAYAT DRIVE AND TURN RIGHT INTO R24 TO KRUGERSDORP. TURN LEFT INTO N4 TO THE EASTERN DIRECTION. OFFRAMP TO R512 THEN TURN RIGHT INTO 566. TURN LEFT INTO HOSPITAL ROAD THEN RIGHT INTO M17 TO MABOPANE STATION TAXI RANK.

- 7.1.1.5. BOSMAN STREET/ DAIRY MALL TAXI RANK (Origin), DAVEYTON MAIN TAXI RANK (Destination) -GPTSH(PMPTA)2909(1001XR1001K010141489)BOSMAN (DAIRY MALL TAXI RANK)DAVEYTON START AT DAIRY MALL CENTRE SITUATED ON C/O BOSMAN STREET AND JACOB MARE STREET. DRIVE INTO BOSMAN STREET TURN RIGHT INTO JACOB MARE STREET THEN TURN RIGHT AGAIN INTO ANDRIES STREET. TURN RIGHT INTO VAN BOESHOTEN AVENUE, PROCEED INTO R21 (JAN SMUTS HIGHWAY). OFF-RAMP INTO R23 (OLIFANTSFORNTEIN ROAD), TURN INTO ELMA STREET, BIRCH ROAD, M32 ZESFONTEIN ROAD, PRETORIA ROAD, GERDENHUIS ROAD, KERK STREET, LURIE ROAD, TUNTON ROAD, EISLEN STREET INTO DAVEYTON TAXI RANK. BACK TO PRETORIA ON THE SAME ROUTE INTO V/D WALT ST INTO BLOED ST TURN LEFT INTO ANDRIES ST. TURN RIGHT INTO SCHEIDING ST THEN RIGHT INTO BOSMAN ST & LEFT INTO DAIRY MALL TAXI RANK.
- 7.1.1.6. BOSMAN STREET/ DAIRY MALL TAXI RANK (Origin), Komatipoort (Komatiepoort) (Destination) -GPTSH(PMPTA)2723(1001XR8201E110141488)BOSMAN (DAIRY MALL TAXI RANK) - KOMATIPOORT KOMATIPOORTFROM DAIRY MALL CENTRE TURN LEFT INTO BOSMAN STREET AND RIGHT INTO SCHOEMAN STREET, PROCEED STRAIGHT INTO N4 PASS THE FOLLOWING TOWNS BROKONSPRUIT, WITBANK, MIDDLEBURG, BELFAST, WATERVAL BOVEN, NELSPRUIT, KWANYAMAZANE, MATSULU, MALELANE & HECTORSPRUIT INTO KOMATIPOORT TURN LEFT INTO THE TAXI RANK. RETURN TO PRETORIA ON THE SAME ROUTE.
- 7.1.1.7. Dairy Mall (Bosmam Str) (Origin), Pietersburg Industrial (Pietersburg) (Destination) -GPTSH(PMPTA)2701(1000L052083S10138202)FROM DAIRY MALL CENTRE TURN INTO BOSMAN STREET & RIGHT INTO SCHOEMAN STREET, TURN LEFT INTO N1 NORTH FREEWAY & PRCEED STRAIGHT, TURN LEFT INTO NABOOMSPRUIT, DRIVE THROUGH N1 TO MOKOPANE (POTGIETERSRUS). PASS MOKOPANE TOWN TO POLOKWANE ON N1 STILL. INTO GROBELAAR STREET, TURN LEFT INTO DAHL ST & RIGHT INTO EXCELSIOR ST, OFFLOAD & PROCEED ON THE SAME STREET, TURN RIGHT INTO PRESIDENT KRUGER ST TO THE RANK TO OFFLOAD. BACK ON THE SAME ROUTE TO PRETORIA & RIGHT INTO STORMVOEL RD (M8). LEFT INTO C.R. SWART HIGHWAY & TURN RIGHT INTO M5 SOUTPANBURG RD, PROCEED STRAIGHT INTO BLOED ST, TURN LEFT INTO ANDRIES ST & RJGHT INTO SCHEIDING ST, TURN RIGHT INTO BOSMAN ST & LEFT INTO THE DAIRY MALL CENTRE TAXI RANK. THE PURPOSE FOR DRIVING THROUGH THE STREETS IS TO OFFLOAD.

7.1.1.8. Dairy Mall (Bosmam Str) (Origin), Giyani Taxi Rank (Destination) -

GPTSH(PMPTA)2715(1000L05001EP10141977)FROM DAIRY MALL CENTRE TURN INTO BOSMAN STREET & RIGHT INTO SCHOEMAN STREET, TURN LEFT INTO N1 NORTH FREEWAY & PRCEED STRAIGHT, TURN LEFT INTO NABOOMSPRUIT, DRIVE THROUGH N1 TO MOKOPANE (POTGIETERSRUS). PASS MOKOPANE TOWN TO POLOKWANE ON N1 STILL. INTO GROBELAAR STREET, TURN LEFT INTO R81 PROCEED STRAIGHT INTO THABAMOOPO, TURN RIGHT TO R36 & LEFT TO R81. STRAIGHT TO GIYANI TOWN TURN RIGHT INTO MAIN STREET RIGHT INTO THE GIYANI TAXI RANK. BACK ON THE SAME ROUTE TO PRETORIA & RIGHT INTO STORMVOEL RD (M8). LEFT INTO C.R. SWART HIGHWAY & TURN RIGHT INTO M5 SOUTPANBURG RD, PROCEED STRAIGHTINTO BLOED ST, TURN LEFT INTO ANDRIES ST & RJGHT INTO SCHEIDING ST, TURN RIGHT INTO BOSMAN ST & LEFT INTO THE DAIRY MALL CENTRE TAXI RANK. THE PURPOSE FOR DRIVING THROUGH THE STREETS IS TO OFFLOAD.

7.1.1.9. Dairy Mall (Bosmam Str) (Origin), Ladybrand (Ladybrand) (Destination) -

GPTSH(PMPTA)2716(1000L072012T10141978)BOSMAN (DAIRY MÁLL TAXI RANK)- FICKSBURG START AT DAIRY MALL CENTRE SITUATED ON C/O BOSMAN STREET AND JACOB MARE STREET. DRIVE INTO BOSMAN STREET TURN LEFT INTO JACOB MARE STREET THEN TURN LEFT AGAIN INTO R101 0 SCHUBART STREET. IT WILL AUTOMATICALLY TURN INTO R28 – BEN SCHOEMAN HIGHWAY TURN LEFT INTO N3 AND TURN RIGHT INTO N12 AND TURN LEFT INTO R59 PROCEED STRAIGHT PASS VEREENIGING AND TURN LEFT INTO R716, TURN RIGHT INTO R82, THEN LEFT INTO R57 PASS HEILBRON TO PIETERSTEIN AND RIGHT INTO R707 PASS LENDLEY AND ARLINGTON INTO N5 AND RIGHT INTO R70 TO ROSENDAAL TAOWN RIGHT INTO R26 AND TURN LEFT INTO R57 PASS HEILBRON TO PIETERSTEIN AND LOADBACK ON THE SAME ROUTE BACK TO PRETORIA, ENTER THE TOWN WITH R101 – POTGIETER STREET. TURN RIGHT INTO BOOM STREET TO THE EAST, TURN RIGHT INTO BLOED STREET. DRIVE INTO THE RANK TO OFFLOAD AND BACK INTO BLOED STREET TURN LEFT INTO ADDRIES STREET. TURN RIGHT INTO SCHEDING STREET THEN TURN RIGHT INTO ADDRIES STREET. TURN RIGHT INTO SCHEDING STREET THEN TURN RIGHT INTO BOSMAN STREET AND LEFT INTO ADDRIES STREET. TURN RIGHT INTO SCHEDING STREET THEN TURN RIGHT INTO BOSMAN STREET AND LEFT INTO ADDRIES STREET. TURN RIGHT INTO SCHEDING STREET THEN TURN RIGHT INTO BOSMAN STREET AND LEFT INTO THE TAXI RANK.

ALTERNATIVE ROUTE

FROM PETURS STEYN PROCEED ON R57 REITZ AND TURN RIGHT INTO R26 TO BETHLEHAEM THEN PROCEED THROUGH KLOOF ROAD TO R26 INTO FOURIESBURG. PASS FOURISBURG THROUGH R26 TO FICKSBURG. ALTERNATIVE:

START AT DAIRY MALL CENTER SITUATED ON BOSMAN STREET AND JACOB MARE STREET. DRIVE INTO BOSMAN STREET TURN LEFT INTO JACOB MARE STREET AND TURN LEFT AGAIN INTO R101 SCHUBART STREET.

IT WILL AUTOMATICALLY TURN INTO R28-BEN SCHOEMAN HIGH WAY THEN TURN LEFT INTO N3 AND TURN RIGHT INTO N12 AND TURN LEFT INTO R59 PROCEED STRAIGHT AND PASS VEREENIGING AND TURN LEFT INTO R716, TURN RIGHT INTO R82, THEN LEFT INTO R57 PASS HEILBRON TO PIETER STEIN AND RIGHT INTO R707 PASS LENDLEY AND ARLINGTON INTO N5 AND RIGHT INTO R70 TO ROSENDAAL TOWN AND TURN RIGHT INTO R26 AND TURN LEFT INTO EINDE STREET AND LEFT INTO FICKSBURG TAXI RANK. OFF LOAD AND LOAD BACK ON THE SAME ROUTE BACK TO PRETORIA, ENTER THE TOWN WITH THE R101 POTGIETER STREET. TURN RIGHT ON BOOM STREET TO THE EAST, TURN RIGHT INTO BLOED STREET. DRIVE INTO SCHEINDING STREET THEN TURN RIGHT INTO BOSMAN STREET AND LEFT INTO BLOED STREET.

ALTERNATIVE:

FROM PETRUS STEYN PROCEED ONR57 REITZ AND TURN RIGHT INTO R26 TO BETHLEHEM THEN PROCEED THROUGH KLOOF ROAD TO R26 INTO FOURIESBURG. PASS FOURIESBURG THROUGH R26 TO FICKSBURG.

7.1.1.1 Dairy Mall (Bosmam Str) (Origin), GERMISTON STATION MAIN TAXI RANK (Destination) -GPTSH(PMPTA)2703(1000L01001N310141980)FROM DAIRY MALL CENTRE INTO BOSMAN ST TURN LEFT INTO JACOB MARE ST LEFT AGAIN INTO SCHUBART (R101). IT WILL AUTOMATICALLY TURN INTO BEN SCHOEMAN HIGHWAY (R28), OFF RAMP INTO N3 & OFFRAMP TO M2. TURN RIGHT INTO REFINERY RD TURN LEFT INTO JACK ST & WILL PROCEED INTO PARK AVE & TURN RIGHT INTO RAILWAY ST & LEFT INTO GERMISTON TAXI RANK. RETURN BACK TO PRETORIA. INTO 1ST AVE TURN RIGHT INTO LELLPOIDT ST TURN LEFT INTO PARK PROCEED INTO JACK ST INTO M2 THEN INTO N3 NORTH. JOIN N1 NORHT INTO R28(BEN SCHOEMAN HIGHWAY) INTO R101 POTGIETER ST,

TURN RIGHT INTO BOOM ST INTO BLOED ST TURN LEFT INTO ANDRIES ST. TURN RIGHT INTO SCHEIDING ST THEN RIGHT INTO BOSMAN ST & LEFT INTO DAIRY MALL TAXI RANK.

7.1.1.1 Dairy Mall (Bosmam Str) (Origin), Bushbuckridge (Bushbuckridge Rural) (Destination) -GPTSH(PMPTA)2712(1000L0820AMP10141974)FROM DAIRY MALL CENTRE TURN LEFT INTO BOSMAN STREET AND RIGHT INTO SCHOEMAN STREET, PROCEED STRAIGHT AND PASS THE FOLLOWING TOWNS BROKONSPRUIT, WITBANK, MIDDLEBURG, BELFAST, WATERVAL BOVEN, INTO NELSPRUIT THROUGH N4 AND TURN LEFT INTO GENERAL DAN PIENAAR(R40) AND TURN RIGHT INTO ANDREW STREET AND INTO HERSHAL STREET AND PROCEED INTO ANDREW STREET AND RIGHT INTO GENERAL DAN PIENAAR (R40) INTO WHITE RIVER PROCEED INTO KRUGER PARK STREET AND TURN RIGHT INTO THEO KLEINHANS STREET AND RIGHT

INTO THE TAXI RANK. OFFLOAD AND BACK TO THEO KLEINHANS STREET (R538) PROCEED STRAIGHT INTO HAZYVIEW AND THE ROAD TURNS TO R40 AND PROCEED STRAIGHT WITH R40 PASS MARITI ON THE SAME ROUTE INTO BUSHBUCKRIDGE ON THAT ROUTE AND TURN LEFT INTO MAHIA TAXI RANK. PROCEED THROUGH R40 TO ACKON HOEK OFFLOAD AND LOAD BACK.

FROM BUSHBUCKRIDGE

INTO R40 VIA THE SAME ROUTE INTO WHITE RIVER TIL MIDDLEBURG TURN RIGHT TO FONTEIN ROAD. TURN LEFT INTO R555 AND OFFLOAD. TURN LEFT INTO KERK STREET AND PROCEED ON MIDDLEBURG ROAD R555 THEN INTO VOORTREKKER ROAD TURN RIGHT INTO MAIN STREET TURN RIGHT INTO EADIE STREET INTO THE TAXI RANK. BACK ON EADIE STREET AND PROCEED ON R555 INTO N4 TO THE WEST OF PRETORIA. OFFRAM ON R25 TO THE RIGHT. TURN LEFT INTO R104 –CHRUCH STREET AND OFFLOAD INSIDE THE TAXI RANK. PROCEED WITH R104 (CHURCH STREET) THEN TURN LEFT TO N4 INTO PRETORIUS STREET. TURN RIGHT INTO VAN DER WALT STREET OFFLOAD ON THE CORNER OF BLOED STREET AND TURN LEFT INTO BLOED STREET. TURN LEFT INTO SCHUBART STREET AND LEFT INTO JACOB MARE, RIGHT INTO DAIRY MALL TAXI RANK.

ALTERNATIVE ROUTE

FROM BUSHBUCKRIDGE ON R533 AND INTO GRASKOP AND ROCKY RAPID STREET OUT ON R533. TURN LEFT INTO R36 LYDENBURG WITH VILJOEN STREET BACK INTO R36 LYDENBURG WITH VILJOEN STREET BACK INTO R36 LYDENBURG WITH VILJOEN STREET BACK INTO R36 TURN RIGHT R540 TO DULLSTROOM AND ON THE SAME ROUTE TO BELFAST IN VOORTREKKER STREET AND TURN LEFT INTO VERMOOTER STREET (R33) AND RIGHT INTO N4.

- 7.1.1.1 Dairy Mall (Bosmam Str) (Origin), Lebowakgomo (Lepelle-Nkumpi Rural) (Destination) -GPTSH(PMPTA)2713(1000L052097V10141976)FROM DAIRY MALL CENTRE INTO BOSMAN ST TURN RIGHT INTO SCHOEMAN ST, TURN LEFT INTO N1 NORTH & PROCEED STRAIGHT TURN RIGHT R55 TO CONDRINGTON PASSING SETTLERS, TUINPLAAS, ROEDTAN, OFFLOAD ZEBIDIELA TAXI RANK. PROCEED TO LEBOWAKGOMO[ZONE F] TAXI RANK OFFLOAD & PROCEED TO[ZONEO A] TAXI RANK. BACK ON THE SAME ROUTE TO PRETORIA & RIGHT INTO STORMVOEL RD (M8). LEFT INTO C.R. SWART HIGHWAY & TURN RIGHT INTO M5 SOUTPANBURG RD, PROCEED STRAIGHTINTO BLOED ST, TURN LEFT INTO ANDRIES ST & RJGHT INTO SCHEIDING ST, TURN RIGHT INTO BOSMAN ST & LEFT INTO THE DAIRY MALL CENTRE TAXI RANK. THE PURPOSE FOR DRIVING THROUGH THE STREETS IS TO OFFLOAD.
- 7.1.1.1 Dairy Mall (Bosmam Str) (Origin), Kimberley Taxi Rank (Destination) -GPTSH(PMPTA)2710(1000L090011V10141972)FROM DAIRY MALL CENTRE INTO BOSMAN ST TURN LEFT INTO JACOB MARE ST LEFT AGAIN INTO SCHUBART (R101). IT WILL AUTOMATICALLY TURN INTO BEN SCHOEMAN HIGHWAY (R28), OFF RAMP INTO N14 TO THE WEST. INTO R28 PAARDEKRAAL DR. THEN TURN RIGHT INTO MAIN REEF ROAD TTHROUGH RANDFONTEIN TURN RIGHT INTO N12 PASSING THROUGH POTCHESTROOM,KLERKSDORP, WOLMARANSSTAD,BLOEMHOF,CHRISTIANA, WARRENTON INTO KIMBERLY USING THE EASIEST STREETS TO THE LONG DISTANCE TAXI RANK. BACK ON THE SAME ROUTE TO PRETORIA.

7.1.1.1 Dairy Mall (Bosmam Str) (Origin), Tzaneen (Tzaneen) (Destination) -

GPTSH(PMPTA)2711(1000L05208Q010141973)FROM DAIRY MALL CENTRE TURN LEFT INTO BOSMAN STREET AND RIGHT INTO SCHOEMAN STREET, TURN LEFT INTO N1 TO MOKOPANE (POTGIETERSRUS), PASS MAKOPANE TOWN INTO POLOKWANE THROUHG N1, PROCEED INTO GROBLER STREET, PROCEED INTO R71, PROCEED INTO BOYNE, OFF LOAD AND PROCEED TO HANNEBURG OFFLOAD AND PROCEED INTO MAKGOBASKLOOF, PROCEEED STRAIGHT THROUGH R71 TO TZANEEN AND TURN LEFT INTO AGATTA STREET, TURN RIHGT INTO CLAUDE WEATLEY STREET, TURN RIHGT INTO PICK N' PAY PUSELA TAXI RANK, OFF LOAD AND RETURN BACK THE SAME UNTIL TURN RIHGT INTO M8 STORMVOEL ROAD PRETORIA, TURN LEFT INTO CR SWART HIGH WAY AND TURN RIHGT INTO M5 SOUTPANSBURG, PROCEED STRAIHGT INTO DR. SAVAGE STREET AND RIGHT INTO BLOED STREET, TURN LEFT INTO ANDRIES STREET AND TURN RIGHT INTO SCHEIDING STREET, TURN RIGHT INTO BOSMAN AND LEFT INTO BOSMAN TAXI RANK

ALTERNATIVE ROUTE

FROM DAIRY MALL CENTER TURN LEFT INTO BOSMAN STREET AND RIGHT INTO SCHOEMAN STREET, TURN LEFT INTO N1 NORTH FREE WAY AND PROCEED STRAIGHT, TURN LEFT INTO NABOOMSPRUIT, DRIVE THROUGH N1 TO MOKOPANE PREVIOUSLY CALLED POTGIETERSRUS. PASS MOKOPANE TOWN INTO POLOKWANE THROUGH N1 AND INTO GLOBERLAAR STREET, PROCEED STRAIGHT INTO R56, PROCEED STRAIGHT AND DROP OFF AT GA-SEKGOPO VILLAGE, PROCEED STRAIGHT INTO MOEKETSI VILLAGE, PROCEED STRAIGHT AND TURN LEFT INTO MODJADJI'S KRILL ROUTE, PROCEED AND TURN LEFT INTO GAKGAPANE VILLAGE, DROP OFF, RETURN TO MODJADJI'S KRAAL ROUTE AND PROCEED TO TURN LEFT INTO DANNIE JOUBERT STREET IN TZANEEN, TURN LEFT INTO AGATHA STREET PROCEED NORTHWARDS, AND TURN RIGHT INTO CLAUDE WHEATLEY STREET, AND TURN INTO PICK N PAY PUSELA TAXI RANK, OFF LOAD AND RETURN BACK THE SAME ROUTE TO PRETORIA AND TURN RIGHT INTO M8 STORMVOEL ROAD, LEFT INTO C.R SWART HIGH WAY AND TURN RIGHT INTO M5 SOUTPANSBURG, PROCEED STRAIGHT INTO DR.

SAVAGE STREET AND RIGHT INTO BLOED STREET, TURN LEFT INTO ANDRIES STREET AND RIGHT INTO SCHEIDING STREET, TURN RIGHT INTO BOSMAN STREET AND TURN LEFT INTO BOSMAN TAXI RANK. THE PURPOSE OF DRIVING THROUGH THE ABOVE

7.1.1.1 Dairy Mall (Bosmam Str) (Origin), Fetakgomo Rural (Destination) -

GPTSH(PMPTA)2709(1000L051005L10141971)BOSMAN (DAIRY MALL TAXI RANK) APPEL/GA-NKOANA FROM DAIRY MALL CENTRE INTO BOSMAN ST & RIGHT INTO SCHOEMAN ST, TURN LEFT TO N1 NORTH RIGHT TO ZAMBEZI DR LEFT TO MOLOTO RD (R573) PASS MOLOTO ,KWA-MHLANGA, KWAGGAFONTEIN,SIYABUSWA. PROCEED STRAIGHT THROUGH MARBLE HALL PROCEED INTO 1ST ST TURN RIGHT FICUSS ST PROCEED STRAIGHT ON THE GRAVEL ROAD TO APEL (GA-NKOANA) VILLAGE TAXI RANK. BACK ON THE SAME ROUTE TO PRETORIA & RIGHT INTO STORMVOEL RD (M8). LEFT INTO C.R. SWART HIGHWAY & TURN RIGHT INTO M5 SOUTPANBURG RD, PROCEED STRAIGHT INTO BLOED ST, TURN LEFT INTO ANDRIES ST & RJGHT INTO SCHEIDING ST, TURN RIGHT INTO BOSMAN ST & LEFT INTO THE DAIRY MALL CENTRE TAXI RANK. THE PURPOSE FOR DRIVING THROUGH THE STREETS IS TO OFFLOAD.

7.1.1.1 Dairy Mall (Bosmam Str) (Origin), Vryburg (Vryburg) (Destination) -

GPTSH(PMPTA)2708(1000L062015Y10141969)START AT DAIRY MALL CENTRE SITUATED ON C/O BOSMAN STREET AND JACOB MARE STREET. DRIVE INTO BOSMAN STREET TURN LEFT INTO JACOB MARE STREET THEN TURN LEFT AGAIN INTO R101 SCHUBART STREET. IT WILL AUTOMATICALLY TURN INTO R28 – BEN SCHOEMAN HIGHWAY OFFRAMP TO JOIN N14 TO THE EASTERN DIRECTION TILL YOU TURN RIGHT ON N14 TO VENTERSDORPL PASS THE FOLLOWING TOWNS ON THE SAME ROUTE: COLIGNY, BESIESVLEI, SANNIESHOF, AND DELAREYVILLE. STILL ON THE SAME ROUTE UNTIL YOU REACH A T-JUNCTION TURN RIGHT INTO R34 INTO VRYBURG. TURN LEFT INTO MOLOPE ROAD THEN RIGHT INTO THE TAXI RANK. PASSENGERS MAY BE OFFLOADED ONT ROUTE AND NO PASSENGERS MAY BE LOADED ON THE ROUTE. LOAD AND RETURN ON THE SAME ROUTE BACK TO PRETORIA, ENTER THE TOWN WITH R101- POTGIETER STREET. TURN RIGHT ON BOOM STREET TO THE EAST, TURN RIGHT INTO BLOED STREET. DRIVE INTO THE RANK TO OFF-LOAD AND BACK INTO BLOED STREET TURN LEFT INTO ANDRIES STREET. TURN RIGHT INTO SCHEIDING STREET THEN TURN RIGHT INTO JACOB MARE STREET. BOSMAN STREET AND LEFT INTO THE RANK.

ALTERNATIVE ROUTE TO VRYBURG

START AT DAIRY MALL CENTRE SITUATED ON THE C/O BOSMAN STREET AND JACOB MARE STREET. DRIVE INTO BOSMAN STREET TURN LEFT ON R104-CHURCH STREET TO THE EAST. PROCEED STRAIGHT ON THE SAME ROUTE INTO R27. TURN LEFT INTO R560. TURN LEFT ON R24 INTO MAGALIES TURN RIGHT INTO P47-2 TO DERBY AND PROCEED STRAIGHT THROUGH P47-2 TO KOSTER. TURN LEFT INTO R52 TO LITCHENBURG. TURN LEFT INTO R505 AND RIGHT BACK TO R52 PROCEED TO BESIESVLEI. TURN RIGHT INTO N14 PASSING THE SANNIESHOF & DELAREYVILLE ON THAT ROUTE. STILL ON THE SAME ROUTE UNTIL YOU REACH A T-JUNCTION TURN RIGHT INTO R34 INTO VRYBURG. TURN LEFT INTO MOLOPE ROAD THEN RIGHT INTO THE TAXI RANK. LOAD AND RETURN ON THE SAME ROUTE BACK TO PRETORIA, ENTRE THE TOWN WITH R104 – CHURCH STREET TURN LEFT INTO DF MALAN DRIVE. TURN RIGHT INTO BLOED STREET. DRIVE INTO THE RANK TO OFF-LOAD AND BACK INTO BLOED STREET TURN LEFT INTO ANDRIES STREET. TURN RIGHT INTO RIGHT INTO RIGHT BOSMAN STREET AND LEFT INTO ANDRIES STREET. TURN RIGHT INTO RIGHT INTO RIGHT BOSMAN STREET AND LEFT INTO ANDRIES STREET. TURN RIGHT INTO RIGHT INTO RIGHT BOSMAN STREET AND LEFT INTO ANDRIES STREET. TURN RIGHT INTO RIGHT INTO RIGHT BOSMAN STREET AND LEFT INTO ANDRIES STREET. TURN RIGHT INTO RIGHT BOSMAN STREET AND LEFT INTO ANDRIES STREET. TURN RIGHT INTO SCHEIDING STREET TURN RIGHT BOSMAN STREET AND LEFT INTO THE RANK.

- 7.1.1.1 Dairy Mall (Bosmam Str) (Origin), Ellisras (Ellisras) (Destination) -GPTSH(PMPTA)2706(1000L05201KK10141968)FROM DAIRY MALL CENTRE INTO BOSMAN ST & RIGHT INTO SCHOEMAN ST, TURN LEFT TO N1 NORTH TURN LEFT INTO R33 INTO MODIMOLLE ON POTGIETER ST & PROCEED R33 TO VAALWATER PROCEED AGAIN ON R33 TO ELLISRUS TURN RIGHT INTO R517 LEFT INTO ELLISRUS LONG DIST TAXI RANK. BACK ON THE SAME ROUTE TO PRETORIA & RIGHT INTO STORMVOEL RD (M8). LEFT INTO C.R. SWART HIGHWAY & TURN RIGHT INTO M5 SOUTPANBURG RD, PROCEED STRAIGHT INTO BLOED ST, TURN LEFT INTO ANDRIES ST & RJGHT INTO SCHEIDING ST, TURN RIGHT INTO BOSMAN ST & LEFT INTO THE DAIRY MALL CENTRE TAXI RANK. THE PURPOSE FOR DRIVING THROUGH THE STREETS IS TO OFFLOAD.
- 7.1.1.1 Dairy Mall (Bosmam Str) (Origin), BENONI STATION TAXI RANK (Destination) -GPTSH(PMPTA)2704(1000L01000P110141961)FROM DAIRY MALL CENTRE INTO BOSMAN ST TURN RIGHT INTO JACOB MARE ST RIGHT INTO ANDRIES ST TURN RIGHT INTO VAN BOESHOTENST AVE, PROCEED INTO R21 JAN SMUTS HIGHWAY. OFF RAMP INTO R25 THEN HIGH RD, GREAT NORTH RD BUNYANE ST, ST HARPUR AVE, LIVERPOOL ST LUTTON RD, INTO BENONI TAXI RANK. BACK TO PTA ON THE SAME ROUTE INTO V/D WALT ST INTO BLOED ST TURN LEFT INTO ANDRIES ST. TURN RIGHT INTO SCHEIDING ST THEN RIGHT INTO BOSMAN ST & LEFT INTO DAIRY MALL TAXI RANK.

1) AOGPGP0120840 2) HJ MOUKANGWE 6901075354087	3) 14255 MAMELODI EAST, MAMELODI EAST,
3	PRETORIA, 0122 Mamelodi Local Long Distance Taxi
	Association

4) not available New OL

5) 1 x 15 (Seating) Gazette Number: GPGTSHW816 (13 Dec 2016)

7.1.) Proposed List of Routes

6)

7.1.1.) Minibus taxi-type service

7.1.1.1. DENNEBOOM STATION MAIN TAXI RANK (Origin), BELLE OMBRE MAIN TAXI RANK (Destination) -GPTSH(MALLDTA)2001.A1(1001MY1001R900056746)FROM DENNEBOOM STATION MAIN TAXI RANK, LOAD, TURN LEFT INTO TSAMAYA ROAD, PROCEED INTO STORMVOEL ROAD, PROCEED TO WATLOO STATION, OFFLOAD AND LOAD, PROCEED TO EERSTERUS STATION, OFFLOAD AND LOAD, PROCEED TO EASTLY SHOPPING CENTER, OFFLOAD AND LOAD, PROCEED AND TURN LEFT INTO C.R SWART AVENUE, PROCEED INTO MICHEAL BRINK STREET, PROCEED TO VILLERIA, DROP OFF AN DLOAD, PROCEED TO GEZINA, DROP OFF AND LOAD, PROCEED AND TURN LEFT INTO HF VERWOERD 9TH AVENUE, DROP OFF AND LOAD, TURN RIGHT INTO DOCTOR SAVAGE ROAD, PROCEED TO HF VERWOERD HOSPITAL, DROP OFF AND LOAD, PROCEED AND TURN RIGHT INTO BLOED STREET, PROCEED TO PRINSLOO TAXI RANK, OFFLOA, PROCEED AND TURN RIGHT INTO JERUSALEM STREET, PROCEED AND TURN RIGHT INTO BOOM STREET, OFFLOAD, PROCEED TO MARABASTAD/BELLE OMBRE MAIN TAXI RANK, OFFLOAD AND LOAD,

RETURN ROUTE:

FROM MARABASTAD/BELLE OMBRE MAIN TAXI RANK, LOAD, TURN LEFT INTO BOOM STREET, TURN LEFT INTO VOORTEKKER ROAD, PROCEED AND TURN RIGHT INTO FREDERIKA STREET, OFFLOAD AND LOAD, TURN RIGHT INTO FRATES STRET, PROCEED AND TURN LEFT INTO MICHAEL BRINK STREET, OFFLOAD AND LOAD,...CONTINUE USING SAME ROUTE AS TAKEN WHEN COMING TO BELLE OMBRE, ALL THE WAY BACK TO DENNEBOOM STATIO MAIN TAXI RANK.

7.1.1.2. DENNEBOOM STATION MAIN TAXI RANK (Origin), Pretorius & Van Der Waldt (Pretorius & Van Der Waldt) (Destination) - GPTSH(MALLDTA)2002(1001MY1000L800056748)FROM DENNEBOOM STATION MAIN TAXI RANK, LOAD, TURN LEFT INTO MASAKHANE ROAD, PROCEED STRAIGHT INTO WATLOO ROAD, TURN RIGHT INTO PRETORIA STREET, PROCEED TO SILVERTON, OFFLOAD AND LOAD, PROCEED STRAIGHT INTO CHURCH STREET, OFFLOAD AND LOAD, PROCEED AND TURN RIGHT INTO VAN DER WALT STREET, OFFLOAD AND LOAD.

RETURN ROUTE:

FROM PRETORIA VAN DER WALT STREET INFORMAL TAXI, LOAD, TURN RIGHT INTO BOOM STREET, TURN RIGHT INTO PRINSLOO STREET, PROCEED AND TURN LEFT INTO CHURCH STREET,...PROCEED USING THE SAME ROUTE BACK TO DENNEBOOM STATION MAIN TAXI RANK.

7.1.1.3. DENNEBOOM STATION MAIN TAXI RANK (Origin), MAMELODI DENNEBOOM TAXI RANK (Destination) -GPTSH(MALLDTA)2003(1001MY1001KB00056749)FROM DENNEBOOM TAXI RANK LOAD AND PROCEED AND TURN RIGHT INTO TSAMAYA, PROCEED AND TURN RIGHT INTO BUFFERZONE SECTION, OFFLOAD AND LOAD, PROCEED TO IKAGENG SECTION, OFFLOAD AND LOAD, PROCEED TO EXTENTION 6, OFFLOAD AND LOAD ALL THE WAY, PROCEED TO EXTENTION 5, OFFLOAD AND LOAD.

RETURN ROUTE, FROM EXTENTION 5 TO DENNEBOOOM, FROM EXTENTION FIVE LOAD, RETURN USING THE SAME ROUTE, LOADING AND OFFLOADNG ALL THE WAY.

- 7.1.1.4. DENNEBOOM STATION MAIN TAXI RANK (Origin), MAMELODI DENNEBOOM TAXI RANK (Destination) -GPTSH(MALLDTA)2005(1001MY1001KB00056751)FROM DENNEBOOM TAXI RANK TURN RIGHT INTO TSAMAYA ROAD, PROCEED AND TURN RIGHT INTO SHILOVANE STREET, PROCEED AND TURN LEFT INTO HANS STRYDOM STREET, PROCEED AND TURN RIGHT INTO HECTOR PETERSON, PROCEED AND PASS PHASE 5 SECTION, PROCEED TO SECTION 11, OFFLOAD AND LOAD, PROCEED TO SECTION EXTENTION 22, OFFLOAD AND LOAD AFTER TRAFFIC CIRCLE MAKE A U-TURN INTO HECTOR PETERSON AND RETURN USING THE SAME ROUTE.
- 7.1.1.5. DENNEBOOM STATION MAIN TAXI RANK (Origin), MAMELODI DENNEBOOM TAXI RANK (Destination) -GPTSH(MALLDTA)2004(1001MY1001KB00056750)FROM DENNEBOOM TAXI RANK , LOAD AND TURN RIGHT INTO TSAMAYA ROAD , OFFLOAD AND LOAD , PROCEED TO MAHUBE VALLEY , TURN RIGHT INTO BOKAMOSO ROAD , OFFLOAD AND LOAD , PROCEED AND TURN RIGHT INTO HECTOR PETERSON STREET , OFFLOAD AND LOAD , PROCEED AND TURN LEFT INTO TSAMAYA ROAD , OFFLOADN AND LOAD ALONG THE WAY ,AND TURN LEFT INTO DENNEBOOM TAXI RANK , OFFLOAD AND LOAD.

RETURN USING SAME ROUTE

7.1.1.6. DENNEBOOM STATION MAIN TAXI RANK (Origin), MACHIDING MAIN TAXI RANK* (Destination) -

GPTSH(MALLDTA)2006.INP(1001MY10021Q00056755)FROM DENNEBOOM STATION MAIN TAXI RANK, LOAD, TURN RIGHT INTO TSAMAYA ROAD, TURN LEFT INTO HANS STRYDOM ROAD, PROCEED STRAIGHT INTO R573, PROCEED AND TURN RIGHT INTO MOLOTO ROAD, PROCEED AND PASS KWA MHLANGA, PROCEED AND TURN RIGHT INTO DENILTON TAXI RANK, OFFLOAD ONLY, PROCEED AND TURN RIGHT INTO MOLOTO ROAD, PROCEED AND TURN LEFT INTO MACHIDING ROAD, PROCEED AND TURN RIGHT INTO MACHIDING MAIN TAXI RANK, OFFLOAD AND LOAD.

RETURN BACK USING SAME ROUTE:

7.1.1.7. DENNEBOOM STATION MAIN TAXI RANK (Origin), KWANDEBELE – KWA MHLANGA MAIN TAXI RANK* (Destination) - GPTSH(MALLDTA)2007.INP(1001MY10021R00056758)FROM DENNEBOOM STATION MAIN TAXI RANK, LOAD, TURN RIGHT INTO TSAMAYA ROAD, PROCEED AND TURN LEFT INTO HANS STRYDOM ROAD, PROCEED STRAIGHT R573, PROCEED AND TURN RIGHT INTO MOLOTO ROAD, PROCEED AND TURN LEFT INTO KWA MHLANGA TAXI RANK, OFFLOAD AND LOAD.

RETURN BACK USING SAME ROUTE.

7.1.1.8. DENNEBOOM STATION MAIN TAXI RANK (Origin), FALBANK MAIN TAXI RANK* (Destination) -GPTSH(MALLDTA)2008.INP(1001MY10021S00056759)FROM DENNEBOOM STATION MAIN TAXI RANK, LOAD, TURN RIGHT INTO TSAMAYA ROAD, PROCEED AND TURN LEFT INTO HANS STRYDOM STREET, PROCEED STRAIGHT INTO R573, PROCEED AND TURN RIGHT INTO MOLOTO ROAD, PROCEED TO MOLOTO VILLAGE, OFFLOAD, PROCEED AND TURN INTO R568, PROCEED AND TURN LEFT INTO VALBANK ROAD, PROCEED AND TURN RIGHT INTO VALBANK MAIN TAXI RANK. OFFLOAD AND LOAD.

RETURN BACK USING SAME ROUTE

- 7.1.1.9. DENNEBOOM STATION MAIN TAXI RANK (Origin), BELLE OMBRE MAIN TAXI RANK (Destination) -GPTSH(MALLDTA)2001(1001MY1001R900056743)FROM DENNEBOOM STATION MAIN TAXI RANK, LOAD, TURN LEFT INTO TSAMAYA ROAD, PROCEED INTO STORMVOEL ROAD, PROCEED TO WATLOO STATION, OFFLOAD AND LOAD, PROCEED TO EERSTERUS STATION, OFFLOAD AND LOAD, PROCEED TO EASTLY SHOPPING CENTER, OFFLOAD AND LOAD, PROCEED AND TURN LEFT INTO C.R SWART AVENUE, PROCEED TO KILNER PARK SHOPPING CENTER, OFFLOAD AND LOAD, PROCEED AND TURN RIGHT INTO SOUTPANSBERG ROAD, OFFLOAD AND LOAD, PROCEED TO QUEENSWOOD SHOPPING CENTER, OFFLOAD AND LOAD, PROCEED TO RIETEN DALE OLD AGE HOSPITAL, OFFLOAD AND LOAD, PROCEED STRAIGHT INTO DOCTOR SAVAGE ROAD, TURN RIGHT INTO BLOED STREET, PROCEED TO BLOED STREET TAXI RANK, OFFLOAD, PROCEED AND TURN RIGHT INTO JERUSALEM STREET, OFFLOAD, TURN RIGHT INTO BOOM STREET, OFFLOAD, PROCEED TO MARABASTAD/BELLE OMBRE MAIN TAXI RANK, OFFLOAD AND LOAD, RETURN BACK USING THE SAME ROUTE.
- 7.1.1.1 DENNEBOOM STATION MAIN TAXI RANK (Origin), Monsterloos (Greater Groblersdal Rural) (Destination) -GPTSH(MALLDTA)2011(1001MY520B5S10170127)FROM DENNEBOOM TAXI RANK VIA TSAMAYA ROAD, TURN LEFT AT HANS STRYDJOM ROAD, PROCEED AND JOIN R573 ROAD, TURN RIGHT AT MOLOTO ROAD, PROCEED STRAIGHT PAST KWAMHLANGA, TURN RIGHT AT MOTETI ROAD PAST PHILADELPHIA HOSPITAL. TURN LEFT AT R25 ROAD, PROCEED RIGHT AT R33 ROAD AND PROCEED PAST GROBLERSOAL THROUGH JAN VAN RIEBECK STREET, TURN LEFT AT MOTETEMA ROAD, PROCEED PAST MOTETEMA, PROCEED PAST TAFELKOP, TURN RIGHT AT R759 ROAD PROCEED AND GET INTO MONSERLUS TAXI RANK, OFFLOAD AND LOAD RETURN BACK TO DENNEBOOM TAXI RANK USING THE SAME ROUTE.
- 7.1.1.1 MAMELODI DENNEBOOM TAXI RANK (Origin), Akasia (Northern Pretoria) (Destination) -GPTSH(MALLDTA)2012(1001KB1201GG00170129)MAMELODI TO WONDERPARK FROM MAMELODI EAST TAXI RANK(MAHUBE) TURN RIGHT INTO HANS STRYDJOM, TURN LEFT INTO BAVIAANSPOORT WEG, PROCEED INTO ZAMBESI DRIVE, PROCEED PASS KOLONADE SHOPPING COMPLEX OFFLOADING, PROCEED PASS SINOVILLE. OFFLOAD AND PROCEED PASS WONDERBOOM STATION, OFFLOAD AND TURN LEFT INTO GERITZ MARITZ STREET, PROCEED AND TURN LEFT INTO BRITS ROAD, PROCEED AND TURN RIGHT INTO WONDERPARK SHOPPING CENTRE. OFFLOAD AND LOAD, RETURN BACK TO MAMELODI EAST (MAHUBE) TAXI RANK USING THE SAME ROUTE.
- 7.1.1.1 MAMELODI DENNEBOOM TAXI RANK (Origin), Daveyton Square (Daveyton Square) (Destination) -GPTSH(MALLDTA) 2113(1001KB1000P610195630)From Mahube Maxcity Taxi Rank turn left into M8 proceed to Hans Strydom (Solomon Mahlangu) M10 road load and offload, pass Vista University load and offload proceed to Nellmaphius load and offload proceed to Trade Centre Six Fountains load and offload , proceed turn left into Graham road M6 (Onbekend), proceed pass Silverlakes offload and turn into R25 load and offload , proceed pass Wellbekend Police Station load and offload, turn left into R50 Delmas road proceed and turn right into Hollfontein road proceed into Ethwathwa proceed into Esselen street load and offload, proceed into the Circle turn left and proceed into SquareTaxi

Rank load and offload using the same route back to Mamelodi Maxcity Taxi Rank.

On return:From Square Mall Taxi Rank turn right into Esselen street straight to the Circle Jan Heald street proceed straight to Kingsway road and turn right into Pretoria R51, proceed straight into M44 Bronkhorspruit road and turn left into Pamona M32, proceed straight into R24 and turn right, proceed into R21 to N1 North, proceed into N4 East ramp, proceed into Watermeyer off ramp North, proceed straight into Watloo road over Masakhane Bridge into Tsamaya turn right into Denneboom Taxi Rank load and offload, proceed into Tsamaya turn right and proceed to Mahube Maxcity Taxi Rank, turn back using the same route to Daveyton Square Taxi Rank.

From Square Mall Taxi Rank turn right into Esselen street straight to the Circle Jan Heald street proceed straight to Kingsway road and turn right straight to Springs road R51 turn right into M44 Bronkhorspruit road, turn left into M32 Pamona road, proceed into R23 and proceed into R21 to N1 North, proceed into Stormvoel offramp, proceed and turn right into Stormvoel road, proceed into baviaanspoort and turn left and proceed turn right into Eastlynn Satelite Taxi rank load and offload, proceed into Stormvoel road proceed load and offload pass Eersterust load and offload, proceed into Denlyn Satelite Taxi Rank load and offload, proceed into Tsamaya road turn right into Denneboom Taxi Rank load and offload, proceed to Mahube Maxcity Taxi Rank.

7.1.1.1 MAHUBE VALLEY (MAMELODI EAST) (Origin), CENTURION CBD MAIN TAXI RANK (Destination) -

GPTSH(MALLDTA)2114(1000PR1001U900195631)From Mahube Maxcity Taxi Rank turn left to Hans Strydjom Road proceed turn left into Hector Peterson Avenue proceed to Lusaka at Trafic Circle on Konyane Street offload and load and get back to Hector Peterson Road proceed into Hector Peterson Avenue proceed past Kgarara Avenue on the left proceed past Tepanyeko Avenue on the right proceed pick - up at corner at Tshukudu street next to Victory General Dealer proceed past Meetsee – A – Bophelo Primary School on the right proceed past Benjamin Seema street proceed past Maswanganye street proceed past Benjamin Seema street on the right proceed Shubane Street on the left past Napasadi Street on the right proceed past the clinic on the left past Ndwandwa Street on the right past Rev. Smith Street on the right turn left into Hans Strydjom proceed past Shilovane Street proceed past Mohwelere street / Hintercand Avenue and Vista University Campus on the right proceed past Hartherland Landfill Road on the left proceed past Nellmapuis on the right proceed past Alwyn street on the right proceed past Pretoria road (104) proceed and turn right into the N4 Pretoria highway past Gateway industrial park on the right proceed to Simon Vermooten drive off- ramp on the left past Rousseau road off - ramp on the left past Watermeyer street off -ramp on the left proceed past CSIR on the left and turn left into the (N1) Johannesburg proceed past the King highway bridge proceed past Meiring Nause (M6) off - ramp on the laft proceed past Lynnwood road off- ramp on the left past Garsfontein road bridge (M10) proceed past Rigel Avenue off-ramp on the left proceed past OR Tambo International Airport (21) proceed at (M18) Botha Avenue. From (N1) Johannesburg South proceed on (M18) Botha Avenue and turn right into Alexandra roads proceed past Jean Avenue proceed past Agri company offices on the right offload and load proceed and turn left into john Vooster Drive (M17) proceed past the engine garage on the right proceed past the highveld Spar shopping centre on the right offload and load proceed past Golf Estate on the left offload and load proceed past Golf Estate on the left offload and load past Damelin College on the right on the right and proceed past Nellmapius Raod and turn right into South downs Mall drop off and load proceed and back with John Vooster Drive (M17) to the CBD Taxi Rank, Centurion Drop Off. RETURN JOURNEY

Pick- up from the CBD Taxi Rank in Centurion turn right into Lechen Avenue and turn right into South Street past Continental Tyres and Tiger Wheel and tyre and turn right into Heuwel Street proceed and turn left into John Vooster Drive 0(M17) proceed past the Centurion gate Mall and turn left into (N1) Polokwane Highway and proceed in the same route in reverse and drop – off Lusaka at the Traffic Circle on Kenyana street.

7.1.1.1 MAHUBE VALLEY (MAMELODI EAST) (Origin), Akasia (Northern Pretoria) (Destination) -

GPTSH(MALLDTA)2012A1(1000PR1201GG00195633)From Mamelodi East Taxi Rank (Mahube) turn left into Tsamaya Drive proceed at Balebogeng turn right into Cross Street proceed turn left into Ledwaba street proceed turn left into Sibande street proceed turn left into Tsomo Street proceed at the Traffic Circle turn left into Shabangu Street proceed at Maseko temporary allocated Taxi Rank load and turn right into Pitje Street proceed at Traffic Circle turn left into Sekhukhune Street proceed at Traffic Circle turn right into Kubone Street proceed at Traffic Circle turn left into Maphalla Street proceed at Traffic Circle load and turn left into Denneboom Drive proceed turn right at Stormvoel Road proceed turn right Jan Cotzee Street proceed at Spar Shopping Centre offload proceed at Baviaan Road turn right proceed turn left into Zambezi Drive using our original Road to Akasia and back.

- 7.1.1.1 DENNEBOOM/MAMELODI EAST TAXI RANK (Origin), DENNEBOOM\MAMELODI MAIN TAXI RANK (Destination) -GPTSH(MALLDTA)2115(1001QA1001P900195634)Dennboom into Tsamaya road and turn left and proceed into Stormvoel road proceed and pass Eersterus load and offload and proceed straight to East Lynn load and offload and proceed into Traffic Circle turn right into Fry Street proceed and turn left into Benswart Street proceed into Cordonia street offload and load proceed into Waverley Mall load and offload turn left into Heritzog proceed into Frates road and turn left load and offload proceed into Benswart Street turn right load and offload proceed into D. F. Malan Drive proceed into Mayville mall load and offload using Van Rensberg road turn right Mansfield Ave proceed into Fred Nicholson Street load and offload proceed pass Eugen Marais Hospital load and offload proceed cross Voortrekker road load and offload turn right into Hendrick Verwoed Drive proceed and turn left into Benswart road load and offload proceed and turn left into Stormvoel road load and offload proceed pass EastLynn load and offload pass Eersterus load and offload proceed into Treed into Denneboom.
- 7.1.1.1 DENNEBOOM STATION MAIN TAXI RANK (Origin), CENTURION CBD MAIN TAXI RANK (Destination) -GPTSH(MALLDTA)2117(1001MY1001U900195637)From DenneboomTaxi rank turn left into Tsamaya Road proceed at Masakhane Bridge ¡V turn left into Watloo road proceed and join Watermeyer road, turn right into N4 highway proceed

and turn left into N1 Johannesburg highway ¡V proceed until John Vorster Drive offramp ¡V proceed until Lenchen Avenue North ¡V turn right and turn left into Centurion Taxi Rank and return (Back to Denneboom) turn into South street and turn left into Hendrick Verwoed (R25)street change into John Vorster drive Witbank and proceed / turn left into Watermeyer road ¡V change into Watloo road and turn left into Zasm road into Denneboom Taxi Rank. fæ ALTENATIVE ROAD FROM DENNEBOOM TO CENTURION TAXI RANK

From Denneboom Taxi rank turn left to Tsamaya road, proceed straight to Sternvoort Road ¡V turn left into Petrolium road, proceed, turn right to Watloo Road, turn left into Pretoria Road proceed and turn right into Hans Strydjom road ¡V proceed straight and join Delmas road join Littleton road ¡V turn right into Centurion Taxi rank ¡V offload and load turn right into Botha street, again go back to Denneboom Taxi Rank in Mamelodi using the same route.

Turn left into Botha Ave, proceed turn right into M10, left into Sunderland Ridge, proceed to M10 Garsfontein, proceed pass R21, proceed pass M29 proceed pass M57, proceed pass M50 Delmas Road, proceed pass M33 into Lynwood Ridge, proceed pass M30 into Menlyn proceed pass Gildah Street proceed pass S. T. Barnard Road proceed pass M11 Atterbury Road proceed pass M6 Onbekend Road, proceed pass Silverlake, proceed to Circle pass over N4 Witbank Highway turn into Pretoria Road, proceed turn left into Simon Vermoeten Road ¡V proceed into Watlooo Road and turn into right into Tsamaya Road into Denneboom Taxi Rank.

7.1.1.1 DENNEBOOM STATION MAIN TAXI RANK (Origin), BRONKHORSPRUIT MAIN TAXI RANK (Destination) -GPTSH(MALLDTA)2010.INP(1001MY10020800056761)FROM DENNEBOOM STATION MAIN TAXI RANK, LOAD, TURN LEFT INTO MASAKHANE ROAD, PROCEED STRAIGHT INTO WATLOO ROAD, TURN LEFT INTO CHURCH STREET, PROCEED SILVERTON, PROCEED INTO PRETORIA STREET, LOAD, PROCEED AND TURN LEFT INTO KRUGER STREET, PROCEED AND TURN RIGHT INTO BRONKHOSPRUIT MAIN TAXI RANK, OFFLAOD AND LOAD,

RETURN USING THE SAME ROUTE.

7.1.1.1 Eerste Fabrieke (Eerste Fabrieke Station) (Origin), NELLMAPIUS MAIN TAXI RANK (Destination) -GPTSH(MALLDTA)2116(1000PP1001Q900195635)EERSTE FABRIEKE TAXI RANK TO LUSAKA VIA NELLMAPUIS From Eerste Fabrieke Taxi rank proceed turn left into Alwyn Street load and offload proceed into Traffic circle load and offload turn left into Hanstrydom road load and offload proceed turn right into Hatherley road load and offload proceed into Hatherley Cemetry and surrounding sections (Areas) load and offload turn and return back to Hanstrydom turn right proceed load and offload proceed turn right into Mohwelere Street load and offload proceed turn right to Hanstrydom proceed load and offload into Mahube Valley Maxcity proceed to StoffelPark load and offload return using the same route to Eerste Fabrieke Station.

1) AOGPGP0120841 2) LM MAPHOSA 8308286005086 8	 3201 POELANO STREET, NELLMAPIUS, TSHWANE, 0122 Mamelodi Local Long Distance Taxi Association
4) not available New OL	5) 1 x 15 (Seating)
6)	Gazette Number: GPGTSHW816 (13 Dec 2016)

7.1.) Proposed List of Routes

7.1.1.) Minibus taxi-type service

7.1.1.1. DENNEBOOM STATION MAIN TAXI RANK (Origin), CENTURION CBD MAIN TAXI RANK (Destination) -GPTSH(MALLDTA)2117(1001MY1001U900195637)From DenneboomTaxi rank turn left into Tsamaya Road proceed at Masakhane Bridge ¡V turn left into Watloo road proceed and join Watermeyer road, turn right into N4 highway proceed and turn left into N1 Johannesburg highway ¡V proceed until John Vorster Drive offramp ¡V proceed until Lenchen Avenue North ¡V turn right and turn left into Centurion Taxi Rank and return (Back to Denneboom) turn into South street and turn left into Hendrick Verwoed (R25)street change into John Vorster drive Witbank and proceed / turn left into Watermeyer road ¡V change into Watloo road and turn left into Zasm road into Denneboom Taxi Rank. fæ ALTENATIVE ROAD FROM DENNEBOOM TO CENTURION TAXI RANK

From Denneboom Taxi rank turn left to Tsamaya road, proceed straight to Sternvoort Road _iV turn left into Petrolium road, proceed, turn right to Watloo Road, turn left into Pretoria Road proceed and turn right into Hans Strydjom road _iV proceed straight and join Delmas road join Littleton road _iV turn right into Centurion Taxi rank _iV offload and load turn right into Botha street, again go back to Denneboom Taxi Rank in Mamelodi using the same route. fæ ALTENATIVE ROAD FROM CENTURION TO DENNEBOOM TAXI RANK

Turn left into Botha Ave, proceed turn right into M10, left into Sunderland Ridge, proceed to M10 Garsfontein, proceed pass R21, proceed pass M29 proceed pass M57, proceed pass M50 Delmas Road, proceed pass M33 into Lynwood Ridge, proceed pass M30 into Menlyn proceed pass Gildah Street proceed pass S. T. Barnard Road proceed pass M11 Atterbury Road proceed pass M6 Onbekend Road, proceed pass Silverlake, proceed to Circle pass over N4 Witbank Highway turn into Pretoria Road, proceed turn left into Simon Vermoeten Road ¡V proceed into Watlooo Road and turn into right into Tsamaya Road into Denneboom Taxi Rank.

7.1.1.2. Eerste Fabrieke (Eerste Fabrieke Station) (Origin), NELLMAPIUS MAIN TAXI RANK (Destination) -

GPTSH(MALLDTA)2116(1000PP1001Q900195635)EERSTE FABRIEKE TAXI RANK TO LUSAKA VIA NELLMAPUIS From Eerste Fabrieke Taxi rank proceed turn left into Alwyn Street load and offload proceed into Traffic circle load and offload turn left into Hanstrydom road load and offload proceed turn right into Hatherley road load and offload proceed

into Hatherley Cemetry and surrounding sections (Areas) load and offload turn and return back to Hanstrydom turn right proceed load and offload proceed turn right into Mohwelere Street load and offload proceed turn right to Hanstrydom proceed load and offload into Mahube Valley Maxcity proceed to StoffelPark load and offload return using the same route to Eerste Fabrieke Station.

7.1.1.3. DENNEBOOM STATION MAIN TAXI RANK (Origin), BRONKHORSPRUIT MAIN TAXI RANK (Destination) -GPTSH(MALLDTA)2010.INP(1001MY10020800056761)FROM DENNEBOOM STATION MAIN TAXI RANK, LOAD, TURN LEFT INTO MASAKHANE ROAD, PROCEED STRAIGHT INTO WATLOO ROAD, TURN LEFT INTO CHURCH STREET, PROCEED SILVERTON, PROCEED INTO PRETORIA STREET, LOAD, PROCEED AND TURN LEFT INTO KRUGER STREET, PROCEED AND TURN RIGHT INTO BRONKHOSPRUIT MAIN TAXI RANK, OFFLAOD AND LOAD,

RETURN USING THE SAME ROUTE.

- 7.1.1.4. DENNEBOOM/MAMELODI EAST TAXI RANK (Origin), DENNEBOOM/MAMELODI MAIN TAXI RANK (Destination) -GPTSH(MALLDTA)2115(1001QA1001P900195634)Dennboom into Tsamaya road and turn left and proceed into Stormvoel road proceed and pass Eersterus load and offload and proceed straight to East Lynn load and offload and proceed into Traffic Circle turn right into Fry Street proceed and turn left into Benswart Street proceed into Cordonia street offload and load proceed into Waverley Mall load and offload turn left into Heritzog proceed into Frates road and turn left load and offload proceed into Benswart Street turn right load and offload proceed into Voortrekker road load and offload proceed into Lavender road pass Wonderboom Junction load and offload proceed into Fred Nicholson Street load and offload proceed pass Eugen Marais Hospital load and offload proceed cross Voortrekker road load and offload turn right into Hendrick Verwoed Drive proceed and turn left into Benswart road load and offload proceed and turn left into Stormvoel road load and offload proceed pass EastLynn load and offload pass Eersterus load and offload proceed into Denneboom.
- 7.1.1.5. MAHUBE VALLEY (MAMELODI EAST) (Origin), Akasia (Northern Pretoria) (Destination) -GPTSH(MALLDTA)2012A1(1000PR1201GG00195633)From Mamelodi East Taxi Rank (Mahube) turn left into Tsamaya Drive proceed at Balebogeng turn right into Cross Street proceed turn left into Ledwaba street proceed turn left into Sibande street proceed turn left into Tsomo Street proceed at the Traffic Circle turn left into Shabangu Street proceed at Maseko temporary allocated Taxi Rank load and turn right into Pitje Street proceed at Traffic Circle turn left into Sekhukhune Street proceed at Traffic Circle turn right into Kubone Street proceed at Traffic Circle turn left into Maphalla Street proceed at Traffic Circle load and turn left into Denneboom Drive proceed turn right at Stormvoel Road proceed turn right Jan Cotzee Street proceed at Spar Shopping Centre offload proceed at Baviaan Road turn right proceed turn left into Zambezi Drive using our original Road to Akasia and back.
- 7.1.1.6. MAHUBE VALLEY (MAMELODI EAST) (Origin), CENTURION CBD MAIN TAXI RANK (Destination) -GPTSH(MALLDTA)2114(1000PR1001U900195631)From Mahube Maxcity Taxi Rank turn left to Hans Strydjom Road proceed turn left into Hector Peterson Avenue proceed to Lusaka at Trafic Circle on Konyane Street offload and load and get back to Hector Peterson Road proceed into Hector Peterson Avenue proceed past Kgarara Avenue on the left proceed past Tepanyeko Avenue on the right proceed pick – up at corner at Tshukudu street next to Victory General Dealer proceed past Meetsee – A – Bophelo Primary School on the right proceed past Benjamin Seema street proceed past Maswanganye street proceed past Benjamin Seema street on the right proceed Shubane Street on the left past Napasadi Street on the right proceed past the clinic on the left past Ndwandwa Street on the right past Rev. Smith Street on the right turn left into Hans Strydjom proceed past Shilovane Street proceed past Mohwelere street / Hintercand Avenue and Vista University Campus on the right proceed past Hartherland Landfill Road on the left proceed past Nellmapuis on the right proceed past Alwyn street on the right proceed past Pretoria road (104) proceed and turn right into the N4 Pretoria highway past Gateway industrial park on the right proceed to Simon Vermooten drive off- ramp on the left past Rousseau road off - ramp on the left past Watermeyer street off -ramp on the left proceed past CSIR on the left and turn left into the (N1) Johannesburg proceed past the King highway bridge proceed past Meiring Nause (M6) off - ramp on the laft proceed past Lynnwood road off- ramp on the left past Garsfontein road bridge (M10) proceed past Rigel Avenue off-ramp on the left proceed past OR Tambo International Airport (21) proceed at (M18) Botha Avenue. From (N1) Johannesburg South proceed on (M18) Botha Avenue and turn right into Alexandra roads proceed past Jean Avenue proceed past Agri company offices on the right offload and load proceed and turn left into john Vooster Drive (M17) proceed past the engine garage on the right proceed past the highveld Spar shopping centre on the right offload and load proceed past Golf Estate on the left offload and load proceed past Golf Estate on the left offload and load past Damelin College on the right on the right and proceed past Nellmapius Raod and turn right into South downs Mall drop off and load proceed and back with John Vooster Drive (M17) to the CBD Taxi Rank, Centurion Drop Off. RETURN JOURNEY

Pick- up from the CBD Taxi Rank in Centurion turn right into Lechen Avenue and turn right into South Street past Continental Tyres and Tiger Wheel and tyre and turn right into Heuwel Street proceed and turn left into John Vooster Drive 0(M17) proceed past the Centurion gate Mall and turn left into (N1) Polokwane Highway and proceed in the same route in reverse and drop – off Lusaka at the Traffic Circle on Kenyana street.

7.1.1.7. MAMELODI DENNEBOOM TAXI RANK (Origin), Daveyton Square (Daveyton Square) (Destination) -GPTSH(MALLDTA) 2113(1001KB1000P610195630)From Mahube Maxcity Taxi Rank turn left into M8 proceed to Hans Strydom (Solomon Mahlangu) M10 road load and offload, pass Vista University load and offload proceed to Nellmaphius load and offload proceed to Trade Centre Six Fountains load and offload , proceed turn left into Graham road M6

(Onbekend), proceed pass Silverlakes offload and turn into R25 load and offload, proceed pass Wellbekend Police Station load and offload, turn left into R50 Delmas road proceed and turn right into Hollfontein road proceed into Ethwathwa proceed into Esselen street load and offload, proceed into the Circle turn left and proceed into SquareTaxi Rank load and offload using the same route back to Mamelodi Maxcity Taxi Rank.

On return:From Square Mall Taxi Rank turn right into Esselen street straight to the Circle Jan Heald street proceed straight to Kingsway road and turn right into Pretoria R51, proceed straight into M44 Bronkhorspruit road and turn left into Pamona M32, proceed straight into R24 and turn right, proceed into R21 to N1 North, proceed into N4 East ramp, proceed into Watermeyer off ramp North, proceed straight into Watloo road over Masakhane Bridge into Tsamaya turn right into Denneboom Taxi Rank load and offload, proceed into Tsamaya turn right and proceed to Mahube Maxcity Taxi Rank, turn back using the same route to Daveyton Square Taxi Rank.

From Square Mall Taxi Rank turn right into Esselen street straight to the Circle Jan Heald street proceed straight to Kingsway road and turn right straight to Springs road R51 turn right into M44 Bronkhorspruit road, turn left into M32 Pamona road, proceed into R23 and proceed into R21 to N1 North, proceed into Stormvoel offramp, proceed and turn right into Stormvoel road, proceed into baviaanspoort and turn left and proceed turn right into Eastlynn Satelite Taxi rank load and offload, proceed into Stormvoel road proceed into Tsamaya road turn right into Denneboom Taxi Rank load and offload, proceed into Tsamaya and turn right, proceed to Mahube Maxcity Taxi Rank.

- 7.1.1.8. MAMELODI DENNEBOOM TAXI RANK (Origin), Akasia (Northern Pretoria) (Destination) -GPTSH(MALLDTA)2012(1001KB1201GG00170129)MAMELODI TO WONDERPARK FROM MAMELODI EAST TAXI RANK(MAHUBE) TURN RIGHT INTO HANS STRYDJOM, TURN LEFT INTO BAVIAANSPOORT WEG, PROCEED INTO ZAMBESI DRIVE, PROCEED PASS KOLONADE SHOPPING COMPLEX OFFLOADING, PROCEED PASS SINOVILLE. OFFLOAD AND PROCEED PASS WONDERBOOM STATION, OFFLOAD AND TURN LEFT INTO GERITZ MARITZ STREET, PROCEED AND TURN LEFT INTO BRITS ROAD, PROCEED AND TURN RIGHT INTO WONDERPARK SHOPPING CENTRE. OFFLOAD AND LOAD, RETURN BACK TO MAMELODI EAST (MAHUBE) TAXI RANK USING THE SAME ROUTE.
- 7.1.1.9. DENNEBOOM STATION MAIN TAXI RANK (Origin), Monsterloos (Greater Groblersdal Rural) (Destination) -GPTSH(MALLDTA)2011(1001MY520B5S10170127)FROM DENNEBOOM TAXI RANK VIA TSAMAYA ROAD, TURN LEFT AT HANS STRYDJOM ROAD, PROCEED AND JOIN R573 ROAD, TURN RIGHT AT MOLOTO ROAD, PROCEED STRAIGHT PAST KWAMHLANGA, TURN RIGHT AT MOTETI ROAD PAST PHILADELPHIA HOSPITAL. TURN LEFT AT R25 ROAD, PROCEED RIGHT AT R33 ROAD AND PROCEED PAST GROBLERSOAL THROUGH JAN VAN RIEBECK STREET, TURN LEFT AT MOTETEMA ROAD, PROCEED PAST MOTETEMA, PROCEED PAST TAFELKOP, TURN RIGHT AT R759 ROAD PROCEED AND GET INTO MONSERLUS TAXI RANK, OFFLOAD AND LOAD RETURN BACK TO DENNEBOOM TAXI RANK USING THE SAME ROUTE.
- 7.1.1.1 DENNEBOOM STATION MAIN TAXI RANK (Origin), BELLE OMBRE MAIN TAXI RANK (Destination) -GPTSH(MALLDTA)2001(1001MY1001R900056743)FROM DENNEBOOM STATION MAIN TAXI RANK, LOAD, TURN LEFT INTO TSAMAYA ROAD, PROCEED INTO STORMVOEL ROAD, PROCEED TO WATLOO STATION, OFFLOAD AND LOAD, PROCEED TO EERSTERUS STATION, OFFLOAD AND LOAD, PROCEED TO EASTLY SHOPPING CENTER, OFFLOAD AND LOAD, PROCEED AND TURN LEFT INTO C.R SWART AVENUE, PROCEED TO KILNER PARK SHOPPING CENTER, OFFLOAD AND LOAD, PROCEED AND TURN RIGHT INTO SOUTPANSBERG ROAD, OFFLOAD AND LOAD, PROCEED TO QUEENSWOOD SHOPPING CENTER, OFFLOAD AND LOAD, PROCEED TO RIETEN DALE OLD AGE HOSPITAL, OFFLOAD AND LOAD, PROCEED STRAIGHT INTO DOCTOR SAVAGE ROAD, TURN RIGHT INTO BLOED STREET, PROCEED TO BLOED STREET TAXI RANK, OFFLOAD, PROCEED AND TURN RIGHT INTO JERUSALEM STREET, OFFLOAD, TURN RIGHT INTO BOOM STREET, OFFLOAD, PROCEED TO MARABASTAD/BELLE OMBRE MAIN TAXI RANK, OFFLOAD AND LOAD, RETURN BACK USING THE SAME ROUTE.
- 7.1.1.1 DENNEBOOM STATION MAIN TAXI RANK (Origin), FALBANK MAIN TAXI RANK* (Destination) -GPTSH(MALLDTA)2008.INP(1001MY10021S00056759)FROM DENNEBOOM STATION MAIN TAXI RANK, LOAD, TURN RIGHT INTO TSAMAYA ROAD, PROCEED AND TURN LEFT INTO HANS STRYDOM STREET, PROCEED STRAIGHT INTO R573, PROCEED AND TURN RIGHT INTO MOLOTO ROAD, PROCEED TO MOLOTO VILLAGE, OFFLOAD, PROCEED AND TURN INTO R568, PROCEED AND TURN LEFT INTO VALBANK ROAD, PROCEED AND TURN RIGHT INTO VALBANK MAIN TAXI RANK. OFFLOAD AND LOAD.

RETURN BACK USING SAME ROUTE

7.1.1.1 DENNEBOOM STATION MAIN TAXI RANK (Origin), MACHIDING MAIN TAXI RANK* (Destination) -GPTSH(MALLDTA)2006.INP(1001MY10021Q00056755)FROM DENNEBOOM STATION MAIN TAXI RANK, LOAD, TURN RIGHT INTO TSAMAYA ROAD, TURN LEFT INTO HANS STRYDOM ROAD, PROCEED STRAIGHT INTO R573, PROCEED AND TURN RIGHT INTO MOLOTO ROAD, PROCEED AND PASS KWA MHLANGA, PROCEED AND TURN RIGHT INTO DENILTON TAXI RANK, OFFLOAD ONLY, PROCEED AND TURN RIGHT INTO MOLOTO ROAD, PROCEED AND TURN LEFT INTO MACHIDING ROAD, PROCEED AND TURN RIGHT INTO MOLOTO ROAD, RIGHT INTO DENILTON TAXI RANK, OFFLOAD ONLY, PROCEED AND TURN RIGHT INTO MACHIDING MAIN TAXI RANK, OFFLOAD AND LOAD. RETURN BACK USING SAME ROUTE:

7.1.1.1 DENNEBOOM STATION MAIN TAXI RANK (Origin), KWANDEBELE – KWA MHLANGA MAIN TAXI RANK* (Destination) - GPTSH(MALLDTA)2007.INP(1001MY10021R00056758)FROM DENNEBOOM STATION MAIN TAXI RANK, LOAD, TURN RIGHT INTO TSAMAYA ROAD, PROCEED AND TURN LEFT INTO HANS STRYDOM ROAD, PROCEED STRAIGHT R573, PROCEED AND TURN RIGHT INTO MOLOTO ROAD, PROCEED AND TURN LEFT INTO KWA MHLANGA TAXI RANK, OFFLOAD AND LOAD.

RETURN BACK USING SAME ROUTE.

7.1.1.1 DENNEBOOM STATION MAIN TAXI RANK (Origin), MAMELODI DENNEBOOM TAXI RANK (Destination) -GPTSH(MALLDTA)2004(1001MY1001KB00056750)FROM DENNEBOOM TAXI RANK, LOAD AND TURN RIGHT INTO TSAMAYA ROAD, OFFLOAD AND LOAD, PROCEED TO MAHUBE VALLEY, TURN RIGHT INTO BOKAMOSO ROAD, OFFLOAD AND LOAD, PROCEED AND TURN RIGHT INTO HECTOR PETERSON STREET, OFFLOAD AND LOAD, PROCEED AND TURN LEFT INTO TSAMAYA ROAD, OFFLOADN AND LOAD ALONG THE WAY, AND TURN LEFT INTO DENNEBOOM TAXI RANK, OFFLOAD AND LOAD.

RETURN USING SAME ROUTE

- 7.1.1.1 DENNEBOOM STATION MAIN TAXI RANK (Origin), MAMELODI DENNEBOOM TAXI RANK (Destination) -GPTSH(MALLDTA)2005(1001MY1001KB00056751)FROM DENNEBOOM TAXI RANK TURN RIGHT INTO TSAMAYA ROAD, PROCEED AND TURN RIGHT INTO SHILOVANE STREET, PROCEED AND TURN LEFT INTO HANS STRYDOM STREET, PROCEED AND TURN RIGHT INTO HECTOR PETERSON, PROCEED AND PASS PHASE 5 SECTION, PROCEED TO SECTION 11, OFFLOAD AND LOAD, PROCEED TO SECTION EXTENTION 22, OFFLOAD AND LOAD AFTER TRAFFIC CIRCLE MAKE A U-TURN INTO HECTOR PETERSON AND RETURN USING THE SAME ROUTE.
- 7.1.1.1 DENNEBOOM STATION MAIN TAXI RANK (Origin), MAMELODI DENNEBOOM TAXI RANK (Destination) -GPTSH(MALLDTA)2003(1001MY1001KB00056749)FROM DENNEBOOM TAXI RANK LOAD AND PROCEED AND TURN RIGHT INTO TSAMAYA, PROCEED AND TURN RIGHT INTO BUFFERZONE SECTION, OFFLOAD AND LOAD, PROCEED TO IKAGENG SECTION, OFFLOAD AND LOAD, PROCEED TO EXTENTION 6, OFFLOAD AND LOAD ALL THE WAY, PROCEED TO EXTENTION 5, OFFLOAD AND LOAD.

RETURN ROUTE, FROM EXTENTION 5 TO DENNEBOOOM, FROM EXTENTION FIVE LOAD, RETURN USING THE SAME ROUTE, LOADING AND OFFLOADNG ALL THE WAY.

7.1.1.1 DENNEBOOM STATION MAIN TAXI RANK (Origin), Pretorius & Van Der Waldt (Pretorius & Van Der Waldt) (Destination) - GPTSH(MALLDTA)2002(1001MY1000L800056748)FROM DENNEBOOM STATION MAIN TAXI RANK, LOAD, TURN LEFT INTO MASAKHANE ROAD, PROCEED STRAIGHT INTO WATLOO ROAD, TURN RIGHT INTO PRETORIA STREET, PROCEED TO SILVERTON, OFFLOAD AND LOAD, PROCEED STRAIGHT INTO CHURCH STREET, OFFLOAD AND LOAD, PROCEED AND TURN RIGHT INTO VAN DER WALT STREET, OFFLOAD AND LOAD.

RETURN ROUTE: FROM PRETORIA VAN DER WALT STREET INFORMAL TAXI, LOAD, TURN RIGHT INTO BOOM STREET, TURN RIGHT INTO PRINSLOO STREET, PROCEED AND TURN LEFT INTO CHURCH STREET,...PROCEED USING THE SAME ROUTE BACK TO DENNEBOOM STATION MAIN TAXI RANK.

7.1.1.1 DENNEBOOM STATION MAIN TAXI RANK (Origin), BELLE OMBRE MAIN TAXI RANK (Destination) -GPTSH(MALLDTA)2001.A1(1001MY1001R900056746)FROM DENNEBOOM STATION MAIN TAXI RANK, LOAD, TURN LEFT INTO TSAMAYA ROAD, PROCEED INTO STORMVOEL ROAD, PROCEED TO WATLOO STATION, OFFLOAD AND LOAD, PROCEED TO EERSTERUS STATION, OFFLOAD AND LOAD, PROCEED TO EASTLY SHOPPING CENTER, OFFLOAD AND LOAD, PROCEED AND TURN LEFT INTO C.R SWART AVENUE, PROCEED INTO MICHEAL BRINK STREET, PROCEED TO VILLERIA, DROP OFF AN DLOAD, PROCEED TO GEZINA, DROP OFF AND LOAD, PROCEED AND TURN LEFT INTO HF VERWOERD 9TH AVENUE, DROP OFF AND LOAD, TURN RIGHT INTO DOCTOR SAVAGE ROAD, PROCEED TO HF VERWOERD HOSPITAL, DROP OFF AND LOAD, PROCEED AND TURN RIGHT INTO BLOED STREET, PROCEED TO PRINSLOO TAXI RANK, OFFLOA, PROCEED AND TURN RIGHT INTO JERUSALEM STREET, PROCEED AND TURN RIGHT INTO BOOM STREET, OFFLOAD, PROCEED TO MARABASTAD/BELLE OMBRE MAIN TAXI RANK, OFFLOAD AND LOAD,

RETURN ROUTE: FROM MARABASTAD/BELLE OMBRE MAIN TAXI RANK, LOAD, TURN LEFT INTO BOOM STREET, TURN LEFT

INTO VOORTEKKER ROAD, PROCEED AND TURN RIGHT INTO FREDERIKA STREET, OFFLOAD AND LOAD, TURN RIGHT INTO FRATES STRET, PROCEED AND TURN LEFT INTO MICHAEL BRINK STREET, OFFLOAD AND LOAD,...CONTINUE USING SAME ROUTE AS TAKEN WHEN COMING TO BELLE OMBRE, ALL THE WAY BACK TO DENNEBOOM STATIO MAIN TAXI RANK.

1) AOGPGP0120842 2) LM MAPHOSA 8308286005086 0	 3201 POELANO STREET, NELLMAPIUS, TSHWANE, 0122 Mamelodi Local Long Distance Taxi Association
4) not available New OL	5) 1 x 15 (Seating)
6)	Gazette Number: GPGTSHW816 (13 Dec 2016)

7.1.) Proposed List of Routes

7.1.1.) Minibus taxi-type service

7.1.1.1. DENNEBOOM STATION MAIN TAXI RANK (Origin), BELLE OMBRE MAIN TAXI RANK (Destination) -GPTSH(MALLDTA)2001.A1(1001MY1001R900056746)FROM DENNEBOOM STATION MAIN TAXI RANK, LOAD, TURN LEFT INTO TSAMAYA ROAD, PROCEED INTO STORMVOEL ROAD, PROCEED TO WATLOO STATION, OFFLOAD AND LOAD, PROCEED TO EERSTERUS STATION, OFFLOAD AND LOAD, PROCEED TO EASTLY SHOPPING CENTER, OFFLOAD AND LOAD, PROCEED AND TURN LEFT INTO C.R SWART AVENUE, PROCEED INTO MICHEAL BRINK STREET, PROCEED TO VILLERIA, DROP OFF AN DLOAD, PROCEED TO GEZINA, DROP OFF AND LOAD, PROCEED AND TURN LEFT INTO HF VERWOERD 9TH AVENUE, DROP OFF AND LOAD, TURN RIGHT INTO DOCTOR SAVAGE ROAD, PROCEED TO HF VERWOERD HOSPITAL, DROP OFF AND LOAD, PROCEED AND TURN RIGHT INTO BLOED STREET, PROCEED TO PRINSLOO TAXI RANK, OFFLOA, PROCEED TO MARABASTAD/BELLE OMBRE MAIN TAXI RANK, OFFLOAD AND LOAD,

RETURN ROUTE:

FROM MARABASTAD/BELLE OMBRE MAIN TAXI RANK, LOAD, TURN LEFT INTO BOOM STREET, TURN LEFT INTO VOORTEKKER ROAD, PROCEED AND TURN RIGHT INTO FREDERIKA STREET, OFFLOAD AND LOAD, TURN RIGHT INTO FRATES STRET, PROCEED AND TURN LEFT INTO MICHAEL BRINK STREET, OFFLOAD AND LOAD,...CONTINUE USING SAME ROUTE AS TAKEN WHEN COMING TO BELLE OMBRE, ALL THE WAY BACK TO DENNEBOOM STATIO MAIN TAXI RANK.

7.1.1.2. DENNEBOOM STATION MAIN TAXI RANK (Origin), Pretorius & Van Der Waldt (Pretorius & Van Der Waldt) (Destination) - GPTSH(MALLDTA)2002(1001MY1000L800056748)FROM DENNEBOOM STATION MAIN TAXI RANK, LOAD, TURN LEFT INTO MASAKHANE ROAD, PROCEED STRAIGHT INTO WATLOO ROAD, TURN RIGHT INTO PRETORIA STREET, PROCEED TO SILVERTON, OFFLOAD AND LOAD, PROCEED STRAIGHT INTO CHURCH STREET, OFFLOAD AND LOAD, PROCEED AND TURN RIGHT INTO VAN DER WALT STREET, OFFLOAD AND LOAD.

RETURN ROUTE:

FROM PRETORIA VAN DER WALT STREET INFORMAL TAXI, LOAD, TURN RIGHT INTO BOOM STREET, TURN RIGHT INTO PRINSLOO STREET, PROCEED AND TURN LEFT INTO CHURCH STREET,...PROCEED USING THE SAME ROUTE BACK TO DENNEBOOM STATION MAIN TAXI RANK.

7.1.1.3. DENNEBOOM STATION MAIN TAXI RANK (Origin), MAMELODI DENNEBOOM TAXI RANK (Destination) -GPTSH(MALLDTA)2003(1001MY1001KB00056749)FROM DENNEBOOM TAXI RANK LOAD AND PROCEED AND TURN RIGHT INTO TSAMAYA, PROCEED AND TURN RIGHT INTO BUFFERZONE SECTION, OFFLOAD AND LOAD, PROCEED TO IKAGENG SECTION, OFFLOAD AND LOAD, PROCEED TO EXTENTION 6, OFFLOAD AND LOAD ALL THE WAY, PROCEED TO EXTENTION 5, OFFLOAD AND LOAD.

RETURN ROUTE, FROM EXTENTION 5 TO DENNEBOOOM, FROM EXTENTION FIVE LOAD, RETURN USING THE SAME ROUTE, LOADING AND OFFLOADNG ALL THE WAY.

7.1.1.4. DENNEBOOM STATION MAIN TAXI RANK (Origin), MAMELODI DENNEBOOM TAXI RANK (Destination) -GPTSH(MALLDTA)2004(1001MY1001KB00056750)FROM DENNEBOOM TAXI RANK , LOAD AND TURN RIGHT INTO TSAMAYA ROAD , OFFLOAD AND LOAD , PROCEED TO MAHUBE VALLEY , TURN RIGHT INTO BOKAMOSO ROAD , OFFLOAD AND LOAD , PROCEED AND TURN RIGHT INTO HECTOR PETERSON STREET , OFFLOAD AND LOAD , PROCEED AND TURN LEFT INTO TSAMAYA ROAD , OFFLOADN AND LOAD ALONG THE WAY ,AND TURN LEFT INTO DENNEBOOM TAXI RANK , OFFLOAD AND LOAD.

RETURN USING SAME ROUTE

7.1.1.5. DENNEBOOM STATION MAIN TAXI RANK (Origin), MAMELODI DENNEBOOM TAXI RANK (Destination) -GPTSH(MALLDTA)2005(1001MY1001KB00056751)FROM DENNEBOOM TAXI RANK TURN RIGHT INTO TSAMAYA

ROAD , PROCEED AND TURN RIGHT INTO SHILOVANE STREET , PROCEED AND TURN LEFT INTO HANS STRYDOM STREET , PROCEED AND TURN RIGHT INTO HECTOR PETERSON , PROCEED AND PASS PHASE 5 SECTION , PROCEED TO SECTION 11 ,OFFLOAD AND LOAD , PROCEED TO SECTION EXTENTION 22 , OFFLOAD AND LOAD AFTER TRAFFIC CIRCLE MAKE A U-TURN INTO HECTOR PETERSON AND RETURN USING THE SAME ROUTE.

7.1.1.6. DENNEBOOM STATION MAIN TAXI RANK (Origin), MACHIDING MAIN TAXI RANK* (Destination) -GPTSH(MALLDTA)2006.INP(1001MY10021Q00056755)FROM DENNEBOOM STATION MAIN TAXI RANK, LOAD, TURN RIGHT INTO TSAMAYA ROAD, TURN LEFT INTO HANS STRYDOM ROAD, PROCEED STRAIGHT INTO R573, PROCEED AND TURN RIGHT INTO MOLOTO ROAD, PROCEED AND PASS KWA MHLANGA, PROCEED AND TURN RIGHT INTO DENILTON TAXI RANK, OFFLOAD ONLY, PROCEED AND TURN RIGHT INTO MOLOTO ROAD, PROCEED AND TURN LEFT INTO MACHIDING ROAD, PROCEED AND TURN RIGHT INTO MOLOTO ROAD, RIGHT INTO DENILTON TAXI RANK, OFFLOAD ONLY, PROCEED AND TURN RIGHT INTO MACHIDING MAIN TAXI RANK, OFFLOAD AND LOAD.

RETURN BACK USING SAME ROUTE:

7.1.1.7. DENNEBOOM STATION MAIN TAXI RANK (Origin), KWANDEBELE – KWA MHLANGA MAIN TAXI RANK* (Destination) - GPTSH(MALLDTA)2007.INP(1001MY10021R00056758)FROM DENNEBOOM STATION MAIN TAXI RANK, LOAD, TURN RIGHT INTO TSAMAYA ROAD, PROCEED AND TURN LEFT INTO HANS STRYDOM ROAD, PROCEED STRAIGHT R573, PROCEED AND TURN RIGHT INTO MOLOTO ROAD, PROCEED AND TURN LEFT INTO KWA MHLANGA TAXI RANK, OFFLOAD AND LOAD.

RETURN BACK USING SAME ROUTE.

7.1.1.8. DENNEBOOM STATION MAIN TAXI RANK (Origin), FALBANK MAIN TAXI RANK* (Destination) -GPTSH(MALLDTA)2008.INP(1001MY10021S00056759)FROM DENNEBOOM STATION MAIN TAXI RANK, LOAD, TURN RIGHT INTO TSAMAYA ROAD, PROCEED AND TURN LEFT INTO HANS STRYDOM STREET, PROCEED STRAIGHT INTO R573, PROCEED AND TURN RIGHT INTO MOLOTO ROAD, PROCEED TO MOLOTO VILLAGE, OFFLOAD, PROCEED AND TURN INTO R568, PROCEED AND TURN LEFT INTO VALBANK ROAD, PROCEED AND TURN RIGHT INTO VALBANK MAIN TAXI RANK. OFFLOAD AND LOAD.

RETURN BACK USING SAME ROUTE

- 7.1.1.9. DENNEBOOM STATION MAIN TAXI RANK (Origin), BELLE OMBRE MAIN TAXI RANK (Destination) -GPTSH(MALLDTA)2001(1001MY1001R900056743)FROM DENNEBOOM STATION MAIN TAXI RANK, LOAD, TURN LEFT INTO TSAMAYA ROAD, PROCEED INTO STORMVOEL ROAD, PROCEED TO WATLOO STATION, OFFLOAD AND LOAD, PROCEED TO EERSTERUS STATION, OFFLOAD AND LOAD, PROCEED TO EASTLY SHOPPING CENTER, OFFLOAD AND LOAD, PROCEED AND TURN LEFT INTO C.R SWART AVENUE, PROCEED TO KILNER PARK SHOPPING CENTER, OFFLOAD AND LOAD, PROCEED AND TURN RIGHT INTO SOUTPANSBERG ROAD, OFFLOAD AND LOAD, PROCEED TO QUEENSWOOD SHOPPING CENTER, OFFLOAD AND LOAD, PROCEED TO RIETEN DALE OLD AGE HOSPITAL, OFFLOAD AND LOAD, PROCEED STRAIGHT INTO DOCTOR SAVAGE ROAD, TURN RIGHT INTO BLOED STREET, PROCEED TO BLOED STREET TAXI RANK, OFFLOAD, PROCEED AND TURN RIGHT INTO JERUSALEM STREET, OFFLOAD, TURN RIGHT INTO BOOM STREET, OFFLOAD, PROCEED TO MARABASTAD/BELLE OMBRE MAIN TAXI RANK, OFFLOAD AND LOAD, RETURN BACK USING THE SAME ROUTE.
- 7.1.1.1 DENNEBOOM STATION MAIN TAXI RANK (Origin), Monsterloos (Greater Groblersdal Rural) (Destination) -GPTSH(MALLDTA)2011(1001MY520B5S10170127)FROM DENNEBOOM TAXI RANK VIA TSAMAYA ROAD, TURN LEFT AT HANS STRYDJOM ROAD, PROCEED AND JOIN R573 ROAD, TURN RIGHT AT MOLOTO ROAD, PROCEED STRAIGHT PAST KWAMHLANGA, TURN RIGHT AT MOTETI ROAD PAST PHILADELPHIA HOSPITAL. TURN LEFT AT R25 ROAD, PROCEED RIGHT AT R33 ROAD AND PROCEED PAST GROBLERSOAL THROUGH JAN VAN RIEBECK STREET, TURN LEFT AT MOTETEMA ROAD, PROCEED PAST MOTETEMA, PROCEED PAST TAFELKOP, TURN RIGHT AT R759 ROAD PROCEED AND GET INTO MONSERLUS TAXI RANK, OFFLOAD AND LOAD RETURN BACK TO DENNEBOOM TAXI RANK USING THE SAME ROUTE.
- 7.1.1.1 MAMELODI DENNEBOOM TAXI RANK (Origin), Akasia (Northern Pretoria) (Destination) -GPTSH(MALLDTA)2012(1001KB1201GG00170129)MAMELODI TO WONDERPARK FROM MAMELODI EAST TAXI RANK(MAHUBE) TURN RIGHT INTO HANS STRYDJOM, TURN LEFT INTO BAVIAANSPOORT WEG, PROCEED INTO ZAMBESI DRIVE, PROCEED PASS KOLONADE SHOPPING COMPLEX OFFLOADING, PROCEED PASS SINOVILLE. OFFLOAD AND PROCEED PASS WONDERBOOM STATION, OFFLOAD AND TURN LEFT INTO GERITZ MARITZ STREET, PROCEED AND TURN LEFT INTO BRITS ROAD, PROCEED AND TURN RIGHT INTO WONDERPARK SHOPPING

CENTRE. OFFLOAD AND LOAD, RETURN BACK TO MAMELODI EAST (MAHUBE) TAXI RANK USING THE SAME ROUTE.

7.1.1.1 MAMELODI DENNEBOOM TAXI RANK (Origin), Daveyton Square (Daveyton Square) (Destination) -GPTSH(MALLDTA) 2113(1001KB1000P610195630)From Mahube Maxcity Taxi Rank turn left into M8 proceed to Hans Strydom (Solomon Mahlangu) M10 road load and offload, pass Vista University load and offload proceed to Nellmaphius load and offload proceed to Trade Centre Six Fountains load and offload , proceed turn left into Graham road M6 (Onbekend), proceed pass Silverlakes offload and turn into R25 load and offload , proceed pass Wellbekend Police Station load and offload, turn left into R50 Delmas road proceed and turn right into Hollfontein road proceed into Ethwathwa proceed into Esselen street load and offload, proceed into the Circle turn left and proceed into SquareTaxi Rank load and offload using the same route back to Mamelodi Maxcity Taxi Rank.

On return:From Square Mall Taxi Rank turn right into Esselen street straight to the Circle Jan Heald street proceed straight to Kingsway road and turn right into Pretoria R51, proceed straight into M44 Bronkhorspruit road and turn left into Pamona M32, proceed straight into R24 and turn right, proceed into R21 to N1 North, proceed into N4 East ramp, proceed into Watermeyer off ramp North, proceed straight into Watloo road over Masakhane Bridge into Tsamaya turn right into Denneboom Taxi Rank load and offload, proceed into Tsamaya turn right and proceed to Mahube Maxcity Taxi Rank, turn back using the same route to Daveyton Square Taxi Rank.

From Square Mall Taxi Rank turn right into Esselen street straight to the Circle Jan Heald street proceed straight to Kingsway road and turn right straight to Springs road R51 turn right into M44 Bronkhorspruit road, turn left into M32 Pamona road, proceed into R23 and proceed into R21 to N1 North, proceed into Stormvoel offramp, proceed and turn right into Stormvoel road, proceed into baviaanspoort and turn left and proceed turn right into Eastlynn Satelite Taxi rank load and offload, proceed into Stormvoel road proceed load and offload pass Eersterust load and offload, proceed into Denlyn Satelite Taxi Rank load and offload, proceed into Tsamaya road turn right into Denneboom Taxi Rank load and offload, proceed to Mahube Maxcity Taxi Rank.

7.1.1.1 MAHUBE VALLEY (MAMELODI EAST) (Origin), CENTURION CBD MAIN TAXI RANK (Destination) -

GPTSH(MALLDTA)2114(1000PR1001U900195631)From Mahube Maxcity Taxi Rank turn left to Hans Strydjom Road proceed turn left into Hector Peterson Avenue proceed to Lusaka at Trafic Circle on Konyane Street offload and load and get back to Hector Peterson Road proceed into Hector Peterson Avenue proceed past Kgarara Avenue on the left proceed past Tepanyeko Avenue on the right proceed pick - up at corner at Tshukudu street next to Victory General Dealer proceed past Meetsee – A – Bophelo Primary School on the right proceed past Benjamin Seema street proceed past Maswanganye street proceed past Benjamin Seema street on the right proceed Shubane Street on the left past Napasadi Street on the right proceed past the clinic on the left past Ndwandwa Street on the right past Rev. Smith Street on the right turn left into Hans Strydjom proceed past Shilovane Street proceed past Mohwelere street / Hintercand Avenue and Vista University Campus on the right proceed past Hartherland Landfill Road on the left proceed past Nellmapuis on the right proceed past Alwyn street on the right proceed past Pretoria road (104) proceed and turn right into the N4 Pretoria highway past Gateway industrial park on the right proceed to Simon Vermooten drive off- ramp on the left past Rousseau road off - ramp on the left past Watermeyer street off -ramp on the left proceed past CSIR on the left and turn left into the (N1) Johannesburg proceed past the King highway bridge proceed past Meiring Nause (M6) off - ramp on the laft proceed past Lynnwood road off- ramp on the left past Garsfontein road bridge (M10) proceed past Rigel Avenue off-ramp on the left proceed past OR Tambo International Airport (21) proceed at (M18) Botha Avenue. From (N1) Johannesburg South proceed on (M18) Botha Avenue and turn right into Alexandra roads proceed past Jean Avenue proceed past Agri company offices on the right offload and load proceed and turn left into john Vooster Drive (M17) proceed past the engine garage on the right proceed past the highveld Spar shopping centre on the right offload and load proceed past Golf Estate on the left offload and load proceed past Golf Estate on the left offload and load past Damelin College on the right on the right and proceed past Nellmapius Raod and turn right into South downs Mall drop off and load proceed and back with John Vooster Drive (M17) to the CBD Taxi Rank, Centurion Drop Off. **RETURN JOURNEY**

Pick- up from the CBD Taxi Rank in Centurion turn right into Lechen Avenue and turn right into South Street past Continental Tyres and Tiger Wheel and tyre and turn right into Heuwel Street proceed and turn left into John Vooster Drive 0(M17) proceed past the Centurion gate Mall and turn left into (N1) Polokwane Highway and proceed in the same route in reverse and drop – off Lusaka at the Traffic Circle on Kenyana street.

7.1.1.1 MAHUBE VALLEY (MAMELODI EAST) (Origin), Akasia (Northern Pretoria) (Destination) -GPTSH(MALLDTA)2012A1(1000PR1201GG00195633)From Mamelodi East Taxi Rank (Mahube) turn left into Tsamaya Drive proceed at Balebogeng turn right into Cross Street proceed turn left into Ledwaba street proceed turn left into Sibande street proceed turn left into Tsomo Street proceed at the Traffic Circle turn left into Shabangu Street proceed at Maseko temporary allocated Taxi Rank load and turn right into Pitje Street proceed at Traffic Circle turn left into Sekhukhune Street proceed at Traffic Circle turn left into Denneboom Drive proceed at Traffic Circle turn left into Maphalla Street proceed at Traffic Circle load and turn left into Denneboom Drive proceed turn right at Stormvoel Road proceed turn right Jan Cotzee Street proceed at Spar Shopping Centre offload proceed at Baviaan Road turn right proceed turn left into Zambezi Drive using our original Road to Akasia and back.

7.1.1.1 DENNEBOOM/MAMELODI EAST TAXI RANK (Origin), DENNEBOOM/MAMELODI MAIN TAXI RANK (Destination) -GPTSH(MALLDTA)2115(1001QA1001P900195634)Dennboom into Tsamaya road and turn left and proceed into Stormvoel road proceed and pass Eersterus load and offload and proceed straight to East Lynn load and offload and proceed into Traffic Circle turn right into Fry Street proceed and turn left into Benswart Street proceed into Cordonia street offload and load proceed into Waverley Mall load and offload turn left into Heritzog proceed into Frates road and turn left load and offload proceed into Benswart Street turn right load and offload proceed into Voortrekker road load and

offload proceed into Lavender road pass Wonderboom Junction load and offload proceed into D. F. Malan Drive proceed into Mayville mall load and offload using Van Rensberg road turn right Mansfield Ave proceed into Fred Nicholson Street load and offload proceed pass Eugen Marais Hospital load and offload proceed cross Voortrekker road load and offload turn right into Hendrick Verwoed Drive proceed and turn left into Benswart road load and offload proceed and turn left into Stormvoel road load and offload proceed pass EastLynn load and offload pass Eersterus load and offload proceed into Denneboom.

7.1.1.1 DENNEBOOM STATION MAIN TAXI RANK (Origin), CENTURION CBD MAIN TAXI RANK (Destination) -GPTSH(MALLDTA)2117(1001MY1001U900195637)From DenneboomTaxi rank turn left into Tsamaya Road proceed at Masakhane Bridge ¡V turn left into Watloo road proceed and join Watermeyer road, turn right into N4 highway proceed and turn left into N1 Johannesburg highway ¡V proceed until John Vorster Drive offramp ¡V proceed until Lenchen Avenue North ¡V turn right and turn left into Centurion Taxi Rank and return (Back to Denneboom) turn into South street and turn left into Hendrick Verwoed (R25)street change into John Vorster drive Witbank and proceed / turn left into Watermeyer road ¡V change into Watloo road and turn left into Zasm road into Denneboom Taxi Rank. fæ ALTENATIVE ROAD FROM DENNEBOOM TO CENTURION TAXI RANK

From Denneboom Taxi rank turn left to Tsamaya road, proceed straight to Sternvoort Road _iV turn left into Petrolium road, proceed, turn right to Watloo Road, turn left into Pretoria Road proceed and turn right into Hans Strydjom road _iV proceed straight and join Delmas road join Littleton road _iV turn right into Centurion Taxi rank _iV offload and load turn right into Botha street, again go back to Denneboom Taxi Rank in Mamelodi using the same route. fæ ALTENATIVE ROAD FROM CENTURION TO DENNEBOOM TAXI RANK

fæ ALTENATIVE ROAD FROM CENTURION TO DENNEBOOM TAXI RANK Turn left into Botha Ave, proceed turn right into M10, left into Sunderland Ridge, proceed to M10 Garsfontein, proceed pass R21, proceed pass M29 proceed pass M57, proceed pass M50 Delmas Road, proceed pass M33 into Lynwood Ridge, proceed pass M30 into Menlyn proceed pass Gildah Street proceed pass S. T. Barnard Road proceed pass M11 Atterbury Road proceed pass M6 Onbekend Road, proceed pass Silverlake, proceed to Circle pass over N4 Witbank Highway turn into Pretoria Road, proceed turn left into Simon Vermoeten Road ¡V proceed into Watlooo Road and turn into right into Tsamaya Road into Denneboom Taxi Rank.

7.1.1.1 Eerste Fabrieke (Eerste Fabrieke Station) (Origin), NELLMAPIUS MAIN TAXI RANK (Destination) -GPTSH(MALLDTA)2116(1000PP1001Q900195635)EERSTE FABRIEKE TAXI RANK TO LUSAKA VIA NELLMAPUIS From Eerste Fabrieke Taxi rank proceed turn left into Alwyn Street load and offload proceed into Traffic circle load and offload turn left into Hanstrydom road load and offload proceed turn right into Hatherley road load and offload proceed into Hatherley Cemetry and surrounding sections (Areas) load and offload turn and return back to Hanstrydom turn right proceed load and offload proceed turn right into Mohwelere Street load and offload proceed turn right to Hanstrydom proceed load and offload into Mahube Valley Maxcity proceed to StoffelPark load and offload return using the same route to Eerste Fabrieke Station.

7.1.1.1 DENNEBOOM STATION MAIN TAXI RANK (Origin), BRONKHORSPRUIT MAIN TAXI RANK (Destination) -GPTSH(MALLDTA)2010.INP(1001MY10020800056761)FROM DENNEBOOM STATION MAIN TAXI RANK, LOAD, TURN LEFT INTO MASAKHANE ROAD, PROCEED STRAIGHT INTO WATLOO ROAD, TURN LEFT INTO CHURCH STREET, PROCEED SILVERTON, PROCEED INTO PRETORIA STREET, LOAD, PROCEED AND TURN LEFT INTO KRUGER STREET, PROCEED AND TURN RIGHT INTO BRONKHOSPRUIT MAIN TAXI RANK, OFFLAOD AND LOAD,

RETURN USING THE SAME ROUTE.

1) AOGPGP0120842 2) TEREKE JOHANNES SITHOLE 1 6205125472083	 240 CASTALETTO STREET, ELANDSPOORT, TSHWANE, 0183 Laudium Local Taxi Association
4) not available New OL	5) 1 x 13 (Seating)
6)	Gazette Number: GPGTSHW816 (13 Dec 2016)

- 7.1.) Proposed List of Routes
- 7.1.1.) Minibus taxi-type service
- 7.1.1.1. LAUDIUM MAIN TAXI RANK (Origin), CENTURION MAIN TAXI RANK (Destination) -
- GPTSH(LLTA)1705(1001QF1001PY00138273)FROM LAUDIUM MAIN SHOPPING CENTRE TAXI RANK, LOAD, TURN LEFT INTO 13TH AVENUE COETZEE ,TURN CAPREME STREET,TURN RIGHT INTO BARBABA COETZEE ,TURN LEFT INTO HOOF M26,TURN RIGHT INTO R55, DROP OF AND LOAD,TURN LEFT INTO WIIEERDE STREET M10,TURN RIGHT INTO R 101, OLD JOHANNESBURG ROAD,DROP OFF AND LOAD,TURN LEFT INTO M34,DROP OFF AND LOAD,PROCEED STRAIGHT INTO JEAN AVENUE,DROP OFF AND LOAD INTO CENTURION TAXI RANK DROP OFF AND LOAD AND RETURN BACK SAME ROUTE TO LAUDIUM SHOPPING CENTRE TEMPORARY ALLOCATED TAXI RANK.
- 7.1.1.2. PRINSLOO (Pretoria CBD) (Origin), Danville (Pretoria) (Destination) -GPTSH(LLTA)1706(136USG1205U800138275)FROM CORNER PRINSLOO STREET AND CHURCH STREET TEMPORARY ALLOCATED TAXI RANK LOAD,TURN RIGHT INTO PRETORIUS STREET,TURN LEFT INTO CHURCH STREET,TURN RIGHT INTO D.F. MALAN DRIVE, TURN LEFT INTO ARTILLERY STREET,TURN RIGHT INTO T.U.T. DROP OFF AND LOAD,TURN RIGHT INTO STAAT ARTILLERY ROAD DROP OFF AND

LOAD, PROCEED STRAIGHT AND TURN RIGHT INTO THE HEIGHTS DROP OFF AND LOAD, TURN LEFT INTO NORMAN EATON, PROCEED STRAIGHT, PROCEED STRAIGHT AND JOIN STAAT ARTILLERY, TURN LEFT INTO STRETCHEN STREET DROP OFF AND LOAD, TURN RIGHT INTO MARTIN HENDRIE STRET DROP OFF AND LOAD, TURN LEFT INTO MIKE DU TOUIT STREET, DROP OFF AND LOAD, PROCEED STRAIGHT INTO CIRCLE GRASS DROP OFF AND LOAD, TURN RIGHT INTO VAN DEN BERG STREET DROP OFF AND LOAD, PROCEED STRAIGHT INTO FORT WEST DROP OFF AND LOAD, TURN LEFT INTO ACREDIAN STREET, DROP OFF AND LOAD.

RETURN ROUTE : RETURN BACK SAME ROUTE UNTIL VAN DEN BERG STREET, TURN RIGHT INTO CIRCLE GRAAS STREET, TURN LEFT INTO STRETCHEN STREET, TURN RIGHT INTO DU PLESSIS STREET DROP OF FAND LOAD, PROCEED STRAIGHT INTO SHOPPING COMPLEX DROP OFF AND LOAD, PROCEED STRAIGHT AND JOIN MORKEL STREET, DROP OFF AND LOAD PROCEED STRAIGHT AND TURN LEFT INTO SYTZE STREET, PHILLIP NEL PARK DROP OFF AND LOAD, PROCEED AND JOIN STAAT ARTILLERY ROAD TURN RIGHT INTO STAAT ARTILLERY, DROP OFF AND LOAD, TURN RIGHT INTO REBECCA STREET, DROP OFF AND LOAD, TURN LEFT INTO D.F. MALAN DRIVE, TURN LEFT INTO BOOM STREET, DROP OFF AND LOAD, TURN LEFT INTO VERMEULEN STREET, DROP OFF, PROCEED STRAIGHT AND TURN LEFT INTO BEATRIX STREET, TURN LEFT INTO SOUTPAN ROAD, DROP OFF, TURN LEFT INTO BOOM STREET, TURN RIGHT INTO DU TOIT STREET, TURN RIGHT INTO CHURCH STREET, TURN LEFT INTO DO STREET DROP OFF AND LOAD.

7.1.1.3. LAUDIUM/ERASMIA MAIN TAXI RANK (Origin), PRETORIA MARABASTAD STATION MAIN TAXI RANK (Destination) -GPTSHLLTA1701(1000K51001N400052254)FROM ERASMIA/LAUDIUM MAIN TAXI RANK, LOAD, TURN LEFT INTO R55 (KWAGA ROAD), TURN RIGHT INTO SOUTER STREET, PROCEED INTO SCHOEMAN STREET, TURN LEFT INTO VAN DER WALT STREET, PROCEED AND TURN RIGHT INTO BOOM STREET, TURN RIGHT INTO PRINSLOO STREET, TURN LEFT INTO VERMOELEN STREET, TURN RIGHT INTO DU TOIT STREET, TURN RIGHT INTO CHURCH STREET, PROCEED AND ENTER CHURCH AND PRINSLOO STREET INFORMAL TAXI RANK. DROP OFF, TURN RIGHT INTO PRETORIUS STREET, TURN RIGHT INTO POTGITER STREET, TURN RIGHT INTO MARABASTAD STATION MAIN TAXI RANK.

RETURN ROUTE:

FROM MARABASTAD STATION MAIN TAXI RANK, LOAD, TURN LEFT INTO COWIE STREET, TURN LEFT INTO BOOM STREET, TURN RIGHT INTO PRINSLOO STREET, TURN LEFT INTO VERMOELEN STREET, TUJRN RIGHT INTO DU TOIT STREET, TURN RIGHT INTO CHURCH STREET, TURN LEFT INTO PRINSLOO STREET, LOAD AT CORNER CHURCH AND PRINSLOO, TURN RIGHT INTO VISAGIE STREET, TURN LEFT INTO ANDRIES STREET, TURN RIGHT INTO SCHIDING STREET, TURN RIGHT INTO BOSMAM STREET, TURN LEFT INTO SKINNER STREET, TURN LEFT INTO MICHEL STREET, TURN LEFT INTO BUITEKANT STREET, TURN RIGHT INTO R55 (KWAGA ROAD), PROCEED AND TURN RIGHT INTO LAUDIUM/ERASMIA MAIN TAXI RANK.

7.1.1.4. LAUDIUM CBD TAXI RANK (Origin), LOTUS GARDEN MAIN TAXI RANK (Destination) -

GPTSHLLTA1702(1000K51205TX00052257)FROM LAUDIUM CBD TAXI RANK, LOAD, TURN LEFT INTO R55, TURN RIGHT INTO SOUTER STREET, PROCEED INTO SCHOEMAN STREET, TURN LEFT INTO VAN DER WALT, TURN RIGHT INTO BOOM, TURN RIGHT INTO PRINSLOO, DROP OFF AND LOAD, PROCEED AND TURN RIGHT INTO PRETORIUS STREET, TURN RIGHT INTO POTGITER STREET, TURN LEFT INTO CHURCH STREET, TURN RIGHT INTO DF MALAN, TURN LEFT INTO STAATSARTILERIE STREET, TURN RIGHT INTO T.U.T COLLEGE, DROP OFF AND LOAD, TURN RIGHT INTO STAAD STREET, TURN LEFT INTO STRACHAN STREET, TURN RIGHT INTO MARTIN HENDRIK STREET, TURN LEFT INTO VAN DEN BERG, TURN LEFT INTO DU PLESSIS STREET, TURN RIGHT INTO STRACHAN STREET, TURN RIGHT INTO CHURCH, TURN RIGHT INTO ACRIDIAN STREET, TURN LEFT INTO ANTHESIS STREET, PROCEED AND ENTER LOTUS GARDENS TAXI RANK.

RETURN ROUTE:

FROM LOTUS GARDENS MAIN TAXI RANK, LOAD, TURN LEFT INTO CHURCH STREET, TURN LEFT INTO STRACHAN STREET, TURN RIGHT INTO DU PLESSIS STREET, TURN RIGHT INTO MORKEL STREET, TURN RIGHT INTO SARTILERIE STREET, TURN RIGHT INTO DF MALAN STREET, TURN LEFT INTO BOOM STREET, TURN RIGHT INTO PRINSLOO STREET, DROP OFF AND LOAD. TURN RIGHT INTO SKINNER STREET, TURN LEFT INTO MICHEL STREET, AND TURN LEFT INTO R55, TURN RIGHT INTO LAUDIUM MAIN TAXI RANK DROP OFF AND LOAD.

7.1.1.5. EMERALD (Laudium) (Origin), PRINSLOO (Pretoria CBD) (Destination) -

GPTSH(LLTA)1704(136XW7136USG00138284) LAUDIUM SHOPPING CENTRE TEMPORARY ALLOCATED TAXI RANK CORNER PRINSLOO & CHURCH STREET TEMPORARY ALLOCATED TAXI RANK FROM LAUDIUM TEMPORARY ALLOCATED TAXI RANK LOAD,TURN RIGHT INTO EMERALD STREET,TURN RIGHT INTO 1St AVENUE,TURN LEFT INTO R55 DROP OFF AND LOAD, PROCEED STRAIGHT AND TURN LEFT INTO ROD STREET DROP OFF AND LOAD,TURN RIGHT INTO INNER STREET,DROP OFF AND LOAD,TURN LEFT INTO VAN DALSEN STREET,TURN LEF INTO TRANS ORANGE ROAD,TURN RIGHT INTO OLIVEN STREET,DROP OFF AND LOAD,PROCEED STRAIGHT INTO SOUTER STREET, DROP OFF AND LOAD,PROCEED STRAIGHT INTO SCHOEMAN STREET,DROP OFF AND LOAD,TURN LEFT INTO VAN DER WALT DROP OFF ONLY,PROCEED STRAIGHT AND TURN RIGHT INTO BOOM STREET,TURN RIGHT INTO PRINSLOO STREET DROP OFF,TURN LEFT INTO VERMEULEN STREET DROP OFF, TURN RIGHT INTO DU TOIT STREET DROP OFF, TURN RIGHT

INTO CHURCH STREET, TURN LEFT INTO PRINSLOO TEMPORARY ALLOCATED TAXI RANK DROP OFF AND LOAD.

RETURN ROUTE: FROM PRINSLOO TEMPORARY ALLOCATED TAXI RANK TURN RIGHT INTO VISAGIE STREET,TURN LEFT INTO ANDRIES STREET,TURN RIGHT INTO SCHEIDING STREET DROP OFF,TURN RIGHT INTO BOSMAN STREET DROP OFF AND LOAD,TURN LEFT INTO SKINNER STREET,PROCEED AND JOIN INTO MITCHELL STREET DROP OFF AND LOAD, TURN LEFT INTO BUITEKANT STREET DROP OFF AND LOAD,PROCEED AND JOIN TRANS ORANGE DRIVE,PROCEED STRAGHT AND URN LEFT INTO R55 DROP OFF AND LOAD,TURN RIGHT INTO 1st AVENUE,TURN LEFT INTO EMERALD STREET,DROP OFF AND LOAD,TURN LEFT INTO 19th AVENUE,TURN LEFT INTO BARBARA COETZEE STREET,TURN RIGHT INTO LAUDIUM TEMPORARY ALLOCATED TAXI RANK.

7.1.1.6. LAUDIUM MAIN TAXI RANK (Origin), SUNDERLLAND RIDGE ELMAND STREET TAXI RANK (Destination) -GPTSHLLTA1703(1000K51000JV00052258)FROM ERASMIA/LAUDIUM MAIN TAXI RANK, LOAD, TURN LEFT INTO R55 (KWAGA ROAD), TURN RIGHT INTO ELMAND STREET RANK, DROP OFF AND LOAD

RETURN ROUTE:

FORM SUNDERLLAND RIDGE ELMAND STREET TAXI RANK, LOAD, TURN LEFT INTO R55, PROCEED AND TURN LEFT INTO LAUDIUM MAIN TAXI RANK. DROP OFF AND LOAD.

7.1.1.7. LAUDIUM MAIN TAXI RANK (Origin), SUNDERLLAND RIDGE ELMAND STREET TAXI RANK (Destination) -GPTSHLLTA1703A1(1000K51000JV00052259)ALTERNATIVE A1: FROM ERASMIA/LAUDIUM MAIN TAXI RANK, LOAD, TURN RIGHT INTO R55 (KWAGA ROAD), TURN RIGHT INTO

R101 (OLD JOHANNESBURG ROAD), TURN LEFT INTO M34 (LITTLETON ROAD), PROCEED STRAIGHT TO JEAN AVENUE, TURN RIGHT INTO LINCON STREET, TURN RIGHT INTO SUID STRAAT, PROCEED AND ENTER CENTURION TAXI RANK, DROP OFF AND LOAD, ELMAND STREET RANK, DROP OFF AND LOAD, TURN LEFT INTO R55, TURN RIGHT INTO M10 (GARSFONTEIN), TURN RIGHT INTO R101, TURN LEFT INTO M34 (LITTLETON ROAD), PROCEED TO JEAN AVENUE, TURN RIGHT INTO LINCON STREET, TURN RIGHT INTO SUID STREET, TURN RIGHT INTO HENDRIK VERWOERD, PROCEED INTO GERHAART STREET, TURN LEFT JEAN AVENUE, TURN RIGHT INTO R101, TURN INTO WIERDE ROAD, TURN LEFT INTO R55, TURN RIGHT INTO ELMAND STREET, DROP OFF AND LOAD.

RETURN ROUTE

FROM SUNDERLLAND RIDGE ELMAND STREET TAXI RANK, LOAD, TURN LEFT INTO R55, PROCEED AND TURN LEFT INTO LAUDIUM MAIN TAXI RANK. DROP OFF AND LOAD

1) AOGPGP0120842 2) DE DIALE 5810235494082	 3) 112 KLUSIA STREET, PRETORIA WEST, PRETORIA,
5	0183 Laudium Local Taxi Association
4) not available New OL6)	5) 1 x 15 (Seating) Gazette Number: GPGTSHW816 (13 Dec 2016)

7.1.) Proposed List of Routes

7.1.1.) Minibus taxi-type service

7.1.1.1. LAUDIUM MAIN TAXI RANK (Origin), SUNDERLLAND RIDGE ELMAND STREET TAXI RANK (Destination) -GPTSHLLTA1703A1(1000K51000JV00052259)ALTERNATIVE A1: FROM ERASMIA/LAUDIUM MAIN TAXI RANK, LOAD, TURN RIGHT INTO R55 (KWAGA ROAD), TURN RIGHT INTO R101 (OLD JOHANNESBURG ROAD), TURN LEFT INTO M34 (LITTLETON ROAD), PROCEED STRAIGHT TO JEAN AVENUE, TURN RIGHT INTO LINCON STREET, TURN RIGHT INTO SUID STRAAT, PROCEED AND ENTER CENTURION TAXI RANK, DROP OFF AND LOAD, ELMAND STREET RANK, DROP OFF AND LOAD, TURN LEFT INTO R55, TURN RIGHT INTO M10 (GARSFONTEIN), TURN RIGHT INTO R101, TURN LEFT INTO M34 (LITTLETON ROAD), PROCEED TO JEAN AVENUE, TURN RIGHT INTO LINCON STREET, TURN RIGHT INTO SUID STREET, TURN RIGHT INTO HENDRIK VERWOERD, PROCEED INTO GERHAART STREET, TURN LEFT JEAN AVENUE, TURN RIGHT INTO R101, TURN INTO WIERDE ROAD, TURN LEFT INTO R55, TURN RIGHT INTO ELMAND STREET, DROP OFF AND LOAD.

RETURN ROUTE

FROM SUNDERLLAND RIDGE ELMAND STREET TAXI RANK, LOAD, TURN LEFT INTO R55, PROCEED AND TURN LEFT INTO LAUDIUM MAIN TAXI RANK. DROP OFF AND LOAD

7.1.1.2. LAUDIUM/ERASMIA MAIN TAXI RANK (Origin), PRETORIA MARABASTAD STATION MAIN TAXI RANK (Destination) -GPTSHLLTA1701(1000K51001N400052254)FROM ERASMIA/LAUDIUM MAIN TAXI RANK, LOAD, TURN LEFT INTO R55 (KWAGA ROAD), TURN RIGHT INTO SOUTER STREET, PROCEED INTO SCHOEMAN STREET, TURN LEFT INTO VAN DER WALT STREET, PROCEED AND TURN RIGHT INTO BOOM STREET, TURN RIGHT INTO PRINSLOO STREET, TURN LEFT INTO VERMOELEN STREET, TURN RIGHT INTO DU TOIT STREET, TURN RIGHT INTO

CHURCH STREET, PROCEED AND ENTER CHURCH AND PRINSLOO STREET INFORMAL TAXI RANK. DROP OFF, TURN RIGHT INTO PRETORIUS STREET, TURN RIGHT INTO POTGITER STREET, TURN RIGHT INTO MARABASTAD STATION MAIN TAXI RANK.

RETURN ROUTE:

FROM MARABASTAD STATION MAIN TAXI RANK, LOAD, TURN LEFT INTO COWIE STREET, TURN LEFT INTO BOOM STREET, TURN RIGHT INTO PRINSLOO STREET, TURN LEFT INTO VERMOELEN STREET, TUJRN RIGHT INTO DU TOIT STREET, TURN RIGHT INTO CHURCH STREET, TURN LEFT INTO PRINSLOO STREET, LOAD AT CORNER CHURCH AND PRINSLOO, TURN RIGHT INTO VISAGIE STREET, TURN LEFT INTO ANDRIES STREET, TURN RIGHT INTO SCHIDING STREET, TURN RIGHT INTO BOSMAM STREET, TURN LEFT INTO SKINNER STREET, TURN LEFT INTO MICHEL STREET, TURN LEFT INTO BUITEKANT STREET, TURN RIGHT INTO R55 (KWAGA ROAD), PROCEED AND TURN RIGHT INTO LAUDIUM/ERASMIA MAIN TAXI RANK.

7.1.1.3. LAUDIUM CBD TAXI RANK (Origin), LOTUS GARDEN MAIN TAXI RANK (Destination) -

GPTSHLLTA1702(1000K51205TX00052257)FROM LAUDIUM CBD TAXI RANK, LOAD, TURN LEFT INTO R55, TURN RIGHT INTO SOUTER STREET, PROCEED INTO SCHOEMAN STREET, TURN LEFT INTO VAN DER WALT, TURN RIGHT INTO BOOM, TURN RIGHT INTO PRINSLOO, DROP OFF AND LOAD, PROCEED AND TURN RIGHT INTO PRETORIUS STREET, TURN RIGHT INTO POTGITER STREET, TURN LEFT INTO CHURCH STREET, TURN RIGHT INTO DF MALAN, TURN LEFT INTO STAATSARTILERIE STREET, TURN RIGHT INTO T.U.T COLLEGE, DROP OFF AND LOAD, TURN RIGHT INTO STAAD STREET, TURN LEFT INTO STRACHAN STREET, TURN RIGHT INTO MARTIN HENDRIK STREET, TURN LEFT INTO VAN DEN BERG, TURN LEFT INTO DU PLESSIS STREET, TURN RIGHT INTO STRACHAN STREET, TURN RIGHT INTO CHURCH, TURN RIGHT INTO ACRIDIAN STREET, TURN LEFT INTO ANTHESIS STREET, PROCEED AND ENTER LOTUS GARDENS TAXI RANK.

RETURN ROUTE:

FROM LOTUS GARDENS MAIN TAXI RANK, LOAD, TURN LEFT INTO CHURCH STREET, TURN LEFT INTO STRACHAN STREET, TURN RIGHT INTO DU PLESSIS STREET, TURN RIGHT INTO MORKEL STREET, TURN RIGHT INTO SARTILERIE STREET, TURN RIGHT INTO DF MALAN STREET, TURN LEFT INTO BOOM STREET, TURN RIGHT INTO PRINSLOO STREET, DROP OFF AND LOAD. TURN RIGHT INTO SKINNER STREET, TURN LEFT INTO MICHEL STREET, AND TURN LEFT INTO R55, TURN RIGHT INTO LAUDIUM MAIN TAXI RANK DROP OFF AND LOAD.

7.1.1.4. LAUDIUM MAIN TAXI RANK (Origin), SUNDERLLAND RIDGE ELMAND STREET TAXI RANK (Destination) -GPTSHLLTA1703(1000K51000JV00052258)FROM ERASMIA/LAUDIUM MAIN TAXI RANK, LOAD, TURN LEFT INTO R55 (KWAGA ROAD), TURN RIGHT INTO ELMAND STREET RANK, DROP OFF AND LOAD

RETURN ROUTE:

FORM SUNDERLLAND RIDGE ELMAND STREET TAXI RANK, LOAD, TURN LEFT INTO R55, PROCEED AND TURN LEFT INTO LAUDIUM MAIN TAXI RANK. DROP OFF AND LOAD.

7.1.1.5. PRINSLOO (Pretoria CBD) (Origin), Danville (Pretoria) (Destination) -

GPTSH(LLTÀ)1706(136UŚG1205Ú800138275)FROM CORNER PRINSLOO STREET AND CHURCH STREET TEMPORARY ALLOCATED TAXI RANK LOAD, TURN RIGHT INTO PRETORIUS STREET, TURN LEFT INTO CHURCH STREET, TURN RIGHT INTO D.F. MALAN DRIVE, TURN LEFT INTO ARTILLERY STREET, TURN RIGHT INTO T.U.T. DROP OFF AND LOAD, TURN RIGHT INTO STAAT ARTILLERY ROAD DROP OFF AND LOAD, PROCEED STRAIGHT AND TURN RIGHT INTO THE HEIGHTS DROP OFF AND LOAD, TURN LEFT INTO NORMAN EATON, PROCEED STRAIGHT ,PROCEED STRAIGHT AND JOIN STAAT ARTILLERY, TURN LEFT INTO STRETCHEN STREET DROP OFF AND LOAD, TURN RIGHT INTO MARTIN HENDRIE STRET DROP OFF AND LOAD, TURN LEFT INTO MIKE DU TOUIT STREET, DROP OFF AND LOAD, PROCEED STRAIGHT INTO CIRCLE GRASS DROP OFF AND LOAD, TURN RIGHT INTO VAN DEN BERG STREET DROP OFF AND LOAD, PROCEED STRAIGHT INTO FORT WEST DROP OFF AND LOAD, TURN LEFT INTO ACREDIAN STREET, DROP OFF AND LOAD, TURN STREET, DROP OFF AND LOAD, TURN RIGHT INTO VAN DEN BERG STREET DROP OFF AND LOAD, PROCEED STRAIGHT INTO FORT WEST DROP OFF AND LOAD, TURN LEFT INTO ACREDIAN STREET, DROP OFF AND LOAD, TURN DROP OFF AND LOAD, TURN RIGHT INTO VAN DEN BERG STREET DROP OFF AND LOAD, PROCEED STRAIGHT INTO FORT WEST DROP OFF AND LOAD, TURN LEFT INTO ACREDIAN STREET, DROP OFF AND LOAD.

RETURN ROUTE : RETURN BACK SAME ROUTE UNTIL VAN DEN BERG STREET, TURN RIGHT INTO CIRCLE GRAAS STREET, TURN LEFT INTO STRETCHEN STREET, TURN RIGHT INTO DU PLESSIS STREET DROP OF FAND LOAD, PROCEED STRAIGHT INTO SHOPPING COMPLEX DROP OFF AND LOAD, PROCEED STRAIGHT AND JOIN MORKEL STREET, DROP OFF AND LOAD PROCEED STRAIGHT AND TURN LEFT INTO SYTZE STREET, PHILLIP NEL PARK DROP OFF AND LOAD, PROCEED AND JOIN STAAT ARTILLERY ROAD TURN RIGHT INTO STAAT ARTILLERY, DROP OFF AND LOAD, TURN RIGHT INTO REBECCA STREET, DROP OFF AND LOAD, TURN LEFT INTO D.F. MALAN DRIVE, TURN LEFT INTO BOOM STREET, DROP OFF AND LOAD, TURN RIGHT INTO SCHUBART ROAD,/PAUL KRUGER STREET/ANDRIES STREET/PRINSLOO STREET DROP OFF AND LOAD, TURN LEFT INTO VERMEULEN STREET, DROP OFF, PROCEED STRAIGHT AND TURN LEFT INTO BEATRIX STREET,TURN LEFT INTO SOUTPAN ROAD,DROP OFF, TURN LEFT INTO BOOM STREET, TURN RIGHT INTO DU TOIT STREET,TURN RIGHT INTO CHURCH STREET,TURN LEFT INTO PRINSLOO STREET DROP OFF AND LOAD.

7.1.1.6. EMERALD (Laudium) (Origin), PRINSLOO (Pretoria CBD) (Destination) -

GPTSH(LLTA)1704(136XW7136USG00138284) LAUDIUM SHOPPING CENTRE TEMPORARY ALLOCATED TAXI RANK CORNER PRINSLOO & CHURCH STREET TEMPORARY ALLOCATED TAXI RANK FROM LAUDIUM TEMPORARY ALLOCATED TAXI RANK LOAD,TURN RIGHT INTO EMERALD STREET,TURN RIGHT INTO 1St AVENUE,TURN LEFT INTO R55 DROP OFF AND LOAD, PROCEED STRAIGHT AND TURN LEFT INTO ROD STREET DROP OFF AND LOAD,TURN RIGHT INTO INNER STREET,DROP OFF AND LOAD,TURN LEFT INTO VAN DALSEN STREET,TURN LEFI INTO TRANS ORANGE ROAD,TURN RIGHT INTO OLIVEN STREET,DROP OFF AND LOAD,PROCEED STRAIGHT INTO SOUTER STREET, DROP OFF AND LOAD,PROCEED STRAIGHT INTO SCHOEMAN STREET,DROP OFF AND LOAD,TURN LEFT INTO VAN DER WALT DROP OFF ONLY,PROCEED STRAIGHT AND TURN RIGHT INTO BOOM STREET,TURN RIGHT INTO PRINSLOO STREET DROP OFF,TURN LEFT INTO VERMEULEN STREET DROP OFF, TURN RIGHT INTO DU TOIT STREET DROP OFF,TURN RIGHT INTO CHURCH STREET,TURN LEFT INTO PRINSLOO TEMPORARY ALLOCATED TAXI RANK DROP OFF AND LOAD.

RETURN ROUTE: FROM PRINSLOO TEMPORARY ALLOCATED TAXI RANK TURN RIGHT INTO VISAGIE STREET,TURN LEFT INTO ANDRIES STREET,TURN RIGHT INTO SCHEIDING STREET DROP OFF,TURN RIGHT INTO BOSMAN STREET DROP OFF AND LOAD,TURN LEFT INTO SKINNER STREET,PROCEED AND JOIN INTO MITCHELL STREET DROP OFF AND LOAD, TURN LEFT INTO BUITEKANT STREET DROP OFF AND LOAD,PROCEED AND JOIN TRANS ORANGE DRIVE,PROCEED STRAGHT AND URN LEFT INTO R55 DROP OFF AND LOAD,TURN RIGHT INTO 1st AVENUE,TURN LEFT INTO EMERALD STREET,DROP OFF AND LOAD,TURN LEFT INTO 19th AVENUE,TURN LEFT INTO BARBARA COETZEE STREET,TURN RIGHT INTO LAUDIUM TEMPORARY ALLOCATED TAXI RANK.

7.1.1.7. LAUDIUM MAIN TAXI RANK (Origin), CENTURION MAIN TAXI RANK (Destination) -GPTSH(LLTA)1705(1001QF1001PY00138273)FROM LAUDIUM MAIN SHOPPING CENTRE TAXI RANK, LOAD,

TURN LEFT INTO 13TH AVENUE COETZEE, TURN CAPREME STREET, TURN RIGHT INTO BARBABA COETZEE ,TURN LEFT INTO HOOF M26, TURN RIGHT INTO R55, DROP OF AND LOAD, TURN LEFT INTO WIEERDE STREET M10, TURN RIGHT INTO R 101, OLD JOHANNESBURG ROAD, DROP OFF AND LOAD, TURN LEFT INTO M34, DROP OFF AND LOAD, PROCEED STRAIGHT INTO JEAN AVENUE, DROP OFF AND LOAD INTO CENTURION TAXI RANK DROP OFF AND LOAD AND RETURN BACK SAME ROUTE TO LAUDIUM SHOPPING CENTRE TEMPORARY ALLOCATED TAXI RANK.

1) AOGPGP01208	45 2) MADODA JOHANNES SIBANYONI	3) 7321 UNIT 01, TAAIMAN GOLF VIEW, TSHWANE,
5	6612095481087	0200 Pretoria Mabopane Pietersburg Taxi Association
not available	New OL	5) 1 x 21 (Seating)
6)		Gazette Number: GPGTSHW816 (13 Dec 2016)

- 7.1.) Proposed List of Routes
- 7.1.1.) Minibus taxi-type service
- 7.1.1.1. Dairy Mall (Bosmam Str) (Origin), BENONI STATION TAXI RANK (Destination) -GPTSH(PMPTA)2704(1000L01000P110141961)FROM DAIRY MALL CENTRE INTO BOSMAN ST TURN RIGHT INTO JACOB MARE ST RIGHT INTO ANDRIES ST TURN RIGHT INTO VAN BOESHOTENST AVE, PROCEED INTO R21 JAN SMUTS HIGHWAY. OFF RAMP INTO R25 THEN HIGH RD, GREAT NORTH RD BUNYANE ST, ST HARPUR AVE, LIVERPOOL ST LUTTON RD, INTO BENONI TAXI RANK. BACK TO PTA ON THE SAME ROUTE INTO V/D WALT ST INTO BLOED ST TURN LEFT INTO ANDRIES ST. TURN RIGHT INTO SCHEIDING ST THEN RIGHT INTO BOSMAN ST & LEFT INTO DAIRY MALL TAXI RANK.
- 7.1.1.2. Dairy Mall (Bosmam Str) (Origin), Ellisras (Ellisras) (Destination) -GPTSH(PMPTA)2706(1000L05201KK10141968)FROM DAIRY MALL CENTRE INTO BOSMAN ST & RIGHT INTO SCHOEMAN ST, TURN LEFT TO N1 NORTH TURN LEFT INTO R33 INTO MODIMOLLE ON POTGIETER ST & PROCEED R33 TO VAALWATER PROCEED AGAIN ON R33 TO ELLISRUS TURN RIGHT INTO R517 LEFT INTO ELLISRUS LONG DIST TAXI RANK. BACK ON THE SAME ROUTE TO PRETORIA & RIGHT INTO STORMVOEL RD (M8). LEFT INTO C.R. SWART HIGHWAY & TURN RIGHT INTO M5 SOUTPANBURG RD, PROCEED STRAIGHT INTO BLOED ST, TURN LEFT INTO ANDRIES ST & RJGHT INTO SCHEIDING ST, TURN RIGHT INTO BOSMAN ST & LEFT INTO THE DAIRY MALL CENTRE TAXI RANK. THE PURPOSE FOR DRIVING THROUGH THE STREETS IS TO OFFLOAD.
- 7.1.1.3. Dairy Mall (Bosmam Str) (Origin), Vryburg (Vryburg) (Destination) -GPTSH(PMPTA)2708(1000L062015Y10141969)START AT DAIRY MALL CENTRE SITUATED ON C/O BOSMAN STREET AND JACOB MARE STREET. DRIVE INTO BOSMAN STREET TURN LEFT INTO JACOB MARE STREET THEN TURN LEFT AGAIN INTO R101 SCHUBART STREET. IT WILL AUTOMATICALLY TURN INTO R28 – BEN SCHOEMAN HIGHWAY OFFRAMP TO JOIN N14 TO THE EASTERN DIRECTION TILL YOU TURN RIGHT ON N14 TO VENTERSDORPL PASS THE FOLLOWING TOWNS ON THE SAME ROUTE: COLIGNY, BESIESVLEI, SANNIESHOF, AND DELAREYVILLE. STILL ON THE SAME ROUTE UNTIL YOU REACH A T-JUNCTION TURN RIGHT INTO R34 INTO VRYBURG. TURN LEFT INTO MOLOPE ROAD THEN RIGHT INTO THE TAXI RANK. PASSENGERS MAY BE OFFLOADED ONT ROUTE AND NO PASSENGERS MAY BE LOADED ON THE ROUTE. LOAD AND RETURN ON THE SAME ROUTE BACK TO PRETORIA, ENTER THE TOWN WITH R101- POTGIETER STREET. TURN RIGHT ON BOOM STREET TO THE EAST, TURN RIGHT INTO BLOED STREET. DRIVE INTO THE RANK. TO OFF-LOAD AND BACK INTO BLOED STREET TURN LEFT INTO ANDRIES STREET. TURN RIGHT INTO SCHEIDING STREET THEN

TURN RIGHT INTO JACOB MARE STREET. BOSMAN STREET AND LEFT INTO THE RANK.

ALTERNATIVE ROUTE TO VRYBURG

START AT DAIRY MALL CENTRE SITUATED ON THE C/O BOSMAN STREET AND JACOB MARE STREET. DRIVE INTO BOSMAN STREET TURN LEFT ON R104-CHURCH STREET TO THE EAST. PROCEED STRAIGHT ON THE SAME ROUTE INTO R27. TURN LEFT INTO R560. TURN LEFT ON R24 INTO MAGALIES TURN RIGHT INTO P47-2 TO DERBY AND PROCEED STRAIGHT THROUGH P47-2 TO KOSTER. TURN LEFT INTO R52 TO LITCHENBURG. TURN LEFT INTO R505 AND RIGHT BACK TO R52 PROCEED TO BESIESVLEI. TURN RIGHT INTO N14 PASSING THE SANNIESHOF & DELAREYVILLE ON THAT ROUTE. STILL ON THE SAME ROUTE UNTIL YOU REACH A T-JUNCTION TURN RIGHT INTO R34 INTO VRYBURG. TURN LEFT INTO MOLOPE ROAD THEN RIGHT INTO THE TAXI RANK. LOAD AND RETURN ON THE SAME ROUTE BACK TO PRETORIA, ENTRE THE TOWN WITH R104 – CHURCH STREET TURN LEFT INTO DF MALAN DRIVE. TURN RIGHT ON BOOM STREET. DRIVE INTO DF MALAN DRIVE. TURN RIGHT INTO BLOED STREET. DRIVE INTO THE RANK TO OFF-LOAD AND BACK INTO BLOED STREET TURN LEFT INTO ANDRIES STREET. TURN RIGHT INTO RIGHT BOSMAN STREET AND LEFT INTO THE RANK.

7.1.1.4. Dairy Mall (Bosmam Str) (Origin), Fetakgomo Rural (Destination) -

GPTSH(PMPTA)2709(1000L051005L10141971)BOSMAN (DAIRY MALL TAXI RANK) APPEL/GA-NKOANA FROM DAIRY MALL CENTRE INTO BOSMAN ST & RIGHT INTO SCHOEMAN ST, TURN LEFT TO N1 NORTH RIGHT TO ZAMBEZI DR LEFT TO MOLOTO RD (R573) PASS MOLOTO ,KWA-MHLANGA, KWAGGAFONTEIN,SIYABUSWA. PROCEED STRAIGHT THROUGH MARBLE HALL PROCEED INTO 1ST ST TURN RIGHT FICUSS ST PROCEED STRAIGHT ON THE GRAVEL ROAD TO APEL (GA-NKOANA) VILLAGE TAXI RANK. BACK ON THE SAME ROUTE TO PRETORIA & RIGHT INTO STORMVOEL RD (M8). LEFT INTO C.R. SWART HIGHWAY & TURN RIGHT INTO M5 SOUTPANBURG RD, PROCEED STRAIGHT INTO BLOED ST, TURN LEFT INTO ANDRIES ST & RJGHT INTO SCHEIDING ST, TURN RIGHT INTO BOSMAN ST & LEFT INTO THE DAIRY MALL CENTRE TAXI RANK. THE PURPOSE FOR DRIVING THROUGH THE STREETS IS TO OFFLOAD.

- 7.1.1.5. Dairy Mall (Bosmam Str) (Origin), Kimberley Taxi Rank (Destination) -GPTSH(PMPTA)2710(1000L090011V10141972)FROM DAIRY MALL CENTRE INTO BOSMAN ST TURN LEFT INTO JACOB MARE ST LEFT AGAIN INTO SCHUBART (R101). IT WILL AUTOMATICALLY TURN INTO BEN SCHOEMAN HIGHWAY (R28), OFF RAMP INTO N14 TO THE WEST. INTO R28 PAARDEKRAAL DR. THEN TURN RIGHT INTO MAIN REEF ROAD TTHROUGH RANDFONTEIN TURN RIGHT INTO N12 PASSING THROUGH POTCHESTROOM,KLERKSDORP, WOLMARANSSTAD,BLOEMHOF,CHRISTIANA, WARRENTON INTO KIMBERLY USING THE EASIEST STREETS TO THE LONG DISTANCE TAXI RANK. BACK ON THE SAME ROUTE TO PRETORIA.
- 7.1.1.6. Dairy Mall (Bosmam Str) (Origin), Tzaneen (Tzaneen) (Destination) -GPTSH(PMPTA)2711(1000L05208Q010141973)FROM DAIRY MALL CENTRE TURN LEFT INTO BOSMAN STREET AND RIGHT INTO SCHOEMAN STREET, TURN LEFT INTO N1 TO MOKOPANE (POTGIETERSRUS), PASS MAKOPANE TOWN INTO POLOKWANE THROUHG N1, PROCEED INTO GROBLER STREET, PROCEED INTO R71, PROCEED INTO BOYNE, OFF LOAD AND PROCEED TO HANNEBURG OFFLOAD AND PROCEED INTO MAKGOBASKLOOF, PROCEEED STRAIGHT THROUGH R71 TO TZANEEN AND TURN LEFT INTO AGATTA STREET, TURN RIHGT INTO CLAUDE WEATLEY STREET, TURN RIHGT INTO PICK N' PAY PUSELA TAXI RANK, OFF LOAD AND RETURN BACK THE SAME UNTIL TURN RIHGT INTO M8 STORMVOEL ROAD PRETORIA, TURN LEFT INTO CR SWART HIGH WAY AND TURN RIHGT INTO M5 SOUTPANSBURG, PROCEED STRAIHGT INTO DR. SAVAGE STREET AND RIGHT INTO BLOED STREET, TURN LEFT INTO ANDRIES STREET AND TURN RIGHT INTO SCHEIDING STREET, TURN RIGHT INTO BOSMAN AND LEFT INTO BOSMAN TAXI RANK

ALTERNATIVE ROUTE

FROM DAIRY MALL CENTER TURN LEFT INTO BOSMAN STREET AND RIGHT INTO SCHOEMAN STREET, TURN LEFT INTO N1 NORTH FREE WAY AND PROCEED STRAIGHT, TURN LEFT INTO NABOOMSPRUIT, DRIVE THROUGH N1 TO MOKOPANE PREVIOUSLY CALLED POTGIETERSRUS. PASS MOKOPANE TOWN INTO POLOKWANE THROUGH N1 AND INTO GLOBERLAAR STREET, PROCEED STRAIGHT INTO R56, PROCEED STRAIGHT AND DROP OFF AT GA-SEKGOPO VILLAGE, PROCEED STRAIGHT INTO MOEKETSI VILLAGE, PROCEED STRAIGHT AND DROP OFF AT GA-SEKGOPO VILLAGE, PROCEED STRAIGHT INTO MOEKETSI VILLAGE, PROCEED STRAIGHT AND TURN LEFT INTO MODJADJI'S KRILL ROUTE, PROCEED AND TURN LEFT INTO GAKGAPANE VILLAGE, DROP OFF, RETURN TO MODJADJI'S KRILL ROUTE AND PROCEED TO TURN LEFT INTO R526, PROCEED SOUTH WARDS INTO MODJADJI'S KLOOF,PROCEED STRAIGHT AND TURN LEFT INTO DANNIE JOUBERT STREET IN TZANEEN, TURN LEFT INTO AGATHA STREET PROCEED NORTHWARDS, AND TURN RIGHT INTO CLAUDE WHEATLEY STREET, AND TURN INTO PICK N PAY PUSELA TAXI RANK, OFF LOAD AND RETURN BACK THE SAME ROUTE TO PRETORIA AND TURN RIGHT INTO M8 STORMVOEL ROAD, LEFT INTO C.R SWART HIGH WAY AND TURN RIGHT INTO MS SOUTPANSBURG, PROCEED STRAIGHT INTO DR. SAVAGE STREET AND RIGHT INTO BOSMAN STREET, TURN LEFT INTO BOSMAN TAXI RANK. THE PURPOSE OF DRIVING THROUGH THE ABOVE

7.1.1.7. Dairy Mall (Bosmam Str) (Origin), Bushbuckridge (Bushbuckridge Rural) (Destination) -

GPTSH(PMPTA)2712(1000L0820AMP10141974)FROM DAIRY MALL CENTRE TURN LEFT INTO BOSMAN STREET AND RIGHT INTO SCHOEMAN STREET, PROCEED STRAIGHT AND PASS THE FOLLOWING TOWNS BROKONSPRUIT, WITBANK, MIDDLEBURG, BELFAST, WATERVAL BOVEN, INTO NELSPRUIT THROUGH N4 AND TURN LEFT INTO GENERAL DAN PIENAAR(R40) AND TURN RIGHT INTO ANDREW STREET AND INTO HERSHAL STREET AND PROCEED INTO ANDREW STREET AND RIGHT INTO GENERAL DAN PIENAAR (R40) INTO WHITE RIVER PROCEED INTO KRUGER PARK STREET AND TURN RIGHT INTO THEO KLEINHANS STREET AND RIGHT INTO THE TAXI RANK. OFFLOAD AND BACK TO THEO KLEINHANS STREET (R538) PROCEED STRAIGHT INTO HAZYVIEW AND THE ROAD TURNS TO R40 AND PROCEED STRAIGHT WITH R40 PASS MARITI ON THE SAME ROUTE INTO BUSHBUCKRIDGE ON THAT ROUTE AND TURN LEFT INTO MAHIA TAXI RANK. PROCEED THROUGH R40 TO ACKON HOEK OFFLOAD AND LOAD BACK.

FROM BUSHBUCKRIDGE

INTO R40 VIA THE SAME ROUTE INTO WHITE RIVER TIL MIDDLEBURG TURN RIGHT TO FONTEIN ROAD. TURN LEFT INTO R555 AND OFFLOAD. TURN LEFT INTO KERK STREET AND PROCEED ON MIDDLEBURG ROAD R555 THEN INTO VOORTREKKER ROAD TURN RIGHT INTO MAIN STREET TURN RIGHT INTO EADIE STREET INTO THE TAXI RANK. BACK ON EADIE STREET AND PROCEED ON R555 INTO N4 TO THE WEST OF PRETORIA. OFFRAM ON R25 TO THE RIGHT. TURN LEFT INTO R104 –CHRUCH STREET AND OFFLOAD INSIDE THE TAXI RANK. PROCEED WITH R104 (CHURCH STREET) THEN TURN LEFT TO N4 INTO PRETORIUS STREET. TURN RIGHT INTO VAN DER WALT STREET OFFLOAD ON THE CORNER OF BLOED STREET AND TURN LEFT INTO BLOED STREET. TURN LEFT INTO SCHUBART STREET AND LEFT INTO JACOB MARE, RIGHT INTO DAIRY MALL TAXI RANK.

ALTERNATIVE ROUTE

FROM BUSHBUCKRIDGE ON R533 AND INTO GRASKOP AND ROCKY RAPID STREET OUT ON R533. TURN LEFT INTO R36 LYDENBURG WITH VILJOEN STREET BACK INTO R36 LYDENBURG WITH VILJOEN STREET BACK INTO R36 LYDENBURG WITH VILJOEN STREET BACK INTO R36 TURN RIGHT R540 TO DULLSTROOM AND ON THE SAME ROUTE TO BELFAST IN VOORTREKKER STREET AND TURN LEFT INTO VERMOOTER STREET (R33) AND RIGHT INTO N4.

7.1.1.8. Dairy Mall (Bosmam Str) (Origin), Giyani Taxi Rank (Destination) -

PURPOSE FOR DRIVING THROUGH THE STREETS IS TO OFFLOAD.

GPTSH(PMPTA)2715(1000L05001EP10141977)FROM DAIRY MALL CENTRE TURN INTO BOSMAN STREET & RIGHT INTO SCHOEMAN STREET, TURN LEFT INTO N1 NORTH FREEWAY & PRCEED STRAIGHT, TURN LEFT INTO NABOOMSPRUIT, DRIVE THROUGH N1 TO MOKOPANE (POTGIETERSRUS). PASS MOKOPANE TOWN TO POLOKWANE ON N1 STILL. INTO GROBELAAR STREET, TURN LEFT INTO R81 PROCEED STRAIGHT INTO THABAMOOPO, TURN RIGHT TO R36 & LEFT TO R81. STRAIGHT TO GIYANI TOWN TURN RIGHT INTO MAIN STREET RIGHT INTO THE GIYANI TAXI RANK. BACK ON THE SAME ROUTE TO PRETORIA & RIGHT INTO STORMVOEL RD (M8). LEFT INTO C.R. SWART HIGHWAY & TURN RIGHT INTO M5 SOUTPANBURG RD, PROCEED STRAIGHTINTO BLOED ST, TURN LEFT INTO ANDRIES ST & RJGHT INTO SCHEIDING ST, TURN RIGHT INTO THE DAIRY MALL CENTRE TAXI RANK. THE PURPOSE FOR DRIVING THROUGH THE STREETS IS TO OFFLOAD.

7.1.1.9. Dairy Mall (Bosmam Str) (Origin), Lebowakgomo (Lepelle-Nkumpi Rural) (Destination) -GPTSH(PMPTA)2713(1000L052097V10141976)FROM DAIRY MALL CENTRE INTO BOSMAN ST TURN RIGHT INTO SCHOEMAN ST, TURN LEFT INTO N1 NORTH & PROCEED STRAIGHT TURN RIGHT R55 TO CONDRINGTON PASSING SETTLERS, TUINPLAAS, ROEDTAN, OFFLOAD ZEBIDIELA TAXI RANK. PROCEED TO LEBOWAKGOMO[ZONE F] TAXI RANK OFFLOAD & PROCEED TO[ZONEO A] TAXI RANK. BACK ON THE SAME ROUTE TO PRETORIA & RIGHT INTO STORMVOEL RD (M8). LEFT INTO C.R. SWART HIGHWAY & TURN RIGHT INTO M5 SOUTPANBURG RD, PROCEED STRAIGHTINTO BLOED ST, TURN LEFT INTO ANDRIES ST & RJGHT INTO SCHEIDING ST, TURN RIGHT INTO BOSMAN ST & LEFT INTO THE DAIRY MALL CENTRE TAXI RANK. THE

7.1.1.1 Dairy Mall (Bosmam Str) (Origin), GERMISTON STATION MAIN TAXI RANK (Destination) -GPTSH(PMPTA)2703(1000L01001N310141980)FROM DAIRY MALL CENTRE INTO BOSMAN ST TURN LEFT INTO JACOB MARE ST LEFT AGAIN INTO SCHUBART (R101). IT WILL AUTOMATICALLY TURN INTO BEN SCHOEMAN HIGHWAY (R28), OFF RAMP INTO N3 & OFFRAMP TO M2. TURN RIGHT INTO REFINERY RD TURN LEFT INTO JACK ST & WILL PROCEED INTO PARK AVE & TURN RIGHT INTO RAILWAY ST & LEFT INTO GERMISTON TAXI RANK. RETURN BACK TO PRETORIA. INTO 1ST AVE TURN RIGHT INTO LELLPOIDT ST TURN LEFT INTO PARK PROCEED INTO JACK ST INTO M2 THEN INTO N3 NORTH. JOIN N1 NORHT INTO R28(BEN SCHOEMAN HIGHWAY) INTO R101 POTGIETER ST, TURN RIGHT INTO BOOM ST INTO BLOED ST TURN LEFT INTO ANDRIES ST. TURN RIGHT INTO SCHEIDING ST

TURN RIGHT INTO BOOM ST INTO BLOED ST TURN LEFT INTO ANDRIES ST. TURN RIGHT INTO SCHEIDING ST THEN RIGHT INTO BOSMAN ST & LEFT INTO DAIRY MALL TAXI RANK.

7.1.1.1 Dairy Mall (Bosmam Str) (Origin), Ladybrand (Ladybrand) (Destination) -GPTSH(PMPTA)2716(1000L072012T10141978)BOSMAN (DAIRY MALL TAXI RANK)- FICKSBURG START AT DAIRY MALL CENTRE SITUATED ON C/O BOSMAN STREET AND JACOB MARE STREET. DRIVE INTO BOSMAN STREET TURN LEFT INTO JACOB MARE STREET THEN TURN LEFT AGAIN INTO R101 0 SCHUBART STREET. IT WILL AUTOMATICALLY TURN INTO R28 – BEN SCHOEMAN HIGHWAY TURN LEFT INTO N3 AND TURN RIGHT INTO

N12 AND TURN LEFT INTO R59 PROCEED STRAIGHT PASS VEREENIGING AND TURN LEFT INTO R716, TURN RIGHT INTO R82, THEN LEFT INTO R57 PASS HEILBRON TO PIETERSTEIN AND RIGHT INTO R707 PASS LENDLEY AND ARLINGTON INTO N5 AND RIGHT INTO R70 TO ROSENDAAL TAOWN RIGHT INTO R26 AND TURN LEFT INTO EINDE STREET AND LEFT INTO FICKSBURG TAXI RANK. OFFLOAD AND LOADBACK ON THE SAME ROUTE BACK TO PRETORIA, ENTER THE TOWN WITH R101 – POTGIETER STREET. TURN RIGHT INTO BOOM STREET TO THE EAST, TURN RIGHT INTO BLOED STREET. DRIVE INTO THE RANK TO OFFLOAD AND BACK INTO BLOED STREET TURN LEFT INTO ANDRIES STREET. TURN RIGHT INTO SCHEDING STREET THEN TURN RIGHT INTO BOSMAN STREET AND LEFT INTO THE TAXI RANK.

ALTERNATIVE ROUTE

FROM PETURS STEYN PROCEED ON R57 REITZ AND TURN RIGHT INTO R26 TO BETHLEHAEM THEN PROCEED THROUGH KLOOF ROAD TO R26 INTO FOURIESBURG. PASS FOURISBURG THROUGH R26 TO FICKSBURG. ALTERNATIVE:

START AT DAIRY MALL CENTER SITUATED ON BOSMAN STREET AND JACOB MARE STREET. DRIVE INTO BOSMAN STREET TURN LEFT INTO JACOB MARE STREET AND TURN LEFT AGAIN INTO R101 SCHUBART STREET.

IT WILL AUTOMATICALLY TURN INTO R28-BEN SCHOEMAN HIGH WAY THEN TURN LEFT INTO N3 AND TURN RIGHT INTO N12 AND TURN LEFT INTO R59 PROCEED STRAIGHT AND PASS VEREENIGING AND TURN LEFT INTO R716, TURN RIGHT INTO R82, THEN LEFT INTO R57 PASS HEILBRON TO PIETER STEIN AND RIGHT INTO R707 PASS LENDLEY AND ARLINGTON INTO N5 AND RIGHT INTO R70 TO ROSENDAAL TOWN AND TURN RIGHT INTO R26 AND TURN LEFT INTO EINDE STREET AND LEFT INTO FICKSBURG TAXI RANK. OFF LOAD AND LOAD BACK ON THE SAME ROUTE BACK TO PRETORIA, ENTER THE TOWN WITH THE R101 POTGIETER STREET. TURN RIGHT ON BOOM STREET TO THE EAST, TURN RIGHT INTO BLOED STREET. DRIVE INTO THE RANK TO OFF LOAD AND BACK TO BLOED STREET TURN LEFT INTO ANDRIES STREET. TURN RIGHT INTO SCHEINDING STREET THEN TURN RIGHT INTO BOSMAN STREET AND LEFT INTO THE RANK.

ALTERNATIVE:

FROM PETRUS STEYN PROCEED ONR57 REITZ AND TURN RIGHT INTO R26 TO BETHLEHEM THEN PROCEED THROUGH KLOOF ROAD TO R26 INTO FOURIESBURG. PASS FOURIESBURG THROUGH R26 TO FICKSBURG.

- 7.1.1.1 Dairy Mall (Bosmam Str) (Origin), Pietersburg Industrial (Pietersburg) (Destination) -GPTSH(PMPTA)2701(1000L052083S10138202)FROM DAIRY MALL CENTRE TURN INTO BOSMAN STREET & RIGHT INTO SCHOEMAN STREET, TURN LEFT INTO N1 NORTH FREEWAY & PRCEED STRAIGHT, TURN LEFT INTO NABOOMSPRUIT, DRIVE THROUGH N1 TO MOKOPANE (POTGIETERSRUS). PASS MOKOPANE TOWN TO POLOKWANE ON N1 STILL. INTO GROBELAAR STREET, TURN LEFT INTO DAHL ST & RIGHT INTO EXCELSIOR ST, OFFLOAD & PROCEED ON THE SAME STREET, TURN RIGHT INTO PRESIDENT KRUGER ST TO THE RANK TO OFFLOAD. BACK ON THE SAME ROUTE TO PRETORIA & RIGHT INTO STORMVOEL RD (M8). LEFT INTO C.R. SWART HIGHWAY & TURN RIGHT INTO M5 SOUTPANBURG RD, PROCEED STRAIGHT INTO BLOED ST, TURN LEFT INTO ANDRIES ST & RJGHT INTO SCHEIDING ST, TURN RIGHT INTO BOSMAN ST & LEFT INTO THE DAIRY MALL CENTRE TAXI RANK. THE PURPOSE FOR DRIVING THROUGH THE STREETS IS TO OFFLOAD.
- 7.1.1.1 BOSMAN STREET/ DAIRY MALL TAXI RANK (Origin), Komatipoort (Komatiepoort) (Destination) -GPTSH(PMPTA)2723(1001XR8201E110141488)BOSMAN (DAIRY MALL TAXI RANK) - KOMATIPOORT KOMATIPOORTFROM DAIRY MALL CENTRE TURN LEFT INTO BOSMAN STREET AND RIGHT INTO SCHOEMAN STREET, PROCEED STRAIGHT INTO N4 PASS THE FOLLOWING TOWNS BROKONSPRUIT, WITBANK, MIDDLEBURG, BELFAST, WATERVAL BOVEN, NELSPRUIT, KWANYAMAZANE, MATSULU, MALELANE & HECTORSPRUIT INTO KOMATIPOORT TURN LEFT INTO THE TAXI RANK. RETURN TO PRETORIA ON THE SAME ROUTE.
- 7.1.1.1 BOSMAN STREET/ DAIRY MALL TAXI RANK (Origin), DAVEYTON MAIN TAXI RANK (Destination) -GPTSH(PMPTA)2909(1001XR1001K010141489)BOSMAN (DAIRY MALL TAXI RANK)DAVEYTON START AT DAIRY MALL CENTRE SITUATED ON C/O BOSMAN STREET AND JACOB MARE STREET. DRIVE INTO BOSMAN STREET TURN RIGHT INTO JACOB MARE STREET THEN TURN RIGHT AGAIN INTO ANDRIES STREET. TURN RIGHT INTO VAN BOESHOTEN AVENUE, PROCEED INTO R21 (JAN SMUTS HIGHWAY). OFF-RAMP INTO R23 (OLIFANTSFORNTEIN ROAD), TURN INTO ELMA STREET, BIRCH ROAD, M32 ZESFONTEIN ROAD, PRETORIA ROAD, GERDENHUIS ROAD, KERK STREET, LURIE ROAD, TUNTON ROAD, EISLEN STREET INTO DAVEYTON TAXI RANK. BACK TO PRETORIA ON THE SAME ROUTE INTO V/D WALT ST INTO BLOED ST TURN LEFT INTO ANDRIES ST. TURN RIGHT INTO SCHEIDING ST THEN RIGHT INTO BOSMAN ST & LEFT INTO DAIRY MALL TAXI RANK.
- 7.1.1.1 MABOPANE STATION MAIN TAXI RANK (Origin), Rustenburg Taxi Rank(Rustenburg) (Destination) -GPTSH(PMPTA)2722(1001T96000YJ10141490)FROM MABOPANE STATION INTO M17 TURN LEFT INTO HOSPITAL ROAD THEN RIGHT INTO R566. TURN LEFT INTO R512 THEN RIGHT INTO N4 FREEWAY TO THE WEST,

OFFRAMP ON R24 TO THE RIGHT THEN TURNS LEFT INTO NELSON MANDELA DRIVE. DRIVE THROUGH THE TOWN ON THAT STREET TURN RIGHT INTO BETHLEHEM DRIVE THEN TURN LEFT INTO THE RANK AND OFFLOAD.

RETURN TO MABOPANE: - TURN LEFT INTO BETHLEHEM DRIVE THEN RIGHT INTO OLIVER TAMBO DRIVE. TURN RIGHT INTO BOSCH STREET, TURN LEFT INTO FATIMA BAYAT DRIVE AND TURN RIGHT INTO R24 TO KRUGERSDORP. TURN LEFT INTO N4 TO THE EASTERN DIRECTION. OFFRAMP TO R512 THEN TURN RIGHT INTO 566. TURN LEFT INTO HOSPITAL ROAD THEN RIGHT INTO M17 TO MABOPANE STATION TAXI RANK.

- 7.1.1.1 MABOPANE STATION MAIN TAXI RANK (Origin), polokwane pick 'n pay taxi rank (Pietersburg) (Destination) -GPTSH(PMPTA)2721(1001T9520AJX10141809)MABOPANE PIETERSBURG FROM MABOPANE TO HAMMANSKRAAL TURN LEFT INTO R101 TO PIENAARSRIVIER TO JOIN N1 TO THE NORTH & PRCEED STRAIGHT, TURN LEFT INTO NABOOMSPRUIT, DRIVE THROUGH N1 TO MOKOPANE (POTGIETERSRUS). PASS MOKOPANE TOWN TO POLOKWANE [VEHICLE MAY USE N1 FREEWAY PENDING ON PASENGERS OFFLOADING] . INTO GROBELAAR STREET, TURN LEFT INTO DAHL ST & RIGHT INTO EXCELSIOR ST, OFFLOAD & PROCEED ON THE SAME STREET, TURN RIGHT INTO PRESIDENT KRUGER ST TO THE RANK TO OFFLOAD. BACK ON THE SAME ROUTE TO MABOPANE STATION .
- 7.1.1.1 BOSMAN STATION TAXI RANK (Origin), Makhado (Louis Trichardt Rural) (Destination) -GPTSH(PMPTA)2719(1001PF5209EZ10141813)FROM DAIRYMALL CENTRE TURN LEFT INTO BOSMAN STREETAND RIGHT INTO SCHOEMAN STREET, TURN LEFT INTO N1 NORTH FREE WAY AND PROCEED STRAIGHT, TURN LEFT INTO NABOOMSPRUIT, DRIVE THROUGH N1 TO MOKOPANE PREVIOUSLY CALLED POTGIETERSRUS. PASS MOKOPANE TOWN INTO POLOKWANE THROUGH N1 AND INTO GROBELAAR STREET, TURN LEFT INTO LANDROS MAREE STREET AND REJOINT N1 TO THE NORTH, PASS MATOKS INTO MAKHADO.

TURN RIGHT INTO KINGFISHER STREET ANED LEFT INTO BONGENI TAXI RANK OFFLOADAND LOAD BACK THE SAME ROUTE TO TSHEWANE AND RIGHT INTO M8 STORMVOEL ROAD, LEFT INTO C.R SWART HIGHWAY AND TURN RIGHT INTO M5 SOUTPANSBURG, PROCEED STRAIGHT INTO DR SAVAGE STREET AND RIGHT INTO BLOED STREET, TURN LEFT INTO ANDREIES STREET AND RIGHT INTO SCHEIDING STREET, TURN RIGHT INTO BOSMAN STREET ANS LEFT INTO BOSMAN TAXI RANK.

7.1.1.1 Dairy Mall (Bosmam Str) (Origin), RANDFONTEIN MAIN TAXI RANK (Destination) -

GPTSH(PMPTA)2702(1000L01001G510141960)FROM DAIRY MALL CENTRE INTO BOSMAN ST TURN LEFT INTO JACOB MARE ST LEFT AGAIN INTO SCHUBART (R101). IT WILL AUTOMATICALLY TURN INTO BEN SCHOEMAN HIGHWAY (R28), OFF RAMP INTO N14 TO THE WEST. INTO R28 PAARDEKRAAL DR. TURN LEFT INTO VOORTREKKER RD THEN RIGHT INTO FREDERICK COOPER DR, PROCEED INTO CHAMDOR RD THEN RIGHT INTO ERASMUS ST & INTO LEOPARDVLEI TAXI RANK TO OFFLOAD. BACK ON THE SAME ROUTE INTO R28 PAARDEKRAAL DR. PROCEED INTO CHAMDOR RD THEN RIGHT INTO FREDERICK COOPER DR, PROCEED INTO CHAMDOR RD THEN RIGHT INTO ERASMUS ST & INTO LEOPARDVLEI TAXI RANK TO OFFLOAD. BACK ON THE SAME ROUTE INTO R28 PAARDEKRAAL DR. PROCEED INTO MARKET ST & TURN RIGHT INTO KRUGERSDORP TAXI RANK TO OFFLOAD. BACK ON MARKET ST TURN RIGHT INTOMAIN REEF RD. TURN RIGHT INTO CEMETERY ROAD THEN TURN LEFT INTO RAILWAY ST RIGHT INTO 6TH ST THEN RIGHT INTO STATION ST AND TURN RIGHT INTO SUTHERLAND AVE INTO THE RANDFONTEIN TAXI RANK. RETURN BACK TO PRETORIA ON THE SAME ROUTE, ENTER THE TOWN WITH R101 POTGIETER ST. TURN RIGHT INTO BOOM ST INTO BLOED ST TURN LEFT INTO ANDRIES ST. TURN RIGHT INTO SCHEIDING ST THEN RIGHT INTO BOSMAN ST & LEFT INTO DAIRY MALL TAXI RANK.

1) AOGPGP0120846 2) IM MALOKELA 6109290441081 7	 159 WALTER SISULU CRESCENT, LOTUS GARDENS, PRETORIA, 0008 Atteridgeville Saulsville
	Taxi Owners Association
4) not available New OL	5) 1 x 15 (Seating)
6)	Gazette Number: GPGTSHW816 (13 Dec 2016)

- 7.1.) Proposed List of Routes
- 7.1.1.) Minibus taxi-type service
- 7.1.1.1. MPHALANE MAIN TAXI RANK (Origin), BLOED STREET RETAIL PARK MAIN TAXI RANK (Destination) -GPTSHASTOA0201(1000K01001Q500052573)FROM MPHALANE MAIN TAXI RANK,LOAD,TURN INTO RIGHT INTO MAUNDE STREET,TURN LEFT INTO HLAHLA STREET,TURN RIGHT INTO MAREKA STREET,JOIN SEISO STREET,TURN RIGHT INTO R104, PROCEED ,DROP OFF AND LOAD,TURN LEFT INTO BOOM STREET,TURN LEFT INTO ANDRIES STREET,TURN RIGHT INTO VERMEULIN STREET,TURN LEFT INTO DU-TOIT STREET, ENTER BLOED STREET RETAIL PARK MAIN TAXI RANK.

RETURN:

FROM PRETORIA RETAIL PARK MAIN TAXI RANK,LOAD,TURN LEFT INTO BLOED STREET,TURN LEFT INTO DF MALAN ROAD,TURN RIGHT INTO R104, DROP OFF AND LOAD,PROCEED STRAIGHT,TURN LEFT INTO SEISO STREET,JOIN MAREKA STREET,TURN LEFT INTO HLAHLA STREET, TURN RIGHT MAUNDE STREET,DROP OFF AND LOAD ,PROCEED INTO EXTENTION 6,7,17 DROP OFF ONLY,RETURN BACK TO MPHALANE MAIN TAXI RANK. 7.1.1.2. MPHALANE MAIN TAXI RANK (Origin), BLOED STREET RETAIL PARK MAIN TAXI RANK (Destination) -GPTSHASTOA0201A1(1000K01001Q500052574)ALTERNATIVE:A1

FROM MPHALANE MAIN TAXI RANK, LOAD, TURN RIGHT INTO R104, TURN LEFT INTO PAND ROAD, DROP OFF AND LOAD, PROCEED TO LUITUS TURN RIGHT INTO ARCADIAN, OFFRAMP INTO N4 TO KWAGAA PLAZA, JOIN VOM HAGEN STREET, TURN RIGHT DF MALN, TURN LEFT INTO STRUBEN STREET, TURN RIGHT INTO SHURBAT STREET, TURN LEFT INTO VERMEULIN STREET, TURN LEFT INTO DU-TOIT STREET, ENTER BLOED STREET RETAIL PARK MAIN TAXI RANK.

RETURN:

FROM PRETORIA RETAIL PARK MAIN TAXI RANK,LOAD,TURN LEFT INTO BLOED STREET,TURN LEFT INTO DF MALAN ROAD,TURN LEFT INTO VOM-HAGEN STREET,JOIN N4,OFF-RAMP JOIN ARCADIAN STREET,PROCEED TURN LEFT INTO LAUTUS STREET,PASS LUITUS SECTION JOIN R104,DROP OFF,TURN LEFT INTO MASUPA STREET,ENTRE MPHALANE MAIN TAXI RANK.

7.1.1.3. MPHALANE MAIN TAXI RANK (Origin), VANDERWALT STREET TAXI RANK (Destination) -

GPTSHASTOA0202(1000K01000LC00052575)FROM MPHALANE MAIN TAXI RANK,LOAD,TURN RIGHT INTO MAUNDE STREET,TURN LEFT INTO KWAGGA ROAD,TURN RIGHT INTO SOUTER STREET,DROP OFF AND LOAD,JOIN SCHUMAN STREET,DROP OFF ONLY,PROCEED ,TURN LEFT INTO DU-TOIT STREET,DROP OFF,TURN LEFT INTO PRETORIUS STREET,TURN RIGHT INTO WANDER-WALT STREET, WANDER WALT TAXI RANK.

RETURN:

FROM WANDER- WALT MAIN TAXI RANK,LOAD,TURN LEFT INTO PROES STREET,TURN LEFT INTO SCHURBAT STREET,TURN RIGHT INTO SKINNNER STREET, JOIN MICHEL STREET,DROP OFF AND LOAD,TURN LEFT INTO KWAGGA ROAD,DROP OFF AND LOAD,TURN RIHGT INTO MAUNDE STREET,ENTER MPHALANE MAIN TAXI RANK.

ALTERNATIVE RETURN:

FROM WANDER- WALT MAIN TAXI RANK,LOAD,TURN LEFT INTO PROES STREET,RIGHT INTO DF MALAN ROAD TURN LEFT INTO VOM-HAGEN STREET,JOIN N4 PROCEED INTO KWAGGA PLAZAAR,OFF-RAMP AND JOIN ACADIAN STREET,PROCEED INTO KALAFONG HOSPITAL ,DROP OFF ONLY,TURN RIGHT INTO MORWE STREET,TURN LEFT INTO KOMANE STREET,TURN RIGHT INTO RAMUSHU STREET,DROP OFF ONLY,TURN LEFT INTO SEKHU STREET,TURN RIGHT INTO RAMOKGOPA STREET,ENTER MPHALANE MAIN TAXI RANK.

7.1.1.4. ATTERIDGEVILLE MPHALANE MAIN TAXI RANK (Origin), LAUDIUM MAIN TAXI RANK (Destination) -GPTSHASTOA0203(1000JT1001QF00052576)FROM MPHALANE MAIN TAXI RANK,LOAD,TURN RIGHT INTO MAUNDE STREET,PROCEED STRAIGHT INTO ISCOR TAXI RANK DROP ONLY,ALONG THE ROUTE OF DROP OFF AND LOAD,TURN LEFT INTO KWAGA ROAD,TURN RIGHT INTO TRANSORANGE STREET,DROP OFF AND LOAD,TURN LEFT INTO KWAGA ROAD,TURN RIGHT INTO JEWEL STREET,TURN RIGHT INTO TANGERINE STREET,PROCEED STRAIGHT TO 9TH STREET,ENTER LAUDIUM MAIN TAXI RANK.

RETURN:

FROM LAUDIUM MAIN TAXI RANK,LOAD,TURN LEFT INTO JEWEL STREET,PROCEED AND TURN LEFT INTO KWAGA ROAD,TURN LEFT INTO ISCOR TAXI RANK DROP OFF AND LOAD,TURN RIGHT INTO MAUNDE STREET,DROP OFF ONLY,PROCEED AND DROP OFF INTO BRAZAVILLE,EXTENTION 6,DROP OFF ONLY,EXTERNTION 17, PHOMOLONG DROP OFF ONLY,JOIN MAUNDE STREET, ENTER MPHALANE MAIN TAXI RANK.

- 7.1.1.5. MPHALANE MAIN TAXI RANK (Origin), ISCOR MAIN TAXI RANK (Destination) -GPTSHASTOA0204(1000K01000K900052581)FROM MPHALANE MAIN TAXI RANK,TURN RIGHT INTO MAUNDE STREET,PROCEED STRAIGHT TURN LEFT INTO SEKHU STREET,TURN RIGHT INTO MORWE STREET,TURN LEFT INTO TLOU STREET,TURN RIGHT INTO R104,TURN LEFT INTO CITRON STREET,TURN LEFT INTO MAKHOSONKE STREET,TURN LEFT INTO RUTH FIRST,JOIN CITRON STREET,TURN LEFT INTO TLOU STREET,TURN RIGHT INTO MORWE STREET,TURN LEFT INTO SEKHU STREET,TURN LEFT INTO MAUNDE STREET,TURN RIGHT INTO MORWE STREET,TURN LEFT INTO SEKHU STREET,TURN LEFT INTO MAUNDE STREET,PROCEED STRAIGHT INTO ISCOR MAIN TAXI RANK, RETURN SAME ROUTE
- 7.1.1.6. ATTERIDGEVILLE MPHALANE MAIN TAXI RANK (Origin), SAUSVILLE STATION MAIN TAXI RANK (Destination) -GPTSHASTOA0205(1000JT1000K100052583)FROM ATTRIDGEVILLE MAIN TAXI RANK,LOAD,TURN LEFT INTO MAUNDE STREET,TURN RIGHT INTO MASUPA STREET,PROCEED STRAIGHT,PASS SAULSVILLE STATION,DROP OFF AND LOAD,TURN RIGHT INTO SEKHU STREET,DROP OFF AND LOAD,TURN RIGHT INTO MAUNDE STREET,ENTRE MPHALANE MAIN TAXI RANK.RETURN BACK USING THE SAME ROUTE
- 7.1.1.7. ATTERIDGEVILLE MPHALANE MAIN TAXI RANK (Origin), SAUSVILLE STATION MAIN TAXI RANK (Destination) -GPSHASTOA0205A1(1000JS1000K100052586)ALTERNATIVE:A1 FROM MPHALANE MAIN TAXI RANK ,LOAD,TURN LEFT INTO MAUNDE STREET,PROCEED STRAIGHT INTO PHOMOLONG SECTION,DROP OFF AND LOAD ,BRAZAVILLE, DROP OFF AND LOAD MABUNDA SECTION,DROP

OFF AND LOAD.EXTENTION 17. DROP OFF AND LOAD.SUPERMAKET DROP OFF AND LOAD.TURN LEFT INTO MOJAJI STREET, TURN LEFT INTO TLHAKOLE STREET, TURN RIGHT INTO CHAUKE STREET, PROCEED TURN LEFT INTO MASUPA STREET, PROCEED STRAIGHT INTO SAUSVILLE STATION. RETUN BACK SAME ROUTE. BACK TO MPHALANE MAIN TAXI RANK.

- 7.1.1.8. MPHALANE MAIN TAXI RANK (Origin), KALAFONG HOSPITAL TAXI RANK (Destination) -GPTSHASTOA0206(1000K01000K300052588)FROM MPHALANE MAIN TAXI RANK, ,TURN LEFT INTO MAUNDE STREET, TURN LEFT INTO KHOZA STREET, DROP OFF AND LOAD, PROCEED STRAIGHT TO TECHNICAL, DROP OFF AND LOAD, TURN RIGHT INTO KALAFONG MAIN TAXI RANK, RETURN BACK SAME ROUTE TO MPHALANE MAIN TAXI RANK
- 7.1.1.9. MPHALANE MAIN TAXI RANK (Origin), KALAFONG HOSPITAL TAXI RANK (Destination) -GPTSHASTOA0206A1(1000K01000K300052589)ALTERNATIVE A1: FROM MPHALANE MAIN TAXI RANK, LOAD, TURN RIGHT INTO MAUNDE STREET, DROP OFF AND LOAD, TURN LEFT INTO HLAHLA STREET, TURN RIGHT INTO MAREKA STREET, JOIN SEEISO STREET, DFROP OFF AND LOAD, TURN RIGHT INTO KALAFONG HOSPITAL, DROP OFF AND LOAD, RETURN BACK SAME ROUTE TO MPHALANE MAIN TAXI RANK
- 7.1.1.1 MPHALANE MAIN TAXI RANK (Origin), LAUDIUM MAIN TAXI RANK (Destination) -GPTSHASTOA0207(1000K01001QF00052590)FROM MPHALANE MAIN TAXI RANK,LOAD,TURN INTO RIGHT INTO MAUNDE STREET, DROP OFF AND LOAD, TURN RIGHT INTO KWAGA ROAD, TURN RIGHT INTO SCHURINEBERG STREET, ENTRE LADIUM MAIN TAXI RANK

RETURN:

FROM LAUDIUM MAIN TAXI RANK, LOAD, TURN RIGHT INTO SCHURINEBERG STREET, TURN LEFT INTO KWAGA ROAD, TURN LEFT INTO MAUNDE STREET, DROP OFF AND LOAD, PROCEED INTO EXTENTION 6,7,17, DROP OFF AND LOAD, RETURN BACK TO MPHALANE MAIN TAXI RANK.

- 7.1.1.1 MPHALANE MAIN TAXI RANK (Origin), ATTERIDGEVILLE STATION TAXI RANK (Destination) -GPTSHASTOA0208(1000K01000JT00052592)FROM MPHALANE MAIN TAXI RANK, TURN RIGHT INTO MAUNDE STREET, TURN RIGHT INTO HLAHLA STREER, PROCEED STRAIGHT TURN LEFT INTO LETSWALO STREET, TURN LEFT INTO MADIBA STREET, DROP OFF AND LOAD, TURN RIGHT INTO MAGOMBANE STREET, TURN LEFT INTO MAUNDE STREET.TURN RIGHT INTO HLAHLA STREET.PROCEED STRIAGHT INTO MORWE STREET.TURN RIGHT ENTER ATTRIDGEVILLE STATION, DROP OFF AND LOAD, RETURN BACK SAME ROUTE BACK TO MPHALANE MAIN TAXI RANK.
- 7.1.1.1 MPHALANE MAIN TAXI RANK (Origin), EXTENSION 6,7&17;RAZAVILLE;PHOMOLONG (Destination) -GPTSHASTOA0209(1000K01000GX00052593)FROM MPHALANE MAIN TAXI RANK TURN LEFT INTO MAUNDE STREET, PROCEED, PASS PHOMOLONG SECTION, DROP OFF AND LOAD, BRAZAVILLE, SUPERMARKET DROP OFF AND LOAD, TURN LEFT INTO MASUPA STREET, TURN RIGHT INTO RAMOKGOPA STREET DROP OFF AND LOAD TURN LEFT INTO KOMANE STREET TURN RIGHT INTO MORWE STREET RETURN BACK SAME ROUTE TO MPHALANE MAIN TAXI RANK.
- 7.1.1.1 MPHALANE MAIN TAXI RANK (Origin), PRETORIA RETAIL PARK MAIN TAXI RANK (Destination) -GPTSHASTOA0210(1000K01001MX00052594)FROM MPHALANE MAIN TAXI RANK, TURN LEFT INTO MASUPA STREET TURN RIGHT INTO CHURCH STREET (R104) TURN LEFT INTO DF MALAN ROAD TURN RIGHT INTO BOOM STREET, TURN LEFT INTO MARABASTARD MAIN TAXI RANK, DROP OFF ONLY, TURN RIGHT INTO ANDRIES STREET, TURN LEFT INTO VERMEULIN STREET, TURN LEFT INTO VANDER-WALT MAIN TAXI RANK.

RFTURN[.]

FROM WANDER- WALT MAIN TAXI RANK, LOAD, TURN LEFT INTO PROED STREET, RIGHT INTO DF MALAN ROAD, OFF-RAMP INTO T.U.T.TURN LEFT INTO VAN-DEMBERG STREET, TURN RIGHT INTO STAATSARTILLERIE STREET, TURN LEFT INTO DUPLESSI STREET, TURN LEFT INTO ALBERTINO STREET, TURN RIGHT INTO MOKEL STREET, TURN LEFT INTO SECHARACHANG STREET, TURN RIGHT INTO N4, OFFRAMP INTO ARCADIAN STREET, TURN LEFT INTO LAUTUS STREET, PROCEED TO LAUTUAS EXTENTION, TURN RIGHT JOIN R104, TURN LEFT INTO MASUPA STREET, TURN RIGHT INTO MAUNDE STREET, JOIN R511, TURN LEFT INTO R512, TURN LEFT INTO R104, PROCEED INTO BROEDERSTROOM TAXI RANK, DROP OFF AND LOAD, PROCEED AND TURN RIGHT INTO MPHALANE MAIN TAXI RANK.

66 BORAX STREET, NELLMAPIUS EXTENTION 8,
SETORIA, 0122 Mamelodi Local Long Distance Taxi sociation
< 15 (Seating) tte Number: GPGTSHW816 (13 Dec 2016) 105
s x

Guloko (kulindo). Gi Gi Gi (kito (kito 200 2010)

ς,

7.1.) Proposed List of Routes

- 7.1.1.) Minibus taxi-type service
- 7.1.1.1. MAHUBE VALLEY (MAMELODI EAST) (Origin), CENTURION CBD MAIN TAXI RANK (Destination) -GPTSH(MALLDTA)2114(1000PR1001U900195631)From Mahube Maxcity Taxi Rank turn left to Hans Strydjom Road proceed turn left into Hector Peterson Avenue proceed to Lusaka at Trafic Circle on Konyane Street offload and load and get back to Hector Peterson Road proceed into Hector Peterson Avenue proceed past Kgarara Avenue on the left proceed past Tepanyeko Avenue on the right proceed pick – up at corner at Tshukudu street next to Victory General Dealer proceed past Meetsee - A - Bophelo Primary School on the right proceed past Benjamin Seema street proceed past Maswanganye street proceed past Benjamin Seema street on the right proceed Shubane Street on the left past Napasadi Street on the right proceed past the clinic on the left past Ndwandwa Street on the right past Rev. Smith Street on the right turn left into Hans Strydjom proceed past Shilovane Street proceed past Mohwelere street / Hintercand Avenue and Vista University Campus on the right proceed past Hartherland Landfill Road on the left proceed past Nellmapuis on the right proceed past Alwyn street on the right proceed past Pretoria road (104) proceed and turn right into the N4 Pretoria highway past Gateway industrial park on the right proceed to Simon Vermooten drive off- ramp on the left past Rousseau road off - ramp on the left past Watermeyer street off -ramp on the left proceed past CSIR on the left and turn left into the (N1) Johannesburg proceed past the King highway bridge proceed past Meiring Nause (M6) off – ramp on the laft proceed past Lynnwood road off- ramp on the left past Garsfontein road bridge (M10) proceed past Rigel Avenue off-ramp on the left proceed past OR Tambo International Airport (21) proceed at (M18) Botha Avenue. From (N1) Johannesburg South proceed on (M18) Botha Avenue and turn right into Alexandra roads proceed past Jean Avenue proceed past Agri company offices on the right offload and load proceed and turn left into john Vooster Drive (M17) proceed past the engine garage on the right proceed past the highveld Spar shopping centre on the right offload and load proceed past Golf Estate on the left offload and load proceed past Golf Estate on the left offload and load past Damelin College on the right on the right and proceed past Nellmapius Raod and turn right into South downs Mall drop off and load proceed and back with John Vooster Drive (M17) to the CBD Taxi Rank, Centurion Drop Off. **RETURN JOURNEY**

Pick- up from the CBD Taxi Rank in Centurion turn right into Lechen Avenue and turn right into South Street past Continental Tyres and Tiger Wheel and tyre and turn right into Heuwel Street proceed and turn left into John Vooster Drive 0(M17) proceed past the Centurion gate Mall and turn left into (N1) Polokwane Highway and proceed in the same route in reverse and drop – off Lusaka at the Traffic Circle on Kenyana street.

7.1.1.2. MAHUBE VALLEY (MAMELODI EAST) (Origin), Akasia (Northern Pretoria) (Destination) -

GPTSH(MALLDTA)2012A1(1000PR1201GG00195633)From Mamelodi East Taxi Rank (Mahube) turn left into Tsamaya Drive proceed at Balebogeng turn right into Cross Street proceed turn left into Ledwaba street proceed turn left into Sibande street proceed turn left into Tsomo Street proceed at the Traffic Circle turn left into Shabangu Street proceed at Maseko temporary allocated Taxi Rank load and turn right into Pitje Street proceed at Traffic Circle turn left into Sekhukhune Street proceed at Traffic Circle turn right into Kubone Street proceed at Traffic Circle turn left into Maphalla Street proceed at Traffic Circle load and turn left into Denneboom Drive proceed turn right at Stormvoel Road proceed turn right Jan Cotzee Street proceed at Spar Shopping Centre offload proceed at Baviaan Road turn right proceed turn left into Zambezi Drive using our original Road to Akasia and back.

7.1.1.3. MAMELODI DENNEBOOM TAXI RANK (Origin), Akasia (Northern Pretoria) (Destination) -GPTSH(MALLDTA)2012(1001KB1201GG00170129)MAMELODI TO WONDERPARK FROM MAMELODI EAST TAXI RANK(MAHUBE) TURN RIGHT INTO HANS STRYDJOM, TURN LEFT INTO BAVIAANSPOORT WEG, PROCEED INTO ZAMBESI DRIVE, PROCEED PASS KOLONADE SHOPPING COMPLEX OFFLOADING, PROCEED PASS SINOVILLE. OFFLOAD AND PROCEED PASS WONDERBOOM STATION, OFFLOAD AND TURN LEFT INTO GERITZ MARITZ STREET, PROCEED AND TURN LEFT INTO BRITS ROAD, PROCEED AND TURN RIGHT INTO WONDERPARK SHOPPING CENTRE. OFFLOAD AND LOAD, RETURN BACK TO MAMELODI EAST (MAHUBE) TAXI RANK USING THE SAME ROUTE.

7.1.1.4. MAMELODI DENNEBOOM TAXI RANK (Origin), Daveyton Square (Daveyton Square) (Destination) -GPTSH(MALLDTA) 2113(1001KB1000P610195630)From Mahube Maxcity Taxi Rank turn left into M8 proceed to Hans Strydom (Solomon Mahlangu) M10 road load and offload, pass Vista University load and offload proceed to Nellmaphius load and offload proceed to Trade Centre Six Fountains load and offload , proceed turn left into Graham road M6 (Onbekend), proceed pass Silverlakes offload and turn into R25 load and offload , proceed pass Wellbekend Police Station load and offload, turn left into R50 Delmas road proceed and turn right into Hollfontein road proceed into Ethwathwa proceed into Esselen street load and offload, proceed into the Circle turn left and proceed into SquareTaxi Rank load and offload using the same route back to Mamelodi Maxcity Taxi Rank. On return:From Square Mall Taxi Rank turn right into Esselen street straight to the Circle Jan Heald street proceed straight to Kingsway road and turn right into Protoria R51, proceed straight into M44 Bronkhorspruit road and turn left into Parenered M22 exceed divide the D24 end turn right into Protoria R51, proceed straight to N44 Bronkhorspruit road and turn left into

Pamona M32, proceed straight into R24 and turn right, proceed into R21 to N1 North, proceed into N4 East ramp, proceed into Watermeyer off ramp North, proceed straight into Watloo road over Masakhane Bridge into Tsamaya turn right into Denneboom Taxi Rank load and offload, proceed into Tsamaya turn right and proceed to Mahube Maxcity Taxi Rank, turn back using the same route to Daveyton Square Taxi Rank. Alternative Route

From Square Mall Taxi Rank turn right into Esselen street straight to the Circle Jan Heald street proceed straight to Kingsway road and turn right straight to Springs road R51 turn right into M44 Bronkhorspruit road, turn left into M32 Pamona road, proceed into R23 and proceed into R21 to N1 North, proceed into Stormvoel offramp, proceed and turn

right into Stormvoel road, proceed into baviaanspoort and turn left and proceed turn right into Eastlynn Satelite Taxi rank load and offload, proceed into Stormvoel road proceed load and offload pass Eersterust load and offload, proceed into Denlyn Satelite Taxi Rank load and offload, proceed into Tsamaya road turn right into Denneboom Taxi Rank load and offload, proceed to Mahube Maxcity Taxi Rank.

- 7.1.1.5. DENNEBOOM STATION MAIN TAXI RANK (Origin), Monsterloos (Greater Groblersdal Rural) (Destination) -GPTSH(MALLDTA)2011(1001MY520B5S10170127)FROM DENNEBOOM TAXI RANK VIA TSAMAYA ROAD, TURN LEFT AT HANS STRYDJOM ROAD, PROCEED AND JOIN R573 ROAD, TURN RIGHT AT MOLOTO ROAD, PROCEED STRAIGHT PAST KWAMHLANGA, TURN RIGHT AT MOTETI ROAD PAST PHILADELPHIA HOSPITAL. TURN LEFT AT R25 ROAD, PROCEED RIGHT AT R33 ROAD AND PROCEED PAST GROBLERSOAL THROUGH JAN VAN RIEBECK STREET, TURN LEFT AT MOTETEMA ROAD, PROCEED PAST MOTETEMA, PROCEED PAST TAFELKOP, TURN RIGHT AT R759 ROAD PROCEED AND GET INTO MONSERLUS TAXI RANK, OFFLOAD AND LOAD RETURN BACK TO DENNEBOOM TAXI RANK USING THE SAME ROUTE.
- 7.1.1.6. DENNEBOOM STATION MAIN TAXI RANK (Origin), BELLE OMBRE MAIN TAXI RANK (Destination) -GPTSH(MALLDTA)2001(1001MY1001R900056743)FROM DENNEBOOM STATION MAIN TAXI RANK, LOAD, TURN LEFT INTO TSAMAYA ROAD, PROCEED INTO STORMVOEL ROAD, PROCEED TO WATLOO STATION, OFFLOAD AND LOAD, PROCEED TO EERSTERUS STATION, OFFLOAD AND LOAD, PROCEED TO EASTLY SHOPPING CENTER, OFFLOAD AND LOAD, PROCEED AND TURN LEFT INTO C.R SWART AVENUE, PROCEED TO KILNER PARK SHOPPING CENTER, OFFLOAD AND LOAD, PROCEED AND TURN RIGHT INTO SOUTPANSBERG ROAD, OFFLOAD AND LOAD, PROCEED TO QUEENSWOOD SHOPPING CENTER, OFFLOAD AND LOAD, PROCEED TO RIETEN DALE OLD AGE HOSPITAL, OFFLOAD AND LOAD, PROCEED STRAIGHT INTO DOCTOR SAVAGE ROAD, TURN RIGHT INTO BLOED STREET, PROCEED TO BLOED STREET TAXI RANK, OFFLOAD, PROCEED AND TURN RIGHT INTO JERUSALEM STREET, OFFLOAD, TURN RIGHT INTO BOOM STREET, OFFLOAD, PROCEED TO MARABASTAD/BELLE OMBRE MAIN TAXI RANK, OFFLOAD AND LOAD, RETURN BACK USING THE SAME ROUTE.
- 7.1.1.7. DENNEBOOM STATION MAIN TAXI RANK (Origin), FALBANK MAIN TAXI RANK* (Destination) -GPTSH(MALLDTA)2008.INP(1001MY10021S00056759)FROM DENNEBOOM STATION MAIN TAXI RANK, LOAD, TURN RIGHT INTO TSAMAYA ROAD, PROCEED AND TURN LEFT INTO HANS STRYDOM STREET, PROCEED STRAIGHT INTO R573, PROCEED AND TURN RIGHT INTO MOLOTO ROAD, PROCEED TO MOLOTO VILLAGE, OFFLOAD, PROCEED AND TURN INTO R568, PROCEED AND TURN LEFT INTO VALBANK ROAD, PROCEED AND TURN RIGHT INTO VALBANK MAIN TAXI RANK. OFFLOAD AND LOAD.

RETURN BACK USING SAME ROUTE

7.1.1.8. DENNEBOOM STATION MAIN TAXI RANK (Origin), KWANDEBELE – KWA MHLANGA MAIN TAXI RANK* (Destination) - GPTSH(MALLDTA)2007.INP(1001MY10021R00056758)FROM DENNEBOOM STATION MAIN TAXI RANK, LOAD, TURN RIGHT INTO TSAMAYA ROAD, PROCEED AND TURN LEFT INTO HANS STRYDOM ROAD, PROCEED STRAIGHT R573, PROCEED AND TURN RIGHT INTO MOLOTO ROAD, PROCEED AND TURN LEFT INTO KWA MHLANGA TAXI RANK, OFFLOAD AND LOAD.

RETURN BACK USING SAME ROUTE.

7.1.1.9. DENNEBOOM STATION MAIN TAXI RANK (Origin), MACHIDING MAIN TAXI RANK* (Destination) -GPTSH(MALLDTA)2006.INP(1001MY10021Q00056755)FROM DENNEBOOM STATION MAIN TAXI RANK, LOAD, TURN RIGHT INTO TSAMAYA ROAD, TURN LEFT INTO HANS STRYDOM ROAD, PROCEED STRAIGHT INTO R573, PROCEED AND TURN RIGHT INTO MOLOTO ROAD, PROCEED AND PASS KWA MHLANGA, PROCEED AND TURN RIGHT INTO DENILTON TAXI RANK, OFFLOAD ONLY, PROCEED AND TURN RIGHT INTO MOLOTO ROAD, PROCEED AND TURN LEFT INTO MACHIDING ROAD, PROCEED AND TURN RIGHT INTO MOLOTO ROAD, RIGHT INTO DENILTON TAXI RANK, OFFLOAD ONLY, PROCEED AND TURN RIGHT INTO MACHIDING MAIN TAXI RANK, OFFLOAD AND LOAD.

RETURN BACK USING SAME ROUTE:

7.1.1.1 DENNEBOOM STATION MAIN TAXI RANK (Origin), MAMELODI DENNEBOOM TAXI RANK (Destination) -GPTSH(MALLDTA)2004(1001MY1001KB00056750)FROM DENNEBOOM TAXI RANK , LOAD AND TURN RIGHT INTO TSAMAYA ROAD , OFFLOAD AND LOAD , PROCEED TO MAHUBE VALLEY , TURN RIGHT INTO BOKAMOSO ROAD , OFFLOAD AND LOAD , PROCEED AND TURN RIGHT INTO HECTOR PETERSON STREET , OFFLOAD AND LOAD , PROCEED AND TURN LEFT INTO TSAMAYA ROAD , OFFLOADN AND LOAD ALONG THE WAY ,AND TURN LEFT INTO DENNEBOOM TAXI RANK , OFFLOAD AND LOAD.

RETURN USING SAME ROUTE

7.1.1.1 DENNEBOOM STATION MAIN TAXI RANK (Origin), MAMELODI DENNEBOOM TAXI RANK (Destination) -GPTSH(MALLDTA)2005(1001MY1001KB00056751)FROM DENNEBOOM TAXI RANK TURN RIGHT INTO TSAMAYA

ROAD , PROCEED AND TURN RIGHT INTO SHILOVANE STREET , PROCEED AND TURN LEFT INTO HANS STRYDOM STREET , PROCEED AND TURN RIGHT INTO HECTOR PETERSON , PROCEED AND PASS PHASE 5 SECTION , PROCEED TO SECTION 11 ,OFFLOAD AND LOAD , PROCEED TO SECTION EXTENTION 22 , OFFLOAD AND LOAD AFTER TRAFFIC CIRCLE MAKE A U-TURN INTO HECTOR PETERSON AND RETURN USING THE SAME ROUTE.

7.1.1.1 DENNEBOOM STATION MAIN TAXI RANK (Origin), Pretorius & Van Der Waldt (Pretorius & Van Der Waldt) (Destination) - GPTSH(MALLDTA)2002(1001MY1000L800056748)FROM DENNEBOOM STATION MAIN TAXI RANK, LOAD, TURN LEFT INTO MASAKHANE ROAD, PROCEED STRAIGHT INTO WATLOO ROAD, TURN RIGHT INTO PRETORIA STREET, PROCEED TO SILVERTON, OFFLOAD AND LOAD, PROCEED STRAIGHT INTO CHURCH STREET, OFFLOAD AND LOAD, PROCEED AND TURN RIGHT INTO VAN DER WALT STREET, OFFLOAD AND LOAD.

RETURN ROUTE:

FROM PRETORIA VAN DER WALT STREET INFORMAL TAXI, LOAD, TURN RIGHT INTO BOOM STREET, TURN RIGHT INTO PRINSLOO STREET, PROCEED AND TURN LEFT INTO CHURCH STREET,...PROCEED USING THE SAME ROUTE BACK TO DENNEBOOM STATION MAIN TAXI RANK.

7.1.1.1 DENNEBOOM STATION MAIN TAXI RANK (Origin), MAMELODI DENNEBOOM TAXI RANK (Destination) -GPTSH(MALLDTA)2003(1001MY1001KB00056749)FROM DENNEBOOM TAXI RANK LOAD AND PROCEED AND TURN RIGHT INTO TSAMAYA, PROCEED AND TURN RIGHT INTO BUFFERZONE SECTION, OFFLOAD AND LOAD, PROCEED TO IKAGENG SECTION, OFFLOAD AND LOAD, PROCEED TO EXTENTION 6, OFFLOAD AND LOAD ALL THE WAY, PROCEED TO EXTENTION 5, OFFLOAD AND LOAD.

RETURN ROUTE, FROM EXTENTION 5 TO DENNEBOOOM, FROM EXTENTION FIVE LOAD, RETURN USING THE SAME ROUTE, LOADING AND OFFLOADNG ALL THE WAY.

7.1.1.1 DENNEBOOM STATION MAIN TAXI RANK (Origin), BELLE OMBRE MAIN TAXI RANK (Destination) -GPTSH(MALLDTA)2001.A1(1001MY1001R900056746)FROM DENNEBOOM STATION MAIN TAXI RANK, LOAD, TURN LEFT INTO TSAMAYA ROAD, PROCEED INTO STORMVOEL ROAD, PROCEED TO WATLOO STATION, OFFLOAD AND LOAD, PROCEED TO EERSTERUS STATION, OFFLOAD AND LOAD, PROCEED TO EASTLY SHOPPING CENTER, OFFLOAD AND LOAD, PROCEED AND TURN LEFT INTO C.R SWART AVENUE, PROCEED INTO MICHEAL BRINK STREET, PROCEED TO VILLERIA, DROP OFF AN DLOAD, PROCEED TO GEZINA, DROP OFF AND LOAD, PROCEED AND TURN LEFT INTO HVERWOERD 9TH AVENUE, DROP OFF AND LOAD, TURN RIGHT INTO DOCTOR SAVAGE ROAD, PROCEED TO HF VERWOERD HOSPITAL, DROP OFF AND LOAD, PROCEED AND TURN RIGHT INTO BLOED STREET, PROCEED TO PRINSLOO TAXI RANK, OFFLOAD, PROCEED AND TURN RIGHT INTO JERUSALEM STREET, PROCEED AND TURN RIGHT INTO BOOM STREET, OFFLOAD, PROCEED TO MARABASTAD/BELLE OMBRE MAIN TAXI RANK, OFFLOAD AND LOAD,

RETURN ROUTE:

FROM MARABASTAD/BELLE OMBRE MAIN TAXI RANK, LOAD, TURN LEFT INTO BOOM STREET, TURN LEFT INTO VOORTEKKER ROAD, PROCEED AND TURN RIGHT INTO FREDERIKA STREET, OFFLOAD AND LOAD, TURN RIGHT INTO FRATES STRET, PROCEED AND TURN LEFT INTO MICHAEL BRINK STREET, OFFLOAD AND LOAD,...CONTINUE USING SAME ROUTE AS TAKEN WHEN COMING TO BELLE OMBRE, ALL THE WAY BACK TO DENNEBOOM STATIO MAIN TAXI RANK.

7.1.1.1 DENNEBOOM STATION MAIN TAXI RANK (Origin), BRONKHORSPRUIT MAIN TAXI RANK (Destination) -GPTSH(MALLDTA)2010.INP(1001MY10020800056761)FROM DENNEBOOM STATION MAIN TAXI RANK, LOAD, TURN LEFT INTO MASAKHANE ROAD, PROCEED STRAIGHT INTO WATLOO ROAD, TURN LEFT INTO CHURCH STREET, PROCEED SILVERTON, PROCEED INTO PRETORIA STREET, LOAD, PROCEED AND TURN LEFT INTO KRUGER STREET, PROCEED AND TURN RIGHT INTO BRONKHOSPRUIT MAIN TAXI RANK, OFFLAOD AND LOAD,

RETURN USING THE SAME ROUTE.

7.1.1.1 DENNEBOOM STATION MAIN TAXI RANK (Origin), CENTURION CBD MAIN TAXI RANK (Destination) -GPTSH(MALLDTA)2117(1001MY1001U900195637)From DenneboomTaxi rank turn left into Tsamaya Road proceed at Masakhane Bridge ¡V turn left into Watloo road proceed and join Watermeyer road, turn right into N4 highway proceed and turn left into N1 Johannesburg highway ¡V proceed until John Vorster Drive offramp ¡V proceed until Lenchen Avenue North ¡V turn right and turn left into Centurion Taxi Rank and return (Back to Denneboom) turn into South street and turn left into Hendrick Verwoed (R25)street change into John Vorster drive Witbank and proceed / turn left into Watermeyer road ¡V change into Watloo road and turn left into Zasm road into Denneboom Taxi Rank. fæ ALTENATIVE ROAD FROM DENNEBOOM TO CENTURION TAXI RANK From Denneboom Taxi rank turn left to Tsamaya road, proceed straight to Sternvoort Road ¡V turn left into Petrolium

road, proceed, turn right to Watloo Road, turn left into Pretoria Road proceed and turn right into Hans Strydjom road ¡V proceed straight and join Delmas road join Littleton road ¡V turn right into Centurion Taxi rank ¡V offload and load turn right into Botha street, again go back to Denneboom Taxi Rank in Mamelodi using the same route. fæ ALTENATIVE ROAD FROM CENTURION TO DENNEBOOM TAXI RANK

Turn left into Botha Ave, proceed turn right into M10, left into Sunderland Ridge, proceed to M10 Garsfontein, proceed pass R21, proceed pass M29 proceed pass M57, proceed pass M50 Delmas Road, proceed pass M33 into Lynwood Ridge, proceed pass M30 into Menlyn proceed pass Gildah Street proceed pass S. T. Barnard Road proceed pass M11 Atterbury Road proceed pass M6 Onbekend Road, proceed pass Silverlake, proceed to Circle pass over N4 Witbank Highway turn into Pretoria Road, proceed turn left into Simon Vermoeten Road ¡V proceed into Watlooo Road and turn into right into Tsamaya Road into Denneboom Taxi Rank.

- 7.1.1.1 DENNEBOOM/MAMELODI EAST TAXI RANK (Origin), DENNEBOOM/MAMELODI MAIN TAXI RANK (Destination) -GPTSH(MALLDTA)2115(1001QA1001P900195634)Dennboom into Tsamaya road and turn left and proceed into Stormvoel road proceed and pass Eersterus load and offload and proceed straight to East Lynn load and offload and proceed into Traffic Circle turn right into Fry Street proceed and turn left into Benswart Street proceed into Cordonia street offload and load proceed into Waverley Mall load and offload turn left into Heritzog proceed into Frates road and turn left load and offload proceed into Benswart Street turn right load and offload proceed into Voortrekker road load and offload proceed into Lavender road pass Wonderboom Junction load and offload proceed into Fred Nicholson Street load and offload proceed pass Eugen Marais Hospital load and offload proceed cross Voortrekker road load and offload turn right into Hendrick Verwoed Drive proceed and turn left into Benswart road load and offload proceed and turn left into Stormvoel road load and offload proceed pass EastLynn load and offload pass Eersterus load and offload proceed into Traffic Verwoed Drive proceed and turn left into Benswart road load and offload proceed into Fred Nicholson Street load and offload proceed pass Eugen Marais Hospital load and offload proceed cross Voortrekker road load and turn left into Stormvoel road load and offload proceed pass EastLynn load and offload pass Eersterus load and offload proceed into Denneboom.
- 7.1.1.1 Eerste Fabrieke (Eerste Fabrieke Station) (Origin), NELLMAPIUS MAIN TAXI RANK (Destination) -GPTSH(MALLDTA)2116(1000PP1001Q900195635)EERSTE FABRIEKE TAXI RANK TO LUSAKA VIA NELLMAPUIS From Eerste Fabrieke Taxi rank proceed turn left into Alwyn Street load and offload proceed into Traffic circle load and offload turn left into Hanstrydom road load and offload proceed turn right into Hatherley road load and offload proceed into Hatherley Cemetry and surrounding sections (Areas) load and offload turn and return back to Hanstrydom turn right proceed load and offload proceed turn right into Mohwelere Street load and offload proceed turn right to Hanstrydom proceed load and offload into Mahube Valley Maxcity proceed to StoffelPark load and offload return using the same route to Eerste Fabrieke Station.

3) 368 PRINSLOO STREET, PRETORIA, PRETORIA, 0122 BLOEDFONTEIN TAXI ASSOCIATION

Gazette Number: GPGTSHW816 (13 Dec 2016)

1) AOGPGP0120851 2) MH SELESHO 4609105153088 3

4) not available New OL

6)

- 7.1.) Proposed List of Routes
- 7.1.1.) Minibus taxi-type service
- 7.1.1.1. DENNEBOOM STATION MAIN TAXI RANK (Origin), Makometsane/Rhenosterkop (Dr J S Moroka Rural) (Destination) -GPTSH(BTA)0501(1001MY8201MG10128310)FROM DENNEBOOM MAIN TAXI RANK, LOAD, TURN RIGHT INTO TSAMAYA ROAD, PROCEED INTO BABIANSPOORT ROAD, PASS CULLINAN ROAD, PROCEED AND ENTER R573, PROCEED INTO WAGENDRIFT, TURN RIGHT AT THE T-JUNCTIOIN, PROCEED AND TURN RIGHT INTO MOLOTO ROAD, PROCEED TO KWAMHLANGA, TURN LEFT INTO R115 BATALION ROAD, PROCEED AND PASS KLIPFONTEIN, DROP OFF AND LOAD, PROCEED TO KAMERPOORT, OFFLOAD AND LOAD, PROCEED TO DIGWALE PROCEED AND PASS DIBANGENI, PROCEED TO MAKOMETSANE DROP OFF AND LOAD, PROCEED TO BLOEDFONTEIN TAXI RANK, OFFLOAD AND LOAD.

5) 1 x 15 (Seating)

RETURN ON THE SAME ROUTE.

7.1.1.2. BELLE OMBRE MAIN TAXI RANK (Origin), Makometsane/Rhenosterkop (Dr J S Moroka Rural) (Destination) -GPTSH(BTA)0502(1001R98201MG10128311)FROM BELLE OMBRE MAIN TAXI RANK, LOAD, TURN LEFT INTO SOUTPAN ROAD, PROCEED AND ENTER THE TRAFFIC CIRCLE, TURN LEFT INTO EASTTLANE ROAD, PROCEED AND TURN LEFT INTO BAVIANSPOORT ROAD, PROCEED INTO MOLOTO ROAD, PROCEED TO MHLANGA, TURN LEFT INTO R115 BATALION ROAD, PROCEED AND PASS KLIPFONTEIN, DROP OFF AND LOAD, PROCEED TO KAMERPOORT, OFFLOAD AND LOAD, PROCEED TO DIGWALE PROCEED AND PASS DIBANGENI, PROCEED TO MAKOMETSANE DROP OFF AND LOAD, PROCEED TO BLOEDFONTEIN MAIN TAXI RANK. OFFLOAD AND LOAD.

RETURN ON THE SAME ROUTE.

1) AOGPGP0120851 2) F DLAMINI 6208200385089 6	3) 454 FREDERICK STREET, PRETORIA WEST, PRETORIA, 0183 PRETORIA RANDBURG SOSHANGUVE TAXI ASSOCIATION
4) not available New OL	5) 1 x 15 (Seating)
6)	Gazette Number: GPGTSHW816 (13 Dec 2016)
7.1.) Proposed List of Routes	

- 7.1.1.) Minibus taxi-type service
- 7.1.1.1. PRETORIA BELLE OMBRE MAIN TAXI RANK (Origin), RANDBURG MAIN TAXI RANK (Destination) -GPTSHPRSTA2901(1001N41001NU10052704)FROM PRETORIA BELLE OMBRE MAINTAXI RANK ,LOAD TURN LEFT INTO COWIE STREET,PROCEED STRAIGHT INTO CHURCH STREET TURN RIGHT INTO CHURCH STREET,TURN LEFT INTO QUAGGA ROAD, PROCEED STRAIGHT INTO JOIN R55, LOAD ONLY, PROCEED STRAIGHT TURN RIGHT INTO R511,DROP OF AND LOAD, PROCEED TO ERASMIA, OFFLOAD AND LOAD, PROCEED TO GEHARDSVILLE, OFFLOAD AND LOAD, PROCEED TO LAEZONIA, DROP OFF AND LOAD, PROCEED AND TURN INTO DIEPSLOOT MAIN TAXI RANK, OFFLOAD ONLY, RETURN AND TURN RIGHT INTO R511, PROCEED TO DIEPSLLOT EXTENTIONS 1, 2, 4, 5, 7, DROP OFF ONLY, PROCEED STRAIGHT TO FOURWAYS CROSSING, DROP OFF ONLY, PROCEED STRAIGHT INTO WILLIAM NICOL, DROP OFF ONLY, TURN RIGHT INTO HENDRIEK VERWOERD STREET, OFFLOAD ONLY, TURN RIGHT INTO BIG BEN MAIN TAXI RANK DROP OFF ONLY, PROCEED AND TURN LEFT INTO JAN SMUTS AVENUE, PROCEED AND TURN RIGHT INTO (HILL TOP TAXI RANK)RANDBURG MAIN TAXI RANK . DROP OFF AND LOAD.

RETURN:

FROM RANDBURG MAIN TAXI RANK, LOAD, TURN LEFT INTO JAN SMUTS AVENUE, TURN RIGHT INTO HENDRIEK VERWOERD STREET, PROCEED AND TURN LEFT INTO BIG BEN MAIN TAXI RANK, LOAD ONLY, PROCEED AND TURN LEFT INTO HENDRIEK VERWOERD STREET, PROCEED AND TURN LEFT INTO, WILLIAM NICOL STREET, PROCEED AND STRAIGHT AND JOIN R511, LOAD AT FOURWAYS CROSSING, TURN LEFT INTO DIEPSLOOT MAIN TAXI RANK, LOAD, PROCEED STRAIGHT INTO R511, PROCEED TO LAEZONIA, DROP OFF AND LOAD, PROCEED TO GEHARDSVILLE, DROP OFF AND LOAD, PROCEED STRAIGHT INTO M26, PROCEED TO ERASMIA, DROP OFF AND LOAD, TURN LEFT INTO R55, DROP OFF ONLY, PROCEED INTO LAUDIUM, DROP OFF ONLY, PROCEED TO ISCOR, DROP OFF ONLY, PROCEED STRAIGHT INTO, QUAGGA ROAD, TURN RIGHT INTO CHURCH STREET, DROP OFF ONLY, PROCEED AND TURN LEFT INTO POTGITER STREET, DROP OFF ONLY, TURN RIGHT INTO VERMEULEN, DROP OFF ONLY, TURN LEFT INTO DUTOIT STREET, DROP OFF, PROCEED STRAIGHT BLOED STREET, PROCEED TO BLOED STREET MAIN TAXI RANK, OFFLOAD AND LOAD, PROCEED AND TURN RIGHT INTO POTGITER STREET, OFFLOAD, PROCEED AND ENTER INTO BELLE OMBRE MAIN TAXI RANK, OFFLOAD AND LOAD.

7.1.1.2. BELLE OMBRE MAIN TAXI RANK (Origin), RANDBURG MAIN TAXI RANK (Destination) -GPTSHPRSTA2901A1(1001R91001RB10052706)ALTERNATIVE:A1

FROM PRETORIA BELLE OMBRE MAIN TAXI RANK, LOAD, TURN LEFT INTO COWIE STREET, PROCEED AND TURN RIGHT INTO CHURCH STREET, TURN LEFT INTO QUAGGA ROAD, PROCEED STRAIGHT INTO R55, LOAD AT ISCOR, PROCEED TO LAUDIUM, LOAD, PROCEED AND TURN RIGHT INTO SUNDERLAND RIDGE ELIMAN STREET INFORMAL TAXI RANK, DROP AND LOAD, PROCEED WITH R55, TURN RIGHT INTO MIMOSA ROAD, PROCEED INTO MOOI PLAS INFORMAL SETTLEMENT, DROP OFF AND LOAD, MAKE A U-TURN ON MIMOSSA ROAD, PROCEED AND TURN RIGHT INTO R55, PROCEED TO HEUWELOORD, DROP OFF AND LOAD, PROCEED INTO BLUEHILLS INFORMAL TAXI RANK, DROP ONLY, PROCEED AND TURN RIGHT INTO MINOSSA ROAD, PROCEED LEEUKOP CORRECTIONAL SERVICES, DROP ONLY, PROCEED STRAIGHT INTO MOP OFF ONLY, PROCEED LEEUKOP CORRECTIONAL SERVICES, DROP ONLY, PROCEED STRAIGHT INTO HENDRIEK VERWOERD DRIVE, TURN RIGHT BIG BEN MAIN TAXI RANK, DROP OFF, PROCEED STRAIGHT INTO HENDRIEK VERWOERD DRIVE, TURN RIGHT INTO JOIN JAN SMUTS AVENUE, PROCEED AND TURN RIGHT INTO RANDBURG MALL MAIN TAXI RANK, DROP OFF AND LOAD,

RETURN ROUTE:

FROM RANDBURG MAIN TAXI RANK, LOAD, TURN LEFT INTO JAN SMUTS AVENUE, TURN RIGHT INTO HENDRIEK VERWOERD STREET, PROCEED AND TURN LEFT INTO BIG BEN MAIN TAXI RANK, LOAD ONLY, PROCEED AND TURN LEFT INTO HENDRIEK VERWOERD STREET, PROCEED AND TURN LEFT INTO, WILLIAM NICOL STREET, PROCEED AND STRAIGHT AND JOIN R511, LOAD AT FOURWAYS CROSSING, TURN LEFT INTO DIEPSLOOT MAIN TAXI RANK, LOAD, PROCEED STRAIGHT INTO R511, PROCEED TO LAEZONIA, DROP OFF AND LOAD, PROCEED TO GEHARDSVILLE, DROP OFF AND LOAD, PROCEED STRAIGHT INTO M26, PROCEED TO ERASMIA, DROP OFF AND LOAD, TURN LEFT INTO R55, DROP OFF ONLY, PROCEED INTO LAUDIUM, DROP OFF ONLY, PROCEED TO ISCOR, DROP OFF ONLY, PROCEED STRAIGHT INTO, QUAGGA ROAD, TURN RIGHT INTO CHURCH STREET, DROP OFF ONLY, PROCEED AND TURN LEFT INTO POTGITER STREET, DROP OFF ONLY, TURN RIGHT INTO VERMEULEN, DROP OFF ONLY, TURN LEFT INTO DUTOIT STREET, DROP OFF, PROCEED STRAIGHT BLOED STREET, PROCEED TO BLOED STREET MAIN TAXI RANK, OFFLOAD AND LOAD, PROCEED AND TURN RIGHT INTO POTGITER STREET, OFFLOAD, PROCEED AND ENTER INTO BELLE OMBRE MAIN TAXI RANK, OFFLOAD AND LOAD. 7.1.1.3. BELLE OMBRE STATION MAIN TAXI RANK (Origin), MIDRAND BLUEHILLS TEMPORARY ALLOCATED TAXI RANK (Destination) - GPTSHPRSTA2902(1001RA1001RC10052707)FROM PRETORIA BELLE OMBRE MAIN TAXI RANK, LOAD, TURN LEFT INTO COWIE STREET, PROCEED AND TURN RIGHT INTO CHURCH STREET, TURN LEFT INTO QUAGGA ROAD, PROCEED STRAIGHT INTO R55, PROCEED TO ISCOR, LOAD, PROCEED TO LAUDIUM, LOAD, PROCEED AND TURN LEFT INTO WIERDER ROAD, LOAD AND OFFLOAD, PROCEED INTO ELDO GLEN, DROP OFF AND LOAD, TURN RIGHT INTO WILLEM BOTHA STREET, DROP OFF AND LOAD, MAKE A U-TURN ON WILLEM BOTHA, PROCEED AND TURN LEFT INTO R55, OFFLOAD AND LOAD, PROCEED AND TURN RIGHT INTO SUNDERLAND RIDGE ELIMAN STREET INFORMAL TAXI RANK, DROP OFF AND LOAD, MAKE A U-TURN ON ELIMAN STREET, PROCEED AND TURN RIGHT INTO R55, PROCEED AND TURN RIGHT INTO MIMOSA STREET, PROCEED TO MOOI PLASS INFORMAL SETTLEMENT, DROP OFF AND LOAD, MAKE A U-TURN ON MIMOSA STREET, PROCEED AND TURN RIGHT INTO JOHAN STREET, DROP OFF AND LOAD, TURN LEFT INTO LOCHER ROAD, DROP OFF AND LOAD, TURN RIGHT INTO R55, DROP OFF AND LOAD, PROCEED TURN RIGHT INTO OLIVENHOUTBOSCH ROAD, PROCEED INTO OLIVENHOUTBOSCH EXTENSION 1 UP TO 26, DROP OFF AND LOAD, MAKE A U-TURN ON OLVENHOUTBOSCH ROAD, TURN RIGHT INTO R55, DROP OFF AND LOAD, PROCEED AND TURN RIGHT INTO BLUE HILLS INFORMAL TAXI RANK, LOAD AN OFFLOAD, PROCEED AND TURN LEFT INTO R55, PROCEED AND TURN LEFT INTO OLIVENHOUTBOSCH TEMPORARY ALLOCATED RANK, LOAD AND OFFLOAD, TURN RIGHT INTO R55, PROCEED AND TURN RIGHT INTO R114, OFFLOAD AND LOAD, TURN RIGHT INTO ALETA AVENUE, DROP OFF, TURN LEFT INTO LOUISE ROAD, DROP OFF AND LOAD, TURN RIGHT INTO ROOIHUISKRAAL ROAD, TURN LEFT INTO HENDRIEK VERWOERD ROAD, OFFLOAD AND LOAD, TURN LEFT INTO ESCOURT AVENUE, OFFLOAD AND LOAD, TURN RIGHT INTO R101 (OLD JOHANNESBURG ROAD) TURN LEFT INTO GATEWAY INFORMAL TAXI RANK, PROCEED WITH R101 AND TURN RIGHT INTO M31, TURN LEFT INTO ROOIHUISKRAAL ROAD, PROCEED AND ENTER THE REEDS PICK N PAY, OFFLOAD AND LOAD, TURN RIGHT INTO ROOIHUISKRAAL ROAD, TURN RIGHT INTO SAMRAND ROAD, PROCEED AND ENTER OLIVENHOUTBOSCH MAIN TAXI RANK, DROP OFF AND LOAD.

PROCEED BACK TO PRETORIA BELLE OMBRE MAIN TAXI RANK USING SAME ROUTE

7.1.1.4. BELLE OMBRE MAIN TAXI RANK (Origin), MIDRAND BLUEHILLS TEMPORARY ALLOCATED TAXI RANK (Destination) - GPTSHPRSTA2902A1(1001R91001RC10052708)ALTERNATIVE ROUTE: FROM BELLE OMBRE MAIN TAXI RANK, LOAD, TURN LEFT INTO COWIE STREET, TURN LEFT INTO BOOM STREET, TURN RIGHT INTO SCHUBART STREET, PROCEED STRAIGHT INTO R28, PROCEED AND TURN LEFT INTO N14, TURN LEFT INTO R55, PROCEED AND TURN LEFT INTO OLIVENHOUTBOSCH INFORMAL TAXI RANK, OFFLOAD AND LOAD,

PROCEED BACK TO PRETORIA BELLE OMBRE MAIN TAXI RANK USING SAME ROUTE

RETURN ROUTE: (....TOUT....)

FROM OLIVENHOUTBOSCH INFORMAL TAXI RANK, TURN RIGHT INTO R55, TURN LEFT INTO N14, PROCEED AND TURN LEFT INTO N1 SOUTH, OFFRAMP AND TURN LEFT INTO OLD JOHANNESBURG ROAD, TURN LEFT INTO MIDSTREAM ROAD, PROCEED AND MAKE A U-TURN ON MIDSTREAM ROAD, OFFLOAD AND LOAD AT MIDTREAM INFORMAL TAXI RANK, PROCEED AND TURN RIGHT INTO OLD JOHANNESBURG ROAD, TURN RIGHT INTO N1 NORTH, PROCEED AND TURN LEFT INTO N14 WEST, PROCEED AND TURN LEFT INTO R55, TURN RIGHT INTO OLIVENHOUTBOSCH ROAD, LOAD AND OFFLOAD, PROCEED TO OLIVENHOUTBOSCH EXTENSION 1 – 26, MAKE A U-TURN ON OLIVENHOUTBOSCH ROAD, PROCEED AND ENTER OLIVEHOUTBOSCH INFORMAL TAXI RANK, OFFLOAD.

PROCEED AND RETURN BACK TO PRETORIA USING SAME ROUTE:

7.1.1.5. SOSHANGUVE RIETGAT MAIN TAXI RANK (Origin), RANDBURG MAIN TAXI RANK (Destination) -GPTSHPRSTA2903(10010K1001RB10052709)FROM SOSHANGUVE RIETGAT MAIN TAXI RANK, LOAD, TURN RIGHT INTO BUITEKANT STREET, TURN LEFT INTO COMMISIONER STREET, PROCEED INTO MABOPANE HIGH WAY (R80), TURN LEFT INTO DASPOORT TUNNEL ROAD, TURN LEFT INTO TRANSORANGE ROAD, TURN RIGHT INTO QUAGGA ROAD, PROCEED STRAIGHT INTO JOIN R55, LOAD ONLY, PROCEED STRAIGHT TURN RIGHT INTO R511,DROP OF AND LOAD, PROCEED TO ERASMIA, OFFLOAD AND LOAD, PROCEED TO GEHARDSVILLE, OFFLOAD AND LOAD, PROCEED TO LAEZONIA, DROP OFF AND LOAD, PROCEED AND TURN INTO DIEPSLOOT MAIN TAXI RANK, OFFLOAD ONLY, RETURN AND TURN RIGHT INTO R511, PROCEED TO DIEPSLLOT EXTENTIONS 1, 2, 4, 5, 7, DROP OFF ONLY, PROCEED STRAIGHT TO FOURWAYS CROSSING, DROP OFF ONLY, PROCEED STRAIGHT INTO WILLIAM NICOL, DROP OFF ONLY, TURN RIGHT INTO HENDRIEK VERWOERD STREET, OFFLOAD ONLY, TURN RIGHT INTO BIG BEN MAIN TAXI RANK DROP OFF ONLY, PROCEED AND TURN LEFT INTO JAN SMUTS AVENUE, PROCEED AND TURN RIGHT INTO (HILL TOP TAXI RANK)RANDBURG MAIN TAXI RANK . DROP OFF AND LOAD.

RETURN:

FROM RANDBURG MAIN TAXI RANK , LOAD, TURN LEFT INTO JAN SMUTS AVENUE, TURN RIGHT INTO HENDRIEK VERWOERD STREET, PROCEED AND TURN LEFT INTO BIG BEN MAIN TAXI RANK, LOAD ONLY, PROCEED AND TURN LEFT INTO HENDRIEK VERWOERD STREET, PROCEED AND TURN LEFT INTO, WILLIAM NICOL STREET, PROCEED AND STRAIGHT AND JOIN R511, LOAD AT FOURWAYS CROSSING, TURN LEFT INTO DIEPSLOOT MAIN TAXI RANK, LOAD, PROCEED STRAIGHT INTO R511, PROCEED TO LAEZONIA, DROP OFF AND LOAD, PROCEED TO GEHARDSVILLE, DROP OFF AND LOAD, PROCEED STRAIGHT INTO M26, PROCEED TO ERASMIA, DROP OFF AND LOAD, TURN LEFT INTO R55, DROP OFF ONLY, PROCEED INTO LAUDIUM, DROP OFF ONLY, PROCEED TO ISCOR, DROP OFF ONLY, PROCEED STRAIGHT INTO QUAGGA ROAD, TURN LEFT INTO TRANSORANGE ROAD, PROCEED STRAIGHT INTO DASPOORT TUNNEL ROAD, TURN RIGHT INTO R80 (MABOPANE HIGHWAY), PROCEED STRAIGHT INTO COMMISSIONER STREET, OFFLOAD, TURN RIGHT INTO BUITEKANT STREET, OFFLOAD, TURN LEFT INTO RETGAT TAXI RANK, OFFLOAD AND LOAD,

7.1.1.6. BELLE OMBRE MAIN TAXI RANK (Origin), KOEDOE KAFFE INFORMAL TAXI RANK (Destination) -GPTSHPRSTA2904(1001R91001RD10052710)FROM BELLE OMBRE MARABASTAD MAIN TAXI RANK, LOAD TURN LEFT INTO COWIE STREET,PROCEED STRAIGHT INTO CHURCH STREET TURN RIGHTN INTO CHURCH STREET,TURN LEFT INTO QUAGGA ROAD, PROCEED STRAIGHT INTO JOIN R55, LOAD ONLY, PROCEED STRAIGHT TURN RIGHT INTO R511,DROP OF AND LOAD, PROCEED TO ERASMIA, OFFLOAD AND LOAD, PROCEED TO GEHARDSVILLE, OFFLOAD AND LOAD, PROCEED TO LAEZONIA, DROP OFF AND LOAD, TURN RIGHT INTO R114, PROCEED AND OFFLOAD ONLY, PROCEED AND TURN LEFT INTO BEYERS NAUDE ROAD, PROCEED AND TURN LEFT INTO KOEDOE KAFFE (HONEYDEW)INFORMAL TAXI RANK, OFFLOAD AND LOAD,

RETURN BACK USING SAME ROUTE:

- 7.1.1.7. BELLE OMBRE MAIN TAXI RANK (Origin), DIEPSLOOT MAIN TAXI RANK (Destination) -GPTSHPRSTA2905(1001RE1001RF00052711)FROM BELLE OMBRE MAIN TAXI RANK, LOAD, TURN LEFT INTO COWIE STREET, TURN LEFT INTO BOOM STREET, TURN RIGHT INTO SCHUBART STREET, PROCEED STRAIGHT INTO R28, PROCEED AND TURN LEFT INTO N14, TURN LEFT INTO R55, PROCEED AND TURN RIGHT INTO MIDRAND BLUE HILLS TAXI RANK, OFFLOAD AND LOAD, PROCEED AND TURN LEFT INTO OLD PRETORIA ROAD, PROCEED AND STRAIGHT INTO NEW ROAD, PROCEED AND PASS THORNTON SHOPPING CENTER, TURN LEFT INTO ARTHUR AVENUE, TURN RIGHT INTO R562, TURN LEFT INTO R55, TURN RIGHT INTO DIEPSLOOT EXTENTIONS, OFFLOAD, PROCEED TO DIEPSLOOT MAIN TAXI RANK, OFFLOAD AND LOAD.
- 7.1.1.8. BELLE OMBRE MAIN TAXI RANK (Origin), DIEPSLOOT MAIN TAXI RANK (Destination) -GPTSH(PRSTA)2905.A1(1001R91001RE10121814)FROM BELLE OMBRE MAIN TAXI RANK, LOAD, TURN LEFT INTO COWIE STREET, TURN LEFT INTO BOOM STREET, TURN RIGHT INTO SCHUBART STREET, PROCEED STRAIGHT INTO R28, PROCEED AND TURN LEFT INTO N14, TURN RIGHT INTO R55, TURN RIGHT INTO R114, DROP OFF AND LOAD, TURN RIGHT INTO GARDENER ROSS WEST STREET, PROCEED INTO WIERDAPARK MAIN TAXI RANK, DROP OFF AND LOAD, PROCEED AND TURN LEFT INTO R114, PROCCED TO KNOPPIESLAAGTE SECTION, DROP OFF AND LOAD, TURN LEFT NTO R511, TURN RIGHT INTO DIEPLOOT SECTIONS, DROP OFF, PROCEED AND ENTER DIEPSLOOT MAIN TAXI RANK. DROP OFF AND LOAD

PROCEED BACK TO PRETORIA BELLE OMBRE MAIN TAXI RANK USING SAME ROUTE

7.1.1.9. BELLE OMBRE STATION MAIN TAXI RANK (Origin), MIDRAND BLUEHILLS TEMPORARY ALLOCATED TAXI RANK (Destination) - GPTSH(PRSTA)2902A1(1001RA1001RC10164580)FROM PRETORIA BELLE OMBRE MAIN TAXI RANK,LOAD,TURN LEFT INTO COWIE STREET, PROCEED AND TURN RIGHT INTO CHURCH STREET, TURN LEFT INTO QUAGGA ROAD, PROCEED STRAIGHT INTO R55 TO ISCOR, LOAD, PROCEED TO LAUDIUM, LOAD, PROCEED AND TURN LEFT INTO WIERDE ROAD, LOAD AND OFFLOAD, PROCEED INTO ELDO GLEN, DROP OFF AND LOAD, TURN RIGHT INTO WILLEM BOTHA STREET DROP OFF AND LOAD, MAKE A U-TURN ON WILLEM BOTHA, PROCEED AND TURN LEFT INTO R55, OFFLOAD AND LOAD, PROCEED AND TURNN RIGHT INTO SUNDERLAND RIDGE ELIMAN STREET INFORMAL TAXI RANK, DROP OFF AND LOAD, MAKE A U-TURN ON ELIMAN STREET, PROCEED AND TURN RIGHT INTO R55, PROCEED AND TURN RIGHT INTO MIMOSA STREET, PROCEED TO MOOI PLAAS INFORMAL SETTLEMENT, DROP OFF AND LOAD, MAKE A U-TURN ON MIMOSA STREET, PROCEED AND TURN RIGHT INTO JOHAN STREET, DROP OFF AND LOAD , TURN LEFT INTO LOCHER ROAD, DROP OFF AND LOAD, TURN RIGHT INTO R55, DROP OFF AND LOAD, PROCEED TURN RIGHT INTO OLIEVENHOUTBOSCH ROAD, PROCEED INTO OLIEVENHOUTBOSCH EXTENSION 1 UP TO 26, DROP OFF AND LOAD, MAKE A U-TURN ON OLIEVENHOUTBOSCH ROAD, TURN RIGHT INTO R55, DROP OFF AND LOAD, PROCEED AND TURN RIGHT INTO BLUEHILLS INFORMAL TAXI RANK, LOAD AND OFFLOAD, PROCEED AND TURN LEFT INTO R55, PROCEED AND TURN LEFT INTO OLIEVENHOUTBOSCH TEMPORARY ALLOCATED TAXI RANK, LOAD AND OFFLOAD, TURN RIGHT INTO R55, PROCEED AND TURN RIGHT INTO R114, OFFLOAD AND LOAD, TURN RIHGT INTO ALETA AVENUE, DROP OFF AND LOAD, TURN LEFT INTO LOUISE ROAD, DROP OFF AND LOAD, TURN RIGHT INTO ROOIHUISKRAAL ROAD, TURN LEFT INTO HENDRIEK VERWOERD ROAD, OFFLOAD AND LOAD TURN LEFT INTO ESCOURT AVENUE, OFFLOAD AND LOAD, TURN RIGHT INTO R101 (OLD JOHANNESBURG ROAD) TURN LEFT INTO LENCHEN AVENUE NORTH, WILLEN BOTHA, JOHN FOSTER DRIVE INTO CENTURION CENTRAL BUSINESS DISTRICT (CBD) TAXI RANK, OFF LOAD AND LOAD, PROCEED BACK TO R101 AND INTO GATEWAY INFORMAL TAXI RANK INTO M31 TURN LEFT INTO ROOIHUISKRAAL ROAD, PROCEED AND ENTER THE REEDS PICK N PAY, OFFLOAD AND LOAD, TURN RIGHT INTO ROOIHUISKRAAL ROAD, TURN RIGHT INTO SAMRAND ROAD, PROCEED AND ENTER OLIEVENHOUTBOSCH MAIN TAXI RANK, DROP OFF AND LOAD.

PROCEED BACK TO PRETORIA BELLE OMBRE MAIN TAXI RANK USING THE SAME ROUTE

7.1.1.1 PRETORIA DAIRY MALL MAIN TAXI RANK (Origin), BARAGWANATH HOSPITAL MAIN TAXI RANK (Destination) -GPTSHPRSTA2907A1(1001YH1001S310174257)FROM PRETORIA PROCEED STRAIGHT AND JOIN N1 TOWARDS JOHANNESBURG, PROCEED AND JOIN M1, PROCEED AND OFFRAMP INTO OLD POTCHEFSTROOM ROAD TO BARAGWANATH HOSPITAL TAXI RANK AND RETURN VIA UNISA, RETURN BACK THE SAME ROUTE. MARABASTAD TAXI RANK STRAIGHT AND JOIN N1 TOWARDS JOHANNESBURG, PROCEED AND JOIN M1, PROCEED AND OFFRAMP INTO OLD POTCHEFSTROOM ROAD TO BARAGWANATH HOSPITAL TAXI RANK AND RETURN VIA UNISA, RETURN BACK THE SAME ROUTE FROM BARAGWANATH TAXI RANK TO SOSHANGUVE VIA UNISA, SUNNYSIDE OR CENTRAL PRISON IN POTGIETER STREET TO VIA BROWN STREET, MARABASTAD TO SOSHANGUVE STATION,

7.1.1.1 BELLE OMBRE MAIN TAXI RANK (Origin), OLIVAENHOUTBOSCH TEMPORARY ALLOCATED TAXI RANK (Destination) - GPTSHPRSTA2902A2(1001R910024C10175824)FROM PRETORIA BELLE OMBRE MAIN TAXI RANK, LOAD, TURN LEFT INTO COWIE STREET, PROCEED AND TURN RIGHT INTO CHURCH STREET, TURN LEFT INTO QUAGGA ROAD, PROCEED STRAIGHT INTO R55, PROCEED TO ISCOR, LOAD, PROCEED TO LAUDIUM, LOAD, PROCEED AND TURN LEFT INTO WIERDER ROAD, LOAD AND OFFLOAD, PROCEED INTO ELDO GLEN, DROP OFF AND LOAD, TURN RIGHT INTO WILLEM BOTHA STREET, DROP OFF AND LOAD, MAKE A U-TURN ON WILLEM BOTHA, PROCEED AND TURN LEFT INTO R55, OFFLOAD AND LOAD, PROCEED AND TURN RIGHT INTO SUNDERLAND RIDGE ELIMAN STREET INFORMAL TAXI RANK, DROP OFF AND LOAD, MAKE A U-TURN ON ELIMAN STREET, PROCEED AND TURN RIGHT INTO R55, PROCEED AND TURN RIGHT INTO MIMOSA STREET, PROCEED TO MOOI PLASS INFORMAL SETTLEMENT, DROP OFF AND LOAD, MAKE A U-TURN ON MIMOSA STREET, PROCEED AND TURN RIGHT INTO JOHAN STREET, DROP OFF AND LOAD, TURN LEFT INTO LOCHER ROAD, DROP OFF AND LOAD, TURN RIGHT INTO R55, DROP OFF AND LOAD, PROCEED TURN RIGHT INTO OLIVENHOUTBOSCH ROAD, PROCEED INTO OLIVENHOUTBOSCH EXTENSION 1 UP TO 26, DROP OFF AND LOAD, MAKE A U-TURN ON OLVENHOUTBOSCH ROAD, TURN RIGHT INTO R55, DROP OFF AND LOAD, PROCEED AND TURN RIGHT INTO BLUE HILLS INFORMAL TAXI RANK, LOAD AN OFFLOAD, PROCEED AND TURN LEFT INTO R55, PROCEED AND TURN LEFT INTO OLIVENHOUTBOSCH TEMPORARY ALLOCATED RANK, LOAD AND OFFLOAD, TURN RIGHT INTO R55, PROCEED AND TURN RIGHT INTO R114, CRHIMTE WEG OFFLOAD AND LOAD, TURN RIGHT INTO ALETA AVENUE, WIERDA PARK TAXI RANK DROP OFF AND LOAD, TURN LEFT INTO LOUISE ROAD, DROP OFF AND LOAD, TURN RIGHT INTO ROOIHUISKRAAL ROAD, TURN LEFT INTO HENDRIEK VERWOERD ROAD, OFFLOAD AND LOAD, TURN LEFT INTO ESCOURT AVENUE, OFFLOAD AND LOAD, TURN RIGHT INTO R101 (OLD JOHANNESBURG ROAD) TURN LEFT INTO GATEWAY INFORMAL TAXI RANK, PROCEED WITH R101 AND TURN RIGHT INTO M31, TURN LEFT INTO ROOIHUISKRAAL ROAD, PROCEED AND ENTER THE REEDS PICK N PAY, OFFLOAD AND LOAD, TURN RIGHT INTO ROOIHUISKRAAL ROAD, TURN RIGHT INTO SAMRAND ROAD, PROCEED AND ENTER OLIVENHOUTBOSCH MAIN TAXI RANK, DROP OFF AND LOAD.

PROCEED BACK TO PRETORIA BELLE OMBRE MAIN TAXI RANK USING SAME ROUTE

1) AOGPGP0120852 2) ST KGOMO 6505175818089	 124 TT, SOSHANGUVE, PRETORIA, 0152
5	Soshanguve Taxi Owners Association
4) not available New OL	5) 1 x 15 (Seating)
6)	Gazette Number: GPGTSHW816 (13 Dec 2016)

7.1.) Proposed List of Routes

7.1.1.) Minibus taxi-type service

7.1.1.1. SOSHANGUVE TRANSFER TEMPORARY TAXI RANK (Origin), WINTERVELD CHECKERS SHOPPING CENTRE (Destination) - GPTSHSOTOA3602(10010M12056F00052053)FROM SOSHANGUVE TRANSFER TEMPORARY TAXI RANK, LOAD, PROCEED STRAIGHT INTO COMMISSIONER STREET, OFFLOAD AND LOAD, PROCEED TO WALTER, OFFLOAD AND LOAD, PROCEED ALONG BLOCK E AND LEWATE POLICE STATION, OFFLOAD AND LOAD, PROCEED TO MAGATOE, OFFLOAD AND LOAD, PROCEED INTO CHECKERS SHOPPING CENTRE, OFFLOAD AND LOAD.

RETURN BACK USING THE SAME ROUTE.

7.1.1.2. SOSHANGUVE RIETGAT MAIN TAXI RANK (Origin), WONDERPARK SHOPPING COMPLEX TAXI RANK (Destination) - GPTSH(SOTOA)3607.A1(1001OK1001UM00055570)FROM SOSHANGUVE RIETGAT MAIN TAXI RANK, LOAD, TURN RIGHT INTO BUITEKANT STREET, PROCEED AND PASS COMMISSIONER STREET, PROCEED ALONG SIDE BLOCK M, OFFLOAD AND LOAD, PROCEED STAIGHT BETWENN BLOCK UU AND WW, OFFLOAD AND LOAD. TURN LEFT INTO M20, TURN RIGHT INTO BLOCK XX, PROCEED INTO BLOCK XX INFORMAL TAXI RANK, LOAD AND OFFLOAD, PROCEED AND TURN LEFT INTO M20, TURN LEFT INTO M20 BETWEEN EXT.4,5, AND 9, PROCEED STRAIGHT INTO TURN RIGHT INTO PIET PRETORIUS STREET, TURN RIGHT INTO ROSSLYN TAXI RANK, LOAD AND OFFLOAD, PROCEED AND TURN RIGHT INTO PIET PRETORIUS STREET, TURN LEFT INTO R566, TURN RIGHT INTO DOREEN STREET, OFFLOAD AND LOAD, TURN LEFT INTO FIRST ROAD, TURN RIGHT INTO HENDRICH STREET, PROCEED AND ENTER WONERPARK SHOPPING COMPLEX INFORMAL TAXI RANK.

OFFLOAD AND LOAD.

RETURN USING SAME ROUTE

- 7.1.1.3. SOSHANGUVE RIETGAT MAIN TAXI RANK (Origin), ALL LOCAL OPERATIONS (Destination) -GPTSH(SOTOA)3608(10010K1001UN00055571)FROM ALL SECTIONS OF SOSHNGUVE i.e. BLOCKS AA, BB, CC, DD, FF, GG, HH, JJ, KK, MM, NN, SS, TT, XX, UU, YY, WW, F, G, L, M, N, P, R, S, T, U, V, W, X, Y AND EXTENSIONS 1 – 13 AND ALL FUTURE EXTENSIONS AND RETURN.
- 7.1.1.4. SOSHANGUVE RIETGAT MAIN TAXI RANK (Origin), PRETORIA BLOED STREET MAIN TAXI RANK (Destination) -GPTSHSOTOA3601A2(1000MW1001MX00051948)ALTERNATIVE ROUTE A2: FROM SOSHANGUVE RIETGAT MAIN TAXI RANK, LOAD, TURN RIGHT INTO BUITEKANT STREET, PROCEED AND PASS COMMISSIONER STREET, PROCEED ALONG SIDE BLOCK M, OFFLOAD AND LOAD, TURN RIGHT INTO RUTH FIRST, OFFLOAD AND LOAD, TURN LEFT INTO M17 CENTRAL HOUSE ROAD, OFF LOAD AND LOAD, PROCEEDAND TURN LEFT INTO M20 BETWEEN EXT.8 AND 3, PROCEED AND TURN RIGHT INTO M20, BETWEEN EXT.4,5, AND 9, PROCEED STRAIGHT INTO ROSSLYN, PASS R566 INTO DOREEN STREET, OFFLOAD AND LOAD, TURN LEFT INTO FIRST ROAD, TURN RIGHT INTO HENDRICH STREET, PROCEED AND ENTER WONERPARK SHOPPING COMPLEX , OFFLOAD AND LOAD, TURN LEFT INTO HENDRICH STREET, PROCEED AND TURN LEFT INTO R513, PROCEED STRAIGHT INTO PRETORIA NORTH, OFFLOAD AND LOAD, TURN LEFT DAN DE WIT NEL, OFFLOAD AND LOAD, TURN RIGHT INTO GERT MARITZ STREET, LOAD AND OFFLOAD, TURN LEFT INTO EMILY HOPHOUSE STREET, TURN RIGHT PRETORIA NORTH SHOPRITE CHECKERS TEMPORARY ALLOCATED TAXI RANK, OFFLOAD AND LOAD, TURN LEFT INTO FERT MARITZ STREET, TURN RIGHT INTO KOOS DE LA REY STREET, OFFLOAD AND LOAD, TURN LEFT INTO RACHEL DE BEER, PROCEED STRAIGHT INTO WONDERBOOM INFORMAL TAXI RANK, DROP OFF AND LOAD, PROCEED INTO PAUL KRUGER STREET, TURN LEFT INTO BOOM STREET, OFFLOAD ONLY, TURN RIGHT INTO ADRIES STREET, OFFLOAD ONLY, LEFT INTO VERMUELEN, OFFFLOAD ONLY, TURN LEFT INTO VAN DER WALT STREET, OFFLOAD ONLY, TURN RIGHT INTO BOOM STREET, OFFLOAD ONLY, TURN RIGHT INTO BLOED STREET, PROCEED AND TURN RIGHT INTO BLOED STREET TAXI RANK, OFFLOAD AND LOAD,

RETURN ROUTE:

FROM BLOED STREET MAIN TAXI RANK, LOAD, TURN RIGHT INTO BLOED STREET, TURN RIGHT INTO PAUL KRUGER STREET, PROCEED ON SAME ROUTE AS TAKEN WHEN COMING, UP UNTIL SOSHANGUVE REITGAT MAIN TAXI RANK.

7.1.1.5. SOSHANGUVE RIETGAT MAIN TAXI RANK (Origin), PRETORIA BLOED STREET MAIN TAXI RANK (Destination) -GPTSHSOTOA3601A3(1000MW1001MX00051947)ALTERNATIVE ROUTE: A3 FROM SOSHANGUVE RIETGAT MAIN TAXI RANK, LOAD, TURN RIGHT INTO BUITEKANT STREET, PROCEED AND PASS COMMISSIONER STREET, TURN RIGHT INTO RUTH FIRST STREET, OFFLOAD AND LOAD, TURN LEFT INTO M17, OFFLOAD AND LOAD, PROCEED AND TURN LEFT INTO M20, PROCEED TO BLOCK XX, LOAD AND OFFLOAD, AND TURN LEFT INTO R80, PROCEED AND TURN LEFT INTO BREMMER STREET, OFFLOAD ONLY, TURN LEFT INTO WILHELEM STREET, OFFLOAD ONLY, TURN LEFT INTO CLEREMONT STREET, OFFLOAD ONLY, TURN RIGHT INTO MOET STREET, OFFLOAD, TURN RIGHT INTO D.F MALAN STREET, OFFLOAD, TURN LEFT INTO BOOM STREET, OFFLOAD AND LOAD, PROCEED AND TURN RIGHT INTO BLOE STREET, PROCEED AND TURN RIGHT INTO BLOED STREET MAIN TAXI RANK, OFFLOAD AND LOAD.

RETURN ROUTE:

FORM PRETORIA BLOED STREET MAIN TAXI RANK, LOAD, TURN RIGHT INTO BLOED STREET, TURN RIGHT INTO D.F MALAN STREET,.....PROCEED ON THE SOME ROUTE AS TAKEN WHEN COMING, UP UNTIL SOSHANGUVE REITGAT MAIN TAXI RANK,

7.1.1.6. SOSHANGUVE RIETGAT MAIN TAXI RANK (Origin), PRETORIA BLOED STREET MAIN TAXI RANK (Destination) -GPTSHSOTOA3601A1(1000MW1001MX00051946)ALTERNATIVE ROUTE:A1 FROM MABOPANE STATION REITGART TAXI RANK, LOAD, TURN LEFT INTO BUITEKANT STREET, TURN RIGHT INTO MASHAMAITE FOURWAY STOP, PROCEED TO BLOCK BB AND FF, LOAD AND OFFLOAD, PROCEED TO BLOCK KK, LOAD AND OFFLOAD, TURN LEFT INTO SOUTPAN ROAD,LOAD AND OFFLOAD, PROCEED AND TURN RIGHT INTO SOSHANGUVE BLOCK T, LOAD AND OFFLOAD, PROCEED TO BLOCK V, LOAD AND OFFLOAD, TURN RIGHT INTO LUCAS MANGOPE HIGHWAY, TURN LEFT INTO BLOCK W AND BLOCK S, PROCEED STRAIGHT BETWEEN BLOCK X AND BLOCK R, LOAD AND OFFLOAD, PROCEED TO BLOCK Y AND BLOCK P, LOAD AND OFFLOAD, TURN RIGHT BETWEEN BLOCK MM AND BLOCK P, LOAD AND OFFLOAD, TURN LEFT INTO M35 (SOUTPAN ROAD), LOAD AND OFFLOAD, PROCEED AND TURN LEFT INTO R566, LOAD AND OFFLOAD, TURN RIGHT INTO LAVENDER STREET, LOAD AND OFFLOAD, TURN LEFT INTO VOORTREKKER STREET, LOAD AND OFFLOAD, TURN RIGHT INTO DOCTOR SAVAGE ROAD, OFFLOAD AND LOAD, TURN RIGHT INTO PRETORIA BLOED STREET MAIN TAXI RANK. LOAD AND OFFLOAD.

RETURN ROUTE

FROM BLOED STREET MAIN TAXI RANK. LOAD, TURN RIGHT INTO BLOED STREET, TURN RIGHT INTO VAN

DER WALT STREET, TURN RIGHT INTO BOOM STREET, TURN LEFT INTO DOCTOR SAVAGE STREET, CONTINUE ON SAME ROUTE AS TAKEN WHEN COMING LOADING AND OFFLOADING FROM THIS POINT.

7.1.1.7. SOSHANGUVE RIETGAT MAIN TAXI RANK (Origin), PRETORIA BLOED STREET MAIN TAXI RANK (Destination) -GPTSHSOTOA3601A4(1000MW1001MX00051945)FROM SOSHANGUVE REIGART MAIN TAXI RANK, LOAD, TURN LEFT INTO BUITEKANT STREET, PROCEED TO BLOCK BB, OFF LOAD AND LOAD, PROCEED TO BLOCK FF, LOAD AND OFF LOAD, PROCEED TO BLOCK NN, OFFLOAD AND LOAD, PROCEED TO BLOCK GG AND LL, OFFLOAD AND LOAD, PROCEED AND PASS MANGOPE HIGHWAY, PROCEED TO BLOCK JJ AND HH, LOAD AND OFFLOAD, PROCEED STRAIGHT BETWEEN APLA AND BLOCK HH, OFFLOAD AND LOAD, PROCEED STRAIGHT ALONGSIDE BLOCK HH AND ACA JOE, OFFLOAD AND LOAD, PROCEED TO KOPANONG POLICE STATION, OFFLOAD AND LOAD, PROCEED STRAIGHT ALONG BLOCK GG, OFFLOAD AND LOAD, PROCEED ALONG BLOCK FF, OFFLOAD AND LOAD, PROCEED ALONG BLOCK BB AND BLOCK DD, OFFLOAD AND LOAD, PROCEED STRAIGHT BETWEEN BLOCK AA AND CC, OFFLOAD AND LOAD, PROCEED TO BLOCK G AND F, OFFLOAD AND LOAD, PROCEED BETWEEN BLOCK F ND H, OFFLOAD AND LOAD, TURN LEFT INTO TOTAL GARAGE, OFF LOAD AND LOAD, TURN LEFT INTO COMMISSIONER STREET, OFFLOAD AND LOAD, PROCEED TO TRANSFER TAXI RANK , OFFLOAD AND LOAD, TURN RIGHT INTO R80, PROCEED AND PASS WONDERPARK SHOPPING COMPLEX, PROCEED AND TURN RIGHT INTO D.F MALAN ROAD, LOAD AND OFFLOD, TURN LEFT INTO BOOM STREET LOAD AND OFFLOAD, PROCEED AND TURN RIGHT INTO SCHUBBART STREET, LOAD AND OFFLOAD, TURN LEFT INTO VERMUELEN STREET, OFFLOAD AND LOAD, PROCEED STRAIGHT AND TURN LEFT INTO BEATRICE STREET, OFFLOAD AND LOAD, TURN LEFT INTO SOUTSPANBERG ROAD, OFFLOAD AND LOAD, PROCEED INTO DR SALVAGE ROAD, TURN RIGHT INTO BLOED STREET, PROCEED AND TURN RIGHT INTO PRETORIA BLOED STREET MAIN TAXI RANK OFF LOAD AND LOAD.

RETURN ROUTE:

FROM PRETORIA BLOED STREETMAIN TAXI RANK, LOAD, TURN RIGHT INTO BLOED STREET, PROCEED AND TURN RIGHT INTO DF MALAN DRIVE, PROCEED ON SAME ROUTE AS TAKEN WHEN COMING, UP TO RIETGAT TAXI RANK.

7.1.1.8. SOSHANGUVE RIETGAT MAIN TAXI RANK (Origin), GA-RANKUWA GEORGE MUKHARI HOSPITAL TAXI RANK (Destination) - GPTSHSOTOA3603(1000MW1000MP00051941)FROM SOSHANGUVE TRANSFER TAXI RANK, LOAD, PROCEED INTO COMMISSIONER STREET, PASS BUITEKANT STREET, PROCEED AND TURN LEFT AT WALTER'S GARAGE, LOAD AND OFFLOAD ALL THE WAY, TURN LEFT INTO LOVEDAY STREET, TURN RIGHT IN BETWEEN BLOCK C AND UX, PROCEED AND TURN LEFT INTO LUCAS MANGOPE HIGHWAY, PROCEED STRAIGHT INTO ZONE 16, PROCEED AND TURN LEFT INTO ZONE 1, TURN LEFT INTO GA-RANKUWA GEORGE MUKHARI HOSPITAL TAXI RANK, OFFLOAD AND LOAD.

RETURN BACK USING THE SAME ROUTE UP UNTIL SOSHANGUVE TRANSFER TEMPORARY TAXI RANK.

7.1.1.9. SOSHANGUVE RIETGAT MAIN TAXI RANK (Origin), GA-RANKUWA GEORGE MUKHARI HOSPITAL TAXI RANK (Destination) - GPTSHSOTOA3604(1000MW1000MP00051942)FROM SOSHANGUVE TRANSFER TAXI RANK, LOAD, TURN RIGHT INTO BUITEKANT STREET,TURN RIGHT INTO RUTH FIRST STREET, LEFT INTO M17, PROCEED STRAIGHT BETWEEN BLOCK TT AND EXT 1, PASS M20, PROCEED STRAIGHT BETWEEN EXT 8 AND 11, AND FUTURE EXT 15, OFFLOAD AND LOAD ALL THE WAY, TURN RIGHT INTO GA-RANKUWA/ GEORGE MUKHARI HOSPITAL TAXI RANK, OFFLOAD AND LOAD.

RETURN BACK THE SAME ROUTE ... UP UNTIL SOSHANGUVE RIETGAT MAIN TAXI RANK.

7.1.1.1 SOSHANGUVE RIETGAT MAIN TAXI RANK (Origin), PRETORIA BLOED STREET MAIN TAXI RANK (Destination) -GPTSHSOTOA3601(1000MW1001FJ00051943)FROM SOSHANGUVE RIETGART MAIN TAXI RANK, LOAD, TURN RIGHT INTO BUITEKANT STREET, PROCEED AND TURN LEFT INTO COMMISSIONER STREET, LOAD, PROCEED INTO R80, PROCEED AND WONDERPARK SHOPPING COMPLEX, PROCEED AND TURN RIGHT INTO D.F MALAN ROAD, LOAD AND OFFLOD, TURN LEFT INTO BOOM STREET, LOAD AND OFFLOAD, PROCEED AND TURN RIGHT INTO SCHUBBART STREET, LOAD AND OFFLOAD, TURN LEFT INTO VERMUELEN STREET, OFFLOAD AND LOAD, TURN LEFT INTO DU TOIT STREET, OFFLOAD AND LOAD, TURN RIGHT INTO BLOED STREET MAIN TAXI RANK. DROP OFF AND LOAD.

RETURN ROUTE FROM PRETORIA BLOED STREET MAIN TAXI RANK, LOAD, TURN RIGHT INTO BLOED STREET, RIGHT INTO D.F MALAN, PROCEED ON THE SAME ROUTE AS TAKEN ON FORWARD JOURNEY.

1) AOGPGP0120852	2 2) CC LINDOKUHLE TAXI SERVICE	/	, SOSHANGUVE, TSHWANE, 015	2
	6	1998/036431/23	Pretoria Mabop	ane Pietersburg Taxi Association	
4) not available	New OL	5) 1 x 21 (Seating))	
6)		Gazette Number:	GPGTSHW816 (13 Dec 2016)	
					115

Calotto Hambon. Of Chontrono (10 200 2010)

۰,

7.1.) Proposed List of Routes

7.1.1.) Minibus taxi-type service

7.1.1.1. BOSMAN STATION TAXI RANK (Origin), Makhado (Louis Trichardt Rural) (Destination) -GPTSH(PMPTA)2719(1001PF5209EZ10141813)FROM DAIRYMALL CENTRE TURN LEFT INTO BOSMAN STREETAND RIGHT INTO SCHOEMAN STREET, TURN LEFT INTO N1 NORTH FREE WAY AND PROCEED STRAIGHT, TURN LEFT INTO NABOOMSPRUIT, DRIVE THROUGH N1 TO MOKOPANE PREVIOUSLY CALLED POTGIETERSRUS. PASS MOKOPANE TOWN INTO POLOKWANE THROUGH N1 AND INTO GROBELAAR STREET, TURN LEFT INTO LANDROS MAREE STREET AND REJOINT N1 TO THE NORTH, PASS MATOKS INTO MAKHADO.

TURN RIGHT INTO KINGFISHER STREET ANED LEFT INTO BONGENI TAXI RANK OFFLOADAND LOAD BACK THE SAME ROUTE TO TSHEWANE AND RIGHT INTO M8 STORMVOEL ROAD, LEFT INTO C.R SWART HIGHWAY AND TURN RIGHT INTO M5 SOUTPANSBURG, PROCEED STRAIGHT INTO DR SAVAGE STREET AND RIGHT INTO BLOED STREET, TURN LEFT INTO ANDREIES STREET AND RIGHT INTO SCHEIDING STREET, TURN RIGHT INTO BOSMAN STREET ANS LEFT INTO BOSMAN TAXI RANK.

7.1.1.2. Dairy Mall (Bosmam Str) (Origin), RANDFONTEIN MAIN TAXI RANK (Destination) -

GPTSH(PMPTA)2702(1000L01001G510141960)FROM DAIRY MALL CENTRE INTO BOSMAN ST TURN LEFT INTO JACOB MARE ST LEFT AGAIN INTO SCHUBART (R101). IT WILL AUTOMATICALLY TURN INTO BEN SCHOEMAN HIGHWAY (R28), OFF RAMP INTO N14 TO THE WEST. INTO R28 PAARDEKRAAL DR. TURN LEFT INTO VOORTREKKER RD THEN RIGHT INTO FREDERICK COOPER DR, PROCEED INTO CHAMDOR RD THEN RIGHT INTO ERASMUS ST & INTO LEOPARDVLEI TAXI RANK TO OFFLOAD. BACK ON THE SAME ROUTE INTO R28 PAARDEKRAAL DR. PROCEED INTO R28 PAARDEKRAAL DR. PROCEED INTO MARKET ST & TURN RIGHT INTO KRUGERSDORP TAXI RANK TO OFFLOAD. BACK ON MARKET ST TURN RIGHT INTO MARKET RD. TURN RIGHT INTO CEMETERY ROAD THEN TURN LEFT INTO AAL DR. PROCEED INTO MARKET ST TURN RIGHT INTO MAIN REEF RD. TURN RIGHT INTO CEMETERY ROAD THEN TURN LEFT INTO RAILWAY ST RIGHT INTO 6TH ST THEN RIGHT INTO STATION ST AND TURN RIGHT INTO SUTHERLAND AVE INTO THE RANDFONTEIN TAXI RANK. RETURN BACK TO PRETORIA ON THE SAME ROUTE, ENTER THE TOWN WITH R101 POTGIETER ST. TURN RIGHT INTO BOSMAN ST & LEFT INTO DAIRY MALL TAXI RANK.

7.1.1.3. MABOPANE STATION MAIN TAXI RANK (Origin), Rustenburg Taxi Rank(Rustenburg) (Destination) -GPTSH(PMPTA)2722(1001T96000YJ10141490)FROM MABOPANE STATION INTO M17 TURN LEFT INTO HOSPITAL ROAD THEN RIGHT INTO R566. TURN LEFT INTO R512 THEN RIGHT INTO N4 FREEWAY TO THE WEST, OFFRAMP ON R24 TO THE RIGHT THEN TURNS LEFT INTO NELSON MANDELA DRIVE. DRIVE THROUGH THE TOWN ON THAT STREET TURN RIGHT INTO BETHLEHEM DRIVE THEN TURN LEFT INTO THE RANK AND OFFLOAD.

RETURN TO MABOPANE: - TURN LEFT INTO BETHLEHEM DRIVE THEN RIGHT INTO OLIVER TAMBO DRIVE. TURN RIGHT INTO BOSCH STREET, TURN LEFT INTO FATIMA BAYAT DRIVE AND TURN RIGHT INTO R24 TO KRUGERSDORP. TURN LEFT INTO N4 TO THE EASTERN DIRECTION. OFFRAMP TO R512 THEN TURN RIGHT INTO 566. TURN LEFT INTO HOSPITAL ROAD THEN RIGHT INTO M17 TO MABOPANE STATION TAXI RANK.

- 7.1.1.4. MABOPANE STATION MAIN TAXI RANK (Origin), polokwane pick `n pay taxi rank (Pietersburg) (Destination) -GPTSH(PMPTA)2721(1001T9520AJX10141809)MABOPANE PIETERSBURG FROM MABOPANE TO HAMMANSKRAAL TURN LEFT INTO R101 TO PIENAARSRIVIER TO JOIN N1 TO THE NORTH & PRCEED STRAIGHT, TURN LEFT INTO NABOOMSPRUIT, DRIVE THROUGH N1 TO MOKOPANE (POTGIETERSRUS). PASS MOKOPANE TOWN TO POLOKWANE [VEHICLE MAY USE N1 FREEWAY PENDING ON PASENGERS OFFLOADING] . INTO GROBELAAR STREET, TURN LEFT INTO DAHL ST & RIGHT INTO EXCELSIOR ST, OFFLOAD & PROCEED ON THE SAME STREET, TURN RIGHT INTO PRESIDENT KRUGER ST TO THE RANK TO OFFLOAD. BACK ON THE SAME ROUTE TO MABOPANE STATION .
- 7.1.1.5. BOSMAN STREET/ DAIRY MALL TAXI RANK (Origin), Komatipoort (Komatiepoort) (Destination) -GPTSH(PMPTA)2723(1001XR8201E110141488)BOSMAN (DAIRY MALL TAXI RANK) - KOMATIPOORT KOMATIPOORTFROM DAIRY MALL CENTRE TURN LEFT INTO BOSMAN STREET AND RIGHT INTO SCHOEMAN STREET, PROCEED STRAIGHT INTO N4 PASS THE FOLLOWING TOWNS BROKONSPRUIT, WITBANK, MIDDLEBURG, BELFAST, WATERVAL BOVEN, NELSPRUIT, KWANYAMAZANE, MATSULU, MALELANE & HECTORSPRUIT INTO KOMATIPOORT TURN LEFT INTO THE TAXI RANK. RETURN TO PRETORIA ON THE SAME ROUTE.
- 7.1.1.6. BOSMAN STREET/ DAIRY MALL TAXI RANK (Origin), DAVEYTON MAIN TAXI RANK (Destination) -GPTSH(PMPTA)2909(1001XR1001K010141489)BOSMAN (DAIRY MALL TAXI RANK)DAVEYTON START AT DAIRY MALL CENTRE SITUATED ON C/O BOSMAN STREET AND JACOB MARE STREET. DRIVE INTO BOSMAN STREET TURN RIGHT INTO JACOB MARE STREET THEN TURN RIGHT AGAIN INTO ANDRIES STREET. TURN RIGHT INTO VAN BOESHOTEN AVENUE, PROCEED INTO R21 (JAN SMUTS HIGHWAY). OFF-RAMP INTO R23 (OLIFANTSFORNTEIN ROAD), TURN INTO ELMA STREET, BIRCH ROAD, M32 ZESFONTEIN ROAD, PRETORIA ROAD, GERDENHUIS ROAD, KERK STREET, LURIE ROAD, TUNTON ROAD, EISLEN STREET INTO DAVEYTON TAXI RANK. BACK TO PRETORIA ON THE SAME ROUTE INTO V/D WALT ST INTO BLOED ST TURN LEFT INTO ANDRIES ST. TURN RIGHT INTO SCHEIDING ST THEN RIGHT INTO BOSMAN ST & LEFT INTO DAIRY MALL TAXI RANK.

- 7.1.1.7. Dairy Mall (Bosmam Str) (Origin), Pietersburg Industrial (Pietersburg) (Destination) -GPTSH(PMPTA)2701(1000L052083S10138202)FROM DAIRY MALL CENTRE TURN INTO BOSMAN STREET & RIGHT INTO SCHOEMAN STREET, TURN LEFT INTO N1 NORTH FREEWAY & PRCEED STRAIGHT, TURN LEFT INTO NABOOMSPRUIT, DRIVE THROUGH N1 TO MOKOPANE (POTGIETERSRUS). PASS MOKOPANE TOWN TO POLOKWANE ON N1 STILL. INTO GROBELAAR STREET, TURN LEFT INTO DAHL ST & RIGHT INTO EXCELSIOR ST, OFFLOAD & PROCEED ON THE SAME STREET, TURN RIGHT INTO PRESIDENT KRUGER ST TO THE RANK TO OFFLOAD. BACK ON THE SAME ROUTE TO PRETORIA & RIGHT INTO STORMVOEL RD (M8). LEFT INTO C.R. SWART HIGHWAY & TURN RIGHT INTO M5 SOUTPANBURG RD, PROCEED STRAIGHT INTO BLOED ST, TURN LEFT INTO ANDRIES ST & RJGHT INTO SCHEIDING ST, TURN RIGHT INTO BOSMAN ST & LEFT INTO THE DAIRY MALL CENTRE TAXI RANK. THE PURPOSE FOR DRIVING THROUGH THE STREETS IS TO OFFLOAD.
- 7.1.1.8. Dairy Mall (Bosmam Str) (Origin), Giyani Taxi Rank (Destination) -GPTSH(PMPTA)2715(1000L05001EP10141977)FROM DAIRY MALL CENTRE TURN INTO BOSMAN STREET & RIGHT INTO SCHOEMAN STREET, TURN LEFT INTO N1 NORTH FREEWAY & PRCEED STRAIGHT, TURN LEFT INTO NABOOMSPRUIT, DRIVE THROUGH N1 TO MOKOPANE (POTGIETERSRUS). PASS MOKOPANE TOWN TO POLOKWANE ON N1 STILL. INTO GROBELAAR STREET, TURN LEFT INTO R81 PROCEED STRAIGHT INTO THABAMOOPO, TURN RIGHT TO R36 & LEFT TO R81. STRAIGHT TO GIYANI TOWN TURN RIGHT INTO MAIN STREET RIGHT INTO THE GIYANI TAXI RANK. BACK ON THE SAME ROUTE TO PRETORIA & RIGHT INTO STORMVOEL RD (M8). LEFT INTO C.R. SWART HIGHWAY & TURN RIGHT INTO M5 SOUTPANBURG RD, PROCEED STRAIGHTINTO BLOED ST, TURN LEFT INTO ANDRIES ST & RJGHT INTO SCHEIDING ST, TURN RIGHT INTO BOSMAN ST & LEFT INTO THE DAIRY MALL CENTRE TAXI RANK. THE PURPOSE FOR DRIVING THROUGH THE STREETS IS TO OFFLOAD.
- 7.1.1.9. Dairy Mall (Bosmam Str) (Origin), Ladybrand (Ladybrand) (Destination) -
 - GPTSH(PMPTA)2716(1000L072012T10141978)BOSMAN (DAIRY MALL TAXI RANK)- FICKSBURG START AT DAIRY MALL CENTRE SITUATED ON C/O BOSMAN STREET AND JACOB MARE STREET. DRIVE INTO BOSMAN STREET TURN LEFT INTO JACOB MARE STREET THEN TURN LEFT AGAIN INTO R101 0 SCHUBART STREET. IT WILL AUTOMATICALLY TURN INTO R28 BEN SCHOEMAN HIGHWAY TURN LEFT INTO N3 AND TURN RIGHT INTO N12 AND TURN LEFT INTO R59 PROCEED STRAIGHT PASS VEREENIGING AND TURN LEFT INTO R716, TURN RIGHT INTO R82, THEN LEFT INTO R57 PASS HEILBRON TO PIETERSTEIN AND RIGHT INTO R707 PASS LENDLEY AND ARLINGTON INTO N5 AND RIGHT INTO R70 TO ROSENDAAL TAOWN RIGHT INTO R26 AND TURN LEFT INTO R706 AND TURN LEFT INTO R707 PASS STREET AND LEFT INTO FICKSBURG TAXI RANK. OFFLOAD AND LOADBACK ON THE SAME ROUTE BACK TO PRETORIA, ENTER THE TOWN WITH R101 POTGIETER STREET. TURN RIGHT INTO BOOM STREET TO THE EAST, TURN RIGHT INTO BLOED STREET. DRIVE INTO THE RANK TO OFFLOAD AND BACK INTO BLOED STREET TURN LEFT INTO ANDRIES STREET. TURN RIGHT INTO SCHEDING STREET THEN TURN RIGHT INTO BOSMAN STREET AND LEFT INTO ANDRIES STREET. TURN RIGHT INTO SCHEDING STREET THEN TURN RIGHT INTO BOSMAN STREET AND LEFT INTO THE TAXI RANK.

ALTERNATIVE ROUTE

FROM PETURS STEYN PROCEED ON R57 REITZ AND TURN RIGHT INTO R26 TO BETHLEHAEM THEN PROCEED THROUGH KLOOF ROAD TO R26 INTO FOURIESBURG. PASS FOURISBURG THROUGH R26 TO FICKSBURG. ALTERNATIVE:

START AT DAIRY MALL CENTER SITUATED ON BOSMAN STREET AND JACOB MARE STREET. DRIVE INTO BOSMAN STREET TURN LEFT INTO JACOB MARE STREET AND TURN LEFT AGAIN INTO R101 SCHUBART STREET.

IT WILL AUTOMATICALLY TURN INTO R28-BEN SCHOEMAN HIGH WAY THEN TURN LEFT INTO N3 AND TURN RIGHT INTO N12 AND TURN LEFT INTO R59 PROCEED STRAIGHT AND PASS VEREENIGING AND TURN LEFT INTO R716, TURN RIGHT INTO R82, THEN LEFT INTO R57 PASS HEILBRON TO PIETER STEIN AND RIGHT INTO R707 PASS LENDLEY AND ARLINGTON INTO N5 AND RIGHT INTO R70 TO ROSENDAAL TOWN AND TURN RIGHT INTO R26 AND TURN LEFT INTO EINDE STREET AND LEFT INTO FICKSBURG TAXI RANK. OFF LOAD AND LOAD BACK ON THE SAME ROUTE BACK TO PRETORIA, ENTER THE TOWN WITH THE R101 POTGIETER STREET. TURN RIGHT ON BOOM STREET TO THE EAST, TURN RIGHT INTO BLOED STREET. DRIVE INTO THE RANK TO OFF LOAD AND BACK TO BLOED STREET TURN LEFT INTO ANDRIES STREET. TURN RIGHT INTO SCHEINDING STREET THEN TURN RIGHT INTO BOSMAN STREET AND LEFT INTO THE RANK.

ALTERNATIVE:

FROM PETRUS STEYN PROCEED ONR57 REITZ AND TURN RIGHT INTO R26 TO BETHLEHEM THEN PROCEED THROUGH KLOOF ROAD TO R26 INTO FOURIESBURG. PASS FOURIESBURG THROUGH R26 TO FICKSBURG.

7.1.1.1 Dairy Mall (Bosmam Str) (Origin), GERMISTON STATION MAIN TAXI RANK (Destination) -GPTSH(PMPTA)2703(1000L01001N310141980)FROM DAIRY MALL CENTRE INTO BOSMAN ST TURN LEFT INTO JACOB MARE ST LEFT AGAIN INTO SCHUBART (R101). IT WILL AUTOMATICALLY TURN INTO BEN SCHOEMAN HIGHWAY (R28), OFF RAMP INTO N3 & OFFRAMP TO M2. TURN RIGHT INTO REFINERY RD TURN LEFT INTO

JACK ST & WILL PROCEED INTO PARK AVE & TURN RIGHT INTO RAILWAY ST & LEFT INTO GERMISTON TAXI RANK. RETURN BACK TO PRETORIA. INTO 1ST AVE TURN RIGHT INTO LELLPOIDT ST TURN LEFT INTO PARK PROCEED INTO JACK ST INTO M2 THEN INTO N3 NORTH. JOIN N1 NORHT INTO R28(BEN SCHOEMAN HIGHWAY) INTO R101 POTGIETER ST,

TURN RIGHT INTO BOOM ST INTO BLOED ST TURN LEFT INTO ANDRIES ST. TURN RIGHT INTO SCHEIDING ST THEN RIGHT INTO BOSMAN ST & LEFT INTO DAIRY MALL TAXI RANK.

7.1.1.1 Dairy Mall (Bosmam Str) (Origin), Bushbuckridge (Bushbuckridge Rural) (Destination) -

GPTSH(PMPTA)2712(1000L0820AMP10141974)FROM DAIRY MALL CENTRE TURN LEFT INTO BOSMAN STREET AND RIGHT INTO SCHOEMAN STREET, PROCEED STRAIGHT AND PASS THE FOLLOWING TOWNS BROKONSPRUIT, WITBANK, MIDDLEBURG, BELFAST, WATERVAL BOVEN, INTO NELSPRUIT THROUGH N4 AND TURN LEFT INTO GENERAL DAN PIENAAR(R40) AND TURN RIGHT INTO ANDREW STREET AND INTO HERSHAL STREET AND PROCEED INTO ANDREW STREET AND RIGHT INTO GENERAL DAN PIENAAR (R40) INTO WHITE RIVER PROCEED INTO KRUGER PARK STREET AND TURN RIGHT INTO THEO KLEINHANS STREET AND RIGHT INTO THE TAXI RANK. OFFLOAD AND BACK TO THEO KLEINHANS STREET (R538) PROCEED STRAIGHT INTO HAZYVIEW AND THE ROAD TURNS TO R40 AND PROCEED STRAIGHT WITH R40 PASS MARITI ON THE SAME ROUTE INTO BUSHBUCKRIDGE ON THAT ROUTE AND TURN LEFT INTO MAHIA TAXI RANK. PROCEED THROUGH R40 TO ACKON HOEK OFFLOAD AND LOAD BACK.

FROM BUSHBUCKRIDGE

INTO R40 VIA THE SAME ROUTE INTO WHITE RIVER TIL MIDDLEBURG TURN RIGHT TO FONTEIN ROAD. TURN LEFT INTO R555 AND OFFLOAD. TURN LEFT INTO KERK STREET AND PROCEED ON MIDDLEBURG ROAD R555 THEN INTO VOORTREKKER ROAD TURN RIGHT INTO MAIN STREET TURN RIGHT INTO EADIE STREET INTO THE TAXI RANK. BACK ON EADIE STREET AND PROCEED ON R555 INTO N4 TO THE WEST OF PRETORIA. OFFRAM ON R25 TO THE RIGHT. TURN LEFT INTO R104 –CHRUCH STREET AND OFFLOAD INSIDE THE TAXI RANK. PROCEED WITH R104 (CHURCH STREET) THEN TURN LEFT TO N4 INTO PRETORIUS STREET. TURN RIGHT INTO VAN DER WALT STREET OFFLOAD ON THE CORNER OF BLOED STREET AND TURN LEFT INTO BLOED STREET. TURN LEFT INTO SCHUBART STREET AND LEFT INTO JACOB MARE, RIGHT INTO DAIRY MALL TAXI RANK.

ALTERNATIVE ROUTE

FROM BUSHBUCKRIDGE ON R533 AND INTO GRASKOP AND ROCKY RAPID STREET OUT ON R533. TURN LEFT INTO R36 LYDENBURG WITH VILJOEN STREET BACK INTO R36 LYDENBURG WITH VILJOEN STREET BACK INTO R36 LYDENBURG WITH VILJOEN STREET BACK INTO R36 TURN RIGHT R540 TO DULLSTROOM AND ON THE SAME ROUTE TO BELFAST IN VOORTREKKER STREET AND TURN LEFT INTO VERMOOTER STREET (R33) AND RIGHT INTO N4.

- 7.1.1.1 Dairy Mall (Bosmam Str) (Origin), Lebowakgomo (Lepelle-Nkumpi Rural) (Destination) -GPTSH(PMPTA)2713(1000L052097V10141976)FROM DAIRY MALL CENTRE INTO BOSMAN ST TURN RIGHT INTO SCHOEMAN ST, TURN LEFT INTO N1 NORTH & PROCEED STRAIGHT TURN RIGHT R55 TO CONDRINGTON PASSING SETTLERS, TUINPLAAS, ROEDTAN, OFFLOAD ZEBIDIELA TAXI RANK. PROCEED TO LEBOWAKGOMO[ZONE F] TAXI RANK OFFLOAD & PROCEED TO[ZONEO A] TAXI RANK. BACK ON THE SAME ROUTE TO PRETORIA & RIGHT INTO STORMVOEL RD (M8). LEFT INTO C.R. SWART HIGHWAY & TURN RIGHT INTO M5 SOUTPANBURG RD, PROCEED STRAIGHTINTO BLOED ST, TURN LEFT INTO ANDRIES ST & RJGHT INTO SCHEIDING ST, TURN RIGHT INTO BOSMAN ST & LEFT INTO THE DAIRY MALL CENTRE TAXI RANK. THE PURPOSE FOR DRIVING THROUGH THE STREETS IS TO OFFLOAD.
- 7.1.1.1 Dairy Mall (Bosmam Str) (Origin), Kimberley Taxi Rank (Destination) -GPTSH(PMPTA)2710(1000L090011V10141972)FROM DAIRY MALL CENTRE INTO BOSMAN ST TURN LEFT INTO JACOB MARE ST LEFT AGAIN INTO SCHUBART (R101). IT WILL AUTOMATICALLY TURN INTO BEN SCHOEMAN HIGHWAY (R28), OFF RAMP INTO N14 TO THE WEST. INTO R28 PAARDEKRAAL DR. THEN TURN RIGHT INTO MAIN REEF ROAD TTHROUGH RANDFONTEIN TURN RIGHT INTO N12 PASSING THROUGH POTCHESTROOM,KLERKSDORP, WOLMARANSSTAD,BLOEMHOF,CHRISTIANA, WARRENTON INTO KIMBERLY USING THE EASIEST STREETS TO THE LONG DISTANCE TAXI RANK. BACK ON THE SAME ROUTE TO PRETORIA.
- 7.1.1.1 Dairy Mall (Bosmam Str) (Origin), Tzaneen (Tzaneen) (Destination) -GPTSH(PMPTA)2711(1000L05208Q010141973)FROM DAIRY MALL CENTRE TURN LEFT INTO BOSMAN STREET AND RIGHT INTO SCHOEMAN STREET, TURN LEFT INTO N1 TO MOKOPANE (POTGIETERSRUS), PASS MAKOPANE TOWN INTO POLOKWANE THROUHG N1, PROCEED INTO GROBLER STREET, PROCEED INTO R71, PROCEED INTO BOYNE, OFF LOAD AND PROCEED TO HANNEBURG OFFLOAD AND PROCEED INTO MAKGOBASKLOOF, PROCEEED STRAIGHT THROUGH R71 TO TZANEEN AND TURN LEFT INTO AGATTA STREET, TURN RIHGT INTO CLAUDE WEATLEY STREET, TURN RIHGT INTO PICK N' PAY PUSELA TAXI RANK, OFF LOAD AND RETURN BACK THE SAME UNTIL TURN RIHGT INTO M8 STORMVOEL ROAD PRETORIA, TURN LEFT INTO CR SWART HIGH WAY AND TURN RIHGT INTO M5 SOUTPANSBURG, PROCEED STRAIHGT INTO DR. SAVAGE STREET AND RIGHT INTO BLOED STREET, TURN LEFT INTO ANDRIES STREET AND TURN RIGHT INTO SCHEIDING STREET, TURN RIGHT INTO BOSMAN AND LEFT INTO BOSMAN TAXI RANK

ALTERNATIVE ROUTE

FROM DAIRY MALL CENTER TURN LEFT INTO BOSMAN STREET AND RIGHT INTO SCHOEMAN STREET, TURN LEFT INTO N1 NORTH FREE WAY AND PROCEED STRAIGHT, TURN LEFT INTO NABOOMSPRUIT, DRIVE THROUGH N1 TO MOKOPANE PREVIOUSLY CALLED POTGIETERSRUS. PASS MOKOPANE TOWN INTO POLOKWANE THROUGH N1 AND INTO GLOBERLAAR STREET, PROCEED STRAIGHT INTO R56, PROCEED STRAIGHT AND DROP OFF AT GA-SEKGOPO VILLAGE, PROCEED STRAIGHT INTO MOEKETSI VILLAGE, PROCEED STRAIGHT AND TURN LEFT INTO MODJADJI'S KRILL ROUTE, PROCEED AND TURN LEFT INTO GAKGAPANE VILLAGE, DROP OFF, RETURN TO MODJADJI'S KRAAL ROUTE AND PROCEED TO TURN LEFT INTO R526, PROCEED SOUTH WARDS INTO MODJADJI'S KLOOF, PROCEED STRAIGHT AND TURN LEFT INTO DANNIE JOUBERT STREET IN TZANEEN, TURN LEFT INTO AGATHA STREET PROCEED NORTHWARDS, AND TURN RIGHT INTO CLAUDE WHEATLEY STREET, AND TURN INTO PICK N PAY PUSELA TAXI RANK, OFF LOAD AND RETURN BACK THE SAME ROUTE TO PRETORIA AND TURN RIGHT INTO M8 STORMVOEL ROAD, LEFT INTO C.R SWART HIGH WAY AND TURN RIGHT INTO M5 SOUTPANSBURG, PROCEED STRAIGHT INTO DR. SCHEIDING STREET, AND RIGHT INTO BOSMAN STREET AND RIGHT INTO DR. SCHEIDING STREET, TURN RIGHT INTO BOSMAN TAXI RANK. THE PURPOSE OF DRIVING THROUGH THE ABOVE

7.1.1.1 Dairy Mall (Bosmam Str) (Origin), Vryburg (Vryburg) (Destination) -

GPTSH(PMPTA)2708(1000L062015Y10141969)START AT DAIRY MALL CENTRE SITUATED ON C/O BOSMAN STREET AND JACOB MARE STREET. DRIVE INTO BOSMAN STREET TURN LEFT INTO JACOB MARE STREET THEN TURN LEFT AGAIN INTO R101 SCHUBART STREET. IT WILL AUTOMATICALLY TURN INTO R28 – BEN SCHOEMAN HIGHWAY OFFRAMP TO JOIN N14 TO THE EASTERN DIRECTION TILL YOU TURN RIGHT ON N14 TO VENTERSDORPL PASS THE FOLLOWING TOWNS ON THE SAME ROUTE: COLIGNY, BESIESVLEI, SANNIESHOF, AND DELAREYVILLE. STILL ON THE SAME ROUTE UNTIL YOU REACH A T-JUNCTION TURN RIGHT INTO R34 INTO VRYBURG. TURN LEFT INTO MOLOPE ROAD THEN RIGHT INTO THE TAXI RANK. PASSENGERS MAY BE OFFLOADED ONT ROUTE AND NO PASSENGERS MAY BE LOADED ON THE ROUTE. LOAD AND RETURN ON THE SAME ROUTE BACK TO PRETORIA, ENTER THE TOWN WITH R101- POTGIETER STREET. TURN RIGHT ON BOOM STREET TO THE EAST, TURN RIGHT INTO BLOED STREET. DRIVE INTO THE RANK TO OFF-LOAD AND BACK INTO BLOED STREET TURN LEFT INTO ANDRIES STREET. TURN RIGHT INTO SCHEIDING STREET THEN TURN RIGHT INTO JACOB MARE STREET. BOSMAN STREET AND LEFT INTO THE RANK.

ALTERNATIVE ROUTE TO VRYBURG

START AT DAIRY MALL CENTRE SITUATED ON THE C/O BOSMAN STREET AND JACOB MARE STREET. DRIVE INTO BOSMAN STREET TURN LEFT ON R104-CHURCH STREET TO THE EAST. PROCEED STRAIGHT ON THE SAME ROUTE INTO R27. TURN LEFT INTO R560. TURN LEFT ON R24 INTO MAGALIES TURN RIGHT INTO P47-2 TO DERBY AND PROCEED STRAIGHT THROUGH P47-2 TO KOSTER. TURN LEFT INTO R52 TO LITCHENBURG. TURN LEFT INTO R505 AND RIGHT BACK TO R52 PROCEED TO BESIESVLEI. TURN RIGHT INTO N14 PASSING THE SANNIESHOF & DELAREYVILLE ON THAT ROUTE. STILL ON THE SAME ROUTE UNTIL YOU REACH A T-JUNCTION TURN RIGHT INTO R34 INTO VRYBURG. TURN LEFT INTO MOLOPE ROAD THEN RIGHT INTO THE TAXI RANK. LOAD AND RETURN ON THE SAME ROUTE BACK TO PRETORIA, ENTRE THE TOWN WITH R104 – CHURCH STREET TURN LEFT INTO DF MALAN DRIVE. TURN RIGHT ON BOOM STREET. DRIVE INTO DF MALAN DRIVE. TURN RIGHT INTO BLOED STREET. DRIVE INTO THE RANK TO OFF-LOAD AND BACK INTO BOOD STREET TURN LEFT INTO ANDRIES STREET. TURN RIGHT INTO RIGHT INTO RIGHT BOSMAN STREET AND LEFT INTO ANDRIES STREET. TURN RIGHT INTO RIGHT INTO RIGHT BOSMAN STREET AND LEFT INTO ANDRIES STREET. TURN RIGHT INTO RIGHT INTO RIGHT BOSMAN STREET AND LEFT INTO ANDRIES STREET. TURN RIGHT INTO RIGHT INTO RIGHT BOSMAN STREET AND LEFT INTO ANDRIES STREET. TURN RIGHT INTO RIGHT INTO RIGHT BOSMAN STREET AND LEFT INTO ANDRIES STREET. TURN RIGHT INTO RIGHT INTO RIGHT INTO RIGHT BOSMAN STREET AND LEFT INTO THE RANK.

7.1.1.1 Dairy Mall (Bosmam Str) (Origin), Fetakgomo Rural (Destination) -GPTSH(PMPTA)2709(1000L051005L10141971)BOSMAN (DAIRY MALL TAXI RANK) APPEL/GA-NKOANA FROM DAIRY MALL CENTRE INTO BOSMAN ST & RIGHT INTO SCHOEMAN ST, TURN LEFT TO N1 NORTH RIGHT TO ZAMBEZI DR LEFT TO MOLOTO RD (R573) PASS MOLOTO ,KWA-MHLANGA, KWAGGAFONTEIN,SIYABUSWA. PROCEED STRAIGHT THROUGH MARBLE HALL PROCEED INTO 1ST ST TURN RIGHT FICUSS ST PROCEED STRAIGHT ON THE GRAVEL ROAD TO APEL (GA-NKOANA) VILLAGE TAXI RANK. BACK ON THE SAME ROUTE TO PRETORIA & RIGHT INTO STORMVOEL RD (M8). LEFT INTO C.R. SWART HIGHWAY & TURN RIGHT INTO M5 SOUTPANBURG RD, PROCEED STRAIGHT INTO BLOED ST, TURN LEFT INTO ANDRIES ST & RJGHT INTO SCHEIDING ST, TURN RIGHT INTO BOSMAN ST & LEFT INTO THE DAIRY MALL CENTRE TAXI RANK. THE PURPOSE FOR DRIVING THROUGH THE STREETS IS TO OFFLOAD.

- 7.1.1.1 Dairy Mall (Bosmam Str) (Origin), BENONI STATION TAXI RANK (Destination) -GPTSH(PMPTA)2704(1000L01000P110141961)FROM DAIRY MALL CENTRE INTO BOSMAN ST TURN RIGHT INTO JACOB MARE ST RIGHT INTO ANDRIES ST TURN RIGHT INTO VAN BOESHOTENST AVE, PROCEED INTO R21 JAN SMUTS HIGHWAY. OFF RAMP INTO R25 THEN HIGH RD, GREAT NORTH RD BUNYANE ST, ST HARPUR AVE, LIVERPOOL ST LUTTON RD, INTO BENONI TAXI RANK. BACK TO PTA ON THE SAME ROUTE INTO V/D WALT ST INTO BLOED ST TURN LEFT INTO ANDRIES ST. TURN RIGHT INTO SCHEIDING ST THEN RIGHT INTO BOSMAN ST & LEFT INTO DAIRY MALL TAXI RANK.
- 7.1.1.1 Dairy Mall (Bosmam Str) (Origin), Ellisras (Ellisras) (Destination) -

GPTSH(PMPTA)2706(1000L05201KK10141968)FROM DAIRY MALL CENTRE INTO BOSMAN ST & RIGHT INTO SCHOEMAN ST, TURN LEFT TO N1 NORTH TURN LEFT INTO R33 INTO MODIMOLLE ON POTGIETER ST & PROCEED R33 TO VAALWATER PROCEED AGAIN ON R33 TO ELLISRUS TURN RIGHT INTO R517 LEFT INTO ELLISRUS LONG DIST TAXI RANK. BACK ON THE SAME ROUTE TO PRETORIA & RIGHT INTO STORMVOEL RD (M8). LEFT INTO C.R. SWART HIGHWAY & TURN RIGHT INTO M5 SOUTPANBURG RD, PROCEED STRAIGHT INTO BLOED ST, TURN LEFT INTO ANDRIES ST & RJGHT INTO SCHEIDING ST, TURN RIGHT INTO BOSMAN ST & LEFT INTO THE DAIRY MALL CENTRE TAXI RANK. THE PURPOSE FOR DRIVING THROUGH THE STREETS IS TO OFFLOAD.

1) AOGPGP0120852 7	2) GJ NGOBENI 6904285464084	, , ,	eirut, Mabopane, 0190 Mabopane gat Taxi Association
 4) not available 6) 	New OL	5) 1 x 15 (Seating) Gazette Number:	GPGTSHW816 (13 Dec 2016)

7.1.) Proposed List of Routes

7.1.1.) Minibus taxi-type service

7.1.1.1. Mabopane railway Station Taxi Rank(Brits) (Origin), Ga-Rankuwa NU (Brits Rural) (Destination) BRCNWMAWIKTA01(6000ZC6201FP00047255)
From Mabopane railway station taxi rank through Winterveld at Ipeleng,turn left into Mangope highway to Zone Morula
Sun,Hebron, Zone 16,Ramogodi,Zone 1 to George Mokhari hospital and back.

ALTERNATIVE 1

From Mabopane railway station taxi rank through Odi prison, Extention U,oDI hospital turn right into Hebron road, Zone 15, Garankuwa shopping complex, Sakkies road, Zone 2 to George Mokhari hospital and back.

ALTERNATIVE 2

From Mabopane railway station taxi rank through Soshanguve, M17 at George Mokhari hospital and back.

7.1.1.2. Mabopane railway Station Taxi Rank(Brits) (Origin), Mafikeng (Destination) -

BRCNWMAWIKTA07(6000ZC6100O)10054639)FROM MABOPANE RAILWAY STATION THROUGH M17, TURN LEFT INTO ROSSLYN ROAD AT GA RANKUWA T JUNCTION, TURN RIGHT INTO BRITS ROAD, TURN LEFT INTO HAARTEBEES ROAD TURN RIGHT INTO BAKWENA PLATINUM MINE HIGHWAY THROUGH RUSTERNBURG, SWARTRUGGENS, ZEERUST TO MAFIKENG TAXI RANK AND BACK. ALTERNATIVE ROUTE

FROM MABOPANE RAILWAY STATION TRHOUGH M17 TURN LEFT INTO ROSSLYN ROAD AT GA-RANKUWA T JUNCTION,TURN RIGHT INTO BRITS ROAD,HARTEBEES ROAD,BAKWENA PLATINUM HIGHWAY,TURN LEFT INTO OLD RUSTERNBURG ROAD,REX ROADD,TURN LEFT INTO DERBY ROAD,RIGHT INTO KOSTER ROAD THROUGH LICHTERNBURG,ROOIGROND TO MAFIKENG TAXI RANK AND BACK.

- 7.1.1.3. Mabopane railway Station Taxi Rank(Brits) (Origin), Rosslyn(Main Rank) (Piet Pretorius) (Destination) -BRCNWMAWIKTA05(6000ZC1000MV10047306)From Mabopane Railway Station taxi rank through M17,turn left into Rosslyn road, to Rosslyn taxi rank and back.
- 7.1.1.4. Mabopane railway Station Taxi Rank(Brits) (Origin), Klipgat (Brits Rural) (Destination) -BRCNWMAWIKTA03(6000ZC62062N00047261)From Mabopane railway station taxi rank through Odi prison to Klipgat and back.
 - **ALTERNATIVE**

From Mabopane railway station taxi rank through Ipeleng Multipurpose Centre, Morula Sun turn right to Odi hospital to Klipgat and back.

7.1.1.5. Mabopane railway Station Taxi Rank(Brits) (Origin), Winterveld (Destination) -BRCNEMAWIKTA02(6000ZC1100MW10047258)From Mabopane Railway Station Taxi Rank through Makgatho,Flats,Nkuna,Checkers to Makaunyane and back.

ALTERNATIVE 1

From Mabopane railway taxi rank through Manamelong School, Pinkies, Seloane, Mabitsela, Phalama, slovo and back.

ALTERNATIVE 2

From Mabopane ailway station taxi rank through Jakalas, Maloka, Nonyane and back

ALTERNATIVE 3

From Mabopane railway taxi rank through Cosmos,Boekenhout office,turn right at Anglican church straight toWinterveldt,Beirut,Slovo,Lebanon,Block U through Malatlheng to Terminus and back.

7.1.1.6. Mabopane railway Station Taxi Rank(Brits) (Origin), Brits Taxi Rank (Destination) -BRCNWMAWIKTA06(6000ZC6000Z800047428)From Mabopane Railway Station taxi rank through M17 Turn left into Rosslyn road turn right into Brits road to Brits taxi Rank.

ALTERNATIVE ROUTE

From Mabopane Railway station through Morula Sun, Hebron, Ga Rankuwa, through Zone 16, Ramogodi turn right into Brits road to Brits Taxi rank and back.

7.1.1.7. Mabopane railway Station Taxi Rank(Brits) (Origin), Bloed Street Taxi Rank(Pretoria) (Destination) -BRCNWMAWIKTA08(6000ZC10010010047802)From various parts of Winterveldt and Mabopane through Sun Valley,M17 into Ruth First into R80 Mabopane Highway, join Wellem street, Claremont street to Moot street, DF Malan street, Schubart street,Vermeulen street,DU Toit street,Beatrix street,Bloed street to Bloed street taxi rank and back. ALTENATIVE 1

From Mabopane to Pretoria through Sun valley,M17 into Ruth First join Bremmer street into Wellem street connecting Claremont street to Moot street,DF Malan street into Bloed street to Bloed street taxi rank and back. ALTERNATIVE 2

From Mabopane through Onderstepoort, Pretoria North into DF Malan, Boom street, Andries street, Du Toit street into Bloed street taxi rank.

ALTERNATIVE 3

From Mabopane through Onderstepoort into DF Malan, Boom street, PAUL kruger street, Andries street, Du Toit street into Bloed street taxi rank and back.

ALTERNATIVE 4

Mabopane railway station taxi rank through M17, Ruth First turn right into Mabopane highway,turn left into N4 through N1 turn left into Atterbury turn left Menlyn Shopping Centre.

From Mabopane railway station rank through Sun Valley,M17,Ruth First turn right to Mabopane Highway, turn left into Witbank highway N4,N1,turn into Lyn East turn off into Stormvoel street,Denneboon railway station to Mamelodi and back.

1) AOGPGP0120852 2) GJ NGOBENI 6904285464084 8	 82 Beirut, 82 Beirut, Mabopane, 0190 Mabopane Winterveldt Klipgat Taxi Association
4) not available New OL	5) 1 x 15 (Seating)
6)	Gazette Number: GPGTSHW816 (13 Dec 2016)

7.1.) Proposed List of Routes

7.1.1.) Minibus taxi-type service

7.1.1.1. Mabopane railway Station Taxi Rank(Brits) (Origin), Bloed Street Taxi Rank(Pretoria) (Destination) BRCNWMAWIKTA08(6000ZC10010010047802)From various parts of Winterveldt and Mabopane through Sun
Valley,M17 into Ruth First into R80 Mabopane Highway, join Wellem street, Claremont street to Moot street, DF Malan
street, Schubart street,Vermeulen street,DU Toit street,Beatrix street,Bloed street to Bloed street taxi rank and back.
ALTENATIVE 1
From Mabopane to Pretoria through Sun valley,M17 into Ruth First join Bremmer street into Wellem street connecting
Claremont street to Moot street,DF Malan street into Bloed street to Bloed street taxi rank and back.
ALTENATIVE 2

From Mabopane through Onderstepoort, Pretoria North into DF Malan, Boom street, Andries street, Du Toit street into Bloed street to Bloed street taxi rank.

ALTERNATIVE 3

From Mabopane through Onderstepoort into DF Malan, Boom street, PAUL kruger street, Andries street, Du Toit street into Bloed street taxi rank and back.

ALTERNATIVE 4

Mabopane railway station taxi rank through M17, Ruth First turn right into Mabopane highway,turn left into N4 through N1 turn left into Atterbury turn left Menlyn Shopping Centre.

From Mabopane railway station rank through Sun Valley,M17,Ruth First turn right to Mabopane Highway, turn left into Witbank highway N4,N1,turn into Lyn East turn off into Stormvoel street,Denneboon railway station to Mamelodi and back.

7.1.1.2. Mabopane railway Station Taxi Rank(Brits) (Origin), Brits Taxi Rank (Destination) -

BRCNWMAWIKTA06(6000ZC6000Z800047428)From Mabopane Railway Station taxi rank through M17 Turn left into Rosslyn road turn right into Brits road to Brits taxi Rank.

ALTERNATIVE ROUTE

From Mabopane Railway station through Morula Sun, Hebron, Ga Rankuwa, through Zone 16, Ramogodi turn right into Brits road to Brits Taxi rank and back.

7.1.1.3. Mabopane railway Station Taxi Rank(Brits) (Origin), Klipgat (Brits Rural) (Destination) -

BRCNWMAWIKTA03(6000ZC62062N00047261)From Mabopane railway station taxi rank through Odi prison to Klipgat and back.

ALTERNATIVE

From Mabopane railway station taxi rank through Ipeleng Multipurpose Centre, Morula Sun turn right to Odi hospital to Klipgat and back.

7.1.1.4. Mabopane railway Station Taxi Rank(Brits) (Origin), Winterveld (Destination) -BRCNEMAWIKTA02(6000ZC1100MW10047258)From Mabopane Railway Station Taxi Rank through Makgatho,Flats,Nkuna,Checkers to Makaunyane and back.

ALTERNATIVE 1

From Mabopane railway taxi rank through Manamelong School, Pinkies, Seloane, Mabitsela, Phalama, slovo and back.

ALTERNATIVE 2

From Mabopane ailway station taxi rank through Jakalas, Maloka, Nonyane and back

ALTERNATIVE 3

From Mabopane railway taxi rank through Cosmos,Boekenhout office,turn right at Anglican church straight toWinterveldt,Beirut,Slovo,Lebanon,Block U through Malatlheng to Terminus and back.

 7.1.1.5. Mabopane railway Station Taxi Rank(Brits) (Origin), Ga-Rankuwa NU (Brits Rural) (Destination) -BRCNWMAWIKTA01(6000ZC6201FP00047255)
 From Mabopane railway station taxi rank through Winterveld at Ipeleng,turn left into Mangope highway to Zone Morula Sun,Hebron, Zone 16,Ramogodi,Zone 1 to George Mokhari hospital and back.

ALTERNATIVE 1

From Mabopane railway station taxi rank through Odi prison, Extention U,oDI hospital turn right into Hebron road, Zone 15, Garankuwa shopping complex, Sakkies road, Zone 2 to George Mokhari hospital and back.

ALTERNATIVE 2

From Mabopane railway station taxi rank through Soshanguve, M17 at George Mokhari hospital and back.

- 7.1.1.6. Mabopane railway Station Taxi Rank(Brits) (Origin), Rosslyn(Main Rank) (Piet Pretorius) (Destination) -BRCNWMAWIKTA05(6000ZC1000MV10047306)From Mabopane Railway Station taxi rank through M17,turn left into Rosslyn road, to Rosslyn taxi rank and back.
- 7.1.1.7. Mabopane railway Station Taxi Rank(Brits) (Origin), Mafikeng (Destination) -

BRCNWMAWIKTA07(6000ZC6100O)10054639)FROM MABOPANE RAILWAY STATION THROUGH M17, TURN LEFT INTO ROSSLYN ROAD AT GA RANKUWA T JUNCTION, TURN RIGHT INTO BRITS ROAD, TURN LEFT INTO HAARTEBEES ROAD TURN RIGHT INTO BAKWENA PLATINUM MINE HIGHWAY THROUGH RUSTERNBURG, SWARTRUGGENS, ZEERUST TO MAFIKENG TAXI RANK AND BACK. ALTERNATIVE ROUTE

FROM MABOPANE RAILWAY STATION TRHOUGH M17 TURN LEFT INTO ROSSLYN ROAD AT GA-RANKUWA T JUNCTION,TURN RIGHT INTO BRITS ROAD,HARTEBEES ROAD,BAKWENA PLATINUM HIGHWAY,TURN LEFT INTO OLD RUSTERNBURG ROAD,REX ROADD,TURN LEFT INTO DERBY ROAD,RIGHT INTO KOSTER ROAD THROUGH LICHTERNBURG,ROOIGROND TO MAFIKENG TAXI RANK AND BACK.

1) AOGPGP0120852 2) GJ NGOBENI 6904285464084	 82 Beirut, 82 Beirut, Mabopane, 0190 Mabopane
9	Winterveldt Klipgat Taxi Association
4) not available New OL6)	5) 1 x 15 (Seating) Gazette Number: GPGTSHW816 (13 Dec 2016)

7.1.) Proposed List of Routes

7.1.1.) Minibus taxi-type service

7.1.1.1. Mabopane railway Station Taxi Rank(Brits) (Origin), Rosslyn(Main Rank) (Piet Pretorius) (Destination) -BRCNWMAWIKTA05(6000ZC1000MV10047306)From Mabopane Railway Station taxi rank through M17,turn left into Rosslyn road, to Rosslyn taxi rank and back.

7.1.1.2. Mabopane railway Station Taxi Rank(Brits) (Origin), Ga-Rankuwa NU (Brits Rural) (Destination) -BRCNWMAWIKTA01(6000ZC6201FP00047255) From Mabopane railway station taxi rank through Winterveld at Ipeleng,turn left into Mangope highway to Zone Morula Sun,Hebron, Zone 16,Ramogodi,Zone 1 to George Mokhari hospital and back.

ALTERNATIVE 1

From Mabopane railway station taxi rank through Odi prison,Extention U,oDI hospital turn right into Hebron road, Zone 15,Garankuwa shopping complex, Sakkies road, Zone 2 to George Mokhari hospital and back.

ALTERNATIVE 2

From Mabopane railway station taxi rank through Soshanguve, M17 at George Mokhari hospital and back.

7.1.1.3. Mabopane railway Station Taxi Rank(Brits) (Origin), Mafikeng (Destination) -BRCNWMAWIKTA07(6000ZC61000I10054639)FROM MABOPANE RAILWAY STATION THROUGH M17, TURN LEFT INTO ROSSLYN ROAD AT GA RANKUWA T JUNCTION, TURN RIGHT INTO BRITS ROAD, TURN LEFT INTO

HAARTEBEES ROAD TURN RIGHT INTO BAKWENA PLATINUM MINE HIGHWAY THROUGH RUSTERNBURG, SWARTRUGGENS, ZEERUST TO MAFIKENG TAXI RANK AND BACK. ALTERNATIVE ROUTE

FROM MABOPANE RAILWAY STATION TRHOUGH M17 TURN LEFT INTO ROSSLYN ROAD AT GA-RANKUWA T JUNCTION,TURN RIGHT INTO BRITS ROAD,HARTEBEES ROAD,BAKWENA PLATINUM HIGHWAY,TURN LEFT INTO OLD RUSTERNBURG ROAD,REX ROADD,TURN LEFT INTO DERBY ROAD,RIGHT INTO KOSTER ROAD THROUGH LICHTERNBURG,ROOIGROND TO MAFIKENG TAXI RANK AND BACK.

- 7.1.1.4. Mabopane railway Station Taxi Rank(Brits) (Origin), Klipgat (Brits Rural) (Destination) -BRCNWMAWIKTA03(6000ZC62062N00047261)From Mabopane railway station taxi rank through Odi prison to Klipgat and back.
 - ALTERNATIVE

From Mabopane railway station taxi rank through Ipeleng Multipurpose Centre, Morula Sun turn right to Odi hospital to Klipgat and back.

7.1.1.5. Mabopane railway Station Taxi Rank(Brits) (Origin), Winterveld (Destination) -BRCNEMAWIKTA02(6000ZC1100MW10047258)From Mabopane Railway Station Taxi Rank through Makgatho,Flats,Nkuna,Checkers to Makaunyane and back.

ALTERNATIVE 1

From Mabopane railway taxi rank through Manamelong School, Pinkies, Seloane, Mabitsela, Phalama, slovo and back.

ALTERNATIVE 2

From Mabopane ailway station taxi rank through Jakalas, Maloka, Nonyane and back

ALTERNATIVE 3

From Mabopane railway taxi rank through Cosmos,Boekenhout office,turn right at Anglican church straight toWinterveldt,Beirut,Slovo,Lebanon,Block U through Malatlheng to Terminus and back.

7.1.1.6. Mabopane railway Station Taxi Rank(Brits) (Origin), Brits Taxi Rank (Destination) -BRCNWMAWIKTA06(6000ZC6000Z800047428)From Mabopane Railway Station taxi rank through M17 Turn left into Rosslyn road turn right into Brits road to Brits taxi Rank.

ALTERNATIVE ROUTE

From Mabopane Railway station through Morula Sun, Hebron, Ga Rankuwa, through Zone 16, Ramogodi turn right into Brits road to Brits Taxi rank and back.

7.1.1.7. Mabopane railway Station Taxi Rank(Brits) (Origin), Bloed Street Taxi Rank(Pretoria) (Destination) -BRCNWMAWIKTA08(6000ZC10010010047802)From various parts of Winterveldt and Mabopane through Sun Valley,M17 into Ruth First into R80 Mabopane Highway, join Wellem street ,Claremont street to Moot street, DF Malan street, Schubart street,Vermeulen street,DU Toit street,Beatrix street,Bloed street to Bloed street taxi rank and back. ALTENATIVE 1

From Mabopane to Pretoria through Sun valley,M17 into Ruth First join Bremmer street into Wellem street connecting Claremont street to Moot street,DF Malan street into Bloed street to Bloed street taxi rank and back. ALTERNATIVE 2

From Mabopane through Onderstepoort, Pretoria North into DF Malan, Boom street, Andries street, Du Toit street into Bloed street taxi rank.

ALTERNATIVE 3

From Mabopane through Onderstepoort into DF Malan,Boom street,PAUL kruger street,Andries street,Du Toit street into Bloed street to Bloed street taxi rank and back. ALTERNATIVE 4

Mabopane railway station taxi rank through M17, Ruth First turn right into Mabopane highway, turn left into N4 through N1 turn left into Atterbury turn left Menlyn Shopping Centre.

From Mabopane railway station rank through Sun Valley,M17,Ruth First turn right to Mabopane Highway, turn left into Witbank highway N4,N1,turn into Lyn East turn off into Stormvoel street,Denneboon railway station to Mamelodi and back.

1) AOGPGP0120853 2) GJ NGOBENI 6904285464084

0

4) not available New OL

6)

- 3) 82 Beirut, 82 Beirut, Mabopane, 0190 Mabopane Winterveldt Klipgat Taxi Association
 5) 1 x 15 (Seating)
- Gazette Number: GPGTSHW816 (13 Dec 2016)

7.1.) Proposed List of Routes

7.1.1.) Minibus taxi-type service

7.1.1.1. Mabopane railway Station Taxi Rank(Brits) (Origin), Bloed Street Taxi Rank(Pretoria) (Destination) -BRCNWMAWIKTA08(6000ZC10010010047802)From various parts of Winterveldt and Mabopane through Sun Valley,M17 into Ruth First into R80 Mabopane Highway, join Wellem street ,Claremont street to Moot street, DF Malan

street, Schubart street,Vermeulen street,DU Toit street,Beatrix street,Bloed street to Bloed street taxi rank and back. ALTENATIVE 1

From Mabopane to Pretoria through Sun valley,M17 into Ruth First join Bremmer street into Wellem street connecting Claremont street to Moot street,DF Malan street into Bloed street to Bloed street taxi rank and back. ALTERNATIVE 2

From Mabopane through Onderstepoort, Pretoria North into DF Malan, Boom street, Andries street, Du Toit street into Bloed street to Bloed street taxi rank.

ALTERNATIVE 3

From Mabopane through Onderstepoort into DF Malan, Boom street, PAUL kruger street, Andries street, Du Toit street into Bloed street taxi rank and back.

ALTERNATIVE 4

Mabopane railway station taxi rank through M17, Ruth First turn right into Mabopane highway,turn left into N4 through N1 turn left into Atterbury turn left Menlyn Shopping Centre.

From Mabopane railway station rank through Sun Valley,M17,Ruth First turn right to Mabopane Highway, turn left into Witbank highway N4,N1,turn into Lyn East turn off into Stormvoel street,Denneboon railway station to Mamelodi and back.

7.1.1.2. Mabopane railway Station Taxi Rank(Brits) (Origin), Brits Taxi Rank (Destination) -BRCNWMAWIKTA06(6000ZC6000Z800047428)From Mabopane Railway Station taxi rank through M17 Turn left into Rosslyn road turn right into Brits road to Brits taxi Rank.

ALTERNATIVE ROUTE

From Mabopane Railway station through Morula Sun, Hebron, Ga Rankuwa, through Zone 16, Ramogodi turn right into Brits road to Brits Taxi rank and back.

7.1.1.3. Mabopane railway Station Taxi Rank(Brits) (Origin), Winterveld (Destination) -BRCNEMAWIKTA02(6000ZC1100MW10047258)From Mabopane Railway Station Taxi Rank through Makgatho,Flats,Nkuna,Checkers to Makaunyane and back.

ALTERNATIVE 1

From Mabopane railway taxi rank through Manamelong School, Pinkies, Seloane, Mabitsela, Phalama, slovo and back.

ALTERNATIVE 2

From Mabopane ailway station taxi rank through Jakalas, Maloka, Nonyane and back

ALTERNATIVE 3

From Mabopane railway taxi rank through Cosmos,Boekenhout office,turn right at Anglican church straight toWinterveldt,Beirut,Slovo,Lebanon,Block U through Malatlheng to Terminus and back.

7.1.1.4. Mabopane railway Station Taxi Rank(Brits) (Origin), Klipgat (Brits Rural) (Destination) -BRCNWMAWIKTA03(6000ZC62062N00047261)From Mabopane railway station taxi rank through Odi prison to Klipgat and back.

ALTERNATIVE

From Mabopane railway station taxi rank through Ipeleng Multipurpose Centre, Morula Sun turn right to Odi hospital to Klipgat and back.

7.1.1.5. Mabopane railway Station Taxi Rank(Brits) (Origin), Mafikeng (Destination) -

BRCNWMAWIKTA07(6000ZC6100OI10054639)FROM MABOPANE RAILWAY STATION THROUGH M17, TURN LEFT INTO ROSSLYN ROAD AT GA RANKUWA T JUNCTION,TURN RIGHT INTO BRITS ROAD,TURN LEFT INTO HAARTEBEES ROAD TURN RIGHT INTO BAKWENA PLATINUM MINE HIGHWAY THROUGH RUSTERNBURG, SWARTRUGGENS, ZEERUST TO MAFIKENG TAXI RANK AND BACK. ALTERNATIVE ROUTE

FROM MABOPANE RAILWAY STATION TRHOUGH M17 TURN LEFT INTO ROSSLYN ROAD AT GA-RANKUWA T JUNCTION,TURN RIGHT INTO BRITS ROAD,HARTEBEES ROAD,BAKWENA PLATINUM HIGHWAY,TURN LEFT INTO OLD RUSTERNBURG ROAD,REX ROADD,TURN LEFT INTO DERBY ROAD,RIGHT INTO KOSTER ROAD THROUGH LICHTERNBURG,ROOIGROND TO MAFIKENG TAXI RANK AND BACK.

 7.1.1.6. Mabopane railway Station Taxi Rank(Brits) (Origin), Ga-Rankuwa NU (Brits Rural) (Destination) -BRCNWMAWIKTA01(6000ZC6201FP00047255)
 From Mabopane railway station taxi rank through Winterveld at Ipeleng,turn left into Mangope highway to Zone Morula Sun,Hebron, Zone 16,Ramogodi,Zone 1 to George Mokhari hospital and back.

ALTERNATIVE 1

From Mabopane railway station taxi rank through Odi prison, Extention U,oDI hospital turn right into Hebron road, Zone 15, Garankuwa shopping complex, Sakkies road, Zone 2 to George Mokhari hospital and back.

ALTERNATIVE 2

From Mabopane railway station taxi rank through Soshanguve, M17 at George Mokhari hospital and back.

1) AOGPGP0120853 2) GJ NGOBENI 6904285464084 3) 82 Beirut, 82 Beirut, Mabopane, 0190 Mabopane 2 Winterveldt Klipgat Taxi Association 4) not available New OL 5) 1 x 15 (Seating) Gazette Number: GPGTSHW816 (13 Dec 2016) 6) 7.1.) Proposed List of Routes 7.1.1.) Minibus taxi-type service 7.1.1.1. Mabopane railway Station Taxi Rank(Brits) (Origin), Ga-Rankuwa NU (Brits Rural) (Destination) -BRCNWMAWIKTA01(6000ZC6201FP00047255) From Mabopane railway station taxi rank through Winterveld at Ipeleng turn left into Mangope highway to Zone Morula Sun, Hebron, Zone 16, Ramogodi, Zone 1 to George Mokhari hospital and back. ALTERNATIVE 1 From Mabopane railway station taxi rank through Odi prison, Extention U,oDI hospital turn right into Hebron road, Zone 15,Garankuwa shopping complex, Sakkies road, Zone 2 to George Mokhari hospital and back. **ALTERNATIVE 2** From Mabopane railway station taxi rank through Soshanguve, M17 at George Mokhari hospital and back. 7.1.1.2. Mabopane railway Station Taxi Rank(Brits) (Origin), Mafikeng (Destination) -BRCNWMAWIKTA07(6000ZC61000I10054639)FROM MABOPANE RAILWAY STATION THROUGH M17, TURN LEFT INTO ROSSLYN ROAD AT GA RANKUWA T JUNCTION, TURN RIGHT INTO BRITS ROAD, TURN LEFT INTO HAARTEBEES ROAD TURN RIGHT INTO BAKWENA PLATINUM MINE HIGHWAY THROUGH RUSTERNBURG, SWARTRUGGENS, ZEERUST TO MAFIKENG TAXI RANK AND BACK. ALTERNATIVE ROUTE FROM MABOPANE RAILWAY STATION TRHOUGH M17 TURN LEFT INTO ROSSLYN ROAD AT GA-RANKUWA T JUNCTION, TURN RIGHT INTO BRITS ROAD, HARTEBEES ROAD, BAKWENA PLATINUM HIGHWAY, TURN LEFT INTO OLD RUSTERNBURG ROAD, REX ROADD, TURN LEFT INTO DERBY ROAD, RIGHT INTO KOSTER ROAD THROUGH LICHTERNBURG, ROOIGROND TO MAFIKENG TAXI RANK AND BACK. 7.1.1.3. Mabopane railway Station Taxi Rank(Brits) (Origin), Rosslyn(Main Rank) (Piet Pretorius) (Destination) -BRCNWMAWIKTA05(6000ZC1000MV10047306)From Mabopane Railway Station taxi rank through M17,turn left into Rosslyn road, to Rosslyn taxi rank and back. 7.1.1.4. Mabopane railway Station Taxi Rank(Brits) (Origin), Klipgat (Brits Rural) (Destination) -BRCNWMAWIKTA03(6000ZC62062N00047261)From Mabopane railway station taxi rank through Odi prison to Klipgat and back. **ALTERNATIVE** From Mabopane railway station taxi rank through Ipeleng Multipurpose Centre, Morula Sun turn right to Odi hospital to Klipgat and back. 7.1.1.5. Mabopane railway Station Taxi Rank(Brits) (Origin), Winterveld (Destination) -BRCNEMAWIKTA02(6000ZC1100MW10047258)From Mabopane Railway Station Taxi Rank through Makgatho, Flats, Nkuna, Checkers to Makaunyane and back. **ALTERNATIVE 1** From Mabopane railway taxi rank through Manamelong School, Pinkies, Seloane, Mabitsela, Phalama, slovo and back. **ALTERNATIVE 2** From Mabopane ailway station taxi rank through Jakalas, Maloka, Nonyane and back **ALTERNATIVE 3** From Mabopane railway taxi rank through Cosmos, Boekenhout office, turn right at Anglican church straight toWinterveldt,Beirut,Slovo,Lebanon,Block U through Malatlheng to Terminus and back. 7.1.1.6. Mabopane railway Station Taxi Rank(Brits) (Origin), Brits Taxi Rank (Destination) -BRCNWMAWIKTA06(6000ZC6000Z800047428)From Mabopane Railway Station taxi rank through M17 Turn left into Rosslyn road turn right into Brits road to Brits taxi Rank. ALTERNATIVE ROUTE From Mabopane Railway station through Morula Sun, Hebron, Ga Rankuwa, through Zone 16, Ramogodi turn right into Brits road to Brits Taxi rank and back. 7.1.1.7. Mabopane railway Station Taxi Rank(Brits) (Origin), Bloed Street Taxi Rank(Pretoria) (Destination) -BRCNWMAWIKTA08(6000ZC10010010047802)From various parts of Winterveldt and Mabopane through Sun Valley,M17 into Ruth First into R80 Mabopane Highway, join Wellem street ,Claremont street to Moot street, DF Malan street, Schubart street, Vermeulen street, DU Toit street, Beatrix street, Bloed street to Bloed street taxi rank and back.

ALTENATIVE 1

From Mabopane to Pretoria through Sun valley,M17 into Ruth First join Bremmer street into Wellem street connecting Claremont street to Moot street,DF Malan street into Bloed street to Bloed street taxi rank and back. ALTERNATIVE 2

From Mabopane through Onderstepoort, Pretoria North into DF Malan, Boom street, Andries street, Du Toit street into Bloed street taxi rank.

ALTERNATIVE 3

From Mabopane through Onderstepoort into DF Malan, Boom street, PAUL kruger street, Andries street, Du Toit street into Bloed street to Bloed street taxi rank and back.

ALTERNATIVE 4

Mabopane railway station taxi rank through M17, Ruth First turn right into Mabopane highway,turn left into N4 through N1 turn left into Atterbury turn left Menlyn Shopping Centre.

From Mabopane railway station rank through Sun Valley,M17,Ruth First turn right to Mabopane Highway, turn left into Witbank highway N4,N1,turn into Lyn East turn off into Stormvoel street,Denneboon railway station to Mamelodi and back.

1) AOGPGP0120853 2) CC LINDOKUHLE TAXI SERVICE		3) 2203 BLOCK F, SOSHANGUVE, TSHWANE, 0152
6	1998/036431/23	Pretoria Mabopane Pietersburg Taxi Association
not available	New OL	5) 1 x 21 (Seating)
6)		Gazette Number: GPGTSHW816 (13 Dec 2016)

7.1.) Proposed List of Routes

7.1.1.) Minibus taxi-type service

- 7.1.1.1. Dairy Mall (Bosmam Str) (Origin), Pietersburg Industrial (Pietersburg) (Destination) -
- GPTSH(PMPTA)2701(1000L052083S10138202)FROM DAIRY MALL CENTRE TURN INTO BOSMAN STREET & RIGHT INTO SCHOEMAN STREET, TURN LEFT INTO N1 NORTH FREEWAY & PRCEED STRAIGHT, TURN LEFT INTO NABOOMSPRUIT, DRIVE THROUGH N1 TO MOKOPANE (POTGIETERSRUS). PASS MOKOPANE TOWN TO POLOKWANE ON N1 STILL. INTO GROBELAAR STREET, TURN LEFT INTO DAHL ST & RIGHT INTO EXCELSIOR ST, OFFLOAD & PROCEED ON THE SAME STREET, TURN RIGHT INTO PRESIDENT KRUGER ST TO THE RANK TO OFFLOAD. BACK ON THE SAME ROUTE TO PRETORIA & RIGHT INTO STORMVOEL RD (M8). LEFT INTO C.R. SWART HIGHWAY & TURN RIGHT INTO M5 SOUTPANBURG RD, PROCEED STRAIGHT INTO BLOED ST, TURN LEFT INTO ANDRIES ST & RJGHT INTO SCHEIDING ST, TURN RIGHT INTO BOSMAN ST & LEFT INTO THE DAIRY MALL CENTRE TAXI RANK. THE PURPOSE FOR DRIVING THROUGH THE STREETS IS TO OFFLOAD.
- 7.1.1.2. BOSMAN STREET/ DAIRY MALL TAXI RANK (Origin), Komatipoort (Komatiepoort) (Destination) -GPTSH(PMPTA)2723(1001XR8201E110141488)BOSMAN (DAIRY MALL TAXI RANK) - KOMATIPOORT KOMATIPOORTFROM DAIRY MALL CENTRE TURN LEFT INTO BOSMAN STREET AND RIGHT INTO SCHOEMAN STREET, PROCEED STRAIGHT INTO N4 PASS THE FOLLOWING TOWNS BROKONSPRUIT, WITBANK, MIDDLEBURG, BELFAST, WATERVAL BOVEN, NELSPRUIT, KWANYAMAZANE, MATSULU, MALELANE & HECTORSPRUIT INTO KOMATIPOORT TURN LEFT INTO THE TAXI RANK. RETURN TO PRETORIA ON THE SAME ROUTE.
- 7.1.1.3. BOSMAN STREET/ DAIRY MALL TAXI RANK (Origin), DAVEYTON MAIN TAXI RANK (Destination) -GPTSH(PMPTA)2909(1001XR1001K010141489)BOSMAN (DAIRY MALL TAXI RANK)DAVEYTON START AT DAIRY MALL CENTRE SITUATED ON C/O BOSMAN STREET AND JACOB MARE STREET. DRIVE INTO BOSMAN STREET TURN RIGHT INTO JACOB MARE STREET THEN TURN RIGHT AGAIN INTO ANDRIES STREET. TURN RIGHT INTO VAN BOESHOTEN AVENUE, PROCEED INTO R21 (JAN SMUTS HIGHWAY). OFF-RAMP INTO R23 (OLIFANTSFORNTEIN ROAD), TURN INTO ELMA STREET, BIRCH ROAD, M32 ZESFONTEIN ROAD, PRETORIA ROAD, GERDENHUIS ROAD, KERK STREET, LURIE ROAD, TUNTON ROAD, EISLEN STREET INTO DAVEYTON TAXI RANK. BACK TO PRETORIA ON THE SAME ROUTE INTO V/D WALT ST INTO BLOED ST TURN LEFT INTO ANDRIES ST. TURN RIGHT INTO SCHEIDING ST THEN RIGHT INTO BOSMAN ST & LEFT INTO DAIRY MALL TAXI RANK.
- 7.1.1.4. MABOPANE STATION MAIN TAXI RANK (Origin), Rustenburg Taxi Rank(Rustenburg) (Destination) -GPTSH(PMPTA)2722(1001T96000YJ10141490)FROM MABOPANE STATION INTO M17 TURN LEFT INTO HOSPITAL ROAD THEN RIGHT INTO R566. TURN LEFT INTO R512 THEN RIGHT INTO N4 FREEWAY TO THE WEST, OFFRAMP ON R24 TO THE RIGHT THEN TURNS LEFT INTO NELSON MANDELA DRIVE. DRIVE THROUGH THE TOWN ON THAT STREET TURN RIGHT INTO BETHLEHEM DRIVE THEN TURN LEFT INTO THE RANK AND OFFLOAD.

RETURN TO MABOPANE: - TURN LEFT INTO BETHLEHEM DRIVE THEN RIGHT INTO OLIVER TAMBO DRIVE. TURN RIGHT INTO BOSCH STREET, TURN LEFT INTO FATIMA BAYAT DRIVE AND TURN RIGHT INTO R24 TO KRUGERSDORP. TURN LEFT INTO N4 TO THE EASTERN DIRECTION. OFFRAMP TO R512 THEN TURN RIGHT INTO 566. TURN LEFT INTO HOSPITAL ROAD THEN RIGHT INTO M17 TO MABOPANE STATION TAXI RANK.

7.1.1.5. MABOPANE STATION MAIN TAXI RANK (Origin), polokwane pick `n pay taxi rank (Pietersburg) (Destination) -

GPTSH(PMPTA)2721(1001T9520AJX10141809)MABOPANE PIETERSBURG FROM MABOPANE TO HAMMANSKRAAL TURN LEFT INTO R101

TO PIENAARSRIVIER TO JOIN N1 TO THE NORTH & PRCEED STRAIGHT, TURN LEFT INTO NABOOMSPRUIT, DRIVE THROUGH N1 TO MOKOPANE (POTGIETERSRUS). PASS MOKOPANE TOWN TO POLOKWANE [VEHICLE MAY USE N1 FREEWAY PENDING ON PASENGERS OFFLOADING]. INTO GROBELAAR STREET, TURN LEFT INTO DAHL ST & RIGHT INTO EXCELSIOR ST, OFFLOAD & PROCEED ON THE SAME STREET, TURN RIGHT INTO PRESIDENT KRUGER ST TO THE RANK TO OFFLOAD. BACK ON THE SAME ROUTE TO MABOPANE STATION.

7.1.1.6. BOSMAN STATION TAXI RANK (Origin), Makhado (Louis Trichardt Rural) (Destination) -GPTSH(PMPTA)2719(1001PF5209EZ10141813)FROM DAIRYMALL CENTRE TURN LEFT INTO BOSMAN STREETAND RIGHT INTO SCHOEMAN STREET, TURN LEFT INTO N1 NORTH FREE WAY AND PROCEED STRAIGHT, TURN LEFT INTO NABOOMSPRUIT, DRIVE THROUGH N1 TO MOKOPANE PREVIOUSLY CALLED POTGIETERSRUS. PASS MOKOPANE TOWN INTO POLOKWANE THROUGH N1 AND INTO GROBELAAR STREET, TURN LEFT INTO LANDROS MAREE STREET AND REJOINT N1 TO THE NORTH, PASS MATOKS INTO MAKHADO.

TURN RIGHT INTO KINGFISHER STREET ANED LEFT INTO BONGENI TAXI RANK OFFLOADAND LOAD BACK THE SAME ROUTE TO TSHEWANE AND RIGHT INTO M8 STORMVOEL ROAD, LEFT INTO C.R SWART HIGHWAY AND TURN RIGHT INTO M5 SOUTPANSBURG, PROCEED STRAIGHT INTO DR SAVAGE STREET AND RIGHT INTO BLOED STREET, TURN LEFT INTO ANDREIES STREET AND RIGHT INTO SCHEIDING STREET, TURN RIGHT INTO BOSMAN STREET ANS LEFT INTO BOSMAN TAXI RANK.

- 7.1.1.7. Dairy Mall (Bosmam Str) (Origin), RANDFONTEIN MAIN TAXI RANK (Destination) -GPTSH(PMPTA)2702(1000L01001G510141960)FROM DAIRY MALL CENTRE INTO BOSMAN ST TURN LEFT INTO JACOB MARE ST LEFT AGAIN INTO SCHUBART (R101). IT WILL AUTOMATICALLY TURN INTO BEN SCHOEMAN HIGHWAY (R28), OFF RAMP INTO N14 TO THE WEST. INTO R28 PAARDEKRAAL DR. TURN LEFT INTO VOORTREKKER RD THEN RIGHT INTO FREDERICK COOPER DR, PROCEED INTO CHAMDOR RD THEN RIGHT INTO ERASMUS ST & INTO LEOPARDVLEI TAXI RANK TO OFFLOAD. BACK ON THE SAME ROUTE INTO R28 PAARDEKRAAL DR. PROCEED INTO MARKET ST & TURN RIGHT INTO KRUGERSDORP TAXI RANK TO OFFLOAD. BACK ON MARKET ST TURN RIGHT INTOMAIN REEF RD. TURN RIGHT INTO CEMETERY ROAD THEN TURN LEFT INTO RAILWAY ST RIGHT INTO 6TH ST THEN RIGHT INTO STATION ST AND TURN RIGHT INTO SUTHERLAND AVE INTO THE RANDFONTEIN TAXI RANK. RETURN BACK TO PRETORIA ON THE SAME ROUTE, ENTER THE TOWN WITH R101 POTGIETER ST. TURN RIGHT INTO BOSMAN ST & LEFT INTO DAIRY MALL TAXI RANK.
- 7.1.1.8. Dairy Mall (Bosmam Str) (Origin), BENONI STATION TAXI RANK (Destination) -GPTSH(PMPTA)2704(1000L01000P110141961)FROM DAIRY MALL CENTRE INTO BOSMAN ST TURN RIGHT INTO JACOB MARE ST RIGHT INTO ANDRIES ST TURN RIGHT INTO VAN BOESHOTENST AVE, PROCEED INTO R21 JAN SMUTS HIGHWAY. OFF RAMP INTO R25 THEN HIGH RD , GREAT NORTH RD BUNYANE ST , ST HARPUR AVE, LIVERPOOL ST LUTTON RD , INTO BENONI TAXI RANK. BACK TO PTA ON THE SAME ROUTE INTO V/D WALT ST INTO BLOED ST TURN LEFT INTO ANDRIES ST. TURN RIGHT INTO SCHEIDING ST THEN RIGHT INTO BOSMAN ST & LEFT INTO DAIRY MALL TAXI RANK.
- 7.1.1.9. Dairy Mall (Bosmam Str) (Origin), Ellisras (Ellisras) (Destination) -GPTSH(PMPTA)2706(1000L05201KK10141968)FROM DAIRY MALL CENTRE INTO BOSMAN ST & RIGHT INTO SCHOEMAN ST, TURN LEFT TO N1 NORTH TURN LEFT INTO R33 INTO MODIMOLLE ON POTGIETER ST & PROCEED R33 TO VAALWATER PROCEED AGAIN ON R33 TO ELLISRUS TURN RIGHT INTO R517 LEFT INTO ELLISRUS LONG DIST TAXI RANK. BACK ON THE SAME ROUTE TO PRETORIA & RIGHT INTO STORMVOEL RD (M8). LEFT INTO C.R. SWART HIGHWAY & TURN RIGHT INTO M5 SOUTPANBURG RD, PROCEED STRAIGHT INTO BLOED ST, TURN LEFT INTO ANDRIES ST & RJGHT INTO SCHEIDING ST, TURN RIGHT INTO BOSMAN ST & LEFT INTO THE DAIRY MALL CENTRE TAXI RANK. THE PURPOSE FOR DRIVING THROUGH THE STREETS IS TO OFFLOAD.
- 7.1.1.1 Dairy Mall (Bosmam Str) (Origin), Vryburg (Vryburg) (Destination) -GPTSH(PMPTA)2708(1000L062015Y10141969)START AT DAIRY MALL CENTRE SITUATED ON C/O BOSMAN STREET AND JACOB MARE STREET. DRIVE INTO BOSMAN STREET TURN LEFT INTO JACOB MARE STREET THEN TURN LEFT AGAIN INTO R101 SCHUBART STREET. IT WILL AUTOMATICALLY TURN INTO R28 – BEN SCHOEMAN HIGHWAY OFFRAMP TO JOIN N14 TO THE EASTERN DIRECTION TILL YOU TURN RIGHT ON N14 TO VENTERSDORPL PASS THE FOLLOWING TOWNS ON THE SAME ROUTE: COLIGNY, BESIESVLEI, SANNIESHOF, AND DELAREYVILLE. STILL ON THE SAME ROUTE UNTIL YOU REACH A T-JUNCTION TURN RIGHT INTO R34 INTO VRYBURG. TURN LEFT INTO MOLOPE ROAD THEN RIGHT INTO THE TAXI RANK. PASSENGERS MAY BE OFFLOADED ONT ROUTE AND NO PASSENGERS MAY BE LOADED ON THE ROUTE. LOAD AND RETURN ON THE SAME ROUTE BACK TO PRETORIA, ENTER THE TOWN WITH R101- POTGIETER STREET. TURN RIGHT ON BOOM STREET TO THE EAST, TURN RIGHT INTO BLOED STREET. DRIVE INTO THE RANK. TO OFF-LOAD AND BACK INTO BLOED STREET TURN LEFT INTO ANDRIES STREET. TURN RIGHT INTO SCHEIDING STREET THEN TURN RIGHT INTO JACOB MARE STREET. BOSMAN STREET AND LEFT INTO THE RANK.

ALTERNATIVE ROUTE TO VRYBURG

START AT DAIRY MALL CENTRE SITUATED ON THE C/O BOSMAN STREET AND JACOB MARE STREET. DRIVE

INTO BOSMAN STREET TURN LEFT ON R104-CHURCH STREET TO THE EAST. PROCEED STRAIGHT ON THE SAME ROUTE INTO R27. TURN LEFT INTO R560. TURN LEFT ON R24 INTO MAGALIES TURN RIGHT INTO P47-2 TO DERBY AND PROCEED STRAIGHT THROUGH P47-2 TO KOSTER. TURN LEFT INTO R52 TO LITCHENBURG. TURN LEFT INTO R505 AND RIGHT BACK TO R52 PROCEED TO BESIESVLEI. TURN RIGHT INTO N14 PASSING THE SANNIESHOF & DELAREYVILLE ON THAT ROUTE. STILL ON THE SAME ROUTE UNTIL YOU REACH A T-JUNCTION TURN RIGHT INTO R34 INTO VRYBURG. TURN LEFT INTO MOLOPE ROAD THEN RIGHT INTO THE TAXI RANK. LOAD AND RETURN ON THE SAME ROUTE BACK TO PRETORIA, ENTER THE TOWN WITH R104 – CHURCH STREET TURN LEFT INTO DF MALAN DRIVE. TURN RIGHT ON BOOM STREET TURN LEFT INTO DF MALAN DRIVE. TURN RIGHT ON BOOM STREET TO THE EAST, TURN RIGHT INTO BLOED STREET. DRIVE INTO THE RANK TO OFF-LOAD AND BACK INTO BLOED STREET TURN LEFT INTO ANDRIES STREET. TURN RIGHT INTO SCHEIDING STREET THEN TURN RIGHT BOSMAN STREET AND LEFT INTO THE RANK.

7.1.1.1 Dairy Mall (Bosmam Str) (Origin), Fetakgomo Rural (Destination) -GPTSH(PMPTA)2709(1000L051005L10141971)BOSMAN (DAIRY MALL TAXI RANK) DAIRY MALL CENTRE INTO BOSMAN ST & RIGHT INTO SCHOEMAN ST, TURN LEFT TO N1 NORTH RIGHT TO

ZAMBEZI DR LEFT TO MOLOTO RD (R573) PASS MOLOTO ,KWA-MHLANGA, KWAGGAFONTEIN,SIYABUSWA. PROCEED STRAIGHT THROUGH MARBLE HALL PROCEED INTO 1ST ST TURN RIGHT FICUSS ST PROCEED STRAIGHT ON THE GRAVEL ROAD TO APEL (GA-NKOANA) VILLAGE TAXI RANK. BACK ON THE SAME ROUTE TO PRETORIA & RIGHT INTO STORMVOEL RD (M8). LEFT INTO C.R. SWART HIGHWAY & TURN RIGHT INTO M5 SOUTPANBURG RD, PROCEED STRAIGHT INTO BLOED ST, TURN LEFT INTO ANDRIES ST & RJGHT INTO SCHEIDING ST, TURN RIGHT INTO BOSMAN ST & LEFT INTO THE DAIRY MALL CENTRE TAXI RANK. THE PURPOSE FOR DRIVING THROUGH THE STREETS IS TO OFFLOAD.

7.1.1.1 Dairy Mall (Bosmam Str) (Origin), Kimberley Taxi Rank (Destination) -GPTSH(PMPTA)2710(1000L090011V10141972)FROM DAIRY MALL CENTRE INTO BOSMAN ST TURN LEFT INTO JACOB MARE ST LEFT AGAIN INTO SCHUBART (R101). IT WILL AUTOMATICALLY TURN INTO BEN SCHOEMAN HIGHWAY (R28), OFF RAMP INTO N14 TO THE WEST. INTO R28 PAARDEKRAAL DR. THEN TURN RIGHT INTO MAIN REEF ROAD TTHROUGH RANDFONTEIN TURN RIGHT INTO N12 PASSING THROUGH POTCHESTROOM KI FRKSDORP WOLMARANSSTAD, BLOEMHOF, CHRISTIANA, WARRENTON INTO KIMBERLY USING THE EASIEST STREETS TO THE LONG DISTANCE TAXI RANK. BACK ON THE SAME ROUTE TO PRETORIA.

7.1.1.1 Dairy Mall (Bosmam Str) (Origin), Tzaneen (Tzaneen) (Destination) -GPTSH(PMPTA)2711(1000L05208Q010141973)FROM DAIRY MALL CENTRE TURN LEFT INTO BOSMAN STREET AND RIGHT INTO SCHOEMAN STREET, TURN LEFT INTO N1 TO MOKOPANE (POTGIETERSRUS), PASS MAKOPANE TOWN INTO POLOKWANE THROUHG N1, PROCEED INTO GROBLER STREET, PROCEED INTO R71, PROCEED INTO BOYNE, OFF LOAD AND PROCEED TO HANNEBURG OFFLOAD AND PROCEED INTO MAKGOBASKLOOF, PROCEEED STRAIGHT THROUGH R71 TO TZANEEN AND TURN LEFT INTO AGATTA STREET, TURN RIHGT INTO CLAUDE WEATLEY STREET, TURN RIHGT INTO PICK N' PAY PUSELA TAXI RANK, OFF LOAD AND RETURN BACK THE SAME UNTIL TURN RIHGT INTO M8 STORMVOEL ROAD PRETORIA. TURN LEFT INTO CR SWART HIGH WAY AND TURN RIHGT INTO M5 SOUTPANSBURG, PROCEED STRAIHGT INTO DR. SAVAGE STREET AND RIGHT INTO BLOED STREET, TURN LEFT INTO ANDRIES STREET AND TURN RIGHT INTO SCHEIDING STREET, TURN RIGHT INTO BOSMAN AND LEFT INTO BOSMAN TAXI RANK

ALTERNATIVE ROUTE

FROM DAIRY MALL CENTER TURN LEFT INTO BOSMAN STREET AND RIGHT INTO SCHOEMAN STREET, TURN LEFT INTO N1 NORTH FREE WAY AND PROCEED STRAIGHT, TURN LEFT INTO NABOOMSPRUIT, DRIVE THROUGH N1 TO MOKOPANE PREVIOUSLY CALLED POTGIETERSRUS. PASS MOKOPANE TOWN INTO POLOKWANE THROUGH N1 AND INTO GLOBERLAAR STREET, PROCEED STRAIGHT INTO R56, PROCEED STRAIGHT AND DROP OFF AT GA-SEKGOPO VILLAGE, PROCEED STRAIGHT INTO MOEKETSI VILLAGE, PROCEED STRAIGHT AND TURN LEFT INTO MODJADJI'S KRILL ROUTE, PROCEED AND TURN LEFT INTO GAKGAPANE VILLAGE, DROP OFF, RETURN TO MODJADJI'S KRAAL ROUTE AND PROCEED TO TURN LEFT INTO R526, PROCEED SOUTH WARDS INTO MODJADJI'S KLOOF, PROCEED STRAIGHT AND TURN LEFT INTO DANNIE JOUBERT STREET IN TZANEEN, TURN LEFT INTO AGATHA STREET PROCEED NORTHWARDS, AND TURN RIGHT INTO CLAUDE WHEATLEY STREET, AND TURN INTO PICK N PAY PUSELA TAXI RANK, OFF LOAD AND RETURN BACK THE SAME ROUTE TO PRETORIA AND TURN RIGHT INTO M8 STORMVOEL ROAD, LEFT INTO C.R SWART HIGH WAY AND TURN RIGHT INTO M5 SOUTPANSBURG, PROCEED STRAIGHT INTO DR. SAVAGE STREET AND RIGHT INTO BLOED STREET, TURN LEFT INTO ANDRIES STREET AND RIGHT INTO SCHEIDING STREET, TURN RIGHT INTO BOSMAN STREET AND TURN LEFT INTO BOSMAN TAXI RANK. THE PURPOSE OF DRIVING THROUGH THE ABOVE

7.1.1.1 Dairy Mall (Bosmam Str) (Origin), Lebowakgomo (Lepelle-Nkumpi Rural) (Destination) -GPTSH(PMPTA)2713(1000L052097V10141976)FROM DAIRY MALL CENTRE INTO BOSMAN ST TURN RIGHT INTO SCHOEMAN ST, TURN LEFT INTO N1 NORTH & PROCEED STRAIGHT TURN RIGHT R55 TO CONDRINGTON PASSING SETTLERS, TUINPLAAS, ROEDTAN, OFFLOAD ZEBIDIELA TAXI RANK. PROCEED TO LEBOWAKGOMO[ZONE F] TAXI RANK OFFLOAD & PROCEED TO[ZONEO A] TAXI RANK. BACK ON THE SAME

128

APPEL/GA-NKOANA

FROM

ROUTE TO PRETORIA & RIGHT INTO STORMVOEL RD (M8). LEFT INTO C.R. SWART HIGHWAY & TURN RIGHT INTO M5 SOUTPANBURG RD, PROCEED STRAIGHTINTO BLOED ST, TURN LEFT INTO ANDRIES ST & RJGHT INTO SCHEIDING ST, TURN RIGHT INTO BOSMAN ST & LEFT INTO THE DAIRY MALL CENTRE TAXI RANK. THE PURPOSE FOR DRIVING THROUGH THE STREETS IS TO OFFLOAD.

7.1.1.1 Dairy Mall (Bosmam Str) (Origin), Bushbuckridge (Bushbuckridge Rural) (Destination) -

GPTSH(PMPTA)2712(1000L0820AMP10141974)FROM DAIRY MALL CENTRE TURN LEFT INTO BOSMAN STREET AND RIGHT INTO SCHOEMAN STREET, PROCEED STRAIGHT AND PASS THE FOLLOWING TOWNS BROKONSPRUIT, WITBANK, MIDDLEBURG, BELFAST, WATERVAL BOVEN, INTO NELSPRUIT THROUGH N4 AND TURN LEFT INTO GENERAL DAN PIENAAR(R40) AND TURN RIGHT INTO ANDREW STREET AND INTO HERSHAL STREET AND PROCEED INTO ANDREW STREET AND RIGHT INTO GENERAL DAN PIENAAR (R40) INTO WHITE RIVER PROCEED INTO KRUGER PARK STREET AND TURN RIGHT INTO THEO KLEINHANS STREET AND RIGHT INTO THE TAXI RANK. OFFLOAD AND BACK TO THEO KLEINHANS STREET (R538) PROCEED STRAIGHT INTO HAZYVIEW AND THE ROAD TURNS TO R40 AND PROCEED STRAIGHT WITH R40 PASS MARITI ON THE SAME ROUTE INTO BUSHBUCKRIDGE ON THAT ROUTE AND TURN LEFT INTO MAHIA TAXI RANK. PROCEED THROUGH R40 TO ACKON HOEK OFFLOAD AND LOAD BACK.

FROM BUSHBUCKRIDGE

INTO R40 VIA THE SAME ROUTE INTO WHITE RIVER TIL MIDDLEBURG TURN RIGHT TO FONTEIN ROAD. TURN LEFT INTO R555 AND OFFLOAD. TURN LEFT INTO KERK STREET AND PROCEED ON MIDDLEBURG ROAD R555 THEN INTO VOORTREKKER ROAD TURN RIGHT INTO MAIN STREET TURN RIGHT INTO EADIE STREET INTO THE TAXI RANK. BACK ON EADIE STREET AND PROCEED ON R555 INTO N4 TO THE WEST OF PRETORIA. OFFRAM ON R25 TO THE RIGHT. TURN LEFT INTO R104 –CHRUCH STREET AND OFFLOAD INSIDE THE TAXI RANK. PROCEED WITH R104 (CHURCH STREET) THEN TURN LEFT TO N4 INTO PRETORIUS STREET. TURN RIGHT INTO VAN DER WALT STREET OFFLOAD ON THE CORNER OF BLOED STREET AND TURN LEFT INTO BLOED STREET. TURN LEFT INTO BLOED STREET. TURN LEFT INTO SCHUBART STREET AND LEFT INTO JACOB MARE, RIGHT INTO DAIRY MALL TAXI RANK.

ALTERNATIVE ROUTE

FROM BUSHBUCKRIDGE ON R533 AND INTO GRASKOP AND ROCKY RAPID STREET OUT ON R533. TURN LEFT INTO R36 LYDENBURG WITH VILJOEN STREET BACK INTO R36 LYDENBURG WITH VILJOEN STREET BACK INTO R36 LYDENBURG WITH VILJOEN STREET BACK INTO R36 TURN RIGHT R540 TO DULLSTROOM AND ON THE SAME ROUTE TO BELFAST IN VOORTREKKER STREET AND TURN LEFT INTO VERMOOTER STREET (R33) AND RIGHT INTO N4.

7.1.1.1 Dairy Mall (Bosmam Str) (Origin), GERMISTON STATION MAIN TAXI RANK (Destination) -GPTSH(PMPTA)2703(1000L01001N310141980)FROM DAIRY MALL CENTRE INTO BOSMAN ST TURN LEFT INTO JACOB MARE ST LEFT AGAIN INTO SCHUBART (R101). IT WILL AUTOMATICALLY TURN INTO BEN SCHOEMAN HIGHWAY (R28), OFF RAMP INTO N3 & OFFRAMP TO M2. TURN RIGHT INTO REFINERY RD TURN LEFT INTO JACK ST & WILL PROCEED INTO PARK AVE & TURN RIGHT INTO RAILWAY ST & LEFT INTO GERMISTON TAXI RANK. RETURN BACK TO PRETORIA. INTO 1ST AVE TURN RIGHT INTO LELLPOIDT ST TURN LEFT INTO PARK PROCEED INTO JACK ST INTO M2 THEN INTO N3 NORTH. JOIN N1 NORHT INTO R28(BEN SCHOEMAN HIGHWAY) INTO R101 POTGIETER ST,

TURN RIGHT INTO BOOM ST INTO BLOED ST TURN LEFT INTO ANDRIES ST. TURN RIGHT INTO SCHEIDING ST THEN RIGHT INTO BOSMAN ST & LEFT INTO DAIRY MALL TAXI RANK.

7.1.1.1 Dairy Mall (Bosmam Str) (Origin), Ladybrand (Ladybrand) (Destination) -

GPTSH(PMPTA)2716(1000L072012T10141978)BOSMAN (DAIRY MALL TAXI RANK)- FICKSBURG START AT DAIRY MALL CENTRE SITUATED ON C/O BOSMAN STREET AND JACOB MARE STREET. DRIVE INTO BOSMAN STREET TURN LEFT INTO JACOB MARE STREET THEN TURN LEFT AGAIN INTO R101 0 SCHUBART STREET. IT WILL AUTOMATICALLY TURN INTO R28 – BEN SCHOEMAN HIGHWAY TURN LEFT INTO N3 AND TURN RIGHT INTO N12 AND TURN LEFT INTO R59 PROCEED STRAIGHT PASS VEREENIGING AND TURN LEFT INTO R716, TURN RIGHT INTO R82, THEN LEFT INTO R57 PASS HEILBRON TO PIETERSTEIN AND RIGHT INTO R707 PASS LENDLEY AND ARLINGTON INTO N5 AND RIGHT INTO R70 TO ROSENDAAL TAOWN RIGHT INTO R26 AND TURN LEFT INTO FICKSBURG TAXI RANK. OFFLOAD AND LOADBACK ON THE SAME ROUTE BACK TO PRETORIA, ENTER THE TOWN WITH R101 – POTGIETER STREET. TURN RIGHT INTO BOOM STREET TURN RIGHT INTO BLOED STREET. DRIVE INTO THE RANK TO OFFLOAD AND BACK INTO BLOED STREET TURN AND RIGHT INTO SCHEDING STREET THEN TURN RIGHT INTO BLOED STREET. TURN RIGHT INTO SCHEDING STREET THEN TURN RIGHT INTO ANDRIES STREET. TURN RIGHT INTO SCHEDING STREET THEN TURN RIGHT INTO BOSMAN STREET THEN TURN RIGHT INTO BOSMAN STREET THEN TURN RIGHT INTO ANDRIES STREET. TURN RIGHT INTO SCHEDING STREET THEN TURN RIGHT INTO BOSMAN STREET THEN TURN RIGHT INTO SCHEDING STREET THEN TURN RIGHT INTO BOSMAN STREET AND LEFT INTO THE TAXI RANK.

ALTERNATIVE ROUTE

FROM PETURS STEYN PROCEED ON R57 REITZ AND TURN RIGHT INTO R26 TO BETHLEHAEM THEN PROCEED THROUGH KLOOF ROAD TO R26 INTO FOURIESBURG. PASS FOURISBURG THROUGH R26 TO FICKSBURG. ALTERNATIVE:

START AT DAIRY MALL CENTER SITUATED ON BOSMAN STREET AND JACOB MARE STREET. DRIVE INTO BOSMAN STREET TURN LEFT INTO JACOB MARE STREET AND TURN LEFT AGAIN INTO R101 SCHUBART

STREET.

IT WILL AUTOMATICALLY TURN INTO R28-BEN SCHOEMAN HIGH WAY THEN TURN LEFT INTO N3 AND TURN RIGHT INTO N12 AND TURN LEFT INTO R59 PROCEED STRAIGHT AND PASS VEREENIGING AND TURN LEFT INTO R716, TURN RIGHT INTO R82, THEN LEFT INTO R57 PASS HEILBRON TO PIETER STEIN AND RIGHT INTO R707 PASS LENDLEY AND ARLINGTON INTO N5 AND RIGHT INTO R70 TO ROSENDAAL TOWN AND TURN RIGHT INTO R26 AND TURN LEFT INTO EINDE STREET AND LEFT INTO FICKSBURG TAXI RANK. OFF LOAD AND LOAD BACK ON THE SAME ROUTE BACK TO PRETORIA, ENTER THE TOWN WITH THE R101 POTGIETER STREET. TURN RIGHT ON BOOM STREET TO THE EAST, TURN RIGHT INTO BLOED STREET. DRIVE INTO THE RANK TO OFF LOAD AND BACK TO BLOED STREET TURN LEFT INTO ANDRIES STREET. TURN RIGHT INTO SCHEINDING STREET THEN TURN RIGHT INTO BOSMAN STREET AND LEFT INTO THE RANK.

ALTERNATIVE:

FROM PETRUS STEYN PROCEED ONR57 REITZ AND TURN RIGHT INTO R26 TO BETHLEHEM THEN PROCEED THROUGH KLOOF ROAD TO R26 INTO FOURIESBURG. PASS FOURIESBURG THROUGH R26 TO FICKSBURG.

7.1.1.1 Dairy Mall (Bosmam Str) (Origin), Giyani Taxi Rank (Destination) -

GPTSH(PMPTA)2715(1000L05001EP10141977)FROM DAIRY MALL CENTRE TURN INTO BOSMAN STREET & RIGHT INTO SCHOEMAN STREET, TURN LEFT INTO N1 NORTH FREEWAY & PRCEED STRAIGHT, TURN LEFT INTO NABOOMSPRUIT, DRIVE THROUGH N1 TO MOKOPANE (POTGIETERSRUS). PASS MOKOPANE TOWN TO POLOKWANE ON N1 STILL. INTO GROBELAAR STREET, TURN LEFT INTO R81 PROCEED STRAIGHT INTO THABAMOOPO, TURN RIGHT TO R36 & LEFT TO R81. STRAIGHT TO GIYANI TOWN TURN RIGHT INTO MAIN STREET RIGHT INTO THE GIYANI TAXI RANK. BACK ON THE SAME ROUTE TO PRETORIA & RIGHT INTO STORMVOEL RD (M8). LEFT INTO C.R. SWART HIGHWAY & TURN RIGHT INTO MS SOUTPANBURG RD, PROCEED STRAIGHTINTO BLOED ST, TURN LEFT INTO ANDRIES ST & RJGHT INTO SCHEIDING ST, TURN RIGHT INTO BOSMAN ST & LEFT INTO THE DAIRY MALL CENTRE TAXI RANK. THE PURPOSE FOR DRIVING THROUGH THE STREETS IS TO OFFLOAD.

1) AOGPGP0120853 2) CC LINDOKUHLE TAXI SERVICE	3) 2203 BLOCK F, SOSHANGUVE, TSHWANE, 0152
7 1998/036431/23	Pretoria Mabopane Pietersburg Taxi Association
4) not available New OL	5) 1 x 21 (Seating)
6)	Gazette Number: GPGTSHW816 (13 Dec 2016)

- 7.1.) Proposed List of Routes
- 7.1.1.) Minibus taxi-type service
- 7.1.1.1. Dairy Mall (Bosmam Str) (Origin), Giyani Taxi Rank (Destination) -

GPTSH(PMPTA)2715(1000L05001EP10141977)FROM DAIRY MALL CENTRE TURN INTO BOSMAN STREET & RIGHT INTO SCHOEMAN STREET, TURN LEFT INTO N1 NORTH FREEWAY & PRCEED STRAIGHT, TURN LEFT INTO NABOOMSPRUIT, DRIVE THROUGH N1 TO MOKOPANE (POTGIETERSRUS). PASS MOKOPANE TOWN TO POLOKWANE ON N1 STILL. INTO GROBELAAR STREET, TURN LEFT INTO R81 PROCEED STRAIGHT INTO THABAMOOPO, TURN RIGHT TO R36 & LEFT TO R81. STRAIGHT TO GIYANI TOWN TURN RIGHT INTO MAIN STREET RIGHT INTO THE GIYANI TAXI RANK. BACK ON THE SAME ROUTE TO PRETORIA & RIGHT INTO STORMVOEL RD (M8). LEFT INTO C.R. SWART HIGHWAY & TURN RIGHT INTO M5 SOUTPANBURG RD, PROCEED STRAIGHTINTO BLOED ST, TURN LEFT INTO ANDRIES ST & RJGHT INTO SCHEIDING ST, TURN RIGHT INTO BOSMAN ST & LEFT INTO THE DAIRY MALL CENTRE TAXI RANK. THE PURPOSE FOR DRIVING THROUGH THE STREETS IS TO OFFLOAD.

7.1.1.2. Dairy Mall (Bosmam Str) (Origin), Ladybrand (Ladybrand) (Destination) -

GPTSH(PMPTA)2716(1000L072012T10141978)BOSMAN (DAIRY MALL TAXI RANK)- FICKSBURG START AT DAIRY MALL CENTRE SITUATED ON C/O BOSMAN STREET AND JACOB MARE STREET. DRIVE INTO BOSMAN STREET TURN LEFT INTO JACOB MARE STREET THEN TURN LEFT AGAIN INTO R101 0 SCHUBART STREET. IT WILL AUTOMATICALLY TURN INTO R28 – BEN SCHOEMAN HIGHWAY TURN LEFT INTO N3 AND TURN RIGHT INTO N12 AND TURN LEFT INTO R59 PROCEED STRAIGHT PASS VEREENIGING AND TURN LEFT INTO R716, TURN RIGHT INTO R82, THEN LEFT INTO R57 PASS HEILBRON TO PIETERSTEIN AND RIGHT INTO R707 PASS LENDLEY AND ARLINGTON INTO N5 AND RIGHT INTO R70 TO ROSENDAAL TAOWN RIGHT INTO R26 AND TURN LEFT INTO R57 PASS HEILBRON TO PIETERSTEIN AND LOADBACK ON THE SAME ROUTE BACK TO PRETORIA, ENTER THE TOWN WITH R101 – POTGIETER STREET. TURN RIGHT INTO BOSMAN STREET TO THE EAST, TURN RIGHT INTO BLOED STREET. DRIVE INTO THE RANK TO OFFLOAD AND BACK INTO BLOED STREET TURN LEFT INTO AND RIGHT INTO ADDRIES STREET. TURN RIGHT INTO SCHEDING STREET THEN TURN RIGHT INTO HET TINTO HET AND LEFT INTO HET TO THE TAXI RANK.

ALTERNATIVE ROUTE

FROM PETURS STEYN PROCEED ON R57 REITZ AND TURN RIGHT INTO R26 TO BETHLEHAEM THEN PROCEED THROUGH KLOOF ROAD TO R26 INTO FOURIESBURG. PASS FOURISBURG THROUGH R26 TO FICKSBURG.

ALTERNATIVE:

START AT DAIRY MALL CENTER SITUATED ON BOSMAN STREET AND JACOB MARE STREET. DRIVE INTO BOSMAN STREET TURN LEFT INTO JACOB MARE STREET AND TURN LEFT AGAIN INTO R101 SCHUBART STREET.

IT WILL AUTOMATICALLY TURN INTO R28-BEN SCHOEMAN HIGH WAY THEN TURN LEFT INTO N3 AND TURN RIGHT INTO N12 AND TURN LEFT INTO R59 PROCEED STRAIGHT AND PASS VEREENIGING AND TURN LEFT INTO R716, TURN RIGHT INTO R82, THEN LEFT INTO R57 PASS HEILBRON TO PIETER STEIN AND RIGHT INTO R707 PASS LENDLEY AND ARLINGTON INTO N5 AND RIGHT INTO R70 TO ROSENDAAL TOWN AND TURN RIGHT INTO R26 AND TURN LEFT INTO EINDE STREET AND LEFT INTO FICKSBURG TAXI RANK. OFF LOAD AND LOAD BACK ON THE SAME ROUTE BACK TO PRETORIA, ENTER THE TOWN WITH THE R101 POTGIETER STREET. TURN RIGHT ON BOOM STREET TO THE EAST, TURN RIGHT INTO BLOED STREET. DRIVE INTO THE RANK TO OFF LOAD AND BACK TO BLOED STREET TURN LEFT INTO ANDRIES STREET. TURN RIGHT INTO SCHEINDING STREET THEN TURN RIGHT INTO BOSMAN STREET AND LEFT INTO THE RANK.

ALTERNATIVE:

FROM PETRUS STEYN PROCEED ONR57 REITZ AND TURN RIGHT INTO R26 TO BETHLEHEM THEN PROCEED THROUGH KLOOF ROAD TO R26 INTO FOURIESBURG. PASS FOURIESBURG THROUGH R26 TO FICKSBURG.

7.1.1.3. Dairy Mall (Bosmam Str) (Origin), GERMISTON STATION MAIN TAXI RANK (Destination) -GPTSH(PMPTA)2703(1000L01001N310141980)FROM DAIRY MALL CENTRE INTO BOSMAN ST TURN LEFT INTO JACOB MARE ST LEFT AGAIN INTO SCHUBART (R101). IT WILL AUTOMATICALLY TURN INTO BEN SCHOEMAN HIGHWAY (R28), OFF RAMP INTO N3 & OFFRAMP TO M2. TURN RIGHT INTO REFINERY RD TURN LEFT INTO JACK ST & WILL PROCEED INTO PARK AVE & TURN RIGHT INTO RAILWAY ST & LEFT INTO GERMISTON TAXI RANK. RETURN BACK TO PRETORIA. INTO 1ST AVE TURN RIGHT INTO LELLPOIDT ST TURN LEFT INTO PARK PROCEED INTO JACK ST INTO M2 THEN INTO N3 NORTH. JOIN N1 NORHT INTO R28(BEN SCHOEMAN HIGHWAY) INTO R101 POTGIETER ST, TURN PICULT INTO POON GT INTO PI OED ST TURN LEFT INTO ANDRIES ST. TURN PICULT INTO SCHUEDING ST

TURN RIGHT INTO BOOM ST INTO BLOED ST TURN LEFT INTO ANDRIES ST. TURN RIGHT INTO SCHEIDING ST THEN RIGHT INTO BOSMAN ST & LEFT INTO DAIRY MALL TAXI RANK.

7.1.1.4. Dairy Mall (Bosmam Str) (Origin), Bushbuckridge (Bushbuckridge Rural) (Destination) -GPTSH(PMPTA)2712(1000L0820AMP10141974)FROM DAIRY MALL CENTRE TURN LEFT INTO BOSMAN STREET AND RIGHT INTO SCHOEMAN STREET, PROCEED STRAIGHT AND PASS THE FOLLOWING TOWNS BROKONSPRUIT, WITBANK, MIDDLEBURG, BELFAST, WATERVAL BOVEN, INTO NELSPRUIT THROUGH N4 AND TURN LEFT INTO GENERAL DAN PIENAAR(R40) AND TURN RIGHT INTO ANDREW STREET AND INTO HERSHAL STREET AND PROCEED INTO ANDREW STREET AND RIGHT INTO GENERAL DAN PIENAAR (R40) INTO WHITE RIVER PROCEED INTO KRUGER PARK STREET AND TURN RIGHT INTO THEO KLEINHANS STREET AND RIGHT INTO THE TAXI RANK. OFFLOAD AND BACK TO THEO KLEINHANS STREET (R538) PROCEED STRAIGHT INTO HAZYVIEW AND THE ROAD TURNS TO R40 AND PROCEED STRAIGHT WITH R40 PASS MARITI ON THE SAME ROUTE INTO BUSHBUCKRIDGE ON THAT ROUTE AND TURN LEFT INTO MAHIA TAXI RANK. PROCEED

THROUGH R40 TO ACKON HOEK OFFLOAD AND LOAD BACK.

FROM BUSHBUCKRIDGE

INTO R40 VIA THE SAME ROUTE INTO WHITE RIVER TIL MIDDLEBURG TURN RIGHT TO FONTEIN ROAD. TURN LEFT INTO R555 AND OFFLOAD. TURN LEFT INTO KERK STREET AND PROCEED ON MIDDLEBURG ROAD R555 THEN INTO VOORTREKKER ROAD TURN RIGHT INTO MAIN STREET TURN RIGHT INTO EADIE STREET INTO THE TAXI RANK. BACK ON EADIE STREET AND PROCEED ON R555 INTO N4 TO THE WEST OF PRETORIA. OFFRAM ON R25 TO THE RIGHT. TURN LEFT INTO R104 –CHRUCH STREET AND OFFLOAD INSIDE THE TAXI RANK. PROCEED WITH R104 (CHURCH STREET) THEN TURN LEFT TO N4 INTO PRETORIUS STREET. TURN RIGHT INTO VAN DER WALT STREET OFFLOAD ON THE CORNER OF BLOED STREET AND TURN LEFT INTO BLOED STREET. TURN LEFT INTO SCHUBART STREET AND LEFT INTO JACOB MARE, RIGHT INTO DAIRY MALL TAXI RANK.

ALTERNATIVE ROUTE

FROM BUSHBUCKRIDGE ON R533 AND INTO GRASKOP AND ROCKY RAPID STREET OUT ON R533. TURN LEFT INTO R36 LYDENBURG WITH VILJOEN STREET BACK INTO R36 LYDENBURG WITH VILJOEN STREET BACK INTO R36 LYDENBURG WITH VILJOEN STREET BACK INTO R36 TURN RIGHT R540 TO DULLSTROOM AND ON THE SAME ROUTE TO BELFAST IN VOORTREKKER STREET AND TURN LEFT INTO VERMOOTER STREET (R33) AND RIGHT INTO N4.

7.1.1.5. Dairy Mall (Bosmam Str) (Origin), Lebowakgomo (Lepelle-Nkumpi Rural) (Destination) -GPTSH(PMPTA)2713(1000L052097V10141976)FROM DAIRY MALL CENTRE INTO BOSMAN ST TURN RIGHT INTO SCHOEMAN ST, TURN LEFT INTO N1 NORTH & PROCEED STRAIGHT TURN RIGHT R55 TO CONDRINGTON PASSING SETTLERS, TUINPLAAS, ROEDTAN, OFFLOAD ZEBIDIELA TAXI RANK. PROCEED TO LEBOWAKGOMO[ZONE F] TAXI RANK OFFLOAD & PROCEED TO[ZONEO A] TAXI RANK. BACK ON THE SAME

ROUTE TO PRETORIA & RIGHT INTO STORMVOEL RD (M8). LEFT INTO C.R. SWART HIGHWAY & TURN RIGHT INTO M5 SOUTPANBURG RD, PROCEED STRAIGHTINTO BLOED ST, TURN LEFT INTO ANDRIES ST & RJGHT INTO SCHEIDING ST, TURN RIGHT INTO BOSMAN ST & LEFT INTO THE DAIRY MALL CENTRE TAXI RANK. THE PURPOSE FOR DRIVING THROUGH THE STREETS IS TO OFFLOAD.

7.1.1.6. Dairy Mall (Bosmam Str) (Origin), Kimberley Taxi Rank (Destination) -

GPTSH(PMPTA)2710(1000L090011V10141972)FROM DAIRY MALL CENTRE INTO BOSMAN ST TURN LEFT INTO JACOB MARE ST LEFT AGAIN INTO SCHUBART (R101). IT WILL AUTOMATICALLY TURN INTO BEN SCHOEMAN HIGHWAY (R28), OFF RAMP INTO N14 TO THE WEST. INTO R28 PAARDEKRAAL DR. THEN TURN RIGHT INTO MAIN REEF ROAD TTHROUGH RANDFONTEIN TURN RIGHT INTO N12 PASSING THROUGH POTCHESTROOM,KLERKSDORP,

WOLMARANSSTAD, BLOEMHOF, CHRISTIANA, WARRENTON INTO KIMBERLY USING THE EASIEST STREETS TO THE LONG DISTANCE TAXI RANK. BACK ON THE SAME ROUTE TO PRETORIA.

7.1.1.7. Dairy Mall (Bosmam Str) (Origin), Tzaneen (Tzaneen) (Destination) -

GPTSH(PMPTA)2711(1000L05208Q010141973)FROM DAIRY MÁLL CENTRE TURN LEFT INTO BOSMAN STREET AND RIGHT INTO SCHOEMAN STREET, TURN LEFT INTO N1 TO MOKOPANE (POTGIETERSRUS), PASS MAKOPANE TOWN INTO POLOKWANE THROUHG N1, PROCEED INTO GROBLER STREET, PROCEED INTO R71, PROCEED INTO BOYNE, OFF LOAD AND PROCEED TO HANNEBURG OFFLOAD AND PROCEED INTO MAKGOBASKLOOF, PROCEEED STRAIGHT THROUGH R71 TO TZANEEN AND TURN LEFT INTO AGATTA STREET, TURN RIHGT INTO CLAUDE WEATLEY STREET, TURN RIHGT INTO PICK N' PAY PUSELA TAXI RANK, OFF LOAD AND RETURN BACK THE SAME UNTIL TURN RIHGT INTO M8 STORMVOEL ROAD PRETORIA, TURN LEFT INTO CR SWART HIGH WAY AND TURN RIHGT INTO M5 SOUTPANSBURG, PROCEED STRAIHGT INTO DR. SAVAGE STREET AND RIGHT INTO BLOED STREET, TURN LEFT INTO ANDRIES STREET AND TURN RIGHT INTO SCHEIDING STREET, TURN RIGHT INTO BOSMAN AND LEFT INTO BOSMAN TAXI RANK

ALTERNATIVE ROUTE

FROM DAIRY MALL CENTER TURN LEFT INTO BOSMAN STREET AND RIGHT INTO SCHOEMAN STREET, TURN LEFT INTO N1 NORTH FREE WAY AND PROCEED STRAIGHT, TURN LEFT INTO NABOOMSPRUIT, DRIVE THROUGH N1 TO MOKOPANE PREVIOUSLY CALLED POTGIETERSRUS. PASS MOKOPANE TOWN INTO POLOKWANE THROUGH N1 AND INTO GLOBERLAAR STREET, PROCEED STRAIGHT INTO R56, PROCEED STRAIGHT AND DROP OFF AT GA-SEKGOPO VILLAGE, PROCEED STRAIGHT INTO MOEKETSI VILLAGE, PROCEED STRAIGHT AND DROP OFF, RETURN TO MODJADJI'S KRILL ROUTE, PROCEED AND TURN LEFT INTO GAKGAPANE VILLAGE, DROP OFF, RETURN TO MODJADJI'S KRIAL ROUTE AND PROCEED TO TURN LEFT INTO R526, PROCEED SOUTH WARDS INTO MODJADJI'S KLOOF, PROCEED STRAIGHT AND TURN LEFT INTO DANNIE JOUBERT STREET IN TZANEEN, TURN LEFT INTO AGATHA STREET PROCEED NORTHWARDS, AND TURN RIGHT INTO CLAUDE WHEATLEY STREET, AND TURN INTO PICK N PAY PUSELA TAXI RANK, OFF LOAD AND RETURN BACK THE SAME ROUTE TO PRETORIA AND TURN RIGHT INTO M8 STORMVOEL ROAD, LEFT INTO C.R SWART HIGH WAY AND TURN RIGHT INTO MS SOUTPANSBURG, PROCEED STRAIGHT INTO DR. SAVAGE STREET AND RIGHT INTO BLOED STREET, TURN LEFT INTO ANDRIES STREET AND RIGHT INTO BUD SCHEIDING STREET, TURN RIGHT INTO BOSMAN STREET AND TURN LEFT INTO BOSMAN TAXI RANK. THE PURPOSE OF DRIVING THROUGH THE ABOVE

7.1.1.8. Dairy Mall (Bosmam Str) (Origin), Fetakgomo Rural (Destination) -

GPTSH(PMPTA)2709(1000L051005L10141971)BOSMAN (DAIRY MALL TAXI RANK) APPEL/GA-NKOANA FROM DAIRY MALL CENTRE INTO BOSMAN ST & RIGHT INTO SCHOEMAN ST, TURN LEFT TO N1 NORTH RIGHT TO ZAMBEZI DR LEFT TO MOLOTO RD (R573) PASS MOLOTO ,KWA-MHLANGA, KWAGGAFONTEIN,SIYABUSWA. PROCEED STRAIGHT THROUGH MARBLE HALL PROCEED INTO 1ST ST TURN RIGHT FICUSS ST PROCEED STRAIGHT ON THE GRAVEL ROAD TO APEL (GA-NKOANA) VILLAGE TAXI RANK. BACK ON THE SAME ROUTE TO PRETORIA & RIGHT INTO STORMVOEL RD (M8). LEFT INTO C.R. SWART HIGHWAY & TURN RIGHT INTO M5 SOUTPANBURG RD, PROCEED STRAIGHT INTO BLOED ST, TURN LEFT INTO ANDRIES ST & RJGHT INTO SCHEIDING ST, TURN RIGHT INTO BOSMAN ST & LEFT INTO THE DAIRY MALL CENTRE TAXI RANK. THE PURPOSE FOR DRIVING THROUGH THE STREETS IS TO OFFLOAD.

7.1.1.9. Dairy Mall (Bosmam Str) (Origin), Vryburg (Vryburg) (Destination) -GPTSH(PMPTA)2708(1000L062015Y10141969)START AT DAIRY MALL CENTRE SITUATED ON C/O BOSMAN STREET AND JACOB MARE STREET. DRIVE INTO BOSMAN STREET TURN LEFT INTO JACOB MARE STREET THEN TURN LEFT AGAIN INTO R101 SCHUBART STREET. IT WILL AUTOMATICALLY TURN INTO R28 – BEN SCHOEMAN HIGHWAY OFFRAMP TO JOIN N14 TO THE EASTERN DIRECTION TILL YOU TURN RIGHT ON N14 TO VENTERSDORPL PASS THE FOLLOWING TOWNS ON THE SAME ROUTE: COLIGNY, BESIESVLEI, SANNIESHOF, AND DELAREYVILLE. STILL ON THE SAME ROUTE UNTIL YOU REACH A T-JUNCTION TURN RIGHT INTO R34 INTO VRYBURG. TURN LEFT INTO MOLOPE ROAD THEN RIGHT INTO THE TAXI RANK. PASSENGERS MAY BE OFFLOADED ONT ROUTE AND NO PASSENGERS MAY BE LOADED ON THE ROUTE. LOAD AND RETURN ON THE SAME ROUTE BACK TO PRETORIA, ENTER THE TOWN WITH R101- POTGIETER STREET. TURN RIGHT ON BOOM STREET TO THE EAST, TURN RIGHT INTO BLOED STREET. DRIVE INTO THE RANK TO OFF-LOAD AND BACK INTO BLOED STREET TURN LEFT INTO ANDRIES STREET. TURN RIGHT INTO SCHEIDING STREET THEN TURN RIGHT INTO JACOB MARE STREET. BOSMAN STREET AND LEFT INTO THE RANK.

ALTERNATIVE ROUTE TO VRYBURG

START AT DAIRY MALL CENTRE SITUATED ON THE C/O BOSMAN STREET AND JACOB MARE STREET. DRIVE INTO BOSMAN STREET TURN LEFT ON R104-CHURCH STREET TO THE EAST. PROCEED STRAIGHT ON THE SAME ROUTE INTO R27. TURN LEFT INTO R560. TURN LEFT ON R24 INTO MAGALIES TURN RIGHT INTO P47-2 TO DERBY AND PROCEED STRAIGHT THROUGH P47-2 TO KOSTER. TURN LEFT INTO R52 TO LITCHENBURG. TURN LEFT INTO R505 AND RIGHT BACK TO R52 PROCEED TO BESIESVLEI. TURN RIGHT INTO N14 PASSING THE SANNIESHOF & DELAREYVILLE ON THAT ROUTE. STILL ON THE SAME ROUTE UNTIL YOU REACH A T-JUNCTION TURN RIGHT INTO R34 INTO VRYBURG. TURN LEFT INTO MOLOPE ROAD THEN RIGHT INTO THE TAXI RANK. LOAD AND RETURN ON THE SAME ROUTE BACK TO PRETORIA, ENTER THE TOWN WITH R104 -CHURCH STREET TURN LEFT INTO DF MALAN DRIVE . TURN RIGHT ON BOOM STREET TURN LEFT INTO DF MALAN DRIVE. TURN RIGHT ON BOOM STREET TO THE EAST, TURN RIGHT INTO BLOED STREET. DRIVE INTO THE RANK TO OFF-LOAD AND BACK INTO BLOED STREET TURN LEFT INTO ANDRIES STREET. TURN RIGHT INTO SCHEIDING STREET THEN TURN RIGHT BOSMAN STREET AND LEFT INTO THE RANK.

- 7.1.1.1 Dairy Mall (Bosmam Str) (Origin), Ellisras (Ellisras) (Destination) -GPTSH(PMPTA)2706(1000L05201KK10141968)FROM DAIRY MALL CENTRE INTO BOSMAN ST & RIGHT INTO SCHOEMAN ST, TURN LEFT TO N1 NORTH TURN LEFT INTO R33 INTO MODIMOLLE ON POTGIETER ST & PROCEED R33 TO VAALWATER PROCEED AGAIN ON R33 TO ELLISRUS TURN RIGHT INTO R517 LEFT INTO ELLISRUS LONG DIST TAXI RANK. BACK ON THE SAME ROUTE TO PRETORIA & RIGHT INTO STORMVOEL RD (M8). LEFT INTO C.R. SWART HIGHWAY & TURN RIGHT INTO M5 SOUTPANBURG RD, PROCEED STRAIGHT INTO BLOED ST, TURN LEFT INTO ANDRIES ST & RJGHT INTO SCHEIDING ST, TURN RIGHT INTO BOSMAN ST & LEFT INTO THE DAIRY MALL CENTRE TAXI RANK. THE PURPOSE FOR DRIVING THROUGH THE STREETS IS TO OFFLOAD.
- 7.1.1.1 Dairy Mall (Bosmam Str) (Origin), BENONI STATION TAXI RANK (Destination) -GPTSH(PMPTA)2704(1000L01000P110141961)FROM DAIRY MALL CENTRE INTO BOSMAN ST TURN RIGHT INTO JACOB MARE ST RIGHT INTO ANDRIES ST TURN RIGHT INTO VAN BOESHOTENST AVE, PROCEED INTO R21 JAN SMUTS HIGHWAY. OFF RAMP INTO R25 THEN HIGH RD , GREAT NORTH RD BUNYANE ST , ST HARPUR AVE, LIVERPOOL ST LUTTON RD , INTO BENONI TAXI RANK. BACK TO PTA ON THE SAME ROUTE INTO V/D WALT ST INTO BLOED ST TURN LEFT INTO ANDRIES ST. TURN RIGHT INTO SCHEIDING ST THEN RIGHT INTO BOSMAN ST & LEFT INTO DAIRY MALL TAXI RANK.
- 7.1.1.1 Dairy Mall (Bosmam Str) (Origin), RANDFONTEIN MAIN TAXI RANK (Destination) -GPTSH(PMPTA)2702(1000L01001G510141960)FROM DAIRY MALL CENTRE INTO BOSMAN ST TURN LEFT INTO JACOB MARE ST LEFT AGAIN INTO SCHUBART (R101). IT WILL AUTOMATICALLY TURN INTO BEN SCHOEMAN HIGHWAY (R28), OFF RAMP INTO N14 TO THE WEST. INTO R28 PAARDEKRAAL DR. TURN LEFT INTO VOORTREKKER RD THEN RIGHT INTO FREDERICK COOPER DR, PROCEED INTO CHAMDOR RD THEN RIGHT INTO ERASMUS ST & INTO LEOPARDVLEI TAXI RANK TO OFFLOAD. BACK ON THE SAME ROUTE INTO R28 PAARDEKRAAL DR. PROCEED INTO MARKET ST & TURN RIGHT INTO KRUGERSDORP TAXI RANK TO OFFLOAD. BACK ON MARKET ST TURN RIGHT INTOMAIN REEF RD. TURN RIGHT INTO CEMETERY ROAD THEN TURN LEFT INTO RAILWAY ST RIGHT INTO 6TH ST THEN RIGHT INTO STATION ST AND TURN RIGHT INTO SUTHERLAND AVE INTO THE RANDFONTEIN TAXI RANK. RETURN BACK TO PRETORIA ON THE SAME ROUTE, ENTER THE TOWN WITH R101 POTGIETER ST. TURN RIGHT INTO BOOM ST INTO BLOED ST TURN LEFT INTO ANDRIES ST. TURN RIGHT INTO SCHEIDING ST THEN RIGHT INTO BOSMAN ST & LEFT INTO DAIRY MALL TAXI RANK.
- 7.1.1.1 BOSMAN STATION TAXI RANK (Origin), Makhado (Louis Trichardt Rural) (Destination) -GPTSH(PMPTA)2719(1001PF5209EZ10141813)FROM DAIRYMALL CENTRE TURN LEFT INTO BOSMAN STREETAND RIGHT INTO SCHOEMAN STREET, TURN LEFT INTO N1 NORTH FREE WAY AND PROCEED STRAIGHT, TURN LEFT INTO NABOOMSPRUIT, DRIVE THROUGH N1 TO MOKOPANE PREVIOUSLY CALLED POTGIETERSRUS. PASS MOKOPANE TOWN INTO POLOKWANE THROUGH N1 AND INTO GROBELAAR STREET, TURN LEFT INTO LANDROS MAREE STREET AND REJOINT N1 TO THE NORTH, PASS MATOKS INTO MAKHADO.

TURN RIGHT INTO KINGFISHER STREET ANED LEFT INTO BONGENI TAXI RANK OFFLOADAND LOAD BACK THE SAME ROUTE TO TSHEWANE AND RIGHT INTO M8 STORMVOEL ROAD, LEFT INTO C.R SWART HIGHWAY AND TURN RIGHT INTO M5 SOUTPANSBURG, PROCEED STRAIGHT INTO DR SAVAGE STREET AND RIGHT INTO BLOED STREET, TURN LEFT INTO ANDREIES STREET AND RIGHT INTO SCHEIDING STREET, TURN RIGHT INTO BOSMAN STREET ANS LEFT INTO BOSMAN TAXI RANK.

7.1.1.1 MABOPANE STATION MAIN TAXI RANK (Origin), polokwane pick `n pay taxi rank (Pietersburg) (Destination) -GPTSH(PMPTA)2721(1001T9520AJX10141809)MABOPANE PIETERSBURG FROM MABOPANE TO HAMMANSKRAAL TURN LEFT INTO R101 TO PIENAARSRIVIER TO JOIN N1 TO THE NORTH & PRCEED STRAIGHT, TURN LEFT INTO NABOOMSPRUIT, DRIVE THROUGH N1 TO MOKOPANE (POTGIETERSRUS). PASS MOKOPANE TOWN TO POLOKWANE [VEHICLE MAY USE N1 FREEWAY PENDING ON PASENGERS OFFLOADING]. INTO GROBELAAR STREET, TURN LEFT INTO DAHL ST & RIGHT INTO EXCELSIOR ST, OFFLOAD & PROCEED ON THE SAME STREET, TURN RIGHT INTO PRESIDENT KRUGER ST TO THE RANK TO OFFLOAD. BACK ON THE SAME ROUTE TO MABOPANE STATION . 133

7.1.1.1 MABOPANE STATION MAIN TAXI RANK (Origin), Rustenburg Taxi Rank(Rustenburg) (Destination) -GPTSH(PMPTA)2722(1001T96000YJ10141490)FROM MABOPANE STATION INTO M17 TURN LEFT INTO HOSPITAL ROAD THEN RIGHT INTO R566. TURN LEFT INTO R512 THEN RIGHT INTO N4 FREEWAY TO THE WEST, OFFRAMP ON R24 TO THE RIGHT THEN TURNS LEFT INTO NELSON MANDELA DRIVE. DRIVE THROUGH THE TOWN ON THAT STREET TURN RIGHT INTO BETHLEHEM DRIVE THEN TURN LEFT INTO THE RANK AND OFFLOAD.

RETURN TO MABOPANE: - TURN LEFT INTO BETHLEHEM DRIVE THEN RIGHT INTO OLIVER TAMBO DRIVE. TURN RIGHT INTO BOSCH STREET, TURN LEFT INTO FATIMA BAYAT DRIVE AND TURN RIGHT INTO R24 TO KRUGERSDORP. TURN LEFT INTO N4 TO THE EASTERN DIRECTION. OFFRAMP TO R512 THEN TURN RIGHT INTO 566. TURN LEFT INTO HOSPITAL ROAD THEN RIGHT INTO M17 TO MABOPANE STATION TAXI RANK.

- 7.1.1.1 BOSMAN STREET/ DAIRY MALL TAXI RANK (Origin), DAVEYTON MAIN TAXI RANK (Destination) -GPTSH(PMPTA)2909(1001XR1001K010141489)BOSMAN (DAIRY MALL TAXI RANK)DAVEYTON START AT DAIRY MALL CENTRE SITUATED ON C/O BOSMAN STREET AND JACOB MARE STREET. DRIVE INTO BOSMAN STREET TURN RIGHT INTO JACOB MARE STREET THEN TURN RIGHT AGAIN INTO ANDRIES STREET. TURN RIGHT INTO VAN BOESHOTEN AVENUE, PROCEED INTO R21 (JAN SMUTS HIGHWAY). OFF-RAMP INTO R23 (OLIFANTSFORNTEIN ROAD), TURN INTO ELMA STREET, BIRCH ROAD, M32 ZESFONTEIN ROAD, PRETORIA ROAD, GERDENHUIS ROAD, KERK STREET, LURIE ROAD, TUNTON ROAD, EISLEN STREET INTO DAVEYTON TAXI RANK. BACK TO PRETORIA ON THE SAME ROUTE INTO V/D WALT ST INTO BLOED ST TURN LEFT INTO ANDRIES ST. TURN RIGHT INTO SCHEIDING ST THEN RIGHT INTO BOSMAN ST & LEFT INTO DAIRY MALL TAXI RANK.
- 7.1.1.1 BOSMAN STREET/ DAIRY MALL TAXI RANK (Origin), Komatipoort (Komatiepoort) (Destination) -GPTSH(PMPTA)2723(1001XR8201E110141488)BOSMAN (DAIRY MALL TAXI RANK) - KOMATIPOORT KOMATIPOORTFROM DAIRY MALL CENTRE TURN LEFT INTO BOSMAN STREET AND RIGHT INTO SCHOEMAN STREET, PROCEED STRAIGHT INTO N4 PASS THE FOLLOWING TOWNS BROKONSPRUIT, WITBANK, MIDDLEBURG, BELFAST, WATERVAL BOVEN, NELSPRUIT, KWANYAMAZANE, MATSULU, MALELANE & HECTORSPRUIT INTO KOMATIPOORT TURN LEFT INTO THE TAXI RANK. RETURN TO PRETORIA ON THE SAME ROUTE.
- 7.1.1.1 Dairy Mall (Bosmam Str) (Origin), Pietersburg Industrial (Pietersburg) (Destination) -GPTSH(PMPTA)2701(1000L052083S10138202)FROM DAIRY MALL CENTRE TURN INTO BOSMAN STREET & RIGHT INTO SCHOEMAN STREET, TURN LEFT INTO N1 NORTH FREEWAY & PRCEED STRAIGHT, TURN LEFT INTO NABOOMSPRUIT, DRIVE THROUGH N1 TO MOKOPANE (POTGIETERSRUS). PASS MOKOPANE TOWN TO POLOKWANE ON N1 STILL. INTO GROBELAAR STREET, TURN LEFT INTO DAHL ST & RIGHT INTO EXCELSIOR ST, OFFLOAD & PROCEED ON THE SAME STREET, TURN RIGHT INTO PRESIDENT KRUGER ST TO THE RANK TO OFFLOAD. BACK ON THE SAME ROUTE TO PRETORIA & RIGHT INTO STORMVOEL RD (M8). LEFT INTO C.R. SWART HIGHWAY & TURN RIGHT INTO M5 SOUTPANBURG RD, PROCEED STRAIGHT INTO BLOED ST, TURN LEFT INTO ANDRIES ST & RJGHT INTO SCHEIDING ST, TURN RIGHT INTO BOSMAN ST & LEFT INTO THE DAIRY MALL CENTRE TAXI RANK. THE PURPOSE FOR DRIVING THROUGH THE STREETS IS TO OFFLOAD.

1) AOGPGP0120853	2) CC LINDOKUHLE TAXI SERVICE	3) 2203 BLOCK F,	SOSHANGUVE, TSHWANE, 0152
8	1998/036431/23	Pretoria Mabopa	ane Pietersburg Taxi Association
not available	New OL	5) 1 x 21 (Seating)	
6)		Gazette Number:	GPGTSHW816 (13 Dec 2016)

- 7.1.) Proposed List of Routes
- 7.1.1.) Minibus taxi-type service
- 7.1.1.1. Dairy Mall (Bosmam Str) (Origin), Pietersburg Industrial (Pietersburg) (Destination) -GPTSH(PMPTA)2701(1000L052083S10138202)FROM DAIRY MALL CENTRE TURN INTO BOSMAN STREET & RIGHT INTO SCHOEMAN STREET, TURN LEFT INTO N1 NORTH FREEWAY & PRCEED STRAIGHT, TURN LEFT INTO NABOOMSPRUIT, DRIVE THROUGH N1 TO MOKOPANE (POTGIETERSRUS). PASS MOKOPANE TOWN TO POLOKWANE ON N1 STILL. INTO GROBELAAR STREET, TURN LEFT INTO DAHL ST & RIGHT INTO EXCELSIOR ST, OFFLOAD & PROCEED ON THE SAME STREET, TURN RIGHT INTO PRESIDENT KRUGER ST TO THE RANK TO OFFLOAD. BACK ON THE SAME ROUTE TO PRETORIA & RIGHT INTO STORMVOEL RD (M8). LEFT INTO C.R. SWART HIGHWAY & TURN RIGHT INTO M5 SOUTPANBURG RD, PROCEED STRAIGHT INTO BLOED ST, TURN LEFT INTO ANDRIES ST & RJGHT INTO SCHEIDING ST, TURN RIGHT INTO BOSMAN ST & LEFT INTO THE DAIRY MALL CENTRE TAXI RANK. THE PURPOSE FOR DRIVING THROUGH THE STREETS IS TO OFFLOAD.
- 7.1.1.2. BOSMAN STREET/ DAIRY MALL TAXI RANK (Origin), Komatipoort (Komatiepoort) (Destination) -GPTSH(PMPTA)2723(1001XR8201E110141488)BOSMAN (DAIRY MALL TAXI RANK) - KOMATIPOORT KOMATIPOORTFROM DAIRY MALL CENTRE TURN LEFT INTO BOSMAN STREET AND RIGHT INTO SCHOEMAN STREET, PROCEED STRAIGHT INTO N4 PASS THE FOLLOWING TOWNS BROKONSPRUIT, WITBANK,

MIDDLEBURG, BELFAST, WATERVAL BOVEN, NELSPRUIT ,KWANYAMAZANE, MATSULU, MALELANE & HECTORSPRUIT INTO KOMATIPOORT TURN LEFT INTO THE TAXI RANK. RETURN TO PRETORIA ON THE SAME ROUTE.

- 7.1.1.3. BOSMAN STREET/ DAIRY MALL TAXI RANK (Origin), DAVEYTON MAIN TAXI RANK (Destination) -GPTSH(PMPTA)2909(1001XR1001K010141489)BOSMAN (DAIRY MALL TAXI RANK)DAVEYTON START AT DAIRY MALL CENTRE SITUATED ON C/O BOSMAN STREET AND JACOB MARE STREET. DRIVE INTO BOSMAN STREET TURN RIGHT INTO JACOB MARE STREET THEN TURN RIGHT AGAIN INTO ANDRIES STREET. TURN RIGHT INTO VAN BOESHOTEN AVENUE, PROCEED INTO R21 (JAN SMUTS HIGHWAY). OFF-RAMP INTO R23 (OLIFANTSFORNTEIN ROAD), TURN INTO ELMA STREET, BIRCH ROAD, M32 ZESFONTEIN ROAD, PRETORIA ROAD, GERDENHUIS ROAD, KERK STREET, LURIE ROAD, TUNTON ROAD, EISLEN STREET INTO DAVEYTON TAXI RANK. BACK TO PRETORIA ON THE SAME ROUTE INTO V/D WALT ST INTO BLOED ST TURN LEFT INTO ANDRIES ST. TURN RIGHT INTO SCHEIDING ST THEN RIGHT INTO BOSMAN ST & LEFT INTO DAIRY MALL TAXI RANK.
- 7.1.1.4. MABOPANE STATION MAIN TAXI RANK (Origin), Rustenburg Taxi Rank(Rustenburg) (Destination) -GPTSH(PMPTA)2722(1001T96000YJ10141490)FROM MABOPANE STATION INTO M17 TURN LEFT INTO HOSPITAL ROAD THEN RIGHT INTO R566. TURN LEFT INTO R512 THEN RIGHT INTO N4 FREEWAY TO THE WEST, OFFRAMP ON R24 TO THE RIGHT THEN TURNS LEFT INTO NELSON MANDELA DRIVE. DRIVE THROUGH THE TOWN ON THAT STREET TURN RIGHT INTO BETHLEHEM DRIVE THEN TURN LEFT INTO THE RANK AND OFFLOAD.

RETURN TO MABOPANE: - TURN LEFT INTO BETHLEHEM DRIVE THEN RIGHT INTO OLIVER TAMBO DRIVE. TURN RIGHT INTO BOSCH STREET, TURN LEFT INTO FATIMA BAYAT DRIVE AND TURN RIGHT INTO R24 TO KRUGERSDORP. TURN LEFT INTO N4 TO THE EASTERN DIRECTION. OFFRAMP TO R512 THEN TURN RIGHT INTO 566. TURN LEFT INTO HOSPITAL ROAD THEN RIGHT INTO M17 TO MABOPANE STATION TAXI RANK.

- 7.1.1.5. MABOPANE STATION MAIN TAXI RANK (Origin), polokwane pick `n pay taxi rank (Pietersburg) (Destination) -GPTSH(PMPTA)2721(1001T9520AJX10141809)MABOPANE PIETERSBURG FROM MABOPANE TO HAMMANSKRAAL TURN LEFT INTO R101 TO PIENAARSRIVIER TO JOIN N1 TO THE NORTH & PRCEED STRAIGHT, TURN LEFT INTO NABOOMSPRUIT, DRIVE THROUGH N1 TO MOKOPANE (POTGIETERSRUS). PASS MOKOPANE TOWN TO POLOKWANE [VEHICLE MAY USE N1 FREEWAY PENDING ON PASENGERS OFFLOADING]. INTO GROBELAAR STREET, TURN LEFT INTO DAHL ST & RIGHT INTO EXCELSIOR ST, OFFLOAD & PROCEED ON THE SAME STREET, TURN RIGHT INTO PRESIDENT KRUGER ST TO THE RANK TO OFFLOAD. BACK ON THE SAME ROUTE TO MABOPANE STATION.
- 7.1.1.6. BOSMAN STATION TAXI RANK (Origin), Makhado (Louis Trichardt Rural) (Destination) -GPTSH(PMPTA)2719(1001PF5209EZ10141813)FROM DAIRYMALL CENTRE TURN LEFT INTO BOSMAN STREETAND RIGHT INTO SCHOEMAN STREET, TURN LEFT INTO N1 NORTH FREE WAY AND PROCEED STRAIGHT, TURN LEFT INTO NABOOMSPRUIT, DRIVE THROUGH N1 TO MOKOPANE PREVIOUSLY CALLED POTGIETERSRUS. PASS MOKOPANE TOWN INTO POLOKWANE THROUGH N1 AND INTO GROBELAAR STREET, TURN LEFT INTO LANDROS MAREE STREET AND REJOINT N1 TO THE NORTH, PASS MATOKS INTO MAKHADO.

TURN RIGHT INTO KINGFISHER STREET ANED LEFT INTO BONGENI TAXI RANK OFFLOADAND LOAD BACK THE SAME ROUTE TO TSHEWANE AND RIGHT INTO M8 STORMVOEL ROAD, LEFT INTO C.R SWART HIGHWAY AND TURN RIGHT INTO M5 SOUTPANSBURG, PROCEED STRAIGHT INTO DR SAVAGE STREET AND RIGHT INTO BLOED STREET, TURN LEFT INTO ANDREIES STREET AND RIGHT INTO SCHEIDING STREET, TURN RIGHT INTO BOSMAN STREET ANS LEFT INTO BOSMAN TAXI RANK.

- 7.1.1.7. Dairy Mall (Bosmam Str) (Origin), RANDFONTEIN MAIN TAXI RANK (Destination) -GPTSH(PMPTA)2702(1000L01001G510141960)FROM DAIRY MALL CENTRE INTO BOSMAN ST TURN LEFT INTO JACOB MARE ST LEFT AGAIN INTO SCHUBART (R101). IT WILL AUTOMATICALLY TURN INTO BEN SCHOEMAN HIGHWAY (R28), OFF RAMP INTO N14 TO THE WEST. INTO R28 PAARDEKRAAL DR. TURN LEFT INTO VOORTREKKER RD THEN RIGHT INTO FREDERICK COOPER DR, PROCEED INTO CHAMDOR RD THEN RIGHT INTO ERASMUS ST & INTO LEOPARDVLEI TAXI RANK TO OFFLOAD. BACK ON THE SAME ROUTE INTO R28 PAARDEKRAAL DR. PROCEED INTO MARKET ST & TURN RIGHT INTO KRUGERSDORP TAXI RANK TO OFFLOAD. BACK ON MARKET ST TURN RIGHT INTOMAIN REEF RD. TURN RIGHT INTO CEMETERY ROAD THEN TURN LEFT INTO RAILWAY ST RIGHT INTO 6TH ST THEN RIGHT INTO STATION ST AND TURN RIGHT INTO SUTHERLAND AVE INTO THE RANDFONTEIN TAXI RANK. RETURN BACK TO PRETORIA ON THE SAME ROUTE, ENTER THE TOWN WITH R101 POTGIETER ST. TURN RIGHT INTO BOOM ST INTO BLOED ST TURN LEFT INTO ANDRIES ST. TURN RIGHT INTO SCHEIDING ST THEN RIGHT INTO BOSMAN ST & LEFT INTO DAIRY MALL TAXI RANK.
- 7.1.1.8. Dairy Mall (Bosmam Str) (Origin), BENONI STATION TAXI RANK (Destination) -GPTSH(PMPTA)2704(1000L01000P110141961)FROM DAIRY MALL CENTRE INTO BOSMAN ST TURN RIGHT INTO JACOB MARE ST RIGHT INTO ANDRIES ST TURN RIGHT INTO VAN BOESHOTENST AVE, PROCEED INTO R21 JAN SMUTS HIGHWAY. OFF RAMP INTO R25 THEN HIGH RD, GREAT NORTH RD BUNYANE ST, ST HARPUR AVE, LIVERPOOL ST LUTTON RD, INTO BENONI TAXI RANK. BACK TO PTA ON THE SAME ROUTE INTO V/D

WALT ST INTO BLOED ST TURN LEFT INTO ANDRIES ST. TURN RIGHT INTO SCHEIDING ST THEN RIGHT INTO BOSMAN ST & LEFT INTO DAIRY MALL TAXI RANK.

7.1.1.9. Dairy Mall (Bosmam Str) (Origin), Ellisras (Ellisras) (Destination) -

GPTSH(PMPTA)2706(1000L05201KK10141968)FROM DAIRY MALL CENTRE INTO BOSMAN ST & RIGHT INTO SCHOEMAN ST, TURN LEFT TO N1 NORTH TURN LEFT INTO R33 INTO MODIMOLLE ON POTGIETER ST & PROCEED R33 TO VAALWATER PROCEED AGAIN ON R33 TO ELLISRUS TURN RIGHT INTO R517 LEFT INTO ELLISRUS LONG DIST TAXI RANK. BACK ON THE SAME ROUTE TO PRETORIA & RIGHT INTO STORMVOEL RD (M8). LEFT INTO C.R. SWART HIGHWAY & TURN RIGHT INTO M5 SOUTPANBURG RD, PROCEED STRAIGHT INTO BLOED ST, TURN LEFT INTO ANDRIES ST & RJGHT INTO SCHEIDING ST, TURN RIGHT INTO BOSMAN ST & LEFT INTO THE DAIRY MALL CENTRE TAXI RANK. THE PURPOSE FOR DRIVING THROUGH THE STREETS IS TO OFFLOAD.

7.1.1.1 Dairy Mall (Bosmam Str) (Origin), Vryburg (Vryburg) (Destination) -

GPTSH(PMPTA)2708(1000L062015Y10141969)START AT DAIRY MALL CENTRE SITUATED ON C/O BOSMAN STREET AND JACOB MARE STREET. DRIVE INTO BOSMAN STREET TURN LEFT INTO JACOB MARE STREET THEN TURN LEFT AGAIN INTO R101 SCHUBART STREET. IT WILL AUTOMATICALLY TURN INTO R28 – BEN SCHOEMAN HIGHWAY OFFRAMP TO JOIN N14 TO THE EASTERN DIRECTION TILL YOU TURN RIGHT ON N14 TO VENTERSDORPL PASS THE FOLLOWING TOWNS ON THE SAME ROUTE: COLIGNY, BESIESVLEI, SANNIESHOF, AND DELAREYVILLE. STILL ON THE SAME ROUTE UNTIL YOU REACH A T-JUNCTION TURN RIGHT INTO R34 INTO VRYBURG. TURN LEFT INTO MOLOPE ROAD THEN RIGHT INTO THE TAXI RANK. PASSENGERS MAY BE OFFLOADED ONT ROUTE AND NO PASSENGERS MAY BE LOADED ON THE ROUTE. LOAD AND RETURN ON THE SAME ROUTE BACK TO PRETORIA, ENTER THE TOWN WITH R101- POTGIETER STREET. TURN RIGHT ON BOOM STREET TO THE EAST, TURN RIGHT INTO BLOED STREET. DRIVE INTO THE RANK TO OFF-LOAD AND BACK INTO BLOED STREET TURN LEFT INTO ANDRIES STREET. TURN RIGHT INTO SCHEIDING STREET THEN TURN RIGHT INTO JACOB MARE STREET. BOSMAN STREET AND LEFT INTO THE RANK.

ALTERNATIVE ROUTE TO VRYBURG

START AT DAIRY MALL CENTRE SITUATED ON THE C/O BOSMAN STREET AND JACOB MARE STREET. DRIVE INTO BOSMAN STREET TURN LEFT ON R104-CHURCH STREET TO THE EAST. PROCEED STRAIGHT ON THE SAME ROUTE INTO R27. TURN LEFT INTO R560. TURN LEFT ON R24 INTO MAGALIES TURN RIGHT INTO P47-2 TO DERBY AND PROCEED STRAIGHT THROUGH P47-2 TO KOSTER. TURN LEFT INTO R52 TO LITCHENBURG. TURN LEFT INTO R505 AND RIGHT BACK TO R52 PROCEED TO BESIESVLEI. TURN RIGHT INTO N14 PASSING THE SANNIESHOF & DELAREYVILLE ON THAT ROUTE. STILL ON THE SAME ROUTE UNTIL YOU REACH A T-JUNCTION TURN RIGHT INTO R34 INTO VRYBURG. TURN LEFT INTO MOLOPE ROAD THEN RIGHT INTO THE TAXI RANK. LOAD AND RETURN ON THE SAME ROUTE BACK TO PRETORIA, ENTRE THE TOWN WITH R104 – CHURCH STREET TURN LEFT INTO DF MALAN DRIVE. TURN RIGHT INTO BLOED STREET. DRIVE INTO THE RANK TO OFF-LOAD AND BACK INTO BLOED STREET TURN LEFT INTO ANDRIES STREET. TURN RIGHT INTO RIGHT INTO RIGHT BOSMAN STREET AND LEFT INTO THE RANK.

7.1.1.1 Dairy Mall (Bosmam Str) (Origin), Fetakgomo Rural (Destination) -

GPTSH(PMPTA)2709(1000L051005L10141971)BOSMAN (DAIRY MALL TAXI RANK) APPEL/GA-NKOANA FROM DAIRY MALL CENTRE INTO BOSMAN ST & RIGHT INTO SCHOEMAN ST, TURN LEFT TO N1 NORTH RIGHT TO ZAMBEZI DR LEFT TO MOLOTO RD (R573) PASS MOLOTO, KWA-MHLANGA, KWAGGAFONTEIN, SIYABUSWA. PROCEED STRAIGHT THROUGH MARBLE HALL PROCEED INTO 1ST ST TURN RIGHT FICUSS ST PROCEED STRAIGHT ON THE GRAVEL ROAD TO APEL (GA-NKOANA) VILLAGE TAXI RANK. BACK ON THE SAME ROUTE TO PRETORIA & RIGHT INTO STORMVOEL RD (M8). LEFT INTO C.R. SWART HIGHWAY & TURN RIGHT INTO MS SOUTPANBURG RD, PROCEED STRAIGHT INTO BLOED ST, TURN LEFT INTO ANDRIES ST & RJGHT INTO SCHEIDING ST, TURN RIGHT INTO BOSMAN ST & LEFT INTO THE DAIRY MALL CENTRE TAXI RANK. THE PURPOSE FOR DRIVING THROUGH THE STREETS IS TO OFFLOAD.

7.1.1.1 Dairy Mall (Bosmam Str) (Origin), Tzaneen (Tzaneen) (Destination) -GPTSH(PMPTA)2711(1000L05208Q010141973)FROM DAIRY MALL CENTRE TURN LEFT INTO BOSMAN STREET AND RIGHT INTO SCHOEMAN STREET, TURN LEFT INTO N1 TO MOKOPANE (POTGIETERSRUS), PASS MAKOPANE TOWN INTO POLOKWANE THROUHG N1, PROCEED INTO GROBLER STREET, PROCEED INTO R71, PROCEED INTO BOYNE, OFF LOAD AND PROCEED TO HANNEBURG OFFLOAD AND PROCEED INTO MAKGOBASKLOOF, PROCEEED STRAIGHT THROUGH R71 TO TZANEEN AND TURN LEFT INTO AGATTA STREET, TURN RIHGT INTO CLAUDE WEATLEY STREET, TURN RIHGT INTO PICK N' PAY PUSELA TAXI RANK, OFF LOAD AND RETURN BACK THE SAME UNTIL TURN RIHGT INTO M8 STORMVOEL ROAD PRETORIA, TURN LEFT INTO CR SWART HIGH WAY AND TURN RIHGT INTO M5 SOUTPANSBURG, PROCEED STRAIHGT INTO DR. SAVAGE STREET AND RIGHT INTO BLOED STREET, TURN LEFT INTO ANDRIES STREET AND TURN RIGHT INTO SCHEIDING STREET, TURN RIGHT INTO BOSMAN AND LEFT INTO BOSMAN TAXI RANK

ALTERNATIVE ROUTE

FROM DAIRY MALL CENTER TURN LEFT INTO BOSMAN STREET AND RIGHT INTO SCHOEMAN STREET, TURN LEFT INTO N1 NORTH FREE WAY AND PROCEED STRAIGHT, TURN LEFT INTO NABOOMSPRUIT, DRIVE THROUGH N1 TO MOKOPANE PREVIOUSLY CALLED POTGIETERSRUS. PASS MOKOPANE TOWN INTO POLOKWANE THROUGH N1 AND INTO GLOBERLAAR STREET, PROCEED STRAIGHT INTO R56, PROCEED STRAIGHT AND DROP OFF AT GA-SEKGOPO VILLAGE, PROCEED STRAIGHT INTO MOEKETSI VILLAGE, PROCEED STRAIGHT AND DROP OFF AT GA-SEKGOPO VILLAGE, PROCEED STRAIGHT INTO MOEKETSI VILLAGE, PROCEED STRAIGHT AND TURN LEFT INTO MODJADJI'S KRILL ROUTE, PROCEED AND TURN LEFT INTO GAKGAPANE VILLAGE, DROP OFF, RETURN TO MODJADJI'S KRIAL ROUTE AND PROCEED TO TURN LEFT INTO R526, PROCEED SOUTH WARDS INTO MODJADJI'S KLOOF, PROCEED STRAIGHT AND TURN LEFT INTO DANNIE JOUBERT STREET IN TZANEEN, TURN LEFT INTO AGATHA STREET PROCEED NORTHWARDS, AND TURN RIGHT INTO CLAUDE WHEATLEY STREET, AND TURN NITO PICK N PAY PUSELA TAXI RANK, OFF LOAD AND RETURN BACK THE SAME ROUTE TO PRETORIA AND TURN RIGHT INTO M8 STORMVOEL ROAD, LEFT INTO C.R SWART HIGH WAY AND TURN RIGHT INTO M5 SOUTPANSBURG, PROCEED STRAIGHT INTO DR. SAVAGE STREET AND RIGHT INTO BOSMAN STREET, TURN LEFT INTO BOSMAN TAXI RANK. THE PURPOSE OF DRIVING THROUGH THE ABOVE

7.1.1.1 Dairy Mall (Bosmam Str) (Origin), Kimberley Taxi Rank (Destination) -GPTSH(PMPTA)2710(1000L090011V10141972)FROM DAIRY MALL CENTRE INTO BOSMAN ST TURN LEFT INTO JACOB MARE ST LEFT AGAIN INTO SCHUBART (R101). IT WILL AUTOMATICALLY TURN INTO BEN SCHOEMAN HIGHWAY (R28), OFF RAMP INTO N14 TO THE WEST. INTO R28 PAARDEKRAAL DR. THEN TURN RIGHT INTO MAIN REEF ROAD TTHROUGH RANDFONTEIN TURN RIGHT INTO N12 PASSING THROUGH POTCHESTROOM,KLERKSDORP, WOLMARANSSTAD,BLOEMHOF,CHRISTIANA, WARRENTON INTO KIMBERLY USING THE EASIEST STREETS TO THE LONG DISTANCE TAXI RANK. BACK ON THE SAME ROUTE TO PRETORIA.

7.1.1.1 Dairy Mall (Bosmam Str) (Origin), Bushbuckridge (Bushbuckridge Rural) (Destination) -

GPTSH(PMPTA)2712(1000L0820AMP10141974)FROM DAIRY MALL CENTRE TURN LEFT INTO BOSMAN STREET AND RIGHT INTO SCHOEMAN STREET, PROCEED STRAIGHT AND PASS THE FOLLOWING TOWNS BROKONSPRUIT, WITBANK, MIDDLEBURG, BELFAST, WATERVAL BOVEN, INTO NELSPRUIT THROUGH N4 AND TURN LEFT INTO GENERAL DAN PIENAAR(R40) AND TURN RIGHT INTO ANDREW STREET AND INTO HERSHAL STREET AND PROCEED INTO ANDREW STREET AND RIGHT INTO GENERAL DAN PIENAAR (R40) INTO WHITE RIVER PROCEED INTO KRUGER PARK STREET AND TURN RIGHT INTO THEO KLEINHANS STREET AND RIGHT INTO THE TAXI RANK. OFFLOAD AND BACK TO THEO KLEINHANS STREET (R538) PROCEED STRAIGHT INTO HAZYVIEW AND THE ROAD TURNS TO R40 AND PROCEED STRAIGHT WITH R40 PASS MARITI ON THE SAME ROUTE INTO BUSHBUCKRIDGE ON THAT ROUTE AND TURN LEFT INTO MAHIA TAXI RANK. PROCEED THROUGH R40 TO ACKON HOEK OFFLOAD AND LOAD BACK.

FROM BUSHBUCKRIDGE

INTO R40 VIA THE SAME ROUTE INTO WHITE RIVER TIL MIDDLEBURG TURN RIGHT TO FONTEIN ROAD. TURN LEFT INTO R555 AND OFFLOAD. TURN LEFT INTO KERK STREET AND PROCEED ON MIDDLEBURG ROAD R555 THEN INTO VOORTREKKER ROAD TURN RIGHT INTO MAIN STREET TURN RIGHT INTO EADIE STREET INTO THE TAXI RANK. BACK ON EADIE STREET AND PROCEED ON R555 INTO N4 TO THE WEST OF PRETORIA. OFFRAM ON R25 TO THE RIGHT. TURN LEFT INTO R104 –CHRUCH STREET AND OFFLOAD INSIDE THE TAXI RANK. PROCEED WITH R104 (CHURCH STREET) THEN TURN LEFT TO N4 INTO PRETORIUS STREET. TURN RIGHT INTO VAN DER WALT STREET OFFLOAD ON THE CORNER OF BLOED STREET AND TURN LEFT INTO BLOED STREET. TURN LEFT INTO STREET. TURN RIGHT INTO BOOM STREET RIGHT INTO SCHUBART STREET AND LEFT INTO JACOB MARE, RIGHT INTO DAIRY MALL TAXI RANK.

ALTERNATIVE ROUTE

FROM BUSHBUCKRIDGE ON R533 AND INTO GRASKOP AND ROCKY RAPID STREET OUT ON R533. TURN LEFT INTO R36 LYDENBURG WITH VILJOEN STREET BACK INTO R36 LYDENBURG WITH VILJOEN STREET BACK INTO R36 LYDENBURG WITH VILJOEN STREET BACK INTO R36 TURN RIGHT R540 TO DULLSTROOM AND ON THE SAME ROUTE TO BELFAST IN VOORTREKKER STREET AND TURN LEFT INTO VERMOOTER STREET (R33) AND RIGHT INTO N4.

- 7.1.1.1 Dairy Mall (Bosmam Str) (Origin), Lebowakgomo (Lepelle-Nkumpi Rural) (Destination) -GPTSH(PMPTA)2713(1000L052097V10141976)FROM DAIRY MALL CENTRE INTO BOSMAN ST TURN RIGHT INTO SCHOEMAN ST, TURN LEFT INTO N1 NORTH & PROCEED STRAIGHT TURN RIGHT R55 TO CONDRINGTON PASSING SETTLERS, TUINPLAAS, ROEDTAN, OFFLOAD ZEBIDIELA TAXI RANK. PROCEED TO LEBOWAKGOMO[ZONE F] TAXI RANK OFFLOAD & PROCEED TO[ZONEO A] TAXI RANK. BACK ON THE SAME ROUTE TO PRETORIA & RIGHT INTO STORMVOEL RD (M8). LEFT INTO C.R. SWART HIGHWAY & TURN RIGHT INTO M5 SOUTPANBURG RD, PROCEED STRAIGHTINTO BLOED ST, TURN LEFT INTO ANDRIES ST & RJGHT INTO SCHEIDING ST, TURN RIGHT INTO BOSMAN ST & LEFT INTO THE DAIRY MALL CENTRE TAXI RANK. THE PURPOSE FOR DRIVING THROUGH THE STREETS IS TO OFFLOAD.
- 7.1.1.1 Dairy Mall (Bosmam Str) (Origin), Giyani Taxi Rank (Destination) -GPTSH(PMPTA)2715(1000L05001EP10141977)FROM DAIRY MALL CENTRE TURN INTO BOSMAN STREET & RIGHT INTO SCHOEMAN STREET , TURN LEFT INTO N1 NORTH FREEWAY & PRCEED STRAIGHT, TURN LEFT

INTO NABOOMSPRUIT, DRIVE THROUGH N1 TO MOKOPANE (POTGIETERSRUS). PASS MOKOPANE TOWN TO POLOKWANE ON N1 STILL. INTO GROBELAAR STREET, TURN LEFT INTO R81 PROCEED STRAIGHT INTO THABAMOOPO, TURN RIGHT TO R36 & LEFT TO R81. STRAIGHT TO GIYANI TOWN TURN RIGHT INTO MAIN STREET RIGHT INTO THE GIYANI TAXI RANK. BACK ON THE SAME ROUTE TO PRETORIA & RIGHT INTO STORMVOEL RD (M8). LEFT INTO C.R. SWART HIGHWAY & TURN RIGHT INTO M5 SOUTPANBURG RD, PROCEED STRAIGHTINTO BLOED ST, TURN LEFT INTO ANDRIES ST & RJGHT INTO SCHEIDING ST, TURN RIGHT INTO BOSMAN ST & LEFT INTO THE DAIRY MALL CENTRE TAXI RANK. THE PURPOSE FOR DRIVING THROUGH THE STREETS IS TO OFFLOAD.

7.1.1.1 Dairy Mall (Bosmam Str) (Origin), GERMISTON STATION MAIN TAXI RANK (Destination) -GPTSH(PMPTA)2703(1000L01001N310141980)FROM DAIRY MALL CENTRE INTO BOSMAN ST TURN LEFT INTO JACOB MARE ST LEFT AGAIN INTO SCHUBART (R101). IT WILL AUTOMATICALLY TURN INTO BEN SCHOEMAN HIGHWAY (R28), OFF RAMP INTO N3 & OFFRAMP TO M2. TURN RIGHT INTO REFINERY RD TURN LEFT INTO JACK ST & WILL PROCEED INTO PARK AVE & TURN RIGHT INTO RAILWAY ST & LEFT INTO GERMISTON TAXI RANK. RETURN BACK TO PRETORIA. INTO 1ST AVE TURN RIGHT INTO LELLPOIDT ST TURN LEFT INTO PARK PROCEED INTO JACK ST INTO M2 THEN INTO N3 NORTH. JOIN N1 NORHT INTO R28(BEN SCHOEMAN HIGHWAY) INTO R101 POTGIETER ST, TURN RIGHT INTO BOOM ST INTO BI OED ST TURN LEFT INTO ANDRIES ST. TURN RIGHT INTO SCHEIDING ST

TURN RIGHT INTO BOOM ST INTO BLOED ST TURN LEFT INTO ANDRIES ST. TURN RIGHT INTO SCHEIDING ST THEN RIGHT INTO BOSMAN ST & LEFT INTO DAIRY MALL TAXI RANK.

7.1.1.1 Dairy Mall (Bosmam Str) (Origin), Ladybrand (Ladybrand) (Destination) -

GPTSH(PMPTA)2716(1000L072012T10141978)BOSMAN (DAIRY MALL TAXI RANK)- FICKSBURG START AT DAIRY MALL CENTRE SITUATED ON C/O BOSMAN STREET AND JACOB MARE STREET. DRIVE INTO BOSMAN STREET TURN LEFT INTO JACOB MARE STREET THEN TURN LEFT AGAIN INTO R101 0 SCHUBART STREET. IT WILL AUTOMATICALLY TURN INTO R28 – BEN SCHOEMAN HIGHWAY TURN LEFT INTO N3 AND TURN RIGHT INTO N12 AND TURN LEFT INTO R59 PROCEED STRAIGHT PASS VEREENIGING AND TURN LEFT INTO R716, TURN RIGHT INTO R82, THEN LEFT INTO R57 PASS HEILBRON TO PIETERSTEIN AND RIGHT INTO R707 PASS LENDLEY AND ARLINGTON INTO N5 AND RIGHT INTO R70 TO ROSENDAAL TAOWN RIGHT INTO R26 AND TURN LEFT INTO R76 AND TURN LEFT INTO R76 AND TURN LEFT INTO R77 PASS HEILBRON TO PIETERSTEIN AND RIGHT INTO R70 PASS LENDLEY AND ARLINGTON INTO N5 AND RIGHT INTO R70 TO ROSENDAAL TAOWN RIGHT INTO R26 AND TURN LEFT INTO EINDE STREET AND LEFT INTO FICKSBURG TAXI RANK. OFFLOAD AND LOADBACK ON THE SAME ROUTE BACK TO PRETORIA, ENTER THE TOWN WITH R101 – POTGIETER STREET. TURN RIGHT INTO BOOM STREET TURN RIGHT INTO BLOED STREET. DRIVE INTO THE RANK TO OFFLOAD AND BACK INTO BLOED STREET TURN LEFT INTO ANDRIES STREET. TURN RIGHT INTO SCHEDING STREET THEN TURN RIGHT INTO ANDRIES STREET. TURN RIGHT INTO SCHEDING STREET THEN TURN RIGHT INTO BOSMAN STREET AND LEFT INTO THE TAXI RANK.

ALTERNATIVE ROUTE

FROM PETURS STEYN PROCEED ON R57 REITZ AND TURN RIGHT INTO R26 TO BETHLEHAEM THEN PROCEED THROUGH KLOOF ROAD TO R26 INTO FOURIESBURG. PASS FOURISBURG THROUGH R26 TO FICKSBURG. ALTERNATIVE:

START AT DAIRY MALL CENTER SITUATED ON BOSMAN STREET AND JACOB MARE STREET. DRIVE INTO BOSMAN STREET TURN LEFT INTO JACOB MARE STREET AND TURN LEFT AGAIN INTO R101 SCHUBART STREET.

IT WILL AUTOMATICALLY TURN INTO R28-BEN SCHOEMAN HIGH WAY THEN TURN LEFT INTO N3 AND TURN RIGHT INTO N12 AND TURN LEFT INTO R59 PROCEED STRAIGHT AND PASS VEREENIGING AND TURN LEFT INTO R716, TURN RIGHT INTO R82, THEN LEFT INTO R57 PASS HEILBRON TO PIETER STEIN AND RIGHT INTO R707 PASS LENDLEY AND ARLINGTON INTO N5 AND RIGHT INTO R70 TO ROSENDAAL TOWN AND TURN RIGHT INTO R26 AND TURN LEFT INTO EINDE STREET AND LEFT INTO FICKSBURG TAXI RANK. OFF LOAD AND LOAD BACK ON THE SAME ROUTE BACK TO PRETORIA, ENTER THE TOWN WITH THE R101 POTGIETER STREET. TURN RIGHT ON BOOM STREET TO THE EAST, TURN RIGHT INTO BLOED STREET. DRIVE INTO THE RANK TO OFF LOAD AND BACK TO BLOED STREET TURN LEFT INTO ANDRIES STREET.

TURN RIGHT INTO SCHEINDING STREET THEN TURN RIGHT INTO BOSMAN STREET AND LEFT INTO THE RANK.

ALTERNATIVE:

FROM PETRUS STEYN PROCEED ONR57 REITZ AND TURN RIGHT INTO R26 TO BETHLEHEM THEN PROCEED THROUGH KLOOF ROAD TO R26 INTO FOURIESBURG. PASS FOURIESBURG THROUGH R26 TO FICKSBURG.

 1) AOGPGP012085	53 2) CC LINDOKUHLE TAXI SERVICE 1998/036431/23	3) 2203 BLOCK F, SOSHANGUVE, TSHWANE, 0152
9	1990/030431/23	Pretoria Mabopane Pietersburg Taxi Association
not available	New OL	5) 1 x 21 (Seating)
6)		Gazette Number: GPGTSHW816 (13 Dec 2016)

7.1.) Proposed List of Routes

7.1.1.) Minibus taxi-type service

7.1.1.1. Dairy Mall (Bosmam Str) (Origin), GERMISTON STATION MAIN TAXI RANK (Destination) -GPTSH(PMPTA)2703(1000L01001N310141980)FROM DAIRY MALL CENTRE INTO BOSMAN ST TURN LEFT INTO JACOB MARE ST LEFT AGAIN INTO SCHUBART (R101). IT WILL AUTOMATICALLY TURN INTO BEN SCHOEMAN HIGHWAY (R28), OFF RAMP INTO N3 & OFFRAMP TO M2. TURN RIGHT INTO REFINERY RD TURN LEFT INTO JACK ST & WILL PROCEED INTO PARK AVE & TURN RIGHT INTO RAILWAY ST & LEFT INTO GERMISTON TAXI RANK. RETURN BACK TO PRETORIA. INTO 1ST AVE TURN RIGHT INTO LELLPOIDT ST TURN LEFT INTO PARK PROCEED INTO JACK ST INTO M2 THEN INTO N3 NORTH. JOIN N1 NORHT INTO R28(BEN SCHOEMAN HIGHWAY) INTO R101 POTGIETER ST, TURN BICHT INTO POOM ST INTO R10 OFD ST TURN LEFT INTO ANDRIES ST. TURN RICHT INTO SCHEIDING ST

TURN RIGHT INTO BOOM ST INTO BLOED ST TURN LEFT INTO ANDRIES ST. TURN RIGHT INTO SCHEIDING ST THEN RIGHT INTO BOSMAN ST & LEFT INTO DAIRY MALL TAXI RANK.

7.1.1.2. Dairy Mall (Bosmam Str) (Origin), Ladybrand (Ladybrand) (Destination) -

GPTSH(PMPTA)2716(1000L072012T10141978)BOSMAN (DAIRY MALL TAXI RANK)- FICKSBURG START AT DAIRY MALL CENTRE SITUATED ON C/O BOSMAN STREET AND JACOB MARE STREET. DRIVE INTO BOSMAN STREET TURN LEFT INTO JACOB MARE STREET THEN TURN LEFT AGAIN INTO R101 0 SCHUBART STREET. IT WILL AUTOMATICALLY TURN INTO R28 – BEN SCHOEMAN HIGHWAY TURN LEFT INTO N3 AND TURN RIGHT INTO N12 AND TURN LEFT INTO R59 PROCEED STRAIGHT PASS VEREENIGING AND TURN LEFT INTO R716, TURN RIGHT INTO R82, THEN LEFT INTO R57 PASS HEILBRON TO PIETERSTEIN AND RIGHT INTO R707 PASS LENDLEY AND ARLINGTON INTO N5 AND RIGHT INTO R70 TO ROSENDAAL TAOWN RIGHT INTO R26 AND TURN LEFT INTO ESTREET AND LEFT INTO FICKSBURG TAXI RANK. OFFLOAD AND LOADBACK ON THE SAME ROUTE BACK TO PRETORIA, ENTER THE TOWN WITH R101 – POTGIETER STREET. TURN RIGHT INTO BOOM STREET TO THE EAST, TURN RIGHT INTO BLOED STREET. DRIVE INTO THE RANK TO OFFLOAD AND BACK INTO BLOED STREET TURN LEFT INTO ANDRIES STREET. TURN RIGHT INTO SCHEDING STREET THEN TURN RIGHT INTO ANDRIES STREET. TURN RIGHT INTO SCHEDING STREET THEN TURN RIGHT INTO BOSMAN STREET AND LEFT INTO ANDRIES STREET. TURN RIGHT INTO SCHEDING STREET THEN TURN RIGHT INTO BLOED STREET AND LEFT INTO ANDRIES STREET. TURN RIGHT INTO SCHEDING STREET THEN TURN RIGHT INTO BLOED STREET AND LEFT INTO ANDRIES STREET. TURN RIGHT INTO SCHEDING STREET THEN TURN RIGHT INTO BLOED STREET AND LEFT INTO ANDRIES STREET. TURN RIGHT INTO SCHEDING STREET THEN TURN RIGHT INTO BLOED STREET AND LEFT INTO ANDRIES STREET. TURN RIGHT INTO SCHEDING STREET THEN TURN RIGHT INTO BLOED STREET AND LEFT INTO ANDRIES STREET. TURN RIGHT INTO SCHEDING STREET THEN TURN RIGHT INTO BOSMAN STREET AND LEFT INTO ANDRIES STREET. TURN RIGHT INTO SCHEDING STREET THEN TURN RIGHT INTO BOSMAN STREET AND LEFT INTO THE TAXI RANK.

ALTERNATIVE ROUTE

FROM PETURS STEYN PROCEED ON R57 REITZ AND TURN RIGHT INTO R26 TO BETHLEHAEM THEN PROCEED THROUGH KLOOF ROAD TO R26 INTO FOURIESBURG. PASS FOURISBURG THROUGH R26 TO FICKSBURG. ALTERNATIVE:

START AT DAIRY MALL CENTER SITUATED ON BOSMAN STREET AND JACOB MARE STREET. DRIVE INTO BOSMAN STREET TURN LEFT INTO JACOB MARE STREET AND TURN LEFT AGAIN INTO R101 SCHUBART STREET.

IT WILL AUTOMATICALLY TURN INTO R28-BEN SCHOEMAN HIGH WAY THEN TURN LEFT INTO N3 AND TURN RIGHT INTO N12 AND TURN LEFT INTO R59 PROCEED STRAIGHT AND PASS VEREENIGING AND TURN LEFT INTO R716, TURN RIGHT INTO R82, THEN LEFT INTO R57 PASS HEILBRON TO PIETER STEIN AND RIGHT INTO R707 PASS LENDLEY AND ARLINGTON INTO N5 AND RIGHT INTO R70 TO ROSENDAAL TOWN AND TURN RIGHT INTO R26 AND TURN LEFT INTO EINDE STREET AND LEFT INTO FICKSBURG TAXI RANK. OFF LOAD AND LOAD BACK ON THE SAME ROUTE BACK TO PRETORIA, ENTER THE TOWN WITH THE R101 POTGIETER STREET. TURN RIGHT ON BOOM STREET TO THE EAST, TURN RIGHT INTO BLOED STREET. DRIVE INTO THE RANK TO OFF LOAD AND BACK TO BLOED STREET TURN LEFT INTO ANDRIES STREET. TURN RIGHT INTO SCHEINDING STREET THEN TURN RIGHT INTO BOSMAN STREET AND LEFT INTO THE RANK.

ALTERNATIVE:

FROM PETRUS STEYN PROCEED ONR57 REITZ AND TURN RIGHT INTO R26 TO BETHLEHEM THEN PROCEED THROUGH KLOOF ROAD TO R26 INTO FOURIESBURG. PASS FOURIESBURG THROUGH R26 TO FICKSBURG.

7.1.1.3. Dairy Mall (Bosmam Str) (Origin), Giyani Taxi Rank (Destination) -

GPTSH(PMPTA)2715(1000L05001EP10141977)FROM DAIRY MALL CENTRE TURN INTO BOSMAN STREET & RIGHT INTO SCHOEMAN STREET, TURN LEFT INTO N1 NORTH FREEWAY & PRCEED STRAIGHT, TURN LEFT INTO NABOOMSPRUIT, DRIVE THROUGH N1 TO MOKOPANE (POTGIETERSRUS). PASS MOKOPANE TOWN TO POLOKWANE ON N1 STILL. INTO GROBELAAR STREET, TURN LEFT INTO R81 PROCEED STRAIGHT INTO THABAMOOPO, TURN RIGHT TO R36 & LEFT TO R81. STRAIGHT TO GIYANI TOWN TURN RIGHT INTO MAIN STREET RIGHT INTO THE GIYANI TAXI RANK. BACK ON THE SAME ROUTE TO PRETORIA & RIGHT INTO STORMVOEL RD (M8). LEFT INTO C.R. SWART HIGHWAY & TURN RIGHT INTO M5 SOUTPANBURG RD, PROCEED STRAIGHTINTO BLOED ST, TURN LEFT INTO ANDRIES ST & RJGHT INTO SCHEIDING ST, TURN RIGHT INTO THE DAIRY MALL CENTRE TAXI RANK. THE PURPOSE FOR DRIVING THROUGH THE STREETS IS TO OFFLOAD.

7.1.1.4. Dairy Mall (Bosmam Str) (Origin), Lebowakgomo (Lepelle-Nkumpi Rural) (Destination) -

GPTSH(PMPTA)2713(1000L052097V10141976)FROM DAIRY MALL CENTRE INTO BOSMAN ST TURN RIGHT INTO SCHOEMAN ST, TURN LEFT INTO N1 NORTH & PROCEED STRAIGHT TURN RIGHT R55 TO CONDRINGTON PASSING SETTLERS, TUINPLAAS, ROEDTAN, OFFLOAD ZEBIDIELA TAXI RANK. PROCEED TO LEBOWAKGOMO[ZONE F] TAXI RANK OFFLOAD & PROCEED TO[ZONEO A] TAXI RANK. BACK ON THE SAME ROUTE TO PRETORIA & RIGHT INTO STORMVOEL RD (M8). LEFT INTO C.R. SWART HIGHWAY & TURN RIGHT INTO M5 SOUTPANBURG RD, PROCEED STRAIGHTINTO BLOED ST, TURN LEFT INTO ANDRIES ST & RJGHT INTO SCHEIDING ST, TURN RIGHT INTO BOSMAN ST & LEFT INTO THE DAIRY MALL CENTRE TAXI RANK. THE PURPOSE FOR DRIVING THROUGH THE STREETS IS TO OFFLOAD.

7.1.1.5. Dairy Mall (Bosmam Str) (Origin), Bushbuckridge (Bushbuckridge Rural) (Destination) -

GPTSH(PMPTA)2712(1000L0820AMP10141974)FROM DAIRY MALL CENTRE TURN LEFT INTO BOSMAN STREET AND RIGHT INTO SCHOEMAN STREET, PROCEED STRAIGHT AND PASS THE FOLLOWING TOWNS BROKONSPRUIT, WITBANK, MIDDLEBURG, BELFAST, WATERVAL BOVEN, INTO NELSPRUIT THROUGH N4 AND TURN LEFT INTO GENERAL DAN PIENAAR(R40) AND TURN RIGHT INTO ANDREW STREET AND INTO HERSHAL STREET AND PROCEED INTO ANDREW STREET AND RIGHT INTO GENERAL DAN PIENAAR (R40) INTO WHITE RIVER PROCEED INTO KRUGER PARK STREET AND TURN RIGHT INTO THEO KLEINHANS STREET AND RIGHT INTO THE TAXI RANK. OFFLOAD AND BACK TO THEO KLEINHANS STREET (R538) PROCEED STRAIGHT INTO HAZYVIEW AND THE ROAD TURNS TO R40 AND PROCEED STRAIGHT WITH R40 PASS MARITI ON THE SAME ROUTE INTO BUSHBUCKRIDGE ON THAT ROUTE AND TURN LEFT INTO MAHIA TAXI RANK. PROCEED THROUGH R40 TO ACKON HOEK OFFLOAD AND LOAD BACK.

FROM BUSHBUCKRIDGE

INTO R40 VIA THE SAME ROUTE INTO WHITE RIVER TIL MIDDLEBURG TURN RIGHT TO FONTEIN ROAD. TURN LEFT INTO R555 AND OFFLOAD. TURN LEFT INTO KERK STREET AND PROCEED ON MIDDLEBURG ROAD R555 THEN INTO VOORTREKKER ROAD TURN RIGHT INTO MAIN STREET TURN RIGHT INTO EADIE STREET INTO THE TAXI RANK. BACK ON EADIE STREET AND PROCEED ON R555 INTO N4 TO THE WEST OF PRETORIA. OFFRAM ON R25 TO THE RIGHT. TURN LEFT INTO R104 –CHRUCH STREET AND OFFLOAD INSIDE THE TAXI RANK. PROCEED WITH R104 (CHURCH STREET) THEN TURN LEFT TO N4 INTO PRETORIUS STREET. TURN RIGHT INTO VAN DER WALT STREET OFFLOAD ON THE CORNER OF BLOED STREET AND TURN LEFT INTO BLOED STREET. TURN LEFT INTO SCHUBART STREET AND LEFT INTO JACOB MARE, RIGHT INTO DAIRY MALL TAXI RANK.

ALTERNATIVE ROUTE

FROM BUSHBUCKRIDGE ON R533 AND INTO GRASKOP AND ROCKY RAPID STREET OUT ON R533. TURN LEFT INTO R36 LYDENBURG WITH VILJOEN STREET BACK INTO R36 LYDENBURG WITH VILJOEN STREET BACK INTO R36 LYDENBURG WITH VILJOEN STREET BACK INTO R36 TURN RIGHT R540 TO DULLSTROOM AND ON THE SAME ROUTE TO BELFAST IN VOORTREKKER STREET AND TURN LEFT INTO VERMOOTER STREET (R33) AND RIGHT INTO N4.

7.1.1.6. Dairy Mall (Bosmam Str) (Origin), Tzaneen (Tzaneen) (Destination) -

GPTSH(PMPTA)2711(1000L05208Q010141973)FROM DAIRY MALL CENTRE TURN LEFT INTO BOSMAN STREET AND RIGHT INTO SCHOEMAN STREET, TURN LEFT INTO N1 TO MOKOPANE (POTGIETERSRUS), PASS MAKOPANE TOWN INTO POLOKWANE THROUHG N1, PROCEED INTO GROBLER STREET, PROCEED INTO R71, PROCEED INTO BOYNE, OFF LOAD AND PROCEED TO HANNEBURG OFFLOAD AND PROCEED INTO MAKGOBASKLOOF, PROCEEED STRAIGHT THROUGH R71 TO TZANEEN AND TURN LEFT INTO AGATTA STREET, TURN RIHGT INTO CLAUDE WEATLEY STREET, TURN RIHGT INTO PICK N' PAY PUSELA TAXI RANK, OFF LOAD AND RETURN BACK THE SAME UNTIL TURN RIHGT INTO M8 STORMVOEL ROAD PRETORIA, TURN LEFT INTO CR SWART HIGH WAY AND TURN RIHGT INTO M5 SOUTPANSBURG, PROCEED STRAIHGT INTO DR. SAVAGE STREET AND RIGHT INTO BLOED STREET, TURN LEFT INTO ANDRIES STREET AND TURN RIGHT INTO SCHEIDING STREET, TURN RIGHT INTO BOSMAN AND LEFT INTO BOSMAN TAXI RANK

ALTERNATIVE ROUTE

FROM DAIRY MALL CENTER TURN LEFT INTO BOSMAN STREET AND RIGHT INTO SCHOEMAN STREET, TURN LEFT INTO N1 NORTH FREE WAY AND PROCEED STRAIGHT, TURN LEFT INTO NABOOMSPRUIT, DRIVE THROUGH N1 TO MOKOPANE PREVIOUSLY CALLED POTGIETERSRUS. PASS MOKOPANE TOWN INTO POLOKWANE THROUGH N1 AND INTO GLOBERLAAR STREET, PROCEED STRAIGHT INTO R56, PROCEED STRAIGHT AND DROP OFF AT GA-SEKGOPO VILLAGE, PROCEED STRAIGHT INTO MOEKETSI VILLAGE, PROCEED STRAIGHT AND DROP OFF AT GA-SEKGOPO VILLAGE, PROCEED STRAIGHT INTO MOEKETSI VILLAGE, PROCEED STRAIGHT AND TURN LEFT INTO MODJADJI'S KRILL ROUTE, PROCEED AND TURN LEFT INTO GAKGAPANE VILLAGE, DROP OFF, RETURN TO MODJADJI'S KRILL ROUTE, PROCEED AND TURN LEFT INTO GAKGAPANE VILLAGE, DROP OFF, RETURN TO MODJADJI'S KLOOF, PROCEED STRAIGHT AND TURN LEFT INTO MODJADJI'S KLOOF, PROCEED STRAIGHT AND TURN LEFT INTO DANNIE JOUBERT STREET IN TZANEEN, TURN LEFT INTO AGATHA STREET PROCEED NORTHWARDS, AND TURN RIGHT INTO CLAUDE WHEATLEY STREET, AND TURN INTO PICK N PAY PUSELA TAXI RANK, OFF LOAD AND RETURN BACK THE SAME ROUTE TO PRETORIA AND TURN RIGHT INTO M8 STORMVOEL ROAD, LEFT INTO C.R SWART HIGH WAY AND TURN RIGHT INTO MS SOUTPANSBURG, PROCEED STRAIGHT INTO DR. SAVAGE STREET AND RIGHT INTO BOSMAN STREET, TURN LEFT INTO BOSMAN TAXI RANK. THE PURPOSE OF DRIVING THROUGH THE ABOVE

7.1.1.7. Dairy Mall (Bosmam Str) (Origin), Kimberley Taxi Rank (Destination) -

GPTSH(PMPTA)2710(1000L090011V10141972)FROM DAIRY MALL CENTRE INTO BOSMAN ST TURN LEFT INTO JACOB MARE ST LEFT AGAIN INTO SCHUBART (R101). IT WILL AUTOMATICALLY TURN INTO BEN SCHOEMAN HIGHWAY (R28), OFF RAMP INTO N14 TO THE WEST. INTO R28 PAARDEKRAAL DR. THEN TURN RIGHT INTO MAIN REEF ROAD TTHROUGH RANDFONTEIN TURN RIGHT INTO N12 PASSING THROUGH

POTCHESTROOM, KLERKSDORP,

WOLMARANSSTAD, BLOEMHOF, CHRISTIANA, WARRENTON INTO KIMBERLY USING THE EASIEST STREETS TO THE LONG DISTANCE TAXI RANK. BACK ON THE SAME ROUTE TO PRETORIA.

7.1.1.8. Dairy Mall (Bosmam Str) (Origin), Fetakgomo Rural (Destination) -

GPTSH(PMPTA)2709(1000L051005L10141971)BOSMAN (DAIRY MALL TAXI RANK) APPEL/GA-NKOANA FROM DAIRY MALL CENTRE INTO BOSMAN ST & RIGHT INTO SCHOEMAN ST, TURN LEFT TO N1 NORTH RIGHT TO ZAMBEZI DR LEFT TO MOLOTO RD (R573) PASS MOLOTO ,KWA-MHLANGA, KWAGGAFONTEIN,SIYABUSWA. PROCEED STRAIGHT THROUGH MARBLE HALL PROCEED INTO 1ST ST TURN RIGHT FICUSS ST PROCEED STRAIGHT ON THE GRAVEL ROAD TO APEL (GA-NKOANA) VILLAGE TAXI RANK. BACK ON THE SAME ROUTE TO PRETORIA & RIGHT INTO STORMVOEL RD (M8). LEFT INTO C.R. SWART HIGHWAY & TURN RIGHT INTO M5 SOUTPANBURG RD, PROCEED STRAIGHT INTO BLOED ST, TURN LEFT INTO ANDRIES ST & RJGHT INTO SCHEIDING ST, TURN RIGHT INTO BOSMAN ST & LEFT INTO THE DAIRY MALL CENTRE TAXI RANK. THE PURPOSE FOR DRIVING THROUGH THE STREETS IS TO OFFLOAD.

7.1.1.9. Dairy Mall (Bosmam Str) (Origin), Vryburg (Vryburg) (Destination) -

GPTSH(PMPTA)2708(1000L062015Y10141969)START AT DAIRY MALL CENTRE SITUATED ON C/O BOSMAN STREET AND JACOB MARE STREET. DRIVE INTO BOSMAN STREET TURN LEFT INTO JACOB MARE STREET THEN TURN LEFT AGAIN INTO R101 SCHUBART STREET. IT WILL AUTOMATICALLY TURN INTO R28 – BEN SCHOEMAN HIGHWAY OFFRAMP TO JOIN N14 TO THE EASTERN DIRECTION TILL YOU TURN RIGHT ON N14 TO VENTERSDORPL PASS THE FOLLOWING TOWNS ON THE SAME ROUTE: COLIGNY, BESIESVLEI, SANNIESHOF, AND DELAREYVILLE. STILL ON THE SAME ROUTE UNTIL YOU REACH A T-JUNCTION TURN RIGHT INTO R34 INTO VRYBURG. TURN LEFT INTO MOLOPE ROAD THEN RIGHT INTO THE TAXI RANK. PASSENGERS MAY BE OFFLOADED ONT ROUTE AND NO PASSENGERS MAY BE LOADED ON THE ROUTE. LOAD AND RETURN ON THE SAME ROUTE BACK TO PRETORIA, ENTER THE TOWN WITH R101- POTGIETER STREET. TURN RIGHT ON BOOM STREET TO THE EAST, TURN RIGHT INTO BLOED STREET. DRIVE INTO THE RANK TO OFF-LOAD AND BACK INTO BLOED STREET TURN LEFT INTO ANDRIES STREET. TURN RIGHT INTO SCHEIDING STREET THEN TURN RIGHT INTO JACOB MARE STREET. BOSMAN STREET AND LEFT INTO THE RANK.

ALTERNATIVE ROUTE TO VRYBURG

START AT DAIRY MALL CENTRE SITUATED ON THE C/O BOSMAN STREET AND JACOB MARE STREET. DRIVE INTO BOSMAN STREET TURN LEFT ON R104-CHURCH STREET TO THE EAST. PROCEED STRAIGHT ON THE SAME ROUTE INTO R27. TURN LEFT INTO R560. TURN LEFT ON R24 INTO MAGALIES TURN RIGHT INTO P47-2 TO DERBY AND PROCEED STRAIGHT THROUGH P47-2 TO KOSTER. TURN LEFT INTO R52 TO LITCHENBURG. TURN LEFT INTO R505 AND RIGHT BACK TO R52 PROCEED TO BESIESVLEI. TURN RIGHT INTO N14 PASSING THE SANNIESHOF & DELAREYVILLE ON THAT ROUTE. STILL ON THE SAME ROUTE UNTIL YOU REACH A T-JUNCTION TURN RIGHT INTO R34 INTO VRYBURG. TURN LEFT INTO MOLOPE ROAD THEN RIGHT INTO THE TAXI RANK. LOAD AND RETURN ON THE SAME ROUTE BACK TO PRETORIA, ENTRE THE TOWN WITH R104 – CHURCH STREET TURN LEFT INTO DF MALAN DRIVE. TURN RIGHT INTO BLOED STREET. DRIVE INTO THE RANK TO OFF-LOAD AND BACK INTO BLOED STREET TURN LEFT INTO ANDRIES STREET. TURN RIGHT INTO RIGHT INTO RIGHT BOSMAN STREET AND LEFT INTO ANDRIES STREET. TURN RIGHT INTO RIGHT INTO RIGHT BOSMAN STREET AND LEFT INTO ANDRIES STREET. TURN RIGHT INTO SCHEIDING STREET TURN RIGHT BOSMAN STREET AND LEFT INTO THE RANK.

- 7.1.1.1 Dairy Mall (Bosmam Str) (Origin), Ellisras (Ellisras) (Destination) -GPTSH(PMPTA)2706(1000L05201KK10141968)FROM DAIRY MALL CENTRE INTO BOSMAN ST & RIGHT INTO SCHOEMAN ST, TURN LEFT TO N1 NORTH TURN LEFT INTO R33 INTO MODIMOLLE ON POTGIETER ST & PROCEED R33 TO VAALWATER PROCEED AGAIN ON R33 TO ELLISRUS TURN RIGHT INTO R517 LEFT INTO ELLISRUS LONG DIST TAXI RANK. BACK ON THE SAME ROUTE TO PRETORIA & RIGHT INTO STORMVOEL RD (M8). LEFT INTO C.R. SWART HIGHWAY & TURN RIGHT INTO M5 SOUTPANBURG RD, PROCEED STRAIGHT INTO BLOED ST, TURN LEFT INTO ANDRIES ST & RJGHT INTO SCHEIDING ST, TURN RIGHT INTO BOSMAN ST & LEFT INTO THE DAIRY MALL CENTRE TAXI RANK. THE PURPOSE FOR DRIVING THROUGH THE STREETS IS TO OFFLOAD.
- 7.1.1.1 Dairy Mall (Bosmam Str) (Origin), BENONI STATION TAXI RANK (Destination) -GPTSH(PMPTA)2704(1000L01000P110141961)FROM DAIRY MALL CENTRE INTO BOSMAN ST TURN RIGHT INTO JACOB MARE ST RIGHT INTO ANDRIES ST TURN RIGHT INTO VAN BOESHOTENST AVE, PROCEED INTO R21 JAN SMUTS HIGHWAY. OFF RAMP INTO R25 THEN HIGH RD, GREAT NORTH RD BUNYANE ST, ST HARPUR AVE, LIVERPOOL ST LUTTON RD, INTO BENONI TAXI RANK. BACK TO PTA ON THE SAME ROUTE INTO V/D WALT ST INTO BLOED ST TURN LEFT INTO ANDRIES ST. TURN RIGHT INTO SCHEIDING ST THEN RIGHT INTO BOSMAN ST & LEFT INTO DAIRY MALL TAXI RANK.
- 7.1.1.1 Dairy Mall (Bosmam Str) (Origin), RANDFONTEIN MAIN TAXI RANK (Destination) -GPTSH(PMPTA)2702(1000L01001G510141960)FROM DAIRY MALL CENTRE INTO BOSMAN ST TURN LEFT INTO JACOB MARE ST LEFT AGAIN INTO SCHUBART (R101). IT WILL AUTOMATICALLY TURN INTO BEN SCHOEMAN HIGHWAY (R28), OFF RAMP INTO N14 TO THE WEST. INTO R28 PAARDEKRAAL DR. TURN LEFT INTO VOORTREKKER RD THEN RIGHT INTO FREDERICK COOPER DR, PROCEED INTO CHAMDOR RD THEN RIGHT

INTO ERASMUS ST & INTO LEOPARDVLEI TAXI RANK TO OFFLOAD. BACK ON THE SAME ROUTE INTO R28 PAARDEKRAAL DR. PROCEED INTO MARKET ST & TURN RIGHT INTO KRUGERSDORP TAXI RANK TO OFFLOAD. BACK ON MARKET ST TURN RIGHT INTOMAIN REEF RD. TURN RIGHT INTO CEMETERY ROAD THEN TURN LEFT INTO RAILWAY ST RIGHT INTO 6TH ST THEN RIGHT INTO STATION ST AND TURN RIGHT INTO SUTHERLAND AVE INTO THE RANDFONTEIN TAXI RANK. RETURN BACK TO PRETORIA ON THE SAME ROUTE, ENTER THE TOWN WITH R101 POTGIETER ST. TURN RIGHT INTO BOOM ST INTO BLOED ST TURN LEFT INTO ANDRIES ST. TURN RIGHT INTO SCHEIDING ST THEN RIGHT INTO BOSMAN ST & LEFT INTO DAIRY MALL TAXI RANK.

7.1.1.1 BOSMAN STATION TAXI RANK (Origin), Makhado (Louis Trichardt Rural) (Destination) -GPTSH(PMPTA)2719(1001PF5209EZ10141813)FROM DAIRYMALL CENTRE TURN LEFT INTO BOSMAN STREETAND RIGHT INTO SCHOEMAN STREET, TURN LEFT INTO N1 NORTH FREE WAY AND PROCEED STRAIGHT, TURN LEFT INTO NABOOMSPRUIT, DRIVE THROUGH N1 TO MOKOPANE PREVIOUSLY CALLED POTGIETERSRUS. PASS MOKOPANE TOWN INTO POLOKWANE THROUGH N1 AND INTO GROBELAAR STREET, TURN LEFT INTO LANDROS MAREE STREET AND REJOINT N1 TO THE NORTH, PASS MATOKS INTO MAKHADO.

TURN RIGHT INTO KINGFISHER STREET ANED LEFT INTO BONGENI TAXI RANK OFFLOADAND LOAD BACK THE SAME ROUTE TO TSHEWANE AND RIGHT INTO M8 STORMVOEL ROAD, LEFT INTO C.R. SWART HIGHWAY AND TURN RIGHT INTO M5 SOUTPANSBURG, PROCEED STRAIGHT INTO DR SAVAGE STREET AND RIGHT INTO BLOED STREET, TURN LEFT INTO ANDREIES STREET AND RIGHT INTO SCHEIDING STREET, TURN RIGHT INTO BOSMAN STREET ANS LEFT INTO BOSMAN TAXI RANK.

- 7.1.1.1 MABOPANE STATION MAIN TAXI RANK (Origin), polokwane pick `n pay taxi rank (Pietersburg) (Destination) -GPTSH(PMPTA)2721(1001T9520AJX10141809)MABOPANE PIETERSBURG FROM MABOPANE TO HAMMANSKRAAL TURN LEFT INTO R101 TO PIENAARSRIVIER TO JOIN N1 TO THE NORTH & PRCEED STRAIGHT, TURN LEFT INTO NABOOMSPRUIT, DRIVE THROUGH N1 TO MOKOPANE (POTGIETERSRUS). PASS MOKOPANE TOWN TO POLOKWANE [VEHICLE MAY USE N1 FREEWAY PENDING ON PASENGERS OFFLOADING] . INTO GROBELAAR STREET, TURN LEFT INTO DAHL ST & RIGHT INTO EXCELSIOR ST, OFFLOAD & PROCEED ON THE SAME STREET, TURN RIGHT INTO PRESIDENT KRUGER ST TO THE RANK TO OFFLOAD. BACK ON THE SAME ROUTE TO MABOPANE STATION .
- 7.1.1.1 MABOPANE STATION MAIN TAXI RANK (Origin), Rustenburg Taxi Rank(Rustenburg) (Destination) -GPTSH(PMPTA)2722(1001T96000YJ10141490)FROM MABOPANE STATION INTO M17 TURN LEFT INTO HOSPITAL ROAD THEN RIGHT INTO R566. TURN LEFT INTO R512 THEN RIGHT INTO N4 FREEWAY TO THE WEST, OFFRAMP ON R24 TO THE RIGHT THEN TURNS LEFT INTO NELSON MANDELA DRIVE. DRIVE THROUGH THE TOWN ON THAT STREET TURN RIGHT INTO BETHLEHEM DRIVE THEN TURN LEFT INTO THE RANK AND OFFLOAD.

RETURN TO MABOPANE: - TURN LEFT INTO BETHLEHEM DRIVE THEN RIGHT INTO OLIVER TAMBO DRIVE. TURN RIGHT INTO BOSCH STREET, TURN LEFT INTO FATIMA BAYAT DRIVE AND TURN RIGHT INTO R24 TO KRUGERSDORP. TURN LEFT INTO N4 TO THE EASTERN DIRECTION. OFFRAMP TO R512 THEN TURN RIGHT INTO 566. TURN LEFT INTO HOSPITAL ROAD THEN RIGHT INTO M17 TO MABOPANE STATION TAXI RANK.

- 7.1.1.1 BOSMAN STREET/ DAIRY MALL TAXI RANK (Origin), DAVEYTON MAIN TAXI RANK (Destination) -GPTSH(PMPTA)2909(1001XR1001K010141489)BOSMAN (DAIRY MALL TAXI RANK)DAVEYTON START AT DAIRY MALL CENTRE SITUATED ON C/O BOSMAN STREET AND JACOB MARE STREET. DRIVE INTO BOSMAN STREET TURN RIGHT INTO JACOB MARE STREET THEN TURN RIGHT AGAIN INTO ANDRIES STREET. TURN RIGHT INTO VAN BOESHOTEN AVENUE, PROCEED INTO R21 (JAN SMUTS HIGHWAY). OFF-RAMP INTO R23 (OLIFANTSFORNTEIN ROAD), TURN INTO ELMA STREET, BIRCH ROAD, M32 ZESFONTEIN ROAD, PRETORIA ROAD, GERDENHUIS ROAD, KERK STREET, LURIE ROAD, TUNTON ROAD, EISLEN STREET INTO DAVEYTON TAXI RANK. BACK TO PRETORIA ON THE SAME ROUTE INTO V/D WALT ST INTO BLOED ST TURN LEFT INTO ANDRIES ST. TURN RIGHT INTO SCHEIDING ST THEN RIGHT INTO BOSMAN ST & LEFT INTO DAIRY MALL TAXI RANK.
- 7.1.1.1 BOSMAN STREET/ DAIRY MALL TAXI RANK (Origin), Komatipoort (Komatiepoort) (Destination) -GPTSH(PMPTA)2723(1001XR8201E110141488)BOSMAN (DAIRY MALL TAXI RANK) - KOMATIPOORT KOMATIPOORTFROM DAIRY MALL CENTRE TURN LEFT INTO BOSMAN STREET AND RIGHT INTO SCHOEMAN STREET, PROCEED STRAIGHT INTO N4 PASS THE FOLLOWING TOWNS BROKONSPRUIT, WITBANK, MIDDLEBURG, BELFAST, WATERVAL BOVEN, NELSPRUIT, KWANYAMAZANE, MATSULU, MALELANE & HECTORSPRUIT INTO KOMATIPOORT TURN LEFT INTO THE TAXI RANK. RETURN TO PRETORIA ON THE SAME ROUTE.
- 7.1.1.1 Dairy Mall (Bosmam Str) (Origin), Pietersburg Industrial (Pietersburg) (Destination) -GPTSH(PMPTA)2701(1000L052083S10138202)FROM DAIRY MALL CENTRE TURN INTO BOSMAN STREET & RIGHT INTO SCHOEMAN STREET, TURN LEFT INTO N1 NORTH FREEWAY & PRCEED STRAIGHT, TURN LEFT INTO NABOOMSPRUIT, DRIVE THROUGH N1 TO MOKOPANE (POTGIETERSRUS). PASS MOKOPANE TOWN TO POLOKWANE ON N1 STILL. INTO GROBELAAR STREET, TURN LEFT INTO DAHL ST & RIGHT INTO EXCELSIOR ST, OFFLOAD & PROCEED ON THE SAME STREET, TURN RIGHT INTO PRESIDENT KRUGER ST TO THE RANK

TO OFFLOAD. BACK ON THE SAME ROUTE TO PRETORIA & RIGHT INTO STORMVOEL RD (M8). LEFT INTO C.R. SWART HIGHWAY & TURN RIGHT INTO M5 SOUTPANBURG RD, PROCEED STRAIGHT INTO BLOED ST, TURN LEFT INTO ANDRIES ST & RJGHT INTO SCHEIDING ST, TURN RIGHT INTO BOSMAN ST & LEFT INTO THE DAIRY MALL CENTRE TAXI RANK. THE PURPOSE FOR DRIVING THROUGH THE STREETS IS TO OFFLOAD.

1) AOGPGP0120854 2 0	2) CC LINDOKUHLE TAXI SERVICE 1998/036431/23	, , ,	SOSHANGUVE, TSHWANE, 0152 ane Pietersburg Taxi Association
 4) not available 6) 	New OL	5) 1 x 21 (Seating) Gazette Number:	GPGTSHW816 (13 Dec 2016)

7.1.) Proposed List of Routes

7.1.1.1. Dairy Mall (Bosmam Str) (Origin), Pietersburg Industrial (Pietersburg) (Destination) -

- GPTSH(PMPTA)2701(1000L052083S10138202)FROM DAIRY MALL CENTRE TURN INTO BOSMAN STREET & RIGHT INTO SCHOEMAN STREET, TURN LEFT INTO N1 NORTH FREEWAY & PRCEED STRAIGHT, TURN LEFT INTO NABOOMSPRUIT, DRIVE THROUGH N1 TO MOKOPANE (POTGIETERSRUS). PASS MOKOPANE TOWN TO POLOKWANE ON N1 STILL. INTO GROBELAAR STREET, TURN LEFT INTO DAHL ST & RIGHT INTO EXCELSIOR ST, OFFLOAD & PROCEED ON THE SAME STREET, TURN RIGHT INTO PRESIDENT KRUGER ST TO THE RANK TO OFFLOAD. BACK ON THE SAME ROUTE TO PRETORIA & RIGHT INTO STORMVOEL RD (M8). LEFT INTO C.R. SWART HIGHWAY & TURN RIGHT INTO M5 SOUTPANBURG RD, PROCEED STRAIGHT INTO BLOED ST, TURN LEFT INTO ANDRIES ST & RJGHT INTO SCHEIDING ST, TURN RIGHT INTO BOSMAN ST & LEFT INTO THE DAIRY MALL CENTRE TAXI RANK. THE PURPOSE FOR DRIVING THROUGH THE STREETS IS TO OFFLOAD.
- 7.1.1.2. BOSMAN STREET/ DAIRY MALL TAXI RANK (Origin), DAVEYTON MAIN TAXI RANK (Destination) -GPTSH(PMPTA)2909(1001XR1001K010141489)BOSMAN (DAIRY MALL TAXI RANK)DAVEYTON START AT DAIRY MALL CENTRE SITUATED ON C/O BOSMAN STREET AND JACOB MARE STREET. DRIVE INTO BOSMAN STREET TURN RIGHT INTO JACOB MARE STREET THEN TURN RIGHT AGAIN INTO ANDRIES STREET. TURN RIGHT INTO VAN BOESHOTEN AVENUE, PROCEED INTO R21 (JAN SMUTS HIGHWAY). OFF-RAMP INTO R23 (OLIFANTSFORNTEIN ROAD), TURN INTO ELMA STREET, BIRCH ROAD, M32 ZESFONTEIN ROAD, PRETORIA ROAD, GERDENHUIS ROAD, KERK STREET, LURIE ROAD, TUNTON ROAD, EISLEN STREET INTO DAVEYTON TAXI RANK. BACK TO PRETORIA ON THE SAME ROUTE INTO V/D WALT ST INTO BLOED ST TURN LEFT INTO ANDRIES ST. TURN RIGHT INTO SCHEIDING ST THEN RIGHT INTO BOSMAN ST & LEFT INTO DAIRY MALL TAXI RANK.
- 7.1.1.3. BOSMAN STREET/ DAIRY MALL TAXI RANK (Origin), Komatipoort (Komatiepoort) (Destination) -GPTSH(PMPTA)2723(1001XR8201E110141488)BOSMAN (DAIRY MALL TAXI RANK) - KOMATIPOORT KOMATIPOORTFROM DAIRY MALL CENTRE TURN LEFT INTO BOSMAN STREET AND RIGHT INTO SCHOEMAN STREET, PROCEED STRAIGHT INTO N4 PASS THE FOLLOWING TOWNS BROKONSPRUIT, WITBANK, MIDDLEBURG, BELFAST, WATERVAL BOVEN, NELSPRUIT, KWANYAMAZANE, MATSULU, MALELANE & HECTORSPRUIT INTO KOMATIPOORT TURN LEFT INTO THE TAXI RANK. RETURN TO PRETORIA ON THE SAME ROUTE.
- 7.1.1.4. MABOPANE STATION MAIN TAXI RANK (Origin), polokwane pick `n pay taxi rank (Pietersburg) (Destination) -GPTSH(PMPTA)2721(1001T9520AJX10141809)MABOPANE PIETERSBURG FROM MABOPANE TO HAMMANSKRAAL TURN LEFT INTO R101 TO PIENAARSRIVIER TO JOIN N1 TO THE NORTH & PRCEED STRAIGHT, TURN LEFT INTO NABOOMSPRUIT, DRIVE THROUGH N1 TO MOKOPANE (POTGIETERSRUS). PASS MOKOPANE TOWN TO POLOKWANE [VEHICLE MAY USE N1 FREEWAY PENDING ON PASENGERS OFFLOADING]. INTO GROBELAAR STREET, TURN LEFT INTO DAHL ST & RIGHT INTO EXCELSIOR ST, OFFLOAD & PROCEED ON THE SAME STREET, TURN RIGHT INTO PRESIDENT KRUGER ST TO THE RANK TO OFFLOAD. BACK ON THE SAME ROUTE TO MABOPANE STATION.
- 7.1.1.5. MABOPANE STATION MAIN TAXI RANK (Origin), Rustenburg Taxi Rank(Rustenburg) (Destination) -GPTSH(PMPTA)2722(1001T96000YJ10141490)FROM MABOPANE STATION INTO M17 TURN LEFT INTO HOSPITAL ROAD THEN RIGHT INTO R566. TURN LEFT INTO R512 THEN RIGHT INTO N4 FREEWAY TO THE WEST, OFFRAMP ON R24 TO THE RIGHT THEN TURNS LEFT INTO NELSON MANDELA DRIVE. DRIVE THROUGH THE TOWN ON THAT STREET TURN RIGHT INTO BETHLEHEM DRIVE THEN TURN LEFT INTO THE RANK AND OFFLOAD.

RETURN TO MABOPANE: - TURN LEFT INTO BETHLEHEM DRIVE THEN RIGHT INTO OLIVER TAMBO DRIVE. TURN RIGHT INTO BOSCH STREET, TURN LEFT INTO FATIMA BAYAT DRIVE AND TURN RIGHT INTO R24 TO KRUGERSDORP. TURN LEFT INTO N4 TO THE EASTERN DIRECTION. OFFRAMP TO R512 THEN TURN RIGHT INTO 566. TURN LEFT INTO HOSPITAL ROAD THEN RIGHT INTO M17 TO MABOPANE STATION TAXI RANK.

7.1.1.6. Dairy Mall (Bosmam Str) (Origin), RANDFONTEIN MAIN TAXI RANK (Destination) -GPTSH(PMPTA)2702(1000L01001G510141960)FROM DAIRY MALL CENTRE INTO BOSMAN ST TURN LEFT INTO

^{7.1.1.)} Minibus taxi-type service

JACOB MARE ST LEFT AGAIN INTO SCHUBART (R101). IT WILL AUTOMATICALLY TURN INTO BEN SCHOEMAN HIGHWAY (R28), OFF RAMP INTO N14 TO THE WEST. INTO R28 PAARDEKRAAL DR. TURN LEFT INTO VOORTREKKER RD THEN RIGHT INTO FREDERICK COOPER DR, PROCEED INTO CHAMDOR RD THEN RIGHT INTO ERASMUS ST & INTO LEOPARDVLEI TAXI RANK TO OFFLOAD. BACK ON THE SAME ROUTE INTO R28 PAARDEKRAAL DR. PROCEED INTO MARKET ST & TURN RIGHT INTO KRUGERSDORP TAXI RANK TO OFFLOAD. BACK ON MARKET ST TURN RIGHT INTOMIN REEF RD. TURN RIGHT INTO CEMETERY ROAD THEN TURN LEFT INTO RAILWAY ST RIGHT INTO 6TH ST THEN RIGHT INTO STATION ST AND TURN RIGHT INTO SUTHERLAND AVE INTO THE RANDFONTEIN TAXI RANK. RETURN BACK TO PRETORIA ON THE SAME ROUTE, ENTER THE TOWN WITH R101 POTGIETER ST. TURN RIGHT INTO BOOM ST INTO BLOED ST TURN LEFT INTO ANDRIES ST. TURN RIGHT INTO SCHEIDING ST THEN RIGHT INTO BOSMAN ST & LEFT INTO DAIRY MALL TAXI RANK.

7.1.1.7. BOSMAN STATION TAXI RANK (Origin), Makhado (Louis Trichardt Rural) (Destination) -GPTSH(PMPTA)2719(1001PF5209EZ10141813)FROM DAIRYMALL CENTRE TURN LEFT INTO BOSMAN STREETAND RIGHT INTO SCHOEMAN STREET, TURN LEFT INTO N1 NORTH FREE WAY AND PROCEED STRAIGHT, TURN LEFT INTO NABOOMSPRUIT, DRIVE THROUGH N1 TO MOKOPANE PREVIOUSLY CALLED POTGIETERSRUS. PASS MOKOPANE TOWN INTO POLOKWANE THROUGH N1 AND INTO GROBELAAR STREET, TURN LEFT INTO LANDROS MAREE STREET AND REJOINT N1 TO THE NORTH, PASS MATOKS INTO MAKHADO.

TURN RIGHT INTO KINGFISHER STREET ANED LEFT INTO BONGENI TAXI RANK OFFLOADAND LOAD BACK THE SAME ROUTE TO TSHEWANE AND RIGHT INTO M8 STORMVOEL ROAD, LEFT INTO C.R SWART HIGHWAY AND TURN RIGHT INTO M5 SOUTPANSBURG, PROCEED STRAIGHT INTO DR SAVAGE STREET AND RIGHT INTO BLOED STREET, TURN LEFT INTO ANDREIES STREET AND RIGHT INTO SCHEIDING STREET, TURN RIGHT INTO BOSMAN STREET ANS LEFT INTO BOSMAN TAXI RANK.

- 7.1.1.8. Dairy Mall (Bosmam Str) (Origin), Ellisras (Ellisras) (Destination) -GPTSH(PMPTA)2706(1000L05201KK10141968)FROM DAIRY MALL CENTRE INTO BOSMAN ST & RIGHT INTO SCHOEMAN ST, TURN LEFT TO N1 NORTH TURN LEFT INTO R33 INTO MODIMOLLE ON POTGIETER ST & PROCEED R33 TO VAALWATER PROCEED AGAIN ON R33 TO ELLISRUS TURN RIGHT INTO R517 LEFT INTO ELLISRUS LONG DIST TAXI RANK. BACK ON THE SAME ROUTE TO PRETORIA & RIGHT INTO STORMVOEL RD (M8). LEFT INTO C.R. SWART HIGHWAY & TURN RIGHT INTO M5 SOUTPANBURG RD, PROCEED STRAIGHT INTO BLOED ST, TURN LEFT INTO ANDRIES ST & RJGHT INTO SCHEIDING ST, TURN RIGHT INTO BOSMAN ST & LEFT INTO THE DAIRY MALL CENTRE TAXI RANK. THE PURPOSE FOR DRIVING THROUGH THE STREETS IS TO OFFLOAD.
- 7.1.1.9. Dairy Mall (Bosmam Str) (Origin), BENONI STATION TAXI RANK (Destination) -GPTSH(PMPTA)2704(1000L01000P110141961)FROM DAIRY MALL CENTRE INTO BOSMAN ST TURN RIGHT INTO JACOB MARE ST RIGHT INTO ANDRIES ST TURN RIGHT INTO VAN BOESHOTENST AVE, PROCEED INTO R21 JAN SMUTS HIGHWAY. OFF RAMP INTO R25 THEN HIGH RD, GREAT NORTH RD BUNYANE ST, ST HARPUR AVE, LIVERPOOL ST LUTTON RD, INTO BENONI TAXI RANK. BACK TO PTA ON THE SAME ROUTE INTO V/D WALT ST INTO BLOED ST TURN LEFT INTO ANDRIES ST. TURN RIGHT INTO SCHEIDING ST THEN RIGHT INTO BOSMAN ST & LEFT INTO DAIRY MALL TAXI RANK.
- 7.1.1.1 Dairy Mall (Bosmam Str) (Origin), Fetakgomo Rural (Destination) -GPTSH(PMPTA)2709(1000L051005L10141971)BOSMAN (DAIRY MALL TAXI RANK) APPEL/GA-NKOANA FROM DAIRY MALL CENTRE INTO BOSMAN ST & RIGHT INTO SCHOEMAN ST, TURN LEFT TO N1 NORTH RIGHT TO ZAMBEZI DR LEFT TO MOLOTO RD (R573) PASS MOLOTO ,KWA-MHLANGA, KWAGGAFONTEIN,SIYABUSWA. PROCEED STRAIGHT THROUGH MARBLE HALL PROCEED INTO 1ST ST TURN RIGHT FICUSS ST PROCEED STRAIGHT ON THE GRAVEL ROAD TO APEL (GA-NKOANA) VILLAGE TAXI RANK. BACK ON THE SAME ROUTE TO PRETORIA & RIGHT INTO STORMVOEL RD (M8). LEFT INTO C.R. SWART HIGHWAY & TURN RIGHT INTO M5 SOUTPANBURG RD, PROCEED STRAIGHT INTO BLOED ST, TURN LEFT INTO ANDRIES ST & RJGHT INTO SCHEIDING ST, TURN RIGHT INTO BOSMAN ST & LEFT INTO THE DAIRY MALL CENTRE TAXI RANK. THE PURPOSE FOR DRIVING THROUGH THE STREETS IS TO OFFLOAD.
- 7.1.1.1 Dairy Mall (Bosmam Str) (Origin), Kimberley Taxi Rank (Destination) -GPTSH(PMPTA)2710(1000L090011V10141972)FROM DAIRY MALL CENTRE INTO BOSMAN ST TURN LEFT INTO JACOB MARE ST LEFT AGAIN INTO SCHUBART (R101). IT WILL AUTOMATICALLY TURN INTO BEN SCHOEMAN HIGHWAY (R28), OFF RAMP INTO N14 TO THE WEST. INTO R28 PAARDEKRAAL DR. THEN TURN RIGHT INTO MAIN REEF ROAD TTHROUGH RANDFONTEIN TURN RIGHT INTO N12 PASSING THROUGH POTCHESTROOM,KLERKSDORP, WOLMARANSSTAD,BLOEMHOF,CHRISTIANA, WARRENTON INTO KIMBERLY USING THE EASIEST STREETS TO THE LONG DISTANCE TAXI RANK. BACK ON THE SAME ROUTE TO PRETORIA.
- 7.1.1.1 Dairy Mall (Bosmam Str) (Origin), Vryburg (Vryburg) (Destination) -GPTSH(PMPTA)2708(1000L062015Y10141969)START AT DAIRY MALL CENTRE SITUATED ON C/O BOSMAN STREET AND JACOB MARE STREET. DRIVE INTO BOSMAN STREET TURN LEFT INTO JACOB MARE STREET THEN TURN LEFT AGAIN INTO R101 SCHUBART STREET. IT WILL AUTOMATICALLY TURN INTO R28 – BEN SCHOEMAN HIGHWAY OFFRAMP TO JOIN N14 TO THE EASTERN DIRECTION TILL YOU TURN RIGHT ON N14 TO VENTERSDORPL PASS THE FOLLOWING TOWNS ON THE SAME ROUTE: COLIGNY, BESIESVLEI, SANNIESHOF,

AND DELAREYVILLE. STILL ON THE SAME ROUTE UNTIL YOU REACH A T-JUNCTION TURN RIGHT INTO R34 INTO VRYBURG. TURN LEFT INTO MOLOPE ROAD THEN RIGHT INTO THE TAXI RANK. PASSENGERS MAY BE OFFLOADED ONT ROUTE AND NO PASSENGERS MAY BE LOADED ON THE ROUTE. LOAD AND RETURN ON THE SAME ROUTE BACK TO PRETORIA, ENTER THE TOWN WITH R101- POTGIETER STREET. TURN RIGHT ON BOOM STREET TO THE EAST, TURN RIGHT INTO BLOED STREET. DRIVE INTO THE RANK TO OFF-LOAD AND BACK INTO BLOED STREET TURN LEFT INTO ANDRIES STREET. TURN RIGHT INTO SCHEIDING STREET THEN TURN RIGHT INTO JACOB MARE STREET. BOSMAN STREET AND LEFT INTO THE RANK.

ALTERNATIVE ROUTE TO VRYBURG

START AT DAIRY MALL CENTRE SITUATED ON THE C/O BOSMAN STREET AND JACOB MARE STREET. DRIVE INTO BOSMAN STREET TURN LEFT ON R104-CHURCH STREET TO THE EAST. PROCEED STRAIGHT ON THE SAME ROUTE INTO R27. TURN LEFT INTO R560. TURN LEFT ON R24 INTO MAGALIES TURN RIGHT INTO P47-2 TO DERBY AND PROCEED STRAIGHT THROUGH P47-2 TO KOSTER. TURN LEFT INTO R52 TO LITCHENBURG. TURN LEFT INTO R505 AND RIGHT BACK TO R52 PROCEED TO BESIESVLEI. TURN RIGHT INTO N14 PASSING THE SANNIESHOF & DELAREYVILLE ON THAT ROUTE. STILL ON THE SAME ROUTE UNTIL YOU REACH A T-JUNCTION TURN RIGHT INTO R34 INTO VRYBURG. TURN LEFT INTO MOLOPE ROAD THEN RIGHT INTO THE TAXI RANK. LOAD AND RETURN ON THE SAME ROUTE BACK TO PRETORIA, ENTRE THE TOWN WITH R104 – CHURCH STREET TURN LEFT INTO DF MALAN DRIVE. TURN RIGHT INTO BLOED STREET. DRIVE INTO THE RANK TO OFF-LOAD AND BACK INTO BOOM STREET TURN LEFT INTO ANDRIES STREET. TURN RIGHT INTO RIGHT INTO RIGHT BOSMAN STREET AND LEFT INTO ANDRIES STREET. TURN RIGHT INTO RIGHT INTO RIGHT BOSMAN STREET AND LEFT INTO ANDRIES STREET. TURN RIGHT INTO RIGHT INTO RIGHT BOSMAN STREET TURN LEFT INTO ANDRIES STREET. TURN RIGHT INTO RIGHT INTO RIGHT BOSMAN STREET TURN LEFT INTO ANDRIES STREET. TURN RIGHT INTO RIGHT INTO RIGHT BOSMAN STREET AND LEFT INTO ANDRIES STREET. TURN RIGHT INTO RIGHT INTO RIGHT INTO RIGHT BOSMAN STREET AND LEFT INTO ANDRIES STREET. TURN RIGHT INTO SCHEIDING STREET TURN RIGHT BOSMAN STREET AND LEFT INTO THE RANK.

7.1.1.1 Dairy Mall (Bosmam Str) (Origin), Tzaneen (Tzaneen) (Destination) -

GPTSH(PMPTA)2711(1000L05208Q010141973)FROM DAIRY MALL CENTRE TURN LEFT INTO BOSMAN STREET AND RIGHT INTO SCHOEMAN STREET, TURN LEFT INTO N1 TO MOKOPANE (POTGIETERSRUS), PASS MAKOPANE TOWN INTO POLOKWANE THROUHG N1, PROCEED INTO GROBLER STREET, PROCEED INTO R71, PROCEED INTO BOYNE, OFF LOAD AND PROCEED TO HANNEBURG OFFLOAD AND PROCEED INTO MAKGOBASKLOOF, PROCEEED STRAIGHT THROUGH R71 TO TZANEEN AND TURN LEFT INTO AGATTA STREET, TURN RIHGT INTO CLAUDE WEATLEY STREET, TURN RIHGT INTO PICK N' PAY PUSELA TAXI RANK, OFF LOAD AND RETURN BACK THE SAME UNTIL TURN RIHGT INTO M8 STORMVOEL ROAD PRETORIA, TURN LEFT INTO CR SWART HIGH WAY AND TURN RIHGT INTO M5 SOUTPANSBURG, PROCEED STRAIHGT INTO DR. SAVAGE STREET AND RIGHT INTO BLOED STREET, TURN LEFT INTO ANDRIES STREET AND TURN RIGHT INTO SCHEIDING STREET, TURN RIGHT INTO BOSMAN AND LEFT INTO BOSMAN TAXI RANK

ALTERNATIVE ROUTE

FROM DAIRY MALL CENTER TURN LEFT INTO BOSMAN STREET AND RIGHT INTO SCHOEMAN STREET, TURN LEFT INTO N1 NORTH FREE WAY AND PROCEED STRAIGHT, TURN LEFT INTO NABOOMSPRUIT, DRIVE THROUGH N1 TO MOKOPANE PREVIOUSLY CALLED POTGIETERSRUS. PASS MOKOPANE TOWN INTO POLOKWANE THROUGH N1 AND INTO GLOBERLAAR STREET, PROCEED STRAIGHT INTO R56, PROCEED STRAIGHT AND DROP OFF AT GA-SEKGOPO VILLAGE, PROCEED STRAIGHT INTO MOEKETSI VILLAGE, PROCEED STRAIGHT AND DROP OFF, RETURN TO MODJADJI'S KRILL ROUTE, PROCEED AND TURN LEFT INTO GAKGAPANE VILLAGE, DROP OFF, RETURN TO MODJADJI'S KRILL ROUTE, AND PROCEED TO TURN LEFT INTO GAKGAPANE VILLAGE, DROP OFF, RETURN TO MODJADJI'S KRIAL ROUTE AND PROCEED TO TURN LEFT INTO MODJADJI'S KLOOF, PROCEED STRAIGHT AND TURN LEFT INTO MODJADJI'S KLOOF, PROCEED STRAIGHT AND TURN LEFT INTO DANNIE JOUBERT STREET IN TZANEEN, TURN LEFT INTO AGATHA STREET PROCEED NORTHWARDS, AND TURN RIGHT INTO CLAUDE WHEATLEY STREET, AND TURN INTO PICK N PAY PUSELA TAXI RANK, OFF LOAD AND RETURN BACK THE SAME ROUTE TO PRETORIA AND TURN RIGHT INTO M8 STORMVOEL ROAD, LEFT INTO C.R SWART HIGH WAY AND TURN RIGHT INTO MS SOUTPANSBURG, PROCEED STRAIGHT INTO DR. SAVAGE STREET AND RIGHT INTO BOSMAN STREET, TURN LEFT INTO BOSMAN TAXI RANK. THE PURPOSE OF DRIVING THROUGH THE ABOVE

7.1.1.1 Dairy Mall (Bosmam Str) (Origin), Bushbuckridge (Bushbuckridge Rural) (Destination) -

GPTSH(PMPTA)2712(1000L0820AMP10141974)FROM DAIRY MALL CENTRE TURN LEFT INTO BOSMAN STREET AND RIGHT INTO SCHOEMAN STREET, PROCEED STRAIGHT AND PASS THE FOLLOWING TOWNS BROKONSPRUIT, WITBANK, MIDDLEBURG, BELFAST, WATERVAL BOVEN, INTO NELSPRUIT THROUGH N4 AND TURN LEFT INTO GENERAL DAN PIENAAR(R40) AND TURN RIGHT INTO ANDREW STREET AND INTO HERSHAL STREET AND PROCEED INTO ANDREW STREET AND RIGHT INTO GENERAL DAN PIENAAR (R40) INTO WHITE RIVER PROCEED INTO KRUGER PARK STREET AND TURN RIGHT INTO THEO KLEINHANS STREET AND RIGHT INTO THE TAXI RANK. OFFLOAD AND BACK TO THEO KLEINHANS STREET (R538) PROCEED STRAIGHT INTO HAZYVIEW AND THE ROAD TURNS TO R40 AND PROCEED STRAIGHT WITH R40 PASS MARITI ON THE SAME ROUTE INTO BUSHBUCKRIDGE ON THAT ROUTE AND TURN LEFT INTO MAHIA TAXI RANK. PROCEED THROUGH R40 TO ACKON HOEK OFFLOAD AND LOAD BACK.

FROM BUSHBUCKRIDGE

INTO R40 VIA THE SAME ROUTE INTO WHITE RIVER TIL MIDDLEBURG TURN RIGHT TO FONTEIN ROAD. TURN

LEFT INTO R555 AND OFFLOAD. TURN LEFT INTO KERK STREET AND PROCEED ON MIDDLEBURG ROAD R555 THEN INTO VOORTREKKER ROAD TURN RIGHT INTO MAIN STREET TURN RIGHT INTO EADIE STREET INTO THE TAXI RANK. BACK ON EADIE STREET AND PROCEED ON R555 INTO N4 TO THE WEST OF PRETORIA. OFFRAM ON R25 TO THE RIGHT. TURN LEFT INTO R104 –CHRUCH STREET AND OFFLOAD INSIDE THE TAXI RANK. PROCEED WITH R104 (CHURCH STREET) THEN TURN LEFT TO N4 INTO PRETORIUS STREET. TURN RIGHT INTO VAN DER WALT STREET OFFLOAD ON THE CORNER OF BLOED STREET AND TURN LEFT INTO BLOED STREET. TURN LEFT ON COWIE STREET AND THEN TURN RIGHT INTO BOOM STREET RIGHT INTO SCHUBART STREET AND LEFT INTO JACOB MARE, RIGHT INTO DAIRY MALL TAXI RANK.

ALTERNATIVE ROUTE

FROM BUSHBUCKRIDGE ON R533 AND INTO GRASKOP AND ROCKY RAPID STREET OUT ON R533. TURN LEFT INTO R36 LYDENBURG WITH VILJOEN STREET BACK INTO R36 LYDENBURG WITH VILJOEN STREET BACK INTO R36 LYDENBURG WITH VILJOEN STREET BACK INTO R36 TURN RIGHT R540 TO DULLSTROOM AND ON THE SAME ROUTE TO BELFAST IN VOORTREKKER STREET AND TURN LEFT INTO VERMOOTER STREET (R33) AND RIGHT INTO N4.

7.1.1.1 Dairy Mall (Bosmam Str) (Origin), Lebowakgomo (Lepelle-Nkumpi Rural) (Destination) -

GPTSH(PMPTA)2713(1000L052097V10141976)FROM DAIRY MALL CENTRE INTO BOSMAN ST TURN RIGHT INTO SCHOEMAN ST, TURN LEFT INTO N1 NORTH & PROCEED STRAIGHT TURN RIGHT R55 TO CONDRINGTON PASSING SETTLERS, TUINPLAAS, ROEDTAN, OFFLOAD ZEBIDIELA TAXI RANK. PROCEED TO LEBOWAKGOMO[ZONE F] TAXI RANK OFFLOAD & PROCEED TO[ZONEO A] TAXI RANK. BACK ON THE SAME ROUTE TO PRETORIA & RIGHT INTO STORMVOEL RD (M8). LEFT INTO C.R. SWART HIGHWAY & TURN RIGHT INTO M5 SOUTPANBURG RD, PROCEED STRAIGHTINTO BLOED ST, TURN LEFT INTO ANDRIES ST & RJGHT INTO SCHEIDING ST, TURN RIGHT INTO BOSMAN ST & LEFT INTO THE DAIRY MALL CENTRE TAXI RANK. THE PURPOSE FOR DRIVING THROUGH THE STREETS IS TO OFFLOAD.

- 7.1.1.1 Dairy Mall (Bosmam Str) (Origin), Giyani Taxi Rank (Destination) -GPTSH(PMPTA)2715(1000L05001EP10141977)FROM DAIRY MALL CENTRE TURN INTO BOSMAN STREET & RIGHT INTO SCHOEMAN STREET , TURN LEFT INTO N1 NORTH FREEWAY & PRCEED STRAIGHT, TURN LEFT INTO NABOOMSPRUIT, DRIVE THROUGH N1 TO MOKOPANE (POTGIETERSRUS). PASS MOKOPANE TOWN TO POLOKWANE ON N1 STILL. INTO GROBELAAR STREET, TURN LEFT INTO R81 PROCEED STRAIGHT INTO THABAMOOPO, TURN RIGHT TO R36 & LEFT TO R81. STRAIGHT TO GIYANI TOWN TURN RIGHT INTO MAIN STREET RIGHT INTO THE GIYANI TAXI RANK. BACK ON THE SAME ROUTE TO PRETORIA & RIGHT INTO STORMVOEL RD (M8). LEFT INTO C.R. SWART HIGHWAY & TURN RIGHT INTO M5 SOUTPANBURG RD, PROCEED STRAIGHTINTO BLOED ST, TURN LEFT INTO ANDRIES ST & RJGHT INTO SCHEIDING ST, TURN RIGHT INTO BOSMAN ST & LEFT INTO THE DAIRY MALL CENTRE TAXI RANK. THE PURPOSE FOR DRIVING THROUGH THE STREETS IS TO OFFLOAD.
- 7.1.1.1 Dairy Mall (Bosmam Str) (Origin), Ladybrand (Ladybrand) (Destination) -GPTSH(PMPTA)2716(1000L072012T10141978)BOSMAN (DAIRY MALL TAXI RANK)- FICKSBURG START AT DAIRY MALL CENTRE SITUATED ON C/O BOSMAN STREET AND JACOB MARE STREET. DRIVE INTO BOSMAN STREET TURN LEFT INTO JACOB MARE STREET THEN TURN LEFT AGAIN INTO R101 0 SCHUBART STREET. IT WILL AUTOMATICALLY TURN INTO R28 – BEN SCHOEMAN HIGHWAY TURN LEFT INTO N3 AND TURN RIGHT INTO N12 AND TURN LEFT INTO R59 PROCEED STRAIGHT PASS VEREENIGING AND TURN LEFT INTO R716, TURN RIGHT INTO R82, THEN LEFT INTO R57 PASS HEILBRON TO PIETERSTEIN AND RIGHT INTO R707 PASS LENDLEY AND ARLINGTON INTO N5 AND RIGHT INTO R70 TO ROSENDAAL TAOWN RIGHT INTO R26 AND TURN LEFT INTO EINDE STREET AND LEFT INTO FICKSBURG TAXI RANK. OFFLOAD AND LOADBACK ON THE SAME ROUTE BACK TO PRETORIA, ENTER THE TOWN WITH R101 – POTGIETER STREET. TURN RIGHT INTO BOOM STREET TO THE EAST, TURN RIGHT INTO BLOED STREET. DRIVE INTO THE RANK TO OFFLOAD AND BACK INTO BLOED STREET TURN LEFT INTO ANDRIES STREET. TURN RIGHT INTO SCHEDING STREET THEN TURN RIGHT INTO BOSMAN STREET AND LEFT INTO THE TAXI RANK.

ALTERNATIVE ROUTE

FROM PETURS STEYN PROCEED ON R57 REITZ AND TURN RIGHT INTO R26 TO BETHLEHAEM THEN PROCEED THROUGH KLOOF ROAD TO R26 INTO FOURIESBURG. PASS FOURISBURG THROUGH R26 TO FICKSBURG. ALTERNATIVE:

START AT DAIRY MALL CENTER SITUATED ON BOSMAN STREET AND JACOB MARE STREET. DRIVE INTO BOSMAN STREET TURN LEFT INTO JACOB MARE STREET AND TURN LEFT AGAIN INTO R101 SCHUBART STREET.

IT WILL AUTOMATICALLY TURN INTO R28-BEN SCHOEMAN HIGH WAY THEN TURN LEFT INTO N3 AND TURN RIGHT INTO N12 AND TURN LEFT INTO R59 PROCEED STRAIGHT AND PASS VEREENIGING AND TURN LEFT INTO R716, TURN RIGHT INTO R82, THEN LEFT INTO R57 PASS HEILBRON TO PIETER STEIN AND RIGHT INTO R707 PASS LENDLEY AND ARLINGTON INTO N5 AND RIGHT INTO R70 TO ROSENDAAL TOWN AND TURN RIGHT INTO R26 AND TURN LEFT INTO EINDE STREET AND LEFT INTO FICKSBURG TAXI RANK. OFF LOAD AND LOAD BACK ON THE SAME ROUTE BACK TO PRETORIA, ENTER THE TOWN WITH THE R101 POTGIETER STREET. TURN RIGHT ON BOOM STREET TO THE EAST, TURN RIGHT INTO BLOED STREET.

DRIVE INTO THE RANK TO OFF LOAD AND BACK TO BLOED STREET TURN LEFT INTO ANDRIES STREET.

TURN RIGHT INTO SCHEINDING STREET THEN TURN RIGHT INTO BOSMAN STREET AND LEFT INTO THE RANK.

ALTERNATIVE:

FROM PETRUS STEYN PROCEED ONR57 REITZ AND TURN RIGHT INTO R26 TO BETHLEHEM THEN PROCEED THROUGH KLOOF ROAD TO R26 INTO FOURIESBURG. PASS FOURIESBURG THROUGH R26 TO FICKSBURG.

7.1.1.1 Dairy Mall (Bosmam Str) (Origin), GERMISTON STATION MAIN TAXI RANK (Destination) -GPTSH(PMPTA)2703(1000L01001N310141980)FROM DAIRY MALL CENTRE INTO BOSMAN ST TURN LEFT INTO JACOB MARE ST LEFT AGAIN INTO SCHUBART (R101). IT WILL AUTOMATICALLY TURN INTO BEN SCHOEMAN HIGHWAY (R28), OFF RAMP INTO N3 & OFFRAMP TO M2. TURN RIGHT INTO REFINERY RD TURN LEFT INTO JACK ST & WILL PROCEED INTO PARK AVE & TURN RIGHT INTO RAILWAY ST & LEFT INTO GERMISTON TAXI RANK. RETURN BACK TO PRETORIA. INTO 1ST AVE TURN RIGHT INTO LELLPOIDT ST TURN LEFT INTO PARK PROCEED INTO JACK ST INTO M2 THEN INTO N3 NORTH. JOIN N1 NORHT INTO R28(BEN SCHOEMAN HIGHWAY) INTO R101 POTGIETER ST, TURN RIGHT INTO BOOM ST INTO BI OED ST TURN LEFT INTO ANDRIES ST. TURN RIGHT INTO SCHEIDING ST

TURN RIGHT INTO BOOM ST INTO BLOED ST TURN LEFT INTO ANDRIES ST. TURN RIGHT INTO SCHEIDING ST THEN RIGHT INTO BOSMAN ST & LEFT INTO DAIRY MALL TAXI RANK.

1) AOGPGP0120854	2) CC LINDOKUHLE TAXI SERVICE	, ,	SOSHANGUVE, TSHWANE, 0152
2	1998/036431/23		ane Pietersburg Taxi Association
 not available) 	New OL	5) 1 x 21 (Seating) Gazette Number:	GPGTSHW816 (13 Dec 2016)

7.1.) Proposed List of Routes

7.1.1.) Minibus taxi-type service

7.1.1.1. Dairy Mall (Bosmam Str) (Origin), GERMISTON STATION MAIN TAXI RANK (Destination) -GPTSH(PMPTA)2703(1000L01001N310141980)FROM DAIRY MALL CENTRE INTO BOSMAN ST TURN LEFT INTO JACOB MARE ST LEFT AGAIN INTO SCHUBART (R101). IT WILL AUTOMATICALLY TURN INTO BEN SCHOEMAN HIGHWAY (R28), OFF RAMP INTO N3 & OFFRAMP TO M2. TURN RIGHT INTO REFINERY RD TURN LEFT INTO JACK ST & WILL PROCEED INTO PARK AVE & TURN RIGHT INTO RAILWAY ST & LEFT INTO GERMISTON TAXI RANK. RETURN BACK TO PRETORIA. INTO 1ST AVE TURN RIGHT INTO LELLPOIDT ST TURN LEFT INTO PARK PROCEED INTO JACK ST INTO M2 THEN INTO N3 NORTH. JOIN N1 NORHT INTO R28(BEN SCHOEMAN HIGHWAY) INTO R101 POTGIETER ST,

TURN RIGHT INTO BOOM ST INTO BLOED ST TURN LEFT INTO ANDRIES ST. TURN RIGHT INTO SCHEIDING ST THEN RIGHT INTO BOSMAN ST & LEFT INTO DAIRY MALL TAXI RANK.

7.1.1.2. Dairy Mall (Bosmam Str) (Origin), Ladybrand (Ladybrand) (Destination) -

GPTSH(PMPTA)2716(1000L072012T10141978)BOSMAN (DAIRY MALL TAXI RANK)- FICKSBURG START AT DAIRY MALL CENTRE SITUATED ON C/O BOSMAN STREET AND JACOB MARE STREET. DRIVE INTO BOSMAN STREET TURN LEFT INTO JACOB MARE STREET THEN TURN LEFT AGAIN INTO R101 0 SCHUBART STREET. IT WILL AUTOMATICALLY TURN INTO R28 – BEN SCHOEMAN HIGHWAY TURN LEFT INTO N3 AND TURN RIGHT INTO N12 AND TURN LEFT INTO R59 PROCEED STRAIGHT PASS VEREENIGING AND TURN LEFT INTO R707 PASS LENDLEY AND ARLINGTON INTO N5 AND RIGHT INTO R70 TO ROSENDAAL TAOWN RIGHT INTO R26 AND TURN LEFT INTO R82, THEN LEFT INTO N5 AND RIGHT INTO R70 TO ROSENDAAL TAOWN RIGHT INTO R26 AND TURN LEFT INTO ESTREET AND LEFT INTO FICKSBURG TAXI RANK. OFFLOAD AND LOADBACK ON THE SAME ROUTE BACK TO PRETORIA, ENTER THE TOWN WITH R101 – POTGIETER STREET. TURN RIGHT INTO BOOM STREET TURN RIGHT INTO BLOED STREET TURN LEFT INTO AND RIGHT INTO BLOED STREET THEN TURN RIGHT INTO SCHEDING STREET THEN TURN RIGHT INTO BOSMAN STREET AND LEFT INTO THE TAXI RANK.

ALTERNATIVE ROUTE

FROM PETURS STEYN PROCEED ON R57 REITZ AND TURN RIGHT INTO R26 TO BETHLEHAEM THEN PROCEED THROUGH KLOOF ROAD TO R26 INTO FOURIESBURG. PASS FOURISBURG THROUGH R26 TO FICKSBURG. ALTERNATIVE:

START AT DAIRY MALL CENTER SITUATED ON BOSMAN STREET AND JACOB MARE STREET. DRIVE INTO BOSMAN STREET TURN LEFT INTO JACOB MARE STREET AND TURN LEFT AGAIN INTO R101 SCHUBART STREET.

IT WILL AUTOMATICALLY TURN INTO R28-BEN SCHOEMAN HIGH WAY THEN TURN LEFT INTO N3 AND TURN RIGHT INTO N12 AND TURN LEFT INTO R59 PROCEED STRAIGHT AND PASS VEREENIGING AND TURN LEFT INTO R716, TURN RIGHT INTO R82, THEN LEFT INTO R57 PASS HEILBRON TO PIETER STEIN AND RIGHT INTO R707 PASS LENDLEY AND ARLINGTON INTO N5 AND RIGHT INTO R70 TO ROSENDAAL TOWN AND TURN RIGHT INTO R26 AND TURN LEFT INTO EINDE STREET AND LEFT INTO FICKSBURG TAXI RANK. OFF LOAD AND LOAD BACK ON THE SAME ROUTE BACK TO PRETORIA, ENTER THE TOWN WITH THE R101 POTGIETER STREET.

TURN RIGHT ON BOOM STREET TO THE EAST, TURN RIGHT INTO BLOED STREET. DRIVE INTO THE RANK TO OFF LOAD AND BACK TO BLOED STREET TURN LEFT INTO ANDRIES STREET. TURN RIGHT INTO SCHEINDING STREET THEN TURN RIGHT INTO BOSMAN STREET AND LEFT INTO THE RANK.

ALTERNATIVE:

FROM PETRUS STEYN PROCEED ONR57 REITZ AND TURN RIGHT INTO R26 TO BETHLEHEM THEN PROCEED THROUGH KLOOF ROAD TO R26 INTO FOURIESBURG. PASS FOURIESBURG THROUGH R26 TO FICKSBURG.

- 7.1.1.3. Dairy Mall (Bosmam Str) (Origin), Giyani Taxi Rank (Destination) -
 - GPTSH(PMPTA)2715(1000L05001EP10141977)FROM DAIRY MALL CENTRE TURN INTO BOSMAN STREET & RIGHT INTO SCHOEMAN STREET, TURN LEFT INTO N1 NORTH FREEWAY & PRCEED STRAIGHT, TURN LEFT INTO NABOOMSPRUIT, DRIVE THROUGH N1 TO MOKOPANE (POTGIETERSRUS). PASS MOKOPANE TOWN TO POLOKWANE ON N1 STILL. INTO GROBELAAR STREET, TURN LEFT INTO R81 PROCEED STRAIGHT INTO THABAMOOPO, TURN RIGHT TO R36 & LEFT TO R81. STRAIGHT TO GIYANI TOWN TURN RIGHT INTO MAIN STREET RIGHT INTO THE GIYANI TAXI RANK. BACK ON THE SAME ROUTE TO PRETORIA & RIGHT INTO STORMVOEL RD (M8). LEFT INTO C.R. SWART HIGHWAY & TURN RIGHT INTO M5 SOUTPANBURG RD, PROCEED STRAIGHTINTO BLOED ST, TURN LEFT INTO ANDRIES ST & RJGHT INTO SCHEIDING ST, TURN RIGHT INTO BOSMAN ST & LEFT INTO THE DAIRY MALL CENTRE TAXI RANK. THE PURPOSE FOR DRIVING THROUGH THE STREETS IS TO OFFLOAD.
- 7.1.1.4. Dairy Mall (Bosmam Str) (Origin), Lebowakgomo (Lepelle-Nkumpi Rural) (Destination) -GPTSH(PMPTA)2713(1000L052097V10141976)FROM DAIRY MALL CENTRE INTO BOSMAN ST TURN RIGHT INTO SCHOEMAN ST, TURN LEFT INTO N1 NORTH & PROCEED STRAIGHT TURN RIGHT R55 TO CONDRINGTON PASSING SETTLERS, TUINPLAAS, ROEDTAN, OFFLOAD ZEBIDIELA TAXI RANK. PROCEED TO LEBOWAKGOMO[ZONE F] TAXI RANK OFFLOAD & PROCEED TO[ZONEO A] TAXI RANK. BACK ON THE SAME ROUTE TO PRETORIA & RIGHT INTO STORMVOEL RD (M8). LEFT INTO C.R. SWART HIGHWAY & TURN RIGHT INTO M5 SOUTPANBURG RD, PROCEED STRAIGHTINTO BLOED ST, TURN LEFT INTO ANDRIES ST & RJGHT INTO SCHEIDING ST, TURN RIGHT INTO BOSMAN ST & LEFT INTO THE DAIRY MALL CENTRE TAXI RANK. THE PURPOSE FOR DRIVING THROUGH THE STREETS IS TO OFFLOAD.
- 7.1.1.5. Dairy Mall (Bosmam Str) (Origin), Bushbuckridge (Bushbuckridge Rural) (Destination) -GPTSH(PMPTA)2712(1000L0820AMP10141974)FROM DAIRY MALL CENTRE TURN LEFT INTO BOSMAN STREET AND RIGHT INTO SCHOEMAN STREET, PROCEED STRAIGHT AND PASS THE FOLLOWING TOWNS BROKONSPRUIT, WITBANK, MIDDLEBURG, BELFAST, WATERVAL BOVEN, INTO NELSPRUIT THROUGH N4 AND TURN LEFT INTO GENERAL DAN PIENAAR(R40) AND TURN RIGHT INTO ANDREW STREET AND INTO HERSHAL STREET AND PROCEED INTO ANDREW STREET AND RIGHT INTO GENERAL DAN PIENAAR (R40) INTO WHITE RIVER PROCEED INTO KRUGER PARK STREET AND TURN RIGHT INTO THEO KLEINHANS STREET AND RIGHT INTO THE TAXI RANK. OFFLOAD AND BACK TO THEO KLEINHANS STREET (R538) PROCEED STRAIGHT INTO HAZYVIEW AND THE ROAD TURNS TO R40 AND PROCEED STRAIGHT WITH R40 PASS MARITI ON THE SAME ROUTE INTO BUSHBUCKRIDGE ON THAT ROUTE AND TURN LEFT INTO MAHIA TAXI RANK. PROCEED THROUGH R40 TO ACKON HOEK OFFLOAD AND LOAD BACK.

FROM BUSHBUCKRIDGE

INTO R40 VIA THE SAME ROUTE INTO WHITE RIVER TIL MIDDLEBURG TURN RIGHT TO FONTEIN ROAD. TURN LEFT INTO R555 AND OFFLOAD. TURN LEFT INTO KERK STREET AND PROCEED ON MIDDLEBURG ROAD R555 THEN INTO VOORTREKKER ROAD TURN RIGHT INTO MAIN STREET TURN RIGHT INTO EADIE STREET INTO THE TAXI RANK. BACK ON EADIE STREET AND PROCEED ON R555 INTO N4 TO THE WEST OF PRETORIA. OFFRAM ON R25 TO THE RIGHT. TURN LEFT INTO R104 –CHRUCH STREET AND OFFLOAD INSIDE THE TAXI RANK. PROCEED WITH R104 (CHURCH STREET) THEN TURN LEFT TO N4 INTO PRETORIUS STREET. TURN RIGHT INTO VAN DER WALT STREET OFFLOAD ON THE CORNER OF BLOED STREET AND TURN LEFT INTO BLOED STREET. TURN LEFT INTO SCHUBART STREET. AND LEFT INTO JACOB MARE, RIGHT INTO DAIRY MALL TAXI RANK.

ALTERNATIVE ROUTE

FROM BUSHBUCKRIDGE ON R533 AND INTO GRASKOP AND ROCKY RAPID STREET OUT ON R533. TURN LEFT INTO R36 LYDENBURG WITH VILJOEN STREET BACK INTO R36 LYDENBURG WITH VILJOEN STREET BACK INTO R36 LYDENBURG WITH VILJOEN STREET BACK INTO R36 TURN RIGHT R540 TO DULLSTROOM AND ON THE SAME ROUTE TO BELFAST IN VOORTREKKER STREET AND TURN LEFT INTO VERMOOTER STREET (R33) AND RIGHT INTO N4.

7.1.1.6. Dairy Mall (Bosmam Str) (Origin), Tzaneen (Tzaneen) (Destination) -

GPTSH(PMPTA)2711(1000L05208Q010141973)FROM DAIRY MALL CENTRE TURN LEFT INTO BOSMAN STREET AND RIGHT INTO SCHOEMAN STREET, TURN LEFT INTO N1 TO MOKOPANE (POTGIETERSRUS), PASS MAKOPANE TOWN INTO POLOKWANE THROUHG N1, PROCEED INTO GROBLER STREET, PROCEED INTO R71, PROCEED INTO BOYNE, OFF LOAD AND PROCEED TO HANNEBURG OFFLOAD AND PROCEED INTO

MAKGOBASKLOOF, PROCEEED STRAIGHT THROUGH R71 TO TZANEEN AND TURN LEFT INTO AGATTA STREET, TURN RIHGT INTO CLAUDE WEATLEY STREET, TURN RIHGT INTO PICK N' PAY PUSELA TAXI RANK, OFF LOAD AND RETURN BACK THE SAME UNTIL TURN RIHGT INTO M8 STORMVOEL ROAD PRETORIA, TURN LEFT INTO CR SWART HIGH WAY AND TURN RIHGT INTO M5 SOUTPANSBURG, PROCEED STRAIHGT INTO DR. SAVAGE STREET AND RIGHT INTO BLOED STREET, TURN LEFT INTO ANDRIES STREET AND TURN RIGHT INTO SCHEIDING STREET, TURN RIGHT INTO BOSMAN AND LEFT INTO BOSMAN TAXI RANK

ALTERNATIVE ROUTE

FROM DAIRY MALL CENTER TURN LEFT INTO BOSMAN STREET AND RIGHT INTO SCHOEMAN STREET, TURN LEFT INTO N1 NORTH FREE WAY AND PROCEED STRAIGHT, TURN LEFT INTO NABOOMSPRUIT, DRIVE THROUGH N1 TO MOKOPANE PREVIOUSLY CALLED POTGIETERSRUS. PASS MOKOPANE TOWN INTO POLOKWANE THROUGH N1 AND INTO GLOBERLAAR STREET, PROCEED STRAIGHT INTO R56, PROCEED STRAIGHT AND DROP OFF AT GA-SEKGOPO VILLAGE, PROCEED STRAIGHT INTO MOEKETSI VILLAGE, PROCEED STRAIGHT AND TURN LEFT INTO MODJADJI'S KRILL ROUTE, PROCEED AND TURN LEFT INTO GAKGAPANE VILLAGE, DROP OFF, RETURN TO MODJADJI'S KRILL ROUTE AND PROCEED TO TURN LEFT INTO GAKGAPANE VILLAGE, DROP OFF, RETURN TO MODJADJI'S KRIAL ROUTE AND PROCEED TO TURN LEFT INTO MODJADJI'S KRIAL ROUTE AND PROCEED NOTHWARDS INTO MODJADJI'S KLOOF, PROCEED STRAIGHT AND TURN LEFT INTO DANNIE JOUBERT STREET IN TZANEEN, TURN LEFT INTO AGATHA STREET PROCEED NORTHWARDS, AND TURN RIGHT INTO CLAUDE WHEATLEY STREET, AND TURN NITO PICK N PAY PUSELA TAXI RANK, OFF LOAD AND RETURN BACK THE SAME ROUTE TO PRETORIA AND TURN RIGHT INTO M8 STORMVOEL ROAD, LEFT INTO C.R SWART HIGH WAY AND TURN RIGHT INTO MS SOUTPANSBURG, PROCEED STRAIGHT INTO DR. SAVAGE STREET AND RIGHT INTO BOSMAN STREET, TURN LEFT INTO BOSMAN TAXI RANK. THE PURPOSE OF DRIVING THROUGH THE ABOVE

- 7.1.1.7. Dairy Mall (Bosmam Str) (Origin), Kimberley Taxi Rank (Destination) -GPTSH(PMPTA)2710(1000L090011V10141972)FROM DAIRY MALL CENTRE INTO BOSMAN ST TURN LEFT INTO JACOB MARE ST LEFT AGAIN INTO SCHUBART (R101). IT WILL AUTOMATICALLY TURN INTO BEN SCHOEMAN HIGHWAY (R28), OFF RAMP INTO N14 TO THE WEST. INTO R28 PAARDEKRAAL DR. THEN TURN RIGHT INTO MAIN REEF ROAD TTHROUGH RANDFONTEIN TURN RIGHT INTO N12 PASSING THROUGH POTCHESTROOM,KLERKSDORP, WOLMARANSSTAD,BLOEMHOF,CHRISTIANA, WARRENTON INTO KIMBERLY USING THE EASIEST STREETS TO THE LONG DISTANCE TAXI RANK. BACK ON THE SAME ROUTE TO PRETORIA.
- 7.1.1.8. Dairy Mall (Bosmam Str) (Origin), Fetakgomo Rural (Destination) -GPTSH(PMPTA)2709(1000L051005L10141971)BOSMAN (DAIRY MALL TAXI RANK) APPEL/GA-NKOANA FROM DAIRY MALL CENTRE INTO BOSMAN ST & RIGHT INTO SCHOEMAN ST, TURN LEFT TO N1 NORTH RIGHT TO ZAMBEZI DR LEFT TO MOLOTO RD (R573) PASS MOLOTO ,KWA-MHLANGA, KWAGGAFONTEIN,SIYABUSWA. PROCEED STRAIGHT THROUGH MARBLE HALL PROCEED INTO 1ST ST TURN RIGHT FICUSS ST PROCEED STRAIGHT ON THE GRAVEL ROAD TO APEL (GA-NKOANA) VILLAGE TAXI RANK. BACK ON THE SAME ROUTE TO PRETORIA & RIGHT INTO STORMVOEL RD (M8). LEFT INTO C.R. SWART HIGHWAY & TURN RIGHT INTO M5 SOUTPANBURG RD, PROCEED STRAIGHT INTO BLOED ST, TURN LEFT INTO ANDRIES ST & RJGHT INTO SCHEIDING ST, TURN RIGHT INTO BOSMAN ST & LEFT INTO THE DAIRY MALL CENTRE TAXI RANK. THE PURPOSE FOR DRIVING THROUGH THE STREETS IS TO OFFLOAD.
- 7.1.1.9. Dairy Mall (Bosmam Str) (Origin), Ellisras (Ellisras) (Destination) -GPTSH(PMPTA)2706(1000L05201KK10141968)FROM DAIRY MALL CENTRE INTO BOSMAN ST & RIGHT INTO SCHOEMAN ST, TURN LEFT TO N1 NORTH TURN LEFT INTO R33 INTO MODIMOLLE ON POTGIETER ST & PROCEED R33 TO VAALWATER PROCEED AGAIN ON R33 TO ELLISRUS TURN RIGHT INTO R517 LEFT INTO ELLISRUS LONG DIST TAXI RANK. BACK ON THE SAME ROUTE TO PRETORIA & RIGHT INTO STORMVOEL RD (M8). LEFT INTO C.R. SWART HIGHWAY & TURN RIGHT INTO M5 SOUTPANBURG RD, PROCEED STRAIGHT INTO BLOED ST, TURN LEFT INTO ANDRIES ST & RJGHT INTO SCHEIDING ST, TURN RIGHT INTO BOSMAN ST & LEFT INTO THE DAIRY MALL CENTRE TAXI RANK. THE PURPOSE FOR DRIVING THROUGH THE STREETS IS TO OFFLOAD.
- 7.1.1.1 Dairy Mall (Bosmam Str) (Origin), Vryburg (Vryburg) (Destination) -GPTSH(PMPTA)2708(1000L062015Y10141969)START AT DAIRY MALL CENTRE SITUATED ON C/O BOSMAN STREET AND JACOB MARE STREET. DRIVE INTO BOSMAN STREET TURN LEFT INTO JACOB MARE STREET THEN TURN LEFT AGAIN INTO R101 SCHUBART STREET. IT WILL AUTOMATICALLY TURN INTO R28 – BEN SCHOEMAN HIGHWAY OFFRAMP TO JOIN N14 TO THE EASTERN DIRECTION TILL YOU TURN RIGHT ON N14 TO VENTERSDORPL PASS THE FOLLOWING TOWNS ON THE SAME ROUTE: COLIGNY, BESIESVLEI, SANNIESHOF, AND DELAREYVILLE. STILL ON THE SAME ROUTE UNTIL YOU REACH A T-JUNCTION TURN RIGHT INTO R34 INTO VRYBURG. TURN LEFT INTO MOLOPE ROAD THEN RIGHT INTO THE TAXI RANK. PASSENGERS MAY BE OFFLOADED ONT ROUTE AND NO PASSENGERS MAY BE LOADED ON THE ROUTE. LOAD AND RETURN ON THE SAME ROUTE BACK TO PRETORIA, ENTER THE TOWN WITH R101- POTGIETER STREET. TURN RIGHT ON BOOM STREET TO THE EAST, TURN RIGHT INTO BLOED STREET. DRIVE INTO THE RANK. TO OFF-LOAD AND BACK INTO BLOED STREET TURN LEFT INTO ANDRIES STREET. TURN RIGHT INTO SCHEIDING STREET THEN TURN RIGHT INTO JACOB MARE STREET. BOSMAN STREET AND LEFT INTO THE RANK.

ALTERNATIVE ROUTE TO VRYBURG

START AT DAIRY MALL CENTRE SITUATED ON THE C/O BOSMAN STREET AND JACOB MARE STREET. DRIVE INTO BOSMAN STREET TURN LEFT ON R104-CHURCH STREET TO THE EAST. PROCEED STRAIGHT ON THE SAME ROUTE INTO R27. TURN LEFT INTO R560. TURN LEFT ON R24 INTO MAGALIES TURN RIGHT INTO P47-2 TO DERBY AND PROCEED STRAIGHT THROUGH P47-2 TO KOSTER. TURN LEFT INTO R52 TO LITCHENBURG. TURN LEFT INTO R505 AND RIGHT BACK TO R52 PROCEED TO BESIESVLEI. TURN RIGHT INTO N14 PASSING THE SANNIESHOF & DELAREYVILLE ON THAT ROUTE. STILL ON THE SAME ROUTE UNTIL YOU REACH A T-JUNCTION TURN RIGHT INTO R34 INTO VRYBURG. TURN LEFT INTO MOLOPE ROAD THEN RIGHT INTO THE TAXI RANK. LOAD AND RETURN ON THE SAME ROUTE BACK TO PRETORIA, ENTRE THE TOWN WITH R104 – CHURCH STREET TURN LEFT INTO DF MALAN DRIVE. TURN RIGHT INTO BLOED STREET. DRIVE INTO THE RANK TO OFF-LOAD AND BACK INTO BLOED STREET TURN LEFT INTO ANDRIES STREET. TURN RIGHT INTO RIGHT INTO RIGHT BOSMAN STREET AND LEFT INTO THE RANK.

7.1.1.1 Dairy Mall (Bosmam Str) (Origin), RANDFONTEIN MAIN TAXI RANK (Destination) -

GPTSH(PMPTA)2702(1000L01001G510141960)FROM DAIRY MALL CENTRE INTO BOSMAN ST TURN LEFT INTO JACOB MARE ST LEFT AGAIN INTO SCHUBART (R101). IT WILL AUTOMATICALLY TURN INTO BEN SCHOEMAN HIGHWAY (R28), OFF RAMP INTO N14 TO THE WEST. INTO R28 PAARDEKRAAL DR. TURN LEFT INTO VOORTREKKER RD THEN RIGHT INTO FREDERICK COOPER DR, PROCEED INTO CHAMDOR RD THEN RIGHT INTO FREDERICK COOPER DR, PROCEED INTO CHAMDOR RD THEN RIGHT INTO ERASMUS ST & INTO LEOPARDVLEI TAXI RANK TO OFFLOAD. BACK ON THE SAME ROUTE INTO R28 PAARDEKRAAL DR. PROCEED INTO MARKET ST & TURN RIGHT INTO KRUGERSDORP TAXI RANK TO OFFLOAD. BACK ON MARKET ST TURN RIGHT INTOMAIN REEF RD. TURN RIGHT INTO CEMETERY ROAD THEN TURN LEFT INTO RAILWAY ST RIGHT INTO 6TH ST THEN RIGHT INTO STATION ST AND TURN RIGHT INTO SUTHERLAND AVE INTO THE RANDFONTEIN TAXI RANK. RETURN BACK TO PRETORIA ON THE SAME ROUTE, ENTER THE TOWN WITH R101 POTGIETER ST. TURN RIGHT INTO BOSMAN ST & LEFT INTO DAIRY MALL TAXI RANK.

7.1.1.1 Dairy Mall (Bosmam Str) (Origin), BENONI STATION TAXI RANK (Destination) -GPTSH(PMPTA)2704(1000L01000P110141961)FROM DAIRY MALL CENTRE INTO BOSMAN ST TURN RIGHT INTO JACOB MARE ST RIGHT INTO ANDRIES ST TURN RIGHT INTO VAN BOESHOTENST AVE, PROCEED INTO R21 JAN SMUTS HIGHWAY. OFF RAMP INTO R25 THEN HIGH RD, GREAT NORTH RD BUNYANE ST, ST HARPUR AVE, LIVERPOOL ST LUTTON RD, INTO BENONI TAXI RANK. BACK TO PTA ON THE SAME ROUTE INTO V/D WALT ST INTO BLOED ST TURN LEFT INTO ANDRIES ST. TURN RIGHT INTO SCHEIDING ST THEN RIGHT INTO BOSMAN ST & LEFT INTO DAIRY MALL TAXI RANK.

7.1.1.1 MABOPANE STATION MAIN TAXI RANK (Origin), polokwane pick `n pay taxi rank (Pietersburg) (Destination) -GPTSH(PMPTA)2721(1001T9520AJX10141809)MABOPANE PIETERSBURG FROM MABOPANE TO HAMMANSKRAAL TURN LEFT INTO R101 TO PIENAARSRIVIER TO JOIN N1 TO THE NORTH & PRCEED STRAIGHT, TURN LEFT INTO NABOOMSPRUIT, DRIVE THROUGH N1 TO MOKOPANE (POTGIETERSRUS). PASS MOKOPANE TOWN TO POLOKWANE [VEHICLE MAY USE N1 FREEWAY PENDING ON PASENGERS OFFLOADING] . INTO GROBELAAR STREET, TURN LEFT INTO DAHL ST & RIGHT INTO EXCELSIOR ST, OFFLOAD & PROCEED ON THE SAME STREET, TURN RIGHT INTO PRESIDENT KRUGER ST TO THE RANK TO OFFLOAD. BACK ON THE SAME ROUTE TO MABOPANE STATION .

7.1.1.1 BOSMAN STATION TAXI RANK (Origin), Makhado (Louis Trichardt Rural) (Destination) -GPTSH(PMPTA)2719(1001PF5209EZ10141813)FROM DAIRYMALL CENTRE TURN LEFT INTO BOSMAN STREETAND RIGHT INTO SCHOEMAN STREET, TURN LEFT INTO N1 NORTH FREE WAY AND PROCEED STRAIGHT, TURN LEFT INTO NABOOMSPRUIT, DRIVE THROUGH N1 TO MOKOPANE PREVIOUSLY CALLED POTGIETERSRUS. PASS MOKOPANE TOWN INTO POLOKWANE THROUGH N1 AND INTO GROBELAAR STREET, TURN LEFT INTO LANDROS MAREE STREET AND REJOINT N1 TO THE NORTH, PASS MATOKS INTO MAKHADO.

TURN RIGHT INTO KINGFISHER STREET ANED LEFT INTO BONGENI TAXI RANK OFFLOADAND LOAD BACK THE SAME ROUTE TO TSHEWANE AND RIGHT INTO M8 STORMVOEL ROAD, LEFT INTO C.R SWART HIGHWAY AND TURN RIGHT INTO M5 SOUTPANSBURG, PROCEED STRAIGHT INTO DR SAVAGE STREET AND RIGHT INTO BLOED STREET, TURN LEFT INTO ANDREIES STREET AND RIGHT INTO SCHEIDING STREET, TURN RIGHT INTO BOSMAN STREET ANS LEFT INTO BOSMAN TAXI RANK.

7.1.1.1 BOSMAN STREET/ DAIRY MALL TAXI RANK (Origin), DAVEYTON MAIN TAXI RANK (Destination) -GPTSH(PMPTA)2909(1001XR1001K010141489)BOSMAN (DAIRY MALL TAXI RANK)DAVEYTON START AT DAIRY MALL CENTRE SITUATED ON C/O BOSMAN STREET AND JACOB MARE STREET. DRIVE INTO BOSMAN STREET TURN RIGHT INTO JACOB MARE STREET THEN TURN RIGHT AGAIN INTO ANDRIES STREET. TURN RIGHT INTO VAN BOESHOTEN AVENUE, PROCEED INTO R21 (JAN SMUTS HIGHWAY). OFF-RAMP INTO R23 (OLIFANTSFORNTEIN ROAD), TURN INTO ELMA STREET, BIRCH ROAD, M32 ZESFONTEIN ROAD, PRETORIA ROAD, GERDENHUIS ROAD, KERK STREET, LURIE ROAD, TUNTON ROAD, EISLEN STREET INTO DAVEYTON TAXI RANK. BACK TO PRETORIA ON THE SAME ROUTE INTO V/D WALT ST INTO BLOED ST TURN LEFT INTO ANDRIES ST. TURN RIGHT INTO SCHEIDING ST THEN RIGHT INTO BOSMAN ST & LEFT INTO DAIRY MALL TAXI

RANK.

7.1.1.1 MABOPANE STATION MAIN TAXI RANK (Origin), Rustenburg Taxi Rank(Rustenburg) (Destination) -GPTSH(PMPTA)2722(1001T96000YJ10141490)FROM MABOPANE STATION INTO M17 TURN LEFT INTO HOSPITAL ROAD THEN RIGHT INTO R566. TURN LEFT INTO R512 THEN RIGHT INTO N4 FREEWAY TO THE WEST, OFFRAMP ON R24 TO THE RIGHT THEN TURNS LEFT INTO NELSON MANDELA DRIVE. DRIVE THROUGH THE TOWN ON THAT STREET TURN RIGHT INTO BETHLEHEM DRIVE THEN TURN LEFT INTO THE RANK AND OFFLOAD.

RETURN TO MABOPANE: - TURN LEFT INTO BETHLEHEM DRIVE THEN RIGHT INTO OLIVER TAMBO DRIVE. TURN RIGHT INTO BOSCH STREET, TURN LEFT INTO FATIMA BAYAT DRIVE AND TURN RIGHT INTO R24 TO KRUGERSDORP. TURN LEFT INTO N4 TO THE EASTERN DIRECTION. OFFRAMP TO R512 THEN TURN RIGHT INTO 566. TURN LEFT INTO HOSPITAL ROAD THEN RIGHT INTO M17 TO MABOPANE STATION TAXI RANK.

- 7.1.1.1 Dairy Mall (Bosmam Str) (Origin), Pietersburg Industrial (Pietersburg) (Destination) -GPTSH(PMPTA)2701(1000L052083S10138202)FROM DAIRY MALL CENTRE TURN INTO BOSMAN STREET & RIGHT INTO SCHOEMAN STREET, TURN LEFT INTO N1 NORTH FREEWAY & PRCEED STRAIGHT, TURN LEFT INTO NABOOMSPRUIT, DRIVE THROUGH N1 TO MOKOPANE (POTGIETERSRUS). PASS MOKOPANE TOWN TO POLOKWANE ON N1 STILL. INTO GROBELAAR STREET, TURN LEFT INTO DAHL ST & RIGHT INTO EXCELSIOR ST, OFFLOAD & PROCEED ON THE SAME STREET, TURN RIGHT INTO PRESIDENT KRUGER ST TO THE RANK TO OFFLOAD. BACK ON THE SAME ROUTE TO PRETORIA & RIGHT INTO STORMVOEL RD (M8). LEFT INTO C.R. SWART HIGHWAY & TURN RIGHT INTO M5 SOUTPANBURG RD, PROCEED STRAIGHT INTO BLOED ST, TURN LEFT INTO ANDRIES ST & RJGHT INTO SCHEIDING ST, TURN RIGHT INTO BOSMAN ST & LEFT INTO THE DAIRY MALL CENTRE TAXI RANK. THE PURPOSE FOR DRIVING THROUGH THE STREETS IS TO OFFLOAD.
- 7.1.1.1 BOSMAN STREET/ DAIRY MALL TAXI RANK (Origin), Komatipoort (Komatiepoort) (Destination) -GPTSH(PMPTA)2723(1001XR8201E110141488)BOSMAN (DAIRY MALL TAXI RANK) - KOMATIPOORT KOMATIPOORTFROM DAIRY MALL CENTRE TURN LEFT INTO BOSMAN STREET AND RIGHT INTO SCHOEMAN STREET, PROCEED STRAIGHT INTO N4 PASS THE FOLLOWING TOWNS BROKONSPRUIT, WITBANK, MIDDLEBURG, BELFAST, WATERVAL BOVEN, NELSPRUIT, KWANYAMAZANE, MATSULU, MALELANE & HECTORSPRUIT INTO KOMATIPOORT TURN LEFT INTO THE TAXI RANK. RETURN TO PRETORIA ON THE SAME ROUTE.

1) AOGPGP01208	54 2) CC LINDOKUHLE TAXI SERVICE	 2203 BLOCK F, SOSHANGUVE, TSHWANE, 0152
4	1998/036431/23	Pretoria Mabopane Pietersburg Taxi Association
 4) not available 6) 	New OL	5) 1 x 21 (Seating) Gazette Number: GPGTSHW816 (13 Dec 2016)

7.1.) Proposed List of Routes

7.1.1.) Minibus taxi-type service

- 7.1.1.1. Dairy Mall (Bosmam Str) (Origin), Pietersburg Industrial (Pietersburg) (Destination) -GPTSH(PMPTA)2701(1000L052083S10138202)FROM DAIRY MALL CENTRE TURN INTO BOSMAN STREET & RIGHT INTO SCHOEMAN STREET, TURN LEFT INTO N1 NORTH FREEWAY & PRCEED STRAIGHT, TURN LEFT INTO NABOOMSPRUIT, DRIVE THROUGH N1 TO MOKOPANE (POTGIETERSRUS). PASS MOKOPANE TOWN TO POLOKWANE ON N1 STILL. INTO GROBELAAR STREET, TURN LEFT INTO DAHL ST & RIGHT INTO EXCELSIOR ST, OFFLOAD & PROCEED ON THE SAME STREET, TURN RIGHT INTO PRESIDENT KRUGER ST TO THE RANK TO OFFLOAD. BACK ON THE SAME ROUTE TO PRETORIA & RIGHT INTO STORMVOEL RD (M8). LEFT INTO C.R. SWART HIGHWAY & TURN RIGHT INTO M5 SOUTPANBURG RD, PROCEED STRAIGHT INTO BLOED ST, TURN LEFT INTO ANDRIES ST & RJGHT INTO SCHEIDING ST, TURN RIGHT INTO BOSMAN ST & LEFT INTO THE DAIRY MALL CENTRE TAXI RANK. THE PURPOSE FOR DRIVING THROUGH THE STREETS IS TO OFFLOAD.
- 7.1.1.2. BOSMAN STREET/ DAIRY MALL TAXI RANK (Origin), DAVEYTON MAIN TAXI RANK (Destination) -GPTSH(PMPTA)2909(1001XR1001K010141489)BOSMAN (DAIRY MALL TAXI RANK)DAVEYTON START AT DAIRY MALL CENTRE SITUATED ON C/O BOSMAN STREET AND JACOB MARE STREET. DRIVE INTO BOSMAN STREET TURN RIGHT INTO JACOB MARE STREET THEN TURN RIGHT AGAIN INTO ANDRIES STREET. TURN RIGHT INTO VAN BOESHOTEN AVENUE, PROCEED INTO R21 (JAN SMUTS HIGHWAY). OFF-RAMP INTO R23 (OLIFANTSFORNTEIN ROAD), TURN INTO ELMA STREET, BIRCH ROAD, M32 ZESFONTEIN ROAD, PRETORIA ROAD, GERDENHUIS ROAD, KERK STREET, LURIE ROAD, TUNTON ROAD, EISLEN STREET INTO DAVEYTON TAXI RANK. BACK TO PRETORIA ON THE SAME ROUTE INTO V/D WALT ST INTO BLOED ST TURN LEFT INTO ANDRIES ST. TURN RIGHT INTO SCHEIDING ST THEN RIGHT INTO BOSMAN ST & LEFT INTO DAIRY MALL TAXI RANK.

7.1.1.3. BOSMAN STREET/ DAIRY MALL TAXI RANK (Origin), Komatipoort (Komatiepoort) (Destination) -

GPTSH(PMPTA)2723(1001XR8201E110141488)BOSMAN (DAIRY MALL TAXI RANK) - KOMATIPOORT KOMATIPOORTFROM DAIRY MALL CENTRE TURN LEFT INTO BOSMAN STREET AND RIGHT INTO SCHOEMAN STREET, PROCEED STRAIGHT INTO N4 PASS THE FOLLOWING TOWNS BROKONSPRUIT, WITBANK, MIDDLEBURG, BELFAST, WATERVAL BOVEN, NELSPRUIT, KWANYAMAZANE, MATSULU, MALELANE & HECTORSPRUIT INTO KOMATIPOORT TURN LEFT INTO THE TAXI RANK. RETURN TO PRETORIA ON THE SAME ROUTE.

- 7.1.1.4. MABOPANE STATION MAIN TAXI RANK (Origin), polokwane pick `n pay taxi rank (Pietersburg) (Destination) -GPTSH(PMPTA)2721(1001T9520AJX10141809)MABOPANE PIETERSBURG FROM MABOPANE TO HAMMANSKRAAL TURN LEFT INTO R101 TO PIENAARSRIVIER TO JOIN N1 TO THE NORTH & PRCEED STRAIGHT, TURN LEFT INTO NABOOMSPRUIT, DRIVE THROUGH N1 TO MOKOPANE (POTGIETERSRUS). PASS MOKOPANE TOWN TO POLOKWANE [VEHICLE MAY USE N1 FREEWAY PENDING ON PASENGERS OFFLOADING] . INTO GROBELAAR STREET, TURN LEFT INTO DAHL ST & RIGHT INTO EXCELSIOR ST, OFFLOAD & PROCEED ON THE SAME STREET, TURN RIGHT INTO PRESIDENT KRUGER ST TO THE RANK TO OFFLOAD. BACK ON THE SAME ROUTE TO MABOPANE STATION .
- 7.1.1.5. MABOPANE STATION MAIN TAXI RANK (Origin), Rustenburg Taxi Rank(Rustenburg) (Destination) -GPTSH(PMPTA)2722(1001T96000YJ10141490)FROM MABOPANE STATION INTO M17 TURN LEFT INTO HOSPITAL ROAD THEN RIGHT INTO R566. TURN LEFT INTO R512 THEN RIGHT INTO N4 FREEWAY TO THE WEST, OFFRAMP ON R24 TO THE RIGHT THEN TURNS LEFT INTO NELSON MANDELA DRIVE. DRIVE THROUGH THE TOWN ON THAT STREET TURN RIGHT INTO BETHLEHEM DRIVE THEN TURN LEFT INTO THE RANK AND OFFLOAD.

RETURN TO MABOPANE: - TURN LEFT INTO BETHLEHEM DRIVE THEN RIGHT INTO OLIVER TAMBO DRIVE. TURN RIGHT INTO BOSCH STREET, TURN LEFT INTO FATIMA BAYAT DRIVE AND TURN RIGHT INTO R24 TO KRUGERSDORP. TURN LEFT INTO N4 TO THE EASTERN DIRECTION. OFFRAMP TO R512 THEN TURN RIGHT INTO 566. TURN LEFT INTO HOSPITAL ROAD THEN RIGHT INTO M17 TO MABOPANE STATION TAXI RANK.

7.1.1.6. Dairy Mall (Bosmam Str) (Origin), RANDFONTEIN MAIN TAXI RANK (Destination) -GPTSH(PMPTA)2702(1000L01001G510141960)FROM DAIRY MALL CENTRE INTO BOSMAN ST TURN LEFT INTO JACOB MARE ST LEFT AGAIN INTO SCHUBART (R101). IT WILL AUTOMATICALLY TURN INTO BEN SCHOEMAN HIGHWAY (R28), OFF RAMP INTO N14 TO THE WEST. INTO R28 PAARDEKRAAL DR. TURN LEFT INTO VOORTREKKER RD THEN RIGHT INTO FREDERICK COOPER DR, PROCEED INTO CHAMDOR RD THEN RIGHT INTO ERASMUS ST & INTO LEOPARDVLEI TAXI RANK TO OFFLOAD. BACK ON THE SAME ROUTE INTO R28 PAARDEKRAAL DR. PROCEED INTO MARKET ST & TURN RIGHT INTO KRUGERSDORP TAXI RANK TO OFFLOAD. BACK ON MARKET ST TURN RIGHT INTOMAIN REEF RD. TURN RIGHT INTO CEMETERY ROAD THEN TURN LEFT INTO RAILWAY ST RIGHT INTO 6TH ST THEN RIGHT INTO STATION ST AND TURN RIGHT INTO SUTHERLAND AVE INTO THE RANDFONTEIN TAXI RANK. RETURN BACK TO PRETORIA ON THE SAME ROUTE, ENTER THE TOWN WITH R101 POTGIETER ST. TURN RIGHT INTO BOSMAN ST & LEFT INTO DAIRY MALL TAXI RANK.

7.1.1.7. BOSMAN STATION TAXI RANK (Origin), Makhado (Louis Trichardt Rural) (Destination) -GPTSH(PMPTA)2719(1001PF5209EZ10141813)FROM DAIRYMALL CENTRE TURN LEFT INTO BOSMAN STREETAND RIGHT INTO SCHOEMAN STREET, TURN LEFT INTO N1 NORTH FREE WAY AND PROCEED STRAIGHT, TURN LEFT INTO NABOOMSPRUIT, DRIVE THROUGH N1 TO MOKOPANE PREVIOUSLY CALLED POTGIETERSRUS. PASS MOKOPANE TOWN INTO POLOKWANE THROUGH N1 AND INTO GROBELAAR STREET, TURN LEFT INTO LANDROS MAREE STREET AND REJOINT N1 TO THE NORTH, PASS MATOKS INTO MAKHADO.

TURN RIGHT INTO KINGFISHER STREET ANED LEFT INTO BONGENI TAXI RANK OFFLOADAND LOAD BACK THE SAME ROUTE TO TSHEWANE AND RIGHT INTO M8 STORMVOEL ROAD, LEFT INTO C.R SWART HIGHWAY AND TURN RIGHT INTO M5 SOUTPANSBURG, PROCEED STRAIGHT INTO DR SAVAGE STREET AND RIGHT INTO BLOED STREET, TURN LEFT INTO ANDREIES STREET AND RIGHT INTO SCHEIDING STREET, TURN RIGHT INTO BOSMAN STREET ANS LEFT INTO BOSMAN TAXI RANK.

- 7.1.1.8. Dairy Mall (Bosmam Str) (Origin), Ellisras (Ellisras) (Destination) -GPTSH(PMPTA)2706(1000L05201KK10141968)FROM DAIRY MALL CENTRE INTO BOSMAN ST & RIGHT INTO SCHOEMAN ST, TURN LEFT TO N1 NORTH TURN LEFT INTO R33 INTO MODIMOLLE ON POTGIETER ST & PROCEED R33 TO VAALWATER PROCEED AGAIN ON R33 TO ELLISRUS TURN RIGHT INTO R517 LEFT INTO ELLISRUS LONG DIST TAXI RANK. BACK ON THE SAME ROUTE TO PRETORIA & RIGHT INTO STORMVOEL RD (M8). LEFT INTO C.R. SWART HIGHWAY & TURN RIGHT INTO M5 SOUTPANBURG RD, PROCEED STRAIGHT INTO BLOED ST, TURN LEFT INTO ANDRIES ST & RJGHT INTO SCHEIDING ST, TURN RIGHT INTO BOSMAN ST & LEFT INTO THE DAIRY MALL CENTRE TAXI RANK. THE PURPOSE FOR DRIVING THROUGH THE STREETS IS TO OFFLOAD.
- 7.1.1.9. Dairy Mall (Bosmam Str) (Origin), BENONI STATION TAXI RANK (Destination) -GPTSH(PMPTA)2704(1000L01000P110141961)FROM DAIRY MALL CENTRE INTO BOSMAN ST TURN RIGHT INTO JACOB MARE ST RIGHT INTO ANDRIES ST TURN RIGHT INTO VAN BOESHOTENST AVE, PROCEED INTO R21 JAN SMUTS HIGHWAY. OFF RAMP INTO R25 THEN HIGH RD , GREAT NORTH RD BUNYANE ST , ST HARPUR AVE, LIVERPOOL ST LUTTON RD , INTO BENONI TAXI RANK. BACK TO PTA ON THE SAME ROUTE INTO V/D

WALT ST INTO BLOED ST TURN LEFT INTO ANDRIES ST. TURN RIGHT INTO SCHEIDING ST THEN RIGHT INTO BOSMAN ST & LEFT INTO DAIRY MALL TAXI RANK.

7.1.1.1 Dairy Mall (Bosmam Str) (Origin), Fetakgomo Rural (Destination) -

GPTSH(PMPTA)2709(1000L051005L10141971)BOSMAN (DAIRY MALL TAXI RANK) APPEL/GA-NKOANA FROM DAIRY MALL CENTRE INTO BOSMAN ST & RIGHT INTO SCHOEMAN ST, TURN LEFT TO N1 NORTH RIGHT TO ZAMBEZI DR LEFT TO MOLOTO RD (R573) PASS MOLOTO ,KWA-MHLANGA, KWAGGAFONTEIN,SIYABUSWA. PROCEED STRAIGHT THROUGH MARBLE HALL PROCEED INTO 1ST ST TURN RIGHT FICUSS ST PROCEED STRAIGHT ON THE GRAVEL ROAD TO APEL (GA-NKOANA) VILLAGE TAXI RANK. BACK ON THE SAME ROUTE TO PRETORIA & RIGHT INTO STORMVOEL RD (M8). LEFT INTO C.R. SWART HIGHWAY & TURN RIGHT INTO M5 SOUTPANBURG RD, PROCEED STRAIGHT INTO BLOED ST, TURN LEFT INTO ANDRIES ST & RJGHT INTO SCHEIDING ST, TURN RIGHT INTO BOSMAN ST & LEFT INTO THE DAIRY MALL CENTRE TAXI RANK. THE PURPOSE FOR DRIVING THROUGH THE STREETS IS TO OFFLOAD.

7.1.1.1 Dairy Mall (Bosmam Str) (Origin), Vryburg (Vryburg) (Destination) -

GPTSH(PMPTA)2708(1000L062015Y10141969)START AT DAIRY MALL CENTRE SITUATED ON C/O BOSMAN STREET AND JACOB MARE STREET. DRIVE INTO BOSMAN STREET TURN LEFT INTO JACOB MARE STREET THEN TURN LEFT AGAIN INTO R101 SCHUBART STREET. IT WILL AUTOMATICALLY TURN INTO R28 – BEN SCHOEMAN HIGHWAY OFFRAMP TO JOIN N14 TO THE EASTERN DIRECTION TILL YOU TURN RIGHT ON N14 TO VENTERSDORPL PASS THE FOLLOWING TOWNS ON THE SAME ROUTE: COLIGNY, BESIESVLEI, SANNIESHOF, AND DELAREYVILLE. STILL ON THE SAME ROUTE UNTIL YOU REACH A T-JUNCTION TURN RIGHT INTO R34 INTO VRYBURG. TURN LEFT INTO MOLOPE ROAD THEN RIGHT INTO THE TAXI RANK. PASSENGERS MAY BE OFFLOADED ONT ROUTE AND NO PASSENGERS MAY BE LOADED ON THE ROUTE. LOAD AND RETURN ON THE SAME ROUTE BACK TO PRETORIA, ENTER THE TOWN WITH R101- POTGIETER STREET. TURN RIGHT ON BOOM STREET TO THE EAST, TURN RIGHT INTO BLOED STREET. DRIVE INTO THE RANK. TO OFF-LOAD AND BACK INTO BLOED STREET TURN LEFT INTO ANDRIES STREET. TURN RIGHT INTO SCHEIDING STREET THEN TURN RIGHT INTO JACOB MARE STREET. BOSMAN STREET AND LEFT INTO THE RANK.

ALTERNATIVE ROUTE TO VRYBURG

START AT DAIRY MALL CENTRE SITUATED ON THE C/O BOSMAN STREET AND JACOB MARE STREET. DRIVE INTO BOSMAN STREET TURN LEFT ON R104-CHURCH STREET TO THE EAST. PROCEED STRAIGHT ON THE SAME ROUTE INTO R27. TURN LEFT INTO R560. TURN LEFT ON R24 INTO MAGALIES TURN RIGHT INTO P47-2 TO DERBY AND PROCEED STRAIGHT THROUGH P47-2 TO KOSTER. TURN LEFT INTO R52 TO LITCHENBURG. TURN LEFT INTO R505 AND RIGHT BACK TO R52 PROCEED TO BESIESVLEI. TURN RIGHT INTO N14 PASSING THE SANNIESHOF & DELAREYVILLE ON THAT ROUTE. STILL ON THE SAME ROUTE UNTIL YOU REACH A T-JUNCTION TURN RIGHT INTO R34 INTO VRYBURG. TURN LEFT INTO MOLOPE ROAD THEN RIGHT INTO THE TAXI RANK. LOAD AND RETURN ON THE SAME ROUTE BACK TO PRETORIA, ENTRE THE TOWN WITH R104 – CHURCH STREET TURN LEFT INTO DF MALAN DRIVE . TURN RIGHT ON BOOM STREET TO THE EAST, TURN RIGHT INTO BLOED STREET. DRIVE INTO THE RANK TO OFF-LOAD AND BACK INTO BLOED STREET TURN LEFT INTO ANDRIES STREET. TURN RIGHT INTO RIGHT BOSMAN STREET AND LEFT INTO THE RANK.

7.1.1.1 Dairy Mall (Bosmam Str) (Origin), Tzaneen (Tzaneen) (Destination) -

GPTSH(PMPTA)2711(1000L05208Q010141973)FROM DAIRY MALL CENTRE TURN LEFT INTO BOSMAN STREET AND RIGHT INTO SCHOEMAN STREET, TURN LEFT INTO N1 TO MOKOPANE (POTGIETERSRUS), PASS MAKOPANE TOWN INTO POLOKWANE THROUHG N1, PROCEED INTO GROBLER STREET, PROCEED INTO R71, PROCEED INTO BOYNE, OFF LOAD AND PROCEED TO HANNEBURG OFFLOAD AND PROCEED INTO MAKGOBASKLOOF, PROCEEED STRAIGHT THROUGH R71 TO TZANEEN AND TURN LEFT INTO AGATTA STREET, TURN RIHGT INTO CLAUDE WEATLEY STREET, TURN RIHGT INTO PICK N' PAY PUSELA TAXI RANK, OFF LOAD AND RETURN BACK THE SAME UNTIL TURN RIHGT INTO M8 STORMVOEL ROAD PRETORIA, TURN LEFT INTO CR SWART HIGH WAY AND TURN RIHGT INTO M5 SOUTPANSBURG, PROCEED STRAIHGT INTO DR. SAVAGE STREET AND RIGHT INTO BLOED STREET, TURN LEFT INTO ADARIES STREET AND TURN RIGHT INTO SCHEIDING STREET, TURN RIGHT INTO BOSMAN AND LEFT INTO BOSMAN TAXI RANK

ALTERNATIVE ROUTE

FROM DAIRY MALL CENTER TURN LEFT INTO BOSMAN STREET AND RIGHT INTO SCHOEMAN STREET, TURN LEFT INTO N1 NORTH FREE WAY AND PROCEED STRAIGHT, TURN LEFT INTO NABOOMSPRUIT, DRIVE THROUGH N1 TO MOKOPANE PREVIOUSLY CALLED POTGIETERSRUS. PASS MOKOPANE TOWN INTO POLOKWANE THROUGH N1 AND INTO GLOBERLAAR STREET, PROCEED STRAIGHT INTO R56, PROCEED STRAIGHT AND DROP OFF AT GA-SEKGOPO VILLAGE, PROCEED STRAIGHT INTO MOEKETSI VILLAGE, PROCEED STRAIGHT AND TURN LEFT INTO MODJADJI'S KRILL ROUTE, PROCEED AND TURN LEFT INTO GAKGAPANE VILLAGE, DROP OFF, RETURN TO MODJADJI'S KRAAL ROUTE AND PROCEED TO TURN LEFT INTO R526, PROCEED SOUTH WARDS INTO MODJADJI'S KLOOF, PROCEED STRAIGHT AND TURN LEFT INTO DANNIE JOUBERT STREET IN TZANEEN, TURN LEFT INTO AGATHA STREET PROCEED NORTHWARDS, AND TURN RIGHT INTO CLAUDE WHEATLEY STREET, AND TURN INTO PICK N PAY PUSELA TAXI RANK, OFF LOAD

AND RETURN BACK THE SAME ROUTE TO PRETORIA AND TURN RIGHT INTO M8 STORMVOEL ROAD, LEFT INTO C.R SWART HIGH WAY AND TURN RIGHT INTO M5 SOUTPANSBURG, PROCEED STRAIGHT INTO DR. SAVAGE STREET AND RIGHT INTO BLOED STREET, TURN LEFT INTO ANDRIES STREET AND RIGHT INTO SCHEIDING STREET, TURN RIGHT INTO BOSMAN STREET AND TURN LEFT INTO BOSMAN TAXI RANK. THE PURPOSE OF DRIVING THROUGH THE ABOVE

7.1.1.1 Dairy Mall (Bosmam Str) (Origin), Kimberley Taxi Rank (Destination) -GPTSH(PMPTA)2710(1000L090011V10141972)FROM DAIRY MALL CENTRE INTO BOSMAN ST TURN LEFT INTO JACOB MARE ST LEFT AGAIN INTO SCHUBART (R101). IT WILL AUTOMATICALLY TURN INTO BEN SCHOEMAN HIGHWAY (R28), OFF RAMP INTO N14 TO THE WEST. INTO R28 PAARDEKRAAL DR. THEN TURN RIGHT INTO MAIN REEF ROAD TTHROUGH RANDFONTEIN TURN RIGHT INTO N12 PASSING THROUGH POTCHESTROOM,KLERKSDORP, WOLMARANSSTAD,BLOEMHOF,CHRISTIANA, WARRENTON INTO KIMBERLY USING THE EASIEST STREETS TO THE LONG DISTANCE TAXI RANK. BACK ON THE SAME ROUTE TO PRETORIA.

7.1.1.1 Dairy Mall (Bosmam Str) (Origin), Bushbuckridge (Bushbuckridge Rural) (Destination) -

GPTSH(PMPTA)2712(1000L0820AMP10141974)FROM DAIRY MALL CENTRE TURN LEFT INTO BOSMAN STREET AND RIGHT INTO SCHOEMAN STREET, PROCEED STRAIGHT AND PASS THE FOLLOWING TOWNS BROKONSPRUIT, WITBANK, MIDDLEBURG, BELFAST, WATERVAL BOVEN, INTO NELSPRUIT THROUGH N4 AND TURN LEFT INTO GENERAL DAN PIENAAR(R40) AND TURN RIGHT INTO ANDREW STREET AND INTO HERSHAL STREET AND PROCEED INTO ANDREW STREET AND RIGHT INTO GENERAL DAN PIENAAR (R40) INTO WHITE RIVER PROCEED INTO KRUGER PARK STREET AND TURN RIGHT INTO THEO KLEINHANS STREET AND RIGHT INTO THE TAXI RANK. OFFLOAD AND BACK TO THEO KLEINHANS STREET (R538) PROCEED STRAIGHT INTO HAZYVIEW AND THE ROAD TURNS TO R40 AND PROCEED STRAIGHT WITH R40 PASS MARITI ON THE SAME ROUTE INTO BUSHBUCKRIDGE ON THAT ROUTE AND TURN LEFT INTO MAHIA TAXI RANK. PROCEED THROUGH R40 TO ACKON HOEK OFFLOAD AND BACK.

FROM BUSHBUCKRIDGE

INTO R40 VIA THE SAME ROUTE INTO WHITE RIVER TIL MIDDLEBURG TURN RIGHT TO FONTEIN ROAD. TURN LEFT INTO R555 AND OFFLOAD. TURN LEFT INTO KERK STREET AND PROCEED ON MIDDLEBURG ROAD R555 THEN INTO VOORTREKKER ROAD TURN RIGHT INTO MAIN STREET TURN RIGHT INTO EADIE STREET INTO THE TAXI RANK. BACK ON EADIE STREET AND PROCEED ON R555 INTO N4 TO THE WEST OF PRETORIA. OFFRAM ON R25 TO THE RIGHT. TURN LEFT INTO R104 –CHRUCH STREET AND OFFLOAD INSIDE THE TAXI RANK. PROCEED WITH R104 (CHURCH STREET) THEN TURN LEFT TO N4 INTO PRETORIUS STREET. TURN RIGHT INTO VAN DER WALT STREET OFFLOAD ON THE CORNER OF BLOED STREET AND TURN LEFT INTO BLOED STREET. TURN LEFT INTO SCHUBART STREET AND LEFT INTO JACOB MARE, RIGHT INTO DAIRY MALL TAXI RANK.

ALTERNATIVE ROUTE

FROM BUSHBUCKRIDGE ON R533 AND INTO GRASKOP AND ROCKY RAPID STREET OUT ON R533. TURN LEFT INTO R36 LYDENBURG WITH VILJOEN STREET BACK INTO R36 LYDENBURG WITH VILJOEN STREET BACK INTO R36 LYDENBURG WITH VILJOEN STREET BACK INTO R36 TURN RIGHT R540 TO DULLSTROOM AND ON THE SAME ROUTE TO BELFAST IN VOORTREKKER STREET AND TURN LEFT INTO VERMOOTER STREET (R33) AND RIGHT INTO N4.

7.1.1.1 Dairy Mall (Bosmam Str) (Origin), Lebowakgomo (Lepelle-Nkumpi Rural) (Destination) -GPTSH(PMPTA)2713(1000L052097V10141976)FROM DAIRY MALL CENTRE INTO BOSMAN ST TURN RIGHT INTO SCHOEMAN ST, TURN LEFT INTO N1 NORTH & PROCEED STRAIGHT TURN RIGHT R55 TO CONDRINGTON PASSING SETTLERS, TUINPLAAS, ROEDTAN, OFFLOAD ZEBIDIELA TAXI RANK. PROCEED TO LEBOWAKGOMO[ZONE F] TAXI RANK OFFLOAD & PROCEED TO[ZONEO A] TAXI RANK. BACK ON THE SAME

ROUTE TO PRETORIA & RIGHT INTO STORMVOEL RD (M8). LEFT INTO C.R. SWART HIGHWAY & TURN RIGHT INTO M5 SOUTPANBURG RD, PROCEED STRAIGHTINTO BLOED ST, TURN LEFT INTO ANDRIES ST & RJGHT INTO SCHEIDING ST, TURN RIGHT INTO BOSMAN ST & LEFT INTO THE DAIRY MALL CENTRE TAXI RANK. THE PURPOSE FOR DRIVING THROUGH THE STREETS IS TO OFFLOAD.

7.1.1.1 Dairy Mall (Bosmam Str) (Origin), Ladybrand (Ladybrand) (Destination) -GPTSH(PMPTA)2716(1000L072012T10141978)BOSMAN (DAIRY MALL TAXI RANK)- FICKSBURG START AT DAIRY MALL CENTRE SITUATED ON C/O BOSMAN STREET AND JACOB MARE STREET. DRIVE INTO BOSMAN STREET TURN LEFT INTO JACOB MARE STREET THEN TURN LEFT AGAIN INTO R101 0 SCHUBART STREET. IT WILL AUTOMATICALLY TURN INTO R28 – BEN SCHOEMAN HIGHWAY TURN LEFT INTO N3 AND TURN RIGHT INTO N12 AND TURN LEFT INTO R59 PROCEED STRAIGHT PASS VEREENIGING AND TURN LEFT INTO R716, TURN RIGHT INTO R82, THEN LEFT INTO R57 PASS HEILBRON TO PIETERSTEIN AND RIGHT INTO R707 PASS LENDLEY AND ARLINGTON INTO N5 AND RIGHT INTO R70 TO ROSENDAAL TAOWN RIGHT INTO R26 AND TURN LEFT INTO EINDE STREET AND LEFT INTO FICKSBURG TAXI RANK. OFFLOAD AND LOADBACK ON THE SAME ROUTE BACK TO PRETORIA, ENTER THE TOWN WITH R101 – POTGIETER STREET. TURN RIGHT INTO BOOM STREET TO THE EAST, TURN RIGHT INTO BLOED STREET. DRIVE INTO THE RANK TO OFFLOAD AND BACK INTO BLOED STREET TURN LEFT INTO ANDRIES STREET. TURN RIGHT INTO SCHEDING STREET THEN TURN RIGHT INTO BOSMAN STREET AND LEFT INTO THE TAXI RANK.

ALTERNATIVE ROUTE

FROM PETURS STEYN PROCEED ON R57 REITZ AND TURN RIGHT INTO R26 TO BETHLEHAEM THEN PROCEED THROUGH KLOOF ROAD TO R26 INTO FOURIESBURG. PASS FOURISBURG THROUGH R26 TO FICKSBURG. ALTERNATIVE:

START AT DAIRY MALL CENTER SITUATED ON BOSMAN STREET AND JACOB MARE STREET. DRIVE INTO BOSMAN STREET TURN LEFT INTO JACOB MARE STREET AND TURN LEFT AGAIN INTO R101 SCHUBART STREET.

IT WILL AUTOMATICALLY TURN INTO R28-BEN SCHOEMAN HIGH WAY THEN TURN LEFT INTO N3 AND TURN RIGHT INTO N12 AND TURN LEFT INTO R59 PROCEED STRAIGHT AND PASS VEREENIGING AND TURN LEFT INTO R716, TURN RIGHT INTO R82, THEN LEFT INTO R57 PASS HEILBRON TO PIETER STEIN AND RIGHT INTO R707 PASS LENDLEY AND ARLINGTON INTO N5 AND RIGHT INTO R70 TO ROSENDAAL TOWN AND TURN RIGHT INTO R26 AND TURN LEFT INTO EINDE STREET AND LEFT INTO FICKSBURG TAXI RANK. OFF LOAD AND LOAD BACK ON THE SAME ROUTE BACK TO PRETORIA, ENTER THE TOWN WITH THE R101 POTGIETER STREET. TURN RIGHT ON BOOM STREET TO THE EAST, TURN RIGHT INTO BLOED STREET. DRIVE INTO THE RANK TO OFF LOAD AND BACK TO BLOED STREET TURN LEFT INTO ANDRIES STREET.

TURN RIGHT INTO SCHEINDING STREET THEN TURN RIGHT INTO BOSMAN STREET AND LEFT INTO THE RANK.

ALTERNATIVE:

FROM PETRUS STEYN PROCEED ONR57 REITZ AND TURN RIGHT INTO R26 TO BETHLEHEM THEN PROCEED THROUGH KLOOF ROAD TO R26 INTO FOURIESBURG. PASS FOURIESBURG THROUGH R26 TO FICKSBURG.

7.1.1.1 Dairy Mall (Bosmam Str) (Origin), GERMISTON STATION MAIN TAXI RANK (Destination) -GPTSH(PMPTA)2703(1000L01001N310141980)FROM DAIRY MALL CENTRE INTO BOSMAN ST TURN LEFT INTO JACOB MARE ST LEFT AGAIN INTO SCHUBART (R101). IT WILL AUTOMATICALLY TURN INTO BEN SCHOEMAN HIGHWAY (R28), OFF RAMP INTO N3 & OFFRAMP TO M2. TURN RIGHT INTO REFINERY RD TURN LEFT INTO JACK ST & WILL PROCEED INTO PARK AVE & TURN RIGHT INTO RAILWAY ST & LEFT INTO GERMISTON TAXI RANK. RETURN BACK TO PRETORIA. INTO 1ST AVE TURN RIGHT INTO LELLPOIDT ST TURN LEFT INTO PARK PROCEED INTO JACK ST INTO M2 THEN INTO N3 NORTH. JOIN N1 NORHT INTO R28(BEN SCHOEMAN HIGHWAY) INTO R101 POTGIETER ST, TURN RIGHT INTO BOOM ST INTO BLOED ST TURN LEFT INTO ANDRIES ST. TURN RIGHT INTO SCHEIDING ST

TURN RIGHT INTO BOOM ST INTO BLOED ST TURN LEFT INTO ANDRIES ST. TURN RIGHT INTO SCHEIDING ST THEN RIGHT INTO BOSMAN ST & LEFT INTO DAIRY MALL TAXI RANK.

7.1.1.1 Dairy Mall (Bosmam Str) (Origin), Giyani Taxi Rank (Destination) -GPTSH(PMPTA)2715(1000L05001EP10141977)FROM DAIRY MALL CENTRE TURN INTO BOSMAN STREET & RIGHT INTO SCHOEMAN STREET , TURN LEFT INTO N1 NORTH FREEWAY & PRCEED STRAIGHT, TURN LEFT INTO NABOOMSPRUIT, DRIVE THROUGH N1 TO MOKOPANE (POTGIETERSRUS). PASS MOKOPANE TOWN TO POLOKWANE ON N1 STILL. INTO GROBELAAR STREET, TURN LEFT INTO R81 PROCEED STRAIGHT INTO THABAMOOPO, TURN RIGHT TO R36 & LEFT TO R81. STRAIGHT TO GIYANI TOWN TURN RIGHT INTO MAIN STREET RIGHT INTO THE GIYANI TAXI RANK. BACK ON THE SAME ROUTE TO PRETORIA & RIGHT INTO STORMVOEL RD (M8). LEFT INTO C.R. SWART HIGHWAY & TURN RIGHT INTO M5 SOUTPANBURG RD, PROCEED STRAIGHTINTO BLOED ST, TURN LEFT INTO ANDRIES ST & RJGHT INTO SCHEIDING ST, TURN RIGHT INTO BOSMAN ST & LEFT INTO THE DAIRY MALL CENTRE TAXI RANK. THE PURPOSE FOR DRIVING THROUGH THE STREETS IS TO OFFLOAD.

1) AOGPGP0120854 2) CC LINDOKUHLE TAXI SE	RVICE 3) 2203 BLOCK F, SOSHANGUVE, TSHWANE, 0152
5 1998/036431/23	Pretoria Mabopane Pietersburg Taxi Association
4) not available New OL	5) 1 x 21 (Seating)
6)	Gazette Number: GPGTSHW816 (13 Dec 2016)

- 7.1.) Proposed List of Routes
- 7.1.1.) Minibus taxi-type service
- 7.1.1.1. Dairy Mall (Bosmam Str) (Origin), GERMISTON STATION MAIN TAXI RANK (Destination) -

GPTSH(PMPTA)2703(1000L01001N310141980)FROM DAIRY MALL CENTRE INTO BOSMAN ST TURN LEFT INTO JACOB MARE ST LEFT AGAIN INTO SCHUBART (R101). IT WILL AUTOMATICALLY TURN INTO BEN SCHOEMAN HIGHWAY (R28), OFF RAMP INTO N3 & OFFRAMP TO M2. TURN RIGHT INTO REFINERY RD TURN LEFT INTO JACK ST & WILL PROCEED INTO PARK AVE & TURN RIGHT INTO RAILWAY ST & LEFT INTO GERMISTON TAXI RANK. RETURN BACK TO PRETORIA. INTO 1ST AVE TURN RIGHT INTO LELLPOIDT ST TURN LEFT INTO PARK PROCEED INTO JACK ST INTO M2 THEN INTO N3 NORTH. JOIN N1 NORHT INTO R28(BEN SCHOEMAN HIGHWAY) INTO R101 POTGIETER ST,

TURN RIGHT INTO BOOM ST INTO BLOED ST TURN LEFT INTO ANDRIES ST. TURN RIGHT INTO SCHEIDING ST THEN RIGHT INTO BOSMAN ST & LEFT INTO DAIRY MALL TAXI RANK.

7.1.1.2. Dairy Mall (Bosmam Str) (Origin), Ladybrand (Ladybrand) (Destination) -

GPTSH(PMPTA)2716(1000L072012T10141978)BOSMAN (DAIRY MALL TAXI RANK)- FICKSBURG START AT DAIRY MALL CENTRE SITUATED ON C/O BOSMAN STREET AND JACOB MARE STREET. DRIVE INTO BOSMAN STREET TURN LEFT INTO JACOB MARE STREET THEN TURN LEFT AGAIN INTO R101 0 SCHUBART STREET. IT WILL AUTOMATICALLY TURN INTO R28 – BEN SCHOEMAN HIGHWAY TURN LEFT INTO N3 AND TURN RIGHT INTO N12 AND TURN LEFT INTO R59 PROCEED STRAIGHT PASS VEREENIGING AND TURN LEFT INTO R716, TURN RIGHT INTO R82, THEN LEFT INTO R57 PASS HEILBRON TO PIETERSTEIN AND RIGHT INTO R707 PASS LENDLEY AND ARLINGTON INTO N5 AND RIGHT INTO R70 TO ROSENDAAL TAOWN RIGHT INTO R26 AND TURN LEFT INTO R376, ENTRET TO FICKSBURG TAXI RANK. OFFLOAD AND LOADBACK ON THE SAME ROUTE BACK TO PRETORIA, ENTER THE TOWN WITH R101 – POTGIETER STREET. TURN RIGHT INTO BOOM STREET TO THE EAST, TURN RIGHT INTO BLOED STREET. TURN RIGHT INTO ANDRIES STREET. TURN RIGHT INTO SCHEDING STREET THEN TURN RIGHT INTO HETAXI RANK.

ALTERNATIVE ROUTE

FROM PETURS STEYN PROCEED ON R57 REITZ AND TURN RIGHT INTO R26 TO BETHLEHAEM THEN PROCEED THROUGH KLOOF ROAD TO R26 INTO FOURIESBURG. PASS FOURISBURG THROUGH R26 TO FICKSBURG. ALTERNATIVE:

START AT DAIRY MALL CENTER SITUATED ON BOSMAN STREET AND JACOB MARE STREET. DRIVE INTO BOSMAN STREET TURN LEFT INTO JACOB MARE STREET AND TURN LEFT AGAIN INTO R101 SCHUBART STREET.

IT WILL AUTOMATICALLY TURN INTO R28-BEN SCHOEMAN HIGH WAY THEN TURN LEFT INTO N3 AND TURN RIGHT INTO N12 AND TURN LEFT INTO R59 PROCEED STRAIGHT AND PASS VEREENIGING AND TURN LEFT INTO R716, TURN RIGHT INTO R82, THEN LEFT INTO R57 PASS HEILBRON TO PIETER STEIN AND RIGHT INTO R707 PASS LENDLEY AND ARLINGTON INTO N5 AND RIGHT INTO R70 TO ROSENDAAL TOWN AND TURN RIGHT INTO R26 AND TURN LEFT INTO EINDE STREET AND LEFT INTO FICKSBURG TAXI RANK. OFF LOAD AND LOAD BACK ON THE SAME ROUTE BACK TO PRETORIA, ENTER THE TOWN WITH THE R101 POTGIETER STREET. TURN RIGHT ON BOOM STREET TO THE EAST, TURN RIGHT INTO BLOED STREET. DRIVE INTO THE RANK TO OFF LOAD AND BACK TO BLOED STREET TURN LEFT INTO ANDRIES STREET.

DRIVE INTO THE RANK TO OFF LOAD AND BACK TO BLOED STREET TURN LEFT INTO ANDRIES STREET. TURN RIGHT INTO SCHEINDING STREET THEN TURN RIGHT INTO BOSMAN STREET AND LEFT INTO THE RANK.

ALTERNATIVE:

FROM PETRUS STEYN PROCEED ONR57 REITZ AND TURN RIGHT INTO R26 TO BETHLEHEM THEN PROCEED THROUGH KLOOF ROAD TO R26 INTO FOURIESBURG. PASS FOURIESBURG THROUGH R26 TO FICKSBURG.

- 7.1.1.3. Dairy Mall (Bosmam Str) (Origin), Lebowakgomo (Lepelle-Nkumpi Rural) (Destination) -GPTSH(PMPTA)2713(1000L052097V10141976)FROM DAIRY MALL CENTRE INTO BOSMAN ST TURN RIGHT INTO SCHOEMAN ST, TURN LEFT INTO N1 NORTH & PROCEED STRAIGHT TURN RIGHT R55 TO CONDRINGTON PASSING SETTLERS, TUINPLAAS, ROEDTAN, OFFLOAD ZEBIDIELA TAXI RANK. PROCEED TO LEBOWAKGOMO[ZONE F] TAXI RANK OFFLOAD & PROCEED TO[ZONEO A] TAXI RANK. BACK ON THE SAME ROUTE TO PRETORIA & RIGHT INTO STORMVOEL RD (M8). LEFT INTO C.R. SWART HIGHWAY & TURN RIGHT INTO M5 SOUTPANBURG RD, PROCEED STRAIGHTINTO BLOED ST, TURN LEFT INTO ANDRIES ST & RJGHT INTO SCHEIDING ST, TURN RIGHT INTO BOSMAN ST & LEFT INTO THE DAIRY MALL CENTRE TAXI RANK. THE PURPOSE FOR DRIVING THROUGH THE STREETS IS TO OFFLOAD.
- 7.1.1.4. Dairy Mall (Bosmam Str) (Origin), Giyani Taxi Rank (Destination) -GPTSH(PMPTA)2715(1000L05001EP10141977)FROM DAIRY MALL CENTRE TURN INTO BOSMAN STREET & RIGHT INTO SCHOEMAN STREET, TURN LEFT INTO N1 NORTH FREEWAY & PRCEED STRAIGHT, TURN LEFT INTO NABOOMSPRUIT, DRIVE THROUGH N1 TO MOKOPANE (POTGIETERSRUS). PASS MOKOPANE TOWN TO POLOKWANE ON N1 STILL. INTO GROBELAAR STREET, TURN LEFT INTO R81 PROCEED STRAIGHT INTO THABAMOOPO, TURN RIGHT TO R36 & LEFT TO R81. STRAIGHT TO GIYANI TOWN TURN RIGHT INTO MAIN STREET RIGHT INTO THE GIYANI TAXI RANK. BACK ON THE SAME ROUTE TO PRETORIA & RIGHT INTO STORMVOEL RD (M8). LEFT INTO C.R. SWART HIGHWAY & TURN RIGHT INTO M5 SOUTPANBURG RD, PROCEED STRAIGHTINTO BLOED ST, TURN LEFT INTO ANDRIES ST & RJGHT INTO SCHEIDING ST, TURN RIGHT INTO BOSMAN ST & LEFT INTO THE DAIRY MALL CENTRE TAXI RANK. THE PURPOSE FOR DRIVING THROUGH THE STREETS IS TO OFFLOAD.

7.1.1.5. Dairy Mall (Bosmam Str) (Origin), Kimberley Taxi Rank (Destination) -GPTSH(PMPTA)2710(1000L090011V10141972)FROM DAIRY MALL CENTRE INTO BOSMAN ST TURN LEFT INTO JACOB MARE ST LEFT AGAIN INTO SCHUBART (R101). IT WILL AUTOMATICALLY TURN INTO BEN SCHOEMAN HIGHWAY (R28), OFF RAMP INTO N14 TO THE WEST. INTO R28 PAARDEKRAAL DR. THEN TURN RIGHT INTO MAIN REEF ROAD TTHROUGH RANDFONTEIN TURN RIGHT INTO N12 PASSING THROUGH POTCHESTROOM,KLERKSDORP, WOLMARANSSTAD,BLOEMHOF,CHRISTIANA, WARRENTON INTO KIMBERLY USING THE EASIEST STREETS

TO THE LONG DISTANCE TAXI RANK. BACK ON THE SAME ROUTE TO PRETORIA.

7.1.1.6. Dairy Mall (Bosmam Str) (Origin), Tzaneen (Tzaneen) (Destination) -

GPTSH(PMPTA)2711(1000L05208Q010141973)FROM DAIRY MALL CENTRE TURN LEFT INTO BOSMAN STREET AND RIGHT INTO SCHOEMAN STREET, TURN LEFT INTO N1 TO MOKOPANE (POTGIETERSRUS), PASS MAKOPANE TOWN INTO POLOKWANE THROUHG N1, PROCEED INTO GROBLER STREET, PROCEED INTO R71, PROCEED INTO BOYNE, OFF LOAD AND PROCEED TO HANNEBURG OFFLOAD AND PROCEED INTO MAKGOBASKLOOF, PROCEEED STRAIGHT THROUGH R71 TO TZANEEN AND TURN LEFT INTO AGATTA STREET, TURN RIHGT INTO CLAUDE WEATLEY STREET, TURN RIHGT INTO PICK N' PAY PUSELA TAXI RANK, OFF LOAD AND RETURN BACK THE SAME UNTIL TURN RIHGT INTO M8 STORMVOEL ROAD PRETORIA, TURN LEFT INTO CR SWART HIGH WAY AND TURN RIHGT INTO M5 SOUTPANSBURG, PROCEED STRAIHGT INTO DR. SAVAGE STREET AND RIGHT INTO BLOED STREET, TURN LEFT INTO ANDRIES STREET AND TURN RIGHT INTO SCHEIDING STREET, TURN RIGHT INTO BOSMAN AND LEFT INTO BOSMAN TAXI RANK

ALTERNATIVE ROUTE

FROM DAIRY MALL CENTER TURN LEFT INTO BOSMAN STREET AND RIGHT INTO SCHOEMAN STREET, TURN LEFT INTO N1 NORTH FREE WAY AND PROCEED STRAIGHT, TURN LEFT INTO NABOOMSPRUIT, DRIVE THROUGH N1 TO MOKOPANE PREVIOUSLY CALLED POTGIETERSRUS. PASS MOKOPANE TOWN INTO POLOKWANE THROUGH N1 AND INTO GLOBERLAAR STREET, PROCEED STRAIGHT INTO R56, PROCEED STRAIGHT AND DROP OFF AT GA-SEKGOPO VILLAGE, PROCEED STRAIGHT INTO MOEKETSI VILLAGE, PROCEED STRAIGHT AND DROP OFF AT GA-SEKGOPO VILLAGE, PROCEED STRAIGHT INTO MOEKETSI VILLAGE, PROCEED STRAIGHT AND TURN LEFT INTO MODJADJI'S KRILL ROUTE, PROCEED AND TURN LEFT INTO GAKGAPANE VILLAGE, DROP OFF, RETURN TO MODJADJI'S KRIAL ROUTE AND PROCEED TO TURN LEFT INTO R526, PROCEED SOUTH WARDS INTO MODJADJI'S KLOOF, PROCEED STRAIGHT AND TURN LEFT INTO DANNIE JOUBERT STREET IN TZANEEN, TURN LEFT INTO AGATHA STREET PROCEED NORTHWARDS, AND TURN RIGHT INTO CLAUDE WHEATLEY STREET, AND TURN INTO PICK N PAY PUSELA TAXI RANK, OFF LOAD AND RETURN BACK THE SAME ROUTE TO PRETORIA AND TURN RIGHT INTO MS STORMVOEL ROAD, LEFT INTO C.R SWART HIGH WAY AND TURN RIGHT INTO MS SOUTPANSBURG, PROCEED STRAIGHT INTO DR. SAVAGE STREET AND RIGHT INTO BLOED STREET, TURN LEFT INTO ANDRIES STREET AND RIGHT INTO SCHEIDING STREET, TURN RIGHT INTO BOSMAN STREET AND TURN LEFT INTO BOSMAN TAXI RANK. THE PURPOSE OF DRIVING THROUGH THE ABOVE

7.1.1.7. Dairy Mall (Bosmam Str) (Origin), Bushbuckridge (Bushbuckridge Rural) (Destination) -

GPTSH(PMPTA)2712(1000L0820AMP10141974)FROM DAIRY MALL CENTRE TURN LEFT INTO BOSMAN STREET AND RIGHT INTO SCHOEMAN STREET, PROCEED STRAIGHT AND PASS THE FOLLOWING TOWNS BROKONSPRUIT, WITBANK, MIDDLEBURG, BELFAST, WATERVAL BOVEN, INTO NELSPRUIT THROUGH N4 AND TURN LEFT INTO GENERAL DAN PIENAAR(R40) AND TURN RIGHT INTO ANDREW STREET AND INTO HERSHAL STREET AND PROCEED INTO ANDREW STREET AND RIGHT INTO GENERAL DAN PIENAAR (R40) INTO WHITE RIVER PROCEED INTO KRUGER PARK STREET AND TURN RIGHT INTO THEO KLEINHANS STREET AND RIGHT INTO THE TAXI RANK. OFFLOAD AND BACK TO THEO KLEINHANS STREET (R538) PROCEED STRAIGHT INTO HAZYVIEW AND THE ROAD TURNS TO R40 AND PROCEED STRAIGHT WITH R40 PASS MARITI ON THE SAME ROUTE INTO BUSHBUCKRIDGE ON THAT ROUTE AND TURN LEFT INTO MAHIA TAXI RANK. PROCEED THROUGH R40 TO ACKON HOEK OFFLOAD AND LOAD BACK.

FROM BUSHBUCKRIDGE

INTO R40 VIA THE SAME ROUTE INTO WHITE RIVER TIL MIDDLEBURG TURN RIGHT TO FONTEIN ROAD. TURN LEFT INTO R555 AND OFFLOAD. TURN LEFT INTO KERK STREET AND PROCEED ON MIDDLEBURG ROAD R555 THEN INTO VOORTREKKER ROAD TURN RIGHT INTO MAIN STREET TURN RIGHT INTO EADIE STREET INTO THE TAXI RANK. BACK ON EADIE STREET AND PROCEED ON R555 INTO N4 TO THE WEST OF PRETORIA. OFFRAM ON R25 TO THE RIGHT. TURN LEFT INTO R104 –CHRUCH STREET AND OFFLOAD INSIDE THE TAXI RANK. PROCEED WITH R104 (CHURCH STREET) THEN TURN LEFT TO N4 INTO PRETORIUS STREET. TURN RIGHT INTO VAN DER WALT STREET OFFLOAD ON THE CORNER OF BLOED STREET AND TURN LEFT INTO BLOED STREET. TURN LEFT INTO SCHUBART STREET. AND LEFT INTO JACOB MARE, RIGHT INTO DAIRY MALL TAXI RANK.

ALTERNATIVE ROUTE

FROM BUSHBUCKRIDGE ON R533 AND INTO GRASKOP AND ROCKY RAPID STREET OUT ON R533. TURN LEFT INTO R36 LYDENBURG WITH VILJOEN STREET BACK INTO R36 LYDENBURG WITH VILJOEN STREET BACK INTO R36 LYDENBURG WITH VILJOEN STREET BACK INTO R36 TURN RIGHT R540 TO DULLSTROOM AND ON THE SAME ROUTE TO BELFAST IN VOORTREKKER STREET AND TURN LEFT INTO VERMOOTER STREET (R33) AND RIGHT INTO N4.

7.1.1.8. Dairy Mall (Bosmam Str) (Origin), Vryburg (Vryburg) (Destination) -

GPTSH(PMPTA)2708(1000L062015Y10141969)START AT DAIRY MALL CENTRE SITUATED ON C/O BOSMAN STREET AND JACOB MARE STREET. DRIVE INTO BOSMAN STREET TURN LEFT INTO JACOB MARE STREET THEN TURN LEFT AGAIN INTO R101 SCHUBART STREET. IT WILL AUTOMATICALLY TURN INTO R28 – BEN SCHOEMAN HIGHWAY OFFRAMP TO JOIN N14 TO THE EASTERN DIRECTION TILL YOU TURN RIGHT ON N14 TO VENTERSDORPL PASS THE FOLLOWING TOWNS ON THE SAME ROUTE: COLIGNY, BESIESVLEI, SANNIESHOF,

AND DELAREYVILLE. STILL ON THE SAME ROUTE UNTIL YOU REACH A T-JUNCTION TURN RIGHT INTO R34 INTO VRYBURG. TURN LEFT INTO MOLOPE ROAD THEN RIGHT INTO THE TAXI RANK. PASSENGERS MAY BE OFFLOADED ONT ROUTE AND NO PASSENGERS MAY BE LOADED ON THE ROUTE. LOAD AND RETURN ON THE SAME ROUTE BACK TO PRETORIA, ENTER THE TOWN WITH R101- POTGIETER STREET. TURN RIGHT ON BOOM STREET TO THE EAST, TURN RIGHT INTO BLOED STREET. DRIVE INTO THE RANK TO OFF-LOAD AND BACK INTO BLOED STREET TURN LEFT INTO ANDRIES STREET. TURN RIGHT INTO SCHEIDING STREET THEN TURN RIGHT INTO JACOB MARE STREET. BOSMAN STREET AND LEFT INTO THE RANK.

ALTERNATIVE ROUTE TO VRYBURG

START AT DAIRY MALL CENTRE SITUATED ON THE C/O BOSMAN STREET AND JACOB MARE STREET. DRIVE INTO BOSMAN STREET TURN LEFT ON R104-CHURCH STREET TO THE EAST. PROCEED STRAIGHT ON THE SAME ROUTE INTO R27. TURN LEFT INTO R560. TURN LEFT ON R24 INTO MAGALIES TURN RIGHT INTO P47-2 TO DERBY AND PROCEED STRAIGHT THROUGH P47-2 TO KOSTER. TURN LEFT INTO R52 TO LITCHENBURG. TURN LEFT INTO R505 AND RIGHT BACK TO R52 PROCEED TO BESIESVLEI. TURN RIGHT INTO N14 PASSING THE SANNIESHOF & DELAREYVILLE ON THAT ROUTE. STILL ON THE SAME ROUTE UNTIL YOU REACH A T-JUNCTION TURN RIGHT INTO R34 INTO VRYBURG. TURN LEFT INTO MOLOPE ROAD THEN RIGHT INTO THE TAXI RANK. LOAD AND RETURN ON THE SAME ROUTE BACK TO PRETORIA, ENTRE THE TOWN WITH R104 – CHURCH STREET TURN LEFT INTO DF MALAN DRIVE. TURN RIGHT ON BOOM STREET. DRIVE INTO THE EAST, TURN RIGHT INTO BLOED STREET. DRIVE INTO THE RANK TO OFF-LOAD AND BACK INTO BLOED STREET TURN LEFT INTO ANDRIES STREET. TURN RIGHT INTO RIGHT BOSMAN STREET AND LEFT INTO ANDRIES STREET. TURN RIGHT INTO BLOED STREET TURN RIGHT INTO RIGHT INTO RIGHT BOSMAN STREET AND LEFT INTO ANDRIES STREET. TURN RIGHT INTO BLOED STREET. TURN RIGHT INTO BLOED STREET. TURN RIGHT INTO BLOED STREET. TURN RIGHT INTO SCHEIDING STREET THEN TURN RIGHT BOSMAN STREET AND LEFT INTO THE RANK.

- 7.1.1.9. Dairy Mall (Bosmam Str) (Origin), Fetakgomo Rural (Destination) -GPTSH(PMPTA)2709(1000L051005L10141971)BOSMAN (DAIRY MALL TAXI RANK) APPEL/GA-NKOANA FROM DAIRY MALL CENTRE INTO BOSMAN ST & RIGHT INTO SCHOEMAN ST, TURN LEFT TO N1 NORTH RIGHT TO ZAMBEZI DR LEFT TO MOLOTO RD (R573) PASS MOLOTO ,KWA-MHLANGA, KWAGGAFONTEIN,SIYABUSWA. PROCEED STRAIGHT THROUGH MARBLE HALL PROCEED INTO 1ST ST TURN RIGHT FICUSS ST PROCEED STRAIGHT ON THE GRAVEL ROAD TO APEL (GA-NKOANA) VILLAGE TAXI RANK. BACK ON THE SAME ROUTE TO PRETORIA & RIGHT INTO STORMVOEL RD (M8). LEFT INTO C.R. SWART HIGHWAY & TURN RIGHT INTO M5 SOUTPANBURG RD, PROCEED STRAIGHT INTO BLOED ST, TURN LEFT INTO ANDRIES ST & RJGHT INTO SCHEIDING ST, TURN RIGHT INTO BOSMAN ST & LEFT INTO THE DAIRY MALL CENTRE TAXI RANK. THE PURPOSE FOR DRIVING THROUGH THE STREETS IS TO OFFLOAD.
- 7.1.1.1 Dairy Mall (Bosmam Str) (Origin), BENONI STATION TAXI RANK (Destination) -GPTSH(PMPTA)2704(1000L01000P110141961)FROM DAIRY MALL CENTRE INTO BOSMAN ST TURN RIGHT INTO JACOB MARE ST RIGHT INTO ANDRIES ST TURN RIGHT INTO VAN BOESHOTENST AVE, PROCEED INTO R21 JAN SMUTS HIGHWAY. OFF RAMP INTO R25 THEN HIGH RD, GREAT NORTH RD BUNYANE ST, ST HARPUR AVE, LIVERPOOL ST LUTTON RD, INTO BENONI TAXI RANK. BACK TO PTA ON THE SAME ROUTE INTO V/D WALT ST INTO BLOED ST TURN LEFT INTO ANDRIES ST. TURN RIGHT INTO SCHEIDING ST THEN RIGHT INTO BOSMAN ST & LEFT INTO DAIRY MALL TAXI RANK.
- 7.1.1.1 Dairy Mall (Bosmam Str) (Origin), Ellisras (Ellisras) (Destination) -GPTSH(PMPTA)2706(1000L05201KK10141968)FROM DAIRY MALL CENTRE INTO BOSMAN ST & RIGHT INTO SCHOEMAN ST, TURN LEFT TO N1 NORTH TURN LEFT INTO R33 INTO MODIMOLLE ON POTGIETER ST & PROCEED R33 TO VAALWATER PROCEED AGAIN ON R33 TO ELLISRUS TURN RIGHT INTO R517 LEFT INTO ELLISRUS LONG DIST TAXI RANK. BACK ON THE SAME ROUTE TO PRETORIA & RIGHT INTO STORMVOEL RD (M8). LEFT INTO C.R. SWART HIGHWAY & TURN RIGHT INTO M5 SOUTPANBURG RD, PROCEED STRAIGHT INTO BLOED ST, TURN LEFT INTO ANDRIES ST & RJGHT INTO SCHEIDING ST, TURN RIGHT INTO BOSMAN ST & LEFT INTO THE DAIRY MALL CENTRE TAXI RANK. THE PURPOSE FOR DRIVING THROUGH THE STREETS IS TO OFFLOAD.
- 7.1.1.1 BOSMAN STATION TAXI RANK (Origin), Makhado (Louis Trichardt Rural) (Destination) -GPTSH(PMPTA)2719(1001PF5209EZ10141813)FROM DAIRYMALL CENTRE TURN LEFT INTO BOSMAN STREETAND RIGHT INTO SCHOEMAN STREET, TURN LEFT INTO N1 NORTH FREE WAY AND PROCEED STRAIGHT, TURN LEFT INTO NABOOMSPRUIT, DRIVE THROUGH N1 TO MOKOPANE PREVIOUSLY CALLED POTGIETERSRUS. PASS MOKOPANE TOWN INTO POLOKWANE THROUGH N1 AND INTO GROBELAAR STREET, TURN LEFT INTO LANDROS MAREE STREET AND REJOINT N1 TO THE NORTH, PASS MATOKS INTO MAKHADO.

TURN RIGHT INTO KINGFISHER STREET ANED LEFT INTO BONGENI TAXI RANK OFFLOADAND LOAD BACK THE SAME ROUTE TO TSHEWANE AND RIGHT INTO M8 STORMVOEL ROAD, LEFT INTO C.R SWART HIGHWAY AND TURN RIGHT INTO M5 SOUTPANSBURG, PROCEED STRAIGHT INTO DR SAVAGE STREET AND RIGHT INTO BLOED STREET, TURN LEFT INTO ANDREIES STREET AND RIGHT INTO SCHEIDING STREET, TURN RIGHT INTO BOSMAN STREET ANS LEFT INTO BOSMAN TAXI RANK.

7.1.1.1 Dairy Mall (Bosmam Str) (Origin), RANDFONTEIN MAIN TAXI RANK (Destination) -GPTSH(PMPTA)2702(1000L01001G510141960)FROM DAIRY MALL CENTRE INTO BOSMAN ST TURN LEFT INTO

JACOB MARE ST LEFT AGAIN INTO SCHUBART (R101). IT WILL AUTOMATICALLY TURN INTO BEN SCHOEMAN HIGHWAY (R28), OFF RAMP INTO N14 TO THE WEST. INTO R28 PAARDEKRAAL DR. TURN LEFT INTO VOORTREKKER RD THEN RIGHT INTO FREDERICK COOPER DR, PROCEED INTO CHAMDOR RD THEN RIGHT INTO ERASMUS ST & INTO LEOPARDVLEI TAXI RANK TO OFFLOAD. BACK ON THE SAME ROUTE INTO R28 PAARDEKRAAL DR. PROCEED INTO MARKET ST & TURN RIGHT INTO KRUGERSDORP TAXI RANK TO OFFLOAD. BACK ON MARKET ST TURN RIGHT INTOMIN REEF RD. TURN RIGHT INTO CEMETERY ROAD THEN TURN LEFT INTO RAILWAY ST RIGHT INTO 6TH ST THEN RIGHT INTO STATION ST AND TURN RIGHT INTO SUTHERLAND AVE INTO THE RANDFONTEIN TAXI RANK. RETURN BACK TO PRETORIA ON THE SAME ROUTE, ENTER THE TOWN WITH R101 POTGIETER ST. TURN RIGHT INTO BOOM ST INTO BLOED ST TURN LEFT INTO ANDRIES ST. TURN RIGHT INTO SCHEIDING ST THEN RIGHT INTO BOSMAN ST & LEFT INTO DAIRY MALL TAXI RANK.

7.1.1.1 MABOPANE STATION MAIN TAXI RANK (Origin), Rustenburg Taxi Rank(Rustenburg) (Destination) -GPTSH(PMPTA)2722(1001T96000YJ10141490)FROM MABOPANE STATION INTO M17 TURN LEFT INTO HOSPITAL ROAD THEN RIGHT INTO R566. TURN LEFT INTO R512 THEN RIGHT INTO N4 FREEWAY TO THE WEST, OFFRAMP ON R24 TO THE RIGHT THEN TURNS LEFT INTO NELSON MANDELA DRIVE. DRIVE THROUGH THE TOWN ON THAT STREET TURN RIGHT INTO BETHLEHEM DRIVE THEN TURN LEFT INTO THE RANK AND OFFLOAD.

RETURN TO MABOPANE: - TURN LEFT INTO BETHLEHEM DRIVE THEN RIGHT INTO OLIVER TAMBO DRIVE. TURN RIGHT INTO BOSCH STREET, TURN LEFT INTO FATIMA BAYAT DRIVE AND TURN RIGHT INTO R24 TO KRUGERSDORP. TURN LEFT INTO N4 TO THE EASTERN DIRECTION. OFFRAMP TO R512 THEN TURN RIGHT INTO 566. TURN LEFT INTO HOSPITAL ROAD THEN RIGHT INTO M17 TO MABOPANE STATION TAXI RANK.

- 7.1.1.1 MABOPANE STATION MAIN TAXI RANK (Origin), polokwane pick `n pay taxi rank (Pietersburg) (Destination) -GPTSH(PMPTA)2721(1001T9520AJX10141809)MABOPANE PIETERSBURG FROM MABOPANE TO HAMMANSKRAAL TURN LEFT INTO R101 TO PIENAARSRIVIER TO JOIN N1 TO THE NORTH & PRCEED STRAIGHT, TURN LEFT INTO NABOOMSPRUIT, DRIVE THROUGH N1 TO MOKOPANE (POTGIETERSRUS). PASS MOKOPANE TOWN TO POLOKWANE [VEHICLE MAY USE N1 FREEWAY PENDING ON PASENGERS OFFLOADING]. INTO GROBELAAR STREET, TURN LEFT INTO DAHL ST & RIGHT INTO EXCELSIOR ST, OFFLOAD & PROCEED ON THE SAME STREET, TURN RIGHT INTO PRESIDENT KRUGER ST TO THE RANK TO OFFLOAD. BACK ON THE SAME ROUTE TO MABOPANE STATION.
- 7.1.1.1 BOSMAN STREET/ DAIRY MALL TAXI RANK (Origin), Komatipoort (Komatiepoort) (Destination) -GPTSH(PMPTA)2723(1001XR8201E110141488)BOSMAN (DAIRY MALL TAXI RANK) - KOMATIPOORT KOMATIPOORTFROM DAIRY MALL CENTRE TURN LEFT INTO BOSMAN STREET AND RIGHT INTO SCHOEMAN STREET, PROCEED STRAIGHT INTO N4 PASS THE FOLLOWING TOWNS BROKONSPRUIT, WITBANK, MIDDLEBURG, BELFAST, WATERVAL BOVEN, NELSPRUIT ,KWANYAMAZANE, MATSULU, MALELANE & HECTORSPRUIT INTO KOMATIPOORT TURN LEFT INTO THE TAXI RANK. RETURN TO PRETORIA ON THE SAME ROUTE.
- 7.1.1.1 BOSMAN STREET/ DAIRY MALL TAXI RANK (Origin), DAVEYTON MAIN TAXI RANK (Destination) -GPTSH(PMPTA)2909(1001XR1001K010141489)BOSMAN (DAIRY MALL TAXI RANK)DAVEYTON START AT DAIRY MALL CENTRE SITUATED ON C/O BOSMAN STREET AND JACOB MARE STREET. DRIVE INTO BOSMAN STREET TURN RIGHT INTO JACOB MARE STREET THEN TURN RIGHT AGAIN INTO ANDRIES STREET. TURN RIGHT INTO VAN BOESHOTEN AVENUE, PROCEED INTO R21 (JAN SMUTS HIGHWAY). OFF-RAMP INTO R23 (OLIFANTSFORNTEIN ROAD), TURN INTO ELMA STREET, BIRCH ROAD, M32 ZESFONTEIN ROAD, PRETORIA ROAD, GERDENHUIS ROAD, KERK STREET, LURIE ROAD, TUNTON ROAD, EISLEN STREET INTO DAVEYTON TAXI RANK. BACK TO PRETORIA ON THE SAME ROUTE INTO V/D WALT ST INTO BLOED ST TURN LEFT INTO ANDRIES ST. TURN RIGHT INTO SCHEIDING ST THEN RIGHT INTO BOSMAN ST & LEFT INTO DAIRY MALL TAXI RANK.
- 7.1.1.1 Dairy Mall (Bosmam Str) (Origin), Pietersburg Industrial (Pietersburg) (Destination) -GPTSH(PMPTA)2701(1000L052083S10138202)FROM DAIRY MALL CENTRE TURN INTO BOSMAN STREET & RIGHT INTO SCHOEMAN STREET, TURN LEFT INTO N1 NORTH FREEWAY & PRCEED STRAIGHT, TURN LEFT INTO NABOOMSPRUIT, DRIVE THROUGH N1 TO MOKOPANE (POTGIETERSRUS). PASS MOKOPANE TOWN TO POLOKWANE ON N1 STILL. INTO GROBELAAR STREET, TURN LEFT INTO DAHL ST & RIGHT INTO EXCELSIOR ST, OFFLOAD & PROCEED ON THE SAME STREET, TURN RIGHT INTO PRESIDENT KRUGER ST TO THE RANK TO OFFLOAD. BACK ON THE SAME ROUTE TO PRETORIA & RIGHT INTO STORMVOEL RD (M8). LEFT INTO CR. SWART HIGHWAY & TURN RIGHT INTO M5 SOUTPANBURG RD, PROCEED STRAIGHT INTO BLOED ST, TURN LEFT INTO ANDRIES ST & RJGHT INTO SCHEIDING ST, TURN RIGHT INTO BOSMAN ST & LEFT INTO THE DAIRY MALL CENTRE TAXI RANK. THE PURPOSE FOR DRIVING THROUGH THE STREETS IS TO OFFLOAD.

1) AOGPGP0120854	4 2) CC LINDOKUHLE TAXI SERVICE	3) 2203 BLOCK F, SOSHANGUVE, TSHWANE, 0152
7	1998/036431/23	Pretoria Mabopane Pietersburg Taxi Association
4) not available	New OL	5) 1 x 21 (Seating)

Gazette Number: GPGTSHW816 (13 Dec 2016)

6)

7.1.) Proposed List of Routes

- 7.1.1.) Minibus taxi-type service
- 7.1.1.1. Dairy Mall (Bosmam Str) (Origin), Pietersburg Industrial (Pietersburg) (Destination) -GPTSH(PMPTA)2701(1000L052083S10138202)FROM DAIRY MALL CENTRE TURN INTO BOSMAN STREET & RIGHT INTO SCHOEMAN STREET, TURN LEFT INTO N1 NORTH FREEWAY & PRCEED STRAIGHT, TURN LEFT INTO NABOOMSPRUIT, DRIVE THROUGH N1 TO MOKOPANE (POTGIETERSRUS). PASS MOKOPANE TOWN TO POLOKWANE ON N1 STILL. INTO GROBELAAR STREET, TURN LEFT INTO DAHL ST & RIGHT INTO EXCELSIOR ST, OFFLOAD & PROCEED ON THE SAME STREET, TURN RIGHT INTO PRESIDENT KRUGER ST TO THE RANK TO OFFLOAD. BACK ON THE SAME ROUTE TO PRETORIA & RIGHT INTO STORMVOEL RD (M8). LEFT INTO CR. SWART HIGHWAY & TURN RIGHT INTO M5 SOUTPANBURG RD, PROCEED STRAIGHT INTO BLOED ST, TURN LEFT INTO ANDRIES ST & RJGHT INTO SCHEIDING ST, TURN RIGHT INTO BOSMAN ST & LEFT INTO THE DAIRY MALL CENTRE TAXI RANK. THE PURPOSE FOR DRIVING THROUGH THE STREETS IS TO OFFLOAD.
- 7.1.1.2. BOSMAN STREET/ DAIRY MALL TAXI RANK (Origin), Komatipoort (Komatiepoort) (Destination) -GPTSH(PMPTA)2723(1001XR8201E110141488)BOSMAN (DAIRY MALL TAXI RANK) - KOMATIPOORT KOMATIPOORTFROM DAIRY MALL CENTRE TURN LEFT INTO BOSMAN STREET AND RIGHT INTO SCHOEMAN STREET, PROCEED STRAIGHT INTO N4 PASS THE FOLLOWING TOWNS BROKONSPRUIT, WITBANK, MIDDLEBURG, BELFAST, WATERVAL BOVEN, NELSPRUIT, KWANYAMAZANE, MATSULU, MALELANE & HECTORSPRUIT INTO KOMATIPOORT TURN LEFT INTO THE TAXI RANK. RETURN TO PRETORIA ON THE SAME ROUTE.
- 7.1.1.3. BOSMAN STREET/ DAIRY MALL TAXI RANK (Origin), DAVEYTON MAIN TAXI RANK (Destination) -GPTSH(PMPTA)2909(1001XR1001K010141489)BOSMAN (DAIRY MALL TAXI RANK)DAVEYTON START AT DAIRY MALL CENTRE SITUATED ON C/O BOSMAN STREET AND JACOB MARE STREET. DRIVE INTO BOSMAN STREET TURN RIGHT INTO JACOB MARE STREET THEN TURN RIGHT AGAIN INTO ANDRIES STREET. TURN RIGHT INTO VAN BOESHOTEN AVENUE, PROCEED INTO R21 (JAN SMUTS HIGHWAY). OFF-RAMP INTO R23 (OLIFANTSFORNTEIN ROAD), TURN INTO ELMA STREET, BIRCH ROAD, M32 ZESFONTEIN ROAD, PRETORIA ROAD, GERDENHUIS ROAD, KERK STREET, LURIE ROAD, TUNTON ROAD, EISLEN STREET INTO DAVEYTON TAXI RANK. BACK TO PRETORIA ON THE SAME ROUTE INTO V/D WALT ST INTO BLOED ST TURN LEFT INTO ANDRIES ST. TURN RIGHT INTO SCHEIDING ST THEN RIGHT INTO BOSMAN ST & LEFT INTO DAIRY MALL TAXI RANK.
- 7.1.1.4. MABOPANE STATION MAIN TAXI RANK (Origin), Rustenburg Taxi Rank(Rustenburg) (Destination) -GPTSH(PMPTA)2722(1001T96000YJ10141490)FROM MABOPANE STATION INTO M17 TURN LEFT INTO HOSPITAL ROAD THEN RIGHT INTO R566. TURN LEFT INTO R512 THEN RIGHT INTO N4 FREEWAY TO THE WEST, OFFRAMP ON R24 TO THE RIGHT THEN TURNS LEFT INTO NELSON MANDELA DRIVE. DRIVE THROUGH THE TOWN ON THAT STREET TURN RIGHT INTO BETHLEHEM DRIVE THEN TURN LEFT INTO THE RANK AND OFFLOAD.

RETURN TO MABOPANE: - TURN LEFT INTO BETHLEHEM DRIVE THEN RIGHT INTO OLIVER TAMBO DRIVE. TURN RIGHT INTO BOSCH STREET, TURN LEFT INTO FATIMA BAYAT DRIVE AND TURN RIGHT INTO R24 TO KRUGERSDORP. TURN LEFT INTO N4 TO THE EASTERN DIRECTION. OFFRAMP TO R512 THEN TURN RIGHT INTO 566. TURN LEFT INTO HOSPITAL ROAD THEN RIGHT INTO M17 TO MABOPANE STATION TAXI RANK.

- 7.1.1.5. MABOPANE STATION MAIN TAXI RANK (Origin), polokwane pick `n pay taxi rank (Pietersburg) (Destination) -GPTSH(PMPTA)2721(1001T9520AJX10141809)MABOPANE PIETERSBURG FROM MABOPANE TO HAMMANSKRAAL TURN LEFT INTO R101 TO PIENAARSRIVIER TO JOIN N1 TO THE NORTH & PRCEED STRAIGHT, TURN LEFT INTO NABOOMSPRUIT, DRIVE THROUGH N1 TO MOKOPANE (POTGIETERSRUS). PASS MOKOPANE TOWN TO POLOKWANE [VEHICLE MAY USE N1 FREEWAY PENDING ON PASENGERS OFFLOADING] . INTO GROBELAAR STREET, TURN LEFT INTO DAHL ST & RIGHT INTO EXCELSIOR ST, OFFLOAD & PROCEED ON THE SAME STREET, TURN RIGHT INTO PRESIDENT KRUGER ST TO THE RANK TO OFFLOAD. BACK ON THE SAME ROUTE TO MABOPANE STATION .
- 7.1.1.6. BOSMAN STATION TAXI RANK (Origin), Makhado (Louis Trichardt Rural) (Destination) -GPTSH(PMPTA)2719(1001PF5209EZ10141813)FROM DAIRYMALL CENTRE TURN LEFT INTO BOSMAN STREETAND RIGHT INTO SCHOEMAN STREET, TURN LEFT INTO N1 NORTH FREE WAY AND PROCEED STRAIGHT, TURN LEFT INTO NABOOMSPRUIT, DRIVE THROUGH N1 TO MOKOPANE PREVIOUSLY CALLED POTGIETERSRUS. PASS MOKOPANE TOWN INTO POLOKWANE THROUGH N1 AND INTO GROBELAAR STREET, TURN LEFT INTO LANDROS MAREE STREET AND REJOINT N1 TO THE NORTH, PASS MATOKS INTO MAKHADO.

TURN RIGHT INTO KINGFISHER STREET ANED LEFT INTO BONGENI TAXI RANK OFFLOADAND LOAD BACK THE SAME ROUTE TO TSHEWANE AND RIGHT INTO M8 STORMVOEL ROAD, LEFT INTO C.R SWART HIGHWAY AND TURN RIGHT INTO M5 SOUTPANSBURG, PROCEED STRAIGHT INTO DR SAVAGE STREET AND RIGHT INTO BLOED STREET, TURN LEFT INTO ANDREIES STREET AND RIGHT INTO SCHEIDING STREET, TURN RIGHT INTO BOSMAN STREET ANS LEFT INTO BOSMAN TAXI RANK.

- 7.1.1.7. Dairy Mall (Bosmam Str) (Origin), RANDFONTEIN MAIN TAXI RANK (Destination) -GPTSH(PMPTA)2702(1000L01001G510141960)FROM DAIRY MALL CENTRE INTO BOSMAN ST TURN LEFT INTO JACOB MARE ST LEFT AGAIN INTO SCHUBART (R101). IT WILL AUTOMATICALLY TURN INTO BEN SCHOEMAN HIGHWAY (R28), OFF RAMP INTO N14 TO THE WEST. INTO R28 PAARDEKRAAL DR. TURN LEFT INTO VOORTREKKER RD THEN RIGHT INTO FREDERICK COOPER DR, PROCEED INTO CHAMDOR RD THEN RIGHT INTO ERASMUS ST & INTO LEOPARDVLEI TAXI RANK TO OFFLOAD. BACK ON THE SAME ROUTE INTO R28 PAARDEKRAAL DR. PROCEED INTO MARKET ST & TURN RIGHT INTO KRUGERSDORP TAXI RANK TO OFFLOAD. BACK ON MARKET ST TURN RIGHT INTOMAIN REEF RD. TURN RIGHT INTO CEMETERY ROAD THEN TURN LEFT INTO RAILWAY ST RIGHT INTO 6TH ST THEN RIGHT INTO STATION ST AND TURN RIGHT INTO SUTHERLAND AVE INTO THE RANDFONTEIN TAXI RANK. RETURN BACK TO PRETORIA ON THE SAME ROUTE, ENTER THE TOWN WITH R101 POTGIETER ST. TURN RIGHT INTO BOOM ST INTO BLOED ST TURN LEFT INTO ANDRIES ST. TURN RIGHT INTO SCHEIDING ST THEN RIGHT INTO BOSMAN ST & LEFT INTO DAIRY MALL TAXI RANK.
- 7.1.1.8. Dairy Mall (Bosmam Str) (Origin), BENONI STATION TAXI RANK (Destination) -GPTSH(PMPTA)2704(1000L01000P110141961)FROM DAIRY MALL CENTRE INTO BOSMAN ST TURN RIGHT INTO JACOB MARE ST RIGHT INTO ANDRIES ST TURN RIGHT INTO VAN BOESHOTENST AVE, PROCEED INTO R21 JAN SMUTS HIGHWAY. OFF RAMP INTO R25 THEN HIGH RD, GREAT NORTH RD BUNYANE ST, ST HARPUR AVE, LIVERPOOL ST LUTTON RD, INTO BENONI TAXI RANK. BACK TO PTA ON THE SAME ROUTE INTO V/D WALT ST INTO BLOED ST TURN LEFT INTO ANDRIES ST. TURN RIGHT INTO SCHEIDING ST THEN RIGHT INTO BOSMAN ST & LEFT INTO DAIRY MALL TAXI RANK.
- 7.1.1.9. Dairy Mall (Bosmam Str) (Origin), Ellisras (Ellisras) (Destination) -GPTSH(PMPTA)2706(1000L05201KK10141968)FROM DAIRY MALL CENTRE INTO BOSMAN ST & RIGHT INTO SCHOEMAN ST, TURN LEFT TO N1 NORTH TURN LEFT INTO R33 INTO MODIMOLLE ON POTGIETER ST & PROCEED R33 TO VAALWATER PROCEED AGAIN ON R33 TO ELLISRUS TURN RIGHT INTO R517 LEFT INTO ELLISRUS LONG DIST TAXI RANK. BACK ON THE SAME ROUTE TO PRETORIA & RIGHT INTO STORMVOEL RD (M8). LEFT INTO C.R. SWART HIGHWAY & TURN RIGHT INTO M5 SOUTPANBURG RD, PROCEED STRAIGHT INTO BLOED ST, TURN LEFT INTO ANDRIES ST & RJGHT INTO SCHEIDING ST, TURN RIGHT INTO BOSMAN ST & LEFT INTO THE DAIRY MALL CENTRE TAXI RANK. THE PURPOSE FOR DRIVING THROUGH THE STREETS IS TO OFFLOAD.
- 7.1.1.1 Dairy Mall (Bosmam Str) (Origin), Vryburg (Vryburg) (Destination) -GPTSH(PMPTA)2708(1000L062015Y10141969)START AT DAIRY MALL CENTRE SITUATED ON C/O BOSMAN STREET AND JACOB MARE STREET. DRIVE INTO BOSMAN STREET TURN LEFT INTO JACOB MARE STREET THEN TURN LEFT AGAIN INTO R101 SCHUBART STREET. IT WILL AUTOMATICALLY TURN INTO R28 – BEN SCHOEMAN HIGHWAY OFFRAMP TO JOIN N14 TO THE EASTERN DIRECTION TILL YOU TURN RIGHT ON N14 TO VENTERSDORPL PASS THE FOLLOWING TOWNS ON THE SAME ROUTE: COLIGNY, BESIESVLEI, SANNIESHOF, AND DELAREYVILLE. STILL ON THE SAME ROUTE UNTIL YOU REACH A T-JUNCTION TURN RIGHT INTO R34 INTO VRYBURG. TURN LEFT INTO MOLOPE ROAD THEN RIGHT INTO THE TAXI RANK. PASSENGERS MAY BE OFFLOADED ONT ROUTE AND NO PASSENGERS MAY BE LOADED ON THE ROUTE. LOAD AND RETURN ON THE SAME ROUTE BACK TO PRETORIA, ENTER THE TOWN WITH R101- POTGIETER STREET. TURN RIGHT ON BOOM STREET TO THE EAST, TURN RIGHT INTO BLOED STREET. DRIVE INTO THE RANK TO OFF-LOAD AND BACK INTO BLOED STREET TURN LEFT INTO ANDRIES STREET. TURN RIGHT INTO SCHEIDING STREET THEN TURN RIGHT INTO JACOB MARE STREET. BOSMAN STREET AND LEFT INTO THE RANK.

ALTERNATIVE ROUTE TO VRYBURG

START AT DAIRY MALL CENTRE SITUATED ON THE C/O BOSMAN STREET AND JACOB MARE STREET. DRIVE INTO BOSMAN STREET TURN LEFT ON R104-CHURCH STREET TO THE EAST. PROCEED STRAIGHT ON THE SAME ROUTE INTO R27. TURN LEFT INTO R560. TURN LEFT ON R24 INTO MAGALIES TURN RIGHT INTO P47-2 TO DERBY AND PROCEED STRAIGHT THROUGH P47-2 TO KOSTER. TURN LEFT INTO R52 TO LITCHENBURG. TURN LEFT INTO R505 AND RIGHT BACK TO R52 PROCEED TO BESIESVLEI. TURN RIGHT INTO N14 PASSING THE SANNIESHOF & DELAREYVILLE ON THAT ROUTE. STILL ON THE SAME ROUTE UNTIL YOU REACH A T-JUNCTION TURN RIGHT INTO R34 INTO VRYBURG. TURN LEFT INTO MOLOPE ROAD THEN RIGHT INTO THE TAXI RANK. LOAD AND RETURN ON THE SAME ROUTE BACK TO PRETORIA, ENTRE THE TOWN WITH R104 – CHURCH STREET TURN LEFT INTO DF MALAN DRIVE . TURN RIGHT ON BOOM STREET TO THE EAST, TURN RIGHT INTO BLOED STREET. DRIVE INTO THE RANK TO OFF-LOAD AND BACK INTO BLOED STREET TURN LEFT INTO ANDRIES STREET. TURN RIGHT INTO RIGHT BOSMAN STREET AND LEFT INTO THE RANK.

7.1.1.1 Dairy Mall (Bosmam Str) (Origin), Fetakgomo Rural (Destination) -

GPTSH(PMPTA)2709(1000L051005L10141971)BOSMAN (DAIRY MALL TAXI RANK) APPEL/GA-NKOANA FROM DAIRY MALL CENTRE INTO BOSMAN ST & RIGHT INTO SCHOEMAN ST, TURN LEFT TO N1 NORTH RIGHT TO ZAMBEZI DR LEFT TO MOLOTO RD (R573) PASS MOLOTO ,KWA-MHLANGA, KWAGGAFONTEIN,SIYABUSWA. PROCEED STRAIGHT THROUGH MARBLE HALL PROCEED INTO 1ST ST TURN RIGHT FICUSS ST PROCEED STRAIGHT ON THE GRAVEL ROAD TO APEL (GA-NKOANA) VILLAGE TAXI RANK. BACK ON THE SAME

ROUTE TO PRETORIA & RIGHT INTO STORMVOEL RD (M8). LEFT INTO C.R. SWART HIGHWAY & TURN RIGHT INTO M5 SOUTPANBURG RD, PROCEED STRAIGHT INTO BLOED ST, TURN LEFT INTO ANDRIES ST & RJGHT INTO SCHEIDING ST, TURN RIGHT INTO BOSMAN ST & LEFT INTO THE DAIRY MALL CENTRE TAXI RANK. THE PURPOSE FOR DRIVING THROUGH THE STREETS IS TO OFFLOAD.

7.1.1.1 Dairy Mall (Bosmam Str) (Origin), Kimberley Taxi Rank (Destination) -GPTSH(PMPTA)2710(1000L090011V10141972)FROM DAIRY MALL CENTRE INTO BOSMAN ST TURN LEFT INTO JACOB MARE ST LEFT AGAIN INTO SCHUBART (R101). IT WILL AUTOMATICALLY TURN INTO BEN SCHOEMAN HIGHWAY (R28), OFF RAMP INTO N14 TO THE WEST. INTO R28 PAARDEKRAAL DR. THEN TURN RIGHT INTO MAIN REEF ROAD TTHROUGH RANDFONTEIN TURN RIGHT INTO N12 PASSING THROUGH POTCHESTROOM,KLERKSDORP, WOLMARANSSTAD,BLOEMHOF,CHRISTIANA, WARRENTON INTO KIMBERLY USING THE EASIEST STREETS TO THE LONG DISTANCE TAXI RANK. BACK ON THE SAME ROUTE TO PRETORIA.

7.1.1.1 Dairy Mall (Bosmam Str) (Origin), Bushbuckridge (Bushbuckridge Rural) (Destination) -

GPTSH(PMPTA)2712(1000L0820AMP10141974)FROM DAIRY MALL CENTRE TURN LEFT INTO BOSMAN STREET AND RIGHT INTO SCHOEMAN STREET, PROCEED STRAIGHT AND PASS THE FOLLOWING TOWNS BROKONSPRUIT, WITBANK, MIDDLEBURG, BELFAST, WATERVAL BOVEN, INTO NELSPRUIT THROUGH N4 AND TURN LEFT INTO GENERAL DAN PIENAAR(R40) AND TURN RIGHT INTO ANDREW STREET AND INTO HERSHAL STREET AND PROCEED INTO ANDREW STREET AND RIGHT INTO GENERAL DAN PIENAAR (R40) INTO WHITE RIVER PROCEED INTO KRUGER PARK STREET AND TURN RIGHT INTO THEO KLEINHANS STREET AND RIGHT INTO THE TAXI RANK. OFFLOAD AND BACK TO THEO KLEINHANS STREET (R538) PROCEED STRAIGHT INTO HAZYVIEW AND THE ROAD TURNS TO R40 AND PROCEED STRAIGHT WITH R40 PASS MARITI ON THE SAME ROUTE INTO BUSHBUCKRIDGE ON THAT ROUTE AND TURN LEFT INTO MAHIA TAXI RANK. PROCEED THROUGH R40 TO ACKON HOEK OFFLOAD AND LOAD BACK.

FROM BUSHBUCKRIDGE

INTO R40 VIA THE SAME ROUTE INTO WHITE RIVER TIL MIDDLEBURG TURN RIGHT TO FONTEIN ROAD. TURN LEFT INTO R555 AND OFFLOAD. TURN LEFT INTO KERK STREET AND PROCEED ON MIDDLEBURG ROAD R555 THEN INTO VOORTREKKER ROAD TURN RIGHT INTO MAIN STREET TURN RIGHT INTO EADIE STREET INTO THE TAXI RANK. BACK ON EADIE STREET AND PROCEED ON R555 INTO N4 TO THE WEST OF PRETORIA. OFFRAM ON R25 TO THE RIGHT. TURN LEFT INTO R104 –CHRUCH STREET AND OFFLOAD INSIDE THE TAXI RANK. PROCEED WITH R104 (CHURCH STREET) THEN TURN LEFT TO N4 INTO PRETORIUS STREET. TURN RIGHT INTO VAN DER WALT STREET OFFLOAD ON THE CORNER OF BLOED STREET AND TURN LEFT INTO BLOED STREET. TURN LEFT INTO SCHUBART STREET AND LEFT INTO JACOB MARE, RIGHT INTO DAIRY MALL TAXI RANK.

ALTERNATIVE ROUTE

FROM BUSHBUCKRIDGE ON R533 AND INTO GRASKOP AND ROCKY RAPID STREET OUT ON R533. TURN LEFT INTO R36 LYDENBURG WITH VILJOEN STREET BACK INTO R36 LYDENBURG WITH VILJOEN STREET BACK INTO R36 LYDENBURG WITH VILJOEN STREET BACK INTO R36 TURN RIGHT R540 TO DULLSTROOM AND ON THE SAME ROUTE TO BELFAST IN VOORTREKKER STREET AND TURN LEFT INTO VERMOOTER STREET (R33) AND RIGHT INTO N4.

7.1.1.1 Dairy Mall (Bosmam Str) (Origin), Tzaneen (Tzaneen) (Destination) -

GPTSH(PMPTA)2711(1000L05208Q010141973)FROM DAIRY MALL CENTRE TURN LEFT INTO BOSMAN STREET AND RIGHT INTO SCHOEMAN STREET, TURN LEFT INTO N1 TO MOKOPANE (POTGIETERSRUS), PASS MAKOPANE TOWN INTO POLOKWANE THROUHG N1, PROCEED INTO GROBLER STREET, PROCEED INTO R71, PROCEED INTO BOYNE, OFF LOAD AND PROCEED TO HANNEBURG OFFLOAD AND PROCEED INTO MAKGOBASKLOOF, PROCEEED STRAIGHT THROUGH R71 TO TZANEEN AND TURN LEFT INTO AGATTA STREET, TURN RIHGT INTO CLAUDE WEATLEY STREET, TURN RIHGT INTO PICK N' PAY PUSELA TAXI RANK, OFF LOAD AND RETURN BACK THE SAME UNTIL TURN RIHGT INTO M8 STORMVOEL ROAD PRETORIA, TURN LEFT INTO CR SWART HIGH WAY AND TURN RIHGT INTO M5 SOUTPANSBURG, PROCEED STRAIHGT INTO DR. SAVAGE STREET AND RIGHT INTO BLOED STREET, TURN LEFT INTO ANDRIES STREET AND TURN RIGHT INTO SCHEIDING STREET, TURN RIGHT INTO BOSMAN AND LEFT INTO BOSMAN TAXI RANK

ALTERNATIVE ROUTE

FROM DAIRY MALL CENTER TURN LEFT INTO BOSMAN STREET AND RIGHT INTO SCHOEMAN STREET, TURN LEFT INTO N1 NORTH FREE WAY AND PROCEED STRAIGHT, TURN LEFT INTO NABOOMSPRUIT, DRIVE THROUGH N1 TO MOKOPANE PREVIOUSLY CALLED POTGIETERSRUS. PASS MOKOPANE TOWN INTO POLOKWANE THROUGH N1 AND INTO GLOBERLAAR STREET, PROCEED STRAIGHT INTO R56, PROCEED STRAIGHT AND DROP OFF AT GA-SEKGOPO VILLAGE, PROCEED STRAIGHT INTO MOEKETSI VILLAGE, PROCEED STRAIGHT AND TURN LEFT INTO MODJADJI'S KRILL ROUTE, PROCEED AND TURN LEFT INTO GAKGAPANE VILLAGE, DROP OFF, RETURN TO MODJADJI'S KRAAL ROUTE AND PROCEED TO TURN LEFT INTO R526, PROCEED SOUTH WARDS INTO MODJADJI'S KLOOF, PROCEED STRAIGHT AND TURN LEFT INTO MODJADJI'S KLOOF, PROCEED NORTHWARDS, AND DANNIE JOUBERT STREET IN TZANEEN, TURN LEFT INTO AGATHA STREET PROCEED NORTHWARDS, AND

TURN RIGHT INTO CLAUDE WHEATLEY STREET, AND TURN INTO PICK N PAY PUSELA TAXI RANK, OFF LOAD AND RETURN BACK THE SAME ROUTE TO PRETORIA AND TURN RIGHT INTO M8 STORMVOEL ROAD, LEFT INTO C.R SWART HIGH WAY AND TURN RIGHT INTO M5 SOUTPANSBURG, PROCEED STRAIGHT INTO DR. SAVAGE STREET AND RIGHT INTO BLOED STREET, TURN LEFT INTO ANDRIES STREET AND RIGHT INTO SCHEIDING STREET, TURN RIGHT INTO BOSMAN STREET AND TURN LEFT INTO BOSMAN TAXI RANK. THE PURPOSE OF DRIVING THROUGH THE ABOVE

7.1.1.1 Dairy Mall (Bosmam Str) (Origin), Giyani Taxi Rank (Destination) -

GPTSH(PMPTA)2715(1000L05001EP10141977)FROM DAIRY MALL CENTRE TURN INTO BOSMAN STREET & RIGHT INTO SCHOEMAN STREET, TURN LEFT INTO N1 NORTH FREEWAY & PRCEED STRAIGHT, TURN LEFT INTO NABOOMSPRUIT, DRIVE THROUGH N1 TO MOKOPANE (POTGIETERSRUS). PASS MOKOPANE TOWN TO POLOKWANE ON N1 STILL. INTO GROBELAAR STREET, TURN LEFT INTO R81 PROCEED STRAIGHT INTO THABAMOOPO, TURN RIGHT TO R36 & LEFT TO R81. STRAIGHT TO GIYANI TOWN TURN RIGHT INTO MAIN STREET RIGHT INTO THE GIYANI TAXI RANK. BACK ON THE SAME ROUTE TO PRETORIA & RIGHT INTO STORMVOEL RD (M8). LEFT INTO C.R. SWART HIGHWAY & TURN RIGHT INTO M5 SOUTPANBURG RD, PROCEED STRAIGHTINTO BLOED ST, TURN LEFT INTO ANDRIES ST & RJGHT INTO SCHEIDING ST, TURN RIGHT INTO BOSMAN ST & LEFT INTO THE DAIRY MALL CENTRE TAXI RANK. THE PURPOSE FOR DRIVING THROUGH THE STREETS IS TO OFFLOAD.

- 7.1.1.1 Dairy Mall (Bosmam Str) (Origin), Lebowakgomo (Lepelle-Nkumpi Rural) (Destination) -GPTSH(PMPTA)2713(1000L052097V10141976)FROM DAIRY MALL CENTRE INTO BOSMAN ST TURN RIGHT INTO SCHOEMAN ST, TURN LEFT INTO N1 NORTH & PROCEED STRAIGHT TURN RIGHT R55 TO CONDRINGTON PASSING SETTLERS, TUINPLAAS, ROEDTAN, OFFLOAD ZEBIDIELA TAXI RANK. PROCEED TO LEBOWAKGOMO[ZONE F] TAXI RANK OFFLOAD & PROCEED TO[ZONEO A] TAXI RANK. BACK ON THE SAME ROUTE TO PRETORIA & RIGHT INTO STORMVOEL RD (M8). LEFT INTO C.R. SWART HIGHWAY & TURN RIGHT INTO M5 SOUTPANBURG RD, PROCEED STRAIGHTINTO BLOED ST, TURN LEFT INTO ANDRIES ST & RJGHT INTO SCHEIDING ST, TURN RIGHT INTO BOSMAN ST & LEFT INTO THE DAIRY MALL CENTRE TAXI RANK. THE PURPOSE FOR DRIVING THROUGH THE STREETS IS TO OFFLOAD.
- 7.1.1.1 Dairy Mall (Bosmam Str) (Origin), Ladybrand (Ladybrand) (Destination) -GPTSH(PMPTA)2716(1000L072012T10141978)BOSMAN (DAIRY MALL TAXI RANK)- FICKSBURG START AT DAIRY MALL CENTRE SITUATED ON C/O BOSMAN STREET AND JACOB MARE STREET. DRIVE INTO BOSMAN STREET TURN LEFT INTO JACOB MARE STREET THEN TURN LEFT AGAIN INTO R101 0 SCHUBART STREET. IT WILL AUTOMATICALLY TURN INTO R28 – BEN SCHOEMAN HIGHWAY TURN LEFT INTO N3 AND TURN RIGHT INTO N12 AND TURN LEFT INTO R59 PROCEED STRAIGHT PASS VEREENIGING AND TURN LEFT INTO R716, TURN RIGHT INTO R82, THEN LEFT INTO R57 PASS HEILBRON TO PIETERSTEIN AND RIGHT INTO R707 PASS LENDLEY AND ARLINGTON INTO N5 AND RIGHT INTO R70 TO ROSENDAAL TAOWN RIGHT INTO R26 AND TURN LEFT INTO EINDE STREET AND LEFT INTO FICKSBURG TAXI RANK. OFFLOAD AND LOADBACK ON THE SAME ROUTE BACK TO PRETORIA, ENTER THE TOWN WITH R101 – POTGIETER STREET. TURN RIGHT INTO BOOM STREET TO THE EAST, TURN RIGHT INTO BLOED STREET. DRIVE INTO THE RANK TO OFFLOAD AND BACK INTO BLOED STREET TURN LEFT INTO ANDRIES STREET. TURN RIGHT INTO SCHEDING STREET THEN TURN RIGHT INTO BOSMAN STREET AND LEFT INTO THE TAXI RANK.

ALTERNATIVE ROUTE

FROM PETURS STEYN PROCEED ON R57 REITZ AND TURN RIGHT INTO R26 TO BETHLEHAEM THEN PROCEED THROUGH KLOOF ROAD TO R26 INTO FOURIESBURG. PASS FOURISBURG THROUGH R26 TO FICKSBURG. ALTERNATIVE:

START AT DAIRY MALL CENTER SITUATED ON BOSMAN STREET AND JACOB MARE STREET. DRIVE INTO BOSMAN STREET TURN LEFT INTO JACOB MARE STREET AND TURN LEFT AGAIN INTO R101 SCHUBART STREET.

IT WILL AUTOMATICALLY TURN INTO R28-BEN SCHOEMAN HIGH WAY THEN TURN LEFT INTO N3 AND TURN RIGHT INTO N12 AND TURN LEFT INTO R59 PROCEED STRAIGHT AND PASS VEREENIGING AND TURN LEFT INTO R716, TURN RIGHT INTO R82, THEN LEFT INTO R57 PASS HEILBRON TO PIETER STEIN AND RIGHT INTO R707 PASS LENDLEY AND ARLINGTON INTO N5 AND RIGHT INTO R70 TO ROSENDAAL TOWN AND TURN RIGHT INTO R26 AND TURN LEFT INTO EINDE STREET AND LEFT INTO FICKSBURG TAXI RANK. OFF LOAD AND LOAD BACK ON THE SAME ROUTE BACK TO PRETORIA, ENTER THE TOWN WITH THE R101 POTGIETER STREET. TURN RIGHT ON BOOM STREET TO THE EAST, TURN RIGHT INTO BLOED STREET. DRIVE INTO THE RANK TO OFF LOAD AND BACK TO BLOED STREET TURN LEFT INTO ANDRIES STREET. TURN RIGHT INTO SCHEINDING STREET THEN TURN RIGHT INTO BOSMAN STREET AND LEFT INTO THE RANK.

ALTERNATIVE:

FROM PETRUS STEYN PROCEED ONR57 REITZ AND TURN RIGHT INTO R26 TO BETHLEHEM THEN PROCEED THROUGH KLOOF ROAD TO R26 INTO FOURIESBURG. PASS FOURIESBURG THROUGH R26 TO FICKSBURG.

7.1.1.1 Dairy Mall (Bosmam Str) (Origin), GERMISTON STATION MAIN TAXI RANK (Destination) -

GPTSH(PMPTA)2703(1000L01001N310141980)FROM DAIRY MALL CENTRE INTO BOSMAN ST TURN LEFT INTO JACOB MARE ST LEFT AGAIN INTO SCHUBART (R101). IT WILL AUTOMATICALLY TURN INTO BEN SCHOEMAN HIGHWAY (R28), OFF RAMP INTO N3 & OFFRAMP TO M2. TURN RIGHT INTO REFINERY RD TURN LEFT INTO JACK ST & WILL PROCEED INTO PARK AVE & TURN RIGHT INTO RAILWAY ST & LEFT INTO GERMISTON TAXI RANK. RETURN BACK TO PRETORIA. INTO 1ST AVE TURN RIGHT INTO LELLPOIDT ST TURN LEFT INTO PARK PROCEED INTO JACK ST INTO M2 THEN INTO N3 NORTH. JOIN N1 NORHT INTO R28(BEN SCHOEMAN HIGHWAY) INTO R101 POTGIETER ST,

TURN RIGHT INTO BOOM ST INTO BLOED ST TURN LEFT INTO ANDRIES ST. TURN RIGHT INTO SCHEIDING ST THEN RIGHT INTO BOSMAN ST & LEFT INTO DAIRY MALL TAXI RANK.

3) 2203 BLOCK F, SOSHANGUVE, TSHWANE, 0152
Pretoria Mabopane Pietersburg Taxi Association
5) 1 x 21 (Seating)
Gazette Number: GPGTSHW816 (13 Dec 2016)

7.1.) Proposed List of Routes

7.1.1.) Minibus taxi-type service

7.1.1.1. Dairy Mall (Bosmam Str) (Origin), Giyani Taxi Rank (Destination) -

GPTSH(PMPTA)2715(1000L05001EP10141977)FROM DAIRY MALL CENTRE TURN INTO BOSMAN STREET & RIGHT INTO SCHOEMAN STREET, TURN LEFT INTO N1 NORTH FREEWAY & PRCEED STRAIGHT, TURN LEFT INTO NABOOMSPRUIT, DRIVE THROUGH N1 TO MOKOPANE (POTGIETERSRUS). PASS MOKOPANE TOWN TO POLOKWANE ON N1 STILL. INTO GROBELAAR STREET, TURN LEFT INTO R81 PROCEED STRAIGHT INTO THABAMOOPO, TURN RIGHT TO R36 & LEFT TO R81. STRAIGHT TO GIYANI TOWN TURN RIGHT INTO MAIN STREET RIGHT INTO THE GIYANI TAXI RANK. BACK ON THE SAME ROUTE TO PRETORIA & RIGHT INTO STORMVOEL RD (M8). LEFT INTO C.R. SWART HIGHWAY & TURN RIGHT INTO M5 SOUTPANBURG RD, PROCEED STRAIGHTINTO BLOED ST, TURN LEFT INTO ANDRIES ST & RJGHT INTO SCHEIDING ST, TURN RIGHT INTO BOSMAN ST & LEFT INTO THE DAIRY MALL CENTRE TAXI RANK. THE PURPOSE FOR DRIVING THROUGH THE STREETS IS TO OFFLOAD.

7.1.1.2. Dairy Mall (Bosmam Str) (Origin), Ladybrand (Ladybrand) (Destination) -

GPTSH(PMPTA)2716(1000L072012T10141978)BOSMAN (DAIRY MALL TAXI RANK)- FICKSBURG START AT DAIRY MALL CENTRE SITUATED ON C/O BOSMAN STREET AND JACOB MARE STREET. DRIVE INTO BOSMAN STREET TURN LEFT INTO JACOB MARE STREET THEN TURN LEFT AGAIN INTO R101 0 SCHUBART STREET. IT WILL AUTOMATICALLY TURN INTO R28 – BEN SCHOEMAN HIGHWAY TURN LEFT INTO N3 AND TURN RIGHT INTO N12 AND TURN LEFT INTO R59 PROCEED STRAIGHT PASS VEREENIGING AND TURN LEFT INTO R716, TURN RIGHT INTO R82, THEN LEFT INTO R57 PASS HEILBRON TO PIETERSTEIN AND RIGHT INTO R707 PASS LENDLEY AND ARLINGTON INTO N5 AND RIGHT INTO F10 R82 TAXI RANK. OFFLOAD AND LOADBACK ON THE SAME ROUTE BACK TO PRETORIA, ENTER THE TOWN WITH R101 – POTGIETER STREET. TURN RIGHT INTO BOOM STREET TO THE EAST, TURN RIGHT INTO BLOED STREET. DRIVE INTO THE RANK TO OFFLOAD AND BACK INTO BLOED STREET TURN LEFT INTO ANDRIES STREET. TURN RIGHT INTO SCHEDING STREET THEN TURN RIGHT INTO BLOED STREET THEN TURN RIGHT INTO SCHEDING STREET THEN TURN RIGHT INTO BOSMAN STREET AND LEFT INTO THE TAXI RANK.

ALTERNATIVE ROUTE

FROM PETURS STEYN PROCEED ON R57 REITZ AND TURN RIGHT INTO R26 TO BETHLEHAEM THEN PROCEED THROUGH KLOOF ROAD TO R26 INTO FOURIESBURG. PASS FOURISBURG THROUGH R26 TO FICKSBURG. ALTERNATIVE:

START AT DAIRY MALL CENTER SITUATED ON BOSMAN STREET AND JACOB MARE STREET. DRIVE INTO BOSMAN STREET TURN LEFT INTO JACOB MARE STREET AND TURN LEFT AGAIN INTO R101 SCHUBART STREET.

IT WILL AUTOMATICALLY TURN INTO R28-BEN SCHOEMAN HIGH WAY THEN TURN LEFT INTO N3 AND TURN RIGHT INTO N12 AND TURN LEFT INTO R59 PROCEED STRAIGHT AND PASS VEREENIGING AND TURN LEFT INTO R716, TURN RIGHT INTO R82, THEN LEFT INTO R57 PASS HEILBRON TO PIETER STEIN AND RIGHT INTO R707 PASS LENDLEY AND ARLINGTON INTO N5 AND RIGHT INTO R70 TO ROSENDAAL TOWN AND TURN RIGHT INTO R26 AND TURN LEFT INTO EINDE STREET AND LEFT INTO FICKSBURG TAXI RANK. OFF LOAD AND LOAD BACK ON THE SAME ROUTE BACK TO PRETORIA, ENTER THE TOWN WITH THE R101 POTGIETER STREET. TURN RIGHT ON BOOM STREET TO THE EAST, TURN RIGHT INTO BLOED STREET. DRIVE INTO THE RANK TO OFF LOAD AND BACK TO BLOED STREET TURN LEFT INTO ANDRIES STREET.

TURN RIGHT INTO SCHEINDING STREET THEN TURN RIGHT INTO BOSMAN STREET AND LEFT INTO THE RANK.

ALTERNATIVE:

FROM PETRUS STEYN PROCEED ONR57 REITZ AND TURN RIGHT INTO R26 TO BETHLEHEM THEN PROCEED THROUGH KLOOF ROAD TO R26 INTO FOURIESBURG.

PASS FOURIESBURG THROUGH R26 TO FICKSBURG.

7.1.1.3. Dairy Mall (Bosmam Str) (Origin), GERMISTON STATION MAIN TAXI RANK (Destination) -GPTSH(PMPTA)2703(1000L01001N310141980)FROM DAIRY MALL CENTRE INTO BOSMAN ST TURN LEFT INTO JACOB MARE ST LEFT AGAIN INTO SCHUBART (R101). IT WILL AUTOMATICALLY TURN INTO BEN SCHOEMAN HIGHWAY (R28), OFF RAMP INTO N3 & OFFRAMP TO M2. TURN RIGHT INTO REFINERY RD TURN LEFT INTO JACK ST & WILL PROCEED INTO PARK AVE & TURN RIGHT INTO RAILWAY ST & LEFT INTO GERMISTON TAXI RANK. RETURN BACK TO PRETORIA. INTO 1ST AVE TURN RIGHT INTO LELLPOIDT ST TURN LEFT INTO PARK PROCEED INTO JACK ST INTO M2 THEN INTO N3 NORTH. JOIN N1 NORHT INTO R28(BEN SCHOEMAN HIGHWAY) INTO R101 POTGIETER ST, TURN RIGHT INTO BOOM ST INTO BI OFD ST TURN LEFT INTO ANDRIES ST. TURN RIGHT INTO SCHEIDING ST

TURN RIGHT INTO BOOM ST INTO BLOED ST TURN LEFT INTO ANDRIES ST. TURN RIGHT INTO SCHEIDING ST THEN RIGHT INTO BOSMAN ST & LEFT INTO DAIRY MALL TAXI RANK.

7.1.1.4. Dairy Mall (Bosmam Str) (Origin), Bushbuckridge (Bushbuckridge Rural) (Destination) -

GPTSH(PMPTA)2712(1000L0820AMP10141974)FROM DAIRY MALL CENTRE TURN LEFT INTO BOSMAN STREET AND RIGHT INTO SCHOEMAN STREET, PROCEED STRAIGHT AND PASS THE FOLLOWING TOWNS BROKONSPRUIT, WITBANK, MIDDLEBURG, BELFAST, WATERVAL BOVEN, INTO NELSPRUIT THROUGH N4 AND TURN LEFT INTO GENERAL DAN PIENAAR(R40) AND TURN RIGHT INTO ANDREW STREET AND INTO HERSHAL STREET AND PROCEED INTO ANDREW STREET AND RIGHT INTO GENERAL DAN PIENAAR (R40) INTO WHITE RIVER PROCEED INTO KRUGER PARK STREET AND TURN RIGHT INTO THEO KLEINHANS STREET AND RIGHT INTO THE TAXI RANK. OFFLOAD AND BACK TO THEO KLEINHANS STREET (R538) PROCEED STRAIGHT INTO HAZYVIEW AND THE ROAD TURNS TO R40 AND PROCEED STRAIGHT WITH R40 PASS MARITI ON THE SAME ROUTE INTO BUSHBUCKRIDGE ON THAT ROUTE AND TURN LEFT INTO MAHIA TAXI RANK. PROCEED THROUGH R40 TO ACKON HOEK OFFLOAD AND LOAD BACK.

FROM BUSHBUCKRIDGE

INTO R40 VIA THE SAME ROUTE INTO WHITE RIVER TIL MIDDLEBURG TURN RIGHT TO FONTEIN ROAD. TURN LEFT INTO R555 AND OFFLOAD. TURN LEFT INTO KERK STREET AND PROCEED ON MIDDLEBURG ROAD R555 THEN INTO VOORTREKKER ROAD TURN RIGHT INTO MAIN STREET TURN RIGHT INTO EADIE STREET INTO THE TAXI RANK. BACK ON EADIE STREET AND PROCEED ON R555 INTO N4 TO THE WEST OF PRETORIA. OFFRAM ON R25 TO THE RIGHT. TURN LEFT INTO R104 –CHRUCH STREET AND OFFLOAD INSIDE THE TAXI RANK. PROCEED WITH R104 (CHURCH STREET) THEN TURN LEFT TO N4 INTO PRETORIUS STREET. TURN RIGHT INTO VAN DER WALT STREET OFFLOAD ON THE CORNER OF BLOED STREET AND TURN LEFT INTO BLOED STREET. TURN LEFT INTO SCHUBART STREET AND LEFT INTO JACOB MARE, RIGHT INTO DAIRY MALL TAXI RANK.

ALTERNATIVE ROUTE

FROM BUSHBUCKRIDGE ON R533 AND INTO GRASKOP AND ROCKY RAPID STREET OUT ON R533. TURN LEFT INTO R36 LYDENBURG WITH VILJOEN STREET BACK INTO R36 LYDENBURG WITH VILJOEN STREET BACK INTO R36 LYDENBURG WITH VILJOEN STREET BACK INTO R36 TURN RIGHT R540 TO DULLSTROOM AND ON THE SAME ROUTE TO BELFAST IN VOORTREKKER STREET AND TURN LEFT INTO VERMOOTER STREET (R33) AND RIGHT INTO N4.

- 7.1.1.5. Dairy Mall (Bosmam Str) (Origin), Lebowakgomo (Lepelle-Nkumpi Rural) (Destination) -GPTSH(PMPTA)2713(1000L052097V10141976)FROM DAIRY MALL CENTRE INTO BOSMAN ST TURN RIGHT INTO SCHOEMAN ST, TURN LEFT INTO N1 NORTH & PROCEED STRAIGHT TURN RIGHT R55 TO CONDRINGTON PASSING SETTLERS, TUINPLAAS, ROEDTAN, OFFLOAD ZEBIDIELA TAXI RANK. PROCEED TO LEBOWAKGOMO[ZONE F] TAXI RANK OFFLOAD & PROCEED TO[ZONEO A] TAXI RANK. BACK ON THE SAME ROUTE TO PRETORIA & RIGHT INTO STORMVOEL RD (M8). LEFT INTO C.R. SWART HIGHWAY & TURN RIGHT INTO M5 SOUTPANBURG RD, PROCEED STRAIGHTINTO BLOED ST, TURN LEFT INTO ANDRIES ST & RJGHT INTO SCHEIDING ST, TURN RIGHT INTO BOSMAN ST & LEFT INTO THE DAIRY MALL CENTRE TAXI RANK. THE PURPOSE FOR DRIVING THROUGH THE STREETS IS TO OFFLOAD.
- 7.1.1.6. Dairy Mall (Bosmam Str) (Origin), Tzaneen (Tzaneen) (Destination) -GPTSH(PMPTA)2711(1000L05208Q010141973)FROM DAIRY MALL CENTRE TURN LEFT INTO BOSMAN STREET AND RIGHT INTO SCHOEMAN STREET, TURN LEFT INTO N1 TO MOKOPANE (POTGIETERSRUS), PASS MAKOPANE TOWN INTO POLOKWANE THROUHG N1, PROCEED INTO GROBLER STREET, PROCEED INTO R71, PROCEED INTO BOYNE, OFF LOAD AND PROCEED TO HANNEBURG OFFLOAD AND PROCEED INTO MAKGOBASKLOOF, PROCEEED STRAIGHT THROUGH R71 TO TZANEEN AND TURN LEFT INTO AGATTA STREET, TURN RIHGT INTO CLAUDE WEATLEY STREET, TURN RIHGT INTO PICK N' PAY PUSELA TAXI RANK, OFF LOAD AND RETURN BACK THE SAME UNTIL TURN RIHGT INTO M8 STORMVOEL ROAD PRETORIA, TURN LEFT INTO CR SWART HIGH WAY AND TURN RIHGT INTO M5 SOUTPANSBURG, PROCEED STRAIHGT INTO DR. SAVAGE STREET AND RIGHT INTO BLOED STREET, TURN LEFT INTO ANDRIES STREET AND TURN RIGHT INTO SCHEIDING STREET, TURN RIGHT INTO BOSMAN AND LEFT INTO BOSMAN TAXI RANK

ALTERNATIVE ROUTE

FROM DAIRY MALL CENTER TURN LEFT INTO BOSMAN STREET AND RIGHT INTO SCHOEMAN STREET, TURN

LEFT INTO N1 NORTH FREE WAY AND PROCEED STRAIGHT, TURN LEFT INTO NABOOMSPRUIT, DRIVE THROUGH N1 TO MOKOPANE PREVIOUSLY CALLED POTGIETERSRUS. PASS MOKOPANE TOWN INTO POLOKWANE THROUGH N1 AND INTO GLOBERLAAR STREET, PROCEED STRAIGHT INTO R56, PROCEED STRAIGHT AND DROP OFF AT GA-SEKGOPO VILLAGE, PROCEED STRAIGHT INTO MOEKETSI VILLAGE, PROCEED STRAIGHT AND TURN LEFT INTO MODJADJI'S KRILL ROUTE, PROCEED AND TURN LEFT INTO GAKGAPANE VILLAGE, DROP OFF, RETURN TO MODJADJI'S KRAAL ROUTE AND PROCEED TO TURN LEFT INTO R526, PROCEED SOUTH WARDS INTO MODJADJI'S KLOOF, PROCEED STRAIGHT AND TURN LEFT INTO DANNIE JOUBERT STREET IN TZANEEN, TURN LEFT INTO AGATHA STREET PROCEED NORTHWARDS, AND TURN RIGHT INTO CLAUDE WHEATLEY STREET, AND TURN INTO PICK N PAY PUSELA TAXI RANK, OFF LOAD AND RETURN BACK THE SAME ROUTE TO PRETORIA AND TURN RIGHT INTO M8 STORMVOEL ROAD, LEFT INTO C.R SWART HIGH WAY AND TURN RIGHT INTO M5 SOUTPANSBURG, PROCEED STRAIGHT INTO DR. SAVAGE STREET AND RIGHT INTO BLOED STREET, TURN LEFT INTO ANDRIES STREET AND RIGHT INTO SCHEIDING STREET, TURN RIGHT INTO BOSMAN STREET AND TURN LEFT INTO BOSMAN TAXI RANK. THE PURPOSE OF DRIVING THROUGH THE ABOVE

7.1.1.7. Dairy Mall (Bosmam Str) (Origin), Kimberley Taxi Rank (Destination) -GPTSH(PMPTA)2710(1000L090011V10141972)FROM DAIRY MALL CENTRE INTO BOSMAN ST TURN LEFT INTO JACOB MARE ST LEFT AGAIN INTO SCHUBART (R101). IT WILL AUTOMATICALLY TURN INTO BEN SCHOEMAN HIGHWAY (R28), OFF RAMP INTO N14 TO THE WEST. INTO R28 PAARDEKRAAL DR. THEN TURN RIGHT INTO MAIN REEF ROAD TTHROUGH RANDFONTEIN TURN RIGHT INTO N12 PASSING THROUGH POTCHESTROOM, KLERKSDORP, WOLMARANSSTAD.BLOEMHOF, CHRISTIANA, WARRENTON INTO KIMBERLY USING THE EASIEST STREETS TO THE LONG DISTANCE TAXI RANK. BACK ON THE SAME ROUTE TO PRETORIA.

7.1.1.8. Dairy Mall (Bosmam Str) (Origin), Fetakgomo Rural (Destination) -

GPTSH(PMPTA)2709(1000L051005L10141971)BOSMAN (DAIRY MALL TAXI RANK) APPEL/GA-NKOANA FROM DAIRY MALL CENTRE INTO BOSMAN ST & RIGHT INTO SCHOEMAN ST, TURN LEFT TO N1 NORTH RIGHT TO ZAMBEZI DR LEFT TO MOLOTO RD (R573) PASS MOLOTO ,KWA-MHLANGA, KWAGGAFONTEIN,SIYABUSWA. PROCEED STRAIGHT THROUGH MARBLE HALL PROCEED INTO 1ST ST TURN RIGHT FICUSS ST PROCEED STRAIGHT ON THE GRAVEL ROAD TO APEL (GA-NKOANA) VILLAGE TAXI RANK. BACK ON THE SAME ROUTE TO PRETORIA & RIGHT INTO STORMVOEL RD (M8). LEFT INTO C.R. SWART HIGHWAY & TURN RIGHT INTO M5 SOUTPANBURG RD, PROCEED STRAIGHT INTO BLOED ST, TURN LEFT INTO ANDRIES ST & RJGHT INTO SCHEIDING ST, TURN RIGHT INTO BOSMAN ST & LEFT INTO THE DAIRY MALL CENTRE TAXI RANK. THE PURPOSE FOR DRIVING THROUGH THE STREETS IS TO OFFLOAD.

7.1.1.9. Dairy Mall (Bosmam Str) (Origin), Vryburg (Vryburg) (Destination) -GPTSH(PMPTA)2708(1000L062015Y10141969)START AT DAIRY MALL CENTRE SITUATED ON C/O BOSMAN STREET AND JACOB MARE STREET. DRIVE INTO BOSMAN STREET TURN LEFT INTO JACOB MARE STREET THEN TURN LEFT AGAIN INTO R101 SCHUBART STREET. IT WILL AUTOMATICALLY TURN INTO R28 - BEN SCHOEMAN HIGHWAY OFFRAMP TO JOIN N14 TO THE EASTERN DIRECTION TILL YOU TURN RIGHT ON N14 TO VENTERSDORPL PASS THE FOLLOWING TOWNS ON THE SAME ROUTE: COLIGNY, BESIESVLEI, SANNIESHOF, AND DELAREYVILLE. STILL ON THE SAME ROUTE UNTIL YOU REACH A T-JUNCTION TURN RIGHT INTO R34 INTO VRYBURG. TURN LEFT INTO MOLOPE ROAD THEN RIGHT INTO THE TAXI RANK. PASSENGERS MAY BE OFFLOADED ONT ROUTE AND NO PASSENGERS MAY BE LOADED ON THE ROUTE. LOAD AND RETURN ON THE SAME ROUTE BACK TO PRETORIA, ENTER THE TOWN WITH R101- POTGIETER STREET. TURN RIGHT ON BOOM STREET TO THE EAST, TURN RIGHT INTO BLOED STREET. DRIVE INTO THE RANK TO OFF-LOAD AND BACK INTO BLOED STREET TURN LEFT INTO ANDRIES STREET. TURN RIGHT INTO SCHEIDING STREET THEN TURN RIGHT INTO JACOB MARE STREET. BOSMAN STREET AND LEFT INTO THE RANK.

ALTERNATIVE ROUTE TO VRYBURG

START AT DAIRY MALL CENTRE SITUATED ON THE C/O BOSMAN STREET AND JACOB MARE STREET. DRIVE INTO BOSMAN STREET TURN LEFT ON R104-CHURCH STREET TO THE EAST. PROCEED STRAIGHT ON THE SAME ROUTE INTO R27. TURN LEFT INTO R560. TURN LEFT ON R24 INTO MAGALIES TURN RIGHT INTO P47-2 TO DERBY AND PROCEED STRAIGHT THROUGH P47-2 TO KOSTER. TURN LEFT INTO R52 TO LITCHENBURG. TURN LEFT INTO R505 AND RIGHT BACK TO R52 PROCEED TO BESIESVLEI. TURN RIGHT INTO N14 PASSING THE SANNIESHOF & DELAREYVILLE ON THAT ROUTE. STILL ON THE SAME ROUTE UNTIL YOU REACH A T-JUNCTION TURN RIGHT INTO R34 INTO VRYBURG. TURN LEFT INTO MOLOPE ROAD THEN RIGHT INTO THE TAXI RANK. LOAD AND RETURN ON THE SAME ROUTE BACK TO PRETORIA, ENTER THE TOWN WITH R104 -CHURCH STREET TURN LEFT INTO DF MALAN DRIVE . TURN RIGHT ON BOOM STREET TURN LEFT INTO DF MALAN DRIVE. TURN RIGHT ON BOOM STREET TO THE EAST, TURN RIGHT INTO BLOED STREET. DRIVE INTO THE RANK TO OFF-LOAD AND BACK INTO BLOED STREET TURN LEFT INTO ANDRIES STREET. TURN RIGHT INTO SCHEIDING STREET THEN TURN RIGHT BOSMAN STREET AND LEFT INTO THE RANK.

7.1.1.1 Dairy Mall (Bosmam Str) (Origin), Ellisras (Ellisras) (Destination) -GPTSH(PMPTA)2706(1000L05201KK10141968)FROM DAIRY MALL CENTRE INTO BOSMAN ST & RIGHT INTO SCHOEMAN ST, TURN LEFT TO N1 NORTH TURN LEFT INTO R33 INTO MODIMOLLE ON POTGIETER ST &

PROCEED R33 TO VAALWATER PROCEED AGAIN ON R33 TO ELLISRUS TURN RIGHT INTO R517 LEFT INTO ELLISRUS LONG DIST TAXI RANK. BACK ON THE SAME ROUTE TO PRETORIA & RIGHT INTO STORMVOEL RD (M8). LEFT INTO C.R. SWART HIGHWAY & TURN RIGHT INTO M5 SOUTPANBURG RD, PROCEED STRAIGHT INTO BLOED ST, TURN LEFT INTO ANDRIES ST & RJGHT INTO SCHEIDING ST, TURN RIGHT INTO BOSMAN ST & LEFT INTO THE DAIRY MALL CENTRE TAXI RANK. THE PURPOSE FOR DRIVING THROUGH THE STREETS IS TO OFFLOAD.

- 7.1.1.1 Dairy Mall (Bosmam Str) (Origin), BENONI STATION TAXI RANK (Destination) -GPTSH(PMPTA)2704(1000L01000P110141961)FROM DAIRY MALL CENTRE INTO BOSMAN ST TURN RIGHT INTO JACOB MARE ST RIGHT INTO ANDRIES ST TURN RIGHT INTO VAN BOESHOTENST AVE, PROCEED INTO R21 JAN SMUTS HIGHWAY. OFF RAMP INTO R25 THEN HIGH RD, GREAT NORTH RD BUNYANE ST, ST HARPUR AVE, LIVERPOOL ST LUTTON RD, INTO BENONI TAXI RANK. BACK TO PTA ON THE SAME ROUTE INTO V/D WALT ST INTO BLOED ST TURN LEFT INTO ANDRIES ST. TURN RIGHT INTO SCHEIDING ST THEN RIGHT INTO BOSMAN ST & LEFT INTO DAIRY MALL TAXI RANK.
- 7.1.1.1 Dairy Mall (Bosmam Str) (Origin), RANDFONTEIN MAIN TAXI RANK (Destination) -GPTSH(PMPTA)2702(1000L01001G510141960)FROM DAIRY MALL CENTRE INTO BOSMAN ST TURN LEFT INTO JACOB MARE ST LEFT AGAIN INTO SCHUBART (R101). IT WILL AUTOMATICALLY TURN INTO BEN SCHOEMAN HIGHWAY (R28), OFF RAMP INTO N14 TO THE WEST. INTO R28 PAARDEKRAAL DR. TURN LEFT INTO VOORTREKKER RD THEN RIGHT INTO FREDERICK COOPER DR, PROCEED INTO CHAMDOR RD THEN RIGHT INTO ERASMUS ST & INTO LEOPARDVLEI TAXI RANK TO OFFLOAD. BACK ON THE SAME ROUTE INTO R28 PAARDEKRAAL DR. PROCEED INTO MARKET ST & TURN RIGHT INTO KRUGERSDORP TAXI RANK TO OFFLOAD. BACK ON MARKET ST TURN RIGHT INTOMAIN REEF RD. TURN RIGHT INTO CEMETERY ROAD THEN TURN LEFT INTO RAILWAY ST RIGHT INTO 6TH ST THEN RIGHT INTO STATION ST AND TURN RIGHT INTO SUTHERLAND AVE INTO THE RANDFONTEIN TAXI RANK. RETURN BACK TO PRETORIA ON THE SAME ROUTE, ENTER THE TOWN WITH R101 POTGIETER ST. TURN RIGHT INTO BOSMAN ST & LEFT INTO DAIRY MALL TAXI RANK.
- 7.1.1.1 BOSMAN STATION TAXI RANK (Origin), Makhado (Louis Trichardt Rural) (Destination) -GPTSH(PMPTA)2719(1001PF5209EZ10141813)FROM DAIRYMALL CENTRE TURN LEFT INTO BOSMAN STREETAND RIGHT INTO SCHOEMAN STREET, TURN LEFT INTO N1 NORTH FREE WAY AND PROCEED STRAIGHT, TURN LEFT INTO NABOOMSPRUIT, DRIVE THROUGH N1 TO MOKOPANE PREVIOUSLY CALLED POTGIETERSRUS. PASS MOKOPANE TOWN INTO POLOKWANE THROUGH N1 AND INTO GROBELAAR STREET, TURN LEFT INTO LANDROS MAREE STREET AND REJOINT N1 TO THE NORTH, PASS MATOKS INTO MAKHADO.

TURN RIGHT INTO KINGFISHER STREET ANED LEFT INTO BONGENI TAXI RANK OFFLOADAND LOAD BACK THE SAME ROUTE TO TSHEWANE AND RIGHT INTO M8 STORMVOEL ROAD, LEFT INTO C.R SWART HIGHWAY AND TURN RIGHT INTO M5 SOUTPANSBURG, PROCEED STRAIGHT INTO DR SAVAGE STREET AND RIGHT INTO BLOED STREET, TURN LEFT INTO ANDREIES STREET AND RIGHT INTO SCHEIDING STREET, TURN RIGHT INTO BOSMAN STREET ANS LEFT INTO BOSMAN TAXI RANK.

- 7.1.1.1 MABOPANE STATION MAIN TAXI RANK (Origin), polokwane pick `n pay taxi rank (Pietersburg) (Destination) -GPTSH(PMPTA)2721(1001T9520AJX10141809)MABOPANE PIETERSBURG FROM MABOPANE TO HAMMANSKRAAL TURN LEFT INTO R101 TO PIENAARSRIVIER TO JOIN N1 TO THE NORTH & PRCEED STRAIGHT, TURN LEFT INTO NABOOMSPRUIT, DRIVE THROUGH N1 TO MOKOPANE (POTGIETERSRUS). PASS MOKOPANE TOWN TO POLOKWANE [VEHICLE MAY USE N1 FREEWAY PENDING ON PASENGERS OFFLOADING]. INTO GROBELAAR STREET, TURN LEFT INTO DAHL ST & RIGHT INTO EXCELSIOR ST, OFFLOAD & PROCEED ON THE SAME STREET, TURN RIGHT INTO PRESIDENT KRUGER ST TO THE RANK TO OFFLOAD. BACK ON THE SAME ROUTE TO MABOPANE STATION.
- 7.1.1.1 MABOPANE STATION MAIN TAXI RANK (Origin), Rustenburg Taxi Rank(Rustenburg) (Destination) -GPTSH(PMPTA)2722(1001T96000YJ10141490)FROM MABOPANE STATION INTO M17 TURN LEFT INTO HOSPITAL ROAD THEN RIGHT INTO R566. TURN LEFT INTO R512 THEN RIGHT INTO N4 FREEWAY TO THE WEST, OFFRAMP ON R24 TO THE RIGHT THEN TURNS LEFT INTO NELSON MANDELA DRIVE. DRIVE THROUGH THE TOWN ON THAT STREET TURN RIGHT INTO BETHLEHEM DRIVE THEN TURN LEFT INTO THE RANK AND OFFLOAD.

RETURN TO MABOPANE: - TURN LEFT INTO BETHLEHEM DRIVE THEN RIGHT INTO OLIVER TAMBO DRIVE. TURN RIGHT INTO BOSCH STREET, TURN LEFT INTO FATIMA BAYAT DRIVE AND TURN RIGHT INTO R24 TO KRUGERSDORP. TURN LEFT INTO N4 TO THE EASTERN DIRECTION. OFFRAMP TO R512 THEN TURN RIGHT INTO 566. TURN LEFT INTO HOSPITAL ROAD THEN RIGHT INTO M17 TO MABOPANE STATION TAXI RANK.

7.1.1.1 BOSMAN STREET/ DAIRY MALL TAXI RANK (Origin), DAVEYTON MAIN TAXI RANK (Destination) -GPTSH(PMPTA)2909(1001XR1001K010141489)BOSMAN (DAIRY MALL TAXI RANK)DAVEYTON START AT DAIRY MALL CENTRE SITUATED ON C/O BOSMAN STREET AND JACOB MARE STREET. DRIVE INTO BOSMAN STREET TURN RIGHT INTO JACOB MARE STREET THEN TURN RIGHT AGAIN INTO ANDRIES STREET. TURN RIGHT INTO VAN BOESHOTEN AVENUE, PROCEED INTO R21 (JAN SMUTS HIGHWAY). OFF-RAMP INTO R23 (OLIFANTSFORNTEIN ROAD), TURN INTO ELMA STREET, BIRCH ROAD, M32 ZESFONTEIN ROAD, PRETORIA ROAD, GERDENHUIS ROAD, KERK STREET, LURIE ROAD, TUNTON ROAD, EISLEN STREET INTO DAVEYTON 167 TAXI RANK. BACK TO PRETORIA ON THE SAME ROUTE INTO V/D WALT ST INTO BLOED ST TURN LEFT INTO ANDRIES ST. TURN RIGHT INTO SCHEIDING ST THEN RIGHT INTO BOSMAN ST & LEFT INTO DAIRY MALL TAXI RANK.

- 7.1.1.1 BOSMAN STREET/ DAIRY MALL TAXI RANK (Origin), Komatipoort (Komatiepoort) (Destination) -GPTSH(PMPTA)2723(1001XR8201E110141488)BOSMAN (DAIRY MALL TAXI RANK) - KOMATIPOORT KOMATIPOORTFROM DAIRY MALL CENTRE TURN LEFT INTO BOSMAN STREET AND RIGHT INTO SCHOEMAN STREET, PROCEED STRAIGHT INTO N4 PASS THE FOLLOWING TOWNS BROKONSPRUIT, WITBANK, MIDDLEBURG, BELFAST, WATERVAL BOVEN, NELSPRUIT ,KWANYAMAZANE, MATSULU, MALELANE & HECTORSPRUIT INTO KOMATIPOORT TURN LEFT INTO THE TAXI RANK. RETURN TO PRETORIA ON THE SAME ROUTE.
- 7.1.1.1 Dairy Mall (Bosmam Str) (Origin), Pietersburg Industrial (Pietersburg) (Destination) -GPTSH(PMPTA)2701(1000L052083S10138202)FROM DAIRY MALL CENTRE TURN INTO BOSMAN STREET & RIGHT INTO SCHOEMAN STREET, TURN LEFT INTO N1 NORTH FREEWAY & PRCEED STRAIGHT, TURN LEFT INTO NABOOMSPRUIT, DRIVE THROUGH N1 TO MOKOPANE (POTGIETERSRUS). PASS MOKOPANE TOWN TO POLOKWANE ON N1 STILL. INTO GROBELAAR STREET, TURN LEFT INTO DAHL ST & RIGHT INTO EXCELSIOR ST, OFFLOAD & PROCEED ON THE SAME STREET, TURN RIGHT INTO PRESIDENT KRUGER ST TO THE RANK TO OFFLOAD. BACK ON THE SAME ROUTE TO PRETORIA & RIGHT INTO STORMVOEL RD (M8). LEFT INTO C.R. SWART HIGHWAY & TURN RIGHT INTO M5 SOUTPANBURG RD, PROCEED STRAIGHT INTO BLOED ST, TURN LEFT INTO ANDRIES ST & RJGHT INTO SCHEIDING ST, TURN RIGHT INTO BOSMAN ST & LEFT INTO THE DAIRY MALL CENTRE TAXI RANK. THE PURPOSE FOR DRIVING THROUGH THE STREETS IS TO OFFLOAD.

1) AOGPGP0120855 2) CC LINDOKUHLE TAXI SERVICE	 3) 2203 BLOCK F, SOSHANGUVE, TSHWANE, 0152
0 1998/036431/23	Pretoria Mabopane Pietersburg Taxi Association
4) not available New OL6)	5) 1 x 21 (Seating) Gazette Number: GPGTSHW816 (13 Dec 2016)

7.1.) Proposed List of Routes

7.1.1.) Minibus taxi-type service

- 7.1.1.1. Dairy Mall (Bosmam Str) (Origin), Pietersburg Industrial (Pietersburg) (Destination) -GPTSH(PMPTA)2701(1000L052083S10138202)FROM DAIRY MALL CENTRE TURN INTO BOSMAN STREET & RIGHT INTO SCHOEMAN STREET, TURN LEFT INTO N1 NORTH FREEWAY & PRCEED STRAIGHT, TURN LEFT INTO NABOOMSPRUIT, DRIVE THROUGH N1 TO MOKOPANE (POTGIETERSRUS). PASS MOKOPANE TOWN TO POLOKWANE ON N1 STILL. INTO GROBELAAR STREET, TURN LEFT INTO DAHL ST & RIGHT INTO EXCELSIOR ST, OFFLOAD & PROCEED ON THE SAME STREET, TURN RIGHT INTO PRESIDENT KRUGER ST TO THE RANK TO OFFLOAD. BACK ON THE SAME ROUTE TO PRETORIA & RIGHT INTO STORMVOEL RD (M8). LEFT INTO C.R. SWART HIGHWAY & TURN RIGHT INTO M5 SOUTPANBURG RD, PROCEED STRAIGHT INTO BLOED ST, TURN LEFT INTO ANDRIES ST & RJGHT INTO SCHEIDING ST, TURN RIGHT INTO BOSMAN ST & LEFT INTO THE DAIRY MALL CENTRE TAXI RANK. THE PURPOSE FOR DRIVING THROUGH THE STREETS IS TO OFFLOAD.
- 7.1.1.2. BOSMAN STREET/ DAIRY MALL TAXI RANK (Origin), Komatipoort (Komatiepoort) (Destination) -GPTSH(PMPTA)2723(1001XR8201E110141488)BOSMAN (DAIRY MALL TAXI RANK) - KOMATIPOORT KOMATIPOORTFROM DAIRY MALL CENTRE TURN LEFT INTO BOSMAN STREET AND RIGHT INTO SCHOEMAN STREET, PROCEED STRAIGHT INTO N4 PASS THE FOLLOWING TOWNS BROKONSPRUIT, WITBANK, MIDDLEBURG, BELFAST, WATERVAL BOVEN, NELSPRUIT ,KWANYAMAZANE, MATSULU, MALELANE & HECTORSPRUIT INTO KOMATIPOORT TURN LEFT INTO THE TAXI RANK. RETURN TO PRETORIA ON THE SAME ROUTE.
- 7.1.1.3. BOSMAN STREET/ DAIRY MALL TAXI RANK (Origin), DAVEYTON MAIN TAXI RANK (Destination) -GPTSH(PMPTA)2909(1001XR1001K010141489)BOSMAN (DAIRY MALL TAXI RANK)DAVEYTON START AT DAIRY MALL CENTRE SITUATED ON C/O BOSMAN STREET AND JACOB MARE STREET. DRIVE INTO BOSMAN STREET TURN RIGHT INTO JACOB MARE STREET THEN TURN RIGHT AGAIN INTO ANDRIES STREET. TURN RIGHT INTO VAN BOESHOTEN AVENUE, PROCEED INTO R21 (JAN SMUTS HIGHWAY). OFF-RAMP INTO R23 (OLIFANTSFORNTEIN ROAD), TURN INTO ELMA STREET, BIRCH ROAD, M32 ZESFONTEIN ROAD, PRETORIA ROAD, GERDENHUIS ROAD, KERK STREET, LURIE ROAD, TUNTON ROAD, EISLEN STREET INTO DAVEYTON TAXI RANK. BACK TO PRETORIA ON THE SAME ROUTE INTO V/D WALT ST INTO BLOED ST TURN LEFT INTO ANDRIES ST. TURN RIGHT INTO SCHEIDING ST THEN RIGHT INTO BOSMAN ST & LEFT INTO DAIRY MALL TAXI RANK.
- 7.1.1.4. MABOPANE STATION MAIN TAXI RANK (Origin), Rustenburg Taxi Rank(Rustenburg) (Destination) -GPTSH(PMPTA)2722(1001T96000YJ10141490)FROM MABOPANE STATION INTO M17 TURN LEFT INTO HOSPITAL ROAD THEN RIGHT INTO R566. TURN LEFT INTO R512 THEN RIGHT INTO N4 FREEWAY TO THE WEST,

OFFRAMP ON R24 TO THE RIGHT THEN TURNS LEFT INTO NELSON MANDELA DRIVE. DRIVE THROUGH THE TOWN ON THAT STREET TURN RIGHT INTO BETHLEHEM DRIVE THEN TURN LEFT INTO THE RANK AND OFFLOAD.

RETURN TO MABOPANE: - TURN LEFT INTO BETHLEHEM DRIVE THEN RIGHT INTO OLIVER TAMBO DRIVE. TURN RIGHT INTO BOSCH STREET, TURN LEFT INTO FATIMA BAYAT DRIVE AND TURN RIGHT INTO R24 TO KRUGERSDORP. TURN LEFT INTO N4 TO THE EASTERN DIRECTION. OFFRAMP TO R512 THEN TURN RIGHT INTO 566. TURN LEFT INTO HOSPITAL ROAD THEN RIGHT INTO M17 TO MABOPANE STATION TAXI RANK.

7.1.1.5. MABOPANE STATION MAIN TAXI RANK (Origin), polokwane pick `n pay taxi rank (Pietersburg) (Destination) -GPTSH(PMPTA)2721(1001T9520AJX10141809)MABOPANE PIETERSBURG FROM MABOPANE TO HAMMANSKRAAL TURN LEFT INTO R101 TO PIENAARSRIVIER TO JOIN N1 TO THE NORTH & PRCEED STRAIGHT, TURN LEFT INTO NABOOMSPRUIT, DRIVE THROUGH N1 TO MOKOPANE (POTGIETERSRUS). PASS MOKOPANE TOWN TO POLOKWANE [VEHICLE MAY USE N1 FREEWAY PENDING ON PASENGERS OFFLOADING] . INTO GROBELAAR STREET, TURN LEFT INTO DAHL ST & RIGHT INTO EXCELSIOR ST, OFFLOAD & PROCEED ON THE SAME STREET, TURN RIGHT INTO PRESIDENT KRUGER ST TO THE RANK TO OFFLOAD. BACK ON THE SAME ROUTE TO MABOPANE STATION .

7.1.1.6. BOSMAN STATION TAXI RANK (Origin), Makhado (Louis Trichardt Rural) (Destination) -GPTSH(PMPTA)2719(1001PF5209EZ10141813)FROM DAIRYMALL CENTRE TURN LEFT INTO BOSMAN STREETAND RIGHT INTO SCHOEMAN STREET, TURN LEFT INTO N1 NORTH FREE WAY AND PROCEED STRAIGHT, TURN LEFT INTO NABOOMSPRUIT, DRIVE THROUGH N1 TO MOKOPANE PREVIOUSLY CALLED POTGIETERSRUS. PASS MOKOPANE TOWN INTO POLOKWANE THROUGH N1 AND INTO GROBELAAR STREET, TURN LEFT INTO LANDROS MAREE STREET AND REJOINT N1 TO THE NORTH, PASS MATOKS INTO MAKHADO.

TURN RIGHT INTO KINGFISHER STREET ANED LEFT INTO BONGENI TAXI RANK OFFLOADAND LOAD BACK THE SAME ROUTE TO TSHEWANE AND RIGHT INTO M8 STORMVOEL ROAD, LEFT INTO C.R SWART HIGHWAY AND TURN RIGHT INTO M5 SOUTPANSBURG, PROCEED STRAIGHT INTO DR SAVAGE STREET AND RIGHT INTO BLOED STREET, TURN LEFT INTO ANDREIES STREET AND RIGHT INTO SCHEIDING STREET, TURN RIGHT INTO BOSMAN STREET ANS LEFT INTO BOSMAN TAXI RANK.

7.1.1.7. Dairy Mall (Bosmam Str) (Origin), RANDFONTEIN MAIN TAXI RANK (Destination) -

GPTSH(PMPTA)2702(1000L01001G510141960)FROM DAIRY MALL CENTRE INTO BOSMAN ST TURN LEFT INTO JACOB MARE ST LEFT AGAIN INTO SCHUBART (R101). IT WILL AUTOMATICALLY TURN INTO BEN SCHOEMAN HIGHWAY (R28), OFF RAMP INTO N14 TO THE WEST. INTO R28 PAARDEKRAAL DR. TURN LEFT INTO VOORTREKKER RD THEN RIGHT INTO FREDERICK COOPER DR, PROCEED INTO CHAMDOR RD THEN RIGHT INTO ERASMUS ST & INTO LEOPARDVLEI TAXI RANK TO OFFLOAD. BACK ON THE SAME ROUTE INTO R28 PAARDEKRAAL DR. PROCEED INTO CHAMDOR RD THEN RIGHT INTO FREDERICK COOPER DR, PROCEED INTO CHAMDOR RD THEN RIGHT INTO ERASMUS ST & INTO LEOPARDVLEI TAXI RANK TO OFFLOAD. BACK ON THE SAME ROUTE INTO R28 PAARDEKRAAL DR. PROCEED INTO MARKET ST & TURN RIGHT INTO KRUGERSDORP TAXI RANK TO OFFLOAD. BACK ON MARKET ST TURN RIGHT INTOMAIN REEF RD. TURN RIGHT INTO CEMETERY ROAD THEN TURN LEFT INTO RAILWAY ST RIGHT INTO 6TH ST THEN RIGHT INTO STATION ST AND TURN RIGHT INTO SUTHERLAND AVE INTO THE RANDFONTEIN TAXI RANK. RETURN BACK TO PRETORIA ON THE SAME ROUTE, ENTER THE TOWN WITH R101 POTGIETER ST. TURN RIGHT INTO BOOM ST INTO BLOED ST TURN LEFT INTO ANDRIES ST. TURN RIGHT INTO SCHEIDING ST THEN RIGHT INTO BOSMAN ST & LEFT INTO DAIRY MALL TAXI RANK.

- 7.1.1.8. Dairy Mall (Bosmam Str) (Origin), BENONI STATION TAXI RANK (Destination) -GPTSH(PMPTA)2704(1000L01000P110141961)FROM DAIRY MALL CENTRE INTO BOSMAN ST TURN RIGHT INTO JACOB MARE ST RIGHT INTO ANDRIES ST TURN RIGHT INTO VAN BOESHOTENST AVE, PROCEED INTO R21 JAN SMUTS HIGHWAY. OFF RAMP INTO R25 THEN HIGH RD, GREAT NORTH RD BUNYANE ST, ST HARPUR AVE, LIVERPOOL ST LUTTON RD, INTO BENONI TAXI RANK. BACK TO PTA ON THE SAME ROUTE INTO V/D WALT ST INTO BLOED ST TURN LEFT INTO ANDRIES ST. TURN RIGHT INTO SCHEIDING ST THEN RIGHT INTO BOSMAN ST & LEFT INTO DAIRY MALL TAXI RANK.
- 7.1.1.9. Dairy Mall (Bosmam Str) (Origin), Ellisras (Ellisras) (Destination) -GPTSH(PMPTA)2706(1000L05201KK10141968)FROM DAIRY MALL CENTRE INTO BOSMAN ST & RIGHT INTO SCHOEMAN ST, TURN LEFT TO N1 NORTH TURN LEFT INTO R33 INTO MODIMOLLE ON POTGIETER ST & PROCEED R33 TO VAALWATER PROCEED AGAIN ON R33 TO ELLISRUS TURN RIGHT INTO R517 LEFT INTO ELLISRUS LONG DIST TAXI RANK. BACK ON THE SAME ROUTE TO PRETORIA & RIGHT INTO STORMVOEL RD (M8). LEFT INTO C.R. SWART HIGHWAY & TURN RIGHT INTO M5 SOUTPANBURG RD, PROCEED STRAIGHT INTO BLOED ST, TURN LEFT INTO ANDRIES ST & RJGHT INTO SCHEIDING ST, TURN RIGHT INTO BOSMAN ST & LEFT INTO THE DAIRY MALL CENTRE TAXI RANK. THE PURPOSE FOR DRIVING THROUGH THE STREETS IS TO OFFLOAD.
- 7.1.1.1 Dairy Mall (Bosmam Str) (Origin), Vryburg (Vryburg) (Destination) -GPTSH(PMPTA)2708(1000L062015Y10141969)START AT DAIRY MALL CENTRE SITUATED ON C/O BOSMAN STREET AND JACOB MARE STREET. DRIVE INTO BOSMAN STREET TURN LEFT INTO JACOB MARE STREET THEN TURN LEFT AGAIN INTO R101 SCHUBART STREET. IT WILL AUTOMATICALLY TURN INTO R28 – BEN SCHOEMAN HIGHWAY OFFRAMP TO JOIN N14 TO THE EASTERN DIRECTION TILL YOU TURN RIGHT ON N14 TO VENTERSDORPL PASS THE FOLLOWING TOWNS ON THE SAME ROUTE: COLIGNY, BESIESVLEI, SANNIESHOF, AND DELAREYVILLE. STILL ON THE SAME ROUTE UNTIL YOU REACH A T-JUNCTION TURN RIGHT INTO R34

INTO VRYBURG. TURN LEFT INTO MOLOPE ROAD THEN RIGHT INTO THE TAXI RANK. PASSENGERS MAY BE OFFLOADED ONT ROUTE AND NO PASSENGERS MAY BE LOADED ON THE ROUTE. LOAD AND RETURN ON THE SAME ROUTE BACK TO PRETORIA, ENTER THE TOWN WITH R101- POTGIETER STREET. TURN RIGHT ON BOOM STREET TO THE EAST, TURN RIGHT INTO BLOED STREET. DRIVE INTO THE RANK TO OFF-LOAD AND BACK INTO BLOED STREET TURN LEFT INTO ANDRIES STREET. TURN RIGHT INTO SCHEIDING STREET THEN TURN RIGHT INTO JACOB MARE STREET. BOSMAN STREET AND LEFT INTO THE RANK.

ALTERNATIVE ROUTE TO VRYBURG

START AT DAIRY MALL CENTRE SITUATED ON THE C/O BOSMAN STREET AND JACOB MARE STREET. DRIVE INTO BOSMAN STREET TURN LEFT ON R104-CHURCH STREET TO THE EAST. PROCEED STRAIGHT ON THE SAME ROUTE INTO R27. TURN LEFT INTO R560. TURN LEFT ON R24 INTO MAGALIES TURN RIGHT INTO P47-2 TO DERBY AND PROCEED STRAIGHT THROUGH P47-2 TO KOSTER. TURN LEFT INTO R52 TO LITCHENBURG. TURN LEFT INTO R505 AND RIGHT BACK TO R52 PROCEED TO BESIESVLEI. TURN RIGHT INTO N14 PASSING THE SANNIESHOF & DELAREYVILLE ON THAT ROUTE. STILL ON THE SAME ROUTE UNTIL YOU REACH A T-JUNCTION TURN RIGHT INTO R34 INTO VRYBURG. TURN LEFT INTO MOLOPE ROAD THEN RIGHT INTO THE TAXI RANK. LOAD AND RETURN ON THE SAME ROUTE BACK TO PRETORIA, ENTRE THE TOWN WITH R104 – CHURCH STREET TURN LEFT INTO DF MALAN DRIVE. TURN RIGHT INTO BLOED STREET. DRIVE INTO THE RANK TO OFF-LOAD AND BACK INTO BLOED STREET TURN LEFT INTO ANDRIES STREET. TURN RIGHT INTO RIGHT INTO RIGHT BOSMAN STREET AND LEFT INTO THE RANK.

- 7.1.1.1 Dairy Mall (Bosmam Str) (Origin), Fetakgomo Rural (Destination) -GPTSH(PMPTA)2709(1000L051005L10141971)BOSMAN (DAIRY MALL TAXI RANK) APPEL/GA-NKOANA FROM DAIRY MALL CENTRE INTO BOSMAN ST & RIGHT INTO SCHOEMAN ST, TURN LEFT TO N1 NORTH RIGHT TO ZAMBEZI DR LEFT TO MOLOTO RD (R573) PASS MOLOTO ,KWA-MHLANGA, KWAGGAFONTEIN,SIYABUSWA. PROCEED STRAIGHT THROUGH MARBLE HALL PROCEED INTO 1ST ST TURN RIGHT FICUSS ST PROCEED STRAIGHT ON THE GRAVEL ROAD TO APEL (GA-NKOANA) VILLAGE TAXI RANK. BACK ON THE SAME ROUTE TO PRETORIA & RIGHT INTO STORMVOEL RD (M8). LEFT INTO C.R. SWART HIGHWAY & TURN RIGHT INTO M5 SOUTPANBURG RD, PROCEED STRAIGHT INTO BLOED ST, TURN LEFT INTO ANDRIES ST & RJGHT INTO SCHEIDING ST, TURN RIGHT INTO BOSMAN ST & LEFT INTO THE DAIRY MALL CENTRE TAXI RANK. THE PURPOSE FOR DRIVING THROUGH THE STREETS IS TO OFFLOAD.
- 7.1.1.1 Dairy Mall (Bosmam Str) (Origin), Kimberley Taxi Rank (Destination) -GPTSH(PMPTA)2710(1000L090011V10141972)FROM DAIRY MALL CENTRE INTO BOSMAN ST TURN LEFT INTO JACOB MARE ST LEFT AGAIN INTO SCHUBART (R101). IT WILL AUTOMATICALLY TURN INTO BEN SCHOEMAN HIGHWAY (R28), OFF RAMP INTO N14 TO THE WEST. INTO R28 PAARDEKRAAL DR. THEN TURN RIGHT INTO MAIN REEF ROAD TTHROUGH RANDFONTEIN TURN RIGHT INTO N12 PASSING THROUGH POTCHESTROOM,KLERKSDORP, WOLMARANSSTAD,BLOEMHOF,CHRISTIANA, WARRENTON INTO KIMBERLY USING THE EASIEST STREETS TO THE LONG DISTANCE TAXI RANK. BACK ON THE SAME ROUTE TO PRETORIA.
- 7.1.1.1 Dairy Mall (Bosmam Str) (Origin), Tzaneen (Tzaneen) (Destination) -GPTSH(PMPTA)2711(1000L05208Q010141973)FROM DAIRY MALL CENTRE TURN LEFT INTO BOSMAN STREET AND RIGHT INTO SCHOEMAN STREET, TURN LEFT INTO N1 TO MOKOPANE (POTGIETERSRUS), PASS MAKOPANE TOWN INTO POLOKWANE THROUHG N1, PROCEED INTO GROBLER STREET, PROCEED INTO R71, PROCEED INTO BOYNE, OFF LOAD AND PROCEED TO HANNEBURG OFFLOAD AND PROCEED INTO MAKGOBASKLOOF, PROCEEED STRAIGHT THROUGH R71 TO TZANEEN AND TURN LEFT INTO AGATTA STREET, TURN RIHGT INTO CLAUDE WEATLEY STREET, TURN RIHGT INTO PICK N' PAY PUSELA TAXI RANK, OFF LOAD AND RETURN BACK THE SAME UNTIL TURN RIHGT INTO M8 STORMVOEL ROAD PRETORIA, TURN LEFT INTO CR SWART HIGH WAY AND TURN RIHGT INTO M5 SOUTPANSBURG, PROCEED STRAIHGT INTO DR. SAVAGE STREET AND RIGHT INTO BLOED STREET, TURN LEFT INTO ANDRIES STREET AND TURN RIGHT INTO SCHEIDING STREET, TURN RIGHT INTO BOSMAN AND LEFT INTO BOSMAN TAXI RANK

ALTERNATIVE ROUTE

FROM DAIRY MALL CENTER TURN LEFT INTO BOSMAN STREET AND RIGHT INTO SCHOEMAN STREET, TURN LEFT INTO N1 NORTH FREE WAY AND PROCEED STRAIGHT, TURN LEFT INTO NABOOMSPRUIT, DRIVE THROUGH N1 TO MOKOPANE PREVIOUSLY CALLED POTGIETERSRUS. PASS MOKOPANE TOWN INTO POLOKWANE THROUGH N1 AND INTO GLOBERLAAR STREET, PROCEED STRAIGHT INTO R56, PROCEED STRAIGHT AND DROP OFF AT GA-SEKGOPO VILLAGE, PROCEED STRAIGHT INTO MOEKETSI VILLAGE, PROCEED STRAIGHT AND TURN LEFT INTO MODJADJI'S KRILL ROUTE, PROCEED AND TURN LEFT INTO GAKGAPANE VILLAGE, DROP OFF, RETURN TO MODJADJI'S KRAAL ROUTE AND PROCEED TO TURN LEFT INTO R526, PROCEED SOUTH WARDS INTO MODJADJI'S KLOOF, PROCEED STRAIGHT AND TURN LEFT INTO MODJADJI'S KLOOF, PROCEED STRAIGHT AND TURN LEFT INTO MODJADJI'S KLOOF, PROCEED STRAIGHT AND TURN LEFT INTO DANNIE JOUBERT STREET IN TZANEEN, TURN LEFT INTO AGATHA STREET PROCEED NORTHWARDS, AND TURN RIGHT INTO CLAUDE WHEATLEY STREET, AND TURN INTO PICK N PAY PUSELA TAXI RANK, OFF LOAD AND RETURN BACK THE SAME ROUTE TO PRETORIA AND TURN RIGHT INTO M8 STORMVOEL ROAD, LEFT

INTO C.R SWART HIGH WAY AND TURN RIGHT INTO M5 SOUTPANSBURG, PROCEED STRAIGHT INTO DR. SAVAGE STREET AND RIGHT INTO BLOED STREET, TURN LEFT INTO ANDRIES STREET AND RIGHT INTO SCHEIDING STREET, TURN RIGHT INTO BOSMAN STREET AND TURN LEFT INTO BOSMAN TAXI RANK. THE PURPOSE OF DRIVING THROUGH THE ABOVE

7.1.1.1 Dairy Mall (Bosmam Str) (Origin), Lebowakgomo (Lepelle-Nkumpi Rural) (Destination) -GPTSH(PMPTA)2713(1000L052097V10141976)FROM DAIRY MALL CENTRE INTO BOSMAN ST TURN RIGHT INTO SCHOEMAN ST, TURN LEFT INTO N1 NORTH & PROCEED STRAIGHT TURN RIGHT R55 TO CONDRINGTON PASSING SETTLERS, TUINPLAAS, ROEDTAN, OFFLOAD ZEBIDIELA TAXI RANK. PROCEED TO LEBOWAKGOMO[ZONE F] TAXI RANK OFFLOAD & PROCEED TO[ZONEO A] TAXI RANK. BACK ON THE SAME ROUTE TO PRETORIA & RIGHT INTO STORMVOEL RD (M8). LEFT INTO C.R. SWART HIGHWAY & TURN RIGHT INTO M5 SOUTPANBURG RD, PROCEED STRAIGHTINTO BLOED ST, TURN LEFT INTO ANDRIES ST & RJGHT INTO SCHEIDING ST, TURN RIGHT INTO BOSMAN ST & LEFT INTO THE DAIRY MALL CENTRE TAXI RANK. THE PURPOSE FOR DRIVING THROUGH THE STREETS IS TO OFFLOAD.

7.1.1.1 Dairy Mall (Bosmam Str) (Origin), Bushbuckridge (Bushbuckridge Rural) (Destination) -

GPTSH(PMPTA)2712(1000L0820AMP10141974)FROM DAIRY MALL CENTRE TURN LEFT INTO BOSMAN STREET AND RIGHT INTO SCHOEMAN STREET, PROCEED STRAIGHT AND PASS THE FOLLOWING TOWNS BROKONSPRUIT, WITBANK, MIDDLEBURG, BELFAST, WATERVAL BOVEN, INTO NELSPRUIT THROUGH N4 AND TURN LEFT INTO GENERAL DAN PIENAAR(R40) AND TURN RIGHT INTO ANDREW STREET AND INTO HERSHAL STREET AND PROCEED INTO ANDREW STREET AND RIGHT INTO GENERAL DAN PIENAAR (R40) INTO WHITE RIVER PROCEED INTO KRUGER PARK STREET AND TURN RIGHT INTO THEO KLEINHANS STREET AND RIGHT INTO THE TAXI RANK. OFFLOAD AND BACK TO THEO KLEINHANS STREET (R538) PROCEED STRAIGHT INTO HAZYVIEW AND THE ROAD TURNS TO R40 AND PROCEED STRAIGHT WITH R40 PASS MARITI ON THE SAME ROUTE INTO BUSHBUCKRIDGE ON THAT ROUTE AND TURN LEFT INTO MAHIA TAXI RANK. PROCEED THROUGH R40 TO ACKON HOEK OFFLOAD AND LOAD BACK.

FROM BUSHBUCKRIDGE

INTO R40 VIA THE SAME ROUTE INTO WHITE RIVER TIL MIDDLEBURG TURN RIGHT TO FONTEIN ROAD. TURN LEFT INTO R555 AND OFFLOAD. TURN LEFT INTO KERK STREET AND PROCEED ON MIDDLEBURG ROAD R555 THEN INTO VOORTREKKER ROAD TURN RIGHT INTO MAIN STREET TURN RIGHT INTO EADIE STREET INTO THE TAXI RANK. BACK ON EADIE STREET AND PROCEED ON R555 INTO N4 TO THE WEST OF PRETORIA. OFFRAM ON R25 TO THE RIGHT. TURN LEFT INTO R104 –CHRUCH STREET AND OFFLOAD INSIDE THE TAXI RANK. PROCEED WITH R104 (CHURCH STREET) THEN TURN LEFT TO N4 INTO PRETORIUS STREET. TURN RIGHT INTO VAN DER WALT STREET OFFLOAD ON THE CORNER OF BLOED STREET AND TURN LEFT INTO BLOED STREET. TURN LEFT INTO SCHUBART STREET AND LEFT INTO JACOB MARE, RIGHT INTO DAIRY MALL TAXI RANK.

ALTERNATIVE ROUTE

FROM BUSHBUCKRIDGE ON R533 AND INTO GRASKOP AND ROCKY RAPID STREET OUT ON R533. TURN LEFT INTO R36 LYDENBURG WITH VILJOEN STREET BACK INTO R36 LYDENBURG WITH VILJOEN STREET BACK INTO R36 LYDENBURG WITH VILJOEN STREET BACK INTO R36 TURN RIGHT R540 TO DULLSTROOM AND ON THE SAME ROUTE TO BELFAST IN VOORTREKKER STREET AND TURN LEFT INTO VERMOOTER STREET (R33) AND RIGHT INTO N4.

7.1.1.1 Dairy Mall (Bosmam Str) (Origin), Giyani Taxi Rank (Destination) -

GPTSH(PMPTA)2715(1000L05001EP10141977)FROM DAIRY MALL CENTRE TURN INTO BOSMAN STREET & RIGHT INTO SCHOEMAN STREET, TURN LEFT INTO N1 NORTH FREEWAY & PRCEED STRAIGHT, TURN LEFT INTO NABOOMSPRUIT, DRIVE THROUGH N1 TO MOKOPANE (POTGIETERSRUS). PASS MOKOPANE TOWN TO POLOKWANE ON N1 STILL. INTO GROBELAAR STREET, TURN LEFT INTO R81 PROCEED STRAIGHT INTO THABAMOOPO, TURN RIGHT TO R36 & LEFT TO R81. STRAIGHT TO GIYANI TOWN TURN RIGHT INTO MAIN STREET RIGHT INTO THE GIYANI TAXI RANK. BACK ON THE SAME ROUTE TO PRETORIA & RIGHT INTO STORMVOEL RD (M8). LEFT INTO C.R. SWART HIGHWAY & TURN RIGHT INTO M5 SOUTPANBURG RD, PROCEED STRAIGHTINTO BLOED ST, TURN LEFT INTO ANDRIES ST & RJGHT INTO SCHEIDING ST, TURN RIGHT INTO THE DAIRY MALL CENTRE TAXI RANK. THE PURPOSE FOR DRIVING THROUGH THE STREETS IS TO OFFLOAD.

7.1.1.1 Dairy Mall (Bosmam Str) (Origin), Ladybrand (Ladybrand) (Destination) -

GPTSH(PMPTA)2716(1000L072012T10141978)BOSMAN (DAIRY MALL TAXI RANK)- FICKSBURG START AT DAIRY MALL CENTRE SITUATED ON C/O BOSMAN STREET AND JACOB MARE STREET. DRIVE INTO BOSMAN STREET TURN LEFT INTO JACOB MARE STREET THEN TURN LEFT AGAIN INTO R101 0 SCHUBART STREET. IT WILL AUTOMATICALLY TURN INTO R28 – BEN SCHOEMAN HIGHWAY TURN LEFT INTO N3 AND TURN RIGHT INTO N12 AND TURN LEFT INTO R59 PROCEED STRAIGHT PASS VEREENIGING AND TURN LEFT INTO R716, TURN RIGHT INTO R82, THEN LEFT INTO R57 PASS HEILBRON TO PIETERSTEIN AND RIGHT INTO R707 PASS LENDLEY AND ARLINGTON INTO N5 AND RIGHT INTO R70 TO ROSENDAAL TAOWN RIGHT INTO R26 AND TURN LEFT INTO FICKSBURG TAXI RANK. OFFLOAD AND LOADBACK ON THE SAME ROUTE BACK TO PRETORIA, ENTER THE TOWN WITH R101 – POTGIETER STREET. TURN RIGHT INTO BOOM STREET TO THE EAST, TURN RIGHT INTO BLOED STREET. DRIVE INTO THE RANK TO OFFLOAD AND BACK

INTO BLOED STREET TURN LEFT INTO ANDRIES STREET. TURN RIGHT INTO SCHEDING STREET THEN TURN RIGHT INTO BOSMAN STREET AND LEFT INTO THE TAXI RANK.

ALTERNATIVE ROUTE

FROM PETURS STEYN PROCEED ON R57 REITZ AND TURN RIGHT INTO R26 TO BETHLEHAEM THEN PROCEED THROUGH KLOOF ROAD TO R26 INTO FOURIESBURG. PASS FOURISBURG THROUGH R26 TO FICKSBURG. ALTERNATIVE:

START AT DAIRY MALL CENTER SITUATED ON BOSMAN STREET AND JACOB MARE STREET. DRIVE INTO BOSMAN STREET TURN LEFT INTO JACOB MARE STREET AND TURN LEFT AGAIN INTO R101 SCHUBART STREET.

IT WILL AUTOMATICALLY TURN INTO R28-BEN SCHOEMAN HIGH WAY THEN TURN LEFT INTO N3 AND TURN RIGHT INTO N12 AND TURN LEFT INTO R59 PROCEED STRAIGHT AND PASS VEREENIGING AND TURN LEFT INTO R716, TURN RIGHT INTO R82, THEN LEFT INTO R57 PASS HEILBRON TO PIETER STEIN AND RIGHT INTO R707 PASS LENDLEY AND ARLINGTON INTO N5 AND RIGHT INTO R70 TO ROSENDAAL TOWN AND TURN RIGHT INTO R26 AND TURN LEFT INTO EINDE STREET AND LEFT INTO FICKSBURG TAXI RANK. OFF LOAD AND LOAD BACK ON THE SAME ROUTE BACK TO PRETORIA, ENTER THE TOWN WITH THE R101 POTGIETER STREET. TURN RIGHT ON BOOM STREET TO THE EAST, TURN RIGHT INTO BLOED STREET. DRIVE INTO THE RANK TO OFF LOAD AND BACK TO BLOED STREET TURN LEFT INTO ANDRIES STREET.

DRIVE INTO THE RANK TO OFF LOAD AND BACK TO BLOED STREET TURN LEFT INTO ANDRIES STREET. TURN RIGHT INTO SCHEINDING STREET THEN TURN RIGHT INTO BOSMAN STREET AND LEFT INTO THE RANK.

ALTERNATIVE:

FROM PETRUS STEYN PROCEED ONR57 REITZ AND TURN RIGHT INTO R26 TO BETHLEHEM THEN PROCEED THROUGH KLOOF ROAD TO R26 INTO FOURIESBURG. PASS FOURIESBURG THROUGH R26 TO FICKSBURG.

7.1.1.1 Dairy Mall (Bosmam Str) (Origin), GERMISTON STATION MAIN TAXI RANK (Destination) -

GPTSH(PMPTA)2703(1000L01001N310141980)FROM DAIRY MALL CENTRE INTO BOSMAN ST TURN LEFT INTO JACOB MARE ST LEFT AGAIN INTO SCHUBART (R101). IT WILL AUTOMATICALLY TURN INTO BEN SCHOEMAN HIGHWAY (R28), OFF RAMP INTO N3 & OFFRAMP TO M2. TURN RIGHT INTO REFINERY RD TURN LEFT INTO JACK ST & WILL PROCEED INTO PARK AVE & TURN RIGHT INTO RAILWAY ST & LEFT INTO GERMISTON TAXI RANK. RETURN BACK TO PRETORIA. INTO 1ST AVE TURN RIGHT INTO LELLPOIDT ST TURN LEFT INTO PARK PROCEED INTO JACK ST INTO M2 THEN INTO N3 NORTH. JOIN N1 NORHT INTO R28(BEN SCHOEMAN HIGHWAY) INTO R101 POTGIETER ST,

TURN RIGHT INTO BOOM ST INTO BLOED ST TURN LEFT INTO ANDRIES ST. TURN RIGHT INTO SCHEIDING ST THEN RIGHT INTO BOSMAN ST & LEFT INTO DAIRY MALL TAXI RANK.

1) AOGPGP01208	55 2) CC LINDOKUHLE TAXI SERVICE	 2203 BLOCK F, SOSHANGUVE, TSHWANE, 0152
1	1998/036431/23	Pretoria Mabopane Pietersburg Taxi Association
 4) not available 6) 	New OL	5) 1 x 21 (Seating) Gazette Number: GPGTSHW816 (13 Dec 2016)

7.1.) Proposed List of Routes

7.1.1.) Minibus taxi-type service

7.1.1.1. Dairy Mall (Bosmam Str) (Origin), Ladybrand (Ladybrand) (Destination) -

GPTSH(PMPTA)2716(1000L072012T10141978)BOSMAN (DAIRY MALL TAXI RANK)- FICKSBURG START AT DAIRY MALL CENTRE SITUATED ON C/O BOSMAN STREET AND JACOB MARE STREET. DRIVE INTO BOSMAN STREET TURN LEFT INTO JACOB MARE STREET THEN TURN LEFT AGAIN INTO R101 0 SCHUBART STREET. IT WILL AUTOMATICALLY TURN INTO R28 – BEN SCHOEMAN HIGHWAY TURN LEFT INTO N3 AND TURN RIGHT INTO N12 AND TURN LEFT INTO R59 PROCEED STRAIGHT PASS VEREENIGING AND TURN LEFT INTO R716, TURN RIGHT INTO R82, THEN LEFT INTO R57 PASS HEILBRON TO PIETERSTEIN AND RIGHT INTO R707 PASS LENDLEY AND ARLINGTON INTO N5 AND RIGHT INTO R70 TO ROSENDAAL TAOWN RIGHT INTO R26 AND TURN LEFT INTO ESTREET AND LEFT INTO FICKSBURG TAXI RANK. OFFLOAD AND LOADBACK ON THE SAME ROUTE BACK TO PRETORIA, ENTER THE TOWN WITH R101 – POTGIETER STREET. TURN RIGHT INTO BOOM STREET TO THE EAST, TURN RIGHT INTO BLOED STREET. DRIVE INTO THE RANK TO OFFLOAD AND BACK INTO BLOED STREET TURN LEFT INTO ANDRIES STREET. TURN RIGHT INTO SCHEDING STREET THEN TURN RIGHT INTO HET INTO THE TAXI RANK.

ALTERNATIVE ROUTE

FROM PETURS STEYN PROCEED ON R57 REITZ AND TURN RIGHT INTO R26 TO BETHLEHAEM THEN PROCEED THROUGH KLOOF ROAD TO R26 INTO FOURIESBURG. PASS FOURISBURG THROUGH R26 TO FICKSBURG. ALTERNATIVE:

START AT DAIRY MALL CENTER SITUATED ON BOSMAN STREET AND JACOB MARE STREET. DRIVE INTO BOSMAN STREET TURN LEFT INTO JACOB MARE STREET AND TURN LEFT AGAIN INTO R101 SCHUBART STREET.

IT WILL AUTOMATICALLY TURN INTO R28-BEN SCHOEMAN HIGH WAY THEN TURN LEFT INTO N3 AND TURN RIGHT INTO N12 AND TURN LEFT INTO R59 PROCEED STRAIGHT AND PASS VEREENIGING AND TURN LEFT INTO R716, TURN RIGHT INTO R82, THEN LEFT INTO R57 PASS HEILBRON TO PIETER STEIN AND RIGHT INTO R707 PASS LENDLEY AND ARLINGTON INTO N5 AND RIGHT INTO R70 TO ROSENDAAL TOWN AND TURN RIGHT INTO R26 AND TURN LEFT INTO EINDE STREET AND LEFT INTO FICKSBURG TAXI RANK. OFF LOAD AND LOAD BACK ON THE SAME ROUTE BACK TO PRETORIA, ENTER THE TOWN WITH THE R101 POTGIETER STREET. TURN RIGHT ON BOOM STREET TO THE EAST, TURN RIGHT INTO BLOED STREET. DRIVE INTO THE RANK TO OFF LOAD AND BACK TO BLOED STREET TURN LEFT INTO ANDRIES STREET. TURN RIGHT INTO SCHEINDING STREET THEN TURN RIGHT INTO BOSMAN STREET AND LEFT INTO THE RANK.

ALTERNATIVE:

FROM PETRUS STEYN PROCEED ONR57 REITZ AND TURN RIGHT INTO R26 TO BETHLEHEM THEN PROCEED THROUGH KLOOF ROAD TO R26 INTO FOURIESBURG. PASS FOURIESBURG THROUGH R26 TO FICKSBURG.

- 7.1.1.2. Dairy Mall (Bosmam Str) (Origin), Giyani Taxi Rank (Destination) -GPTSH(PMPTA)2715(1000L05001EP10141977)FROM DAIRY MALL CENTRE TURN INTO BOSMAN STREET & RIGHT INTO SCHOEMAN STREET, TURN LEFT INTO N1 NORTH FREEWAY & PRCEED STRAIGHT, TURN LEFT INTO NABOOMSPRUIT, DRIVE THROUGH N1 TO MOKOPANE (POTGIETERSRUS). PASS MOKOPANE TOWN TO POLOKWANE ON N1 STILL. INTO GROBELAAR STREET, TURN LEFT INTO R81 PROCEED STRAIGHT INTO THABAMOOPO, TURN RIGHT TO R36 & LEFT TO R81. STRAIGHT TO GIYANI TOWN TURN RIGHT INTO MAIN STREET RIGHT INTO THE GIYANI TAXI RANK. BACK ON THE SAME ROUTE TO PRETORIA & RIGHT INTO STORMVOEL RD (M8). LEFT INTO C.R. SWART HIGHWAY & TURN RIGHT INTO M5 SOUTPANBURG RD, PROCEED STRAIGHTINTO BLOED ST, TURN LEFT INTO ANDRIES ST & RJGHT INTO SCHEIDING ST, TURN RIGHT INTO BOSMAN ST & LEFT INTO THE DAIRY MALL CENTRE TAXI RANK. THE PURPOSE FOR DRIVING
- 7.1.1.3. Dairy Mall (Bosmam Str) (Origin), GERMISTON STATION MAIN TAXI RANK (Destination) -GPTSH(PMPTA)2703(1000L01001N310141980)FROM DAIRY MALL CENTRE INTO BOSMAN ST TURN LEFT INTO JACOB MARE ST LEFT AGAIN INTO SCHUBART (R101). IT WILL AUTOMATICALLY TURN INTO BEN SCHOEMAN HIGHWAY (R28), OFF RAMP INTO N3 & OFFRAMP TO M2. TURN RIGHT INTO REFINERY RD TURN LEFT INTO JACK ST & WILL PROCEED INTO PARK AVE & TURN RIGHT INTO RAILWAY ST & LEFT INTO GERMISTON TAXI RANK. RETURN BACK TO PRETORIA. INTO 1ST AVE TURN RIGHT INTO LELLPOIDT ST TURN LEFT INTO PARK PROCEED INTO JACK ST INTO M2 THEN INTO N3 NORTH. JOIN N1 NORHT INTO R28(BEN SCHOEMAN HIGHWAY) INTO R101 POTGIETER ST, TURN RIGHT INTO BOOM ST INTO BLOED ST TURN LEFT INTO ANDRIES ST. TURN RIGHT INTO SCHEIDING ST THEN RIGHT INTO BOSMAN ST & LEFT INTO DAIRY MALL TAXI RANK.
- 7.1.1.4. Dairy Mall (Bosmam Str) (Origin), Bushbuckridge (Bushbuckridge Rural) (Destination) -GPTSH(PMPTA)2712(1000L0820AMP10141974)FROM DAIRY MALL CENTRE TURN LEFT INTO BOSMAN STREET AND RIGHT INTO SCHOEMAN STREET, PROCEED STRAIGHT AND PASS THE FOLLOWING TOWNS BROKONSPRUIT, WITBANK, MIDDLEBURG, BELFAST, WATERVAL BOVEN, INTO NELSPRUIT THROUGH N4 AND TURN LEFT INTO GENERAL DAN PIENAAR(R40) AND TURN RIGHT INTO ANDREW STREET AND INTO HERSHAL STREET AND PROCEED INTO ANDREW STREET AND RIGHT INTO GENERAL DAN PIENAAR (R40) INTO WHITE RIVER PROCEED INTO KRUGER PARK STREET AND TURN RIGHT INTO THEO KLEINHANS STREET AND RIGHT INTO THE TAXI RANK. OFFLOAD AND BACK TO THEO KLEINHANS STREET (R538) PROCEED STRAIGHT INTO HAZYVIEW AND THE ROAD TURNS TO R40 AND PROCEED STRAIGHT WITH R40 PASS MARITI ON THE SAME ROUTE INTO BUSHBUCKRIDGE ON THAT ROUTE AND TURN LEFT INTO MAHIA TAXI RANK. PROCEED THROUGH R40 TO ACKON HOEK OFFLOAD AND LOAD BACK.

FROM BUSHBUCKRIDGE

THROUGH THE STREETS IS TO OFFLOAD.

INTO R40 VIA THE SAME ROUTE INTO WHITE RIVER TIL MIDDLEBURG TURN RIGHT TO FONTEIN ROAD. TURN LEFT INTO R555 AND OFFLOAD. TURN LEFT INTO KERK STREET AND PROCEED ON MIDDLEBURG ROAD R555 THEN INTO VOORTREKKER ROAD TURN RIGHT INTO MAIN STREET TURN RIGHT INTO EADIE STREET INTO THE TAXI RANK. BACK ON EADIE STREET AND PROCEED ON R555 INTO N4 TO THE WEST OF PRETORIA. OFFRAM ON R25 TO THE RIGHT. TURN LEFT INTO R104 –CHRUCH STREET AND OFFLOAD INSIDE THE TAXI RANK. PROCEED WITH R104 (CHURCH STREET) THEN TURN LEFT TO N4 INTO PRETORIUS STREET. TURN RIGHT INTO VAN DER WALT STREET OFFLOAD ON THE CORNER OF BLOED STREET AND TURN LEFT INTO BLOED STREET. TURN LEFT INTO SCHUBART STREET. AND LEFT INTO JACOB MARE, RIGHT INTO DAIRY MALL TAXI RANK.

ALTERNATIVE ROUTE

FROM BUSHBUCKRIDGE ON R533 AND INTO GRASKOP AND ROCKY RAPID STREET OUT ON R533. TURN LEFT

INTO R36 LYDENBURG WITH VILJOEN STREET BACK INTO R36 LYDENBURG WITH VILJOEN STREET BACKINTO R36 LYDENBURG WITH VILJOEN STREET BACK INTO R36 TURN RIGHT R540 TO DULLSTROOM AND ON THE SAME ROUTE TO BELFAST IN VOORTREKKER STREET AND TURN LEFT INTO VERMOOTER STREET (R33) AND RIGHT INTO N4.

- 7.1.1.5. Dairy Mall (Bosmam Str) (Origin), Lebowakgomo (Lepelle-Nkumpi Rural) (Destination) -GPTSH(PMPTA)2713(1000L052097V10141976)FROM DAIRY MALL CENTRE INTO BOSMAN ST TURN RIGHT INTO SCHOEMAN ST, TURN LEFT INTO N1 NORTH & PROCEED STRAIGHT TURN RIGHT R55 TO CONDRINGTON PASSING SETTLERS, TUINPLAAS, ROEDTAN, OFFLOAD ZEBIDIELA TAXI RANK. PROCEED TO LEBOWAKGOMO[ZONE F] TAXI RANK OFFLOAD & PROCEED TO[ZONEO A] TAXI RANK. BACK ON THE SAME ROUTE TO PRETORIA & RIGHT INTO STORMVOEL RD (M8). LEFT INTO C.R. SWART HIGHWAY & TURN RIGHT INTO M5 SOUTPANBURG RD, PROCEED STRAIGHTINTO BLOED ST, TURN LEFT INTO ANDRIES ST & RJGHT INTO SCHEIDING ST, TURN RIGHT INTO BOSMAN ST & LEFT INTO THE DAIRY MALL CENTRE TAXI RANK. THE PURPOSE FOR DRIVING THROUGH THE STREETS IS TO OFFLOAD.
- 7.1.1.6. Dairy Mall (Bosmam Str) (Origin), Kimberley Taxi Rank (Destination) -GPTSH(PMPTA)2710(1000L090011V10141972)FROM DAIRY MALL CENTRE INTO BOSMAN ST TURN LEFT INTO JACOB MARE ST LEFT AGAIN INTO SCHUBART (R101). IT WILL AUTOMATICALLY TURN INTO BEN SCHOEMAN HIGHWAY (R28), OFF RAMP INTO N14 TO THE WEST. INTO R28 PAARDEKRAAL DR. THEN TURN RIGHT INTO MAIN REEF ROAD TTHROUGH RANDFONTEIN TURN RIGHT INTO N12 PASSING THROUGH POTCHESTROOM,KLERKSDORP, WOLMARANSSTAD,BLOEMHOF,CHRISTIANA, WARRENTON INTO KIMBERLY USING THE EASIEST STREETS TO THE LONG DISTANCE TAXI RANK. BACK ON THE SAME ROUTE TO PRETORIA.
- 7.1.1.7. Dairy Mall (Bosmam Str) (Origin), Tzaneen (Tzaneen) (Destination) -

GPTSH(PMPTA)2711(1000L05208Q010141973)FROM DAIRY MALL CENTRE TURN LEFT INTO BOSMAN STREET AND RIGHT INTO SCHOEMAN STREET, TURN LEFT INTO N1 TO MOKOPANE (POTGIETERSRUS), PASS MAKOPANE TOWN INTO POLOKWANE THROUHG N1, PROCEED INTO GROBLER STREET, PROCEED INTO R71, PROCEED INTO BOYNE, OFF LOAD AND PROCEED TO HANNEBURG OFFLOAD AND PROCEED INTO MAKGOBASKLOOF, PROCEEED STRAIGHT THROUGH R71 TO TZANEEN AND TURN LEFT INTO AGATTA STREET, TURN RIHGT INTO CLAUDE WEATLEY STREET, TURN RIHGT INTO PICK N' PAY PUSELA TAXI RANK, OFF LOAD AND RETURN BACK THE SAME UNTIL TURN RIHGT INTO M8 STORMVOEL ROAD PRETORIA, TURN LEFT INTO CR SWART HIGH WAY AND TURN RIHGT INTO M5 SOUTPANSBURG, PROCEED STRAIHGT INTO DR. SAVAGE STREET AND RIGHT INTO BLOED STREET, TURN LEFT INTO ANDRIES STREET AND TURN RIGHT INTO SCHEIDING STREET, TURN RIGHT INTO BOSMAN AND LEFT INTO BOSMAN TAXI RANK

ALTERNATIVE ROUTE

FROM DAIRY MALL CENTER TURN LEFT INTO BOSMAN STREET AND RIGHT INTO SCHOEMAN STREET, TURN LEFT INTO N1 NORTH FREE WAY AND PROCEED STRAIGHT, TURN LEFT INTO NABOOMSPRUIT, DRIVE THROUGH N1 TO MOKOPANE PREVIOUSLY CALLED POTGIETERSRUS. PASS MOKOPANE TOWN INTO POLOKWANE THROUGH N1 AND INTO GLOBERLAAR STREET, PROCEED STRAIGHT INTO R56, PROCEED STRAIGHT AND DROP OFF AT GA-SEKGOPO VILLAGE, PROCEED STRAIGHT INTO MOEKETSI VILLAGE, PROCEED STRAIGHT AND DROP OFF AT GA-SEKGOPO VILLAGE, PROCEED STRAIGHT INTO MOEKETSI VILLAGE, PROCEED STRAIGHT AND TURN LEFT INTO MODJADJI'S KRILL ROUTE, PROCEED AND TURN LEFT INTO GAKGAPANE VILLAGE, DROP OFF, RETURN TO MODJADJI'S KRIAL ROUTE AND PROCEED TO TURN LEFT INTO R526, PROCEED SOUTH WARDS INTO MODJADJI'S KLOOF, PROCEED STRAIGHT AND TURN LEFT INTO DANNIE JOUBERT STREET IN TZANEEN, TURN LEFT INTO AGATHA STREET PROCEED NORTHWARDS, AND TURN RIGHT INTO CLAUDE WHEATLEY STREET, AND TURN INTO PICK N PAY PUSELA TAXI RANK, OFF LOAD AND RETURN BACK THE SAME ROUTE TO PRETORIA AND TURN RIGHT INTO M8 STORMVOEL ROAD, LEFT INTO C.R SWART HIGH WAY AND TURN RIGHT INTO MS SOUTPANSBURG, PROCEED STRAIGHT INTO DR. SAVAGE STREET AND RIGHT INTO BOSMAN STREET, TURN LEFT INTO ANDRIES STREET AND RIGHT INTO BOSMAN TAXI RANK. THE PURPOSE OF DRIVING THROUGH THE ABOVE

7.1.1.8. Dairy Mall (Bosmam Str) (Origin), Vryburg (Vryburg) (Destination) -

GPTSH(PMPTA)2708(1000L062015Y10141969)START AT DAIRY MALL CENTRE SITUATED ON C/O BOSMAN STREET AND JACOB MARE STREET. DRIVE INTO BOSMAN STREET TURN LEFT INTO JACOB MARE STREET THEN TURN LEFT AGAIN INTO R101 SCHUBART STREET. IT WILL AUTOMATICALLY TURN INTO R28 – BEN SCHOEMAN HIGHWAY OFFRAMP TO JOIN N14 TO THE EASTERN DIRECTION TILL YOU TURN RIGHT ON N14 TO VENTERSDORPL PASS THE FOLLOWING TOWNS ON THE SAME ROUTE: COLIGNY, BESIESVLEI, SANNIESHOF, AND DELAREYVILLE. STILL ON THE SAME ROUTE UNTIL YOU REACH A T-JUNCTION TURN RIGHT INTO R34 INTO VRYBURG. TURN LEFT INTO MOLOPE ROAD THEN RIGHT INTO THE TAXI RANK. PASSENGERS MAY BE OFFLOADED ONT ROUTE AND NO PASSENGERS MAY BE LOADED ON THE ROUTE. LOAD AND RETURN ON THE SAME ROUTE BACK TO PRETORIA, ENTER THE TOWN WITH R101- POTGIETER STREET. TURN RIGHT ON BOOM STREET TO THE EAST, TURN RIGHT INTO BLOED STREET. DRIVE INTO THE RANK. TO OFF-LOAD AND BACK INTO BLOED STREET TURN LEFT INTO ANDRIES STREET. TURN RIGHT INTO SCHEIDING STREET THEN TURN RIGHT INTO JACOB MARE STREET. BOSMAN STREET AND LEFT INTO THE RANK.

ALTERNATIVE ROUTE TO VRYBURG

START AT DAIRY MALL CENTRE SITUATED ON THE C/O BOSMAN STREET AND JACOB MARE STREET. DRIVE INTO BOSMAN STREET TURN LEFT ON R104-CHURCH STREET TO THE EAST. PROCEED STRAIGHT ON THE SAME ROUTE INTO R27. TURN LEFT INTO R560. TURN LEFT ON R24 INTO MAGALIES TURN RIGHT INTO P47-2 TO DERBY AND PROCEED STRAIGHT THROUGH P47-2 TO KOSTER. TURN LEFT INTO R52 TO LITCHENBURG. TURN LEFT INTO R505 AND RIGHT BACK TO R52 PROCEED TO BESIESVLEI. TURN RIGHT INTO N14 PASSING THE SANNIESHOF & DELAREYVILLE ON THAT ROUTE. STILL ON THE SAME ROUTE UNTIL YOU REACH A T-JUNCTION TURN RIGHT INTO R34 INTO VRYBURG. TURN LEFT INTO MOLOPE ROAD THEN RIGHT INTO THE TAXI RANK. LOAD AND RETURN ON THE SAME ROUTE BACK TO PRETORIA, ENTRE THE TOWN WITH R104 – CHURCH STREET TURN LEFT INTO DF MALAN DRIVE. TURN RIGHT ON BOOM STREET. DRIVE INTO DF MALAN DRIVE. TURN RIGHT INTO BLOED STREET. DRIVE INTO THE RANK TO OFF-LOAD AND BACK INTO BLOED STREET TURN LEFT INTO ANDRIES STREET. TURN RIGHT INTO RIGHT BOSMAN STREET AND LEFT INTO ANDRIES STREET. TURN RIGHT INTO SCHEIDING STREET TURN RIGHT BOSMAN STREET AND LEFT INTO THE RANK.

- 7.1.1.9. Dairy Mall (Bosmam Str) (Origin), Fetakgomo Rural (Destination) -GPTSH(PMPTA)2709(1000L051005L10141971)BOSMAN (DAIRY MALL TAXI RANK) APPEL/GA-NKOANA FROM DAIRY MALL CENTRE INTO BOSMAN ST & RIGHT INTO SCHOEMAN ST, TURN LEFT TO N1 NORTH RIGHT TO ZAMBEZI DR LEFT TO MOLOTO RD (R573) PASS MOLOTO ,KWA-MHLANGA, KWAGGAFONTEIN,SIYABUSWA. PROCEED STRAIGHT THROUGH MARBLE HALL PROCEED INTO 1ST ST TURN RIGHT FICUSS ST PROCEED STRAIGHT ON THE GRAVEL ROAD TO APEL (GA-NKOANA) VILLAGE TAXI RANK. BACK ON THE SAME ROUTE TO PRETORIA & RIGHT INTO STORMVOEL RD (M8). LEFT INTO C.R. SWART HIGHWAY & TURN RIGHT INTO M5 SOUTPANBURG RD, PROCEED STRAIGHT INTO BLOED ST, TURN LEFT INTO ANDRIES ST & RJGHT INTO SCHEIDING ST, TURN RIGHT INTO BOSMAN ST & LEFT INTO THE DAIRY MALL CENTRE TAXI RANK. THE PURPOSE FOR DRIVING THROUGH THE STREETS IS TO OFFLOAD.
- 7.1.1.1 Dairy Mall (Bosmam Str) (Origin), BENONI STATION TAXI RANK (Destination) -GPTSH(PMPTA)2704(1000L01000P110141961)FROM DAIRY MALL CENTRE INTO BOSMAN ST TURN RIGHT INTO JACOB MARE ST RIGHT INTO ANDRIES ST TURN RIGHT INTO VAN BOESHOTENST AVE, PROCEED INTO R21 JAN SMUTS HIGHWAY. OFF RAMP INTO R25 THEN HIGH RD, GREAT NORTH RD BUNYANE ST, ST HARPUR AVE, LIVERPOOL ST LUTTON RD, INTO BENONI TAXI RANK. BACK TO PTA ON THE SAME ROUTE INTO V/D WALT ST INTO BLOED ST TURN LEFT INTO ANDRIES ST. TURN RIGHT INTO SCHEIDING ST THEN RIGHT INTO BOSMAN ST & LEFT INTO DAIRY MALL TAXI RANK.
- 7.1.1.1 Dairy Mall (Bosmam Str) (Origin), Ellisras (Ellisras) (Destination) -GPTSH(PMPTA)2706(1000L05201KK10141968)FROM DAIRY MALL CENTRE INTO BOSMAN ST & RIGHT INTO SCHOEMAN ST, TURN LEFT TO N1 NORTH TURN LEFT INTO R33 INTO MODIMOLLE ON POTGIETER ST & PROCEED R33 TO VAALWATER PROCEED AGAIN ON R33 TO ELLISRUS TURN RIGHT INTO R517 LEFT INTO ELLISRUS LONG DIST TAXI RANK. BACK ON THE SAME ROUTE TO PRETORIA & RIGHT INTO STORMVOEL RD (M8). LEFT INTO C.R. SWART HIGHWAY & TURN RIGHT INTO M5 SOUTPANBURG RD, PROCEED STRAIGHT INTO BLOED ST, TURN LEFT INTO ANDRIES ST & RJGHT INTO SCHEIDING ST, TURN RIGHT INTO BOSMAN ST & LEFT INTO THE DAIRY MALL CENTRE TAXI RANK. THE PURPOSE FOR DRIVING THROUGH THE STREETS IS TO OFFLOAD.
- 7.1.1.1 BOSMAN STATION TAXI RANK (Origin), Makhado (Louis Trichardt Rural) (Destination) -GPTSH(PMPTA)2719(1001PF5209EZ10141813)FROM DAIRYMALL CENTRE TURN LEFT INTO BOSMAN STREETAND RIGHT INTO SCHOEMAN STREET, TURN LEFT INTO N1 NORTH FREE WAY AND PROCEED STRAIGHT, TURN LEFT INTO NABOOMSPRUIT, DRIVE THROUGH N1 TO MOKOPANE PREVIOUSLY CALLED POTGIETERSRUS. PASS MOKOPANE TOWN INTO POLOKWANE THROUGH N1 AND INTO GROBELAAR STREET, TURN LEFT INTO LANDROS MAREE STREET AND REJOINT N1 TO THE NORTH, PASS MATOKS INTO MAKHADO.

TURN RIGHT INTO KINGFISHER STREET ANED LEFT INTO BONGENI TAXI RANK OFFLOADAND LOAD BACK THE SAME ROUTE TO TSHEWANE AND RIGHT INTO M8 STORMVOEL ROAD, LEFT INTO C.R SWART HIGHWAY AND TURN RIGHT INTO M5 SOUTPANSBURG, PROCEED STRAIGHT INTO DR SAVAGE STREET AND RIGHT INTO BLOED STREET, TURN LEFT INTO ANDREIES STREET AND RIGHT INTO SCHEIDING STREET, TURN RIGHT INTO BOSMAN STREET ANS LEFT INTO BOSMAN TAXI RANK.

7.1.1.1 Dairy Mall (Bosmam Str) (Origin), RANDFONTEIN MAIN TAXI RANK (Destination) -GPTSH(PMPTA)2702(1000L01001G510141960)FROM DAIRY MALL CENTRE INTO BOSMAN ST TURN LEFT INTO JACOB MARE ST LEFT AGAIN INTO SCHUBART (R101). IT WILL AUTOMATICALLY TURN INTO BEN SCHOEMAN HIGHWAY (R28), OFF RAMP INTO N14 TO THE WEST. INTO R28 PAARDEKRAAL DR. TURN LEFT INTO VOORTREKKER RD THEN RIGHT INTO FREDERICK COOPER DR, PROCEED INTO CHAMDOR RD THEN RIGHT INTO ERASMUS ST & INTO LEOPARDVLEI TAXI RANK TO OFFLOAD. BACK ON THE SAME ROUTE INTO R28 PAARDEKRAAL DR. PROCEED INTO MARKET ST & TURN RIGHT INTO KRUGERSDORP TAXI RANK TO OFFLOAD. BACK ON MARKET ST TURN RIGHT INTOMAIN REEF RD. TURN RIGHT INTO CEMETERY ROAD THEN TURN LEFT INTO RAILWAY ST RIGHT INTO 6TH ST THEN RIGHT INTO STATION ST AND TURN RIGHT INTO SUTHERLAND AVE INTO THE RANDFONTEIN TAXI RANK. RETURN BACK TO PRETORIA ON THE SAME ROUTE, ENTER THE TOWN WITH R101 POTGIETER ST. TURN RIGHT INTO BOSMAN ST & LEFT INTO DAIRY MALL TAXI

RANK.

7.1.1.1 MABOPANE STATION MAIN TAXI RANK (Origin), Rustenburg Taxi Rank(Rustenburg) (Destination) -GPTSH(PMPTA)2722(1001T96000YJ10141490)FROM MABOPANE STATION INTO M17 TURN LEFT INTO HOSPITAL ROAD THEN RIGHT INTO R566. TURN LEFT INTO R512 THEN RIGHT INTO N4 FREEWAY TO THE WEST, OFFRAMP ON R24 TO THE RIGHT THEN TURNS LEFT INTO NELSON MANDELA DRIVE. DRIVE THROUGH THE TOWN ON THAT STREET TURN RIGHT INTO BETHLEHEM DRIVE THEN TURN LEFT INTO THE RANK AND OFFLOAD.

RETURN TO MABOPANE: - TURN LEFT INTO BETHLEHEM DRIVE THEN RIGHT INTO OLIVER TAMBO DRIVE. TURN RIGHT INTO BOSCH STREET, TURN LEFT INTO FATIMA BAYAT DRIVE AND TURN RIGHT INTO R24 TO KRUGERSDORP. TURN LEFT INTO N4 TO THE EASTERN DIRECTION. OFFRAMP TO R512 THEN TURN RIGHT INTO 566. TURN LEFT INTO HOSPITAL ROAD THEN RIGHT INTO M17 TO MABOPANE STATION TAXI RANK.

- 7.1.1.1 MABOPANE STATION MAIN TAXI RANK (Origin), polokwane pick `n pay taxi rank (Pietersburg) (Destination) -GPTSH(PMPTA)2721(1001T9520AJX10141809)MABOPANE PIETERSBURG FROM MABOPANE TO HAMMANSKRAAL TURN LEFT INTO R101 TO PIENAARSRIVIER TO JOIN N1 TO THE NORTH & PRCEED STRAIGHT, TURN LEFT INTO NABOOMSPRUIT, DRIVE THROUGH N1 TO MOKOPANE (POTGIETERSRUS). PASS MOKOPANE TOWN TO POLOKWANE [VEHICLE MAY USE N1 FREEWAY PENDING ON PASENGERS OFFLOADING] . INTO GROBELAAR STREET, TURN LEFT INTO DAHL ST & RIGHT INTO EXCELSIOR ST, OFFLOAD & PROCEED ON THE SAME STREET, TURN RIGHT INTO PRESIDENT KRUGER ST TO THE RANK TO OFFLOAD. BACK ON THE SAME ROUTE TO MABOPANE STATION .
- 7.1.1.1 BOSMAN STREET/ DAIRY MALL TAXI RANK (Origin), Komatipoort (Komatiepoort) (Destination) -GPTSH(PMPTA)2723(1001XR8201E110141488)BOSMAN (DAIRY MALL TAXI RANK) - KOMATIPOORT KOMATIPOORTFROM DAIRY MALL CENTRE TURN LEFT INTO BOSMAN STREET AND RIGHT INTO SCHOEMAN STREET, PROCEED STRAIGHT INTO N4 PASS THE FOLLOWING TOWNS BROKONSPRUIT, WITBANK, MIDDLEBURG, BELFAST, WATERVAL BOVEN, NELSPRUIT ,KWANYAMAZANE, MATSULU, MALELANE & HECTORSPRUIT INTO KOMATIPOORT TURN LEFT INTO THE TAXI RANK. RETURN TO PRETORIA ON THE SAME ROUTE.
- 7.1.1.1 BOSMAN STREET/ DAIRY MALL TAXI RANK (Origin), DAVEYTON MAIN TAXI RANK (Destination) -GPTSH(PMPTA)2909(1001XR1001K010141489)BOSMAN (DAIRY MALL TAXI RANK)DAVEYTON START AT DAIRY MALL CENTRE SITUATED ON C/O BOSMAN STREET AND JACOB MARE STREET. DRIVE INTO BOSMAN STREET TURN RIGHT INTO JACOB MARE STREET THEN TURN RIGHT AGAIN INTO ANDRIES STREET. TURN RIGHT INTO VAN BOESHOTEN AVENUE, PROCEED INTO R21 (JAN SMUTS HIGHWAY). OFF-RAMP INTO R23 (OLIFANTSFORNTEIN ROAD), TURN INTO ELMA STREET, BIRCH ROAD, M32 ZESFONTEIN ROAD, PRETORIA ROAD, GERDENHUIS ROAD, KERK STREET, LURIE ROAD, TUNTON ROAD, EISLEN STREET INTO DAVEYTON TAXI RANK. BACK TO PRETORIA ON THE SAME ROUTE INTO V/D WALT ST INTO BLOED ST TURN LEFT INTO ANDRIES ST. TURN RIGHT INTO SCHEIDING ST THEN RIGHT INTO BOSMAN ST & LEFT INTO DAIRY MALL TAXI RANK.
- 7.1.1.1 Dairy Mall (Bosmam Str) (Origin), Pietersburg Industrial (Pietersburg) (Destination) -GPTSH(PMPTA)2701(1000L052083S10138202)FROM DAIRY MALL CENTRE TURN INTO BOSMAN STREET & RIGHT INTO SCHOEMAN STREET, TURN LEFT INTO N1 NORTH FREEWAY & PRCEED STRAIGHT, TURN LEFT INTO NABOOMSPRUIT, DRIVE THROUGH N1 TO MOKOPANE (POTGIETERSRUS). PASS MOKOPANE TOWN TO POLOKWANE ON N1 STILL. INTO GROBELAAR STREET, TURN LEFT INTO DAHL ST & RIGHT INTO EXCELSIOR ST, OFFLOAD & PROCEED ON THE SAME STREET, TURN RIGHT INTO PRESIDENT KRUGER ST TO THE RANK TO OFFLOAD. BACK ON THE SAME ROUTE TO PRETORIA & RIGHT INTO STORMVOEL RD (M8). LEFT INTO C.R. SWART HIGHWAY & TURN RIGHT INTO M5 SOUTPANBURG RD, PROCEED STRAIGHT INTO BLOED ST, TURN LEFT INTO ANDRIES ST & RJGHT INTO SCHEIDING ST, TURN RIGHT INTO BOSMAN ST & LEFT INTO THE DAIRY MALL CENTRE TAXI RANK. THE PURPOSE FOR DRIVING THROUGH THE STREETS IS TO OFFLOAD.

1) AOGPGP0120855 2) CC LINDOKUHLE TAXI SERVICE 3 1998/036431/23	 2203 BLOCK F, SOSHANGUVE, TSHWANE, 0152 Pretoria Mabopane Pietersburg Taxi Association
4) not available New OL	5) 1 x 21 (Seating)
6)	Gazette Number: GPGTSHW816 (13 Dec 2016)

7.1.) Proposed List of Routes

7.1.1.) Minibus taxi-type service

7.1.1.1. Dairy Mall (Bosmam Str) (Origin), Pietersburg Industrial (Pietersburg) (Destination) -GPTSH(PMPTA)2701(1000L052083S10138202)FROM DAIRY MALL CENTRE TURN INTO BOSMAN STREET & RIGHT INTO SCHOEMAN STREET, TURN LEFT INTO N1 NORTH FREEWAY & PRCEED STRAIGHT, TURN LEFT INTO NABOOMSPRUIT, DRIVE THROUGH N1 TO MOKOPANE (POTGIETERSRUS). PASS MOKOPANE TOWN TO POLOKWANE ON N1 STILL. INTO GROBELAAR STREET, TURN LEFT INTO DAHL ST & RIGHT INTO EXCELSIOR

ST, OFFLOAD & PROCEED ON THE SAME STREET, TURN RIGHT INTO PRESIDENT KRUGER ST TO THE RANK TO OFFLOAD. BACK ON THE SAME ROUTE TO PRETORIA & RIGHT INTO STORMVOEL RD (M8). LEFT INTO C.R. SWART HIGHWAY & TURN RIGHT INTO M5 SOUTPANBURG RD, PROCEED STRAIGHT INTO BLOED ST, TURN LEFT INTO ANDRIES ST & RJGHT INTO SCHEIDING ST, TURN RIGHT INTO BOSMAN ST & LEFT INTO THE DAIRY MALL CENTRE TAXI RANK. THE PURPOSE FOR DRIVING THROUGH THE STREETS IS TO OFFLOAD.

- 7.1.1.2. BOSMAN STREET/ DAIRY MALL TAXI RANK (Origin), DAVEYTON MAIN TAXI RANK (Destination) -GPTSH(PMPTA)2909(1001XR1001K010141489)BOSMAN (DAIRY MALL TAXI RANK)DAVEYTON START AT DAIRY MALL CENTRE SITUATED ON C/O BOSMAN STREET AND JACOB MARE STREET. DRIVE INTO BOSMAN STREET TURN RIGHT INTO JACOB MARE STREET THEN TURN RIGHT AGAIN INTO ANDRIES STREET. TURN RIGHT INTO VAN BOESHOTEN AVENUE, PROCEED INTO R21 (JAN SMUTS HIGHWAY). OFF-RAMP INTO R23 (OLIFANTSFORNTEIN ROAD), TURN INTO ELMA STREET, BIRCH ROAD, M32 ZESFONTEIN ROAD, PRETORIA ROAD, GERDENHUIS ROAD, KERK STREET, LURIE ROAD, TUNTON ROAD, EISLEN STREET INTO DAVEYTON TAXI RANK. BACK TO PRETORIA ON THE SAME ROUTE INTO V/D WALT ST INTO BLOED ST TURN LEFT INTO ANDRIES ST. TURN RIGHT INTO SCHEIDING ST THEN RIGHT INTO BOSMAN ST & LEFT INTO DAIRY MALL TAXI RANK.
- 7.1.1.3. BOSMAN STREET/ DAIRY MALL TAXI RANK (Origin), Komatipoort (Komatiepoort) (Destination) -GPTSH(PMPTA)2723(1001XR8201E110141488)BOSMAN (DAIRY MALL TAXI RANK) - KOMATIPOORT KOMATIPOORTFROM DAIRY MALL CENTRE TURN LEFT INTO BOSMAN STREET AND RIGHT INTO SCHOEMAN STREET, PROCEED STRAIGHT INTO N4 PASS THE FOLLOWING TOWNS BROKONSPRUIT, WITBANK, MIDDLEBURG, BELFAST, WATERVAL BOVEN, NELSPRUIT, KWANYAMAZANE, MATSULU, MALELANE & HECTORSPRUIT INTO KOMATIPOORT TURN LEFT INTO THE TAXI RANK. RETURN TO PRETORIA ON THE SAME ROUTE.
- 7.1.1.4. MABOPANE STATION MAIN TAXI RANK (Origin), polokwane pick 'n pay taxi rank (Pietersburg) (Destination) -GPTSH(PMPTA)2721(1001T9520AJX10141809)MABOPANE PIETERSBURG FROM MABOPANE TO HAMMANSKRAAL TURN LEFT INTO R101 TO PIENAARSRIVIER TO JOIN N1 TO THE NORTH & PRCEED STRAIGHT, TURN LEFT INTO NABOOMSPRUIT, DRIVE THROUGH N1 TO MOKOPANE (POTGIETERSRUS). PASS MOKOPANE TOWN TO POLOKWANE [VEHICLE MAY USE N1 FREEWAY PENDING ON PASENGERS OFFLOADING]. INTO GROBELAAR STREET, TURN LEFT INTO DAHL ST & RIGHT INTO EXCELSIOR ST, OFFLOAD & PROCEED ON THE SAME STREET, TURN RIGHT INTO PRESIDENT KRUGER ST TO THE RANK TO OFFLOAD. BACK ON THE SAME ROUTE TO MABOPANE STATION.
- 7.1.1.5. MABOPANE STATION MAIN TAXI RANK (Origin), Rustenburg Taxi Rank(Rustenburg) (Destination) -GPTSH(PMPTA)2722(1001T96000YJ10141490)FROM MABOPANE STATION INTO M17 TURN LEFT INTO HOSPITAL ROAD THEN RIGHT INTO R566. TURN LEFT INTO R512 THEN RIGHT INTO N4 FREEWAY TO THE WEST, OFFRAMP ON R24 TO THE RIGHT THEN TURNS LEFT INTO NELSON MANDELA DRIVE. DRIVE THROUGH THE TOWN ON THAT STREET TURN RIGHT INTO BETHLEHEM DRIVE THEN TURN LEFT INTO THE RANK AND OFFLOAD.

RETURN TO MABOPANE: - TURN LEFT INTO BETHLEHEM DRIVE THEN RIGHT INTO OLIVER TAMBO DRIVE. TURN RIGHT INTO BOSCH STREET, TURN LEFT INTO FATIMA BAYAT DRIVE AND TURN RIGHT INTO R24 TO KRUGERSDORP. TURN LEFT INTO N4 TO THE EASTERN DIRECTION. OFFRAMP TO R512 THEN TURN RIGHT INTO 566. TURN LEFT INTO HOSPITAL ROAD THEN RIGHT INTO M17 TO MABOPANE STATION TAXI RANK.

- 7.1.1.6. Dairy Mall (Bosmam Str) (Origin), RANDFONTEIN MAIN TAXI RANK (Destination) -GPTSH(PMPTA)2702(1000L01001G510141960)FROM DAIRY MALL CENTRE INTO BOSMAN ST TURN LEFT INTO JACOB MARE ST LEFT AGAIN INTO SCHUBART (R101). IT WILL AUTOMATICALLY TURN INTO BEN SCHOEMAN HIGHWAY (R28), OFF RAMP INTO N14 TO THE WEST. INTO R28 PAARDEKRAAL DR. TURN LEFT INTO VOORTREKKER RD THEN RIGHT INTO FREDERICK COOPER DR, PROCEED INTO CHAMDOR RD THEN RIGHT INTO ERASMUS ST & INTO LEOPARDVLEI TAXI RANK TO OFFLOAD. BACK ON THE SAME ROUTE INTO R28 PAARDEKRAAL DR. PROCEED INTO MARKET ST & TURN RIGHT INTO KRUGERSDORP TAXI RANK TO OFFLOAD. BACK ON MARKET ST TURN RIGHT INTOMAIN REEF RD. TURN RIGHT INTO CEMETERY ROAD THEN TURN LEFT INTO RAILWAY ST RIGHT INTO 6TH ST THEN RIGHT INTO STATION ST AND TURN RIGHT INTO SUTHERLAND AVE INTO THE RANDFONTEIN TAXI RANK, RETURN BACK TO PRETORIA ON THE SAME ROUTE, ENTER THE TOWN WITH R101 POTGIETER ST. TURN RIGHT INTO BOOM ST INTO BLOED ST TURN LEFT INTO ANDRIES ST. TURN RIGHT INTO SCHEIDING ST THEN RIGHT INTO BOSMAN ST & LEFT INTO DAIRY MALL TAXI RANK.
- 7.1.1.7. BOSMAN STATION TAXI RANK (Origin), Makhado (Louis Trichardt Rural) (Destination) -GPTSH(PMPTA)2719(1001PF5209EZ10141813)FROM DAIRYMALL CENTRE TURN LEFT INTO BOSMAN STREETAND RIGHT INTO SCHOEMAN STREET, TURN LEFT INTO N1 NORTH FREE WAY AND PROCEED STRAIGHT, TURN LEFT INTO NABOOMSPRUIT, DRIVE THROUGH N1 TO MOKOPANE PREVIOUSLY CALLED POTGIETERSRUS. PASS MOKOPANE TOWN INTO POLOKWANE THROUGH N1 AND INTO GROBELAAR STREET, TURN LEFT INTO LANDROS MAREE STREET AND REJOINT N1 TO THE NORTH, PASS MATOKS INTO MAKHADO.

TURN RIGHT INTO KINGFISHER STREET ANED LEFT INTO BONGENI TAXI RANK OFFLOADAND LOAD BACK THE 177

SAME ROUTE TO TSHEWANE AND RIGHT INTO M8 STORMVOEL ROAD, LEFT INTO C.R. SWART HIGHWAY AND TURN RIGHT INTO M5 SOUTPANSBURG, PROCEED STRAIGHT INTO DR SAVAGE STREET AND RIGHT INTO BLOED STREET, TURN LEFT INTO ANDREIES STREET AND RIGHT INTO SCHEIDING STREET, TURN RIGHT INTO BOSMAN STREET ANS LEFT INTO BOSMAN TAXI RANK.

7.1.1.8. Dairy Mall (Bosmam Str) (Origin), Ellisras (Ellisras) (Destination) -

GPTSH(PMPTA)2706(1000L05201KK10141968)FROM DAIRY MALL CENTRE INTO BOSMAN ST & RIGHT INTO SCHOEMAN ST, TURN LEFT TO N1 NORTH TURN LEFT INTO R33 INTO MODIMOLLE ON POTGIETER ST & PROCEED R33 TO VAALWATER PROCEED AGAIN ON R33 TO ELLISRUS TURN RIGHT INTO R517 LEFT INTO ELLISRUS LONG DIST TAXI RANK. BACK ON THE SAME ROUTE TO PRETORIA & RIGHT INTO STORMVOEL RD (M8). LEFT INTO C.R. SWART HIGHWAY & TURN RIGHT INTO M5 SOUTPANBURG RD, PROCEED STRAIGHT INTO BLOED ST, TURN LEFT INTO ANDRIES ST & RJGHT INTO SCHEIDING ST, TURN RIGHT INTO BOSMAN ST & LEFT INTO THE DAIRY MALL CENTRE TAXI RANK. THE PURPOSE FOR DRIVING THROUGH THE STREETS IS TO OFFLOAD.

7.1.1.9. Dairy Mall (Bosmam Str) (Origin), BENONI STATION TAXI RANK (Destination) -

GPTSH(PMPTA)2704(1000L01000P110141961)FROM DAIRY MALL CENTRE INTO BOSMAN ST TURN RIGHT INTO JACOB MARE ST RIGHT INTO ANDRIES ST TURN RIGHT INTO VAN BOESHOTENST AVE, PROCEED INTO R21 JAN SMUTS HIGHWAY. OFF RAMP INTO R25 THEN HIGH RD, GREAT NORTH RD BUNYANE ST, ST HARPUR AVE, LIVERPOOL ST LUTTON RD, INTO BENONI TAXI RANK. BACK TO PTA ON THE SAME ROUTE INTO V/D WALT ST INTO BLOED ST TURN LEFT INTO ANDRIES ST. TURN RIGHT INTO SCHEIDING ST THEN RIGHT INTO BOSMAN ST & LEFT INTO DAIRY MALL TAXI RANK.

7.1.1.1 Dairy Mall (Bosmam Str) (Origin), Vryburg (Vryburg) (Destination) -

GPTSH(PMPTA)2708(1000L062015Y10141969)START AT DAIRY MALL CENTRE SITUATED ON C/O BOSMAN STREET AND JACOB MARE STREET. DRIVE INTO BOSMAN STREET TURN LEFT INTO JACOB MARE STREET THEN TURN LEFT AGAIN INTO R101 SCHUBART STREET. IT WILL AUTOMATICALLY TURN INTO R28 – BEN SCHOEMAN HIGHWAY OFFRAMP TO JOIN N14 TO THE EASTERN DIRECTION TILL YOU TURN RIGHT ON N14 TO VENTERSDORPL PASS THE FOLLOWING TOWNS ON THE SAME ROUTE: COLIGNY, BESIESVLEI, SANNIESHOF, AND DELAREYVILLE. STILL ON THE SAME ROUTE UNTIL YOU REACH A T-JUNCTION TURN RIGHT INTO R34 INTO VRYBURG. TURN LEFT INTO MOLOPE ROAD THEN RIGHT INTO THE TAXI RANK. PASSENGERS MAY BE OFFLOADED ONT ROUTE AND NO PASSENGERS MAY BE LOADED ON THE ROUTE. LOAD AND RETURN ON THE SAME ROUTE BACK TO PRETORIA, ENTER THE TOWN WITH R101- POTGIETER STREET. TURN RIGHT ON BOOM STREET TO THE EAST, TURN RIGHT INTO BLOED STREET. DRIVE INTO THE RANK TO OFF-LOAD AND BACK INTO BLOED STREET TURN LEFT INTO ANDRIES STREET. TURN RIGHT INTO SCHEIDING STREET THEN TURN RIGHT INTO JACOB MARE STREET. BOSMAN STREET AND LEFT INTO THE RANK.

ALTERNATIVE ROUTE TO VRYBURG

START AT DAIRY MALL CENTRE SITUATED ON THE C/O BOSMAN STREET AND JACOB MARE STREET. DRIVE INTO BOSMAN STREET TURN LEFT ON R104-CHURCH STREET TO THE EAST. PROCEED STRAIGHT ON THE SAME ROUTE INTO R27. TURN LEFT INTO R560. TURN LEFT ON R24 INTO MAGALIES TURN RIGHT INTO P47-2 TO DERBY AND PROCEED STRAIGHT THROUGH P47-2 TO KOSTER. TURN LEFT INTO R52 TO LITCHENBURG. TURN LEFT INTO R505 AND RIGHT BACK TO R52 PROCEED TO BESIESVLEI. TURN RIGHT INTO N14 PASSING THE SANNIESHOF & DELAREYVILLE ON THAT ROUTE. STILL ON THE SAME ROUTE UNTIL YOU REACH A T-JUNCTION TURN RIGHT INTO R34 INTO VRYBURG. TURN LEFT INTO MOLOPE ROAD THEN RIGHT INTO THE TAXI RANK. LOAD AND RETURN ON THE SAME ROUTE BACK TO PRETORIA, ENTER THE TOWN WITH R104 – CHURCH STREET TURN LEFT INTO DF MALAN DRIVE. TURN RIGHT ON BOOM STREET TO THE EAST, TURN RIGHT INTO BLOED STREET. DRIVE INTO THE RANK TO OFF-LOAD AND BACK INTO BLOED STREET TURN LEFT INTO ANDRIES STREET. TURN RIGHT MOR STREET TURN RIGHT BOSMAN STREET AND LEFT INTO THE RANK.

7.1.1.1 Dairy Mall (Bosmam Str) (Origin), Fetakgomo Rural (Destination) -

GPTSH(PMPTA)2709(1000L051005L10141971)BOSMAN (DAIRY MALL TAXI RANK) APPEL/GA-NKOANA FROM DAIRY MALL CENTRE INTO BOSMAN ST & RIGHT INTO SCHOEMAN ST, TURN LEFT TO N1 NORTH RIGHT TO ZAMBEZI DR LEFT TO MOLOTO RD (R573) PASS MOLOTO ,KWA-MHLANGA, KWAGGAFONTEIN,SIYABUSWA. PROCEED STRAIGHT THROUGH MARBLE HALL PROCEED INTO 1ST ST TURN RIGHT FICUSS ST PROCEED STRAIGHT ON THE GRAVEL ROAD TO APEL (GA-NKOANA) VILLAGE TAXI RANK. BACK ON THE SAME ROUTE TO PRETORIA & RIGHT INTO STORMVOEL RD (M8). LEFT INTO C.R. SWART HIGHWAY & TURN RIGHT INTO M5 SOUTPANBURG RD, PROCEED STRAIGHT INTO BLOED ST, TURN LEFT INTO ANDRIES ST & RJGHT INTO SCHEIDING ST, TURN RIGHT INTO BOSMAN ST & LEFT INTO THE DAIRY MALL CENTRE TAXI RANK. THE PURPOSE FOR DRIVING THROUGH THE STREETS IS TO OFFLOAD.

7.1.1.1 Dairy Mall (Bosmam Str) (Origin), Tzaneen (Tzaneen) (Destination) -GPTSH(PMPTA)2711(1000L05208Q010141973)FROM DAIRY MALL CENTRE TURN LEFT INTO BOSMAN STREET AND RIGHT INTO SCHOEMAN STREET, TURN LEFT INTO N1 TO MOKOPANE (POTGIETERSRUS), PASS MAKOPANE TOWN INTO POLOKWANE THROUHG N1, PROCEED INTO GROBLER STREET, PROCEED INTO R71,

PROCEED INTO BOYNE, OFF LOAD AND PROCEED TO HANNEBURG OFFLOAD AND PROCEED INTO MAKGOBASKLOOF, PROCEEED STRAIGHT THROUGH R71 TO TZANEEN AND TURN LEFT INTO AGATTA STREET, TURN RIHGT INTO CLAUDE WEATLEY STREET, TURN RIHGT INTO PICK N' PAY PUSELA TAXI RANK, OFF LOAD AND RETURN BACK THE SAME UNTIL TURN RIHGT INTO M8 STORMVOEL ROAD PRETORIA, TURN LEFT INTO CR SWART HIGH WAY AND TURN RIHGT INTO M5 SOUTPANSBURG, PROCEED STRAIHGT INTO DR. SAVAGE STREET AND RIGHT INTO BLOED STREET, TURN LEFT INTO ANDRIES STREET AND TURN RIGHT INTO SCHEIDING STREET, TURN RIGHT INTO BOSMAN AND LEFT INTO BOSMAN TAXI RANK

ALTERNATIVE ROUTE

FROM DAIRY MALL CENTER TURN LEFT INTO BOSMAN STREET AND RIGHT INTO SCHOEMAN STREET, TURN LEFT INTO N1 NORTH FREE WAY AND PROCEED STRAIGHT, TURN LEFT INTO NABOOMSPRUIT, DRIVE THROUGH N1 TO MOKOPANE PREVIOUSLY CALLED POTGIETERSRUS. PASS MOKOPANE TOWN INTO POLOKWANE THROUGH N1 AND INTO GLOBERLAAR STREET, PROCEED STRAIGHT INTO R56, PROCEED STRAIGHT AND DROP OFF AT GA-SEKGOPO VILLAGE, PROCEED STRAIGHT INTO MOEKETSI VILLAGE, PROCEED STRAIGHT AND DROP OFF AT GA-SEKGOPO VILLAGE, PROCEED STRAIGHT INTO MOEKETSI VILLAGE, PROCEED STRAIGHT AND TURN LEFT INTO MODJADJI'S KRILL ROUTE, PROCEED AND TURN LEFT INTO GAKGAPANE VILLAGE, DROP OFF, RETURN TO MODJADJI'S KRIAL ROUTE AND PROCEED TO TURN LEFT INTO S26, PROCEED SOUTH WARDS INTO MODJADJI'S KLOOF, PROCEED STRAIGHT AND TURN LEFT INTO DANNIE JOUBERT STREET IN TZANEEN, TURN LEFT INTO AGATHA STREET PROCEED NORTHWARDS, AND TURN RIGHT INTO CLAUDE WHEATLEY STREET, AND TURN NITO PICK N PAY PUSELA TAXI RANK, OFF LOAD AND RETURN BACK THE SAME ROUTE TO PRETORIA AND TURN RIGHT INTO M8 STORMVOEL ROAD, LEFT INTO C.R SWART HIGH WAY AND TURN RIGHT INTO MS SOUTPANSBURG, PROCEED STRAIGHT INTO DR. SAVAGE STREET AND RIGHT INTO BOSMAN STREET, TURN LEFT INTO BOSMAN TAXI RANK. THE PURPOSE OF DRIVING THROUGH THE ABOVE

7.1.1.1 Dairy Mall (Bosmam Str) (Origin), Kimberley Taxi Rank (Destination) -GPTSH(PMPTA)2710(1000L090011V10141972)FROM DAIRY MALL CENTRE INTO BOSMAN ST TURN LEFT INTO JACOB MARE ST LEFT AGAIN INTO SCHUBART (R101). IT WILL AUTOMATICALLY TURN INTO BEN SCHOEMAN HIGHWAY (R28), OFF RAMP INTO N14 TO THE WEST. INTO R28 PAARDEKRAAL DR. THEN TURN RIGHT INTO MAIN REEF ROAD TTHROUGH RANDFONTEIN TURN RIGHT INTO N12 PASSING THROUGH POTCHESTROOM,KLERKSDORP, WOLMARANSSTAD,BLOEMHOF,CHRISTIANA, WARRENTON INTO KIMBERLY USING THE EASIEST STREETS TO THE LONG DISTANCE TAXI RANK. BACK ON THE SAME ROUTE TO PRETORIA.

7.1.1.1 Dairy Mall (Bosmam Str) (Origin), Lebowakgomo (Lepelle-Nkumpi Rural) (Destination) -GPTSH(PMPTA)2713(1000L052097V10141976)FROM DAIRY MALL CENTRE INTO BOSMAN ST TURN RIGHT INTO SCHOEMAN ST, TURN LEFT INTO N1 NORTH & PROCEED STRAIGHT TURN RIGHT R55 TO CONDRINGTON PASSING SETTLERS, TUINPLAAS, ROEDTAN, OFFLOAD ZEBIDIELA TAXI RANK. PROCEED TO LEBOWAKGOMO[ZONE F] TAXI RANK OFFLOAD & PROCEED TO[ZONEO A] TAXI RANK. BACK ON THE SAME ROUTE TO PRETORIA & RIGHT INTO STORMVOEL RD (M8). LEFT INTO C.R. SWART HIGHWAY & TURN RIGHT INTO M5 SOUTPANBURG RD, PROCEED STRAIGHTINTO BLOED ST, TURN LEFT INTO ANDRIES ST & RJGHT INTO SCHEIDING ST, TURN RIGHT INTO BOSMAN ST & LEFT INTO THE DAIRY MALL CENTRE TAXI RANK. THE PURPOSE FOR DRIVING THROUGH THE STREETS IS TO OFFLOAD.

7.1.1.1 Dairy Mall (Bosmam Str) (Origin), Bushbuckridge (Bushbuckridge Rural) (Destination) -GPTSH(PMPTA)2712(1000L0820AMP10141974)FROM DAIRY MALL CENTRE TURN LEFT INTO BOSMAN STREET AND RIGHT INTO SCHOEMAN STREET, PROCEED STRAIGHT AND PASS THE FOLLOWING TOWNS BROKONSPRUIT, WITBANK, MIDDLEBURG, BELFAST, WATERVAL BOVEN, INTO NELSPRUIT THROUGH N4 AND TURN LEFT INTO GENERAL DAN PIENAAR(R40) AND TURN RIGHT INTO ANDREW STREET AND INTO HERSHAL STREET AND PROCEED INTO ANDREW STREET AND RIGHT INTO GENERAL DAN PIENAAR (R40) INTO WHITE RIVER PROCEED INTO KRUGER PARK STREET AND TURN RIGHT INTO THEO KLEINHANS STREET AND RIGHT INTO THE TAXI RANK. OFFLOAD AND BACK TO THEO KLEINHANS STREET (R538) PROCEED STRAIGHT INTO HAZYVIEW AND THE ROAD TURNS TO R40 AND PROCEED STRAIGHT WITH R40 PASS MARITI ON THE SAME ROUTE INTO BUSHBUCKRIDGE ON THAT ROUTE AND TURN LEFT INTO MAHIA TAXI RANK. PROCEED THROUGH R40 TO ACKON HOEK OFFLOAD AND LOAD BACK.

FROM BUSHBUCKRIDGE

INTO R40 VIA THE SAME ROUTE INTO WHITE RIVER TIL MIDDLEBURG TURN RIGHT TO FONTEIN ROAD. TURN LEFT INTO R555 AND OFFLOAD. TURN LEFT INTO KERK STREET AND PROCEED ON MIDDLEBURG ROAD R555 THEN INTO VOORTREKKER ROAD TURN RIGHT INTO MAIN STREET TURN RIGHT INTO EADIE STREET INTO THE TAXI RANK. BACK ON EADIE STREET AND PROCEED ON R555 INTO N4 TO THE WEST OF PRETORIA. OFFRAM ON R25 TO THE RIGHT. TURN LEFT INTO R104 –CHRUCH STREET AND OFFLOAD INSIDE THE TAXI RANK. PROCEED WITH R104 (CHURCH STREET) THEN TURN LEFT TO N4 INTO PRETORIUS STREET. TURN RIGHT INTO VAN DER WALT STREET OFFLOAD ON THE CORNER OF BLOED STREET AND TURN LEFT INTO BLOED STREET. TURN LEFT INTO STREET AND THEN TURN RIGHT INTO BOOM STREET RIGHT INTO SCHUBART STREET AND LEFT INTO JACOB MARE, RIGHT INTO DAIRY MALL TAXI RANK.

ALTERNATIVE ROUTE

FROM BUSHBUCKRIDGE ON R533 AND INTO GRASKOP AND ROCKY RAPID STREET OUT ON R533. TURN LEFT INTO R36 LYDENBURG WITH VILJOEN STREET BACK INTO R36 LYDENBURG WITH VILJOEN STREET BACK INTO R36 LYDENBURG WITH VILJOEN STREET BACK INTO R36 TURN RIGHT R540 TO DULLSTROOM AND ON THE SAME ROUTE TO BELFAST IN VOORTREKKER STREET AND TURN LEFT INTO VERMOOTER STREET (R33) AND RIGHT INTO N4.

7.1.1.1 Dairy Mall (Bosmam Str) (Origin), GERMISTON STATION MAIN TAXI RANK (Destination) -

GPTSH(PMPTA)2703(1000L01001N310141980)FROM DAIRY MALL CENTRE INTO BOSMAN ST TURN LEFT INTO JACOB MARE ST LEFT AGAIN INTO SCHUBART (R101). IT WILL AUTOMATICALLY TURN INTO BEN SCHOEMAN HIGHWAY (R28), OFF RAMP INTO N3 & OFFRAMP TO M2. TURN RIGHT INTO REFINERY RD TURN LEFT INTO JACK ST & WILL PROCEED INTO PARK AVE & TURN RIGHT INTO RAILWAY ST & LEFT INTO GERMISTON TAXI RANK. RETURN BACK TO PRETORIA. INTO 1ST AVE TURN RIGHT INTO LELLPOIDT ST TURN LEFT INTO PARK PROCEED INTO JACK ST INTO M2 THEN INTO N3 NORTH. JOIN N1 NORHT INTO R28(BEN SCHOEMAN HIGHWAY) INTO R101 POTGIETER ST,

TURN RIGHT INTO BOOM ST INTO BLOED ST TURN LEFT INTO ANDRIES ST. TURN RIGHT INTO SCHEIDING ST THEN RIGHT INTO BOSMAN ST & LEFT INTO DAIRY MALL TAXI RANK.

7.1.1.1 Dairy Mall (Bosmam Str) (Origin), Giyani Taxi Rank (Destination) -

GPTSH(PMPTA)2715(1000L05001EP10141977)FROM DAIRY MALL CENTRE TURN INTO BOSMAN STREET & RIGHT INTO SCHOEMAN STREET, TURN LEFT INTO N1 NORTH FREEWAY & PRCEED STRAIGHT, TURN LEFT INTO NABOOMSPRUIT, DRIVE THROUGH N1 TO MOKOPANE (POTGIETERSRUS). PASS MOKOPANE TOWN TO POLOKWANE ON N1 STILL. INTO GROBELAAR STREET, TURN LEFT INTO R81 PROCEED STRAIGHT INTO THABAMOOPO, TURN RIGHT TO R36 & LEFT TO R81. STRAIGHT TO GIYANI TOWN TURN RIGHT INTO MAIN STREET RIGHT INTO THE GIYANI TAXI RANK. BACK ON THE SAME ROUTE TO PRETORIA & RIGHT INTO STORMVOEL RD (M8). LEFT INTO C.R. SWART HIGHWAY & TURN RIGHT INTO M5 SOUTPANBURG RD, PROCEED STRAIGHTINTO BLOED ST, TURN LEFT INTO ANDRIES ST & RJGHT INTO SCHEIDING ST, TURN RIGHT INTO BLOED ST, TURN LEFT INTO ANDRIES ST & RJGHT INTO SCHEIDING ST, TURN RIGHT INTO BOSMAN ST & LEFT INTO THE DAIRY MALL CENTRE TAXI RANK. THE PURPOSE FOR DRIVING THROUGH THE STREETS IS TO OFFLOAD.

7.1.1.1 Dairy Mall (Bosmam Str) (Origin), Ladybrand (Ladybrand) (Destination) -

GPTSH(PMPTA)2716(1000L072012T10141978)BOSMAN (DAIRY MALL TAXI RANK)- FICKSBURG START AT DAIRY MALL CENTRE SITUATED ON C/O BOSMAN STREET AND JACOB MARE STREET. DRIVE INTO BOSMAN STREET TURN LEFT INTO JACOB MARE STREET THEN TURN LEFT AGAIN INTO R101 0 SCHUBART STREET. IT WILL AUTOMATICALLY TURN INTO R28 – BEN SCHOEMAN HIGHWAY TURN LEFT INTO N3 AND TURN RIGHT INTO N12 AND TURN LEFT INTO R59 PROCEED STRAIGHT PASS VEREENIGING AND TURN LEFT INTO R716, TURN RIGHT INTO R82, THEN LEFT INTO R57 PASS HEILBRON TO PIETERSTEIN AND RIGHT INTO R707 PASS LENDLEY AND ARLINGTON INTO N5 AND RIGHT INTO R70 TO ROSENDAAL TAOWN RIGHT INTO R26 AND TURN LEFT INTO R57 PASS HEILBRON TO PIETERSTEIN AND RIGHT INTO R707 PASS LENDLEY AND ARLINGTON INTO N5 AND RIGHT INTO R70 TO ROSENDAAL TAOWN RIGHT INTO R26 AND TURN LEFT INTO FILDE STREET AND LEFT INTO FICKSBURG TAXI RANK. OFFLOAD AND LOADBACK ON THE SAME ROUTE BACK TO PRETORIA, ENTER THE TOWN WITH R101 – POTGIETER STREET. TURN RIGHT INTO BOOM STREET TURN LEFT INTO ANDRIES STREET. DRIVE INTO THE RANK TO OFFLOAD AND BACK INTO BLOED STREET TURN LEFT INTO ANDRIES STREET. TURN RIGHT INTO SCHEDING STREET THEN TURN RIGHT INTO AND LEFT INTO THE TAXI RANK.

ALTERNATIVE ROUTE

FROM PETURS STEYN PROCEED ON R57 REITZ AND TURN RIGHT INTO R26 TO BETHLEHAEM THEN PROCEED THROUGH KLOOF ROAD TO R26 INTO FOURIESBURG. PASS FOURISBURG THROUGH R26 TO FICKSBURG. ALTERNATIVE:

START AT DAIRY MALL CENTER SITUATED ON BOSMAN STREET AND JACOB MARE STREET. DRIVE INTO BOSMAN STREET TURN LEFT INTO JACOB MARE STREET AND TURN LEFT AGAIN INTO R101 SCHUBART STREET.

IT WILL AUTOMATICALLY TURN INTO R28-BEN SCHOEMAN HIGH WAY THEN TURN LEFT INTO N3 AND TURN RIGHT INTO N12 AND TURN LEFT INTO R59 PROCEED STRAIGHT AND PASS VEREENIGING AND TURN LEFT INTO R716, TURN RIGHT INTO R82, THEN LEFT INTO R57 PASS HEILBRON TO PIETER STEIN AND RIGHT INTO R707 PASS LENDLEY AND ARLINGTON INTO N5 AND RIGHT INTO R70 TO ROSENDAAL TOWN AND TURN RIGHT INTO R26 AND TURN LEFT INTO EINDE STREET AND LEFT INTO FICKSBURG TAXI RANK. OFF LOAD AND LOAD BACK ON THE SAME ROUTE BACK TO PRETORIA, ENTER THE TOWN WITH THE R101 POTGIETER STREET. TURN RIGHT ON BOOM STREET TO THE EAST, TURN RIGHT INTO BLOED STREET.

DRIVE INTO THE RANK TO OFF LOAD AND BACK TO BLOED STREET TURN LEFT INTO ANDRIES STREET. TURN RIGHT INTO SCHEINDING STREET THEN TURN RIGHT INTO BOSMAN STREET AND LEFT INTO THE RANK.

ALTERNATIVE:

FROM PETRUS STEYN PROCEED ONR57 REITZ AND TURN RIGHT INTO R26 TO BETHLEHEM THEN PROCEED THROUGH KLOOF ROAD TO R26 INTO FOURIESBURG. PASS FOURIESBURG THROUGH R26 TO FICKSBURG.

- 1) AOGPGP0120855 2) EL MAHLANGU 7803095342085
 - 6
- 4) not available New OL

3) 1789 MAMELODI GARDENS, MAMELODI, TSHWANE, 0122 BLOEDFONTEIN TAXI ASSOCIATION
5) 1 x 15 (Seating)
Gazette Number: GPGTSHW816 (13 Dec 2016)

- 6)
- 7.1.) Proposed List of Routes

7.1.1.) Minibus taxi-type service

7.1.1.1. BELLE OMBRE MAIN TAXI RANK (Origin), Makometsane/Rhenosterkop (Dr J S Moroka Rural) (Destination) -GPTSH(BTA)0502(1001R98201MG10128311)FROM BELLE OMBRE MAIN TAXI RANK, LOAD, TURN LEFT INTO SOUTPAN ROAD, PROCEED AND ENTER THE TRAFFIC CIRCLE, TURN LEFT INTO EASTTLANE ROAD, PROCEED AND TURN LEFT INTO BAVIANSPOORT ROAD, PROCEED INTO MOLOTO ROAD, PROCEED TO MHLANGA, TURN LEFT INTO R115 BATALION ROAD, PROCEED AND PASS KLIPFONTEIN, DROP OFF AND LOAD, PROCEED TO KAMERPOORT, OFFLOAD AND LOAD, PROCEED TO DIGWALE PROCEED AND PASS DIBANGENI, PROCEED TO MAKOMETSANE DROP OFF AND LOAD, PROCEED TO BLOEDFONTEIN MAIN TAXI RANK. OFFLOAD AND LOAD.

RETURN ON THE SAME ROUTE.

7.1.1.2. DENNEBOOM STATION MAIN TAXI RANK (Origin), Makometsane/Rhenosterkop (Dr J S Moroka Rural) (Destination) -GPTSH(BTA)0501(1001MY8201MG10128310)FROM DENNEBOOM MAIN TAXI RANK, LOAD, TURN RIGHT INTO TSAMAYA ROAD, PROCEED INTO BABIANSPOORT ROAD, PASS CULLINAN ROAD, PROCEED AND ENTER R573, PROCEED INTO WAGENDRIFT, TURN RIGHT AT THE T-JUNCTIOIN, PROCEED AND TURN RIGHT INTO MOLOTO ROAD, PROCEED TO KWAMHLANGA, TURN LEFT INTO R115 BATALION ROAD, PROCEED AND PASS KLIPFONTEIN, DROP OFF AND LOAD, PROCEED TO KAMERPOORT, OFFLOAD AND LOAD, PROCEED TO DIGWALE PROCEED AND PASS DIBANGENI, PROCEED TO MAKOMETSANE DROP OFF AND LOAD, PROCEED TO BLOEDFONTEIN TAXI RANK, OFFLOAD AND LOAD.

RETURN ON THE SAME ROUTE.

1) AOGPGP0120855 2) EL MAHLANGU 7803095342085	3) 1789 MAMELODI GARDENS, MAMELODI, TSHWANE,
9	0122 BLOEDFONTEIN TAXI ASSOCIATION
4) not available New OL6)	5) 1 x 15 (Seating) Gazette Number: GPGTSHW816 (13 Dec 2016)

- 7.1.) Proposed List of Routes
- 7.1.1.) Minibus taxi-type service
- 7.1.1.1. BELLE OMBRE MAIN TAXI RANK (Origin), Makometsane/Rhenosterkop (Dr J S Moroka Rural) (Destination) -GPTSH(BTA)0502(1001R98201MG10128311)FROM BELLE OMBRE MAIN TAXI RANK, LOAD, TURN LEFT INTO SOUTPAN ROAD, PROCEED AND ENTER THE TRAFFIC CIRCLE, TURN LEFT INTO EASTTLANE ROAD, PROCEED AND TURN LEFT INTO BAVIANSPOORT ROAD, PROCEED INTO MOLOTO ROAD, PROCEED TO MHLANGA, TURN LEFT INTO R115 BATALION ROAD, PROCEED AND PASS KLIPFONTEIN, DROP OFF AND LOAD, PROCEED TO KAMERPOORT, OFFLOAD AND LOAD, PROCEED TO DIGWALE PROCEED AND PASS DIBANGENI, PROCEED TO MAKOMETSANE DROP OFF AND LOAD, PROCEED TO BLOEDFONTEIN MAIN TAXI RANK. OFFLOAD AND LOAD.

RETURN ON THE SAME ROUTE.

7.1.1.2. DENNEBOOM STATION MAIN TAXI RANK (Origin), Makometsane/Rhenosterkop (Dr J S Moroka Rural) (Destination) -GPTSH(BTA)0501(1001MY8201MG10128310)FROM DENNEBOOM MAIN TAXI RANK, LOAD, TURN RIGHT INTO TSAMAYA ROAD, PROCEED INTO BABIANSPOORT ROAD, PASS CULLINAN ROAD, PROCEED AND ENTER R573, PROCEED INTO WAGENDRIFT, TURN RIGHT AT THE T-JUNCTIOIN, PROCEED AND TURN RIGHT INTO MOLOTO ROAD, PROCEED TO KWAMHLANGA, TURN LEFT INTO R115 BATALION ROAD, PROCEED AND PASS KLIPFONTEIN, DROP OFF AND LOAD, PROCEED TO KAMERPOORT, OFFLOAD AND LOAD, PROCEED TO DIGWALE PROCEED AND PASS DIBANGENI, PROCEED TO MAKOMETSANE DROP OFF AND LOAD, PROCEED TO BLOEDFONTEIN TAXI RANK, OFFLOAD AND LOAD.

RETURN ON THE SAME ROUTE.

1) AOGPGP0120858 2) S.E MOKOENA 8901215527087	3)
8	

628 LENLO CERSCENT, SOSHANGUVE, TSHWANE, 1852 Soshanguve Taxi Owners Association 5) 1 x 15 (Seating) Gazette Number: GPGTSHW816 (13 Dec 2016)

4) not available New OL

6)

7.1.) Proposed List of Routes

7.1.1.) Minibus taxi-type service

7.1.1.1. SOSHANGUVE TRANSFER TEMPORARY TAXI RANK (Origin), WINTERVELD CHECKERS SHOPPING CENTRE (Destination) - GPTSHSOTOA3602(10010M12056F00052053)FROM SOSHANGUVE TRANSFER TEMPORARY TAXI RANK, LOAD, PROCEED STRAIGHT INTO COMMISSIONER STREET, OFFLOAD AND LOAD, PROCEED TO WALTER, OFFLOAD AND LOAD, PROCEED ALONG BLOCK E AND LEWATE POLICE STATION, OFFLOAD AND LOAD, PROCEED TO MAGATOE, OFFLOAD AND LOAD, PROCEED INTO CHECKERS SHOPPING CENTRE, OFFLOAD AND LOAD.

RETURN BACK USING THE SAME ROUTE.

7.1.1.2. SOSHANGUVE RIETGAT MAIN TAXI RANK (Origin), PRETORIA BLOED STREET MAIN TAXI RANK (Destination) -GPTSHSOTOA3601A2(1000MW1001MX00051948)ALTERNATIVE ROUTE A2: FROM SOSHANGUVE RIETGAT MAIN TAXI RANK, LOAD, TURN RIGHT INTO BUITEKANT STREET, PROCEED AND PASS COMMISSIONER STREET, PROCEED ALONG SIDE BLOCK M, OFFLOAD AND LOAD, TURN RIGHT INTO RUTH FIRST, OFFLOAD AND LOAD, TURN LEFT INTO M17 CENTRAL HOUSE ROAD, OFF LOAD AND LOAD, PROCEEDAND TURN LEFT INTO M20 BETWEEN EXT.8 AND 3, PROCEED AND TURN RIGHT INTO M20, BETWEEN EXT.4,5, AND 9, PROCEED STRAIGHT INTO ROSSLYN, PASS R566 INTO DOREEN STREET, OFFLOAD AND LOAD, TURN LEFT INTO FIRST ROAD, TURN RIGHT INTO HENDRICH STREET, PROCEED AND ENTER WONERPARK SHOPPING COMPLEX, OFFLOAD AND LOAD, TURN LEFT INTO HENDRICH STREET, PROCEED AND TURN LEFT INTO R513, PROCEED STRAIGHT INTO PRETORIA NORTH, OFFLOAD AND LOAD, TURN LEFT DAN DE WIT NEL, OFFLOAD AND LOAD, TURN RIGHT INTO GERT MARITZ STREET, LOAD AND OFFLOAD, TURN LEFT INTO EMILY HOPHOUSE STREET, TURN RIGHT PRETORIA NORTH SHOPRITE CHECKERS TEMPORARY ALLOCATED TAXI RANK, OFFLOAD AND LOAD, TURN LEFT INTO FERT MARITZ STREET, TURN RIGHT INTO KOOS DE LA REY STREET, OFFLOAD AND LOAD, TURN LEFT INTO RACHEL DE BEER, PROCEED STRAIGHT INTO WONDERBOOM INFORMAL TAXI RANK, DROP OFF AND LOAD, PROCEED INTO PAUL KRUGER STREET, TURN LEFT INTO BOOM STREET. OFFLOAD ONLY, TURN RIGHT INTO ADRIES STREET. OFFLOAD ONLY, LEFT INTO VERMUELEN, OFFFLOAD ONLY, TURN LEFT INTO VAN DER WALT STREET, OFFLOAD ONLY, TURN RIGHT INTO BOOM STREET, OFFLOAD ONLY, TURN RIGHT INTO BLOED STREET, PROCEED AND TURN RIGHT INTO BLOED STREET TAXI RANK, OFFLOAD AND LOAD,

RETURN ROUTE:

FROM BLOED STREET MAIN TAXI RANK, LOAD, TURN RIGHT INTO BLOED STREET, TURN RIGHT INTO PAUL KRUGER STREET, PROCEED ON SAME ROUTE AS TAKEN WHEN COMING, UP UNTIL SOSHANGUVE REITGAT MAIN TAXI RANK.

7.1.1.3. SOSHANGUVE RIETGAT MAIN TAXI RANK (Origin), PRETORIA BLOED STREET MAIN TAXI RANK (Destination) -GPTSHSOTOA3601A3(1000MW1001MX00051947)ALTERNATIVE ROUTE: A3 FROM SOSHANGUVE RIETGAT MAIN TAXI RANK, LOAD, TURN RIGHT INTO BUITEKANT STREET, PROCEED AND PASS COMMISSIONER STREET, TURN RIGHT INTO RUTH FIRST STREET, OFFLOAD AND LOAD, TURN LEFT INTO M17, OFFLOAD AND LOAD, PROCEED AND TURN LEFT INTO M20, PROCEED TO BLOCK XX, LOAD AND OFFLOAD, AND TURN LEFT INTO R80, PROCEED AND TURN LEFT INTO BREMMER STREET, OFFLOAD ONLY, TURN LEFT INTO WILHELEM STREET, OFFLOAD ONLY, TURN LEFT INTO CLEREMONT STREET, OFFLOAD ONLY, TURN RIGHT INTO MOET STREET, OFFLOAD, TURN RIGHT INTO D.F MALAN STREET, OFFLOAD, TURN LEFT INTO BOOM STREET, OFFLOAD AND LOAD, PROCEED AND TURN RIGHT INTO BLOE STREET, PROCEED AND TURN RIGHT INTO BLOED STREET MAIN TAXI RANK, OFFLOAD AND LOAD.

RETURN ROUTE: FORM PRETORIA BLOED STREET MAIN TAXI RANK, LOAD, TURN RIGHT INTO BLOED STREET, TURN RIGHT INTO D.F MALAN STREET, PROCEED ON THE SOME ROUTE AS TAKEN WHEN COMING, UP UNTIL SOSHANGUVE REITGAT MAIN TAXI RANK,

- 7.1.1.4. SOSHANGUVE RIETGAT MAIN TAXI RANK (Origin), ALL LOCAL OPERATIONS (Destination) -GPTSH(SOTOA)3608(1001OK1001UN00055571) FROM ALL SECTIONS OF SOSHNGUVE i.e. BLOCKS AA, BB, CC, DD, FF, GG, HH, JJ, KK, MM, NN, SS, TT, XX, UU, YY, WW, F, G, L, M, N, P, R, S, T, U, V, W, X, Y AND EXTENSIONS 1 - 13 AND ALL FUTURE EXTENSIONS AND RETURN.
- 7.1.1.5. SOSHANGUVE RIETGAT MAIN TAXI RANK (Origin), WONDERPARK SHOPPING COMPLEX TAXI RANK (Destination) - GPTSH(SOTOA)3607.A1(1001OK1001UM00055570)FROM SOSHANGUVE RIETGAT MAIN TAXI RANK, LOAD,

TURN RIGHT INTO BUITEKANT STREET, PROCEED AND PASS COMMISSIONER STREET, PROCEED ALONG SIDE BLOCK M, OFFLOAD AND LOAD, PROCEED STAIGHT BETWENN BLOCK UU AND WW, OFFLOAD AND LOAD. TURN LEFT INTO M20, TURN RIGHT INTO BLOCK XX, PROCEED INTO BLOCK XX INFORMAL TAXI RANK, LOAD AND OFFLOAD, PROCEED AND TURN LEFT INTO M20, TURN LEFT INTO M20, BETWEEN EXT.4,5, AND 9, PROCEED STRAIGHT INTO TURN RIGHT INTO PIET PRETORIUS STREET, TURN RIGHT INTO ROSSLYN TAXI RANK, LOAD AND OFFLOAD, PROCEED AND TURN RIGHT INTO PIET PRETORIUS STREET, TURN RIGHT INTO ROSSLYN TAXI RANK, LOAD AND OFFLOAD, PROCEED AND TURN RIGHT INTO PIET PRETORIUS STREET, TURN LEFT INTO ROSSLYN TAXI RANK, LOAD AND OFFLOAD, PROCEED AND TURN RIGHT INTO PIET PRETORIUS STREET, TURN LEFT INTO ROSSLYN TAXI RANK, LOAD AND OFFLOAD, PROCEED AND TURN RIGHT INTO PIET PRETORIUS STREET, TURN LEFT INTO ROSSLYN TAXI RANK, LOAD AND OFFLOAD, PROCEED AND TURN RIGHT INTO PIET PRETORIUS STREET, TURN LEFT INTO ROSSLYN TAXI RANK, LOAD AND OFFLOAD, PROCEED AND TURN RIGHT INTO PIET PRETORIUS STREET, OFFLOAD AND LOAD, TURN RIGHT INTO FIRST ROAD, TURN RIGHT INTO HENDRICH STREET, PROCEED AND ENTER WONERPARK SHOPPING COMPLEX INFORMAL TAXI RANK. OFFLOAD AND LOAD.

RETURN USING SAME ROUTE

7.1.1.6. SOSHANGUVE RIETGAT MAIN TAXI RANK (Origin), PRETORIA BLOED STREET MAIN TAXI RANK (Destination) -GPTSHSOTOA3601(1000MW1001FJ00051943)FROM SOSHANGUVE RIETGART MAIN TAXI RANK, LOAD, TURN RIGHT INTO BUITEKANT STREET, PROCEED AND TURN LEFT INTO COMMISSIONER STREET, LOAD, PROCEED INTO R80, PROCEED AND WONDERPARK SHOPPING COMPLEX, PROCEED AND TURN RIGHT INTO D.F MALAN ROAD, LOAD AND OFFLOD, TURN LEFT INTO BOOM STREET, LOAD AND OFFLOAD, PROCEED AND TURN RIGHT INTO SCHUBBART STREET, LOAD AND OFFLOAD, TURN LEFT INTO VERMUELEN STREET, OFFLOAD AND LOAD, TURN LEFT INTO DU TOIT STREET, OFFLOAD AND LOAD, TURN RIGHT INTO BLOED STREET MAIN TAXI RANK. DROP OFF AND LOAD.

RETURN ROUTE

FROM PRETORIA BLOED STREET MAIN TAXI RANK, LOAD, TURN RIGHT INTO BLOED STREET, RIGHT INTO D.F. MALAN, PROCEED ON THE SAME ROUTE AS TAKEN ON FORWARD JOURNEY.

7.1.1.7. SOSHANGUVE RIETGAT MAIN TAXI RANK (Origin), GA-RANKUWA GEORGE MUKHARI HOSPITAL TAXI RANK (Destination) - GPTSHSOTOA3604(1000MW1000MP00051942)FROM SOSHANGUVE TRANSFER TAXI RANK, LOAD, TURN RIGHT INTO BUITEKANT STREET,TURN RIGHT INTO RUTH FIRST STREET, LEFT INTO M17, PROCEED STRAIGHT BETWEEN BLOCK TT AND EXT 1, PASS M20, PROCEED STRAIGHT BETWEEN EXT 8 AND 11, AND FUTURE EXT 15, OFFLOAD AND LOAD ALL THE WAY, TURN RIGHT INTO GA-RANKUWA/ GEORGE MUKHARI HOSPITAL TAXI RANK, OFFLOAD AND LOAD.

RETURN BACK THE SAME ROUTE ... UP UNTIL SOSHANGUVE RIETGAT MAIN TAXI RANK.

7.1.1.8. SOSHANGUVE RIETGAT MAIN TAXI RANK (Origin), GA-RANKUWA GEORGE MUKHARI HOSPITAL TAXI RANK (Destination) - GPTSHSOTOA3603(1000MW1000MP00051941)FROM SOSHANGUVE TRANSFER TAXI RANK, LOAD, PROCEED INTO COMMISSIONER STREET, PASS BUITEKANT STREET, PROCEED AND TURN LEFT AT WALTER'S GARAGE, LOAD AND OFFLOAD ALL THE WAY, TURN LEFT INTO LOVEDAY STREET, TURN RIGHT IN BETWEEN BLOCK C AND UX, PROCEED AND TURN LEFT INTO LUCAS MANGOPE HIGHWAY, PROCEED STRAIGHT INTO ZONE 16, PROCEED AND TURN LEFT INTO ZONE 1, TURN LEFT INTO GA-RANKUWA GEORGE MUKHARI HOSPITAL TAXI RANK, OFFLOAD AND LOAD.

RETURN BACK USING THE SAME ROUTE.....UP UNTIL SOSHANGUVE TRANSFER TEMPORARY TAXI RANK.

7.1.1.9. SOSHANGUVE RIETGAT MAIN TAXI RANK (Origin), PRETORIA BLOED STREET MAIN TAXI RANK (Destination) -GPTSHSOTOA3601A1(1000MW1001MX00051946)ALTERNATIVE ROUTE:A1 FROM MABOPANE STATION REITGART TAXI RANK, LOAD, TURN LEFT INTO BUITEKANT STREET, TURN RIGHT INTO MASHAMAITE FOURWAY STOP, PROCEED TO BLOCK BB AND FF, LOAD AND OFFLOAD, PROCEED TO BLOCK KK, LOAD AND OFFLOAD, TURN LEFT INTO SOUTPAN ROAD,LOAD AND OFFLOAD, PROCEED AND TURN RIGHT INTO SOSHANGUVE BLOCK T, LOAD AND OFFLOAD, PROCEED TO BLOCK V, LOAD AND OFFLOAD, TURN RIGHT INTO LUCAS MANGOPE HIGHWAY, TURN LEFT INTO BLOCK W AND BLOCK P, LOAD AND OFFLOAD, TURN RIGHT BETWEEN BLOCK R, LOAD AND OFFLOAD, PROCEED TO BLOCK Y AND BLOCK P, LOAD AND OFFLOAD, TURN RIGHT BETWEEN BLOCK MM AND BLOCK P, LOAD AND OFFLOAD, TURN LEFT INTO M35 (SOUTPAN ROAD), LOAD AND OFFLOAD, PROCEED AND TURN LEFT INTO R566, LOAD AND OFFLOAD, TURN RIGHT INTO LAVENDER STREET, LOAD AND OFFLOAD, TURN LEFT INTO VOORTREKKER STREET, LOAD AND OFFLOAD, TURN RIGHT INTO DOCTOR SAVAGE ROAD, OFFLOAD AND LOAD, TURN RIGHT INTO PRETORIA BLOED STREET MAIN TAXI RANK. LOAD AND OFFLOAD.

RETURN ROUTE

FROM BLOED STREET MAIN TAXI RANK. LOAD, TURN RIGHT INTO BLOED STREET, TURN RIGHT INTO VAN DER WALT STREET, TURN RIGHT INTO BOOM STREET, TURN LEFT INTO DOCTOR SAVAGE STREET, CONTINUE ON SAME ROUTE AS TAKEN WHEN COMING LOADING AND OFFLOADING FROM THIS POINT.

7.1.1.1 SOSHANGUVE RIETGAT MAIN TAXI RANK (Origin), PRETORIA BLOED STREET MAIN TAXI RANK (Destination) -GPTSHSOTOA3601A4(1000MW1001MX00051945)FROM SOSHANGUVE REIGART MAIN TAXI RANK, LOAD, TURN LEFT INTO BUITEKANT STREET, PROCEED TO BLOCK BB, OFF LOAD AND LOAD, PROCEED TO BLOCK FF, LOAD

AND OFF LOAD, PROCEED TO BLOCK NN, OFFLOAD AND LOAD, PROCEED TO BLOCK GG AND LL, OFFLOAD AND LOAD, PROCEED AND PASS MANGOPE HIGHWAY, PROCEED TO BLOCK JJ AND HH, LOAD AND OFFLOAD, PROCEED STRAIGHT BETWEEN APLA AND BLOCK HH, OFFLOAD AND LOAD, PROCEED STRAIGHT ALONGSIDE BLOCK HH AND ACA JOE, OFFLOAD AND LOAD, PROCEED TO KOPANONG POLICE STATION, OFFLOAD AND LOAD, PROCEED STRAIGHT ALONG BLOCK GG, OFFLOAD AND LOAD, PROCEED ALONG BLOCK FF, OFFLOAD AND LOAD, PROCEED ALONG BLOCK BB AND BLOCK DD, OFFLOAD AND LOAD, PROCEED STRAIGHT BETWEEN BLOCK AA AND CC, OFFLOAD AND LOAD, PROCEED TO BLOCK G AND F, OFFLOAD AND LOAD, PROCEED BETWEEN BLOCK F ND H, OFFLOAD AND LOAD, TURN LEFT INTO TOTAL GARAGE, OFF LOAD AND LOAD, TURN LEFT INTO COMMISSIONER STREET, OFFLOAD AND LOAD, PROCEED TO TRANSFER TAXI RANK , OFFLOAD AND LOAD, TURN RIGHT INTO R80, PROCEED AND PASS WONDERPARK SHOPPING COMPLEX, PROCEED AND TURN RIGHT INTO D.F MALAN ROAD, LOAD AND OFFLOD, TURN LEFT INTO BOOM STREET, LOAD AND OFFLOAD, PROCEED AND TURN RIGHT INTO SCHUBBART STREET, LOAD AND OFFLOAD, TURN LEFT INTO VERMUELEN STREET, OFFLOAD AND LOAD, PROCEED STRAIGHT AND TURN LEFT INTO BEATRICE STREET, OFFLOAD AND LOAD, TURN RIGHT INTO SOUTSPANBERG ROAD, OFFLOAD AND LOAD, PROCEED INTO DR SALVAGE ROAD,TURN RIGHT INTO BLOED STREET, PROCEED AND TURN RIGHT INTO PRETORIA BLOED STREET MAIN TAXI RANK OFF LOAD AND LOAD.

RETURN ROUTE:

FROM PRETORIA BLOED STREETMAIN TAXI RANK, LOAD, TURN RIGHT INTO BLOED STREET, PROCEED AND TURN RIGHT INTO DF MALAN DRIVE, PROCEED ON SAME ROUTE AS TAKEN WHEN COMING, UP TO RIETGAT TAXI RANK.

1) AOGPGP0120858 2) S.E MOKOENA 8901215527087	 628 LENLO CERSCENT, SOSHANGUVE, TSHWANE,
9	1852 Soshanguve Taxi Owners Association
 4) not available New OL 6) 	5) 1 x 15 (Seating) Gazette Number: GPGTSHW816 (13 Dec 2016)

7.1.) Proposed List of Routes

7.1.1.) Minibus taxi-type service

7.1.1.1. SOSHANGUVE RIETGAT MAIN TAXI RANK (Origin), PRETORIA BLOED STREET MAIN TAXI RANK (Destination) GPTSHSOTOA3601A4(1000MW1001MX00051945)FROM SOSHANGUVE REIGART MAIN TAXI RANK, LOAD, TURN LEFT INTO BUITEKANT STREET, PROCEED TO BLOCK BB, OFF LOAD AND LOAD, PROCEED TO BLOCK FF, LOAD AND OFF LOAD, PROCEED TO BLOCK NN, OFFLOAD AND LOAD, PROCEED TO BLOCK GG AND LL, OFFLOAD AND LOAD, PROCEED AND PASS MANGOPE HIGHWAY, PROCEED TO BLOCK JJ AND HH, LOAD AND OFFLOAD, PROCEED STRAIGHT BETWEEN APLA AND BLOCK HH.OFFLOAD AND LOAD. PROCEED STRAIGHT ALONGSIDE BLOCK HH AND ACA JOE, OFFLOAD AND LOAD, PROCEED TO KOPANONG POLICE STATION, OFFLOAD AND LOAD, PROCEED STRAIGHT ALONG BLOCK GG, OFFLOAD AND LOAD, PROCEED ALONG BLOCK FF, OFFLOAD AND LOAD, PROCEED ALONG BLOCK BB AND BLOCK DD, OFFLOAD AND LOAD, PROCEED STRAIGHT BETWEEN BLOCK AA AND CC, OFFLOAD AND LOAD, PROCEED TO BLOCK G AND F, OFFLOAD AND LOAD, PROCEED BETWEEN BLOCK F ND H, OFFLOAD AND LOAD, TURN LEFT INTO TOTAL GARAGE, OFF LOAD AND LOAD, TURN LEFT INTO COMMISSIONER STREET, OFFLOAD AND LOAD, PROCEED TO TRANSFER TAXI RANK, OFFLOAD AND LOAD, TURN RIGHT INTO R80, PROCEED AND PASS WONDERPARK SHOPPING COMPLEX, PROCEED AND TURN RIGHT INTO D.F MALAN ROAD, LOAD AND OFFLOD, TURN LEFT INTO BOOM STREET. LOAD AND OFFLOAD, PROCEED AND TURN RIGHT INTO SCHUBBART STREET, LOAD AND OFFLOAD, TURN LEFT INTO VERMUELEN STREET, OFFLOAD AND LOAD, PROCEED STRAIGHT AND TURN LEFT INTO BEATRICE STREET, OFFLOAD AND LOAD, TURN LEFT INTO SOUTSPANBERG ROAD, OFFLOAD AND LOAD, PROCEED INTO DR SALVAGE ROAD, TURN RIGHT INTO BLOED STREET, PROCEED AND TURN RIGHT INTO PRETORIA BLOED STREET MAIN TAXI RANK OFF LOAD AND LOAD.

RETURN ROUTE:

FROM PRETORIA BLOED STREETMAIN TAXI RANK, LOAD, TURN RIGHT INTO BLOED STREET, PROCEED AND TURN RIGHT INTO DF MALAN DRIVE, PROCEED ON SAME ROUTE AS TAKEN WHEN COMING, UP TO RIETGAT TAXI RANK.

7.1.1.2. SOSHANGUVE RIETGAT MAIN TAXI RANK (Origin), GA-RANKUWA GEORGE MUKHARI HOSPITAL TAXI RANK (Destination) - GPTSHSOTOA3603(1000MW1000MP00051941)FROM SOSHANGUVE TRANSFER TAXI RANK, LOAD, PROCEED INTO COMMISSIONER STREET, PASS BUITEKANT STREET, PROCEED AND TURN LEFT AT WALTER'S GARAGE, LOAD AND OFFLOAD ALL THE WAY, TURN LEFT INTO LOVEDAY STREET, TURN RIGHT IN BETWEEN BLOCK C AND UX, PROCEED AND TURN LEFT INTO LUCAS MANGOPE HIGHWAY, PROCEED STRAIGHT INTO ZONE 16, PROCEED AND TURN LEFT INTO ZONE 1, TURN LEFT INTO GA-RANKUWA GEORGE MUKHARI HOSPITAL TAXI RANK, OFFLOAD AND LOAD.

RETURN BACK USING THE SAME ROUTE.....UP UNTIL SOSHANGUVE TRANSFER TEMPORARY TAXI RANK.

7.1.1.3. SOSHANGUVE RIETGAT MAIN TAXI RANK (Origin), PRETORIA BLOED STREET MAIN TAXI RANK (Destination) -GPTSHSOTOA3601(1000MW1001FJ00051943)FROM SOSHANGUVE RIETGART MAIN TAXI RANK, LOAD, TURN RIGHT INTO BUITEKANT STREET, PROCEED AND TURN LEFT INTO COMMISSIONER STREET, LOAD, PROCEED INTO R80, PROCEED AND WONDERPARK SHOPPING COMPLEX, PROCEED AND TURN RIGHT INTO D.F MALAN ROAD, LOAD AND OFFLOD, TURN LEFT INTO BOOM STREET, LOAD AND OFFLOAD, PROCEED AND TURN RIGHT INTO SCHUBBART STREET, LOAD AND OFFLOAD, TURN LEFT INTO VERMUELEN STREET, OFFLOAD AND LOAD, TURN LEFT INTO DU TOIT STREET, OFFLOAD AND LOAD, TURN RIGHT INTO BLOED STREET MAIN TAXI RANK. DROP OFF AND LOAD.

RETURN ROUTE

FROM PRETORIA BLOED STREET MAIN TAXI RANK, LOAD, TURN RIGHT INTO BLOED STREET, RIGHT INTO D.F. MALAN, PROCEED ON THE SAME ROUTE AS TAKEN ON FORWARD JOURNEY.

7.1.1.4. SOSHANGUVE RIETGAT MAIN TAXI RANK (Origin), GA-RANKUWA GEORGE MUKHARI HOSPITAL TAXI RANK (Destination) - GPTSHSOTOA3604(1000MW1000MP00051942)FROM SOSHANGUVE TRANSFER TAXI RANK, LOAD, TURN RIGHT INTO BUITEKANT STREET,TURN RIGHT INTO RUTH FIRST STREET, LEFT INTO M17, PROCEED STRAIGHT BETWEEN BLOCK TT AND EXT 1, PASS M20, PROCEED STRAIGHT BETWEEN EXT 8 AND 11, AND FUTURE EXT 15, OFFLOAD AND LOAD ALL THE WAY, TURN RIGHT INTO GA-RANKUWA/ GEORGE MUKHARI HOSPITAL TAXI RANK, OFFLOAD AND LOAD.

RETURN BACK THE SAME ROUTE ... UP UNTIL SOSHANGUVE RIETGAT MAIN TAXI RANK.

- 7.1.1.5. SOSHANGUVE RIETGAT MAIN TAXI RANK (Origin), ALL LOCAL OPERATIONS (Destination) -GPTSH(SOTOA)3608(1001OK1001UN00055571)FROM ALL SECTIONS OF SOSHNGUVE i.e. BLOCKS AA, BB, CC, DD, FF, GG, HH, JJ, KK, MM, NN, SS, TT, XX, UU, YY, WW, F, G, L, M, N, P, R, S, T, U, V, W, X, Y AND EXTENSIONS 1 – 13 AND ALL FUTURE EXTENSIONS AND RETURN.
- 7.1.1.6. SOSHANGUVE RIETGAT MAIN TAXI RANK (Origin), PRETORIA BLOED STREET MAIN TAXI RANK (Destination) -GPTSHSOTOA3601A2(1000MW1001MX00051948)ALTERNATIVE ROUTE A2: FROM SOSHANGUVE RIETGAT MAIN TAXI RANK, LOAD, TURN RIGHT INTO BUITEKANT STREET, PROCEED AND PASS COMMISSIONER STREET, PROCEED ALONG SIDE BLOCK M, OFFLOAD AND LOAD, TURN RIGHT INTO RUTH FIRST, OFFLOAD AND LOAD, TURN LEFT INTO M17 CENTRAL HOUSE ROAD, OFF LOAD AND LOAD, PROCEEDAND TURN LEFT INTO M20 BETWEEN EXT.8 AND 3, PROCEED AND TURN RIGHT INTO M20, BETWEEN EXT.4,5, AND 9, PROCEED STRAIGHT INTO ROSSLYN, PASS R566 INTO DOREEN STREET, OFFLOAD AND LOAD, TURN LEFT INTO FIRST ROAD, TURN RIGHT INTO HENDRICH STREET, PROCEED AND ENTER WONERPARK SHOPPING COMPLEX, OFFLOAD AND LOAD, TURN LEFT INTO HENDRICH STREET, PROCEED AND TURN LEFT INTO R513, PROCEED STRAIGHT INTO PRETORIA NORTH, OFFLOAD AND LOAD, TURN LEFT DAN DE WIT NEL, OFFLOAD AND LOAD, TURN RIGHT INTO GERT MARITZ STREET, LOAD AND OFFLOAD, TURN LEFT INTO EMILY HOPHOUSE STREET, TURN RIGHT PRETORIA NORTH SHOPRITE CHECKERS TEMPORARY ALLOCATED TAXI RANK, OFFLOAD AND LOAD, TURN LEFT INTO FERT MARITZ STREET, TURN RIGHT INTO KOOS DE LA REY STREET, OFFLOAD AND LOAD, TURN LEFT INTO RACHEL DE BEER, PROCEED STRAIGHT INTO WONDERBOOM INFORMAL TAXI RANK, DROP OFF AND LOAD, PROCEED INTO PAUL KRUGER STREET, TURN LEFT INTO BOOM STREET, OFFLOAD ONLY, TURN RIGHT INTO ADRIES STREET, OFFLOAD ONLY, LEFT INTO VERMUELEN, OFFFLOAD ONLY, TURN LEFT INTO VAN DER WALT STREET, OFFLOAD ONLY, TURN RIGHT INTO BOOM STREET, OFFLOAD ONLY, TURN RIGHT INTO BLOED STREET, PROCEED AND TURN RIGHT INTO BLOED STREET TAXI RANK, OFFLOAD AND LOAD,

RETURN ROUTE:

FROM BLOED STREET MAIN TAXI RANK, LOAD, TURN RIGHT INTO BLOED STREET, TURN RIGHT INTO PAUL KRUGER STREET, PROCEED ON SAME ROUTE AS TAKEN WHEN COMING, UP UNTIL SOSHANGUVE REITGAT MAIN TAXI RANK.

7.1.1.7. SOSHANGUVE RIETGAT MAIN TAXI RANK (Origin), WONDERPARK SHOPPING COMPLEX TAXI RANK (Destination) - GPTSH(SOTOA)3607.A1(10010K1001UM00055570)FROM SOSHANGUVE RIETGAT MAIN TAXI RANK, LOAD, TURN RIGHT INTO BUITEKANT STREET, PROCEED AND PASS COMMISSIONER STREET, PROCEED ALONG SIDE BLOCK M, OFFLOAD AND LOAD, PROCEED STAIGHT BETWENN BLOCK UU AND WW, OFFLOAD AND LOAD. TURN LEFT INTO M20, TURN RIGHT INTO BLOCK XX, PROCEED INTO BLOCK XX INFORMAL TAXI RANK, LOAD AND OFFLOAD, PROCEED AND TURN LEFT INTO M20, TURN LEFT INTO M20 BETWEEN EXT.4,5, AND 9, PROCEED STRAIGHT INTO TURN RIGHT INTO PIET PRETORIUS STREET, TURN RIGHT INTO ROSSLYN TAXI RANK, LOAD AND OFFLOAD, PROCEED AND TURN RIGHT INTO PIET PRETORIUS STREET, TURN LEFT INTO R566, TURN RIGHT INTO DOREEN STREET, OFFLOAD AND LOAD, TURN LEFT INTO FIRST ROAD, TURN RIGHT INTO HENDRICH STREET, PROCEED AND ENTER WONERPARK SHOPPING COMPLEX INFORMAL TAXI RANK. OFFLOAD AND LOAD.

RETURN USING SAME ROUTE

7.1.1.8. SOSHANGUVE RIETGAT MAIN TAXI RANK (Origin), PRETORIA BLOED STREET MAIN TAXI RANK (Destination) -GPTSHSOTOA3601A1(1000MW1001MX00051946)ALTERNATIVE ROUTE:A1 FROM MABOPANE STATION REITGART TAXI RANK, LOAD, TURN LEFT INTO BUITEKANT STREET, TURN RIGHT INTO MASHAMAITE FOURWAY STOP, PROCEED TO BLOCK BB AND FF, LOAD AND OFFLOAD, PROCEED TO BLOCK KK, LOAD AND OFFLOAD, TURN LEFT INTO SOUTPAN ROAD,LOAD AND OFFLOAD, PROCEED AND TURN RIGHT INTO SOSHANGUVE BLOCK T, LOAD AND OFFLOAD, PROCEED TO BLOCK V, LOAD AND OFFLOAD, TURN RIGHT INTO LUCAS MANGOPE HIGHWAY, TURN LEFT INTO BLOCK V, LOAD AND OFFLOAD, TURN RIGHT INTO LUCAS MANGOPE HIGHWAY, TURN LEFT INTO BLOCK V AND BLOCK P, LOAD AND OFFLOAD, TURN RIGHT BETWEEN BLOCK R, LOAD AND OFFLOAD, PROCEED TO BLOCK Y AND BLOCK P, LOAD AND OFFLOAD, TURN RIGHT BETWEEN BLOCK MM AND BLOCK P, LOAD AND OFFLOAD, TURN LEFT INTO M35 (SOUTPAN ROAD), LOAD AND OFFLOAD, PROCEED AND TURN LEFT INTO ROET, LOAD AND OFFLOAD, TURN RIGHT INTO LAVENDER STREET, LOAD AND OFFLOAD, TURN LEFT INTO VOORTREKKER STREET, LOAD AND OFFLOAD, TURN RIGHT INTO DOCTOR SAVAGE ROAD, OFFLOAD AND LOAD, TURN RIGHT INTO PRETORIA BLOED STREET MAIN TAXI RANK, LOAD AND OFFLOAD.

RETURN ROUTE

FROM BLOED STREET MAIN TAXI RANK. LOAD, TURN RIGHT INTO BLOED STREET, TURN RIGHT INTO VAN DER WALT STREET, TURN RIGHT INTO BOOM STREET, TURN LEFT INTO DOCTOR SAVAGE STREET, CONTINUE ON SAME ROUTE AS TAKEN WHEN COMING LOADING AND OFFLOADING FROM THIS POINT.

7.1.1.9. SOSHANGUVE RIETGAT MAIN TAXI RANK (Origin), PRETORIA BLOED STREET MAIN TAXI RANK (Destination) -GPTSHSOTOA3601A3(1000MW1001MX00051947)ALTERNATIVE ROUTE: A3 FROM SOSHANGUVE RIETGAT MAIN TAXI RANK, LOAD, TURN RIGHT INTO BUITEKANT STREET, PROCEED AND PASS COMMISSIONER STREET, TURN RIGHT INTO RUTH FIRST STREET, OFFLOAD AND LOAD, TURN LEFT INTO M17, OFFLOAD AND LOAD, PROCEED AND TURN LEFT INTO M20, PROCEED TO BLOCK XX, LOAD AND OFFLOAD, AND TURN LEFT INTO R80, PROCEED AND TURN LEFT INTO BREMMER STREET, OFFLOAD ONLY, TURN LEFT INTO WILHELEM STREET, OFFLOAD ONLY, TURN LEFT INTO CLEREMONT STREET, OFFLOAD ONLY, TURN RIGHT INTO MOET STREET, OFFLOAD, TURN RIGHT INTO D.F MALAN STREET, OFFLOAD, TURN LEFT INTO BOOM STREET, OFFLOAD AND LOAD, PROCEED AND TURN RIGHT INTO BLOE STREET, PROCEED AND TURN RIGHT INTO BLOED STREET MAIN TAXI RANK, OFFLOAD AND LOAD.

RETURN ROUTE:

FORM PRETORIA BLOED STREET MAIN TAXI RANK, LOAD, TURN RIGHT INTO BLOED STREET, TURN RIGHT INTO D.F MALAN STREET,.....PROCEED ON THE SOME ROUTE AS TAKEN WHEN COMING, UP UNTIL SOSHANGUVE REITGAT MAIN TAXI RANK,

7.1.1.1 SOSHANGUVE TRANSFER TEMPORARY TAXI RANK (Origin), WINTERVELD CHECKERS SHOPPING CENTRE (Destination) - GPTSHSOTOA3602(10010M12056F00052053)FROM SOSHANGUVE TRANSFER TEMPORARY TAXI RANK, LOAD, PROCEED STRAIGHT INTO COMMISSIONER STREET, OFFLOAD AND LOAD, PROCEED TO WALTER, OFFLOAD AND LOAD, PROCEED ALONG BLOCK E AND LEWATE POLICE STATION, OFFLOAD AND LOAD, PROCEED TO MAGATOE, OFFLOAD AND LOAD, PROCEED INTO CHECKERS SHOPPING CENTRE, OFFLOAD AND LOAD.

RETURN BACK USING THE SAME ROUTE.

1) AOGPGP0120859 2) MS MAKOBE 6106235275087 3	3) STAND NO 34052, 39 MONATO STREET, MAMELODI, 0122 MAMELODI AMALGAMATED TAXI ASSOCIATION
4) not available New OL6)	5) 1 x 15 (Seating) Gazette Number: GPGTSHW816 (13 Dec 2016)

7.1.) Proposed List of Routes

- 7.1.1.) Minibus taxi-type service
- 7.1.1.1. DENNEBOOM STATION MAIN TAXI RANK (Origin), NELLMAPIUS\EXT1,2,3,4 (Destination) -GPTSHMATA1916(1001MY1001PO00052312)FROM DENNEBOOM STATION MAIN TAXI RANK .TURN LEFT INTO MASAKHANE ROAD,JOIN SIMON VERMOOTEN ROAD,DROP OFF AND LOAD,TURN LEFT INTO PRETORIA ROAD,TURN LEFT INTO LOV DRIVE AVENUE INTO NELLMAPIUS. DROP OFF AND LOAD.

RETURN BACK THE SAME ROUTES.

7.1.1.2. DENNEBOOM\MAMELODI MAIN TAXI RANK (Origin), PRETORIA CBD (Destination) -GPTSHMATA1901A1(1001MY1001OL00052038)ALTERNATIVE 1. FROM DENNEBOOM STATION MAIN TAXI RANK, PROCEED AND JOIN PRETORIUS STREET, COLBAYN, PROCEED AND TURN LEFT INTO HEMILTON ROAD, TURN RIGHT IN EASLYN STREET, PROCEED TO SUNNYSIDE, JOIN SKINNER STREET, TURN RIGHT VAN DER WALT STRET, PROCEED INTO BLOED STREET,

PROCEED TO BLOED STREET MAIN TAXI RANK, OFFLOAD ONLY,

RETURN ROUTE:

FROM BLOED STREET MAIN TAXI RANK, TURN RIGHT INTO BOOM STREET, TURN RIGHT INTO PRINSLOO STREET, LOAD, PROCEED AND TURN LEFT INTO SCHOEMAN STREET, PROCEED STRAIGHT INTO N4 EAST, TURN LEFT INTO WATERMEYER STREET, PROCEED STRAIGHT INTO WATLOO ROAD, PROCEED AND TURN LEFT INTO ZASM STREET, PROCEED AND TURN RIGHT INTO MASAKHANE STREET, PROCEED AND ENTER DENNEBOOM STATION MAIN TAXI RANK. OFFLOAD AND LOAD.

7.1.1.3. DENNEBOOM STATION MAIN TAXI RANK (Origin), PRETORIA BLOED STREET MAIN TAXI RANK (Destination) -GPTSHMATA1901(1001MY1001OL00052037)FROM DENNEBOOM/MAMELODI EAST TAXI RANK, LOAD, TURN LEFT INTO TSAMAYA ROAD,PROCEED TO WATLOO ROAD, TURN RIGHT INTO OLD PRETORIA ROAD, PROCEED INTO CHURCH STREET, PROCEED AND TURN LEFT INTO PRINSLOO STREET,TURN RIGHT INTO PRETORIUS STREET, TURN RIGHT INTO VANDER WALT STREET, PROCEED AND TURN RIGHT INTO BLOED STREET TAXI RANK, OFFLOAD AND LOAD. OFFLOAD AND LOAD ALL THE WAY.

RETURN ROUTE:

FROM BLOED STREET MAIN TAXI RANK, LOAD, TURN RIGHT INTO PRINSLOO STREET, PROCEED AND TURN LEFT INTO VERMELEUN STREET, PROCEED INTO CHURCH STREET, PROCEED TO OLD PRETORIA ROAD, PROCEED AND TURN LEFT INTO WATLOO ROAD, TURN INTO ZASM STREET, TURN INTO MASAKHANE ROAD, PROCEED AND ENTER DENNEBOOM/ MAMELODI EAST TAXI RANK, OFFLOAD AND LOAD ALL THE WAY.

7.1.1.4. DENNEBOOM STATION MAIN TAXI RANK (Origin), SANDS\KUBONE TEMPORARY ALLOCATED TAXI RANK (Destination) - GPTSHMATA1914(1001MY138AP600052094)FROM DENNEBOOM STATION MAIN TAXI RANK .TURN LEFT INTO TSAMAYA ROAD ,TURN RIGHT INTO MAKHUBELA STREET,DROP OFF AND LOAD ,JOIN KUBONE STREET,PROCEED INTO H.M PITJE STREET,TURN LEFT INTO TSOMO STREET DROP OFF AND LOAD,PROCEED TO BALEBOGENG CENTRE,DROP OFF AND LOAD.

RETURN BACK USING THE SAME ROUTES.

7.1.1.5. DENNEBOOM STATION MAIN TAXI RANK (Origin), SANDS\MASEKO TEMPORARY ALLOCATED TAXI RANK (Destination) - GPTSHMATA1913(1001MY138EEQ00052086)FROM DENNEBOOM STATION MAIN TAXI RANK .TURN RIGHT INTO TSAMAYA ROAD PROCEED AND TURN LEFT INTO DR REBEIRO DRIVE, TURN RIGHT INTO SHABANGU STREET, AND PROCEED PASS MASEKO SHOPPING CENTRE, PROCEED AND JOIN TSOMO STREET, TURN LEFT INTO SIBANDA STREET, DROP OFF AND LOAD PROCEED TO WATERKLOOF STREET.THEN JOIN TSAMAYA ROAD, DROP OFF AND LOAD, THE PROCEED TO DENNEBOOM STATION MAIN TAXI RANK,

RETURN BACK USING THE SAME ROUTES.

- 7.1.1.6. DENNEBOOM STATION MAIN TAXI RANK (Origin), MAHUBE\EXT10\EXT17 TEMPORARY ALLOCATED TAXI RANK (Destination) - GPTSHMATA1912(1001MY1000NP00052081)FROM DENNEBOOM STATION MAIN TAXI RANK .TURN RIGHT INTO TSAMAYA ROAD PROCEED AND TURN RIGHT INTO MALULEKE STREET, JOIN HANS STRYDOM,TURN LEFT IN TSAMAYA ROAD PROCEED AND TURN LEFT INTO DENNEBOOM STATION MAIN TAXI RANK.
- 7.1.1.7. DENNEBOOM STATION MAIN TAXI RANK (Origin), PHASE 5\RDP\LUSAKA\EXT11\EXT 5 TEMPORARY ALLOACTED TAXI RANK (Destination) - GPTSHMATA1911(1001MY1205RN00052079)FROM DENNEBOOM STATION MAIN TAXI RANK .TURN RIGHT INTO TSAMAYA ROAD PROCEED AND TURN RIGHT INTO SHILOBANE STREET DROP OFF AND LOAD,PROCEED TURN LEFT INTO HANS STRYDOM ROAD,PROCEED AND TURN RIGHT INTO HECTOR PIETERSON DRIVE DROP OFF AND LOAD.

RETURN BACK USING THE SAME ROUTES.

- 7.1.1.8. DENNEBOOM STATION MAIN TAXI RANK (Origin), LION BRIDGE\MOTIMALENYORA\EXT 4 TEMPORARY ALLOCATED TAXI RANK (Destination) - GPTSHMATA1910(1001MY1001MY00052076)FROM DENNEBOOM STATION MAIN TAXI RANK .TURN RIGHT INTO TSAMAYA ROAD PROCEED AND TURN RIGHT INTO PHIRI STREET PROCEED TURN LEFT INTO HINTER LAND DRIVE PROCEED AND TURN LEFT INTO BROADWAY DRIVE ,PROCEED AND JOIN PHATUDI STREET,PROCEED TURN LEFT INTO TSAMAYA ROAD ,PROCEED NAD TURN LEFT INTO THE DENNEBOOM MAIN TAXI RANK.DROP OFF AND LOAD.
- 7.1.1.9. DENNEBOOM STATION MAIN TAXI RANK (Origin), SHELL GARAGE\PHOMOLONG\EXT 6 TEMPORARY ALLOCATED TAXI RANK (Destination) - GPTSHMATA1909(1001MY1000GX00052075)FROM DENNEBOOM STATION MAIN TAXI RANK, LOAD, TURN RIGHT INTO TSAMAYA ROAD PROCEED AND TURN RIGHT INTO HINTER LAND

DRIVE PROCEED AND PASS HANS STRYDOM ROAD, DROP OFF AND LOAD, PROCEED AND CHANGE INTO MOHWELERENG STREET PROCEED UP TO HANS STRYDOM ROAD DROP OFF AND LOAD.

RETURN1:

FROM MAHWELERENG TURN LEFT INTO HANS STRYDOM ROAD, PROCEED TURN RIGHT INTO HINTER LAND DRIVE, PROCEED TURN LEFT INTO TSAMAYA ROAD PROCEED TURN LEFT INTO DENNEBOOM MAIN TAXI RANK, DROP OFF AND LOAD.

7.1.1.1 NELLMAPIUS MAIN TAXI RANK (Origin), PRETORIA BLOED STREET MAIN TAXI RANK (Destination) -GPTSHMATA1907(1000PN1001OL00052072)FROM NELLMIPIUS TAXI RANK, LOAD, PROCEED INTO ALWYN STREET, TURN RIGHT INTO OLD PRETORIA ROAD, PROCEED AND TURN LEFT INTO WATERMEYER ROAD, PROCEED AND TURN RIGHT INTO N4 WEST, PROCEED TO PRETORIA STREET, PROCEED AND TURN RIGHT INTO BEATRICE STREET, PROCEEDAND TURN LEFT INTO DR SALVAGE ROAD, PROCEED TO BLOED STREET, OFFLOAD AND LOAD ALL THE WAY.

RETURN ROUTE:

FROM BLOED STREET, LOAD, TURN RIGHT INTO BOOM STREET, PROCEED AND TURN RIGHT INTO PRINSLOO STREET, PROCEED AND TURN RIGHT INOT PRINSLOO STREET, PROCEED AND TURN LEFT INTO WATERMEYER ROAD, PROCEED AND TURN RIGHT INTO PRETORIA ROAD, PROCEED AND TURN LEFT INTO ALWYN STREET, PROCEED AND ENTER NELLMAPIUS TAXI RANK, OFFLOAD AND LOAD ALL THE WAY.

7.1.1.1 DENNEBOOM STATION MAIN TAXI RANK (Origin), BUFFERZONE/IKAGENG/PHOMOLONG/MAMELODI EXTENSION 6 TEMPORARY ALLOCATED TAXI RANK (Destination) -GPTSHMATA1908(1001MY1000GX00052074)FROM DENNEBOOM STATION MAIN TAXI RANK, LOAD, TURN RIGHT INTO TSAMAYA ROAD PROCEED INTO SERAPENG STREET, PASS MAMELODI DAY HOSPITAL PROCEED ,TURN LEFT INTO MOTIMALENYORA STREET, DROP OFF AND LOAD,PROCEED AND TURN RIGHT INTO POLOMETSI STREET, DROP OFF AND LOAD,TURN RIGHT INTO MOLOKOLOKO STREET DROP OFF AND LOAD,PROCEED TURN RIGHT INTO HINTER LAND DRIVE,PROCEED AND PASS HANS STRYDOM ROAD, DROP OFF AND LOAD,PROCEED AND CHANGE INTO MOHWELERENG STREET PROCEED UP TO HANS STRYDOM ROAD DROP OFF AND LOAD.

RETURN BACK USING THE SAME ROUTES LOAD.

7.1.1.1 NELLMAPIUS MAIN TAXI RANK (Origin), PRETORIA BLOED STREET MAIN TAXI RANK (Destination) -GPTSHMATA1907A1(1000PN10010L00052073)FROM NELLMIPIUS TAXI RANK, LOAD, PROCEED ALWYN STREET, TURN RIGHT INTO OLD PRETORIA ROAD, PROCEED TRURN RIGHT INTO SILVERTON OAKLAND ROAD, PROCEED TO STORMVOEL ROAD, PROCEED TO MICHAEL BRINK ROAD, PROCEED AND TURN LEFT INTO H.F. VERWOED DRIVE, PROCEED AND TURN RIGHT INTO DOCTOR SAVAGE ROAD, PROCEDD TO BLOED STREET RANK OFFLOAD AND LOAD ALL THE WAY.

RETURN ROUTE:

FROM BLOED STREET TAXI RANK, TURN RIGHT INTO BOOM STREET, PROCEED TO DR SALVAGE ROAD, TURN LEFT INOT VOORTREKKER ROAD, PROCEED TURN RIGHT INTO FREDERIKA STREET, PROCEED AND TURN RIGHT INTO FRATES DRIVE, TURN LEFT INTO MICHAEL BRINK STREET, PROCEED TO STORMVOEL ROAD, PROCEED AND TURN RIGHT INTO SILVERTON AUCKLAND ROAD, PROCEED AND TURN RIGHT INTO PRETORIA ROAD, PROCEED AND TURN LEFT INTO ALWYN ROAD, PROCEED AND ENTER NELLMAPIUS TAXI RANK, OFFLOAD AND LOAD ALL THE WAY.

7.1.1.1 NELLMAPIUS MAIN TAXI RANK (Origin), BOSMAN STATION TAXI RANK (Destination) -GPTSHMATA1906(1000PN10012J00052071)FROM NELLMAPIUS TAXI RANK, LOAD, PROCEED TO ALWYN STREET, TURN LEFT INTO LESEDI STREET, PROCEED TO OLD PRETORIA ROAD, TURN LEFT INTO SIMON VERMOTEN, PROCEED AND TURN RIGHT INTO N4, PROCEED TO PRETORIUS STREET, TURN LEFT INTO PAUL KRUGER STREET,TURN RIGHT INTO SCHIDING STREET,PROCEED TO BOSMAN STATION, OFFLOAD,

RETURN BY TURNING RIGHT INTO JACOB MAREE STREET, TURN RIGHT INTO SCHOEMAN STREET, BACK INTO N4 EAST, PROCEED TURN LEFT INTO SIMON VERMOTEN, PROCEED AND TURN RIGHT INTO OLD PRETORIA ROAD, PROCEED AND ENTER NELLMAPIUS TAXI RANK, OFFLOAD AND LOAD ALL THE WAY.

7.1.1.1 NELLMAPIUS MAIN TAXI RANK (Origin), PRINSLOO TEMPORARY ALLOCATED TAXI RANK (Destination) -GPTSHMATA1905(1000PN1000LT00052070)FROM NELLMAPIUS MAIN TAXI RANK, LOAD, PROCEED TO ALWYN STREET, TURN RIGHT INTO OLD PRETORIA ROAD, PROCEED TO CHURCH STREET, PROCEED AND TUR NLEFT IJNTO PRINSLOO STREET, TURN RIGHT INTO PRETORIA STREET, PROCEED AND TURN RIGHT INTO VANDERWALT STREET, PROCEED TO BLOED TAXI RANK, OFFLOAD, PROCEED AND TURN RIGHT INTO BOOM STREET, PROCEED INTO PRINSLOO STREET, AND ENTER PRINSLOO STREET TEMPORARY RANK, OFFLOAD AND LOAD ALL THE WAY.

RETURN ROUTE:

FROM PRINSLOO STREET TEMPORARY TAXI RANK, LOAD, PROCEED AND TURN LEFT INTO CHURCH STREET, PROCEED TO OLD PRETORIA ROAD, PROCEED AND TURN LEFT INTO ALWYN STREET, AND ENTER NELLMAPIUS TAXI RANK, OFFLOAD AND LOAD ALL THE WAY.

7.1.1.1 NELLMAPIUS TAXI RANK (Origin), MARABASTAD\JERUSELEM TAXI RANK (Destination) -GPTSHMATA1904(1000PO1001IF00052069)FROM NELLMAPIUS TOWNSHIP MAIN TAXI RANK, LOAD, PROCEED TO ALWYN STREET, TURN RIGHT INTO OLD PRETORIA STREET,TURN RIGHT INTO HANS STRYDOM, TURN RIGHT INTO N4 WEST,PROCEED TO PRETORIUS STREET, PROCEED AND TURN RIGHT INTO BOSMAN STREET,PROCEED TURN LEFT INTO BLOEDSTREET, PROCEED TURN RIGHT INTO JERUSALEM STREET, PROCEED AND ENTER JERUSALEM TAXI RANK, OFFLOAD AND LOAD.

RETURN ROUTE:

FROM JERUSALEM TAXI RANK, LOAD, PROCEED TO BOOM STREET, PROCEED AND TURN RIGHTY INTO ANDRIES STREET, PROCEED AND TUR NLEFT INTO SCHOEMAN STREET, PROCEED TO N2 EAST, PROCEED, TURN HANS STRYDOM STREET, PROCEED AN D TURN LEFT INTO OLD PRETORIA ROAD, PROCEED AND TURN ALWYN STREET, PROCEED AND ENTER NELLMAPIUS TOWN, OFFLAOD AND LOAD ALL THE WAY.

7.1.1.1 DENNEBOOM/MAMELODI EAST TAXI RANK (Origin), MARABASTAD VIA GEZINA/SOUTPAN/CHAMBELIN (Destination) - GPTSHMATA1903A4(1001MY1001IF00052052)FROM MAMELODI EAST TAXI RANK, LOAD, TURN LEFT INTO TSAMAYA ROAD, TURN RIGHT INTO CROSS ROAD, PROCEED INTO LEDWABA STREET, PROCEED INTO SIBANDA STREET, TURN RIGHT INTO TSAMAYA ROAD, PASS DENNEBOOM TAXI RANK, PROCEED TO STORMVEOL ROAD, TURN LEFT INTO SOUTPAN ROAD, PROCEED TO DR SALVAGE ROAD, PROCEED STRAIGHT INTO BLOED STREET, OFFLOAD AND LOAD, PROCEED AND TURN RIGHT INTO JERUSALEM STREET, PROCEED AND ENTER MARABASTAD MAIN TAXI RANK, OFFLOAD AND LOAD.

RETURN USING SAME ROUTE

7.1.1.1 DENNEBOOM/MAMELODI EAST TAXI RANK (Origin), MARABASTAD VIA GEZINA/SOUTPAN/CHAMBELIN (Destination) - GPTSHMATA1903A1(1001MY1001IF00052044)FROM DENNEBOOM TAXI RANK, LOAD, TURN LEFT INTO TSAMAYA ROAD, PROCEED TO STORMVOEL, PROCEED AND TURN LEFT INTO SOUTPAN ROAD, PROCEED TO BLOED STREET, OFFLOAD ONLY, TURN RIGHT INTO JERUSALEM STREET, PROCEED AND ENTER JERUSALEM TAXI RANK, OFFLOAD AND LOAD ALL THE WAY.

RETURN ROUTE:

FROM JERUSALEM TAXI RANK, LOAD, TURN RIGHT INTO BOOM STREET, PROCEED TO DR SALVAGE, PROCEED TO SOUTPAN ROAD, PROCEED AND TURN LEFT INTO SOUTPAN, PROCEED INTO MICHAEL BRINK, PROCEED TO STORMVOEL, PROCEED TO MASAKHANE ROAD, PROCEED AND TURN RIGHT INTO ZASM STREET, TURN RIGHT INTO MASAKHANE STREET, PROCEED AND ENTER DENNEBOOM TAXI RANK, OFFLOAD AND LOAD ALL THE WAY.

7.1.1.1 DENNEBOOM/MAMELODI EAST TAXI RANK (Origin), MARABASTAD VIA GEZINA/SOUTPAN/CHAMBELIN (Destination) - GPTSHMATA1903A3(1001MY1001IF00052051)FROM MAMELODI EAST TAXI RANK, LOAD, TURN LEFT INTO TSAMAYA ROAD, TURN RIGHT INTO CROSS ROAD, PROCEED INTO LEDWABA STREET, PROCEED INTO SIBANDA STREET, TURN RIGHT INTO TSAMAYA ROAD, PASS DENNEBOOM TAXI RANK, PROCEED TO STORMVEOL ROAD, PROCEED TO MICHAEL BRINK STREET, TURN LEFT INTO D.F. MALAN, TURN RIGHT INTO H.F VERWOED DRIVE, PROCEED AND TURN RIGHT INTO DR SALVAGE ROAD, PROCEED TURN LEFT INTO BLOED STREET, PROCEED TURN RIGHT INTO JERUSALEM STREET, PROCEED AND ENTER JERUSALEM TAXI RANK, OFFLOAD AND LOAD ALL THE WAY.

RETURN ROUTE:

FROM JERUSALEM TAXI RANK, LOAD, PROCEED TO BOOM STREET, PROCEED AND TURN LEFT INTO DR SALVAGE STREET, PROCEED AND TURN LEFT INTO VOORTREKKER ROAD, PROCEED TURN RIGHT INTO FREDERIKA STREET, PROCEED AND TURN RIGHT INTO FRATES STREET, PROCEED AND TURN LEFT INTO MICHAEL BRINK, PROCEED TO STORMVOEL ROAD, PROCEED AND TURN RIGHT INTO MASAKHANE ROAD, PROCEED INTO TSAMAYA ROAD, TURN LEFT INTO SIBANDA STREET, TURN RIGHT INTO LEDWABA STREET, PROCEED INTO CROSS ROAD, PROCEED AND TURN LEFT INTO TSAMAYA ROAD, PROCEED AND ENTER MAMELODI EAST TAXI RANK, OFFLOAD AND ALL THE WAY.

7.1.1.1 DENNEBOOM/MAMELODI EAST TAXI RANK (Origin), MARABASTAD VIA GEZINA/SOUTPAN/CHAMBELIN (Destination) - GPTSHMATA1903A2(1001MY1001IF00052045)FROM DENNEBOOM TAXI RANK, TURN RIGHT INTO TSAMAYA ROAD, PROCEED TO STORMVOEL ROAD, PROCEED TO MICHAEL BRINK, TURN LEFT INTO CHAMBERLIAN ROAD, PROCEED TURN RIGHT INTO SOUTPAN ROAD, PROCEED TO BLOED STREET, OFFLOAD

ONLY, TURN RIGHT INTO JERUSALEM STREET. PROCEED AND ENTER JERUSALEM TAXI RANK. OFFLOAD AND LOAD ALL THE WAY.

RETURN ROUTE:

FROM JERUSALEM TAXI RANK, LOAD, TURN RIGHT INTO BOOM STREET, PROCEED TO DR SALVAGE, PROCEED TO SOUTPAN ROAD, PROCEED AND TURN LEFT INTO SOUTPAN, PROCEED TO STORMVOEL, PROCEED TO MASAKHANE ROAD, PROCEED AND TURN RIGHT INTO ZASM STREET, TURN RIGHT INTO MASAKHANE STREET, PROCEED AND ENTER DENNEBOOM TAXI RANK, OFFLOAD AND LOAD ALL THE WAY

7.1.1.2 DENNEBOOM/MAMELODI EAST TAXI RANK (Origin), MARABASTAD VIA GEZINA/SOUTPAN/CHAMBELIN (Destination) - GPTSHMATA1903(1001MY1001IF00052042)(A) FROM DENNEBOOM TAXI RANK, LOAD, TURN LEFT INTO TSAMAYA ROAD, PROCEED TO STORMVEOL ROAD, PROCEED TO MICHAEL BRINK STREET, TURN LEFT INTO D.F. MALAN, TURN RIGHT INTO H.F VERWOED DRIVE, PROCEED AND TURN RIGHT INTO DR SALVAGE ROAD, PROCEED TURN LEFT INTO BLOED STREET, PROCEED TURN RIGHT INTO JERUSALEM STREET, PROCEED AND ENTER JERUSALEM TAXI RANK, OFFLOAD AND LOAD ALL THE WAY.

RETURN ROUTE:

FROM JERUSALEM TAXI RANK, LOAD, PROCEED TO BOOM STREET, PROCEED AND TURN LEFT INTO DR SALVAGE STREET, PROCEED AND TURN LEFT INTO VOORTREKKER ROAD, PROCEED TURN RIGHT INTO FREDERIKA STREET, PROCEED AND STURN RIGHT INTO FRATES STREET, PROCED AND TURN LEFT INTO MICHAEL BRIK, PROCEED TO STORMVOEL ROAD, PROCEED AND TURN RIGHT INTO MASAKHANE ROAD, PROCEED AND TURN RIGHT INTO ZASM STREET, TURN RIGHT INTO MASAKHANE STREET, PROCEED AND ENTER DENNEBOOM TAXI RANK, OFFLOAD AND LOAD ALL THE WAY.

7.1.1.2 DENNEBOOM STATION MAIN TAXI RANK (Origin), BOSMAN STATION TAXI RANK (Destination) -GPTSHMATA1902(1001MY1001K100052041)FROM DENNEBOOM STATION MAIN TAXI RANK, LOAD, PROCEED STRAIGHT INTO MASAKHANE ROAD, PROCEED STRAIGHT INTO WATLOO ROAD, PROCEED STRAIGHT INTO WATERMEYER ROAD, PROCEED AND TURN RIGHT INTO N4 WEST, PROCEED STRAIGHT INTO PRETORIUS STREET, PROCEED AND TURN LEFT INTO GORDON ROAD, LOAD AND OFFLOAD, PROCEED AND TURN RIGHT INTO DUNCAN STREET, OFFLOAD ONLY, PROCEED AND TURN RIGHT INTO LYNWOOD ROAD, LOAD AND OFFLOAD, PROCEED AND TURN RIGHT INTO PARK STREET, OFFLOAD, PROCEED AND PASS LOFTUS STADIUM, PROCEED AND TURN LEFT INTO ANDRIES STREET OFFLOAD PROCEED AND TURN RIGHT INTO BOSMAN STATION MAIN TAXI RANK, LOAD AND OFFLOAD.

RETURN USING SAME ROUTE:

7.1.1.2 DENNEBOOM/MAMELODI EAST TAXI RANK (Origin), SOSHANGUVE (SOSHANGUVE) (Destination) -GPTSH(MATA)1936A(1001QA1000MW00170899)From Denneboom Taxi Rank in Mamelodi via Stormvoel Road into N1 High way join to Bakwena Platinum Road- join Mabopane High Way (R80) - join Commissioner Street- proceed and turn right into Buitekant Street - proceed and turn left into Rietgat Taxi Rank and back to Mamelodi using the same route off loading only.

From Rietgat Taxi rank in Soshanguve- turn right into Buitekant Street- proceed into Commissioner Street - join Mabopane High Way (R80) join Bakwena Platinum Road join N1 High Way into Stormvoel Road turn right into Denneboom Taxi rank off loading only and return back to Soshanguve using the same route. ALTERNATIVE ROUTE

From Denneboom Taxi Rank in Mamelodi turn left into Stormvoel road, proceed with Stormvoel road, turn right into N1 Pietersburg High Way proceed and turn left into Walmanstal R163 road proceed and turn right into Hammanskraal R101 road, turn right into Rooival R101 road proceed and turn right into Soutpans M35 road, proceed and turn left into Soshanguve road and turn right into Commissioner road proceed and turn right into Buitekant Street proceed and turn left into Rietgat Taxi Rank in Soshanguve and return using the same route(back to denneboom taxi rank) in Mamelodi.

7.1.1.2 MAMELODI EAST TEMPORARY ALLOCATED TAXI RANK (Origin), ROSSLYN MAIN TAXI RANK (Destination) -GPTSH(MATA)1931A1(10024D1001Q600170903)From Mamelodi East informal Taxi Rank join Baviaan Road proceed and turn left into Zambezi/ cullinan Road proceed, drop and load at Baviaanspoort, kameeldrift, Zambezi Shopping mall, kolonade, Sinoville proceed and turn right into Lavender road, turn left into Onderstepoort, proceed and pass Akasia proceed and join Brits Road proceed and join Rosslyn road proceed and turn left into Rosslyn Shopping Centre proceed and turn left into Rosslyn Taxi Rank drop and load all the way.

7.1.1.2 Silverton (Old Pretoria Rd) (Origin), Silverton (Old Pretoria Rd) (Destination) -GPTSH(MATA)1937(1000PH1000PH00170570)FROM SILVERTON RAILWAY STATION TO AROUND SILVERTON AREA

From Silverton station on Moreleta street towards west proceed straight turn left into Cresswell street proceed turn right into Pretoria Road proceed straight turn left into Cussonia street proceed straight turn left into Onida street proceed join Fakkel street proceed straight turn left into Moreleta street to Silverton station load and off load. Drop off and load all the wav

B. From Silverton station on Moreleta street toward west into Dykor street proceed straight turn left into Pretoria street proceed and turn right into Fakkel street proceed and turn left into President street proceed straight turn left into Van wyk

street proceed straight turn left into Jansmyn street proceed and turn right into Fountain street proceed turn left into Moreleta street. Proceed up to Silverton station informal taxi rank, drop off and load all the way.

7.1.1.2 DENNEBOOM\MAMELODI MAIN TAXI RANK (Origin), DE LA REY (Lyttleton Manor) (Destination) -

GPTSH(MATA)1938(1001P91372YD00170574)ALTERNATIVE

From Denneboom – Simon Ver Mooten turn left proceed – drop and load on corner Hans Strydom (M10) and R104 (Bronkhorstpruit) proceed straight drop and load into Mooiplaas A.H. proceed into Pienaarspoort A.H. area drop and load proceed and turn right on R515 (R25) Kempton park.

Proceed into Bapsfontein A.H. Road. Proceed drop & load in Donkerhoek A.H. area proceed drop/load in Boschkop A.H. area proceed drop/load in Kanana informal settlement area.

Proceed and turn left into R25 drop/load on Rietfontein A.H. area proceed drop/load in Dorstfontein A.H. area proceed drop/load in Vaalbank A.H. area. Proceed and turn left into Dela Ray street proceed turn right into Lamhan street informal taxi rank.

Return the same route drop off and load all the way.

RETURN ROUTE

From Onbekend informal taxi rank proceed straight on R25 Bronkhorstpruit Road proceed and pass corner M6 and R25 informal taxi rank proceed on R25 north and turn left into R515 (R25) proceed and turn left into R104 proceed and turn right into Hans Strydom proceed into Mamelodi East taxi rank drop off and load all the way.

7.1.1.2 Silverton (Old Pretoria Rd) (Origin), EASTLYN PLAZA MAIN TAXI RANK (Destination) -

GPTSH(MATA)1936(1000PH1001TZ00170565)From Silverton station on Moreleta street proceed straight towards west turn right into Dykor street proceed straight, turn left into Stormvoel street proceed straight turn right into Malgas road and turn left into East Lynn taxi rank. Drop off and load all the way.

B. From Silverton station on Moreleta street towards west proceed straight turn right into Cresswell street proceed turn left into koedoespoort street proceed straight into Baviaanspoort road and turn left into Malgas street and turn left into East Lynn taxi tank. Drop off and load all the way.

7.1.1.2 DENNEBOOM\MAMELODI MAIN TAXI RANK (Origin), CENTURION TAXI RANK (Destination) -

GPTSH(MATA)1935(1001P91001KT00170561)ALTERNATIVE: From N1 turn left into Rigel Avenue, turn right into Rigel Avenue proceed straight and turn left into Nepture street proceed and turn left into Orion street and turn right into Muskejaad street proceed turn right into Cliff street proceed into Skilpal street proceed and turn left into Elephant street proceed and turn left into Cliff street.

Proceed and off rand into Delmas Road turn right into Hans strydom proceed and join M10 Sunderland Ridge turn left into Kruger Avenue turn right into Hofmeyer turn left into Botha Avenue proceed and turn right into M19 Cantonment Road.

Proceed and join Rabie proceed and turn left into Jean Avenue proceed and turn right into Hendrick Verwoed Avenue. Proceed and turn left into Embarkment road proceed and turn right into Gordon Hood and turn left into Heuwel Avenue proceed and turn right into Mike Crawford street proceed into Centurion taxi rank.

RETURN ROUTE FROM CENTURION TO MAMELODI

Nellmapius to John Voster.

From Centurion main taxi rank proceed and turn right into South street proceed and turn right into Heuwel street proceed and turn left into John Voster proceed and turn left into Nellmapius road proceed straight pass R21 proceed and turn left into Delmas Road proceed and turn right into N1 north proceed and join N4 proceed and turn left into Water Meyer proceed and join Watloo Road proceed and turn right into Tsamaya Road, proceed and turn right into Denneboom main taxi rank.

- 7.1.1.2 DENNEBOOM STATION MAIN TAXI RANK (Origin), Gapamadi (Greater Groblersdal Rural) (Destination) -GPSTH(MATA)1934 (1001MY52096L10170534)DENNEBOOM /MAMELODI EAST TAXI RANK. GA-GAPANE MAIN TAXI RANK FROM DENNEBOOM/MAMELODI EAST TAXI RANK, LOAD, TURN LEFT INTO TSAMAYA ROAD, PROCEED STRAIGHT AND JOIN STORMVOEL ROAD, TURN RIGHT INTO N1 NORTH, OFFRAMP INTO TZANEEN ROAD, PROCEED AND PASS PIETERSBURG, TURN RIGHT INTO SOLOMON DALE ROAD, PROCEED AND PASS MOEKETSI RAILWAY STATION, JOIN DUIWELKLOOF ROAD, TURN LEFT INTO MODJADJI DRIVE , TURN LEFT INTO GA-KGAPANE MAIN TAXI RANK. OFF-LOAD AND LOAD. RETURN BACK SAME ROUTE TO DENNEBOOM /MAMELODI EAST TAXI RANK.
- 7.1.1.2 DENNEBOOM STATION MAIN TAXI RANK (Origin), DENNILTON MAIN TAXI RANK* (Destination) -GPSTH(MATA)1933 (1001MY10020G00170533)FROM DENNEBOOM/ MAMELODI EAST TAXI RANK LOAD, TURN RIGHT INTO TSAMAYA ROAD, PROCEED AND TURN LEFT INTO BAVIAAN ROAD, PROCEED STRAIGHT AND JOIN MOLOTO, PROCEED AND PASS MOLOTO VILLAGE, PROCEED AND TURN LEFT INTO KWAMHLANGA TAXI RANK, OFF LOAD AND RETURN BACK TO MOLOTO ROAD, PROCEED AND TURN RIGHT INTO DENNILTON ROAD, PROCEED AND OFFF LOAD AT MOTHETSI SHOPPING CENTER, PHILADELPHIA HOSPITAL, TURN RIGHT INTO VERINA ROAD, TURN LEFT INTO DENNILTON TAXI RANK, OFFLOAD AND LOAD.

RETURN BACK SAME ROUTE TO DENNEBOOM /MAMELODI EAST TAXI RANK.

7.1.1.3 DENNEBOOM/MAMELODI EAST TAXI RANK (Origin), Cullinan (Oak Ave & R513) (Destination) -GPTSH(MATA)1930(1001QA1000Q210120460)FROM DENNEBOOM/ MAMELODI EAST TAXI RANK LOAD, TURN RIGHT INTO TSAMAYA ROAD, PROCEED AND TURN LEFT INTO BAVIAAN ROAD, PROCEED AND RIGHT INTO CULLINAN ROAD, PROCEED STRAIGHT INTO CULLINAN SHOPPING CENTRE DROP OFF AND LOAD, AND RETURN BACK SAME ROUTE TO DENNEBOOM /MAMELODI EAST TAXI RANK.

7.1.1.3 DENNEBOOM/MAMELODI EAST TAXI RANK (Origin), TEMBISA OAKMOOR TAXI RANK (Destination) -GPTSHMATA1932A1(1001MY1001MK10052127)FROM DENNEBOOM/MAMELODI EAST TAXI RANK LOAD, PROCEED AND JOIN MASAKHANE ROAD, PROCEED AND JOIN WATLOO ROAD, PROCEED AND JOIN WATER MEYER ROAD, TURN RIGHT INTO N4 WEST, PROCEED AND TURN LEFT INTO N1 SOUTH, PROCEED TURN LEFT INTO BOTHA AVENUE, DROP OFF AT IRENE STATION, PROCEED AND JOIN IRENE ROAD, PROCEED STRAIGHT UNTIL AT OLIFANTS FONTEIN ROAD DROP OFF, PROCEED AND PASS TEMBISA HOSPITAL DROP OFF, PROCEED AND JOIN BRIAN MAZIBUKO STREET, PROCEED STRAIGHT INTO TEMBISA OAKMOOR TAXI RANK DROP OFF AND LOAD.

RETURN BACK THE SAME ROUTE.

7.1.1.3 DENNEBOOM/MAMELODI EAST TAXI RANK (Origin), TEMBISA OAKMOOR TAXI RANK (Destination) -GPTSHMATA1932(1001MY1001MK10052126)FROM DENNEBOOM/MAMELODI EAST TAXI RANK LOAD, PROCEED AND JOIN MASAKHANE ROAD, PROCEED AND JOIN WATLOO ROAD, PROCEED AND JOIN WATER MEYER ROAD, TURN RIGHT INTO N4 WEST, PROCEED AND TURN LEFT INTO N1 SOUTH, PROCEED TURN LEFT INTO JAN SMUTS OFF RAMP (R21) PROCEED AND TURN LEFT INTO OLIFANTSFONTEIN OFF RAMP, TURN RIGHT OLD KEMPTON PARK ROAD DROP OFF, PROCEED STRAIGHT AND TURN LEFT INTO OLD KEMPTON PARK DROP OFF ROAD, TURN RIGHT INTO TEMBISA SOUTH ROAD DROP OFF, PROCEED AND TURN LEFT INTO BRIAN MAZIBUKO STREET DROP OFF, PROCEED STRAIGHT INTO TEMBISA OAKMOOR TAXI RANK DROP OFF AND LOAD.

RETURN BACK THE SAME ROUTE.

7.1.1.3 DENNEBOOM/MAMELODI EAST TAXI RANK (Origin), WONDERBOOM STATION/WONDERPARK/ROSSLYN (Destination) - GPTSHMATA1931A1(1001MY1000N900052125)FROM DENNEBOOM/MAMELODI EAST TAXI RANK LOAD, INTO TSAMAYA ROAD PROCEED AND JOIN STORMVOEL PROCEED TURN RIGHT INTO N1 TO PIETERSBURG PROCEED TURN LEFT INTO ZAMBESI DRIVE PROCEED PASS KOLONADE, SINOVILLE PROCEED AND TURN RIGHT INTO LAVENDER ROAD, TURN LEFT INTO ONDERSTEPOORT, PROCEED AND PASS AKASIA, PROCEED AND JOIN BRITS ROAD PROCEED AND JOIN ROSSELYN ROAD, PROCEED STRAIGHT INTO ROSSLYN TAXI RANK DROP OFF AND LOAD.

RETURN BACK THE SAME ROUTE. DROP OFF AND LOAD.

7.1.1.3 DENNEBOOM/MAMELODI EAST TAXI RANK (Origin), WONDERBOOM STATION/WONDERPARK/ROSSLYN (Destination) - GPTSHMATA1931(1001MY1000N800052124)FROM DENNEBOOM/MAMELODI EAST TAXI RANK LOAD, INTO TSAMAYA ROAD PROCEED AND JOIN STORMVOEL PROCEED TURN RIGHT INTO N1 TO PIETERSBURG PROCEED TURN LEFT INTO ZAMBESI DRIVE PROCEED PASS KOLONADE, SINOVILLE PROCEED AND TURN RIGHT INTO LAVENDER ROAD, TURN LEFT INTO ONDERSTEPOORT ROAD TURN LEFT INTO M1 TO PRETORIA PROCEED UPTO WONDERBOOM STATION DROP OFF AND LOAD, TURN RIGHT INTO RACHEL DE BEER STREET PROCEED PASS THERESA PARK DROP OFF, PROCEED ON RACHEL DE BEER, PROCEED AND JOIN BRITS ROAD, CROSS OVER (R80) MABOPANE HIGHWAY TURN RIGHT INTO HEINRICH AVENUE TURN RIGHT INTO WONDERPARK SHOPPING CENTRE DROP OFF AND LOAD, FROM WONDERPARK SHOPPING CENTRE TURN LEFT INTO HEINRICH AVENUE TURN LEFT INTO BRITS ROAD PROCEED AND TURN LEFT INTO R80 MABOPANE HIGHWAY PROCEED UNTIL AT ROSSLYN OFF RAMP TURN LEFT INTO BRITS ROAD PROCEED AND JOIN ROSSLYN ROAD INTO ROSSLYN SHOPPING CENTRE DROP OFF AND LOAD,

RETURN BACK SAME ROUTE TO WONDERBOOM STATION, TURN RIGHT INTO ONDERSTEPOORT ROAD PROCEED AND TURN RIGHT INTO LAVENDER ROAD PROCEED AND TURN LEFT INTO ZAMBESI ROAD PROCEED, PASS SINOVILLE, PASS KOLONADE PROCEED AND TURN RIGHT INTO N1 SOUTH PROCEED AND TURN LEFT INTO STORNVOEL / MAMELODI OFF RAMP PROCEED AND TURN LEFT STORMVOEL ROAD TURN RIGHT INTO MASAKHANE ROAD TURN RIGHT INTO ZASM STREET, TURN RIGHT INTO DENNEBOOM STATION DROP OFF.

7.1.1.3 DENNEBOOM STATION MAIN TAXI RANK (Origin), EKANGALA TEMPORARY ALLOCATED TAXI RANK (Destination) - GPTSHMATA1929(1001MY1201D410052123)FROM DENNEBOOM STATION LOAD, TURN RIGHT INTO TSAMAYA ROAD, PROCEED AND TURN LEFT INTO BAVIAAN ROAD,PROCEED AND RIGHT INTO CULLINAN ROAD, PROCEED AND PASS CULLINAN SHOPPING CENTRE, PROCEED AND TURN LEFT INTO BRONKORSPRUIT ROAD, PROCEED AND TURN RIGHT INTO EKANGALA TAXI RANK, OFFLOAD AND LOAD.

RETURN SAME ROUTE

7.1.1.3 DENNEBOOM/MAMELODI EAST TAXI RANK (Origin), CENTURION TAXI RANK (Destination) -

GPTSHMATA1926(1001MY1001KT00052120)FROM DENNEBOOM/MAMELODI EAST MAIN TAXI RANK, LOAD, PROCEED INTO MASAKHANE ROAD, PROCEED INTO WATLOO ROAD, PROCEED INTO WATERMEYER ROAD, PROCEED AND TURN RIGHT INTO N4 WEST, PROCEED ANDD TURN LEFT INTO N1 SOUTH, PROCEED AND OFFRAMP LEFT INTO JOHN VOSTER DRIVE, PROCEED AND TURN RIGHT INTO LENCHEN AVENUE, TURN LEFT INTO SOUTH STREET, TURN LEFT INTO CENTURION MAIN TAXI RANK, OFFLOAD AND LOAD.

RETURN TRIP.

FROM CENTURION MAIN TAXI RANK, LOAD, TURN RIGHT INTO SOUTH STREET, PROCEED AND TURN RIGHT INTO HEUEEL STREET, PROCEED AND TURN LEFT INTO JOHN VOSTER DRIVE, PROCEED AND TURN LEFT INTO N1 NORTH, PROCEED AND TURN LEFT INTO N4 EAST, PROCEED AND TURN LEFT INTO WATERMEYER ROAD, PROCEED AINTO WATLOO ROAD, TURN LEFT INTO ZASM STREET, PROCEED AND TURN RIGHT INTO MASAKHANE ROAD, PROCEED AND ENTER DENNEBOOM STATION MAIN TAXI RANK, OFFLOAD AND LOAD,

7.1.1.3 DENNEBOOM/MAMELODI EAST TAXI RANK (Origin), HAMMANSKRAAL/KOPANONG MAIN TAXI RANK (Destination) - GPTSHMATA1928(1001MY1001N100052122)FROM DENNEBOOM STATION MAIN TAXI RANK, LOAD, TURN LEFT INTO TSAMAYA ROAD, PROCEED STRAIGHT INTO STORMVOEL STREET, PROCEED AND TURN RIGHT INTO N1 NORTH, PROCEED TURN LEFT AT WALLMANSTHAL OFF RAMP, TURN RIGHT INTO R101 NORTH, PROCEED AND CROSS DOUGLAS ROAD, PROCEED AND TURN LEFT INTO HAMMANSKRAAL/KOPANONG MAIN TAXI RANK.

FROM HAMMANSKRAAL KOPANONG MAIN TAXI RANK, LOAD, TURN RIGHT INTO HERMAN STREET, TURN RIGHT INTO R101, TURN LEFT TOWARDS WALLMANSTHAL ROAD, PROCEED AND TURN RIGHT INTO N1 SOUTH, PROCEED AND TURN LEFT INTO STORMVOEL/MAMELODI OFF RAMP, PROCEED AND TURN LEFT STORMVOEL ROAD, PROCEED AND TURN RIGHT INTO MASAKHANE ROAD, TURN RIGHT INTO ZASM STREET, PROCEE INTO DENNEBOOM MAIN TAXI RANK. OFFLOAD AND LOAD

7.1.1.3 DENNEBOOM/MAMELODI EAST TAXI RANK (Origin), MIDRAND/ALEXANDRA/SANDTON CITY (Destination) -GPTSHMATA1927(1001MY1001KO10052121)FROM DENNEBOOM/MAMELODI EAST MAIN TAXI RANK, LOAD, PROCEED INTO MASAKHANE ROAD, PROCEED INTO WATLOO ROAD, PROCEED STRAIGHT INTO WATERMEYER ROAD, PROCEED AND TURN RIGHT INTO N4 WEST, PROCEED AND TURN LEFT N1 SOUTH, PROCEED AND PASS CENTURION, PROCEED TURN LEFT INTO OLD JOHANNESBURG ROAD, PROCEED AND TURN RIGHT INTO BRAKFONTEIN ROAD, PROCEED AND TURN LEFT INTO OLD JOHANNESBURG ROAD. PROCEED AND TURN RIGHT INTO R562 WEST, TURN LEFT INTO NOORDWYK LEYER ROAD, PLROCEED AND TURN LEFT INTO VODACOM BOULEVARD, OFFLOAD ONLY, TURN BACK INTO BOULEVARD ROAD, PROCEED AND TURN LEFT INTO NOORDWYK LEYER ROAD, PROCEED AND TURN LEFT INTO NEW ROAD AVENUE, PROCEED AND TURN RIGHT INTO OLD PRETORIA MAIN ROAD, PROCEED AND TURN LEFT INTO SUID STREET, PROCEED INTO MIDRAND TAXI RANK. OFFLOAD ONLY, TURN RIGHT INTO SUID STREET, TURN LEFT INTO OLD PRETORIA MAIN ROAD, PROCEED AND TURN RIGHT INTO ALLENDALE ROAD, TURN LEFT MI SOUTH PROCEED AND OFFRAMP LEFT INTO WOODMEAD ROAD, PROCEED AND TURN LEFT INTO WOODMEAD DRIVE, PROCEED AND TURN RIGHT INTO PRETORIA MAIN ROAD, PROCEED AND TURN LEFT INTO WATT AVENUE, PROCEED AND TURN LEFT INTO THIRD AVENUE, PROCEED INTO ALEXANDER MAIN TAXI RANK, OFFLOAD ONLY, PROCEED AND TURN RIGHT INTO THIRD AVENUE, PROCEED AND TURN LEFT INTO OLD PRETORIA MAIN ROAD, PROCEED AND TURN RIGHT INTO M85 (ARTRIGHT DRIVE), PROCEED AND TURN LEFT INTO KATHERINE AVENUE, TURN RIGHT SANDTON CITY MAIN TAXI RANK, OFFLOAD AND LOAD.

RETURN BACK USING SAME ROUTE.

7.1.1.3 DENNEBOOM/MAMELODI EAST TAXI RANK (Origin), ONBEKEND/WELBEKEND TEMPORARY ALLOCATED TAXI RANK (Destination) - GPTSHMATA1924(1001MY1205UD00052118)FROM DENNEBOOM/MAMELODI EAST TAXI RANK LOAD, PROCEED AND JOIN MASAKHANE ROAD, PROCEED AND JOIN SIMON VER MOOTEN ROAD DROP OFF AND LOAD, PROCEED AND TURN LEFT INTO LYWOOD ROAD DROP OFF AND LOAD, PROCEED AND TURN RIGHT INTO HANS STRYDOM ROAD DROP OFF AND LOAD, PROCEED AND TURN LEFT INTO GARSFONTEIN ROAD DROP OFF AND LOAD, PROCEED AND PASS PRETORIA EAST HOSPITAL DROP OFF AND LOAD, PASS WOODLANDS BOULEVARD, MOOIKLOOF, RIETFONTIEN, GROOTFONTEIN, TIERPOORT, PROCEED AND TURN LEFT INTO R25 TO BRONKHORSPRUIT, PROCEED AND TURN LEFT INTO M6(LYNWOOD ROAD) DROP OFF AND LOAD.

RETURN BACK THE SAME ROUTE, DROP OFF AND LOAD.

7.1.1.4 DENNEBOOM/MAMELODI EAST TAXI RANK (Origin), BROOKLYN TAXI RANK (Destination) -GPTSHMATA1925(1001MY1000L300052119)FROM DENNEBOOM/MAMELODI EAST TAXI RANK LOAD, PROCEED AND JOIN MASAKHANE ROAD, PROCEED AND JOIN SIMON VER MOOTEN ROAD DROP OFF AND LOAD, PROCEED AND TURN RIGHT INTO N4, TO PRETORIA, PROCEED AND TURN LEFT INTO GORDON ROAD DROP OFF AND LOAD, PROCEED AND JOIN DUNCAN ROAD DROP OFF AND LOAD, PROCEED UPTO BROOKLYN SHOPPING CENTRE TAXI RANK DROP OFF AND LOAD.

RETURN ROUTE:

FROM BROOKLYN SHOPPING CENTRE TAXI RANK LOAD, PROCEED INTO DUNCAN STREET, PROCEED AND TURN RIGHT INTO LYNWOOD ROAD DROP OFF AND LOAD, PROCEED AND TURN LEFT INTO LYNBURN ROAD DROP OFF AND LOAD, PROCEED TURN RIGHT INTO WATER MEYER STREET DROP OFF AND LOAD, PROCEED AND JOIN WATLOO ROAD, TURN LEFT INTO ZASM ROAD, PROCEED STRAIGHT INTO DENNEBOOM/MAMELODI EAST TAXI RANK.

7.1.1.4 DENNEBOOM/MAMELODI EAST TAXI RANK (Origin), WOODLOANDS/MORELETA EAST TEMPORARY ALLOCATED TAXI RANK (Destination) - GPTSHMATA1923(1001MY1205MW00052116)FROM DENNEBOOM/MAMELODI EAST TAXI RANK LOAD, PROCEED AND JOIN MASAKHANE ROAD, TURN LEFT INTO SIMON VER MOOTEN ROAD DROP OFF AND LOAD, PROCEED AND TURN LEFT INTO OLD PRETORIA ROAD DROP OFF AND LOAD, PROCEED AND TURN LEFT INTO OLD PRETORIA ROAD DROP OFF AND LOAD, PROCEED TURN RIGHT INTO LIBERTAS ROAD DROP OFF AND LOAD, PROCEED TURN RIGHT INTO LIBERTAS ROAD DROP OFF AND LOAD, PROCEED TURN STELLENBERG AVENUE DROP OFF AND LOAD, PROCEED AND TURN RIGHT INTO HANS STRYDOM ROAD DROP OFF AND LOAD, PROCEED AND TURN LEFT INTO OLYMPUS DRIVE DROP OFF AND LOAD, PROCEED AND JOIN DEVILLE BOIS MARVIL DRIVE DROP OFF AND LOAD, PROCEED AND PROCEED AND TURN RIGHT UPTO OLIVEWOOD CENTRE DROP OFF AND LOAD, PROCEED STRAIGHT UPTO ELARDUS PARK SHOPPING CENTRE DROP OFF AND LOAD.

RETURN BACK THE SAME ROUTE, DROP OFF AND LOAD.

7.1.1.4 DENNEBOOM/MAMELODI EAST TAXI RANK (Origin), ELARDUSPARK VIA MORELETA PARK TEMPORARY ALLOCATED TAXI RANK (Destination) - GPTSHMATA1922(1001MY1205MT00052115)FROM DENNEBOOM/MAMELODI EAST TAXI RANK LOAD, PROCEED AND JOIN MASAKHANE ROAD, PROCEED AND JOIN WATLOO ROAD, PROCEED AND JOIN WATER MEYER STREET DROP OFF AND LOAD, PROCEED AND TURN RIGHT INTO CUSSONIA STREET DROP OFF AND LOAD, PROCEED AND TURN LEFT INTO MEIRING NAUDE STREET DROP OFF AND LOAD, PROCEED AND CROSS LYNWOOD ROAD, PROCEED STRAIGHT INTO N1 SOUTH, PROCEED STRIAGHT AND TURN LEFT INTO DELMAS OFF RAMP, TURN RIGHT INTO ELARDUS PARK SHOPPING CENTRE DROP OFF AND LOAD.

RETURN BACK THE SAME ROUTE, DROP OFF AND LOAD.

7.1.1.4 DENNEBOOM/MAMELODI EAST TAXI RANK (Origin), CONSTANTIA PARK TEMPORARY ALLOCATED TAXI RANK (Destination) - GPTSHMATA1921(1001MY1205OE00052114)FROM DENNEBOOM/MAMELODI EAST TAXI RANK LOAD, PROCEED AND JOIN MASAKHANE ROAD, PROCEED AND JOIN SIMON VER MOOTEN ROAD DROP OFF AND LOAD, PROCEED AND TURN RIGHT INTO LYNWOOD ROAD DROP OFF AND LOAD, PROCEED AND TURN LEFT INTO GENERAL LOUIS BOTHA AVENUE DROP OFF AND LOAD, PROCEED STRAIGHT AND TURN LEFT INTO ATTER BURY ROAD DROP OFF AND LOAD, PROCEED TURN RIGHT INTO WINDSOR DRIVE DROP OFF AND LOAD, PROCEED AND TURN RIGHT INTO JAQUELINE STREET DROP OFF AND LOAD, PROCEED TURN LEFT INTO SERENE STREET DROP OFF AND LOAD, PROCEED AND TURN LEFT INTO SERENE STREET DROP OFF AND LOAD, PROCEED AND TURN LEFT INTO ISIE SMUTS STREET DROP OFF AND LOAD, PROCEED AND TURN LEFT INTO DUVERNOY STREET DROP OFF AND LOAD, PROCEED STRAIGHT INTO CONSTANTIA PARK TEMPORARY ALLOCATED TAXI RANK DROP OFF AND LOAD.

RETURN BACK THE SAME ROUTE, DROP OFF AND LOAD.

7.1.1.4 DENNEBOOM/MAMELODI EAST TAXI RANK (Origin), SILVERLAKE TEMORARY ALLOCATED TAXI RANK (Destination) - GPTSHMATA1920A1(1001MY1000MM00052113)FROM DENNEBOOM/MAMELODI EAST TAXI RANK LOAD, PROCEED INTO MASAKHANE ROAD, PROCEED AND JOIN SIMON VER MOOTEN ROAD DROP OFF AND LOAD, PROCEED AND TURN LEFT INTO OLD PRETORIA ROAD DROP OFF AND LOAD, PROCEED AND TURN RIGHT INTO LIBERTAS ROAD DROP OFF AND LOAD, PROCEED AND TURN LEFT INTO STELLENBERG ROAD DROP OFF AND LOAD, PROCEED AND PASS HANSDRIJDOM ROAD, PROCEED INTO TRADE CENTRE DROP OFF AND LOAD.

RETURN BACK THE SAME ROUTE, DROP OFF AND LOAD.

7.1.1.4 DENNEBOOM/MAMELODI EAST TAXI RANK (Origin), ERASMUS KLOOF TAXI RANK (Destination) -GPTSHMATA1919(1001MY10011Q00052099)FROM DENNEBOOM/MAMELODI EAST TAXI RANK LOAD, PROCEED INTO MASAKHANE ROAD, TURN LEFT INTO SIMON VER MOOTEN ROAD DROP OFF AND LOAD, PROCEED STRAIGHT AND TURN LEFT INTO LYNWOOD ROAD DROP OFF AND LOAD, TURN RIGHT INTO HANS STRYDOM ROAD DROP OFF AND LOAD, PROCEED AND TURN LEFT INTO DELFY STREET DROP OFF AND LOAD, PROCEED AND TURN RIGHT INTO RUBEN STEIN ROAD DROP OFF AND LOAD, PROCEED STRAIGHT INTO ERASMUS KLOOF TAXI RANK DROP OFF AND LOAD.

RETURN BACK THE SAME ROUTE, AND DROPPING OFF AND LOAD.

7.1.1.4 DENNEBOOM/MAMELODI EAST TAXI RANK (Origin), SILVERLAKE TEMORARY ALLOCATED TAXI RANK (Destination) - GPTSHMATA1920(1001MY1000MM00052112)FROM DENNEBOOM/MAMELODI EAST TAXI RANK LOAD, PROCEED AND JOIN MASAKHANE ROAD, PROCEED AND JOIN SIMON VER MOOTEN ROAD DROP OFF AND LOAD, PROCEED AND TURN LEFT INTO LYNWOOD ROAD DROP OFF AND LOAD, PROCEED AND PASS HANSDRIJDOM ROAD, PROCEED STRAIGHT INTO SILVERLAKE TEMPORARY ALLOCATED TAXI RANK DROP OFF AND LOAD.

RETURN

FROM SILVERLAKE TEMPORARY ALLOCATED TAXI RANK LOAD, PROCEED AND JOIN LYNWOOD ROAD, PROCEED STRAIGHT AND TURN RIGHT INTO SIMON VER MOOTEN ROAD DROP OFF AND LOAD, PROCEED AND JOIN ZASAM STREET DROP OFF AND LOAD, PROCEED AND TURN RIGHT INTO MASAKHANE ROAD, PROCEED INTO DENNEBOOM/MAMELODI EAST TAXI RANK.

7.1.1.4 DENNEBOOM/MAMELODI EAST TAXI RANK (Origin), WATERKLOOF VIA LYNWOOD ROAD (BROOKLYN SHOPPING CENTRE) (Destination) - GPTSHMATA1918(1001MY1205O400052098)FROM DENNEBOOM/MAMELODI EAST TAXI RANK LOAD, PROCEED INTO MASAKHANE ROAD, PROCEED AND JOIN WATLOO ROAD, PROCEED AND JOIN WATER MEYER ROAD DROP OFF AND LOAD, PROCEED AND JOIN LYNBURG STREET DROP OFF AND LOAD, PROCEED AND TURN LEFT INTO GLENWOOD ROAD DROP OFF AND LOAD, TURN RIGHT INTO LYNWOOD ROAD DROP OFF AND LOAD, PROCEED STRAIGHT AND TURN LEFT INTO DUNCAN ROAD DROP OFF AND LOAD, TURN LEFT INTO CROWN STREET DROP OFF AND LOAD, PROCEED AND TURN RIGHT INTO BROOKLYN SHOPPING CENTRE DROP OFF AND LOAD.

RETURN BACK THE SAME ROUTE, DROP OFF AND LOAD.

7.1.1.4 DENNEBOOM STATION MAIN TAXI RANK (Origin), NEW ROAD\B3 TEMPORARY ALLOCATED TAXI RANK (Destination) - GPTSHMATA1915(1001MY13743Y00052095)FROM DENNEBOOM STATION MAIN TAXI RANK LOAD, TURN LEFT INTO TSAMAYA ROAD ,TURN RIGHT INTO MAKHUBELA STREET, DROP OFF AND LOAD,TURN LEFT INTO SHABANGU STREET, DROP OFF AND LOAD, TURN RIGHT INTO SIBANDA STREET, DROP OFF AND LOAD, PROCEED AND TURN RIGHT INTO MASEHLE STREET, DROP OFF AND LOAD, TURN RIGHT INTO KUBONE STREET, DROP OFF AND LOAD,

RETURN

FROM KUBONE STREET, PROCEED INTO MAKHUBELA STREET, DROP OFF AND LOAD, PROCEED AND TURN LEFT INTO TSAMAYA ROAD, DROP OFF AND LOAD, TURN RIGHT INTO DENNEBOOM STATION MAIN TAXI RANK.DROP OFF AND LOAD.

7.1.1.4 DENNEBOOM/MAMELODI EAST TAXI RANK (Origin), WATERKLOOF VIA HYPERAMA (INFORMALTAXI RANK) (Destination) - GPTSHMATA1917(1001MY1205O400052097)FROM DENNEBOOM/MAMELODI EAST TAXI RANK LOAD, PROCEED INTO MASAKHANE ROAD, DROP OFF AND LOAD PROCEED AND JOIN WATLOO ROAD, DROP OFF AND LOAD, PROCEED AND JOIN WATER MEYER STREET, DROP OFF AND LOAD, TURN LEFT INTO GLENWOOD ROAD, DROP OFF AND LOAD PROCEED AND TURN RIGHT INTO INGERSOL ROAD DROP OFF AND LOAD, PROCEED AND JOIN LOIS AVENUE DROP OFF AND LOAD, PROCEED STRAIGHT AND TURN RIGHT INTO HYPERAMA SHOPPING CENTRE DROP OFF AND LOAD.

RETURN BACK THE SAME ROUTE TO DENNEBOOM/ MAMELODI EAST TAXI RANK DROP OFF AND LOAD.

1) AOGPGP0120859 2) MS MAKOBE 6106235275087	 STAND NO 34052, 39 MONATO STREET,
5	MAMELODI. 0122 MAMELODI AMALGAMATED TAXI
4) not available New OL6)	ASSOCIATION 5) 1 x 15 (Seating) Gazette Number: GPGTSHW816 (13 Dec 2016)

7.1.) Proposed List of Routes

7.1.1.) Minibus taxi-type service

7.1.1.1. DENNEBOOM/MAMELODI EAST TAXI RANK (Origin), WATERKLOOF VIA HYPERAMA (INFORMALTAXI RANK) (Destination) - GPTSHMATA1917(1001MY1205O400052097)FROM DENNEBOOM/MAMELODI EAST TAXI RANK LOAD, PROCEED INTO MASAKHANE ROAD, DROP OFF AND LOAD PROCEED AND JOIN WATLOO ROAD, DROP OFF AND LOAD, PROCEED AND JOIN WATER MEYER STREET, DROP OFF AND LOAD, TURN LEFT INTO GLENWOOD ROAD, DROP OFF AND LOAD PROCEED AND TURN RIGHT INTO INGERSOL ROAD DROP OFF AND LOAD, PROCEED AND JOIN LOIS AVENUE DROP OFF AND LOAD, PROCEED STRAIGHT AND TURN RIGHT INTO HYPERAMA SHOPPING CENTRE DROP OFF AND LOAD. RETURN BACK THE SAME ROUTE TO DENNEBOOM/ MAMELODI EAST TAXI RANK DROP OFF AND LOAD.

7.1.1.2. DENNEBOOM STATION MAIN TAXI RANK (Origin), NEW ROAD\B3 TEMPORARY ALLOCATED TAXI RANK (Destination) - GPTSHMATA1915(1001MY13743Y00052095)FROM DENNEBOOM STATION MAIN TAXI RANK LOAD, TURN LEFT INTO TSAMAYA ROAD ,TURN RIGHT INTO MAKHUBELA STREET, DROP OFF AND LOAD,TURN LEFT INTO SHABANGU STREET, DROP OFF AND LOAD, TURN RIGHT INTO SIBANDA STREET, DROP OFF AND LOAD, PROCEED AND TURN RIGHT INTO MASEHLE STREET, DROP OFF AND LOAD, TURN RIGHT INTO KUBONE STREET, DROP OFF AND LOAD,

RETURN

FROM KUBONE STREET, PROCEED INTO MAKHUBELA STREET, DROP OFF AND LOAD, PROCEED AND TURN LEFT INTO TSAMAYA ROAD, DROP OFF AND LOAD, TURN RIGHT INTO DENNEBOOM STATION MAIN TAXI RANK.DROP OFF AND LOAD.

7.1.1.3. DENNEBOOM/MAMELODI EAST TAXI RANK (Origin), WATERKLOOF VIA LYNWOOD ROAD (BROOKLYN SHOPPING CENTRE) (Destination) - GPTSHMATA1918(1001MY1205O400052098)FROM DENNEBOOM/MAMELODI EAST TAXI RANK LOAD, PROCEED INTO MASAKHANE ROAD, PROCEED AND JOIN WATLOO ROAD, PROCEED AND JOIN WATER MEYER ROAD DROP OFF AND LOAD, PROCEED AND JOIN LYNBURG STREET DROP OFF AND LOAD, PROCEED AND TURN LEFT INTO GLENWOOD ROAD DROP OFF AND LOAD, TURN RIGHT INTO LYNWOOD ROAD DROP OFF AND LOAD, PROCEED STRAIGHT AND TURN LEFT INTO DUNCAN ROAD DROP OFF AND LOAD, TURN LEFT INTO CROWN STREET DROP OFF AND LOAD, PROCEED AND TURN RIGHT INTO BROOKLYN SHOPPING CENTRE DROP OFF AND LOAD.

RETURN BACK THE SAME ROUTE, DROP OFF AND LOAD.

7.1.1.4. DENNEBOOM/MAMELODI EAST TAXI RANK (Origin), SILVERLAKE TEMORARY ALLOCATED TAXI RANK (Destination) - GPTSHMATA1920(1001MY1000MM00052112)FROM DENNEBOOM/MAMELODI EAST TAXI RANK LOAD, PROCEED AND JOIN MASAKHANE ROAD, PROCEED AND JOIN SIMON VER MOOTEN ROAD DROP OFF AND LOAD, PROCEED AND TURN LEFT INTO LYNWOOD ROAD DROP OFF AND LOAD, PROCEED AND PASS HANSDRIJDOM ROAD, PROCEED STRAIGHT INTO SILVERLAKE TEMPORARY ALLOCATED TAXI RANK DROP OFF AND LOAD.

RETURN

FROM SILVERLAKE TEMPORARY ALLOCATED TAXI RANK LOAD, PROCEED AND JOIN LYNWOOD ROAD, PROCEED STRAIGHT AND TURN RIGHT INTO SIMON VER MOOTEN ROAD DROP OFF AND LOAD, PROCEED AND JOIN ZASAM STREET DROP OFF AND LOAD, PROCEED AND TURN RIGHT INTO MASAKHANE ROAD, PROCEED INTO DENNEBOOM/MAMELODI EAST TAXI RANK.

7.1.1.5. DENNEBOOM/MAMELODI EAST TAXI RANK (Origin), ERASMUS KLOOF TAXI RANK (Destination) -GPTSHMATA1919(1001MY10011Q00052099)FROM DENNEBOOM/MAMELODI EAST TAXI RANK LOAD, PROCEED INTO MASAKHANE ROAD, TURN LEFT INTO SIMON VER MOOTEN ROAD DROP OFF AND LOAD, PROCEED STRAIGHT AND TURN LEFT INTO LYNWOOD ROAD DROP OFF AND LOAD, TURN RIGHT INTO HANS STRYDOM ROAD DROP OFF AND LOAD, PROCEED AND TURN LEFT INTO DELFY STREET DROP OFF AND LOAD, PROCEED AND TURN RIGHT INTO RUBEN STEIN ROAD DROP OFF AND LOAD, PROCEED STRAIGHT INTO ERASMUS KLOOF TAXI RANK DROP OFF AND LOAD.

RETURN BACK THE SAME ROUTE, AND DROPPING OFF AND LOAD.

7.1.1.6. DENNEBOOM/MAMELODI EAST TAXI RANK (Origin), SILVERLAKE TEMORARY ALLOCATED TAXI RANK (Destination) - GPTSHMATA1920A1(1001MY1000MM00052113)FROM DENNEBOOM/MAMELODI EAST TAXI RANK LOAD, PROCEED INTO MASAKHANE ROAD, PROCEED AND JOIN SIMON VER MOOTEN ROAD DROP OFF AND LOAD, PROCEED AND TURN LEFT INTO OLD PRETORIA ROAD DROP OFF AND LOAD, PROCEED AND TURN RIGHT INTO LIBERTAS ROAD DROP OFF AND LOAD, PROCEED AND TURN LEFT INTO STELLENBERG ROAD DROP OFF AND LOAD, PROCEED AND PASS HANSDRIJDOM ROAD, PROCEED INTO TRADE CENTRE DROP OFF AND LOAD.

RETURN BACK THE SAME ROUTE, DROP OFF AND LOAD.

7.1.1.7. DENNEBOOM/MAMELODI EAST TAXI RANK (Origin), CONSTANTIA PARK TEMPORARY ALLOCATED TAXI RANK (Destination) - GPTSHMATA1921(1001MY1205OE00052114)FROM DENNEBOOM/MAMELODI EAST TAXI RANK LOAD, PROCEED AND JOIN MASAKHANE ROAD, PROCEED AND JOIN SIMON VER MOOTEN ROAD DROP OFF AND LOAD, PROCEED AND TURN RIGHT INTO LYNWOOD ROAD DROP OFF AND LOAD, PROCEED AND TURN 106

LEFT INTO GENERAL LOUIS BOTHA AVENUE DROP OFF AND LOAD, PROCEED STRAIGHT AND TURN LEFT INTO ATTER BURY ROAD DROP OFF AND LOAD, PROCEED TURN RIGHT INTO WINDSOR DRIVE DROP OFF AND LOAD, PROCEED AND TURN RIGHT INTO JAQUELINE STREET DROP OFF AND LOAD, PROCEED TURN LEFT INTO SERENE STREET DROP OFF AND LOAD, PROCEED AND TURN LEFT INTO ISIE SMUTS STREET DROP OFF AND LOAD, PROCEED AND TURN LEFT INTO DUVERNOY STREET DROP OFF AND LOAD, PROCEED STRAIGHT INTO CONSTANTIA PARK TEMPORARY ALLOCATED TAXI RANK DROP OFF AND LOAD.

RETURN BACK THE SAME ROUTE, DROP OFF AND LOAD.

7.1.1.8. DENNEBOOM/MAMELODI EAST TAXI RANK (Origin), ELARDUSPARK VIA MORELETA PARK TEMPORARY ALLOCATED TAXI RANK (Destination) - GPTSHMATA1922(1001MY1205MT00052115)FROM DENNEBOOM/MAMELODI EAST TAXI RANK LOAD, PROCEED AND JOIN MASAKHANE ROAD, PROCEED AND JOIN WATLOO ROAD, PROCEED AND JOIN WATER MEYER STREET DROP OFF AND LOAD, PROCEED AND TURN RIGHT INTO CUSSONIA STREET DROP OFF AND LOAD, PROCEED AND TURN LEFT INTO MEIRING NAUDE STREET DROP OFF AND LOAD, PROCEED AND CROSS LYNWOOD ROAD, PROCEED STRAIGHT INTO N1 SOUTH, PROCEED STRIAGHT AND TURN LEFT INTO DELMAS OFF RAMP, TURN RIGHT INTO ELARDUS PARK SHOPPING CENTRE DROP OFF AND LOAD.

RETURN BACK THE SAME ROUTE, DROP OFF AND LOAD.

7.1.1.9. DENNEBOOM/MAMELODI EAST TAXI RANK (Origin), WOODLOANDS/MORELETA EAST TEMPORARY ALLOCATED TAXI RANK (Destination) - GPTSHMATA1923(1001MY1205MW00052116)FROM DENNEBOOM/MAMELODI EAST TAXI RANK LOAD, PROCEED AND JOIN MASAKHANE ROAD, TURN LEFT INTO SIMON VER MOOTEN ROAD DROP OFF AND LOAD, PROCEED AND TURN LEFT INTO OLD PRETORIA ROAD DROP OFF AND LOAD, PROCEED TURN RIGHT INTO LIBERTAS ROAD DROP OFF AND LOAD, PROCEED TURN LEFT INTO STELLENBERG AVENUE DROP OFF AND LOAD, PROCEED AND TURN RIGHT INTO HANS STRYDOM ROAD DROP OFF AND LOAD, PROCEED AND TURN LEFT INTO OL YMPUS DRIVE DROP OFF AND LOAD, PROCEED AND JOIN DEVILLE BOIS MARVIL DRIVE DROP OFF AND LOAD, PROCEED AND PROCEED AND PROCEED AND S BOULEVARD AND GOLF COURT DROP OFF AND LOAD, PROCEED STRAIGHT UPTO OLIVEWOOD CENTRE DROP OFF AND LOAD, PROCEED STRAIGHT UPTO ELARDUS PARK SHOPPING CENTRE DROP OFF AND LOAD.

RETURN BACK THE SAME ROUTE, DROP OFF AND LOAD.

7.1.1.1 DENNEBOOM/MAMELODI EAST TAXI RANK (Origin), BROOKLYN TAXI RANK (Destination) -GPTSHMATA1925(1001MY1000L300052119)FROM DENNEBOOM/MAMELODI EAST TAXI RANK LOAD, PROCEED AND JOIN MASAKHANE ROAD, PROCEED AND JOIN SIMON VER MOOTEN ROAD DROP OFF AND LOAD, PROCEED AND TURN RIGHT INTO N4, TO PRETORIA, PROCEED AND TURN LEFT INTO GORDON ROAD DROP OFF AND LOAD, PROCEED AND JOIN DUNCAN ROAD DROP OFF AND LOAD, PROCEED UPTO BROOKLYN SHOPPING CENTRE TAXI RANK DROP OFF AND LOAD.

RETURN ROUTE:

FROM BROOKLYN SHOPPING CENTRE TAXI RANK LOAD, PROCEED INTO DUNCAN STREET, PROCEED AND TURN RIGHT INTO LYNWOOD ROAD DROP OFF AND LOAD, PROCEED AND TURN LEFT INTO LYNBURN ROAD DROP OFF AND LOAD, PROCEED TURN RIGHT INTO WATER MEYER STREET DROP OFF AND LOAD, PROCEED AND JOIN WATLOO ROAD, TURN LEFT INTO ZASM ROAD, PROCEED STRAIGHT INTO DENNEBOOM/MAMELODI EAST TAXI RANK.

7.1.1.1 DENNEBOOM/MAMELODI EAST TAXI RANK (Origin), ONBEKEND/WELBEKEND TEMPORARY ALLOCATED TAXI RANK (Destination) - GPTSHMATA1924(1001MY1205UD00052118)FROM DENNEBOOM/MAMELODI EAST TAXI RANK LOAD, PROCEED AND JOIN MASAKHANE ROAD, PROCEED AND JOIN SIMON VER MOOTEN ROAD DROP OFF AND LOAD, PROCEED AND TURN LEFT INTO LYWOOD ROAD DROP OFF AND LOAD, PROCEED AND TURN RIGHT INTO HANS STRYDOM ROAD DROP OFF AND LOAD, PROCEED AND TURN LEFT INTO GARSFONTEIN ROAD DROP OFF AND LOAD, PROCEED AND PASS PRETORIA EAST HOSPITAL DROP OFF AND LOAD, PASS WOODLANDS BOULEVARD, MOOIKLOOF, RIETFONTIEN, GROOTFONTEIN, TIERPOORT, PROCEED AND TURN LEFT INTO R25 TO BRONKHORSPRUIT, PROCEED AND TURN LEFT INTO M6(LYNWOOD ROAD) DROP OFF AND LOAD.

RETURN BACK THE SAME ROUTE, DROP OFF AND LOAD.

7.1.1.1 DENNEBOOM/MAMELODI EAST TAXI RANK (Origin), HAMMANSKRAAL/KOPANONG MAIN TAXI RANK (Destination) - GPTSHMATA1928(1001MY1001N100052122)FROM DENNEBOOM STATION MAIN TAXI RANK, LOAD, TURN LEFT INTO TSAMAYA ROAD, PROCEED STRAIGHT INTO STORMVOEL STREET, PROCEED AND TURN RIGHT INTO N1 NORTH, PROCEED TURN LEFT AT WALLMANSTHAL OFF RAMP, TURN RIGHT INTO R101 NORTH, PROCEED AND CROSS DOUGLAS ROAD, PROCEED AND TURN LEFT INTO HAMMANSKRAAL/KOPANONG MAIN TAXI RANK.

FROM HAMMANSKRAAL KOPANONG MAIN TAXI RANK, LOAD, TURN RIGHT INTO HERMAN STREET, TURN RIGHT INTO R101, TURN LEFT TOWARDS WALLMANSTHAL ROAD, PROCEED AND TURN RIGHT INTO N1 SOUTH, PROCEED AND TURN LEFT INTO STORMVOEL/MAMELODI OFF RAMP, PROCEED AND TURN LEFT STORMVOEL ROAD, PROCEED AND TURN RIGHT INTO MASAKHANE ROAD, TURN RIGHT INTO ZASM STREET, PROCEE INTO DENNEBOOM MAIN TAXI RANK. OFFLOAD AND LOAD

7.1.1.1 DENNEBOOM/MAMELODI EAST TAXI RANK (Origin), CENTURION TAXI RANK (Destination) -GPTSHMATA1926(1001MY1001KT00052120)FROM DENNEBOOM/MAMELODI EAST MAIN TAXI RANK, LOAD, PROCEED INTO MASAKHANE ROAD, PROCEED INTO WATLOO ROAD, PROCEED INTO WATERMEYER ROAD, PROCEED AND TURN RIGHT INTO N4 WEST, PROCEED ANDD TURN LEFT INTO N1 SOUTH, PROCEED AND OFFRAMP LEFT INTO JOHN VOSTER DRIVE, PROCEED AND TURN RIGHT INTO LENCHEN AVENUE, TURN LEFT INTO SOUTH STREET, TURN LEFT INTO CENTURION MAIN TAXI RANK, OFFLOAD AND LOAD.

RETURN TRIP.

FROM CENTURION MAIN TAXI RANK, LOAD, TURN RIGHT INTO SOUTH STREET, PROCEED AND TURN RIGHT INTO HEUEEL STREET, PROCEED AND TURN LEFT INTO JOHN VOSTER DRIVE, PROCEED AND TURN LEFT INTO N1 NORTH, PROCEED AND TURN LEFT INTO N4 EAST, PROCEED AND TURN LEFT INTO WATERMEYER ROAD, PROCEED AINTO WATLOO ROAD, TURN LEFT INTO ZASM STREET, PROCEED AND TURN RIGHT INTO MASAKHANE ROAD, PROCEED AND ENTER DENNEBOOM STATION MAIN TAXI RANK, OFFLOAD AND LOAD,

7.1.1.1 DENNEBOOM/MAMELODI EAST TAXI RANK (Origin), MIDRAND/ALEXANDRA/SANDTON CITY (Destination) -GPTSHMATA1927(1001MY1001KO10052121)FROM DENNEBOOM/MAMELODI EAST MAIN TAXI RANK, LOAD, PROCEED INTO MASAKHANE ROAD, PROCEED INTO WATLOO ROAD, PROCEED STRAIGHT INTO WATERMEYER ROAD, PROCEED AND TURN RIGHT INTO N4 WEST, PROCEED AND TURN LEFT N1 SOUTH, PROCEED AND PASS CENTURION, PROCEED TURN LEFT INTO OLD JOHANNESBURG ROAD, PROCEED AND TURN RIGHT INTO BRAKFONTEIN ROAD, PROCEED AND TURN LEFT INTO OLD JOHANNESBURG ROAD, PROCEED AND TURN RIGHT INTO R562 WEST, TURN LEFT INTO NOORDWYK LEYER ROAD, PLROCEED AND TURN LEFT INTO VODACOM BOULEVARD, OFFLOAD ONLY, TURN BACK INTO BOULEVARD ROAD, PROCEED AND TURN LEFT INTO NOORDWYK LEYER ROAD, PROCEED AND TURN LEFT INTO NEW ROAD AVENUE, PROCEED AND TURN RIGHT INTO OLD PRETORIA MAIN ROAD, PROCEED AND TURN LEFT INTO SUID STREET, PROCEED INTO MIDRAND TAXI RANK, OFFLOAD ONLY, TURN RIGHT INTO SUID STREET, TURN LEFT INTO OLD PRETORIA MAIN ROAD, PROCEED AND TURN RIGHT INTO ALLENDALE ROAD, TURN LEFT MI SOUTH. PROCEED AND OFFRAMP LEFT INTO WOODMEAD ROAD, PROCEED AND TURN LEFT INTO WOODMEAD DRIVE, PROCEED AND TURN RIGHT INTO PRETORIA MAIN ROAD, PROCEED AND TURN LEFT INTO WATT AVENUE, PROCEED AND TURN LEFT INTO THIRD AVENUE, PROCEED INTO ALEXANDER MAIN TAXI RANK, OFFLOAD ONLY, PROCEED AND TURN RIGHT INTO THIRD AVENUE, PROCEED AND TURN LEFT INTO OLD PRETORIA MAIN ROAD, PROCEED AND TURN RIGHT INTO M85 (ARTRIGHT DRIVE), PROCEED AND TURN LEFT INTO KATHERINE AVENUE, TURN RIGHT SANDTON CITY MAIN TAXI RANK, OFFLOAD AND LOAD.

RETURN BACK USING SAME ROUTE.

7.1.1.1 DENNEBOOM STATION MAIN TAXI RANK (Origin), EKANGALA TEMPORARY ALLOCATED TAXI RANK (Destination) - GPTSHMATA1929(1001MY1201D410052123)FROM DENNEBOOM STATION LOAD, TURN RIGHT INTO TSAMAYA ROAD, PROCEED AND TURN LEFT INTO BAVIAAN ROAD,PROCEED AND RIGHT INTO CULLINAN ROAD, PROCEED AND PASS CULLINAN SHOPPING CENTRE, PROCEED AND TURN LEFT INTO BRONKORSPRUIT ROAD, PROCEED AND TURN RIGHT INTO EKANGALA TAXI RANK, OFFLOAD AND LOAD.

RETURN SAME ROUTE

7.1.1.1 DENNEBOOM/MAMELODI EAST TAXI RANK (Origin), WONDERBOOM STATION/WONDERPARK/ROSSLYN (Destination) - GPTSHMATA1931(1001MY1000N800052124)FROM DENNEBOOM/MAMELODI EAST TAXI RANK LOAD, INTO TSAMAYA ROAD PROCEED AND JOIN STORMVOEL PROCEED TURN RIGHT INTO N1 TO PIETERSBURG PROCEED TURN LEFT INTO ZAMBESI DRIVE PROCEED PASS KOLONADE, SINOVILLE PROCEED AND TURN RIGHT INTO LAVENDER ROAD, TURN LEFT INTO ONDERSTEPOORT ROAD TURN LEFT INTO M1 TO PRETORIA PROCEED UPTO WONDERBOOM STATION DROP OFF AND LOAD, TURN RIGHT INTO RACHEL DE BEER STREET PROCEED PASS THERESA PARK DROP OFF, PROCEED ON RACHEL DE BEER, PROCEED AND JOIN BRITS ROAD, CROSS OVER (R80) MABOPANE HIGHWAY TURN RIGHT INTO HEINRICH AVENUE TURN RIGHT INTO WONDERPARK SHOPPING CENTRE DROP OFF AND LOAD, FROM WONDERPARK SHOPPING CENTRE TURN LEFT INTO HEINRICH AVENUE TURN LEFT INTO BRITS ROAD PROCEED AND TURN LEFT INTO R80 MABOPANE HIGHWAY PROCEED UNTIL AT ROSSLYN OFF RAMP TURN LEFT INTO BRITS ROAD PROCEED AND JOIN ROSSLYN ROAD INTO ROSSLYN SHOPPING CENTRE DROP OFF AND LOAD,

RETURN BACK SAME ROUTE TO WONDERBOOM STATION, TURN RIGHT INTO ONDERSTEPOORT ROAD PROCEED AND TURN RIGHT INTO LAVENDER ROAD PROCEED AND TURN LEFT INTO ZAMBESI ROAD

PROCEED, PASS SINOVILLE, PASS KOLONADE PROCEED AND TURN RIGHT INTO N1 SOUTH PROCEED AND TURN LEFT INTO STORNVOEL / MAMELODI OFF RAMP PROCEED AND TURN LEFT STORMVOEL ROAD TURN RIGHT INTO MASAKHANE ROAD TURN RIGHT INTO ZASM STREET, TURN RIGHT INTO DENNEBOOM STATION DROP OFF.

7.1.1.1 DENNEBOOM/MAMELODI EAST TAXI RANK (Origin), WONDERBOOM STATION/WONDERPARK/ROSSLYN (Destination) - GPTSHMATA1931A1(1001MY1000N900052125)FROM DENNEBOOM/MAMELODI EAST TAXI RANK LOAD, INTO TSAMAYA ROAD PROCEED AND JOIN STORMVOEL PROCEED TURN RIGHT INTO N1 TO PIETERSBURG PROCEED TURN LEFT INTO ZAMBESI DRIVE PROCEED PASS KOLONADE, SINOVILLE PROCEED AND TURN RIGHT INTO LAVENDER ROAD, TURN LEFT INTO ONDERSTEPOORT, PROCEED AND PASS AKASIA, PROCEED AND JOIN BRITS ROAD PROCEED AND JOIN ROSSELYN ROAD, PROCEED STRAIGHT INTO ROSSLYN TAXI RANK DROP OFF AND LOAD.

RETURN BACK THE SAME ROUTE. DROP OFF AND LOAD.

7.1.1.1 DENNEBOOM/MAMELODI EAST TAXI RANK (Origin), TEMBISA OAKMOOR TAXI RANK (Destination) -GPTSHMATA1932(1001MY1001MK10052126)FROM DENNEBOOM/MAMELODI EAST TAXI RANK LOAD, PROCEED AND JOIN MASAKHANE ROAD, PROCEED AND JOIN WATLOO ROAD, PROCEED AND JOIN WATER MEYER ROAD, TURN RIGHT INTO N4 WEST, PROCEED AND TURN LEFT INTO N1 SOUTH, PROCEED TURN LEFT INTO JAN SMUTS OFF RAMP (R21) PROCEED AND TURN LEFT INTO OLIFANTSFONTEIN OFF RAMP, TURN RIGHT OLD KEMPTON PARK ROAD DROP OFF, PROCEED STRAIGHT AND TURN LEFT INTO OLD KEMPTON PARK DROP OFF ROAD, TURN RIGHT INTO TEMBISA SOUTH ROAD DROP OFF, PROCEED AND TURN LEFT INTO BRIAN MAZIBUKO STREET DROP OFF, PROCEED STRAIGHT INTO TEMBISA OAKMOOR TAXI RANK DROP OFF AND LOAD.

RETURN BACK THE SAME ROUTE.

7.1.1.1 DENNEBOOM/MAMELODI EAST TAXI RANK (Origin), TEMBISA OAKMOOR TAXI RANK (Destination) -GPTSHMATA1932A1(1001MY1001MK10052127)FROM DENNEBOOM/MAMELODI EAST TAXI RANK LOAD, PROCEED AND JOIN MASAKHANE ROAD, PROCEED AND JOIN WATLOO ROAD, PROCEED AND JOIN WATER MEYER ROAD, TURN RIGHT INTO N4 WEST, PROCEED AND TURN LEFT INTO N1 SOUTH, PROCEED TURN LEFT INTO BOTHA AVENUE, DROP OFF AT IRENE STATION, PROCEED AND JOIN IRENE ROAD, PROCEED STRAIGHT UNTIL AT OLIFANTS FONTEIN ROAD DROP OFF, PROCEED AND PASS TEMBISA HOSPITAL DROP OFF, PROCEED AND JOIN BRIAN MAZIBUKO STREET, PROCEED STRAIGHT INTO TEMBISA OAKMOOR TAXI RANK DROP OFF AND LOAD.

RETURN BACK THE SAME ROUTE.

- 7.1.1.2 DENNEBOOM/MAMELODI EAST TAXI RANK (Origin), Cullinan (Oak Ave & R513) (Destination) -GPTSH(MATA)1930(1001QA1000Q210120460)FROM DENNEBOOM/ MAMELODI EAST TAXI RANK LOAD, TURN RIGHT INTO TSAMAYA ROAD, PROCEED AND TURN LEFT INTO BAVIAAN ROAD, PROCEED AND RIGHT INTO CULLINAN ROAD, PROCEED STRAIGHT INTO CULLINAN SHOPPING CENTRE DROP OFF AND LOAD,AND RETURN BACK SAME ROUTE TO DENNEBOOM /MAMELODI EAST TAXI RANK.
- 7.1.1.2 DENNEBOOM STATION MAIN TAXI RANK (Origin), DENNILTON MAIN TAXI RANK* (Destination) -GPSTH(MATA)1933 (1001MY10020G00170533)FROM DENNEBOOM/ MAMELODI EAST TAXI RANK LOAD, TURN RIGHT INTO TSAMAYA ROAD, PROCEED AND TURN LEFT INTO BAVIAAN ROAD, PROCEED STRAIGHT AND JOIN MOLOTO, PROCEED AND PASS MOLOTO VILLAGE, PROCEED AND TURN LEFT INTO KWAMHLANGA TAXI RANK, OFF LOAD AND RETURN BACK TO MOLOTO ROAD, PROCEED AND TURN RIGHT INTO DENNILTON ROAD, PROCEED AND OFFF LOAD AT MOTHETSI SHOPPING CENTER, PHILADELPHIA HOSPITAL, TURN RIGHT INTO VERINA ROAD, TURN LEFT INTO DENNILTON TAXI RANK, OFFLOAD AND LOAD.

RETURN BACK SAME ROUTE TO DENNEBOOM /MAMELODI EAST TAXI RANK.

- 7.1.1.2 DENNEBOOM STATION MAIN TAXI RANK (Origin), Gapamadi (Greater Groblersdal Rural) (Destination) -GPSTH(MATA)1934 (1001MY52096L10170534)DENNEBOOM /MAMELODI EAST TAXI RANK. GA-GAPANE MAIN TAXI RANK FROM DENNEBOOM/MAMELODI EAST TAXI RANK, LOAD, TURN LEFT INTO TSAMAYA ROAD, PROCEED STRAIGHT AND JOIN STORMVOEL ROAD, TURN RIGHT INTO N1 NORTH, OFFRAMP INTO TZANEEN ROAD, PROCEED AND PASS PIETERSBURG, TURN RIGHT INTO SOLOMON DALE ROAD, PROCEED AND PASS MOEKETSI RAILWAY STATION, JOIN DUIWELKLOOF ROAD, TURN LEFT INTO MODJADJI DRIVE, TURN LEFT INTO GA-KGAPANE MAIN TAXI RANK. OFF-LOAD AND LOAD. RETURN BACK SAME ROUTE TO DENNEBOOM /MAMELODI EAST TAXI RANK.
- 7.1.1.2 DENNEBOOM\MAMELODI MAIN TAXI RANK (Origin), CENTURION TAXI RANK (Destination) -

GPTSH(MATA)1935(1001P91001KT00170561)ALTERNATIVE: From N1 turn left into Rigel Avenue, turn right into Rigel Avenue proceed straight and turn left into Nepture street proceed and turn left into Orion street and turn right into Muskejaad street proceed turn right into Cliff street proceed into Skilpal street proceed and turn left into Elephant street proceed and turn left into Cliff street.

Proceed and off rand into Delmas Road turn right into Hans strydom proceed and join M10 Sunderland Ridge turn left into Kruger Avenue turn right into Hofmeyer turn left into Botha Avenue proceed and turn right into M19 Cantonment Road.

Proceed and join Rabie proceed and turn left into Jean Avenue proceed and turn right into Hendrick Verwoed Avenue. Proceed and turn left into Embarkment road proceed and turn right into Gordon Hood and turn left into Heuwel Avenue proceed and turn right into Mike Crawford street proceed into Centurion taxi rank.

RETURN ROUTE FROM CENTURION TO MAMELODI

Nellmapius to John Voster.

From Centurion main taxi rank proceed and turn right into South street proceed and turn right into Heuwel street proceed and turn left into John Voster proceed and turn left into Nellmapius road proceed straight pass R21 proceed and turn left into Delmas Road proceed and turn right into N1 north proceed and join N4 proceed and turn left into Water Meyer proceed and join Watloo Road proceed and turn right into Tsamaya Road, proceed and turn right into Denneboom main taxi rank.

7.1.1.2 Silverton (Old Pretoria Rd) (Origin), EASTLYN PLAZA MAIN TAXI RANK (Destination) -

GPTSH(MATA)1936(1000PH1001TZ00170565)From Silverton station on Moreleta street proceed straight towards west turn right into Dykor street proceed straight, turn left into Stormvoel street proceed straight turn right into Malgas road and turn left into East Lynn taxi rank. Drop off and load all the way.

B. From Silverton station on Moreleta street towards west proceed straight turn right into Cresswell street proceed turn left into koedoespoort street proceed straight into Baviaanspoort road and turn left into Malgas street and turn left into East Lynn taxi tank. Drop off and load all the way.

7.1.1.2 Silverton (Old Pretoria Rd) (Origin), Silverton (Old Pretoria Rd) (Destination) -

GPTSH(MATA)1937(1000PH1000PH00170570)FROM SILVERTON RAILWAY STATION TO AROUND SILVERTON AREA

From Silverton station on Moreleta street towards west proceed straight turn left into Cresswell street proceed turn right into Pretoria Road proceed straight turn left into Cussonia street proceed straight turn left into Onida street proceed join Fakkel street proceed straight turn left into Moreleta street to Silverton station load and off load. Drop off and load all the way.

B. From Silverton station on Moreleta street toward west into Dykor street proceed straight turn left into Pretoria street proceed and turn right into Fakkel street proceed and turn left into President street proceed straight turn left into Van wyk street proceed straight turn left into Jansmyn street proceed and turn right into Fountain street proceed turn left into Moreleta street. Proceed up to Silverton station informal taxi rank, drop off and load all the way.

7.1.1.2 DENNEBOOM\MAMELODI MAIN TAXI RANK (Origin), DE LA REY (Lyttleton Manor) (Destination) -

GPTSH(MATA)1938(1001P91372YD00170574)ALTERNATIVE

From Denneboom – Simon Ver Mooten turn left proceed – drop and load on corner Hans Strydom (M10) and R104 (Bronkhorstpruit) proceed straight drop and load into Mooiplaas A.H. proceed into Pienaarspoort A.H. area drop and load proceed and turn right on R515 (R25) Kempton park.

Proceed into Bapsfontein A.H. Road. Proceed drop & load in Donkerhoek A.H. area proceed drop/load in Boschkop A.H. area proceed drop/load in Kanana informal settlement area.

Proceed and turn left into R25 drop/load on Rietfontein A.H. area proceed drop/load in Dorstfontein A.H. area proceed drop/load in Vaalbank A.H. area. Proceed and turn left into Dela Ray street proceed turn right into Lamhan street informal taxi rank.

Return the same route drop off and load all the way.

RETURN ROUTE

From Onbekend informal taxi rank proceed straight on R25 Bronkhorstpruit Road proceed and pass corner M6 and R25 informal taxi rank proceed on R25 north and turn left into R515 (R25) proceed and turn left into R104 proceed and turn right into Hans Strydom proceed into Mamelodi East taxi rank drop off and load all the way.

7.1.1.2 DENNEBOOM/MAMELODI EAST TAXI RANK (Origin), SOSHANGUVE (SOSHANGUVE) (Destination) -

GPTSH(MATA)1936A(1001QA1000MW00170899)From Denneboom Taxi Rank in Mamelodi via Stormvoel Road into N1 High way join to Bakwena Platinum Road- join Mabopane High Way (R80) – join Commissioner Street- proceed and turn right into Buitekant Street – proceed and turn left into Rietgat Taxi Rank and back to Mamelodi using the same route off loading only.

From Rietgat Taxi rank in Soshanguve- turn right into Buitekant Street- proceed into Commissioner Street – join Mabopane High Way (R80) join Bakwena Platinum Road join N1 High Way into Stormvoel Road turn right into Denneboom Taxi rank off loading only and return back to Soshanguve using the same route. ALTERNATIVE ROUTE

From Denneboom Taxi Rank in Mamelodi turn left into Stormvoel road, proceed with Stormvoel road, turn right into N1 Pietersburg High Way proceed and turn left into Walmanstal R163 road proceed and turn right into Hammanskraal R101 road, turn right into Rooival R101 road proceed and turn right into Soutpans M35 road, proceed and turn left into Soshanguve road and turn right into Commissioner road proceed and turn right into Buitekant Street proceed and turn left into Rietgat Taxi Rank in Soshanguve and return using the same route(back to denneboom taxi rank) in Mamelodi.

7.1.1.2 MAMELODI EAST TEMPORARY ALLOCATED TAXI RANK (Origin), ROSSLYN MAIN TAXI RANK (Destination) -

GPTSH(MATA)1931A1(10024D1001Q600170903)From Mamelodi East informal Taxi Rank join Baviaan Road proceed and turn left into Zambezi/ cullinan Road proceed, drop and load at Baviaanspoort, kameeldrift, Zambezi Shopping mall, kolonade, Sinoville proceed and turn right into Lavender road, turn left into Onderstepoort, proceed and pass Akasia proceed and join Brits Road proceed and join Rosslyn road proceed and turn left into Rosslyn Shopping Centre proceed and turn left into Rosslyn Taxi Rank drop and load all the way.

7.1.1.2 DENNEBOOM STATION MAIN TAXI RANK (Origin), BOSMAN STATION TAXI RANK (Destination) -GPTSHMATA1902(1001MY1001K100052041)FROM DENNEBOOM STATION MAIN TAXI RANK, LOAD, PROCEED STRAIGHT INTO MASAKHANE ROAD, PROCEED STRAIGHT INTO WATLOO ROAD, PROCEED STRAIGHT INTO WATERMEYER ROAD, PROCEED AND TURN RIGHT INTO N4 WEST, PROCEED STRAIGHT INTO PRETORIUS STREET, PROCEED AND TURN LEFT INTO GORDON ROAD, LOAD AND OFFLOAD, PROCEED AND TURN RIGHT INTO DUNCAN STREET, OFFLOAD ONLY, PROCEED AND TURN RIGHT INTO LYNWOOD ROAD, LOAD AND OFFLOAD, PROCEED AND TURN RIGHT INTO PARK STREET, OFFLOAD, PROCEED AND PASS LOFTUS STADIUM, PROCEED AND TURN LEFT INTO ANDRIES STREET OFFLOAD PROCEED AND TURN RIGHT INTO BOSMAN STATION MAIN TAXI RANK, LOAD AND OFFLOAD.

RETURN USING SAME ROUTE:

7.1.1.3 DENNEBOOM/MAMELODI EAST TAXI RANK (Origin), MARABASTAD VIA GEZINA/SOUTPAN/CHAMBELIN (Destination) - GPTSHMATA1903(1001MY1001IF00052042)(A) FROM DENNEBOOM TAXI RANK, LOAD, TURN LEFT INTO TSAMAYA ROAD, PROCEED TO STORMVEOL ROAD, PROCEED TO MICHAEL BRINK STREET, TURN LEFT INTO D.F. MALAN, TURN RIGHT INTO H.F VERWOED DRIVE, PROCEED AND TURN RIGHT INTO DR SALVAGE ROAD, PROCEED TURN LEFT INTO BLOED STREET, PROCEED TURN RIGHT INTO JERUSALEM STREET, PROCEED AND ENTER JERUSALEM TAXI RANK, OFFLOAD AND LOAD ALL THE WAY.

RETURN ROUTE:

FROM JERUSALEM TAXI RANK, LOAD, PROCEED TO BOOM STREET, PROCEED AND TURN LEFT INTO DR SALVAGE STREET, PROCEED AND TURN LEFT INTO VOORTREKKER ROAD, PROCEED TURN RIGHT INTO FREDERIKA STREET, PROCEED AND STURN RIGHT INTO FRATES STREET, PROCED AND TURN LEFT INTO MICHAEL BRIK, PROCEED TO STORMVOEL ROAD, PROCEED AND TURN RIGHT INTO MASAKHANE ROAD, PROCEED AND TURN RIGHT INTO ZASM STREET, TURN RIGHT INTO MASAKHANE STREET, PROCEED AND ENTER DENNEBOOM TAXI RANK, OFFLOAD AND LOAD ALL THE WAY.

7.1.1.3 DENNEBOOM/MAMELODI EAST TAXI RANK (Origin), MARABASTAD VIA GEZINA/SOUTPAN/CHAMBELIN (Destination) - GPTSHMATA1903A3(1001MY1001IF00052051)FROM MAMELODI EAST TAXI RANK, LOAD, TURN LEFT INTO TSAMAYA ROAD, TURN RIGHT INTO CROSS ROAD, PROCEED INTO LEDWABA STREET, PROCEED INTO SIBANDA STREET, TURN RIGHT INTO TSAMAYA ROAD, PASS DENNEBOOM TAXI RANK, PROCEED TO STORMVEOL ROAD, PROCEED TO MICHAEL BRINK STREET, TURN LEFT INTO D.F. MALAN, TURN RIGHT INTO H.F VERWOED DRIVE, PROCEED AND TURN RIGHT INTO DR SALVAGE ROAD, PROCEED TURN LEFT INTO BLOED STREET, PROCEED TURN RIGHT INTO JERUSALEM STREET, PROCEED AND ENTER JERUSALEM TAXI RANK, OFFLOAD AND LOAD ALL THE WAY.

RETURN ROUTE:

FROM JERUSALEM TAXI RANK, LOAD, PROCEED TO BOOM STREET, PROCEED AND TURN LEFT INTO DR SALVAGE STREET, PROCEED AND TURN LEFT INTO VOORTREKKER ROAD, PROCEED TURN RIGHT INTO FREDERIKA STREET, PROCEED AND TURN RIGHT INTO FRATES STREET, PROCEED AND TURN LEFT INTO MICHAEL BRINK, PROCEED TO STORMVOEL ROAD, PROCEED AND TURN RIGHT INTO MASAKHANE ROAD, PROCEED INTO TSAMAYA ROAD, TURN LEFT INTO SIBANDA STREET, TURN RIGHT INTO LEDWABA STREET, PROCEED INTO CROSS ROAD, PROCEED AND TURN LEFT INTO TSAMAYA ROAD, PROCEED AND ENTER MAMELODI EAST TAXI RANK, OFFLOAD AND ALL THE WAY.

7.1.1.3 DENNEBOOM/MAMELODI EAST TAXI RANK (Origin), MARABASTAD VIA GEZINA/SOUTPAN/CHAMBELIN (Destination) - GPTSHMATA1903A1(1001MY1001IF00052044)FROM DENNEBOOM TAXI RANK, LOAD, TURN LEFT INTO TSAMAYA ROAD, PROCEED TO STORMVOEL, PROCEED AND TURN LEFT INTO SOUTPAN ROAD, PROCEED TO BLOED STREET, OFFLOAD ONLY, TURN RIGHT INTO JERUSALEM STREET, PROCEED AND ENTER JERUSALEM TAXI RANK, OFFLOAD AND LOAD ALL THE WAY.


RETURN ROUTE:

FROM JERUSALEM TAXI RANK, LOAD, TURN RIGHT INTO BOOM STREET, PROCEED TO DR SALVAGE, PROCEED TO SOUTPAN ROAD, PROCEED AND TURN LEFT INTO SOUTPAN, PROCEED INTO MICHAEL BRINK, PROCEED TO STORMVOEL, PROCEED TO MASAKHANE ROAD, PROCEED AND TURN RIGHT INTO ZASM STREET, TURN RIGHT INTO MASAKHANE STREET, PROCEED AND ENTER DENNEBOOM TAXI RANK, OFFLOAD AND LOAD ALL THE WAY.

7.1.1.3 DENNEBOOM/MAMELODI EAST TAXI RANK (Origin), MARABASTAD VIA GEZINA/SOUTPAN/CHAMBELIN

CONTINUES ON PAGE 258 - PART 3

This gazette is also available free online at www.gpwonline.co.za



(Destination) - GPTSHMATA1903A2(1001MY1001IF00052045)FROM DENNEBOOM TAXI RANK, TURN RIGHT INTO TSAMAYA ROAD, PROCEED TO STORMVOEL ROAD,PROCEED TO MICHAEL BRINK, TURN LEFT INTO CHAMBERLIAN ROAD, PROCEED TURN RIGHT INTO SOUTPAN ROAD,PROCEED TO BLOED STREET, OFFLOAD ONLY, TURN RIGHT INTO JERUSALEM STREET, PROCEED AND ENTER JERUSALEM TAXI RANK, OFFLOAD AND LOAD ALL THE WAY.

RETURN ROUTE:

FROM JERUSALEM TAXI RANK, LOAD, TURN RIGHT INTO BOOM STREET, PROCEED TO DR SALVAGE, PROCEED TO SOUTPAN ROAD, PROCEED AND TURN LEFT INTO SOUTPAN, PROCEED TO STORMVOEL, PROCEED TO MASAKHANE ROAD, PROCEED AND TURN RIGHT INTO ZASM STREET, TURN RIGHT INTO MASAKHANE STREET, PROCEED AND ENTER DENNEBOOM TAXI RANK, OFFLOAD AND LOAD ALL THE WAY

7.1.1.3 DENNEBOOM/MAMELODI EAST TAXI RANK (Origin), MARABASTAD VIA GEZINA/SOUTPAN/CHAMBELIN (Destination) - GPTSHMATA1903A4(1001MY1001IF00052052)FROM MAMELODI EAST TAXI RANK, LOAD, TURN LEFT INTO TSAMAYA ROAD, TURN RIGHT INTO CROSS ROAD, PROCEED INTO LEDWABA STREET, PROCEED INTO SIBANDA STREET, TURN RIGHT INTO TSAMAYA ROAD, PASS DENNEBOOM TAXI RANK, PROCEED TO STORMVEOL ROAD, TURN LEFT INTO SOUTPAN ROAD, PROCEED TO DR SALVAGE ROAD, PROCEED STRAIGHT INTO BLOED STREET, OFFLOAD AND LOAD, PROCEED AND TURN RIGHT INTO JERUSALEM STREET, PROCEED AND ENTER MARABASTAD MAIN TAXI RANK, OFFLOAD AND LOAD.

RETURN USING SAME ROUTE

7.1.1.3 NELLMAPIUS TAXI RANK (Origin), MARABASTAD\JERUSELEM TAXI RANK (Destination) -GPTSHMATA1904(1000PO1001IF00052069)FROM NELLMAPIUS TOWNSHIP MAIN TAXI RANK, LOAD, PROCEED TO ALWYN STREET, TURN RIGHT INTO OLD PRETORIA STREET,TURN RIGHT INTO HANS STRYDOM, TURN RIGHT INTO N4 WEST,PROCEED TO PRETORIUS STREET, PROCEED AND TURN RIGHT INTO BOSMAN STREET,PROCEED TURN LEFT INTO BLOEDSTREET, PROCEED TURN RIGHT INTO JERUSALEM STREET, PROCEED AND ENTER JERUSALEM TAXI RANK, OFFLOAD AND LOAD.

RETURN ROUTE:

FROM JERUSALEM TAXI RANK, LOAD, PROCEED TO BOOM STREET, PROCEED AND TURN RIGHTY INTO ANDRIES STREET, PROCEED AND TUR NLEFT INTO SCHOEMAN STREET, PROCEED TO N2 EAST, PROCEED, TURN HANS STRYDOM STREET, PROCEED AND TURN LEFT INTO OLD PRETORIA ROAD, PROCEED AND TURN ALWYN STREET, PROCEED AND ENTER NELLMAPIUS TOWN, OFFLAOD AND LOAD ALL THE WAY.

7.1.1.3 NELLMAPIUS MAIN TAXI RANK (Origin), PRINSLOO TEMPORARY ALLOCATED TAXI RANK (Destination) -GPTSHMATA1905(1000PN1000LT00052070)FROM NELLMAPIUS MAIN TAXI RANK, LOAD, PROCEED TO ALWYN STREET, TURN RIGHT INTO OLD PRETORIA ROAD, PROCEED TO CHURCH STREET, PROCEED AND TUR NLEFT IJNTO PRINSLOO STREET, TURN RIGHT INTO PRETORIA STREET, PROCEED AND TURN RIGHT INTO VANDERWALT STREET, PROCEED TO BLOED TAXI RANK, OFFLOAD, PROCEED AND TURN RIGHT INTO BOOM STREET, PROCEED INTO PRINSLOO STREET, AND ENTER PRINSLOO STREET TEMPORARY RANK, OFFLOAD AND LOAD ALL THE WAY.

RETURN ROUTE:

FROM PRINSLOO STREET TEMPORARY TAXI RANK, LOAD, PROCEED AND TURN LEFT INTO CHURCH STREET, PROCEED TO OLD PRETORIA ROAD, PROCEED AND TURN LEFT INTO ALWYN STREET, AND ENTER NELLMAPIUS TAXI RANK, OFFLOAD AND LOAD ALL THE WAY.

7.1.1.3 NELLMAPIUS MAIN TAXI RANK (Origin), BOSMAN STATION TAXI RANK (Destination) -GPTSHMATA1906(1000PN10012J00052071)FROM NELLMAPIUS TAXI RANK, LOAD, PROCEED TO ALWYN STREET, TURN LEFT INTO LESEDI STREET, PROCEED TO OLD PRETORIA ROAD, TURN LEFT INTO SIMON VERMOTEN, PROCEED AND TURN RIGHT INTO N4, PROCEED TO PRETORIUS STREET, TURN LEFT INTO PAUL KRUGER STREET,TURN RIGHT INTO SCHIDING STREET,PROCEED TO BOSMAN STATION, OFFLOAD,

RETURN BY TURNING RIGHT INTO JACOB MAREE STREET, TURN RIGHT INTO SCHOEMAN STREET, BACK INTO N4 EAST, PROCEED TURN LEFT INTO SIMON VERMOTEN, PROCEED AND TURN RIGHT INTO OLD PRETORIA ROAD, PROCEED AND ENTER NELLMAPIUS TAXI RANK, OFFLOAD AND LOAD ALL THE WAY.

7.1.1.3 DENNEBOOM STATION MAIN TAXI RANK (Origin), BUFFERZONE/IKAGENG/PHOMOLONG/MAMELODI EXTENSION 6 TEMPORARY ALLOCATED TAXI RANK (Destination) -GPTSHMATA1908(1001MY1000GX00052074)FROM DENNEBOOM STATION MAIN TAXI RANK, LOAD, TURN RIGHT INTO TSAMAYA ROAD PROCEED INTO SERAPENG STREET, PASS MAMELODI DAY HOSPITAL PROCEED ,TURN LEFT INTO MOTIMALENYORA STREET, DROP OFF AND LOAD,PROCEED AND TURN RIGHT INTO POLOMETSI STREET, DROP OFF AND LOAD,TURN RIGHT INTO MOLOKOLOKO STREET DROP OFF AND LOAD ,PROCEED TURN RIGHT INTO HINTER LAND DRIVE,PROCEED AND PASS HANS STRYDOM ROAD, DROP OFF AND

LOAD, PROCEED AND CHANGE INTO MOHWELERENG STREET PROCEED UP TO HANS STRYDOM ROAD DROP OFF AND LOAD.

RETURN BACK USING THE SAME ROUTES LOAD.

7.1.1.3 NELLMAPIUS MAIN TAXI RANK (Origin), PRETORIA BLOED STREET MAIN TAXI RANK (Destination) -GPTSHMATA1907A1(1000PN10010L00052073)FROM NELLMIPIUS TAXI RANK, LOAD, PROCEED ALWYN STREET, TURN RIGHT INTO OLD PRETORIA ROAD, PROCEED TRURN RIGHT INTO SILVERTON OAKLAND ROAD, PROCEED TO STORMVOEL ROAD, PROCEED TO MICHAEL BRINK ROAD, PROCEED AND TURN LEFT INTO H.F. VERWOED DRIVE, PROCEED AND TURN RIGHT INTO DOCTOR SAVAGE ROAD, PROCEDD TO BLOED STREET RANK OFFLOAD AND LOAD ALL THE WAY.

RETURN ROUTE:

FROM BLOED STREET TAXI RANK, TURN RIGHT INTO BOOM STREET, PROCEED TO DR SALVAGE ROAD, TURN LEFT INOT VOORTREKKER ROAD, PROCEED TURN RIGHT INTO FREDERIKA STREET, PROCEED AND TURN RIGHT INTO FRATES DRIVE, TURN LEFT INTO MICHAEL BRINK STREET, PROCEED TO STORMVOEL ROAD, PROCEED AND TURN RIGHT INTO SILVERTON AUCKLAND ROAD, PROCEED AND TURN RIGHT INTO PRETORIA ROAD, PROCEED AND TURN LEFT INTO ALWYN ROAD, PROCEED AND ENTER NELLMAPIUS TAXI RANK, OFFLOAD AND LOAD ALL THE WAY.

7.1.1.4 NELLMAPIUS MAIN TAXI RANK (Origin), PRETORIA BLOED STREET MAIN TAXI RANK (Destination) -GPTSHMATA1907(1000PN1001OL00052072)FROM NELLMIPIUS TAXI RANK, LOAD, PROCEED INTO ALWYN STREET, TURN RIGHT INTO OLD PRETORIA ROAD, PROCEED AND TURN LEFT INTO WATERMEYER ROAD, PROCEED AND TURN RIGHT INTO N4 WEST, PROCEED TO PRETORIA STREET, PROCEED AND TURN RIGHT INTO BEATRICE STREET, PROCEEDAND TURN LEFT INTO DR SALVAGE ROAD, PROCEED TO BLOED STREET, OFFLOAD AND LOAD ALL THE WAY.

RETURN ROUTE:

FROM BLOED STREET, LOAD, TURN RIGHT INTO BOOM STREET, PROCEED AND TURN RIGHT INTO PRINSLOO STREET, PROCEED AND TURN RIGHT INOT PRINSLOO STREET, PROCEED AND TURN LEFT INTO WATERMEYER ROAD, PROCEED AND TURN RIGHT INTO PRETORIA ROAD, PROCEED AND TURN LEFT INTO ALWYN STREET, PROCEED AND ENTER NELLMAPIUS TAXI RANK, OFFLOAD AND LOAD ALL THE WAY.

7.1.1.4 DENNEBOOM STATION MAIN TAXI RANK (Origin), SHELL GARAGE\PHOMOLONG\EXT 6 TEMPORARY ALLOCATED TAXI RANK (Destination) - GPTSHMATA1909(1001MY1000GX00052075)FROM DENNEBOOM STATION MAIN TAXI RANK, LOAD, TURN RIGHT INTO TSAMAYA ROAD PROCEED AND TURN RIGHT INTO HINTER LAND DRIVE PROCEED AND PASS HANS STRYDOM ROAD, DROP OFF AND LOAD,PROCEED AND CHANGE INTO MOHWELERENG STREET PROCEED UP TO HANS STRYDOM ROAD DROP OFF AND LOAD.

RETURN1:

FROM MAHWELERENG TURN LEFT INTO HANS STRYDOM ROAD, PROCEED TURN RIGHT INTO HINTER LAND DRIVE, PROCEED TURN LEFT INTO TSAMAYA ROAD PROCEED TURN LEFT INTO DENNEBOOM MAIN TAXI RANK, DROP OFF AND LOAD.

- 7.1.1.4 DENNEBOOM STATION MAIN TAXI RANK (Origin), LION BRIDGE\MOTIMALENYORA\EXT 4 TEMPORARY ALLOCATED TAXI RANK (Destination) - GPTSHMATA1910(1001MY1001MY00052076)FROM DENNEBOOM STATION MAIN TAXI RANK .TURN RIGHT INTO TSAMAYA ROAD PROCEED AND TURN RIGHT INTO PHIRI STREET PROCEED TURN LEFT INTO HINTER LAND DRIVE PROCEED AND TURN LEFT INTO BROADWAY DRIVE ,PROCEED AND JOIN PHATUDI STREET,PROCEED TURN LEFT INTO TSAMAYA ROAD ,PROCEED NAD TURN LEFT INTO THE DENNEBOOM MAIN TAXI RANK.DROP OFF AND LOAD.
- 7.1.1.4 DENNEBOOM STATION MAIN TAXI RANK (Origin), PHASE 5\RDP\LUSAKA\EXT1\EXT 5 TEMPORARY ALLOACTED TAXI RANK (Destination) - GPTSHMATA1911(1001MY1205RN00052079)FROM DENNEBOOM STATION MAIN TAXI RANK .TURN RIGHT INTO TSAMAYA ROAD PROCEED AND TURN RIGHT INTO SHILOBANE STREET DROP OFF AND LOAD,PROCEED TURN LEFT INTO HANS STRYDOM ROAD,PROCEED AND TURN RIGHT INTO HECTOR PIETERSON DRIVE DROP OFF AND LOAD.

RETURN BACK USING THE SAME ROUTES.

7.1.1.4 DENNEBOOM STATION MAIN TAXI RANK (Origin), MAHUBE\EXT10\EXT17 TEMPORARY ALLOCATED TAXI RANK (Destination) - GPTSHMATA1912(1001MY1000NP00052081)FROM DENNEBOOM STATION MAIN TAXI RANK .TURN RIGHT INTO TSAMAYA ROAD PROCEED AND TURN RIGHT INTO MALULEKE STREET, JOIN HANS STRYDOM,TURN LEFT IN TSAMAYA ROAD PROCEED AND TURN LEFT INTO DENNEBOOM STATION MAIN TAXI RANK.

7.1.1.4 DENNEBOOM STATION MAIN TAXI RANK (Origin), SANDS\MASEKO TEMPORARY ALLOCATED TAXI RANK (Destination) - GPTSHMATA1913(1001MY138EEQ00052086)FROM DENNEBOOM STATION MAIN TAXI RANK .TURN RIGHT INTO TSAMAYA ROAD PROCEED AND TURN LEFT INTO DR REBEIRO DRIVE, TURN RIGHT INTO SHABANGU STREET, AND PROCEED PASS MASEKO SHOPPING CENTRE, PROCEED AND JOIN TSOMO STREET, TURN LEFT INTO SIBANDA STREET, DROP OFF AND LOAD PROCEED TO WATERKLOOF STREET.THEN JOIN TSAMAYA ROAD, DROP OFF AND LOAD, THE PROCEED TO DENNEBOOM STATION MAIN TAXI RANK,

RETURN BACK USING THE SAME ROUTES.

7.1.1.4 DENNEBOOM STATION MAIN TAXI RANK (Origin), SANDS\KUBONE TEMPORARY ALLOCATED TAXI RANK (Destination) - GPTSHMATA1914(1001MY138AP600052094)FROM DENNEBOOM STATION MAIN TAXI RANK .TURN LEFT INTO TSAMAYA ROAD ,TURN RIGHT INTO MAKHUBELA STREET,DROP OFF AND LOAD ,JOIN KUBONE STREET,PROCEED INTO H.M PITJE STREET,TURN LEFT INTO TSOMO STREET DROP OFF AND LOAD,PROCEED TO BALEBOGENG CENTRE,DROP OFF AND LOAD.

RETURN BACK USING THE SAME ROUTES.

7.1.1.4 DENNEBOOM STATION MAIN TAXI RANK (Origin), PRETORIA BLOED STREET MAIN TAXI RANK (Destination) -GPTSHMATA1901(1001MY1001OL00052037)FROM DENNEBOOM/MAMELODI EAST TAXI RANK, LOAD, TURN LEFT INTO TSAMAYA ROAD,PROCEED TO WATLOO ROAD, TURN RIGHT INTO OLD PRETORIA ROAD, PROCEED INTO CHURCH STREET, PROCEED AND TURN LEFT INTO PRINSLOO STREET,TURN RIGHT INTO PRETORIUS STREET, TURN RIGHT INTO VANDER WALT STREET, PROCEED AND TURN RIGHT INTO BLOED STREET TAXI RANK, OFFLOAD AND LOAD. OFFLOAD AND LOAD ALL THE WAY.

RETURN ROUTE:

FROM BLOED STREET MAIN TAXI RANK, LOAD, TURN RIGHT INTO PRINSLOO STREET, PROCEED AND TURN LEFT INTO VERMELEUN STREET, PROCEED INTO CHURCH STREET, PROCEED TO OLD PRETORIA ROAD, PROCEED AND TURN LEFT INTO WATLOO ROAD, TURN INTO ZASM STREET, TURN INTO MASAKHANE ROAD, PROCEED AND ENTER DENNEBOOM/ MAMELODI EAST TAXI RANK, OFFLOAD AND LOAD ALL THE WAY.

7.1.1.4 DENNEBOOM\MAMELODI MAIN TAXI RANK (Origin), PRETORIA CBD (Destination) -GPTSHMATA1901A1(1001MY1001OL00052038)ALTERNATIVE 1. FROM DENNEBOOM STATION MAIN TAXI RANK, PROCEED AND JOIN PRETORIUS STREET, COLBAYN, PROCEED AND TURN LEFT INTO HEMILTON ROAD, TURN RIGHT IN EASLYN STREET, PROCEED TO SUNNYSIDE, JOIN SKINNER STREET, TURN RIGHT VAN DER WALT STRET, PROCEED INTO BLOED STREET, PROCEED TO BLOED STREET MAIN TAXI RANK, OFFLOAD ONLY,

RETURN ROUTE:

FROM BLOED STREET MAIN TAXI RANK, TURN RIGHT INTO BOOM STREET, TURN RIGHT INTO PRINSLOO STREET, LOAD, PROCEED AND TURN LEFT INTO SCHOEMAN STREET, PROCEED STRAIGHT INTO N4 EAST, TURN LEFT INTO WATERMEYER STREET, PROCEED STRAIGHT INTO WATLOO ROAD, PROCEED AND TURN LEFT INTO ZASM STREET, PROCEED AND TURN RIGHT INTO MASAKHANE STREET, PROCEED AND ENTER DENNEBOOM STATION MAIN TAXI RANK. OFFLOAD AND LOAD.

7.1.1.4 DENNEBOOM STATION MAIN TAXI RANK (Origin), NELLMAPIUS\EXT1,2,3,4 (Destination) -GPTSHMATA1916(1001MY1001PO00052312)FROM DENNEBOOM STATION MAIN TAXI RANK .TURN LEFT INTO MASAKHANE ROAD,JOIN SIMON VERMOOTEN ROAD,DROP OFF AND LOAD,TURN LEFT INTO PRETORIA ROAD,TURN LEFT INTO LOV DRIVE AVENUE INTO NELLMAPIUS. DROP OFF AND LOAD.

RETURN BACK THE SAME ROUTES.

1) AOGPGP0120860 2) T.R TSEKA 8505045487089 0

4) not available New OL

6)

 2494 KOPORO CRESCENT, NELLMAPIUS X6, TSHWANE, 0122 Soshanguve Taxi Owners Association
 1 x 15 (Seating)
 Gazette Number: GPGTSHW816 (13 Dec 2016)

7.1.) Proposed List of Routes

7.1.1.) Minibus taxi-type service

7.1.1.1. SOSHANGUVE RIETGAT MAIN TAXI RANK (Origin), PRETORIA BLOED STREET MAIN TAXI RANK (Destination) -

GPTSHSOTOA3601A3(1000MW1001MX00051947)ALTERNATIVE ROUTE: A3 FROM SOSHANGUVE RIETGAT MAIN TAXI RANK, LOAD, TURN RIGHT INTO BUITEKANT STREET, PROCEED AND PASS COMMISSIONER STREET, TURN RIGHT INTO RUTH FIRST STREET, OFFLOAD AND LOAD, TURN LEFT INTO M17, OFFLOAD AND LOAD, PROCEED AND TURN LEFT INTO M20, PROCEED TO BLOCK XX, LOAD AND OFFLOAD, AND TURN LEFT INTO R80, PROCEED AND TURN LEFT INTO BREMMER STREET, OFFLOAD ONLY, TURN LEFT INTO WILHELEM STREET, OFFLOAD ONLY, TURN LEFT INTO CLEREMONT STREET, OFFLOAD ONLY, TURN RIGHT INTO MOET STREET, OFFLOAD, TURN RIGHT INTO D.F MALAN STREET, OFFLOAD, TURN LEFT INTO BOOM STREET, OFFLOAD AND LOAD, PROCEED AND TURN RIGHT INTO BLOE STREET, PROCEED AND TURN RIGHT INTO BLOED STREET MAIN TAXI RANK, OFFLOAD AND LOAD.

RETURN ROUTE:

FORM PRETORIA BLOED STREET MAIN TAXI RANK, LOAD, TURN RIGHT INTO BLOED STREET, TURN RIGHT INTO D.F MALAN STREET,.....PROCEED ON THE SOME ROUTE AS TAKEN WHEN COMING, UP UNTIL SOSHANGUVE REITGAT MAIN TAXI RANK,

7.1.1.2. SOSHANGUVE RIETGAT MAIN TAXI RANK (Origin), PRETORIA BLOED STREET MAIN TAXI RANK (Destination) -GPTSHSOTOA3601A2(1000MW1001MX00051948)ALTERNATIVE ROUTE A2: FROM SOSHANGUVE RIETGAT MAIN TAXI RANK, LOAD, TURN RIGHT INTO BUITEKANT STREET, PROCEED AND PASS COMMISSIONER STREET, PROCEED ALONG SIDE BLOCK M, OFFLOAD AND LOAD, TURN RIGHT INTO RUTH FIRST, OFFLOAD AND LOAD, TURN LEFT INTO M17 CENTRAL HOUSE ROAD, OFF LOAD AND LOAD, PROCEEDAND TURN LEFT INTO M20 BETWEEN EXT.8 AND 3. PROCEED AND TURN RIGHT INTO M20. BETWEEN EXT.4,5, AND 9, PROCEED STRAIGHT INTO ROSSLYN, PASS R566 INTO DOREEN STREET, OFFLOAD AND LOAD, TURN LEFT INTO FIRST ROAD, TURN RIGHT INTO HENDRICH STREET, PROCEED AND ENTER WONERPARK SHOPPING COMPLEX, OFFLOAD AND LOAD, TURN LEFT INTO HENDRICH STREET, PROCEED AND TURN LEFT INTO R513, PROCEED STRAIGHT INTO PRETORIA NORTH, OFFLOAD AND LOAD, TURN LEFT DAN DE WIT NEL, OFFLOAD AND LOAD, TURN RIGHT INTO GERT MARITZ STREET, LOAD AND OFFLOAD, TURN LEFT INTO EMILY HOPHOUSE STREET, TURN RIGHT PRETORIA NORTH SHOPRITE CHECKERS TEMPORARY ALLOCATED TAXI RANK, OFFLOAD AND LOAD, TURN LEFT INTO FERT MARITZ STREET, TURN RIGHT INTO KOOS DE LA REY STREET, OFFLOAD AND LOAD, TURN LEFT INTO RACHEL DE BEER, PROCEED STRAIGHT INTO WONDERBOOM INFORMAL TAXI RANK, DROP OFF AND LOAD, PROCEED INTO PAUL KRUGER STREET, TURN LEFT INTO BOOM STREET, OFFLOAD ONLY, TURN RIGHT INTO ADRIES STREET, OFFLOAD ONLY, LEFT INTO VERMUELEN, OFFFLOAD ONLY, TURN LEFT INTO VAN DER WALT STREET, OFFLOAD ONLY, TURN RIGHT INTO BOOM STREET, OFFLOAD ONLY, TURN RIGHT INTO BLOED STREET, PROCEED AND TURN RIGHT INTO BLOED STREET TAXI RANK. OFFLOAD AND LOAD.

RETURN ROUTE:

FROM BLOED STREET MAIN TAXI RANK, LOAD, TURN RIGHT INTO BLOED STREET, TURN RIGHT INTO PAUL KRUGER STREET, PROCEED ON SAME ROUTE AS TAKEN WHEN COMING, UP UNTIL SOSHANGUVE REITGAT MAIN TAXI RANK.

7.1.1.3. SOSHANGUVE RIETGAT MAIN TAXI RANK (Origin), WONDERPARK SHOPPING COMPLEX TAXI RANK (Destination) - GPTSH(SOTOA)3607.A1(10010K1001UM00055570)FROM SOSHANGUVE RIETGAT MAIN TAXI RANK, LOAD, TURN RIGHT INTO BUITEKANT STREET, PROCEED AND PASS COMMISSIONER STREET, PROCEED ALONG SIDE BLOCK M, OFFLOAD AND LOAD, PROCEED STAIGHT BETWENN BLOCK UU AND WW, OFFLOAD AND LOAD. TURN LEFT INTO M20, TURN RIGHT INTO BLOCK XX, PROCEED INTO BLOCK XX INFORMAL TAXI RANK, LOAD AND OFFLOAD, PROCEED AND TURN LEFT INTO M20, TURN LEFT INTO M20 BETWEEN EXT.4,5, AND 9, PROCEED STRAIGHT INTO TURN RIGHT INTO PIET PRETORIUS STREET, TURN RIGHT INTO ROSSLYN TAXI RANK, LOAD AND OFFLOAD, PROCEED AND TURN RIGHT INTO PIET PRETORIUS STREET, TURN LEFT INTO R566, TURN RIGHT INTO DOREEN STREET, OFFLOAD AND LOAD, TURN LEFT INTO FIRST ROAD, TURN RIGHT INTO HENDRICH STREET, PROCEED AND ENTER WONERPARK SHOPPING COMPLEX INFORMAL TAXI RANK. OFFLOAD AND LOAD.

RETURN USING SAME ROUTE

7.1.1.4. SOSHANGUVE TRANSFER TEMPORARY TAXI RANK (Origin), WINTERVELD CHECKERS SHOPPING CENTRE (Destination) - GPTSHSOTOA3602(10010M12056F00052053)FROM SOSHANGUVE TRANSFER TEMPORARY TAXI RANK, LOAD, PROCEED STRAIGHT INTO COMMISSIONER STREET, OFFLOAD AND LOAD, PROCEED TO WALTER, OFFLOAD AND LOAD, PROCEED ALONG BLOCK E AND LEWATE POLICE STATION, OFFLOAD AND LOAD, PROCEED TO MAGATOE, OFFLOAD AND LOAD, PROCEED INTO CHECKERS SHOPPING CENTRE, OFFLOAD AND LOAD.

RETURN BACK USING THE SAME ROUTE.

7.1.1.5. SOSHANGUVE RIETGAT MAIN TAXI RANK (Origin), ALL LOCAL OPERATIONS (Destination) -GPTSH(SOTOA)3608(1001OK1001UN00055571)FROM ALL SECTIONS OF SOSHNGUVE i.e. BLOCKS AA, BB, CC, DD, FF, GG, HH, JJ, KK, MM, NN, SS, TT, XX, UU, YY, WW, F, G, L, M, N, P, R, S, T, U, V, W, X, Y AND EXTENSIONS 1 – 13 AND ALL FUTURE EXTENSIONS AND RETURN.

7.1.1.6. SOSHANGUVE RIETGAT MAIN TAXI RANK (Origin), GA-RANKUWA GEORGE MUKHARI HOSPITAL TAXI RANK (Destination) - GPTSHSOTOA3603(1000MW1000MP00051941)FROM SOSHANGUVE TRANSFER TAXI RANK, LOAD, PROCEED INTO COMMISSIONER STREET, PASS BUITEKANT STREET, PROCEED AND TURN LEFT AT WALTER'S GARAGE, LOAD AND OFFLOAD ALL THE WAY, TURN LEFT INTO LOVEDAY STREET, TURN RIGHT IN BETWEEN BLOCK C AND UX, PROCEED AND TURN LEFT INTO LUCAS MANGOPE HIGHWAY, PROCEED STRAIGHT INTO ZONE 16, PROCEED AND TURN LEFT INTO ZONE 1, TURN LEFT INTO GA-RANKUWA GEORGE MUKHARI HOSPITAL TAXI RANK, OFFLOAD AND LOAD.

RETURN BACK USING THE SAME ROUTE.....UP UNTIL SOSHANGUVE TRANSFER TEMPORARY TAXI RANK.

7.1.1.7. SOSHANGUVE RIETGAT MAIN TAXI RANK (Origin), PRETORIA BLOED STREET MAIN TAXI RANK (Destination) -GPTSHSOTOA3601(1000MW1001FJ00051943)FROM SOSHANGUVE RIETGART MAIN TAXI RANK, LOAD, TURN RIGHT INTO BUITEKANT STREET, PROCEED AND TURN LEFT INTO COMMISSIONER STREET, LOAD, PROCEED INTO R80, PROCEED AND WONDERPARK SHOPPING COMPLEX, PROCEED AND TURN RIGHT INTO D.F MALAN ROAD, LOAD AND OFFLOD, TURN LEFT INTO BOOM STREET, LOAD AND OFFLOAD, PROCEED AND TURN RIGHT INTO SCHUBBART STREET, LOAD AND OFFLOAD, TURN LEFT INTO VERMUELEN STREET, OFFLOAD AND LOAD, TURN LEFT INTO DU TOIT STREET, OFFLOAD AND LOAD, TURN RIGHT INTO BLOED STREET MAIN TAXI RANK. DROP OFF AND LOAD.

RETURN ROUTE

FROM PRETORIA BLOED STREET MAIN TAXI RANK, LOAD, TURN RIGHT INTO BLOED STREET, RIGHT INTO D.F. MALAN, PROCEED ON THE SAME ROUTE AS TAKEN ON FORWARD JOURNEY.

7.1.1.8. SOSHANGUVE RIETGAT MAIN TAXI RANK (Origin), GA-RANKUWA GEORGE MUKHARI HOSPITAL TAXI RANK (Destination) - GPTSHSOTOA3604(1000MW1000MP00051942)FROM SOSHANGUVE TRANSFER TAXI RANK, LOAD, TURN RIGHT INTO BUITEKANT STREET,TURN RIGHT INTO RUTH FIRST STREET, LEFT INTO M17, PROCEED STRAIGHT BETWEEN BLOCK TT AND EXT 1, PASS M20, PROCEED STRAIGHT BETWEEN EXT 8 AND 11, AND FUTURE EXT 15, OFFLOAD AND LOAD ALL THE WAY, TURN RIGHT INTO GA-RANKUWA/ GEORGE MUKHARI HOSPITAL TAXI RANK, OFFLOAD AND LOAD.

RETURN BACK THE SAME ROUTE ... UP UNTIL SOSHANGUVE RIETGAT MAIN TAXI RANK.

7.1.1.9. SOSHANGUVE RIETGAT MAIN TAXI RANK (Origin), PRETORIA BLOED STREET MAIN TAXI RANK (Destination) GPTSHSOTOA3601A4(1000MW1001MX00051945)FROM SOSHANGUVE REIGART MAIN TAXI RANK, LOAD, TURN LEFT INTO BUITEKANT STREET, PROCEED TO BLOCK BB, OFF LOAD AND LOAD, PROCEED TO BLOCK FF, LOAD AND OFF LOAD, PROCEED TO BLOCK NN, OFFLOAD AND LOAD, PROCEED TO BLOCK GG AND LL, OFFLOAD AND LOAD, PROCEED AND PASS MANGOPE HIGHWAY, PROCEED TO BLOCK JJ AND HH, LOAD AND OFFLOAD, PROCEED STRAIGHT BETWEEN APLA AND BLOCK HH, OFFLOAD AND LOAD, PROCEED STRAIGHT ALONGSIDE BLOCK HH AND ACA JOE, OFFLOAD AND LOAD, PROCEED TO KOPANONG POLICE STATION, OFFLOAD AND LOAD, PROCEED STRAIGHT ALONG BLOCK GG, OFFLOAD AND LOAD, PROCEED ALONG BLOCK FF, OFFLOAD AND LOAD, PROCEED ALONG BLOCK BB AND BLOCK DD, OFFLOAD AND LOAD, PROCEED STRAIGHT BETWEEN BLOCK AA AND CC, OFFLOAD AND LOAD, PROCEED TO BLOCK G AND F, OFFLOAD AND LOAD, PROCEED BETWEEN BLOCK F ND H, OFFLOAD AND LOAD, TURN LEFT INTO TOTAL GARAGE, OFF LOAD AND LOAD, TURN LEFT INTO COMMISSIONER STREET, OFFLOAD AND LOAD, PROCEED TO TRANSFER TAXI RANK, OFFLOAD AND LOAD, TURN RIGHT INTO R80, PROCEED AND PASS WONDERPARK SHOPPING COMPLEX, PROCEED AND TURN RIGHT INTO D.F MALAN ROAD, LOAD AND OFFLOD, TURN LEFT INTO BOOM STREET. LOAD AND OFFLOAD, PROCEED AND TURN RIGHT INTO SCHUBBART STREET, LOAD AND OFFLOAD, TURN LEFT INTO VERMUELEN STREET, OFFLOAD AND LOAD, PROCEED STRAIGHT AND TURN LEFT INTO BEATRICE STREET, OFFLOAD AND LOAD, TURN LEFT INTO SOUTSPANBERG ROAD, OFFLOAD AND LOAD, PROCEED INTO DR SALVAGE ROAD, TURN RIGHT INTO BLOED STREET, PROCEED AND TURN RIGHT INTO PRETORIA BLOED STREET MAIN TAXI RANK OFF LOAD AND LOAD.

RETURN ROUTE:

FROM PRETORIA BLOED STREETMAIN TAXI RANK, LOAD, TURN RIGHT INTO BLOED STREET, PROCEED AND TURN RIGHT INTO DF MALAN DRIVE, PROCEED ON SAME ROUTE AS TAKEN WHEN COMING, UP TO RIETGAT TAXI RANK.

7.1.1.1 SOSHANGUVE RIETGAT MAIN TAXI RANK (Origin), PRETORIA BLOED STREET MAIN TAXI RANK (Destination) -GPTSHSOTOA3601A1(1000MW1001MX00051946)ALTERNATIVE ROUTE:A1 FROM MABOPANE STATION REITGART TAXI RANK, LOAD, TURN LEFT INTO BUITEKANT STREET, TURN RIGHT INTO MASHAMAITE FOURWAY STOP, PROCEED TO BLOCK BB AND FF, LOAD AND OFFLOAD, PROCEED TO BLOCK KK, LOAD AND OFFLOAD, TURN LEFT INTO SOUTPAN ROAD,LOAD AND OFFLOAD, PROCEED AND TURN RIGHT INTO SOSHANGUVE BLOCK T, LOAD AND OFFLOAD, PROCEED TO BLOCK V, LOAD AND OFFLOAD, TURN RIGHT INTO LUCAS MANGOPE HIGHWAY, TURN LEFT INTO BLOCK W AND BLOCK S, PROCEED STRAIGHT BETWEEN BLOCK X AND BLOCK R, LOAD AND OFFLOAD, PROCEED TO BLOCK Y AND 206 BLOCK P, LOAD AND OFFLOAD, TURN RIGHT BETWEEN BLOCK MM AND BLOCK P, LOAD AND OFFLOAD, TURN LEFT INTO M35 (SOUTPAN ROAD), LOAD AND OFFLOAD, PROCEED AND TURN LEFT INTO R566, LOAD AND OFFLOAD, TURN RIGHT INTO LAVENDER STREET, LOAD AND OFFLOAD, TURN LEFT INTO VOORTREKKER STREET, LOAD AND OFFLOAD, TURN RIGHT INTO DOCTOR SAVAGE ROAD, OFFLOAD AND LOAD, TURN RIGHT INTO PRETORIA BLOED STREET MAIN TAXI RANK. LOAD AND OFFLOAD.

RETURN ROUTE

FROM BLOED STREET MAIN TAXI RANK. LOAD, TURN RIGHT INTO BLOED STREET, TURN RIGHT INTO VAN DER WALT STREET, TURN RIGHT INTO BOOM STREET, TURN LEFT INTO DOCTOR SAVAGE STREET, CONTINUE ON SAME ROUTE AS TAKEN WHEN COMING LOADING AND OFFLOADING FROM THIS POINT.

1) AOGPGP0120862 2) JOHN OUPA SITHOLE 65010954620823) 51 CHAUKE STREET, SAULSVILLE, TSHWANE, 0152			
1		Soshanguve Taxi Owners Association	
not available	New OL	5) 1 x 15 (Seating)	
6)		Gazette Number: GPGTSHW816 (13 Dec 2016)	

7.1.) Proposed List of Routes

- 7.1.1.) Minibus taxi-type service
- 7.1.1.1. SOSHANGUVE RIETGAT MAIN TAXI RANK (Origin), PRETORIA BLOED STREET MAIN TAXI RANK (Destination) -GPTSHSOTOA3601A1(1000MW1001MX00051946)ALTERNATIVE ROUTE:A1 FROM MABOPANE STATION REITGART TAXI RANK, LOAD, TURN LEFT INTO BUITEKANT STREET, TURN RIGHT INTO MASHAMAITE FOURWAY STOP, PROCEED TO BLOCK BB AND FF, LOAD AND OFFLOAD, PROCEED TO BLOCK KK, LOAD AND OFFLOAD, TURN LEFT INTO SOUTPAN ROAD,LOAD AND OFFLOAD, PROCEED AND TURN RIGHT INTO SOSHANGUVE BLOCK T, LOAD AND OFFLOAD, PROCEED TO BLOCK V, LOAD AND OFFLOAD, TURN RIGHT INTO LUCAS MANGOPE HIGHWAY, TURN LEFT INTO BLOCK W AND BLOCK P, LOAD AND OFFLOAD, TURN RIGHT BETWEEN BLOCK R, LOAD AND OFFLOAD, PROCEED TO BLOCK Y AND BLOCK P, LOAD AND OFFLOAD, TURN RIGHT BETWEEN BLOCK R, LOAD AND BLOCK P, LOAD AND OFFLOAD, TURN LEFT INTO M35 (SOUTPAN ROAD), LOAD AND OFFLOAD, PROCEED AND TURN LEFT INTO R566, LOAD AND OFFLOAD, TURN RIGHT INTO LAVENDER STREET, LOAD AND OFFLOAD, TURN LEFT INTO VOORTREKKER STREET, LOAD AND OFFLOAD, TURN RIGHT INTO DOCTOR SAVAGE ROAD, OFFLOAD AND LOAD, TURN RIGHT INTO PRETORIA BLOED STREET MAIN TAXI RANK. LOAD AND OFFLOAD.

RETURN ROUTE

FROM BLOED STREET MAIN TAXI RANK. LOAD, TURN RIGHT INTO BLOED STREET, TURN RIGHT INTO VAN DER WALT STREET, TURN RIGHT INTO BOOM STREET, TURN LEFT INTO DOCTOR SAVAGE STREET, CONTINUE ON SAME ROUTE AS TAKEN WHEN COMING LOADING AND OFFLOADING FROM THIS POINT.

7.1.1.2. SOSHANGUVE RIETGAT MAIN TAXI RANK (Origin), PRETORIA BLOED STREET MAIN TAXI RANK (Destination) -GPTSHSOTOA3601A4(1000MW1001MX00051945)FROM SOSHANGUVE REIGART MAIN TAXI RANK, LOAD, TÚRN LEFT INTO BUITEKANT STREET, PROCEED TO BLOCK BB, OFF LOAD AND LOAD, PROCEED TO BLOCK FF, LOAD AND OFF LOAD, PROCEED TO BLOCK NN, OFFLOAD AND LOAD, PROCEED TO BLOCK GG AND LL, OFFLOAD AND LOAD, PROCEED AND PASS MANGOPE HIGHWAY, PROCEED TO BLOCK JJ AND HH, LOAD AND OFFLOAD, PROCEED STRAIGHT BETWEEN APLA AND BLOCK HH.OFFLOAD AND LOAD. PROCEED STRAIGHT ALONGSIDE BLOCK HH AND ACA JOE, OFFLOAD AND LOAD, PROCEED TO KOPANONG POLICE STATION, OFFLOAD AND LOAD, PROCEED STRAIGHT ALONG BLOCK GG, OFFLOAD AND LOAD, PROCEED ALONG BLOCK FF, OFFLOAD AND LOAD, PROCEED ALONG BLOCK BB AND BLOCK DD, OFFLOAD AND LOAD, PROCEED STRAIGHT BETWEEN BLOCK AA AND CC, OFFLOAD AND LOAD, PROCEED TO BLOCK G AND F, OFFLOAD AND LOAD, PROCEED BETWEEN BLOCK F ND H, OFFLOAD AND LOAD, TURN LEFT INTO TOTAL GARAGE, OFF LOAD AND LOAD, TURN LEFT INTO COMMISSIONER STREET, OFFLOAD AND LOAD, PROCEED TO TRANSFER TAXI RANK, OFFLOAD AND LOAD, TURN RIGHT INTO R80, PROCEED AND PASS WONDERPARK SHOPPING COMPLEX, PROCEED AND TURN RIGHT INTO D.F MALAN ROAD, LOAD AND OFFLOD, TURN LEFT INTO BOOM STREET. LOAD AND OFFLOAD, PROCEED AND TURN RIGHT INTO SCHUBBART STREET, LOAD AND OFFLOAD, TURN LEFT INTO VERMUELEN STREET, OFFLOAD AND LOAD, PROCEED STRAIGHT AND TURN LEFT INTO BEATRICE STREET, OFFLOAD AND LOAD, TURN LEFT INTO SOUTSPANBERG ROAD, OFFLOAD AND LOAD, PROCEED INTO DR SALVAGE ROAD, TURN RIGHT INTO BLOED STREET, PROCEED AND TURN RIGHT INTO PRETORIA BLOED STREET MAIN TAXI RANK OFF LOAD AND LOAD.

RETURN ROUTE:

FROM PRETORIA BLOED STREETMAIN TAXI RANK, LOAD, TURN RIGHT INTO BLOED STREET, PROCEED AND TURN RIGHT INTO DF MALAN DRIVE, PROCEED ON SAME ROUTE AS TAKEN WHEN COMING, UP TO RIETGAT TAXI RANK.

7.1.1.3. SOSHANGUVE RIETGAT MAIN TAXI RANK (Origin), GA-RANKUWA GEORGE MUKHARI HOSPITAL TAXI RANK (Destination) - GPTSHSOTOA3603(1000MW1000MP00051941)FROM SOSHANGUVE TRANSFER TAXI RANK, LOAD,

PROCEED INTO COMMISSIONER STREET, PASS BUITEKANT STREET, PROCEED AND TURN LEFT AT WALTER'S GARAGE, LOAD AND OFFLOAD ALL THE WAY, TURN LEFT INTO LOVEDAY STREET, TURN RIGHT IN BETWEEN BLOCK C AND UX, PROCEED AND TURN LEFT INTO LUCAS MANGOPE HIGHWAY, PROCEED STRAIGHT INTO ZONE 16, PROCEED AND TURN LEFT INTO ZONE 1, TURN LEFT INTO GA-RANKUWA GEORGE MUKHARI HOSPITAL TAXI RANK, OFFLOAD AND LOAD.

RETURN BACK USING THE SAME ROUTE.....UP UNTIL SOSHANGUVE TRANSFER TEMPORARY TAXI RANK.

7.1.1.4. SOSHANGUVE RIETGAT MAIN TAXI RANK (Origin), GA-RANKUWA GEORGE MUKHARI HOSPITAL TAXI RANK (Destination) - GPTSHSOTOA3604(1000MW1000MP00051942)FROM SOSHANGUVE TRANSFER TAXI RANK, LOAD, TURN RIGHT INTO BUITEKANT STREET, TURN RIGHT INTO RUTH FIRST STREET, LEFT INTO M17, PROCEED STRAIGHT BETWEEN BLOCK TT AND EXT 1, PASS M20, PROCEED STRAIGHT BETWEEN EXT 8 AND 11, AND FUTURE EXT 15, OFFLOAD AND LOAD ALL THE WAY, TURN RIGHT INTO GA-RANKUWA/ GEORGE MUKHARI HOSPITAL TAXI RANK, OFFLOAD AND LOAD.

RETURN BACK THE SAME ROUTE ... UP UNTIL SOSHANGUVE RIETGAT MAIN TAXI RANK.

7.1.1.5. SOSHANGUVE RIETGAT MAIN TAXI RANK (Origin), PRETORIA BLOED STREET MAIN TAXI RANK (Destination) -GPTSHSOTOA3601(1000MW1001FJ00051943)FROM SOSHANGUVE RIETGART MAIN TAXI RANK, LOAD, TURN RIGHT INTO BUITEKANT STREET, PROCEED AND TURN LEFT INTO COMMISSIONER STREET, LOAD, PROCEED INTO R80, PROCEED AND WONDERPARK SHOPPING COMPLEX, PROCEED AND TURN RIGHT INTO D.F MALAN ROAD, LOAD AND OFFLOD, TURN LEFT INTO BOOM STREET, LOAD AND OFFLOAD, PROCEED AND TURN RIGHT INTO SCHUBBART STREET, LOAD AND OFFLOAD, TURN LEFT INTO VERMUELEN STREET, OFFLOAD AND LOAD, TURN LEFT INTO DU TOIT STREET, OFFLOAD AND LOAD, TURN RIGHT INTO BLOED STREET MAIN TAXI RANK. DROP OFF AND LOAD.

RETURN ROUTE

FROM PRETORIA BLOED STREET MAIN TAXI RANK, LOAD, TURN RIGHT INTO BLOED STREET, RIGHT INTO D.F. MALAN, PROCEED ON THE SAME ROUTE AS TAKEN ON FORWARD JOURNEY.

- 7.1.1.6. SOSHANGUVE RIETGAT MAIN TAXI RANK (Origin), ALL LOCAL OPERATIONS (Destination) -GPTSH(SOTOA)3608(1001OK1001UN00055571)FROM ALL SECTIONS OF SOSHNGUVE i.e. BLOCKS AA, BB, CC, DD, FF, GG, HH, JJ, KK, MM, NN, SS, TT, XX, UU, YY, WW, F, G, L, M, N, P, R, S, T, U, V, W, X, Y AND EXTENSIONS 1 - 13 AND ALL FUTURE EXTENSIONS AND RETURN.
- 7.1.1.7. SOSHANGUVE RIETGAT MAIN TAXI RANK (Origin), WONDERPARK SHOPPING COMPLEX TAXI RANK (Destination) - GPTSH(SOTOA)3607.A1(1001OK1001UM00055570)FROM SOSHANGUVE RIETGAT MAIN TAXI RANK. LOAD. TURN RIGHT INTO BUITEKANT STREET, PROCEED AND PASS COMMISSIONER STREET, PROCEED ALONG SIDE BLOCK M, OFFLOAD AND LOAD, PROCEED STAIGHT BETWENN BLOCK UU AND WW, OFFLOAD AND LOAD. TURN LEFT INTO M20, TURN RIGHT INTO BLOCK XX, PROCEED INTO BLOCK XX INFORMAL TAXI RANK. LOAD AND OFFLOAD, PROCEED AND TURN LEFT INTO M20, TURN LEFT INTO M20 BETWEEN EXT.4,5, AND 9, PROCEED STRAIGHT INTO TURN RIGHT INTO PIET PRETORIUS STREET, TURN RIGHT INTO ROSSLYN TAXI RANK, LOAD AND OFFLOAD, PROCEED AND TURN RIGHT INTO PIET PRETORIUS STREET, TURN LEFT INTO R566, TURN RIGHT INTO DOREEN STREET, OFFLOAD AND LOAD, TURN LEFT INTO FIRST ROAD, TURN RIGHT INTO HENDRICH STREET, PROCEED AND ENTER WONERPARK SHOPPING COMPLEX INFORMAL TAXI RANK. OFFLOAD AND LOAD.

RETURN USING SAME ROUTE

7.1.1.8. SOSHANGUVE RIETGAT MAIN TAXI RANK (Origin), PRETORIA BLOED STREET MAIN TAXI RANK (Destination) -GPTSHSOTOA3601A2(1000MW1001MX00051948)ALTERNATIVE ROUTE A2: FROM SOSHANGUVE RIETGAT MAIN TAXI RANK, LOAD, TURN RIGHT INTO BUITEKANT STREET, PROCEED AND PASS COMMISSIONER STREET, PROCEED ALONG SIDE BLOCK M, OFFLOAD AND LOAD, TURN RIGHT INTO RUTH FIRST, OFFLOAD AND LOAD, TURN LEFT INTO M17 CENTRAL HOUSE ROAD, OFF LOAD AND LOAD, PROCEEDAND TURN LEFT INTO M20 BETWEEN EXT.8 AND 3, PROCEED AND TURN RIGHT INTO M20, BETWEEN EXT.4,5, AND 9, PROCEED STRAIGHT INTO ROSSLYN, PASS R566 INTO DOREEN STREET, OFFLOAD AND LOAD, TURN LEFT INTO FIRST ROAD, TURN RIGHT INTO HENDRICH STREET, PROCEED AND ENTER WONERPARK SHOPPING COMPLEX, OFFLOAD AND LOAD, TURN LEFT INTO HENDRICH STREET, PROCEED AND TURN LEFT INTO R513, PROCEED STRAIGHT INTO PRETORIA NORTH, OFFLOAD AND LOAD, TURN LEFT DAN DE WIT NEL, OFFLOAD AND LOAD, TURN RIGHT INTO GERT MARITZ STREET, LOAD AND OFFLOAD, TURN LEFT INTO EMILY HOPHOUSE STREET, TURN RIGHT PRETORIA NORTH SHOPRITE CHECKERS TEMPORARY ALLOCATED TAXI RANK, OFFLOAD AND LOAD, TURN LEFT INTO FERT MARITZ STREET, TURN RIGHT INTO KOOS DE LA REY STREET, OFFLOAD AND LOAD, TURN LEFT INTO RACHEL DE BEER, PROCEED STRAIGHT INTO WONDERBOOM INFORMAL TAXI RANK, DROP OFF AND LOAD, PROCEED INTO PAUL KRUGER STREET, TURN LEFT INTO BOOM STREET, OFFLOAD ONLY, TURN RIGHT INTO ADRIES STREET, OFFLOAD ONLY, LEFT INTO VERMUELEN, OFFFLOAD ONLY, TURN LEFT INTO VAN DER WALT STREET, OFFLOAD ONLY, TURN RIGHT

INTO BOOM STREET, OFFLOAD ONLY, TURN RIGHT INTO BLOED STREET, PROCEED AND TURN RIGHT INTO BLOED STREET TAXI RANK, OFFLOAD AND LOAD,

RETURN ROUTE:

FROM BLOED STREET MAIN TAXI RANK, LOAD, TURN RIGHT INTO BLOED STREET, TURN RIGHT INTO PAUL KRUGER STREET, PROCEED ON SAME ROUTE AS TAKEN WHEN COMING, UP UNTIL SOSHANGUVE REITGAT MAIN TAXI RANK.

7.1.1.9. SOSHANGUVE RIETGAT MAIN TAXI RANK (Origin), PRETORIA BLOED STREET MAIN TAXI RANK (Destination) -GPTSHSOTOA3601A3(1000MW1001MX00051947)ALTERNATIVE ROUTE: A3 FROM SOSHANGUVE RIETGAT MAIN TAXI RANK, LOAD, TURN RIGHT INTO BUITEKANT STREET, PROCEED AND PASS COMMISSIONER STREET, TURN RIGHT INTO RUTH FIRST STREET, OFFLOAD AND LOAD, TURN LEFT INTO M17, OFFLOAD AND LOAD, PROCEED AND TURN LEFT INTO M20, PROCEED TO BLOCK XX, LOAD AND OFFLOAD, AND TURN LEFT INTO R80, PROCEED AND TURN LEFT INTO BREMMER STREET, OFFLOAD ONLY, TURN LEFT INTO WILHELEM STREET, OFFLOAD ONLY, TURN LEFT INTO CLEREMONT STREET, OFFLOAD ONLY, TURN RIGHT INTO MOET STREET, OFFLOAD, TURN RIGHT INTO D.F MALAN STREET, OFFLOAD, TURN LEFT INTO BOOM STREET, OFFLOAD AND LOAD, PROCEED AND TURN RIGHT INTO BLOE STREET, PROCEED AND TURN RIGHT INTO BLOED STREET MAIN TAXI RANK, OFFLOAD AND LOAD.

RETURN ROUTE:

FORM PRETORIA BLOED STREET MAIN TAXI RANK, LOAD, TURN RIGHT INTO BLOED STREET, TURN RIGHT INTO D.F MALAN STREET,.....PROCEED ON THE SOME ROUTE AS TAKEN WHEN COMING, UP UNTIL SOSHANGUVE REITGAT MAIN TAXI RANK,

7.1.1.1 SOSHANGUVE TRANSFER TEMPORARY TAXI RANK (Origin), WINTERVELD CHECKERS SHOPPING CENTRE (Destination) - GPTSHSOTOA3602(10010M12056F00052053)FROM SOSHANGUVE TRANSFER TEMPORARY TAXI RANK, LOAD, PROCEED STRAIGHT INTO COMMISSIONER STREET, OFFLOAD AND LOAD, PROCEED TO WALTER, OFFLOAD AND LOAD, PROCEED ALONG BLOCK E AND LEWATE POLICE STATION, OFFLOAD AND LOAD, PROCEED TO MAGATOE, OFFLOAD AND LOAD, PROCEED INTO CHECKERS SHOPPING CENTRE, OFFLOAD AND LOAD.

RETURN BACK USING THE SAME ROUTE.

1) AOGPGP01208	62 2) JOHN OUPA SITHOLE 65010954620	0823) 51 CHAUKE STREET, SAULSVILLE, TSHWANE, 0152
7		Soshanguve Taxi Owners Association
not available	New OL	5) 1 x 15 (Seating)
6)		Gazette Number: GPGTSHW816 (13 Dec 2016)

7.1.) Proposed List of Routes

7.1.1.) Minibus taxi-type service

7.1.1.1. SOSHANGUVE TRANSFER TEMPORARY TAXI RANK (Origin), WINTERVELD CHECKERS SHOPPING CENTRE (Destination) - GPTSHSOTOA3602(10010M12056F00052053)FROM SOSHANGUVE TRANSFER TEMPORARY TAXI RANK, LOAD, PROCEED STRAIGHT INTO COMMISSIONER STREET, OFFLOAD AND LOAD, PROCEED TO WALTER, OFFLOAD AND LOAD, PROCEED ALONG BLOCK E AND LEWATE POLICE STATION, OFFLOAD AND LOAD, PROCEED TO MAGATOE, OFFLOAD AND LOAD, PROCEED INTO CHECKERS SHOPPING CENTRE, OFFLOAD AND LOAD.

RETURN BACK USING THE SAME ROUTE.

7.1.1.2. SOSHANGUVE RIETGAT MAIN TAXI RANK (Origin), PRETORIA BLOED STREET MAIN TAXI RANK (Destination) -GPTSHSOTOA3601A3(1000MW1001MX00051947)ALTERNATIVE ROUTE: A3 FROM SOSHANGUVE RIETGAT MAIN TAXI RANK, LOAD, TURN RIGHT INTO BUITEKANT STREET, PROCEED AND PASS COMMISSIONER STREET, TURN RIGHT INTO RUTH FIRST STREET, OFFLOAD AND LOAD, TURN LEFT INTO M17, OFFLOAD AND LOAD, PROCEED AND TURN LEFT INTO M20, PROCEED TO BLOCK XX, LOAD AND OFFLOAD, AND TURN LEFT INTO R80, PROCEED AND TURN LEFT INTO BREMMER STREET, OFFLOAD ONLY, TURN LEFT INTO WILHELEM STREET, OFFLOAD ONLY, TURN LEFT INTO CLEREMONT STREET, OFFLOAD ONLY, TURN RIGHT INTO MOET STREET, OFFLOAD, TURN RIGHT INTO D.F MALAN STREET, OFFLOAD, TURN LEFT INTO BOOM STREET, OFFLOAD AND LOAD, PROCEED AND TURN RIGHT INTO BLOE STREET, PROCEED AND TURN RIGHT INTO BLOED STREET MAIN TAXI RANK, OFFLOAD AND LOAD.

RETURN ROUTE:

FORM PRETORIA BLOED STREET MAIN TAXI RANK, LOAD, TURN RIGHT INTO BLOED STREET, TURN RIGHT INTO D.F MALAN STREET,.....PROCEED ON THE SOME ROUTE AS TAKEN WHEN COMING, UP UNTIL SOSHANGUVE REITGAT MAIN TAXI RANK,

7.1.1.3. SOSHANGUVE RIETGAT MAIN TAXI RANK (Origin), PRETORIA BLOED STREET MAIN TAXI RANK (Destination) - GPTSHSOTOA3601A2(1000MW1001MX00051948)ALTERNATIVE ROUTE A2:

FROM SOSHANGUVE RIETGAT MAIN TAXI RANK, LOAD, TURN RIGHT INTO BUITEKANT STREET, PROCEED AND PASS COMMISSIONER STREET, PROCEED ALONG SIDE BLOCK M, OFFLOAD AND LOAD, TURN RIGHT INTO RUTH FIRST, OFFLOAD AND LOAD, TURN LEFT INTO M17 CENTRAL HOUSE ROAD, OFF LOAD AND LOAD, PROCEEDAND TURN LEFT INTO M20 BETWEEN EXT.8 AND 3, PROCEED AND TURN RIGHT INTO M20, BETWEEN EXT.4.5, AND 9, PROCEED STRAIGHT INTO ROSSLYN, PASS R566 INTO DOREEN STREET, OFFLOAD AND LOAD, TURN LEFT INTO FIRST ROAD, TURN RIGHT INTO HENDRICH STREET, PROCEED AND ENTER WONERPARK SHOPPING COMPLEX, OFFLOAD AND LOAD, TURN LEFT INTO HENDRICH STREET, PROCEED AND TURN LEFT INTO R513, PROCEED STRAIGHT INTO PRETORIA NORTH, OFFLOAD AND LOAD, TURN LEFT DAN DE WIT NEL, OFFLOAD AND LOAD, TURN RIGHT INTO GERT MARITZ STREET, LOAD AND OFFLOAD, TURN LEFT INTO EMILY HOPHOUSE STREET, TURN RIGHT PRETORIA NORTH SHOPRITE CHECKERS TEMPORARY ALLOCATED TAXI RANK, OFFLOAD AND LOAD, TURN LEFT INTO FERT MARITZ STREET, TURN RIGHT INTO KOOS DE LA REY STREET, OFFLOAD AND LOAD, TURN LEFT INTO RACHEL DE BEER, PROCEED STRAIGHT INTO WONDERBOOM INFORMAL TAXI RANK, DROP OFF AND LOAD, PROCEED INTO PAUL KRUGER STREET, TURN LEFT INTO BOOM STREET, OFFLOAD ONLY, TURN RIGHT INTO ADRIES STREET, OFFLOAD ONLY, LEFT INTO VERMUELEN, OFFFLOAD ONLY, TURN LEFT INTO VAN DER WALT STREET, OFFLOAD ONLY, TURN RIGHT INTO BOOM STREET, OFFLOAD ONLY, TURN RIGHT INTO BLOED STREET, PROCEED AND TURN RIGHT INTO BLOED STREET TAXI RANK, OFFLOAD AND LOAD,

RETURN ROUTE:

FROM BLOED STREET MAIN TAXI RANK, LOAD, TURN RIGHT INTO BLOED STREET, TURN RIGHT INTO PAUL KRUGER STREET, PROCEED ON SAME ROUTE AS TAKEN WHEN COMING, UP UNTIL SOSHANGUVE REITGAT MAIN TAXI RANK.

7.1.1.4. SOSHANGUVE RIETGAT MAIN TAXI RANK (Origin), WONDERPARK SHOPPING COMPLEX TAXI RANK (Destination) - GPTSH(SOTOA)3607.A1(10010K1001UM00055570)FROM SOSHANGUVE RIETGAT MAIN TAXI RANK, LOAD, TURN RIGHT INTO BUITEKANT STREET, PROCEED AND PASS COMMISSIONER STREET, PROCEED ALONG SIDE BLOCK M, OFFLOAD AND LOAD, PROCEED STAIGHT BETWENN BLOCK UU AND WW, OFFLOAD AND LOAD. TURN LEFT INTO M20, TURN RIGHT INTO BLOCK XX, PROCEED INTO BLOCK XX INFORMAL TAXI RANK, LOAD AND OFFLOAD, PROCEED AND TURN LEFT INTO M20, TURN LEFT INTO M20 BETWEEN EXT.4,5, AND 9, PROCEED STRAIGHT INTO TURN RIGHT INTO PIET PRETORIUS STREET, TURN RIGHT INTO ROSSLYN TAXI RANK, LOAD AND OFFLOAD, PROCEED AND TURN RIGHT INTO PIET PRETORIUS STREET, TURN LEFT INTO R566, TURN RIGHT INTO DOREEN STREET, OFFLOAD AND LOAD, TURN LEFT INTO FIRST ROAD, TURN RIGHT INTO HENDRICH STREET, PROCEED AND ENTER WONERPARK SHOPPING COMPLEX INFORMAL TAXI RANK. OFFLOAD AND LOAD.

RETURN USING SAME ROUTE

- 7.1.1.5. SOSHANGUVE RIETGAT MAIN TAXI RANK (Origin), ALL LOCAL OPERATIONS (Destination) -GPTSH(SOTOA)3608(1001OK1001UN00055571)FROM ALL SECTIONS OF SOSHNGUVE i.e. BLOCKS AA, BB, CC, DD, FF, GG, HH, JJ, KK, MM, NN, SS, TT, XX, UU, YY, WW, F, G, L, M, N, P, R, S, T, U, V, W, X, Y AND EXTENSIONS 1 – 13 AND ALL FUTURE EXTENSIONS AND RETURN.
- 7.1.1.6. SOSHANGUVE RIETGAT MAIN TAXI RANK (Origin), GA-RANKUWA GEORGE MUKHARI HOSPITAL TAXI RANK (Destination) - GPTSHSOTOA3604(1000MW1000MP00051942)FROM SOSHANGUVE TRANSFER TAXI RANK, LOAD, TURN RIGHT INTO BUITEKANT STREET,TURN RIGHT INTO RUTH FIRST STREET, LEFT INTO M17, PROCEED STRAIGHT BETWEEN BLOCK TT AND EXT 1, PASS M20, PROCEED STRAIGHT BETWEEN EXT 8 AND 11, AND FUTURE EXT 15, OFFLOAD AND LOAD ALL THE WAY, TURN RIGHT INTO GA-RANKUWA/ GEORGE MUKHARI HOSPITAL TAXI RANK, OFFLOAD AND LOAD.

RETURN BACK THE SAME ROUTE ... UP UNTIL SOSHANGUVE RIETGAT MAIN TAXI RANK.

7.1.1.7. SOSHANGUVE RIETGAT MAIN TAXI RANK (Origin), PRETORIA BLOED STREET MAIN TAXI RANK (Destination) -GPTSHSOTOA3601(1000MW1001FJ00051943)FROM SOSHANGUVE RIETGART MAIN TAXI RANK, LOAD, TURN RIGHT INTO BUITEKANT STREET, PROCEED AND TURN LEFT INTO COMMISSIONER STREET, LOAD, PROCEED INTO R80, PROCEED AND WONDERPARK SHOPPING COMPLEX, PROCEED AND TURN RIGHT INTO D.F MALAN ROAD, LOAD AND OFFLOD, TURN LEFT INTO BOOM STREET, LOAD AND OFFLOAD, PROCEED AND TURN RIGHT INTO SCHUBBART STREET, LOAD AND OFFLOAD, TURN LEFT INTO VERMUELEN STREET, OFFLOAD AND LOAD, TURN LEFT INTO DU TOIT STREET, OFFLOAD AND LOAD, TURN RIGHT INTO BLOED STREET MAIN TAXI RANK. DROP OFF AND LOAD.

RETURN ROUTE

FROM PRETORIA BLOED STREET MAIN TAXI RANK, LOAD, TURN RIGHT INTO BLOED STREET, RIGHT INTO D.F. MALAN, PROCEED ON THE SAME ROUTE AS TAKEN ON FORWARD JOURNEY.

7.1.1.8. SOSHANGUVE RIETGAT MAIN TAXI RANK (Origin), GA-RANKUWA GEORGE MUKHARI HOSPITAL TAXI RANK (Destination) - GPTSHSOTOA3603(1000MW1000MP00051941)FROM SOSHANGUVE TRANSFER TAXI RANK, LOAD, PROCEED INTO COMMISSIONER STREET, PASS BUITEKANT STREET, PROCEED AND TURN LEFT AT WALTER'S GARAGE, LOAD AND OFFLOAD ALL THE WAY, TURN LEFT INTO LOVEDAY STREET, TURN RIGHT IN BETWEEN BLOCK C AND UX, PROCEED AND TURN LEFT INTO LUCAS MANGOPE HIGHWAY, PROCEED STRAIGHT INTO ZONE 16, PROCEED AND TURN LEFT INTO ZONE 1, TURN LEFT INTO GA-RANKUWA GEORGE MUKHARI HOSPITAL TAXI RANK, OFFLOAD AND LOAD.

RETURN BACK USING THE SAME ROUTE......UP UNTIL SOSHANGUVE TRANSFER TEMPORARY TAXI RANK.

7.1.1.9. SOSHANGUVE RIETGAT MAIN TAXI RANK (Origin), PRETORIA BLOED STREET MAIN TAXI RANK (Destination) -GPTSHSOTOA3601A4(1000MW1001MX00051945)FROM SOSHANGUVE REIGART MAIN TAXI RANK, LOAD, TÚRN LEFT INTO BUITEKANT STREET, PROCEED TO BLOCK BB, OFF LOAD AND LOAD, PROCEED TO BLOCK FF, LOAD AND OFF LOAD, PROCEED TO BLOCK NN, OFFLOAD AND LOAD, PROCEED TO BLOCK GG AND LL, OFFLOAD AND LOAD, PROCEED AND PASS MANGOPE HIGHWAY, PROCEED TO BLOCK JJ AND HH, LOAD AND OFFLOAD, PROCEED STRAIGHT BETWEEN APLA AND BLOCK HH, OFFLOAD AND LOAD, PROCEED STRAIGHT ALONGSIDE BLOCK HH AND ACA JOE, OFFLOAD AND LOAD, PROCEED TO KOPANONG POLICE STATION, OFFLOAD AND LOAD, PROCEED STRAIGHT ALONG BLOCK GG, OFFLOAD AND LOAD, PROCEED ALONG BLOCK FF, OFFLOAD AND LOAD, PROCEED ALONG BLOCK BB AND BLOCK DD, OFFLOAD AND LOAD, PROCEED STRAIGHT BETWEEN BLOCK AA AND CC, OFFLOAD AND LOAD, PROCEED TO BLOCK G AND F, OFFLOAD AND LOAD, PROCEED BETWEEN BLOCK F ND H, OFFLOAD AND LOAD, TURN LEFT INTO TOTAL GARAGE, OFF LOAD AND LOAD, TURN LEFT INTO COMMISSIONER STREET, OFFLOAD AND LOAD, PROCEED TO TRANSFER TAXI RANK , OFFLOAD AND LOAD, TURN RIGHT INTO R80, PROCEED AND PASS WONDERPARK SHOPPING COMPLEX, PROCEED AND TURN RIGHT INTO D.F MALAN ROAD, LOAD AND OFFLOD, TURN LEFT INTO BOOM STREET, LOAD AND OFFLOAD, PROCEED AND TURN RIGHT INTO SCHUBBART STREET, LOAD AND OFFLOAD, TURN LEFT INTO VERMUELEN STREET, OFFLOAD AND LOAD, PROCEED STRAIGHT AND TURN LEFT INTO BEATRICE STREET, OFFLOAD AND LOAD, TURN LEFT INTO SOUTSPANBERG ROAD, OFFLOAD AND LOAD, PROCEED INTO DR SALVAGE ROAD, TURN RIGHT INTO BLOED STREET, PROCEED AND TURN RIGHT INTO PRETORIA BLOED STREET MAIN TAXI RANK OFF LOAD AND LOAD.

RETURN ROUTE:

FROM PRETORIA BLOED STREETMAIN TAXI RANK, LOAD, TURN RIGHT INTO BLOED STREET, PROCEED AND TURN RIGHT INTO DF MALAN DRIVE, PROCEED ON SAME ROUTE AS TAKEN WHEN COMING, UP TO RIETGAT TAXI RANK.

7.1.1.1 SOSHANGUVE RIETGAT MAIN TAXI RANK (Origin), PRETORIA BLOED STREET MAIN TAXI RANK (Destination) -GPTSHSOTOA3601A1(1000MW1001MX00051946)ALTERNATIVE ROUTE:A1 FROM MABOPANE STATION REITGART TAXI RANK, LOAD, TURN LEFT INTO BUITEKANT STREET, TURN RIGHT INTO MASHAMAITE FOURWAY STOP, PROCEED TO BLOCK BB AND FF, LOAD AND OFFLOAD, PROCEED TO BLOCK KK, LOAD AND OFFLOAD, TURN LEFT INTO SOUTPAN ROAD,LOAD AND OFFLOAD, PROCEED AND TURN RIGHT INTO SOSHANGUVE BLOCK T, LOAD AND OFFLOAD, PROCEED TO BLOCK V, LOAD AND OFFLOAD, TURN RIGHT INTO LUCAS MANGOPE HIGHWAY, TURN LEFT INTO BLOCK W AND BLOCK P, LOAD AND OFFLOAD, TURN RIGHT BETWEEN BLOCK R, LOAD AND OFFLOAD, PROCEED TO BLOCK Y AND BLOCK P, LOAD AND OFFLOAD, TURN RIGHT BETWEEN BLOCK MM AND BLOCK P, LOAD AND OFFLOAD, TURN LEFT INTO M35 (SOUTPAN ROAD), LOAD AND OFFLOAD, PROCEED AND TURN LEFT INTO R566, LOAD AND OFFLOAD, TURN RIGHT INTO LAVENDER STREET, LOAD AND OFFLOAD, TURN LEFT INTO VOORTREKKER STREET, LOAD AND OFFLOAD, TURN RIGHT INTO DOCTOR SAVAGE ROAD, OFFLOAD AND LOAD, TURN RIGHT INTO PRETORIA BLOED STREET MAIN TAXI RANK. LOAD AND OFFLOAD.

RETURN ROUTE

FROM BLOED STREET MAIN TAXI RANK. LOAD, TURN RIGHT INTO BLOED STREET, TURN RIGHT INTO VAN DER WALT STREET, TURN RIGHT INTO BOOM STREET, TURN LEFT INTO DOCTOR SAVAGE STREET, CONTINUE ON SAME ROUTE AS TAKEN WHEN COMING LOADING AND OFFLOADING FROM THIS POINT.

1) AOGPGP012086	3 2) JOHN OUPA SITHOLE 65010954620	823) 51 CHAUKE STREET, SAULSVILLE, TSHWANE, 0152
4		Soshanguve Taxi Owners Association
not available	New OL	5) 1 x 15 (Seating)
6)		Gazette Number: GPGTSHW816 (13 Dec 2016)

7.1.) Proposed List of Routes

7.1.1.) Minibus taxi-type service

7.1.1.1. SOSHANGUVE RIETGAT MAIN TAXI RANK (Origin), PRETORIA BLOED STREET MAIN TAXI RANK (Destination) -GPTSHSOTOA3601A4(1000MW1001MX00051945)FROM SOSHANGUVE REIGART MAIN TAXI RANK, LOAD, TURN

LEFT INTO BUITEKANT STREET.PROCEED TO BLOCK BB. OFF LOAD AND LOAD. PROCEED TO BLOCK FF.LOAD AND OFF LOAD, PROCEED TO BLOCK NN, OFFLOAD AND LOAD, PROCEED TO BLOCK GG AND LL, OFFLOAD AND LOAD, PROCEED AND PASS MANGOPE HIGHWAY, PROCEED TO BLOCK JJ AND HH, LOAD AND OFFLOAD, PROCEED STRAIGHT BETWEEN APLA AND BLOCK HH.OFFLOAD AND LOAD. PROCEED STRAIGHT ALONGSIDE BLOCK HH AND ACA JOE, OFFLOAD AND LOAD, PROCEED TO KOPANONG POLICE STATION, OFFLOAD AND LOAD, PROCEED STRAIGHT ALONG BLOCK GG, OFFLOAD AND LOAD, PROCEED ALONG BLOCK FF, OFFLOAD AND LOAD, PROCEED ALONG BLOCK BB AND BLOCK DD, OFFLOAD AND LOAD, PROCEED STRAIGHT BETWEEN BLOCK AA AND CC, OFFLOAD AND LOAD, PROCEED TO BLOCK G AND F, OFFLOAD AND LOAD, PROCEED BETWEEN BLOCK F ND H, OFFLOAD AND LOAD, TURN LEFT INTO TOTAL GARAGE, OFF LOAD AND LOAD, TURN LEFT INTO COMMISSIONER STREET, OFFLOAD AND LOAD, PROCEED TO TRANSFER TAXI RANK, OFFLOAD AND LOAD, TURN RIGHT INTO R80, PROCEED AND PASS WONDERPARK SHOPPING COMPLEX, PROCEED AND TURN RIGHT INTO D.F MALAN ROAD, LOAD AND OFFLOD, TURN LEFT INTO BOOM STREET. LOAD AND OFFLOAD, PROCEED AND TURN RIGHT INTO SCHUBBART STREET, LOAD AND OFFLOAD, TURN LEFT INTO VERMUELEN STREET, OFFLOAD AND LOAD, PROCEED STRAIGHT AND TURN LEFT INTO BEATRICE STREET, OFFLOAD AND LOAD, TURN LEFT INTO SOUTSPANBERG ROAD, OFFLOAD AND LOAD, PROCEED INTO DR SALVAGE ROAD, TURN RIGHT INTO BLOED STREET, PROCEED AND TURN RIGHT INTO PRETORIA BLOED STREET MAIN TAXI RANK OFF LOAD AND LOAD.

RETURN ROUTE:

FROM PRETORIA BLOED STREETMAIN TAXI RANK, LOAD, TURN RIGHT INTO BLOED STREET, PROCEED AND TURN RIGHT INTO DF MALAN DRIVE, PROCEED ON SAME ROUTE AS TAKEN WHEN COMING, UP TO RIETGAT TAXI RANK.

7.1.1.2. SOSHANGUVE RIETGAT MAIN TAXI RANK (Origin), PRETORIA BLOED STREET MAIN TAXI RANK (Destination) -GPTSHSOTOA3601A1(1000MW1001MX00051946)ALTERNATIVE ROUTE:A1 FROM MABOPANE STATION REITGART TAXI RANK, LOAD, TURN LEFT INTO BUITEKANT STREET, TURN RIGHT INTO MASHAMAITE FOURWAY STOP, PROCEED TO BLOCK BB AND FF, LOAD AND OFFLOAD, PROCEED TO BLOCK KK, LOAD AND OFFLOAD, TURN LEFT INTO SOUTPAN ROAD,LOAD AND OFFLOAD, PROCEED AND TURN RIGHT INTO SOSHANGUVE BLOCK T, LOAD AND OFFLOAD, PROCEED TO BLOCK V, LOAD AND OFFLOAD, TURN RIGHT INTO LUCAS MANGOPE HIGHWAY, TURN LEFT INTO BLOCK W AND BLOCK P, LOAD AND OFFLOAD, TURN RIGHT BETWEEN BLOCK R, LOAD AND OFFLOAD, PROCEED TO BLOCK Y AND BLOCK P, LOAD AND OFFLOAD, TURN RIGHT BETWEEN BLOCK MM AND BLOCK P, LOAD AND OFFLOAD, TURN LEFT INTO M35 (SOUTPAN ROAD), LOAD AND OFFLOAD, PROCEED AND TURN LEFT INTO R566, LOAD AND OFFLOAD, TURN RIGHT INTO LAVENDER STREET, LOAD AND OFFLOAD, TURN LEFT INTO VOORTREKKER STREET, LOAD AND OFFLOAD, TURN RIGHT INTO DOCTOR SAVAGE ROAD, OFFLOAD AND LOAD, TURN RIGHT INTO PRETORIA BLOED STREET MAIN TAXI RANK. LOAD AND OFFLOAD.

RETURN ROUTE

FROM BLOED STREET MAIN TAXI RANK. LOAD, TURN RIGHT INTO BLOED STREET, TURN RIGHT INTO VAN DER WALT STREET, TURN RIGHT INTO BOOM STREET, TURN LEFT INTO DOCTOR SAVAGE STREET, CONTINUE ON SAME ROUTE AS TAKEN WHEN COMING LOADING AND OFFLOADING FROM THIS POINT.

7.1.1.3. SOSHANGUVE RIETGAT MAIN TAXI RANK (Origin), GA-RANKUWA GEORGE MUKHARI HOSPITAL TAXI RANK (Destination) - GPTSHSOTOA3603(1000MW1000MP00051941)FROM SOSHANGUVE TRANSFER TAXI RANK, LOAD, PROCEED INTO COMMISSIONER STREET, PASS BUITEKANT STREET, PROCEED AND TURN LEFT AT WALTER'S GARAGE, LOAD AND OFFLOAD ALL THE WAY, TURN LEFT INTO LOVEDAY STREET, TURN RIGHT IN BETWEEN BLOCK C AND UX, PROCEED AND TURN LEFT INTO LUCAS MANGOPE HIGHWAY, PROCEED STRAIGHT INTO ZONE 16, PROCEED AND TURN LEFT INTO ZONE 1, TURN LEFT INTO GA-RANKUWA GEORGE MUKHARI HOSPITAL TAXI RANK, OFFLOAD AND LOAD.

RETURN BACK USING THE SAME ROUTE......UP UNTIL SOSHANGUVE TRANSFER TEMPORARY TAXI RANK.

7.1.1.4. SOSHANGUVE RIETGAT MAIN TAXI RANK (Origin), GA-RANKUWA GEORGE MUKHARI HOSPITAL TAXI RANK (Destination) - GPTSHSOTOA3604(1000MW1000MP00051942)FROM SOSHANGUVE TRANSFER TAXI RANK, LOAD, TURN RIGHT INTO BUITEKANT STREET,TURN RIGHT INTO RUTH FIRST STREET, LEFT INTO M17, PROCEED STRAIGHT BETWEEN BLOCK TT AND EXT 1, PASS M20, PROCEED STRAIGHT BETWEEN EXT 8 AND 11, AND FUTURE EXT 15, OFFLOAD AND LOAD ALL THE WAY, TURN RIGHT INTO GA-RANKUWA/ GEORGE MUKHARI HOSPITAL TAXI RANK, OFFLOAD AND LOAD.

RETURN BACK THE SAME ROUTE ... UP UNTIL SOSHANGUVE RIETGAT MAIN TAXI RANK.

7.1.1.5. SOSHANGUVE RIETGAT MAIN TAXI RANK (Origin), PRETORIA BLOED STREET MAIN TAXI RANK (Destination) -GPTSHSOTOA3601(1000MW1001FJ00051943)FROM SOSHANGUVE RIETGART MAIN TAXI RANK, LOAD, TURN RIGHT INTO BUITEKANT STREET, PROCEED AND TURN LEFT INTO COMMISSIONER STREET, LOAD, PROCEED INTO R80, PROCEED AND WONDERPARK SHOPPING COMPLEX, PROCEED AND TURN RIGHT INTO D.F MALAN ROAD, LOAD AND OFFLOD, TURN LEFT INTO BOOM STREET, LOAD AND OFFLOAD, PROCEED AND TURN RIGHT INTO SCHUBBART STREET, LOAD AND OFFLOAD, TURN LEFT INTO VERMUELEN STREET, OFFLOAD

AND LOAD, TURN LEFT INTO DU TOIT STREET, OFFLOAD AND LOAD, TURN RIGHT INTO BLOED STREET MAIN TAXI RANK. DROP OFF AND LOAD.

RETURN ROUTE

FROM PRETORIA BLOED STREET MAIN TAXI RANK, LOAD, TURN RIGHT INTO BLOED STREET, RIGHT INTO D.F. MALAN, PROCEED ON THE SAME ROUTE AS TAKEN ON FORWARD JOURNEY.

- 7.1.1.6. SOSHANGUVE RIETGAT MAIN TAXI RANK (Origin), ALL LOCAL OPERATIONS (Destination) -GPTSH(SOTOA)3608(1001OK1001UN00055571)FROM ALL SECTIONS OF SOSHNGUVE i.e. BLOCKS AA, BB, CC, DD, FF, GG, HH, JJ, KK, MM, NN, SS, TT, XX, UU, YY, WW, F, G, L, M, N, P, R, S, T, U, V, W, X, Y AND EXTENSIONS 1 – 13 AND ALL FUTURE EXTENSIONS AND RETURN.
- 7.1.1.7. SOSHANGUVE RIETGAT MAIN TAXI RANK (Origin), WONDERPARK SHOPPING COMPLEX TAXI RANK (Destination) - GPTSH(SOTOA)3607.A1(10010K1001UM00055570)FROM SOSHANGUVE RIETGAT MAIN TAXI RANK, LOAD, TURN RIGHT INTO BUITEKANT STREET, PROCEED AND PASS COMMISSIONER STREET, PROCEED ALONG SIDE BLOCK M, OFFLOAD AND LOAD, PROCEED STAIGHT BETWENN BLOCK UU AND WW, OFFLOAD AND LOAD. TURN LEFT INTO M20, TURN RIGHT INTO BLOCK XX, PROCEED INTO BLOCK XX INFORMAL TAXI RANK, LOAD AND OFFLOAD, PROCEED AND TURN LEFT INTO M20, TURN LEFT INTO M20 BETWEEN EXT.4,5, AND 9, PROCEED STRAIGHT INTO TURN RIGHT INTO PIET PRETORIUS STREET, TURN RIGHT INTO ROSSLYN TAXI RANK, LOAD AND OFFLOAD, PROCEED AND TURN RIGHT INTO PIET PRETORIUS STREET, TURN LEFT INTO R566, TURN RIGHT INTO DOREEN STREET, OFFLOAD AND LOAD, TURN LEFT INTO FIRST ROAD, TURN RIGHT INTO HENDRICH STREET, PROCEED AND ENTER WONERPARK SHOPPING COMPLEX INFORMAL TAXI RANK. OFFLOAD AND LOAD.

RETURN USING SAME ROUTE

7.1.1.8. SOSHANGUVE RIETGAT MAIN TAXI RANK (Origin), PRETORIA BLOED STREET MAIN TAXI RANK (Destination) -GPTSHSOTOA3601A3(1000MW1001MX00051947)ALTERNATIVE ROUTE: A3 FROM SOSHANGUVE RIETGAT MAIN TAXI RANK, LOAD, TURN RIGHT INTO BUITEKANT STREET, PROCEED AND PASS COMMISSIONER STREET, TURN RIGHT INTO RUTH FIRST STREET, OFFLOAD AND LOAD, TURN LEFT INTO M17, OFFLOAD AND LOAD, PROCEED AND TURN LEFT INTO M20, PROCEED TO BLOCK XX, LOAD AND OFFLOAD, AND TURN LEFT INTO R80, PROCEED AND TURN LEFT INTO BREMMER STREET, OFFLOAD ONLY, TURN LEFT INTO WILHELEM STREET, OFFLOAD ONLY, TURN LEFT INTO CLEREMONT STREET, OFFLOAD ONLY, TURN RIGHT INTO MOET STREET, OFFLOAD, TURN RIGHT INTO D.F MALAN STREET, OFFLOAD, TURN LEFT INTO BOOM STREET, OFFLOAD AND LOAD, PROCEED AND TURN RIGHT INTO BLOE STREET, PROCEED AND TURN RIGHT INTO BLOED STREET MAIN TAXI RANK, OFFLOAD AND LOAD.

RETURN ROUTE:

FORM PRETORIA BLOED STREET MAIN TAXI RANK, LOAD, TURN RIGHT INTO BLOED STREET, TURN RIGHT INTO D.F MALAN STREET,.....PROCEED ON THE SOME ROUTE AS TAKEN WHEN COMING, UP UNTIL SOSHANGUVE REITGAT MAIN TAXI RANK,

7.1.1.9. SOSHANGUVE RIETGAT MAIN TAXI RANK (Origin), PRETORIA BLOED STREET MAIN TAXI RANK (Destination) -GPTSHSOTOA3601A2(1000MW1001MX00051948)ALTERNATIVE ROUTE A2: FROM SOSHANGUVE RIETGAT MAIN TAXI RANK, LOAD, TURN RIGHT INTO BUITEKANT STREET, PROCEED AND PASS COMMISSIONER STREET, PROCEED ALONG SIDE BLOCK M, OFFLOAD AND LOAD, TURN RIGHT INTO RUTH FIRST, OFFLOAD AND LOAD, TURN LEFT INTO M17 CENTRAL HOUSE ROAD, OFF LOAD AND LOAD, PROCEEDAND TURN LEFT INTO M20 BETWEEN EXT.8 AND 3, PROCEED AND TURN RIGHT INTO M20, BETWEEN EXT.4.5, AND 9, PROCEED STRAIGHT INTO ROSSLYN, PASS R566 INTO DOREEN STREET, OFFLOAD AND LOAD, TURN LEFT INTO FIRST ROAD, TURN RIGHT INTO HENDRICH STREET, PROCEED AND ENTER WONERPARK SHOPPING COMPLEX, OFFLOAD AND LOAD, TURN LEFT INTO HENDRICH STREET, PROCEED AND TURN LEFT INTO R513, PROCEED STRAIGHT INTO PRETORIA NORTH, OFFLOAD AND LOAD, TURN LEFT DAN DE WIT NEL, OFFLOAD AND LOAD, TURN RIGHT INTO GERT MARITZ STREET, LOAD AND OFFLOAD, TURN LEFT INTO EMILY HOPHOUSE STREET, TURN RIGHT PRETORIA NORTH SHOPRITE CHECKERS TEMPORARY ALLOCATED TAXI RANK, OFFLOAD AND LOAD, TURN LEFT INTO FERT MARITZ STREET, TURN RIGHT INTO KOOS DE LA REY STREET, OFFLOAD AND LOAD, TURN LEFT INTO RACHEL DE BEER, PROCEED STRAIGHT INTO WONDERBOOM INFORMAL TAXI RANK, DROP OFF AND LOAD, PROCEED INTO PAUL KRUGER STREET, TURN LEFT INTO BOOM STREET, OFFLOAD ONLY, TURN RIGHT INTO ADRIES STREET, OFFLOAD ONLY, LEFT INTO VERMUELEN, OFFLOAD ONLY, TURN LEFT INTO VAN DER WALT STREET, OFFLOAD ONLY, TURN RIGHT INTO BOOM STREET, OFFLOAD ONLY, TURN RIGHT INTO BLOED STREET, PROCEED AND TURN RIGHT INTO BLOED STREET TAXI RANK, OFFLOAD AND LOAD,

RETURN ROUTE:

FROM BLOED STREET MAIN TAXI RANK, LOAD, TURN RIGHT INTO BLOED STREET, TURN RIGHT INTO PAUL KRUGER STREET, PROCEED ON SAME ROUTE AS TAKEN WHEN COMING, UP UNTIL SOSHANGUVE REITGAT MAIN TAXI RANK.

7.1.1.1 SOSHANGUVE TRANSFER TEMPORARY TAXI RANK (Origin), WINTERVELD CHECKERS SHOPPING CENTRE (Destination) - GPTSHSOTOA3602(10010M12056F00052053)FROM SOSHANGUVE TRANSFER TEMPORARY TAXI RANK, LOAD, PROCEED STRAIGHT INTO COMMISSIONER STREET, OFFLOAD AND LOAD, PROCEED TO WALTER, OFFLOAD AND LOAD,PROCEED ALONG BLOCK E AND LEWATE POLICE STATION, OFFLOAD AND LOAD, PROCEED TO MAGATOE, OFFLOAD AND LOAD, PROCEED INTO CHECKERS SHOPPING CENTRE, OFFLOAD AND LOAD.

RETURN BACK USING THE SAME ROUTE.

1) AOGPGP0120863	2) JOHN OUPA SITHOLE 6501095462082	23) 51 CHAUKE STREET, SAULSVILLE, TSHWANE, 0152
5		Soshanguve Taxi Owners Association
not available	New OL	5) 1 x 15 (Seating)
6)		Gazette Number: GPGTSHW816 (13 Dec 2016)

7.1.) Proposed List of Routes

7.1.1.) Minibus taxi-type service

7.1.1.1. SOSHANGUVE TRANSFER TEMPORARY TAXI RANK (Origin), WINTERVELD CHECKERS SHOPPING CENTRE (Destination) - GPTSHSOTOA3602(10010M12056F00052053)FROM SOSHANGUVE TRANSFER TEMPORARY TAXI RANK, LOAD, PROCEED STRAIGHT INTO COMMISSIONER STREET, OFFLOAD AND LOAD, PROCEED TO WALTER, OFFLOAD AND LOAD,PROCEED ALONG BLOCK E AND LEWATE POLICE STATION, OFFLOAD AND LOAD, PROCEED TO MAGATOE, OFFLOAD AND LOAD, PROCEED INTO CHECKERS SHOPPING CENTRE, OFFLOAD AND LOAD.

RETURN BACK USING THE SAME ROUTE.

7.1.1.2. SOSHANGUVE RIETGAT MAIN TAXI RANK (Origin), PRETORIA BLOED STREET MAIN TAXI RANK (Destination) - GPTSHSOTOA3601A2(1000MW1001MX00051948)ALTERNATIVE ROUTE A2:

FROM SOSHANGUVE RIETGAT MAIN TAXI RANK, LOAD, TURN RIGHT INTO BUITEKANT STREET, PROCEED AND PASS COMMISSIONER STREET, PROCEED ALONG SIDE BLOCK M, OFFLOAD AND LOAD, TURN RIGHT INTO RUTH FIRST, OFFLOAD AND LOAD, TURN LEFT INTO M17 CENTRAL HOUSE ROAD, OFF LOAD AND LOAD, PROCEEDAND TURN LEFT INTO M20 BETWEEN EXT.8 AND 3, PROCEED AND TURN RIGHT INTO M20, BETWEEN EXT.4,5, AND 9, PROCEED STRAIGHT INTO ROSSLYN, PASS R566 INTO DOREEN STREET, OFFLOAD AND LOAD, TURN LEFT INTO FIRST ROAD, TURN RIGHT INTO HENDRICH STREET, PROCEED AND ENTER WONERPARK SHOPPING COMPLEX, OFFLOAD AND LOAD, TURN LEFT INTO HENDRICH STREET, PROCEED AND TURN LEFT INTO R513, PROCEED STRAIGHT INTO PRETORIA NORTH, OFFLOAD AND LOAD, TURN LEFT DAN DE WIT NEL, OFFLOAD AND LOAD, TURN RIGHT INTO GERT MARITZ STREET, LOAD AND OFFLOAD, TURN LEFT INTO EMILY HOPHOUSE STREET, TURN RIGHT PRETORIA NORTH SHOPRITE CHECKERS TEMPORARY ALLOCATED TAXI RANK, OFFLOAD AND LOAD, TURN LEFT INTO FERT MARITZ STREET, TURN RIGHT INTO KOOS DE LA REY STREET, OFFLOAD AND LOAD, TURN LEFT INTO RACHEL DE BEER, PROCEED STRAIGHT INTO WONDERBOOM INFORMAL TAXI RANK, DROP OFF AND LOAD, PROCEED INTO PAUL KRUGER STREET, TURN LEFT INTO BOOM STREET, OFFLOAD ONLY, TURN RIGHT INTO ADRIES STREET, OFFLOAD ONLY, LEFT INTO VERMUELEN, OFFFLOAD ONLY, TURN LEFT INTO VAN DER WALT STREET, OFFLOAD ONLY, TURN RIGHT INTO BOOM STREET, OFFLOAD ONLY, TURN RIGHT INTO BLOED STREET, PROCEED AND TURN RIGHT INTO BLOED STREET TAXI RANK, OFFLOAD AND LOAD,

RETURN ROUTE:

FROM BLOED STREET MAIN TAXI RANK, LOAD, TURN RIGHT INTO BLOED STREET, TURN RIGHT INTO PAUL KRUGER STREET, PROCEED ON SAME ROUTE AS TAKEN WHEN COMING, UP UNTIL SOSHANGUVE REITGAT MAIN TAXI RANK.

7.1.1.3. SOSHANGUVE RIETGAT MAIN TAXI RANK (Origin), PRETORIA BLOED STREET MAIN TAXI RANK (Destination) -GPTSHSOTOA3601A3(1000MW1001MX00051947)ALTERNATIVE ROUTE: A3 FROM SOSHANGUVE RIETGAT MAIN TAXI RANK, LOAD, TURN RIGHT INTO BUITEKANT STREET, PROCEED AND PASS COMMISSIONER STREET, TURN RIGHT INTO RUTH FIRST STREET, OFFLOAD AND LOAD, TURN LEFT INTO M17, OFFLOAD AND LOAD, PROCEED AND TURN LEFT INTO M20, PROCEED TO BLOCK XX, LOAD AND OFFLOAD, AND TURN LEFT INTO R80, PROCEED AND TURN LEFT INTO BREMMER STREET, OFFLOAD ONLY, TURN LEFT INTO WILHELEM STREET, OFFLOAD ONLY, TURN LEFT INTO CLEREMONT STREET, OFFLOAD ONLY, TURN RIGHT INTO MOET STREET, OFFLOAD, TURN RIGHT INTO D.F MALAN STREET, OFFLOAD, TURN LEFT INTO BOOM STREET, OFFLOAD AND LOAD, PROCEED AND TURN RIGHT INTO BLOE STREET, PROCEED AND TURN RIGHT INTO BLOED STREET MAIN TAXI RANK, OFFLOAD AND LOAD.

RETURN ROUTE:

FORM PRETORIA BLOED STREET MAIN TAXI RANK, LOAD, TURN RIGHT INTO BLOED STREET, TURN RIGHT INTO D.F MALAN STREET,.....PROCEED ON THE SOME ROUTE AS TAKEN WHEN COMING, UP UNTIL

SOSHANGUVE REITGAT MAIN TAXI RANK,

7.1.1.4. SOSHANGUVE RIETGAT MAIN TAXI RANK (Origin), WONDERPARK SHOPPING COMPLEX TAXI RANK (Destination) - GPTSH(SOTOA)3607.A1(10010K1001UM00055570)FROM SOSHANGUVE RIETGAT MAIN TAXI RANK, LOAD, TURN RIGHT INTO BUITEKANT STREET, PROCEED AND PASS COMMISSIONER STREET, PROCEED ALONG SIDE BLOCK M, OFFLOAD AND LOAD, PROCEED STAIGHT BETWENN BLOCK UU AND WW, OFFLOAD AND LOAD. TURN LEFT INTO M20, TURN RIGHT INTO BLOCK XX, PROCEED INTO BLOCK XX INFORMAL TAXI RANK, LOAD AND OFFLOAD, PROCEED AND TURN LEFT INTO M20, TURN LEFT INTO M20 BETWEEN EXT.4,5, AND 9, PROCEED STRAIGHT INTO TURN RIGHT INTO PIET PRETORIUS STREET, TURN RIGHT INTO ROSSLYN TAXI RANK, LOAD AND OFFLOAD, PROCEED AND TURN RIGHT INTO PIET PRETORIUS STREET, TURN LEFT INTO ROSSLYN TAXI RANK, LOAD AND OFFLOAD, PROCEED AND TURN RIGHT INTO PIET PRETORIUS STREET, TURN LEFT INTO R566, TURN RIGHT INTO DOREEN STREET, OFFLOAD AND LOAD, TURN LEFT INTO FIRST ROAD, TURN RIGHT INTO HENDRICH STREET, PROCEED AND ENTER WONERPARK SHOPPING COMPLEX INFORMAL TAXI RANK. OFFLOAD AND LOAD.

RETURN USING SAME ROUTE

- 7.1.1.5. SOSHANGUVE RIETGAT MAIN TAXI RANK (Origin), ALL LOCAL OPERATIONS (Destination) -GPTSH(SOTOA)3608(10010K1001UN00055571)FROM ALL SECTIONS OF SOSHNGUVE i.e. BLOCKS AA, BB, CC, DD, FF, GG, HH, JJ, KK, MM, NN, SS, TT, XX, UU, YY, WW, F, G, L, M, N, P, R, S, T, U, V, W, X, Y AND EXTENSIONS 1 – 13 AND ALL FUTURE EXTENSIONS AND RETURN.
- 7.1.1.6. SOSHANGUVE RIETGAT MAIN TAXI RANK (Origin), GA-RANKUWA GEORGE MUKHARI HOSPITAL TAXI RANK (Destination) - GPTSHSOTOA3603(1000MW1000MP00051941)FROM SOSHANGUVE TRANSFER TAXI RANK, LOAD, PROCEED INTO COMMISSIONER STREET, PASS BUITEKANT STREET, PROCEED AND TURN LEFT AT WALTER'S GARAGE, LOAD AND OFFLOAD ALL THE WAY, TURN LEFT INTO LOVEDAY STREET, TURN RIGHT IN BETWEEN BLOCK C AND UX, PROCEED AND TURN LEFT INTO LUCAS MANGOPE HIGHWAY, PROCEED STRAIGHT INTO ZONE 16, PROCEED AND TURN LEFT INTO ZONE 1, TURN LEFT INTO GA-RANKUWA GEORGE MUKHARI HOSPITAL TAXI RANK, OFFLOAD AND LOAD.

RETURN BACK USING THE SAME ROUTE..... UP UNTIL SOSHANGUVE TRANSFER TEMPORARY TAXI RANK.

7.1.1.7. SOSHANGUVE RIETGAT MAIN TAXI RANK (Origin), PRETORIA BLOED STREET MAIN TAXI RANK (Destination) -GPTSHSOTOA3601(1000MW1001FJ00051943)FROM SOSHANGUVE RIETGART MAIN TAXI RANK, LOAD, TURN RIGHT INTO BUITEKANT STREET, PROCEED AND TURN LEFT INTO COMMISSIONER STREET, LOAD, PROCEED INTO R80, PROCEED AND WONDERPARK SHOPPING COMPLEX, PROCEED AND TURN RIGHT INTO D.F MALAN ROAD, LOAD AND OFFLOD, TURN LEFT INTO BOOM STREET, LOAD AND OFFLOAD, PROCEED AND TURN RIGHT INTO SCHUBBART STREET, LOAD AND OFFLOAD, TURN LEFT INTO VERMUELEN STREET, OFFLOAD AND LOAD, TURN LEFT INTO DU TOIT STREET, OFFLOAD AND LOAD, TURN RIGHT INTO BLOED STREET MAIN TAXI RANK. DROP OFF AND LOAD.

RETURN ROUTE

FROM PRETORIA BLOED STREET MAIN TAXI RANK, LOAD, TURN RIGHT INTO BLOED STREET, RIGHT INTO D.F. MALAN, PROCEED ON THE SAME ROUTE AS TAKEN ON FORWARD JOURNEY.

7.1.1.8. SOSHANGUVE RIETGAT MAIN TAXI RANK (Origin), GA-RANKUWA GEORGE MUKHARI HOSPITAL TAXI RANK (Destination) - GPTSHSOTOA3604(1000MW1000MP00051942)FROM SOSHANGUVE TRANSFER TAXI RANK, LOAD, TURN RIGHT INTO BUITEKANT STREET,TURN RIGHT INTO RUTH FIRST STREET, LEFT INTO M17, PROCEED STRAIGHT BETWEEN BLOCK TT AND EXT 1, PASS M20, PROCEED STRAIGHT BETWEEN EXT 8 AND 11, AND FUTURE EXT 15, OFFLOAD AND LOAD ALL THE WAY, TURN RIGHT INTO GA-RANKUWA/ GEORGE MUKHARI HOSPITAL TAXI RANK, OFFLOAD AND LOAD.

RETURN BACK THE SAME ROUTE ... UP UNTIL SOSHANGUVE RIETGAT MAIN TAXI RANK.

7.1.1.9. SOSHANGUVE RIETGAT MAIN TAXI RANK (Origin), PRETORIA BLOED STREET MAIN TAXI RANK (Destination) -GPTSHSOTOA3601A4(1000MW1001MX00051945)FROM SOSHANGUVE REIGART MAIN TAXI RANK, LOAD, TURN LEFT INTO BUITEKANT STREET, PROCEED TO BLOCK BB, OFF LOAD AND LOAD, PROCEED TO BLOCK FF, LOAD AND OFF LOAD, PROCEED TO BLOCK NN, OFFLOAD AND LOAD, PROCEED TO BLOCK GG AND LL, OFFLOAD AND LOAD, PROCEED AND PASS MANGOPE HIGHWAY, PROCEED TO BLOCK JJ AND HH, LOAD AND OFFLOAD, PROCEED STRAIGHT BETWEEN APLA AND BLOCK HH, OFFLOAD AND LOAD, PROCEED STRAIGHT ALONGSIDE BLOCK HH AND ACA JOE, OFFLOAD AND LOAD, PROCEED TO KOPANONG POLICE STATION, OFFLOAD AND LOAD, PROCEED STRAIGHT ALONG BLOCK GG, OFFLOAD AND LOAD, PROCEED ALONG BLOCK FF, OFFLOAD AND LOAD, PROCEED ALONG BLOCK BB AND BLOCK DD, OFFLOAD AND LOAD, PROCEED STRAIGHT BETWEEN BLOCK AA AND CC, OFFLOAD AND LOAD, PROCEED TO BLOCK G AND F, OFFLOAD AND LOAD, PROCEED BETWEEN BLOCK F ND H, OFFLOAD AND LOAD, TURN LEFT INTO TOTAL GARAGE, OFF LOAD AND LOAD, TURN LEFT INTO COMMISSIONER STREET, OFFLOAD AND LOAD, PROCEED TO TRANSFER TAXI RANK,

OFFLOAD AND LOAD, TURN RIGHT INTO R80, PROCEED AND PASS WONDERPARK SHOPPING COMPLEX, PROCEED AND TURN RIGHT INTO D.F MALAN ROAD, LOAD AND OFFLOD, TURN LEFT INTO BOOM STREET, LOAD AND OFFLOAD, PROCEED AND TURN RIGHT INTO SCHUBBART STREET, LOAD AND OFFLOAD, TURN LEFT INTO VERMUELEN STREET, OFFLOAD AND LOAD, PROCEED STRAIGHT AND TURN LEFT INTO BEATRICE STREET, OFFLOAD AND LOAD, TURN LEFT INTO SOUTSPANBERG ROAD, OFFLOAD AND LOAD, PROCEED INTO DR SALVAGE ROAD,TURN RIGHT INTO BLOED STREET, PROCEED AND TURN RIGHT INTO PRETORIA BLOED STREET MAIN TAXI RANK OFF LOAD AND LOAD.

RETURN ROUTE:

FROM PRETORIA BLOED STREETMAIN TAXI RANK, LOAD, TURN RIGHT INTO BLOED STREET, PROCEED AND TURN RIGHT INTO DF MALAN DRIVE, PROCEED ON SAME ROUTE AS TAKEN WHEN COMING, UP TO RIETGAT TAXI RANK.

7.1.1.1 SOSHANGUVE RIETGAT MAIN TAXI RANK (Origin), PRETORIA BLOED STREET MAIN TAXI RANK (Destination) - GPTSHSOTOA3601A1(1000MW1001MX00051946)ALTERNATIVE ROUTE:A1

FROM MABOPANE STATION REITGART TAXI RANK, LOAD, TURN LEFT INTO BUITEKANT STREET, TURN RIGHT INTO MASHAMAITE FOURWAY STOP, PROCEED TO BLOCK BB AND FF, LOAD AND OFFLOAD, PROCEED TO BLOCK KK, LOAD AND OFFLOAD, TURN LEFT INTO SOUTPAN ROAD,LOAD AND OFFLOAD, PROCEED AND TURN RIGHT INTO SOSHANGUVE BLOCK T, LOAD AND OFFLOAD, PROCEED TO BLOCK V, LOAD AND OFFLOAD, TURN RIGHT INTO LUCAS MANGOPE HIGHWAY, TURN LEFT INTO BLOCK W AND BLOCK S, PROCEED STRAIGHT BETWEEN BLOCK X AND BLOCK R, LOAD AND OFFLOAD, PROCEED TO BLOCK Y AND BLOCK P, LOAD AND OFFLOAD, TURN RIGHT BETWEEN BLOCK R, LOAD AND OFFLOAD, PROCEED TO BLOCK Y AND OFFLOAD, TURN RIGHT INTO LAVENDER STREET, LOAD AND OFFLOAD, TURN LEFT INTO R566, LOAD AND OFFLOAD, TURN RIGHT INTO LAVENDER STREET, LOAD AND OFFLOAD, TURN LEFT INTO VOORTREKKER STREET, LOAD AND OFFLOAD, TURN RIGHT INTO DOCTOR SAVAGE ROAD, OFFLOAD AND LOAD, TURN RIGHT INTO PRETORIA BLOED STREET MAIN TAXI RANK. LOAD AND OFFLOAD.

RETURN ROUTE

FROM BLOED STREET MAIN TAXI RANK. LOAD, TURN RIGHT INTO BLOED STREET, TURN RIGHT INTO VAN DER WALT STREET, TURN RIGHT INTO BOOM STREET, TURN LEFT INTO DOCTOR SAVAGE STREET, CONTINUE ON SAME ROUTE AS TAKEN WHEN COMING LOADING AND OFFLOADING FROM THIS POINT.

1) AOGPGP0120863	3 2) JOHN OUI	PA SITHOLE 65010954620823)	51 CHAUKE STREET, SAULSVILLE, TSHWANE, 0152
7			Soshanguve Taxi Owners Association
not available	New OL	5)	1 x 15 (Seating)

6)

- 7.1.) Proposed List of Routes
- 7.1.1.) Minibus taxi-type service
- 7.1.1.1. SOSHANGUVE RIETGAT MAIN TAXI RANK (Origin), PRETORIA BLOED STREET MAIN TAXI RANK (Destination) GPTSHSOTOA3601A1(1000MW1001MX00051946)ALTERNATIVE ROUTE:A1

FROM MABOPANE STATION REITGART TAXI RANK, LOAD, TURN LEFT INTO BUITEKANT STREET, TURN RIGHT INTO MASHAMAITE FOURWAY STOP, PROCEED TO BLOCK BB AND FF, LOAD AND OFFLOAD, PROCEED TO BLOCK KK, LOAD AND OFFLOAD, TURN LEFT INTO SOUTPAN ROAD,LOAD AND OFFLOAD, PROCEED AND TURN RIGHT INTO SOSHANGUVE BLOCK T, LOAD AND OFFLOAD, PROCEED TO BLOCK V, LOAD AND OFFLOAD, TURN RIGHT INTO LUCAS MANGOPE HIGHWAY, TURN LEFT INTO BLOCK W AND BLOCK S, PROCEED STRAIGHT BETWEEN BLOCK X AND BLOCK R, LOAD AND OFFLOAD, PROCEED TO BLOCK Y AND BLOCK P, LOAD AND OFFLOAD, TURN RIGHT BETWEEN BLOCK MM AND BLOCK P, LOAD AND OFFLOAD, TURN LEFT INTO M35 (SOUTPAN ROAD), LOAD AND OFFLOAD, PROCEED AND TURN LEFT INTO R566, LOAD AND OFFLOAD, TURN RIGHT INTO LAVENDER STREET, LOAD AND OFFLOAD, TURN LEFT INTO VOORTREKKER STREET, LOAD AND OFFLOAD, TURN RIGHT INTO DOCTOR SAVAGE ROAD, OFFLOAD AND LOAD, TURN RIGHT INTO PRETORIA BLOED STREET MAIN TAXI RANK. LOAD AND OFFLOAD.

Gazette Number: GPGTSHW816 (13 Dec 2016)

RETURN ROUTE

FROM BLOED STREET MAIN TAXI RANK. LOAD, TURN RIGHT INTO BLOED STREET, TURN RIGHT INTO VAN DER WALT STREET, TURN RIGHT INTO BOOM STREET, TURN LEFT INTO DOCTOR SAVAGE STREET, CONTINUE ON SAME ROUTE AS TAKEN WHEN COMING LOADING AND OFFLOADING FROM THIS POINT.

7.1.1.2. SOSHANGUVE RIETGAT MAIN TAXI RANK (Origin), PRETORIA BLOED STREET MAIN TAXI RANK (Destination) -GPTSHSOTOA3601A4(1000MW1001MX00051945)FROM SOSHANGUVE REIGART MAIN TAXI RANK, LOAD, TURN LEFT INTO BUITEKANT STREET,PROCEED TO BLOCK BB, OFF LOAD AND LOAD, PROCEED TO BLOCK FF,LOAD AND OFF LOAD, PROCEED TO BLOCK NN, OFFLOAD AND LOAD, PROCEED TO BLOCK GG AND LL, OFFLOAD AND LOAD, PROCEED AND PASS MANGOPE HIGHWAY, PROCEED TO BLOCK JJ AND HH, LOAD AND OFFLOAD, PROCEED STRAIGHT BETWEEN APLA AND BLOCK HH,OFFLOAD AND LOAD, PROCEED STRAIGHT ALONGSIDE

BLOCK HH AND ACA JOE, OFFLOAD AND LOAD, PROCEED TO KOPANONG POLICE STATION, OFFLOAD AND LOAD, PROCEED STRAIGHT ALONG BLOCK GG, OFFLOAD AND LOAD, PROCEED ALONG BLOCK FF, OFFLOAD AND LOAD, PROCEED ALONG BLOCK BB AND BLOCK DD, OFFLOAD AND LOAD, PROCEED STRAIGHT BETWEEN BLOCK AA AND CC, OFFLOAD AND LOAD, PROCEED TO BLOCK G AND F, OFFLOAD AND LOAD, PROCEED BETWEEN BLOCK F ND H, OFFLOAD AND LOAD, PROCEED TO BLOCK G AND F, OFFLOAD AND LOAD, PROCEED BETWEEN BLOCK F ND H, OFFLOAD AND LOAD, TURN LEFT INTO TOTAL GARAGE, OFF LOAD AND LOAD, TURN LEFT INTO COMMISSIONER STREET, OFFLOAD AND LOAD, PROCEED TO TRANSFER TAXI RANK, OFFLOAD AND LOAD, TURN RIGHT INTO D.F MALAN ROAD, LOAD AND OFFLOAD, TURN LEFT INTO BOOM STREET, LOAD AND OFFLOAD, PROCEED AND TURN RIGHT INTO D.F MALAN ROAD, LOAD AND OFFLOAD, TURN LEFT INTO BOOM STREET, LOAD AND OFFLOAD, PROCEED AND TURN RIGHT INTO SCHUBBART STREET, LOAD AND OFFLOAD, TURN LEFT INTO BEATRICE STREET, OFFLOAD AND LOAD, TURN RIGHT INTO BLOED STREET, PROCEED AND TURN RIGHT INTO PRETORIA BLOED STREET ROAD, OFFLOAD AND LOAD, PROCEED

RETURN ROUTE:

FROM PRETORIA BLOED STREETMAIN TAXI RANK, LOAD, TURN RIGHT INTO BLOED STREET, PROCEED AND TURN RIGHT INTO DF MALAN DRIVE, PROCEED ON SAME ROUTE AS TAKEN WHEN COMING, UP TO RIETGAT TAXI RANK.

7.1.1.3. SOSHANGUVE RIETGAT MAIN TAXI RANK (Origin), GA-RANKUWA GEORGE MUKHARI HOSPITAL TAXI RANK (Destination) - GPTSHSOTOA3603(1000MW1000MP00051941)FROM SOSHANGUVE TRANSFER TAXI RANK, LOAD, PROCEED INTO COMMISSIONER STREET, PASS BUITEKANT STREET, PROCEED AND TURN LEFT AT WALTER'S GARAGE, LOAD AND OFFLOAD ALL THE WAY, TURN LEFT INTO LOVEDAY STREET, TURN RIGHT IN BETWEEN BLOCK C AND UX, PROCEED AND TURN LEFT INTO LUCAS MANGOPE HIGHWAY, PROCEED STRAIGHT INTO ZONE 16, PROCEED AND TURN LEFT INTO ZONE 1, TURN LEFT INTO GA-RANKUWA GEORGE MUKHARI HOSPITAL TAXI RANK, OFFLOAD AND LOAD.

RETURN BACK USING THE SAME ROUTE......UP UNTIL SOSHANGUVE TRANSFER TEMPORARY TAXI RANK.

7.1.1.4. SOSHANGUVE RIETGAT MAIN TAXI RANK (Origin), GA-RANKUWA GEORGE MUKHARI HOSPITAL TAXI RANK (Destination) - GPTSHSOTOA3604(1000MW1000MP00051942)FROM SOSHANGUVE TRANSFER TAXI RANK, LOAD, TURN RIGHT INTO BUITEKANT STREET,TURN RIGHT INTO RUTH FIRST STREET, LEFT INTO M17, PROCEED STRAIGHT BETWEEN BLOCK TT AND EXT 1, PASS M20, PROCEED STRAIGHT BETWEEN EXT 8 AND 11, AND FUTURE EXT 15, OFFLOAD AND LOAD ALL THE WAY, TURN RIGHT INTO GA-RANKUWA/ GEORGE MUKHARI HOSPITAL TAXI RANK, OFFLOAD AND LOAD.

RETURN BACK THE SAME ROUTE ... UP UNTIL SOSHANGUVE RIETGAT MAIN TAXI RANK.

7.1.1.5. SOSHANGUVE RIETGAT MAIN TAXI RANK (Origin), PRETORIA BLOED STREET MAIN TAXI RANK (Destination) -GPTSHSOTOA3601(1000MW1001FJ00051943)FROM SOSHANGUVE RIETGART MAIN TAXI RANK, LOAD, TURN RIGHT INTO BUITEKANT STREET, PROCEED AND TURN LEFT INTO COMMISSIONER STREET, LOAD, PROCEED INTO R80, PROCEED AND WONDERPARK SHOPPING COMPLEX, PROCEED AND TURN RIGHT INTO D.F MALAN ROAD, LOAD AND OFFLOD, TURN LEFT INTO BOOM STREET, LOAD AND OFFLOAD, PROCEED AND TURN RIGHT INTO SCHUBBART STREET, LOAD AND OFFLOAD, TURN LEFT INTO VERMUELEN STREET, OFFLOAD AND LOAD, TURN LEFT INTO DU TOIT STREET, OFFLOAD AND LOAD, TURN RIGHT INTO BLOED STREET MAIN TAXI RANK. DROP OFF AND LOAD.

RETURN ROUTE

FROM PRETORIA BLOED STREET MAIN TAXI RANK, LOAD, TURN RIGHT INTO BLOED STREET, RIGHT INTO D.F. MALAN, PROCEED ON THE SAME ROUTE AS TAKEN ON FORWARD JOURNEY.

- 7.1.1.6. SOSHANGUVE RIETGAT MAIN TAXI RANK (Origin), ALL LOCAL OPERATIONS (Destination) -GPTSH(SOTOA)3608(1001OK1001UN00055571)FROM ALL SECTIONS OF SOSHNGUVE i.e. BLOCKS AA, BB, CC, DD, FF, GG, HH, JJ, KK, MM, NN, SS, TT, XX, UU, YY, WW, F, G, L, M, N, P, R, S, T, U, V, W, X, Y AND EXTENSIONS 1 – 13 AND ALL FUTURE EXTENSIONS AND RETURN.
- 7.1.1.7. SOSHANGUVE RIETGAT MAIN TAXI RANK (Origin), WONDERPARK SHOPPING COMPLEX TAXI RANK (Destination) - GPTSH(SOTOA)3607.A1(10010K1001UM00055570)FROM SOSHANGUVE RIETGAT MAIN TAXI RANK, LOAD, TURN RIGHT INTO BUITEKANT STREET, PROCEED AND PASS COMMISSIONER STREET, PROCEED ALONG SIDE BLOCK M, OFFLOAD AND LOAD, PROCEED STAIGHT BETWENN BLOCK UU AND WW, OFFLOAD AND LOAD. TURN LEFT INTO M20, TURN RIGHT INTO BLOCK XX, PROCEED INTO BLOCK XX INFORMAL TAXI RANK, LOAD AND OFFLOAD, PROCEED AND TURN LEFT INTO M20, TURN LEFT INTO M20 BETWEEN EXT.4,5, AND 9, PROCEED STRAIGHT INTO TURN RIGHT INTO PIET PRETORIUS STREET, TURN RIGHT INTO ROSSLYN TAXI RANK, LOAD AND OFFLOAD, PROCEED AND TURN RIGHT INTO PIET PRETORIUS STREET, TURN LEFT INTO R566, TURN RIGHT INTO DOREEN STREET, OFFLOAD AND LOAD, TURN LEFT INTO FIRST ROAD, TURN RIGHT INTO HENDRICH STREET, PROCEED AND ENTER WONERPARK SHOPPING COMPLEX INFORMAL TAXI RANK.

OFFLOAD AND LOAD.

RETURN USING SAME ROUTE

7.1.1.8. SOSHANGUVE TRANSFER TEMPORARY TAXI RANK (Origin), WINTERVELD CHECKERS SHOPPING CENTRE (Destination) - GPTSHSOTOA3602(10010M12056F00052053)FROM SOSHANGUVE TRANSFER TEMPORARY TAXI RANK, LOAD, PROCEED STRAIGHT INTO COMMISSIONER STREET, OFFLOAD AND LOAD, PROCEED TO WALTER, OFFLOAD AND LOAD,PROCEED ALONG BLOCK E AND LEWATE POLICE STATION, OFFLOAD AND LOAD, PROCEED TO MAGATOE, OFFLOAD AND LOAD, PROCEED INTO CHECKERS SHOPPING CENTRE, OFFLOAD AND LOAD.

RETURN BACK USING THE SAME ROUTE.

7.1.1.9. SOSHANGUVE RIETGAT MAIN TAXI RANK (Origin), PRETORIA BLOED STREET MAIN TAXI RANK (Destination) -GPTSHSOTOA3601A3(1000MW1001MX00051947)ALTERNATIVE ROUTE: A3 FROM SOSHANGUVE RIETGAT MAIN TAXI RANK, LOAD, TURN RIGHT INTO BUITEKANT STREET, PROCEED AND PASS COMMISSIONER STREET, TURN RIGHT INTO RUTH FIRST STREET, OFFLOAD AND LOAD, TURN LEFT INTO M17, OFFLOAD AND LOAD, PROCEED AND TURN LEFT INTO M20, PROCEED TO BLOCK XX, LOAD AND OFFLOAD, AND TURN LEFT INTO R80, PROCEED AND TURN LEFT INTO BREMMER STREET, OFFLOAD ONLY, TURN LEFT INTO WILHELEM STREET, OFFLOAD ONLY, TURN LEFT INTO CLEREMONT STREET, OFFLOAD ONLY, TURN RIGHT INTO MOET STREET, OFFLOAD, TURN RIGHT INTO D.F MALAN STREET, OFFLOAD, TURN LEFT INTO BOOM STREET, OFFLOAD AND LOAD, PROCEED AND TURN RIGHT INTO BLOE STREET, PROCEED AND TURN RIGHT INTO BLOED STREET MAIN TAXI RANK, OFFLOAD AND LOAD.

RETURN ROUTE:

FORM PRETORIA BLOED STREET MAIN TAXI RANK, LOAD, TURN RIGHT INTO BLOED STREET, TURN RIGHT INTO D.F MALAN STREET,.....PROCEED ON THE SOME ROUTE AS TAKEN WHEN COMING, UP UNTIL SOSHANGUVE REITGAT MAIN TAXI RANK,

7.1.1.1 SOSHANGUVE RIETGAT MAIN TAXI RANK (Origin), PRETORIA BLOED STREET MAIN TAXI RANK (Destination) -GPTSHSOTOA3601A2(1000MW1001MX00051948)ALTERNATIVE ROUTE A2: FROM SOSHANGUVE RIETGAT MAIN TAXI RANK, LOAD, TURN RIGHT INTO BUITEKANT STREET, PROCEED AND PASS COMMISSIONER STREET, PROCEED ALONG SIDE BLOCK M, OFFLOAD AND LOAD, TURN RIGHT INTO RUTH FIRST, OFFLOAD AND LOAD, TURN LEFT INTO M17 CENTRAL HOUSE ROAD, OFF LOAD AND LOAD, PROCEEDAND TURN LEFT INTO M20 BETWEEN EXT.8 AND 3, PROCEED AND TURN RIGHT INTO M20, BETWEEN EXT.4,5, AND 9, PROCEED STRAIGHT INTO ROSSLYN, PASS R566 INTO DOREEN STREET, OFFLOAD AND LOAD, TURN LEFT INTO FIRST ROAD, TURN RIGHT INTO HENDRICH STREET, PROCEED AND ENTER WONERPARK SHOPPING COMPLEX, OFFLOAD AND LOAD, TURN LEFT INTO HENDRICH STREET, PROCEED AND TURN LEFT INTO R513, PROCEED STRAIGHT INTO PRETORIA NORTH, OFFLOAD AND LOAD, TURN LEFT DAN DE WIT NEL, OFFLOAD AND LOAD, TURN RIGHT INTO GERT MARITZ STREET, LOAD AND OFFLOAD, TURN LEFT INTO EMILY HOPHOUSE STREET, TURN RIGHT PRETORIA NORTH SHOPRITE CHECKERS TEMPORARY ALLOCATED TAXI RANK, OFFLOAD AND LOAD, TURN LEFT INTO FERT MARITZ STREET, TURN RIGHT INTO KOOS DE LA REY STREET, OFFLOAD AND LOAD, TURN LEFT INTO RACHEL DE BEER, PROCEED STRAIGHT INTO WONDERBOOM INFORMAL TAXI RANK, DROP OFF AND LOAD, PROCEED INTO PAUL KRUGER STREET, TURN LEFT INTO BOOM STREET. OFFLOAD ONLY. TURN RIGHT INTO ADRIES STREET. OFFLOAD ONLY. LEFT INTO VERMUELEN, OFFFLOAD ONLY, TURN LEFT INTO VAN DER WALT STREET, OFFLOAD ONLY, TURN RIGHT INTO BOOM STREET, OFFLOAD ONLY, TURN RIGHT INTO BLOED STREET, PROCEED AND TURN RIGHT INTO BLOED STREET TAXI RANK, OFFLOAD AND LOAD,

RETURN ROUTE:

FROM BLOED STREET MAIN TAXI RANK, LOAD, TURN RIGHT INTO BLOED STREET, TURN RIGHT INTO PAUL KRUGER STREET, PROCEED ON SAME ROUTE AS TAKEN WHEN COMING, UP UNTIL SOSHANGUVE REITGAT MAIN TAXI RANK.

1) AOGPGP0120865 2)	MM MASELELA 7801315320089
4	

4) not available New OL

6)

 3) 34945 MONAMANE CRES, MAMELODI EAST, PRETORIA, 0122 MAMELODI AMALGAMATED TAXI ASSOCIATION
 5) 1 x 15 (Seating)
 Gazette Number: GPGTSHW816 (13 Dec 2016)

7.1.) Proposed List of Routes

7.1.1.) Minibus taxi-type service

7.1.1.1. DENNEBOOM\MAMELODI MAIN TAXI RANK (Origin), PRETORIA CBD (Destination) -GPTSHMATA1901A1(1001MY1001OL00052038)ALTERNATIVE 1.

FROM DENNEBOOM STATION MAIN TAXI RANK, PROCEED AND JOIN PRETORIUS STREET, COLBAYN, PROCEED AND TURN LEFT INTO HEMILTON ROAD, TURN RIGHT IN EASLYN STREET, PROCEED TO SUNNYSIDE, JOIN SKINNER STREET, TURN RIGHT VAN DER WALT STRET, PROCEED INTO BLOED STREET, PROCEED TO BLOED STREET MAIN TAXI RANK, OFFLOAD ONLY,

RETURN ROUTE:

FROM BLOED STREET MAIN TAXI RANK, TURN RIGHT INTO BOOM STREET, TURN RIGHT INTO PRINSLOO STREET, LOAD, PROCEED AND TURN LEFT INTO SCHOEMAN STREET, PROCEED STRAIGHT INTO N4 EAST, TURN LEFT INTO WATERMEYER STREET, PROCEED STRAIGHT INTO WATLOO ROAD, PROCEED AND TURN LEFT INTO ZASM STREET, PROCEED AND TURN RIGHT INTO MASAKHANE STREET, PROCEED AND ENTER DENNEBOOM STATION MAIN TAXI RANK. OFFLOAD AND LOAD.

7.1.1.2. DENNEBOOM STATION MAIN TAXI RANK (Origin), PRETORIA BLOED STREET MAIN TAXI RANK (Destination) -GPTSHMATA1901(1001MY1001OL00052037)FROM DENNEBOOM/MAMELODI EAST TAXI RANK, LOAD, TURN LEFT INTO TSAMAYA ROAD,PROCEED TO WATLOO ROAD, TURN RIGHT INTO OLD PRETORIA ROAD, PROCEED INTO CHURCH STREET, PROCEED AND TURN LEFT INTO PRINSLOO STREET,TURN RIGHT INTO PRETORIUS STREET, TURN RIGHT INTO VANDER WALT STREET, PROCEED AND TURN RIGHT INTO BLOED STREET TAXI RANK, OFFLOAD AND LOAD. OFFLOAD AND LOAD ALL THE WAY.

RETURN ROUTE:

FROM BLOED STREET MAIN TAXI RANK, LOAD, TURN RIGHT INTO PRINSLOO STREET, PROCEED AND TURN LEFT INTO VERMELEUN STREET, PROCEED INTO CHURCH STREET, PROCEED TO OLD PRETORIA ROAD, PROCEED AND TURN LEFT INTO WATLOO ROAD, TURN INTO ZASM STREET, TURN INTO MASAKHANE ROAD, PROCEED AND ENTER DENNEBOOM/ MAMELODI EAST TAXI RANK, OFFLOAD AND LOAD ALL THE WAY.

7.1.1.3. DENNEBOOM STATION MAIN TAXI RANK (Origin), NELLMAPIUS\EXT1,2,3,4 (Destination) -GPTSHMATA1916(1001MY1001PO00052312)FROM DENNEBOOM STATION MAIN TAXI RANK .TURN LEFT INTO MASAKHANE ROAD,JOIN SIMON VERMOOTEN ROAD,DROP OFF AND LOAD,TURN LEFT INTO PRETORIA ROAD,TURN LEFT INTO LOV DRIVE AVENUE INTO NELLMAPIUS. DROP OFF AND LOAD.

RETURN BACK THE SAME ROUTES.

7.1.1.4. DENNEBOOM STATION MAIN TAXI RANK (Origin), SANDS\KUBONE TEMPORARY ALLOCATED TAXI RANK (Destination) - GPTSHMATA1914(1001MY138AP600052094)FROM DENNEBOOM STATION MAIN TAXI RANK .TURN LEFT INTO TSAMAYA ROAD ,TURN RIGHT INTO MAKHUBELA STREET,DROP OFF AND LOAD ,JOIN KUBONE STREET,PROCEED INTO H.M PITJE STREET,TURN LEFT INTO TSOMO STREET DROP OFF AND LOAD,PROCEED TO BALEBOGENG CENTRE,DROP OFF AND LOAD.

RETURN BACK USING THE SAME ROUTES.

7.1.1.5. DENNEBOOM STATION MAIN TAXI RANK (Origin), NEW ROAD\B3 TEMPORARY ALLOCATED TAXI RANK (Destination) - GPTSHMATA1915(1001MY13743Y00052095)FROM DENNEBOOM STATION MAIN TAXI RANK LOAD, TURN LEFT INTO TSAMAYA ROAD, TURN RIGHT INTO MAKHUBELA STREET, DROP OFF AND LOAD, TURN LEFT INTO SHABANGU STREET, DROP OFF AND LOAD, TURN RIGHT INTO SIBANDA STREET, DROP OFF AND LOAD, PROCEED AND TURN RIGHT INTO MASEHLE STREET, DROP OFF AND LOAD, TURN RIGHT INTO KUBONE STREET, DROP OFF AND LOAD,

RETURN

FROM KUBONE STREET, PROCEED INTO MAKHUBELA STREET, DROP OFF AND LOAD, PROCEED AND TURN LEFT INTO TSAMAYA ROAD, DROP OFF AND LOAD, TURN RIGHT INTO DENNEBOOM STATION MAIN TAXI RANK.DROP OFF AND LOAD.

- 7.1.1.6. DENNEBOOM STATION MAIN TAXI RANK (Origin), MAHUBE\EXT10\EXT17 TEMPORARY ALLOCATED TAXI RANK (Destination) - GPTSHMATA1912(1001MY1000NP00052081)FROM DENNEBOOM STATION MAIN TAXI RANK .TURN RIGHT INTO TSAMAYA ROAD PROCEED AND TURN RIGHT INTO MALULEKE STREET, JOIN HANS STRYDOM,TURN LEFT IN TSAMAYA ROAD PROCEED AND TURN LEFT INTO DENNEBOOM STATION MAIN TAXI RANK.
- 7.1.1.7. DENNEBOOM STATION MAIN TAXI RANK (Origin), SANDS\MASEKO TEMPORARY ALLOCATED TAXI RANK (Destination) - GPTSHMATA1913(1001MY138EEQ00052086)FROM DENNEBOOM STATION MAIN TAXI RANK .TURN RIGHT INTO TSAMAYA ROAD PROCEED AND TURN LEFT INTO DR REBEIRO DRIVE, TURN RIGHT INTO SHABANGU STREET, AND PROCEED PASS MASEKO SHOPPING CENTRE, PROCEED AND JOIN TSOMO STREET, TURN LEFT INTO SIBANDA STREET, DROP OFF AND LOAD PROCEED TO WATERKLOOF STREET.THEN JOIN TSAMAYA ROAD, DROP OFF AND LOAD, THE PROCEED TO DENNEBOOM STATION MAIN

TAXI RANK,

RETURN BACK USING THE SAME ROUTES.

7.1.1.8. DENNEBOOM STATION MAIN TAXI RANK (Origin), PHASE 5\RDP\LUSAKA\EXT1\EXT 5 TEMPORARY ALLOACTED TAXI RANK (Destination) - GPTSHMATA1911(1001MY1205RN00052079)FROM DENNEBOOM STATION MAIN TAXI RANK .TURN RIGHT INTO TSAMAYA ROAD PROCEED AND TURN RIGHT INTO SHILOBANE STREET DROP OFF AND LOAD,PROCEED TURN LEFT INTO HANS STRYDOM ROAD,PROCEED AND TURN RIGHT INTO HECTOR PIETERSON DRIVE DROP OFF AND LOAD.

RETURN BACK USING THE SAME ROUTES.

- 7.1.1.9. DENNEBOOM STATION MAIN TAXI RANK (Origin), LION BRIDGE\MOTIMALENYORA\EXT 4 TEMPORARY ALLOCATED TAXI RANK (Destination) - GPTSHMATA1910(1001MY1001MY00052076)FROM DENNEBOOM STATION MAIN TAXI RANK .TURN RIGHT INTO TSAMAYA ROAD PROCEED AND TURN RIGHT INTO PHIRI STREET PROCEED TURN LEFT INTO HINTER LAND DRIVE PROCEED AND TURN LEFT INTO BROADWAY DRIVE ,PROCEED AND JOIN PHATUDI STREET,PROCEED TURN LEFT INTO TSAMAYA ROAD ,PROCEED NAD TURN LEFT INTO THE DENNEBOOM MAIN TAXI RANK.DROP OFF AND LOAD.
- 7.1.1.1 DENNEBOOM STATION MAIN TAXI RANK (Origin), BUFFERZONE/IKAGENG/PHOMOLONG/MAMELODI EXTENSION 6 TEMPORARY ALLOCATED TAXI RANK (Destination) -GPTSHMATA1908(1001MY1000GX00052074)FROM DENNEBOOM STATION MAIN TAXI RANK, LOAD, TURN RIGHT INTO TSAMAYA ROAD PROCEED INTO SERAPENG STREET, PASS MAMELODI DAY HOSPITAL PROCEED ,TURN LEFT INTO MOTIMALENYORA STREET, DROP OFF AND LOAD,PROCEED AND TURN RIGHT INTO POLOMETSI STREET, DROP OFF AND LOAD,TURN RIGHT INTO MOLOKOLOKO STREET DROP OFF AND LOAD,PROCEED TURN RIGHT INTO HINTER LAND DRIVE,PROCEED AND PASS HANS STRYDOM ROAD, DROP OFF AND LOAD,PROCEED AND CHANGE INTO MOHWELERENG STREET PROCEED UP TO HANS STRYDOM ROAD DROP OFF AND LOAD.

RETURN BACK USING THE SAME ROUTES LOAD.

7.1.1.1 DENNEBOOM STATION MAIN TAXI RANK (Origin), SHELL GARAGE\PHOMOLONG\EXT 6 TEMPORARY ALLOCATED TAXI RANK (Destination) - GPTSHMATA1909(1001MY1000GX00052075)FROM DENNEBOOM STATION MAIN TAXI RANK, LOAD, TURN RIGHT INTO TSAMAYA ROAD PROCEED AND TURN RIGHT INTO HINTER LAND DRIVE PROCEED AND PASS HANS STRYDOM ROAD, DROP OFF AND LOAD,PROCEED AND CHANGE INTO MOHWELERENG STREET PROCEED UP TO HANS STRYDOM ROAD DROP OFF AND LOAD.

RETURN1:

FROM MAHWELERENG TURN LEFT INTO HANS STRYDOM ROAD, PROCEED TURN RIGHT INTO HINTER LAND DRIVE, PROCEED TURN LEFT INTO TSAMAYA ROAD PROCEED TURN LEFT INTO DENNEBOOM MAIN TAXI RANK, DROP OFF AND LOAD.

7.1.1.1 NELLMAPIUS MAIN TAXI RANK (Origin), PRETORIA BLOED STREET MAIN TAXI RANK (Destination) -GPTSHMATA1907(1000PN1001OL00052072)FROM NELLMIPIUS TAXI RANK, LOAD, PROCEED INTO ALWYN STREET, TURN RIGHT INTO OLD PRETORIA ROAD, PROCEED AND TURN LEFT INTO WATERMEYER ROAD, PROCEED AND TURN RIGHT INTO N4 WEST, PROCEED TO PRETORIA STREET, PROCEED AND TURN RIGHT INTO BEATRICE STREET, PROCEEDAND TURN LEFT INTO DR SALVAGE ROAD, PROCEED TO BLOED STREET, OFFLOAD AND LOAD ALL THE WAY.

RETURN ROUTE:

FROM BLOED STREET, LOAD, TURN RIGHT INTO BOOM STREET, PROCEED AND TURN RIGHT INTO PRINSLOO STREET, PROCEED AND TURN RIGHT INOT PRINSLOO STREET, PROCEED AND TURN LEFT INTO WATERMEYER ROAD, PROCEED AND TURN RIGHT INTO PRETORIA ROAD, PROCEED AND TURN LEFT INTO ALWYN STREET, PROCEED AND ENTER NELLMAPIUS TAXI RANK, OFFLOAD AND LOAD ALL THE WAY.

7.1.1.1 NELLMAPIUS MAIN TAXI RANK (Origin), PRETORIA BLOED STREET MAIN TAXI RANK (Destination) -GPTSHMATA1907A1(1000PN10010L00052073)FROM NELLMIPIUS TAXI RANK, LOAD, PROCEED ALWYN STREET, TURN RIGHT INTO OLD PRETORIA ROAD, PROCEED TRURN RIGHT INTO SILVERTON OAKLAND ROAD, PROCEED TO STORMVOEL ROAD, PROCEED TO MICHAEL BRINK ROAD, PROCEED AND TURN LEFT INTO H.F. VERWOED DRIVE, PROCEED AND TURN RIGHT INTO DOCTOR SAVAGE ROAD, PROCEDD TO BLOED STREET RANK OFFLOAD AND LOAD ALL THE WAY.

RETURN ROUTE: FROM BLOED STREET TAXI RANK, TURN RIGHT INTO BOOM STREET, PROCEED TO DR SALVAGE ROAD, TURN

LEFT INOT VOORTREKKER ROAD, PROCEED TURN RIGHT INTO FREDERIKA STREET, PROCEED AND TURN RIGHT INTO FRATES DRIVE, TURN LEFT INTO MICHAEL BRINK STREET, PROCEED TO STORMVOEL ROAD, PROCEED AND TURN RIGHT INTO SILVERTON AUCKLAND ROAD, PROCEED AND TURN RIGHT INTO PRETORIA ROAD, PROCEED AND TURN LEFT INTO ALWYN ROAD, PROCEED AND ENTER NELLMAPIUS TAXI RANK, OFFLOAD AND LOAD ALL THE WAY.

7.1.1.1 NELLMAPIUS MAIN TAXI RANK (Origin), PRINSLOO TEMPORARY ALLOCATED TAXI RANK (Destination) -GPTSHMATA1905(1000PN1000LT00052070)FROM NELLMAPIUS MAIN TAXI RANK, LOAD, PROCEED TO ALWYN STREET, TURN RIGHT INTO OLD PRETORIA ROAD, PROCEED TO CHURCH STREET, PROCEED AND TUR NLEFT IJNTO PRINSLOO STREET, TURN RIGHT INTO PRETORIA STREET, PROCEED AND TURN RIGHT INTO VANDERWALT STREET, PROCEED TO BLOED TAXI RANK, OFFLOAD, PROCEED AND TURN RIGHT INTO BOOM STREET, PROCEED INTO PRINSLOO STREET, AND ENTER PRINSLOO STREET TEMPORARY RANK, OFFLOAD AND LOAD ALL THE WAY.

RETURN ROUTE:

FROM PRINSLOO STREET TEMPORARY TAXI RANK, LOAD, PROCEED AND TURN LEFT INTO CHURCH STREET, PROCEED TO OLD PRETORIA ROAD, PROCEED AND TURN LEFT INTO ALWYN STREET, AND ENTER NELLMAPIUS TAXI RANK, OFFLOAD AND LOAD ALL THE WAY.

7.1.1.1 NELLMAPIUS MAIN TAXI RANK (Origin), BOSMAN STATION TAXI RANK (Destination) -GPTSHMATA1906(1000PN10012J00052071)FROM NELLMAPIUS TAXI RANK, LOAD, PROCEED TO ALWYN STREET, TURN LEFT INTO LESEDI STREET, PROCEED TO OLD PRETORIA ROAD, TURN LEFT INTO SIMON VERMOTEN, PROCEED AND TURN RIGHT INTO N4, PROCEED TO PRETORIUS STREET, TURN LEFT INTO PAUL KRUGER STREET,TURN RIGHT INTO SCHIDING STREET,PROCEED TO BOSMAN STATION, OFFLOAD,

RETURN BY TURNING RIGHT INTO JACOB MAREE STREET, TURN RIGHT INTO SCHOEMAN STREET, BACK INTO N4 EAST, PROCEED TURN LEFT INTO SIMON VERMOTEN, PROCEED AND TURN RIGHT INTO OLD PRETORIA ROAD, PROCEED AND ENTER NELLMAPIUS TAXI RANK, OFFLOAD AND LOAD ALL THE WAY.

7.1.1.1 NELLMAPIUS TAXI RANK (Origin), MARABASTAD\JERUSELEM TAXI RANK (Destination) -

GPTSHMATA1904(1000PO1001IF00052069)FROM NELLMAPIUS TOWNSHIP MAIN TAXI RANK, LOAD, PROCEED TO ALWYN STREET, TURN RIGHT INTO OLD PRETORIA STREET, TURN RIGHT INTO HANS STRYDOM, TURN RIGHT INTO N4 WEST, PROCEED TO PRETORIUS STREET, PROCEED AND TURN RIGHT INTO BOSMAN STREET, PROCEED TURN LEFT INTO BLOEDSTREET, PROCEED TURN RIGHT INTO JERUSALEM STREET, PROCEED AND ENTER JERUSALEM TAXI RANK, OFFLOAD AND LOAD.

RETURN ROUTE:

FROM JERUSALEM TAXI RANK, LOAD, PROCEED TO BOOM STREET, PROCEED AND TURN RIGHTY INTO ANDRIES STREET, PROCEED AND TUR NLEFT INTO SCHOEMAN STREET, PROCEED TO N2 EAST, PROCEED, TURN HANS STRYDOM STREET, PROCEED AN D TURN LEFT INTO OLD PRETORIA ROAD, PROCEED AND TURN ALWYN STREET, PROCEED AND ENTER NELLMAPIUS TOWN, OFFLAOD AND LOAD ALL THE WAY.

7.1.1.1 DENNEBOOM/MAMELODI EAST TAXI RANK (Origin), MARABASTAD VIA GEZINA/SOUTPAN/CHAMBELIN (Destination) - GPTSHMATA1903A3(1001MY1001)F00052051)FROM MAMELODI EAST TAXI RANK, LOAD, TURN LEFT INTO TSAMAYA ROAD, TURN RIGHT INTO CROSS ROAD, PROCEED INTO LEDWABA STREET, PROCEED INTO SIBANDA STREET, TURN RIGHT INTO TSAMAYA ROAD, PASS DENNEBOOM TAXI RANK, PROCEED TO STORMVEOL ROAD, PROCEED TO MICHAEL BRINK STREET, TURN LEFT INTO D.F. MALAN, TURN RIGHT INTO H.F VERWOED DRIVE, PROCEED AND TURN RIGHT INTO DR SALVAGE ROAD, PROCEED TURN LEFT INTO BLOED STREET, PROCEED TURN RIGHT INTO JERUSALEM STREET, PROCEED AND ENTER JERUSALEM TAXI RANK, OFFLOAD AND LOAD ALL THE WAY.

RETURN ROUTE:

FROM JERUSALEM TAXI RANK, LOAD, PROCEED TO BOOM STREET, PROCEED AND TURN LEFT INTO DR SALVAGE STREET, PROCEED AND TURN LEFT INTO VOORTREKKER ROAD, PROCEED TURN RIGHT INTO FREDERIKA STREET, PROCEED AND TURN RIGHT INTO FRATES STREET, PROCEED AND TURN LEFT INTO MICHAEL BRINK, PROCEED TO STORMVOEL ROAD, PROCEED AND TURN RIGHT INTO MASAKHANE ROAD, PROCEED INTO TSAMAYA ROAD, TURN LEFT INTO SIBANDA STREET, TURN RIGHT INTO LEDWABA STREET, PROCEED INTO CROSS ROAD, PROCEED AND TURN LEFT INTO TSAMAYA ROAD, PROCEED AND ENTER MAMELODI EAST TAXI RANK, OFFLOAD AND ALL THE WAY.

7.1.1.1 DENNEBOOM/MAMELODI EAST TAXI RANK (Origin), MARABASTAD VIA GEZINA/SOUTPAN/CHAMBELIN (Destination) - GPTSHMATA1903A4(1001MY1001IF00052052)FROM MAMELODI EAST TAXI RANK, LOAD, TURN LEFT INTO TSAMAYA ROAD, TURN RIGHT INTO CROSS ROAD, PROCEED INTO LEDWABA STREET, PROCEED INTO SIBANDA STREET, TURN RIGHT INTO TSAMAYA ROAD, PASS DENNEBOOM TAXI RANK, PROCEED TO

STORMVEOL ROAD, TURN LEFT INTO SOUTPAN ROAD, PROCEED TO DR SALVAGE ROAD, PROCEED STRAIGHT INTO BLOED STREET, OFFLOAD AND LOAD, PROCEED AND TURN RIGHT INTO JERUSALEM STREET, PROCEED AND ENTER MARABASTAD MAIN TAXI RANK, OFFLOAD AND LOAD.

RETURN USING SAME ROUTE

7.1.1.1 DENNEBOOM/MAMELODI EAST TAXI RANK (Origin), MARABASTAD VIA GEZINA/SOUTPAN/CHAMBELIN (Destination) - GPTSHMATA1903A1(1001MY1001IF00052044)FROM DENNEBOOM TAXI RANK, LOAD, TURN LEFT INTO TSAMAYA ROAD, PROCEED TO STORMVOEL, PROCEED AND TURN LEFT INTO SOUTPAN ROAD, PROCEED TO BLOED STREET, OFFLOAD ONLY, TURN RIGHT INTO JERUSALEM STREET, PROCEED AND ENTER JERUSALEM TAXI RANK, OFFLOAD AND LOAD ALL THE WAY.

RETURN ROUTE:

FROM JERUSALEM TAXI RANK, LOAD, TURN RIGHT INTO BOOM STREET, PROCEED TO DR SALVAGE, PROCEED TO SOUTPAN ROAD, PROCEED AND TURN LEFT INTO SOUTPAN, PROCEED INTO MICHAEL BRINK, PROCEED TO STORMVOEL, PROCEED TO MASAKHANE ROAD, PROCEED AND TURN RIGHT INTO ZASM STREET, TURN RIGHT INTO MASAKHANE STREET, PROCEED AND ENTER DENNEBOOM TAXI RANK, OFFLOAD AND LOAD ALL THE WAY.

7.1.1.2 DENNEBOOM/MAMELODI EAST TAXI RANK (Origin), MARABASTAD VIA GEZINA/SOUTPAN/CHAMBELIN (Destination) - GPTSHMATA1903A2(1001MY1001IF00052045)FROM DENNEBOOM TAXI RANK, TURN RIGHT INTO TSAMAYA ROAD, PROCEED TO STORMVOEL ROAD,PROCEED TO MICHAEL BRINK, TURN LEFT INTO CHAMBERLIAN ROAD, PROCEED TURN RIGHT INTO SOUTPAN ROAD,PROCEED TO BLOED STREET, OFFLOAD ONLY, TURN RIGHT INTO JERUSALEM STREET, PROCEED AND ENTER JERUSALEM TAXI RANK, OFFLOAD AND LOAD ALL THE WAY.

RETURN ROUTE:

FROM JERUSALEM TAXI RANK, LOAD, TURN RIGHT INTO BOOM STREET, PROCEED TO DR SALVAGE, PROCEED TO SOUTPAN ROAD, PROCEED AND TURN LEFT INTO SOUTPAN, PROCEED TO STORMVOEL, PROCEED TO MASAKHANE ROAD, PROCEED AND TURN RIGHT INTO ZASM STREET, TURN RIGHT INTO MASAKHANE STREET, PROCEED AND ENTER DENNEBOOM TAXI RANK, OFFLOAD AND LOAD ALL THE WAY

7.1.1.2 DENNEBOOM/MAMELODI EAST TAXI RANK (Origin), MARABASTAD VIA GEZINA/SOUTPAN/CHAMBELIN (Destination) - GPTSHMATA1903(1001MY1001IF00052042)(A) FROM DENNEBOOM TAXI RANK, LOAD, TURN LEFT INTO TSAMAYA ROAD, PROCEED TO STORMVEOL ROAD, PROCEED TO MICHAEL BRINK STREET, TURN LEFT INTO D.F. MALAN, TURN RIGHT INTO H.F VERWOED DRIVE, PROCEED AND TURN RIGHT INTO DR SALVAGE ROAD, PROCEED TURN LEFT INTO BLOED STREET, PROCEED TURN RIGHT INTO JERUSALEM STREET, PROCEED AND ENTER JERUSALEM TAXI RANK, OFFLOAD AND LOAD ALL THE WAY.

RETURN ROUTE:

FROM JERUSALEM TAXI RANK, LOAD, PROCEED TO BOOM STREET, PROCEED AND TURN LEFT INTO DR SALVAGE STREET, PROCEED AND TURN LEFT INTO VOORTREKKER ROAD, PROCEED TURN RIGHT INTO FREDERIKA STREET, PROCEED AND STURN RIGHT INTO FRATES STREET, PROCED AND TURN LEFT INTO MICHAEL BRIK, PROCEED TO STORMVOEL ROAD, PROCEED AND TURN RIGHT INTO MASAKHANE ROAD, PROCEED AND TURN RIGHT INTO ZASM STREET, TURN RIGHT INTO MASAKHANE STREET, PROCEED AND ENTER DENNEBOOM TAXI RANK, OFFLOAD AND LOAD ALL THE WAY.

7.1.1.2 DENNEBOOM STATION MAIN TAXI RANK (Origin), BOSMAN STATION TAXI RANK (Destination) -GPTSHMATA1902(1001MY1001K100052041)FROM DENNEBOOM STATION MAIN TAXI RANK, LOAD, PROCEED STRAIGHT INTO MASAKHANE ROAD, PROCEED STRAIGHT INTO WATLOO ROAD, PROCEED STRAIGHT INTO WATERMEYER ROAD, PROCEED AND TURN RIGHT INTO N4 WEST, PROCEED STRAIGHT INTO PRETORIUS STREET, PROCEED AND TURN LEFT INTO GORDON ROAD, LOAD AND OFFLOAD, PROCEED AND TURN RIGHT INTO DUNCAN STREET, OFFLOAD ONLY, PROCEED AND TURN RIGHT INTO LYNWOOD ROAD, LOAD AND OFFLOAD, PROCEED AND TURN RIGHT INTO PARK STREET, OFFLOAD, PROCEED AND PASS LOFTUS STADIUM, PROCEED AND TURN LEFT INTO ANDRIES STREET OFFLOAD PROCEED AND TURN RIGHT INTO BOSMAN STATION MAIN TAXI RANK, LOAD AND OFFLOAD.

RETURN USING SAME ROUTE:

7.1.1.2 MAMELODI EAST TEMPORARY ALLOCATED TAXI RANK (Origin), ROSSLYN MAIN TAXI RANK (Destination) -GPTSH(MATA)1931A1(10024D1001Q600170903)From Mamelodi East informal Taxi Rank join Baviaan Road proceed and turn left into Zambezi/ cullinan Road proceed, drop and load at Baviaanspoort, kameeldrift, Zambezi Shopping mall, kolonade, Sinoville proceed and turn right into Lavender road, turn left into Onderstepoort, proceed and pass Akasia proceed and join Brits Road proceed and join Rosslyn road proceed and turn left into Rosslyn Shopping Centre proceed and turn left into Rosslyn Taxi Rank drop and load all the way. 7.1.1.2 DENNEBOOM/MAMELODI EAST TAXI RANK (Origin), SOSHANGUVE (SOSHANGUVE) (Destination) -GPTSH(MATA)1936A(1001QA1000MW00170899)From Denneboom Taxi Rank in Mamelodi via Stormvoel Road into N1 High way join to Bakwena Platinum Road- join Mabopane High Way (R80) - join Commissioner Street- proceed and turn right into Buitekant Street - proceed and turn left into Rietgat Taxi Rank and back to Mamelodi using the same route off loading only.

From Rietgat Taxi rank in Soshanguve- turn right into Buitekant Street- proceed into Commissioner Street - join Mabopane High Way (R80) join Bakwena Platinum Road join N1 High Way into Stormvoel Road turn right into Denneboom Taxi rank off loading only and return back to Soshanguve using the same route. ALTERNATIVE ROUTE

From Denneboom Taxi Rank in Mamelodi turn left into Stormvoel road, proceed with Stormvoel road, turn right into N1 Pietersburg High Way proceed and turn left into Walmanstal R163 road proceed and turn right into Hammanskraal R101 road, turn right into Rooival R101 road proceed and turn right into Soutpans M35 road, proceed and turn left into Soshanguve road and turn right into Commissioner road proceed and turn right into Buitekant Street proceed and turn left into Rietgat Taxi Rank in Soshanguve and return using the same route(back to denneboom taxi rank) in Mamelodi.

7.1.1.2 DENNEBOOM\MAMELODI MAIN TAXI RANK (Origin), DE LA REY (Lyttleton Manor) (Destination) -GPTSH(MATA)1938(1001P91372YD00170574)ALTERNATIVE

From Denneboom - Simon Ver Mooten turn left proceed - drop and load on corner Hans Strydom (M10) and R104 (Bronkhorstpruit) proceed straight drop and load into Mooiplaas A.H. proceed into Pienaarspoort A.H. area drop and load proceed and turn right on R515 (R25) Kempton park.

Proceed into Bapsfontein A.H. Road. Proceed drop & load in Donkerhoek A.H. area proceed drop/load in Boschkop A.H. area proceed drop/load in Kanana informal settlement area.

Proceed and turn left into R25 drop/load on Rietfontein A.H. area proceed drop/load in Dorstfontein A.H. area proceed drop/load in Vaalbank A.H. area. Proceed and turn left into Dela Ray street proceed turn right into Lamhan street informal taxi rank.

Return the same route drop off and load all the way.

RETURN ROUTE

From Onbekend informal taxi rank proceed straight on R25 Bronkhorstpruit Road proceed and pass corner M6 and R25 informal taxi rank proceed on R25 north and turn left into R515 (R25) proceed and turn left into R104 proceed and turn right into Hans Strydom proceed into Mamelodi East taxi rank drop off and load all the way.

7.1.1.2 Silverton (Old Pretoria Rd) (Origin), Silverton (Old Pretoria Rd) (Destination) -

GPTSH(MATA)1937(1000PH1000PH00170570)FROM SILVERTON RAILWAY STATION TO AROUND SILVERTON AREA

From Silverton station on Moreleta street towards west proceed straight turn left into Cresswell street proceed turn right into Pretoria Road proceed straight turn left into Cussonia street proceed straight turn left into Onida street proceed join Fakkel street proceed straight turn left into Moreleta street to Silverton station load and off load. Drop off and load all the way.

B. From Silverton station on Moreleta street toward west into Dykor street proceed straight turn left into Pretoria street proceed and turn right into Fakkel street proceed and turn left into President street proceed straight turn left into Van wyk street proceed straight turn left into Jansmyn street proceed and turn right into Fountain street proceed turn left into Moreleta street. Proceed up to Silverton station informal taxi rank, drop off and load all the way.

7.1.1.2 DENNEBOOM\MAMELODI MAIN TAXI RANK (Origin), CENTURION TAXI RANK (Destination) -GPTSH(MATA)1935(1001P91001KT00170561)ALTERNATIVE: From N1 turn left into Rigel Avenue, turn right into Rigel Avenue proceed straight and turn left into Nepture street proceed and turn left into Orion street and turn right into Muskejaad street proceed turn right into Cliff street proceed into Skilpal street proceed and turn left into Elephant street proceed and turn left into Cliff street.

Proceed and off rand into Delmas Road turn right into Hans strydom proceed and join M10 Sunderland Ridge turn left into Kruger Avenue turn right into Hofmeyer turn left into Botha Avenue proceed and turn right into M19 Cantonment Road.

Proceed and join Rabie proceed and turn left into Jean Avenue proceed and turn right into Hendrick Verwoed Avenue. Proceed and turn left into Embarkment road proceed and turn right into Gordon Hood and turn left into Heuwel Avenue proceed and turn right into Mike Crawford street proceed into Centurion taxi rank.

RETURN ROUTE FROM CENTURION TO MAMELODI

Nellmapius to John Voster.

From Centurion main taxi rank proceed and turn right into South street proceed and turn right into Heuwel street proceed and turn left into John Voster proceed and turn left into Nellmapius road proceed straight pass R21 proceed and turn left into Delmas Road proceed and turn right into N1 north proceed and join N4 proceed and turn left into Water Meyer proceed and join Watloo Road proceed and turn right into Tsamaya Road, proceed and turn right into Denneboom main taxi rank.

7.1.1.2 Silverton (Old Pretoria Rd) (Origin), EASTLYN PLAZA MAIN TAXI RANK (Destination) -

GPTSH(MATA)1936(1000PH1001TZ00170565)From Silverton station on Moreleta street proceed straight towards west turn right into Dykor street proceed straight, turn left into Stormvoel street proceed straight turn right into Malgas road and turn left into East Lynn taxi rank. Drop off and load all the way.

B. From Silverton station on Moreleta street towards west proceed straight turn right into Cresswell street proceed turn left into koedoespoort street proceed straight into Baviaanspoort road and turn left into Malgas street and turn left into East Lynn taxi tank. Drop off and load all the way.

- 7.1.1.2 DENNEBOOM STATION MAIN TAXI RANK (Origin), Gapamadi (Greater Groblersdal Rural) (Destination) -GPSTH(MATA)1934 (1001MY52096L10170534)DENNEBOOM /MAMELODI EAST TAXI RANK. GA-GAPANE MAIN TAXI RANK FROM DENNEBOOM/MAMELODI EAST TAXI RANK, LOAD, TURN LEFT INTO TSAMAYA ROAD, PROCEED STRAIGHT AND JOIN STORMVOEL ROAD, TURN RIGHT INTO N1 NORTH, OFFRAMP INTO TZANEEN ROAD, PROCEED AND PASS PIETERSBURG, TURN RIGHT INTO SOLOMON DALE ROAD, PROCEED AND PASS MOEKETSI RAILWAY STATION, JOIN DUIWELKLOOF ROAD, TURN LEFT INTO MODJADJI DRIVE , TURN LEFT INTO GA-KGAPANE MAIN TAXI RANK. OFF-LOAD AND LOAD. RETURN BACK SAME ROUTE TO DENNEBOOM /MAMELODI EAST TAXI RANK.
- 7.1.1.3 DENNEBOOM STATION MAIN TAXI RANK (Origin), DENNILTON MAIN TAXI RANK* (Destination) -GPSTH(MATA)1933 (1001MY10020G00170533)FROM DENNEBOOM/ MAMELODI EAST TAXI RANK LOAD, TURN RIGHT INTO TSAMAYA ROAD, PROCEED AND TURN LEFT INTO BAVIAAN ROAD, PROCEED STRAIGHT AND JOIN MOLOTO, PROCEED AND PASS MOLOTO VILLAGE, PROCEED AND TURN LEFT INTO KWAMHLANGA TAXI RANK, OFF LOAD AND RETURN BACK TO MOLOTO ROAD, PROCEED AND TURN RIGHT INTO DENNILTON ROAD, PROCEED AND OFFF LOAD AT MOTHETSI SHOPPING CENTER, PHILADELPHIA HOSPITAL, TURN RIGHT INTO VERINA ROAD, TURN LEFT INTO DENNILTON TAXI RANK, OFFLOAD AND LOAD.

RETURN BACK SAME ROUTE TO DENNEBOOM /MAMELODI EAST TAXI RANK.

- 7.1.1.3 DENNEBOOM/MAMELODI EAST TAXI RANK (Origin), Cullinan (Oak Ave & R513) (Destination) -GPTSH(MATA)1930(1001QA1000Q210120460)FROM DENNEBOOM/ MAMELODI EAST TAXI RANK LOAD, TURN RIGHT INTO TSAMAYA ROAD, PROCEED AND TURN LEFT INTO BAVIAAN ROAD, PROCEED AND RIGHT INTO CULLINAN ROAD, PROCEED STRAIGHT INTO CULLINAN SHOPPING CENTRE DROP OFF AND LOAD, AND RETURN BACK SAME ROUTE TO DENNEBOOM /MAMELODI EAST TAXI RANK.
- 7.1.1.3 DENNEBOOM/MAMELODI EAST TAXI RANK (Origin), TEMBISA OAKMOOR TAXI RANK (Destination) -GPTSHMATA1932A1(1001MY1001MK10052127)FROM DENNEBOOM/MAMELODI EAST TAXI RANK LOAD, PROCEED AND JOIN MASAKHANE ROAD, PROCEED AND JOIN WATLOO ROAD, PROCEED AND JOIN WATER MEYER ROAD, TURN RIGHT INTO N4 WEST, PROCEED AND TURN LEFT INTO N1 SOUTH, PROCEED TURN LEFT INTO BOTHA AVENUE, DROP OFF AT IRENE STATION, PROCEED AND JOIN IRENE ROAD, PROCEED STRAIGHT UNTIL AT OLIFANTS FONTEIN ROAD DROP OFF, PROCEED AND PASS TEMBISA HOSPITAL DROP OFF, PROCEED AND JOIN BRIAN MAZIBUKO STREET, PROCEED STRAIGHT INTO TEMBISA OAKMOOR TAXI RANK DROP OFF AND LOAD.

RETURN BACK THE SAME ROUTE.

7.1.1.3 DENNEBOOM/MAMELODI EAST TAXI RANK (Origin), TEMBISA OAKMOOR TAXI RANK (Destination) -GPTSHMATA1932(1001MY1001MK10052126)FROM DENNEBOOM/MAMELODI EAST TAXI RANK LOAD, PROCEED AND JOIN MASAKHANE ROAD, PROCEED AND JOIN WATLOO ROAD, PROCEED AND JOIN WATER MEYER ROAD, TURN RIGHT INTO N4 WEST, PROCEED AND TURN LEFT INTO N1 SOUTH, PROCEED TURN LEFT INTO JAN SMUTS OFF RAMP (R21) PROCEED AND TURN LEFT INTO OLIFANTSFONTEIN OFF RAMP, TURN RIGHT OLD KEMPTON PARK ROAD DROP OFF, PROCEED STRAIGHT AND TURN LEFT INTO OLD KEMPTON PARK DROP OFF ROAD, TURN RIGHT INTO TEMBISA SOUTH ROAD DROP OFF, PROCEED AND TURN LEFT INTO BRIAN MAZIBUKO STREET DROP OFF, PROCEED STRAIGHT INTO TEMBISA OAKMOOR TAXI RANK DROP OFF AND LOAD.

RETURN BACK THE SAME ROUTE.

7.1.1.3 DENNEBOOM/MAMELODI EAST TAXI RANK (Origin), WONDERBOOM STATION/WONDERPARK/ROSSLYN (Destination) - GPTSHMATA1931(1001MY1000N800052124)FROM DENNEBOOM/MAMELODI EAST TAXI RANK LOAD, INTO TSAMAYA ROAD PROCEED AND JOIN STORMVOEL PROCEED TURN RIGHT INTO N1 TO PIETERSBURG PROCEED TURN LEFT INTO ZAMBESI DRIVE PROCEED PASS KOLONADE, SINOVILLE PROCEED AND TURN RIGHT INTO LAVENDER ROAD, TURN LEFT INTO ONDERSTEPOORT ROAD TURN LEFT INTO M1 TO PRETORIA PROCEED UPTO WONDERBOOM STATION DROP OFF AND LOAD, TURN RIGHT INTO RACHEL DE BEER STREET PROCEED PASS THERESA PARK DROP OFF, PROCEED ON RACHEL DE BEER, PROCEED AND JOIN BRITS ROAD, CROSS OVER (R80) MABOPANE HIGHWAY TURN RIGHT INTO HEINRICH AVENUE TURN RIGHT INTO WONDERPARK SHOPPING CENTRE DROP OFF AND LOAD, FROM WONDERPARK SHOPPING CENTRE TURN LEFT INTO HEINRICH AVENUE TURN LEFT INTO BRITS ROAD PROCEED AND TURN LEFT INTO R80 MABOPANE HIGHWAY PROCEED UNTIL AT ROSSLYN OFF RAMP TURN LEFT INTO BRITS ROAD PROCEED AND JOIN ROSSLYN ROAD INTO ROSSLYN SHOPPING CENTRE DROP OFF AND LOAD,

RETURN BACK SAME ROUTE TO WONDERBOOM STATION, TURN RIGHT INTO ONDERSTEPOORT ROAD PROCEED AND TURN RIGHT INTO LAVENDER ROAD PROCEED AND TURN LEFT INTO ZAMBESI ROAD PROCEED, PASS SINOVILLE, PASS KOLONADE PROCEED AND TURN RIGHT INTO N1 SOUTH PROCEED AND TURN LEFT INTO STORNVOEL / MAMELODI OFF RAMP PROCEED AND TURN LEFT STORMVOEL ROAD TURN

RIGHT INTO MASAKHANE ROAD TURN RIGHT INTO ZASM STREET, TURN RIGHT INTO DENNEBOOM STATION DROP OFF.

7.1.1.3 DENNEBOOM/MAMELODI EAST TAXI RANK (Origin), WONDERBOOM STATION/WONDERPARK/ROSSLYN (Destination) - GPTSHMATA1931A1(1001MY1000N900052125)FROM DENNEBOOM/MAMELODI EAST TAXI RANK LOAD, INTO TSAMAYA ROAD PROCEED AND JOIN STORMVOEL PROCEED TURN RIGHT INTO N1 TO PIETERSBURG PROCEED TURN LEFT INTO ZAMBESI DRIVE PROCEED PASS KOLONADE, SINOVILLE PROCEED AND TURN RIGHT INTO LAVENDER ROAD, TURN LEFT INTO ONDERSTEPOORT, PROCEED AND PASS AKASIA, PROCEED AND JOIN BRITS ROAD PROCEED AND JOIN ROSSELYN ROAD, PROCEED STRAIGHT INTO ROSSLYN TAXI RANK DROP OFF AND LOAD.

RETURN BACK THE SAME ROUTE. DROP OFF AND LOAD.

7.1.1.3 DENNEBOOM/MAMELODI EAST TAXI RANK (Origin), HAMMANSKRAAL/KOPANONG MAIN TAXI RANK (Destination) - GPTSHMATA1928(1001MY1001N100052122)FROM DENNEBOOM STATION MAIN TAXI RANK, LOAD, TURN LEFT INTO TSAMAYA ROAD, PROCEED STRAIGHT INTO STORMVOEL STREET, PROCEED AND TURN RIGHT INTO N1 NORTH, PROCEED TURN LEFT AT WALLMANSTHAL OFF RAMP, TURN RIGHT INTO R101 NORTH, PROCEED AND CROSS DOUGLAS ROAD, PROCEED AND TURN LEFT INTO HAMMANSKRAAL/KOPANONG MAIN TAXI RANK.

FROM HAMMANSKRAAL KOPANONG MAIN TAXI RANK, LOAD, TURN RIGHT INTO HERMAN STREET, TURN RIGHT INTO R101, TURN LEFT TOWARDS WALLMANSTHAL ROAD, PROCEED AND TURN RIGHT INTO N1 SOUTH, PROCEED AND TURN LEFT INTO STORMVOEL/MAMELODI OFF RAMP, PROCEED AND TURN LEFT STORMVOEL ROAD, PROCEED AND TURN RIGHT INTO MASAKHANE ROAD, TURN RIGHT INTO ZASM STREET, PROCEE INTO DENNEBOOM MAIN TAXI RANK. OFFLOAD AND LOAD

7.1.1.3 DENNEBOOM STATION MAIN TAXI RANK (Origin), EKANGALA TEMPORARY ALLOCATED TAXI RANK (Destination) - GPTSHMATA1929(1001MY1201D410052123)FROM DENNEBOOM STATION LOAD, TURN RIGHT INTO TSAMAYA ROAD, PROCEED AND TURN LEFT INTO BAVIAAN ROAD,PROCEED AND RIGHT INTO CULLINAN ROAD, PROCEED AND PASS CULLINAN SHOPPING CENTRE, PROCEED AND TURN LEFT INTO BRONKORSPRUIT ROAD, PROCEED AND TURN RIGHT INTO EKANGALA TAXI RANK, OFFLOAD AND LOAD.

RETURN SAME ROUTE

7.1.1.3 DENNEBOOM/MAMELODI EAST TAXI RANK (Origin), MIDRAND/ALEXANDRA/SANDTON CITY (Destination) -GPTSHMATA1927(1001MY1001KO10052121)FROM DENNEBOOM/MAMELODI EAST MAIN TAXI RANK, LOAD, PROCEED INTO MASAKHANE ROAD, PROCEED INTO WATLOO ROAD, PROCEED STRAIGHT INTO WATERMEYER ROAD, PROCEED AND TURN RIGHT INTO N4 WEST, PROCEED AND TURN LEFT N1 SOUTH, PROCEED AND PASS CENTURION, PROCEED TURN LEFT INTO OLD JOHANNESBURG ROAD, PROCEED AND TURN RIGHT INTO BRAKFONTEIN ROAD, PROCEED AND TURN LEFT INTO OLD JOHANNESBURG ROAD, PROCEED AND TURN RIGHT INTO R562 WEST, TURN LEFT INTO NOORDWYK LEYER ROAD, PLROCEED AND TURN LEFT INTO VODACOM BOULEVARD, OFFLOAD ONLY, TURN BACK INTO BOULEVARD ROAD, PROCEED AND TURN LEFT INTO NOORDWYK LEYER ROAD, PROCEED AND TURN LEFT INTO NEW ROAD AVENUE, PROCEED AND TURN RIGHT INTO OLD PRETORIA MAIN ROAD, PROCEED AND TURN LEFT INTO SUID STREET, PROCEED INTO MIDRAND TAXI RANK, OFFLOAD ONLY, TURN RIGHT INTO SUID STREET, TURN LEFT INTO OLD PRETORIA MAIN ROAD, PROCEED AND TURN RIGHT INTO ALLENDALE ROAD, TURN LEFT MI SOUTH, PROCEED AND OFFRAMP LEFT INTO WOODMEAD ROAD, PROCEED AND TURN LEFT INTO WOODMEAD DRIVE, PROCEED AND TURN RIGHT INTO PRETORIA MAIN ROAD, PROCEED AND TURN LEFT INTO WATT AVENUE, PROCEED AND TURN LEFT INTO THIRD AVENUE, PROCEED INTO ALEXANDER MAIN TAXI RANK, OFFLOAD ONLY, PROCEED AND TURN RIGHT INTO THIRD AVENUE, PROCEED AND TURN LEFT INTO OLD PRETORIA MAIN ROAD, PROCEED AND TURN RIGHT INTO M85 (ARTRIGHT DRIVE), PROCEED AND TURN LEFT INTO KATHERINE AVENUE, TURN RIGHT SANDTON CITY MAIN TAXI RANK, OFFLOAD AND LOAD.

RETURN BACK USING SAME ROUTE.

7.1.1.3 DENNEBOOM/MAMELODI EAST TAXI RANK (Origin), CENTURION TAXI RANK (Destination) -GPTSHMATA1926(1001MY1001KT00052120)FROM DENNEBOOM/MAMELODI EAST MAIN TAXI RANK, LOAD, PROCEED INTO MASAKHANE ROAD, PROCEED INTO WATLOO ROAD, PROCEED INTO WATERMEYER ROAD, PROCEED AND TURN RIGHT INTO N4 WEST, PROCEED ANDD TURN LEFT INTO N1 SOUTH, PROCEED AND OFFRAMP LEFT INTO JOHN VOSTER DRIVE, PROCEED AND TURN RIGHT INTO LENCHEN AVENUE, TURN LEFT INTO SOUTH STREET, TURN LEFT INTO CENTURION MAIN TAXI RANK, OFFLOAD AND LOAD.

RETURN TRIP.

FROM CENTURION MAIN TAXI RANK, LOAD, TURN RIGHT INTO SOUTH STREET, PROCEED AND TURN RIGHT INTO HEUEEL STREET, PROCEED AND TURN LEFT INTO JOHN VOSTER DRIVE, PROCEED AND TURN LEFT

INTO N1 NORTH, PROCEED AND TURN LEFT INTO N4 EAST, PROCEED AND TURN LEFT INTO WATERMEYER ROAD, PROCEED AINTO WATLOO ROAD, TURN LEFT INTO ZASM STREET, PROCEED AND TURN RIGHT INTO MASAKHANE ROAD, PROCEED AND ENTER DENNEBOOM STATION MAIN TAXI RANK, OFFLOAD AND LOAD,

7.1.1.4 DENNEBOOM/MAMELODI EAST TAXI RANK (Origin), ONBEKEND/WELBEKEND TEMPORARY ALLOCATED TAXI RANK (Destination) - GPTSHMATA1924(1001MY1205UD00052118)FROM DENNEBOOM/MAMELODI EAST TAXI RANK LOAD, PROCEED AND JOIN MASAKHANE ROAD, PROCEED AND JOIN SIMON VER MOOTEN ROAD DROP OFF AND LOAD, PROCEED AND TURN LEFT INTO LYWOOD ROAD DROP OFF AND LOAD, PROCEED AND TURN RIGHT INTO HANS STRYDOM ROAD DROP OFF AND LOAD, PROCEED AND TURN LEFT INTO GARSFONTEIN ROAD DROP OFF AND LOAD, PROCEED AND PASS PRETORIA EAST HOSPITAL DROP OFF AND LOAD, PASS WOODLANDS BOULEVARD, MOOIKLOOF, RIETFONTIEN, GROOTFONTEIN, TIERPOORT, PROCEED AND TURN LEFT INTO R25 TO BRONKHORSPRUIT, PROCEED AND TURN LEFT INTO M6(LYNWOOD ROAD) DROP OFF AND LOAD.

RETURN BACK THE SAME ROUTE, DROP OFF AND LOAD.

7.1.1.4 DENNEBOOM/MAMELODI EAST TAXI RANK (Origin), BROOKLYN TAXI RANK (Destination) -GPTSHMATA1925(1001MY1000L300052119)FROM DENNEBOOM/MAMELODI EAST TAXI RANK LOAD, PROCEED AND JOIN MASAKHANE ROAD, PROCEED AND JOIN SIMON VER MOOTEN ROAD DROP OFF AND LOAD, PROCEED AND TURN RIGHT INTO N4, TO PRETORIA, PROCEED AND TURN LEFT INTO GORDON ROAD DROP OFF AND LOAD, PROCEED AND JOIN DUNCAN ROAD DROP OFF AND LOAD, PROCEED UPTO BROOKLYN SHOPPING CENTRE TAXI RANK DROP OFF AND LOAD.

RETURN ROUTE:

FROM BROOKLYN SHOPPING CENTRE TAXI RANK LOAD, PROCEED INTO DUNCAN STREET, PROCEED AND TURN RIGHT INTO LYNWOOD ROAD DROP OFF AND LOAD, PROCEED AND TURN LEFT INTO LYNBURN ROAD DROP OFF AND LOAD, PROCEED TURN RIGHT INTO WATER MEYER STREET DROP OFF AND LOAD, PROCEED AND JOIN WATLOO ROAD, TURN LEFT INTO ZASM ROAD, PROCEED STRAIGHT INTO DENNEBOOM/MAMELODI EAST TAXI RANK.

7.1.1.4 DENNEBOOM/MAMELODI EAST TAXI RANK (Origin), ELARDUSPARK VIA MORELETA PARK TEMPORARY ALLOCATED TAXI RANK (Destination) - GPTSHMATA1922(1001MY1205MT00052115)FROM DENNEBOOM/MAMELODI EAST TAXI RANK LOAD, PROCEED AND JOIN MASAKHANE ROAD, PROCEED AND JOIN WATLOO ROAD, PROCEED AND JOIN WATER MEYER STREET DROP OFF AND LOAD, PROCEED AND TURN RIGHT INTO CUSSONIA STREET DROP OFF AND LOAD, PROCEED AND TURN LEFT INTO MEIRING NAUDE STREET DROP OFF AND LOAD, PROCEED AND CROSS LYNWOOD ROAD, PROCEED STRAIGHT INTO N1 SOUTH, PROCEED STRIAGHT AND TURN LEFT INTO DELMAS OFF RAMP, TURN RIGHT INTO ELARDUS PARK SHOPPING CENTRE DROP OFF AND LOAD.

RETURN BACK THE SAME ROUTE, DROP OFF AND LOAD.

7.1.1.4 DENNEBOOM/MAMELODI EAST TAXI RANK (Origin), WOODLOANDS/MORELETA EAST TEMPORARY ALLOCATED TAXI RANK (Destination) - GPTSHMATA1923(1001MY1205MW00052116)FROM DENNEBOOM/MAMELODI EAST TAXI RANK LOAD, PROCEED AND JOIN MASAKHANE ROAD, TURN LEFT INTO SIMON VER MOOTEN ROAD DROP OFF AND LOAD, PROCEED AND TURN LEFT INTO OLD PRETORIA ROAD DROP OFF AND LOAD, PROCEED TURN RIGHT INTO LIBERTAS ROAD DROP OFF AND LOAD, PROCEED TURN LEFT INTO STELLENBERG AVENUE DROP OFF AND LOAD, PROCEED AND TURN RIGHT INTO HANS STRYDOM ROAD DROP OFF AND LOAD, PROCEED AND TURN LEFT INTO OLYMPUS DRIVE DROP OFF AND LOAD, PROCEED AND JOIN DEVILLE BOIS MARVIL DRIVE DROP OFF AND LOAD, PROCEED AND PASS WOOD LANDS BOULEVARD AND GOLF COURT DROP OFF AND LOAD, PROCEED STRAIGHT UPTO OLIVEWOOD CENTRE DROP OFF AND LOAD, PROCEED STRAIGHT UPTO ELARDUS PARK SHOPPING CENTRE DROP OFF AND LOAD.

RETURN BACK THE SAME ROUTE, DROP OFF AND LOAD.

7.1.1.4 DENNEBOOM/MAMELODI EAST TAXI RANK (Origin), SILVERLAKE TEMORARY ALLOCATED TAXI RANK (Destination) - GPTSHMATA1920A1(1001MY1000MM00052113)FROM DENNEBOOM/MAMELODI EAST TAXI RANK LOAD, PROCEED INTO MASAKHANE ROAD, PROCEED AND JOIN SIMON VER MOOTEN ROAD DROP OFF AND LOAD, PROCEED AND TURN LEFT INTO OLD PRETORIA ROAD DROP OFF AND LOAD, PROCEED AND TURN RIGHT INTO LIBERTAS ROAD DROP OFF AND LOAD, PROCEED AND TURN LEFT INTO STELLENBERG ROAD DROP OFF AND LOAD, PROCEED AND PASS HANSDRIJDOM ROAD, PROCEED INTO TRADE CENTRE DROP OFF AND LOAD.

RETURN BACK THE SAME ROUTE, DROP OFF AND LOAD.

7.1.1.4 DENNEBOOM/MAMELODI EAST TAXI RANK (Origin), CONSTANTIA PARK TEMPORARY ALLOCATED TAXI RANK (Destination) - GPTSHMATA1921(1001MY1205OE00052114)FROM DENNEBOOM/MAMELODI EAST TAXI RANK LOAD, PROCEED AND JOIN MASAKHANE ROAD, PROCEED AND JOIN SIMON VER MOOTEN ROAD DROP OFF AND LOAD, PROCEED AND TURN RIGHT INTO LYNWOOD ROAD DROP OFF AND LOAD, PROCEED AND TURN LEFT INTO GENERAL LOUIS BOTHA AVENUE DROP OFF AND LOAD, PROCEED STRAIGHT AND TURN LEFT INTO ATTER BURY ROAD DROP OFF AND LOAD, PROCEED TURN RIGHT INTO WINDSOR DRIVE DROP OFF AND LOAD, PROCEED AND TURN RIGHT INTO JAQUELINE STREET DROP OFF AND LOAD, PROCEED TURN LEFT INTO SERENE STREET DROP OFF AND LOAD, PROCEED AND TURN LEFT DROP OFF AND LOAD, PROCEED AND TURN LEFT INTO DUVERNOY STREET DROP OFF AND LOAD, PROCEED STRAIGHT INTO CONSTANTIA PARK TEMPORARY ALLOCATED TAXI RANK DROP OFF AND LOAD.

RETURN BACK THE SAME ROUTE, DROP OFF AND LOAD.

7.1.1.4 DENNEBOOM/MAMELODI EAST TAXI RANK (Origin), ERASMUS KLOOF TAXI RANK (Destination) -GPTSHMATA1919(1001MY10011Q00052099)FROM DENNEBOOM/MAMELODI EAST TAXI RANK LOAD, PROCEED INTO MASAKHANE ROAD, TURN LEFT INTO SIMON VER MOOTEN ROAD DROP OFF AND LOAD, PROCEED STRAIGHT AND TURN LEFT INTO LYNWOOD ROAD DROP OFF AND LOAD, TURN RIGHT INTO HANS STRYDOM ROAD DROP OFF AND LOAD, PROCEED AND TURN LEFT INTO DELFY STREET DROP OFF AND LOAD, PROCEED AND TURN RIGHT INTO RUBEN STEIN ROAD DROP OFF AND LOAD, PROCEED STRAIGHT INTO ERASMUS KLOOF TAXI RANK DROP OFF AND LOAD.

RETURN BACK THE SAME ROUTE, AND DROPPING OFF AND LOAD.

7.1.1.4 DENNEBOOM/MAMELODI EAST TAXI RANK (Origin), SILVERLAKE TEMORARY ALLOCATED TAXI RANK (Destination) - GPTSHMATA1920(1001MY1000MM00052112)FROM DENNEBOOM/MAMELODI EAST TAXI RANK LOAD, PROCEED AND JOIN MASAKHANE ROAD, PROCEED AND JOIN SIMON VER MOOTEN ROAD DROP OFF AND LOAD, PROCEED AND TURN LEFT INTO LYNWOOD ROAD DROP OFF AND LOAD, PROCEED AND PASS HANSDRIJDOM ROAD, PROCEED STRAIGHT INTO SILVERLAKE TEMPORARY ALLOCATED TAXI RANK DROP OFF AND LOAD.

RETURN

FROM SILVERLAKE TEMPORARY ALLOCATED TAXI RANK LOAD, PROCEED AND JOIN LYNWOOD ROAD, PROCEED STRAIGHT AND TURN RIGHT INTO SIMON VER MOOTEN ROAD DROP OFF AND LOAD, PROCEED AND JOIN ZASAM STREET DROP OFF AND LOAD, PROCEED AND TURN RIGHT INTO MASAKHANE ROAD, PROCEED INTO DENNEBOOM/MAMELODI EAST TAXI RANK.

7.1.1.4 DENNEBOOM/MAMELODI EAST TAXI RANK (Origin), WATERKLOOF VIA HYPERAMA (INFORMALTAXI RANK) (Destination) - GPTSHMATA1917(1001MY1205O400052097)FROM DENNEBOOM/MAMELODI EAST TAXI RANK LOAD, PROCEED INTO MASAKHANE ROAD, DROP OFF AND LOAD PROCEED AND JOIN WATLOO ROAD, DROP OFF AND LOAD, PROCEED AND JOIN WATER MEYER STREET, DROP OFF AND LOAD, TURN LEFT INTO GLENWOOD ROAD, DROP OFF AND LOAD PROCEED AND TURN RIGHT INTO INGERSOL ROAD DROP OFF AND LOAD, PROCEED AND JOIN LOIS AVENUE DROP OFF AND LOAD, PROCEED STRAIGHT AND TURN RIGHT INTO HYPERAMA SHOPPING CENTRE DROP OFF AND LOAD.

RETURN BACK THE SAME ROUTE TO DENNEBOOM/ MAMELODI EAST TAXI RANK DROP OFF AND LOAD.

7.1.1.4 DENNEBOOM/MAMELODI EAST TAXI RANK (Origin), WATERKLOOF VIA LYNWOOD ROAD (BROOKLYN SHOPPING CENTRE) (Destination) - GPTSHMATA1918(1001MY1205O400052098)FROM DENNEBOOM/MAMELODI EAST TAXI RANK LOAD, PROCEED INTO MASAKHANE ROAD, PROCEED AND JOIN WATLOO ROAD, PROCEED AND JOIN WATER MEYER ROAD DROP OFF AND LOAD, PROCEED AND JOIN LYNBURG STREET DROP OFF AND LOAD, PROCEED AND TURN LEFT INTO GLENWOOD ROAD DROP OFF AND LOAD, TURN RIGHT INTO LYNWOOD ROAD DROP OFF AND LOAD, PROCEED STRAIGHT AND TURN LEFT INTO DUNCAN ROAD DROP OFF AND LOAD, TURN LEFT INTO CROWN STREET DROP OFF AND LOAD, PROCEED AND TURN RIGHT INTO BROOKLYN SHOPPING CENTRE DROP OFF AND LOAD.

RETURN BACK THE SAME ROUTE, DROP OFF AND LOAD.

1) AOGPGP0120865 2) M	OTIBE MOLEBATSI JACOB	3) 446 MAJANENG	SECTION, HAMMANSKRAAL,
8 MI	MOTLANA 6004115317089	TSHWANE, 015	2 SOSHANGUVE LOCAL & LONG
		DISTANCE TAX	I ASSOCIATION
4) not available New	OL	5) 1 x 15 (Seating)	
6)		Gazette Number:	GPGTSHW816 (13 Dec 2016)

ς,

7.1.) Proposed List of Routes

7.1.1.) Minibus taxi-type service

7.1.1.1. RIET-GAT TAXI RANK (MABOPANE) (Origin), SOSHANGUVE BLOCK NN (Destination) -GPTSH(SOLLDTA)3512.A1(1001KJ10020200057152)ALTERNATIVE:A1 FROM SOSHANGUVE RIETGAT MAIN TAXI RANK, LOAD, PROCEED STRAIGHT INTO CARAVAN ROAD, OFFLOAD AND LOAD, TURN LEFT BETWEEN BLOCK BB AND DD, OFFLOAD AND LOAD, TURN RIGHT INTO BLOCK DD, OFFLOAD AND LOAD, PROCEED AND MAKE A U-TURN AT END OF ROAD CIRCLE, DROP OFF AND LOAD,

RETURN

FROM BLOCK DD END OF ROAD CIRCLE, PROCEED AND TURN RIGHT BETWEEN BLOCK DD AND BB, OFFLOAD AND LOAD, PROCEED AND TURN LEFT INTO MASHAMAITE GARAGE ROAD, OFFLOAD AND LOAD, PROCEED AND TURN LEFT INTO BUITERKANT STREET, PROCEED AND TURN RIGHT INTO RIETGAT MAIN TAXI RANK, OFFLOAD AND LOAD.

- 7.1.1.2. SOSHANGUVE RIETGAT MAIN TAXI RANK (Origin), polokwane pick `n pay taxi rank (Pietersburg) (Destination) -GPTSH(SOLLDTA)3525.INP(1001OK520AJX10119560)FROM RIETGAT TAXI RANK LOAD, TURN LEFT INTO BUITEKANT STREET, TURN RIGHT INTO MASHMAID STREET, PROCEED STRAIGHT AND TURN LEFT INTO OUTLINE ROAD, PROCEED AND TURN RIGHT INTO LUCAS MANGOPE ROAD, PROCEED STRAIGHT UNTIL HAMMANSKRAAL AND TURN RIGHT INTO SAPS COLLEGE ROAD AND TURN RIGHT INTO R101, TURN LEFT INTO SECOND ROBOTS, PROCEED STRAIGHT AND TURN LEFT INTO N1 NORTH, PROCEED STRAIGHT AND PASS MANZOLE, MANTSOLE, OFF RAMP INTO MOKGOPONG, ON R101, PROCEED STRAIGHT ON MOKOPANE ON THABO MBEKI ROAD, PROCEED STRAIGHT ON R101 UNTIL POLOKWANE TURN LEFT INTO BOK STREET PROCEED STRAIGHT AND TURN RIGHT INTO RISSIK STREET,TURN RIGHT INTO PAUL KRUGER STREET UNTIL POLOKWANE PICK'N PAY TAXI RANK DROP OFF AND LOAD AND RETURN BACK SAME ROUTE TO RIETGAT TAXI RANK.
- 7.1.1.3. SOSHANGUVE RIETGAT MAIN TAXI RANK (Origin), polokwane pick `n pay taxi rank (Pietersburg) (Destination) -GPTSH(SOLLDTA)3525.A1.INP(1001OK520AJX10119561)FROM RIETGAT TAXI RANK LOAD, TURN LEFT INTO BUITEKANT STREET, TURN RIGHT INTO MASHMAID STREET, PROCEED STRAIGHT AND TURN LEFT INTO OUTLINE ROAD, PROCEED AND TURN RIGHT INTO LUCAS MANGOPE ROAD, PROCEED STRAIGHT UNTIL HAMMANSKRAAL, PROCEED STRAIGHT ON LUCAS MANGOPE TURN RIGHT INTO TEMBA SHOPPING COMPLEX AND TURN RIGHT AN DPROCEED STRAIGHT SND TURN LEFT INTO R101, PASS MOKOPONG, PROCEED STRAIGHT ON MOKOPANE ON THABO MBEKI ROAD, PROCEED STRAIGHT ON R101 UNTIL POLOKWANE TURN LEFT INTO BOK STREET PROCEED STRAIGHT AND TURN RIGHT INTO RISSIK STREET, TURN RIGHT INTO PAUL KRUGER STREET UNTIL POLOKWANE PICK'N PAY TAXI RANK DROP OFF AND LOAD AND RETURN BACK SAME ROUTE TO RIETGAT TAXI RANK.
- 7.1.1.4. SOSHANGUVE RIETGAT MAIN TAXI RANK (Origin), polokwane pick `n pay taxi rank (Pietersburg) (Destination) -GPTSH(SOLLDTA)3525.A2.INP(10010K520AJX10119562)FROM RIETGAT TAXI RANK LOAD, TURN LEFT INTO BUITEKANT STREET, TURN LEFT INTO COMMISIONER STREET, TURN LEFT INTI MOPANE STREET TUTN LEFT INTO ROOIVAAL ROAD, TURN LEFT INTO BUILT ROAD, TURN LEFT INTO LESHOF ROAD, TURN LEFT INTO WARMBATH ROAD TURN LEFT INTO MARRY HILL ROAD, TURN LEFT INTO N1 NORTH, PROCEED STRAIGHT INTO POLOKWANE PICK'N PAY TAXI RANK AND RETURN BACK SAME ROUTE TO RIETGAT TAXI RANK.
- 7.1.1.5. SOSHANGUVE RIETGAT MAIN TAXI RANK (Origin), Giyani Taxi Rank (Destination) -GPTSH(SOLLDTA)3526.INP(1001OK520AJX10119563)FROM RIETGAT TAXI RANK LOAD, TURN TURN LEFT INTO BUITEKANT STREET, TURN RIGHT INTO MASHMAID STREET, PROCEED STRAIGHT AND TURN LEFT INTO OUTLINE ROAD, PROCEED AND TURN RIGHT INTO LUCAS MANGOPE ROAD, PROCEED STRAIGHT UNTIL HAMMANSKRAAL AND TURN RIGHT INTO SAPS COLLEGE ROAD AND TURN RIGHT INTO R101, TURN LEFT INTO SECOND ROBOTS, PROCEED STRAIGHT AND TURN LEFT INTO N1 NORTH, PROCEED STRAIGHT AND PASS MANZOLE, MANTSOLE, OFF RAMP INTO MOKGOPONG, ON R101, PROCEED STRAIGHT ON MOKOPANE ON THABO MBEKI ROAD,PROCEED STRAIGHT ON R101 UNTIL POLOKWANE, PROCEED STRAIGHT IN GROBLER STREET, TURN LEFT INTO MOEKETSI ROAD, PROCEED STRIGHT INTO MAPALOLE AND PROCEED STRAIGHT INTO MAPAPATI VILLAGE, TURN RIGHT INTO GIYANE TAXI RANK LOFF LOAD AND LOAD AND RETURN BACK SAME ROUTE TO RIETGAT TAXI RANK.
- 7.1.1.6. SOSHANGUVE RIETGAT MAIN TAXI RANK (Origin), Kwamhlanga NU (Kwamahlanga) (Destination) -GPTSH(SOLLDTA)3527(10010K8201D510119564)3527 FROM RIETGAT TAXI RANK LOAD TURN RIGHT INTO BUITEKANT STREET TURN LEFT INTO COMMISIONER TURNLEFT INTO MOPANE ROAD, TURN RIGHT INTO M35 SOUTPAN ROAD, TRUN LEFT INTO ROOIVAAL ROAD, TURN LEFT INTI WARMBATH ROAD, TURN LEFT INTO VAALMASDAL ROAD AND PASS VAALMANSDAL MILITARY BASE, PROCEED STRAIGHT AND TURN RIGHT INTO 573 ROAD MOLOTO ROAD, PROCEED STRAIGHT AND PASS MOLOTO PROCEED AND TURN INTO KWAMHLANGA TAXI RANK FROP OFF AND LOAD AND RETURN BACK SAME ROUTE TO RIETGAT TAXI RANK.

7.1.1.7. RIET-GAT TAXI RANK (MABOPANE) (Origin), SOSHANGUVE BLOCK K, L AND M ENDING AT CIRCUIT OFFICE (Destination) - GPTSH(SOLLDTA)3501.A4(1001KJ10020X00056674)ALTERNATIVE:A4 FROM RIETGAT MAIN TAXI RANK, LOAD, TURN RIGHT INTO BUITERKANT STREET, PROCEED AND TURN RIGHT UNTIL BLOCK K (POWER STATION) PROCEED WITHIN BLOCK K, PROCEED AND PASS MASHIGO FUNERAL UNDERTAKER, PROCEED TURN RIGHT AT KALALA SHOPPING CENTRE (HILTOP), PROCEED STRAIGHT UNTIL T.JUNCTION AND TURN LEFT INTO T.U.T ROAD, TURN RIGHT AND PROCEED TOWARDS T.U.T MAIN GATE, PROCEED AND TURN LEFT INTO PHILLIP ROAD, DROP OFF AND LOAD, TURN RIGHT INTO BLOCK V V, PROCEED WITHIN BLOCK V V, TURN RIGHT INTO PHILLIP ROAD, PROCEED UNTIL TRANSFER ROAD, DROP OFF AND LOAD,

PROCEED STRAIGHT AND RETURN BACK TO RIERGAT MAIN TAXI RANK.

7.1.1.8. RIET-GAT TAXI RANK (MABOPANE) (Origin), SOSHANGUVE EXTENTION 10, 12 AND 13 (Destination) -GPTSH(SOLLDTA)3523.A1(1001KJ10021C00056744)ALTERNATIVE: FROM RIETGAT MAIN TAXI RANK, LOAD, TURN RIGHT INTO BUITERKANT STREET, TURN RIGHT INTO RUTH FIRST STREET, OFFLOAD AND LOAD, TURN LEFT INTO M17, OFFLOAD AND LOAD, PROCEED STRAIGHT BETWEEN BLOCK TT AND EXTENTION 1, OFFLOAD AND LOAD, PROCEED AND TURN LEFT IKNTO HEBRON ROAD, OFFLOAD AND LOAD, TURN LEFT INTO EXTENTION 13 AND 12, DROP OFF AND LOAD, PROCEED AND TURN LEFT INTO EXTENTION 10, DROP OFF AND LOAD, PROCEED AND TURN RIGHT INTO KGETHEGO DAY CARE CENTRE ROAD, OFFLOAD AND LOAD, PROCEED TO AYANDA DAY CARE CENTRE, OFFLOAD AND LOAD, RETURN BACK USING THE SAME ROUTE.

7.1.1.9. RIET-GAT TAXI RANK (MABOPANE) (Origin), SOSHANGUVE EXTENTION 1 (Destination) -GPTSH(SOLLDTA)3523.A2(1001KJ10021D00056745)ALTERNATIVE: FROM RIETGAT MAIN TAXI RANK, LOAD, TURN RIGHT INTO BUITERKANT STREET, TURN RIGHT INTO RUTH FIRST ROAD, TURN LEFT INTO M17, TURN RIGHT AT FOURWAY STOP, PROCEED AND ENTER EXTENTION 1, DROP OFF AND LOAD, RETURN.

FROM SOSHANGUVE EXTENSION 1, LOAD, PROCEED STRAIGHT INTO HEBRON ROAD, OFFLOAD AND LOAD, PROCEED AND TURN LEFT INTO M17, PROCEED AND TURN RIGHT INTO RUTH FIRST ROAD, PROCEED AND TURN LEFT INTO BUITEKANT STREET, PROCEED AND TURN LEFT INTO RIETGAT MAIN TAXI RANK,

7.1.1.1 RIET-GAT TAXI RANK (MABOPANE) (Origin), WONDERBOOM STATION MAIN TAXI RANK (Destination) -GPTSH(SOLLDTA)3524(1001KJ1001U300056747)FROM RIETGAT MAIN TAXI RANK, LOAD, TURN RIGHT INTO BUITERKANT STREET, TURN LEFT INTO COMMISIONER STREET, OFF- RAMP INTO R566 (ROSSLYN ROAD), TURN RIGHT INTO WILLEM KRUYWAGEL ROAD, DROP OFF AND LOAD, PROCEED AND TURN LEFT INTO DAAN DEWAT NEL ROAD, OFFLOAD AND LOAD, PROCEED AND TURN LEFT INTO GERRIET MARITZ STREET, OFFLOAD AND LOAD, PROCEED AND TO OK SHOPPING COMPLEX, OFFLOAD AND LOAD, PROCEED INTO GERITZ MARITZ STREET, OFFLOAD AND LOAD, TURN RIGHT INTO KOOS DELAREY STREET, OFFLAOD AND LOAD, TURN LEFT INTO RACHEL- DE BEER STREET, DROP OFF AND LOAD, PROCEED UNTIL WONDERBOOOM STATION MAIN TAXI RANK, DROP OFF AND LOAD.

RETURN:

FROM WONERBOOM MAIN TAXI RANK, LOAD, TURN RIGHT INTO RACHEL DE-BEER STREET, TURN LEFT INTO KOOS DELAREY ROAD, PROCEED AND TURN RIGHT INTO DAAN DE-WET NEL SREET, TURN LEFT INTO WILLEM KRYWAGEL ROAD, TURN RIGHT AND JOIN R566, PROCEED AND ON RAMP LEFT ONTO R80, PROCED INTO COMMISSIONER STREET, OFFLOAD, TURN RIGHT INTO BUITERKANT STREET, OFFLOAD, PROCEED AND TURN LEFT INTO RIETGAT MAIN TAXI RANK, OFFLOAD AND LAOD,

7.1.1.1 SOSHANGUVE RIETGAT MAIN TAXI RANK (Origin), SOSHANGUVE BLOCK F, G AND H. (TRANSFER) (Destination) -GPTSH(SOLLDTA)3501(1001OK10020W00056661)FROM RIETGAT MAIN TAXI RANK, LOAD, TURN RIGHT INTO BUITEKANT STREET, TURN LEFT INTO F WEST ROUTE, PROCEED STRAIGHT, TURN LEFT INTO OLD OFFICE ROAD, AT 3 WAY STOP TURN LEFT INTO TOTAL GARAGE ROAD BLOCK F, PROCEED STRAIGHT BETWEEN BLOCK F AND H, PROCEED STRAIGHT PASS FALALA UNTIL ENGEN GARAGE, BLOCK CC. RETURN BACK LOADING AND OFFLOADING, TURN LEFT INTO VILAKAZI ROAD, PROCEED STRAIGHT AND TURN RIGHT INTO COLLEGE ROAD PROCEED STRAIGHT UNTIL TRANSFER, DROP OFF AND LOAD ALONG THE ROUTE.

RETURN BACK THE SAME ROUTE TO RIETGAT MAIN TAXI RANK.

7.1.1.1 RIET-GAT TAXI RANK (MABOPANE) (Origin), PRETORIA BLOED STREET RETAIL PARK MAIN TAXI RANK (Destination) - GPTSH(SOLLDTA)3505(1001KJ1001MX00056687)FROM RIETGAT MAIN TAXI RANK, LOAD, TURN RIGHT INTO BUITERKANT STREET, PROCEED AND TURN LEFT INTO COMMISIONER STREET, PROCEED STRAIGHT INTO R80, PROCEED STRAIGHT AND TURN RIGHT INTO DF MALAN ROAD, TURN LEFT INTO BOOM STREET, OFFLOAD, TURN RIGH INTO SCHURBAT STREET, DROP OFF ONLY, TURN LEFT INTO VERMEULEN STREET, DROP OFF, TURN LEFT INTO VAN DER- WALT STREET, DROP OFF ONLY, TURN RIGHT INTO BOOM STREET, DROP OFF, TURN RIGHT INTO PRINSLO STREET, TURN RIGHT INTO BLOED STREET, PROCEED AND

TURN RIGHT INTO BLOED STREET RETAIL PARK MAIN TAXI RANK. DROP OFF AND LOAD.

RETURN :

FROM BLOED MAIN TAXI RANK, LOAD, TURN RIGHT INTO BLOED STREET, TURN RIGHT INTO DF MALAN ROAD, TURN LEFT INTO R80, PROCEED STRAIGHT INTO COMMISSIONER STREET, PROCEED AND TURN RIGHT INTO BUITERKANT STREET, PROCEED AND TURN LEFT IINTO RIETGAT MAIN TAXI RANK. DROP OFF.

7.1.1.1 RIET-GAT TAXI RANK (MABOPANE) (Origin), PRETORIA BLOED STREET RETAIL PARK MAIN TAXI RANK (Destination) - GPTSH(SOLLDTA)3505.A1(1001KJ1001MX00056690)A1 ALTERNATIVE:A1 FROM RIETGAT MAIN TAXI RANK, LOAD, TURN RIGHT INTO BUITERKANT STREET, PROCEED AND TURN LEFT INTO COMMISIONER STREET, PROCEED STRAIGHT INTO R80, PROCEED STRAIGHT AND TURN RIGHT INTO DF MALAN ROAD, TURN LEFT INTO BOOM STREET, OFFLOAD, TURN RIGHT INTO SCHUBARD STREET, OFFLOAD, TURN LEFT INTO VERMEULEN STREET, OFFLOAD, TURN LEFT INTO DU TOIT STREET, OFFLOAD, PROCEED AND TURN LEFT INTO BLOED STREET, OFFLOAD, PROCEED AND TURN RIGHT INTO BLOED STREET RETAIL PARK MAIN TAXI RANK, DROP OFF AND LOAD.

RETURN :

FROM BLOED MAIN TAXI RANK, LOAD, TURN RIGHT INTO BLOED STREET, TURN RIGHT INTO DF MALAN ROAD, TURN LEFT INTO R80, PROCEED STRAIGHT INTO COMMISSIONER STREET, PROCEED AND TURN RIGHT INTO BUITERKANT STREET, PROCEED AND TURN LEFT IINTO RIETGAT MAIN TAXI RANK. DROP OFF.

7.1.1.1 RIET-GAT TAXI RANK (MABOPANE) (Origin), WONDERPARK SHOPPING COMPLEX TAXI RANK (Destination) -GPTSH(SOLLDTA)3504(1001KJ1001UM00056697)FROM RIETGAT MAIN TAXI RANK, LOAD, TURN RIGHT INTO BUITEKANT STREET, PROCEED AND PASS COMMISIONER STREET, TURN RIGHT INTO RUTH FIRST STREET, TURN LEFT INTO M17, TURN LEFT INTO M20 (HEBRON ROAD), PROCEED AND TURN RIGHT INTO M20 (ROSSLYN ROAD), TURN RIGHT INTO PIET PRETORIUS STREET, PROCEED AND TURN LEFT INTO DE-WAAL STREET, TURN RIGHT INTO DOREEN LAAN STREEET, TURN LEFT INTO FIRST AVENUE, TURN RIGHT INTO REGINALD LAAN STREET, TURN LEFT INTO DALE LAAN, DROP OFF AND LOAD, PROCEED TO AKASIA MUNICIPALITY OFFICES, OFFLOAD AND LOAD, TURN RIGHT INTO HENDRICK STREET, TURN LEFT INTO WONDERPARK SHOPPING COMPLEX, OFFLOAD AND LOAD.

RETURN BACK USING THE SAME ROUTE.

7.1.1.1 RIET-GAT TAXI RANK (MABOPANE) (Origin), PRETORIA BLOED STREET RETAIL PARK MAIN TAXI RANK (Destination) - GPTSH(SOLLDTA)3505.A4(1001KJ1001MX00056702)ALTERNATIVE:A4 FROM RIETGAT MAIN TAXI RANK, LOAD, TURN RIGHT INTO BUITERKANT STREET, PROCEED AND TURN LEFT INTO COMMISIONER STREET, PROCEED STRAIGHT INTO R80, PROCEED AND TURN RIGHT INTO DF MALAN ROAD, TURN LEFT INTO BOOM STREET, OFFLOAD, PROCEED AND TURN RIGHT INTO PAUL KRUGER, OFFOAD, TURNLEFT INTO VERMEULIN STREET, OFFLOAD, TURN LEFT INTO VANDER WALT STREET, OFFLOAD, TURN RIGHT INTO BOOM STREET, OFFLOAD, TURN RIGHT INTO PRINSLO STREET, PROCEED AND TURN RIGHT INTO BLOED STREET RATEIL PARK MAIN TAXI RANK.

RETURN :

FROM BLOED MAIN TAXI RANK, LOAD, TURN RIGHT INTO BLOED STREET, TURN RIGHT INTO DF MALAN ROAD, TURN LEFT INTO R80, PROCEED STRAIGHT INTO COMMISSIONER STREET, PROCEED AND TURN RIGHT INTO BUITERKANT STREET, PROCEED AND TURN LEFT IINTO RIETGAT MAIN TAXI RANK. DROP OFF.

7.1.1.1 RIET-GAT TAXI RANK (MABOPANE) (Origin), PRETORIA BLOED STREET RETAIL PARK MAIN TAXI RANK (Destination) - GPTSH(SOLLDTA)3505.A5(1001KJ1001MX00056709)ALTERNATIVE :A5 FROM RIETGAT MAIN TAXI RANK, LOAD, TURN RIGHT INTO BUITERKANT STREET, PROCEED AND TURN LEFT INTO COMMISIONER STREET, PROCEED STRAIGHT INTO R80, PROCEED AND OFF-RAMP LEFT INTO BREMMER STREET, OFFLOAD, PROCEED AND TURN LEFT INTO MOOT STREET, OFFLOAD, TURN RIGHT INTO DF MALAN ROAD, OFFLOAD, PROCEED AND TURN LEFT INTO BOOM STREET, OFFLOAD, PROCEED AND TURN RIGHT INTO PRINSLO STREET, OFFLOAD, TURN RIGHT INTO BLOED STREET, PROCEED AND TURN RIGHT INTO BLOED STREET MAIN TAXI RANK.

RETURN :

FROM BLOED MAIN TAXI RANK, LOAD, TURN RIGHT INTO BLOED STREET, TURN RIGHT INTO DF MALAN ROAD, TURN LEFT INTO R80, PROCEED STRAIGHT INTO COMMISSIONER STREET, PROCEED AND TURN RIGHT INTO BUITERKANT STREET, PROCEED AND TURN LEFT IINTO RIETGAT MAIN TAXI RANK. DROP OFF.

7.1.1.1 SOSHANGUVE RIETGAT MAIN TAXI RANK (Origin), SOSHANGUVE BLOCK F, G AND H. (TRANSFER) (Destination) -

GPTSH(SOLLDTA)3501.A1(1001OK10020W00056663)ALTERNATIVE :A1

FROM RIETGAT MAIN TAXI RANK, LOAD, PROCEED STRAIGHT INTO CARAVAN ROAD, TURN RIGHT INTO BLOCK AA, DROP OFF AND LOAD, PROCEED INTO NYATHIKAZI ROAD. DROP OFF AND LOAD, PROCEED AND TURN LEFT INTO BUITEKANT STREET, DROP OFF AND LOAD, TURN LEFT INTO F WEST ROAD, DROP OFF AND LOAD, PROCEED STRAIGHT AND TURN LEFT INTO OLD OFFICE ROAD, AT 3 WAY STOP TURN LEFT INTO TOTAL GARAGE ROAD BLOCK F, PROCEED STRAIGHT BETWEEN BLOCK F AND H, PROCEED STRAIGHT PASS FALALA UNTIL ENGEN GARAGE, BLOCK CC. RETURN BACK LOADING AND OFFLOADING, TURN LEFT INTO VILAKAZI ROAD, PROCEED STRAIGHT AND TURN RIGHT INTO COLLEGE ROAD PROCEED STRAIGHT UNTIL TRANSFER, DROP OFF AND LOAD ALONG THE ROUTE.

7.1.1.1 RIET-GAT TAXI RANK (MABOPANE) (Origin), SOSHANGUVE BLOCK K, L AND M ENDING AT CIRCUIT OFFICE (Destination) - GPTSH(SOLLDTA)3501.A3(1001KJ10020X00056672)ALTERNATIVE:3 FROM RIETGAT MAIN TAXI RANK, LOAD, TURN RIGHT INTO BUITERKANT STREET, PROCEED AND TURN RIGHT INTO BLOCK K, DROP OFF AND LOAD, PROCEED STRAIGHT INTO BLOCK M, DROP OFF AND LOAD, PROCEED UNTIL SOSHANGUVE TSHWANE UNIVERSITY OF TECHNOLOGY, DROP OFF AND LOAD, TURN RIGHT INTO T.U.T ROAD, PROCEED UNTIL CIRCUIT OFFICE, DROP OFF AND LOAD.

RETURN:

FROM CIRUIT OFFICE, LOAD, PROCEED STRAIGHT UNTIL T.U.T MAIN GATE, DROP OFF AND LOAD, PROCEED AND TURN RIGHT INTO PHILLIP ROAD, TURN RIGHT INTO BLOCK V V, PROCEED WITHIN BLOCK V V, TURN RIGHT INTO PHILLIP ROAD, PROCEED UNTIL TRANSFER ROAD, DROP OFF AND LOAD, PROCEED STRAIGHT AND RETURN BACK TO RIERGAT MAIN TAXI RANK.

7.1.1.1 RIET-GAT TAXI RANK (MABOPANE) (Origin), SOSHANGUVE BLOCK HH (Destination) -GPTSH(SOLLDTA)3510(1001KJ10021100056710)FROM RIETGAT MAIN TAXI RANK, LOAD, TURN LEFT INTO BUITEKANT STREET, PROCEED TO BLOCK IA TO FF, DROP OFF AND LOAD, PROCEED TO BLOCK LL AND GG, OFFLOAD AND LOAD, PROCEED TO BLOCK JJ AND HH, DROP OFF AND LOAD, TURN RIGHT INTO BLOCK HH, DROP OFF AND LOAD,

RETURN:

FROM SOSHANGUVE BLOCK HH, LOAD, PROCEED AND TURN LEFT INTO LERATO BOTTLE STORE ROAD, OFFLOAD AND LOAD, TURN LEFT INTO BUITEKANT STREET, LOAD AND OFFLOAD, PROCEED AND TURN RIGHT INTO RIETGAT MAIN TAXI RANK.

7.1.1.2 SOSHANGUVE RIETGAT MAIN TAXI RANK (Origin), SOSHANGUVE BLOCK F, G AND H. (TRANSFER) (Destination) -GPTSH(SOLLDTA)3501.A2(10010K10020W00056711)ALTERNATIVE : FROM REITGAT MAIN TAXI RANK, LOAD, TURN RIGHT INTO BUITEKANT STREET, TURN LEFT AT GARDEN CENTRE, PROCEED STRAIGHT AND TURN LEFT INTO TOTAL GARAGE ROAD, PROCEED AND TURN RIGHT INTO HALALA ROAD, TURN RIGHT INTO COLLEGE ROAD. PROCEED STRAIGHT UNTIL TRANSFER, DROP OFF AND LOAD ALONG THE ROUTE.

RETURN BACK THE SAME ROUTE TO RIETGAT MAIN TAXI RANK.

7.1.1.2 RIET-GAT TAXI RANK (MABOPANE) (Origin), AKASIA STATION MAIN TAXI RANK (Destination) -GPTSH(SOLLDTA)3503(1001KJ10020Y00056685)FROM RIETGAT MAIN TAXI RANK, LOAD, TURN RIGHT INTO BUITEKANT STREET, PROCEED AND PASS COMMISIONER STREET, TURN RIGHT INTO RUTH FIRST STREET, TURN LEFT INTO M17, TURN LEFT INTO M20 (HEBRON ROAD), PROCEED AND TURN RIGHT INTO M20 (ROSSLYN ROAD), TURN RIGHT INTO PIET PRETORIUS STREET, PROCEED AND TURN LEFT INTO DE-WAAL STREET, TURN RIGHT INTO DOREEN LAAN STREEET, PROCEED AND TURN LEFT INTO FRED OTTO STREET, PROCEED AND ENTER AKASIA STATION MAIN TAXI RANK, DROP OFF AND LOAD.

RETURN USING SAME ROUTE

7.1.1.2 RIET-GAT TAXI RANK (MABOPANE) (Origin), ROSSLYN MAIN TAXI RANK (Destination) -GPTSH(SOLLDTA)3502(1001KJ1001Q600056680)NO INFORMATION ON ARTA FORM FROM REITGAT MAIN TAXI RANK, LOAD, TURN RIGHT INTO BUITERKANT STREET, PROCEED AND PASS COMMISIONER STREET, TURN RIGHT INTO RUTH FIRST STREET, TURN LEFT INTO M17, TURN LEFT INTO M20 (HEBRON ROAD), PROCEED AND TURN RIGHT INTO M20 (ROSSLYN ROAD), TURN RIGHT INTO KITSHOFF STREET, DROP OFF ONLY, TURN LEFT INTO PIET RAUTERNBACH STREET, DROP OFF ONLY, TURN LEFT INTO R566, DROP OFF, TURN RIGHT INTO HARDIE MULLER STREET, DROP OFF, PROCEED AND TURN RIGHT INTO FRANCE DU TOIT STREET, DROP OFF, PROCEED UNTIL BMW FACTORY, DROP OFF, TURN RIGHT INTO COR DELFOS STREET, DROP OFF, TURN RIGHT INTO HENDRIC VAN ECK STREET, DROP OFF, PROCEED AND TURN RIGHT INTO ERNEST OPPENHEIMER STREET, DROP OFF, PROCEED AND TURN LEFT INTO HILIUM STREET, DROP OFF, PROCEED AND TURN RIGHT INTO M20 (ROSSLYN ROAD), PROCEED AND TURN RIGHT INTO PIET PRETORIUS STREET, PROCEED AND TURN RIGHT INTO M20 (ROSSLYN ROAD), PROCEED AND TURN RIGHT INTO PIET

RETURN

FROM ROSSLYN MAIN TAXI RANK, TURN LEFT INTO PIET PRETORIUS STREET, TURN LEFT INTO M20 ROSSLYN ROAD, PROCEED AND TURN LEFT M20 (HEBRON ROAD), TURN RIGHT INTO M17, PROCEED AND TURN RIGHT INTO RUTH FIRST ROAD, TURN LEFT INTO BUITEKANT STREET, PROCEED STRAIGHT TO RIETGAT MAIN TAXI RANK DROP OFF AND LOAD.

7.1.1.2 RIET-GAT TAXI RANK (MABOPANE) (Origin), PRETORIA BLOED STREET RETAIL PARK MAIN TAXI RANK (Destination) - GPTSH(SOLLDTA)3505.A2(1001KJ1001MX00056712)ALTERNATIVE: FROM RIETGAT MAIN TAXI RANK, LOAD, TURN RIGHT INTO BUITERKANT STREET, PROCEED AND TURN LEFT INTO COMMISIONER STREET, PROCEED STRAIGHT INTO R80, PROCEED STRAIGHT AND TURN RIGHT INTO DF MALAN, TURN LEFT INTO BOOM STREET, DROP OFF, TURN RIGH INTO SCHURBAT STREET, DROP OFF ONLY, TURN LEFT INTO VERMEULEN STREET, DROP OFF, PROCEED STRAIGHT AND TURN LEFT INTO BEATRIX STREET, DROP OFF, TURN RIGHT INTO DR SAVAGE ROAD, DROP OFF, PROCEED AND TURN RIGHT INTO BLOED STREET, DROP OFF, PROCEED AND TURN RIGHT INTO BLOED STREET MAIN TAXI RANK, DROP OFF AND LOAD.

RETURN :

FROM BLOED MAIN TAXI RANK, LOAD, TURN RIGHT INTO BLOED STREET, TURN RIGHT INTO DF MALAN ROAD, TURN LEFT INTO R80, PROCEED STRAIGHT INTO COMMISSIONER STREET, PROCEED AND TURN RIGHT INTO BUITERKANT STREET, PROCEED AND TURN LEFT IINTO RIETGAT MAIN TAXI RANK. DROP OFF.

7.1.1.2 RIET-GAT TAXI RANK (MABOPANE) (Origin), PRETORIA BLOED STREET RETAIL PARK MAIN TAXI RANK (Destination) - GPTSH(SOLLDTA)3505.A3(1001KJ1001MX00056713)ALTERNATIVE : FROM RIETGAT MAIN TAXI RANK, LOAD, TURN RIGHT INTO BUITERKANT STREET, PROCEED AND TURN LEFT INTO COMMISIONER STREET, PROCEED UNTIL R80, PROCEED STRAIGHT AND TURN RIGHT INTO DF MALAN ROAD, TURN LEFT INTO BOOM STREET, OFFLOAD, TURN RIGHT INTO SCHURBAT STREET, DROP OFF ONLY, TURN LEFT INTO VERMEULEN STREET, OFFLOAD, PROCEED AND TURN LEFT INTO BEATRIX STREET, OFFLOAD, PROCEED AND TURN LEFT INTO PROES STREET, OFFLOAD, TURN RIGHT INTO DU TOIT STREET, OFFLOAD, PROCEED STRAIGHT AND JOIN BLOED STREET, TURN RIGHT INTO BLOED STREET MAIN TAXI RANK. DROP OFF AND LOAD.

RETURN :

FROM BLOED MAIN TAXI RANK, LOAD, TURN RIGHT INTO BLOED STREET, TURN RIGHT INTO DF MALAN ROAD, TURN LEFT INTO R80, PROCEED STRAIGHT INTO COMMISSIONER STREET, PROCEED AND TURN RIGHT INTO BUITERKANT STREET, PROCEED AND TURN LEFT IINTO RIETGAT MAIN TAXI RANK. DROP OFF.

7.1.1.2 RIET-GAT TAXI RANK (MABOPANE) (Origin), PRETORIA BELLE OMBRE MAIN TAXI RANK (Destination) -GPTSH(SOLLDTA)3506(1001KJ1001R800056714)FROM RIETGAT MAIN TAXI RANK, LOAD, TURN RIGHT INTO BUITERKANT STREET, PROCEED AND TURN LEFT INTO COMMISIONER STREET, PROCEED STRAIGHT INTO R80, OFF RAMP AND TURN LEFT INTO BREMMER STREET, OFFLOAD, PROCEED AND TURN LEFT INTO MOOT STREET, OFFLOAD, TURN RIGHT INTO DF MALAN ROAD, OFFLOAD, PROCEED AND TURN LEFT INTO BOOM STREET, OFFLOAD, PROCEED AND TURN LEFT INTO PORTGITER STREET, OFFLOAD, PROCEED AND TURN RIGHT INTO BELLE OMBRE PLAZA MAIN TAXI RANK, DROP OFF AND LOAD.

RETURN :

FROM BELLE OMBRE PLAZA MAIN TAXI RANK, LOAD, PROCEED STRAIGHT INTO SCHUBARD STREET, TURN RIGHT INTO BLOED STREET, PROCEED AND TURN RIGHT INTO DF MALAN ROAD, PROCEED AND TURN LEFT INTO R80, PROCEED STRAIGHT INTO COMMISSIONER STREET, OFFLOAD, PROCEED AND TURN RIGHT INTO BUITERKANT STREET, OFFLOAD, PROCEED AND TURN LEFT INTO RIETGAT MAIN TAXI RANK.

7.1.1.2 RIET-GAT TAXI RANK (MABOPANE) (Origin), BELLE OMBRE STATION MAIN TAXI RANK (Destination) -GPTSH(SOLLDTA)3506.A1(1001KJ1001RA00056715)ALTERNATIVE: FROM RIETGAT MAIN TAXI RANK, LOAD, TURN RIGHT INTO BUITERKANT STREET, PROCEED AND TURN LEFT INTO COMMISIONER STREET, PROCEED STAIGHT INTO R80, OFF RAMP AND TURN LEFT INTO BREMMER STREET, OFFLOAD, PROCEED AND TURN LEFT INTO MOOT STREET, OFFLOAD, TURN RIGHT INTO DF MALAN ROAD, OFFLOAD, PROCEED AND TURN LEFT INTO BOOM STREET, OFFLOAD, PROCEED AND TURN LEFT INTO COWIE STREET, PROCEED AND TURN RIGHT INTO BELLE OMBRE STATION MAIN TAXI RANK, DROP OFF AND LOAD.

RETURN:

FROM BELLE OMBRE MAIN TAXI RANK, LOAD, TURN LEFT INTO COWIE STREET, TURN RIGHT INTO BLOED STREET, PROCEED AND TURN RIGHT INTO DF MALAN ROAD, TURN LEFT INTO MABOPANE HIGH-WAY (R80), PROCEED STAIGHT INTO COMMISIONER STREET, OFFLOAD, PROCEED AND TURN RIGHT INTO BUITERKANT STREET, OFFLOAD, PROCEED AND TURN LEFT INTO RIETGAT MAIN TAXI RANK, DROP OFF AND LOAD.

7.1.1.2 RIET-GAT TAXI RANK (MABOPANE) (Origin), Ga-Rankuwa Hospital (Ga-Rankuwa) (Destination) -GPTSH(SOLLDTA)3522.A2(1001KJ1000MP00056741)ALTERNATIVE: FROM REITGAT MAIN TAXI RANK, LOAD, TURN RIGHT INTO BUITERKANT STREET, TURN RIGHT INTO RUTH FIRST ROAD, TURN LEFT INTO M17, PROCEED STRAIGHT AND TURN RIGHT INTO GEORGE MOKHARI ROAD, PROCEED AND TURN RIGHT INTO GEORGE MOKHARI MAIN TAXI RANK ENTER MAIN TAXI RANK, DROP OFF AND LOAD,

RETURN BACK USING THE SAME ROUTE.

7.1.1.2 RIET-GAT TAXI RANK (MABOPANE) (Origin), SOSHANGUVE EXTENSION 10 (Destination) -

GPTSH(SOLLDTA)3523(1001KJ10021B00056742)FROM REITGAT MAIN TAXI RANK, LOAD, TURN RIGHT INTO BUITEKANT STREET, TURN RIGHT INTO RUTH FIRST ROAD, TURN LEFT INTO M17, TURN LEFT INTO BLOCK TT SHOPPING COMPLEX, PROCEED TO REFITLHILEPELE PRIMARY SCHOOL, OFFLOAD AND LOAD, TURN RIGHT INTO COLLEN TAVERN, OFFLOAD AND LOAD, TURN LEFT INTO MADIBA PRIMARY SCHOOL, OFFLOAD AND LOAD, PROCEED AND PASS DITAUNG SECTION NEXT TO ZCC CHURCH, TURN RIGHT INTO EXTENTION 3, OFFLOAD AND LOAD, PROCEED STRAIGHT UNTIL M20 CROSS ROAD, TURN RIGHT INTO KOPANONG RAILWAY STATION, DROP OFF AND LOAD, TURN RIGHT INTO SOSHANGUVE EXTENTION 4, DROP OFF AND LOAD, PROCEED TO PHOMOLONG STATION, OFFLOAD AND LOAD, TURN LEFT INTO M20, PROCEED UNTIL SOSHANGUVE EXTENTION 5, DROP OFF AND LOAD, TURN LEFT INTO SOSHANGUVE EXTENTION 9, DROP OFF AND LOAD, TURN RIGHT INTO EXTENTION 10, DROP OFF AND LOAD, PROCEED STRAIGHT AND PASS TUMISANG DAY CARE CENTRE, PROCEED TO BOIPELO DAY CARE CENTRE, DROP OFF AND LOAD, PROCEED TO KGETHEGO DAY CARE CENTRE, DROP OFF AND LOAD, PROCEED TO AYANDA PRIMARY SCHOOL. OFFLOAD AND LOAD, PROCEED TO NEW SOUTH AFRICA HARDWARE, OFFLOAD AND LOAD, TURN LEFT INTO SOSHANGUVE EXTENTION 2, OFFLOAD AND LOAD, PROCEED AND TURN RIGHT INTO ITUMELENG PRIMARY SCHOOL ROAD, DROP OFF AND LOAD, TURN LEFT INTO SEKHIKHUNI STREET, PROCEED STRAIGHT AND JOIN M17. DROP OFF AND LOAD.

RETURN BACK THE SAME ROUTE

7.1.1.2 RIET-GAT TAXI RANK (MABOPANE) (Origin), PRETORIA BLOED STREET RETAIL PARK MAIN TAXI RANK (Destination) - GPTSH(SOLLDTA)3507(1001KJ1001MX00056716)FROM RIETGAT MAIN TAXI RANK, LOAD, TURN RIGHT INTO BUITERKANT STREET, PROCEEED AND TURN LEFT INTO COMMISIONER STREET, PROCEED STRAIGHT INTO R80, TURN LEFT INTO MOPANE ROAD, TURN RIGHT INTO SOUTPAN ROAD (M35), OFFLOAD, PROCEEED TO ONDERSTERPOORT HOSPITAL, OFFLOAD, TURN LEFT INTO R566, PROCEED AND TURN RIGHT INTO M1 SOUTH, PROCEED TO PRETORIA ROAD, DROP OFF AND LOAD, PROCEED AND TURN RIGHT INTO PAUL KRUGER STREET, OFFLOAD AND LOAD, TURN LEFT INTO BOOM STREET, OFFLOAD, TURN RIGHT INTO PRINSLOO STREET, OFFLOAD, TURN RIGHT INTO BLOED STREET, PROCEED AND TURN RIGHT INTO BLOED STREET MAIN TAXI RANK, DROP OFF AND LOAD.

RETURN:

FROM BLOED STREET MAIN TAXI RANK, LOAD, TURN RIGHT INTO BLOED STREET, TURN RIGHT INTO PAUL KRUGER STREET, PROCEED STRAIGHT INTO MANSFIELD ROAD OR PAULKRUGER STREET, OFFLOAD, PROCEED AND STRAIGHT INTO DF MALAN ROAD, TURN LEFT INTO R566, TURN RIGHT INTO M35 (SOUTPAN ROAD), OFFLOAD, TURN LEFT INTO MOPANE ROAD, OFFLOAD, TURN RIGHT INTO COMMISIONER STREET, OFFLOAD, PROCEED AND TURN RIGHT INTO BUITERKANT STREET, OFFLOAD, PROCEED AND TURN LEFT INTO RIETGAT MAIN TAXI RANK.

7.1.1.3 RIET-GAT TAXI RANK (MABOPANE) (Origin), PRETORIA BLOED STREET RETAIL PARK MAIN TAXI RANK (Destination) - GPTSH(SOLLDTA)3507.A1(1001KJ1001MX00056717)ALTERNATIVE: FROM RIETGAT MAIN TAXI RANK, LOAD, TURN RIGHT INTO BUITERKANT STREET, PROCEEED, TURN LEFT INTO COMMISIONER STREET, PROCEED STRAIGHT INTO R80, TURN LEFT INTO MOPANE ROAD, TURN RIGHT INTO SOUTPAN ROAD (M35), OFFLOAD, PROCEED TO ONDERSTERPOORT HOSPITAL, OFFLOAD, TURN LEFT INTO R556, PROCEED AND TURN RIGHT INTO M1, PROCEED AND PASS PRETORIA ROAD, DROP OFF AND LOAD, PROCEED AND TURN RIGHT INTO PAUL KRUGER STREET, DROP OFF AND LOAD, PROCEED AND TURN LEFT INTO VERMEULIN STREET, OFFLOAD, TURN LEFT INTO VAN DER WALT STREET, OFFLOAD, TURN RIGHT INTO BOOM STREET, OFFLOAD, TURN RIGHT INTO PRINSLOO STREET, OFFLOAD, PROCEED AND TURN RIGHT INTO BLOED STREET RETAIL PARK MAIN TAXI RANK, DROP OFF AND LOAD.

RETURN:

FROM BLOED STREET MAIN TAXI RANK, LOAD, TURN RIGHT INTO BLOED STREET, TURN RIGHT INTO PAUL KRUGER STREET, PROCEED STRAIGHT INTO MANSFIELD ROAD OR PAUL KRUGER STREET, PROCEED STRAIGHT INTO DF MALAN ROAD, TURN LEFT INTO R566, TURN RIGHT INTO M35 SOUTPAN ROAD, OFFLOAD, TURN LEFT INTO MOPANE ROAD, OFFLOAD, TURN RIGHT INTO COMMISIONER STREET, OFFLOAD, PROCEED AND TURN RIGHT INTO BUITERKANT STREET OFFLOAD, PROCEED AND TURN LEFT INTO RIETGAT MAIN TAXI RANK.

ALTERNATIVE RETURN:

FROM BLOED STREET MAIN TAXI RANK, LOAD, TURN RIGHT INTO BLOED STREET, TURN RIGHT INTO PAUL KRUGER STREET, PROCEED STRAIGHT INTO MANSFIELD ROAD OR PAULKRUGER STREET, PROCEED STRAIGHT INTO DF MALAN ROAD, TURN LEFT INTO R566, PROCEED STRAIGHT AND TURN LEFT INTO R80, PROCEED STRAIGHT INTO COMMISINER STREET, OFFLOAD, TURN RIGHT INTO BUITERKANT STREET, OFFLOAD, PROCEED AND TURN LEFT INTO RIETGAT MAIN TAXI RANK.

7.1.1.3 RIET-GAT TAXI RANK (MABOPANE) (Origin), PRETORIA BLOED STREET RETAIL PARK MAIN TAXI RANK (Destination) - GPTSH(SOLLDTA)3507.A3(1001KJ1001MX00056719)ALTERNATIVE: FROM RIETGAT MAIN TAXI RANK, LOAD, TURN RIGHT INTO BUITEKANT STREET, PROCEED AND TURN LEFT INTO RUTH FIRST ROAD, PROCEED TO BLOCK UU, WW, LKK, LOAD, PROCEED AND TURN LEFT INTO RUTH FIRST ROAD, PROCEED TO BLOCK UU, WW, LKK, LOAD, PROCEED AND TURN LEFT INTO MALAN, LOAD, TURN RIGHT INTO BLOCK XX, LOAD, TURN RIGHT INTO THAPELO KHUNGWANA FUNERAL PARLOUR, LOAD, TURN RIGHT WITHIN BLOCK XX AND PROCEED TO WHITE HOUSE, LOAD, PROCEED TO BIG TIME CELL C, LOAD, TURN RIGHT INTO LETLAPENG PASSAGE, LOAD, TURN LEFT NEXT TO MASHIPISANE SHOP, LOAD, TURN RIGHT INTO UMPHOKO STREET, LAOD, TURN RIGHT INTO UMPHAFA STREET, LAOD, TURN LEFT INTO RETHUSASECHABA TUCK SHOP, LOAD, PROCEED TO THANDABANTU TUCK SHOP, LOAD, TURN AT PAULINE TACK SHOP, LOAD, TURN RIGHT INTO M20, TURN RIGHT INTO BOOM STREET, OFFLOAD, TURN RIGHT INTO PRINSLOO STREET, OFFLOAD, TURN RIGHT INTO BLOED STREET, OFFLOAD, TURN RIGHT INTO BLOED STREET MAIN TAXI RANK. OFFLOAD AND LOAD.

RETURN:

FROM BLOED STREET MAIN TAXI RANK, LOAD, TURN RIGHT INTO BLOED STREET, TURN RIGHT INTO DF MALAN ROAD, TURN LEFT INTO R80, PROCEED AND TURN LEFT INTO M20 (HEBRON ROAD), TURN LEFT INTO BLOCK XX, OFFLOAD, TURN RIGHT INTO THAPELO KHUNGWANA FUNERAL PARLOUR, OFFLOAD, TURN RIGHT AND PROCEED STRAIGHT TO WHITE HOUSE, OFFLOAD, PROCEED TO BIG TIME CELL C, OFFLOAD, TURN RIGHT AND TURN LEFT INTO LETLAPENG, OFFLOAD, TURN LEFT NEXT TO MASHIPISANE SHOP, OFFLOAD, TURN RIGHT INTO UMPHOKO STREET, OFFLOAD, TURN RIGHT INTO UMPHAFA STREET, OFFLOAD, TURN LEFT AND RIGHT INTO RETHUSASECHABA TUCK SHOP, OFFLOAD, PROCEED TO THANDABANTU TUCK SHOP OFFLOAD, MAKE A U-TURN TURN AT PAULINE TACK SHOP, TURN LEFT INTO M20, PROCEED AND TURN RIGHT INTO BLCKS UU AND WW, PROCEED STRAIGHT INTO BUITEKANT STREET, PROCEED AND CROSS COMMISSIONER STREET, PROCEED AND TURN LEFT INTO RIETGAT MAIN TAXI RANK. OFFLOAD AND LOAD.

7.1.1.3 SOSHANGUVE RIETGAT MAIN TAXI RANK (Origin), SOSHANGUVE BLOCK NN (Destination) -GPTSH(SOLLDTA)3508(1001OK10020200056720)FROM SOSHANGUVE RIETGAT MAIN TAXI RANK, LOAD, TURN LEFT INTO BUITEKANT STREET, PROCEED AND TURN LEFT INTO MASHAMAITE ROAD, TURN RIGHT INTO BUS DEPOT ROAD, TURN LEFT INTO BLOCK NN, DROP OFF AND LOAD,

RETURN

FROM SOSHANGUVE BLOCK NN, LOAD, TURN RIGHT INTO LUCAS MANGOPE HIGH-WAY, DROP OFF AND LOAD, TURN RIGHT INTO BUITEKANT STREET, TURN RIGHT INTO SOSHANGUVE RIETGAT MAIN TAXI RANK.

7.1.1.3 SOSHANGUVE RIETGAT MAIN TAXI RANK (Origin), SOSHANGUVE APLA SECTION (Destination) -GPTSH(SOLLDTA)3509(10010K10021000056721)FROM RIETGAT MAIN TAXI RANK, LOAD, TURN LEFT INTO BUITEKANT STREET, PROCEED STRAIGHT TO BLOCK IA AND FF, DROP OFF AND LOAD, PROCEED TO BLOCK LL AND GG, DROP OFF AND LOAD, PROCEED TO BLOCK JJ AND HH, DROP OFF AND LOAD, TURN LEFT INTO BLOCK JJ, PROCEED STRAIGHT UNTIL SOSHANGUVE APLA SECTION, DROP OFF AND LOAD,

RETURN BACK USING THE SAME ROUTE

7.1.1.3 RIET-GAT TAXI RANK (MABOPANE) (Origin), SOSHANGUVE BLOCK F, G AND H. (TRANSFER) (Destination) -GPTSH(SOLLDTA)3511(1001KJ10020W00056722)3511 FROM REITGAT MAIN TAXI RANK, LOAD, TURN RIGHT INTO BUITERKANT STREET, DROP OFF AND LOAD, TURN LEFT INTO GARDEN CENTER ROAD, OFFLOAD AND LOAD, PROCEED BETWEEN BLOCK AA AND F, OFFLOAD AND LOAD, TURN LEFT INTO TOTAL GARAGE ROAD, OFFLOAD AND LOAD, TURN RIGHT INTO HALALA ROAD, DROP OFF AND LOAD, PROCEED AND TURN RIGHT INTO COLLEGE ROAD, PROCEED UNTIL TRANSFER, OFFLOAD AND LOAD.

RETURN BACK THE SAME ROUTE

7.1.1.3 RIET-GAT TAXI RANK (MABOPANE) (Origin), SOSHANGUVE BLOCK F, G AND H. (TRANSFER) (Destination) -GPTSH(SOLLDTA)3512(1001KJ10020W00056726)FROM SOSHANGUVE REITGAT MAIN TAXI RANK, LOAD, PROCEED STRAIGHT INTO CARAVAN ROAD, TURN LEFT INTO SOSHANGUVE BLOCK BB, PROCEED ACROSS FOURWAY STOP, PROCEED INTO BLOCK DD, OFFLOAD AND OFFLOAD, PROCEED AND MAKE A U-TURN AT CIRCLE, OFFLOAD AND LOAD.

RETURN USING SAME ROUTE:

3512.A1 ALTERNATIVE:A1

FROM SOSHANGUVE RIETGAT MAIN TAXI RANK, LOAD, PROCEED STRAIGHT INTO CARAVAN ROAD, OFFLOAD AND LOAD, TURN LEFT BETWEEN BLOCK BB AND DD, OFFLOAD AND LOAD, TURN RIGHT INTO BLOCK DD, OFFLOAD AND LOAD, PROCEED AND MAKE AU-TURN AT END OF ROAD CIRCLE, DROP OFF AND LOAD,

RETURN

FROM BLOCK DD END OF ROAD CIRCLE, PROCEED AND TURN RIGHT BETWEEN BLOCK DD AND BB, OFFLOAD AND LOAD, PROCEED AND TURN LEFT INTO MASHAMAITE GARAGE ROAD, OFFLOAD AND LOAD, PROCEED AND TURN LEFT INTO BUITERKANT STREET, PROCEED AND TURN RIGHT INTO RIETGAT MAIN TAXI RANK, OFFLOAD AND LOAD.

7.1.1.3 RIET-GAT TAXI RANK (MABOPANE) (Origin), SOSHANGUVE BLOCK P AND Y (Destination) -GPTSH(SOLLDTA)3513(1001KJ10021200056728)FROM SOSHANGUVE RETGAT MAIN TAXI RANK, LOAD, TURN LEFT INTO BUITEKANT STREET, PROCEED AND TURN RIGHT IN TO MASHAMAITE GARAGE ROAD, OFFLOAD AND LOAD, PROCEED AND TURN RIGHT INTO BLOCK SS, OFFLOAD AND LOAD, PROCEED STRAIGHT AND TURN LEFT INTO BLOCK P, OFFLOAD AND LOAD, PROCEED STRAIGHT INTO BLOCK Y, DROP OFF AND LOAD, TURN LEFT WITHIN BLOCK Y, OFFLOAD AND LOAD,

RETURN

FROM SOSHANGUVE BLOCK Y, LOAD, PROCEED INTO BLOCK P, TURN LEFT INTO MASHAMAITE ROAD, OFFLOAD AND LOAD, TURN LEFT INTO BUITERKANT STREET, OFFLOAD AND LOAD, PROCEED AND TURN RIGHT INTO RIETGAT MAIN TAXI RANK, DROP OFF AND LOAD.

7.1.1.3 RIET-GAT TAXI RANK (MABOPANE) (Origin), SOSHANGUVE BLOCK MM (Destination) -GPTSH(SOLLDTA)3514(1001KJ10021300056729)FROM SOSHANGUVE RETGAT MAIN TAXI RANK, LOAD, TURN LEFT INTO BUITEKANT STREET, PROCEED AND TURN RIGHT IN TO MASHAMAITE GARAGE ROAD, OFFLOAD AND LOAD, PROCEED AND TURN RIGHT INTO BLOCK SS, OFFLOAD AND LOAD, PROCEED STRAIGHT AND TURN LEFT INTO BLOCK P, OFFLOAD AND LOAD, PROCEED STRAIGHT INTO BLOCK Y, DROP OFF AND LOAD, TURN LEFT WITHIN BLOCK Y, OFFLOAD AND LOAD, PROCEED STRAIGHT AND TURN LEFT AT INTERSECTION, TURN LEFT INTO BLOCK MM, DROP OFF AND LOAD WITHIN BLOCK MM.

RETURN USING SAME ROUTE (OFFLOAD AND LOAD ALL THE WAY)

- 7.1.1.3 RIET-GAT TAXI RANK (MABOPANE) (Origin), SOSHANGUVE BLOCK KK, R, S, X AND P (Destination) -GPTSH(SOLLDTA)3515(1001KJ10021400056731)FROM RIETGAT MAIN TAXI RANK, LOAD, PROCEED AND TURN LEFT INTO BUITEKANT STREET, TURN RIGHT INTO MASHAMAITE ROAD, PROCEED TO BLOCK KK, OFFLOAD AND LOAD, TURN LEFT INTO BLOCK KK, TURN LEFT INTO SOUTPAN ROAD, PROCEED AND TURN RIGHT BETWEEEN BLOCK S AND R, OFFLOAD AND LOAD, PROCEED AND TURN RIGHT BETWEEEN BLOCK R AND X, OFFLOAD AND LOAD, PROCEED AND TURN RIGHT BETWEEEN BLOCK R AND P, OFFLOAD AND LOAD, PROCEED AND CROSS SOUTPAN ROAD, PROCEED STRAIGHT INTO MASHAMAITE ROAD, TURN LEFT INTO BUITEKANT STREET, OFFLOAD AND LOAD, PROCEED AND TURN RIGHT INTO RIETGAT MAIN TAXI RANK.
- 7.1.1.3 RIET-GAT TAXI RANK (MABOPANE) (Origin), SOSHANGUVE BLOCK X (Destination) -GPTSH(SOLLDTA)3516(1001KJ10021500056733)FROM RIETGAT MAIN TAXI RANK, LOAD, TURN LEFT INTO BUITEKANT STREET, TURN RIGHT INTO MASHAMAITE ROAD, OFFLOAD AND LOAD, PROCEED TO BLOCK KK, OFFLAOD AND LOAD, PROCEED AND TURN LEFT INTO M35, PROCEED AND TURN RIGHT BETWEEN BLOCK S AND R, PROCEED STRAIGHT AND ENTER SOSHANGUVE BLOLCK X, PROCEED AND CIRCULATE WITHIN BLOCK X, OFFLOAD AND LOAD,

RETURN WITH THE SAME ROUTE BACK TO RIETGAT TAXI RANK, OFFLOADING AND LOAD ALL THE WAY.

7.1.1.4 RIET-GAT TAXI RANK (MABOPANE) (Origin), SOSHANGUVE BLOCK S AND W (Destination) -GPTSH(SOLLDTA)3517(1001KJ10021600056734)FROM RIETGAT MAIN TAXI RANK, LOAD, PROCEED AND TURN LEFT INTO BUITEKANT STREET, TURN RIGHT INTO MASHAMAITE ROAD, PROCEED TO KK, OFFLOAD AND LOAD, PROCEED AND TURN LEFT INTO SOUTPAN ROAD (M35), OFFLOAD AND LOAD, TURN RIGHT AND PROCEED BETWEEN BLOCK S AND R, OFFLOAD AND LOAD, TURN LEFT BETWEEN BLOCK S AND W, PROCEED AND TURN RIGHT INTO BLOCK W, OFFLOAD AND LOAD,

RETURN

FROM SOSHANGUVE BLOCK S AND W, LOAD, PROCEED AND TURN RIGHT BETWEEN S AND R, OFFLOAD AND LOAD, PROCEED AND TURN LEFT INTO SOUTPAN ROAD, OFFLOAD AND LOAD, TURN RIGHT INTO MASHAMAITE ROAD, OFFLOAD AND LOAD, TURN RIGHT INTO BUITEKANT ROAD, OFFLOAD AND LOAD, PROCEED AND TURN RIGHT INTO RIETGAT MAIN TAXI RANK, OFFLOAD AND LOAD

7.1.1.4 RIET-GAT TAXI RANK (MABOPANE) (Origin), SOSHANGUVE BLOCK FF, GG AND PP (Destination) -GPTSH(SOLLDTA)3518(1001KJ10021700056735)FROM RIETGAT MAIN TAXI RANK, LOAD, PROCEED AND TURN LEFT INTO BUITEKANT STREET, PROCEED AND TURN RIGHT INTO MASHAMAITE STREET, OFFLOAD AND LOAD, TURN LEFT INTO BLOCK FF, OFFLOAD AND LOAD, PROCEED AND TURN LEFT BETWEEN BLOCK FF AND GG, OFFLOAD AND LAOD, TURN RIGHT INTO BLOCK GG, OFFLOAD AND LOAD, PROCEED AND TURN RIGHT MANGOPE HIGHWAY, PROCEED AND TURN LEFT BETWEEN BLOCK HH AND CHRIS- HANI, OFFLOAD AND LOAD, PROCEED AND TURN RIGHT INTO BLOCK PP, OFFLOAD AND LOAD,

RETURN

FROM SOSHANGUVE CHRIS HANI (BLOCK PP), LOAD, PROCEED TO BLOCK HH, OFFLOAD AND LOAD, TURN LEFT BETWEEN BLOCK HH AND JJ, OFFLOAD AND LOAD, PROCEED STRAIGHT INTO BUITEKANT STREET, OFFLOAD AND LOAD, PROCEED AND TURN RIGHT INTO RIETGAT MAIN TAXI RANK, OFFLOAD AND LOAD.

7.1.1.4 RIET-GAT TAXI RANK (MABOPANE) (Origin), SOSHANGUVE BLOCK T AND V (Destination) -GPTSH(SOLLDTA)3519(1001KJ10021800056736)FROM RIETGAT MAIN TAXI RANK, LOAD, PROCEED AND TURN LEFT INTO BUITEKANT STREET, PROCEED AND TURN RIGHT INTO MASHAMAITE STREET, PROCEED AND TURN LEFT INTO SOUTPAN ROAD, PROCEED STRAIGHT UNTIL STOOTSKOOL, OFFLOAD AND LOAD, TURN RIGHT INTO HAMMANSKRAAL ROAD, TURN LEFT INTO BLOCK T, OFFLOAD AND LOAD, PROCEED AND TURN RIGHT INTO BLOCK V, OFFLOAD AND LOAD,

RETURN

FROM SOSHANGUVE BLOCK V, PROCEED AND TURN RIGHT INTO HAMMANSKRAAL ROAD, PROCEED AND TURN LEFT INTO BLOCKS W, R, X, Y, P, S, MM, OFFLOAD AND LOD, TURN RIGHT INTO SOUTPAN ROAD, TURN LEFT INTO MASHAMAITE ROAD, PROCEED STRAIGHT AND TURN RIGHT INTO RIETGAT MAIN TAXI RANK, OFFLOAD AND LOAD, ALL THE WAY.

7.1.1.4 RIET-GAT TAXI RANK (MABOPANE) (Origin), SOSHANGUVE BLOCK T AND V (Destination) -GPTSH(SOLLDTA)3520(1001KJ10021800056737)FROM RIETGAT MAIN TAXI RANK, LOAD, TURN LEFT INTO BUITEKANT STREET, PROCEED AND TURN RIGHT INTO MASHAMAITE ROAD, PROCEED STRAIGHT UNTIL BLOCK DD CROSSROAD, TURN LEFT INTO BLOCK FF OUTLINE, PROCEED AND TURN RIGHT INTO HAMMANSKRAL ROAD, PROCEED AND TURN LEFT INTO BLOCK T, OFFLOAD AND LOAD, PROCEED AND TURN RIGHT INTO BLOCK V, PROCEED AND TURN RIGHT INTO HAMMANSKRAAL ROAD,

RETURN

ROM SOSHANGUVE BLOCK V, PROCEED AND TURN RIGHT INTO HAMMANSKRAAL ROAD, PROCEED AND TURN LEFT INTO BLOCKS W, R, X, Y, P, S, MM, OFFLOAD AND LOD, TURN RIGHT INTO SOUTPAN ROAD, TURN LEFT INTO MASHAMAITE ROAD, PROCEED STRAIGHT AND TURN RIGHT INTO RIETGAT MAIN TAXI RANK, OFFLOAD AND LOAD, ALL THE WAY.

- 7.1.1.4 RIET-GAT TAXI RANK (MABOPANE) (Origin), SOUTPAN TEMPORARY ALLOCATED TAXI RANK (Destination) -GPTSH(SOLLDTA)3521(1001KJ10021900056738)FROM RIETGAT MAIN TAXI RANK, LOAD, PROCEED AND TURN LEFT INTO BUITEKANT STREET, PROCEED AND TURN RIGHT INTO MASHAMAITE ROAD, PROCEED STRAIGHT UNTIL BLOCK DD CROSSROAD, TURN LEFT INTO BLOCK FF OUTLINE, PROCEED AND TURN RIGHT INTO HAMMANSKRAL ROAD, TURN LEFT INTO M35, PROCEED STRAIGHT UNTIL SOUTPAN TRADING STORE, OFFLOAD AND LOAD, TURN RIGHT INTO SOSHANGUVE SOUTPAN SECTION, PROCEED TO SOUTPAN TEMPORARY ALLOCATED TAXI RANK, DROP OFF AND LOAD. RETURN USING SAME ROUTE:
- 7.1.1.4 RIET-GAT TAXI RANK (MABOPANE) (Origin), GA-RANKUWA MAIN TAXI RANK (Destination) -GPTSH(SOLLDTA)3522(1001KJ10021A00056739)FROM RIETGAT MAIN TAXI RANK, LOAD, TURN RIGHT INTO BUITERKANT STREET, PROCEED AND TURN RIGHT INTO COMMISIONER STREET, PROCEED UNTIL WALTER GARAGE, TURN LEFT BETWEEN BLOCK A AND B, DROP OFF ONLY, PROCEED INTO GARANKUWA ZONE 16, PROCEED TO RAMOGODU SECTION, OFFLOAD, TURN LEFT INTO TAILUS STATION, OFFLOAD, PROCEED AND TURN RIGHT INTO HOSPITAL ROAD, OFFLOAD, PROCEED AND TURN LEFT INTO GEORGE MOKHARI HOSPITAL MAIN TAXI RANK, DROP OFF AND LOAD.

RETURN BACK THE SAME ROUTE.

7.1.1.4 RIET-GAT TAXI RANK (MABOPANE) (Origin), GA-RANKUWA GEORGE MUKHARI HOSPITAL TAXI RANK (Destination) - GPTSH(SOLLDTA)3522.A1(1001KJ1001ON00056740)ALTERNATIVE: FROM RIETGAT MAIN TAXI RANK, LOAD, TURN RIGHT INTO BUITERKANT STREET, PROCEED AND TURN RIGHT INTO COMMISIONER STREET, PROCEED UNTIL WALTER GARAGE, TURN LEFT BETWEEN BLOCK A AND B, PROCEED UNTIL OLD BUS TERMINUS, TURN LEFT AND PROCEED AND PROCEED AND TURN RIGHT INTO LOVEDAY STREET AT TRAFFIC CIRCLE, TURN LEFT INTO MORULA SUN ROAD, PROCEED TO HEBRON ROAD, DROP OFF ONLY, PROCEED AND TURN LEFT INTO OK SHOPPING CENTRE, DROP OFF ONLY, PROCEED

STRAIGHT AND JOIN GEORGE MOKHARI ROAD, PROCEED STRAIGHT AND TURN LEFT INTO GEORGE MOKHARI HOSPITAL MAIN TAXI RANK. DROP OFF AND LOAD, RETURN BACK USING SAME ROUTE.

1) AOGPGP0120865 2) MOTIBE MOLEBATSI JACOB 9 MMOTLANA 6004115317089	3) 446 MAJANENG SECTION, HAMMANSKRAAL, TSHWANE, 0152 SOSHANGUVE LOCAL & LONG DISTANCE TAXI ASSOCIATION
4) not available New OL6)	5) 1 x 15 (Seating) Gazette Number: GPGTSHW816 (13 Dec 2016)
7.1.) Proposed List of Routes7.1.1.) Minibus taxi-type service	

- 7.1.1.1. RIET-GAT TAXI RANK (MABOPANE) (Origin), GA-RANKUWA GEORGE MUKHARI HOSPITAL TAXI RANK (Destination) - GPTSH(SOLLDTA)3522.A1(1001KJ1001ON00056740)ALTERNATIVE: FROM RIETGAT MAIN TAXI RANK, LOAD, TURN RIGHT INTO BUITERKANT STREET, PROCEED AND TURN RIGHT INTO COMMISIONER STREET, PROCEED UNTIL WALTER GARAGE, TURN LEFT BETWEEN BLOCK A AND B, PROCEED UNTIL OLD BUS TERMINUS, TURN LEFT AND PROCEED AND PROCEED AND TURN RIGHT INTO LOVEDAY STREET AT TRAFFIC CIRCLE, TURN LEFT INTO MORULA SUN ROAD, PROCEED TO HEBRON ROAD, DROP OFF ONLY, PROCEED AND TURN LEFT INTO OK SHOPPING CENTRE, DROP OFF ONLY, PROCEED STRAIGHT AND JOIN GEORGE MOKHARI ROAD, PROCEED STRAIGHT AND TURN LEFT INTO GEORGE MOKHARI HOSPITAL MAIN TAXI RANK. DROP OFF AND LOAD, RETURN BACK USING SAME ROUTE.
- 7.1.1.2. RIET-GAT TAXI RANK (MABOPANE) (Origin), GA-RANKUWA MAIN TAXI RANK (Destination) -GPTSH(SOLLDTA)3522(1001KJ10021A00056739)FROM RIETGAT MAIN TAXI RANK, LOAD, TURN RIGHT INTO BUITERKANT STREET, PROCEED AND TURN RIGHT INTO COMMISIONER STREET, PROCEED UNTIL WALTER GARAGE, TURN LEFT BETWEEN BLOCK A AND B, DROP OFF ONLY, PROCEED INTO GARANKUWA ZONE 16, PROCEED TO RAMOGODU SECTION, OFFLOAD, TURN LEFT INTO TAILUS STATION, OFFLOAD, PROCEED AND TURN RIGHT INTO HOSPITAL ROAD, OFFLOAD, PROCEED AND TURN LEFT INTO GEORGE MOKHARI HOSPITAL MAIN TAXI RANK, DROP OFF AND LOAD.

RETURN BACK THE SAME ROUTE.

7.1.1.3. RIET-GAT TAXI RANK (MABOPANE) (Origin), Ga-Rankuwa Hospital (Ga-Rankuwa) (Destination) -GPTSH(SOLLDTA)3522.A2(1001KJ1000MP00056741)ALTERNATIVE: FROM REITGAT MAIN TAXI RANK, LOAD, TURN RIGHT INTO BUITERKANT STREET, TURN RIGHT INTO RUTH FIRST ROAD, TURN LEFT INTO M17, PROCEED STRAIGHT AND TURN RIGHT INTO GEORGE MOKHARI ROAD, PROCEED AND TURN RIGHT INTO GEORGE MOKHARI MAIN TAXI RANK ENTER MAIN TAXI RANK, DROP OFF AND LOAD,

RETURN BACK USING THE SAME ROUTE.

- 7.1.1.4. RIET-GAT TAXI RANK (MABOPANE) (Origin), SOUTPAN TEMPORARY ALLOCATED TAXI RANK (Destination) -GPTSH(SOLLDTA)3521(1001KJ10021900056738)FROM RIETGAT MAIN TAXI RANK, LOAD, PROCEED AND TURN LEFT INTO BUITEKANT STREET, PROCEED AND TURN RIGHT INTO MASHAMAITE ROAD, PROCEED STRAIGHT UNTIL BLOCK DD CROSSROAD, TURN LEFT INTO BLOCK FF OUTLINE, PROCEED AND TURN RIGHT INTO HAMMANSKRAL ROAD, TURN LEFT INTO M35, PROCEED STRAIGHT UNTIL SOUTPAN TRADING STORE, OFFLOAD AND LOAD, TURN RIGHT INTO SOSHANGUVE SOUTPAN SECTION, PROCEED TO SOUTPAN TEMPORARY ALLOCATED TAXI RANK, DROP OFF AND LOAD. RETURN USING SAME ROUTE:
- 7.1.1.5. RIET-GAT TAXI RANK (MABOPANE) (Origin), SOSHANGUVE BLOCK FF, GG AND PP (Destination) -GPTSH(SOLLDTA)3518(1001KJ10021700056735)FROM RIETGAT MAIN TAXI RANK, LOAD, PROCEED AND TURN LEFT INTO BUITEKANT STREET, PROCEED AND TURN RIGHT INTO MASHAMAITE STREET, OFFLOAD AND LOAD, TURN LEFT INTO BLOCK FF, OFFLOAD AND LOAD, PROCEED AND TURN LEFT BETWEEN BLOCK FF AND GG, OFFLOAD AND LAOD, TURN RIGHT INTO BLOCK GG, OFFLOAD AND LOAD, PROCEED AND TURN RIGHT MANGOPE HIGHWAY, PROCEED AND TURN LEFT BETWEEN BLOCK HH AND CHRIS- HANI, OFFLOAD AND LOAD, PROCEED AND TURN RIGHT INTO BLOCK PP, OFFLOAD AND LOAD,

RETURN

FROM SOSHANGUVE CHRIS HANI (BLOCK PP), LOAD, PROCEED TO BLOCK HH, OFFLOAD AND LOAD, TURN LEFT BETWEEN BLOCK HH AND JJ, OFFLOAD AND LOAD, PROCEED STRAIGHT INTO BUITEKANT STREET, OFFLOAD AND LOAD, PROCEED AND TURN RIGHT INTO RIETGAT MAIN TAXI RANK, OFFLOAD AND LOAD.

7.1.1.6. RIET-GAT TAXI RANK (MABOPANE) (Origin), SOSHANGUVE BLOCK T AND V (Destination) -

GPTSH(SOLLDTA)3520(1001KJ10021800056737)FROM RIETGAT MAIN TAXI RANK, LOAD, TURN LEFT INTO BUITEKANT STREET, PROCEED AND TURN RIGHT INTO MASHAMAITE ROAD, PROCEED STRAIGHT UNTIL BLOCK DD CROSSROAD, TURN LEFT INTO BLOCK FF OUTLINE, PROCEED AND TURN RIGHT INTO HAMMANSKRAL ROAD, PROCEED AND TURN LEFT INTO BLOCK T, OFFLOAD AND LOAD, PROCEED AND TURN RIGHT INTO BLOCK V, PROCEED AND TURN RIGHT INTO HAMMANSKRAAL ROAD,

RETURN

ROM SOSHANGUVE BLOCK V, PROCEED AND TURN RIGHT INTO HAMMANSKRAAL ROAD, PROCEED AND TURN LEFT INTO BLOCKS W, R, X, Y, P, S , MM, OFFLOAD AND LOD, TURN RIGHT INTO SOUTPAN ROAD, TURN LEFT INTO MASHAMAITE ROAD, PROCEED STRAIGHT AND TURN RIGHT INTO RIETGAT MAIN TAXI RANK, OFFLOAD AND LOAD, ALL THE WAY.

7.1.1.7. RIET-GAT TAXI RANK (MABOPANE) (Origin), SOSHANGUVE BLOCK T AND V (Destination) -GPTSH(SOLLDTA)3519(1001KJ10021800056736)FROM RIETGAT MAIN TAXI RANK, LOAD, PROCEED AND TURN LEFT INTO BUITEKANT STREET, PROCEED AND TURN RIGHT INTO MASHAMAITE STREET, PROCEED AND TURN LEFT INTO SOUTPAN ROAD, PROCEED STRAIGHT UNTIL STOOTSKOOL, OFFLOAD AND LOAD, TURN RIGHT INTO HAMMANSKRAAL ROAD, TURN LEFT INTO BLOCK T, OFFLOAD AND LOAD, PROCEED AND TURN RIGHT INTO BLOCK V, OFFLOAD AND LOAD,

RETURN

FROM SOSHANGUVE BLOCK V, PROCEED AND TURN RIGHT INTO HAMMANSKRAAL ROAD, PROCEED AND TURN LEFT INTO BLOCKS W, R, X, Y, P, S, MM, OFFLOAD AND LOD, TURN RIGHT INTO SOUTPAN ROAD, TURN LEFT INTO MASHAMAITE ROAD, PROCEED STRAIGHT AND TURN RIGHT INTO RIETGAT MAIN TAXI RANK, OFFLOAD AND LOAD, ALL THE WAY.

7.1.1.8. RIET-GAT TAXI RANK (MABOPANE) (Origin), SOSHANGUVE BLOCK S AND W (Destination) -GPTSH(SOLLDTA)3517(1001KJ10021600056734)FROM RIETGAT MAIN TAXI RANK, LOAD, PROCEED AND TURN LEFT INTO BUITEKANT STREET, TURN RIGHT INTO MASHAMAITE ROAD, PROCEED TO KK, OFFLOAD AND LOAD, PROCEED AND TURN LEFT INTO SOUTPAN ROAD (M35), OFFLOAD AND LOAD, TURN RIGHT AND PROCEED BETWEEN BLOCK S AND R, OFFLOAD AND LOAD, TURN LEFT BETWEEN BLOCK S AND W, PROCEED AND TURN RIGHT INTO BLOCK W, OFFLOAD AND LOAD,

RETURN

FROM SOSHANGUVE BLOCK S AND W, LOAD, PROCEED AND TURN RIGHT BETWEEN S AND R, OFFLOAD AND LOAD, PROCEED AND TURN LEFT INTO SOUTPAN ROAD, OFFLOAD AND LOAD, TURN RIGHT INTO MASHAMAITE ROAD, OFFLOAD AND LOAD, TURN RIGHT INTO BUITEKANT ROAD, OFFLOAD AND LOAD, PROCEED AND TURN RIGHT INTO RIETGAT MAIN TAXI RANK, OFFLOAD AND LOAD

7.1.1.9. RIET-GAT TAXI RANK (MABOPANE) (Origin), SOSHANGUVE BLOCK MM (Destination) -GPTSH(SOLLDTA)3514(1001KJ10021300056729)FROM SOSHANGUVE RETGAT MAIN TAXI RANK, LOAD, TURN LEFT INTO BUITEKANT STREET, PROCEED AND TURN RIGHT IN TO MASHAMAITE GARAGE ROAD, OFFLOAD AND LOAD, PROCEED AND TURN RIGHT INTO BLOCK SS, OFFLOAD AND LOAD, PROCEED STRAIGHT AND TURN LEFT INTO BLOCK P, OFFLOAD AND LOAD, PROCEED STRAIGHT INTO BLOCK Y, DROP OFF AND LOAD, TURN LEFT WITHIN BLOCK Y, OFFLOAD AND LOAD, PROCEED STRAIGHT AND TURN LEFT AT INTERSECTION, TURN LEFT INTO BLOCK MM, DROP OFF AND LOAD WITHIN BLOCK MM.

RETURN USING SAME ROUTE (OFFLOAD AND LOAD ALL THE WAY)

7.1.1.1 RIET-GAT TAXI RANK (MABOPANE) (Origin), SOSHANGUVE BLOCK X (Destination) -GPTSH(SOLLDTA)3516(1001KJ10021500056733)FROM RIETGAT MAIN TAXI RANK, LOAD, TURN LEFT INTO BUITEKANT STREET, TURN RIGHT INTO MASHAMAITE ROAD, OFFLOAD AND LOAD, PROCEED TO BLOCK KK, OFFLAOD AND LOAD, PROCEED AND TURN LEFT INTO M35, PROCEED AND TURN RIGHT BETWEEN BLOCK S AND R, PROCEED STRAIGHT AND ENTER SOSHANGUVE BLOLCK X, PROCEED AND CIRCULATE WITHIN BLOCK X, OFFLOAD AND LOAD,

RETURN WITH THE SAME ROUTE BACK TO RIETGAT TAXI RANK, OFFLOADING AND LOAD ALL THE WAY.

7.1.1.1 RIET-GAT TAXI RANK (MABOPANE) (Origin), SOSHANGUVE BLOCK KK, R, S, X AND P (Destination) -GPTSH(SOLLDTA)3515(1001KJ10021400056731)FROM RIETGAT MAIN TAXI RANK, LOAD, PROCEED AND TURN LEFT INTO BUITEKANT STREET, TURN RIGHT INTO MASHAMAITE ROAD, PROCEED TO BLOCK KK, OFFLOAD AND LOAD, TURN LEFT INTO BLOCK KK, TURN LEFT INTO SOUTPAN ROAD, PROCEED AND TURN RIGHT BETWEEEN BLOCK S AND R, OFFLOAD AND LOAD, PROCEED AND TURN RIGHT BETWEEEN BLOCK R AND X, OFFLOAD AND LOAD, PROCEED AND TURN RIGHT BETWEEEN BLOCK R AND LOAD, PROCEED AND CROSS SOUTPAN ROAD, PROCEED STRAIGHT INTO MASHAMAITE ROAD, TURN LEFT INTO 238 BUITEKANT STREET, OFFLOAD AND LOAD, PROCEED AND TURN RIGHT INTO RIETGAT MAIN TAXI RANK.

7.1.1.1 SOSHANGUVE RIETGAT MAIN TAXI RANK (Origin), SOSHANGUVE APLA SECTION (Destination) -GPTSH(SOLLDTA)3509(10010K10021000056721)FROM RIETGAT MAIN TAXI RANK, LOAD, TURN LEFT INTO BUITEKANT STREET, PROCEED STRAIGHT TO BLOCK IA AND FF, DROP OFF AND LOAD, PROCEED TO BLOCK LL AND GG, DROP OFF AND LOAD, PROCEED TO BLOCK JJ AND HH, DROP OFF AND LOAD, TURN LEFT INTO BLOCK JJ, PROCEED STRAIGHT UNTIL SOSHANGUVE APLA SECTION, DROP OFF AND LOAD,

RETURN BACK USING THE SAME ROUTE

7.1.1.1 RIET-GAT TAXI RANK (MABOPANE) (Origin), SOSHANGUVE BLOCK F, G AND H. (TRANSFER) (Destination) -GPTSH(SOLLDTA)3512(1001KJ10020W00056726)FROM SOSHANGUVE REITGAT MAIN TAXI RANK, LOAD, PROCEED STRAIGHT INTO CARAVAN ROAD, TURN LEFT INTO SOSHANGUVE BLOCK BB, PROCEED ACROSS FOURWAY STOP, PROCEED INTO BLOCK DD, OFFLOAD AND OFFLOAD, PROCEED AND MAKE A U-TURN AT CIRCLE, OFFLOAD AND LOAD.

RETURN USING SAME ROUTE:

3512.A1 ALTERNATIVE:A1

FROM SOSHANGUVE RIETGAT MAIN TAXI RANK, LOAD, PROCEED STRAIGHT INTO CARAVAN ROAD, OFFLOAD AND LOAD, TURN LEFT BETWEEN BLOCK BB AND DD, OFFLOAD AND LOAD, TURN RIGHT INTO BLOCK DD, OFFLOAD AND LOAD, PROCEED AND MAKE AU-TURN AT END OF ROAD CIRCLE, DROP OFF AND LOAD,

RETURN

FROM BLOCK DD END OF ROAD CIRCLE, PROCEED AND TURN RIGHT BETWEEN BLOCK DD AND BB, OFFLOAD AND LOAD, PROCEED AND TURN LEFT INTO MASHAMAITE GARAGE ROAD, OFFLOAD AND LOAD, PROCEED AND TURN LEFT INTO BUITERKANT STREET, PROCEED AND TURN RIGHT INTO RIETGAT MAIN TAXI RANK, OFFLOAD AND LOAD.

7.1.1.1 RIET-GAT TAXI RANK (MABOPANE) (Origin), SOSHANGUVE BLOCK P AND Y (Destination) -

GPTSH(SOLLDTA)3513(1001KJ10021200056728)FROM SOSHANGUVE RETGAT MAIN TAXI RANK, LOAD, TURN LEFT INTO BUITEKANT STREET, PROCEED AND TURN RIGHT IN TO MASHAMAITE GARAGE ROAD, OFFLOAD AND LOAD, PROCEED AND TURN RIGHT INTO BLOCK SS, OFFLOAD AND LOAD, PROCEED STRAIGHT AND TURN LEFT INTO BLOCK P, OFFLOAD AND LOAD, PROCEED STRAIGHT INTO BLOCK Y, DROP OFF AND LOAD, TURN LEFT WITHIN BLOCK Y, OFFLOAD AND LOAD,

RETURN

FROM SOSHANGUVE BLOCK Y, LOAD, PROCEED INTO BLOCK P, TURN LEFT INTO MASHAMAITE ROAD, OFFLOAD AND LOAD, TURN LEFT INTO BUITERKANT STREET, OFFLOAD AND LOAD, PROCEED AND TURN RIGHT INTO RIETGAT MAIN TAXI RANK, DROP OFF AND LOAD.

7.1.1.1 RIET-GAT TAXI RANK (MABOPANE) (Origin), SOSHANGUVE BLOCK F, G AND H. (TRANSFER) (Destination) -GPTSH(SOLLDTA)3511(1001KJ10020W00056722)3511 FROM REITGAT MAIN TAXI RANK, LOAD, TURN RIGHT INTO BUITERKANT STREET, DROP OFF AND LOAD, TURN LEFT INTO GARDEN CENTER ROAD, OFFLOAD AND LOAD, PROCEED BETWEEN BLOCK AA AND F, OFFLOAD AND LOAD, TURN LEFT INTO TOTAL GARAGE ROAD, OFFLOAD AND LOAD, TURN RIGHT INTO HALALA ROAD, DROP OFF AND LOAD, PROCEED AND TURN RIGHT INTO COLLEGE ROAD, PROCEED UNTIL TRANSFER, OFFLOAD AND LOAD.

RETURN BACK THE SAME ROUTE

7.1.1.1 SOSHANGUVE RIETGAT MAIN TAXI RANK (Origin), SOSHANGUVE BLOCK NN (Destination) -GPTSH(SOLLDTA)3508(1001OK10020200056720)FROM SOSHANGUVE RIETGAT MAIN TAXI RANK, LOAD, TURN LEFT INTO BUITEKANT STREET, PROCEED AND TURN LEFT INTO MASHAMAITE ROAD, TURN RIGHT INTO BUS DEPOT ROAD, TURN LEFT INTO BLOCK NN, DROP OFF AND LOAD,

RETURN

FROM SOSHANGUVE BLOCK NN, LOAD, TURN RIGHT INTO LUCAS MANGOPE HIGH-WAY, DROP OFF AND LOAD, TURN RIGHT INTO BUITEKANT STREET, TURN RIGHT INTO SOSHANGUVE RIETGAT MAIN TAXI RANK.

7.1.1.1 RIET-GAT TAXI RANK (MABOPANE) (Origin), PRETORIA BLOED STREET RETAIL PARK MAIN TAXI RANK (Destination) - GPTSH(SOLLDTA)3507.A1(1001KJ1001MX00056717)ALTERNATIVE: FROM RIETGAT MAIN TAXI RANK, LOAD, TURN RIGHT INTO BUITERKANT STREET, PROCEEED, TURN LEFT INTO COMMISIONER STREET, PROCEED STRAIGHT INTO R80, TURN LEFT INTO MOPANE ROAD, TURN RIGHT INTO SOUTPAN ROAD (M35), OFFLOAD, PROCEEED TO ONDERSTERPOORT HOSPITAL, OFFLOAD, TURN LEFT INTO R556, PROCEED AND TURN RIGHT INTO M1, PROCEED AND PASS PRETORIA ROAD, DROP OFF AND

LOAD, PROCEED AND TURN RIGHT INTO PAUL KRUGER STREET, DROP OFF AND LOAD, PROCEED AND TURN LEFT INTO VERMEULIN STREET, OFFLOAD, TURN LEFT INTO VAN DER WALT STREET, OFFLOAD, TURN RIGHT INTO BOOM STREET, OFFLOAD, TURN RIGHT INTO PRINSLOO STREET, OFFLOAD, PROCEED AND TURN RIGHT INTO BLOED STREET RETAIL PARK MAIN TAXI RANK, DROP OFF AND LOAD.

RETURN:

FROM BLOED STREET MAIN TAXI RANK, LOAD, TURN RIGHT INTO BLOED STREET, TURN RIGHT INTO PAUL KRUGER STREET, PROCEED STRAIGHT INTO MANSFIELD ROAD OR PAUL KRUGER STREET, PROCEED STRAIGHT INTO DF MALAN ROAD, TURN LEFT INTO R566, TURN RIGHT INTO M35 SOUTPAN ROAD, OFFLOAD, TURN LEFT INTO MOPANE ROAD, OFFLOAD, TURN RIGHT INTO COMMISIONER STREET, OFFLOAD, PROCEED AND TURN RIGHT INTO BUITERKANT STREET OFFLOAD, PROCEED AND TURN LEFT INTO RIETGAT MAIN TAXI RANK.

ALTERNATIVE RETURN:

FROM BLOED STREET MAIN TAXI RANK, LOAD, TURN RIGHT INTO BLOED STREET, TURN RIGHT INTO PAUL KRUGER STREET, PROCEED STRAIGHT INTO MANSFIELD ROAD OR PAULKRUGER STREET, PROCEED STRAIGHT INTO DF MALAN ROAD, TURN LEFT INTO R566, PROCEED STRAIGHT AND TURN LEFT INTO R80, PROCEED STRAIGHT INTO COMMISINER STREET, OFFLOAD, TURN RIGHT INTO BUITERKANT STREET, OFFLOAD, PROCEED AND TURN LEFT INTO RIETGAT MAIN TAXI RANK.

7.1.1.1 RIET-GAT TAXI RANK (MABOPANE) (Origin), PRETORIA BLOED STREET RETAIL PARK MAIN TAXI RANK (Destination) - GPTSH(SOLLDTA)3507(1001KJ1001MX00056716)FROM RIETGAT MAIN TAXI RANK, LOAD, TURN RIGHT INTO BUITERKANT STREET, PROCEEED AND TURN LEFT INTO COMMISIONER STREET, PROCEED STRAIGHT INTO R80, TURN LEFT INTO MOPANE ROAD, TURN RIGHT INTO SOUTPAN ROAD (M35), OFFLOAD, PROCEEED TO ONDERSTERPOORT HOSPITAL, OFFLOAD, TURN LEFT INTO R566, PROCEED AND TURN RIGHT INTO M1 SOUTH, PROCEED TO PRETORIA ROAD, DROP OFF AND LOAD, PROCEED AND TURN RIGHT INTO PAUL KRUGER STREET, OFFLOAD AND LOAD, TURN LEFT INTO BOOM STREET, OFFLOAD, TURN RIGHT INTO PRINSLOO STREET, OFFLOAD, TURN RIGHT INTO BLOED STREET, PROCEED AND TURN RIGHT INTO BLOED STREET MAIN TAXI RANK, DROP OFF AND LOAD.

RETURN:

FROM BLOED STREET MAIN TAXI RANK, LOAD, TURN RIGHT INTO BLOED STREET, TURN RIGHT INTO PAUL KRUGER STREET, PROCEED STRAIGHT INTO MANSFIELD ROAD OR PAULKRUGER STREET, OFFLOAD, PROCEED AND STRAIGHT INTO DF MALAN ROAD, TURN LEFT INTO R566, TURN RIGHT INTO M35 (SOUTPAN ROAD), OFFLOAD, TURN LEFT INTO MOPANE ROAD, OFFLOAD, TURN RIGHT INTO COMMISIONER STREET, OFFLOAD, PROCEED AND TURN RIGHT INTO BUITERKANT STREET, OFFLOAD, PROCEED AND TURN LEFT INTO RIETGAT MAIN TAXI RANK.

7.1.1.1 RIET-GAT TAXI RANK (MABOPANE) (Origin), PRETORIA BLOED STREET RETAIL PARK MAIN TAXI RANK (Destination) - GPTSH(SOLLDTA)3507.A3(1001KJ1001MX00056719)ALTERNATIVE: FROM RIETGAT MAIN TAXI RANK, LOAD, TURN RIGHT INTO BUITEKANT STREET, PROCEED AND TURN LEFT INTO RUTH FIRST ROAD, PROCEED TO BLOCK UU, WW, LKK, LOAD, PROCEED AND TURN LEFT INTO RUTH FIRST ROAD, PROCEED TO BLOCK UU, WW, LKK, LOAD, PROCEED AND TURN LEFT INTO MALAN, LOAD, TURN RIGHT INTO BLOCK XX, LOAD, TURN RIGHT INTO THAPELO KHUNGWANA FUNERAL PARLOUR, LOAD, TURN RIGHT WITHIN BLOCK XX, AND PROCEED TO WHITE HOUSE, LOAD, PROCEED TO BIG TIME CELL C, LOAD, TURN RIGHT INTO LETLAPENG PASSAGE, LOAD, TURN LEFT NEXT TO MASHIPISANE SHOP, LOAD, TURN RIGHT INTO LUPHOKO STREET, LAOD, TURN RIGHT INTO UMPHAFA STREET, LAOD, TURN LEFT INTO RETHUSASECHABA TUCK SHOP, LOAD, PROCEED TO THANDABANTU TUCK SHOP, LOAD, TURN RIGHT INTO M20, TURN LEFT INTO RAD, TURN RIGHT INTO BLOED STREET, OFFLOAD, TURN RIGHT INTO PRINSLOO STREET, OFFLOAD, TURN RIGHT INTO BLOED STREET MAIN TAXI RANK. OFFLOAD AND LOAD.

RETURN:

FROM BLOED STREET MAIN TAXI RANK, LOAD, TURN RIGHT INTO BLOED STREET, TURN RIGHT INTO DF MALAN ROAD, TURN LEFT INTO R80, PROCEED AND TURN LEFT INTO M20 (HEBRON ROAD), TURN LEFT INTO BLOCK XX, OFFLOAD, TURN RIGHT INTO THAPELO KHUNGWANA FUNERAL PARLOUR, OFFLOAD, TURN RIGHT AND PROCEED STRAIGHT TO WHITE HOUSE, OFFLOAD, PROCEED TO BIG TIME CELL C, OFFLOAD, TURN RIGHT AND TURN LEFT INTO LETLAPENG, OFFLOAD, TURN LEFT NEXT TO MASHIPISANE SHOP, OFFLOAD, TURN RIGHT INTO UMPHOKO STREET, OFFLOAD, TURN RIGHT INTO UMPHAFA STREET, OFFLOAD, TURN LEFT AND RIGHT INTO RETHUSASECHABA TUCK SHOP, OFFLOAD, PROCEED TO THANDABANTU TUCK SHOP OFFLOAD, MAKE A U-TURN TURN AT PAULINE TACK SHOP, TURN LEFT INTO M20, PROCEED AND TURN RIGHT INTO BLCKS UU AND WW, PROCEED STRAIGHT INTO BUITEKANT STREET, PROCEED AND CROSS COMMISSIONER STREET, PROCEED AND TURN LEFT INTO RIETGAT MAIN TAXI RANK. OFFLOAD AND LOAD.

7.1.1.2 RIET-GAT TAXI RANK (MABOPANE) (Origin), SOSHANGUVE EXTENSION 10 (Destination) -

GPTSH(SOLLDTA)3523(1001KJ10021B00056742)FROM REITGAT MAIN TAXI RANK, LOAD, TURN RIGHT INTO 240

BUITEKANT STREET, TURN RIGHT INTO RUTH FIRST ROAD, TURN LEFT INTO M17, TURN LEFT INTO BLOCK TT SHOPPING COMPLEX, PROCEED TO REFITLHILEPELE PRIMARY SCHOOL, OFFLOAD AND LOAD, TURN RIGHT INTO COLLEN TAVERN, OFFLOAD AND LOAD, TURN LEFT INTO MADIBA PRIMARY SCHOOL, OFFLOAD AND LOAD, PROCEED AND PASS DITAUNG SECTION NEXT TO ZCC CHURCH, TURN RIGHT INTO EXTENTION 3, OFFLOAD AND LOAD, PROCEED STRAIGHT UNTIL M20 CROSS ROAD, TURN RIGHT INTO KOPANONG RAILWAY STATION, DROP OFF AND LOAD, TURN RIGHT INTO SOSHANGUVE EXTENTION 4, DROP OFF AND LOAD, PROCEED TO PHOMOLONG STATION, OFFLOAD AND LOAD, TURN LEFT INTO M20, PROCEED UNTIL SOSHANGUVE EXTENTION 5, DROP OFF AND LOAD, TURN LEFT INTO SOSHANGUVE EXTENTION 9, DROP OFF AND LOAD, TURN RIGHT INTO EXTENTION 10, DROP OFF AND LOAD, PROCEED STRAIGHT AND PASS TUMISANG DAY CARE CENTRE, PROCEED TO BOIPELO DAY CARE CENTRE, DROP OFF AND LOAD, PROCEED TO KGETHEGO DAY CARE CENTRE, DROP OFF AND LOAD, PROCEED TO AYANDA PRIMARY SCHOOL, OFFLOAD AND LOAD, PROCEED TO NEW SOUTH AFRICA HARDWARE, OFFLOAD AND LOAD, TURN LEFT INTO SOSHANGUVE EXTENTION 2, OFFLOAD AND LOAD, PROCEED AND TURN RIGHT INTO IDURN LEFT INTO SOSHANGUVE EXTENTION 2, OFFLOAD AND LOAD, PROCEED TO AYANDA PRIMARY SCHOOL, OFFLOAD AND LOAD, PROCEED TO NEW SOUTH AFRICA HARDWARE, OFFLOAD AND LOAD, TURN LEFT INTO SOSHANGUVE EXTENTION 2, OFFLOAD AND LOAD, PROCEED AND TURN RIGHT INTO IDURALENG PRIMARY SCHOOL ROAD, DROP OFF AND LOAD, TURN LEFT INTO SEKHIKHUNI STREET, PROCEED STRAIGHT AND JOIN M17, DROP OFF AND LOAD, TURN LEFT INTO SEKHIKHUNI STREET, PROCEED STRAIGHT AND JOIN

RETURN BACK THE SAME ROUTE

7.1.1.2 RIET-GAT TAXI RANK (MABOPANE) (Origin), BELLE OMBRE STATION MAIN TAXI RANK (Destination) - GPTSH(SOLLDTA)3506.A1(1001KJ1001RA00056715)ALTERNATIVE:

FROM RIETGAT MAIN TAXI RANK, LOAD, TURN RIGHT INTO BUITERKANT STREET, PROCEED AND TURN LEFT INTO COMMISIONER STREET, PROCEED STAIGHT INTO R80, OFF RAMP AND TURN LEFT INTO BREMMER STREET, OFFLOAD, PROCEED AND TURN LEFT INTO MOOT STREET, OFFLOAD, TURN RIGHT INTO DF MALAN ROAD, OFFLOAD, PROCEED AND TURN LEFT INTO BOOM STREET, OFFLOAD, PROCEED AND TURN LEFT INTO COWIE STREET, PROCEED AND TURN RIGHT INTO BELLE OMBRE STATION MAIN TAXI RANK, DROP OFF AND LOAD.

RETURN:

FROM BELLE OMBRE MAIN TAXI RANK, LOAD, TURN LEFT INTO COWIE STREET, TURN RIGHT INTO BLOED STREET, PROCEED AND TURN RIGHT INTO DF MALAN ROAD, TURN LEFT INTO MABOPANE HIGH-WAY (R80), PROCEED STAIGHT INTO COMMISIONER STREET, OFFLOAD, PROCEED AND TURN RIGHT INTO BUITERKANT STREET, OFFLOAD, PROCEED AND TURN LEFT INTO RIETGAT MAIN TAXI RANK, DROP OFF AND LOAD.

7.1.1.2 RIET-GAT TAXI RANK (MABOPANE) (Origin), PRETORIA BLOED STREET RETAIL PARK MAIN TAXI RANK (Destination) - GPTSH(SOLLDTA)3505.A2(1001KJ1001MX00056712)ALTERNATIVE: FROM RIETGAT MAIN TAXI RANK, LOAD, TURN RIGHT INTO BUITERKANT STREET, PROCEED AND TURN LEFT INTO COMMISIONER STREET, PROCEED STRAIGHT INTO R80, PROCEED STRAIGHT AND TURN RIGHT INTO DF MALAN, TURN LEFT INTO BOOM STREET, DROP OFF, TURN RIGH INTO SCHURBAT STREET, DROP OFF ONLY, TURN LEFT INTO VERMEULEN STREET, DROP OFF, PROCEED STRAIGHT AND TURN LEFT INTO BEATRIX STREET, DROP OFF, TURN RIGHT INTO DR SAVAGE ROAD, DROP OFF, PROCEED AND TURN RIGHT INTO BLOED STREET, DROP OFF, PROCEED AND TURN RIGHT INTO BLOED STREET MAIN TAXI RANK, DROP OFF AND LOAD.

RETURN :

FROM BLOED MAIN TAXI RANK, LOAD, TURN RIGHT INTO BLOED STREET, TURN RIGHT INTO DF MALAN ROAD, TURN LEFT INTO R80, PROCEED STRAIGHT INTO COMMISSIONER STREET, PROCEED AND TURN RIGHT INTO BUITERKANT STREET, PROCEED AND TURN LEFT IINTO RIETGAT MAIN TAXI RANK. DROP OFF.

7.1.1.2 RIET-GAT TAXI RANK (MABOPANE) (Origin), PRETORIA BELLE OMBRE MAIN TAXI RANK (Destination) -GPTSH(SOLLDTA)3506(1001KJ1001R800056714)FROM RIETGAT MAIN TAXI RANK, LOAD, TURN RIGHT INTO BUITERKANT STREET, PROCEED AND TURN LEFT INTO COMMISIONER STREET, PROCEED STRAIGHT INTO R80, OFF RAMP AND TURN LEFT INTO BREMMER STREET, OFFLOAD, PROCEED AND TURN LEFT INTO MOOT STREET, OFFLOAD, TURN RIGHT INTO DF MALAN ROAD, OFFLOAD, PROCEED AND TURN LEFT INTO BOOM STREET, OFFLOAD, PROCEED AND TURN LEFT INTO PORTGITER STREET, OFFLOAD, PROCEED AND TURN RIGHT INTO BELLE OMBRE PLAZA MAIN TAXI RANK, DROP OFF AND LOAD.

RETURN :

FROM BELLE OMBRE PLAZA MAIN TAXI RANK, LOAD, PROCEED STRAIGHT INTO SCHUBARD STREET, TURN RIGHT INTO BLOED STREET, PROCEED AND TURN RIGHT INTO DF MALAN ROAD, PROCEED AND TURN LEFT INTO R80, PROCEED STRAIGHT INTO COMMISSIONER STREET, OFFLOAD, PROCEED AND TURN RIGHT INTO BUITERKANT STREET, OFFLOAD, PROCEED AND TURN LEFT INTO RIETGAT MAIN TAXI RANK.

7.1.1.2 RIET-GAT TAXI RANK (MABOPANE) (Origin), PRETORIA BLOED STREET RETAIL PARK MAIN TAXI RANK (Destination) - GPTSH(SOLLDTA)3505.A3(1001KJ1001MX00056713)ALTERNATIVE : FROM RIETGAT MAIN TAXI RANK, LOAD, TURN RIGHT INTO BUITERKANT STREET, PROCEED AND TURN LEFT INTO COMMISIONER STREET, PROCEED UNTIL R80, PROCEED STRAIGHT AND TURN RIGHT INTO DF MALAN

ROAD, TURN LEFT INTO BOOM STREET, OFFLOAD, TURN RIGHT INTO SCHURBAT STREET, DROP OFF ONLY, TURN LEFT INTO VERMEULEN STREET, OFFLOAD, PROCEED AND TURN LEFT INTO BEATRIX STREET, OFFLOAD, PROCEED AND TURN LEFT INTO PROES STREET, OFFLOAD, TURN RIGHT INTO DU TOIT STREET, OFFLOAD, PROCEED STRAIGHT AND JOIN BLOED STREET, TURN RIGHT INTO BLOED STREET MAIN TAXI RANK. DROP OFF AND LOAD.

RETURN :

FROM BLOED MAIN TAXI RANK, LOAD, TURN RIGHT INTO BLOED STREET, TURN RIGHT INTO DF MALAN ROAD, TURN LEFT INTO R80, PROCEED STRAIGHT INTO COMMISSIONER STREET, PROCEED AND TURN RIGHT INTO BUITERKANT STREET, PROCEED AND TURN LEFT IINTO RIETGAT MAIN TAXI RANK. DROP OFF.

7.1.1.2 RIET-GAT TAXI RANK (MABOPANE) (Origin), ROSSLYN MAIN TAXI RANK (Destination) -GPTSH(SOLLDTA)3502(1001KJ1001Q600056680)NO INFORMATION ON ARTA FORM FROM REITGAT MAIN TAXI RANK, LOAD, TURN RIGHT INTO BUITERKANT STREET, PROCEED AND PASS COMMISIONER STREET, TURN RIGHT INTO RUTH FIRST STREET, TURN LEFT INTO M17, TURN LEFT INTO M20 (HEBRON ROAD), PROCEED AND TURN RIGHT INTO M20 (ROSSLYN ROAD), TURN RIGHT INTO KITSHOFF STREET, DROP OFF ONLY, TURN LEFT INTO PIET RAUTERNBACH STREET, DROP OFF ONLY, TURN LEFT INTO R566, DROP OFF, TURN RIGHT INTO HARDIE MULLER STREET, DROP OFF, PROCEED AND TURN RIGHT INTO R566, DROP OFF, TURN RIGHT INTO HARDIE MULLER STREET, DROP OFF, TURN RIGHT INTO COR DELFOS STREET, DROP OFF, PROCEED UNTIL BMW FACTORY, DROP OFF, TURN RIGHT INTO COR DELFOS STREET, DROP OFF, TURN RIGHT INTO HENDRIC VAN ECK STREET, DROP OFF, PROCEED AND TURN RIGHT INTO ERNEST OPPENHEIMER STREET, DROP OFF, PROCEED AND TURN RIGHT INTO PIET PRETORIUS STREET, PROCEED AND TURN RIGHT INTO M20 (ROSSLYN ROAD), PROCEED AND TURN RIGHT INTO PIET PRETORIUS STREET, PROCEED AND TURN RIGHT INTO M20 (ROSSLYN ROAD), PROCEED AND TURN RIGHT INTO PIET PRETORIUS STREET, PROCEED AND TURN RIGHT INTO ROSSLYN MAIN TAXI RANK, DROP OFF AND LOAD. RETURN

FROM ROSSLYN MAIN TAXI RANK, TURN LEFT INTO PIET PRETORIUS STREET, TURN LEFT INTO M20 ROSSLYN ROAD, PROCEED AND TURN LEFT M20 (HEBRON ROAD), TURN RIGHT INTO M17, PROCEED AND TURN RIGHT INTO RUTH FIRST ROAD, TURN LEFT INTO BUITEKANT STREET, PROCEED STRAIGHT TO RIETGAT MAIN TAXI RANK DROP OFF AND LOAD.

7.1.1.2 RIET-GAT TAXI RANK (MABOPANE) (Origin), SOSHANGUVE BLOCK HH (Destination) -GPTSH(SOLLDTA)3510(1001KJ10021100056710)FROM RIETGAT MAIN TAXI RANK, LOAD, TURN LEFT INTO BUITEKANT STREET, PROCEED TO BLOCK IA TO FF, DROP OFF AND LOAD, PROCEED TO BLOCK LL AND GG, OFFLOAD AND LOAD, PROCEED TO BLOCK JJ AND HH, DROP OFF AND LOAD, TURN RIGHT INTO BLOCK HH, DROP OFF AND LOAD,

RETURN:

FROM SOSHANGUVE BLOCK HH, LOAD, PROCEED AND TURN LEFT INTO LERATO BOTTLE STORE ROAD, OFFLOAD AND LOAD, TURN LEFT INTO BUITEKANT STREET, LOAD AND OFFLOAD, PROCEED AND TURN RIGHT INTO RIETGAT MAIN TAXI RANK.

7.1.1.2 RIET-GAT TAXI RANK (MABOPANE) (Origin), AKASIA STATION MAIN TAXI RANK (Destination) -GPTSH(SOLLDTA)3503(1001KJ10020Y00056685)FROM RIETGAT MAIN TAXI RANK, LOAD, TURN RIGHT INTO BUITEKANT STREET, PROCEED AND PASS COMMISIONER STREET, TURN RIGHT INTO RUTH FIRST STREET, TURN LEFT INTO M17, TURN LEFT INTO M20 (HEBRON ROAD), PROCEED AND TURN RIGHT INTO M20 (ROSSLYN ROAD), TURN RIGHT INTO PIET PRETORIUS STREET, PROCEED AND TURN LEFT INTO DE-WAAL STREET, TURN RIGHT INTO DOREEN LAAN STREEET, PROCEED AND TURN LEFT INTO FRED OTTO STREET, PROCEED AND ENTER AKASIA STATION MAIN TAXI RANK, DROP OFF AND LOAD.

RETURN USING SAME ROUTE

7.1.1.2 SOSHANGUVE RIETGAT MAIN TAXI RANK (Origin), SOSHANGUVE BLOCK F, G AND H. (TRANSFER) (Destination) -GPTSH(SOLLDTA)3501.A2(10010K10020W00056711)ALTERNATIVE : FROM REITGAT MAIN TAXI RANK, LOAD, TURN RIGHT INTO BUITEKANT STREET, TURN LEFT AT GARDEN CENTRE, PROCEED STRAIGHT AND TURN LEFT INTO TOTAL GARAGE ROAD, PROCEED AND TURN RIGHT INTO HALALA ROAD, TURN RIGHT INTO COLLEGE ROAD. PROCEED STRAIGHT UNTIL TRANSFER, DROP OFF AND LOAD ALONG THE ROUTE.

RETURN BACK THE SAME ROUTE TO RIETGAT MAIN TAXI RANK.

7.1.1.2 RIET-GAT TAXI RANK (MABOPANE) (Origin), PRETORIA BLOED STREET RETAIL PARK MAIN TAXI RANK (Destination) - GPTSH(SOLLDTA)3505.A4(1001KJ1001MX00056702)ALTERNATIVE:A4 FROM RIETGAT MAIN TAXI RANK, LOAD, TURN RIGHT INTO BUITERKANT STREET, PROCEED AND TURN LEFT INTO COMMISIONER STREET, PROCEED STRAIGHT INTO R80, PROCEED AND TURN RIGHT INTO DF MALAN ROAD, TURN LEFT INTO BOOM STREET, OFFLOAD, PROCEED AND TURN RIGHT INTO PAUL KRUGER, OFFOAD, TURNLEFT INTO VERMEULIN STREET, OFFLOAD, TURN LEFT INTO VANDER WALT STREET, OFFLOAD, TURN RIGHT INTO BOOM STREET, OFFLOAD, TURN RIGHT INTO PRINSLO STREET, PROCEED AND

TURN RIGHT INTO BLOED STREET RATEIL PARK MAIN TAXI RANK.

RETURN :

FROM BLOED MAIN TAXI RANK, LOAD, TURN RIGHT INTO BLOED STREET, TURN RIGHT INTO DF MALAN ROAD, TURN LEFT INTO R80, PROCEED STRAIGHT INTO COMMISSIONER STREET, PROCEED AND TURN RIGHT INTO BUITERKANT STREET, PROCEED AND TURN LEFT IINTO RIETGAT MAIN TAXI RANK. DROP OFF.

7.1.1.3 SOSHANGUVE RIETGAT MAIN TAXI RANK (Origin), SOSHANGUVE BLOCK F, G AND H. (TRANSFER) (Destination) - GPTSH(SOLLDTA)3501.A1(1001OK10020W00056663)ALTERNATIVE :A1

FROM RIETGAT MAIN TAXI RANK, LOAD, PROCEED STRAIGHT INTO CARAVAN ROAD, TURN RIGHT INTO BLOCK AA, DROP OFF AND LOAD, PROCEED INTO NYATHIKAZI ROAD. DROP OFF AND LOAD, PROCEED AND TURN LEFT INTO BUITEKANT STREET, DROP OFF AND LOAD, TURN LEFT INTO F WEST ROAD, DROP OFF AND LOAD, PROCEED STRAIGHT AND TURN LEFT INTO OLD OFFICE ROAD, AT 3 WAY STOP TURN LEFT INTO TOTAL GARAGE ROAD BLOCK F, PROCEED STRAIGHT BETWEEN BLOCK F AND H, PROCEED STRAIGHT PASS FALALA UNTIL ENGEN GARAGE, BLOCK CC. RETURN BACK LOADING AND OFFLOADING, TURN LEFT INTO VILAKAZI ROAD, PROCEED STRAIGHT AND TURN RIGHT INTO COLLEGE ROAD PROCEED STRAIGHT UNTIL TRANSFER, DROP OFF AND LOAD ALONG THE ROUTE.

7.1.1.3 RIET-GAT TAXI RANK (MABOPANE) (Origin), PRETORIA BLOED STREET RETAIL PARK MAIN TAXI RANK (Destination) - GPTSH(SOLLDTA)3505.A5(1001KJ1001MX00056709)ALTERNATIVE :A5 FROM RIETGAT MAIN TAXI RANK, LOAD, TURN RIGHT INTO BUITERKANT STREET, PROCEED AND TURN LEFT INTO COMMISIONER STREET, PROCEED STRAIGHT INTO R80, PROCEED AND OFF-RAMP LEFT INTO BREMMER STREET, OFFLOAD, PROCEED AND TURN LEFT INTO MOOT STREET, OFFLOAD, TURN RIGHT INTO DF MALAN ROAD, OFFLOAD, PROCEED AND TURN LEFT INTO BOOM STREET, OFFLOAD, PROCEED AND TURN RIGHT INTO PRINSLO STREET, OFFLOAD, TURN RIGHT INTO BLOED STREET, PROCEED AND TURN RIGHT INTO BLOED STREET MAIN TAXI RANK.

RETURN :

FROM BLOED MAIN TAXI RANK, LOAD, TURN RIGHT INTO BLOED STREET, TURN RIGHT INTO DF MALAN ROAD, TURN LEFT INTO R80, PROCEED STRAIGHT INTO COMMISSIONER STREET, PROCEED AND TURN RIGHT INTO BUITERKANT STREET, PROCEED AND TURN LEFT IINTO RIETGAT MAIN TAXI RANK. DROP OFF.

7.1.1.3 RIET-GAT TAXI RANK (MABOPANE) (Origin), WONDERPARK SHOPPING COMPLEX TAXI RANK (Destination) -GPTSH(SOLLDTA)3504(1001KJ1001UM00056697)FROM RIETGAT MAIN TAXI RANK, LOAD, TURN RIGHT INTO BUITEKANT STREET, PROCEED AND PASS COMMISIONER STREET, TURN RIGHT INTO RUTH FIRST STREET, TURN LEFT INTO M17, TURN LEFT INTO M20 (HEBRON ROAD), PROCEED AND TURN RIGHT INTO M20 (ROSSLYN ROAD), TURN RIGHT INTO PIET PRETORIUS STREET, PROCEED AND TURN LEFT INTO DE-WAAL STREET, TURN RIGHT INTO DOREEN LAAN STREEET, TURN LEFT INTO FIRST AVENUE, TURN RIGHT INTO REGINALD LAAN STREET, TURN LEFT INTO DALE LAAN, DROP OFF AND LOAD, PROCEED TO AKASIA MUNICIPALITY OFFICES, OFFLOAD AND LOAD, TURN RIGHT INTO HENDRICK STREET, TURN LEFT INTO WONDERPARK SHOPPING COMPLEX, OFFLOAD AND LOAD.

RETURN BACK USING THE SAME ROUTE.

7.1.1.3 RIET-GAT TAXI RANK (MABOPANE) (Origin), WONDERBOOM STATION MAIN TAXI RANK (Destination) -GPTSH(SOLLDTA)3524(1001KJ1001U300056747)FROM RIETGAT MAIN TAXI RANK, LOAD, TURN RIGHT INTO BUITERKANT STREET, TURN LEFT INTO COMMISIONER STREET, OFF- RAMP INTO R566 (ROSSLYN ROAD), TURN RIGHT INTO WILLEM KRUYWAGEL ROAD, DROP OFF AND LOAD, PROCEED AND TURN LEFT INTO DAAN DEWAT NEL ROAD, OFFLOAD AND LOAD, PROCEED AND TURN LEFT INTO GERRIET MARITZ STREET, OFFLOAD AND LOAD, PROCEED AND TO OK SHOPPING COMPLEX, OFFLOAD AND LOAD, PROCEED INTO GERITZ MARITZ STREET, OFFLOAD AND LOAD, TURN RIGHT INTO KOOS DELAREY STREET, OFFLAOD AND LOAD, TURN LEFT INTO RACHEL- DE BEER STREET, DROP OFF AND LOAD, PROCEED UNTIL WONDERBOOOM STATION MAIN TAXI RANK, DROP OFF AND LOAD.

RETURN:

FROM WONERBOOM MAIN TAXI RANK, LOAD, TURN RIGHT INTO RACHEL DE-BEER STREET, TURN LEFT INTO KOOS DELAREY ROAD, PROCEED AND TURN RIGHT INTO DAAN DE-WET NEL SREET, TURN LEFT INTO WILLEM KRYWAGEL ROAD, TURN RIGHT AND JOIN R566, PROCEED AND ON RAMP LEFT ONTO R80, PROCED INTO COMMISSIONER STREET, OFFLOAD, TURN RIGHT INTO BUITERKANT STREET, OFFLOAD, PROCEED AND TURN LEFT INTO RIETGAT MAIN TAXI RANK, OFFLOAD AND LAOD,

7.1.1.3 RIET-GAT TAXI RANK (MABOPANE) (Origin), PRETORIA BLOED STREET RETAIL PARK MAIN TAXI RANK

(Destination) - GPTSH(SOLLDTA)3505.A1(1001KJ1001MX00056690)A1 ALTERNATIVE:A1

FROM RIETGAT MAIN TAXI RANK, LOAD, TURN RIGHT INTO BUITERKANT STREET, PROCEED AND TURN LEFT INTO COMMISIONER STREET, PROCEED STRAIGHT INTO R80, PROCEED STRAIGHT AND TURN RIGHT INTO DF MALAN ROAD, TURN LEFT INTO BOOM STREET, OFFLOAD, TURN RIGHT INTO SCHUBARD STREET, OFFLOAD, TURN LEFT INTO VERMEULEN STREET, OFFLOAD, TURN LEFT INTO DU TOIT STREET, OFFLOAD, PROCEED AND TURN LEFT INTO BLOED STREET, OFFLOAD, PROCEED AND TURN RIGHT INTO BLOED STREET RETAIL PARK MAIN TAXI RANK, DROP OFF AND LOAD.

RETURN :

FROM BLOED MAIN TAXI RANK, LOAD, TURN RIGHT INTO BLOED STREET, TURN RIGHT INTO DF MALAN ROAD, TURN LEFT INTO R80, PROCEED STRAIGHT INTO COMMISSIONER STREET, PROCEED AND TURN RIGHT INTO BUITERKANT STREET, PROCEED AND TURN LEFT IINTO RIETGAT MAIN TAXI RANK. DROP OFF.

7.1.1.3 RIET-GAT TAXI RANK (MABOPANE) (Origin), PRETORIA BLOED STREET RETAIL PARK MAIN TAXI RANK (Destination) - GPTSH(SOLLDTA)3505(1001KJ1001MX00056687)FROM RIETGAT MAIN TAXI RANK, LOAD, TURN RIGHT INTO BUITERKANT STREET, PROCEED AND TURN LEFT INTO COMMISIONER STREET, PROCEED STRAIGHT INTO R80, PROCEED STRAIGHT AND TURN RIGHT INTO DF MALAN ROAD, TURN LEFT INTO BOOM STREET, OFFLOAD, TURN RIGH INTO SCHURBAT STREET, DROP OFF ONLY, TURN LEFT INTO VERMEULEN STREET, DROP OFF, TURN LEFT INTO VAN DER- WALT STREET, DROP OFF ONLY, TURN RIGHT INTO BOOM STREET, DROP OFF, TURN RIGHT INTO PRINSLO STREET, TURN RIGHT INTO BLOED STREET, PROCEED AND TURN RIGHT INTO BLOED STREET RETAIL PARK MAIN TAXI RANK. DROP OFF AND LOAD.

RETURN :

FROM BLOED MAIN TAXI RANK, LOAD, TURN RIGHT INTO BLOED STREET, TURN RIGHT INTO DF MALAN ROAD, TURN LEFT INTO R80, PROCEED STRAIGHT INTO COMMISSIONER STREET, PROCEED AND TURN RIGHT INTO BUITERKANT STREET, PROCEED AND TURN LEFT IINTO RIETGAT MAIN TAXI RANK. DROP OFF.

 7.1.1.3 RIET-GAT TAXI RANK (MABOPANE) (Origin), SOSHANGUVE EXTENTION 1 (Destination) -GPTSH(SOLLDTA)3523.A2(1001KJ10021D00056745)ALTERNATIVE: FROM RIETGAT MAIN TAXI RANK, LOAD, TURN RIGHT INTO BUITERKANT STREET, TURN RIGHT INTO RUTH FIRST ROAD, TURN LEFT INTO M17, TURN RIGHT AT FOURWAY STOP, PROCEED AND ENTER EXTENTION 1, DROP OFF AND LOAD, RETURN:

FROM SOSHANGUVE EXTENSION 1, LOAD, PROCEED STRAIGHT INTO HEBRON ROAD, OFFLOAD AND LOAD, PROCEED AND TURN LEFT INTO M17, PROCEED AND TURN RIGHT INTO RUTH FIRST ROAD, PROCEED AND TURN LEFT INTO BUITEKANT STREET, PROCEED AND TURN LEFT INTO RIETGAT MAIN TAXI RANK,

- 7.1.1.3 RIET-GAT TAXI RANK (MABOPANE) (Origin), SOSHANGUVE EXTENTION 10, 12 AND 13 (Destination) -GPTSH(SOLLDTA)3523.A1(1001KJ10021C00056744)ALTERNATIVE: FROM RIETGAT MAIN TAXI RANK, LOAD, TURN RIGHT INTO BUITERKANT STREET, TURN RIGHT INTO RUTH FIRST STREET, OFFLOAD AND LOAD, TURN LEFT INTO M17, OFFLOAD AND LOAD, PROCEED STRAIGHT BETWEEN BLOCK TT AND EXTENTION 1, OFFLOAD AND LOAD, PROCEED AND TURN LEFT IKNTO HEBRON ROAD, OFFLOAD AND LOAD, TURN LEFT INTO EXTENTION 13 AND 12, DROP OFF AND LOAD, PROCEED AND TURN LEFT INTO EXTENTION 10, DROP OFF AND LOAD, PROCEED AND TURN RIGHT INTO KGETHEGO DAY CARE CENTRE ROAD, OFFLOAD AND LOAD, PROCEED TO AYANDA DAY CARE CENTRE, OFFLOAD AND LOAD, RETURN BACK USING THE SAME ROUTE.
- 7.1.1.3 SOSHANGUVE RIETGAT MAIN TAXI RANK (Origin), Kwamhlanga NU (Kwamahlanga) (Destination) -GPTSH(SOLLDTA)3527(1001OK8201D510119564)3527 FROM RIETGAT TAXI RANK LOAD TURN RIGHT INTO BUITEKANT STREET TURN LEFT INTO COMMISIONER TURNLEFT INTO MOPANE ROAD, TURN RIGHT INTO M35 SOUTPAN ROAD, TRUN LEFT INTO ROOIVAAL ROAD, TURN LEFT INTI WARMBATH ROAD, TURN LEFT INTO VAALMASDAL ROAD AND PASS VAALMANSDAL MILITARY BASE, PROCEED STRAIGHT AND TURN RIGHT INTO 573 ROAD MOLOTO ROAD, PROCEED STRAIGHT AND PASS MOLOTO PROCEED AND TURN INTO KWAMHLANGA TAXI RANK FROP OFF AND LOAD AND RETURN BACK SAME ROUTE TO RIETGAT TAXI RANK.
- 7.1.1.3 SOSHANGUVE RIETGAT MAIN TAXI RANK (Origin), SOSHANGUVE BLOCK F, G AND H. (TRANSFER) (Destination) -GPTSH(SOLLDTA)3501(1001OK10020W00056661)FROM RIETGAT MAIN TAXI RANK, LOAD, TURN RIGHT INTO BUITEKANT STREET, TURN LEFT INTO F WEST ROUTE, PROCEED STRAIGHT, TURN LEFT INTO OLD OFFICE ROAD, AT 3 WAY STOP TURN LEFT INTO TOTAL GARAGE ROAD BLOCK F, PROCEED STRAIGHT BETWEEN BLOCK F AND H, PROCEED STRAIGHT PASS FALALA UNTIL ENGEN GARAGE, BLOCK CC. RETURN BACK LOADING AND OFFLOADING, TURN LEFT INTO VILAKAZI ROAD, PROCEED STRAIGHT AND TURN RIGHT INTO COLLEGE ROAD PROCEED STRAIGHT UNTIL TRANSFER, DROP OFF AND LOAD ALONG THE ROUTE.

RETURN BACK THE SAME ROUTE TO RIETGAT MAIN TAXI RANK.

7.1.1.4 RIET-GAT TAXI RANK (MABOPANE) (Origin), SOSHANGUVE BLOCK K, L AND M ENDING AT CIRCUIT OFFICE (Destination) - GPTSH(SOLLDTA)3501.A3(1001KJ10020X00056672)ALTERNATIVE:3 FROM RIETGAT MAIN TAXI RANK, LOAD, TURN RIGHT INTO BUITERKANT STREET, PROCEED AND TURN RIGHT INTO BLOCK K, DROP OFF AND LOAD, PROCEED STRAIGHT INTO BLOCK M, DROP OFF AND LOAD, PROCEED UNTIL SOSHANGUVE TSHWANE UNIVERSITY OF TECHNOLOGY, DROP OFF AND LOAD, TURN RIGHT INTO T.U.T ROAD, PROCEED UNTIL CIRCUIT OFFICE, DROP OFF AND LOAD.

RFTURN[.]

FROM CIRUIT OFFICE, LOAD, PROCEED STRAIGHT UNTIL T.U.T MAIN GATE, DROP OFF AND LOAD, PROCEED AND TURN RIGHT INTO PHILLIP ROAD, TURN RIGHT INTO BLOCK V V, PROCEED WITHIN BLOCK V V, TURN RIGHT INTO PHILLIP ROAD. PROCEED UNTIL TRANSFER ROAD. DROP OFF AND LOAD. PROCEED STRAIGHT AND RETURN BACK TO RIERGAT MAIN TAXI RANK.

7.1.1.4 RIET-GAT TAXI RANK (MABOPANE) (Origin), SOSHANGUVE BLOCK K, L AND M ENDING AT CIRCUIT OFFICE (Destination) - GPTSH(SOLLDTA)3501.A4(1001KJ10020X00056674)ALTERNATIVE:A4 FROM RIETGAT MAIN TAXI RANK, LOAD, TURN RIGHT INTO BUITERKANT STREET, PROCEED AND TURN RIGHT UNTIL BLOCK K (POWER STATION) PROCEED WITHIN BLOCK K, PROCEED AND PASS MASHIGO FUNERAL UNDERTAKER, PROCEED TURN RIGHT AT KALALA SHOPPING CENTRE (HILTOP), PROCEED STRAIGHT UNTIL T.JUNCTION AND TURN LEFT INTO T.U.T ROAD, TURN RIGHT AND PROCEED TOWARDS T.U.T MAIN GATE, PROCEED AND TURN LEFT INTO PHILLIP ROAD, DROP OFF AND LOAD, TURN RIGHT INTO BLOCK V V, PROCEED WITHIN BLOCK V V, TURN RIGHT INTO PHILLIP ROAD, PROCEED UNTIL TRANSFER ROAD, DROP OFF AND LOAD.

PROCEED STRAIGHT AND RETURN BACK TO RIERGAT MAIN TAXI RANK.

- 7.1.1.4 SOSHANGUVE RIETGAT MAIN TAXI RANK (Origin), Giyani Taxi Rank (Destination) -GPTSH(SOLLDTA)3526.INP(10010K520AJX10119563)FROM RIETGAT TAXI RANK LOAD, TURN TURN LEFT INTO BUITEKANT STREET, TURN RIGHT INTO MASHMAID STREET, PROCEED STRAIGHT AND TURN LEFT INTO OUTLINE ROAD, PROCEED AND TURN RIGHT INTO LUCAS MANGOPE ROAD, PROCEED STRAIGHT UNTIL HAMMANSKRAAL AND TURN RIGHT INTO SAPS COLLEGE ROAD AND TURN RIGHT INTO R101, TURN LEFT INTO SECOND ROBOTS. PROCEED STRAIGHT AND TURN LEFT INTO N1 NORTH. PROCEED STRAIGHT AND PASS MANZOLE, MANTSOLE, OFF RAMP INTO MOKGOPONG, ON R101, PROCEED STRAIGHT ON MOKOPANE ON THABO MBEKI ROAD, PROCEED STRAIGHT ON R101 UNTIL POLOKWANE, PROCEED STRIGHT IN GROBLER STREET, TURN LEFT INTO MOEKETSI ROAD, PROCEED STRIGHT INTO MAPALOLE AND PROCEED STRAIGHT INTO MAPAPATI VILLAGE, TURN RIGHT INTO GIYANE TAXI RANK LOFF LOAD AND LOAD AND RETURN BACK SAME ROUTE TO RIETGAT TAXI RANK.
- 7.1.1.4 SOSHANGUVE RIETGAT MAIN TAXI RANK (Origin), polokwane pick `n pay taxi rank (Pietersburg) (Destination) -GPTSH(SOLLDTA)3525.INP(1001OK520AJX10119560)FROM RIETGAT TAXI RANK LOAD, TURN LEFT INTO BUITEKANT STREET, TURN RIGHT INTO MASHMAID STREET, PROCEED STRAIGHT AND TURN LEFT INTO OUTLINE ROAD, PROCEED AND TURN RIGHT INTO LUCAS MANGOPE ROAD, PROCEED STRAIGHT UNTIL HAMMANSKRAAL AND TURN RIGHT INTO SAPS COLLEGE ROAD AND TURN RIGHT INTO R101, TURN LEFT INTO SECOND ROBOTS, PROCEED STRAIGHT AND TURN LEFT INTO N1 NORTH, PROCEED STRAIGHT AND PASS MANZOLE, MANTSOLE, OFF RAMP INTO MOKGOPONG, ON R101, PROCEED STRAIGHT ON MOKOPANE ON THABO MBEKI ROAD. PROCEED STRAIGHT ON R101 UNTIL POLOKWANE TURN LEFT INTO BOK STREET PROCEED STRAIGHT AND TURN RIGHT INTO RISSIK STREET, TURN RIGHT INTO PAUL KRUGER STREET UNTIL POLOKWANE PICK'N PAY TAXI RANK DROP OFF AND LOAD AND RETURN BACK SAME ROUTE TO RIETGAT TAXI RANK
- 7.1.1.4 SOSHANGUVE RIETGAT MAIN TAXI RANK (Origin), polokwane pick 'n pay taxi rank (Pietersburg) (Destination) -GPTSH(SOLLDTA)3525.A2.INP(10010K520AJX10119562)FROM RIETGAT TAXI RANK LOAD, TURN LEFT INTO BUITEKANT STREET. TURN LEFT INTO COMMISIONER STREET. TURN LEFT INTI MOPANE STREET TUTN LEFT INTO ROOIVAAL ROAD, TURN LEFT INTO BUILT ROAD, TURN LEFT INTO LESHOF ROAD, TURN LEFT INTO WARMBATH ROAD TURN LEFT INTO MARRY HILL ROAD, TURN LEFT INTO N1 NORTH, PROCEED STRAIGHT INTO POLOKWANE PICK'N PAY TAXI RANK AND RETURN BACK SAME ROUTE TO RIETGAT TAXI RANK.
- 7.1.1.4 SOSHANGUVE RIETGAT MAIN TAXI RANK (Origin), polokwane pick `n pay taxi rank (Pietersburg) (Destination) -GPTSH(SOLLDTA)3525.A1.INP(1001OK520AJX10119561)FROM RIETGAT TAXI RANK LOAD, TURN LEFT INTO BUITEKANT STREET, TURN RIGHT INTO MASHMAID STREET, PROCEED STRAIGHT AND TURN LEFT INTO OUTLINE ROAD, PROCEED AND TURN RIGHT INTO LUCAS MANGOPE ROAD, PROCEED STRAIGHT UNTIL HAMMANSKRAAL, PROCEED STRAIGHT ON LUCAS MANGOPE TURN RIGHT INTO TEMBA SHOPPING COMPLEX AND TURN RIGHT AN DPROCEED STRISGHT SND TURN LEFT INTO R101, PASS MOKOPONG, PROCEED STRAIGHT ON MOKOPANE ON THABO MBEKI ROAD, PROCEED STRAIGHT ON R101 UNTIL POLOKWANE TURN LEFT INTO BOK STREET PROCEED STRAIGHT AND TURN RIGHT INTO RISSIK STREET, TURN RIGHT INTO PAUL KRUGER STREET UNTIL POLOKWANE PICK'N PAY TAXI RANK DROP OFF AND LOAD AND RETURN BACK. SAME ROUTE TO RIETGAT TAXI RANK.

7.1.1.4 RIET-GAT TAXI RANK (MABOPANE) (Origin), SOSHANGUVE BLOCK NN (Destination) -

GPTSH(SOLLDTA)3512.A1(1001KJ10020Z00057152)ALTERNATIVE:A1

FROM SOSHANGUVE RIETGAT MAIN TAXI RANK, LOAD, PROCEED STRAIGHT INTO CARAVAN ROAD, OFFLOAD AND LOAD, TURN LEFT BETWEEN BLOCK BB AND DD, OFFLOAD AND LOAD, TURN RIGHT INTO BLOCK DD, OFFLOAD AND LOAD, PROCEED AND MAKE A U-TURN AT END OF ROAD CIRCLE, DROP OFF AND LOAD,

RETURN

FROM BLOCK DD END OF ROAD CIRCLE, PROCEED AND TURN RIGHT BETWEEN BLOCK DD AND BB, OFFLOAD AND LOAD, PROCEED AND TURN LEFT INTO MASHAMAITE GARAGE ROAD, OFFLOAD AND LOAD, PROCEED AND TURN LEFT INTO BUITERKANT STREET, PROCEED AND TURN RIGHT INTO RIETGAT MAIN TAXI RANK, OFFLOAD AND LOAD.

1) AOGPGP0120867 2) MP MASEKELA 5608110201089 8	 343 Unit D, Temba, hammanskraal, 0040 KENTUCKY UNITED TAXI ASSOCIATION 	
4) not available New OL	5) 1 x 15 (Seating)	
6)	Gazette Number: GPGTSHW816 (13 Dec 2016)	

7.1.) Proposed List of Routes

- 7.1.1.) Minibus taxi-type service
- 7.1.1.1. JOHANNESBURG PARK CITY MAIN TAXI RANK (Origin), HAMMANSKRAAL/KOPANONG MAIN TAXI RANK (Destination) - GPCOJ(KUTA)7601.A1(1001S01001Q010120784)FROM JOHNNESBURG PARK CITY TAXI RAN LOAD, TURN RIGHT INTO WANDERERS, TURN RIGHT INTO DE VILLIERS STREET, TURN RIGHT INTO RISSIK STREET, PROCEED AND TURN RIGHT INTO SMITH STREET, PROCEED AND JOIN SARATOGA AVENUE, PROCEED AND JOIN CHARLETON TERRACE AVENUE, PROCEED AND JOIN BETRAM ROAD, PROCEED AND TURN LEFT INTO BEZUIDENHOUT STREET, TURN LEFT INTO KICHENER ROAD, PROCEED AND JOIN BROADWAY AVENUE, PROCEED AND JOIN R22, PROCEED AND JOIN R24, PROCEED AND JOIN BROADWAY AVENUE, PROCEED AND JOIN R22, PROCEED AND JOIN R24, PROCEED AND JOIN R21 PROCEED STRAIGHT AND TURN LEFT INTO OLIFANTSFONTEIN ROAD, TURN LEFT INTO PRETORIA TURN RIGHT INTO OAKMOOR EAST TAXI RANK LOAD, RETURN BACK TO R21 PROCEED STRAIGHT AND TURN RIGHT INTO N1 PROCEED STRAIGHT AND TURN LEFT INTO DOUGLAS RENDS STREET ALONG THE ROUTE DROP OFF, PROCEED STRAIGHT INTO HAMMANSKRAAL KOPANONG TAXI RANK DROP OFF AND LOAD, RETURN BACK THE SAME ROUTE TO JOHANNESBURG PARK CITY TAXI RANK.
- 7.1.1.2. DIEPSLOOT MAIN TAXI RANK (Origin), HAMMANSKRAAL/KOPANONG MAIN TAXI RANK (Destination) -GPCOJ(KUTA)7602(1001RE1001Q010120782)FROM DIEPSLOOT TAXI RANK LOAD, TURN RIGHT INTO R511 PROCEED AND JOIN WILLIAM NICOL DRIVE, TURN RIGHT INTO JAN SMUTS AVENUE, TURN RIGHT INTO RANDBURG MALL TAXI RANK LOAD, TURN LEFT INTO JAN SMUTS AVENUE, TURN LEFT INTO WILLIAHM NICOL DRIVE PROCEED AND JOIN R511, TURN RIGHT INTO R28 KRUGERSDORP HIGHWAY PROCEED STRAIGHT AND JOIN N1 NORTH PROCEED AND TURN LEFT INTO DOUGLAS RENDS STREET ALONG THE ROUTE DROP OFF, PROCEED STRAIGHT INTO HAMMANSKRAAL KOPANG TAXI RANK DROP OFF AND LOAD, RETURN BACK THE SAME ROUTE TO DIEPSLOOT TAXI RANK.
- 7.1.1.3. JOHANNESBURG PARK CITY MAIN TAXI RANK (Origin), HAMMANSKRAAL/KOPANONG MAIN TAXI RANK (Destination) - GPCOJ(KUTA)7601(1001S01001Q010120783)FROM JOHANNESBURG PARK CITY TAXI RANK LOAD, TURN RIGHT INTO WANDERERS, TURN RIGHT INTO DE VILLIERS STREET, TURN RIGHT INTO RISSIK STREET, PROCEED AND TURN RIGHT INTO SMITH STREET, TURN LEFT INTO KLEIN STREET, PROCEED AND JOIN CLAREDON STREET, TURN LEFT INTO JOE SLOVO DRIVE, PROCEED AND JOIN BEN SCHOEMAN M1 PROCEED TURN RIGHT INTO CORLETT DRIVE, TURN LEFT INTO LOUIS BOTH AVENUE, TURN RIGHT INTO WATT STREET, PROCEED STRAIGHT INTO ALEXANDRA PAN AFRICA TAXI RANK LOAD, TURN LEFT INTO 1ST AVENUE, TURN RIGHT INTO OLD PRETORIA ROAD PROCEED STRAIGHT AND TURN LEFT INTO MALBORO DRIVE, TURN RIGHT INTO BEN SCHOEMAN M1 NORTH, PROCEED AND TURN RIGHT INTO ALLANDALE ROAD PROCEED AND TURN LEFT INTO MAIN PRETORIA ROAD, TURN RIGHT INTO MARKET STREET AND TURN LEFT INTO BOULDESS TAXI RANK LOAD, RETURN BACK TO MARKET STREET, TURN RIGHT INTO OLD PRETORIA ROAD, TURN RIGHT INTO MARKET STREET AND TURN LEFT INTO NEW ROAD PROCEED AND TURN RIGHT M1 NORTH, PROCEED AND JOIN N1 PROCEED STRAIGHT AND TURN LEFT INTO DOUGLAS RENDS STREET ALONG THE ROUTE DROP OFF, PROCEED STRAIGHT INTO HAMMANSKRAAL KOPANONG TAXI RANK DROP OFF AND LOAD, RETURN BACK THE SAME ROUTE TO JOHANNESBURG PARK CITY TAXI RANK.

1) AOGPGP0120873 2) LS MOLELEKENG 6404175613080 2 3) PO BOX 755, REFILWE, CULLINAN, 1000 REFILWE CULLINAN TAXI ASSOCIATION

6)

No. 40960 **303**

5) 1 x 15 (Seating) Gazette Number: GPGTSHW816 (13 Dec 2016)

7.1.) Proposed List of Routes

7.1.1.) Minibus taxi-type service

7.1.1.1. REFILWE MAIN TAXI RANK (Origin), PREMIER MINE HOSTEL INFORMAL TAXI RANK (Destination) -GPTSHRECUTA3201(1001SQ1001SR00054053)FROM REFILWE MAIN TAXI RANK, LOAD, TURN RIGHT INTO RUMO DRIVE, TURN LEFT INTO R513, PROCEED AND TURN RIGHT INTO BRANDWACHT ROAD, PROCEED TURN LEFT INTO ONVERWAGHT, OFF LOAD AND LOAD, PROCEED AND TURN RIGHT INTO BRANDWACHT ROAD, PROCEED AND TURN LEFT INTO R513 SOUTH, PROCEED TO FOURWAYS MOTORS GERAGE, OFF LOAD AND LOAD, PROCEED AND TURN RIGHT INTO R513 WEST, PROCEED TO CULLINAN SHOPPING CENTRE, OFF LOAD AND LOAD, PROCEED BACK ONTO R513 WEST, PROCEED TO PREMIER MINE HOSTEL, OFF LOAD AND LOAD.

RETURN BACK TO REFILWE TAXI RANK USING THE SAME ROUTE.

- 7.1.1.2. REFILWE MAIN TAXI RANK (Origin), RAYTON SHOPPING CENTRE INFORMAL TAXI RANK (Destination) -GPTSHRECUTA3202(1001SQ1001SS00054054)FROM REFILWE MAIN TAXI RANK, LOAD, RIGHT INTO RUMO DRIVE, PROCEED AND TURN RIGHT INTO R513 SOUTH, PROCEED TO FOURWAYS MOTOR GERAGE, OFF LOAD AND LOAD, PROCEED STRAIGHT INTO R515 SOUTH, TURN LEFT INTO MAGALIESOORD ROAD, OFFLOAD AND LOAD, PROCEED INTO MAGALIESOORD REHABILITATION CENTER, OFF LOAD AND LOAD, PROCEED TO R515 SOUTH, TURN LEFT INTO ZONDERWATER COLLEGE, OFF LOAD AND LOAD, PROCEED BACK ONTO R515 SOUTH, PROCEED AND TURN LEFT INTO RAYTON PICK N PAY, OFFLOAD AND LOAD, PROCEED BACK AND TURN RIGHT ONTO R515, PROCEED AND INTO RAYTON SHOPPING CENTRE, OFF LOAD AND LOAD, BACK USING THE SAME ROUTE.
- 7.1.1.3. REFILWE MAIN TAXI RANK (Origin), ZONDERWATER HOSPITAL INFORMAL TAXI RANK (Destination) -GPTSHRECUTA3203(1001SQ1001ST00054055)FROM REFILWE MAIN TAXI RANK , LOAD, TURN RIGHT INTO RUMO DRIVE, PROCEED AND TURN LEFT INTO R513 NORTH, TURN LEFT INTO TWEEFONTEIN ROAD, OFFLOAD AND LOAD, PROCEED AND TURN LEFT INTO M10 SOUTH, OFF LOAD AND LOAD, PROCEED TO BYNESPOORT, OFF LOAD AND LOAD, PROCEED AND TURN LEFT INTO R513 EAST, OFF LOAD AND LOAD, PROCEED TO PREMIER MINE HOSTEL OFF LOAD AND LOAD, PROCEED AND TURN RIGHT INTO SHOPPING CENTRE, OFF LOAD AND LOAD, PROCEED AND TURN RIGHT INTO R513, EAST, PROCEED TO FOURWAYS MOTORS GERAGE, OFF LOAD AND LOAD, TURN RIGHT INTO R515 SOUTH, OFFLOAD AND LOAD PROCEED AND TURN RIGHT INTO ZONDERWATER HOSPITAL INFORMAIL TAXI RANK, OFF LOAD AND LOAD

BACK TO REFILWE USING THE SAME ROUTE.

- 7.1.1.4. REFILWE MAIN TAXI RANK (Origin), RETHABISENG INFORMAL TAXI RANK (Destination) -GPTSHRECUTA3204(1001SQ1001SU00054057)FROM REFILWE MAIN TAXI RANK, LOAD, TURN RIGHT INTO RUMO DRIVE, PROCEED AND TURN RIGHT INTO R513 SOUTH, PROCEED FOURWAYS MOTORS, OFFLOAD AND LOAD, TURN LEFT INTO R513 EAST, PROCEED STAIGHT AND CROSS OVER R568, PROCEED TO RETHABISENG INFORMAL TAXI RANK, OFF LOAD AND LOAD, AND BACK USING THE SAME ROUTE.
- 7.1.1.5. CULLINAN SHOPPING CENTRE INFORMAL TAXI RANK (Origin), DENNEBOOM STATION MAIN TAXI RANK (Destination) - GPTSHRECUTA3206 (1001SV1001MY00054059)FROM CULLINAN SHOPPING CENTRE INFORMAL TAXI RANK, LOAD, TURN RIGHT INTO R513 EAST, PROCEED TO FOURWAYS MOTOR, LOAD AND OFFLOAD, TURN BACK INTO R513 WEST, PROCEED TO PREMIER MINE HOSTEL, OFF LOAD AND LOAD, PROCEED AND TURN LEFT INTO M10 SOUTH, OFF LOAD AND LOAD, PROCEED AND TURN RIGHT INTO M8 WEST (TSAMAYA ROAD), OFF LOAD ONLY, PROCEED AND TURN LEFT INTO DENNEBOOM STATION MAIN TAXI RANK, OFF LOAD AND LOAD

RETURN BACK USING THE SAME ROUTE.

7.1.1.6. PREMIER MINE HOSTEL INFORMAL TAXI RANK (Origin), DENNEBOOM STATION MAIN TAXI RANK (Destination) -GPTSHRECUTA3207(1001SR1001MY00054060)FROM PREMIER MINE HOSTEL INFORMAL TAXI RANK, LOAD, TURN RIGHT INTO R513 WEST, PROCEED AND TURN LEFT INTO M10 SOUTH, OFF LOAD AND LOAD, PROCEED AND TURN RIGHT INTO M8 WEST (TSAMAYA ROAD), OFF LOAD ONLY, PROCEED AND TURN LEFT INTO DENNEBOOM STATION MAIN TAXI RANK, OFF LOAD AND LOAD,

RETURN BACK USING THE SAME ROUTE.

- 7.1.1.7. CULLINAN SHOPPING CENTRE INFORMAL TAXI RANK (Origin), BRONKHORSPRUIT MAIN TAXI RANK (Destination) - GPTSHRECUTA3209(1001SV1001QQ10054061)FROM CULLINAN SHOPPING CENTER INFORMAL TAXI RANK, LOAD, TURN RIGHT INTO R513 EAST, PROCEED AND TURN RIGHT INTO R568 SOUTH, LOAD AND OFFLOAD, PROCEED TURN RIGHT INTO BRONKHORSPRUIT MAIN TAXI RANK, OFF LOAD AND LOAD AND USE THE SAME ROUTE BACK
- 7.1.1.8. CULLINAN/ZONDERWATER INFORMAL TAXI RANK (Origin), SPRINGS MAIN TAXI RANK (Destination) -GPTSHRECUTA3210(1001SW1001OG10054062)FROM CULLINAN/ZONDERWATER COLLEGE INFORMAL TAXI RANK, LOAD, TURN LEFT INTO R515 SOUTH, PROCEED AND TURN RIGHT INTO R51, PROCEED ACROSS BAPSFONTEIN CROSSING, PROCEED AND PASS PETTIT TOWN, OFFLOAD, PROCEED TO SPRINGS AND TURN LEFT INTO R29, PROCEED UNDER RAILWAY BRIDGE AND TURN RIGHT INTO SPRINGS MAIN TAXI RANK, OFF LOAD AND LOAD.

RETURN BACK USING THE SAME ROUTE.

7.1.1.9. CULLINAN/ZONDERWATER INFORMAL TAXI RANK (Origin), BENONI STATION-LAKESIDE MAIN TAXI RANK (Destination) - GPTSHRECUTA3211(1001SW1001SY10054063)FROM CULLINAN/ZONDERWATER COLLEGE INFORMAL TAXI RANK, LOAD, TURN LEFT INTO R515 SOUTH, PROCEED AND TURN RIGHT INTO R51, PROCEED ACROSS BAPSFONTEIN CROSSING, PROCEED AND PASS PETTIT TOWN, OFFLOAD, PROCEED TO RYNFIELD, OFFLOAD, PROCEED INTO HEILDLEBURG ROAD, PROCEED AND TURN RIGHT TO BENONI CENTRAL STREET, OFFLOAD, TURN RIGHT INTO VOORTREKKER STREET, OFFLOAD, PROCEED AND TURN RIGHT INTO BENONI STATION-LAKE SIDE MAIN TAXI RANK, OFF LOAD AND LOAD.

RETURN BACK USING THE SAME ROUTE.

7.1.1.1 CULLINAN/ZONDERWATER INFORMAL TAXI RANK (Origin), PRETORIA BOSMAN STATION MAIN TAXI RANK (Destination) - GPTSHRECUTA3213(1001SW1001SX00054064)FROM CULLINAN/ZONDERWATER INFORMAL TAXI RANK, LOAD, TURN LEFT INTO R515 SOUTH, PROCEED AND PASS RAYTON, PROCEED AND TURN RIGHT INTO N4 WEST, PROCEED INTO PRETORIUS STREET, TURN LEFT INTO PAULKRUGER STREET, PROCEED INTO PRETORIA BOSMAN STATION MAIN TAXI RANK, OFF LOAD AND LOAD.

AND RETURN BACK USING PAULKRUGER STREET, TURN RIGHT INTO SCHOEMAN STREET, PROCEED INTO N4 EAST, PROCEED AND OFFRAMP LEFT INTO R515 NORTH PROCEED TO CULLINAN TAXI RANK.

7.1.1.1 CULLINAN/ZONDERWATER INFORMAL TAXI RANK (Origin), PRETORIA BOSMAN STATION MAIN TAXI RANK (Destination) - GPTSHRECUTA3213A1(1001SW1001SX00054065)ALTERNATIVE ROUTE: A1 FROM CULLINAN/ZONDERWATER INFORMAL TAXI RANK, LOAD, TURN LEFT INTO R515 SOUTH, PROCEED AND TURN RIGHT INTO R104 WEST, OFFLOAD AND LOAD, PROCEED TO DONKERHOEK SHOPPING CENTER, OFFLOAD AND LOAD, PROCEED AND CROSS HANS STRIJDOM ROAD, PROCEED TO SILVERTON, OFFLOAD ONLY, PROCEED AND TURN LEFT INTO PRINSLOE STREET, OFFLOAD ONLY, PROCEED AND TURN RIGHT INTO PRETORIUS STREET, OFFLOAD ONLY, TURN LEFT INTO PAUL KRUGER STREET, TURN RIGHT INTO SCHEIDING STREE, OFFLOAD ONLY, PROCEED INTO BOSMAN STATION MAIN TAXI RANK, OFFLOAD AND LOAD.

RETURN ROUTE:

FROM PRETORIA BOSMAN STREET MAIN TAXI RANK, LOAD, TURN RIGHT INTO JACOB MARE STREET, PROCEED AND TURN LEFT INTO PAUL KRUGER STREET, TURN RIGHT INTO SKINNER STREET, PROCEED AND TURN RIGHT INTO CHURCH STREET, PROCEED AND PASS SILVERTON, PROCEED TO AND CROSS HANS STRIJDOM, OFFLOAD AND LOAD, TURN LEFT INTO R515, PROCEED UNTIL CULLINAN/ZONDERWATER INFORMAL TAXI RANK.

OFFLOAD AND LOAD

1) AOGPGP0120873 2) LS MOLELEKENG 6404175613080 3	3) PO BOX 755, REFILWE, CULLINAN, 1000 REFILWE CULLINAN TAXI ASSOCIATION	
4) not available New OL6)	5) 1 x 15 (Seating) Gazette Number: GPGTSHW816 (13 Dec 2016)	
7.1.) Proposed List of Routes		

7.1.1.) Minibus taxi-type service

7.1.1.1. CULLINAN/ZONDERWATER INFORMAL TAXI RANK (Origin), PRETORIA BOSMAN STATION MAIN TAXI RANK (Destination) - GPTSHRECUTA3213A1(1001SW1001SX00054065)ALTERNATIVE ROUTE: A1

FROM CULLINAN/ZONDERWATER INFORMAL TAXI RANK, LOAD, TURN LEFT INTO R515 SOUTH, PROCEED AND TURN RIGHT INTO R104 WEST, OFFLOAD AND LOAD, PROCEED TO DONKERHOEK SHOPPING CENTER, OFFLOAD AND LOAD, PROCEED AND CROSS HANS STRIJDOM ROAD, PROCEED TO SILVERTON, OFFLOAD ONLY, PROCEED AND TURN LEFT INTO PRINSLOE STREET, OFFLOAD ONLY, PROCEED AND TURN RIGHT INTO PRETORIUS STREET, OFFLOAD ONLY, TURN LEFT INTO PAUL KRUGER STREET, TURN RIGHT INTO SCHEIDING STREE, OFFLOAD ONLY, PROCEED INTO BOSMAN STATION MAIN TAXI RANK, OFFLOAD AND LOAD.

RETURN ROUTE:

FROM PRETORIA BOSMAN STREET MAIN TAXI RANK, LOAD, TURN RIGHT INTO JACOB MARE STREET, PROCEED AND TURN LEFT INTO PAUL KRUGER STREET, TURN RIGHT INTO SKINNER STREET, PROCEED AND TURN RIGHT INTO CHURCH STREET, PROCEED AND PASS SILVERTON, PROCEED TO AND CROSS HANS STRIJDOM, OFFLOAD AND LOAD, TURN LEFT INTO R515, PROCEED UNTIL CULLINAN/ZONDERWATER INFORMAL TAXI RANK.

OFFLOAD AND LOAD

7.1.1.2. CULLINAN/ZONDERWATER INFORMAL TAXI RANK (Origin), PRETORIA BOSMAN STATION MAIN TAXI RANK (Destination) - GPTSHRECUTA3213(1001SW1001SX00054064)FROM CULLINAN/ZONDERWATER INFORMAL TAXI RANK, LOAD, TURN LEFT INTO R515 SOUTH, PROCEED AND PASS RAYTON, PROCEED AND TURN RIGHT INTO N4 WEST, PROCEED INTO PRETORIUS STREET, TURN LEFT INTO PAULKRUGER STREET, PROCEED INTO PRETORIA BOSMAN STATION MAIN TAXI RANK, OFF LOAD AND LOAD.

AND RETURN BACK USING PAULKRUGER STREET, TURN RIGHT INTO SCHOEMAN STREET, PROCEED INTO N4 EAST, PROCEED AND OFFRAMP LEFT INTO R515 NORTH PROCEED TO CULLINAN TAXI RANK.

7.1.1.3. CULLINAN/ZONDERWATER INFORMAL TAXI RANK (Origin), SPRINGS MAIN TAXI RANK (Destination) -GPTSHRECUTA3210(1001SW1001OG10054062)FROM CULLINAN/ZONDERWATER COLLEGE INFORMAL TAXI RANK, LOAD, TURN LEFT INTO R515 SOUTH, PROCEED AND TURN RIGHT INTO R51, PROCEED ACROSS BAPSFONTEIN CROSSING, PROCEED AND PASS PETTIT TOWN, OFFLOAD, PROCEED TO SPRINGS AND TURN LEFT INTO R29, PROCEED UNDER RAILWAY BRIDGE AND TURN RIGHT INTO SPRINGS MAIN TAXI RANK, OFF LOAD AND LOAD.

RETURN BACK USING THE SAME ROUTE.

7.1.1.4. CULLINAN/ZONDERWATER INFORMAL TAXI RANK (Origin), BENONI STATION-LAKESIDE MAIN TAXI RANK (Destination) - GPTSHRECUTA3211(1001SW1001SY10054063)FROM CULLINAN/ZONDERWATER COLLEGE INFORMAL TAXI RANK, LOAD, TURN LEFT INTO R515 SOUTH, PROCEED AND TURN RIGHT INTO R51, PROCEED ACROSS BAPSFONTEIN CROSSING, PROCEED AND PASS PETTIT TOWN, OFFLOAD, PROCEED TO RYNFIELD, OFFLOAD, PROCEED INTO HEILDLEBURG ROAD, PROCEED AND TURN RIGHT TO BENONI CENTRAL STREET, OFFLOAD, TURN RIGHT INTO VOORTREKKER STREET, OFFLOAD, PROCEED AND TURN RIGHT INTO BENONI STATION-LAKE SIDE MAIN TAXI RANK, OFF LOAD AND LOAD.

RETURN BACK USING THE SAME ROUTE.

7.1.1.5. PREMIER MINE HOSTEL INFORMAL TAXI RANK (Origin), DENNEBOOM STATION MAIN TAXI RANK (Destination) -GPTSHRECUTA3207(1001SR1001MY00054060)FROM PREMIER MINE HOSTEL INFORMAL TAXI RANK, LOAD, TURN RIGHT INTO R513 WEST, PROCEED AND TURN LEFT INTO M10 SOUTH, OFF LOAD AND LOAD, PROCEED AND TURN RIGHT INTO M8 WEST (TSAMAYA ROAD), OFF LOAD ONLY, PROCEED AND TURN LEFT INTO DENNEBOOM STATION MAIN TAXI RANK, OFF LOAD AND LOAD,

RETURN BACK USING THE SAME ROUTE.

- 7.1.1.6. CULLINAN SHOPPING CENTRE INFORMAL TAXI RANK (Origin), BRONKHORSPRUIT MAIN TAXI RANK (Destination) - GPTSHRECUTA3209(1001SV1001QQ10054061)FROM CULLINAN SHOPPING CENTER INFORMAL TAXI RANK, LOAD, TURN RIGHT INTO R513 EAST, PROCEED AND TURN RIGHT INTO R568 SOUTH, LOAD AND OFFLOAD, PROCEED TURN RIGHT INTO BRONKHORSPRUIT MAIN TAXI RANK, OFF LOAD AND LOAD AND USE THE SAME ROUTE BACK
- 7.1.1.7. REFILWE MAIN TAXI RANK (Origin), DENNEBOOM STATION MAIN TAXI RANK (Destination) -GPTSHRECUTA3205(1001SQ1001MY00054058)FROM REFILWE MAIN TAXI RANK, LOAD, TURN RIGHT INTO RUMO DRIVE, PROCEED AND TURN RIGHT INTO R513 SOUTH, PROCEED TO FOURWAY MOTORS, OFFLOAD AND LOAD, TURN RIGHT INTO R513 WEST, PROCEED AND TURN LEFT INTO M10 SOUTH, OFF LOAD AND LOAD, PROCEED AND TURN RIGHT INTO M8 (TSAMAYA ROAD), PROCEED AND OFFLOAD ONLY, PROCEED TURN LEFT INTO DENNEBOOM STATION MAIN TAXI RANK, OFF LOAD AND LOAD.

BACK USING THE SAME ROUTE.

7.1.1.8. CULLINAN SHOPPING CENTRE INFORMAL TAXI RANK (Origin), DENNEBOOM STATION MAIN TAXI RANK (Destination) - GPTSHRECUTA3206 (1001SV1001MY00054059)FROM CULLINAN SHOPPING CENTRE INFORMAL TAXI RANK, LOAD, TURN RIGHT INTO R513 EAST, PROCEED TO FOURWAYS MOTOR, LOAD AND OFFLOAD, TURN BACK INTO R513 WEST, PROCEED TO PREMIER MINE HOSTEL, OFF LOAD AND LOAD, PROCEED AND TURN LEFT INTO M10 SOUTH, OFF LOAD AND LOAD, PROCEED AND TURN RIGHT INTO M8 WEST (TSAMAYA ROAD), OFF LOAD ONLY, PROCEED AND TURN LEFT INTO DENNEBOOM STATION MAIN TAXI RANK, OFF LOAD AND LOAD

RETURN BACK USING THE SAME ROUTE.

7.1.1.9. REFILWE MAIN TAXI RANK (Origin), ZONDERWATER HOSPITAL INFORMAL TAXI RANK (Destination) -GPTSHRECUTA3203(1001SQ1001ST00054055)FROM REFILWE MAIN TAXI RANK, LOAD, TURN RIGHT INTO RUMO DRIVE, PROCEED AND TURN LEFT INTO R513 NORTH, TURN LEFT INTO TWEEFONTEIN ROAD, OFFLOAD AND LOAD, PROCEED AND TURN LEFT INTO M10 SOUTH, OFF LOAD AND LOAD, PROCEED TO BYNESPOORT, OFF LOAD AND LOAD, PROCEED AND TURN LEFT INTO R513 EAST, OFF LOAD AND LOAD, PROCEED TO PREMIER MINE HOSTEL OFF LOAD AND LOAD, PROCEED AND TURN RIGHT INTO R513, EAST, PROCEED TO FOURWAYS MOTORS GERAGE, OFF LOAD AND LOAD, TURN RIGHT INTO R515 SOUTH, OFFLOAD AND LOAD PROCEED AND TURN RIGHT INTO ZONDERWATER HOSPITAL INFORMAIL TAXI RANK, OFF LOAD AND LOAD

BACK TO REFILWE USING THE SAME ROUTE.

- 7.1.1.1 REFILWE MAIN TAXI RANK (Origin), RETHABISENG INFORMAL TAXI RANK (Destination) -GPTSHRECUTA3204(1001SQ1001SU00054057)FROM REFILWE MAIN TAXI RANK, LOAD, TURN RIGHT INTO RUMO DRIVE, PROCEED AND TURN RIGHT INTO R513 SOUTH, PROCEED FOURWAYS MOTORS, OFFLOAD AND LOAD, TURN LEFT INTO R513 EAST, PROCEED STAIGHT AND CROSS OVER R568, PROCEED TO RETHABISENG INFORMAL TAXI RANK, OFF LOAD AND LOAD, AND BACK USING THE SAME ROUTE.
- 7.1.1.1 REFILWE MAIN TAXI RANK (Origin), PREMIER MINE HOSTEL INFORMAL TAXI RANK (Destination) -GPTSHRECUTA3201(1001SQ1001SR00054053)FROM REFILWE MAIN TAXI RANK, LOAD, TURN RIGHT INTO RUMO DRIVE, TURN LEFT INTO R513, PROCEED AND TURN RIGHT INTO BRANDWACHT ROAD, PROCEED TURN LEFT INTO ONVERWAGHT, OFF LOAD AND LOAD, PROCEED AND TURN RIGHT INTO BRANDWACHT ROAD, PROCEED AND TURN LEFT INTO R513 SOUTH, PROCEED TO FOURWAYS MOTORS GERAGE, OFF LOAD AND LOAD, PROCEED AND TURN RIGHT INTO R513 WEST, PROCEED TO CULLINAN SHOPPING CENTRE, OFF LOAD AND LOAD, PROCEED BACK ONTO R513 WEST, PROCEED TO PREMIER MINE HOSTEL, OFF LOAD AND LOAD.

RETURN BACK TO REFILWE TAXI RANK USING THE SAME ROUTE.

7.1.1.1 REFILWE MAIN TAXI RANK (Origin), RAYTON SHOPPING CENTRE INFORMAL TAXI RANK (Destination) -GPTSHRECUTA3202(1001SQ1001SS00054054)FROM REFILWE MAIN TAXI RANK, LOAD, RIGHT INTO RUMO DRIVE, PROCEED AND TURN RIGHT INTO R513 SOUTH, PROCEED TO FOURWAYS MOTOR GERAGE, OFF LOAD AND LOAD, PROCEED STRAIGHT INTO R515 SOUTH, TURN LEFT INTO MAGALIESOORD ROAD, OFFLOAD AND LOAD, PROCEED INTO MAGALIESOORD REHABILITATION CENTER, OFF LOAD AND LOAD, PROCEED TO R515 SOUTH, TURN LEFT INTO ZONDERWATER COLLEGE, OFF LOAD AND LOAD, PROCEED BACK ONTO R515 SOUTH, PROCEED AND TURN LEFT INTO RAYTON PICK N PAY, OFFLOAD AND LOAD, PROCEED BACK AND TURN RIGHT ONTO R515, PROCEED AND INTO RAYTON SHOPPING CENTRE, OFF LOAD AND LOAD, BACK USING THE SAME ROUTE.

1)	AOGPGP0120876 2)	RL	PEETE	561210563608	5
	9				

4) LGPGP01110494 Amendment of Route

6)

7.1.) Proposed List of Routes

 3) 13362 MAMELODI EAST, PO RETHABILE, TSHWANE, 0122 MAMELODI AMALGAMATED TAXI ASSOCIATION
 5) 1 x 15 (Seating)
 Gazette Number: GPGTSHW816 (13 Dec 2016)

7.1.1.) Minibus taxi-type service

7.1.1.1. MAMELODI EAST TEMPORARY ALLOCATED TAXI RANK (Origin), ROSSLYN MAIN TAXI RANK (Destination) -GPTSH(MATA)1931A1(10024D1001Q600170903)From Mamelodi East informal Taxi Rank join Baviaan Road proceed and turn left into Zambezi/ cullinan Road proceed, drop and load at Baviaanspoort, kameeldrift, Zambezi Shopping mall, kolonade, Sinoville proceed and turn right into Lavender road, turn left into Onderstepoort, proceed and pass Akasia proceed and join Brits Road proceed and join Rosslyn road proceed and turn left into Rosslyn Shopping Centre proceed and turn left into Rosslyn Taxi Rank drop and load all the way.

7.1.1.2. Silverton (Old Pretoria Rd) (Origin), Silverton (Old Pretoria Rd) (Destination) -

GPTSH(MATA)1937(1000PH1000PH00170570)FROM SILVERTON RAILWAY STATION TO AROUND SILVERTON AREA

From Silverton station on Moreleta street towards west proceed straight turn left into Cresswell street proceed turn right into Pretoria Road proceed straight turn left into Cussonia street proceed straight turn left into Onida street proceed join Fakkel street proceed straight turn left into Moreleta street to Silverton station load and off load. Drop off and load all the way.

B. From Silverton station on Moreleta street toward west into Dykor street proceed straight turn left into Pretoria street proceed and turn right into Fakkel street proceed and turn left into President street proceed straight turn left into Van wyk street proceed straight turn left into Jansmyn street proceed and turn right into Fountain street proceed turn left into Moreleta street. Proceed up to Silverton station informal taxi rank, drop off and load all the way.

7.1.1.3. DENNEBOOM\MAMELODI MAIN TAXI RANK (Origin), DE LA REY (Lyttleton Manor) (Destination) -

GPTSH(MATA)1938(1001P91372YD00170574)ALTERNATIVE

From Denneboom – Simon Ver Mooten turn left proceed – drop and load on corner Hans Strydom (M10) and R104 (Bronkhorstpruit) proceed straight drop and load into Mooiplaas A.H. proceed into Pienaarspoort A.H. area drop and load proceed and turn right on R515 (R25) Kempton park.

Proceed into Bapsfontein A.H. Road. Proceed drop & load in Donkerhoek A.H. area proceed drop/load in Boschkop A.H. area proceed drop/load in Kanana informal settlement area.

Proceed and turn left into R25 drop/load on Rietfontein A.H. area proceed drop/load in Dorstfontein A.H. area proceed drop/load in Vaalbank A.H. area. Proceed and turn left into Dela Ray street proceed turn right into Lamhan street informal taxi rank.

Return the same route drop off and load all the way.

RETURN ROUTE

From Onbekend informal taxi rank proceed straight on R25 Bronkhorstpruit Road proceed and pass corner M6 and R25 informal taxi rank proceed on R25 north and turn left into R515 (R25) proceed and turn left into R104 proceed and turn right into Hans Strydom proceed into Mamelodi East taxi rank drop off and load all the way.

7.1.1.4. DENNEBOOM/MAMELODI EAST TAXI RANK (Origin), SOSHANGUVE (SOSHANGUVE) (Destination) -GPTSH(MATA)1936A(1001QA1000MW00170899)From Denneboom Taxi Rank in Mamelodi via Stormvoel Road into N1 High way join to Bakwena Platinum Road- join Mabopane High Way (R80) – join Commissioner Street- proceed and turn right into Buitekant Street – proceed and turn left into Rietgat Taxi Rank and back to Mamelodi using the same route off loading only.

From Rietgat Taxi rank in Soshanguve- turn right into Buitekant Street- proceed into Commissioner Street – join Mabopane High Way (R80) join Bakwena Platinum Road join N1 High Way into Stormvoel Road turn right into Denneboom Taxi rank off loading only and return back to Soshanguve using the same route. ALTERNATIVE ROUTE

From Denneboom Taxi Rank in Mamelodi turn left into Stormvoel road, proceed with Stormvoel road, turn right into N1 Pietersburg High Way proceed and turn left into Walmanstal R163 road proceed and turn right into Hammanskraal R101 road, turn right into Rooival R101 road proceed and turn right into Soutpans M35 road, proceed and turn left into Soshanguve road and turn right into Commissioner road proceed and turn right into Buitekant Street proceed and turn left into Rietgat Taxi Rank in Soshanguve and return using the same route(back to denneboom taxi rank) in Mamelodi.

- 7.1.1.5. DENNEBOOM/MAMELODI EAST TAXI RANK (Origin), Cullinan (Oak Ave & R513) (Destination) -GPTSH(MATA)1930(1001QA1000Q210120460)FROM DENNEBOOM/ MAMELODI EAST TAXI RANK LOAD, TURN RIGHT INTO TSAMAYA ROAD, PROCEED AND TURN LEFT INTO BAVIAAN ROAD, PROCEED AND RIGHT INTO CULLINAN ROAD, PROCEED STRAIGHT INTO CULLINAN SHOPPING CENTRE DROP OFF AND LOAD,AND RETURN BACK SAME ROUTE TO DENNEBOOM /MAMELODI EAST TAXI RANK.
- 7.1.1.6. DENNEBOOM/MAMELODI EAST TAXI RANK (Origin), TEMBISA OAKMOOR TAXI RANK (Destination) -GPTSHMATA1932A1(1001MY1001MK10052127)FROM DENNEBOOM/MAMELODI EAST TAXI RANK LOAD, PROCEED AND JOIN MASAKHANE ROAD, PROCEED AND JOIN WATLOO ROAD, PROCEED AND JOIN WATER MEYER ROAD, TURN RIGHT INTO N4 WEST, PROCEED AND TURN LEFT INTO N1 SOUTH, PROCEED TURN LEFT INTO BOTHA AVENUE, DROP OFF AT IRENE STATION, PROCEED AND JOIN IRENE ROAD, PROCEED STRAIGHT UNTIL AT OLIFANTS FONTEIN ROAD DROP OFF, PROCEED AND PASS TEMBISA HOSPITAL DROP OFF, PROCEED AND JOIN BRIAN MAZIBUKO STREET, PROCEED STRAIGHT INTO TEMBISA OAKMOOR TAXI RANK DROP OFF AND LOAD.

RETURN BACK THE SAME ROUTE.

7.1.1.7. DENNEBOOM STATION MAIN TAXI RANK (Origin), DENNILTON MAIN TAXI RANK* (Destination) -GPSTH(MATA)1933 (1001MY10020G00170533)FROM DENNEBOOM/ MAMELODI EAST TAXI RANK LOAD, TURN RIGHT INTO TSAMAYA ROAD, PROCEED AND TURN LEFT INTO BAVIAAN ROAD, PROCEED STRAIGHT AND JOIN MOLOTO, PROCEED AND PASS MOLOTO VILLAGE, PROCEED AND TURN LEFT INTO KWAMHLANGA TAXI RANK, OFF LOAD AND RETURN BACK TO MOLOTO ROAD, PROCEED AND TURN RIGHT INTO DENNILTON ROAD, PROCEED AND OFFF LOAD AT MOTHETSI SHOPPING CENTER, PHILADELPHIA HOSPITAL, TURN RIGHT INTO VERINA ROAD, TURN LEFT INTO DENNILTON TAXI RANK, OFFLOAD AND LOAD.

RETURN BACK SAME ROUTE TO DENNEBOOM /MAMELODI EAST TAXI RANK.

7.1.1.8. DENNEBOOM STATION MAIN TAXI RANK (Origin), Gapamadi (Greater Groblersdal Rural) (Destination) -GPSTH(MATA)1934 (1001MY52096L10170534)DENNEBOOM /MAMELODI EAST TAXI RANK. GA-GAPANE MAIN TAXI RANK FROM DENNEBOOM/MAMELODI EAST TAXI RANK, LOAD, TURN LEFT INTO TSAMAYA ROAD, PROCEED STRAIGHT AND JOIN STORMVOEL ROAD, TURN RIGHT INTO N1 NORTH, OFFRAMP INTO TZANEEN ROAD, PROCEED AND PASS PIETERSBURG, TURN RIGHT INTO SOLOMON DALE ROAD, PROCEED AND PASS MOEKETSI RAILWAY STATION, JOIN DUIWELKLOOF ROAD, TURN LEFT INTO MODJADJI DRIVE , TURN LEFT INTO GA-KGAPANE MAIN TAXI RANK. OFF-LOAD AND LOAD. RETURN BACK SAME ROUTE TO DENNEBOOM /MAMELODI EAST TAXI RANK.

7.1.1.9. DENNEBOOM\MAMELODI MAIN TAXI RANK (Origin), CENTURION TAXI RANK (Destination) -

GPTSH(MATA)1935(1001P91001KT00170561)ALTERNATIVE: From N1 turn left into Rigel Avenue, turn right into Rigel Avenue proceed straight and turn left into Nepture street proceed and turn left into Orion street and turn right into Muskejaad street proceed turn right into Cliff street proceed into Skilpal street proceed and turn left into Elephant street proceed and turn left into Cliff street.

Proceed and off rand into Delmas Road turn right into Hans strydom proceed and join M10 Sunderland Ridge turn left into Kruger Avenue turn right into Hofmeyer turn left into Botha Avenue proceed and turn right into M19 Cantonment Road.

Proceed and join Rabie proceed and turn left into Jean Avenue proceed and turn right into Hendrick Verwoed Avenue. Proceed and turn left into Embarkment road proceed and turn right into Gordon Hood and turn left into Heuwel Avenue proceed and turn right into Mike Crawford street proceed into Centurion taxi rank. RETURN ROUTE FROM CENTURION TO MAMELODI

Nellmapius to John Voster.

From Centurion main taxi rank proceed and turn right into South street proceed and turn right into Heuwel street proceed and turn left into John Voster proceed and turn left into Nellmapius road proceed straight pass R21 proceed and turn left into Delmas Road proceed and turn right into N1 north proceed and join N4 proceed and turn left into Water Meyer proceed and join Watloo Road proceed and turn right into Tsamaya Road, proceed and turn right into Denneboom main taxi rank.

7.1.1.1 Silverton (Old Pretoria Rd) (Origin), EASTLYN PLAZA MAIN TAXI RANK (Destination) -

GPTSH(MATA)1936(1000PH1001TZ00170565)From Silverton station on Moreleta street proceed straight towards west turn right into Dykor street proceed straight, turn left into Stormvoel street proceed straight turn right into Malgas road and turn left into East Lynn taxi rank. Drop off and load all the way.

B. From Silverton station on Moreleta street towards west proceed straight turn right into Cresswell street proceed turn left into koedoespoort street proceed straight into Baviaanspoort road and turn left into Malgas street and turn left into East Lynn taxi tank. Drop off and load all the way.

7.1.1.1 DENNEBOOM STATION MAIN TAXI RANK (Origin), NEW ROAD\B3 TEMPORARY ALLOCATED TAXI RANK (Destination) - GPTSHMATA1915(1001MY13743Y00052095)FROM DENNEBOOM STATION MAIN TAXI RANK LOAD, TURN LEFT INTO TSAMAYA ROAD, TURN RIGHT INTO MAKHUBELA STREET, DROP OFF AND LOAD, TURN LEFT INTO SHABANGU STREET, DROP OFF AND LOAD, TURN RIGHT INTO SIBANDA STREET, DROP OFF AND LOAD, PROCEED AND TURN RIGHT INTO MASEHLE STREET, DROP OFF AND LOAD, TURN RIGHT INTO KUBONE STREET, DROP OFF AND LOAD,

RETURN

FROM KUBONE STREET, PROCEED INTO MAKHUBELA STREET, DROP OFF AND LOAD, PROCEED AND TURN LEFT INTO TSAMAYA ROAD, DROP OFF AND LOAD, TURN RIGHT INTO DENNEBOOM STATION MAIN TAXI RANK.DROP OFF AND LOAD.

7.1.1.1 DENNEBOOM/MAMELODI EAST TAXI RANK (Origin), WATERKLOOF VIA HYPERAMA (INFORMALTAXI RANK) (Destination) - GPTSHMATA1917(1001MY1205O400052097)FROM DENNEBOOM/MAMELODI EAST TAXI RANK LOAD, PROCEED INTO MASAKHANE ROAD, DROP OFF AND LOAD PROCEED AND JOIN WATLOO ROAD, DROP OFF AND LOAD, PROCEED AND JOIN WATER MEYER STREET, DROP OFF AND LOAD, TURN LEFT INTO GLENWOOD ROAD, DROP OFF AND LOAD PROCEED AND TURN RIGHT INTO INGERSOL ROAD DROP OFF AND LOAD, PROCEED AND JOIN LOIS AVENUE DROP OFF AND LOAD, PROCEED STRAIGHT AND TURN RIGHT INTO HYPERAMA SHOPPING CENTRE DROP OFF AND LOAD.

RETURN BACK THE SAME ROUTE TO DENNEBOOM/ MAMELODI EAST TAXI RANK DROP OFF AND LOAD.

7.1.1.1 DENNEBOOM/MAMELODI EAST TAXI RANK (Origin), SILVERLAKE TEMORARY ALLOCATED TAXI RANK (Destination) - GPTSHMATA1920(1001MY1000MM00052112)FROM DENNEBOOM/MAMELODI EAST TAXI RANK LOAD, PROCEED AND JOIN MASAKHANE ROAD, PROCEED AND JOIN SIMON VER MOOTEN ROAD DROP OFF AND LOAD, PROCEED AND TURN LEFT INTO LYNWOOD ROAD DROP OFF AND LOAD, PROCEED AND PASS HANSDRIJDOM ROAD, PROCEED STRAIGHT INTO SILVERLAKE TEMPORARY ALLOCATED TAXI RANK DROP OFF AND LOAD.

RETURN

FROM SILVERLAKE TEMPORARY ALLOCATED TAXI RANK LOAD, PROCEED AND JOIN LYNWOOD ROAD, PROCEED STRAIGHT AND TURN RIGHT INTO SIMON VER MOOTEN ROAD DROP OFF AND LOAD, PROCEED AND JOIN ZASAM STREET DROP OFF AND LOAD, PROCEED AND TURN RIGHT INTO MASAKHANE ROAD, PROCEED INTO DENNEBOOM/MAMELODI EAST TAXI RANK.

7.1.1.1 DENNEBOOM/MAMELODI EAST TAXI RANK (Origin), WATERKLOOF VIA LYNWOOD ROAD (BROOKLYN SHOPPING CENTRE) (Destination) - GPTSHMATA1918(1001MY1205O400052098)FROM DENNEBOOM/MAMELODI EAST TAXI RANK LOAD, PROCEED INTO MASAKHANE ROAD, PROCEED AND JOIN WATLOO ROAD, PROCEED AND JOIN WATER MEYER ROAD DROP OFF AND LOAD, PROCEED AND JOIN LYNBURG STREET DROP OFF AND LOAD, PROCEED AND TURN LEFT INTO GLENWOOD ROAD DROP OFF AND LOAD, TURN RIGHT INTO LYNWOOD ROAD DROP OFF AND LOAD, PROCEED STRAIGHT AND TURN LEFT INTO DUNCAN ROAD DROP OFF AND LOAD, TURN LEFT INTO CROWN STREET DROP OFF AND LOAD, PROCEED AND TURN RIGHT INTO BROOKLYN SHOPPING CENTRE DROP OFF AND LOAD.

RETURN BACK THE SAME ROUTE, DROP OFF AND LOAD.

7.1.1.1 DENNEBOOM/MAMELODI EAST TAXI RANK (Origin), ERASMUS KLOOF TAXI RANK (Destination) -GPTSHMATA1919(1001MY10011Q00052099)FROM DENNEBOOM/MAMELODI EAST TAXI RANK LOAD, PROCEED INTO MASAKHANE ROAD, TURN LEFT INTO SIMON VER MOOTEN ROAD DROP OFF AND LOAD, PROCEED STRAIGHT AND TURN LEFT INTO LYNWOOD ROAD DROP OFF AND LOAD, TURN RIGHT INTO HANS STRYDOM ROAD DROP OFF AND LOAD, PROCEED AND TURN LEFT INTO DELFY STREET DROP OFF AND LOAD, PROCEED AND TURN RIGHT INTO RUBEN STEIN ROAD DROP OFF AND LOAD, PROCEED STRAIGHT INTO ERASMUS KLOOF TAXI RANK DROP OFF AND LOAD.

RETURN BACK THE SAME ROUTE, AND DROPPING OFF AND LOAD.

7.1.1.1 DENNEBOOM/MAMELODI EAST TAXI RANK (Origin), SILVERLAKE TEMORARY ALLOCATED TAXI RANK (Destination) - GPTSHMATA1920A1(1001MY1000MM00052113)FROM DENNEBOOM/MAMELODI EAST TAXI RANK LOAD, PROCEED INTO MASAKHANE ROAD, PROCEED AND JOIN SIMON VER MOOTEN ROAD DROP OFF AND LOAD, PROCEED AND TURN LEFT INTO OLD PRETORIA ROAD DROP OFF AND LOAD, PROCEED AND TURN RIGHT INTO LIBERTAS ROAD DROP OFF AND LOAD, PROCEED AND TURN LEFT INTO STELLENBERG ROAD DROP OFF AND LOAD, PROCEED AND PASS HANSDRIJDOM ROAD, PROCEED INTO TRADE CENTRE DROP OFF AND LOAD.

RETURN BACK THE SAME ROUTE, DROP OFF AND LOAD.

7.1.1.1 DENNEBOOM/MAMELODI EAST TAXI RANK (Origin), CONSTANTIA PARK TEMPORARY ALLOCATED TAXI RANK (Destination) - GPTSHMATA1921(1001MY1205OE00052114)FROM DENNEBOOM/MAMELODI EAST TAXI RANK LOAD, PROCEED AND JOIN MASAKHANE ROAD, PROCEED AND JOIN SIMON VER MOOTEN ROAD DROP OFF AND LOAD, PROCEED AND TURN RIGHT INTO LYNWOOD ROAD DROP OFF AND LOAD, PROCEED AND TURN LEFT INTO GENERAL LOUIS BOTHA AVENUE DROP OFF AND LOAD, PROCEED STRAIGHT AND TURN LEFT INTO ATTER BURY ROAD DROP OFF AND LOAD, PROCEED TURN RIGHT INTO WINDSOR DRIVE DROP OFF AND LOAD, PROCEED AND TURN RIGHT INTO JAQUELINE STREET DROP OFF AND LOAD, PROCEED TURN LEFT INTO SERENE STREET DROP OFF AND LOAD, PROCEED AND TURN LEFT INTO SERENE STREET DROP OFF AND LOAD, PROCEED AND TURN LEFT INTO SERENE STREET DROP OFF AND LOAD, PROCEED AND TURN LEFT INTO ISIE SMUTS STREET DROP OFF AND LOAD, PROCEED AND TURN LEFT INTO DUVERNOY STREET DROP OFF AND LOAD, PROCEED STRAIGHT INTO CONSTANTIA PARK TEMPORARY ALLOCATED TAXI RANK DROP OFF AND LOAD.

RETURN BACK THE SAME ROUTE, DROP OFF AND LOAD.

7.1.1.1 DENNEBOOM/MAMELODI EAST TAXI RANK (Origin), ELARDUSPARK VIA MORELETA PARK TEMPORARY ALLOCATED TAXI RANK (Destination) - GPTSHMATA1922(1001MY1205MT00052115)FROM DENNEBOOM/MAMELODI EAST TAXI RANK LOAD, PROCEED AND JOIN MASAKHANE ROAD, PROCEED AND JOIN WATLOO ROAD, PROCEED AND JOIN WATER MEYER STREET DROP OFF AND LOAD, PROCEED AND TURN RIGHT INTO CUSSONIA STREET DROP OFF AND LOAD, PROCEED AND TURN LEFT INTO MEIRING NAUDE STREET DROP OFF AND LOAD, PROCEED AND CROSS LYNWOOD ROAD, PROCEED STRAIGHT INTO 253 N1 SOUTH, PROCEED STRIAGHT AND TURN LEFT INTO DELMAS OFF RAMP, TURN RIGHT INTO ELARDUS PARK SHOPPING CENTRE DROP OFF AND LOAD.

RETURN BACK THE SAME ROUTE, DROP OFF AND LOAD.

7.1.1.1 DENNEBOOM/MAMELODI EAST TAXI RANK (Origin), ONBEKEND/WELBEKEND TEMPORARY ALLOCATED TAXI RANK (Destination) - GPTSHMATA1924(1001MY1205UD00052118)FROM DENNEBOOM/MAMELODI EAST TAXI RANK LOAD, PROCEED AND JOIN MASAKHANE ROAD, PROCEED AND JOIN SIMON VER MOOTEN ROAD DROP OFF AND LOAD, PROCEED AND TURN LEFT INTO LYWOOD ROAD DROP OFF AND LOAD, PROCEED AND TURN RIGHT INTO HANS STRYDOM ROAD DROP OFF AND LOAD, PROCEED AND TURN LEFT INTO GARSFONTEIN ROAD DROP OFF AND LOAD, PROCEED AND PASS PRETORIA EAST HOSPITAL DROP OFF AND LOAD, PASS WOODLANDS BOULEVARD, MOOIKLOOF, RIETFONTIEN, GROOTFONTEIN, TIERPOORT, PROCEED AND TURN LEFT INTO R25 TO BRONKHORSPRUIT, PROCEED AND TURN LEFT INTO M6(LYNWOOD ROAD) DROP OFF AND LOAD.

RETURN BACK THE SAME ROUTE, DROP OFF AND LOAD.

7.1.1.2 DENNEBOOM/MAMELODI EAST TAXI RANK (Origin), WOODLOANDS/MORELETA EAST TEMPORARY ALLOCATED TAXI RANK (Destination) - GPTSHMATA1923(1001MY1205MW00052116)FROM DENNEBOOM/MAMELODI EAST TAXI RANK LOAD, PROCEED AND JOIN MASAKHANE ROAD, TURN LEFT INTO SIMON VER MOOTEN ROAD DROP OFF AND LOAD, PROCEED AND TURN LEFT INTO OLD PRETORIA ROAD DROP OFF AND LOAD, PROCEED TURN RIGHT INTO LIBERTAS ROAD DROP OFF AND LOAD, PROCEED TURN LEFT INTO STELLENBERG AVENUE DROP OFF AND LOAD, PROCEED AND TURN RIGHT INTO HANS STRYDOM ROAD DROP OFF AND LOAD, PROCEED AND TURN LEFT INTO OLYMPUS DRIVE DROP OFF AND LOAD, PROCEED AND JOIN DEVILLE BOIS MARVIL DRIVE DROP OFF AND LOAD, PROCEED AND PASS WOOD LANDS BOULEVARD AND GOLF COURT DROP OFF AND LOAD, PROCEED STRAIGHT UPTO OLIVEWOOD CENTRE DROP OFF AND LOAD, PROCEED STRAIGHT UPTO ELARDUS PARK SHOPPING CENTRE DROP OFF AND LOAD.

RETURN BACK THE SAME ROUTE, DROP OFF AND LOAD.

7.1.1.2 DENNEBOOM/MAMELODI EAST TAXI RANK (Origin), BROOKLYN TAXI RANK (Destination) -GPTSHMATA1925(1001MY1000L300052119)FROM DENNEBOOM/MAMELODI EAST TAXI RANK LOAD, PROCEED AND JOIN MASAKHANE ROAD, PROCEED AND JOIN SIMON VER MOOTEN ROAD DROP OFF AND LOAD, PROCEED AND TURN RIGHT INTO N4, TO PRETORIA, PROCEED AND TURN LEFT INTO GORDON ROAD DROP OFF AND LOAD, PROCEED AND JOIN DUNCAN ROAD DROP OFF AND LOAD, PROCEED UPTO BROOKLYN SHOPPING CENTRE TAXI RANK DROP OFF AND LOAD.

RETURN ROUTE:

FROM BROOKLYN SHOPPING CENTRE TAXI RANK LOAD, PROCEED INTO DUNCAN STREET, PROCEED AND TURN RIGHT INTO LYNWOOD ROAD DROP OFF AND LOAD, PROCEED AND TURN LEFT INTO LYNBURN ROAD DROP OFF AND LOAD, PROCEED TURN RIGHT INTO WATER MEYER STREET DROP OFF AND LOAD, PROCEED AND JOIN WATLOO ROAD, TURN LEFT INTO ZASM ROAD, PROCEED STRAIGHT INTO DENNEBOOM/MAMELODI EAST TAXI RANK.

7.1.1.2 DENNEBOOM/MAMELODI EAST TAXI RANK (Origin), CENTURION TAXI RANK (Destination) -GPTSHMATA1926(1001MY1001KT00052120)FROM DENNEBOOM/MAMELODI EAST MAIN TAXI RANK, LOAD, PROCEED INTO MASAKHANE ROAD, PROCEED INTO WATLOO ROAD, PROCEED INTO WATERMEYER ROAD, PROCEED AND TURN RIGHT INTO N4 WEST, PROCEED ANDD TURN LEFT INTO N1 SOUTH, PROCEED AND OFFRAMP LEFT INTO JOHN VOSTER DRIVE, PROCEED AND TURN RIGHT INTO LENCHEN AVENUE, TURN LEFT INTO SOUTH STREET, TURN LEFT INTO CENTURION MAIN TAXI RANK, OFFLOAD AND LOAD.

RETURN TRIP.

FROM CENTURION MAIN TAXI RANK, LOAD, TURN RIGHT INTO SOUTH STREET, PROCEED AND TURN RIGHT INTO HEUEEL STREET, PROCEED AND TURN LEFT INTO JOHN VOSTER DRIVE, PROCEED AND TURN LEFT INTO N1 NORTH, PROCEED AND TURN LEFT INTO N4 EAST, PROCEED AND TURN LEFT INTO WATERMEYER ROAD, PROCEED AINTO WATLOO ROAD, TURN LEFT INTO ZASM STREET, PROCEED AND TURN RIGHT INTO MASAKHANE ROAD, PROCEED AND ENTER DENNEBOOM STATION MAIN TAXI RANK, OFFLOAD AND LOAD,

7.1.1.2 DENNEBOOM/MAMELODI EAST TAXI RANK (Origin), HAMMANSKRAAL/KOPANONG MAIN TAXI RANK (Destination) - GPTSHMATA1928(1001MY1001N100052122)FROM DENNEBOOM STATION MAIN TAXI RANK, LOAD, TURN LEFT INTO TSAMAYA ROAD, PROCEED STRAIGHT INTO STORMVOEL STREET, PROCEED AND TURN RIGHT INTO N1 NORTH, PROCEED TURN LEFT AT WALLMANSTHAL OFF RAMP, TURN RIGHT INTO R101 NORTH, PROCEED AND CROSS DOUGLAS ROAD, PROCEED AND TURN LEFT INTO HAMMANSKRAAL/KOPANONG MAIN TAXI RANK. FROM HAMMANSKRAAL KOPANONG MAIN TAXI RANK, LOAD, TURN RIGHT INTO HERMAN STREET, TURN RIGHT INTO R101, TURN LEFT TOWARDS WALLMANSTHAL ROAD, PROCEED AND TURN RIGHT INTO N1 SOUTH, PROCEED AND TURN LEFT INTO STORMVOEL/MAMELODI OFF RAMP, PROCEED AND TURN LEFT STORMVOEL ROAD, PROCEED AND TURN RIGHT INTO MASAKHANE ROAD, TURN RIGHT INTO ZASM STREET, PROCEE INTO DENNEBOOM MAIN TAXI RANK. OFFLOAD AND LOAD

7.1.1.2 DENNEBOOM/MAMELODI EAST TAXI RANK (Origin), MIDRAND/ALEXANDRA/SANDTON CITY (Destination) -GPTSHMATA1927(1001MY1001KO10052121)FROM DENNEBOOM/MAMELODI EAST MAIN TAXI RANK, LOAD, PROCEED INTO MASAKHANE ROAD, PROCEED INTO WATLOO ROAD, PROCEED STRAIGHT INTO WATERMEYER ROAD, PROCEED AND TURN RIGHT INTO N4 WEST, PROCEED AND TURN LEFT N1 SOUTH, PROCEED AND PASS CENTURION, PROCEED TURN LEFT INTO OLD JOHANNESBURG ROAD, PROCEED AND TURN RIGHT INTO BRAKFONTEIN ROAD, PROCEED AND TURN LEFT INTO OLD JOHANNESBURG ROAD, PROCEED AND TURN RIGHT INTO R562 WEST, TURN LEFT INTO NOORDWYK LEYER ROAD, PLROCEED AND TURN LEFT INTO VODACOM BOULEVARD, OFFLOAD ONLY, TURN BACK INTO BOULEVARD ROAD, PROCEED AND TURN LEFT INTO NOORDWYK LEYER ROAD, PROCEED AND TURN LEFT INTO NEW ROAD AVENUE, PROCEED AND TURN RIGHT INTO OLD PRETORIA MAIN ROAD, PROCEED AND TURN LEFT INTO SUID STREET, PROCEED INTO MIDRAND TAXI RANK, OFFLOAD ONLY, TURN RIGHT INTO SUID STREET, TURN LEFT INTO OLD PRETORIA MAIN ROAD, PROCEED AND TURN RIGHT INTO ALLENDALE ROAD, TURN LEFT MI SOUTH, PROCEED AND OFFRAMP LEFT INTO WOODMEAD ROAD, PROCEED AND TURN LEFT INTO WOODMEAD DRIVE, PROCEED AND TURN RIGHT INTO PRETORIA MAIN ROAD, PROCEED AND TURN LEFT INTO WATT AVENUE, PROCEED AND TURN LEFT INTO THIRD AVENUE, PROCEED INTO ALEXANDER MAIN TAXI RANK, OFFLOAD ONLY, PROCEED AND TURN RIGHT INTO THIRD AVENUE, PROCEED AND TURN LEFT INTO OLD PRETORIA MAIN ROAD, PROCEED AND TURN RIGHT INTO M85 (ARTRIGHT DRIVE), PROCEED AND TURN LEFT INTO KATHERINE AVENUE, TURN RIGHT SANDTON CITY MAIN TAXI RANK, OFFLOAD AND LOAD.

RETURN BACK USING SAME ROUTE.

7.1.1.2 DENNEBOOM/MAMELODI EAST TAXI RANK (Origin), WONDERBOOM STATION/WONDERPARK/ROSSLYN (Destination) - GPTSHMATA1931(1001MY1000N800052124)FROM DENNEBOOM/MAMELODI EAST TAXI RANK LOAD, INTO TSAMAYA ROAD PROCEED AND JOIN STORMVOEL PROCEED TURN RIGHT INTO N1 TO PIETERSBURG PROCEED TURN LEFT INTO ZAMBESI DRIVE PROCEED PASS KOLONADE, SINOVILLE PROCEED AND TURN RIGHT INTO LAVENDER ROAD, TURN LEFT INTO ONDERSTEPOORT ROAD TURN LEFT INTO M1 TO PRETORIA PROCEED UPTO WONDERBOOM STATION DROP OFF AND LOAD, TURN RIGHT INTO RACHEL DE BEER STREET PROCEED PASS THERESA PARK DROP OFF, PROCEED ON RACHEL DE BEER, PROCEED AND JOIN BRITS ROAD, CROSS OVER (R80) MABOPANE HIGHWAY TURN RIGHT INTO HEINRICH AVENUE TURN RIGHT INTO WONDERPARK SHOPPING CENTRE DROP OFF AND LOAD, FROM WONDERPARK SHOPPING CENTRE TURN LEFT INTO HINRICH AVENUE TURN LEFT INTO BRITS ROAD PROCEED AND TURN LEFT INTO R80 MABOPANE HIGHWAY PROCEED UNTIL AT ROSSLYN OFF RAMP TURN LEFT INTO BRITS ROAD PROCEED AND JOIN ROSSLYN ROAD INTO ROSSLYN SHOPPING CENTRE DROP OFF AND LOAD,

RETURN BACK SAME ROUTE TO WONDERBOOM STATION, TURN RIGHT INTO ONDERSTEPOORT ROAD PROCEED AND TURN RIGHT INTO LAVENDER ROAD PROCEED AND TURN LEFT INTO ZAMBESI ROAD PROCEED, PASS SINOVILLE, PASS KOLONADE PROCEED AND TURN RIGHT INTO N1 SOUTH PROCEED AND TURN LEFT INTO STORNVOEL / MAMELODI OFF RAMP PROCEED AND TURN LEFT STORMVOEL ROAD TURN RIGHT INTO MASAKHANE ROAD TURN RIGHT INTO ZASM STREET, TURN RIGHT INTO DENNEBOOM STATION DROP OFF.

7.1.1.2 DENNEBOOM STATION MAIN TAXI RANK (Origin), EKANGALA TEMPORARY ALLOCATED TAXI RANK (Destination) - GPTSHMATA1929(1001MY1201D410052123)FROM DENNEBOOM STATION LOAD, TURN RIGHT INTO TSAMAYA ROAD, PROCEED AND TURN LEFT INTO BAVIAAN ROAD,PROCEED AND RIGHT INTO CULLINAN ROAD, PROCEED AND PASS CULLINAN SHOPPING CENTRE, PROCEED AND TURN LEFT INTO BRONKORSPRUIT ROAD, PROCEED AND TURN RIGHT INTO EKANGALA TAXI RANK, OFFLOAD AND LOAD.

RETURN SAME ROUTE

7.1.1.2 DENNEBOOM/MAMELODI EAST TAXI RANK (Origin), WONDERBOOM STATION/WONDERPARK/ROSSLYN (Destination) - GPTSHMATA1931A1(1001MY1000N900052125)FROM DENNEBOOM/MAMELODI EAST TAXI RANK LOAD, INTO TSAMAYA ROAD PROCEED AND JOIN STORMVOEL PROCEED TURN RIGHT INTO N1 TO PIETERSBURG PROCEED TURN LEFT INTO ZAMBESI DRIVE PROCEED PASS KOLONADE, SINOVILLE PROCEED AND TURN RIGHT INTO LAVENDER ROAD, TURN LEFT INTO ONDERSTEPOORT, PROCEED AND PASS AKASIA, PROCEED AND JOIN BRITS ROAD PROCEED AND JOIN ROSSELYN ROAD, PROCEED STRAIGHT INTO ROSSLYN TAXI RANK DROP OFF AND LOAD.

RETURN BACK THE SAME ROUTE. DROP OFF AND LOAD.

7.1.1.2 DENNEBOOM/MAMELODI EAST TAXI RANK (Origin), TEMBISA OAKMOOR TAXI RANK (Destination) -GPTSHMATA1932(1001MY1001MK10052126)FROM DENNEBOOM/MAMELODI EAST TAXI RANK LOAD, PROCEED AND JOIN MASAKHANE ROAD, PROCEED AND JOIN WATLOO ROAD, PROCEED AND JOIN WATER MEYER ROAD, TURN RIGHT INTO N4 WEST, PROCEED AND TURN LEFT INTO N1 SOUTH, PROCEED TURN LEFT INTO JAN SMUTS OFF RAMP (R21) PROCEED AND TURN LEFT INTO OLIFANTSFONTEIN OFF RAMP, TURN RIGHT OLD KEMPTON PARK ROAD DROP OFF, PROCEED STRAIGHT AND TURN LEFT INTO OLD KEMPTON PARK DROP OFF ROAD, TURN RIGHT INTO TEMBISA SOUTH ROAD DROP OFF, PROCEED AND TURN LEFT INTO BRIAN MAZIBUKO STREET DROP OFF, PROCEED STRAIGHT INTO TEMBISA OAKMOOR TAXI RANK DROP OFF AND LOAD.

RETURN BACK THE SAME ROUTE.

7.1.1.2 DENNEBOOM\MAMELODI MAIN TAXI RANK (Origin), PRETORIA CBD (Destination) -

GPTSHMATA1901A1(1001MY10010L00052038)ALTERNATIVE 1. FROM DENNEBOOM STATION MAIN TAXI RANK, PROCEED AND JOIN PRETORIUS STREET, COLBAYN, PROCEED AND TURN LEFT INTO HEMILTON ROAD, TURN RIGHT IN EASLYN STREET, PROCEED TO SUNNYSIDE, JOIN SKINNER STREET, TURN RIGHT VAN DER WALT STRET, PROCEED INTO BLOED STREET, PROCEED TO BLOED STREET MAIN TAXI RANK, OFFLOAD ONLY,

RETURN ROUTE:

FROM BLOED STREET MAIN TAXI RANK, TURN RIGHT INTO BOOM STREET, TURN RIGHT INTO PRINSLOO STREET, LOAD, PROCEED AND TURN LEFT INTO SCHOEMAN STREET, PROCEED STRAIGHT INTO N4 EAST, TURN LEFT INTO WATERMEYER STREET, PROCEED STRAIGHT INTO WATLOO ROAD, PROCEED AND TURN LEFT INTO ZASM STREET, PROCEED AND TURN RIGHT INTO MASAKHANE STREET, PROCEED AND ENTER DENNEBOOM STATION MAIN TAXI RANK. OFFLOAD AND LOAD.

7.1.1.3 DENNEBOOM STATION MAIN TAXI RANK (Origin), BOSMAN STATION TAXI RANK (Destination) -GPTSHMATA1902(1001MY1001K100052041)FROM DENNEBOOM STATION MAIN TAXI RANK, LOAD, PROCEED STRAIGHT INTO MASAKHANE ROAD, PROCEED STRAIGHT INTO WATLOO ROAD, PROCEED STRAIGHT INTO WATERMEYER ROAD, PROCEED AND TURN RIGHT INTO N4 WEST, PROCEED STRAIGHT INTO PRETORIUS STREET, PROCEED AND TURN LEFT INTO GORDON ROAD, LOAD AND OFFLOAD, PROCEED AND TURN RIGHT INTO DUNCAN STREET, OFFLOAD ONLY, PROCEED AND TURN RIGHT INTO LYNWOOD ROAD, LOAD AND OFFLOAD, PROCEED AND TURN RIGHT INTO PARK STREET, OFFLOAD, PROCEED AND PASS LOFTUS STADIUM, PROCEED AND TURN LEFT INTO ANDRIES STREET OFFLOAD PROCEED AND TURN RIGHT INTO BOSMAN STATION MAIN TAXI RANK, LOAD AND OFFLOAD.

RETURN USING SAME ROUTE:

7.1.1.3 DENNEBOOM/MAMELODI EAST TAXI RANK (Origin), MARABASTAD VIA GEZINA/SOUTPAN/CHAMBELIN (Destination) - GPTSHMATA1903(1001MY1001IF00052042)(A) FROM DENNEBOOM TAXI RANK, LOAD, TURN LEFT INTO TSAMAYA ROAD, PROCEED TO STORMVEOL ROAD, PROCEED TO MICHAEL BRINK STREET, TURN LEFT INTO D.F. MALAN, TURN RIGHT INTO H.F VERWOED DRIVE, PROCEED AND TURN RIGHT INTO DR SALVAGE ROAD, PROCEED TURN LEFT INTO BLOED STREET, PROCEED TURN RIGHT INTO JERUSALEM STREET, PROCEED AND ENTER JERUSALEM TAXI RANK, OFFLOAD AND LOAD ALL THE WAY.

RETURN ROUTE:

FROM JERUSALEM TAXI RANK, LOAD, PROCEED TO BOOM STREET, PROCEED AND TURN LEFT INTO DR SALVAGE STREET, PROCEED AND TURN LEFT INTO VOORTREKKER ROAD, PROCEED TURN RIGHT INTO FREDERIKA STREET, PROCEED AND STURN RIGHT INTO FRATES STREET, PROCED AND TURN LEFT INTO MICHAEL BRIK, PROCEED TO STORMVOEL ROAD, PROCEED AND TURN RIGHT INTO MASAKHANE ROAD, PROCEED AND TURN RIGHT INTO ZASM STREET, TURN RIGHT INTO MASAKHANE STREET, PROCEED AND ENTER DENNEBOOM TAXI RANK, OFFLOAD AND LOAD ALL THE WAY.

7.1.1.3 DENNEBOOM/MAMELODI EAST TAXI RANK (Origin), MARABASTAD VIA GEZINA/SOUTPAN/CHAMBELIN (Destination) - GPTSHMATA1903A1(1001MY1001IF00052044)FROM DENNEBOOM TAXI RANK, LOAD, TURN LEFT INTO TSAMAYA ROAD, PROCEED TO STORMVOEL, PROCEED AND TURN LEFT INTO SOUTPAN ROAD, PROCEED TO BLOED STREET, OFFLOAD ONLY, TURN RIGHT INTO JERUSALEM STREET, PROCEED AND ENTER JERUSALEM TAXI RANK, OFFLOAD AND LOAD ALL THE WAY.

RETURN ROUTE:

FROM JERUSALEM TAXI RANK, LOAD, TURN RIGHT INTO BOOM STREET, PROCEED TO DR SALVAGE, PROCEED TO SOUTPAN ROAD, PROCEED AND TURN LEFT INTO SOUTPAN, PROCEED INTO MICHAEL BRINK, PROCEED TO STORMVOEL, PROCEED TO MASAKHANE ROAD, PROCEED AND TURN RIGHT INTO ZASM STREET, TURN RIGHT INTO MASAKHANE STREET, PROCEED AND ENTER DENNEBOOM TAXI RANK, OFFLOAD AND LOAD ALL THE WAY.

7.1.1.3 DENNEBOOM/MAMELODI EAST TAXI RANK (Origin), MARABASTAD VIA GEZINA/SOUTPAN/CHAMBELIN (Destination) - GPTSHMATA1903A2(1001MY1001IF00052045)FROM DENNEBOOM TAXI RANK, TURN RIGHT INTO TSAMAYA ROAD, PROCEED TO STORMVOEL ROAD,PROCEED TO MICHAEL BRINK, TURN LEFT INTO CHAMBERLIAN ROAD, PROCEED TURN RIGHT INTO SOUTPAN ROAD,PROCEED TO BLOED STREET, OFFLOAD ONLY, TURN RIGHT INTO JERUSALEM STREET, PROCEED AND ENTER JERUSALEM TAXI RANK, OFFLOAD AND LOAD ALL THE WAY.

RETURN ROUTE:

FROM JERUSALEM TAXI RANK, LOAD, TURN RIGHT INTO BOOM STREET, PROCEED TO DR SALVAGE, PROCEED TO SOUTPAN ROAD, PROCEED AND TURN LEFT INTO SOUTPAN, PROCEED TO STORMVOEL, PROCEED TO MASAKHANE ROAD, PROCEED AND TURN RIGHT INTO ZASM STREET, TURN RIGHT INTO MASAKHANE STREET, PROCEED AND ENTER DENNEBOOM TAXI RANK, OFFLOAD AND LOAD ALL THE WAY

7.1.1.3 DENNEBOOM/MAMELODI EAST TAXI RANK (Origin), MARABASTAD VIA GEZINA/SOUTPAN/CHAMBELIN (Destination) - GPTSHMATA1903A3(1001MY1001IF00052051)FROM MAMELODI EAST TAXI RANK, LOAD, TURN LEFT INTO TSAMAYA ROAD, TURN RIGHT INTO CROSS ROAD, PROCEED INTO LEDWABA STREET, PROCEED INTO SIBANDA STREET, TURN RIGHT INTO TSAMAYA ROAD, PASS DENNEBOOM TAXI RANK, PROCEED TO STORMVEOL ROAD, PROCEED TO MICHAEL BRINK STREET, TURN LEFT INTO D.F. MALAN, TURN RIGHT INTO H.F VERWOED DRIVE, PROCEED AND TURN RIGHT INTO DR SALVAGE ROAD, PROCEED TURN LEFT INTO BLOED STREET, PROCEED TURN RIGHT INTO JERUSALEM STREET, PROCEED AND ENTER JERUSALEM TAXI RANK, OFFLOAD AND LOAD ALL THE WAY.

RETURN ROUTE:

FROM JERUSALEM TAXI RANK, LOAD, PROCEED TO BOOM STREET, PROCEED AND TURN LEFT INTO DR SALVAGE STREET, PROCEED AND TURN LEFT INTO VOORTREKKER ROAD, PROCEED TURN RIGHT INTO FREDERIKA STREET, PROCEED AND TURN RIGHT INTO FRATES STREET, PROCEED AND TURN LEFT INTO MICHAEL BRINK, PROCEED TO STORMVOEL ROAD, PROCEED AND TURN RIGHT INTO MASAKHANE ROAD, PROCEED INTO TSAMAYA ROAD, TURN LEFT INTO SIBANDA STREET, TURN RIGHT INTO LEDWABA STREET, PROCEED INTO CROSS ROAD, PROCEED AND TURN LEFT INTO TSAMAYA ROAD, PROCEED AND ENTER MAMELODI EAST TAXI RANK, OFFLOAD AND ALL THE WAY.

7.1.1.3 DENNEBOOM/MAMELODI EAST TAXI RANK (Origin), MARABASTAD VIA GEZINA/SOUTPAN/CHAMBELIN (Destination) - GPTSHMATA1903A4(1001MY1001IF00052052)FROM MAMELODI EAST TAXI RANK, LOAD, TURN LEFT INTO TSAMAYA ROAD, TURN RIGHT INTO CROSS ROAD, PROCEED INTO LEDWABA STREET, PROCEED INTO SIBANDA STREET, TURN RIGHT INTO TSAMAYA ROAD, PASS DENNEBOOM TAXI RANK, PROCEED TO STORMVEOL ROAD, TURN LEFT INTO SOUTPAN ROAD, PROCEED TO DR SALVAGE ROAD, PROCEED STRAIGHT INTO BLOED STREET, OFFLOAD AND LOAD, PROCEED AND TURN RIGHT INTO JERUSALEM STREET, PROCEED AND ENTER MARABASTAD MAIN TAXI RANK, OFFLOAD AND LOAD.

RETURN USING SAME ROUTE

7.1.1.3 NELLMAPIUS TAXI RANK (Origin), MARABASTAD\JERUSELEM TAXI RANK (Destination) -GPTSHMATA1904(1000PO1001IF00052069)FROM NELLMAPIUS TOWNSHIP MAIN TAXI RANK, LOAD, PROCEED TO ALWYN STREET, TURN RIGHT INTO OLD PRETORIA STREET,TURN RIGHT INTO HANS STRYDOM, TURN RIGHT INTO N4 WEST,PROCEED TO PRETORIUS STREET, PROCEED AND TURN RIGHT INTO BOSMAN STREET,PROCEED TURN LEFT INTO BLOEDSTREET, PROCEED TURN RIGHT INTO JERUSALEM STREET, PROCEED AND ENTER JERUSALEM TAXI RANK, OFFLOAD AND LOAD.

RETURN ROUTE:

FROM JERUSALEM TAXI RANK, LOAD, PROCEED TO BOOM STREET, PROCEED AND TURN RIGHTY INTO ANDRIES STREET, PROCEED AND TUR NLEFT INTO SCHOEMAN STREET, PROCEED TO N2 EAST, PROCEED, TURN HANS STRYDOM STREET, PROCEED AN D TURN LEFT INTO OLD PRETORIA ROAD, PROCEED AND TURN ALWYN STREET, PROCEED AND ENTER NELLMAPIUS TOWN, OFFLAOD AND LOAD ALL THE WAY.

7.1.1.3 NELLMAPIUS MAIN TAXI RANK (Origin), PRINSLOO TEMPORARY ALLOCATED TAXI RANK (Destination) -GPTSHMATA1905(1000PN1000LT00052070)FROM NELLMAPIUS MAIN TAXI RANK, LOAD, PROCEED TO ALWYN STREET, TURN RIGHT INTO OLD PRETORIA ROAD, PROCEED TO CHURCH STREET, PROCEED AND TUR NLEFT JINTO PRINSLOO STREET, TURN RIGHT INTO PRETORIA STREET, PROCEED AND TURN RIGHT INTO VANDERWALT STREET, PROCEED TO BLOED TAXI RANK, OFFLOAD, PROCEED AND TURN RIGHT INTO BOOM STREET, PROCEED INTO PRINSLOO STREET, AND ENTER PRINSLOO STREET TEMPORARY RANK, OFFLOAD AND LOAD ALL THE WAY.

RETURN ROUTE:

FROM PRINSLOO STREET TEMPORARY TAXI RANK, LOAD, PROCEED AND TURN LEFT INTO CHURCH STREET, PROCEED TO OLD PRETORIA ROAD, PROCEED AND TURN LEFT INTO ALWYN STREET, AND ENTER NELLMAPIUS TAXI RANK, OFFLOAD AND LOAD ALL THE WAY.

7.1.1.3 NELLMAPIUS MAIN TAXI RANK (Origin), BOSMAN STATION TAXI RANK (Destination) -GPTSHMATA1906(1000PN10012J00052071)FROM NELLMAPIUS TAXI RANK, LOAD, PROCEED TO ALWYN STREET, TURN LEFT INTO LESEDI STREET, PROCEED TO OLD PRETORIA ROAD, TURN LEFT INTO SIMON VERMOTEN, PROCEED AND TURN RIGHT INTO N4, PROCEED TO PRETORIUS STREET, TURN LEFT INTO PAUL KRUGER STREET,TURN RIGHT INTO SCHIDING STREET,PROCEED TO BOSMAN STATION, OFFLOAD,

RETURN BY TURNING RIGHT INTO JACOB MAREE STREET, TURN RIGHT INTO SCHOEMAN STREET, BACK INTO N4 EAST, PROCEED TURN LEFT INTO SIMON VERMOTEN, PROCEED AND TURN RIGHT INTO OLD PRETORIA ROAD, PROCEED AND ENTER NELLMAPIUS TAXI RANK, OFFLOAD AND LOAD ALL THE WAY.

7.1.1.3 NELLMAPIUS MAIN TAXI RANK (Origin), PRETORIA BLOED STREET MAIN TAXI RANK (Destination) -GPTSHMATA1907(1000PN1001OL00052072)FROM NELLMIPIUS TAXI RANK, LOAD, PROCEED INTO ALWYN STREET, TURN RIGHT INTO OLD PRETORIA ROAD, PROCEED AND TURN LEFT INTO WATERMEYER ROAD, PROCEED AND TURN RIGHT INTO N4 WEST, PROCEED TO PRETORIA STREET, PROCEED AND TURN RIGHT INTO BEATRICE STREET, PROCEEDAND TURN LEFT INTO DR SALVAGE ROAD, PROCEED TO BLOED STREET, OFFLOAD AND LOAD ALL THE WAY.

RETURN ROUTE:

FROM BLOED STREET, LOAD, TURN RIGHT INTO BOOM STREET, PROCEED AND TURN RIGHT INTO PRINSLOO STREET, PROCEED AND TURN RIGHT INOT PRINSLOO STREET, PROCEED AND TURN LEFT INTO WATERMEYER ROAD, PROCEED AND TURN RIGHT INTO PRETORIA ROAD, PROCEED AND TURN LEFT INTO ALWYN STREET, PROCEED AND ENTER NELLMAPIUS TAXI RANK, OFFLOAD AND LOAD ALL THE WAY.

7.1.1.4 NELLMAPIUS MAIN TAXI RANK (Origin), PRETORIA BLOED STREET MAIN TAXI RANK (Destination) -GPTSHMATA1907A1(1000PN10010L00052073)FROM NELLMIPIUS TAXI RANK, LOAD, PROCEED ALWYN STREET, TURN RIGHT INTO OLD PRETORIA ROAD, PROCEED TRURN RIGHT INTO SILVERTON OAKLAND ROAD, PROCEED TO STORMVOEL ROAD, PROCEED TO MICHAEL BRINK ROAD, PROCEED AND TURN LEFT INTO H.F. VERWOED DRIVE, PROCEED AND TURN RIGHT INTO DOCTOR SAVAGE ROAD, PROCEDD TO BLOED STREET RANK OFFLOAD AND LOAD ALL THE WAY.

RETURN ROUTE:

FROM BLOED STREET TAXI RANK, TURN RIGHT INTO BOOM STREET, PROCEED TO DR SALVAGE ROAD, TURN LEFT INOT VOORTREKKER ROAD, PROCEED TURN RIGHT INTO FREDERIKA STREET, PROCEED AND TURN RIGHT INTO FRATES DRIVE, TURN LEFT INTO MICHAEL BRINK STREET, PROCEED TO STORMVOEL ROAD, PROCEED AND TURN RIGHT INTO SILVERTON AUCKLAND ROAD, PROCEED AND TURN RIGHT INTO PRETORIA ROAD, PROCEED AND TURN LEFT INTO ALWYN ROAD, PROCEED AND ENTER NELLMAPIUS TAXI RANK, OFFLOAD AND LOAD ALL THE WAY.

7.1.1.4 DENNEBOOM STATION MAIN TAXI RANK (Origin), BUFFERZONE/IKAGENG/PHOMOLONG/MAMELODI EXTENSION 6 TEMPORARY ALLOCATED TAXI RANK (Destination) -GPTSHMATA1908(1001MY1000GX00052074)FROM DENNEBOOM STATION MAIN TAXI RANK, LOAD, TURN RIGHT INTO TSAMAYA ROAD PROCEED INTO SERAPENG STREET, PASS MAMELODI DAY HOSPITAL PROCEED ,TURN LEFT INTO MOTIMALENYORA STREET, DROP OFF AND LOAD,PROCEED AND TURN RIGHT INTO POLOMETSI STREET, DROP OFF AND LOAD,TURN RIGHT INTO MOLOKOLOKO STREET DROP OFF AND LOAD ,PROCEED TURN RIGHT INTO HINTER LAND DRIVE,PROCEED AND PASS HANS STRYDOM ROAD, DROP OFF AND LOAD,PROCEED AND CHANGE INTO MOHWELERENG STREET PROCEED UP TO HANS STRYDOM ROAD DROP OFF AND LOAD.

RETURN BACK USING THE SAME ROUTES LOAD.

7.1.1.4 DENNEBOOM STATION MAIN TAXI RANK (Origin), SHELL GARAGE\PHOMOLONG\EXT 6 TEMPORARY ALLOCATED TAXI RANK (Destination) - GPTSHMATA1909(1001MY1000GX00052075)FROM DENNEBOOM STATION MAIN TAXI RANK, LOAD, TURN RIGHT INTO TSAMAYA ROAD PROCEED AND TURN RIGHT INTO HINTER LAND DRIVE PROCEED AND PASS HANS STRYDOM ROAD, DROP OFF AND LOAD,PROCEED AND CHANGE INTO MOHWELERENG STREET PROCEED UP TO HANS STRYDOM ROAD DROP OFF AND LOAD.

RETURN1:

FROM MAHWELERENG TURN LEFT INTO HANS STRYDOM ROAD, PROCEED TURN RIGHT INTO HINTER LAND DRIVE, PROCEED TURN LEFT INTO TSAMAYA ROAD PROCEED TURN LEFT INTO DENNEBOOM MAIN TAXI RANK, DROP OFF AND LOAD.

- 7.1.1.4 DENNEBOOM STATION MAIN TAXI RANK (Origin), LION BRIDGE\MOTIMALENYORA\EXT 4 TEMPORARY ALLOCATED TAXI RANK (Destination) - GPTSHMATA1910(1001MY1001MY00052076)FROM DENNEBOOM STATION MAIN TAXI RANK .TURN RIGHT INTO TSAMAYA ROAD PROCEED AND TURN RIGHT INTO PHIRI STREET PROCEED TURN LEFT INTO HINTER LAND DRIVE PROCEED AND TURN LEFT INTO BROADWAY DRIVE ,PROCEED AND JOIN PHATUDI STREET,PROCEED TURN LEFT INTO TSAMAYA ROAD ,PROCEED NAD TURN LEFT INTO THE DENNEBOOM MAIN TAXI RANK.DROP OFF AND LOAD.
- 7.1.1.4 DENNEBOOM STATION MAIN TAXI RANK (Origin), PHASE 5\RDP\LUSAKA\EXT1\EXT 5 TEMPORARY ALLOACTED TAXI RANK (Destination) - GPTSHMATA1911(1001MY1205RN00052079)FROM DENNEBOOM STATION MAIN TAXI RANK .TURN RIGHT INTO TSAMAYA ROAD PROCEED AND TURN RIGHT INTO SHILOBANE STREET DROP OFF AND LOAD,PROCEED TURN LEFT INTO HANS STRYDOM ROAD,PROCEED AND TURN RIGHT INTO HECTOR PIETERSON DRIVE DROP OFF AND LOAD.

RETURN BACK USING THE SAME ROUTES.

- 7.1.1.4 DENNEBOOM STATION MAIN TAXI RANK (Origin), MAHUBE\EXT10\EXT17 TEMPORARY ALLOCATED TAXI RANK (Destination) - GPTSHMATA1912(1001MY1000NP00052081)FROM DENNEBOOM STATION MAIN TAXI RANK .TURN RIGHT INTO TSAMAYA ROAD PROCEED AND TURN RIGHT INTO MALULEKE STREET, JOIN HANS STRYDOM,TURN LEFT IN TSAMAYA ROAD PROCEED AND TURN LEFT INTO DENNEBOOM STATION MAIN TAXI RANK.
- 7.1.1.4 DENNEBOOM STATION MAIN TAXI RANK (Origin), SANDS\MASEKO TEMPORARY ALLOCATED TAXI RANK (Destination) - GPTSHMATA1913(1001MY138EEQ00052086)FROM DENNEBOOM STATION MAIN TAXI RANK .TURN RIGHT INTO TSAMAYA ROAD PROCEED AND TURN LEFT INTO DR REBEIRO DRIVE, TURN RIGHT INTO SHABANGU STREET, AND PROCEED PASS MASEKO SHOPPING CENTRE, PROCEED AND JOIN TSOMO STREET, TURN LEFT INTO SIBANDA STREET, DROP OFF AND LOAD PROCEED TO WATERKLOOF STREET.THEN JOIN TSAMAYA ROAD, DROP OFF AND LOAD, THE PROCEED TO DENNEBOOM STATION MAIN TAXI RANK,

RETURN BACK USING THE SAME ROUTES.

7.1.1.4 DENNEBOOM STATION MAIN TAXI RANK (Origin), SANDS\KUBONE TEMPORARY ALLOCATED TAXI RANK (Destination) - GPTSHMATA1914(1001MY138AP600052094)FROM DENNEBOOM STATION MAIN TAXI RANK .TURN LEFT INTO TSAMAYA ROAD ,TURN RIGHT INTO MAKHUBELA STREET,DROP OFF AND LOAD ,JOIN KUBONE STREET,PROCEED INTO H.M PITJE STREET,TURN LEFT INTO TSOMO STREET DROP OFF AND LOAD,PROCEED TO BALEBOGENG CENTRE,DROP OFF AND LOAD.

RETURN BACK USING THE SAME ROUTES.

7.1.1.4 DENNEBOOM STATION MAIN TAXI RANK (Origin), PRETORIA BLOED STREET MAIN TAXI RANK (Destination) -GPTSHMATA1901(1001MY10010L00052037)FROM DENNEBOOM/MAMELODI EAST TAXI RANK, LOAD, TURN LEFT INTO TSAMAYA ROAD,PROCEED TO WATLOO ROAD, TURN RIGHT INTO OLD PRETORIA ROAD, PROCEED INTO CHURCH STREET, PROCEED AND TURN LEFT INTO PRINSLOO STREET,TURN RIGHT INTO PRETORIUS STREET, TURN RIGHT INTO VANDER WALT STREET, PROCEED AND TURN RIGHT INTO BLOED STREET TAXI RANK, OFFLOAD AND LOAD. OFFLOAD AND LOAD ALL THE WAY.

RETURN ROUTE:

FROM BLOED STREET MAIN TAXI RANK, LOAD, TURN RIGHT INTO PRINSLOO STREET, PROCEED AND TURN LEFT INTO VERMELEUN STREET, PROCEED INTO CHURCH STREET, PROCEED TO OLD PRETORIA ROAD, PROCEED AND TURN LEFT INTO WATLOO ROAD, TURN INTO ZASM STREET, TURN INTO MASAKHANE ROAD, PROCEED AND ENTER DENNEBOOM/ MAMELODI EAST TAXI RANK, OFFLOAD AND LOAD ALL THE WAY.

7.1.1.4 DENNEBOOM STATION MAIN TAXI RANK (Origin), NELLMAPIUS\EXT1,2,3,4 (Destination) -GPTSHMATA1916(1001MY1001PO00052312)FROM DENNEBOOM STATION MAIN TAXI RANK .TURN LEFT INTO MASAKHANE ROAD,JOIN SIMON VERMOOTEN ROAD,DROP OFF AND LOAD,TURN LEFT INTO PRETORIA ROAD,TURN LEFT INTO LOV DRIVE AVENUE INTO NELLMAPIUS. DROP OFF AND LOAD.

RETURN BACK THE SAME ROUTES.

7.2.) Current List of Routes

7.2.1.) Minibus taxi-type service

7.2.1.1. DENNEBOOM STATION MAIN TAXI RANK (Origin), NELLMAPIUS\EXT1,2,3,4 (Destination) -GPTSHMATA1916(1001MY1001PO00052312)FROM DENNEBOOM STATION MAIN TAXI RANK .TURN LEFT INTO MASAKHANE ROAD,JOIN SIMON VERMOOTEN ROAD,DROP OFF AND LOAD,TURN LEFT INTO PRETORIA ROAD,TURN LEFT INTO LOV DRIVE AVENUE INTO NELLMAPIUS. DROP OFF AND LOAD.

RETURN BACK THE SAME ROUTES.

7.2.1.2. DENNEBOOM STATION MAIN TAXI RANK (Origin), PRETORIA BLOED STREET MAIN TAXI RANK (Destination) -GPTSHMATA1901(1001MY1001OL00052037)FROM DENNEBOOM/MAMELODI EAST TAXI RANK, LOAD, TURN LEFT INTO TSAMAYA ROAD,PROCEED TO WATLOO ROAD, TURN RIGHT INTO OLD PRETORIA ROAD, PROCEED INTO CHURCH STREET, PROCEED AND TURN LEFT INTO PRINSLOO STREET,TURN RIGHT INTO PRETORIUS STREET, TURN RIGHT INTO VANDER WALT STREET, PROCEED AND TURN RIGHT INTO BLOED STREET TAXI RANK, OFFLOAD AND LOAD. OFFLOAD AND LOAD ALL THE WAY.

RETURN ROUTE:

FROM BLOED STREET MAIN TAXI RANK, LOAD, TURN RIGHT INTO PRINSLOO STREET, PROCEED AND TURN LEFT INTO VERMELEUN STREET, PROCEED INTO CHURCH STREET, PROCEED TO OLD PRETORIA ROAD, PROCEED AND TURN LEFT INTO WATLOO ROAD, TURN INTO ZASM STREET, TURN INTO MASAKHANE ROAD, PROCEED AND ENTER DENNEBOOM/ MAMELODI EAST TAXI RANK, OFFLOAD AND LOAD ALL THE WAY.

7.2.1.3. DENNEBOOM/MAMELODI MAIN TAXI RANK (Origin), PRETORIA CBD (Destination) -GPTSHMATA1901A1(1001MY1001OL00052038)ALTERNATIVE 1. FROM DENNEBOOM STATION MAIN TAXI RANK, PROCEED AND JOIN PRETORIUS STREET, COLBAYN, PROCEED AND TURN LEFT INTO HEMILTON ROAD, TURN RIGHT IN EASLYN STREET, PROCEED TO SUNNYSIDE, JOIN SKINNER STREET, TURN RIGHT VAN DER WALT STRET, PROCEED INTO BLOED STREET, PROCEED TO BLOED STREET MAIN TAXI RANK, OFFLOAD ONLY,

RETURN ROUTE:

FROM BLOED STREET MAIN TAXI RANK, TURN RIGHT INTO BOOM STREET, TURN RIGHT INTO PRINSLOO STREET, LOAD, PROCEED AND TURN LEFT INTO SCHOEMAN STREET, PROCEED STRAIGHT INTO N4 EAST, TURN LEFT INTO WATERMEYER STREET, PROCEED STRAIGHT INTO WATLOO ROAD, PROCEED AND TURN LEFT INTO ZASM STREET, PROCEED AND TURN RIGHT INTO MASAKHANE STREET, PROCEED AND ENTER DENNEBOOM STATION MAIN TAXI RANK. OFFLOAD AND LOAD.

7.2.1.4. DENNEBOOM STATION MAIN TAXI RANK (Origin), SANDS\MASEKO TEMPORARY ALLOCATED TAXI RANK (Destination) - GPTSHMATA1913(1001MY138EEQ00052086)FROM DENNEBOOM STATION MAIN TAXI RANK .TURN RIGHT INTO TSAMAYA ROAD PROCEED AND TURN LEFT INTO DR REBEIRO DRIVE, TURN RIGHT INTO SHABANGU STREET, AND PROCEED PASS MASEKO SHOPPING CENTRE, PROCEED AND JOIN TSOMO STREET, TURN LEFT INTO SIBANDA STREET, DROP OFF AND LOAD PROCEED TO WATERKLOOF STREET.THEN JOIN TSAMAYA ROAD, DROP OFF AND LOAD, THE PROCEED TO DENNEBOOM STATION MAIN TAXI RANK,

RETURN BACK USING THE SAME ROUTES.

- 7.2.1.5. DENNEBOOM STATION MAIN TAXI RANK (Origin), MAHUBE\EXT10\EXT17 TEMPORARY ALLOCATED TAXI RANK (Destination) - GPTSHMATA1912(1001MY1000NP00052081)FROM DENNEBOOM STATION MAIN TAXI RANK .TURN RIGHT INTO TSAMAYA ROAD PROCEED AND TURN RIGHT INTO MALULEKE STREET, JOIN HANS STRYDOM,TURN LEFT IN TSAMAYA ROAD PROCEED AND TURN LEFT INTO DENNEBOOM STATION MAIN TAXI RANK.
- 7.2.1.6. DENNEBOOM STATION MAIN TAXI RANK (Origin), NEW ROAD\B3 TEMPORARY ALLOCATED TAXI RANK (Destination) - GPTSHMATA1915(1001MY13743Y00052095)FROM DENNEBOOM STATION MAIN TAXI RANK LOAD, TURN LEFT INTO TSAMAYA ROAD ,TURN RIGHT INTO MAKHUBELA STREET, DROP OFF AND LOAD,TURN LEFT INTO SHABANGU STREET, DROP OFF AND LOAD, TURN RIGHT INTO SIBANDA STREET, DROP OFF AND LOAD, PROCEED AND TURN RIGHT INTO MASEHLE STREET, DROP OFF AND LOAD, TURN RIGHT INTO KUBONE STREET, DROP OFF AND LOAD,

RETURN

FROM KUBONE STREET, PROCEED INTO MAKHUBELA STREET, DROP OFF AND LOAD, PROCEED AND TURN LEFT INTO TSAMAYA ROAD, DROP OFF AND LOAD, TURN RIGHT INTO DENNEBOOM STATION MAIN TAXI RANK.DROP OFF AND LOAD.

7.2.1.7. DENNEBOOM STATION MAIN TAXI RANK (Origin), SANDS\KUBONE TEMPORARY ALLOCATED TAXI RANK (Destination) - GPTSHMATA1914(1001MY138AP600052094)FROM DENNEBOOM STATION MAIN TAXI RANK .TURN LEFT INTO TSAMAYA ROAD ,TURN RIGHT INTO MAKHUBELA STREET,DROP OFF AND LOAD ,JOIN KUBONE STREET,PROCEED INTO H.M PITJE STREET,TURN LEFT INTO TSOMO STREET DROP OFF AND LOAD,PROCEED TO BALEBOGENG CENTRE,DROP OFF AND LOAD.

RETURN BACK USING THE SAME ROUTES.

7.2.1.8. DENNEBOOM STATION MAIN TAXI RANK (Origin), PHASE 5\RDP\LUSAKA\EXT1\EXT 5 TEMPORARY ALLOACTED TAXI RANK (Destination) - GPTSHMATA1911(1001MY1205RN00052079)FROM DENNEBOOM STATION MAIN TAXI RANK .TURN RIGHT INTO TSAMAYA ROAD PROCEED AND TURN RIGHT INTO SHILOBANE STREET DROP OFF AND LOAD,PROCEED TURN LEFT INTO HANS STRYDOM ROAD,PROCEED AND TURN RIGHT INTO HECTOR PIETERSON DRIVE DROP OFF AND LOAD.

RETURN BACK USING THE SAME ROUTES.

- 7.2.1.9. DENNEBOOM STATION MAIN TAXI RANK (Origin), LION BRIDGE\MOTIMALENYORA\EXT 4 TEMPORARY ALLOCATED TAXI RANK (Destination) - GPTSHMATA1910(1001MY1001MY00052076)FROM DENNEBOOM STATION MAIN TAXI RANK .TURN RIGHT INTO TSAMAYA ROAD PROCEED AND TURN RIGHT INTO PHIRI STREET PROCEED TURN LEFT INTO HINTER LAND DRIVE PROCEED AND TURN LEFT INTO BROADWAY DRIVE ,PROCEED AND JOIN PHATUDI STREET,PROCEED TURN LEFT INTO TSAMAYA ROAD ,PROCEED NAD TURN LEFT INTO THE DENNEBOOM MAIN TAXI RANK.DROP OFF AND LOAD.
- 7.2.1.1 DENNEBOOM STATION MAIN TAXI RANK (Origin), SHELL GARAGE\PHOMOLONG\EXT 6 TEMPORARY ALLOCATED TAXI RANK (Destination) - GPTSHMATA1909(1001MY1000GX00052075)FROM DENNEBOOM STATION MAIN TAXI RANK, LOAD, TURN RIGHT INTO TSAMAYA ROAD PROCEED AND TURN RIGHT INTO HINTER LAND DRIVE PROCEED AND PASS HANS STRYDOM ROAD, DROP OFF AND LOAD,PROCEED AND CHANGE INTO MOHWELERENG STREET PROCEED UP TO HANS STRYDOM ROAD DROP OFF AND LOAD.

RETURN1:

FROM MAHWELERENG TURN LEFT INTO HANS STRYDOM ROAD, PROCEED TURN RIGHT INTO HINTER LAND DRIVE, PROCEED TURN LEFT INTO TSAMAYA ROAD PROCEED TURN LEFT INTO DENNEBOOM MAIN TAXI RANK, DROP OFF AND LOAD.

7.2.1.1 DENNEBOOM STATION MAIN TAXI RANK (Origin), BUFFERZONE/IKAGENG/PHOMOLONG/MAMELODI EXTENSION 6 TEMPORARY ALLOCATED TAXI RANK (Destination) -GPTSHMATA1908(1001MY1000GX00052074)FROM DENNEBOOM STATION MAIN TAXI RANK, LOAD, TURN RIGHT INTO TSAMAYA ROAD PROCEED INTO SERAPENG STREET, PASS MAMELODI DAY HOSPITAL PROCEED ,TURN LEFT INTO MOTIMALENYORA STREET, DROP OFF AND LOAD,PROCEED AND TURN RIGHT INTO POLOMETSI STREET, DROP OFF AND LOAD,TURN RIGHT INTO MOLOKOLOKO STREET DROP OFF AND LOAD ,PROCEED TURN RIGHT INTO HINTER LAND DRIVE,PROCEED AND PASS HANS STRYDOM ROAD, DROP OFF AND LOAD,PROCEED AND CHANGE INTO MOHWELERENG STREET PROCEED UP TO HANS STRYDOM ROAD DROP OFF AND LOAD.

RETURN BACK USING THE SAME ROUTES LOAD.

7.2.1.1 NELLMAPIUS MAIN TAXI RANK (Origin), PRETORIA BLOED STREET MAIN TAXI RANK (Destination) -GPTSHMATA1907(1000PN1001OL00052072)FROM NELLMIPIUS TAXI RANK, LOAD, PROCEED INTO ALWYN STREET, TURN RIGHT INTO OLD PRETORIA ROAD, PROCEED AND TURN LEFT INTO WATERMEYER ROAD, PROCEED AND TURN RIGHT INTO N4 WEST, PROCEED TO PRETORIA STREET, PROCEED AND TURN RIGHT INTO BEATRICE STREET, PROCEEDAND TURN LEFT INTO DR SALVAGE ROAD, PROCEED TO BLOED STREET, OFFLOAD AND LOAD ALL THE WAY.

RETURN ROUTE:

FROM BLOED STREET, LOAD, TURN RIGHT INTO BOOM STREET, PROCEED AND TURN RIGHT INTO PRINSLOO STREET, PROCEED AND TURN RIGHT INOT PRINSLOO STREET, PROCEED AND TURN LEFT INTO WATERMEYER ROAD, PROCEED AND TURN RIGHT INTO PRETORIA ROAD, PROCEED AND TURN LEFT INTO ALWYN STREET, PROCEED AND ENTER NELLMAPIUS TAXI RANK, OFFLOAD AND LOAD ALL THE WAY.

7.2.1.1 NELLMAPIUS MAIN TAXI RANK (Origin), BOSMAN STATION TAXI RANK (Destination) -GPTSHMATA1906(1000PN10012J00052071)FROM NELLMAPIUS TAXI RANK, LOAD, PROCEED TO ALWYN STREET, TURN LEFT INTO LESEDI STREET, PROCEED TO OLD PRETORIA ROAD, TURN LEFT INTO SIMON VERMOTEN, PROCEED AND TURN RIGHT INTO N4, PROCEED TO PRETORIUS STREET, TURN LEFT INTO PAUL KRUGER STREET,TURN RIGHT INTO SCHIDING STREET,PROCEED TO BOSMAN STATION, OFFLOAD,

RETURN BY TURNING RIGHT INTO JACOB MAREE STREET, TURN RIGHT INTO SCHOEMAN STREET, BACK INTO N4 EAST, PROCEED TURN LEFT INTO SIMON VERMOTEN, PROCEED AND TURN RIGHT INTO OLD PRETORIA ROAD, PROCEED AND ENTER NELLMAPIUS TAXI RANK, OFFLOAD AND LOAD ALL THE WAY.

7.2.1.1 NELLMAPIUS MAIN TAXI RANK (Origin), PRINSLOO TEMPORARY ALLOCATED TAXI RANK (Destination) -GPTSHMATA1905(1000PN1000LT00052070)FROM NELLMAPIUS MAIN TAXI RANK, LOAD, PROCEED TO ALWYN STREET, TURN RIGHT INTO OLD PRETORIA ROAD, PROCEED TO CHURCH STREET, PROCEED AND TUR NLEFT IJNTO PRINSLOO STREET, TURN RIGHT INTO PRETORIA STREET, PROCEED AND TURN RIGHT INTO VANDERWALT STREET, PROCEED TO BLOED TAXI RANK, OFFLOAD, PROCEED AND TURN RIGHT INTO BOOM STREET, PROCEED INTO PRINSLOO STREET, AND ENTER PRINSLOO STREET TEMPORARY RANK, OFFLOAD AND LOAD ALL THE WAY.

RETURN ROUTE:

FROM PRINSLOO STREET TEMPORARY TAXI RANK, LOAD, PROCEED AND TURN LEFT INTO CHURCH STREET, PROCEED TO OLD PRETORIA ROAD, PROCEED AND TURN LEFT INTO ALWYN STREET, AND ENTER NELLMAPIUS TAXI RANK, OFFLOAD AND LOAD ALL THE WAY.

7.2.1.1 NELLMAPIUS TAXI RANK (Origin), MARABASTAD\JERUSELEM TAXI RANK (Destination) -GPTSHMATA1904(1000PO1001IF00052069)FROM NELLMAPIUS TOWNSHIP MAIN TAXI RANK, LOAD, PROCEED TO ALWYN STREET, TURN RIGHT INTO OLD PRETORIA STREET,TURN RIGHT INTO HANS STRYDOM, TURN RIGHT INTO N4 WEST, PROCEED TO PRETORIUS STREET, PROCEED AND TURN RIGHT INTO BOSMAN STREET,PROCEED TURN LEFT INTO BLOEDSTREET, PROCEED TURN RIGHT INTO JERUSALEM STREET, PROCEED AND ENTER JERUSALEM TAXI RANK, OFFLOAD AND LOAD.

RETURN ROUTE:

FROM JERUSALEM TAXI RANK, LOAD, PROCEED TO BOOM STREET, PROCEED AND TURN RIGHTY INTO ANDRIES STREET, PROCEED AND TUR NLEFT INTO SCHOEMAN STREET, PROCEED TO N2 EAST, PROCEED, TURN HANS STRYDOM STREET, PROCEED AND TURN LEFT INTO OLD PRETORIA ROAD, PROCEED AND TURN ALWYN STREET, PROCEED AND ENTER NELLMAPIUS TOWN, OFFLAOD AND LOAD ALL THE WAY.

7.2.1.1 DENNEBOOM/MAMELODI EAST TAXI RANK (Origin), MARABASTAD VIA GEZINA/SOUTPAN/CHAMBELIN (Destination) - GPTSHMATA1903A3(1001MY1001IF00052051)FROM MAMELODI EAST TAXI RANK, LOAD, TURN LEFT INTO TSAMAYA ROAD, TURN RIGHT INTO CROSS ROAD, PROCEED INTO LEDWABA STREET, PROCEED INTO SIBANDA STREET, TURN RIGHT INTO TSAMAYA ROAD, PASS DENNEBOOM TAXI RANK, PROCEED TO STORMVEOL ROAD, PROCEED TO MICHAEL BRINK STREET, TURN LEFT INTO D.F. MALAN, TURN RIGHT INTO H.F VERWOED DRIVE, PROCEED AND TURN RIGHT INTO DR SALVAGE ROAD, PROCEED TURN LEFT INTO BLOED STREET, PROCEED TURN RIGHT INTO JERUSALEM STREET, PROCEED AND ENTER JERUSALEM TAXI RANK, OFFLOAD AND LOAD ALL THE WAY.

RETURN ROUTE:

FROM JERUSALEM TAXI RANK, LOAD, PROCEED TO BOOM STREET, PROCEED AND TURN LEFT INTO DR SALVAGE STREET, PROCEED AND TURN LEFT INTO VOORTREKKER ROAD, PROCEED TURN RIGHT INTO FREDERIKA STREET, PROCEED AND TURN RIGHT INTO FRATES STREET, PROCEED AND TURN LEFT INTO MICHAEL BRINK, PROCEED TO STORMVOEL ROAD, PROCEED AND TURN RIGHT INTO MASAKHANE ROAD, PROCEED INTO TSAMAYA ROAD, TURN LEFT INTO SIBANDA STREET, TURN RIGHT INTO LEDWABA STREET, PROCEED INTO CROSS ROAD, PROCEED AND TURN LEFT INTO TSAMAYA ROAD, PROCEED AND ENTER MAMELODI EAST TAXI RANK, OFFLOAD AND ALL THE WAY.

7.2.1.1 DENNEBOOM/MAMELODI EAST TAXI RANK (Origin), MARABASTAD VIA GEZINA/SOUTPAN/CHAMBELIN (Destination) - GPTSHMATA1903A4(1001MY1001IF00052052)FROM MAMELODI EAST TAXI RANK, LOAD, TURN LEFT INTO TSAMAYA ROAD, TURN RIGHT INTO CROSS ROAD, PROCEED INTO LEDWABA STREET, PROCEED INTO SIBANDA STREET, TURN RIGHT INTO TSAMAYA ROAD, PASS DENNEBOOM TAXI RANK, PROCEED TO STORMVEOL ROAD, TURN LEFT INTO SOUTPAN ROAD, PROCEED TO DR SALVAGE ROAD, PROCEED STRAIGHT INTO BLOED STREET, OFFLOAD AND LOAD, PROCEED AND TURN RIGHT INTO JERUSALEM STREET, PROCEED AND ENTER MARABASTAD MAIN TAXI RANK, OFFLOAD AND LOAD.

RETURN USING SAME ROUTE

7.2.1.1 DENNEBOOM/MAMELODI EAST TAXI RANK (Origin), MARABASTAD VIA GEZINA/SOUTPAN/CHAMBELIN (Destination) - GPTSHMATA1903A2(1001MY1001IF00052045)FROM DENNEBOOM TAXI RANK, TURN RIGHT INTO TSAMAYA ROAD, PROCEED TO STORMVOEL ROAD,PROCEED TO MICHAEL BRINK, TURN LEFT INTO CHAMBERLIAN ROAD, PROCEED TURN RIGHT INTO SOUTPAN ROAD,PROCEED TO BLOED STREET, OFFLOAD ONLY, TURN RIGHT INTO JERUSALEM STREET, PROCEED AND ENTER JERUSALEM TAXI RANK, OFFLOAD AND

LOAD ALL THE WAY.

RETURN ROUTE:

FROM JERUSALEM TAXI RANK, LOAD, TURN RIGHT INTO BOOM STREET, PROCEED TO DR SALVAGE, PROCEED TO SOUTPAN ROAD, PROCEED AND TURN LEFT INTO SOUTPAN, PROCEED TO STORMVOEL, PROCEED TO MASAKHANE ROAD, PROCEED AND TURN RIGHT INTO ZASM STREET, TURN RIGHT INTO MASAKHANE STREET, PROCEED AND ENTER DENNEBOOM TAXI RANK, OFFLOAD AND LOAD ALL THE WAY

7.2.1.1 DENNEBOOM/MAMELODI EAST TAXI RANK (Origin), MARABASTAD VIA GEZINA/SOUTPAN/CHAMBELIN (Destination) - GPTSHMATA1903A1(1001MY1001IF00052044)FROM DENNEBOOM TAXI RANK, LOAD, TURN LEFT INTO TSAMAYA ROAD, PROCEED TO STORMVOEL, PROCEED AND TURN LEFT INTO SOUTPAN ROAD, PROCEED TO BLOED STREET, OFFLOAD ONLY, TURN RIGHT INTO JERUSALEM STREET, PROCEED AND ENTER JERUSALEM TAXI RANK, OFFLOAD AND LOAD ALL THE WAY.

RETURN ROUTE:

FROM JERUSALEM TAXI RANK, LOAD, TURN RIGHT INTO BOOM STREET, PROCEED TO DR SALVAGE, PROCEED TO SOUTPAN ROAD, PROCEED AND TURN LEFT INTO SOUTPAN, PROCEED INTO MICHAEL BRINK, PROCEED TO STORMVOEL, PROCEED TO MASAKHANE ROAD, PROCEED AND TURN RIGHT INTO ZASM STREET, TURN RIGHT INTO MASAKHANE STREET, PROCEED AND ENTER DENNEBOOM TAXI RANK, OFFLOAD AND LOAD ALL THE WAY.

7.2.1.2 DENNEBOOM/MAMELODI EAST TAXI RANK (Origin), MARABASTAD VIA GEZINA/SOUTPAN/CHAMBELIN (Destination) - GPTSHMATA1903(1001MY1001IF00052042)(A) FROM DENNEBOOM TAXI RANK, LOAD, TURN LEFT INTO TSAMAYA ROAD, PROCEED TO STORMVEOL ROAD, PROCEED TO MICHAEL BRINK STREET, TURN LEFT INTO D.F. MALAN, TURN RIGHT INTO H.F VERWOED DRIVE, PROCEED AND TURN RIGHT INTO DR SALVAGE ROAD, PROCEED TURN LEFT INTO BLOED STREET, PROCEED TURN RIGHT INTO JERUSALEM STREET, PROCEED AND ENTER JERUSALEM TAXI RANK, OFFLOAD AND LOAD ALL THE WAY.

RETURN ROUTE:

FROM JERUSALEM TAXI RANK, LOAD, PROCEED TO BOOM STREET, PROCEED AND TURN LEFT INTO DR SALVAGE STREET, PROCEED AND TURN LEFT INTO VOORTREKKER ROAD, PROCEED TURN RIGHT INTO FREDERIKA STREET, PROCEED AND STURN RIGHT INTO FRATES STREET, PROCED AND TURN LEFT INTO MICHAEL BRIK, PROCEED TO STORMVOEL ROAD, PROCEED AND TURN RIGHT INTO MASAKHANE ROAD, PROCEED AND TURN RIGHT INTO ZASM STREET, TURN RIGHT INTO MASAKHANE STREET, PROCEED AND ENTER DENNEBOOM TAXI RANK, OFFLOAD AND LOAD ALL THE WAY.

7.2.1.2 DENNEBOOM STATION MAIN TAXI RANK (Origin), BOSMAN STATION TAXI RANK (Destination) -GPTSHMATA1902(1001MY1001K100052041)FROM DENNEBOOM STATION MAIN TAXI RANK, LOAD, PROCEED STRAIGHT INTO MASAKHANE ROAD, PROCEED STRAIGHT INTO WATLOO ROAD, PROCEED STRAIGHT INTO WATERMEYER ROAD, PROCEED AND TURN RIGHT INTO N4 WEST, PROCEED STRAIGHT INTO PRETORIUS STREET, PROCEED AND TURN LEFT INTO GORDON ROAD, LOAD AND OFFLOAD, PROCEED AND TURN RIGHT INTO DUNCAN STREET, OFFLOAD ONLY, PROCEED AND TURN RIGHT INTO LYNWOOD ROAD, LOAD AND OFFLOAD, PROCEED AND TURN RIGHT INTO PARK STREET, OFFLOAD, PROCEED AND PASS LOFTUS STADIUM, PROCEED AND TURN LEFT INTO ANDRIES STREET OFFLOAD PROCEED AND TURN RIGHT INTO BOSMAN STATION MAIN TAXI RANK, LOAD AND OFFLOAD.

RETURN USING SAME ROUTE:

7.2.1.2 DENNEBOOM/MAMELODI EAST TAXI RANK (Origin), TEMBISA OAKMOOR TAXI RANK (Destination) -GPTSHMATA1932(1001MY1001MK10052126)FROM DENNEBOOM/MAMELODI EAST TAXI RANK LOAD, PROCEED AND JOIN MASAKHANE ROAD, PROCEED AND JOIN WATLOO ROAD, PROCEED AND JOIN WATER MEYER ROAD, TURN RIGHT INTO N4 WEST, PROCEED AND TURN LEFT INTO N1 SOUTH, PROCEED TURN LEFT INTO JAN SMUTS OFF RAMP (R21) PROCEED AND TURN LEFT INTO OLIFANTSFONTEIN OFF RAMP, TURN RIGHT OLD KEMPTON PARK ROAD DROP OFF, PROCEED STRAIGHT AND TURN LEFT INTO OLD KEMPTON PARK DROP OFF ROAD, TURN RIGHT INTO TEMBISA SOUTH ROAD DROP OFF, PROCEED AND TURN LEFT INTO BRIAN MAZIBUKO STREET DROP OFF, PROCEED STRAIGHT INTO TEMBISA OAKMOOR TAXI RANK DROP OFF AND LOAD.

RETURN BACK THE SAME ROUTE.

7.2.1.2 DENNEBOOM/MAMELODI EAST TAXI RANK (Origin), WONDERBOOM STATION/WONDERPARK/ROSSLYN (Destination) - GPTSHMATA1931(1001MY1000N800052124)FROM DENNEBOOM/MAMELODI EAST TAXI RANK LOAD, INTO TSAMAYA ROAD PROCEED AND JOIN STORMVOEL PROCEED TURN RIGHT INTO N1 TO PIETERSBURG PROCEED TURN LEFT INTO ZAMBESI DRIVE PROCEED PASS KOLONADE, SINOVILLE PROCEED

AND TURN RIGHT INTO LAVENDER ROAD, TURN LEFT INTO ONDERSTEPOORT ROAD TURN LEFT INTO M1 TO PRETORIA PROCEED UPTO WONDERBOOM STATION DROP OFF AND LOAD, TURN RIGHT INTO RACHEL DE BEER STREET PROCEED PASS THERESA PARK DROP OFF, PROCEED ON RACHEL DE BEER, PROCEED AND JOIN BRITS ROAD, CROSS OVER (R80) MABOPANE HIGHWAY TURN RIGHT INTO HEINRICH AVENUE TURN RIGHT INTO WONDERPARK SHOPPING CENTRE DROP OFF AND LOAD, FROM WONDERPARK SHOPPING CENTRE TURN LEFT INTO HEINRICH AVENUE TURN LEFT INTO BRITS ROAD PROCEED AND TURN LEFT INTO R80 MABOPANE HIGHWAY PROCEED UNTIL AT ROSSLYN OFF RAMP TURN LEFT INTO BRITS ROAD PROCEED AND JOIN ROSSLYN ROAD INTO ROSSLYN SHOPPING CENTRE DROP OFF AND LOAD,

RETURN BACK SAME ROUTE TO WONDERBOOM STATION, TURN RIGHT INTO ONDERSTEPOORT ROAD PROCEED AND TURN RIGHT INTO LAVENDER ROAD PROCEED AND TURN LEFT INTO ZAMBESI ROAD PROCEED, PASS SINOVILLE, PASS KOLONADE PROCEED AND TURN RIGHT INTO N1 SOUTH PROCEED AND TURN LEFT INTO STORNVOEL / MAMELODI OFF RAMP PROCEED AND TURN LEFT STORMVOEL ROAD TURN RIGHT INTO MASAKHANE ROAD TURN RIGHT INTO ZASM STREET, TURN RIGHT INTO DENNEBOOM STATION DROP OFF.

7.2.1.2 DENNEBOOM/MAMELODI EAST TAXI RANK (Origin), WONDERBOOM STATION/WONDERPARK/ROSSLYN (Destination) - GPTSHMATA1931A1(1001MY1000N900052125)FROM DENNEBOOM/MAMELODI EAST TAXI RANK LOAD, INTO TSAMAYA ROAD PROCEED AND JOIN STORMVOEL PROCEED TURN RIGHT INTO N1 TO PIETERSBURG PROCEED TURN LEFT INTO ZAMBESI DRIVE PROCEED PASS KOLONADE, SINOVILLE PROCEED AND TURN RIGHT INTO LAVENDER ROAD, TURN LEFT INTO ONDERSTEPOORT, PROCEED AND PASS AKASIA, PROCEED AND JOIN BRITS ROAD PROCEED AND JOIN ROSSELYN ROAD, PROCEED STRAIGHT INTO ROSSLYN TAXI RANK DROP OFF AND LOAD.

RETURN BACK THE SAME ROUTE. DROP OFF AND LOAD.

7.2.1.2 DENNEBOOM/MAMELODI EAST TAXI RANK (Origin), HAMMANSKRAAL/KOPANONG MAIN TAXI RANK (Destination) - GPTSHMATA1928(1001MY1001N100052122)FROM DENNEBOOM STATION MAIN TAXI RANK, LOAD, TURN LEFT INTO TSAMAYA ROAD, PROCEED STRAIGHT INTO STORMVOEL STREET, PROCEED AND TURN RIGHT INTO N1 NORTH, PROCEED TURN LEFT AT WALLMANSTHAL OFF RAMP, TURN RIGHT INTO R101 NORTH, PROCEED AND CROSS DOUGLAS ROAD, PROCEED AND TURN LEFT INTO HAMMANSKRAAL/KOPANONG MAIN TAXI RANK.

FROM HAMMANSKRAAL KOPANONG MAIN TAXI RANK, LOAD, TURN RIGHT INTO HERMAN STREET, TURN RIGHT INTO R101, TURN LEFT TOWARDS WALLMANSTHAL ROAD, PROCEED AND TURN RIGHT INTO N1 SOUTH, PROCEED AND TURN LEFT INTO STORMVOEL/MAMELODI OFF RAMP, PROCEED AND TURN LEFT STORMVOEL ROAD, PROCEED AND TURN RIGHT INTO MASAKHANE ROAD, TURN RIGHT INTO ZASM STREET, PROCEE INTO DENNEBOOM MAIN TAXI RANK. OFFLOAD AND LOAD

7.2.1.2 DENNEBOOM/MAMELODI EAST TAXI RANK (Origin), CENTURION TAXI RANK (Destination) -GPTSHMATA1926(1001MY1001KT00052120)FROM DENNEBOOM/MAMELODI EAST MAIN TAXI RANK, LOAD, PROCEED INTO MASAKHANE ROAD, PROCEED INTO WATLOO ROAD, PROCEED INTO WATERMEYER ROAD, PROCEED AND TURN RIGHT INTO N4 WEST, PROCEED ANDD TURN LEFT INTO N1 SOUTH, PROCEED AND OFFRAMP LEFT INTO JOHN VOSTER DRIVE, PROCEED AND TURN RIGHT INTO LENCHEN AVENUE, TURN LEFT INTO SOUTH STREET, TURN LEFT INTO CENTURION MAIN TAXI RANK, OFFLOAD AND LOAD.

RETURN TRIP.

FROM CENTURION MAIN TAXI RANK, LOAD, TURN RIGHT INTO SOUTH STREET, PROCEED AND TURN RIGHT INTO HEUEEL STREET, PROCEED AND TURN LEFT INTO JOHN VOSTER DRIVE, PROCEED AND TURN LEFT INTO N1 NORTH, PROCEED AND TURN LEFT INTO N4 EAST, PROCEED AND TURN LEFT INTO WATERMEYER ROAD, PROCEED AINTO WATLOO ROAD, TURN LEFT INTO ZASM STREET, PROCEED AND TURN RIGHT INTO MASAKHANE ROAD, PROCEED AND ENTER DENNEBOOM STATION MAIN TAXI RANK, OFFLOAD AND LOAD,

7.2.1.2 DENNEBOOM/MAMELODI EAST TAXI RANK (Origin), MIDRAND/ALEXANDRA/SANDTON CITY (Destination) -GPTSHMATA1927(1001MY1001KO10052121)FROM DENNEBOOM/MAMELODI EAST MAIN TAXI RANK, LOAD, PROCEED INTO MASAKHANE ROAD, PROCEED INTO WATLOO ROAD, PROCEED STRAIGHT INTO WATERMEYER ROAD, PROCEED AND TURN RIGHT INTO N4 WEST, PROCEED AND TURN LEFT N1 SOUTH, PROCEED AND PASS CENTURION, PROCEED TURN LEFT INTO OLD JOHANNESBURG ROAD, PROCEED AND TURN RIGHT INTO BRAKFONTEIN ROAD, PROCEED AND TURN LEFT INTO OLD JOHANNESBURG ROAD, PROCEED AND TURN RIGHT INTO R562 WEST, TURN LEFT INTO NOORDWYK LEYER ROAD, PLROCEED AND TURN LEFT INTO VODACOM BOULEVARD, OFFLOAD ONLY, TURN BACK INTO BOULEVARD ROAD, PROCEED AND TURN LEFT INTO NOORDWYK LEYER ROAD, PROCEED AND TURN LEFT INTO NEW ROAD AVENUE, PROCEED AND TURN RIGHT INTO OLD PRETORIA MAIN ROAD, PROCEED AND TURN LEFT INTO SUID STREET, PROCEED INTO MIDRAND TAXI RANK, OFFLOAD ONLY, TURN RIGHT INTO SUID STREET, TURN LEFT INTO NOORDWYK LEYER INTO NOD

PRETORIA MAIN ROAD, PROCEED AND TURN RIGHT INTO ALLENDALE ROAD, TURN LEFT MI SOUTH. PROCEED AND OFFRAMP LEFT INTO WOODMEAD ROAD, PROCEED AND TURN LEFT INTO WOODMEAD DRIVE, PROCEED AND TURN RIGHT INTO PRETORIA MAIN ROAD, PROCEED AND TURN LEFT INTO WATT AVENUE, PROCEED AND TURN LEFT INTO THIRD AVENUE, PROCEED INTO ALEXANDER MAIN TAXI RANK, OFFLOAD ONLY, PROCEED AND TURN RIGHT INTO THIRD AVENUE, PROCEED AND TURN LEFT INTO OLD PRETORIA MAIN ROAD, PROCEED AND TURN RIGHT INTO M85 (ARTRIGHT DRIVE), PROCEED AND TURN LEFT INTO KATHERINE AVENUE, TURN RIGHT SANDTON CITY MAIN TAXI RANK, OFFLOAD AND LOAD.

RETURN BACK USING SAME ROUTE.

7.2.1.2 DENNEBOOM/MAMELODI EAST TAXI RANK (Origin), BROOKLYN TAXI RANK (Destination) -GPTSHMATA1925(1001MY1000L300052119) FROM DENNEBOOM/MAMELODI EAST TAXI RANK LOAD, PROCEED AND JOIN MASAKHANE ROAD, PROCEED AND JOIN SIMON VER MOOTEN ROAD DROP OFF AND LOAD, PROCEED AND TURN RIGHT INTO N4, TO PRETORIA, PROCEED AND TURN LEFT INTO GORDON ROAD DROP OFF AND LOAD, PROCEED AND JOIN DUNCAN ROAD DROP OFF AND LOAD, PROCEED UPTO BROOKLYN SHOPPING CENTRE TAXI RANK DROP OFF AND LOAD.

RETURN ROUTE:

FROM BROOKLYN SHOPPING CENTRE TAXI RANK LOAD, PROCEED INTO DUNCAN STREET, PROCEED AND TURN RIGHT INTO LYNWOOD ROAD DROP OFF AND LOAD, PROCEED AND TURN LEFT INTO LYNBURN ROAD DROP OFF AND LOAD, PROCEED TURN RIGHT INTO WATER MEYER STREET DROP OFF AND LOAD, PROCEED AND JOIN WATLOO ROAD, TURN LEFT INTO ZASM ROAD, PROCEED STRAIGHT INTO DENNEBOOM/MAMELODI EAST TAXI RANK.

7.2.1.2 DENNEBOOM/MAMELODI EAST TAXI RANK (Origin), ONBEKEND/WELBEKEND TEMPORARY ALLOCATED TAXI RANK (Destination) - GPTSHMATA1924(1001MY1205UD00052118)FROM DENNEBOOM/MAMELODI EAST TAXI RANK LOAD, PROCEED AND JOIN MASAKHANE ROAD, PROCEED AND JOIN SIMON VER MOOTEN ROAD DROP OFF AND LOAD, PROCEED AND TURN LEFT INTO LYWOOD ROAD DROP OFF AND LOAD, PROCEED AND TURN RIGHT INTO HANS STRYDOM ROAD DROP OFF AND LOAD, PROCEED AND TURN LEFT INTO GARSFONTEIN ROAD DROP OFF AND LOAD, PROCEED AND PASS PRETORIA EAST HOSPITAL DROP OFF AND LOAD, PASS WOODLANDS BOULEVARD, MOOIKLOOF, RIETFONTIEN, GROOTFONTEIN, TIERPOORT, PROCEED AND TURN LEFT INTO R25 TO BRONKHORSPRUIT, PROCEED AND TURN LEFT INTO M6(LYNWOOD ROAD) DROP OFF AND

RETURN BACK THE SAME ROUTE, DROP OFF AND LOAD.

7.2.1.3 DENNEBOOM/MAMELODI EAST TAXI RANK (Origin), WOODLOANDS/MORELETA EAST TEMPORARY ALLOCATED TAXI RANK (Destination) - GPTSHMATA1923(1001MY1205MW00052116)FROM DENNEBOOM/MAMELODI EAST TAXI RANK LOAD, PROCEED AND JOIN MASAKHANE ROAD, TURN LEFT INTO SIMON VER MOOTEN ROAD DROP OFF AND LOAD, PROCEED AND TURN LEFT INTO OLD PRETORIA ROAD DROP OFF AND LOAD, PROCEED TURN RIGHT INTO LIBERTAS ROAD DROP OFF AND LOAD, PROCEED TURN LEFT INTO STELLENBERG AVENUE DROP OFF AND LOAD, PROCEED AND TURN RIGHT INTO HANS STRYDOM ROAD DROP OFF AND LOAD, PROCEED AND TURN LEFT INTO OLYMPUS DRIVE DROP OFF AND LOAD, PROCEED AND JOIN DEVILLE BOIS MARVIL DRIVE DROP OFF AND LOAD, PROCEED AND PASS WOOD LANDS BOULEVARD AND GOLF COURT DROP OFF AND LOAD. PROCEED STRAIGHT UPTO OLIVEWOOD CENTRE DROP OFF AND LOAD, PROCEED STRAIGHT UPTO ELARDUS PARK SHOPPING CENTRE DROP OFF AND LOAD.

RETURN BACK THE SAME ROUTE, DROP OFF AND LOAD.

7.2.1.3 DENNEBOOM/MAMELODI EAST TAXI RANK (Origin), ELARDUSPARK VIA MORELETA PARK TEMPORARY ALLOCATED TAXI RANK (Destination) - GPTSHMATA1922(1001MY1205MT00052115)FROM DENNEBOOM/MAMELODI EAST TAXI RANK LOAD, PROCEED AND JOIN MASAKHANE ROAD, PROCEED AND JOIN WATLOO ROAD, PROCEED AND JOIN WATER MEYER STREET DROP OFF AND LOAD, PROCEED AND TURN RIGHT INTO CUSSONIA STREET DROP OFF AND LOAD, PROCEED AND TURN LEFT INTO MEIRING NAUDE STREET DROP OFF AND LOAD, PROCEED AND CROSS LYNWOOD ROAD, PROCEED STRAIGHT INTO N1 SOUTH, PROCEED STRIAGHT AND TURN LEFT INTO DELMAS OFF RAMP, TURN RIGHT INTO ELARDUS PARK SHOPPING CENTRE DROP OFF AND LOAD.

RETURN BACK THE SAME ROUTE. DROP OFF AND LOAD.

7.2.1.3 DENNEBOOM/MAMELODI EAST TAXI RANK (Origin), CONSTANTIA PARK TEMPORARY ALLOCATED TAXI RANK (Destination) - GPTSHMATA1921(1001MY1205OE00052114)FROM DENNEBOOM/MAMELODI EAST TAXI RANK LOAD, PROCEED AND JOIN MASAKHANE ROAD, PROCEED AND JOIN SIMON VER MOOTEN ROAD DROP OFF AND LOAD. PROCEED AND TURN RIGHT INTO LYNWOOD ROAD DROP OFF AND LOAD. PROCEED AND TURN LEFT INTO GENERAL LOUIS BOTHA AVENUE DROP OFF AND LOAD, PROCEED STRAIGHT AND TURN LEFT INTO ATTER BURY ROAD DROP OFF AND LOAD, PROCEED TURN RIGHT INTO WINDSOR DRIVE DROP OFF 265

AND LOAD. PROCEED AND TURN RIGHT INTO JAQUELINE STREET DROP OFF AND LOAD. PROCEED TURN LEFT INTO SERENE STREET DROP OFF AND LOAD, PROCEED AND TURN LEFT INTO ISIE SMUTS STREET DROP OFF AND LOAD, PROCEED AND TURN LEFT INTO DUVERNOY STREET DROP OFF AND LOAD, PROCEED STRAIGHT INTO CONSTANTIA PARK TEMPORARY ALLOCATED TAXI RANK DROP OFF AND LOAD.

RETURN BACK THE SAME ROUTE, DROP OFF AND LOAD.

7.2.1.3 DENNEBOOM/MAMELODI EAST TAXI RANK (Origin), ERASMUS KLOOF TAXI RANK (Destination) -GPTSHMATA1919(1001MY10011Q00052099)FROM DENNEBOOM/MAMELODI EAST TAXI RANK LOAD, PROCEED INTO MASAKHANE ROAD, TURN LEFT INTO SIMON VER MOOTEN ROAD DROP OFF AND LOAD, PROCEED STRAIGHT AND TURN LEFT INTO LYNWOOD ROAD DROP OFF AND LOAD, TURN RIGHT INTO HANS STRYDOM ROAD DROP OFF AND LOAD. PROCEED AND TURN LEFT INTO DELFY STREET DROP OFF AND LOAD. PROCEED AND TURN RIGHT INTO RUBEN STEIN ROAD DROP OFF AND LOAD, PROCEED STRAIGHT INTO ERASMUS KLOOF TAXI RANK DROP OFF AND LOAD.

RETURN BACK THE SAME ROUTE, AND DROPPING OFF AND LOAD.

7.2.1.3 DENNEBOOM/MAMELODI EAST TAXI RANK (Origin), SILVERLAKE TEMORARY ALLOCATED TAXI RANK (Destination) - GPTSHMATA1920(1001MY1000MM00052112)FROM DENNEBOOM/MAMELODI EAST TAXI RANK LOAD. PROCEED AND JOIN MASAKHANE ROAD. PROCEED AND JOIN SIMON VER MOOTEN ROAD DROP OFF AND LOAD, PROCEED AND TURN LEFT INTO LYNWOOD ROAD DROP OFF AND LOAD, PROCEED AND PASS HANSDRIJDOM ROAD, PROCEED STRAIGHT INTO SILVERLAKE TEMPORARY ALLOCATED TAXI RANK DROP OFF AND LOAD.

RFTURN

FROM SILVERLAKE TEMPORARY ALLOCATED TAXI RANK LOAD, PROCEED AND JOIN LYNWOOD ROAD. PROCEED STRAIGHT AND TURN RIGHT INTO SIMON VER MOOTEN ROAD DROP OFF AND LOAD. PROCEED AND JOIN ZASAM STREET DROP OFF AND LOAD, PROCEED AND TURN RIGHT INTO MASAKHANE ROAD, PROCEED INTO DENNEBOOM/MAMELODI EAST TAXI RANK.

7.2.1.3 DENNEBOOM/MAMELODI EAST TAXI RANK (Origin), WATERKLOOF VIA LYNWOOD ROAD (BROOKLYN SHOPPING CENTRE) (Destination) - GPTSHMATA1918(1001MY1205O400052098)FROM DENNEBOOM/MAMELODI EAST TAXI RANK LOAD, PROCEED INTO MASAKHANE ROAD, PROCEED AND JOIN WATLOO ROAD, PROCEED AND JOIN WATER MEYER ROAD DROP OFF AND LOAD, PROCEED AND JOIN LYNBURG STREET DROP OFF AND LOAD, PROCEED AND TURN LEFT INTO GLENWOOD ROAD DROP OFF AND LOAD, TURN RIGHT INTO LYNWOOD ROAD DROP OFF AND LOAD, PROCEED STRAIGHT AND TURN LEFT INTO DUNCAN ROAD DROP OFF AND LOAD, TURN LEFT INTO CROWN STREET DROP OFF AND LOAD, PROCEED AND TURN RIGHT INTO BROOKLYN SHOPPING CENTRE DROP OFF AND LOAD.

RETURN BACK THE SAME ROUTE, DROP OFF AND LOAD.

7.2.1.3 DENNEBOOM/MAMELODI EAST TAXI RANK (Origin), WATERKLOOF VIA HYPERAMA (INFORMALTAXI RANK) (Destination) - GPTSHMATA1917(1001MY1205O400052097)FROM DENNEBOOM/MAMELODI EAST TAXI RANK LOAD, PROCEED INTO MASAKHANE ROAD, DROP OFF AND LOAD PROCEED AND JOIN WATLOO ROAD, DROP OFF AND LOAD, PROCEED AND JOIN WATER MEYER STREET, DROP OFF AND LOAD, TURN LEFT INTO GLENWOOD ROAD, DROP OFF AND LOAD PROCEED AND TURN RIGHT INTO INGERSOL ROAD DROP OFF AND LOAD, PROCEED AND JOIN LOIS AVENUE DROP OFF AND LOAD, PROCEED STRAIGHT AND TURN RIGHT INTO HYPERAMA SHOPPING CENTRE DROP OFF AND LOAD.

RETURN BACK THE SAME ROUTE TO DENNEBOOM/ MAMELODI EAST TAXI RANK DROP OFF AND LOAD.

7.2.1.3 DENNEBOOM/MAMELODI EAST TAXI RANK (Origin), Cullinan (Oak Ave & R513) (Destination) -GPTSH(MATA)1930(1001QA1000Q210120460)FROM DENNEBOOM/ MAMELODI EAST TAXI RANK LOAD, TURN RIGHT INTO TSAMAYA ROAD, PROCEED AND TURN LEFT INTO BAVIAAN ROAD, PROCEED AND RIGHT INTO CULLINAN ROAD, PROCEED STRAIGHT INTO CULLINAN SHOPPING CENTRE DROP OFF AND LOAD, AND RETURN BACK SAME ROUTE TO DENNEBOOM /MAMELODI EAST TAXI RANK.

1) AOGPGP0120892 2) Makgenkge Johannes Makunyane 3 5506305448087		3) 1734 BLOCK F, SOSHANGUVE, TSHWANE, 0152 SOSHANGUVE LOCAL & LONG DISTANCE TAXI ASSOCIATION			
	 4) not available 6) 	New OL	5) 1 x 15 (Seating) Gazette Number:) GPGTSHW816 (13 Dec 2016)	200
					266

Galoko Hambon. Gr Gr Gr Hittoro (10 200 2010)

~,

7.1.) Proposed List of Routes

7.1.1.) Minibus taxi-type service

7.1.1.1. SOSHANGUVE RIETGAT MAIN TAXI RANK (Origin), polokwane pick 'n pay taxi rank (Pietersburg) (Destination) -GPTSH(SOLLDTA)3525.A1.INP(10010K520AJX10119561)FROM RIETGAT TAXI RANK LOAD, TURN LEFT INTO BUITEKANT STREET, TURN RIGHT INTO MASHMAID STREET, PROCEED STRAIGHT AND TURN LEFT INTO OUTLINE ROAD, PROCEED AND TURN RIGHT INTO LUCAS MANGOPE ROAD, PROCEED STRAIGHT UNTIL HAMMANSKRAAL, PROCEED STRAIGHT ON LUCAS MANGOPE TURN RIGHT INTO TEMBA SHOPPING COMPLEX AND TURN RIGHT AN DPROCEED STRAIGHT SND TURN LEFT INTO R101, PASS MOKOPONG, PROCEED STRAIGHT ON MOKOPANE ON THABO MBEKI ROAD, PROCEED STRAIGHT ON R101 UNTIL POLOKWANE TURN LEFT INTO BOK STREET PROCEED STRAIGHT AND TURN RIGHT INTO RISSIK STREET, TURN RIGHT INTO PAUL KRUGER STREET UNTIL POLOKWANE PICK'N PAY TAXI RANK DROP OFF AND LOAD AND RETURN BACK SAME ROUTE TO RIETGAT TAXI RANK.

7.1.1.2. RIET-GAT TAXI RANK (MABOPANE) (Origin), SOSHANGUVE BLOCK NN (Destination) -GPTSH(SOLLDTA)3512.A1(1001KJ10020200057152)ALTERNATIVE:A1 FROM SOSHANGUVE RIETGAT MAIN TAXI RANK, LOAD, PROCEED STRAIGHT INTO CARAVAN ROAD, OFFLOAD AND LOAD, TURN LEFT BETWEEN BLOCK BB AND DD, OFFLOAD AND LOAD, TURN RIGHT INTO BLOCK DD, OFFLOAD AND LOAD, PROCEED AND MAKE A U-TURN AT END OF ROAD CIRCLE, DROP OFF AND LOAD,

RETURN

FROM BLOCK DD END OF ROAD CIRCLE, PROCEED AND TURN RIGHT BETWEEN BLOCK DD AND BB, OFFLOAD AND LOAD, PROCEED AND TURN LEFT INTO MASHAMAITE GARAGE ROAD, OFFLOAD AND LOAD, PROCEED AND TURN LEFT INTO BUITERKANT STREET, PROCEED AND TURN RIGHT INTO RIETGAT MAIN TAXI RANK, OFFLOAD AND LOAD.

- 7.1.1.3. SOSHANGUVE RIETGAT MAIN TAXI RANK (Origin), polokwane pick `n pay taxi rank (Pietersburg) (Destination) -GPTSH(SOLLDTA)3525.A2.INP(1001OK520AJX10119562)FROM RIETGAT TAXI RANK LOAD, TURN LEFT INTO BUITEKANT STREET, TURN LEFT INTO COMMISIONER STREET, TURN LEFT INTI MOPANE STREET TUTN LEFT INTO ROOIVAAL ROAD, TURN LEFT INTO BUILT ROAD, TURN LEFT INTO LESHOF ROAD, TURN LEFT INTO WARMBATH ROAD TURN LEFT INTO MARRY HILL ROAD, TURN LEFT INTO N1 NORTH, PROCEED STRAIGHT INTO POLOKWANE PICK'N PAY TAXI RANK AND RETURN BACK SAME ROUTE TO RIETGAT TAXI RANK.
- 7.1.1.4. SOSHANGUVE RIETGAT MAIN TAXI RANK (Origin), polokwane pick 'n pay taxi rank (Pietersburg) (Destination) -GPTSH(SOLLDTA)3525.INP(10010K520AJX10119560)FROM RIETGAT TAXI RANK LOAD, TURN LEFT INTO BUITEKANT STREET, TURN RIGHT INTO MASHMAID STREET, PROCEED STRAIGHT AND TURN LEFT INTO OUTLINE ROAD, PROCEED AND TURN RIGHT INTO LUCAS MANGOPE ROAD, PROCEED STRAIGHT UNTIL HAMMANSKRAAL AND TURN RIGHT INTO SAPS COLLEGE ROAD AND TURN RIGHT INTO R101, TURN LEFT INTO SECOND ROBOTS, PROCEED STRAIGHT AND TURN LEFT INTO NI NORTH, PROCEED STRAIGHT AND PASS MANZOLE, MANTSOLE, OFF RAMP INTO MOKGOPONG, ON R101, PROCEED STRAIGHT ON MOKOPANE ON THABO MBEKI ROAD, PROCEED STRAIGHT INTO RISSIK STREET,TURN RIGHT INTO PAUL KRUGER STREET UNTIL POLOKWANE PICK'N PAY TAXI RANK DROP OFF AND LOAD AND RETURN BACK SAME ROUTE TO RIETGAT TAXI RANK.
- 7.1.1.5. SOSHANGUVE RIETGAT MAIN TAXI RANK (Origin), Giyani Taxi Rank (Destination) -GPTSH(SOLLDTA)3526.INP(1001OK520AJX10119563)FROM RIETGAT TAXI RANK LOAD, TURN TURN LEFT INTO BUITEKANT STREET, TURN RIGHT INTO MASHMAID STREET, PROCEED STRAIGHT AND TURN LEFT INTO OUTLINE ROAD, PROCEED AND TURN RIGHT INTO LUCAS MANGOPE ROAD, PROCEED STRAIGHT UNTIL HAMMANSKRAAL AND TURN RIGHT INTO SAPS COLLEGE ROAD AND TURN RIGHT INTO R101, TURN LEFT INTO SECOND ROBOTS, PROCEED STRAIGHT AND TURN LEFT INTO N1 NORTH, PROCEED STRAIGHT AND PASS MANZOLE, MANTSOLE, OFF RAMP INTO MOKGOPONG, ON R101, PROCEED STRAIGHT ON MOKOPANE ON THABO MBEKI ROAD,PROCEED STRAIGHT ON R101 UNTIL POLOKWANE, PROCEED STRIGHT IN GROBLER STREET, TURN LEFT INTO MOEKETSI ROAD, PROCEED STRIGHT INTO MAPALOLE AND PROCEED STRIGHT INTO MAPAPATI VILLAGE, TURN RIGHT INTO GIYANE TAXI RANK LOFF LOAD AND LOAD AND RETURN BACK SAME ROUTE TO RIETGAT TAXI RANK.
- 7.1.1.6. SOSHANGUVE RIETGAT MAIN TAXI RANK (Origin), Kwamhlanga NU (Kwamahlanga) (Destination) -GPTSH(SOLLDTA)3527(10010K8201D510119564)3527 FROM RIETGAT TAXI RANK LOAD TURN RIGHT INTO BUITEKANT STREET TURN LEFT INTO COMMISIONER TURNLEFT INTO MOPANE ROAD, TURN RIGHT INTO M35 SOUTPAN ROAD, TRUN LEFT INTO ROOIVAAL ROAD, TURN LEFT INTI WARMBATH ROAD, TURN LEFT INTO VAALMASDAL ROAD AND PASS VAALMANSDAL MILITARY BASE, PROCEED STRAIGHT AND TURN RIGHT INTO 573 ROAD MOLOTO ROAD, PROCEED STRAIGHT AND PASS MOLOTO PROCEED AND TURN INTO KWAMHLANGA TAXI RANK FROP OFF AND LOAD AND RETURN BACK SAME ROUTE TO RIETGAT TAXI RANK.

7.1.1.7. RIET-GAT TAXI RANK (MABOPANE) (Origin), SOSHANGUVE BLOCK K, L AND M ENDING AT CIRCUIT OFFICE (Destination) - GPTSH(SOLLDTA)3501.A3(1001KJ10020X00056672)ALTERNATIVE:3 FROM RIETGAT MAIN TAXI RANK, LOAD, TURN RIGHT INTO BUITERKANT STREET, PROCEED AND TURN RIGHT INTO BLOCK K, DROP OFF AND LOAD, PROCEED STRAIGHT INTO BLOCK M, DROP OFF AND LOAD, PROCEED UNTIL SOSHANGUVE TSHWANE UNIVERSITY OF TECHNOLOGY, DROP OFF AND LOAD, TURN RIGHT INTO T.U.T ROAD, PROCEED UNTIL CIRCUIT OFFICE, DROP OFF AND LOAD.

RETURN:

FROM CIRUIT OFFICE, LOAD, PROCEED STRAIGHT UNTIL T.U.T MAIN GATE, DROP OFF AND LOAD, PROCEED AND TURN RIGHT INTO PHILLIP ROAD, TURN RIGHT INTO BLOCK V V, PROCEED WITHIN BLOCK V V, TURN RIGHT INTO PHILLIP ROAD, PROCEED UNTIL TRANSFER ROAD, DROP OFF AND LOAD, PROCEED STRAIGHT AND RETURN BACK TO RIERGAT MAIN TAXI RANK.

7.1.1.8. RIET-GAT TAXI RANK (MABOPANE) (Origin), SOSHANGUVE BLOCK K, L AND M ENDING AT CIRCUIT OFFICE (Destination) - GPTSH(SOLLDTA)3501.A4(1001KJ10020X00056674)ALTERNATIVE:A4 FROM RIETGAT MAIN TAXI RANK, LOAD, TURN RIGHT INTO BUITERKANT STREET, PROCEED AND TURN RIGHT UNTIL BLOCK K (POWER STATION) PROCEED WITHIN BLOCK K, PROCEED AND PASS MASHIGO FUNERAL UNDERTAKER, PROCEED TURN RIGHT AT KALALA SHOPPING CENTRE (HILTOP), PROCEED STRAIGHT UNTIL T.JUNCTION AND TURN LEFT INTO T.U.T ROAD, TURN RIGHT AND PROCEED TOWARDS T.U.T MAIN GATE, PROCEED AND TURN LEFT INTO PHILLIP ROAD, DROP OFF AND LOAD, TURN RIGHT INTO BLOCK V V, PROCEED WITHIN BLOCK V V, TURN RIGHT INTO PHILLIP ROAD, PROCEED UNTIL TRANSFER ROAD, DROP OFF AND LOAD,

PROCEED STRAIGHT AND RETURN BACK TO RIERGAT MAIN TAXI RANK.

7.1.1.9. RIET-GAT TAXI RANK (MABOPANE) (Origin), WONDERBOOM STATION MAIN TAXI RANK (Destination) -GPTSH(SOLLDTA)3524(1001KJ1001U300056747)FROM RIETGAT MAIN TAXI RANK, LOAD, TURN RIGHT INTO BUITERKANT STREET, TURN LEFT INTO COMMISIONER STREET, OFF- RAMP INTO R566 (ROSSLYN ROAD), TURN RIGHT INTO WILLEM KRUYWAGEL ROAD, DROP OFF AND LOAD, PROCEED AND TURN LEFT INTO DAAN DEWAT NEL ROAD, OFFLOAD AND LOAD, PROCEED AND TURN LEFT INTO GERRIET MARITZ STREET, OFFLOAD AND LOAD, PROCEED AND TO OK SHOPPING COMPLEX, OFFLOAD AND LOAD, PROCEED INTO GERITZ MARITZ STREET, OFFLOAD AND LOAD, TURN RIGHT INTO KOOS DELAREY STREET, OFFLAOD AND LOAD, TURN LEFT INTO RACHEL- DE BEER STREET, DROP OFF AND LOAD, PROCEED UNTIL WONDERBOOOM STATION MAIN TAXI RANK, DROP OFF AND LOAD.

RETURN:

FROM WONERBOOM MAIN TAXI RANK, LOAD, TURN RIGHT INTO RACHEL DE-BEER STREET, TURN LEFT INTO KOOS DELAREY ROAD, PROCEED AND TURN RIGHT INTO DAAN DE-WET NEL SREET, TURN LEFT INTO WILLEM KRYWAGEL ROAD, TURN RIGHT AND JOIN R566, PROCEED AND ON RAMP LEFT ONTO R80, PROCED INTO COMMISSIONER STREET, OFFLOAD, TURN RIGHT INTO BUITERKANT STREET, OFFLOAD, PROCEED AND TURN LEFT INTO RIETGAT MAIN TAXI RANK, OFFLOAD AND LAOD,

7.1.1.1 RIET-GAT TAXI RANK (MABOPANE) (Origin), PRETORIA BLOED STREET RETAIL PARK MAIN TAXI RANK (Destination) - GPTSH(SOLLDTA)3505(1001KJ1001MX00056687)FROM RIETGAT MAIN TAXI RANK, LOAD, TURN RIGHT INTO BUITERKANT STREET, PROCEED AND TURN LEFT INTO COMMISIONER STREET, PROCEED STRAIGHT INTO R80, PROCEED STRAIGHT AND TURN RIGHT INTO DF MALAN ROAD, TURN LEFT INTO BOOM STREET, OFFLOAD, TURN RIGH INTO SCHURBAT STREET, DROP OFF ONLY, TURN LEFT INTO VERMEULEN STREET, DROP OFF, TURN LEFT INTO VAN DER- WALT STREET, DROP OFF ONLY, TURN RIGHT INTO BOOM STREET, DROP OFF, TURN RIGHT INTO PRINSLO STREET, TURN RIGHT INTO BLOED STREET, PROCEED AND TURN RIGHT INTO BLOED STREET RETAIL PARK MAIN TAXI RANK. DROP OFF AND LOAD.

RETURN :

FROM BLOED MAIN TAXI RANK, LOAD, TURN RIGHT INTO BLOED STREET, TURN RIGHT INTO DF MALAN ROAD, TURN LEFT INTO R80, PROCEED STRAIGHT INTO COMMISSIONER STREET, PROCEED AND TURN RIGHT INTO BUITERKANT STREET, PROCEED AND TURN LEFT IINTO RIETGAT MAIN TAXI RANK. DROP OFF.

7.1.1.1 RIET-GAT TAXI RANK (MABOPANE) (Origin), PRETORIA BLOED STREET RETAIL PARK MAIN TAXI RANK (Destination) - GPTSH(SOLLDTA)3505.A1(1001KJ1001MX00056690)A1 ALTERNATIVE:A1 FROM RIETGAT MAIN TAXI RANK, LOAD, TURN RIGHT INTO BUITERKANT STREET, PROCEED AND TURN LEFT INTO COMMISIONER STREET, PROCEED STRAIGHT INTO R80, PROCEED STRAIGHT AND TURN RIGHT INTO DF MALAN ROAD, TURN LEFT INTO BOOM STREET, OFFLOAD, TURN RIGHT INTO SCHUBARD STREET, OFFLOAD, TURN LEFT INTO VERMEULEN STREET, OFFLOAD, TURN LEFT INTO DU TOIT STREET, OFFLOAD, PROCEED AND TURN LEFT INTO BLOED STREET, OFFLOAD, PROCEED AND TURN RIGHT INTO BLOED STREET RETAIL PARK MAIN TAXI RANK, DROP OFF AND LOAD.

RETURN :

FROM BLOED MAIN TAXI RANK, LOAD, TURN RIGHT INTO BLOED STREET, TURN RIGHT INTO DF MALAN ROAD, TURN LEFT INTO R80, PROCEED STRAIGHT INTO COMMISSIONER STREET, PROCEED AND TURN RIGHT INTO BUITERKANT STREET, PROCEED AND TURN LEFT IINTO RIETGAT MAIN TAXI RANK. DROP OFF.

7.1.1.1 RIET-GAT TAXI RANK (MABOPANE) (Origin), ROSSLYN MAIN TAXI RANK (Destination) -

GPTSH(SOLLDTA)3502(1001KJ1001Q600056680)NO INFORMATION ON ARTA FORM FROM REITGAT MAIN TAXI RANK, LOAD, TURN RIGHT INTO BUITERKANT STREET, PROCEED AND PASS COMMISIONER STREET, TURN RIGHT INTO RUTH FIRST STREET, TURN LEFT INTO M17, TURN LEFT INTO M20 (HEBRON ROAD), PROCEED AND TURN RIGHT INTO M20 (ROSSLYN ROAD), TURN RIGHT INTO KITSHOFF STREET, DROP OFF ONLY, TURN LEFT INTO PIET RAUTERNBACH STREET, DROP OFF ONLY, TURN LEFT INTO R566, DROP OFF, TURN RIGHT INTO HARDIE MULLER STREET, DROP OFF, PROCEED AND TURN RIGHT INTO FRANCE DU TOIT STREET, DROP OFF, PROCEED UNTIL BMW FACTORY, DROP OFF, TURN RIGHT INTO COR DELFOS STREET, DROP OFF, TURN RIGHT INTO HENDRIC VAN ECK STREET, DROP OFF, PROCEED AND TURN RIGHT INTO ERNEST OPPENHEIMER STREET, DROP OFF, PROCEED AND TURN RIGHT INTO HENDRIC VAN ECK STREET, INTO HILIUM STREET, DROP OFF, PROCEED AND TURN RIGHT INTO M20 (ROSSLYN ROAD), PROCEED AND TURN RIGHT INTO PIET PRETORIUS STREET, PROCEED AND TURN RIGHT INTO M20 ROSSLYN MAIN TAXI RANK, DROP OFF AND LOAD. RETURN

FROM ROSSLYN MAIN TAXI RANK, TURN LEFT INTO PIET PRETORIUS STREET, TURN LEFT INTO M20 ROSSLYN ROAD, PROCEED AND TURN LEFT M20 (HEBRON ROAD), TURN RIGHT INTO M17, PROCEED AND TURN RIGHT INTO RUTH FIRST ROAD, TURN LEFT INTO BUITEKANT STREET, PROCEED STRAIGHT TO RIETGAT MAIN TAXI RANK DROP OFF AND LOAD.

7.1.1.1 RIET-GAT TAXI RANK (MABOPANE) (Origin), SOSHANGUVE EXTENTION 10, 12 AND 13 (Destination) -GPTSH(SOLLDTA)3523.A1(1001KJ10021C00056744)ALTERNATIVE: FROM RIETGAT MAIN TAXI RANK, LOAD, TURN RIGHT INTO BUITERKANT STREET, TURN RIGHT INTO RUTH FIRST STREET, OFFLOAD AND LOAD, TURN LEFT INTO M17, OFFLOAD AND LOAD, PROCEED STRAIGHT BETWEEN BLOCK TT AND EXTENTION 1, OFFLOAD AND LOAD, PROCEED AND TURN LEFT IKNTO HEBRON ROAD, OFFLOAD AND LOAD, TURN LEFT INTO EXTENTION 13 AND 12, DROP OFF AND LOAD, PROCEED AND TURN LEFT INTO EXTENTION 10, DROP OFF AND LOAD, PROCEED AND TURN RIGHT INTO KGETHEGO DAY CARE CENTRE ROAD, OFFLOAD AND LOAD, PROCEED TO AYANDA DAY CARE CENTRE, OFFLOAD AND LOAD, RETURN BACK USING THE SAME ROUTE.

7.1.1.1 RIET-GAT TAXI RANK (MABOPANE) (Origin), SOSHANGUVE EXTENTION 1 (Destination) -GPTSH(SOLLDTA)3523.A2(1001KJ10021D00056745)ALTERNATIVE: FROM RIETGAT MAIN TAXI RANK, LOAD, TURN RIGHT INTO BUITERKANT STREET, TURN RIGHT INTO RUTH FIRST ROAD, TURN LEFT INTO M17, TURN RIGHT AT FOURWAY STOP, PROCEED AND ENTER EXTENTION 1, DROP OFF AND LOAD, RETURN:
FROM SOSHANGUVE EXTENSION 1, LOAD, PROCEED STRAIGHT INTO HEBRON ROAD, OFFLOAD AND LOAD, PROCEED AND TURN LEFT INTO M17, PROCEED AND TURN RIGHT INTO RUTH FIRST ROAD, PROCEED AND TURN LEFT INTO BUITEKANT STREET, PROCEED AND TURN LEFT INTO RIETGAT MAIN TAXI RANK,

7.1.1.1 RIET-GAT TAXI RANK (MABOPANE) (Origin), WONDERPARK SHOPPING COMPLEX TAXI RANK (Destination) -GPTSH(SOLLDTA)3504(1001KJ1001UM00056697)FROM RIETGAT MAIN TAXI RANK, LOAD, TURN RIGHT INTO BUITEKANT STREET, PROCEED AND PASS COMMISIONER STREET, TURN RIGHT INTO RUTH FIRST STREET, TURN LEFT INTO M17, TURN LEFT INTO M20 (HEBRON ROAD), PROCEED AND TURN RIGHT INTO M20 (ROSSLYN ROAD), TURN RIGHT INTO PIET PRETORIUS STREET, PROCEED AND TURN LEFT INTO DE-WAAL STREET, TURN RIGHT INTO DOREEN LAAN STREEET, TURN LEFT INTO FIRST AVENUE, TURN RIGHT INTO REGINALD LAAN STREET, TURN LEFT INTO DALE LAAN, DROP OFF AND LOAD, PROCEED TO AKASIA MUNICIPALITY OFFICES, OFFLOAD AND LOAD, TURN RIGHT INTO HENDRICK STREET, TURN LEFT INTO WONDERPARK SHOPPING COMPLEX, OFFLOAD AND LOAD.

RETURN BACK USING THE SAME ROUTE.

7.1.1.1 RIET-GAT TAXI RANK (MABOPANE) (Origin), PRETORIA BLOED STREET RETAIL PARK MAIN TAXI RANK (Destination) - GPTSH(SOLLDTA)3505.A4(1001KJ1001MX00056702)ALTERNATIVE:A4 FROM RIETGAT MAIN TAXI RANK, LOAD, TURN RIGHT INTO BUITERKANT STREET, PROCEED AND TURN LEFT INTO COMMISIONER STREET, PROCEED STRAIGHT INTO R80, PROCEED AND TURN RIGHT INTO DF MALAN ROAD, TURN LEFT INTO BOOM STREET, OFFLOAD, PROCEED AND TURN RIGHT INTO PAUL KRUGER, OFFOAD, TURNLEFT INTO VERMEULIN STREET, OFFLOAD, TURN LEFT INTO VANDER WALT STREET, OFFLOAD, TURN RIGHT INTO BOOM STREET, OFFLOAD, TURN RIGHT INTO PRINSLO STREET, PROCEED AND TURN RIGHT INTO BLOED STREET RATEIL PARK MAIN TAXI RANK.

RETURN :

FROM BLOED MAIN TAXI RANK, LOAD, TURN RIGHT INTO BLOED STREET, TURN RIGHT INTO DF MALAN ROAD,

TURN LEFT INTO R80, PROCEED STRAIGHT INTO COMMISSIONER STREET, PROCEED AND TURN RIGHT INTO BUITERKANT STREET, PROCEED AND TURN LEFT IINTO RIETGAT MAIN TAXI RANK. DROP OFF.

7.1.1.1 SOSHANGUVE RIETGAT MAIN TAXI RANK (Origin), SOSHANGUVE BLOCK F, G AND H. (TRANSFER) (Destination) -GPTSH(SOLLDTA)3501(1001OK10020W00056661)FROM RIETGAT MAIN TAXI RANK, LOAD, TURN RIGHT INTO BUITEKANT STREET, TURN LEFT INTO F WEST ROUTE, PROCEED STRAIGHT, TURN LEFT INTO OLD OFFICE ROAD, AT 3 WAY STOP TURN LEFT INTO TOTAL GARAGE ROAD BLOCK F, PROCEED STRAIGHT BETWEEN BLOCK F AND H, PROCEED STRAIGHT PASS FALALA UNTIL ENGEN GARAGE, BLOCK CC. RETURN BACK LOADING AND OFFLOADING, TURN LEFT INTO VILAKAZI ROAD, PROCEED STRAIGHT AND TURN RIGHT INTO COLLEGE ROAD PROCEED STRAIGHT UNTIL TRANSFER, DROP OFF AND LOAD ALONG THE ROUTE.

RETURN BACK THE SAME ROUTE TO RIETGAT MAIN TAXI RANK.

7.1.1.1 SOSHANGUVE RIETGAT MAIN TAXI RANK (Origin), SOSHANGUVE BLOCK F, G AND H. (TRANSFER) (Destination) - GPTSH(SOLLDTA)3501.A1(1001OK10020W00056663)ALTERNATIVE :A1

FROM RIETGAT MAIN TAXI RANK, LOAD, PROCEED STRAIGHT INTO CARAVAN ROAD, TURN RIGHT INTO BLOCK AA, DROP OFF AND LOAD, PROCEED INTO NYATHIKAZI ROAD. DROP OFF AND LOAD, PROCEED AND TURN LEFT INTO BUITEKANT STREET, DROP OFF AND LOAD, TURN LEFT INTO F WEST ROAD, DROP OFF AND LOAD, PROCEED STRAIGHT AND TURN LEFT INTO OLD OFFICE ROAD, AT 3 WAY STOP TURN LEFT INTO TOTAL GARAGE ROAD BLOCK F, PROCEED STRAIGHT BETWEEN BLOCK F AND H, PROCEED STRAIGHT PASS FALALA UNTIL ENGEN GARAGE, BLOCK CC. RETURN BACK LOADING AND OFFLOADING, TURN LEFT INTO VILAKAZI ROAD, PROCEED STRAIGHT AND TURN RIGHT INTO COLLEGE ROAD PROCEED STRAIGHT UNTIL TRANSFER, DROP OFF AND LOAD ALONG THE ROUTE.

7.1.1.1 RIET-GAT TAXI RANK (MABOPANE) (Origin), PRETORIA BLOED STREET RETAIL PARK MAIN TAXI RANK (Destination) - GPTSH(SOLLDTA)3505.A5(1001KJ1001MX00056709)ALTERNATIVE :A5 FROM RIETGAT MAIN TAXI RANK, LOAD, TURN RIGHT INTO BUITERKANT STREET, PROCEED AND TURN LEFT INTO COMMISIONER STREET, PROCEED STRAIGHT INTO R80, PROCEED AND OFF-RAMP LEFT INTO BREMMER STREET, OFFLOAD, PROCEED AND TURN LEFT INTO MOOT STREET, OFFLOAD, TURN RIGHT INTO DF MALAN ROAD, OFFLOAD, PROCEED AND TURN LEFT INTO BOOM STREET, OFFLOAD, PROCEED AND TURN RIGHT INTO PRINSLO STREET, OFFLOAD, TURN RIGHT INTO BLOED STREET, PROCEED AND TURN RIGHT INTO BLOED STREET MAIN TAXI RANK.

RETURN :

FROM BLOED MAIN TAXI RANK, LOAD, TURN RIGHT INTO BLOED STREET, TURN RIGHT INTO DF MALAN ROAD, TURN LEFT INTO R80, PROCEED STRAIGHT INTO COMMISSIONER STREET, PROCEED AND TURN RIGHT INTO BUITERKANT STREET, PROCEED AND TURN LEFT IINTO RIETGAT MAIN TAXI RANK. DROP OFF.

7.1.1.2 RIET-GAT TAXI RANK (MABOPANE) (Origin), SOSHANGUVE BLOCK HH (Destination) -GPTSH(SOLLDTA)3510(1001KJ10021100056710)FROM RIETGAT MAIN TAXI RANK, LOAD, TURN LEFT INTO BUITEKANT STREET, PROCEED TO BLOCK IA TO FF, DROP OFF AND LOAD, PROCEED TO BLOCK LL AND GG, OFFLOAD AND LOAD, PROCEED TO BLOCK JJ AND HH, DROP OFF AND LOAD, TURN RIGHT INTO BLOCK HH, DROP OFF AND LOAD,

RETURN:

FROM SOSHANGUVE BLOCK HH, LOAD, PROCEED AND TURN LEFT INTO LERATO BOTTLE STORE ROAD, OFFLOAD AND LOAD, TURN LEFT INTO BUITEKANT STREET, LOAD AND OFFLOAD, PROCEED AND TURN RIGHT INTO RIETGAT MAIN TAXI RANK.

7.1.1.2 RIET-GAT TAXI RANK (MABOPANE) (Origin), AKASIA STATION MAIN TAXI RANK (Destination) -GPTSH(SOLLDTA)3503(1001KJ10020Y00056685)FROM RIETGAT MAIN TAXI RANK, LOAD, TURN RIGHT INTO BUITEKANT STREET, PROCEED AND PASS COMMISIONER STREET, TURN RIGHT INTO RUTH FIRST STREET, TURN LEFT INTO M17, TURN LEFT INTO M20 (HEBRON ROAD), PROCEED AND TURN RIGHT INTO M20 (ROSSLYN ROAD), TURN RIGHT INTO PIET PRETORIUS STREET, PROCEED AND TURN LEFT INTO DE-WAAL STREET, TURN RIGHT INTO DOREEN LAAN STREEET, PROCEED AND TURN LEFT INTO FRED OTTO STREET, PROCEED AND ENTER AKASIA STATION MAIN TAXI RANK, DROP OFF AND LOAD.

RETURN USING SAME ROUTE

7.1.1.2 SOSHANGUVE RIETGAT MAIN TAXI RANK (Origin), SOSHANGUVE BLOCK F, G AND H. (TRANSFER) (Destination) -GPTSH(SOLLDTA)3501.A2(1001OK10020W00056711)ALTERNATIVE :

FROM REITGAT MAIN TAXI RANK, LOAD, TURN RIGHT INTO BUITEKANT STREET, TURN LEFT AT GARDEN CENTRE, PROCEED STRAIGHT AND TURN LEFT INTO TOTAL GARAGE ROAD, PROCEED AND TURN RIGHT INTO HALALA ROAD, TURN RIGHT INTO COLLEGE ROAD. PROCEED STRAIGHT UNTIL TRANSFER, DROP OFF AND LOAD ALONG THE ROUTE.

RETURN BACK THE SAME ROUTE TO RIETGAT MAIN TAXI RANK.

7.1.1.2 RIET-GAT TAXI RANK (MABOPANE) (Origin), PRETORIA BLOED STREET RETAIL PARK MAIN TAXI RANK (Destination) - GPTSH(SOLLDTA)3505.A2(1001KJ1001MX00056712)ALTERNATIVE: FROM RIETGAT MAIN TAXI RANK, LOAD, TURN RIGHT INTO BUITERKANT STREET, PROCEED AND TURN LEFT INTO COMMISIONER STREET, PROCEED STRAIGHT INTO R80, PROCEED STRAIGHT AND TURN RIGHT INTO DF MALAN, TURN LEFT INTO BOOM STREET, DROP OFF, TURN RIGH INTO SCHURBAT STREET, DROP OFF ONLY, TURN LEFT INTO VERMEULEN STREET, DROP OFF, PROCEED STRAIGHT AND TURN LEFT INTO BEATRIX STREET, DROP OFF, TURN RIGHT INTO DR SAVAGE ROAD, DROP OFF, PROCEED AND TURN RIGHT INTO BLOED STREET, DROP OFF, PROCEED AND TURN RIGHT INTO BLOED STREET MAIN TAXI RANK, DROP OFF AND LOAD.

RETURN :

FROM BLOED MAIN TAXI RANK, LOAD, TURN RIGHT INTO BLOED STREET, TURN RIGHT INTO DF MALAN ROAD, TURN LEFT INTO R80, PROCEED STRAIGHT INTO COMMISSIONER STREET, PROCEED AND TURN RIGHT INTO BUITERKANT STREET, PROCEED AND TURN LEFT IINTO RIETGAT MAIN TAXI RANK. DROP OFF.

7.1.1.2 RIET-GAT TAXI RANK (MABOPANE) (Origin), PRETORIA BLOED STREET RETAIL PARK MAIN TAXI RANK (Destination) - GPTSH(SOLLDTA)3505.A3(1001KJ1001MX00056713)ALTERNATIVE : FROM RIETGAT MAIN TAXI RANK, LOAD, TURN RIGHT INTO BUITERKANT STREET, PROCEED AND TURN LEFT INTO COMMISIONER STREET, PROCEED UNTIL R80, PROCEED STRAIGHT AND TURN RIGHT INTO DF MALAN ROAD, TURN LEFT INTO BOOM STREET, OFFLOAD, TURN RIGHT INTO SCHURBAT STREET, DROP OFF ONLY, TURN LEFT INTO VERMEULEN STREET, OFFLOAD, PROCEED AND TURN LEFT INTO BEATRIX STREET, OFFLOAD, PROCEED AND TURN LEFT INTO PROES STREET, OFFLOAD, TURN RIGHT INTO DU TOIT STREET, OFFLOAD, PROCEED STRAIGHT AND JOIN BLOED STREET, TURN RIGHT INTO BLOED STREET MAIN TAXI RANK. DROP OFF AND LOAD.

RETURN :

FROM BLOED MAIN TAXI RANK, LOAD, TURN RIGHT INTO BLOED STREET, TURN RIGHT INTO DF MALAN ROAD, TURN LEFT INTO R80, PROCEED STRAIGHT INTO COMMISSIONER STREET, PROCEED AND TURN RIGHT INTO BUITERKANT STREET, PROCEED AND TURN LEFT IINTO RIETGAT MAIN TAXI RANK. DROP OFF.

7.1.1.2 RIET-GAT TAXI RANK (MABOPANE) (Origin), PRETORIA BELLE OMBRE MAIN TAXI RANK (Destination) -GPTSH(SOLLDTA)3506(1001KJ1001R800056714)FROM RIETGAT MAIN TAXI RANK, LOAD, TURN RIGHT INTO BUITERKANT STREET, PROCEED AND TURN LEFT INTO COMMISIONER STREET, PROCEED STRAIGHT INTO R80, OFF RAMP AND TURN LEFT INTO BREMMER STREET, OFFLOAD, PROCEED AND TURN LEFT INTO MOOT STREET, OFFLOAD, TURN RIGHT INTO DF MALAN ROAD, OFFLOAD, PROCEED AND TURN LEFT INTO BOOM STREET, OFFLOAD, PROCEED AND TURN LEFT INTO PORTGITER STREET, OFFLOAD, PROCEED AND TURN RIGHT INTO BELLE OMBRE PLAZA MAIN TAXI RANK, DROP OFF AND LOAD.

RETURN :

FROM BELLE OMBRE PLAZA MAIN TAXI RANK, LOAD, PROCEED STRAIGHT INTO SCHUBARD STREET, TURN RIGHT INTO BLOED STREET, PROCEED AND TURN RIGHT INTO DF MALAN ROAD, PROCEED AND TURN LEFT INTO R80, PROCEED STRAIGHT INTO COMMISSIONER STREET, OFFLOAD, PROCEED AND TURN RIGHT INTO BUITERKANT STREET, OFFLOAD, PROCEED AND TURN LEFT INTO RIETGAT MAIN TAXI RANK.

7.1.1.2 RIET-GAT TAXI RANK (MABOPANE) (Origin), BELLE OMBRE STATION MAIN TAXI RANK (Destination) -GPTSH(SOLLDTA)3506.A1(1001KJ1001RA00056715)ALTERNATIVE: FROM RIETGAT MAIN TAXI RANK, LOAD, TURN RIGHT INTO BUITERKANT STREET, PROCEED AND TURN LEFT INTO COMMISIONER STREET, PROCEED STAIGHT INTO R80, OFF RAMP AND TURN LEFT INTO BREMMER STREET, OFFLOAD, PROCEED AND TURN LEFT INTO MOOT STREET, OFFLOAD, TURN RIGHT INTO DF MALAN ROAD, OFFLOAD, PROCEED AND TURN LEFT INTO BOOM STREET, OFFLOAD, PROCEED AND TURN LEFT INTO COWIE STREET, PROCEED AND TURN RIGHT INTO BELLE OMBRE STATION MAIN TAXI RANK, DROP OFF AND LOAD.

RETURN:

FROM BELLE OMBRE MAIN TAXI RANK, LOAD, TURN LEFT INTO COWIE STREET, TURN RIGHT INTO BLOED STREET, PROCEED AND TURN RIGHT INTO DF MALAN ROAD, TURN LEFT INTO MABOPANE HIGH-WAY (R80), PROCEED STAIGHT INTO COMMISIONER STREET, OFFLOAD, PROCEED AND TURN RIGHT INTO BUITERKANT STREET, OFFLOAD, PROCEED AND TURN LEFT INTO RIETGAT MAIN TAXI RANK, DROP OFF AND LOAD.

7.1.1.2 RIET-GAT TAXI RANK (MABOPANE) (Origin), PRETORIA BLOED STREET RETAIL PARK MAIN TAXI RANK (Destination) - GPTSH(SOLLDTA)3507(1001KJ1001MX00056716)FROM RIETGAT MAIN TAXI RANK, LOAD, TURN RIGHT INTO BUITERKANT STREET, PROCEEED AND TURN LEFT INTO COMMISIONER STREET, PROCEED STRAIGHT INTO R80, TURN LEFT INTO MOPANE ROAD, TURN RIGHT INTO SOUTPAN ROAD (M35), OFFLOAD, PROCEEED TO ONDERSTERPOORT HOSPITAL, OFFLOAD, TURN LEFT INTO R566, PROCEED AND TURN RIGHT INTO M1 SOUTH, PROCEED TO PRETORIA ROAD, DROP OFF AND LOAD, PROCEED AND TURN RIGHT INTO PAUL KRUGER STREET, OFFLOAD AND LOAD, TURN LEFT INTO BOOM STREET, OFFLOAD, TURN RIGHT INTO PRINSLOO STREET, OFFLOAD, TURN RIGHT INTO BLOED STREET, PROCEED AND TURN RIGHT INTO BLOED STREET MAIN TAXI RANK, DROP OFF AND LOAD.

RETURN:

FROM BLOED STREET MAIN TAXI RANK, LOAD, TURN RIGHT INTO BLOED STREET, TURN RIGHT INTO PAUL KRUGER STREET, PROCEED STRAIGHT INTO MANSFIELD ROAD OR PAULKRUGER STREET, OFFLOAD, PROCEED AND STRAIGHT INTO DF MALAN ROAD, TURN LEFT INTO R566, TURN RIGHT INTO M35 (SOUTPAN ROAD), OFFLOAD, TURN LEFT INTO MOPANE ROAD, OFFLOAD, TURN RIGHT INTO COMMISIONER STREET, OFFLOAD, PROCEED AND TURN RIGHT INTO BUITERKANT STREET, OFFLOAD, PROCEED AND TURN LEFT INTO RIETGAT MAIN TAXI RANK.

7.1.1.2 RIET-GAT TAXI RANK (MABOPANE) (Origin), SOSHANGUVE EXTENSION 10 (Destination) -GPTSH(SOLLDTA)3523(1001KJ10021B00056742)FROM REITGAT MAIN TAXI RANK, LOAD, TURN RIGHT INTO BUITEKANT STREET, TURN RIGHT INTO RUTH FIRST ROAD, TURN LEFT INTO M17, TURN LEFT INTO BLOCK TT SHOPPING COMPLEX, PROCEED TO REFITLHILEPELE PRIMARY SCHOOL, OFFLOAD AND LOAD, TURN RIGHT INTO COLLEN TAVERN, OFFLOAD AND LOAD, TURN LEFT INTO MADIBA PRIMARY SCHOOL, OFFLOAD AND LOAD, PROCEED AND PASS DITAUNG SECTION NEXT TO ZCC CHURCH, TURN RIGHT INTO EXTENTION 3, OFFLOAD AND LOAD, PROCEED STRAIGHT UNTIL M20 CROSS ROAD, TURN RIGHT INTO KOPANONG RAILWAY STATION, DROP OFF AND LOAD, TURN RIGHT INTO SOSHANGUVE EXTENTION 4, DROP OFF AND LOAD, PROCEED TO PHOMOLONG STATION, OFFLOAD AND LOAD, TURN LEFT INTO M20, PROCEED UNTIL SOSHANGUVE EXTENTION 5, DROP OFF AND LOAD, TURN LEFT INTO SOSHANGUVE EXTENTION 9, DROP OFF AND LOAD, TURN RIGHT INTO EXTENTION 10, DROP OFF AND LOAD, PROCEED STRAIGHT AND PASS TUMISANG DAY CARE CENTRE, PROCEED TO BOIPELO DAY CARE CENTRE, DROP OFF AND LOAD, PROCEED TO KGETHEGO DAY CARE CENTRE, DROP OFF AND LOAD, PROCEED TO AYANDA PRIMARY SCHOOL, OFFLOAD AND LOAD, PROCEED TO NEW SOUTH AFRICA HARDWARE, OFFLOAD AND LOAD, TURN LEFT INTO SOSHANGUVE EXTENTION 2, OFFLOAD AND LOAD, PROCEED AND TURN RIGHT INTO ITUMELENG PRIMARY SCHOOL ROAD, DROP OFF AND LOAD, TURN LEFT INTO SEKHIKHUNI STREET, PROCEED STRAIGHT AND JOIN M17, DROP OFF AND LOAD,

RETURN BACK THE SAME ROUTE

7.1.1.2 RIET-GAT TAXI RANK (MABOPANE) (Origin), PRETORIA BLOED STREET RETAIL PARK MAIN TAXI RANK (Destination) - GPTSH(SOLLDTA)3507.A1(1001KJ1001MX00056717)ALTERNATIVE: FROM RIETGAT MAIN TAXI RANK, LOAD, TURN RIGHT INTO BUITERKANT STREET, PROCEEED, TURN LEFT INTO COMMISIONER STREET, PROCEED STRAIGHT INTO R80, TURN LEFT INTO MOPANE ROAD, TURN RIGHT INTO SOUTPAN ROAD (M35), OFFLOAD, PROCEED TO ONDERSTERPOORT HOSPITAL, OFFLOAD, TURN LEFT INTO R556, PROCEED AND TURN RIGHT INTO M1, PROCEED AND PASS PRETORIA ROAD, DROP OFF AND LOAD, PROCEED AND TURN RIGHT INTO PAUL KRUGER STREET, DROP OFF AND LOAD, PROCEED AND TURN LEFT INTO VERMEULIN STREET, OFFLOAD, TURN LEFT INTO VAN DER WALT STREET, OFFLOAD, TURN RIGHT INTO BOOM STREET, OFFLOAD, TURN RIGHT INTO PRINSLOO STREET, OFFLOAD, PROCEED AND TURN RIGHT INTO BLOED STREET RETAIL PARK MAIN TAXI RANK, DROP OFF AND LOAD.

RETURN:

FROM BLOED STREET MAIN TAXI RANK, LOAD, TURN RIGHT INTO BLOED STREET, TURN RIGHT INTO PAUL KRUGER STREET, PROCEED STRAIGHT INTO MANSFIELD ROAD OR PAUL KRUGER STREET, PROCEED STRAIGHT INTO DF MALAN ROAD, TURN LEFT INTO R566, TURN RIGHT INTO M35 SOUTPAN ROAD, OFFLOAD, TURN LEFT INTO MOPANE ROAD, OFFLOAD, TURN RIGHT INTO COMMISIONER STREET, OFFLOAD, PROCEED AND TURN RIGHT INTO BUITERKANT STREET OFFLOAD, PROCEED AND TURN LEFT INTO RIETGAT MAIN TAXI RANK.

ALTERNATIVE RETURN:

FROM BLOED STREET MAIN TAXI RANK, LOAD, TURN RIGHT INTO BLOED STREET, TURN RIGHT INTO PAUL KRUGER STREET, PROCEED STRAIGHT INTO MANSFIELD ROAD OR PAULKRUGER STREET, PROCEED STRAIGHT INTO DF MALAN ROAD, TURN LEFT INTO R566, PROCEED STRAIGHT AND TURN LEFT INTO R80, PROCEED STRAIGHT INTO COMMISINER STREET, OFFLOAD, TURN RIGHT INTO BUITERKANT STREET, OFFLOAD, PROCEED AND TURN LEFT INTO RIETGAT MAIN TAXI RANK.

7.1.1.3 RIET-GAT TAXI RANK (MABOPANE) (Origin), PRETORIA BLOED STREET RETAIL PARK MAIN TAXI RANK (Destination) - GPTSH(SOLLDTA)3507.A3(1001KJ1001MX00056719)ALTERNATIVE:

FROM RIETGAT MAIN TAXI RANK, LOAD, TURN RIGHT INTO BUITEKANT STREET, PROCEED AND TURN LEFT INTO RUTH FIRST ROAD, PROCEED TO BLOCK UU, WW, LKK, LOAD, PROCEED AND TURN LEFT INTO M20, LOAD, TURN RIGHT INTO BLOCK XX, LOAD, TURN RIGHT INTO THAPELO KHUNGWANA FUNERAL PARLOUR, LOAD, TURN RIGHT WITHIN BLOCK XX AND PROCEED TO WHITE HOUSE, LOAD, PROCEED TO BIG TIME CELL C, LOAD, TURN RIGHT INTO LETLAPENG PASSAGE, LOAD, TURN LEFT NEXT TO MASHIPISANE SHOP, LOAD, TURN RIGHT INTO UMPHOKO STREET, LAOD, TURN RIGHT INTO UMPHAFA STREET, LAOD, TURN RIGHT INTO UMPHOKO STREET, LAOD, TURN RIGHT INTO UMPHAFA STREET, LAOD, TURN AT PAULINE TACK SHOP, LOAD, TURN RIGHT INTO M20, TURN RIGHT INTO M20, TURN RIGHT INTO M20, TURN RIGHT INTO RETHUSASECHABA TUCK SHOP, LOAD, TURN LEFT INTO RAD, TURN RIGHT INTO BOOM STREET, OFFLOAD, TURN RIGHT INTO PRINSLOO STREET, OFFLOAD, TURN RIGHT INTO BLOED STREET, OFFLOAD, PROCEED AND TURN RIGHT INTO BLOED STREET MAIN TAXI RANK. OFFLOAD AND LOAD.

RETURN:

FROM BLOED STREET MAIN TAXI RANK, LOAD, TURN RIGHT INTO BLOED STREET, TURN RIGHT INTO DF MALAN ROAD, TURN LEFT INTO R80, PROCEED AND TURN LEFT INTO M20 (HEBRON ROAD), TURN LEFT INTO BLOCK XX, OFFLOAD, TURN RIGHT INTO THAPELO KHUNGWANA FUNERAL PARLOUR, OFFLOAD, TURN RIGHT AND PROCEED STRAIGHT TO WHITE HOUSE, OFFLOAD, PROCEED TO BIG TIME CELL C, OFFLOAD, TURN RIGHT AND TURN LEFT INTO LETLAPENG, OFFLOAD, TURN LEFT NEXT TO MASHIPISANE SHOP, OFFLOAD, TURN RIGHT INTO UMPHOKO STREET, OFFLOAD, TURN RIGHT INTO UMPHAFA STREET, OFFLOAD, TURN LEFT AND RIGHT INTO RETHUSASECHABA TUCK SHOP, OFFLOAD, PROCEED TO THANDABANTU TUCK SHOP OFFLOAD, MAKE A U-TURN TURN AT PAULINE TACK SHOP, TURN LEFT INTO M20, PROCEED AND TURN RIGHT INTO BLCKS UU AND WW, PROCEED STRAIGHT INTO BUTEKANT STREET, PROCEED AND CROSS COMMISSIONER STREET, PROCEED AND TURN LEFT INTO RIETGAT MAIN TAXI RANK. OFFLOAD AND LOAD.

7.1.1.3 SOSHANGUVE RIETGAT MAIN TAXI RANK (Origin), SOSHANGUVE BLOCK NN (Destination) -GPTSH(SOLLDTA)3508(1001OK10020200056720)FROM SOSHANGUVE RIETGAT MAIN TAXI RANK, LOAD, TURN LEFT INTO BUITEKANT STREET, PROCEED AND TURN LEFT INTO MASHAMAITE ROAD, TURN RIGHT INTO BUS DEPOT ROAD, TURN LEFT INTO BLOCK NN, DROP OFF AND LOAD,

RETURN

FROM SOSHANGUVE BLOCK NN, LOAD, TURN RIGHT INTO LUCAS MANGOPE HIGH-WAY, DROP OFF AND LOAD, TURN RIGHT INTO BUITEKANT STREET, TURN RIGHT INTO SOSHANGUVE RIETGAT MAIN TAXI RANK.

7.1.1.3 SOSHANGUVE RIETGAT MAIN TAXI RANK (Origin), SOSHANGUVE APLA SECTION (Destination) -GPTSH(SOLLDTA)3509(10010K10021000056721)FROM RIETGAT MAIN TAXI RANK, LOAD, TURN LEFT INTO BUITEKANT STREET, PROCEED STRAIGHT TO BLOCK IA AND FF, DROP OFF AND LOAD, PROCEED TO BLOCK LL AND GG, DROP OFF AND LOAD, PROCEED TO BLOCK JJ AND HH, DROP OFF AND LOAD, TURN LEFT INTO BLOCK JJ, PROCEED STRAIGHT UNTIL SOSHANGUVE APLA SECTION, DROP OFF AND LOAD,

RETURN BACK USING THE SAME ROUTE

7.1.1.3 RIET-GAT TAXI RANK (MABOPANE) (Origin), SOSHANGUVE BLOCK F, G AND H. (TRANSFER) (Destination) -GPTSH(SOLLDTA)3511(1001KJ10020W00056722)3511 FROM REITGAT MAIN TAXI RANK, LOAD, TURN RIGHT INTO BUITERKANT STREET, DROP OFF AND LOAD, TURN LEFT INTO GARDEN CENTER ROAD, OFFLOAD AND LOAD, PROCEED BETWEEN BLOCK AA AND F, OFFLOAD AND LOAD, TURN LEFT INTO TOTAL GARAGE ROAD, OFFLOAD AND LOAD, TURN RIGHT INTO HALALA ROAD, DROP OFF AND LOAD, PROCEED AND TURN RIGHT INTO COLLEGE ROAD, PROCEED UNTIL TRANSFER, OFFLOAD AND LOAD.

RETURN BACK THE SAME ROUTE

7.1.1.3 RIET-GAT TAXI RANK (MABOPANE) (Origin), SOSHANGUVE BLOCK F, G AND H. (TRANSFER) (Destination) -GPTSH(SOLLDTA)3512(1001KJ10020W00056726)FROM SOSHANGUVE REITGAT MAIN TAXI RANK, LOAD, PROCEED STRAIGHT INTO CARAVAN ROAD, TURN LEFT INTO SOSHANGUVE BLOCK BB, PROCEED ACROSS FOURWAY STOP, PROCEED INTO BLOCK DD, OFFLOAD AND OFFLOAD, PROCEED AND MAKE A U-TURN AT CIRCLE, OFFLOAD AND LOAD.

RETURN USING SAME ROUTE:

3512.A1 ALTERNATIVE:A1

FROM SOSHANGUVE RIETGAT MAIN TAXI RANK, LOAD, PROCEED STRAIGHT INTO CARAVAN ROAD, OFFLOAD AND LOAD, TURN LEFT BETWEEN BLOCK BB AND DD, OFFLOAD AND LOAD, TURN RIGHT INTO BLOCK DD, OFFLOAD AND LOAD, PROCEED AND MAKE AU-TURN AT END OF ROAD CIRCLE, DROP OFF AND LOAD,

RETURN

FROM BLOCK DD END OF ROAD CIRCLE, PROCEED AND TURN RIGHT BETWEEN BLOCK DD AND BB, OFFLOAD AND LOAD, PROCEED AND TURN LEFT INTO MASHAMAITE GARAGE ROAD, OFFLOAD AND LOAD, PROCEED AND TURN LEFT INTO BUITERKANT STREET, PROCEED AND TURN RIGHT INTO RIETGAT MAIN TAXI RANK,

OFFLOAD AND LOAD.

7.1.1.3 RIET-GAT TAXI RANK (MABOPANE) (Origin), SOSHANGUVE BLOCK P AND Y (Destination) -GPTSH(SOLLDTA)3513(1001KJ10021200056728)FROM SOSHANGUVE RETGAT MAIN TAXI RANK, LOAD, TURN LEFT INTO BUITEKANT STREET, PROCEED AND TURN RIGHT IN TO MASHAMAITE GARAGE ROAD, OFFLOAD AND LOAD, PROCEED AND TURN RIGHT INTO BLOCK SS, OFFLOAD AND LOAD, PROCEED STRAIGHT AND TURN LEFT INTO BLOCK P, OFFLOAD AND LOAD, PROCEED STRAIGHT INTO BLOCK Y, DROP OFF AND LOAD, TURN LEFT WITHIN BLOCK Y, OFFLOAD AND LOAD,

RETURN

FROM SOSHANGUVE BLOCK Y, LOAD, PROCEED INTO BLOCK P, TURN LEFT INTO MASHAMAITE ROAD, OFFLOAD AND LOAD, TURN LEFT INTO BUITERKANT STREET, OFFLOAD AND LOAD, PROCEED AND TURN RIGHT INTO RIETGAT MAIN TAXI RANK, DROP OFF AND LOAD.

7.1.1.3 RIET-GAT TAXI RANK (MABOPANE) (Origin), SOSHANGUVE BLOCK MM (Destination) -GPTSH(SOLLDTA)3514(1001KJ10021300056729)FROM SOSHANGUVE RETGAT MAIN TAXI RANK, LOAD, TURN LEFT INTO BUITEKANT STREET, PROCEED AND TURN RIGHT IN TO MASHAMAITE GARAGE ROAD, OFFLOAD AND LOAD, PROCEED AND TURN RIGHT INTO BLOCK SS, OFFLOAD AND LOAD, PROCEED STRAIGHT AND TURN LEFT INTO BLOCK P, OFFLOAD AND LOAD, PROCEED STRAIGHT INTO BLOCK Y, DROP OFF AND LOAD, TURN LEFT WITHIN BLOCK Y, OFFLOAD AND LOAD, PROCEED STRAIGHT AND TURN LEFT AT INTERSECTION, TURN LEFT INTO BLOCK MM, DROP OFF AND LOAD WITHIN BLOCK MM.

RETURN USING SAME ROUTE (OFFLOAD AND LOAD ALL THE WAY)

- 7.1.1.3 RIET-GAT TAXI RANK (MABOPANE) (Origin), SOSHANGUVE BLOCK KK, R, S, X AND P (Destination) -GPTSH(SOLLDTA)3515(1001KJ10021400056731)FROM RIETGAT MAIN TAXI RANK, LOAD, PROCEED AND TURN LEFT INTO BUITEKANT STREET, TURN RIGHT INTO MASHAMAITE ROAD, PROCEED TO BLOCK KK, OFFLOAD AND LOAD, TURN LEFT INTO BLOCK KK, TURN LEFT INTO SOUTPAN ROAD, PROCEED AND TURN RIGHT BETWEEEN BLOCK S AND R, OFFLOAD AND LOAD, PROCEED AND TURN RIGHT BETWEEEN BLOCK R AND X, OFFLOAD AND LOAD, PROCEED AND TURN RIGHT BETWEEEN BLOCK R AND P, OFFLOAD AND LOAD, PROCEED AND CROSS SOUTPAN ROAD, PROCEED STRAIGHT INTO MASHAMAITE ROAD, TURN LEFT INTO BUITEKANT STREET, OFFLOAD AND LOAD, PROCEED AND TURN RIGHT INTO RIETGAT MAIN TAXI RANK.
- 7.1.1.3 RIET-GAT TAXI RANK (MABOPANE) (Origin), SOSHANGUVE BLOCK X (Destination) -GPTSH(SOLLDTA)3516(1001KJ10021500056733)FROM RIETGAT MAIN TAXI RANK, LOAD, TURN LEFT INTO BUITEKANT STREET, TURN RIGHT INTO MASHAMAITE ROAD, OFFLOAD AND LOAD, PROCEED TO BLOCK KK, OFFLAOD AND LOAD, PROCEED AND TURN LEFT INTO M35, PROCEED AND TURN RIGHT BETWEEN BLOCK S AND R, PROCEED STRAIGHT AND ENTER SOSHANGUVE BLOLCK X, PROCEED AND CIRCULATE WITHIN BLOCK X, OFFLOAD AND LOAD,

RETURN WITH THE SAME ROUTE BACK TO RIETGAT TAXI RANK, OFFLOADING AND LOAD ALL THE WAY.

7.1.1.3 RIET-GAT TAXI RANK (MABOPANE) (Origin), SOSHANGUVE BLOCK S AND W (Destination) -GPTSH(SOLLDTA)3517(1001KJ10021600056734)FROM RIETGAT MAIN TAXI RANK, LOAD, PROCEED AND TURN LEFT INTO BUITEKANT STREET, TURN RIGHT INTO MASHAMAITE ROAD, PROCEED TO KK, OFFLOAD AND LOAD, PROCEED AND TURN LEFT INTO SOUTPAN ROAD (M35), OFFLOAD AND LOAD, TURN RIGHT AND PROCEED BETWEEN BLOCK S AND R, OFFLOAD AND LOAD, TURN LEFT BETWEEN BLOCK S AND W, PROCEED AND TURN RIGHT INTO BLOCK W, OFFLOAD AND LOAD,

RETURN

FROM SOSHANGUVE BLOCK S AND W, LOAD, PROCEED AND TURN RIGHT BETWEEN S AND R, OFFLOAD AND LOAD, PROCEED AND TURN LEFT INTO SOUTPAN ROAD, OFFLOAD AND LOAD, TURN RIGHT INTO MASHAMAITE ROAD, OFFLOAD AND LOAD, TURN RIGHT INTO BUITEKANT ROAD, OFFLOAD AND LOAD, PROCEED AND TURN RIGHT INTO RIETGAT MAIN TAXI RANK, OFFLOAD AND LOAD

7.1.1.4 RIET-GAT TAXI RANK (MABOPANE) (Origin), SOSHANGUVE BLOCK FF, GG AND PP (Destination) -GPTSH(SOLLDTA)3518(1001KJ10021700056735)FROM RIETGAT MAIN TAXI RANK, LOAD, PROCEED AND TURN LEFT INTO BUITEKANT STREET, PROCEED AND TURN RIGHT INTO MASHAMAITE STREET, OFFLOAD AND LOAD, TURN LEFT INTO BLOCK FF, OFFLOAD AND LOAD, PROCEED AND TURN LEFT BETWEEN BLOCK FF AND GG, OFFLOAD AND LAOD, TURN RIGHT INTO BLOCK GG, OFFLOAD AND LOAD, PROCEED AND TURN RIGHT MANGOPE HIGHWAY, PROCEED AND TURN LEFT BETWEEN BLOCK HH AND CHRIS- HANI, OFFLOAD AND LOAD, PROCEED AND TURN RIGHT INTO BLOCK PP, OFFLOAD AND LOAD,

RETURN

FROM SOSHANGUVE CHRIS HANI (BLOCK PP), LOAD, PROCEED TO BLOCK HH, OFFLOAD AND LOAD, TURN LEFT BETWEEN BLOCK HH AND JJ, OFFLOAD AND LOAD, PROCEED STRAIGHT INTO BUITEKANT STREET, OFFLOAD AND LOAD, PROCEED AND TURN RIGHT INTO RIETGAT MAIN TAXI RANK, OFFLOAD AND LOAD.

7.1.1.4 RIET-GAT TAXI RANK (MABOPANE) (Origin), SOSHANGUVE BLOCK T AND V (Destination) -GPTSH(SOLLDTA)3519(1001KJ10021800056736)FROM RIETGAT MAIN TAXI RANK, LOAD, PROCEED AND TURN LEFT INTO BUITEKANT STREET, PROCEED AND TURN RIGHT INTO MASHAMAITE STREET, PROCEED AND TURN LEFT INTO SOUTPAN ROAD, PROCEED STRAIGHT UNTIL STOOTSKOOL, OFFLOAD AND LOAD, TURN RIGHT INTO HAMMANSKRAAL ROAD, TURN LEFT INTO BLOCK T, OFFLOAD AND LOAD, PROCEED AND TURN RIGHT INTO BLOCK V, OFFLOAD AND LOAD,

RETURN

FROM SOSHANGUVE BLOCK V, PROCEED AND TURN RIGHT INTO HAMMANSKRAAL ROAD, PROCEED AND TURN LEFT INTO BLOCKS W, R, X, Y, P, S, MM, OFFLOAD AND LOD, TURN RIGHT INTO SOUTPAN ROAD, TURN LEFT INTO MASHAMAITE ROAD, PROCEED STRAIGHT AND TURN RIGHT INTO RIETGAT MAIN TAXI RANK, OFFLOAD AND LOAD, ALL THE WAY.

7.1.1.4 RIET-GAT TAXI RANK (MABOPANE) (Origin), SOSHANGUVE BLOCK T AND V (Destination) -GPTSH(SOLLDTA)3520(1001KJ10021800056737)FROM RIETGAT MAIN TAXI RANK, LOAD, TURN LEFT INTO BUITEKANT STREET, PROCEED AND TURN RIGHT INTO MASHAMAITE ROAD, PROCEED STRAIGHT UNTIL BLOCK DD CROSSROAD, TURN LEFT INTO BLOCK FF OUTLINE, PROCEED AND TURN RIGHT INTO HAMMANSKRAL ROAD, PROCEED AND TURN LEFT INTO BLOCK T, OFFLOAD AND LOAD, PROCEED AND TURN RIGHT INTO BLOCK V, PROCEED AND TURN RIGHT INTO HAMMANSKRAAL ROAD,

RETURN

ROM SOSHANGUVE BLOCK V, PROCEED AND TURN RIGHT INTO HAMMANSKRAAL ROAD, PROCEED AND TURN LEFT INTO BLOCKS W, R, X, Y, P, S , MM, OFFLOAD AND LOD, TURN RIGHT INTO SOUTPAN ROAD, TURN LEFT INTO MASHAMAITE ROAD, PROCEED STRAIGHT AND TURN RIGHT INTO RIETGAT MAIN TAXI RANK, OFFLOAD AND LOAD, ALL THE WAY.

- 7.1.1.4 RIET-GAT TAXI RANK (MABOPANE) (Origin), SOUTPAN TEMPORARY ALLOCATED TAXI RANK (Destination) -GPTSH(SOLLDTA)3521(1001KJ10021900056738)FROM RIETGAT MAIN TAXI RANK, LOAD, PROCEED AND TURN LEFT INTO BUITEKANT STREET, PROCEED AND TURN RIGHT INTO MASHAMAITE ROAD, PROCEED STRAIGHT UNTIL BLOCK DD CROSSROAD, TURN LEFT INTO BLOCK FF OUTLINE, PROCEED AND TURN RIGHT INTO HAMMANSKRAL ROAD, TURN LEFT INTO M35, PROCEED STRAIGHT UNTIL SOUTPAN TRADING STORE, OFFLOAD AND LOAD, TURN RIGHT INTO SOSHANGUVE SOUTPAN SECTION, PROCEED TO SOUTPAN TEMPORARY ALLOCATED TAXI RANK, DROP OFF AND LOAD. RETURN USING SAME ROUTE:
- 7.1.1.4 RIET-GAT TAXI RANK (MABOPANE) (Origin), GA-RANKUWA MAIN TAXI RANK (Destination) -GPTSH(SOLLDTA)3522(1001KJ10021A00056739)FROM RIETGAT MAIN TAXI RANK, LOAD, TURN RIGHT INTO BUITERKANT STREET, PROCEED AND TURN RIGHT INTO COMMISIONER STREET, PROCEED UNTIL WALTER GARAGE, TURN LEFT BETWEEN BLOCK A AND B, DROP OFF ONLY, PROCEED INTO GARANKUWA ZONE 16, PROCEED TO RAMOGODU SECTION, OFFLOAD, TURN LEFT INTO TAILUS STATION, OFFLOAD, PROCEED AND TURN RIGHT INTO HOSPITAL ROAD, OFFLOAD, PROCEED AND TURN LEFT INTO GEORGE MOKHARI HOSPITAL MAIN TAXI RANK, DROP OFF AND LOAD.

RETURN BACK THE SAME ROUTE.

- 7.1.1.4 RIET-GAT TAXI RANK (MABOPANE) (Origin), GA-RANKUWA GEORGE MUKHARI HOSPITAL TAXI RANK (Destination) - GPTSH(SOLLDTA)3522.A1(1001KJ1001ON00056740)ALTERNATIVE: FROM RIETGAT MAIN TAXI RANK, LOAD, TURN RIGHT INTO BUITERKANT STREET, PROCEED AND TURN RIGHT INTO COMMISIONER STREET, PROCEED UNTIL WALTER GARAGE, TURN LEFT BETWEEN BLOCK A AND B, PROCEED UNTIL OLD BUS TERMINUS, TURN LEFT AND PROCEED AND PROCEED AND TURN RIGHT INTO LOVEDAY STREET AT TRAFFIC CIRCLE, TURN LEFT INTO MORULA SUN ROAD, PROCEED TO HEBRON ROAD, DROP OFF ONLY, PROCEED AND TURN LEFT INTO OK SHOPPING CENTRE, DROP OFF ONLY, PROCEED STRAIGHT AND JOIN GEORGE MOKHARI ROAD, PROCEED STRAIGHT AND TURN LEFT INTO GEORGE MOKHARI HOSPITAL MAIN TAXI RANK. DROP OFF AND LOAD, RETURN BACK USING SAME ROUTE.
- 7.1.1.4 RIET-GAT TAXI RANK (MABOPANE) (Origin), Ga-Rankuwa Hospital (Ga-Rankuwa) (Destination) -GPTSH(SOLLDTA)3522.A2(1001KJ1000MP00056741)ALTERNATIVE: FROM REITGAT MAIN TAXI RANK, LOAD, TURN RIGHT INTO BUITERKANT STREET, TURN RIGHT INTO RUTH FIRST ROAD, TURN LEFT INTO M17, PROCEED STRAIGHT AND TURN RIGHT INTO GEORGE MOKHARI ROAD, PROCEED AND TURN RIGHT INTO GEORGE MOKHARI MAIN TAXI RANK ENTER MAIN TAXI RANK, DROP OFF AND LOAD,

RETURN BACK USING THE SAME ROUTE.

1) AOGPGP0120892 2) NP SEUNANE 6302165292081 7	 1665 PHASE 1 SS, SOSHANGUVE, PRETORIA, 0122 Soshanguve Taxi Owners Association
4) not available New OL	5) 1 x 15 (Seating)
6)	Gazette Number: GPGTSHW816 (13 Dec 2016)

- 7.1.) Proposed List of Routes
- 7.1.1.) Minibus taxi-type service
- 7.1.1.1. SOSHANGUVE RIETGAT MAIN TAXI RANK (Origin), PRETORIA BLOED STREET MAIN TAXI RANK (Destination) GPTSHSOTOA3601A2(1000MW1001MX00051948)ALTERNATIVE ROUTE A2:

FROM SOSHANGUVE RIETGAT MAIN TAXI RANK, LOAD, TURN RIGHT INTO BUITEKANT STREET, PROCEED AND PASS COMMISSIONER STREET, PROCEED ALONG SIDE BLOCK M, OFFLOAD AND LOAD, TURN RIGHT INTO RUTH FIRST, OFFLOAD AND LOAD, TURN LEFT INTO M17 CENTRAL HOUSE ROAD, OFF LOAD AND LOAD, PROCEEDAND TURN LEFT INTO M20 BETWEEN EXT.8 AND 3. PROCEED AND TURN RIGHT INTO M20. BETWEEN EXT.4.5, AND 9, PROCEED STRAIGHT INTO ROSSLYN, PASS R566 INTO DOREEN STREET, OFFLOAD AND LOAD, TURN LEFT INTO FIRST ROAD, TURN RIGHT INTO HENDRICH STREET, PROCEED AND ENTER WONERPARK SHOPPING COMPLEX, OFFLOAD AND LOAD, TURN LEFT INTO HENDRICH STREET, PROCEED AND TURN LEFT INTO R513, PROCEED STRAIGHT INTO PRETORIA NORTH, OFFLOAD AND LOAD, TURN LEFT DAN DE WIT NEL, OFFLOAD AND LOAD, TURN RIGHT INTO GERT MARITZ STREET, LOAD AND OFFLOAD, TURN LEFT INTO EMILY HOPHOUSE STREET, TURN RIGHT PRETORIA NORTH SHOPRITE CHECKERS TEMPORARY ALLOCATED TAXI RANK, OFFLOAD AND LOAD, TURN LEFT INTO FERT MARITZ STREET, TURN RIGHT INTO KOOS DE LA REY STREET, OFFLOAD AND LOAD, TURN LEFT INTO RACHEL DE BEER, PROCEED STRAIGHT INTO WONDERBOOM INFORMAL TAXI RANK, DROP OFF AND LOAD, PROCEED INTO PAUL KRUGER STREET, TURN LEFT INTO BOOM STREET, OFFLOAD ONLY, TURN RIGHT INTO ADRIES STREET, OFFLOAD ONLY, LEFT INTO VERMUELEN, OFFFLOAD ONLY, TURN LEFT INTO VAN DER WALT STREET, OFFLOAD ONLY, TURN RIGHT INTO BOOM STREET, OFFLOAD ONLY, TURN RIGHT INTO BLOED STREET, PROCEED AND TURN RIGHT INTO BLOED STREET TAXI RANK, OFFLOAD AND LOAD,

RETURN ROUTE:

FROM BLOED STREET MAIN TAXI RANK, LOAD, TURN RIGHT INTO BLOED STREET, TURN RIGHT INTO PAUL KRUGER STREET, PROCEED ON SAME ROUTE AS TAKEN WHEN COMING, UP UNTIL SOSHANGUVE REITGAT MAIN TAXI RANK.

7.1.1.2. SOSHANGUVE RIETGAT MAIN TAXI RANK (Origin), PRETORIA BLOED STREET MAIN TAXI RANK (Destination) -GPTSHSOTOA3601A3(1000MW1001MX00051947)ALTERNATIVE ROUTE: A3 FROM SOSHANGUVE RIETGAT MAIN TAXI RANK, LOAD, TURN RIGHT INTO BUITEKANT STREET, PROCEED AND PASS COMMISSIONER STREET, TURN RIGHT INTO RUTH FIRST STREET, OFFLOAD AND LOAD, TURN LEFT INTO M17, OFFLOAD AND LOAD, PROCEED AND TURN LEFT INTO M20, PROCEED TO BLOCK XX, LOAD AND OFFLOAD, AND TURN LEFT INTO R80, PROCEED AND TURN LEFT INTO BREMMER STREET, OFFLOAD ONLY, TURN LEFT INTO WILHELEM STREET, OFFLOAD ONLY, TURN LEFT INTO CLEREMONT STREET, OFFLOAD ONLY, TURN RIGHT INTO MOET STREET, OFFLOAD, TURN RIGHT INTO D.F MALAN STREET, OFFLOAD, TURN LEFT INTO BOOM STREET, OFFLOAD AND LOAD, PROCEED AND TURN RIGHT INTO BLOE STREET, PROCEED AND TURN RIGHT INTO BLOED STREET MAIN TAXI RANK, OFFLOAD AND LOAD.

RETURN ROUTE:

FORM PRETORIA BLOED STREET MAIN TAXI RANK, LOAD, TURN RIGHT INTO BLOED STREET, TURN RIGHT INTO D.F MALAN STREET,.....PROCEED ON THE SOME ROUTE AS TAKEN WHEN COMING, UP UNTIL SOSHANGUVE REITGAT MAIN TAXI RANK,

7.1.1.3. SOSHANGUVE RIETGAT MAIN TAXI RANK (Origin), PRETORIA BLOED STREET MAIN TAXI RANK (Destination) -GPTSHSOTOA3601A1(1000MW1001MX00051946)ALTERNATIVE ROUTE:A1 FROM MABOPANE STATION REITGART TAXI RANK, LOAD, TURN LEFT INTO BUITEKANT STREET, TURN RIGHT INTO MASHAMAITE FOURWAY STOP, PROCEED TO BLOCK BB AND FF, LOAD AND OFFLOAD, PROCEED TO BLOCK KK, LOAD AND OFFLOAD, TURN LEFT INTO SOUTPAN ROAD,LOAD AND OFFLOAD, PROCEED AND TURN RIGHT INTO SOSHANGUVE BLOCK T, LOAD AND OFFLOAD, PROCEED TO BLOCK V, LOAD AND OFFLOAD, TURN RIGHT INTO LUCAS MANGOPE HIGHWAY, TURN LEFT INTO BLOCK W AND BLOCK P, LOAD AND OFFLOAD, TURN RIGHT BETWEEN BLOCK R, LOAD AND OFFLOAD, PROCEED TO BLOCK Y AND BLOCK P, LOAD AND OFFLOAD, TURN RIGHT BETWEEN BLOCK R, LOAD AND OFFLOAD, PROCEED TO BLOCK Y AND BLOCK P, LOAD AND OFFLOAD, TURN RIGHT BETWEEN BLOCK MM AND BLOCK P, LOAD AND OFFLOAD, TURN LEFT INTO M35 (SOUTPAN ROAD), LOAD AND OFFLOAD, PROCEED AND TURN LEFT INTO R566, LOAD AND OFFLOAD, TURN RIGHT INTO LAVENDER STREET, LOAD AND OFFLOAD, TURN LEFT INTO VOORTREKKER STREET, LOAD AND OFFLOAD, TURN RIGHT INTO DOCTOR SAVAGE ROAD, OFFLOAD AND LOAD, TURN RIGHT INTO PRETORIA BLOED STREET MAIN TAXI RANK. LOAD AND OFFLOAD.

RETURN ROUTE

FROM BLOED STREET MAIN TAXI RANK. LOAD, TURN RIGHT INTO BLOED STREET, TURN RIGHT INTO VAN DER WALT STREET, TURN RIGHT INTO BOOM STREET, TURN LEFT INTO DOCTOR SAVAGE STREET, CONTINUE ON SAME ROUTE AS TAKEN WHEN COMING LOADING AND OFFLOADING FROM THIS POINT.

7.1.1.4. SOSHANGUVE TRANSFER TEMPORARY TAXI RANK (Origin), WINTERVELD CHECKERS SHOPPING CENTRE (Destination) - GPTSHSOTOA3602(10010M12056F00052053)FROM SOSHANGUVE TRANSFER TEMPORARY TAXI RANK, LOAD, PROCEED STRAIGHT INTO COMMISSIONER STREET, OFFLOAD AND LOAD, PROCEED TO WALTER, OFFLOAD AND LOAD,PROCEED ALONG BLOCK E AND LEWATE POLICE STATION, OFFLOAD AND LOAD, PROCEED TO MAGATOE, OFFLOAD AND LOAD, PROCEED INTO CHECKERS SHOPPING CENTRE, OFFLOAD AND LOAD.

RETURN BACK USING THE SAME ROUTE.

7.1.1.5. SOSHANGUVE RIETGAT MAIN TAXI RANK (Origin), WONDERPARK SHOPPING COMPLEX TAXI RANK (Destination) - GPTSH(SOTOA)3607.A1(10010K1001UM00055570)FROM SOSHANGUVE RIETGAT MAIN TAXI RANK, LOAD, TURN RIGHT INTO BUITEKANT STREET, PROCEED AND PASS COMMISSIONER STREET, PROCEED ALONG SIDE BLOCK M, OFFLOAD AND LOAD, PROCEED STAIGHT BETWENN BLOCK UU AND WW, OFFLOAD AND LOAD. TURN LEFT INTO M20, TURN RIGHT INTO BLOCK XX, PROCEED INTO BLOCK XX INFORMAL TAXI RANK, LOAD AND OFFLOAD, PROCEED AND TURN LEFT INTO M20, TURN LEFT INTO M20 BETWEEN EXT.4,5, AND 9, PROCEED STRAIGHT INTO TURN RIGHT INTO PIET PRETORIUS STREET, TURN RIGHT INTO ROSSLYN TAXI RANK, LOAD AND OFFLOAD, PROCEED AND TURN RIGHT INTO PIET PRETORIUS STREET, TURN LEFT INTO RS66, TURN RIGHT INTO DOREEN STREET, OFFLOAD AND LOAD, TURN LEFT INTO FIRST ROAD, TURN RIGHT INTO HENDRICH STREET, PROCEED AND ENTER WONERPARK SHOPPING COMPLEX INFORMAL TAXI RANK. OFFLOAD AND LOAD.

RETURN USING SAME ROUTE

- 7.1.1.6. SOSHANGUVE RIETGAT MAIN TAXI RANK (Origin), ALL LOCAL OPERATIONS (Destination) -GPTSH(SOTOA)3608(1001OK1001UN00055571)FROM ALL SECTIONS OF SOSHNGUVE i.e. BLOCKS AA, BB, CC, DD, FF, GG, HH, JJ, KK, MM, NN, SS, TT, XX, UU, YY, WW, F, G, L, M, N, P, R, S, T, U, V, W, X, Y AND EXTENSIONS 1 – 13 AND ALL FUTURE EXTENSIONS AND RETURN.
- 7.1.1.7. SOSHANGUVE RIETGAT MAIN TAXI RANK (Origin), PRETORIA BLOED STREET MAIN TAXI RANK (Destination) -GPTSHSOTOA3601(1000MW1001FJ00051943)FROM SOSHANGUVE RIETGART MAIN TAXI RANK, LOAD, TURN RIGHT INTO BUITEKANT STREET, PROCEED AND TURN LEFT INTO COMMISSIONER STREET, LOAD, PROCEED INTO R80, PROCEED AND WONDERPARK SHOPPING COMPLEX, PROCEED AND TURN RIGHT INTO D.F MALAN ROAD, LOAD AND OFFLOD, TURN LEFT INTO BOOM STREET, LOAD AND OFFLOAD, PROCEED AND TURN RIGHT INTO SCHUBBART STREET, LOAD AND OFFLOAD, TURN LEFT INTO VERMUELEN STREET, OFFLOAD AND LOAD, TURN LEFT INTO DU TOIT STREET, OFFLOAD AND LOAD, TURN RIGHT INTO BLOED STREET MAIN TAXI RANK. DROP OFF AND LOAD.

RETURN ROUTE

FROM PRETORIA BLOED STREET MAIN TAXI RANK, LOAD, TURN RIGHT INTO BLOED STREET, RIGHT INTO D.F. MALAN, PROCEED ON THE SAME ROUTE AS TAKEN ON FORWARD JOURNEY.

7.1.1.8. SOSHANGUVE RIETGAT MAIN TAXI RANK (Origin), GA-RANKUWA GEORGE MUKHARI HOSPITAL TAXI RANK (Destination) - GPTSHSOTOA3603(1000MW1000MP00051941)FROM SOSHANGUVE TRANSFER TAXI RANK, LOAD, PROCEED INTO COMMISSIONER STREET, PASS BUITEKANT STREET, PROCEED AND TURN LEFT AT WALTER'S GARAGE, LOAD AND OFFLOAD ALL THE WAY, TURN LEFT INTO LOVEDAY STREET, TURN RIGHT IN BETWEEN BLOCK C AND UX, PROCEED AND TURN LEFT INTO LUCAS MANGOPE HIGHWAY, PROCEED STRAIGHT INTO ZONE 16, PROCEED AND TURN LEFT INTO ZONE 1, TURN LEFT INTO GA-RANKUWA GEORGE MUKHARI HOSPITAL TAXI RANK, OFFLOAD AND LOAD.

RETURN BACK USING THE SAME ROUTE......UP UNTIL SOSHANGUVE TRANSFER TEMPORARY TAXI RANK.

7.1.1.9. SOSHANGUVE RIETGAT MAIN TAXI RANK (Origin), GA-RANKUWA GEORGE MUKHARI HOSPITAL TAXI RANK (Destination) - GPTSHSOTOA3604(1000MW1000MP00051942)FROM SOSHANGUVE TRANSFER TAXI RANK, LOAD, TURN RIGHT INTO BUITEKANT STREET,TURN RIGHT INTO RUTH FIRST STREET, LEFT INTO M17, PROCEED STRAIGHT BETWEEN BLOCK TT AND EXT 1, PASS M20, PROCEED STRAIGHT BETWEEN EXT 8 AND 11, AND FUTURE EXT 15, OFFLOAD AND LOAD ALL THE WAY, TURN RIGHT INTO GA-RANKUWA/ GEORGE MUKHARI HOSPITAL TAXI RANK, OFFLOAD AND LOAD.

RETURN BACK THE SAME ROUTE ... UP UNTIL SOSHANGUVE RIETGAT MAIN TAXI RANK.

7.1.1.1 SOSHANGUVE RIETGAT MAIN TAXI RANK (Origin), PRETORIA BLOED STREET MAIN TAXI RANK (Destination) -GPTSHSOTOA3601A4(1000MW1001MX00051945)FROM SOSHANGUVE REIGART MAIN TAXI RANK, LOAD, TURN LEFT INTO BUITEKANT STREET, PROCEED TO BLOCK BB, OFF LOAD AND LOAD, PROCEED TO BLOCK FF, LOAD AND OFF LOAD, PROCEED TO BLOCK NN, OFFLOAD AND LOAD, PROCEED TO BLOCK GG AND LL, OFFLOAD AND LOAD, PROCEED AND PASS MANGOPE HIGHWAY, PROCEED TO BLOCK JJ AND HH, LOAD AND OFFLOAD, PROCEED STRAIGHT BETWEEN APLA AND BLOCK HH, OFFLOAD AND LOAD, PROCEED STRAIGHT ALONGSIDE BLOCK HH AND ACA JOE, OFFLOAD AND LOAD, PROCEED TO KOPANONG POLICE STATION, OFFLOAD AND LOAD, PROCEED STRAIGHT ALONG BLOCK GG, OFFLOAD AND LOAD, PROCEED ALONG BLOCK FF, OFFLOAD AND LOAD, PROCEED ALONG BLOCK BB AND BLOCK DD, OFFLOAD AND LOAD, PROCEED STRAIGHT BETWEEN BLOCK AA AND CC, OFFLOAD AND LOAD, PROCEED TO BLOCK G AND F, OFFLOAD AND LOAD, PROCEED BETWEEN BLOCK F ND H, OFFLOAD AND LOAD, TURN LEFT INTO TOTAL GARAGE, OFF LOAD AND LOAD, TURN LEFT INTO COMMISSIONER STREET, OFFLOAD AND LOAD, PROCEED TO TRANSFER TAXI RANK , OFFLOAD AND LOAD, TURN RIGHT INTO R80, PROCEED AND PASS WONDERPARK SHOPPING COMPLEX, PROCEED AND TURN RIGHT INTO D.F MALAN ROAD, LOAD AND OFFLOD, TURN LEFT INTO BOOM STREET, LOAD AND OFFLOAD, PROCEED AND TURN RIGHT INTO SCHUBBART STREET, LOAD AND OFFLOAD, TURN LEFT INTO VERMUELEN STREET, OFFLOAD AND LOAD, PROCEED STRAIGHT AND TURN LEFT INTO BEATRICE STREET, OFFLOAD AND LOAD, TURN LEFT INTO SOUTSPANBERG ROAD, OFFLOAD AND LOAD, PROCEED INTO DR SALVAGE ROAD, TURN RIGHT INTO BLOED STREET, PROCEED AND TURN RIGHT INTO PRETORIA BLOED STREET MAIN TAXI RANK OFF LOAD AND LOAD.

RETURN ROUTE:

FROM PRETORIA BLOED STREETMAIN TAXI RANK, LOAD, TURN RIGHT INTO BLOED STREET, PROCEED AND TURN RIGHT INTO DF MALAN DRIVE, PROCEED ON SAME ROUTE AS TAKEN WHEN COMING, UP TO RIETGAT TAXI RANK.

1) AOGPGP0120892	2) PULANA WALTER MATSEKANGOPE	,	STREET EXT 22, MAMELODI,
8	8903116129088		2 Mamelodi Local Long Distance Taxi
 4) not available 6) 	New OL	5) 1 x 15 (Seating) Gazette Number:	GPGTSHW816 (13 Dec 2016)

7.1.) Proposed List of Routes

- 7.1.1.) Minibus taxi-type service
- 7.1.1.1 DENNEBOOM STATION MAIN TAXI RANK (Origin), BELLE OMBRE MAIN TAXI RANK (Destination) -GPTSH(MALLDTA)2001.A1(1001MY1001R900056746)FROM DENNEBOOM STATION MAIN TAXI RANK, LOAD, TURN LEFT INTO TSAMAYA ROAD, PROCEED INTO STORMVOEL ROAD, PROCEED TO WATLOO STATION, OFFLOAD AND LOAD, PROCEED TO EERSTERUS STATION, OFFLOAD AND LOAD, PROCEED TO EASTLY SHOPPING CENTER, OFFLOAD AND LOAD, PROCEED AND TURN LEFT INTO C.R SWART AVENUE, PROCEED INTO MICHEAL BRINK STREET, PROCEED TO VILLERIA, DROP OFF AN DLOAD, PROCEED TO GEZINA, DROP OFF AND LOAD, PROCEED AND TURN LEFT INTO HVERWOERD 9TH AVENUE, DROP OFF AND LOAD, TURN RIGHT INTO DOCTOR SAVAGE ROAD, PROCEED TO HF VERWOERD HOSPITAL, DROP OFF AND LOAD, PROCEED AND TURN RIGHT INTO BLOED STREET, PROCEED TO PRINSLOO TAXI RANK, OFFLOA, PROCEED AND TURN RIGHT INTO JERUSALEM STREET, PROCEED AND TURN RIGHT INTO BOOM STREET, OFFLOAD, PROCEED TO MARABASTAD/BELLE OMBRE MAIN TAXI RANK, OFFLOAD AND LOAD,

RETURN ROUTE:

FROM MARABASTAD/BELLE OMBRE MAIN TAXI RANK, LOAD, TURN LEFT INTO BOOM STREET, TURN LEFT INTO VOORTEKKER ROAD, PROCEED AND TURN RIGHT INTO FREDERIKA STREET, OFFLOAD AND LOAD, TURN RIGHT INTO FRATES STRET, PROCEED AND TURN LEFT INTO MICHAEL BRINK STREET, OFFLOAD AND LOAD,...CONTINUE USING SAME ROUTE AS TAKEN WHEN COMING TO BELLE OMBRE, ALL THE WAY BACK TO DENNEBOOM STATIO MAIN TAXI RANK.

7.1.1.2. DENNEBOOM STATION MAIN TAXI RANK (Origin), Pretorius & Van Der Waldt (Pretorius & Van Der Waldt) (Destination) - GPTSH(MALLDTA)2002(1001MY1000L800056748)FROM DENNEBOOM STATION MAIN TAXI RANK, LOAD, TURN LEFT INTO MASAKHANE ROAD, PROCEED STRAIGHT INTO WATLOO ROAD, TURN RIGHT INTO PRETORIA STREET, PROCEED TO SILVERTON, OFFLOAD AND LOAD, PROCEED STRAIGHT INTO CHURCH STREET, OFFLOAD AND LOAD, PROCEED AND TURN RIGHT INTO VAN DER WALT STREET, OFFLOAD AND LOAD.

RETURN ROUTE:

FROM PRETORIA VAN DER WALT STREET INFORMAL TAXI, LOAD, TURN RIGHT INTO BOOM STREET, TURN RIGHT INTO PRINSLOO STREET, PROCEED AND TURN LEFT INTO CHURCH STREET,...PROCEED USING THE SAME ROUTE BACK TO DENNEBOOM STATION MAIN TAXI RANK.

7.1.1.3. DENNEBOOM STATION MAIN TAXI RANK (Origin), MAMELODI DENNEBOOM TAXI RANK (Destination) -GPTSH(MALLDTA)2003(1001MY1001KB00056749)FROM DENNEBOOM TAXI RANK LOAD AND PROCEED AND TURN RIGHT INTO TSAMAYA, PROCEED AND TURN RIGHT INTO BUFFERZONE SECTION, OFFLOAD AND LOAD, PROCEED TO IKAGENG SECTION, OFFLOAD AND LOAD, PROCEED TO EXTENTION 6, OFFLOAD AND LOAD ALL THE WAY, PROCEED TO EXTENTION 5, OFFLOAD AND LOAD.

RETURN ROUTE, FROM EXTENTION 5 TO DENNEBOOOM, FROM EXTENTION FIVE LOAD, RETURN USING THE SAME ROUTE, LOADING AND OFFLOADNG ALL THE WAY.

7.1.1.4. DENNEBOOM STATION MAIN TAXI RANK (Origin), MAMELODI DENNEBOOM TAXI RANK (Destination) -GPTSH(MALLDTA)2005(1001MY1001KB00056751)FROM DENNEBOOM TAXI RANK TURN RIGHT INTO TSAMAYA ROAD, PROCEED AND TURN RIGHT INTO SHILOVANE STREET, PROCEED AND TURN LEFT INTO HANS STRYDOM STREET, PROCEED AND TURN RIGHT INTO HECTOR PETERSON, PROCEED AND PASS PHASE 5 SECTION, PROCEED TO SECTION 11, OFFLOAD AND LOAD, PROCEED TO SECTION EXTENTION 22, OFFLOAD AND LOAD AFTER TRAFFIC CIRCLE MAKE A U-TURN INTO HECTOR PETERSON AND RETURN USING THE SAME ROUTE.

7.1.1.5. DENNEBOOM STATION MAIN TAXI RANK (Origin), MAMELODI DENNEBOOM TAXI RANK (Destination) -GPTSH(MALLDTA)2004(1001MY1001KB00056750)FROM DENNEBOOM TAXI RANK, LOAD AND TURN RIGHT INTO TSAMAYA ROAD, OFFLOAD AND LOAD, PROCEED TO MAHUBE VALLEY, TURN RIGHT INTO BOKAMOSO ROAD, OFFLOAD AND LOAD, PROCEED AND TURN RIGHT INTO HECTOR PETERSON STREET, OFFLOAD AND LOAD, PROCEED AND TURN LEFT INTO TSAMAYA ROAD, OFFLOADN AND LOAD ALONG THE WAY, AND TURN LEFT INTO DENNEBOOM TAXI RANK, OFFLOAD AND LOAD.

RETURN USING SAME ROUTE

7.1.1.6. DENNEBOOM STATION MAIN TAXI RANK (Origin), MACHIDING MAIN TAXI RANK* (Destination) -GPTSH(MALLDTA)2006.INP(1001MY10021Q00056755)FROM DENNEBOOM STATION MAIN TAXI RANK, LOAD, TURN RIGHT INTO TSAMAYA ROAD, TURN LEFT INTO HANS STRYDOM ROAD, PROCEED STRAIGHT INTO R573, PROCEED AND TURN RIGHT INTO MOLOTO ROAD, PROCEED AND PASS KWA MHLANGA, PROCEED AND TURN RIGHT INTO DENILTON TAXI RANK, OFFLOAD ONLY, PROCEED AND TURN RIGHT INTO MOLOTO ROAD, PROCEED AND TURN LEFT INTO MACHIDING ROAD, PROCEED AND TURN RIGHT INTO MOLOTO ROAD, RIGHT INTO DENILTON TAXI RANK, OFFLOAD ONLY, PROCEED AND TURN RIGHT INTO MACHIDING MAIN TAXI RANK, OFFLOAD AND LOAD.

RETURN BACK USING SAME ROUTE:

7.1.1.7. DENNEBOOM STATION MAIN TAXI RANK (Origin), KWANDEBELE – KWA MHLANGA MAIN TAXI RANK* (Destination) - GPTSH(MALLDTA)2007.INP(1001MY10021R00056758)FROM DENNEBOOM STATION MAIN TAXI RANK, LOAD, TURN RIGHT INTO TSAMAYA ROAD, PROCEED AND TURN LEFT INTO HANS STRYDOM ROAD, PROCEED STRAIGHT R573, PROCEED AND TURN RIGHT INTO MOLOTO ROAD, PROCEED AND TURN LEFT INTO KWA MHLANGA TAXI RANK, OFFLOAD AND LOAD.

RETURN BACK USING SAME ROUTE.

7.1.1.8. DENNEBOOM STATION MAIN TAXI RANK (Origin), FALBANK MAIN TAXI RANK* (Destination) -GPTSH(MALLDTA)2008.INP(1001MY10021S00056759)FROM DENNEBOOM STATION MAIN TAXI RANK, LOAD, TURN RIGHT INTO TSAMAYA ROAD, PROCEED AND TURN LEFT INTO HANS STRYDOM STREET, PROCEED STRAIGHT INTO R573, PROCEED AND TURN RIGHT INTO MOLOTO ROAD, PROCEED TO MOLOTO VILLAGE, OFFLOAD, PROCEED AND TURN INTO R568, PROCEED AND TURN LEFT INTO VALBANK ROAD, PROCEED AND TURN RIGHT INTO VALBANK MAIN TAXI RANK. OFFLOAD AND LOAD.

RETURN BACK USING SAME ROUTE

7.1.1.9. DENNEBOOM STATION MAIN TAXI RANK (Origin), BELLE OMBRE MAIN TAXI RANK (Destination) -GPTSH(MALLDTA)2001(1001MY1001R900056743)FROM DENNEBOOM STATION MAIN TAXI RANK, LOAD, TURN LEFT INTO TSAMAYA ROAD, PROCEED INTO STORMVOEL ROAD, PROCEED TO WATLOO STATION, OFFLOAD AND LOAD, PROCEED TO EERSTERUS STATION, OFFLOAD AND LOAD, PROCEED TO EASTLY SHOPPING CENTER, OFFLOAD AND LOAD, PROCEED AND TURN LEFT INTO C.R SWART AVENUE, PROCEED TO KILNER PARK SHOPPING CENTER, OFFLOAD AND LOAD, PROCEED AND TURN RIGHT INTO SOUTPANSBERG ROAD, OFFLOAD AND LOAD, PROCEED TO QUEENSWOOD SHOPPING CENTER, OFFLOAD AND LOAD, PROCEED TO RIETEN DALE OLD AGE HOSPITAL, OFFLOAD AND LOAD, PROCEED STRAIGHT INTO DOCTOR SAVAGE ROAD, TURN RIGHT INTO BLOED STREET, PROCEED TO BLOED STREET TAXI RANK, OFFLOAD, PROCEED AND TURN

RIGHT INTO JERUSALEM STREET, OFFLOAD, TURN RIGHT INTO BOOM STREET, OFFLOAD, PROCEED TO MARABASTAD/BELLE OMBRE MAIN TAXI RANK, OFFLOAD AND LOAD, RETURN BACK USING THE SAME ROUTE.

7.1.1.1 DENNEBOOM STATION MAIN TAXI RANK (Origin), Monsterloos (Greater Groblersdal Rural) (Destination) -GPTSH(MALLDTA)2011(1001MY520B5S10170127)FROM DENNEBOOM TAXI RANK VIA TSAMAYA ROAD, TURN LEFT AT HANS STRYDJOM ROAD, PROCEED AND JOIN R573 ROAD, TURN RIGHT AT MOLOTO ROAD, PROCEED STRAIGHT PAST KWAMHLANGA, TURN RIGHT AT MOTETI ROAD PAST PHILADELPHIA HOSPITAL. TURN LEFT AT R25 ROAD, PROCEED RIGHT AT R33 ROAD AND PROCEED PAST GROBLERSOAL THROUGH JAN VAN RIEBECK STREET, TURN LEFT AT MOTETEMA ROAD, PROCEED PAST MOTETEMA, PROCEED PAST TAFELKOP, TURN RIGHT AT R759 ROAD PROCEED AND GET INTO MONSERLUS TAXI RANK, OFFLOAD AND LOAD RETURN BACK TO DENNEBOOM TAXI RANK USING THE SAME ROUTE.

7.1.1.1 MAMELODI DENNEBOOM TAXI RANK (Origin), Daveyton Square (Daveyton Square) (Destination) -GPTSH(MALLDTA) 2113(1001KB1000P610195630)From Mahube Maxcity Taxi Rank turn left into M8 proceed to Hans Strydom (Solomon Mahlangu) M10 road load and offload, pass Vista University load and offload proceed to Nellmaphius load and offload proceed to Trade Centre Six Fountains load and offload , proceed turn left into Graham road M6 (Onbekend), proceed pass Silverlakes offload and turn into R25 load and offload , proceed pass Wellbekend Police Station load and offload, turn left into R50 Delmas road proceed and turn right into Hollfontein road proceed into Ethwathwa proceed into Esselen street load and offload, proceed into the Circle turn left and proceed into SquareTaxi Rank load and offload using the same route back to Mamelodi Maxcity Taxi Rank.

On return:From Square Mall Taxi Rank turn right into Esselen street straight to the Circle Jan Heald street proceed straight to Kingsway road and turn right into Pretoria R51, proceed straight into M44 Bronkhorspruit road and turn left into Pamona M32, proceed straight into R24 and turn right, proceed into R21 to N1 North, proceed into N4 East ramp, proceed into Watermeyer off ramp North, proceed straight into Watloo road over Masakhane Bridge into Tsamaya turn right into Denneboom Taxi Rank load and offload, proceed into Tsamaya turn right and proceed to Mahube Maxcity Taxi Rank, turn back using the same route to Daveyton Square Taxi Rank.

From Square Mall Taxi Rank turn right into Esselen street straight to the Circle Jan Heald street proceed straight to Kingsway road and turn right straight to Springs road R51 turn right into M44 Bronkhorspruit road, turn left into M32 Pamona road, proceed into R23 and proceed into R21 to N1 North, proceed into Stormvoel offramp, proceed and turn right into Stormvoel road, proceed into baviaanspoort and turn left and proceed turn right into Eastlynn Satelite Taxi rank load and offload, proceed into Stormvoel road proceed load and offload pass Eersterust load and offload, proceed into Denlyn Satelite Taxi Rank load and offload, proceed into Tsamaya road turn right into Denneboom Taxi Rank load and offload, proceed to Mahube Maxcity Taxi Rank.

- 7.1.1.1 MAMELODI DENNEBOOM TAXI RANK (Origin), Akasia (Northern Pretoria) (Destination) -GPTSH(MALLDTA)2012(1001KB1201GG00170129)MAMELODI TO WONDERPARK FROM MAMELODI EAST TAXI RANK(MAHUBE) TURN RIGHT INTO HANS STRYDJOM, TURN LEFT INTO BAVIAANSPOORT WEG, PROCEED INTO ZAMBESI DRIVE, PROCEED PASS KOLONADE SHOPPING COMPLEX OFFLOADING, PROCEED PASS SINOVILLE. OFFLOAD AND PROCEED PASS WONDERBOOM STATION, OFFLOAD AND TURN LEFT INTO GERITZ MARITZ STREET, PROCEED AND TURN LEFT INTO BRITS ROAD, PROCEED AND TURN RIGHT INTO WONDERPARK SHOPPING CENTRE. OFFLOAD AND LOAD, RETURN BACK TO MAMELODI EAST (MAHUBE) TAXI RANK USING THE SAME ROUTE.
- 7.1.1.1 MAHUBE VALLEY (MAMELODI EAST) (Origin), CENTURION CBD MAIN TAXI RANK (Destination) -GPTSH(MALLDTA)2114(1000PR1001U900195631)From Mahube Maxcity Taxi Rank turn left to Hans Strydjom Road proceed turn left into Hector Peterson Avenue proceed to Lusaka at Trafic Circle on Konyane Street offload and load and get back to Hector Peterson Road proceed into Hector Peterson Avenue proceed past Kgarara Avenue on the left proceed past Tepanyeko Avenue on the right proceed pick - up at corner at Tshukudu street next to Victory General Dealer proceed past Meetsee - A - Bophelo Primary School on the right proceed past Benjamin Seema street proceed past Maswanganye street proceed past Benjamin Seema street on the right proceed Shubane Street on the left past Napasadi Street on the right proceed past the clinic on the left past Ndwandwa Street on the right past Rev. Smith Street on the right turn left into Hans Strydjom proceed past Shilovane Street proceed past Mohwelere street / Hintercand Avenue and Vista University Campus on the right proceed past Hartherland Landfill Road on the left proceed past Nellmapuis on the right proceed past Alwyn street on the right proceed past Pretoria road (104) proceed and turn right into the N4 Pretoria highway past Gateway industrial park on the right proceed to Simon Vermooten drive off- ramp on the left past Rousseau road off - ramp on the left past Watermeyer street off -ramp on the left proceed past CSIR on the left and turn left into the (N1) Johannesburg proceed past the King highway bridge proceed past Meiring Nause (M6) off - ramp on the laft proceed past Lynnwood road off- ramp on the left past Garsfontein road bridge (M10) proceed past Rigel Avenue off-ramp on the left proceed past OR Tambo International Airport (21) proceed at (M18) Botha Avenue. From (N1) Johannesburg South proceed on (M18) Botha Avenue and turn right into Alexandra roads proceed past Jean Avenue proceed past Agri company offices on the right offload and load proceed and turn left into john Vooster Drive (M17) proceed past the engine garage on the right proceed past the highveld Spar shopping centre on the right offload and load proceed past Golf Estate on the left offload and load proceed past Golf Estate on the left offload and load past Damelin College on the right on the right and proceed past Nellmapius Raod and turn right into South downs Mall drop off and load proceed and back with John Vooster Drive (M17) to the CBD Taxi Rank, Centurion Drop Off.

RETURN JOURNEY

Pick- up from the CBD Taxi Rank in Centurion turn right into Lechen Avenue and turn right into South Street past Continental Tyres and Tiger Wheel and tyre and turn right into Heuwel Street proceed and turn left into John Vooster Drive 0(M17) proceed past the Centurion gate Mall and turn left into (N1) Polokwane Highway and proceed in the same route in reverse and drop – off Lusaka at the Traffic Circle on Kenyana street.

7.1.1.1 DENNEBOOM/MAMELODI EAST TAXI RANK (Origin), DENNEBOOM/MAMELODI MAIN TAXI RANK (Destination) -GPTSH(MALLDTA)2115(1001QA1001P900195634)Dennboom into Tsamaya road and turn left and proceed into Stormvoel road proceed and pass Eersterus load and offload and proceed straight to East Lynn load and offload and proceed into Traffic Circle turn right into Fry Street proceed and turn left into Benswart Street proceed into Cordonia street offload and load proceed into Waverley Mall load and offload turn left into Heritzog proceed into Frates road and turn left load and offload proceed into Benswart Street turn right load and offload proceed into D. F. Malan Drive proceed into Mayville mall load and offload using Van Rensberg road turn right Mansfield Ave proceed into Fred Nicholson Street load and offload proceed pass Eugen Marais Hospital load and offload proceed cross Voortrekker road load and offload turn right into Hendrick Verwoed Drive proceed and turn left into Benswart road load and offload proceed and turn left into Stormvoel road load and offload proceed pass EastLynn load and offload pass Eersterus load and offload proceed into Treed into Mayville mall load and offload proceed pass EastLynn load and offload proceed into Fred Nicholson Street load and offload proceed pass Eugen Marais Hospital load and offload proceed cross Voortrekker road load and turn left into Stormvoel road load and offload proceed pass EastLynn load and offload pass Eersterus load and offload proceed into Denneboom.

7.1.1.1 MAHUBE VALLEY (MAMELODI EAST) (Origin), Akasia (Northern Pretoria) (Destination) -

GPTSH(MALLDTA)2012A1(1000PR1201GG00195633)From Mamelodi East Taxi Rank (Mahube) turn left into Tsamaya Drive proceed at Balebogeng turn right into Cross Street proceed turn left into Ledwaba street proceed turn left into Sibande street proceed turn left into Tsomo Street proceed at the Traffic Circle turn left into Shabangu Street proceed at Maseko temporary allocated Taxi Rank load and turn right into Pitje Street proceed at Traffic Circle turn left into Sekhukhune Street proceed at Traffic Circle turn right into Kubone Street proceed at Traffic Circle turn left into Maphalla Street proceed at Traffic Circle load and turn left into Denneboom Drive proceed turn right at Stormvoel Road proceed turn right Jan Cotzee Street proceed at Spar Shopping Centre offload proceed at Baviaan Road turn right proceed turn left into Zambezi Drive using our original Road to Akasia and back.

7.1.1.1 DENNEBOOM STATION MAIN TAXI RANK (Origin), BRONKHORSPRUIT MAIN TAXI RANK (Destination) -GPTSH(MALLDTA)2010.INP(1001MY10020800056761)FROM DENNEBOOM STATION MAIN TAXI RANK, LOAD, TURN LEFT INTO MASAKHANE ROAD, PROCEED STRAIGHT INTO WATLOO ROAD, TURN LEFT INTO CHURCH STREET, PROCEED SILVERTON, PROCEED INTO PRETORIA STREET, LOAD, PROCEED AND TURN LEFT INTO KRUGER STREET, PROCEED AND TURN RIGHT INTO BRONKHOSPRUIT MAIN TAXI RANK, OFFLAOD AND LOAD,

RETURN USING THE SAME ROUTE.

7.1.1.1 Eerste Fabrieke (Eerste Fabrieke Station) (Origin), NELLMAPIUS MAIN TAXI RANK (Destination) -GPTSH(MALLDTA)2116(1000PP1001Q900195635)EERSTE FABRIEKE TAXI RANK TO LUSAKA VIA NELLMAPUIS From Eerste Fabrieke Taxi rank proceed turn left into Alwyn Street load and offload proceed into Traffic circle load and offload turn left into Hanstrydom road load and offload proceed turn right into Hatherley road load and offload proceed into Hatherley Cemetry and surrounding sections (Areas) load and offload turn and return back to Hanstrydom turn right proceed load and offload proceed turn right into Mohwelere Street load and offload proceed turn right to Hanstrydom proceed load and offload into Mahube Valley Maxcity proceed to StoffelPark load and offload return using the same route to Eerste Fabrieke Station.

7.1.1.1 DENNEBOOM STATION MAIN TAXI RANK (Origin), CENTURION CBD MAIN TAXI RANK (Destination) -GPTSH(MALLDTA)2117(1001MY1001U900195637)From DenneboomTaxi rank turn left into Tsamaya Road proceed at Masakhane Bridge ¡V turn left into Watloo road proceed and join Watermeyer road, turn right into N4 highway proceed and turn left into N1 Johannesburg highway ¡V proceed until John Vorster Drive offramp ¡V proceed until Lenchen Avenue North ¡V turn right and turn left into Centurion Taxi Rank and return (Back to Denneboom) turn into South street and turn left into Hendrick Verwoed (R25)street change into John Vorster drive Witbank and proceed / turn left into Watermeyer road ¡V change into Watloo road and turn left into Zasm road into Denneboom Taxi Rank. fæ ALTENATIVE ROAD FROM DENNEBOOM TO CENTURION TAXI RANK

From Denneboom Taxi rank turn left to Tsamaya road, proceed straight to Sternvoort Road $_iV$ turn left into Petrolium road, proceed, turn right to Watloo Road, turn left into Pretoria Road proceed and turn right into Hans Strydjom road $_iV$ proceed straight and join Delmas road join Littleton road $_iV$ turn right into Centurion Taxi rank $_iV$ offload and load turn right into Botha street, again go back to Denneboom Taxi Rank in Mamelodi using the same route. fæ ALTENATIVE ROAD FROM CENTURION TO DENNEBOOM TAXI RANK

Turn left into Botha Ave, proceed turn right into M10, left into Sunderland Ridge, proceed to M10 Garsfontein, proceed pass R21, proceed pass M29 proceed pass M57, proceed pass M50 Delmas Road, proceed pass M33 into Lynwood Ridge, proceed pass M30 into Menlyn proceed pass Gildah Street proceed pass S. T. Barnard Road proceed pass M11 Atterbury Road proceed pass M6 Onbekend Road, proceed pass Silverlake, proceed to Circle pass over N4 Witbank Highway turn into Pretoria Road, proceed turn left into Simon Vermoeten Road ¡V proceed into Watlooo Road and turn into right into Tsamaya Road into Denneboom Taxi Rank.

5) 1 x 15 (Seating)

3) 37998 EXT2. MAMELODI EAST. TSHWANE. 0122

Mamelodi Local Long Distance Taxi Association

Gazette Number: GPGTSHW816 (13 Dec 2016)

1) AOGPGP0120893 2) NF MANKWE 6503245216087

2

4) not available New OL

6)

7.1.) Proposed List of Routes

- 7.1.1.) Minibus taxi-type service
- 7.1.1.1. DENNEBOOM STATION MAIN TAXI RANK (Origin), CENTURION CBD MAIN TAXI RANK (Destination) -GPTSH(MALLDTA)2117(1001MY1001U900195637)From DenneboomTaxi rank turn left into Tsamaya Road proceed at Masakhane Bridge ¡V turn left into Watloo road proceed and join Watermeyer road, turn right into N4 highway proceed and turn left into N1 Johannesburg highway iV proceed until John Vorster Drive offramp iV proceed until Lenchen Avenue North ¡V turn right and turn left into Centurion Taxi Rank and return (Back to Denneboom) turn into South street and turn left into Hendrick Verwoed (R25)street change into John Vorster drive Witbank and proceed / turn left into Watermeyer road iV change into Watloo road and turn left into Zasm road into Denneboom Taxi Rank. ALTENATIVE ROAD FROM DENNEBOOM TO CENTURION TAXI RANK fæ From Denneboom Taxi rank turn left to Tsamaya road, proceed straight to Sternvoort Road ¡V turn left into Petrolium road, proceed, turn right to Watloo Road, turn left into Pretoria Road proceed and turn right into Hans Strydjom road iV proceed straight and join Delmas road join Littleton road iV turn right into Centurion Taxi rank iV offload and load turn right into Botha street, again go back to Denneboom Taxi Rank in Mamelodi using the same route. fæ ALTENATIVE ROAD FROM CENTURION TO DENNEBOOM TAXI RANK Turn left into Botha Ave, proceed turn right into M10, left into Sunderland Ridge, proceed to M10 Garsfontein, proceed pass R21, proceed pass M29 proceed pass M57, proceed pass M50 Delmas Road, proceed pass M33 into Lynwood Ridge, proceed pass M30 into Menlyn proceed pass Gildah Street proceed pass S. T. Barnard Road proceed pass M11 Atterbury Road proceed pass M6 Onbekend Road, proceed pass Silverlake, proceed to Circle pass over N4 Witbank Highway turn into Pretoria Road, proceed turn left into Simon Vermoeten Road iV proceed into Watlooo Road and turn into right into Tsamaya Road into Denneboom Taxi Rank.
- 7.1.1.2. Eerste Fabrieke (Eerste Fabrieke Station) (Origin), NELLMAPIUS MAIN TAXI RANK (Destination) -GPTSH(MALLDTA)2116(1000PP1001Q900195635)EERSTE FABRIEKE TAXI RANK TO LUSAKA VIA NELLMAPUIS From Eerste Fabrieke Taxi rank proceed turn left into Alwyn Street load and offload proceed into Traffic circle load and offload turn left into Hanstrydom road load and offload proceed turn right into Hatherley road load and offload proceed into Hatherley Cemetry and surrounding sections (Areas) load and offload turn and return back to Hanstrydom turn right proceed load and offload proceed turn right into Mohwelere Street load and offload proceed turn right to Hanstrydom proceed load and offload into Mahube Valley Maxcity proceed to StoffelPark load and offload return using the same route to Eerste Fabrieke Station.
- 7.1.1.3. DENNEBOOM STATION MAIN TAXI RANK (Origin), BRONKHORSPRUIT MAIN TAXI RANK (Destination) -GPTSH(MALLDTA)2010.INP(1001MY10020800056761)FROM DENNEBOOM STATION MAIN TAXI RANK, LOAD, TURN LEFT INTO MASAKHANE ROAD, PROCEED STRAIGHT INTO WATLOO ROAD, TURN LEFT INTO CHURCH STREET, PROCEED SILVERTON, PROCEED INTO PRETORIA STREET, LOAD, PROCEED AND TURN LEFT INTO KRUGER STREET, PROCEED AND TURN RIGHT INTO BRONKHOSPRUIT MAIN TAXI RANK, OFFLAOD AND LOAD,

RETURN USING THE SAME ROUTE.

- 7.1.1.4. MAHUBE VALLEY (MAMELODI EAST) (Origin), Akasia (Northern Pretoria) (Destination) -
 - GPTSH(MALLDTA)2012A1(1000PR1201GG00195633)From Mamelodi East Taxi Rank (Mahube) turn left into Tsamaya Drive proceed at Balebogeng turn right into Cross Street proceed turn left into Ledwaba street proceed turn left into Sibande street proceed turn left into Tsomo Street proceed at the Traffic Circle turn left into Shabangu Street proceed at Maseko temporary allocated Taxi Rank load and turn right into Pitje Street proceed at Traffic Circle turn left into Sekhukhune Street proceed at Traffic Circle turn right into Kubone Street proceed at Traffic Circle turn left into Maphalla Street proceed at Traffic Circle load and turn left into Denneboom Drive proceed turn right at Stormvoel Road proceed turn right Jan Cotzee Street proceed at Spar Shopping Centre offload proceed at Baviaan Road turn right proceed turn left into Zambezi Drive using our original Road to Akasia and back.
- 7.1.1.5. DENNEBOOM/MAMELODI EAST TAXI RANK (Origin), DENNEBOOM\MAMELODI MAIN TAXI RANK (Destination) -GPTSH(MALLDTA)2115(1001QA1001P900195634)Dennboom into Tsamaya road and turn left and proceed into Stormvoel road proceed and pass Eersterus load and offload and proceed straight to East Lynn load and offload and proceed into Traffic Circle turn right into Fry Street proceed and turn left into Benswart Street proceed into Cordonia street offload and load proceed into Waverley Mall load and offload turn left into Heritzog proceed into Frates road and turn left load and offload proceed into Benswart Street turn right load and offload proceed into Voortrekker road load and offload proceed into Lavender road pass Wonderboom Junction load and offload proceed into D. F. Malan Drive proceed into Mayville mall load and offload using Van Rensberg road turn right Mansfield Ave proceed into Fred Nicholson Street load and offload proceed pass Eugen Marais Hospital load and offload proceed cross Voortrekker road load and offload turn right into Hendrick Verwoed Drive proceed and turn left into Benswart road load and offload proceed and turn left into Stormvoel road load and offload proceed pass EastLynn load and offload pass Eersterus load and offload proceed into Denneboom.

7.1.1.6. MAHUBE VALLEY (MAMELODI EAST) (Origin), CENTURION CBD MAIN TAXI RANK (Destination) -

GPTSH(MALLDTA)2114(1000PR1001U900195631)From Mahube Maxcity Taxi Rank turn left to Hans Strydjom Road proceed turn left into Hector Peterson Avenue proceed to Lusaka at Trafic Circle on Konyane Street offload and load and get back to Hector Peterson Road proceed into Hector Peterson Avenue proceed past Kgarara Avenue on the left proceed past Tepanyeko Avenue on the right proceed pick - up at corner at Tshukudu street next to Victory General Dealer proceed past Meetsee – A – Bophelo Primary School on the right proceed past Benjamin Seema street proceed past Maswanganye street proceed past Benjamin Seema street on the right proceed Shubane Street on the left past Napasadi Street on the right proceed past the clinic on the left past Ndwandwa Street on the right past Rev. Smith Street on the right turn left into Hans Strydjom proceed past Shilovane Street proceed past Mohwelere street / Hintercand Avenue and Vista University Campus on the right proceed past Hartherland Landfill Road on the left proceed past Nellmapuis on the right proceed past Alwyn street on the right proceed past Pretoria road (104) proceed and turn right into the N4 Pretoria highway past Gateway industrial park on the right proceed to Simon Vermooten drive off- ramp on the left past Rousseau road off - ramp on the left past Watermever street off -ramp on the left proceed past CSIR on the left and turn left into the (N1) Johannesburg proceed past the King highway bridge proceed past Meiring Nause (M6) off - ramp on the laft proceed past Lynnwood road off- ramp on the left past Garsfontein road bridge (M10) proceed past Rigel Avenue off-ramp on the left proceed past OR Tambo International Airport (21) proceed at (M18) Botha Avenue. From (N1) Johannesburg South proceed on (M18) Botha Avenue and turn right into Alexandra roads proceed past Jean Avenue proceed past Agri company offices on the right offload and load proceed and turn left into john Vooster Drive (M17) proceed past the engine garage on the right proceed past the highveld Spar shopping centre on the right offload and load proceed past Golf Estate on the left offload and load proceed past Golf Estate on the left offload and load past Damelin College on the right on the right and proceed past Nellmapius Raod and turn right into South downs Mall drop off and load proceed and back with John Vooster Drive (M17) to the CBD Taxi Rank, Centurion Drop Off. RETURN JOURNEY

Pick- up from the CBD Taxi Rank in Centurion turn right into Lechen Avenue and turn right into South Street past Continental Tyres and Tiger Wheel and tyre and turn right into Heuwel Street proceed and turn left into John Vooster Drive 0(M17) proceed past the Centurion gate Mall and turn left into (N1) Polokwane Highway and proceed in the same route in reverse and drop – off Lusaka at the Traffic Circle on Kenyana street.

7.1.1.7. MAMELODI DENNEBOOM TAXI RANK (Origin), Daveyton Square (Daveyton Square) (Destination) -GPTSH(MALLDTA) 2113(1001KB1000P610195630)From Mahube Maxcity Taxi Rank turn left into M8 proceed to Hans Strydom (Solomon Mahlangu) M10 road load and offload, pass Vista University load and offload proceed to Nellmaphius load and offload proceed to Trade Centre Six Fountains load and offload , proceed turn left into Graham road M6 (Onbekend), proceed pass Silverlakes offload and turn into R25 load and offload , proceed pass Wellbekend Police Station load and offload, turn left into R50 Delmas road proceed and turn right into Hollfontein road proceed into Ethwathwa proceed into Esselen street load and offload, proceed into the Circle turn left and proceed into SquareTaxi Rank load and offload using the same route back to Mamelodi Maxcity Taxi Rank.

On return:From Square Mall Taxi Rank turn right into Esselen street straight to the Circle Jan Heald street proceed straight to Kingsway road and turn right into Pretoria R51, proceed straight into M44 Bronkhorspruit road and turn left into Pamona M32, proceed straight into R24 and turn right, proceed into R21 to N1 North, proceed into N4 East ramp, proceed into Watermeyer off ramp North, proceed straight into Watloo road over Masakhane Bridge into Tsamaya turn right into Denneboom Taxi Rank load and offload, proceed into Tsamaya turn right and proceed to Mahube Maxcity Taxi Rank, turn back using the same route to Daveyton Square Taxi Rank.

From Square Mall Taxi Rank turn right into Esselen street straight to the Circle Jan Heald street proceed straight to Kingsway road and turn right straight to Springs road R51 turn right into M44 Bronkhorspruit road, turn left into M32 Pamona road, proceed into R23 and proceed into R21 to N1 North, proceed into Stormvoel offramp, proceed and turn right into Stormvoel road, proceed into baviaanspoort and turn left and proceed turn right into Eastlynn Satelite Taxi rank load and offload, proceed into Stormvoel road proceed load and offload pass Eersterust load and offload, proceed into Denlyn Satelite Taxi Rank load and offload, proceed into Tsamaya road turn right into Denneboom Taxi Rank load and offload, proceed to Mahube Maxcity Taxi Rank.

- 7.1.1.8. MAMELODI DENNEBOOM TAXI RANK (Origin), Akasia (Northern Pretoria) (Destination) -GPTSH(MALLDTA)2012(1001KB1201GG00170129)MAMELODI TO WONDERPARK FROM MAMELODI EAST TAXI RANK(MAHUBE) TURN RIGHT INTO HANS STRYDJOM, TURN LEFT INTO BAVIAANSPOORT WEG, PROCEED INTO ZAMBESI DRIVE, PROCEED PASS KOLONADE SHOPPING COMPLEX OFFLOADING, PROCEED PASS SINOVILLE. OFFLOAD AND PROCEED PASS WONDERBOOM STATION, OFFLOAD AND TURN LEFT INTO GERITZ MARITZ STREET, PROCEED AND TURN LEFT INTO BRITS ROAD, PROCEED AND TURN RIGHT INTO WONDERPARK SHOPPING CENTRE. OFFLOAD AND LOAD, RETURN BACK TO MAMELODI EAST (MAHUBE) TAXI RANK USING THE SAME ROUTE.
- 7.1.1.9. DENNEBOOM STATION MAIN TAXI RANK (Origin), Monsterloos (Greater Groblersdal Rural) (Destination) -GPTSH(MALLDTA)2011(1001MY520B5S10170127)FROM DENNEBOOM TAXI RANK VIA TSAMAYA ROAD, TURN LEFT AT HANS STRYDJOM ROAD, PROCEED AND JOIN R573 ROAD, TURN RIGHT AT MOLOTO ROAD, PROCEED STRAIGHT PAST KWAMHLANGA, TURN RIGHT AT MOTETI ROAD PAST PHILADELPHIA HOSPITAL. TURN LEFT AT R25 ROAD, PROCEED RIGHT AT R33 ROAD AND PROCEED PAST GROBLERSOAL THROUGH JAN VAN RIEBECK STREET, TURN LEFT AT MOTETEMA ROAD, PROCEED PAST MOTETEMA, PROCEED PAST TAFELKOP, TURN RIGHT AT R759 ROAD PROCEED AND GET INTO MONSERLUS TAXI RANK, OFFLOAD AND LOAD RETURN BACK TO DENNEBOOM TAXI RANK USING THE SAME ROUTE.

- 7.1.1.1 DENNEBOOM STATION MAIN TAXI RANK (Origin), BELLE OMBRE MAIN TAXI RANK (Destination) -GPTSH(MALLDTA)2001(1001MY1001R900056743)FROM DENNEBOOM STATION MAIN TAXI RANK, LOAD, TURN LEFT INTO TSAMAYA ROAD, PROCEED INTO STORMVOEL ROAD, PROCEED TO WATLOO STATION, OFFLOAD AND LOAD, PROCEED TO EERSTERUS STATION, OFFLOAD AND LOAD, PROCEED TO EASTLY SHOPPING CENTER, OFFLOAD AND LOAD, PROCEED AND TURN LEFT INTO C.R SWART AVENUE, PROCEED TO KILNER PARK SHOPPING CENTER, OFFLOAD AND LOAD, PROCEED AND TURN RIGHT INTO SOUTPANSBERG ROAD, OFFLOAD AND LOAD, PROCEED TO QUEENSWOOD SHOPPING CENTER, OFFLOAD AND LOAD, PROCEED TO RIETEN DALE OLD AGE HOSPITAL, OFFLOAD AND LOAD, PROCEED STRAIGHT INTO DOCTOR SAVAGE ROAD, TURN RIGHT INTO BLOED STREET, PROCEED TO BLOED STREET TAXI RANK, OFFLOAD, PROCEED AND TURN RIGHT INTO JERUSALEM STREET, OFFLOAD, TURN RIGHT INTO BOOM STREET, OFFLOAD, PROCEED TO MARABASTAD/BELLE OMBRE MAIN TAXI RANK, OFFLOAD AND LOAD, RETURN BACK USING THE SAME ROUTE.
- 7.1.1.1 DENNEBOOM STATION MAIN TAXI RANK (Origin), FALBANK MAIN TAXI RANK* (Destination) -GPTSH(MALLDTA)2008.INP(1001MY10021S00056759)FROM DENNEBOOM STATION MAIN TAXI RANK, LOAD, TURN RIGHT INTO TSAMAYA ROAD, PROCEED AND TURN LEFT INTO HANS STRYDOM STREET, PROCEED STRAIGHT INTO R573, PROCEED AND TURN RIGHT INTO MOLOTO ROAD, PROCEED TO MOLOTO VILLAGE, OFFLOAD, PROCEED AND TURN INTO R568, PROCEED AND TURN LEFT INTO VALBANK ROAD, PROCEED AND TURN RIGHT INTO VALBANK MAIN TAXI RANK. OFFLOAD AND LOAD.

RETURN BACK USING SAME ROUTE

7.1.1.1 DENNEBOOM STATION MAIN TAXI RANK (Origin), KWANDEBELE – KWA MHLANGA MAIN TAXI RANK* (Destination) - GPTSH(MALLDTA)2007.INP(1001MY10021R00056758)FROM DENNEBOOM STATION MAIN TAXI RANK, LOAD, TURN RIGHT INTO TSAMAYA ROAD, PROCEED AND TURN LEFT INTO HANS STRYDOM ROAD, PROCEED STRAIGHT R573, PROCEED AND TURN RIGHT INTO MOLOTO ROAD, PROCEED AND TURN LEFT INTO KWA MHLANGA TAXI RANK, OFFLOAD AND LOAD.

RETURN BACK USING SAME ROUTE.

7.1.1.1 DENNEBOOM STATION MAIN TAXI RANK (Origin), MACHIDING MAIN TAXI RANK* (Destination) -GPTSH(MALLDTA)2006.INP(1001MY10021Q00056755)FROM DENNEBOOM STATION MAIN TAXI RANK, LOAD, TURN RIGHT INTO TSAMAYA ROAD, TURN LEFT INTO HANS STRYDOM ROAD, PROCEED STRAIGHT INTO R573, PROCEED AND TURN RIGHT INTO MOLOTO ROAD, PROCEED AND PASS KWA MHLANGA, PROCEED AND TURN RIGHT INTO DENILTON TAXI RANK, OFFLOAD ONLY, PROCEED AND TURN RIGHT INTO MOLOTO ROAD, PROCEED AND TURN LEFT INTO MACHIDING ROAD, PROCEED AND TURN RIGHT INTO MOLOTO ROAD, RIGHT INTO DENILTON TAXI RANK, OFFLOAD ONLY, PROCEED AND TURN RIGHT INTO MACHIDING MAIN TAXI RANK, OFFLOAD AND LOAD.

RETURN BACK USING SAME ROUTE:

7.1.1.1 DENNEBOOM STATION MAIN TAXI RANK (Origin), MAMELODI DENNEBOOM TAXI RANK (Destination) -GPTSH(MALLDTA)2004(1001MY1001KB00056750)FROM DENNEBOOM TAXI RANK, LOAD AND TURN RIGHT INTO TSAMAYA ROAD, OFFLOAD AND LOAD, PROCEED TO MAHUBE VALLEY, TURN RIGHT INTO BOKAMOSO ROAD, OFFLOAD AND LOAD, PROCEED AND TURN RIGHT INTO HECTOR PETERSON STREET, OFFLOAD AND LOAD, PROCEED AND TURN LEFT INTO TSAMAYA ROAD, OFFLOADN AND LOAD ALONG THE WAY, AND TURN LEFT INTO DENNEBOOM TAXI RANK, OFFLOAD AND LOAD.

RETURN USING SAME ROUTE

- 7.1.1.1 DENNEBOOM STATION MAIN TAXI RANK (Origin), MAMELODI DENNEBOOM TAXI RANK (Destination) -GPTSH(MALLDTA)2005(1001MY1001KB00056751)FROM DENNEBOOM TAXI RANK TURN RIGHT INTO TSAMAYA ROAD, PROCEED AND TURN RIGHT INTO SHILOVANE STREET, PROCEED AND TURN LEFT INTO HANS STRYDOM STREET, PROCEED AND TURN RIGHT INTO HECTOR PETERSON, PROCEED AND PASS PHASE 5 SECTION, PROCEED TO SECTION 11, OFFLOAD AND LOAD, PROCEED TO SECTION EXTENTION 22, OFFLOAD AND LOAD AFTER TRAFFIC CIRCLE MAKE A U-TURN INTO HECTOR PETERSON AND RETURN USING THE SAME ROUTE.
- 7.1.1.1 DENNEBOOM STATION MAIN TAXI RANK (Origin), MAMELODI DENNEBOOM TAXI RANK (Destination) -GPTSH(MALLDTA)2003(1001MY1001KB00056749)FROM DENNEBOOM TAXI RANK LOAD AND PROCEED AND TURN RIGHT INTO TSAMAYA, PROCEED AND TURN RIGHT INTO BUFFERZONE SECTION, OFFLOAD AND LOAD, PROCEED TO IKAGENG SECTION, OFFLOAD AND LOAD, PROCEED TO EXTENTION 6, OFFLOAD AND LOAD ALL THE WAY, PROCEED TO EXTENTION 5, OFFLOAD AND LOAD.

RETURN ROUTE, FROM EXTENTION 5 TO DENNEBOOOM, FROM EXTENTION FIVE LOAD, RETURN USING THE SAME ROUTE, LOADING AND OFFLOADNG ALL THE WAY.

7.1.1.1 DENNEBOOM STATION MAIN TAXI RANK (Origin), Pretorius & Van Der Waldt (Pretorius & Van Der Waldt) (Destination) - GPTSH(MALLDTA)2002(1001MY1000L800056748)FROM DENNEBOOM STATION MAIN TAXI RANK, LOAD, TURN LEFT INTO MASAKHANE ROAD, PROCEED STRAIGHT INTO WATLOO ROAD, TURN RIGHT INTO PRETORIA STREET, PROCEED TO SILVERTON, OFFLOAD AND LOAD, PROCEED STRAIGHT INTO CHURCH STREET, OFFLOAD AND LOAD, PROCEED AND TURN RIGHT INTO VAN DER WALT STREET, OFFLOAD AND LOAD.

RETURN ROUTE:

FROM PRETORIA VAN DER WALT STREET INFORMAL TAXI, LOAD, TURN RIGHT INTO BOOM STREET, TURN RIGHT INTO PRINSLOO STREET, PROCEED AND TURN LEFT INTO CHURCH STREET,...PROCEED USING THE SAME ROUTE BACK TO DENNEBOOM STATION MAIN TAXI RANK.

7.1.1.1 DENNEBOOM STATION MAIN TAXI RANK (Origin), BELLE OMBRE MAIN TAXI RANK (Destination) -GPTSH(MALLDTA)2001.A1(1001MY1001R900056746)FROM DENNEBOOM STATION MAIN TAXI RANK, LOAD, TURN LEFT INTO TSAMAYA ROAD, PROCEED INTO STORMVOEL ROAD, PROCEED TO WATLOO STATION, OFFLOAD AND LOAD, PROCEED TO EERSTERUS STATION, OFFLOAD AND LOAD, PROCEED TO EASTLY SHOPPING CENTER, OFFLOAD AND LOAD, PROCEED AND TURN LEFT INTO C.R SWART AVENUE, PROCEED INTO MICHEAL BRINK STREET, PROCEED TO VILLERIA, DROP OFF AN DLOAD, PROCEED TO GEZINA, DROP OFF AND LOAD, PROCEED AND TURN LEFT INTO MICHEAL BRINK STREET, PROCEED TO HF VERWOERD 9TH AVENUE, DROP OFF AND LOAD, TURN RIGHT INTO DOCTOR SAVAGE ROAD, PROCEED TO HF VERWOERD HOSPITAL, DROP OFF AND LOAD, PROCEED AND TURN RIGHT INTO BLOED STREET, PROCEED TO PRINSLOO TAXI RANK, OFFLOA, PROCEED AND TURN RIGHT INTO JERUSALEM STREET, PROCEED AND TURN RIGHT INTO BOOM STREET, OFFLOAD, PROCEED TO MARABASTAD/BELLE OMBRE MAIN TAXI RANK, OFFLOAD AND LOAD,

RETURN ROUTE:

FROM MARABASTAD/BELLE OMBRE MAIN TAXI RANK, LOAD, TURN LEFT INTO BOOM STREET, TURN LEFT INTO VOORTEKKER ROAD, PROCEED AND TURN RIGHT INTO FREDERIKA STREET, OFFLOAD AND LOAD, TURN RIGHT INTO FRATES STRET, PROCEED AND TURN LEFT INTO MICHAEL BRINK STREET, OFFLOAD AND LOAD,...CONTINUE USING SAME ROUTE AS TAKEN WHEN COMING TO BELLE OMBRE, ALL THE WAY BACK TO DENNEBOOM STATIO MAIN TAXI RANK.

1) AOGPGP0120893 2) NB KABINI 8211230991080 6	 1718 FLAMINGO BLDG, EERSTE FABRIEK, TSHWANE, 0122 Mamelodi Local Long Distance Taxi Association
4) not available New OL	5) 1 x 15 (Seating)
6)	Gazette Number: GPGTSHW816 (13 Dec 2016)

7.1.) Proposed List of Routes

7.1.1.) Minibus taxi-type service

7.1.1.1. DENNEBOOM STATION MAIN TAXI RANK (Origin), BELLE OMBRE MAIN TAXI RANK (Destination) -GPTSH(MALLDTA)2001.A1(1001MY1001R900056746)FROM DENNEBOOM STATION MAIN TAXI RANK, LOAD, TURN LEFT INTO TSAMAYA ROAD, PROCEED INTO STORMVOEL ROAD, PROCEED TO WATLOO STATION, OFFLOAD AND LOAD, PROCEED TO EERSTERUS STATION, OFFLOAD AND LOAD, PROCEED TO EASTLY SHOPPING CENTER, OFFLOAD AND LOAD, PROCEED AND TURN LEFT INTO C.R SWART AVENUE, PROCEED INTO MICHEAL BRINK STREET, PROCEED TO VILLERIA, DROP OFF AN DLOAD, PROCEED TO GEZINA, DROP OFF AND LOAD, PROCEED AND TURN LEFT INTO HF VERWOERD 9TH AVENUE, DROP OFF AND LOAD, TURN RIGHT INTO DOCTOR SAVAGE ROAD, PROCEED TO HF VERWOERD HOSPITAL, DROP OFF AND LOAD, PROCEED AND TURN RIGHT INTO BLOED STREET, PROCEED TO PRINSLOO TAXI RANK, OFFLOA, PROCEED AND TURN RIGHT INTO JERUSALEM STREET, PROCEED AND TURN RIGHT INTO BOOM STREET, OFFLOAD, PROCEED TO MARABASTAD/BELLE OMBRE MAIN TAXI RANK, OFFLOAD AND LOAD,

RETURN ROUTE:

FROM MARABASTAD/BELLE OMBRE MAIN TAXI RANK, LOAD, TURN LEFT INTO BOOM STREET, TURN LEFT INTO VOORTEKKER ROAD, PROCEED AND TURN RIGHT INTO FREDERIKA STREET, OFFLOAD AND LOAD, TURN RIGHT INTO FRATES STRET, PROCEED AND TURN LEFT INTO MICHAEL BRINK STREET, OFFLOAD AND LOAD,...CONTINUE USING SAME ROUTE AS TAKEN WHEN COMING TO BELLE OMBRE, ALL THE WAY BACK TO DENNEBOOM STATIO MAIN TAXI RANK.

7.1.1.2. DENNEBOOM STATION MAIN TAXI RANK (Origin), Pretorius & Van Der Waldt (Pretorius & Van Der Waldt)

(Destination) - GPTSH(MALLDTA)2002(1001MY1000L800056748)FROM DENNEBOOM STATION MAIN TAXI RANK, LOAD, TURN LEFT INTO MASAKHANE ROAD, PROCEED STRAIGHT INTO WATLOO ROAD, TURN RIGHT INTO PRETORIA STREET, PROCEED TO SILVERTON, OFFLOAD AND LOAD, PROCEED STRAIGHT INTO CHURCH STREET, OFFLOAD AND LOAD, PROCEED AND TURN RIGHT INTO VAN DER WALT STREET, OFFLOAD AND LOAD.

RETURN ROUTE:

FROM PRETORIA VAN DER WALT STREET INFORMAL TAXI, LOAD, TURN RIGHT INTO BOOM STREET, TURN RIGHT INTO PRINSLOO STREET, PROCEED AND TURN LEFT INTO CHURCH STREET,...PROCEED USING THE SAME ROUTE BACK TO DENNEBOOM STATION MAIN TAXI RANK.

7.1.1.3. DENNEBOOM STATION MAIN TAXI RANK (Origin), MAMELODI DENNEBOOM TAXI RANK (Destination) -GPTSH(MALLDTA)2003(1001MY1001KB00056749)FROM DENNEBOOM TAXI RANK LOAD AND PROCEED AND TURN RIGHT INTO TSAMAYA, PROCEED AND TURN RIGHT INTO BUFFERZONE SECTION, OFFLOAD AND LOAD, PROCEED TO IKAGENG SECTION, OFFLOAD AND LOAD, PROCEED TO EXTENTION 6, OFFLOAD AND LOAD ALL THE WAY, PROCEED TO EXTENTION 5, OFFLOAD AND LOAD.

RETURN ROUTE, FROM EXTENTION 5 TO DENNEBOOOM, FROM EXTENTION FIVE LOAD, RETURN USING THE SAME ROUTE, LOADING AND OFFLOADNG ALL THE WAY.

7.1.1.4. DENNEBOOM STATION MAIN TAXI RANK (Origin), MAMELODI DENNEBOOM TAXI RANK (Destination) -GPTSH(MALLDTA)2004(1001MY1001KB00056750)FROM DENNEBOOM TAXI RANK, LOAD AND TURN RIGHT INTO TSAMAYA ROAD, OFFLOAD AND LOAD, PROCEED TO MAHUBE VALLEY, TURN RIGHT INTO BOKAMOSO ROAD, OFFLOAD AND LOAD, PROCEED AND TURN RIGHT INTO HECTOR PETERSON STREET, OFFLOAD AND LOAD, PROCEED AND TURN LEFT INTO TSAMAYA ROAD, OFFLOADN AND LOAD ALONG THE WAY, AND TURN LEFT INTO DENNEBOOM TAXI RANK, OFFLOAD AND LOAD.

RETURN USING SAME ROUTE

7.1.1.5. DENNEBOOM STATION MAIN TAXI RANK (Origin), MAMELODI DENNEBOOM TAXI RANK (Destination) -GPTSH(MALLDTA)2005(1001MY1001KB00056751)FROM DENNEBOOM TAXI RANK TURN RIGHT INTO TSAMAYA ROAD, PROCEED AND TURN RIGHT INTO SHILOVANE STREET, PROCEED AND TURN LEFT INTO HANS STRYDOM STREET, PROCEED AND TURN RIGHT INTO HECTOR PETERSON, PROCEED AND PASS PHASE 5 SECTION, PROCEED TO SECTION 11, OFFLOAD AND LOAD, PROCEED TO SECTION EXTENTION 22, OFFLOAD AND LOAD AFTER TRAFFIC CIRCLE MAKE A U-TURN INTO HECTOR PETERSON AND RETURN USING THE SAME ROUTE.

7.1.1.6. DENNEBOOM STATION MAIN TAXI RANK (Origin), MACHIDING MAIN TAXI RANK* (Destination) -GPTSH(MALLDTA)2006.INP(1001MY10021Q00056755)FROM DENNEBOOM STATION MAIN TAXI RANK, LOAD, TURN RIGHT INTO TSAMAYA ROAD, TURN LEFT INTO HANS STRYDOM ROAD, PROCEED STRAIGHT INTO R573, PROCEED AND TURN RIGHT INTO MOLOTO ROAD, PROCEED AND PASS KWA MHLANGA, PROCEED AND TURN RIGHT INTO DENILTON TAXI RANK, OFFLOAD ONLY, PROCEED AND TURN RIGHT INTO MOLOTO ROAD, PROCEED AND TURN LEFT INTO MACHIDING ROAD, PROCEED AND TURN RIGHT INTO MOLOTO ROAD, RIGHT INTO DENILTON TAXI RANK, OFFLOAD ONLY, PROCEED AND TURN RIGHT INTO MACHIDING MAIN TAXI RANK, OFFLOAD AND LOAD.

RETURN BACK USING SAME ROUTE:

7.1.1.7. DENNEBOOM STATION MAIN TAXI RANK (Origin), KWANDEBELE – KWA MHLANGA MAIN TAXI RANK* (Destination) - GPTSH(MALLDTA)2007.INP(1001MY10021R00056758)FROM DENNEBOOM STATION MAIN TAXI RANK, LOAD, TURN RIGHT INTO TSAMAYA ROAD, PROCEED AND TURN LEFT INTO HANS STRYDOM ROAD, PROCEED STRAIGHT R573, PROCEED AND TURN RIGHT INTO MOLOTO ROAD, PROCEED AND TURN LEFT INTO KWA MHLANGA TAXI RANK, OFFLOAD AND LOAD.

RETURN BACK USING SAME ROUTE.

7.1.1.8. DENNEBOOM STATION MAIN TAXI RANK (Origin), BELLE OMBRE MAIN TAXI RANK (Destination) -GPTSH(MALLDTA)2001(1001MY1001R900056743)FROM DENNEBOOM STATION MAIN TAXI RANK, LOAD, TURN LEFT INTO TSAMAYA ROAD, PROCEED INTO STORMVOEL ROAD, PROCEED TO WATLOO STATION, OFFLOAD AND LOAD, PROCEED TO EERSTERUS STATION, OFFLOAD AND LOAD, PROCEED TO EASTLY SHOPPING CENTER, OFFLOAD AND LOAD, PROCEED AND TURN LEFT INTO C.R SWART AVENUE, PROCEED TO KILNER PARK SHOPPING CENTER, OFFLOAD AND LOAD, PROCEED AND TURN RIGHT INTO SOUTPANSBERG ROAD, OFFLOAD AND LOAD, PROCEED TO QUEENSWOOD SHOPPING CENTER, OFFLOAD AND LOAD, PROCEED TO RIETEN DALE OLD AGE HOSPITAL, OFFLOAD AND LOAD, PROCEED STRAIGHT INTO DOCTOR SAVAGE ROAD,

TURN RIGHT INTO BLOED STREET, PROCEED TO BLOED STREET TAXI RANK, OFFLOAD, PROCEED AND TURN RIGHT INTO JERUSALEM STREET, OFFLOAD, TURN RIGHT INTO BOOM STREET, OFFLOAD, PROCEED TO MARABASTAD/BELLE OMBRE MAIN TAXI RANK, OFFLOAD AND LOAD, RETURN BACK USING THE SAME ROUTE.

7.1.1.9. DENNEBOOM STATION MAIN TAXI RANK (Origin), FALBANK MAIN TAXI RANK* (Destination) -GPTSH(MALLDTA)2008.INP(1001MY10021S00056759)FROM DENNEBOOM STATION MAIN TAXI RANK, LOAD, TURN RIGHT INTO TSAMAYA ROAD, PROCEED AND TURN LEFT INTO HANS STRYDOM STREET, PROCEED STRAIGHT INTO R573, PROCEED AND TURN RIGHT INTO MOLOTO ROAD, PROCEED TO MOLOTO VILLAGE, OFFLOAD, PROCEED AND TURN INTO R568, PROCEED AND TURN LEFT INTO VALBANK ROAD, PROCEED AND TURN RIGHT INTO VALBANK MAIN TAXI RANK. OFFLOAD AND LOAD.

RETURN BACK USING SAME ROUTE

7.1.1.1 DENNEBOOM STATION MAIN TAXI RANK (Origin), Monsterloos (Greater Groblersdal Rural) (Destination) -GPTSH(MALLDTA)2011(1001MY520B5S10170127)FROM DENNEBOOM TAXI RANK VIA TSAMAYA ROAD, TURN LEFT AT HANS STRYDJOM ROAD, PROCEED AND JOIN R573 ROAD, TURN RIGHT AT MOLOTO ROAD, PROCEED STRAIGHT PAST KWAMHLANGA, TURN RIGHT AT MOTETI ROAD PAST PHILADELPHIA HOSPITAL. TURN LEFT AT R25 ROAD, PROCEED RIGHT AT R33 ROAD AND PROCEED PAST GROBLERSOAL THROUGH JAN VAN RIEBECK STREET, TURN LEFT AT MOTETEMA ROAD, PROCEED PAST MOTETEMA, PROCEED PAST TAFELKOP, TURN RIGHT AT R759 ROAD PROCEED AND GET INTO MONSERLUS TAXI RANK, OFFLOAD AND LOAD RETURN BACK TO DENNEBOOM TAXI RANK USING THE SAME ROUTE.

- 7.1.1.1 MAMELODI DENNEBOOM TAXI RANK (Origin), Akasia (Northern Pretoria) (Destination) -GPTSH(MALLDTA)2012(1001KB1201GG00170129)MAMELODI TO WONDERPARK FROM MAMELODI EAST TAXI RANK(MAHUBE) TURN RIGHT INTO HANS STRYDJOM, TURN LEFT INTO BAVIAANSPOORT WEG, PROCEED INTO ZAMBESI DRIVE, PROCEED PASS KOLONADE SHOPPING COMPLEX OFFLOADING, PROCEED PASS SINOVILLE. OFFLOAD AND PROCEED PASS WONDERBOOM STATION, OFFLOAD AND TURN LEFT INTO GERITZ MARITZ STREET, PROCEED AND TURN LEFT INTO BRITS ROAD, PROCEED AND TURN RIGHT INTO WONDERPARK SHOPPING CENTRE. OFFLOAD AND LOAD, RETURN BACK TO MAMELODI EAST (MAHUBE) TAXI RANK USING THE SAME ROUTE.
- 7.1.1.1 MAMELODI DENNEBOOM TAXI RANK (Origin), Daveyton Square (Daveyton Square) (Destination) -GPTSH(MALLDTA) 2113(1001KB1000P610195630)From Mahube Maxcity Taxi Rank turn left into M8 proceed to Hans Strydom (Solomon Mahlangu) M10 road load and offload, pass Vista University load and offload proceed to Nellmaphius load and offload proceed to Trade Centre Six Fountains load and offload , proceed turn left into Graham road M6 (Onbekend), proceed pass Silverlakes offload and turn into R25 load and offload , proceed pass Wellbekend Police Station load and offload, turn left into R50 Delmas road proceed and turn right into Hollfontein road proceed into Ethwathwa proceed into Esselen street load and offload, proceed into the Circle turn left and proceed into SquareTaxi Rank load and offload using the same route back to Mamelodi Maxcity Taxi Rank. On return:From Square Mall Taxi Rank turn right into Esselen street straight to the Circle Jan Heald street proceed straight to Kingsway road and turn right into Pretoria R51, proceed straight into M44 Bronkhorspruit road and turn left into

Pamona M32, proceed straight into R24 and turn right, proceed into R21 to N1 North, proceed into N4 East ramp, proceed into Watermeyer off ramp North, proceed straight into Watloo road over Masakhane Bridge into Tsamaya turn right into Denneboom Taxi Rank load and offload, proceed into Tsamaya turn right and proceed to Mahube Maxcity Taxi Rank, turn back using the same route to Daveyton Square Taxi Rank.

From Square Mall Taxi Rank turn right into Esselen street straight to the Circle Jan Heald street proceed straight to Kingsway road and turn right straight to Springs road R51 turn right into M44 Bronkhorspruit road, turn left into M32 Pamona road, proceed into R23 and proceed into R21 to N1 North, proceed into Stormvoel offramp, proceed and turn right into Stormvoel road, proceed into baviaanspoort and turn left and proceed turn right into Eastlynn Satelite Taxi rank load and offload, proceed into Stormvoel road proceed load and offload pass Eersterust load and offload, proceed into Denlyn Satelite Taxi Rank load and offload, proceed into Tsamaya road turn right into Denneboom Taxi Rank load and offload, proceed to Mahube Maxcity Taxi Rank.

7.1.1.1 MAHUBE VALLEY (MAMELODI EAST) (Origin), CENTURION CBD MAIN TAXI RANK (Destination) -

GPTSH(MALLDTA)2114(1000PR1001U900195631)From Mahube Maxcity Taxi Rank turn left to Hans Strydjom Road proceed turn left into Hector Peterson Avenue proceed to Lusaka at Trafic Circle on Konyane Street offload and load and get back to Hector Peterson Road proceed into Hector Peterson Avenue proceed past Kgarara Avenue on the left proceed past Tepanyeko Avenue on the right proceed pick – up at corner at Tshukudu street next to Victory General Dealer proceed past Meetsee – A – Bophelo Primary School on the right proceed past Benjamin Seema street proceed past Maswanganye street proceed past Benjamin Seema street on the right proceed street on the left past Napasadi Street on the right proceed past the clinic on the left past Ndwandwa Street on the right past Rev. Smith Street on the right turn left into Hans Strydjom proceed past Shilovane Street proceed past Mohwelere street / Hintercand Avenue and Vista University Campus on the right proceed past Hartherland Landfill Road on the left proceed and turn right Nellmapuis on the right proceed past Alwyn street on the right proceed past Pretoria road (104) proceed and turn right 287

into the N4 Pretoria highway past Gateway industrial park on the right proceed to Simon Vermooten drive off- ramp on the left past Rousseau road off – ramp on the left past Watermeyer street off –ramp on the left proceed past CSIR on the left and turn left into the (N1) Johannesburg proceed past the King highway bridge proceed past Meiring Nause (M6) off – ramp on the laft proceed past Lynnwood road off- ramp on the left past Garsfontein road bridge (M10) proceed past Rigel Avenue off-ramp on the left proceed past OR Tambo International Airport (21) proceed at (M18) Botha Avenue. From (N1) Johannesburg South proceed on (M18) Botha Avenue and turn right into Alexandra roads proceed past Jean Avenue proceed past Agri company offices on the right offload and load proceed and turn left into john Vooster Drive (M17) proceed past Golf Estate on the left offload and load proceed past Golf Estate on the left offload and load proceed past Golf Estate on the right offload and load proceed past Meiring Naul I drop off and load proceed and turn right into South downs Mall drop off RETURN JOURNEY

Pick- up from the CBD Taxi Rank in Centurion turn right into Lechen Avenue and turn right into South Street past Continental Tyres and Tiger Wheel and tyre and turn right into Heuwel Street proceed and turn left into John Vooster Drive 0(M17) proceed past the Centurion gate Mall and turn left into (N1) Polokwane Highway and proceed in the same route in reverse and drop – off Lusaka at the Traffic Circle on Kenyana street.

- 7.1.1.1 DENNEBOOM/MAMELODI EAST TAXI RANK (Origin), DENNEBOOM/MAMELODI MAIN TAXI RANK (Destination) -GPTSH(MALLDTA)2115(1001QA1001P900195634)Dennboom into Tsamaya road and turn left and proceed into Stormvoel road proceed and pass Eersterus load and offload and proceed straight to East Lynn load and offload and proceed into Traffic Circle turn right into Fry Street proceed and turn left into Benswart Street proceed into Cordonia street offload and load proceed into Waverley Mall load and offload turn left into Heritzog proceed into Frates road and turn left load and offload proceed into Benswart Street turn right load and offload proceed into Voortrekker road load and offload proceed into Lavender road pass Wonderboom Junction load and offload proceed into Fred Nicholson Street load and offload proceed pass Eugen Marais Hospital load and offload proceed cross Voortrekker road load and offload turn right into Hendrick Verwoed Drive proceed and turn left into Benswart road load and offload proceed and turn left into Stormvoel road load and offload proceed pass EastLynn load and offload pass Eersterus load and offload proceed into Denneboom.
- 7.1.1.1 MAHUBE VALLEY (MAMELODI EAST) (Origin), Akasia (Northern Pretoria) (Destination) -GPTSH(MALLDTA)2012A1(1000PR1201GG00195633)From Mamelodi East Taxi Rank (Mahube) turn left into Tsamaya Drive proceed at Balebogeng turn right into Cross Street proceed turn left into Ledwaba street proceed turn left into Sibande street proceed turn left into Tsomo Street proceed at the Traffic Circle turn left into Shabangu Street proceed at Maseko temporary allocated Taxi Rank load and turn right into Pitje Street proceed at Traffic Circle turn left into Sekhukhune Street proceed at Traffic Circle turn left into Maphalla Street proceed at Traffic Circle load and turn left into Denneboom Drive proceed turn right at Stormvoel Road proceed turn right Jan Cotzee Street proceed at Spar Shopping Centre offload proceed at Baviaan Road turn right proceed turn left into Zambezi Drive using our original Road to Akasia and back.
- 7.1.1.1 DENNEBOOM STATION MAIN TAXI RANK (Origin), BRONKHORSPRUIT MAIN TAXI RANK (Destination) -GPTSH(MALLDTA)2010.INP(1001MY10020800056761)FROM DENNEBOOM STATION MAIN TAXI RANK, LOAD, TURN LEFT INTO MASAKHANE ROAD, PROCEED STRAIGHT INTO WATLOO ROAD, TURN LEFT INTO CHURCH STREET, PROCEED SILVERTON, PROCEED INTO PRETORIA STREET, LOAD, PROCEED AND TURN LEFT INTO KRUGER STREET, PROCEED AND TURN RIGHT INTO BRONKHOSPRUIT MAIN TAXI RANK, OFFLAOD AND LOAD,

RETURN USING THE SAME ROUTE.

7.1.1.1 DENNEBOOM STATION MAIN TAXI RANK (Origin), CENTURION CBD MAIN TAXI RANK (Destination) -GPTSH(MALLDTA)2117(1001MY1001U900195637)From DenneboomTaxi rank turn left into Tsamaya Road proceed at Masakhane Bridge ¡V turn left into Watloo road proceed and join Watermeyer road, turn right into N4 highway proceed and turn left into N1 Johannesburg highway ¡V proceed until John Vorster Drive offramp ¡V proceed until Lenchen Avenue North ¡V turn right and turn left into Centurion Taxi Rank and return (Back to Denneboom) turn into South street and turn left into Hendrick Verwoed (R25)street change into John Vorster drive Witbank and proceed / turn left into Watermeyer road ¡V change into Watloo road and turn left into Zasm road into Denneboom Taxi Rank. fæ ALTENATIVE ROAD FROM DENNEBOOM TO CENTURION TAXI RANK

From Denneboom Taxi rank turn left to Tsamaya road, proceed straight to Sternvoort Road _iV turn left into Petrolium road, proceed, turn right to Watloo Road, turn left into Pretoria Road proceed and turn right into Hans Strydjom road _iV proceed straight and join Delmas road join Littleton road _iV turn right into Centurion Taxi rank _iV offload and load turn right into Botha street, again go back to Denneboom Taxi Rank in Mamelodi using the same route. fæ ALTENATIVE ROAD FROM CENTURION TO DENNEBOOM TAXI RANK

Turn left into Botha Ave, proceed turn right into M10, left into Sunderland Ridge, proceed to M10 Garsfontein, proceed pass R21, proceed pass M29 proceed pass M57, proceed pass M50 Delmas Road, proceed pass M33 into Lynwood Ridge, proceed pass M30 into Menlyn proceed pass Gildah Street proceed pass S. T. Barnard Road proceed pass M11 Atterbury Road proceed pass M6 Onbekend Road, proceed pass Silverlake, proceed to Circle pass over N4 Witbank Highway turn into Pretoria Road, proceed turn left into Simon Vermoeten Road ¡V proceed into Watlooo Road and turn into right into Tsamaya Road into Denneboom Taxi Rank.

7.1.1.1 Eerste Fabrieke (Eerste Fabrieke Station) (Origin), NELLMAPIUS MAIN TAXI RANK (Destination) -

GPTSH(MALLDTA)2116(1000PP1001Q900195635)EERSTE FABRIEKE TAXI RANK TO LUSAKA VIA NELLMAPUIS From Eerste Fabrieke Taxi rank proceed turn left into Alwyn Street load and offload proceed into Traffic circle load and offload turn left into Hanstrydom road load and offload proceed turn right into Hatherley road load and offload proceed into Hatherley Cemetry and surrounding sections (Areas) load and offload turn and return back to Hanstrydom turn right proceed load and offload proceed turn right into Mohwelere Street load and offload proceed turn right to Hanstrydom proceed load and offload into Mahube Valley Maxcity proceed to StoffelPark load and offload return using the same route to Eerste Fabrieke Station.

1) AOGPGP0120893 2) VS APHANE 7209156	3) 4744 EXT3, REFILWE-CULLINAN, TSHWANE, 1000
8	REFILWE CULLINAN TAXI ASSOCIATION
4) not available New OL6)	5) 1 x 15 (Seating) Gazette Number: GPGTSHW816 (13 Dec 2016)

7.1.) Proposed List of Routes

7.1.1.) Minibus taxi-type service

- 7.1.1.1. REFILWE MAIN TAXI RANK (Origin), RAYTON SHOPPING CENTRE INFORMAL TAXI RANK (Destination) -GPTSHRECUTA3202(1001SQ1001SS00054054)FROM REFILWE MAIN TAXI RANK, LOAD, RIGHT INTO RUMO DRIVE, PROCEED AND TURN RIGHT INTO R513 SOUTH, PROCEED TO FOURWAYS MOTOR GERAGE, OFF LOAD AND LOAD, PROCEED STRAIGHT INTO R515 SOUTH, TURN LEFT INTO MAGALIESOORD ROAD, OFFLOAD AND LOAD, PROCEED INTO MAGALIESOORD REHABILITATION CENTER, OFF LOAD AND LOAD, PROCEED TO R515 SOUTH, TURN LEFT INTO ZONDERWATER COLLEGE, OFF LOAD AND LOAD, PROCEED BACK ONTO R515 SOUTH, PROCEED AND TURN LEFT INTO RAYTON PICK N PAY, OFFLOAD AND LOAD, PROCEED BACK AND TURN RIGHT ONTO R515, PROCEED AND INTO RAYTON SHOPPING CENTRE, OFF LOAD AND LOAD, BACK USING THE SAME ROUTE.
- 7.1.1.2. REFILWE MAIN TAXI RANK (Origin), ZONDERWATER HOSPITAL INFORMAL TAXI RANK (Destination) -GPTSHRECUTA3203(1001SQ1001ST00054055)FROM REFILWE MAIN TAXI RANK , LOAD, TURN RIGHT INTO RUMO DRIVE, PROCEED AND TURN LEFT INTO R513 NORTH, TURN LEFT INTO TWEEFONTEIN ROAD, OFFLOAD AND LOAD, PROCEED AND TURN LEFT INTO M10 SOUTH, OFF LOAD AND LOAD, PROCEED TO BYNESPOORT, OFF LOAD AND LOAD, PROCEED AND TURN LEFT INTO R513 EAST, OFF LOAD AND LOAD, PROCEED TO PREMIER MINE HOSTEL OFF LOAD AND LOAD, PROCEED AND TURN RIGHT INTO SHOPPING CENTRE, OFF LOAD AND LOAD, PROCEED AND TURN RIGHT INTO R513, EAST, PROCEED TO FOURWAYS MOTORS GERAGE, OFF LOAD AND LOAD, TURN RIGHT INTO R515 SOUTH, OFFLOAD AND LOAD PROCEED AND TURN RIGHT INTO ZONDERWATER HOSPITAL INFORMAIL TAXI RANK, OFF LOAD AND LOAD

BACK TO REFILWE USING THE SAME ROUTE.

- 7.1.1.3. REFILWE MAIN TAXI RANK (Origin), RETHABISENG INFORMAL TAXI RANK (Destination) -GPTSHRECUTA3204(1001SQ1001SU00054057)FROM REFILWE MAIN TAXI RANK, LOAD, TURN RIGHT INTO RUMO DRIVE, PROCEED AND TURN RIGHT INTO R513 SOUTH, PROCEED FOURWAYS MOTORS, OFFLOAD AND LOAD, TURN LEFT INTO R513 EAST, PROCEED STAIGHT AND CROSS OVER R568, PROCEED TO RETHABISENG INFORMAL TAXI RANK, OFF LOAD AND LOAD, AND BACK USING THE SAME ROUTE.
- 7.1.1.4. REFILWE MAIN TAXI RANK (Origin), DENNEBOOM STATION MAIN TAXI RANK (Destination) -GPTSHRECUTA3205(1001SQ1001MY00054058)FROM REFILWE MAIN TAXI RANK, LOAD, TURN RIGHT INTO RUMO DRIVE, PROCEED AND TURN RIGHT INTO R513 SOUTH, PROCEED TO FOURWAY MOTORS, OFFLOAD AND LOAD, TURN RIGHT INTO R513 WEST, PROCEED AND TURN LEFT INTO M10 SOUTH, OFF LOAD AND LOAD, PROCEED AND TURN RIGHT INTO M8 (TSAMAYA ROAD), PROCEED AND OFFLOAD ONLY, PROCEED TURN LEFT INTO DENNEBOOM STATION MAIN TAXI RANK, OFF LOAD AND LOAD.

BACK USING THE SAME ROUTE.

7.1.1.5. CULLINAN SHOPPING CENTRE INFORMAL TAXI RANK (Origin), DENNEBOOM STATION MAIN TAXI RANK (Destination) - GPTSHRECUTA3206 (1001SV1001MY00054059)FROM CULLINAN SHOPPING CENTRE INFORMAL TAXI RANK, LOAD, TURN RIGHT INTO R513 EAST, PROCEED TO FOURWAYS MOTOR, LOAD AND OFFLOAD, TURN BACK INTO R513 WEST, PROCEED TO PREMIER MINE HOSTEL, OFF LOAD AND LOAD, PROCEED AND TURN LEFT INTO M10 SOUTH, OFF LOAD AND LOAD, PROCEED AND TURN RIGHT INTO M8 WEST (TSAMAYA ROAD), OFF LOAD ONLY, PROCEED AND TURN LEFT INTO DENNEBOOM STATION MAIN TAXI RANK, OFF LOAD AND LOAD RETURN BACK USING THE SAME ROUTE.

7.1.1.6. PREMIER MINE HOSTEL INFORMAL TAXI RANK (Origin), DENNEBOOM STATION MAIN TAXI RANK (Destination) -GPTSHRECUTA3207(1001SR1001MY00054060)FROM PREMIER MINE HOSTEL INFORMAL TAXI RANK, LOAD, TURN RIGHT INTO R513 WEST, PROCEED AND TURN LEFT INTO M10 SOUTH, OFF LOAD AND LOAD, PROCEED AND TURN RIGHT INTO M8 WEST (TSAMAYA ROAD), OFF LOAD ONLY, PROCEED AND TURN LEFT INTO DENNEBOOM STATION MAIN TAXI RANK, OFF LOAD AND LOAD,

RETURN BACK USING THE SAME ROUTE.

- 7.1.1.7. CULLINAN SHOPPING CENTRE INFORMAL TAXI RANK (Origin), BRONKHORSPRUIT MAIN TAXI RANK (Destination) - GPTSHRECUTA3209(1001SV1001QQ10054061)FROM CULLINAN SHOPPING CENTER INFORMAL TAXI RANK, LOAD, TURN RIGHT INTO R513 EAST, PROCEED AND TURN RIGHT INTO R568 SOUTH, LOAD AND OFFLOAD, PROCEED TURN RIGHT INTO BRONKHORSPRUIT MAIN TAXI RANK, OFF LOAD AND LOAD AND USE THE SAME ROUTE BACK
- 7.1.1.8. CULLINAN/ZONDERWATER INFORMAL TAXI RANK (Origin), SPRINGS MAIN TAXI RANK (Destination) -GPTSHRECUTA3210(1001SW1001OG10054062)FROM CULLINAN/ZONDERWATER COLLEGE INFORMAL TAXI RANK, LOAD, TURN LEFT INTO R515 SOUTH, PROCEED AND TURN RIGHT INTO R51, PROCEED ACROSS BAPSFONTEIN CROSSING, PROCEED AND PASS PETTIT TOWN, OFFLOAD, PROCEED TO SPRINGS AND TURN LEFT INTO R29, PROCEED UNDER RAILWAY BRIDGE AND TURN RIGHT INTO SPRINGS MAIN TAXI RANK, OFF LOAD AND LOAD.

RETURN BACK USING THE SAME ROUTE.

7.1.1.9. CULLINAN/ZONDERWATER INFORMAL TAXI RANK (Origin), BENONI STATION-LAKESIDE MAIN TAXI RANK (Destination) - GPTSHRECUTA3211(1001SW1001SY10054063)FROM CULLINAN/ZONDERWATER COLLEGE INFORMAL TAXI RANK, LOAD, TURN LEFT INTO R515 SOUTH, PROCEED AND TURN RIGHT INTO R51, PROCEED ACROSS BAPSFONTEIN CROSSING, PROCEED AND PASS PETTIT TOWN, OFFLOAD, PROCEED TO RYNFIELD, OFFLOAD, PROCEED INTO HEILDLEBURG ROAD, PROCEED AND TURN RIGHT TO BENONI CENTRAL STREET, OFFLOAD, TURN RIGHT INTO VOORTREKKER STREET, OFFLOAD, PROCEED AND TURN RIGHT INTO BENONI STATION-LAKE SIDE MAIN TAXI RANK, OFF LOAD AND LOAD.

RETURN BACK USING THE SAME ROUTE.

7.1.1.1 CULLINAN/ZONDERWATER INFORMAL TAXI RANK (Origin), PRETORIA BOSMAN STATION MAIN TAXI RANK (Destination) - GPTSHRECUTA3213(1001SW1001SX00054064)FROM CULLINAN/ZONDERWATER INFORMAL TAXI RANK, LOAD, TURN LEFT INTO R515 SOUTH, PROCEED AND PASS RAYTON, PROCEED AND TURN RIGHT INTO N4 WEST, PROCEED INTO PRETORIUS STREET, TURN LEFT INTO PAULKRUGER STREET, PROCEED INTO PRETORIA BOSMAN STATION MAIN TAXI RANK, OFF LOAD AND LOAD.

AND RETURN BACK USING PAULKRUGER STREET, TURN RIGHT INTO SCHOEMAN STREET, PROCEED INTO N4 EAST, PROCEED AND OFFRAMP LEFT INTO R515 NORTH PROCEED TO CULLINAN TAXI RANK.

7.1.1.1 REFILWE MAIN TAXI RANK (Origin), PREMIER MINE HOSTEL INFORMAL TAXI RANK (Destination) -GPTSHRECUTA3201(1001SQ1001SR00054053)FROM REFILWE MAIN TAXI RANK, LOAD, TURN RIGHT INTO RUMO DRIVE, TURN LEFT INTO R513, PROCEED AND TURN RIGHT INTO BRANDWACHT ROAD, PROCEED TURN LEFT INTO ONVERWAGHT, OFF LOAD AND LOAD, PROCEED AND TURN RIGHT INTO BRANDWACHT ROAD, PROCEED AND TURN LEFT INTO R513 SOUTH, PROCEED TO FOURWAYS MOTORS GERAGE, OFF LOAD AND LOAD, PROCEED AND TURN RIGHT INTO R513 WEST, PROCEED TO CULLINAN SHOPPING CENTRE, OFF LOAD AND LOAD, PROCEED BACK ONTO R513 WEST, PROCEED TO PREMIER MINE HOSTEL, OFF LOAD AND LOAD.

RETURN BACK TO REFILWE TAXI RANK USING THE SAME ROUTE.

7.1.1.1 CULLINAN/ZONDERWATER INFORMAL TAXI RANK (Origin), PRETORIA BOSMAN STATION MAIN TAXI RANK (Destination) - GPTSHRECUTA3213A1(1001SW1001SX00054065)ALTERNATIVE ROUTE: A1 FROM CULLINAN/ZONDERWATER INFORMAL TAXI RANK, LOAD, TURN LEFT INTO R515 SOUTH, PROCEED AND TURN RIGHT INTO R104 WEST, OFFLOAD AND LOAD, PROCEED TO DONKERHOEK SHOPPING CENTER, OFFLOAD AND LOAD, PROCEED AND CROSS HANS STRIJDOM ROAD, PROCEED TO SILVERTON, OFFLOAD ONLY, PROCEED AND TURN LEFT INTO PRINSLOE STREET, OFFLOAD ONLY, PROCEED AND TURN RIGHT INTO PRETORIUS STREET, OFFLOAD ONLY, TURN LEFT INTO PAUL KRUGER STREET, TURN RIGHT INTO SCHEIDING STREE, OFFLOAD ONLY, PROCEED INTO BOSMAN STATION MAIN TAXI RANK, OFFLOAD AND LOAD.

RETURN ROUTE:

FROM PRETORIA BOSMAN STREET MAIN TAXI RANK, LOAD, TURN RIGHT INTO JACOB MARE STREET, PROCEED AND TURN LEFT INTO PAUL KRUGER STREET, TURN RIGHT INTO SKINNER STREET, PROCEED AND TURN RIGHT INTO CHURCH STREET, PROCEED AND PASS SILVERTON, PROCEED TO AND CROSS HANS STRIJDOM, OFFLOAD AND LOAD, TURN LEFT INTO R515, PROCEED UNTIL CULLINAN/ZONDERWATER INFORMAL TAXI RANK.

OFFLOAD AND LOAD

 AOGPGP0120894 	1 2) M.P MASEKOAMENG 7409045496086	6 3) 11883 LEDWA	ABA STR, MAMELODI EAST,
2		PRETORIA, 0	122 MAMELODI AMALGAMATED TAXI
		ASSOCIATIO	N
not available	New OL	5) 1 x 15 (Seating	g)
6)		Gazette Number:	GPGTSHW816 (13 Dec 2016)

7.1.) Proposed List of Routes

7.1.1.) Minibus taxi-type service

- 7.1.1.1. MAMELODI EAST TEMPORARY ALLOCATED TAXI RANK (Origin), ROSSLYN MAIN TAXI RANK (Destination) -GPTSH(MATA)1931A1(10024D1001Q600170903)From Mamelodi East informal Taxi Rank join Baviaan Road proceed and turn left into Zambezi/ cullinan Road proceed, drop and load at Baviaanspoort, kameeldrift, Zambezi Shopping mall, kolonade, Sinoville proceed and turn right into Lavender road, turn left into Onderstepoort, proceed and pass Akasia proceed and join Brits Road proceed and join Rosslyn road proceed and turn left into Rosslyn Shopping Centre proceed and turn left into Rosslyn Taxi Rank drop and load all the way.
- 7.1.1.2. DENNEBOOM/MAMELODI EAST TAXI RANK (Origin), SOSHANGUVE (SOSHANGUVE) (Destination) -GPTSH(MATA)1936A(1001QA1000MW00170899)From Denneboom Taxi Rank in Mamelodi via Stormvoel Road into N1 High way join to Bakwena Platinum Road- join Mabopane High Way (R80) – join Commissioner Street- proceed and turn right into Buitekant Street – proceed and turn left into Rietgat Taxi Rank and back to Mamelodi using the same route off loading only.

From Rietgat Taxi rank in Soshanguve- turn right into Buitekant Street- proceed into Commissioner Street – join Mabopane High Way (R80) join Bakwena Platinum Road join N1 High Way into Stormvoel Road turn right into Denneboom Taxi rank off loading only and return back to Soshanguve using the same route. ALTERNATIVE ROUTE

From Denneboom Taxi Rank in Mamelodi turn left into Stormvoel road, proceed with Stormvoel road, turn right into N1 Pietersburg High Way proceed and turn left into Walmanstal R163 road proceed and turn right into Hammanskraal R101 road, turn right into Rooival R101 road proceed and turn right into Soutpans M35 road, proceed and turn left into Soshanguve road and turn right into Commissioner road proceed and turn right into Buitekant Street proceed and turn left into Rietgat Taxi Rank in Soshanguve and return using the same route(back to denneboom taxi rank) in Mamelodi.

7.1.1.3. DENNEBOOM\MAMELODI MAIN TAXI RANK (Origin), DE LA REY (Lyttleton Manor) (Destination) -GPTSH(MATA)1938(1001P91372YD00170574)ALTERNATIVE

From Denneboom – Simon Ver Mooten turn left proceed – drop and load on corner Hans Strydom (M10) and R104 (Bronkhorstpruit) proceed straight drop and load into Mooiplaas A.H. proceed into Pienaarspoort A.H. area drop and load proceed and turn right on R515 (R25) Kempton park.

Proceed into Bapsfontein A.H. Road. Proceed drop & load in Donkerhoek A.H. area proceed drop/load in Boschkop A.H. area proceed drop/load in Kanana informal settlement area.

Proceed and turn left into R25 drop/load on Rietfontein A.H. area proceed drop/load in Dorstfontein A.H. area proceed drop/load in Vaalbank A.H. area. Proceed and turn left into Dela Ray street proceed turn right into Lamhan street informal taxi rank.

Return the same route drop off and load all the way.

RETURN ROUTE

From Onbekend informal taxi rank proceed straight on R25 Bronkhorstpruit Road proceed and pass corner M6 and R25 informal taxi rank proceed on R25 north and turn left into R515 (R25) proceed and turn left into R104 proceed and turn right into Hans Strydom proceed into Mamelodi East taxi rank drop off and load all the way.

7.1.1.4. Silverton (Old Pretoria Rd) (Origin), Silverton (Old Pretoria Rd) (Destination) -

GPTSH(MATA)1937(1000PH1000PH00170570)FROM SILVERTON RAILWAY STATION TO AROUND SILVERTON AREA

From Silverton station on Moreleta street towards west proceed straight turn left into Cresswell street proceed turn right into Pretoria Road proceed straight turn left into Cussonia street proceed straight turn left into Onida street proceed join Fakkel street proceed straight turn left into Moreleta street to Silverton station load and off load. Drop off and load all the way.

B. From Silverton station on Moreleta street toward west into Dykor street proceed straight turn left into Pretoria street proceed and turn right into Fakkel street proceed and turn left into President street proceed straight turn left into Van wyk street proceed straight turn left into Jansmyn street proceed and turn right into Fountain street proceed turn left into

Moreleta street. Proceed up to Silverton station informal taxi rank, drop off and load all the way.

- 7.1.1.5. DENNEBOOM/MAMELODI EAST TAXI RANK (Origin), Cullinan (Oak Ave & R513) (Destination) -GPTSH(MATA)1930(1001QA1000Q210120460)FROM DENNEBOOM/ MAMELODI EAST TAXI RANK LOAD, TURN RIGHT INTO TSAMAYA ROAD, PROCEED AND TURN LEFT INTO BAVIAAN ROAD, PROCEED AND RIGHT INTO CULLINAN ROAD, PROCEED STRAIGHT INTO CULLINAN SHOPPING CENTRE DROP OFF AND LOAD, AND RETURN BACK SAME ROUTE TO DENNEBOOM /MAMELODI EAST TAXI RANK.
- 7.1.1.6. DENNEBOOM/MAMELODI EAST TAXI RANK (Origin), TEMBISA OAKMOOR TAXI RANK (Destination) -GPTSHMATA1932A1(1001MY1001MK10052127)FROM DENNEBOOM/MAMELODI EAST TAXI RANK LOAD, PROCEED AND JOIN MASAKHANE ROAD, PROCEED AND JOIN WATLOO ROAD, PROCEED AND JOIN WATER MEYER ROAD, TURN RIGHT INTO N4 WEST, PROCEED AND TURN LEFT INTO N1 SOUTH, PROCEED TURN LEFT INTO BOTHA AVENUE, DROP OFF AT IRENE STATION, PROCEED AND JOIN IRENE ROAD, PROCEED STRAIGHT UNTIL AT OLIFANTS FONTEIN ROAD DROP OFF, PROCEED AND PASS TEMBISA HOSPITAL DROP OFF PROCEED AND JOIN BRIAN MAZIBUKO STREET, PROCEED STRAIGHT INTO TEMBISA OAKMOOR TAXI RANK DROP OFF AND LOAD.

RETURN BACK THE SAME ROUTE.

7.1.1.7. DENNEBOOM STATION MAIN TAXI RANK (Origin), DENNILTON MAIN TAXI RANK* (Destination) -GPSTH(MATA)1933 (1001MY10020G00170533)FROM DENNEBOOM/ MAMELODI EAST TAXI RANK LOAD, TURN RIGHT INTO TSAMAYA ROAD, PROCEED AND TURN LEFT INTO BAVIAAN ROAD, PROCEED STRAIGHT AND JOIN MOLOTO, PROCEED AND PASS MOLOTO VILLAGE, PROCEED AND TURN LEFT INTO KWAMHLANGA TAXI RANK, OFF LOAD AND RETURN BACK TO MOLOTO ROAD, PROCEED AND TURN RIGHT INTO DENNILTON ROAD, PROCEED AND OFFF LOAD AT MOTHETSI SHOPPING CENTER, PHILADELPHIA HOSPITAL, TURN RIGHT INTO VERINA ROAD, TURN LEFT INTO DENNILTON TAXI RANK, OFFLOAD AND LOAD.

RETURN BACK SAME ROUTE TO DENNEBOOM /MAMELODI EAST TAXI RANK.

- 7.1.1.8. Silverton (Old Pretoria Rd) (Origin), EASTLYN PLAZA MAIN TAXI RANK (Destination) -GPTSH(MATA)1936(1000PH1001TZ00170565)From Silverton station on Moreleta street proceed straight towards west turn right into Dykor street proceed straight, turn left into Stormvoel street proceed straight turn right into Malgas road and turn left into East Lynn taxi rank. Drop off and load all the way. B. From Silverton station on Moreleta street towards west proceed straight turn right into Cresswell street proceed turn left into koedoespoort street proceed straight into Baviaanspoort road and turn left into Malgas street and turn left into East Lynn taxi tank. Drop off and load all the way.
- 7.1.1.9. DENNEBOOM\MAMELODI MAIN TAXI RANK (Origin), CENTURION TAXI RANK (Destination) -GPTSH(MATA)1935(1001P91001KT00170561)ALTERNATIVE: From N1 turn left into Rigel Avenue, turn right into Rigel Avenue proceed straight and turn left into Nepture street proceed and turn left into Orion street and turn right into Muskejaad street proceed turn right into Cliff street proceed into Skilpal street proceed and turn left into Elephant street proceed and turn left into Cliff street.

Proceed and off rand into Delmas Road turn right into Hans strydom proceed and join M10 Sunderland Ridge turn left into Kruger Avenue turn right into Hofmeyer turn left into Botha Avenue proceed and turn right into M19 Cantonment Road

Proceed and join Rabie proceed and turn left into Jean Avenue proceed and turn right into Hendrick Verwoed Avenue. Proceed and turn left into Embarkment road proceed and turn right into Gordon Hood and turn left into Heuwel Avenue proceed and turn right into Mike Crawford street proceed into Centurion taxi rank. RETURN ROUTE FROM CENTURION TO MAMELODI

Nellmapius to John Voster.

From Centurion main taxi rank proceed and turn right into South street proceed and turn right into Heuwel street proceed and turn left into John Voster proceed and turn left into Nellmapius road proceed straight pass R21 proceed and turn left into Delmas Road proceed and turn right into N1 north proceed and join N4 proceed and turn left into Water Meyer proceed and join Watloo Road proceed and turn right into Tsamaya Road, proceed and turn right into Denneboom main taxi rank.

- 7.1.1.1 DENNEBOOM STATION MAIN TAXI RANK (Origin), Gapamadi (Greater Groblersdal Rural) (Destination) -GPSTH(MATA)1934 (1001MY52096L10170534)DENNEBOOM /MAMELODI EAST TAXI RANK. GA-GAPANE FROM DENNEBOOM/MAMELODI EAST TAXI RANK, LOAD, TURN LEFT INTO TSAMAYA MAIN TAXI RANK ROAD, PROCEED STRAIGHT AND JOIN STORMVOEL ROAD, TURN RIGHT INTO N1 NORTH, OFFRAMP INTO TZANEEN ROAD, PROCEED AND PASS PIETERSBURG, TURN RIGHT INTO SOLOMON DALE ROAD, PROCEED AND PASS MOEKETSI RAILWAY STATION, JOIN DUIWELKLOOF ROAD, TURN LEFT INTO MODJADJI DRIVE, TURN LEFT INTO GA-KGAPANE MAIN TAXI RANK. OFF-LOAD AND LOAD. RETURN BACK SAME ROUTE TO DENNEBOOM /MAMELODI EAST TAXI RANK.
- 7.1.1.1 DENNEBOOM/MAMELODI EAST TAXI RANK (Origin), WATERKLOOF VIA HYPERAMA (INFORMALTAXI RANK) (Destination) - GPTSHMATA1917(1001MY1205O400052097)FROM DENNEBOOM/MAMELODI EAST TAXI RANK LOAD, PROCEED INTO MASAKHANE ROAD, DROP OFF AND LOAD PROCEED AND JOIN WATLOO ROAD, DROP

OFF AND LOAD, PROCEED AND JOIN WATER MEYER STREET, DROP OFF AND LOAD, TURN LEFT INTO GLENWOOD ROAD, DROP OFF AND LOAD PROCEED AND TURN RIGHT INTO INGERSOL ROAD DROP OFF AND LOAD, PROCEED AND JOIN LOIS AVENUE DROP OFF AND LOAD, PROCEED STRAIGHT AND TURN RIGHT INTO HYPERAMA SHOPPING CENTRE DROP OFF AND LOAD.

RETURN BACK THE SAME ROUTE TO DENNEBOOM/ MAMELODI EAST TAXI RANK DROP OFF AND LOAD.

7.1.1.1 DENNEBOOM STATION MAIN TAXI RANK (Origin), NEW ROAD\B3 TEMPORARY ALLOCATED TAXI RANK (Destination) - GPTSHMATA1915(1001MY13743Y00052095)FROM DENNEBOOM STATION MAIN TAXI RANK LOAD, TURN LEFT INTO TSAMAYA ROAD, TURN RIGHT INTO MAKHUBELA STREET, DROP OFF AND LOAD, TURN LEFT INTO SHABANGU STREET, DROP OFF AND LOAD, TURN RIGHT INTO SIBANDA STREET, DROP OFF AND LOAD, PROCEED AND TURN RIGHT INTO MASEHLE STREET, DROP OFF AND LOAD, TURN RIGHT INTO KUBONE STREET, DROP OFF AND LOAD,

RETURN

FROM KUBONE STREET, PROCEED INTO MAKHUBELA STREET, DROP OFF AND LOAD, PROCEED AND TURN LEFT INTO TSAMAYA ROAD, DROP OFF AND LOAD, TURN RIGHT INTO DENNEBOOM STATION MAIN TAXI RANK.DROP OFF AND LOAD.

7.1.1.1 DENNEBOOM/MAMELODI EAST TAXI RANK (Origin), ERASMUS KLOOF TAXI RANK (Destination) -GPTSHMATA1919(1001MY10011Q00052099)FROM DENNEBOOM/MAMELODI EAST TAXI RANK LOAD, PROCEED INTO MASAKHANE ROAD, TURN LEFT INTO SIMON VER MOOTEN ROAD DROP OFF AND LOAD, PROCEED STRAIGHT AND TURN LEFT INTO LYNWOOD ROAD DROP OFF AND LOAD, TURN RIGHT INTO HANS STRYDOM ROAD DROP OFF AND LOAD, PROCEED AND TURN LEFT INTO DELFY STREET DROP OFF AND LOAD, PROCEED AND TURN RIGHT INTO RUBEN STEIN ROAD DROP OFF AND LOAD, PROCEED STRAIGHT INTO ERASMUS KLOOF TAXI RANK DROP OFF AND LOAD.

RETURN BACK THE SAME ROUTE, AND DROPPING OFF AND LOAD.

7.1.1.1 DENNEBOOM/MAMELODI EAST TAXI RANK (Origin), WATERKLOOF VIA LYNWOOD ROAD (BROOKLYN SHOPPING CENTRE) (Destination) - GPTSHMATA1918(1001MY1205O400052098)FROM DENNEBOOM/MAMELODI EAST TAXI RANK LOAD, PROCEED INTO MASAKHANE ROAD, PROCEED AND JOIN WATLOO ROAD, PROCEED AND JOIN WATER MEYER ROAD DROP OFF AND LOAD, PROCEED AND JOIN LYNBURG STREET DROP OFF AND LOAD, PROCEED AND TURN LEFT INTO GLENWOOD ROAD DROP OFF AND LOAD, TURN RIGHT INTO LYNWOOD ROAD DROP OFF AND LOAD, PROCEED STRAIGHT AND TURN LEFT INTO DUNCAN ROAD DROP OFF AND LOAD, TURN LEFT INTO CROWN STREET DROP OFF AND LOAD, PROCEED AND TURN RIGHT INTO BROOKLYN SHOPPING CENTRE DROP OFF AND LOAD.

RETURN BACK THE SAME ROUTE, DROP OFF AND LOAD.

7.1.1.1 DENNEBOOM/MAMELODI EAST TAXI RANK (Origin), CONSTANTIA PARK TEMPORARY ALLOCATED TAXI RANK (Destination) - GPTSHMATA1921(1001MY1205OE00052114)FROM DENNEBOOM/MAMELODI EAST TAXI RANK LOAD, PROCEED AND JOIN MASAKHANE ROAD, PROCEED AND JOIN SIMON VER MOOTEN ROAD DROP OFF AND LOAD, PROCEED AND TURN RIGHT INTO LYNWOOD ROAD DROP OFF AND LOAD, PROCEED AND TURN LEFT INTO GENERAL LOUIS BOTHA AVENUE DROP OFF AND LOAD, PROCEED STRAIGHT AND TURN LEFT INTO ATTER BURY ROAD DROP OFF AND LOAD, PROCEED TURN RIGHT INTO WINDSOR DRIVE DROP OFF AND LOAD, PROCEED AND TURN RIGHT INTO JAQUELINE STREET DROP OFF AND LOAD, PROCEED TURN LEFT INTO SERENE STREET DROP OFF AND LOAD, PROCEED AND TURN LEFT INTO SERENE STREET DROP OFF AND LOAD, PROCEED AND TURN LEFT INTO ISIE SMUTS STREET DROP OFF AND LOAD, PROCEED AND TURN LEFT INTO DUVERNOY STREET DROP OFF AND LOAD, PROCEED STRAIGHT INTO CONSTANTIA PARK TEMPORARY ALLOCATED TAXI RANK DROP OFF AND LOAD.

RETURN BACK THE SAME ROUTE, DROP OFF AND LOAD.

7.1.1.1 DENNEBOOM/MAMELODI EAST TAXI RANK (Origin), SILVERLAKE TEMORARY ALLOCATED TAXI RANK (Destination) - GPTSHMATA1920(1001MY1000MM00052112)FROM DENNEBOOM/MAMELODI EAST TAXI RANK LOAD, PROCEED AND JOIN MASAKHANE ROAD, PROCEED AND JOIN SIMON VER MOOTEN ROAD DROP OFF AND LOAD, PROCEED AND TURN LEFT INTO LYNWOOD ROAD DROP OFF AND LOAD, PROCEED AND PASS HANSDRIJDOM ROAD, PROCEED STRAIGHT INTO SILVERLAKE TEMPORARY ALLOCATED TAXI RANK DROP OFF AND LOAD.

RETURN

FROM SILVERLAKE TEMPORARY ALLOCATED TAXI RANK LOAD, PROCEED AND JOIN LYNWOOD ROAD, PROCEED STRAIGHT AND TURN RIGHT INTO SIMON VER MOOTEN ROAD DROP OFF AND LOAD, PROCEED AND JOIN ZASAM STREET DROP OFF AND LOAD, PROCEED AND TURN RIGHT INTO MASAKHANE ROAD,

PROCEED INTO DENNEBOOM/MAMELODI EAST TAXI RANK.

7.1.1.1 DENNEBOOM/MAMELODI EAST TAXI RANK (Origin), SILVERLAKE TEMORARY ALLOCATED TAXI RANK (Destination) - GPTSHMATA1920A1(1001MY1000MM00052113)FROM DENNEBOOM/MAMELODI EAST TAXI RANK LOAD, PROCEED INTO MASAKHANE ROAD, PROCEED AND JOIN SIMON VER MOOTEN ROAD DROP OFF AND LOAD, PROCEED AND TURN LEFT INTO OLD PRETORIA ROAD DROP OFF AND LOAD, PROCEED AND TURN RIGHT INTO LIBERTAS ROAD DROP OFF AND LOAD, PROCEED AND TURN LEFT INTO STELLENBERG ROAD DROP OFF AND LOAD, PROCEED AND PASS HANSDRIJDOM ROAD, PROCEED INTO TRADE CENTRE DROP OFF AND LOAD.

RETURN BACK THE SAME ROUTE, DROP OFF AND LOAD.

7.1.1.1 DENNEBOOM/MAMELODI EAST TAXI RANK (Origin), ELARDUSPARK VIA MORELETA PARK TEMPORARY ALLOCATED TAXI RANK (Destination) - GPTSHMATA1922(1001MY1205MT00052115)FROM DENNEBOOM/MAMELODI EAST TAXI RANK LOAD, PROCEED AND JOIN MASAKHANE ROAD, PROCEED AND JOIN WATLOO ROAD, PROCEED AND JOIN WATER MEYER STREET DROP OFF AND LOAD, PROCEED AND TURN RIGHT INTO CUSSONIA STREET DROP OFF AND LOAD, PROCEED AND TURN LEFT INTO MEIRING NAUDE STREET DROP OFF AND LOAD, PROCEED AND CROSS LYNWOOD ROAD, PROCEED STRAIGHT INTO N1 SOUTH, PROCEED STRIAGHT AND TURN LEFT INTO DELMAS OFF RAMP, TURN RIGHT INTO ELARDUS PARK SHOPPING CENTRE DROP OFF AND LOAD.

RETURN BACK THE SAME ROUTE, DROP OFF AND LOAD.

7.1.1.1 DENNEBOOM/MAMELODI EAST TAXI RANK (Origin), WOODLOANDS/MORELETA EAST TEMPORARY ALLOCATED TAXI RANK (Destination) - GPTSHMATA1923(1001MY1205MW00052116)FROM DENNEBOOM/MAMELODI EAST TAXI RANK LOAD, PROCEED AND JOIN MASAKHANE ROAD, TURN LEFT INTO SIMON VER MOOTEN ROAD DROP OFF AND LOAD, PROCEED AND TURN LEFT INTO OLD PRETORIA ROAD DROP OFF AND LOAD, PROCEED TURN RIGHT INTO LIBERTAS ROAD DROP OFF AND LOAD, PROCEED TURN LEFT INTO STELLENBERG AVENUE DROP OFF AND LOAD, PROCEED AND TURN RIGHT INTO HANS STRYDOM ROAD DROP OFF AND LOAD, PROCEED AND TURN LEFT INTO OLYMPUS DRIVE DROP OFF AND LOAD, PROCEED AND JOIN DEVILLE BOIS MARVIL DRIVE DROP OFF AND LOAD, PROCEED AND PASS WOOD LANDS BOULEVARD AND GOLF COURT DROP OFF AND LOAD, PROCEED STRAIGHT UPTO OLIVEWOOD CENTRE DROP OFF AND LOAD, PROCEED STRAIGHT UPTO ELARDUS PARK SHOPPING CENTRE DROP OFF AND LOAD.

RETURN BACK THE SAME ROUTE, DROP OFF AND LOAD.

7.1.1.2 DENNEBOOM/MAMELODI EAST TAXI RANK (Origin), ONBEKEND/WELBEKEND TEMPORARY ALLOCATED TAXI RANK (Destination) - GPTSHMATA1924(1001MY1205UD00052118)FROM DENNEBOOM/MAMELODI EAST TAXI RANK LOAD, PROCEED AND JOIN MASAKHANE ROAD, PROCEED AND JOIN SIMON VER MOOTEN ROAD DROP OFF AND LOAD, PROCEED AND TURN LEFT INTO LYWOOD ROAD DROP OFF AND LOAD, PROCEED AND TURN RIGHT INTO HANS STRYDOM ROAD DROP OFF AND LOAD, PROCEED AND TURN LEFT INTO GARSFONTEIN ROAD DROP OFF AND LOAD, PROCEED AND PASS PRETORIA EAST HOSPITAL DROP OFF AND LOAD, PASS WOODLANDS BOULEVARD, MOOIKLOOF, RIETFONTIEN, GROOTFONTEIN, TIERPOORT, PROCEED AND TURN LEFT INTO R25 TO BRONKHORSPRUIT, PROCEED AND TURN LEFT INTO M6(LYNWOOD ROAD) DROP OFF AND LOAD.

RETURN BACK THE SAME ROUTE, DROP OFF AND LOAD.

7.1.1.2 DENNEBOOM/MAMELODI EAST TAXI RANK (Origin), CENTURION TAXI RANK (Destination) -GPTSHMATA1926(1001MY1001KT00052120)FROM DENNEBOOM/MAMELODI EAST MAIN TAXI RANK, LOAD, PROCEED INTO MASAKHANE ROAD, PROCEED INTO WATLOO ROAD, PROCEED INTO WATERMEYER ROAD, PROCEED AND TURN RIGHT INTO N4 WEST, PROCEED ANDD TURN LEFT INTO N1 SOUTH, PROCEED AND OFFRAMP LEFT INTO JOHN VOSTER DRIVE, PROCEED AND TURN RIGHT INTO LENCHEN AVENUE, TURN LEFT INTO SOUTH STREET, TURN LEFT INTO CENTURION MAIN TAXI RANK, OFFLOAD AND LOAD.

RETURN TRIP.

FROM CENTURION MAIN TAXI RANK, LOAD, TURN RIGHT INTO SOUTH STREET, PROCEED AND TURN RIGHT INTO HEUEEL STREET, PROCEED AND TURN LEFT INTO JOHN VOSTER DRIVE, PROCEED AND TURN LEFT INTO N1 NORTH, PROCEED AND TURN LEFT INTO N4 EAST, PROCEED AND TURN LEFT INTO WATERMEYER ROAD, PROCEED AINTO WATLOO ROAD, TURN LEFT INTO ZASM STREET, PROCEED AND TURN RIGHT INTO MASAKHANE ROAD, PROCEED AND ENTER DENNEBOOM STATION MAIN TAXI RANK, OFFLOAD AND LOAD,

7.1.1.2 DENNEBOOM/MAMELODI EAST TAXI RANK (Origin), BROOKLYN TAXI RANK (Destination) -

GPTSHMATA1925(1001MY1000L300052119)FROM DENNEBOOM/MAMELODI EAST TAXI RANK LOAD, PROCEED AND JOIN MASAKHANE ROAD, PROCEED AND JOIN SIMON VER MOOTEN ROAD DROP OFF AND LOAD, PROCEED AND TURN RIGHT INTO N4, TO PRETORIA, PROCEED AND TURN LEFT INTO GORDON ROAD DROP OFF AND LOAD, PROCEED AND JOIN DUNCAN ROAD DROP OFF AND LOAD, PROCEED UPTO BROOKLYN SHOPPING CENTRE TAXI RANK DROP OFF AND LOAD.

RETURN ROUTE:

FROM BROOKLYN SHOPPING CENTRE TAXI RANK LOAD, PROCEED INTO DUNCAN STREET, PROCEED AND TURN RIGHT INTO LYNWOOD ROAD DROP OFF AND LOAD, PROCEED AND TURN LEFT INTO LYNBURN ROAD DROP OFF AND LOAD, PROCEED TURN RIGHT INTO WATER MEYER STREET DROP OFF AND LOAD, PROCEED AND JOIN WATLOO ROAD, TURN LEFT INTO ZASM ROAD, PROCEED STRAIGHT INTO DENNEBOOM/MAMELODI EAST TAXI RANK.

7.1.1.2 DENNEBOOM/MAMELODI EAST TAXI RANK (Origin), MIDRAND/ALEXANDRA/SANDTON CITY (Destination) -GPTSHMATA1927(1001MY1001KO10052121)FROM DENNEBOOM/MAMELODI EAST MAIN TAXI RANK, LOAD, PROCEED INTO MASAKHANE ROAD, PROCEED INTO WATLOO ROAD, PROCEED STRAIGHT INTO WATERMEYER ROAD, PROCEED AND TURN RIGHT INTO N4 WEST, PROCEED AND TURN LEFT N1 SOUTH, PROCEED AND PASS CENTURION, PROCEED TURN LEFT INTO OLD JOHANNESBURG ROAD, PROCEED AND TURN RIGHT INTO BRAKFONTEIN ROAD, PROCEED AND TURN LEFT INTO OLD JOHANNESBURG ROAD PROCEED AND TURN RIGHT INTO R562 WEST, TURN LEFT INTO NOORDWYK LEYER ROAD, PLROCEED AND TURN LEFT INTO VODACOM BOULEVARD, OFFLOAD ONLY, TURN BACK INTO BOULEVARD ROAD, PROCEED AND TURN LEFT INTO NOORDWYK LEYER ROAD, PROCEED AND TURN LEFT INTO NEW ROAD AVENUE. PROCEED AND TURN RIGHT INTO OLD PRETORIA MAIN ROAD, PROCEED AND TURN LEFT INTO SUID STREET, PROCEED INTO MIDRAND TAXI RANK, OFFLOAD ONLY, TURN RIGHT INTO SUID STREET, TURN LEFT INTO OLD PRETORIA MAIN ROAD, PROCEED AND TURN RIGHT INTO ALLENDALE ROAD, TURN LEFT MI SOUTH, PROCEED AND OFFRAMP LEFT INTO WOODMEAD ROAD, PROCEED AND TURN LEFT INTO WOODMEAD DRIVE, PROCEED AND TURN RIGHT INTO PRETORIA MAIN ROAD, PROCEED AND TURN LEFT INTO WATT AVENUE, PROCEED AND TURN LEFT INTO THIRD AVENUE, PROCEED INTO ALEXANDER MAIN TAXI RANK, OFFLOAD ONLY, PROCEED AND TURN RIGHT INTO THIRD AVENUE, PROCEED AND TURN LEFT INTO OLD PRETORIA MAIN ROAD, PROCEED AND TURN RIGHT INTO M85 (ARTRIGHT DRIVE), PROCEED AND TURN LEFT INTO KATHERINE AVENUE, TURN RIGHT SANDTON CITY MAIN TAXI RANK, OFFLOAD AND LOAD.

RETURN BACK USING SAME ROUTE.

7.1.1.2 DENNEBOOM/MAMELODI EAST TAXI RANK (Origin), WONDERBOOM STATION/WONDERPARK/ROSSLYN (Destination) - GPTSHMATA1931(1001MY1000N800052124)FROM DENNEBOOM/MAMELODI EAST TAXI RANK LOAD, INTO TSAMAYA ROAD PROCEED AND JOIN STORMVOEL PROCEED TURN RIGHT INTO N1 TO PIETERSBURG PROCEED TURN LEFT INTO ZAMBESI DRIVE PROCEED PASS KOLONADE, SINOVILLE PROCEED AND TURN RIGHT INTO LAVENDER ROAD, TURN LEFT INTO ONDERSTEPOORT ROAD TURN LEFT INTO M1 TO PRETORIA PROCEED UPTO WONDERBOOM STATION DROP OFF AND LOAD, TURN RIGHT INTO RACHEL DE BEER STREET PROCEED PASS THERESA PARK DROP OFF, PROCEED ON RACHEL DE BEER, PROCEED AND JOIN BRITS ROAD, CROSS OVER (R80) MABOPANE HIGHWAY TURN RIGHT INTO HEINRICH AVENUE TURN RIGHT INTO WONDERPARK SHOPPING CENTRE DROP OFF AND LOAD, FROM WONDERPARK SHOPPING CENTRE TURN LEFT INTO HEINRICH AVENUE TURN LEFT INTO BRITS ROAD PROCEED AND TURN LEFT INTO R80 MABOPANE HIGHWAY PROCEED UNTIL AT ROSSLYN OFF RAMP TURN LEFT INTO BRITS ROAD PROCEED AND JOIN ROSSLYN ROAD INTO ROSSLYN SHOPPING CENTRE DROP OFF AND LOAD,

RETURN BACK SAME ROUTE TO WONDERBOOM STATION, TURN RIGHT INTO ONDERSTEPOORT ROAD PROCEED AND TURN RIGHT INTO LAVENDER ROAD PROCEED AND TURN LEFT INTO ZAMBESI ROAD PROCEED, PASS SINOVILLE, PASS KOLONADE PROCEED AND TURN RIGHT INTO N1 SOUTH PROCEED AND TURN LEFT INTO STORNVOEL / MAMELODI OFF RAMP PROCEED AND TURN LEFT STORMVOEL ROAD TURN RIGHT INTO MASAKHANE ROAD TURN RIGHT INTO ZASM STREET, TURN RIGHT INTO DENNEBOOM STATION DROP OFF.

7.1.1.2 DENNEBOOM/MAMELODI EAST TAXI RANK (Origin), HAMMANSKRAAL/KOPANONG MAIN TAXI RANK (Destination) - GPTSHMATA1928(1001MY1001N100052122)FROM DENNEBOOM STATION MAIN TAXI RANK, LOAD, TURN LEFT INTO TSAMAYA ROAD, PROCEED STRAIGHT INTO STORMVOEL STREET, PROCEED AND TURN RIGHT INTO N1 NORTH, PROCEED TURN LEFT AT WALLMANSTHAL OFF RAMP, TURN RIGHT INTO R101 NORTH, PROCEED AND CROSS DOUGLAS ROAD, PROCEED AND TURN LEFT INTO HAMMANSKRAAL/KOPANONG MAIN TAXI RANK.

FROM HAMMANSKRAAL KOPANONG MAIN TAXI RANK, LOAD, TURN RIGHT INTO HERMAN STREET, TURN RIGHT INTO R101, TURN LEFT TOWARDS WALLMANSTHAL ROAD, PROCEED AND TURN RIGHT INTO N1 SOUTH, PROCEED AND TURN LEFT INTO STORMVOEL/MAMELODI OFF RAMP, PROCEED AND TURN LEFT STORMVOEL ROAD, PROCEED AND TURN RIGHT INTO MASAKHANE ROAD, TURN RIGHT INTO ZASM STREET, PROCEE INTO DENNEBOOM MAIN TAXI RANK. OFFLOAD AND LOAD 7.1.1.2 DENNEBOOM STATION MAIN TAXI RANK (Origin), EKANGALA TEMPORARY ALLOCATED TAXI RANK (Destination) - GPTSHMATA1929(1001MY1201D410052123)FROM DENNEBOOM STATION LOAD, TURN RIGHT INTO TSAMAYA ROAD, PROCEED AND TURN LEFT INTO BAVIAAN ROAD,PROCEED AND RIGHT INTO CULLINAN ROAD, PROCEED AND PASS CULLINAN SHOPPING CENTRE, PROCEED AND TURN LEFT INTO BRONKORSPRUIT ROAD, PROCEED AND TURN RIGHT INTO EKANGALA TAXI RANK, OFFLOAD AND LOAD.

RETURN SAME ROUTE

7.1.1.2 DENNEBOOM/MAMELODI EAST TAXI RANK (Origin), TEMBISA OAKMOOR TAXI RANK (Destination) -GPTSHMATA1932(1001MY1001MK10052126)FROM DENNEBOOM/MAMELODI EAST TAXI RANK LOAD, PROCEED AND JOIN MASAKHANE ROAD, PROCEED AND JOIN WATLOO ROAD, PROCEED AND JOIN WATER MEYER ROAD, TURN RIGHT INTO N4 WEST, PROCEED AND TURN LEFT INTO N1 SOUTH, PROCEED TURN LEFT INTO JAN SMUTS OFF RAMP (R21) PROCEED AND TURN LEFT INTO OLIFANTSFONTEIN OFF RAMP, TURN RIGHT OLD KEMPTON PARK ROAD DROP OFF, PROCEED STRAIGHT AND TURN LEFT INTO OLD KEMPTON PARK DROP OFF ROAD, TURN RIGHT INTO TEMBISA SOUTH ROAD DROP OFF, PROCEED AND TURN LEFT INTO BRIAN MAZIBUKO STREET DROP OFF, PROCEED STRAIGHT INTO TEMBISA OAKMOOR TAXI RANK DROP OFF AND LOAD.

RETURN BACK THE SAME ROUTE.

7.1.1.2 DENNEBOOM/MAMELODI EAST TAXI RANK (Origin), WONDERBOOM STATION/WONDERPARK/ROSSLYN (Destination) - GPTSHMATA1931A1(1001MY1000N900052125)FROM DENNEBOOM/MAMELODI EAST TAXI RANK LOAD, INTO TSAMAYA ROAD PROCEED AND JOIN STORMVOEL PROCEED TURN RIGHT INTO N1 TO PIETERSBURG PROCEED TURN LEFT INTO ZAMBESI DRIVE PROCEED PASS KOLONADE, SINOVILLE PROCEED AND TURN RIGHT INTO LAVENDER ROAD, TURN LEFT INTO ONDERSTEPOORT, PROCEED AND PASS AKASIA, PROCEED AND JOIN BRITS ROAD PROCEED AND JOIN ROSSELYN ROAD, PROCEED STRAIGHT INTO ROSSLYN TAXI RANK DROP OFF AND LOAD.

RETURN BACK THE SAME ROUTE. DROP OFF AND LOAD.

7.1.1.2 DENNEBOOM\MAMELODI MAIN TAXI RANK (Origin), PRETORIA CBD (Destination) -GPTSHMATA1901A1(1001MY1001OL00052038)ALTERNATIVE 1. FROM DENNEBOOM STATION MAIN TAXI RANK, PROCEED AND JOIN PRETORIUS STREET, COLBAYN, PROCEED AND TURN LEFT INTO HEMILTON ROAD, TURN RIGHT IN EASLYN STREET, PROCEED TO SUNNYSIDE, JOIN SKINNER STREET, TURN RIGHT VAN DER WALT STRET, PROCEED INTO BLOED STREET, PROCEED TO BLOED STREET MAIN TAXI RANK, OFFLOAD ONLY,

RETURN ROUTE:

FROM BLOED STREET MAIN TAXI RANK, TURN RIGHT INTO BOOM STREET, TURN RIGHT INTO PRINSLOO STREET, LOAD, PROCEED AND TURN LEFT INTO SCHOEMAN STREET, PROCEED STRAIGHT INTO N4 EAST, TURN LEFT INTO WATERMEYER STREET, PROCEED STRAIGHT INTO WATLOO ROAD, PROCEED AND TURN LEFT INTO ZASM STREET, PROCEED AND TURN RIGHT INTO MASAKHANE STREET, PROCEED AND ENTER DENNEBOOM STATION MAIN TAXI RANK. OFFLOAD AND LOAD.

7.1.1.3 DENNEBOOM STATION MAIN TAXI RANK (Origin), PRETORIA BLOED STREET MAIN TAXI RANK (Destination) -GPTSHMATA1901(1001MY1001OL00052037)FROM DENNEBOOM/MAMELODI EAST TAXI RANK, LOAD, TURN LEFT INTO TSAMAYA ROAD,PROCEED TO WATLOO ROAD, TURN RIGHT INTO OLD PRETORIA ROAD, PROCEED INTO CHURCH STREET, PROCEED AND TURN LEFT INTO PRINSLOO STREET,TURN RIGHT INTO PRETORIUS STREET, TURN RIGHT INTO VANDER WALT STREET, PROCEED AND TURN RIGHT INTO BLOED STREET TAXI RANK, OFFLOAD AND LOAD. OFFLOAD AND LOAD ALL THE WAY.

RETURN ROUTE:

FROM BLOED STREET MAIN TAXI RANK, LOAD, TURN RIGHT INTO PRINSLOO STREET, PROCEED AND TURN LEFT INTO VERMELEUN STREET, PROCEED INTO CHURCH STREET, PROCEED TO OLD PRETORIA ROAD, PROCEED AND TURN LEFT INTO WATLOO ROAD, TURN INTO ZASM STREET, TURN INTO MASAKHANE ROAD, PROCEED AND ENTER DENNEBOOM/ MAMELODI EAST TAXI RANK, OFFLOAD AND LOAD ALL THE WAY.

7.1.1.3 DENNEBOOM STATION MAIN TAXI RANK (Origin), NELLMAPIUS\EXT1,2,3,4 (Destination) -GPTSHMATA1916(1001MY1001PO00052312)FROM DENNEBOOM STATION MAIN TAXI RANK .TURN LEFT INTO MASAKHANE ROAD,JOIN SIMON VERMOOTEN ROAD,DROP OFF AND LOAD,TURN LEFT INTO PRETORIA ROAD,TURN LEFT INTO LOV DRIVE AVENUE INTO NELLMAPIUS. DROP OFF AND LOAD.

RETURN BACK THE SAME ROUTES.

7.1.1.3 DENNEBOOM STATION MAIN TAXI RANK (Origin), BOSMAN STATION TAXI RANK (Destination) -GPTSHMATA1902(1001MY1001K100052041)FROM DENNEBOOM STATION MAIN TAXI RANK, LOAD, PROCEED STRAIGHT INTO MASAKHANE ROAD, PROCEED STRAIGHT INTO WATLOO ROAD, PROCEED STRAIGHT INTO WATERMEYER ROAD, PROCEED AND TURN RIGHT INTO N4 WEST, PROCEED STRAIGHT INTO PRETORIUS STREET, PROCEED AND TURN LEFT INTO GORDON ROAD, LOAD AND OFFLOAD, PROCEED AND TURN RIGHT INTO DUNCAN STREET, OFFLOAD ONLY, PROCEED AND TURN RIGHT INTO LYNWOOD ROAD, LOAD AND OFFLOAD, PROCEED AND TURN RIGHT INTO PARK STREET, OFFLOAD, PROCEED AND TURN RIGHT STADIUM, PROCEED AND TURN LEFT INTO ANDRIES STREET OFFLOAD PROCEED AND TURN RIGHT INTO BOSMAN STATION MAIN TAXI RANK, LOAD AND OFFLOAD.

RETURN USING SAME ROUTE:

7.1.1.3 DENNEBOOM/MAMELODI EAST TAXI RANK (Origin), MARABASTAD VIA GEZINA/SOUTPAN/CHAMBELIN (Destination) - GPTSHMATA1903(1001MY1001IF00052042)(A) FROM DENNEBOOM TAXI RANK, LOAD, TURN LEFT INTO TSAMAYA ROAD, PROCEED TO STORMVEOL ROAD, PROCEED TO MICHAEL BRINK STREET, TURN LEFT INTO D.F. MALAN, TURN RIGHT INTO H.F VERWOED DRIVE, PROCEED AND TURN RIGHT INTO DR SALVAGE ROAD, PROCEED TURN LEFT INTO BLOED STREET, PROCEED TURN RIGHT INTO JERUSALEM STREET, PROCEED AND ENTER JERUSALEM TAXI RANK, OFFLOAD AND LOAD ALL THE WAY.

RETURN ROUTE:

FROM JERUSALEM TAXI RANK, LOAD, PROCEED TO BOOM STREET, PROCEED AND TURN LEFT INTO DR SALVAGE STREET, PROCEED AND TURN LEFT INTO VOORTREKKER ROAD, PROCEED TURN RIGHT INTO FREDERIKA STREET, PROCEED AND STURN RIGHT INTO FRATES STREET, PROCED AND TURN LEFT INTO MICHAEL BRIK, PROCEED TO STORMVOEL ROAD, PROCEED AND TURN RIGHT INTO MASAKHANE ROAD, PROCEED AND TURN RIGHT INTO ZASM STREET, TURN RIGHT INTO MASAKHANE STREET, PROCEED AND ENTER DENNEBOOM TAXI RANK, OFFLOAD AND LOAD ALL THE WAY.

7.1.1.3 DENNEBOOM/MAMELODI EAST TAXI RANK (Origin), MARABASTAD VIA GEZINA/SOUTPAN/CHAMBELIN (Destination) - GPTSHMATA1903A1(1001MY1001IF00052044)FROM DENNEBOOM TAXI RANK, LOAD, TURN LEFT INTO TSAMAYA ROAD, PROCEED TO STORMVOEL, PROCEED AND TURN LEFT INTO SOUTPAN ROAD, PROCEED TO BLOED STREET, OFFLOAD ONLY, TURN RIGHT INTO JERUSALEM STREET, PROCEED AND ENTER JERUSALEM TAXI RANK, OFFLOAD AND LOAD ALL THE WAY.

RETURN ROUTE:

FROM JERUSALEM TAXI RANK, LOAD, TURN RIGHT INTO BOOM STREET, PROCEED TO DR SALVAGE, PROCEED TO SOUTPAN ROAD, PROCEED AND TURN LEFT INTO SOUTPAN, PROCEED INTO MICHAEL BRINK, PROCEED TO STORMVOEL, PROCEED TO MASAKHANE ROAD, PROCEED AND TURN RIGHT INTO ZASM STREET, TURN RIGHT INTO MASAKHANE STREET, PROCEED AND ENTER DENNEBOOM TAXI RANK, OFFLOAD AND LOAD ALL THE WAY.

7.1.1.3 DENNEBOOM/MAMELODI EAST TAXI RANK (Origin), MARABASTAD VIA GEZINA/SOUTPAN/CHAMBELIN (Destination) - GPTSHMATA1903A2(1001MY1001IF00052045)FROM DENNEBOOM TAXI RANK, TURN RIGHT INTO TSAMAYA ROAD, PROCEED TO STORMVOEL ROAD,PROCEED TO MICHAEL BRINK, TURN LEFT INTO CHAMBERLIAN ROAD, PROCEED TURN RIGHT INTO SOUTPAN ROAD,PROCEED TO BLOED STREET, OFFLOAD ONLY, TURN RIGHT INTO JERUSALEM STREET, PROCEED AND ENTER JERUSALEM TAXI RANK, OFFLOAD AND LOAD ALL THE WAY.

RETURN ROUTE:

FROM JERUSALEM TAXI RANK, LOAD, TURN RIGHT INTO BOOM STREET, PROCEED TO DR SALVAGE, PROCEED TO SOUTPAN ROAD, PROCEED AND TURN LEFT INTO SOUTPAN, PROCEED TO STORMVOEL, PROCEED TO MASAKHANE ROAD, PROCEED AND TURN RIGHT INTO ZASM STREET, TURN RIGHT INTO MASAKHANE STREET, PROCEED AND ENTER DENNEBOOM TAXI RANK, OFFLOAD AND LOAD ALL THE WAY

7.1.1.3 DENNEBOOM/MAMELODI EAST TAXI RANK (Origin), MARABASTAD VIA GEZINA/SOUTPAN/CHAMBELIN (Destination) - GPTSHMATA1903A3(1001MY1001IF00052051)FROM MAMELODI EAST TAXI RANK, LOAD, TURN LEFT INTO TSAMAYA ROAD, TURN RIGHT INTO CROSS ROAD, PROCEED INTO LEDWABA STREET, PROCEED INTO SIBANDA STREET, TURN RIGHT INTO TSAMAYA ROAD, PASS DENNEBOOM TAXI RANK, PROCEED TO STORMVEOL ROAD, PROCEED TO MICHAEL BRINK STREET, TURN LEFT INTO D.F. MALAN, TURN RIGHT INTO H.F VERWOED DRIVE, PROCEED AND TURN RIGHT INTO DR SALVAGE ROAD, PROCEED TURN LEFT INTO BLOED STREET, PROCEED TURN RIGHT INTO JERUSALEM STREET, PROCEED AND ENTER JERUSALEM TAXI RANK, OFFLOAD AND LOAD ALL THE WAY.

RETURN ROUTE:

FROM JERUSALEM TAXI RANK, LOAD, PROCEED TO BOOM STREET, PROCEED AND TURN LEFT INTO DR

SALVAGE STREET, PROCEED AND TURN LEFT INTO VOORTREKKER ROAD, PROCEED TURN RIGHT INTO FREDERIKA STREET, PROCEED AND TURN RIGHT INTO FRATES STREET, PROCEED AND TURN LEFT INTO MICHAEL BRINK, PROCEED TO STORMVOEL ROAD, PROCEED AND TURN RIGHT INTO MASAKHANE ROAD, PROCEED INTO TSAMAYA ROAD, TURN LEFT INTO SIBANDA STREET, TURN RIGHT INTO LEDWABA STREET, PROCEED INTO CROSS ROAD, PROCEED AND TURN LEFT INTO TSAMAYA ROAD, PROCEED AND ENTER MAMELODI EAST TAXI RANK, OFFLOAD AND ALL THE WAY.

7.1.1.3 DENNEBOOM/MAMELODI EAST TAXI RANK (Origin), MARABASTAD VIA GEZINA/SOUTPAN/CHAMBELIN (Destination) - GPTSHMATA1903A4(1001MY1001IF00052052)FROM MAMELODI EAST TAXI RANK, LOAD, TURN LEFT INTO TSAMAYA ROAD, TURN RIGHT INTO CROSS ROAD, PROCEED INTO LEDWABA STREET, PROCEED INTO SIBANDA STREET, TURN RIGHT INTO TSAMAYA ROAD, PASS DENNEBOOM TAXI RANK, PROCEED TO STORMVEOL ROAD, TURN LEFT INTO SOUTPAN ROAD, PROCEED TO DR SALVAGE ROAD, PROCEED STRAIGHT INTO BLOED STREET, OFFLOAD AND LOAD, PROCEED AND TURN RIGHT INTO JERUSALEM STREET, PROCEED AND ENTER MARABASTAD MAIN TAXI RANK, OFFLOAD AND LOAD.

RETURN USING SAME ROUTE

7.1.1.3 NELLMAPIUS TAXI RANK (Origin), MARABASTAD\JERUSELEM TAXI RANK (Destination) -GPTSHMATA1904(1000PO1001IF00052069)FROM NELLMAPIUS TOWNSHIP MAIN TAXI RANK, LOAD, PROCEED TO ALWYN STREET, TURN RIGHT INTO OLD PRETORIA STREET,TURN RIGHT INTO HANS STRYDOM, TURN RIGHT INTO N4 WEST,PROCEED TO PRETORIUS STREET, PROCEED AND TURN RIGHT INTO BOSMAN STREET,PROCEED TURN LEFT INTO BLOEDSTREET, PROCEED TURN RIGHT INTO JERUSALEM STREET, PROCEED AND ENTER JERUSALEM TAXI RANK, OFFLOAD AND LOAD.

RETURN ROUTE:

FROM JERUSALEM TAXI RANK, LOAD, PROCEED TO BOOM STREET, PROCEED AND TURN RIGHTY INTO ANDRIES STREET, PROCEED AND TUR NLEFT INTO SCHOEMAN STREET, PROCEED TO N2 EAST, PROCEED, TURN HANS STRYDOM STREET, PROCEED AN D TURN LEFT INTO OLD PRETORIA ROAD, PROCEED AND TURN ALWYN STREET, PROCEED AND ENTER NELLMAPIUS TOWN, OFFLAOD AND LOAD ALL THE WAY.

7.1.1.3 NELLMAPIUS MAIN TAXI RANK (Origin), PRINSLOO TEMPORARY ALLOCATED TAXI RANK (Destination) -GPTSHMATA1905(1000PN1000LT00052070)FROM NELLMAPIUS MAIN TAXI RANK, LOAD, PROCEED TO ALWYN STREET, TURN RIGHT INTO OLD PRETORIA ROAD, PROCEED TO CHURCH STREET, PROCEED AND TUR NLEFT IJNTO PRINSLOO STREET, TURN RIGHT INTO PRETORIA STREET, PROCEED AND TURN RIGHT INTO VANDERWALT STREET, PROCEED TO BLOED TAXI RANK, OFFLOAD, PROCEED AND TURN RIGHT INTO BOOM STREET, PROCEED INTO PRINSLOO STREET, AND ENTER PRINSLOO STREET TEMPORARY RANK, OFFLOAD AND LOAD ALL THE WAY.

RETURN ROUTE:

FROM PRINSLOO STREET TEMPORARY TAXI RANK, LOAD, PROCEED AND TURN LEFT INTO CHURCH STREET, PROCEED TO OLD PRETORIA ROAD, PROCEED AND TURN LEFT INTO ALWYN STREET, AND ENTER NELLMAPIUS TAXI RANK, OFFLOAD AND LOAD ALL THE WAY.

7.1.1.4 NELLMAPIUS MAIN TAXI RANK (Origin), BOSMAN STATION TAXI RANK (Destination) -GPTSHMATA1906(1000PN10012J00052071)FROM NELLMAPIUS TAXI RANK, LOAD, PROCEED TO ALWYN STREET, TURN LEFT INTO LESEDI STREET, PROCEED TO OLD PRETORIA ROAD, TURN LEFT INTO SIMON VERMOTEN, PROCEED AND TURN RIGHT INTO N4, PROCEED TO PRETORIUS STREET, TURN LEFT INTO PAUL KRUGER STREET,TURN RIGHT INTO SCHIDING STREET,PROCEED TO BOSMAN STATION, OFFLOAD,

RETURN BY TURNING RIGHT INTO JACOB MAREE STREET, TURN RIGHT INTO SCHOEMAN STREET, BACK INTO N4 EAST, PROCEED TURN LEFT INTO SIMON VERMOTEN, PROCEED AND TURN RIGHT INTO OLD PRETORIA ROAD, PROCEED AND ENTER NELLMAPIUS TAXI RANK, OFFLOAD AND LOAD ALL THE WAY.

7.1.1.4 NELLMAPIUS MAIN TAXI RANK (Origin), PRETORIA BLOED STREET MAIN TAXI RANK (Destination) -GPTSHMATA1907(1000PN1001OL00052072)FROM NELLMIPIUS TAXI RANK, LOAD, PROCEED INTO ALWYN STREET, TURN RIGHT INTO OLD PRETORIA ROAD, PROCEED AND TURN LEFT INTO WATERMEYER ROAD, PROCEED AND TURN RIGHT INTO N4 WEST, PROCEED TO PRETORIA STREET, PROCEED AND TURN RIGHT INTO BEATRICE STREET, PROCEEDAND TURN LEFT INTO DR SALVAGE ROAD, PROCEED TO BLOED STREET, OFFLOAD AND LOAD ALL THE WAY.

RETURN ROUTE:

FROM BLOED STREET, LOAD, TURN RIGHT INTO BOOM STREET, PROCEED AND TURN RIGHT INTO PRINSLOO STREET, PROCEED AND TURN RIGHT INOT PRINSLOO STREET, PROCEED AND TURN LEFT INTO WATERMEYER ROAD, PROCEED AND TURN RIGHT INTO PRETORIA ROAD, PROCEED AND TURN LEFT INTO ALWYN STREET, PROCEED AND ENTER NELLMAPIUS TAXI RANK, OFFLOAD AND LOAD ALL THE WAY.

7.1.1.4 DENNEBOOM STATION MAIN TAXI RANK (Origin), BUFFERZONE/IKAGENG/PHOMOLONG/MAMELODI EXTENSION 6 TEMPORARY ALLOCATED TAXI RANK (Destination) -GPTSHMATA1908(1001MY1000GX00052074)FROM DENNEBOOM STATION MAIN TAXI RANK, LOAD, TURN RIGHT INTO TSAMAYA ROAD PROCEED INTO SERAPENG STREET, PASS MAMELODI DAY HOSPITAL PROCEED, TURN LEFT INTO MOTIMALENYORA STREET. DROP OFF AND LOAD.PROCEED AND TURN RIGHT INTO POLOMETSI STREET, DROP OFF AND LOAD, TURN RIGHT INTO MOLOKOLOKO STREET DROP OFF AND LOAD , PROCEED TURN RIGHT INTO HINTER LAND DRIVE, PROCEED AND PASS HANS STRYDOM ROAD, DROP OFF AND LOAD.PROCEED AND CHANGE INTO MOHWELERENG STREET PROCEED UP TO HANS STRYDOM ROAD DROP OFF AND LOAD.

RETURN BACK USING THE SAME ROUTES LOAD.

7.1.1.4 NELLMAPIUS MAIN TAXI RANK (Origin), PRETORIA BLOED STREET MAIN TAXI RANK (Destination) -GPTSHMATA1907A1(1000PN10010L00052073)FROM NELLMIPIUS TAXI RANK, LOAD, PROCEED ALWYN STREET, TURN RIGHT INTO OLD PRETORIA ROAD, PROCEED TRURN RIGHT INTO SILVERTON OAKLAND ROAD, PROCEED TO STORMVOEL ROAD, PROCEED TO MICHAEL BRINK ROAD, PROCEED AND TURN LEFT INTO H.F. VERWOED DRIVE, PROCEED AND TURN RIGHT INTO DOCTOR SAVAGE ROAD, PROCEDD TO BLOED STREET RANK OFFLOAD AND LOAD ALL THE WAY.

RETURN ROUTE:

FROM BLOED STREET TAXI RANK, TURN RIGHT INTO BOOM STREET, PROCEED TO DR SALVAGE ROAD, TURN LEFT INOT VOORTREKKER ROAD, PROCEED TURN RIGHT INTO FREDERIKA STREET, PROCEED AND TURN RIGHT INTO FRATES DRIVE, TURN LEFT INTO MICHAEL BRINK STREET, PROCEED TO STORMVOEL ROAD, PROCEED AND TURN RIGHT INTO SILVERTON AUCKLAND ROAD, PROCEED AND TURN RIGHT INTO PRETORIA ROAD, PROCEED AND TURN LEFT INTO ALWYN ROAD, PROCEED AND ENTER NELLMAPIUS TAXI RANK. OFFLOAD AND LOAD ALL THE WAY.

- 7.1.1.4 DENNEBOOM STATION MAIN TAXI RANK (Origin), LION BRIDGE\MOTIMALENYORA\EXT 4 TEMPORARY ALLOCATED TAXI RANK (Destination) - GPTSHMATA1910(1001MY1001MY00052076)FROM DENNEBOOM STATION MAIN TAXI RANK .TURN RIGHT INTO TSAMAYA ROAD PROCEED AND TURN RIGHT INTO PHIRI STREET PROCEED TURN LEFT INTO HINTER LAND DRIVE PROCEED AND TURN LEFT INTO BROADWAY DRIVE .PROCEED AND JOIN PHATUDI STREET.PROCEED TURN LEFT INTO TSAMAYA ROAD .PROCEED NAD TURN LEFT INTO THE DENNEBOOM MAIN TAXI RANK.DROP OFF AND LOAD.
- 7.1.1.4 DENNEBOOM STATION MAIN TAXI RANK (Origin), SHELL GARAGE\PHOMOLONG\EXT 6 TEMPORARY ALLOCATED TAXI RANK (Destination) - GPTSHMATA1909(1001MY1000GX00052075)FROM DENNEBOOM STATION MAIN TAXI RANK, LOAD, TURN RIGHT INTO TSAMAYA ROAD PROCEED AND TURN RIGHT INTO HINTER LAND DRIVE PROCEED AND PASS HANS STRYDOM ROAD, DROP OFF AND LOAD PROCEED AND CHANGE INTO MOHWELERENG STREET PROCEED UP TO HANS STRYDOM ROAD DROP OFF AND LOAD.

RFTURN1:

FROM MAHWELERENG TURN LEFT INTO HANS STRYDOM ROAD, PROCEED TURN RIGHT INTO HINTER LAND DRIVE, PROCEED TURN LEFT INTO TSAMAYA ROAD PROCEED TURN LEFT INTO DENNEBOOM MAIN TAXI RANK, DROP OFF AND LOAD.

- 7.1.1.4 DENNEBOOM STATION MAIN TAXI RANK (Origin), MAHUBE\EXT10\EXT17 TEMPORARY ALLOCATED TAXI RANK (Destination) - GPTSHMATA1912(1001MY1000NP00052081)FROM DENNEBOOM STATION MAIN TAXI RANK .TURN RIGHT INTO TSAMAYA ROAD PROCEED AND TURN RIGHT INTO MALULEKE STREET, JOIN HANS STRYDOM TURN LEFT IN TSAMAYA ROAD PROCEED AND TURN LEFT INTO DENNEBOOM STATION MAIN TAXI RANK.
- 7.1.1.4 DENNEBOOM STATION MAIN TAXI RANK (Origin), PHASE 5\RDP\LUSAKA\EXT11\EXT 5 TEMPORARY ALLOACTED TAXI RANK (Destination) - GPTSHMATA1911(1001MY1205RN00052079)FROM DENNEBOOM STATION MAIN TAXI RANK. TURN RIGHT INTO TSAMAYA ROAD PROCEED AND TURN RIGHT INTO SHILOBANE STREET DROP OFF AND LOAD, PROCEED TURN LEFT INTO HANS STRYDOM ROAD, PROCEED AND TURN RIGHT INTO HECTOR PIETERSON DRIVE DROP OFF AND LOAD.

RETURN BACK USING THE SAME ROUTES.

7.1.1.4 DENNEBOOM STATION MAIN TAXI RANK (Origin), SANDS\KUBONE TEMPORARY ALLOCATED TAXI RANK (Destination) - GPTSHMATA1914(1001MY138AP600052094)FROM DENNEBOOM STATION MAIN TAXI RANK. TURN LEFT INTO TSAMAYA ROAD . TURN RIGHT INTO MAKHUBELA STREET, DROP OFF AND LOAD . JOIN KUBONE

STREET, PROCEED INTO H.M PITJE STREET, TURN LEFT INTO TSOMO STREET DROP OFF AND LOAD, PROCEED TO BALEBOGENG CENTRE, DROP OFF AND LOAD.

RETURN BACK USING THE SAME ROUTES.

7.1.1.4 DENNEBOOM STATION MAIN TAXI RANK (Origin), SANDS\MASEKO TEMPORARY ALLOCATED TAXI RANK (Destination) - GPTSHMATA1913(1001MY138EEQ00052086)FROM DENNEBOOM STATION MAIN TAXI RANK .TURN RIGHT INTO TSAMAYA ROAD PROCEED AND TURN LEFT INTO DR REBEIRO DRIVE, TURN RIGHT INTO SHABANGU STREET, AND PROCEED PASS MASEKO SHOPPING CENTRE, PROCEED AND JOIN TSOMO STREET, TURN LEFT INTO SIBANDA STREET, DROP OFF AND LOAD PROCEED TO WATERKLOOF STREET.THEN JOIN TSAMAYA ROAD, DROP OFF AND LOAD, THE PROCEED TO DENNEBOOM STATION MAIN TAXI RANK,

RETURN BACK USING THE SAME ROUTES.

- 1) AOGPGP0120900 2) MS MOHLAPAMASWE 73020258420823) 151 BLOCK MM, SOSHANGUVE, PRETORIA, 0152 7 Soshanguve Taxi Owners Association
- 4) not available New OL6)

Soshanguve Taxi Owners Association 5) 1 x 15 (Seating) Gazette Number: GPGTSHW816 (13 Dec 2016)

- 7.1.) Proposed List of Routes
- 7.1.1.) Minibus taxi-type service
- 7.1.1.1. SOSHANGUVE RIETGAT MAIN TAXI RANK (Origin), ALL LOCAL OPERATIONS (Destination) -GPTSH(SOTOA)3608(10010K1001UN00055571)FROM ALL SECTIONS OF SOSHNGUVE i.e. BLOCKS AA, BB, CC, DD, FF, GG, HH, JJ, KK, MM, NN, SS, TT, XX, UU, YY, WW, F, G, L, M, N, P, R, S, T, U, V, W, X, Y AND EXTENSIONS 1 – 13 AND ALL FUTURE EXTENSIONS AND RETURN.
- 7.1.1.2. SOSHANGUVE TRANSFER TEMPORARY TAXI RANK (Origin), WINTERVELD CHECKERS SHOPPING CENTRE (Destination) - GPTSHSOTOA3602(10010M12056F00052053)FROM SOSHANGUVE TRANSFER TEMPORARY TAXI RANK, LOAD, PROCEED STRAIGHT INTO COMMISSIONER STREET, OFFLOAD AND LOAD, PROCEED TO WALTER, OFFLOAD AND LOAD,PROCEED ALONG BLOCK E AND LEWATE POLICE STATION, OFFLOAD AND LOAD, PROCEED TO MAGATOE, OFFLOAD AND LOAD, PROCEED INTO CHECKERS SHOPPING CENTRE, OFFLOAD AND LOAD.

RETURN BACK USING THE SAME ROUTE.

7.1.1.3. SOSHANGUVE RIETGAT MAIN TAXI RANK (Origin), PRETORIA BLOED STREET MAIN TAXI RANK (Destination) -GPTSHSOTOA3601A1(1000MW1001MX00051946)ALTERNATIVE ROUTE:A1 FROM MABOPANE STATION REITGART TAXI RANK, LOAD, TURN LEFT INTO BUITEKANT STREET, TURN RIGHT INTO MASHAMAITE FOURWAY STOP, PROCEED TO BLOCK BB AND FF, LOAD AND OFFLOAD, PROCEED TO BLOCK KK, LOAD AND OFFLOAD, TURN LEFT INTO SOUTPAN ROAD,LOAD AND OFFLOAD, PROCEED AND TURN RIGHT INTO SOSHANGUVE BLOCK T, LOAD AND OFFLOAD, PROCEED TO BLOCK V, LOAD AND OFFLOAD, TURN RIGHT INTO LUCAS MANGOPE HIGHWAY, TURN LEFT INTO BLOCK W AND BLOCK P, LOAD AND OFFLOAD, TURN RIGHT BETWEEN BLOCK R, LOAD AND OFFLOAD, PROCEED TO BLOCK Y AND BLOCK P, LOAD AND OFFLOAD, TURN RIGHT BETWEEN BLOCK MM AND BLOCK P, LOAD AND OFFLOAD, TURN LEFT INTO M35 (SOUTPAN ROAD), LOAD AND OFFLOAD, PROCEED AND TURN LEFT INTO R566, LOAD AND OFFLOAD, TURN RIGHT INTO LAVENDER STREET, LOAD AND OFFLOAD, TURN LEFT INTO VOORTREKKER STREET, LOAD AND OFFLOAD, TURN RIGHT INTO DOCTOR SAVAGE ROAD, OFFLOAD AND LOAD, TURN RIGHT INTO PRETORIA BLOED STREET MAIN TAXI RANK. LOAD AND OFFLOAD.

RETURN ROUTE

FROM BLOED STREET MAIN TAXI RANK. LOAD, TURN RIGHT INTO BLOED STREET, TURN RIGHT INTO VAN DER WALT STREET, TURN RIGHT INTO BOOM STREET, TURN LEFT INTO DOCTOR SAVAGE STREET, CONTINUE ON SAME ROUTE AS TAKEN WHEN COMING LOADING AND OFFLOADING FROM THIS POINT.

7.1.1.4. SOSHANGUVE RIETGAT MAIN TAXI RANK (Origin), PRETORIA BLOED STREET MAIN TAXI RANK (Destination) -GPTSHSOTOA3601A3(1000MW1001MX00051947)ALTERNATIVE ROUTE: A3 FROM SOSHANGUVE RIETGAT MAIN TAXI RANK, LOAD, TURN RIGHT INTO BUITEKANT STREET, PROCEED AND PASS COMMISSIONER STREET, TURN RIGHT INTO RUTH FIRST STREET, OFFLOAD AND LOAD, TURN LEFT INTO M17, OFFLOAD AND LOAD, PROCEED AND TURN LEFT INTO M20, PROCEED TO BLOCK XX, LOAD AND OFFLOAD, AND TURN LEFT INTO R80, PROCEED AND TURN LEFT INTO BREMMER STREET, OFFLOAD ONLY, TURN LEFT INTO WILHELEM STREET, OFFLOAD ONLY, TURN LEFT INTO CLEREMONT STREET, OFFLOAD ONLY, TURN RIGHT INTO MOET STREET, OFFLOAD, TURN RIGHT INTO D.F MALAN STREET,

OFFLOAD, TURN LEFT INTO BOOM STREET, OFFLOAD AND LOAD, PROCEED AND TURN RIGHT INTO BLOE STREET, PROCEED AND TURN RIGHT INTO BLOED STREET MAIN TAXI RANK, OFFLOAD AND LOAD.

RETURN ROUTE:

FORM PRETORIA BLOED STREET MAIN TAXI RANK, LOAD, TURN RIGHT INTO BLOED STREET, TURN RIGHT INTO D.F MALAN STREET,.....PROCEED ON THE SOME ROUTE AS TAKEN WHEN COMING, UP UNTIL SOSHANGUVE REITGAT MAIN TAXI RANK,

7.1.1.5. SOSHANGUVE RIETGAT MAIN TAXI RANK (Origin), PRETORIA BLOED STREET MAIN TAXI RANK (Destination) -GPTSHSOTOA3601A2(1000MW1001MX00051948)ALTERNATIVE ROUTE A2: FROM SOSHANGUVE RIETGAT MAIN TAXI RANK, LOAD, TURN RIGHT INTO BUITEKANT STREET, PROCEED AND PASS COMMISSIONER STREET, PROCEED ALONG SIDE BLOCK M, OFFLOAD AND LOAD, TURN RIGHT INTO RUTH FIRST, OFFLOAD AND LOAD, TURN LEFT INTO M17 CENTRAL HOUSE ROAD, OFF LOAD AND LOAD, PROCEEDAND TURN LEFT INTO M20 BETWEEN EXT.8 AND 3, PROCEED AND TURN RIGHT INTO M20, BETWEEN EXT.4.5, AND 9, PROCEED STRAIGHT INTO ROSSLYN, PASS R566 INTO DOREEN STREET, OFFLOAD AND LOAD, TURN LEFT INTO FIRST ROAD, TURN RIGHT INTO HENDRICH STREET, PROCEED AND ENTER WONERPARK SHOPPING COMPLEX, OFFLOAD AND LOAD, TURN LEFT INTO HENDRICH STREET, PROCEED AND TURN LEFT INTO R513, PROCEED STRAIGHT INTO PRETORIA NORTH, OFFLOAD AND LOAD, TURN LEFT DAN DE WIT NEL, OFFLOAD AND LOAD, TURN RIGHT INTO GERT MARITZ STREET, LOAD AND OFFLOAD, TURN LEFT INTO EMILY HOPHOUSE STREET, TURN RIGHT PRETORIA NORTH SHOPRITE CHECKERS TEMPORARY ALLOCATED TAXI RANK, OFFLOAD AND LOAD, TURN LEFT INTO FERT MARITZ STREET, TURN RIGHT INTO KOOS DE LA REY STREET, OFFLOAD AND LOAD, TURN LEFT INTO RACHEL DE BEER, PROCEED STRAIGHT INTO WONDERBOOM INFORMAL TAXI RANK, DROP OFF AND LOAD, PROCEED INTO PAUL KRUGER STREET, TURN LEFT INTO BOOM STREET, OFFLOAD ONLY, TURN RIGHT INTO ADRIES STREET, OFFLOAD ONLY, LEFT INTO VERMUELEN, OFFFLOAD ONLY, TURN LEFT INTO VAN DER WALT STREET, OFFLOAD ONLY, TURN RIGHT INTO BOOM STREET, OFFLOAD ONLY, TURN RIGHT INTO BLOED STREET, PROCEED AND TURN RIGHT INTO BLOED STREET TAXI RANK, OFFLOAD AND LOAD,

RETURN ROUTE:

FROM BLOED STREET MAIN TAXI RANK, LOAD, TURN RIGHT INTO BLOED STREET, TURN RIGHT INTO PAUL KRUGER STREET, PROCEED ON SAME ROUTE AS TAKEN WHEN COMING, UP UNTIL SOSHANGUVE REITGAT MAIN TAXI RANK.

7.1.1.6. SOSHANGUVE RIETGAT MAIN TAXI RANK (Origin), WONDERPARK SHOPPING COMPLEX TAXI RANK (Destination) - GPTSH(SOTOA)3607.A1(10010K1001UM00055570)FROM SOSHANGUVE RIETGAT MAIN TAXI RANK, LOAD, TURN RIGHT INTO BUITEKANT STREET, PROCEED AND PASS COMMISSIONER STREET, PROCEED ALONG SIDE BLOCK M, OFFLOAD AND LOAD, PROCEED STAIGHT BETWENN BLOCK UU AND WW, OFFLOAD AND LOAD. TURN LEFT INTO M20, TURN RIGHT INTO BLOCK XX, PROCEED INTO BLOCK XX INFORMAL TAXI RANK, LOAD AND OFFLOAD, PROCEED AND TURN LEFT INTO M20, TURN LEFT INTO M20 BETWEEN EXT.4,5, AND 9, PROCEED STRAIGHT INTO TURN RIGHT INTO PIET PRETORIUS STREET, TURN RIGHT INTO ROSSLYN TAXI RANK, LOAD AND OFFLOAD, PROCEED AND TURN RIGHT INTO PIET PRETORIUS STREET, TURN LEFT INTO R566, TURN RIGHT INTO DOREEN STREET, OFFLOAD AND LOAD, TURN LEFT INTO FIRST ROAD, TURN RIGHT INTO HENDRICH STREET, PROCEED AND ENTER WONERPARK SHOPPING COMPLEX INFORMAL TAXI RANK. OFFLOAD AND LOAD.

RETURN USING SAME ROUTE

7.1.1.7. SOSHANGUVE RIETGAT MAIN TAXI RANK (Origin), PRETORIA BLOED STREET MAIN TAXI RANK (Destination) -GPTSHSOTOA3601(1000MW1001FJ00051943)FROM SOSHANGUVE RIETGART MAIN TAXI RANK, LOAD, TURN RIGHT INTO BUITEKANT STREET, PROCEED AND TURN LEFT INTO COMMISSIONER STREET, LOAD, PROCEED INTO R80, PROCEED AND WONDERPARK SHOPPING COMPLEX, PROCEED AND TURN RIGHT INTO D.F MALAN ROAD, LOAD AND OFFLOD, TURN LEFT INTO BOOM STREET, LOAD AND OFFLOAD, PROCEED AND TURN RIGHT INTO SCHUBBART STREET, LOAD AND OFFLOAD, TURN LEFT INTO VERMUELEN STREET, OFFLOAD AND LOAD, TURN LEFT INTO DU TOIT STREET, OFFLOAD AND LOAD, TURN RIGHT INTO BLOED STREET MAIN TAXI RANK. DROP OFF AND LOAD.

RETURN ROUTE

FROM PRETORIA BLOED STREET MAIN TAXI RANK, LOAD, TURN RIGHT INTO BLOED STREET, RIGHT INTO D.F. MALAN, PROCEED ON THE SAME ROUTE AS TAKEN ON FORWARD JOURNEY.

7.1.1.8. SOSHANGUVE RIETGAT MAIN TAXI RANK (Origin), PRETORIA BLOED STREET MAIN TAXI RANK (Destination) -GPTSHSOTOA3601A4(1000MW1001MX00051945)FROM SOSHANGUVE REIGART MAIN TAXI RANK, LOAD, TURN LEFT INTO BUITEKANT STREET,PROCEED TO BLOCK BB, OFF LOAD AND LOAD, PROCEED TO BLOCK FF,LOAD AND OFF LOAD, PROCEED TO BLOCK NN, OFFLOAD AND LOAD, PROCEED TO BLOCK GG AND LL, OFFLOAD AND LOAD, PROCEED AND PASS MANGOPE HIGHWAY, PROCEED TO BLOCK JJ AND HH, LOAD AND OFFLOAD, PROCEED STRAIGHT BETWEEN APLA AND BLOCK HH,OFFLOAD AND LOAD, PROCEED STRAIGHT ALONGSIDE BLOCK HH AND ACA JOE, OFFLOAD AND LOAD, PROCEED TO KOPANONG POLICE STATION, OFFLOAD AND LOAD, PROCEED STRAIGHT ALONG BLOCK GG, OFFLOAD AND LOAD, PROCEED ALONG BLOCK FF, OFFLOAD AND LOAD, PROCEED ALONG BLOCK BB AND BLOCK DD, OFFLOAD AND LOAD, PROCEED STRAIGHT BETWEEN BLOCK AA AND CC, OFFLOAD AND LOAD, PROCEED TO BLOCK G AND F, OFFLOAD AND LOAD, PROCEED BETWEEN BLOCK F ND H, OFFLOAD AND LOAD, PROCEED TO BLOCK G AND F, OFFLOAD AND LOAD, PROCEED BETWEEN BLOCK F ND H, OFFLOAD AND LOAD, TURN LEFT INTO TOTAL GARAGE, OFF LOAD AND LOAD, TURN LEFT INTO COMMISSIONER STREET, OFFLOAD AND LOAD, PROCEED TO TRANSFER TAXI RANK, OFFLOAD AND LOAD, TURN LEFT INTO COMMISSIONER STREET, OFFLOAD AND LOAD, PROCEED TO TRANSFER TAXI RANK, OFFLOAD AND LOAD, TURN RIGHT INTO R80, PROCEED AND PASS WONDERPARK SHOPPING COMPLEX, PROCEED AND TURN RIGHT INTO D.F MALAN ROAD, LOAD AND OFFLOD, TURN LEFT INTO BOOM STREET, LOAD AND OFFLOAD, PROCEED AND TURN RIGHT INTO D.F MALAN ROAD, LOAD AND OFFLOAD, TURN LEFT INTO BOOM STREET, STREET, OFFLOAD AND LOAD, PROCEED STRAIGHT AND TURN LEFT INTO BEATRICE STREET, OFFLOAD AND LOAD, TURN RIGHT INTO SOUTSPANBERG ROAD, OFFLOAD AND LOAD, PROCEED INTO DR SALVAGE ROAD,TURN RIGHT INTO BLOED STREET, PROCEED AND TURN RIGHT INTO PRETORIA BLOED STREET MAIN TAXI RANK OFF LOAD AND LOAD.

RETURN ROUTE:

FROM PRETORIA BLOED STREETMAIN TAXI RANK, LOAD, TURN RIGHT INTO BLOED STREET, PROCEED AND TURN RIGHT INTO DF MALAN DRIVE, PROCEED ON SAME ROUTE AS TAKEN WHEN COMING, UP TO RIETGAT TAXI RANK.

7.1.1.9. SOSHANGUVE RIETGAT MAIN TAXI RANK (Origin), GA-RANKUWA GEORGE MUKHARI HOSPITAL TAXI RANK (Destination) - GPTSHSOTOA3604(1000MW1000MP00051942)FROM SOSHANGUVE TRANSFER TAXI RANK, LOAD, TURN RIGHT INTO BUITEKANT STREET,TURN RIGHT INTO RUTH FIRST STREET, LEFT INTO M17, PROCEED STRAIGHT BETWEEN BLOCK TT AND EXT 1, PASS M20, PROCEED STRAIGHT BETWEEN EXT 8 AND 11, AND FUTURE EXT 15, OFFLOAD AND LOAD ALL THE WAY, TURN RIGHT INTO GA-RANKUWA/ GEORGE MUKHARI HOSPITAL TAXI RANK, OFFLOAD AND LOAD.

RETURN BACK THE SAME ROUTE ... UP UNTIL SOSHANGUVE RIETGAT MAIN TAXI RANK.

7.1.1.1 SOSHANGUVE RIETGAT MAIN TAXI RANK (Origin), GA-RANKUWA GEORGE MUKHARI HOSPITAL TAXI RANK (Destination) - GPTSHSOTOA3603(1000MW1000MP00051941)FROM SOSHANGUVE TRANSFER TAXI RANK, LOAD, PROCEED INTO COMMISSIONER STREET, PASS BUITEKANT STREET, PROCEED AND TURN LEFT AT WALTER'S GARAGE, LOAD AND OFFLOAD ALL THE WAY, TURN LEFT INTO LOVEDAY STREET, TURN RIGHT IN BETWEEN BLOCK C AND UX, PROCEED AND TURN LEFT INTO LUCAS MANGOPE HIGHWAY, PROCEED STRAIGHT INTO ZONE 16, PROCEED AND TURN LEFT INTO ZONE 1, TURN LEFT INTO GA-RANKUWA GEORGE MUKHARI HOSPITAL TAXI RANK, OFFLOAD AND LOAD.

RETURN BACK USING THE SAME ROUTE......UP UNTIL SOSHANGUVE TRANSFER TEMPORARY TAXI RANK.

1) AOGPGP0120901 2) MADODA JOHANNES SIBANYONI	3) 7321 UNIT 01, TAAIMAN GOLF VIEW, TSHWANE,
2 6612095481087	0200 ERASMUS AKASIA TAXI ASSOCIATION
4) not available New OL6)	5) 1 x 15 (Seating) Gazette Number: GPGTSHW816 (13 Dec 2016)

7.1.) Proposed List of Routes

7.1.1.) Minibus taxi-type service

7.1.1.1. ROSSLYN MAIN TAXI RANK (Origin), ERASMUS MAIN TAXI RANK (Destination) -GPTSHEATA1101(1001Q610011Q00052225)FROM ROSSLYN TAXI RANK, LOAD TURN LEFT INTO PIET PRETORIUS STREET, PROCEED AND TURN LEFT INTO M20, PROCEED AND CROSS M17, PROCEED AND TURN LEFT INTO ERUSMUS TAXI RANK. DROP OFF AND LOAD PICK UP AND DROP OFF ALONG THE ROUTE.

RETURN ROUTE:

FROM ERASMUS TAXI RANK, LOAD, TIRN RIGHT INTO M20, PROCEED AND CROSS M17, PROCEED AND TURN RIGHT INTO KITSHOF STREET, TURN LEFT INTO PIET RAUTEMBACH STREET, TURN LEFT INTO R566, TURN RIGHT INTO HAARDE MULLER STREET, TURN RIGHT INTO WILLIAM HOY STREET, TURN LEFT INTO HENDRIEK VAN DER BIJL STREET, TURN LEFT INTO HENDRIEK VAN ECK STREET, TURN RIGHT INTO HAARDE MULLER STREET, MAKE A U-TURN AT ROSSLYN STATION, BACK ONTO HAARDE MULLER STREET, TURN LEFT INTO HENDRIEK VAN ECK STREET, TURN RIGHT INTO HEARDE STREET, TURN RIGHT INTO HEARDE MULLER STREET, TURN RIGHT INTO FRED STRAIGHT AND TURN RIGHT INTO ERNEST OPPENHEIMER STREET, TURN RIGHT INTO R566, PROCEED AND TURN LEFT INTO M20, TURN RIGHT INTO FRED OTTO STREET, MAKE A U-TURN AT AKASIA STATION AND REJOIN FRED OTTO STREET, TURN LEFT INTO DEVAAL STREET, MAKE A U-TURN AT AKASIA STATION AND REJOIN FRED OTTO STREET, TURN LEFT INTO DEVAAL STREET, PROCEED UNTIL YOU ENTER ROSSLYN TAXI RANK. DROP OFF AND LOAD PICK UP AND DROP OFF ALONG THE ROUTE

7.1.1.2. ERASMUS MAIN TAXI RANK (Origin), ROSSLYN MAIN TAXI RANK (Destination) -

GPTSHEATA1103(10011Q1001Q600052226)FROM ERASMUS TAXI RANK, LOAD, TURN RIGHT INTO M20, PROCEED AND CROSS M17, PROCEED AND TURN RIGHT INTO KITSHOF STREET, TURN LEFT INTO PIET RAUTEMBACH STREET, TURN LEFT INTO R566, TURN RIGHT INTO HAARDE MULLER STREET, TURN RIGHT INTO WILLIAM HOY STREET, TURN LEFT INTO HENDRIEK VAN DER BIJL STREET, TURN LEFT INTO HENDRIEK VAN ECK STREET, TURN RIGHT INTO HAARDE MULLER STREET, MAKE A U-TURN AT ROSSLYN STATION, BACK ONTO HAARDE MULLER STREET, TURN LEFT INTO HENDRIEK VAN ECK STREET, PROCEED STRAIGHT AND TURN RIGHT INTO ERNEST OPPENHEIMER STREET, TURN RIGHT INTO R566, PROCEED AND TURN LEFT INTO M20, TURN RIGHT INTO FRED OTTO STREET, MAKE A U-TURN AT AKASIA STATION AND REJOIN FRED OTTO STREET, TURN LEFT INTO DEVAAL STREET, PROCEED UNTIL YOU ENTER ROSSLYN TAXI RANK. DROP OFF AND LOAD

PICK UP AND DROP OFF ALONG THE ROUTE

RETURN ROUTE:

FROM ROSSLYN TAXI RANK, LOAD, TURN LEFT INTO PIET PRETORIUS STREET, PROCEED AND TURN LEFT INTO M20, PROCEED AND CROSS M17, PROCEED AND TURN LEFT INTO ERUSMUS MAIN TAXI RANK. PICK UP AND DROP OFF

PICK UP AND DROP OFF ALONG THE ROUTE

7.1.1.3. ERASMUS MAIN TAXI RANK (Origin), Brits Taxi Rank (Destination) -GPTSH(EATA)1105(1001QJ6000Z810169663)FROM ERASMUS TAXI RANK TURN LEFT INTO M20, PROCEED AND TURN RIGHT INTO M17, TURN RIGHT INTO R566, PROCEED AND TURN LEFT INTO BEHRENS AVENUE, PROCEED STRAIGHT AND TURN LEFT INTO BEHRENS TAXI RANK BRITS

ALTERNATIVE RETURN ROUTE:A1

FROM ERASMUS TAXI RANK TURN LEFT INTO M20, PROCEED STRAIGHT TO MANGOPE, HEBRON, KGABALATSANE, RABOKALA, OSKRAAL, CENTREVILLE TO LETLHABILE, TURN LEFT INTO LETLHABILE NEW ROAD, TURN RIGHT INTO R566, RIGHT INTO R511 AND LEFT INTO PIENAAR STREET, TURN LEFT INTO BEHRENS AVENUE TO BEHRENS TAXI RANK, RETURN BACK THE SAME ROUTE.

7.1.1.4. ERASMUS MAIN TAXI RANK (Origin), PRETORIA MARABASTAD STATION MAIN TAXI RANK (Destination) -GPTSH(EATA)1102(1001QJ1001QC00168184)FROM ERASMUS MAIN TAXI RANK, LOAD, TURN RIGHT INTO M20, TURN LEFT INTO SEKOKO ROAD, PROCEED AND TURN LEFT INTO M17, TURN LEFT INTO BLOCK TT, PROCEED THROUGH EXTENTIONS 2,3 & 4, TURN LEFT INTO M20. PROCEED STRAIGHT AND CROSS R566 INTERSECTION, PROCEED AND INTO DOREEN AVENUE, TURN LEFT INTO DAN DE WET NEL ROAD, TURN LEFT INTO GERT MARITZ STREET, PROCEED AND TURN RIGHT KOOS DE LA REY STREET, TURN LEFT INTO RACHEL DE BEER STREET, TURN RIGHT INTO PAUL KRUGER STREET, PROCEED AND TURN RIGHT INTO DF MALAN ROAD, TURN LEFT INOT BOOM STREET, TURN LEFT INTO POTGITER STREET, PROCEED AND ENTER PRETORIA MARABASTAD MAIN TAXI RANK.DROP OFF AND LOAD. PASSENGERS TO BE LOADED AND OFFLOADED ALONG THE ROUTE.

RETURN ROUTE:

FROM PRETORIA MARABASTAD MAIN TAXI RANK, LOAD, TURN LEFT INTO BOOM STREET, TURN LEFT INTO PAUL KRUGER STREET, PROCEED AND TURN LEFT INTO RACHEL DE BEER STREET, TURN LEFT INTO BRITS ROAD, TURN RIGHT INTO DOREEN AVENUE, PROCEED STRAIGHT INTO M20, PROCEED AND CROSS M35, PROCEED INTO EXTENTIONS 2 AND 4, PROCEED INTO BLOCK TT, TURN LEFT INTO M17, TURN RIGHT INTO M20, PROCEED AND TURN LEFT INTO ERASMUS MAIN TAXI RANK. DROP OFF AND LOAD PASSENGERS WILL BE PICKED UP ALONG THE ROUTE:

ALTERNATIVE A1

FROM ERASMUS MAIN TAXI RANK, LOAD, TURN RIGHT INTO M20, PROCEED TO ROSSLYN, TURN LEFT INTO R566, TURN RIGHT INTO PAUL KRUGER STREET, TURN LEFT INTO VERMOELEN STREET, TURN LEFT INTO BETRIX STREET, TURN LEFT INTO SOUTPANSBERG STREET, TURN LEFT INTO DOCTOR SAVAGE STREET, TURN RIGHT INTO BLOED STREET, PROCEED AND TURN RIGHT INTO POTGITER, PROCEED AND ENTER INTO PRETORIA MARABASTAD MAIN TAXI RANK. DROP OFF AND LOAD PASSENGERS WILL BE PICKED UP AND DROPPED OFF ALONG THE ROUTE.

RETURN ROUTE:

7.1.1.5. ERASMUS MAIN TAXI RANK (Origin), PRETORIA BLOED STREET MAIN TAXI RANK (Destination) - GPTSH(EATA)1104(1001QJ10010L00168185)

FROM ERASMUS MAIN TAXI RANK, LOAD, TURN RIGHT INTO M20, PROCEED AND CROSS M17 INTERSECTION, TURN RIGHT INTO AYANDA SCHOOL ROAD, PROCEED INTO EXTENTIONS 8, 9 AND 10, PROCEED AND TURN RIGHT INTO M20, TURN LEFT INTO R566, TURN LEFT INTO R80, PROCEED AND TURN LEFT INTO R55, TURN LEFT INTO WILLEM STREET, TURN LEFT INTO CLEREMONT STREET, TURN LEFT INTO MOOT STREET, TURN RIGHT INTO DF MALAN ROAD, TURN LEFT INTO BOOM STREET, TURN RIGHT INTO SCHUBBAT STREET TURN LEFT INTO VERMOELEN STREET, TURN LEFT INTO DU TOIT STREET, TURN LEFT INTO BLOED STREET, PROCEED AND TURN RIGHT INTO PRETORIA BLOED STREET MAIN TAXI RANK. DROP OFF AND LOAD

PASSENGERS WILL BE PICKED UP AND DROPPED OFF ALONG THIS ROUTE EXCEPT ON R80 AND R55 ROADS.

RETURN ROUTE:

FROM PRETORIA BLOED STREET MAIN TAXI RANK, LOAD, TURN RIGHT INTO BLOED STREET, TURN RIGHT INTO PAUL KRUGER STREET, TURN LEFT INTO R566, TURN RIGHT INTO M20, TURN LEFT INTO AYANDA SCHOOL ROAD, TURN LEFT INTO M20, PROCEED AND TURN LEFT INTO ERASMUS MAIN TAXI RANK.

PASSENGERS WILL BE PICKED UP AND DROPPED OFF ALONG THIS ROUTE EXCEPT ON R80 AND R55 ROADS.

ALTERNATIVE RETURN ROUTE:A1

FROM PRETORIA BLOED STREET MAIN TAXI RANK, LOAD, TURN RIGHT INTO BLOED STREET, PROCEED AND TURN RIGHT INTO DF MALAN, TURN LEFT INTO R80, TURN LEFT INTO HEBRON ROAD, PROCEED AND TURN LEFT INTO ERASMUS MAIN TAXI RANK. DROP OFF AND LOAD.

PASSENGERS WILL BE PICKED UP AND DROPPED OFF ALONG THIS ROUTE EXCEPT ON R80 AND R55 ROADS.

7.1.1.6. ERASMUS MAIN TAXI RANK (Origin), WONDERBOOM STATION MAIN TAXI RANK (Destination) -GPTSH(EATA)1109(1001QJ1001U300168187)FROM ERASMUS TAXI RANK TURN LEFT INTO M20, PROCEED AND JOIN DOREEN AVENUE IN ROSSLYN AND TURN LEFT INTO R566, TURN RIGHT INTO PAUL KRUGER STREET, TURN LEFT INTO LAVENDER ROAD, PROCEED AND TURN LEFT INTO WONDERBOOM JUNCTION MALL. ALTERNATIVE1: FROM ERASMUS TAXI RANK TURN LEFT INTO M20, PROCEED AND JOIN DOREEN AVENUE, TURN LEFT INTO R566, TURN LEFT INTO LAVENDER ROAD, PROCEED AND TURN RIGHT INTO WONDERBOOM JUNCTION MALL. RETURN ROUTE: FROM WONDERBOOM JUNCTION TURN RIGHT INTO LAVENDER ROAD, TURN RIGHT INTO PAUL KRUGER STREET, PROCEED STRAIGHT AND TURN LEFT INTO R566, TURN RIGHT INTO DOREEN AVENUE, PROCEED STRAIGHT AND TURN I EFT INTO R566, TURN RIGHT INTO DOREEN AVENUE, PROCEED STRAIGHT AND TURN I EFT INTO R566, TURN RIGHT INTO DOREEN

AVENUE, PROCEED STRAIGHT AND TURN LEFT INTO R506, TURN RIGHT INTO DOREEN AVENUE, PROCEED STRAIGHT AND TURN LEFT INTO M20 AND LEFT INTO ERASMUS TAXI RANK / FROM WONDERBOOM JUNCTION TURN RIGHT INTO LAVENDER ROAD AND LEFT INTO R566, TURN LEFT INTO DOREEN AVENUE, PROCEED STRAIGHT AND TURN LEFT INTO M20 AND LEFT INTO ERASMUS TAXI RANK

7.1.1.7. ERASMUS MAIN TAXI RANK (Origin), PRETORIA NORTH SHOPPING CENTRE MAIN TAXI RANK (Destination) -GPTSH(EATA)1108(1001QJ1001Q700168188)FROM ERASMUS TAXI RANK TURN LEFT INTO M20, TURN RIGHT INTO DOREEN AVENUE, TURN RIGHT INTO DAN DE WET NEL ROAD, PROCEED AND JOIN ORCHARDS STREET, TURN RIGHT INTO MISPEL AVENUE, PROCEED AND JOIN RAILWAY AVENUE THROUGH EXTENTION 21,22,23,42,43,46,47 AND 48 INTO LONGMORE STREET, TURN LEFT INTO HULTON STREET, TURN RIGHT INTO DOREEN ROAD, TURN LEFT INTO FIRST AVENUERIGHT INTO HEINRICK AVENUE, LEFT INTO R513, PROCEED TO RACHEL DE BEER THROUGH TO KAREN PARK, THERESA PARK TO FLORAUNA INTO PRETORIA NORTH, TURN LEFT INTO KOOS DE LA REY STREET AND LEFT INTO GERRIT MARITZ STREET, PROCEED INTO DAN DE WET NEL ROAD AND RIGHT INTO DOREEN AVENUE, PROCEED INTO M20 AND TURN LEFT INTO ERASMUS TAXI RANK

7.1.1.8. ERASMUS MAIN TAXI RANK (Origin), STEVE BIKO HOSPITAL TAXI RANK (Destination) -GPTSH(EATA)1107(1001QJ10024B00168191)FROM ERASMUS TAXI RANK TURN LEFT INTO M20, PROCEED AND TURN LEFT INTO M17, PROCEED STRAIGHT AND TURN LEFT INTO GA-RANKUWA ROAD, PROCEED STRAIGHT AND TURN RIGHT INTO R566, PROCEED AND TURN LEFT INTO M17, TURN LEFT VAN DER HOFF STREET, TURN RIGHT INTO DF MALAN DRIVE, TURN LEFT INTO BOOM STREET, TURN LEFT INTO DR. SAVAGE DRIVE, TURN LEFT INTO VOORTREKKER ROAD, PROCEED INTO STEVE BIKO ACADEMIC HOSPITAL, RETURN BACK THE SAME ROUTE.

ALTERNATIVE1: FROM ERASMUS TAXI RANK TURN LEFT INTO M20, PROCEED AND TURN LEFT INTO R556, TURN RIGHT INTO PAUL KRUGER STREET, TURN LEFT INTO LOUIS TRICHARDT STREET, TURN RIGHT INTO VOORTREKKER STREET AND PROCEED STRAIGHT AND TURN RIGHT INTO STEVE BIKO ACADEMIC HOSPITAL. RETURN ROUTE: FROM STEVE BIKO LOAD, TURN LEFT INTO VOORTREKKER STREET, TURN LEFT INTO LOUIS TRICHARDT STREET, TURN RIGHT INTO PAUL KRUGER, TURN RIGHT INTO R566, TURN RIGHT INTO DOREEN AVENUE AND LEFT INTO M20, LEFT INTO ERASMUS TAXI RANK

7.1.1.9. ERASMUS MAIN TAXI RANK (Origin), Central City(ok) (Central City(ok)) (Destination) -GPTSH(EATA)1106(1001QJ1000N00168192)FROM ERASMUS TAXI RANK TURN LEFT INTO M20, PROCEED AND TURN LEFT INTO M17, PROCEED STRAIGHT AND TURN LEFT INTO CENTRAL CITY TAXI RANK, ALTERNATIVELY PROCEED FROM M20 TO MANGOPE HIGH-WAY, PROCEED STRAIGHT AND TURN RIGHT AT IPELENG TRAFFIC DEPARTMENT, TURN RIGHT INTO M17, TURN RIGHT INTO CENTRAL CITY TAXI RANK, RETURN BACK THE SAME ROUTE.

4) not available New OL

¹⁾ AOGPGP0120901 2) MADODA JOHANNES SIBANYONI 3 6612095481087

^{3) 7321} UNIT 01, TAAIMAN GOLF VIEW, TSHWANE, 0200 ERASMUS AKASIA TAXI ASSOCIATION
5) 1 x 15 (Seating)

Gazette Number: GPGTSHW816 (13 Dec 2016)

6)

7.1.) Proposed List of Routes

- 7.1.1.) Minibus taxi-type service
- 7.1.1.1. ERASMUS MAIN TAXI RANK (Origin), Central City(ok) (Central City(ok)) (Destination) -GPTSH(EATA)1106(1001QJ1000N000168192)FROM ERASMUS TAXI RANK TURN LEFT INTO M20, PROCEED AND TURN LEFT INTO M17, PROCEED STRAIGHT AND TURN LEFT INTO CENTRAL CITY TAXI RANK, ALTERNATIVELY PROCEED FROM M20 TO MANGOPE HIGH-WAY, PROCEED STRAIGHT AND TURN RIGHT AT IPELENG TRAFFIC DEPARTMENT, TURN RIGHT INTO M17, TURN RIGHT INTO CENTRAL CITY TAXI RANK, RETURN BACK THE SAME ROUTE.
- 7.1.1.2. ERASMUS MAIN TAXI RANK (Origin), PRETORIA NORTH SHOPPING CENTRE MAIN TAXI RANK (Destination) -GPTSH(EATA)1108(1001QJ1001Q700168188)FROM ERASMUS TAXI RANK TURN LEFT INTO M20, TURN RIGHT INTO DOREEN AVENUE, TURN RIGHT INTO DAN DE WET NEL ROAD, PROCEED AND JOIN ORCHARDS STREET, TURN RIGHT INTO MISPEL AVENUE, PROCEED AND JOIN RAILWAY AVENUE THROUGH EXTENTION 21,22,23,42,43,46,47 AND 48 INTO LONGMORE STREET, TURN LEFT INTO HULTON STREET, TURN RIGHT INTO DOREEN ROAD, TURN LEFT INTO FIRST AVENUERIGHT INTO HEINRICK AVENUE, LEFT INTO R513, PROCEED TO RACHEL DE BEER THROUGH TO KAREN PARK, THERESA PARK TO FLORAUNA INTO PRETORIA NORTH, TURN LEFT INTO KOOS DE LA REY STREET AND LEFT INTO GERRIT MARITZ STREET, PROCEED INTO DAN DE WET NEL ROAD AND RIGHT INTO DOREEN AVENUE, PROCEED INTO M20 AND TURN LEFT INTO ERASMUS TAXI RANK
- 7.1.1.3. ERASMUS MAIN TAXI RANK (Origin), PRETORIA BLOED STREET MAIN TAXI RANK (Destination) -GPTSH(EATA)1104(1001QJ1001OL00168185) FROM ERASMUS MAIN TAXI RANK, LOAD, TURN RIGHT INTO M20, PROCEED AND CROSS M17 INTERSECTION, TURN RIGHT INTO AYANDA SCHOOL ROAD, PROCEED INTO EXTENTIONS 8, 9 AND 10, PROCEED AND TURN RIGHT INTO M20, TURN LEFT INTO R566, TURN LEFT INTO R80, PROCEED AND TURN LEFT INTO R55, TURN LEFT INTO M20, TURN LEFT INTO R566, TURN LEFT INTO R80, PROCEED AND TURN LEFT INTO R55, TURN RIGHT INTO DF MALAN ROAD, TURN LEFT INTO CLEREMONT STREET, TURN RIGHT INTO SCHUBBAT STREET, TURN LEFT INTO DF MALAN ROAD, TURN LEFT INTO BOOM STREET, TURN RIGHT INTO SCHUBBAT STREET, TURN LEFT INTO VERMOELEN STREET, TURN LEFT INTO DU TOIT STREET, TURN LEFT INTO BLOED STREET, PROCEED AND TURN RIGHT INTO PRETORIA BLOED STREET MAIN TAXI RANK. DROP OFF AND LOAD

PASSENGERS WILL BE PICKED UP AND DROPPED OFF ALONG THIS ROUTE EXCEPT ON R80 AND R55 ROADS.

RETURN ROUTE:

FROM PRETORIA BLOED STREET MAIN TAXI RANK, LOAD, TURN RIGHT INTO BLOED STREET, TURN RIGHT INTO PAUL KRUGER STREET, TURN LEFT INTO R566, TURN RIGHT INTO M20, TURN LEFT INTO AYANDA SCHOOL ROAD, TURN LEFT INTO M20, PROCEED AND TURN LEFT INTO ERASMUS MAIN TAXI RANK.

PASSENGERS WILL BE PICKED UP AND DROPPED OFF ALONG THIS ROUTE EXCEPT ON R80 AND R55 ROADS.

ALTERNATIVE RETURN ROUTE:A1

FROM PRETORIA BLOED STREET MAIN TAXI RANK, LOAD, TURN RIGHT INTO BLOED STREET, PROCEED AND TURN RIGHT INTO DF MALAN, TURN LEFT INTO R80, TURN LEFT INTO HEBRON ROAD, PROCEED AND TURN LEFT INTO ERASMUS MAIN TAXI RANK. DROP OFF AND LOAD.

PASSENGERS WILL BE PICKED UP AND DROPPED OFF ALONG THIS ROUTE EXCEPT ON R80 AND R55 ROADS.

7.1.1.4. ERASMUS MAIN TAXI RANK (Origin), PRETORIA MARABASTAD STATION MAIN TAXI RANK (Destination) -GPTSH(EATA)1102(1001QJ1001QC00168184)FROM ERASMUS MAIN TAXI RANK, LOAD, TURN RIGHT INTO M20, TURN LEFT INTO SEKOKO ROAD, PROCEED AND TURN LEFT INTO M17, TURN LEFT INTO BLOCK TT, PROCEED THROUGH EXTENTIONS 2,3 & 4, TURN LEFT INTO M20. PROCEED STRAIGHT AND CROSS R566 INTERSECTION, PROCEED AND INTO DOREEN AVENUE, TURN LEFT INTO DAN DE WET NEL ROAD, TURN LEFT INTO GERT MARITZ STREET, PROCEED AND TURN RIGHT KOOS DE LA REY STREET, TURN LEFT INTO RACHEL DE BEER STREET, TURN RIGHT INTO PAUL KRUGER STREET, PROCEED AND TURN RIGHT INTO DF MALAN ROAD, TURN LEFT INOT BOOM STREET, TURN LEFT INTO POTGITER STREET, PROCEED AND ENTER PRETORIA MARABASTAD MAIN TAXI RANK.DROP OFF AND LOAD. PASSENGERS TO BE LOADED AND OFFLOADED ALONG THE ROUTE.

RETURN ROUTE:

FROM PRETORIA MARABASTAD MAIN TAXI RANK, LOAD, TURN LEFT INTO BOOM STREET, TURN LEFT INTO PAUL KRUGER STREET, PROCEED AND TURN LEFT INTO RACHEL DE BEER STREET, TURN LEFT INTO BRITS ROAD, TURN RIGHT INTO DOREEN AVENUE, PROCEED STRAIGHT INTO M20, PROCEED AND CROSS M35, PROCEED INTO EXTENTIONS 2 AND 4, PROCEED INTO BLOCK TT, TURN LEFT INTO M17, TURN RIGHT INTO M20, PROCEED AND TURN LEFT INTO ERASMUS MAIN TAXI RANK. DROP OFF AND LOAD PASSENGERS WILL BE PICKED UP ALONG THE ROUTE: ALTERNATIVE A1

FROM ERASMUS MAIN TAXI RANK, LOAD, TURN RIGHT INTO M20, PROCEED TO ROSSLYN, TURN LEFT INTO R566, TURN RIGHT INTO PAUL KRUGER STREET, TURN LEFT INTO VERMOELEN STREET, TURN LEFT INTO BETRIX STREET, TURN LEFT INTO SOUTPANSBERG STREET, TURN LEFT INTO DOCTOR SAVAGE STREET, TURN RIGHT INTO BLOED STREET, PROCEED AND TURN RIGHT INTO POTGITER, PROCEED AND ENTER INTO PRETORIA MARABASTAD MAIN TAXI RANK. DROP OFF AND LOAD PASSENGERS WILL BE PICKED UP AND DROPPED OFF ALONG THE ROUTE.

RETURN ROUTE:

7.1.1.5. ERASMUS MAIN TAXI RANK (Origin), WONDERBOOM STATION MAIN TAXI RANK (Destination) -GPTSH(EATA)1109(1001QJ1001U300168187)FROM ERASMUS TAXI RANK TURN LEFT INTO M20, PROCEED AND JOIN DOREEN AVENUE IN ROSSLYN AND TURN LEFT INTO R566, TURN RIGHT INTO PAUL KRUGER STREET, TURN LEFT INTO LAVENDER ROAD, PROCEED AND TURN LEFT INTO WONDERBOOM JUNCTION MALL. ALTERNATIVE1: FROM ERASMUS TAXI RANK TURN LEFT INTO M20, PROCEED AND JOIN DOREEN AVENUE, TURN LEFT INTO R566, TURN LEFT INTO LAVENDER ROAD, PROCEED AND TURN RIGHT INTO WONDERBOOM JUNCTION MALL.

RETURN ROUTE: FROM WONDERBOOM JUNCTION TURN RIGHT INTO LAVENDER ROAD, TURN RIGHT INTO PAUL KRUGER STREET, PROCEED STRAIGHT AND TURN LEFT INTO R566, TURN RIGHT INTO DOREEN AVENUE, PROCEED STRAIGHT AND TURN LEFT INTO M20 AND LEFT INTO ERASMUS TAXI RANK / FROM WONDERBOOM JUNCTION TURN RIGHT INTO LAVENDER ROAD AND LEFT INTO R566, TURN LEFT INTO DOREEN AVENUE, PROCEED STRAIGHT AND TURN LEFT INTO M20 AND LEFT INTO R566, TURN LEFT INTO DOREEN AVENUE, PROCEED STRAIGHT AND TURN LEFT INTO M20 AND LEFT INTO R566, TURN LEFT INTO DOREEN AVENUE, PROCEED STRAIGHT AND TURN LEFT INTO M20 AND LEFT INTO R566, TURN LEFT INTO DOREEN AVENUE, PROCEED STRAIGHT AND TURN LEFT INTO M20 AND LEFT INTO R566, TURN LEFT INTO DOREEN AVENUE, PROCEED STRAIGHT AND TURN LEFT INTO M20 AND LEFT INTO R566, TURN LEFT INTO DOREEN AVENUE, PROCEED STRAIGHT AND TURN LEFT INTO M20 AND LEFT INTO R566, TURN LEFT INTO DOREEN AVENUE, PROCEED STRAIGHT AND TURN LEFT INTO M20 AND LEFT INTO R566, TURN LEFT INTO DOREEN AVENUE, PROCEED STRAIGHT AND TURN LEFT INTO M20 AND LEFT INTO R566, TURN LEFT INTO DOREEN AVENUE, PROCEED STRAIGHT AND TURN LEFT INTO M20 AND LEFT INTO R566, TURN LEFT INTO DOREEN AVENUE, PROCEED STRAIGHT AND TURN LEFT INTO M20 AND LEFT INTO R566, TURN LEFT INTO DOREEN AVENUE, PROCEED STRAIGHT AND TURN LEFT INTO M20 AND LEFT INTO R566, TURN LEFT INTO DOREEN AVENUE, PROCEED STRAIGHT AND TURN LEFT INTO M20 AND LEFT INTO R566, TURN LEFT INTO DOREEN AVENUE, PROCEED STRAIGHT AND TURN LEFT INTO M20 AND LEFT INTO R566, TURN R566

7.1.1.6. ERASMUS MAIN TAXI RANK (Origin), Brits Taxi Rank (Destination) -

GPTSH(EATA)1105(1001QJ6000Z810169663)FROM ERASMUS TAXI RANK TURN LEFT INTO M20, PROCEED AND TURN RIGHT INTO M17, TURN RIGHT INTO R566, PROCEED AND TURN LEFT INTO BEHRENS AVENUE, PROCEED STRAIGHT AND TURN LEFT INTO BEHRENS TAXI RANK BRITS

ALTERNATIVE RETURN ROUTE:A1

FROM ERASMUS TAXI RANK TURN LEFT INTO M20, PROCEED STRAIGHT TO MANGOPE, HEBRON, KGABALATSANE, RABOKALA, OSKRAAL, CENTREVILLE TO LETLHABILE, TURN LEFT INTO LETLHABILE NEW ROAD, TURN RIGHT INTO R566, RIGHT INTO R511 AND LEFT INTO PIENAAR STREET, TURN LEFT INTO BEHRENS AVENUE TO BEHRENS TAXI RANK, RETURN BACK THE SAME ROUTE.

7.1.1.7. ROSSLYN MAIN TAXI RANK (Origin), ERASMUS MAIN TAXI RANK (Destination) -GPTSHEATA1101(1001Q610011Q00052225)FROM ROSSLYN TAXI RANK, LOAD TURN LEFT INTO PIET PRETORIUS STREET, PROCEED AND TURN LEFT INTO M20, PROCEED AND CROSS M17, PROCEED AND TURN LEFT INTO ERUSMUS TAXI RANK. DROP OFF AND LOAD PICK UP AND DROP OFF ALONG THE ROUTE.

RETURN ROUTE:

FROM ERASMUS TAXI RANK, LOAD, TIRN RIGHT INTO M20, PROCEED AND CROSS M17, PROCEED AND TURN RIGHT INTO KITSHOF STREET, TURN LEFT INTO PIET RAUTEMBACH STREET, TURN LEFT INTO R566, TURN RIGHT INTO HAARDE MULLER STREET, TURN RIGHT INTO WILLIAM HOY STREET, TURN LEFT INTO HENDRIEK VAN DER BIJL STREET, TURN LEFT INTO HENDRIEK VAN ECK STREET, TURN RIGHT INTO HAARDE MULLER STREET, MAKE A U-TURN AT ROSSLYN STATION, BACK ONTO HAARDE MULLER STREET, TURN LEFT INTO HENDRIEK VAN ECK STREET, PROCEED STRAIGHT AND TURN RIGHT INTO ERNEST OPPENHEIMER STREET, TURN RIGHT INTO R566, PROCEED AND TURN LEFT INTO M20, TURN RIGHT INTO FRED OTTO STREET, MAKE A U-TURN AT AKASIA STATION AND REJOIN FRED OTTO STREET, TURN LEFT INTO DEVAAL STREET, PROCEED UNTIL YOU ENTER ROSSLYN TAXI RANK. DROP OFF AND LOAD PICK UP AND DROP OFF ALONG THE ROUTE

7.1.1.8. ERASMUS MAIN TAXI RANK (Origin), STEVE BIKO HOSPITAL TAXI RANK (Destination) -

GPTSH(EATA)1107(1001QJ10024B00168191)FROM ERASMUS TAXI RANK TURN LEFT INTO M20, PROCEED AND TURN LEFT INTO M17, PROCEED STRAIGHT AND TURN LEFT INTO GA-RANKUWA ROAD, PROCEED STRAIGHT AND TURN RIGHT INTO R566, PROCEED AND TURN LEFT INTO M17, TURN LEFT VAN DER HOFF STREET, TURN RIGHT INTO DF MALAN DRIVE, TURN LEFT INTO BOOM STREET, TURN LEFT INTO DR. SAVAGE DRIVE, TURN LEFT INTO VOORTREKKER ROAD, PROCEED INTO STEVE BIKO ACADEMIC HOSPITAL, RETURN BACK THE SAME ROUTE.

ALTERNATIVE1: FROM ERASMUS TAXI RANK TURN LEFT INTO M20, PROCEED AND TURN LEFT INTO R556, TURN RIGHT INTO PAUL KRUGER STREET, TURN LEFT INTO LOUIS TRICHARDT STREET, TURN RIGHT INTO VOORTREKKER STREET AND PROCEED STRAIGHT AND TURN RIGHT INTO STEVE BIKO ACADEMIC HOSPITAL. RETURN ROUTE: FROM STEVE BIKO LOAD, TURN LEFT INTO VOORTREKKER STREET, TURN LEFT INTO LOUIS TRICHARDT STREET, TURN RIGHT INTO PAUL KRUGER, TURN RIGHT INTO R566, TURN RIGHT INTO DOREEN AVENUE AND LEFT INTO M20, LEFT INTO ERASMUS TAXI RANK 7.1.1.9. ERASMUS MAIN TAXI RANK (Origin), ROSSLYN MAIN TAXI RANK (Destination) -

GPTSHEATA1103(10011Q1001Q600052226)FROM ERASMUS TAXÌ RANK, LOAD, TURN RIGHT INTO M20, PROCEED AND CROSS M17, PROCEED AND TURN RIGHT INTO KITSHOF STREET, TURN LEFT INTO PIET RAUTEMBACH STREET, TURN LEFT INTO R566, TURN RIGHT INTO HAARDE MULLER STREET, TURN RIGHT INTO WILLIAM HOY STREET, TURN LEFT INTO HENDRIEK VAN DER BIJL STREET, TURN LEFT INTO HENDRIEK VAN ECK STREET, TURN RIGHT INTO HAARDE MULLER STREET, MAKE A U-TURN AT ROSSLYN STATION, BACK ONTO HAARDE MULLER STREET, TURN LEFT INTO HENDRIEK VAN ECK STREET, PROCEED STRAIGHT AND TURN RIGHT INTO ERNEST OPPENHEIMER STREET, TURN RIGHT INTO R566, PROCEED AND TURN LEFT INTO M20, TURN RIGHT INTO FRED OTTO STREET, MAKE A U-TURN AT AKASIA STATION AND REJOIN FRED OTTO STREET, TURN LEFT INTO DEVAAL STREET, PROCEED UNTIL YOU ENTER ROSSLYN TAXI RANK. DROP OFF AND LOAD

PICK UP AND DROP OFF ALONG THE ROUTE

RETURN ROUTE:

FROM ROSSLYN TAXI RANK, LOAD, TURN LEFT INTO PIET PRETORIUS STREET, PROCEED AND TURN LEFT INTO M20, PROCEED AND CROSS M17, PROCEED AND TURN LEFT INTO ERUSMUS MAIN TAXI RANK. PICK UP AND DROP OFF AND DROP OFF PICK UP AND DROP OFF ALONG THE ROUTE

1) AOGPGP0120901 2) CC LINDOKUHLE TAXI SERVIC 4 1998/036431/23	 E 3) 2203 BLOCK F, SOSHANGUVE, TSHWANE, 0152 Pretoria Mabopane Pietersburg Taxi Association
4) not available New OL	5) 1 x 21 (Seating)
6)	Gazette Number: GPGTSHW816 (13 Dec 2016)

7.1.) Proposed List of Routes

7.1.1.) Minibus taxi-type service

7.1.1.1. Dairy Mall (Bosmam Str) (Origin), GERMISTON STATION MAIN TAXI RANK (Destination) -

GPTSH(PMPTA)2703(1000L01001N310141980)FROM DAIRY MALL CENTRE INTO BOSMAN ST TURN LEFT INTO JACOB MARE ST LEFT AGAIN INTO SCHUBART (R101). IT WILL AUTOMATICALLY TURN INTO BEN SCHOEMAN HIGHWAY (R28), OFF RAMP INTO N3 & OFFRAMP TO M2. TURN RIGHT INTO REFINERY RD TURN LEFT INTO JACK ST & WILL PROCEED INTO PARK AVE & TURN RIGHT INTO RAILWAY ST & LEFT INTO GERMISTON TAXI RANK. RETURN BACK TO PRETORIA. INTO 1ST AVE TURN RIGHT INTO LELLPOIDT ST TURN LEFT INTO PARK PROCEED INTO JACK ST INTO M2 THEN INTO N3 NORTH. JOIN N1 NORHT INTO R28(BEN SCHOEMAN HIGHWAY) INTO R101 POTGIETER ST, TURN RIGHT INTO BOOM ST INTO BLOED ST TURN LEFT INTO ANDRIES ST. TURN RIGHT INTO SCHEIDING ST

TURN RIGHT INTO BOOM ST INTO BLOED ST TURN LEFT INTO ANDRIES ST. TURN RIGHT INTO SCHEIDING ST THEN RIGHT INTO BOSMAN ST & LEFT INTO DAIRY MALL TAXI RANK.

7.1.1.2. Dairy Mall (Bosmam Str) (Origin), Ladybrand (Ladybrand) (Destination) -

GPTSH(PMPTA)2716(1000L072012T10141978)BOSMAN (DAIRY MALL TAXI RANK)- FICKSBURG START AT DAIRY MALL CENTRE SITUATED ON C/O BOSMAN STREET AND JACOB MARE STREET. DRIVE INTO BOSMAN STREET TURN LEFT INTO JACOB MARE STREET THEN TURN LEFT AGAIN INTO R101 0 SCHUBART STREET. IT WILL AUTOMATICALLY TURN INTO R28 – BEN SCHOEMAN HIGHWAY TURN LEFT INTO N3 AND TURN RIGHT INTO N12 AND TURN LEFT INTO R59 PROCEED STRAIGHT PASS VEREENIGING AND TURN LEFT INTO R716, TURN RIGHT INTO R82, THEN LEFT INTO R57 PASS HEILBRON TO PIETERSTEIN AND RIGHT INTO R707 PASS LENDLEY AND ARLINGTON INTO N5 AND RIGHT INTO R70 TO ROSENDAAL TAOWN RIGHT INTO R26 AND TURN LEFT INTO ESTREET AND LEFT INTO FICKSBURG TAXI RANK. OFFLOAD AND LOADBACK ON THE SAME ROUTE BACK TO PRETORIA, ENTER THE TOWN WITH R101 – POTGIETER STREET. TURN RIGHT INTO BOOM STREET TO THE EAST, TURN RIGHT INTO BLOED STREET. DRIVE INTO THE RANK TO OFFLOAD AND BACK INTO BLOED STREET TURN LEFT INTO ANDRIES STREET. TURN RIGHT INTO SCHEDING STREET THEN TURN RIGHT INTO HETAXI RANK.

ALTERNATIVE ROUTE

FROM PETURS STEYN PROCEED ON R57 REITZ AND TURN RIGHT INTO R26 TO BETHLEHAEM THEN PROCEED THROUGH KLOOF ROAD TO R26 INTO FOURIESBURG. PASS FOURISBURG THROUGH R26 TO FICKSBURG. ALTERNATIVE:

START AT DAIRY MALL CENTER SITUATED ON BOSMAN STREET AND JACOB MARE STREET. DRIVE INTO BOSMAN STREET TURN LEFT INTO JACOB MARE STREET AND TURN LEFT AGAIN INTO R101 SCHUBART STREET.

IT WILL AUTOMATICALLY TURN INTO R28-BEN SCHOEMAN HIGH WAY THEN TURN LEFT INTO N3 AND TURN RIGHT INTO N12 AND TURN LEFT INTO R59 PROCEED STRAIGHT AND PASS VEREENIGING AND TURN LEFT INTO R716, TURN RIGHT INTO R82, THEN LEFT INTO R57 PASS HEILBRON TO PIETER STEIN AND RIGHT INTO R707 PASS LENDLEY AND ARLINGTON INTO N5 AND RIGHT INTO R70 TO ROSENDAAL TOWN AND TURN RIGHT INTO R26 AND TURN LEFT INTO EINDE STREET AND LEFT INTO FICKSBURG TAXI RANK. OFF LOAD AND LOAD BACK ON THE SAME ROUTE BACK TO PRETORIA, ENTER THE TOWN WITH THE R101 POTGIETER STREET.

TURN RIGHT ON BOOM STREET TO THE EAST, TURN RIGHT INTO BLOED STREET. DRIVE INTO THE RANK TO OFF LOAD AND BACK TO BLOED STREET TURN LEFT INTO ANDRIES STREET. TURN RIGHT INTO SCHEINDING STREET THEN TURN RIGHT INTO BOSMAN STREET AND LEFT INTO THE RANK.

ALTERNATIVE:

FROM PETRUS STEYN PROCEED ONR57 REITZ AND TURN RIGHT INTO R26 TO BETHLEHEM THEN PROCEED THROUGH KLOOF ROAD TO R26 INTO FOURIESBURG. PASS FOURIESBURG THROUGH R26 TO FICKSBURG.

7.1.1.3. Dairy Mall (Bosmam Str) (Origin), Giyani Taxi Rank (Destination) -

GPTSH(PMPTA)2715(1000L05001EP10141977)FROM DAIRY MALL CENTRE TURN INTO BOSMAN STREET & RIGHT INTO SCHOEMAN STREET, TURN LEFT INTO N1 NORTH FREEWAY & PRCEED STRAIGHT, TURN LEFT INTO NABOOMSPRUIT, DRIVE THROUGH N1 TO MOKOPANE (POTGIETERSRUS). PASS MOKOPANE TOWN TO POLOKWANE ON N1 STILL. INTO GROBELAAR STREET, TURN LEFT INTO R81 PROCEED STRAIGHT INTO THABAMOOPO, TURN RIGHT TO R36 & LEFT TO R81. STRAIGHT TO GIYANI TOWN TURN RIGHT INTO MAIN STREET RIGHT INTO THE GIYANI TAXI RANK. BACK ON THE SAME ROUTE TO PRETORIA & RIGHT INTO STORMVOEL RD (M8). LEFT INTO C.R. SWART HIGHWAY & TURN RIGHT INTO M5 SOUTPANBURG RD, PROCEED STRAIGHTINTO BLOED ST, TURN LEFT INTO ANDRIES ST & RJGHT INTO SCHEIDING ST, TURN RIGHT INTO BOSMAN ST & LEFT INTO THE DAIRY MALL CENTRE TAXI RANK. THE PURPOSE FOR DRIVING THROUGH THE STREETS IS TO OFFLOAD.

7.1.1.4. Dairy Mall (Bosmam Str) (Origin), Bushbuckridge (Bushbuckridge Rural) (Destination) -

GPTSH(PMPTA)2712(1000L0820AMP10141974)FROM DAIRY MALL CENTRE TURN LEFT INTO BOSMAN STREET AND RIGHT INTO SCHOEMAN STREET, PROCEED STRAIGHT AND PASS THE FOLLOWING TOWNS BROKONSPRUIT, WITBANK, MIDDLEBURG, BELFAST, WATERVAL BOVEN, INTO NELSPRUIT THROUGH N4 AND TURN LEFT INTO GENERAL DAN PIENAAR(R40) AND TURN RIGHT INTO ANDREW STREET AND INTO HERSHAL STREET AND PROCEED INTO ANDREW STREET AND RIGHT INTO GENERAL DAN PIENAAR (R40) INTO WHITE RIVER PROCEED INTO KRUGER PARK STREET AND TURN RIGHT INTO THEO KLEINHANS STREET AND RIGHT INTO THE TAXI RANK. OFFLOAD AND BACK TO THEO KLEINHANS STREET (R538) PROCEED STRAIGHT INTO HAZYVIEW AND THE ROAD TURNS TO R40 AND PROCEED STRAIGHT WITH R40 PASS MARITI ON THE SAME ROUTE INTO BUSHBUCKRIDGE ON THAT ROUTE AND TURN LEFT INTO MAHIA TAXI RANK. PROCEED THROUGH R40 TO ACKON HOEK OFFLOAD AND LOAD BACK.

FROM BUSHBUCKRIDGE

INTO R40 VIA THE SAME ROUTE INTO WHITE RIVER TIL MIDDLEBURG TURN RIGHT TO FONTEIN ROAD. TURN LEFT INTO R555 AND OFFLOAD. TURN LEFT INTO KERK STREET AND PROCEED ON MIDDLEBURG ROAD R555 THEN INTO VOORTREKKER ROAD TURN RIGHT INTO MAIN STREET TURN RIGHT INTO EADIE STREET INTO THE TAXI RANK. BACK ON EADIE STREET AND PROCEED ON R555 INTO N4 TO THE WEST OF PRETORIA. OFFRAM ON R25 TO THE RIGHT. TURN LEFT INTO R104 –CHRUCH STREET AND OFFLOAD INSIDE THE TAXI RANK. PROCEED WITH R104 (CHURCH STREET) THEN TURN LEFT TO N4 INTO PRETORIUS STREET. TURN RIGHT INTO VAN DER WALT STREET OFFLOAD ON THE CORNER OF BLOED STREET AND TURN LEFT INTO BLOED STREET. TURN LEFT INTO BLOED STREET. TURN LEFT INTO SCHUBART STREET AND LEFT INTO JACOB MARE, RIGHT INTO DAIRY MALL TAXI RANK.

ALTERNATIVE ROUTE

FROM BUSHBUCKRIDGE ON R533 AND INTO GRASKOP AND ROCKY RAPID STREET OUT ON R533. TURN LEFT INTO R36 LYDENBURG WITH VILJOEN STREET BACK INTO R36 LYDENBURG WITH VILJOEN STREET BACK INTO R36 LYDENBURG WITH VILJOEN STREET BACK INTO R36 TURN RIGHT R540 TO DULLSTROOM AND ON THE SAME ROUTE TO BELFAST IN VOORTREKKER STREET AND TURN LEFT INTO VERMOOTER STREET (R33) AND RIGHT INTO N4.

7.1.1.5. Dairy Mall (Bosmam Str) (Origin), Lebowakgomo (Lepelle-Nkumpi Rural) (Destination) -

GPTSH(PMPTA)2713(1000L052097V10141976)FROM DAIRY MALL CENTRE INTO BOSMAN ST TURN RIGHT INTO SCHOEMAN ST, TURN LEFT INTO N1 NORTH & PROCEED STRAIGHT TURN RIGHT R55 TO CONDRINGTON PASSING SETTLERS, TUINPLAAS, ROEDTAN, OFFLOAD ZEBIDIELA TAXI RANK. PROCEED TO LEBOWAKGOMO[ZONE F] TAXI RANK OFFLOAD & PROCEED TO[ZONEO A] TAXI RANK. BACK ON THE SAME ROUTE TO PRETORIA & RIGHT INTO STORMVOEL RD (M8). LEFT INTO C.R. SWART HIGHWAY & TURN RIGHT INTO M5 SOUTPANBURG RD, PROCEED STRAIGHTINTO BLOED ST, TURN LEFT INTO ANDRIES ST & RJGHT INTO SCHEIDING ST, TURN RIGHT INTO BOSMAN ST & LEFT INTO THE DAIRY MALL CENTRE TAXI RANK. THE PURPOSE FOR DRIVING THROUGH THE STREETS IS TO OFFLOAD.

7.1.1.6. Dairy Mall (Bosmam Str) (Origin), Kimberley Taxi Rank (Destination) -

GPTSH(PMPTA)2710(1000L090011V10141972)FROM DAIRY MALL CENTRE INTO BOSMAN ST TURN LEFT INTO JACOB MARE ST LEFT AGAIN INTO SCHUBART (R101). IT WILL AUTOMATICALLY TURN INTO BEN SCHOEMAN HIGHWAY (R28), OFF RAMP INTO N14 TO THE WEST. INTO R28 PAARDEKRAAL DR. THEN TURN RIGHT INTO MAIN REEF ROAD TTHROUGH RANDFONTEIN TURN RIGHT INTO N12 PASSING THROUGH

POTCHESTROOM, KLERKSDORP,

WOLMARANSSTAD, BLOEMHOF, CHRISTIANA, WARRENTON INTO KIMBERLY USING THE EASIEST STREETS TO THE LONG DISTANCE TAXI RANK. BACK ON THE SAME ROUTE TO PRETORIA.

7.1.1.7. Dairy Mall (Bosmam Str) (Origin), Tzaneen (Tzaneen) (Destination) -

GPTSH(PMPTA)2711(1000L05208Q010141973)FROM DAIRY MÁLL CENTRE TURN LEFT INTO BOSMAN STREET AND RIGHT INTO SCHOEMAN STREET, TURN LEFT INTO N1 TO MOKOPANE (POTGIETERSRUS), PASS MAKOPANE TOWN INTO POLOKWANE THROUHG N1, PROCEED INTO GROBLER STREET, PROCEED INTO R71, PROCEED INTO BOYNE, OFF LOAD AND PROCEED TO HANNEBURG OFFLOAD AND PROCEED INTO MAKGOBASKLOOF, PROCEEED STRAIGHT THROUGH R71 TO TZANEEN AND TURN LEFT INTO AGATTA STREET, TURN RIHGT INTO CLAUDE WEATLEY STREET, TURN RIHGT INTO PICK N' PAY PUSELA TAXI RANK, OFF LOAD AND RETURN BACK THE SAME UNTIL TURN RIHGT INTO MS STORMVOEL ROAD PRETORIA, TURN LEFT INTO CR SWART HIGH WAY AND TURN RIHGT INTO MS SOUTPANSBURG, PROCEED STRAIHGT INTO DR. SAVAGE STREET AND RIGHT INTO BLOED STREET, TURN LEFT INTO ANDRIES STREET AND TURN RIGHT INTO SCHEIDING STREET, TURN RIGHT INTO BOSMAN AND LEFT INTO BOSMAN TAXI RANK

ALTERNATIVE ROUTE

FROM DAIRY MALL CENTER TURN LEFT INTO BOSMAN STREET AND RIGHT INTO SCHOEMAN STREET, TURN LEFT INTO N1 NORTH FREE WAY AND PROCEED STRAIGHT, TURN LEFT INTO NABOOMSPRUIT, DRIVE THROUGH N1 TO MOKOPANE PREVIOUSLY CALLED POTGIETERSRUS. PASS MOKOPANE TOWN INTO POLOKWANE THROUGH N1 AND INTO GLOBERLAAR STREET, PROCEED STRAIGHT INTO R56, PROCEED STRAIGHT AND DROP OFF AT GA-SEKGOPO VILLAGE, PROCEED STRAIGHT INTO MOEKETSI VILLAGE, PROCEED STRAIGHT AND TURN LEFT INTO MODJADJI'S KRILL ROUTE, PROCEED AND TURN LEFT INTO GAKGAPANE VILLAGE, DROP OFF, RETURN TO MODJADJI'S KRILL ROUTE AND PROCEED TO TURN LEFT INTO GAKGAPANE VILLAGE, DROP OFF, RETURN TO MODJADJI'S KRIAL ROUTE AND PROCEED TO TURN LEFT INTO MODJADJI'S KLOOF, PROCEED STRAIGHT AND TURN LEFT INTO MODJADJI'S KLOOF, PROCEED STRAIGHT AND TURN LEFT INTO MODJADJI'S KLOOF, PROCEED NORTHWARDS, AND TURN RIGHT INTO CLAUDE WHEATLEY STREET, AND TURN INTO PICK N PAY PUSELA TAXI RANK, OFF LOAD AND RETURN BACK THE SAME ROUTE TO PRETORIA AND TURN RIGHT INTO M8 STORMVOEL ROAD, LEFT INTO C.R SWART HIGH WAY AND TURN RIGHT INTO MS SOUTPANSBURG, PROCEED STRAIGHT INTO DR. SAVAGE STREET AND RIGHT INTO BOSMAN STREET, TURN LEFT INTO BOSMAN TAXI RANK. THE PURPOSE OF DRIVING THROUGH THE ABOVE

7.1.1.8. Dairy Mall (Bosmam Str) (Origin), Vryburg (Vryburg) (Destination) -

GPTSH(PMPTA)2708(1000L062015Y10141969)START AT DAIRY MALL CENTRE SITUATED ON C/O BOSMAN STREET AND JACOB MARE STREET. DRIVE INTO BOSMAN STREET TURN LEFT INTO JACOB MARE STREET THEN TURN LEFT AGAIN INTO R101 SCHUBART STREET. IT WILL AUTOMATICALLY TURN INTO R28 – BEN SCHOEMAN HIGHWAY OFFRAMP TO JOIN N14 TO THE EASTERN DIRECTION TILL YOU TURN RIGHT ON N14 TO VENTERSDORPL PASS THE FOLLOWING TOWNS ON THE SAME ROUTE: COLIGNY, BESIESVLEI, SANNIESHOF, AND DELAREYVILLE. STILL ON THE SAME ROUTE UNTIL YOU REACH A T-JUNCTION TURN RIGHT INTO R34 INTO VRYBURG. TURN LEFT INTO MOLOPE ROAD THEN RIGHT INTO THE TAXI RANK. PASSENGERS MAY BE OFFLOADED ONT ROUTE AND NO PASSENGERS MAY BE LOADED ON THE ROUTE. LOAD AND RETURN ON THE SAME ROUTE BACK TO PRETORIA, ENTER THE TOWN WITH R101- POTGIETER STREET. TURN RIGHT ON BOOM STREET TO THE EAST, TURN RIGHT INTO BLOED STREET. DRIVE INTO THE RANK TO OFF-LOAD AND BACK INTO BLOED STREET TURN LEFT INTO ANDRIES STREET. TURN RIGHT INTO SCHEIDING STREET THEN TURN RIGHT INTO JACOB MARE STREET. BOSMAN STREET AND LEFT INTO THE RANK.

ALTERNATIVE ROUTE TO VRYBURG

START AT DAIRY MALL CENTRE SITUATED ON THE C/O BOSMAN STREET AND JACOB MARE STREET. DRIVE INTO BOSMAN STREET TURN LEFT ON R104-CHURCH STREET TO THE EAST. PROCEED STRAIGHT ON THE SAME ROUTE INTO R27. TURN LEFT INTO R560. TURN LEFT ON R24 INTO MAGALIES TURN RIGHT INTO P47-2 TO DERBY AND PROCEED STRAIGHT THROUGH P47-2 TO KOSTER. TURN LEFT INTO R52 TO LITCHENBURG. TURN LEFT INTO R505 AND RIGHT BACK TO R52 PROCEED TO BESIESVLEI. TURN RIGHT INTO N14 PASSING THE SANNIESHOF & DELAREYVILLE ON THAT ROUTE. STILL ON THE SAME ROUTE UNTIL YOU REACH A T-JUNCTION TURN RIGHT INTO R34 INTO VRYBURG. TURN LEFT INTO MOLOPE ROAD THEN RIGHT INTO THE TAXI RANK. LOAD AND RETURN ON THE SAME ROUTE BACK TO PRETORIA, ENTRE THE TOWN WITH R104 – CHURCH STREET TURN LEFT INTO DF MALAN DRIVE. TURN RIGHT INTO BLOED STREET. DRIVE INTO THE RANK TO OFF-LOAD AND BACK INTO BOOM STREET TURN LEFT INTO ANDRIES STREET. TURN RIGHT INTO RIGHT INTO RIGHT BOSMAN STREET AND LEFT INTO ANDRIES STREET. TURN RIGHT INTO RIGHT INTO RIGHT BOSMAN STREET AND LEFT INTO ANDRIES STREET. TURN RIGHT INTO RIGHT INTO RIGHT BOSMAN STREET AND LEFT INTO ANDRIES STREET. TURN RIGHT INTO RIGHT INTO RIGHT BOSMAN STREET AND LEFT INTO ANDRIES STREET. TURN RIGHT INTO RIGHT INTO RIGHT BOSMAN STREET AND LEFT INTO ANDRIES STREET. TURN RIGHT INTO RIGHT INTO RIGHT INTO RIGHT BOSMAN STREET AND LEFT INTO ANDRIES STREET. TURN RIGHT INTO RIGHT INTO RIGHT INTO RIGHT BOSMAN STREET AND LEFT INTO THE RANK.

7.1.1.9. Dairy Mall (Bosmam Str) (Origin), Fetakgomo Rural (Destination) -

GPTSH(PMPTA)2709(1000L051005L10141971)BOSMAN (DAIRY MALL TAXI RANK) APPEL/GA-NKOANA FROM DAIRY MALL CENTRE INTO BOSMAN ST & RIGHT INTO SCHOEMAN ST, TURN LEFT TO N1 NORTH RIGHT TO ZAMBEZI DR LEFT TO MOLOTO RD (R573) PASS MOLOTO ,KWA-MHLANGA, KWAGGAFONTEIN,SIYABUSWA. PROCEED STRAIGHT THROUGH MARBLE HALL PROCEED INTO 1ST ST TURN RIGHT FICUSS ST PROCEED

STRAIGHT ON THE GRAVEL ROAD TO APEL (GA-NKOANA) VILLAGE TAXI RANK. BACK ON THE SAME ROUTE TO PRETORIA & RIGHT INTO STORMVOEL RD (M8). LEFT INTO C.R. SWART HIGHWAY & TURN RIGHT INTO M5 SOUTPANBURG RD, PROCEED STRAIGHT INTO BLOED ST, TURN LEFT INTO ANDRIES ST & RJGHT INTO SCHEIDING ST, TURN RIGHT INTO BOSMAN ST & LEFT INTO THE DAIRY MALL CENTRE TAXI RANK. THE PURPOSE FOR DRIVING THROUGH THE STREETS IS TO OFFLOAD.

- 7.1.1.1 Dairy Mall (Bosmam Str) (Origin), BENONI STATION TAXI RANK (Destination) -GPTSH(PMPTA)2704(1000L01000P110141961)FROM DAIRY MALL CENTRE INTO BOSMAN ST TURN RIGHT INTO JACOB MARE ST RIGHT INTO ANDRIES ST TURN RIGHT INTO VAN BOESHOTENST AVE, PROCEED INTO R21 JAN SMUTS HIGHWAY. OFF RAMP INTO R25 THEN HIGH RD, GREAT NORTH RD BUNYANE ST, ST HARPUR AVE, LIVERPOOL ST LUTTON RD, INTO BENONI TAXI RANK. BACK TO PTA ON THE SAME ROUTE INTO V/D WALT ST INTO BLOED ST TURN LEFT INTO ANDRIES ST. TURN RIGHT INTO SCHEIDING ST THEN RIGHT INTO BOSMAN ST & LEFT INTO DAIRY MALL TAXI RANK.
- 7.1.1.1 Dairy Mall (Bosmam Str) (Origin), Ellisras (Ellisras) (Destination) -GPTSH(PMPTA)2706(1000L05201KK10141968)FROM DAIRY MALL CENTRE INTO BOSMAN ST & RIGHT INTO SCHOEMAN ST, TURN LEFT TO N1 NORTH TURN LEFT INTO R33 INTO MODIMOLLE ON POTGIETER ST & PROCEED R33 TO VAALWATER PROCEED AGAIN ON R33 TO ELLISRUS TURN RIGHT INTO R517 LEFT INTO ELLISRUS LONG DIST TAXI RANK. BACK ON THE SAME ROUTE TO PRETORIA & RIGHT INTO STORMVOEL RD (M8). LEFT INTO C.R. SWART HIGHWAY & TURN RIGHT INTO M5 SOUTPANBURG RD, PROCEED STRAIGHT INTO BLOED ST, TURN LEFT INTO ANDRIES ST & RJGHT INTO SCHEIDING ST, TURN RIGHT INTO BOSMAN ST & LEFT INTO THE DAIRY MALL CENTRE TAXI RANK. THE PURPOSE FOR DRIVING THROUGH THE STREETS IS TO OFFLOAD.
- 7.1.1.1 Dairy Mall (Bosmam Str) (Origin), Pietersburg Industrial (Pietersburg) (Destination) -GPTSH(PMPTA)2701(1000L052083S10138202)FROM DAIRY MALL CENTRE TURN INTO BOSMAN STREET & RIGHT INTO SCHOEMAN STREET, TURN LEFT INTO N1 NORTH FREEWAY & PRCEED STRAIGHT, TURN LEFT INTO NABOOMSPRUIT, DRIVE THROUGH N1 TO MOKOPANE (POTGIETERSRUS). PASS MOKOPANE TOWN TO POLOKWANE ON N1 STILL. INTO GROBELAAR STREET, TURN LEFT INTO DAHL ST & RIGHT INTO EXCELSIOR ST, OFFLOAD & PROCEED ON THE SAME STREET, TURN RIGHT INTO PRESIDENT KRUGER ST TO THE RANK TO OFFLOAD. BACK ON THE SAME ROUTE TO PRETORIA & RIGHT INTO STORMVOEL RD (M8). LEFT INTO C.R. SWART HIGHWAY & TURN RIGHT INTO M5 SOUTPANBURG RD, PROCEED STRAIGHT INTO BLOED ST, TURN LEFT INTO ANDRIES ST & RJGHT INTO SCHEIDING ST, TURN RIGHT INTO BOSMAN ST & LEFT INTO THE DAIRY MALL CENTRE TAXI RANK. THE PURPOSE FOR DRIVING THROUGH THE STREETS IS TO OFFLOAD.
- 7.1.1.1 BOSMAN STREET/ DAIRY MALL TAXI RANK (Origin), Komatipoort (Komatiepoort) (Destination) -GPTSH(PMPTA)2723(1001XR8201E110141488)BOSMAN (DAIRY MALL TAXI RANK) - KOMATIPOORT KOMATIPOORTFROM DAIRY MALL CENTRE TURN LEFT INTO BOSMAN STREET AND RIGHT INTO SCHOEMAN STREET, PROCEED STRAIGHT INTO N4 PASS THE FOLLOWING TOWNS BROKONSPRUIT, WITBANK, MIDDLEBURG, BELFAST, WATERVAL BOVEN, NELSPRUIT ,KWANYAMAZANE, MATSULU, MALELANE & HECTORSPRUIT INTO KOMATIPOORT TURN LEFT INTO THE TAXI RANK. RETURN TO PRETORIA ON THE SAME ROUTE.
- 7.1.1.1 BOSMAN STREET/ DAIRY MALL TAXI RANK (Origin), DAVEYTON MAIN TAXI RANK (Destination) -GPTSH(PMPTA)2909(1001XR1001K010141489)BOSMAN (DAIRY MALL TAXI RANK)DAVEYTON START AT DAIRY MALL CENTRE SITUATED ON C/O BOSMAN STREET AND JACOB MARE STREET. DRIVE INTO BOSMAN STREET TURN RIGHT INTO JACOB MARE STREET THEN TURN RIGHT AGAIN INTO ANDRIES STREET. TURN RIGHT INTO VAN BOESHOTEN AVENUE, PROCEED INTO R21 (JAN SMUTS HIGHWAY). OFF-RAMP INTO R23 (OLIFANTSFORNTEIN ROAD), TURN INTO ELMA STREET, BIRCH ROAD, M32 ZESFONTEIN ROAD, PRETORIA ROAD, GERDENHUIS ROAD, KERK STREET, LURIE ROAD, TUNTON ROAD, EISLEN STREET INTO DAVEYTON TAXI RANK. BACK TO PRETORIA ON THE SAME ROUTE INTO V/D WALT ST INTO BLOED ST TURN LEFT INTO ANDRIES ST. TURN RIGHT INTO SCHEIDING ST THEN RIGHT INTO BOSMAN ST & LEFT INTO DAIRY MALL TAXI RANK.
- 7.1.1.1 BOSMAN STATION TAXI RANK (Origin), Makhado (Louis Trichardt Rural) (Destination) -GPTSH(PMPTA)2719(1001PF5209EZ10141813)FROM DAIRYMALL CENTRE TURN LEFT INTO BOSMAN STREETAND RIGHT INTO SCHOEMAN STREET, TURN LEFT INTO N1 NORTH FREE WAY AND PROCEED STRAIGHT, TURN LEFT INTO NABOOMSPRUIT, DRIVE THROUGH N1 TO MOKOPANE PREVIOUSLY CALLED POTGIETERSRUS. PASS MOKOPANE TOWN INTO POLOKWANE THROUGH N1 AND INTO GROBELAAR STREET, TURN LEFT INTO LANDROS MAREE STREET AND REJOINT N1 TO THE NORTH, PASS MATOKS INTO MAKHADO.

TURN RIGHT INTO KINGFISHER STREET ANED LEFT INTO BONGENI TAXI RANK OFFLOADAND LOAD BACK THE SAME ROUTE TO TSHEWANE AND RIGHT INTO M8 STORMVOEL ROAD, LEFT INTO C.R SWART HIGHWAY AND TURN RIGHT INTO M5 SOUTPANSBURG, PROCEED STRAIGHT INTO DR SAVAGE STREET AND RIGHT INTO BLOED STREET, TURN LEFT INTO ANDREIES STREET AND RIGHT INTO SCHEIDING STREET, TURN RIGHT INTO BOSMAN STREET ANS LEFT INTO BOSMAN TAXI RANK.

- 7.1.1.1 Dairy Mall (Bosmam Str) (Origin), RANDFONTEIN MAIN TAXI RANK (Destination) -GPTSH(PMPTA)2702(1000L01001G510141960)FROM DAIRY MALL CENTRE INTO BOSMAN ST TURN LEFT INTO JACOB MARE ST LEFT AGAIN INTO SCHUBART (R101). IT WILL AUTOMATICALLY TURN INTO BEN SCHOEMAN HIGHWAY (R28), OFF RAMP INTO N14 TO THE WEST. INTO R28 PAARDEKRAAL DR. TURN LEFT INTO VOORTREKKER RD THEN RIGHT INTO FREDERICK COOPER DR, PROCEED INTO CHAMDOR RD THEN RIGHT INTO ERASMUS ST & INTO LEOPARDVLEI TAXI RANK TO OFFLOAD. BACK ON THE SAME ROUTE INTO R28 PAARDEKRAAL DR. PROCEED INTO MARKET ST & TURN RIGHT INTO KRUGERSDORP TAXI RANK TO OFFLOAD. BACK ON MARKET ST TURN RIGHT INTOMAIN REEF RD. TURN RIGHT INTO CEMETERY ROAD THEN TURN LEFT INTO RAILWAY ST RIGHT INTO 6TH ST THEN RIGHT INTO STATION ST AND TURN RIGHT INTO SUTHERLAND AVE INTO THE RANDFONTEIN TAXI RANK. RETURN BACK TO PRETORIA ON THE SAME ROUTE, ENTER THE TOWN WITH R101 POTGIETER ST. TURN RIGHT INTO BOOM ST INTO BLOED ST TURN LEFT INTO ANDRIES ST. TURN RIGHT INTO SCHEIDING ST THEN RIGHT INTO BOSMAN ST & LEFT INTO DAIRY MALL TAXI RANK.
- 7.1.1.1 MABOPANE STATION MAIN TAXI RANK (Origin), Rustenburg Taxi Rank(Rustenburg) (Destination) -GPTSH(PMPTA)2722(1001T96000YJ10141490)FROM MABOPANE STATION INTO M17 TURN LEFT INTO HOSPITAL ROAD THEN RIGHT INTO R566. TURN LEFT INTO R512 THEN RIGHT INTO N4 FREEWAY TO THE WEST, OFFRAMP ON R24 TO THE RIGHT THEN TURNS LEFT INTO NELSON MANDELA DRIVE. DRIVE THROUGH THE TOWN ON THAT STREET TURN RIGHT INTO BETHLEHEM DRIVE THEN TURN LEFT INTO THE RANK AND OFFLOAD.

RETURN TO MABOPANE: - TURN LEFT INTO BETHLEHEM DRIVE THEN RIGHT INTO OLIVER TAMBO DRIVE. TURN RIGHT INTO BOSCH STREET, TURN LEFT INTO FATIMA BAYAT DRIVE AND TURN RIGHT INTO R24 TO KRUGERSDORP. TURN LEFT INTO N4 TO THE EASTERN DIRECTION. OFFRAMP TO R512 THEN TURN RIGHT INTO 566. TURN LEFT INTO HOSPITAL ROAD THEN RIGHT INTO M17 TO MABOPANE STATION TAXI RANK.

7.1.1.1 MABOPANE STATION MAIN TAXI RANK (Origin), polokwane pick `n pay taxi rank (Pietersburg) (Destination) -GPTSH(PMPTA)2721(1001T9520AJX10141809)MABOPANE PIETERSBURG FROM MABOPANE TO HAMMANSKRAAL TURN LEFT INTO R101 TO PIENAARSRIVIER TO JOIN N1 TO THE NORTH & PRCEED STRAIGHT, TURN LEFT INTO NABOOMSPRUIT, DRIVE THROUGH N1 TO MOKOPANE (POTGIETERSRUS). PASS MOKOPANE TOWN TO POLOKWANE [VEHICLE MAY USE N1 FREEWAY PENDING ON PASENGERS OFFLOADING] . INTO GROBELAAR STREET, TURN LEFT INTO DAHL ST & RIGHT INTO EXCELSIOR ST, OFFLOAD & PROCEED ON THE SAME STREET, TURN RIGHT INTO PRESIDENT KRUGER ST TO THE RANK TO OFFLOAD. BACK ON THE SAME ROUTE TO MABOPANE STATION .

1) AOGPGP0120901 2) MJ NAPO 7605295317084	3) 21327 EXT 3, MAMELODI EAST, TSHWANE, 0122
8	MAMELODI AMALGAMATED TAXI ASSOCIATION
4) LGPGP019617 Amendment of Route6)	5) 1 x 15 (Seating) Gazette Number: GPGTSHW816 (13 Dec 2016)

7.1.) Proposed List of Routes

7.1.1.) Minibus taxi-type service

- 7.1.1.1. DENNEBOOM STATION MAIN TAXI RANK (Origin), Gapamadi (Greater Groblersdal Rural) (Destination) -GPSTH(MATA)1934 (1001MY52096L10170534)DENNEBOOM /MAMELODI EAST TAXI RANK. GA-GAPANE MAIN TAXI RANK FROM DENNEBOOM/MAMELODI EAST TAXI RANK, LOAD, TURN LEFT INTO TSAMAYA ROAD, PROCEED STRAIGHT AND JOIN STORMVOEL ROAD, TURN RIGHT INTO N1 NORTH, OFFRAMP INTO TZANEEN ROAD, PROCEED AND PASS PIETERSBURG, TURN RIGHT INTO SOLOMON DALE ROAD, PROCEED AND PASS MOEKETSI RAILWAY STATION, JOIN DUIWELKLOOF ROAD, TURN LEFT INTO MODJADJI DRIVE , TURN LEFT INTO GA-KGAPANE MAIN TAXI RANK. OFF-LOAD AND LOAD. RETURN BACK SAME ROUTE TO DENNEBOOM /MAMELODI EAST TAXI RANK.
- 7.1.1.2. DENNEBOOM/MAMELODI MAIN TAXI RANK (Origin), CENTURION TAXI RANK (Destination) -

GPTSH(MATA)1935(1001P91001KT00170561)ALTERNATIVE: From N1 turn left into Rigel Avenue, turn right into Rigel Avenue proceed straight and turn left into Nepture street proceed and turn left into Orion street and turn right into Muskejaad street proceed turn right into Cliff street proceed into Skilpal street proceed and turn left into Elephant street proceed and turn left into Cliff street.

Proceed and off rand into Delmas Road turn right into Hans strydom proceed and join M10 Sunderland Ridge turn left into Kruger Avenue turn right into Hofmeyer turn left into Botha Avenue proceed and turn right into M19 Cantonment Road.

Proceed and join Rabie proceed and turn left into Jean Avenue proceed and turn right into Hendrick Verwoed Avenue. Proceed and turn left into Embarkment road proceed and turn right into Gordon Hood and turn left into Heuwel Avenue proceed and turn right into Mike Crawford street proceed into Centurion taxi rank.

RETURN ROUTE FROM CENTURION TO MAMELODI

Nellmapius to John Voster.

From Centurion main taxi rank proceed and turn right into South street proceed and turn right into Heuwel street proceed and turn left into John Voster proceed and turn left into Nellmapius road proceed straight pass R21 proceed and turn left into Delmas Road proceed and turn right into N1 north proceed and join N4 proceed and turn left into Water Meyer

proceed and join Watloo Road proceed and turn right into Tsamaya Road, proceed and turn right into Denneboom main taxi rank.

- 7.1.1.3. Silverton (Old Pretoria Rd) (Origin), EASTLYN PLAZA MAIN TAXI RANK (Destination) -GPTSH(MATA)1936(1000PH1001TZ00170565)From Silverton station on Moreleta street proceed straight towards west turn right into Dykor street proceed straight, turn left into Stormvoel street proceed straight turn right into Malgas road and turn left into East Lynn taxi rank. Drop off and load all the way.
 B. From Silverton station on Moreleta street towards west proceed straight turn right into Cresswell street proceed turn left into koedoespoort street proceed straight into Baviaanspoort road and turn left into Malgas street and turn left into East Lynn taxi tank. Drop off and load all the way.
 7.1.1.4. Silverton (Old Pretoria Rd) (Origin), Silverton (Old Pretoria Rd) (Destination) -GPTSH(MATA)1937(1000PH1000PH00170570)FROM SILVERTON RAILWAY STATION TO AROUND SILVERTON
 - AREA From Silverton station on Moreleta street towards west proceed straight turn left into Cresswell street proceed turn right into Pretoria Road proceed straight turn left into Cussonia street proceed straight turn left into Onida street proceed join

Into Pretoria Road proceed straight turn left into Cussonia street proceed straight turn left into Onida street proceed join
 Fakkel street proceed straight turn left into Moreleta street to Silverton station load and off load. Drop off and load all the way.
 B. From Silverton station on Moreleta street toward west into Dykor street proceed straight turn left into Pretoria street

B. From Silverton station on Moreleta street toward west into Dykor street proceed straight turn left into Pretoria street proceed and turn right into Fakkel street proceed and turn left into President street proceed straight turn left into Van wyk street proceed straight turn left into Jansmyn street proceed and turn right into Fountain street proceed turn left into Moreleta street. Proceed up to Silverton station informal taxi rank, drop off and load all the way.

7.1.1.5. DENNEBOOM STATION MAIN TAXI RANK (Origin), DENNILTON MAIN TAXI RANK* (Destination) -GPSTH(MATA)1933 (1001MY10020G00170533)FROM DENNEBOOM/ MAMELODI EAST TAXI RANK LOAD, TURN RIGHT INTO TSAMAYA ROAD, PROCEED AND TURN LEFT INTO BAVIAAN ROAD, PROCEED STRAIGHT AND JOIN MOLOTO, PROCEED AND PASS MOLOTO VILLAGE, PROCEED AND TURN LEFT INTO KWAMHLANGA TAXI RANK, OFF LOAD AND RETURN BACK TO MOLOTO ROAD, PROCEED AND TURN RIGHT INTO DENNILTON ROAD, PROCEED AND OFFF LOAD AT MOTHETSI SHOPPING CENTER, PHILADELPHIA HOSPITAL, TURN RIGHT INTO VERINA ROAD, TURN LEFT INTO DENNILTON TAXI RANK, OFFLOAD AND LOAD.

RETURN BACK SAME ROUTE TO DENNEBOOM /MAMELODI EAST TAXI RANK.

- 7.1.1.6. DENNEBOOM/MAMELODI EAST TAXI RANK (Origin), Cullinan (Oak Ave & R513) (Destination) -GPTSH(MATA)1930(1001QA1000Q210120460)FROM DENNEBOOM/ MAMELODI EAST TAXI RANK LOAD, TURN RIGHT INTO TSAMAYA ROAD, PROCEED AND TURN LEFT INTO BAVIAAN ROAD, PROCEED AND RIGHT INTO CULLINAN ROAD, PROCEED STRAIGHT INTO CULLINAN SHOPPING CENTRE DROP OFF AND LOAD, AND RETURN BACK SAME ROUTE TO DENNEBOOM /MAMELODI EAST TAXI RANK.
- 7.1.1.7. DENNEBOOM/MAMELODI EAST TAXI RANK (Origin), TEMBISA OAKMOOR TAXI RANK (Destination) -GPTSHMATA1932A1(1001MY1001MK10052127)FROM DENNEBOOM/MAMELODI EAST TAXI RANK LOAD, PROCEED AND JOIN MASAKHANE ROAD, PROCEED AND JOIN WATLOO ROAD, PROCEED AND JOIN WATER MEYER ROAD, TURN RIGHT INTO N4 WEST, PROCEED AND TURN LEFT INTO N1 SOUTH, PROCEED TURN LEFT INTO BOTHA AVENUE, DROP OFF AT IRENE STATION, PROCEED AND JOIN IRENE ROAD, PROCEED STRAIGHT UNTIL AT OLIFANTS FONTEIN ROAD DROP OFF, PROCEED AND PASS TEMBISA HOSPITAL DROP OFF, PROCEED AND JOIN BRIAN MAZIBUKO STREET, PROCEED STRAIGHT INTO TEMBISA OAKMOOR TAXI RANK DROP OFF AND LOAD.

RETURN BACK THE SAME ROUTE.

7.1.1.8. DENNEBOOM/MAMELODI EAST TAXI RANK (Origin), SOSHANGUVE (SOSHANGUVE) (Destination) -GPTSH(MATA)1936A(1001QA1000MW00170899)From Denneboom Taxi Rank in Mamelodi via Stormvoel Road into N1 High way join to Bakwena Platinum Road- join Mabopane High Way (R80) – join Commissioner Street- proceed and turn right into Buitekant Street – proceed and turn left into Rietgat Taxi Rank and back to Mamelodi using the same route off loading only.

From Rietgat Taxi rank in Soshanguve- turn right into Buitekant Street- proceed into Commissioner Street – join Mabopane High Way (R80) join Bakwena Platinum Road join N1 High Way into Stormvoel Road turn right into Denneboom Taxi rank off loading only and return back to Soshanguve using the same route. ALTERNATIVE ROUTE

From Denneboom Taxi Rank in Mamelodi turn left into Stormvoel road, proceed with Stormvoel road, turn right into N1 Pietersburg High Way proceed and turn left into Walmanstal R163 road proceed and turn right into Hammanskraal R101 road, turn right into Rooival R101 road proceed and turn right into Soutpans M35 road, proceed and turn left into Soshanguve road and turn right into Commissioner road proceed and turn right into Buitekant Street proceed and turn left into Rietgat Taxi Rank in Soshanguve and return using the same route(back to denneboom taxi rank) in Mamelodi.

7.1.1.9. DENNEBOOM\MAMELODI MAIN TAXI RANK (Origin), DE LA REY (Lyttleton Manor) (Destination) -GPTSH(MATA)1938(1001P91372YD00170574)ALTERNATIVE From Denneboom – Simon Ver Mooten turn left proceed – drop and load on corner Hans Strydom (M10) and R104 (

Bronkhorstpruit) proceed straight drop and load into Mooiplaas A.H. proceed into Pienaarspoort A.H. area drop and load proceed and turn right on R515 (R25) Kempton park.

Proceed into Bapsfontein A.H. Road. Proceed drop & load in Donkerhoek A.H. area proceed drop/load in Boschkop A.H. area proceed drop/load in Kanana informal settlement area.

Proceed and turn left into R25 drop/load on Rietfontein A.H. area proceed drop/load in Dorstfontein A.H. area proceed drop/load in Vaalbank A.H. area. Proceed and turn left into Dela Ray street proceed turn right into Lamhan street informal taxi rank.

Return the same route drop off and load all the way.

RETURN ROUTE

From Onbekend informal taxi rank proceed straight on R25 Bronkhorstpruit Road proceed and pass corner M6 and R25 informal taxi rank proceed on R25 north and turn left into R515 (R25) proceed and turn left into R104 proceed and turn right into Hans Strydom proceed into Mamelodi East taxi rank drop off and load all the way.

- 7.1.1.1 MAMELODI EAST TEMPORARY ALLOCATED TAXI RANK (Origin), ROSSLYN MAIN TAXI RANK (Destination) -GPTSH(MATA)1931A1(10024D1001Q600170903)From Mamelodi East informal Taxi Rank join Baviaan Road proceed and turn left into Zambezi/ cullinan Road proceed, drop and load at Baviaanspoort, kameeldrift, Zambezi Shopping mall, kolonade, Sinoville proceed and turn right into Lavender road, turn left into Onderstepoort, proceed and pass Akasia proceed and join Brits Road proceed and join Rosslyn road proceed and turn left into Rosslyn Shopping Centre proceed and turn left into Rosslyn Taxi Rank drop and load all the way.
- 7.1.1.1 DENNEBOOM/MAMELODI EAST TAXI RANK (Origin), TEMBISA OAKMOOR TAXI RANK (Destination) -GPTSHMATA1932(1001MY1001MK10052126)FROM DENNEBOOM/MAMELODI EAST TAXI RANK LOAD, PROCEED AND JOIN MASAKHANE ROAD, PROCEED AND JOIN WATLOO ROAD, PROCEED AND JOIN WATER MEYER ROAD, TURN RIGHT INTO N4 WEST, PROCEED AND TURN LEFT INTO N1 SOUTH, PROCEED TURN LEFT INTO JAN SMUTS OFF RAMP (R21) PROCEED AND TURN LEFT INTO OLIFANTSFONTEIN OFF RAMP, TURN RIGHT OLD KEMPTON PARK ROAD DROP OFF, PROCEED STRAIGHT AND TURN LEFT INTO OLD KEMPTON PARK DROP OFF ROAD, TURN RIGHT INTO TEMBISA SOUTH ROAD DROP OFF, PROCEED AND TURN LEFT INTO BRIAN MAZIBUKO STREET DROP OFF, PROCEED STRAIGHT INTO TEMBISA OAKMOOR TAXI RANK DROP OFF AND LOAD.

RETURN BACK THE SAME ROUTE.

7.1.1.1 DENNEBOOM/MAMELODI EAST TAXI RANK (Origin), WONDERBOOM STATION/WONDERPARK/ROSSLYN (Destination) - GPTSHMATA1931A1(1001MY1000N900052125)FROM DENNEBOOM/MAMELODI EAST TAXI RANK LOAD, INTO TSAMAYA ROAD PROCEED AND JOIN STORMVOEL PROCEED TURN RIGHT INTO N1 TO PIETERSBURG PROCEED TURN LEFT INTO ZAMBESI DRIVE PROCEED PASS KOLONADE, SINOVILLE PROCEED AND TURN RIGHT INTO LAVENDER ROAD, TURN LEFT INTO ONDERSTEPOORT, PROCEED AND PASS AKASIA, PROCEED AND JOIN BRITS ROAD PROCEED AND JOIN ROSSELYN ROAD, PROCEED STRAIGHT INTO ROSSLYN TAXI RANK DROP OFF AND LOAD.

RETURN BACK THE SAME ROUTE. DROP OFF AND LOAD.

7.1.1.1 DENNEBOOM STATION MAIN TAXI RANK (Origin), EKANGALA TEMPORARY ALLOCATED TAXI RANK (Destination) - GPTSHMATA1929(1001MY1201D410052123)FROM DENNEBOOM STATION LOAD, TURN RIGHT INTO TSAMAYA ROAD, PROCEED AND TURN LEFT INTO BAVIAAN ROAD,PROCEED AND RIGHT INTO CULLINAN ROAD, PROCEED AND PASS CULLINAN SHOPPING CENTRE, PROCEED AND TURN LEFT INTO BRONKORSPRUIT ROAD, PROCEED AND TURN RIGHT INTO EKANGALA TAXI RANK, OFFLOAD AND LOAD.

RETURN SAME ROUTE

7.1.1.1 DENNEBOOM/MAMELODI EAST TAXI RANK (Origin), WONDERBOOM STATION/WONDERPARK/ROSSLYN (Destination) - GPTSHMATA1931(1001MY1000N800052124)FROM DENNEBOOM/MAMELODI EAST TAXI RANK LOAD, INTO TSAMAYA ROAD PROCEED AND JOIN STORMVOEL PROCEED TURN RIGHT INTO N1 TO PIETERSBURG PROCEED TURN LEFT INTO ZAMBESI DRIVE PROCEED PASS KOLONADE, SINOVILLE PROCEED AND TURN RIGHT INTO LAVENDER ROAD, TURN LEFT INTO ONDERSTEPOORT ROAD TURN LEFT INTO M1 TO PRETORIA PROCEED UPTO WONDERBOOM STATION DROP OFF AND LOAD, TURN RIGHT INTO RACHEL DE BEER STREET PROCEED PASS THERESA PARK DROP OFF, PROCEED ON RACHEL DE BEER, PROCEED AND JOIN BRITS ROAD, CROSS OVER (R80) MABOPANE HIGHWAY TURN RIGHT INTO HEINRICH AVENUE TURN RIGHT INTO WONDERPARK SHOPPING CENTRE DROP OFF AND LOAD, FROM WONDERPARK SHOPPING CENTRE TURN LEFT INTO HEINRICH AVENUE TURN LEFT INTO BRITS ROAD PROCEED AND TURN LEFT INTO R80 MABOPANE HIGHWAY PROCEED UNTIL AT ROSSLYN OFF RAMP TURN LEFT INTO BRITS ROAD PROCEED AND JOIN ROSSLYN ROAD INTO ROSSLYN SHOPPING CENTRE DROP OFF AND LOAD,

RETURN BACK SAME ROUTE TO WONDERBOOM STATION, TURN RIGHT INTO ONDERSTEPOORT ROAD PROCEED AND TURN RIGHT INTO LAVENDER ROAD PROCEED AND TURN LEFT INTO ZAMBESI ROAD PROCEED, PASS SINOVILLE, PASS KOLONADE PROCEED AND TURN RIGHT INTO N1 SOUTH PROCEED AND

TURN LEFT INTO STORNVOEL / MAMELODI OFF RAMP PROCEED AND TURN LEFT STORMVOEL ROAD TURN RIGHT INTO MASAKHANE ROAD TURN RIGHT INTO ZASM STREET, TURN RIGHT INTO DENNEBOOM STATION DROP OFF.

7.1.1.1 DENNEBOOM/MAMELODI EAST TAXI RANK (Origin), MIDRAND/ALEXANDRA/SANDTON CITY (Destination) GPTSHMATA1927(1001MY1001KO10052121)FROM DENNEBOOM/MAMELODI EAST MAIN TAXI RANK. LOAD. PROCEED INTO MASAKHANE ROAD, PROCEED INTO WATLOO ROAD, PROCEED STRAIGHT INTO WATERMEYER ROAD, PROCEED AND TURN RIGHT INTO N4 WEST, PROCEED AND TURN LEFT N1 SOUTH, PROCEED AND PASS CENTURION, PROCEED TURN LEFT INTO OLD JOHANNESBURG ROAD, PROCEED AND TURN RIGHT INTO BRAKFONTEIN ROAD, PROCEED AND TURN LEFT INTO OLD JOHANNESBURG ROAD, PROCEED AND TURN RIGHT INTO R562 WEST, TURN LEFT INTO NOORDWYK LEYER ROAD, PLROCEED AND TURN LEFT INTO VODACOM BOULEVARD, OFFLOAD ONLY, TURN BACK INTO BOULEVARD ROAD, PROCEED AND TURN LEFT INTO NOORDWYK LEYER ROAD, PROCEED AND TURN LEFT INTO NEW ROAD AVENUE, PROCEED AND TURN RIGHT INTO OLD PRETORIA MAIN ROAD, PROCEED AND TURN LEFT INTO SUID STREET, PROCEED INTO MIDRAND TAXI RANK, OFFLOAD ONLY, TURN RIGHT INTO SUID STREET, TURN LEFT INTO OLD PRETORIA MAIN ROAD, PROCEED AND TURN RIGHT INTO ALLENDALE ROAD, TURN LEFT MI SOUTH, PROCEED AND OFFRAMP LEFT INTO WOODMEAD ROAD, PROCEED AND TURN LEFT INTO WOODMEAD DRIVE, PROCEED AND TURN RIGHT INTO PRETORIA MAIN ROAD, PROCEED AND TURN LEFT INTO WATT AVENUE, PROCEED AND TURN LEFT INTO THIRD AVENUE, PROCEED INTO ALEXANDER MAIN TAXI RANK, OFFLOAD ONLY, PROCEED AND TURN RIGHT INTO THIRD AVENUE, PROCEED AND TURN LEFT INTO OLD PRETORIA MAIN ROAD, PROCEED AND TURN RIGHT INTO M85 (ARTRIGHT DRIVE), PROCEED AND TURN LEFT INTO KATHERINE AVENUE, TURN RIGHT SANDTON CITY MAIN TAXI RANK, OFFLOAD AND LOAD.

RETURN BACK USING SAME ROUTE.

7.1.1.1 DENNEBOOM/MAMELODI EAST TAXI RANK (Origin), HAMMANSKRAAL/KOPANONG MAIN TAXI RANK (Destination) - GPTSHMATA1928(1001MY1001N100052122)FROM DENNEBOOM STATION MAIN TAXI RANK, LOAD, TURN LEFT INTO TSAMAYA ROAD, PROCEED STRAIGHT INTO STORMVOEL STREET, PROCEED AND TURN RIGHT INTO N1 NORTH, PROCEED TURN LEFT AT WALLMANSTHAL OFF RAMP, TURN RIGHT INTO R101 NORTH, PROCEED AND CROSS DOUGLAS ROAD, PROCEED AND TURN LEFT INTO HAMMANSKRAAL/KOPANONG MAIN TAXI RANK.

FROM HAMMANSKRAAL KOPANONG MAIN TAXI RANK, LOAD, TURN RIGHT INTO HERMAN STREET, TURN RIGHT INTO R101, TURN LEFT TOWARDS WALLMANSTHAL ROAD, PROCEED AND TURN RIGHT INTO N1 SOUTH, PROCEED AND TURN LEFT INTO STORMVOEL/MAMELODI OFF RAMP, PROCEED AND TURN LEFT STORMVOEL ROAD, PROCEED AND TURN RIGHT INTO MASAKHANE ROAD, TURN RIGHT INTO ZASM STREET, PROCEE INTO DENNEBOOM MAIN TAXI RANK. OFFLOAD AND LOAD

7.1.1.1 DENNEBOOM/MAMELODI EAST TAXI RANK (Origin), BROOKLYN TAXI RANK (Destination) -GPTSHMATA1925(1001MY1000L300052119)FROM DENNEBOOM/MAMELODI EAST TAXI RANK LOAD, PROCEED AND JOIN MASAKHANE ROAD, PROCEED AND JOIN SIMON VER MOOTEN ROAD DROP OFF AND LOAD, PROCEED AND TURN RIGHT INTO N4, TO PRETORIA, PROCEED AND TURN LEFT INTO GORDON ROAD DROP OFF AND LOAD, PROCEED AND JOIN DUNCAN ROAD DROP OFF AND LOAD, PROCEED UPTO BROOKLYN SHOPPING CENTRE TAXI RANK DROP OFF AND LOAD.

RETURN ROUTE:

FROM BROOKLYN SHOPPING CENTRE TAXI RANK LOAD, PROCEED INTO DUNCAN STREET, PROCEED AND TURN RIGHT INTO LYNWOOD ROAD DROP OFF AND LOAD, PROCEED AND TURN LEFT INTO LYNBURN ROAD DROP OFF AND LOAD, PROCEED TURN RIGHT INTO WATER MEYER STREET DROP OFF AND LOAD, PROCEED AND JOIN WATLOO ROAD, TURN LEFT INTO ZASM ROAD, PROCEED STRAIGHT INTO DENNEBOOM/MAMELODI EAST TAXI RANK.

7.1.1.1 DENNEBOOM/MAMELODI EAST TAXI RANK (Origin), CENTURION TAXI RANK (Destination) -GPTSHMATA1926(1001MY1001KT00052120)FROM DENNEBOOM/MAMELODI EAST MAIN TAXI RANK, LOAD, PROCEED INTO MASAKHANE ROAD, PROCEED INTO WATLOO ROAD, PROCEED INTO WATERMEYER ROAD, PROCEED AND TURN RIGHT INTO N4 WEST, PROCEED ANDD TURN LEFT INTO N1 SOUTH, PROCEED AND OFFRAMP LEFT INTO JOHN VOSTER DRIVE, PROCEED AND TURN RIGHT INTO LENCHEN AVENUE, TURN LEFT INTO SOUTH STREET, TURN LEFT INTO CENTURION MAIN TAXI RANK, OFFLOAD AND LOAD.

RETURN TRIP.

FROM CENTURION MAIN TAXI RANK, LOAD, TURN RIGHT INTO SOUTH STREET, PROCEED AND TURN RIGHT INTO HEUEEL STREET, PROCEED AND TURN LEFT INTO JOHN VOSTER DRIVE, PROCEED AND TURN LEFT INTO N1 NORTH, PROCEED AND TURN LEFT INTO N4 EAST, PROCEED AND TURN LEFT INTO WATERMEYER ROAD, PROCEED AINTO WATLOO ROAD, TURN LEFT INTO ZASM STREET, PROCEED AND TURN RIGHT INTO MASAKHANE ROAD, PROCEED AND ENTER DENNEBOOM STATION MAIN TAXI RANK, OFFLOAD AND LOAD, 7.1.1.1 DENNEBOOM/MAMELODI EAST TAXI RANK (Origin), WOODLOANDS/MORELETA EAST TEMPORARY ALLOCATED TAXI RANK (Destination) - GPTSHMATA1923(1001MY1205MW00052116)FROM DENNEBOOM/MAMELODI EAST TAXI RANK LOAD, PROCEED AND JOIN MASAKHANE ROAD, TURN LEFT INTO SIMON VER MOOTEN ROAD DROP OFF AND LOAD, PROCEED AND TURN LEFT INTO OLD PRETORIA ROAD DROP OFF AND LOAD, PROCEED TURN RIGHT INTO LIBERTAS ROAD DROP OFF AND LOAD, PROCEED TURN RIGHT INTO LIBERTAS ROAD DROP OFF AND LOAD, PROCEED TURN RIGHT INTO LIBERTAS ROAD DROP OFF AND LOAD, PROCEED TURN STELLENBERG AVENUE DROP OFF AND LOAD, PROCEED AND TURN RIGHT INTO HANS STRYDOM ROAD DROP OFF AND LOAD, PROCEED AND TURN LEFT INTO OLYMPUS DRIVE DROP OFF AND LOAD, PROCEED AND JOIN DEVILLE BOIS MARVIL DRIVE DROP OFF AND LOAD, PROCEED AND PROCEED AND PROCEED AND SOULEVARD AND GOLF COURT DROP OFF AND LOAD, PROCEED STRAIGHT UPTO OLIVEWOOD CENTRE DROP OFF AND LOAD, PROCEED STRAIGHT UPTO ELARDUS PARK SHOPPING CENTRE DROP OFF AND LOAD.

RETURN BACK THE SAME ROUTE, DROP OFF AND LOAD.

7.1.1.2 DENNEBOOM/MAMELODI EAST TAXI RANK (Origin), ONBEKEND/WELBEKEND TEMPORARY ALLOCATED TAXI RANK (Destination) - GPTSHMATA1924(1001MY1205UD00052118)FROM DENNEBOOM/MAMELODI EAST TAXI RANK LOAD, PROCEED AND JOIN MASAKHANE ROAD, PROCEED AND JOIN SIMON VER MOOTEN ROAD DROP OFF AND LOAD, PROCEED AND TURN LEFT INTO LYWOOD ROAD DROP OFF AND LOAD, PROCEED AND TURN RIGHT INTO HANS STRYDOM ROAD DROP OFF AND LOAD, PROCEED AND TURN LEFT INTO GARSFONTEIN ROAD DROP OFF AND LOAD, PROCEED AND PASS PRETORIA EAST HOSPITAL DROP OFF AND LOAD, PASS WOODLANDS BOULEVARD, MOOIKLOOF, RIETFONTIEN, GROOTFONTEIN, TIERPOORT, PROCEED AND TURN LEFT INTO R25 TO BRONKHORSPRUIT, PROCEED AND TURN LEFT INTO M6(LYNWOOD ROAD) DROP OFF AND LOAD.

RETURN BACK THE SAME ROUTE, DROP OFF AND LOAD.

7.1.1.2 DENNEBOOM/MAMELODI EAST TAXI RANK (Origin), ELARDUSPARK VIA MORELETA PARK TEMPORARY ALLOCATED TAXI RANK (Destination) - GPTSHMATA1922(1001MY1205MT00052115)FROM DENNEBOOM/MAMELODI EAST TAXI RANK LOAD, PROCEED AND JOIN MASAKHANE ROAD, PROCEED AND JOIN WATLOO ROAD, PROCEED AND JOIN WATER MEYER STREET DROP OFF AND LOAD, PROCEED AND TURN RIGHT INTO CUSSONIA STREET DROP OFF AND LOAD, PROCEED AND TURN LEFT INTO MEIRING NAUDE STREET DROP OFF AND LOAD, PROCEED AND CROSS LYNWOOD ROAD, PROCEED STRAIGHT INTO N1 SOUTH, PROCEED STRIAGHT AND TURN LEFT INTO DELMAS OFF RAMP, TURN RIGHT INTO ELARDUS PARK SHOPPING CENTRE DROP OFF AND LOAD.

RETURN BACK THE SAME ROUTE, DROP OFF AND LOAD.

7.1.1.2 DENNEBOOM/MAMELODI EAST TAXI RANK (Origin), SILVERLAKE TEMORARY ALLOCATED TAXI RANK (Destination) - GPTSHMATA1920A1(1001MY1000MM00052113)FROM DENNEBOOM/MAMELODI EAST TAXI RANK LOAD, PROCEED INTO MASAKHANE ROAD, PROCEED AND JOIN SIMON VER MOOTEN ROAD DROP OFF AND LOAD, PROCEED AND TURN LEFT INTO OLD PRETORIA ROAD DROP OFF AND LOAD, PROCEED AND TURN RIGHT INTO LIBERTAS ROAD DROP OFF AND LOAD, PROCEED AND TURN LEFT INTO STELLENBERG ROAD DROP OFF AND LOAD, PROCEED AND PASS HANSDRIJDOM ROAD, PROCEED INTO TRADE CENTRE DROP OFF AND LOAD.

RETURN BACK THE SAME ROUTE, DROP OFF AND LOAD.

7.1.1.2 DENNEBOOM/MAMELODI EAST TAXI RANK (Origin), CONSTANTIA PARK TEMPORARY ALLOCATED TAXI RANK (Destination) - GPTSHMATA1921(1001MY1205OE00052114)FROM DENNEBOOM/MAMELODI EAST TAXI RANK LOAD, PROCEED AND JOIN MASAKHANE ROAD, PROCEED AND JOIN SIMON VER MOOTEN ROAD DROP OFF AND LOAD, PROCEED AND TURN RIGHT INTO LYNWOOD ROAD DROP OFF AND LOAD, PROCEED AND TURN LEFT INTO GENERAL LOUIS BOTHA AVENUE DROP OFF AND LOAD, PROCEED STRAIGHT AND TURN LEFT INTO ATTER BURY ROAD DROP OFF AND LOAD, PROCEED TURN RIGHT INTO WINDSOR DRIVE DROP OFF AND LOAD, PROCEED AND TURN RIGHT INTO JAQUELINE STREET DROP OFF AND LOAD, PROCEED TURN LEFT INTO SERENE STREET DROP OFF AND LOAD, PROCEED AND TURN LEFT INTO SERENE STREET DROP OFF AND LOAD, PROCEED AND TURN LEFT INTO ISIE SMUTS STREET DROP OFF AND LOAD, PROCEED AND TURN LEFT INTO DUVERNOY STREET DROP OFF AND LOAD, PROCEED STRAIGHT INTO CONSTANTIA PARK TEMPORARY ALLOCATED TAXI RANK DROP OFF AND LOAD.

RETURN BACK THE SAME ROUTE, DROP OFF AND LOAD.

7.1.1.2 DENNEBOOM/MAMELODI EAST TAXI RANK (Origin), WATERKLOOF VIA LYNWOOD ROAD (BROOKLYN SHOPPING CENTRE) (Destination) - GPTSHMATA1918(1001MY1205O400052098)FROM DENNEBOOM/MAMELODI EAST TAXI RANK LOAD, PROCEED INTO MASAKHANE ROAD, PROCEED AND JOIN WATLOO ROAD, PROCEED AND JOIN WATER MEYER ROAD DROP OFF AND LOAD, PROCEED AND JOIN LYNBURG STREET DROP OFF

AND LOAD, PROCEED AND TURN LEFT INTO GLENWOOD ROAD DROP OFF AND LOAD, TURN RIGHT INTO LYNWOOD ROAD DROP OFF AND LOAD, PROCEED STRAIGHT AND TURN LEFT INTO DUNCAN ROAD DROP OFF AND LOAD, TURN LEFT INTO CROWN STREET DROP OFF AND LOAD, PROCEED AND TURN RIGHT INTO BROOKLYN SHOPPING CENTRE DROP OFF AND LOAD.

RETURN BACK THE SAME ROUTE, DROP OFF AND LOAD.

7.1.1.2 DENNEBOOM/MAMELODI EAST TAXI RANK (Origin), ERASMUS KLOOF TAXI RANK (Destination) -GPTSHMATA1919(1001MY10011Q00052099)FROM DENNEBOOM/MAMELODI EAST TAXI RANK LOAD, PROCEED INTO MASAKHANE ROAD, TURN LEFT INTO SIMON VER MOOTEN ROAD DROP OFF AND LOAD, PROCEED STRAIGHT AND TURN LEFT INTO LYNWOOD ROAD DROP OFF AND LOAD, TURN RIGHT INTO HANS STRYDOM ROAD DROP OFF AND LOAD, PROCEED AND TURN LEFT INTO DELFY STREET DROP OFF AND LOAD, PROCEED AND TURN RIGHT INTO RUBEN STEIN ROAD DROP OFF AND LOAD, PROCEED STRAIGHT INTO ERASMUS KLOOF TAXI RANK DROP OFF AND LOAD.

RETURN BACK THE SAME ROUTE, AND DROPPING OFF AND LOAD.

7.1.1.2 DENNEBOOM/MAMELODI EAST TAXI RANK (Origin), SILVERLAKE TEMORARY ALLOCATED TAXI RANK (Destination) - GPTSHMATA1920(1001MY1000MM00052112)FROM DENNEBOOM/MAMELODI EAST TAXI RANK LOAD, PROCEED AND JOIN MASAKHANE ROAD, PROCEED AND JOIN SIMON VER MOOTEN ROAD DROP OFF AND LOAD, PROCEED AND TURN LEFT INTO LYNWOOD ROAD DROP OFF AND LOAD, PROCEED AND PASS HANSDRIJDOM ROAD, PROCEED STRAIGHT INTO SILVERLAKE TEMPORARY ALLOCATED TAXI RANK DROP OFF AND LOAD.

RETURN

FROM SILVERLAKE TEMPORARY ALLOCATED TAXI RANK LOAD, PROCEED AND JOIN LYNWOOD ROAD, PROCEED STRAIGHT AND TURN RIGHT INTO SIMON VER MOOTEN ROAD DROP OFF AND LOAD, PROCEED AND JOIN ZASAM STREET DROP OFF AND LOAD, PROCEED AND TURN RIGHT INTO MASAKHANE ROAD, PROCEED INTO DENNEBOOM/MAMELODI EAST TAXI RANK.

7.1.1.2 DENNEBOOM STATION MAIN TAXI RANK (Origin), NEW ROAD\B3 TEMPORARY ALLOCATED TAXI RANK (Destination) - GPTSHMATA1915(1001MY13743Y00052095)FROM DENNEBOOM STATION MAIN TAXI RANK LOAD, TURN LEFT INTO TSAMAYA ROAD, TURN RIGHT INTO MAKHUBELA STREET, DROP OFF AND LOAD, TURN LEFT INTO SHABANGU STREET, DROP OFF AND LOAD, TURN RIGHT INTO SIBANDA STREET, DROP OFF AND LOAD, PROCEED AND TURN RIGHT INTO MASEHLE STREET, DROP OFF AND LOAD, TURN RIGHT INTO KUBONE STREET, DROP OFF AND LOAD,

RETURN

FROM KUBONE STREET, PROCEED INTO MAKHUBELA STREET, DROP OFF AND LOAD, PROCEED AND TURN LEFT INTO TSAMAYA ROAD, DROP OFF AND LOAD, TURN RIGHT INTO DENNEBOOM STATION MAIN TAXI RANK.DROP OFF AND LOAD.

7.1.1.2 DENNEBOOM/MAMELODI EAST TAXI RANK (Origin), WATERKLOOF VIA HYPERAMA (INFORMALTAXI RANK) (Destination) - GPTSHMATA1917(1001MY1205O400052097)FROM DENNEBOOM/MAMELODI EAST TAXI RANK LOAD, PROCEED INTO MASAKHANE ROAD, DROP OFF AND LOAD PROCEED AND JOIN WATLOO ROAD, DROP OFF AND LOAD, PROCEED AND JOIN WATER MEYER STREET, DROP OFF AND LOAD, TURN LEFT INTO GLENWOOD ROAD, DROP OFF AND LOAD PROCEED AND TURN RIGHT INTO INGERSOL ROAD DROP OFF AND LOAD, PROCEED AND JOIN LOIS AVENUE DROP OFF AND LOAD, PROCEED STRAIGHT AND TURN RIGHT INTO HYPERAMA SHOPPING CENTRE DROP OFF AND LOAD.

RETURN BACK THE SAME ROUTE TO DENNEBOOM/ MAMELODI EAST TAXI RANK DROP OFF AND LOAD.

7.1.1.2 DENNEBOOM STATION MAIN TAXI RANK (Origin), NELLMAPIUS\EXT1,2,3,4 (Destination) -GPTSHMATA1916(1001MY1001PO00052312)FROM DENNEBOOM STATION MAIN TAXI RANK .TURN LEFT INTO MASAKHANE ROAD,JOIN SIMON VERMOOTEN ROAD,DROP OFF AND LOAD,TURN LEFT INTO PRETORIA ROAD,TURN LEFT INTO LOV DRIVE AVENUE INTO NELLMAPIUS. DROP OFF AND LOAD.

RETURN BACK THE SAME ROUTES.

7.1.1.3 DENNEBOOM STATION MAIN TAXI RANK (Origin), PRETORIA BLOED STREET MAIN TAXI RANK (Destination) -GPTSHMATA1901(1001MY1001OL00052037)FROM DENNEBOOM/MAMELODI EAST TAXI RANK, LOAD, TURN LEFT INTO TSAMAYA ROAD,PROCEED TO WATLOO ROAD, TURN RIGHT INTO OLD PRETORIA ROAD, PROCEED INTO CHURCH STREET, PROCEED AND TURN LEFT INTO PRINSLOO STREET,TURN RIGHT INTO

PRETORIUS STREET, TURN RIGHT INTO VANDER WALT STREET, PROCEED AND TURN RIGHT INTO BLOED STREET TAXI RANK, OFFLOAD AND LOAD. OFFLOAD AND LOAD ALL THE WAY.

RETURN ROUTE:

FROM BLOED STREET MAIN TAXI RANK, LOAD, TURN RIGHT INTO PRINSLOO STREET, PROCEED AND TURN LEFT INTO VERMELEUN STREET, PROCEED INTO CHURCH STREET, PROCEED TO OLD PRETORIA ROAD, PROCEED AND TURN LEFT INTO WATLOO ROAD, TURN INTO ZASM STREET, TURN INTO MASAKHANE ROAD, PROCEED AND ENTER DENNEBOOM/ MAMELODI EAST TAXI RANK, OFFLOAD AND LOAD ALL THE WAY.

7.1.1.3 DENNEBOOM STATION MAIN TAXI RANK (Origin), SANDS\MASEKO TEMPORARY ALLOCATED TAXI RANK (Destination) - GPTSHMATA1913(1001MY138EEQ00052086)FROM DENNEBOOM STATION MAIN TAXI RANK .TURN RIGHT INTO TSAMAYA ROAD PROCEED AND TURN LEFT INTO DR REBEIRO DRIVE, TURN RIGHT INTO SHABANGU STREET, AND PROCEED PASS MASEKO SHOPPING CENTRE, PROCEED AND JOIN TSOMO STREET, TURN LEFT INTO SIBANDA STREET, DROP OFF AND LOAD PROCEED TO WATERKLOOF STREET.THEN JOIN TSAMAYA ROAD, DROP OFF AND LOAD, THE PROCEED TO DENNEBOOM STATION MAIN TAXI RANK,

RETURN BACK USING THE SAME ROUTES.

7.1.1.3 DENNEBOOM STATION MAIN TAXI RANK (Origin), SANDS\KUBONE TEMPORARY ALLOCATED TAXI RANK (Destination) - GPTSHMATA1914(1001MY138AP600052094)FROM DENNEBOOM STATION MAIN TAXI RANK .TURN LEFT INTO TSAMAYA ROAD ,TURN RIGHT INTO MAKHUBELA STREET,DROP OFF AND LOAD ,JOIN KUBONE STREET,PROCEED INTO H.M PITJE STREET,TURN LEFT INTO TSOMO STREET DROP OFF AND LOAD,PROCEED TO BALEBOGENG CENTRE,DROP OFF AND LOAD.

RETURN BACK USING THE SAME ROUTES.

- 7.1.1.3 DENNEBOOM STATION MAIN TAXI RANK (Origin), MAHUBE\EXT10\EXT17 TEMPORARY ALLOCATED TAXI RANK (Destination) - GPTSHMATA1912(1001MY1000NP00052081)FROM DENNEBOOM STATION MAIN TAXI RANK .TURN RIGHT INTO TSAMAYA ROAD PROCEED AND TURN RIGHT INTO MALULEKE STREET, JOIN HANS STRYDOM,TURN LEFT IN TSAMAYA ROAD PROCEED AND TURN LEFT INTO DENNEBOOM STATION MAIN TAXI RANK.
- 7.1.1.3 DENNEBOOM STATION MAIN TAXI RANK (Origin), PHASE 5\RDP\LUSAKA\EXT1\EXT 5 TEMPORARY ALLOACTED TAXI RANK (Destination) - GPTSHMATA1911(1001MY1205RN00052079)FROM DENNEBOOM STATION MAIN TAXI RANK .TURN RIGHT INTO TSAMAYA ROAD PROCEED AND TURN RIGHT INTO SHILOBANE STREET DROP OFF AND LOAD, PROCEED TURN LEFT INTO HANS STRYDOM ROAD, PROCEED AND TURN RIGHT INTO HECTOR PIETERSON DRIVE DROP OFF AND LOAD.

RETURN BACK USING THE SAME ROUTES.

7.1.1.3 DENNEBOOM STATION MAIN TAXI RANK (Origin), SHELL GARAGE\PHOMOLONG\EXT 6 TEMPORARY ALLOCATED TAXI RANK (Destination) - GPTSHMATA1909(1001MY1000GX00052075)FROM DENNEBOOM STATION MAIN TAXI RANK, LOAD, TURN RIGHT INTO TSAMAYA ROAD PROCEED AND TURN RIGHT INTO HINTER LAND DRIVE PROCEED AND PASS HANS STRYDOM ROAD, DROP OFF AND LOAD,PROCEED AND CHANGE INTO MOHWELERENG STREET PROCEED UP TO HANS STRYDOM ROAD DROP OFF AND LOAD.

RETURN1:

FROM MAHWELERENG TURN LEFT INTO HANS STRYDOM ROAD, PROCEED TURN RIGHT INTO HINTER LAND DRIVE, PROCEED TURN LEFT INTO TSAMAYA ROAD PROCEED TURN LEFT INTO DENNEBOOM MAIN TAXI RANK, DROP OFF AND LOAD.

- 7.1.1.3 DENNEBOOM STATION MAIN TAXI RANK (Origin), LION BRIDGE\MOTIMALENYORA\EXT 4 TEMPORARY ALLOCATED TAXI RANK (Destination) - GPTSHMATA1910(1001MY1001MY00052076)FROM DENNEBOOM STATION MAIN TAXI RANK .TURN RIGHT INTO TSAMAYA ROAD PROCEED AND TURN RIGHT INTO PHIRI STREET PROCEED TURN LEFT INTO HINTER LAND DRIVE PROCEED AND TURN LEFT INTO BROADWAY DRIVE ,PROCEED AND JOIN PHATUDI STREET,PROCEED TURN LEFT INTO TSAMAYA ROAD ,PROCEED NAD TURN LEFT INTO THE DENNEBOOM MAIN TAXI RANK.DROP OFF AND LOAD.
- 7.1.1.3 DENNEBOOM STATION MAIN TAXI RANK (Origin), BUFFERZONE/IKAGENG/PHOMOLONG/MAMELODI EXTENSION 6 TEMPORARY ALLOCATED TAXI RANK (Destination) -GPTSHMATA1908(1001MY1000GX00052074)FROM DENNEBOOM STATION MAIN TAXI RANK, LOAD, TURN RIGHT INTO TSAMAYA ROAD PROCEED INTO SERAPENG STREET, PASS MAMELODI DAY HOSPITAL PROCEED ,TURN

LEFT INTO MOTIMALENYORA STREET, DROP OFF AND LOAD, PROCEED AND TURN RIGHT INTO POLOMETSI STREET, DROP OFF AND LOAD, TURN RIGHT INTO MOLOKOLOKO STREET DROP OFF AND LOAD, PROCEED TURN RIGHT INTO HINTER LAND DRIVE, PROCEED AND PASS HANS STRYDOM ROAD, DROP OFF AND LOAD, PROCEED AND CHANGE INTO MOHWELERENG STREET PROCEED UP TO HANS STRYDOM ROAD DROP OFF AND LOAD.

RETURN BACK USING THE SAME ROUTES LOAD.

7.1.1.3 NELLMAPIUS MAIN TAXI RANK (Origin), PRETORIA BLOED STREET MAIN TAXI RANK (Destination) -GPTSHMATA1907A1(1000PN10010L00052073)FROM NELLMIPIUS TAXI RANK, LOAD, PROCEED ALWYN STREET, TURN RIGHT INTO OLD PRETORIA ROAD, PROCEED TRURN RIGHT INTO SILVERTON OAKLAND ROAD, PROCEED TO STORMVOEL ROAD, PROCEED TO MICHAEL BRINK ROAD, PROCEED AND TURN LEFT INTO H.F. VERWOED DRIVE, PROCEED AND TURN RIGHT INTO DOCTOR SAVAGE ROAD, PROCEDD TO BLOED STREET RANK OFFLOAD AND LOAD ALL THE WAY.

RETURN ROUTE:

FROM BLOED STREET TAXI RANK, TURN RIGHT INTO BOOM STREET, PROCEED TO DR SALVAGE ROAD, TURN LEFT INOT VOORTREKKER ROAD, PROCEED TURN RIGHT INTO FREDERIKA STREET, PROCEED AND TURN RIGHT INTO FRATES DRIVE, TURN LEFT INTO MICHAEL BRINK STREET, PROCEED TO STORMVOEL ROAD, PROCEED AND TURN RIGHT INTO SILVERTON AUCKLAND ROAD, PROCEED AND TURN RIGHT INTO PRETORIA ROAD, PROCEED AND TURN LEFT INTO ALWYN ROAD, PROCEED AND ENTER NELLMAPIUS TAXI RANK, OFFLOAD AND LOAD ALL THE WAY.

7.1.1.3 NELLMAPIUS MAIN TAXI RANK (Origin), BOSMAN STATION TAXI RANK (Destination) -GPTSHMATA1906(1000PN10012J00052071)FROM NELLMAPIUS TAXI RANK, LOAD, PROCEED TO ALWYN STREET, TURN LEFT INTO LESEDI STREET, PROCEED TO OLD PRETORIA ROAD, TURN LEFT INTO SIMON VERMOTEN, PROCEED AND TURN RIGHT INTO N4, PROCEED TO PRETORIUS STREET, TURN LEFT INTO PAUL KRUGER STREET,TURN RIGHT INTO SCHIDING STREET,PROCEED TO BOSMAN STATION, OFFLOAD,

RETURN BY TURNING RIGHT INTO JACOB MAREE STREET, TURN RIGHT INTO SCHOEMAN STREET, BACK INTO N4 EAST, PROCEED TURN LEFT INTO SIMON VERMOTEN, PROCEED AND TURN RIGHT INTO OLD PRETORIA ROAD, PROCEED AND ENTER NELLMAPIUS TAXI RANK, OFFLOAD AND LOAD ALL THE WAY.

7.1.1.4 NELLMAPIUS MAIN TAXI RANK (Origin), PRETORIA BLOED STREET MAIN TAXI RANK (Destination) -GPTSHMATA1907(1000PN1001OL00052072)FROM NELLMIPIUS TAXI RANK, LOAD, PROCEED INTO ALWYN STREET, TURN RIGHT INTO OLD PRETORIA ROAD, PROCEED AND TURN LEFT INTO WATERMEYER ROAD, PROCEED AND TURN RIGHT INTO N4 WEST, PROCEED TO PRETORIA STREET, PROCEED AND TURN RIGHT INTO BEATRICE STREET, PROCEEDAND TURN LEFT INTO DR SALVAGE ROAD, PROCEED TO BLOED STREET, OFFLOAD AND LOAD ALL THE WAY.

RETURN ROUTE:

FROM BLOED STREET, LOAD, TURN RIGHT INTO BOOM STREET, PROCEED AND TURN RIGHT INTO PRINSLOO STREET, PROCEED AND TURN RIGHT INOT PRINSLOO STREET, PROCEED AND TURN LEFT INTO WATERMEYER ROAD, PROCEED AND TURN RIGHT INTO PRETORIA ROAD, PROCEED AND TURN LEFT INTO ALWYN STREET, PROCEED AND ENTER NELLMAPIUS TAXI RANK, OFFLOAD AND LOAD ALL THE WAY.

7.1.1.4 NELLMAPIUS TAXI RANK (Origin), MARABASTAD\JERUSELEM TAXI RANK (Destination) -GPTSHMATA1904(1000PO1001IF00052069)FROM NELLMAPIUS TOWNSHIP MAIN TAXI RANK, LOAD, PROCEED TO ALWYN STREET, TURN RIGHT INTO OLD PRETORIA STREET,TURN RIGHT INTO HANS STRYDOM, TURN RIGHT INTO N4 WEST, PROCEED TO PRETORIUS STREET, PROCEED AND TURN RIGHT INTO BOSMAN STREET,PROCEED TURN LEFT INTO BLOEDSTREET, PROCEED TURN RIGHT INTO JERUSALEM STREET, PROCEED AND ENTER JERUSALEM TAXI RANK, OFFLOAD AND LOAD.

RETURN ROUTE:

FROM JERUSALEM TAXI RANK, LOAD, PROCEED TO BOOM STREET, PROCEED AND TURN RIGHTY INTO ANDRIES STREET, PROCEED AND TUR NLEFT INTO SCHOEMAN STREET, PROCEED TO N2 EAST, PROCEED, TURN HANS STRYDOM STREET, PROCEED AN D TURN LEFT INTO OLD PRETORIA ROAD, PROCEED AND TURN ALWYN STREET, PROCEED AND ENTER NELLMAPIUS TOWN, OFFLAOD AND LOAD ALL THE WAY.

7.1.1.4 NELLMAPIUS MAIN TAXI RANK (Origin), PRINSLOO TEMPORARY ALLOCATED TAXI RANK (Destination) -GPTSHMATA1905(1000PN1000LT00052070)FROM NELLMAPIUS MAIN TAXI RANK, LOAD, PROCEED TO ALWYN STREET, TURN RIGHT INTO OLD PRETORIA ROAD, PROCEED TO CHURCH STREET, PROCEED AND TUR NLEFT IJNTO PRINSLOO STREET, TURN RIGHT INTO PRETORIA STREET, PROCEED AND TURN RIGHT INTO VANDERWALT STREET, PROCEED TO BLOED TAXI RANK, OFFLOAD, PROCEED AND TURN RIGHT INTO BOOM STREET, PROCEED INTO PRINSLOO STREET, AND ENTER PRINSLOO STREET TEMPORARY RANK, OFFLOAD

AND LOAD ALL THE WAY.

RETURN ROUTE:

FROM PRINSLOO STREET TEMPORARY TAXI RANK, LOAD, PROCEED AND TURN LEFT INTO CHURCH STREET, PROCEED TO OLD PRETORIA ROAD, PROCEED AND TURN LEFT INTO ALWYN STREET, AND ENTER NELLMAPIUS TAXI RANK, OFFLOAD AND LOAD ALL THE WAY.

7.1.1.4 DENNEBOOM/MAMELODI EAST TAXI RANK (Origin), MARABASTAD VIA GEZINA/SOUTPAN/CHAMBELIN (Destination) - GPTSHMATA1903A4(1001MY1001IF00052052)FROM MAMELODI EAST TAXI RANK, LOAD, TURN LEFT INTO TSAMAYA ROAD, TURN RIGHT INTO CROSS ROAD, PROCEED INTO LEDWABA STREET, PROCEED INTO SIBANDA STREET, TURN RIGHT INTO TSAMAYA ROAD, PASS DENNEBOOM TAXI RANK, PROCEED TO STORMVEOL ROAD, TURN LEFT INTO SOUTPAN ROAD, PROCEED TO DR SALVAGE ROAD, PROCEED STRAIGHT INTO BLOED STREET, OFFLOAD AND LOAD, PROCEED AND TURN RIGHT INTO JERUSALEM STREET, PROCEED AND ENTER MARABASTAD MAIN TAXI RANK, OFFLOAD AND LOAD.

RETURN USING SAME ROUTE

7.1.1.4 DENNEBOOM/MAMELODI EAST TAXI RANK (Origin), MARABASTAD VIA GEZINA/SOUTPAN/CHAMBELIN (Destination) - GPTSHMATA1903A2(1001MY1001IF00052045)FROM DENNEBOOM TAXI RANK, TURN RIGHT INTO TSAMAYA ROAD, PROCEED TO STORMVOEL ROAD,PROCEED TO MICHAEL BRINK, TURN LEFT INTO CHAMBERLIAN ROAD, PROCEED TURN RIGHT INTO SOUTPAN ROAD,PROCEED TO BLOED STREET, OFFLOAD ONLY, TURN RIGHT INTO JERUSALEM STREET, PROCEED AND ENTER JERUSALEM TAXI RANK, OFFLOAD AND LOAD ALL THE WAY.

RETURN ROUTE:

FROM JERUSALEM TAXI RANK, LOAD, TURN RIGHT INTO BOOM STREET, PROCEED TO DR SALVAGE, PROCEED TO SOUTPAN ROAD, PROCEED AND TURN LEFT INTO SOUTPAN, PROCEED TO STORMVOEL, PROCEED TO MASAKHANE ROAD, PROCEED AND TURN RIGHT INTO ZASM STREET, TURN RIGHT INTO MASAKHANE STREET, PROCEED AND ENTER DENNEBOOM TAXI RANK, OFFLOAD AND LOAD ALL THE WAY

7.1.1.4 DENNEBOOM/MAMELODI EAST TAXI RANK (Origin), MARABASTAD VIA GEZINA/SOUTPAN/CHAMBELIN (Destination) - GPTSHMATA1903A3(1001MY1001IF00052051)FROM MAMELODI EAST TAXI RANK, LOAD, TURN LEFT INTO TSAMAYA ROAD, TURN RIGHT INTO CROSS ROAD, PROCEED INTO LEDWABA STREET, PROCEED INTO SIBANDA STREET, TURN RIGHT INTO TSAMAYA ROAD, PASS DENNEBOOM TAXI RANK, PROCEED TO STORMVEOL ROAD, PROCEED TO MICHAEL BRINK STREET, TURN LEFT INTO D.F. MALAN, TURN RIGHT INTO H.F VERWOED DRIVE, PROCEED AND TURN RIGHT INTO DR SALVAGE ROAD, PROCEED TURN LEFT INTO BLOED STREET, PROCEED TURN RIGHT INTO JERUSALEM STREET, PROCEED AND ENTER JERUSALEM TAXI RANK, OFFLOAD AND LOAD ALL THE WAY.

RETURN ROUTE:

FROM JERUSALEM TAXI RANK, LOAD, PROCEED TO BOOM STREET, PROCEED AND TURN LEFT INTO DR SALVAGE STREET, PROCEED AND TURN LEFT INTO VOORTREKKER ROAD, PROCEED TURN RIGHT INTO FREDERIKA STREET, PROCEED AND TURN RIGHT INTO FRATES STREET, PROCEED AND TURN LEFT INTO MICHAEL BRINK, PROCEED TO STORMVOEL ROAD, PROCEED AND TURN RIGHT INTO MASAKHANE ROAD, PROCEED INTO TSAMAYA ROAD, TURN LEFT INTO SIBANDA STREET, TURN RIGHT INTO LEDWABA STREET, PROCEED INTO CROSS ROAD, PROCEED AND TURN LEFT INTO TSAMAYA ROAD, PROCEED AND ENTER MAMELODI EAST TAXI RANK, OFFLOAD AND ALL THE WAY.

7.1.1.4 DENNEBOOM/MAMELODI EAST TAXI RANK (Origin), MARABASTAD VIA GEZINA/SOUTPAN/CHAMBELIN (Destination) - GPTSHMATA1903(1001MY1001IF00052042)(A)

FROM DENNEBOOM TAXI RANK, LOAD, TURN LEFT INTO TSAMAYA ROAD, PROCEED TO STORMVEOL ROAD, PROCEED TO MICHAEL BRINK STREET, TURN LEFT INTO D.F. MALAN, TURN RIGHT INTO H.F VERWOED DRIVE, PROCEED AND TURN RIGHT INTO DR SALVAGE ROAD, PROCEED TURN LEFT INTO BLOED STREET, PROCEED TURN RIGHT INTO JERUSALEM STREET, PROCEED AND ENTER JERUSALEM TAXI RANK, OFFLOAD AND LOAD ALL THE WAY.

RETURN ROUTE:

FROM JERUSALEM TAXI RANK, LOAD, PROCEED TO BOOM STREET, PROCEED AND TURN LEFT INTO DR SALVAGE STREET, PROCEED AND TURN LEFT INTO VOORTREKKER ROAD, PROCEED TURN RIGHT INTO FREDERIKA STREET, PROCEED AND STURN RIGHT INTO FRATES STREET, PROCED AND TURN LEFT INTO MICHAEL BRIK, PROCEED TO STORMVOEL ROAD, PROCEED AND TURN RIGHT INTO MASAKHANE ROAD, PROCEED AND TURN RIGHT INTO ZASM STREET, TURN RIGHT INTO MASAKHANE STREET, PROCEED AND ENTER DENNEBOOM TAXI RANK, OFFLOAD AND LOAD ALL THE WAY. 7.1.1.4 DENNEBOOM/MAMELODI EAST TAXI RANK (Origin), MARABASTAD VIA GEZINA/SOUTPAN/CHAMBELIN (Destination) - GPTSHMATA1903A1(1001MY1001IF00052044)FROM DENNEBOOM TAXI RANK, LOAD, TURN LEFT INTO TSAMAYA ROAD, PROCEED TO STORMVOEL, PROCEED AND TURN LEFT INTO SOUTPAN ROAD, PROCEED TO BLOED STREET, OFFLOAD ONLY, TURN RIGHT INTO JERUSALEM STREET, PROCEED AND ENTER JERUSALEM TAXI RANK, OFFLOAD AND LOAD ALL THE WAY.

RETURN ROUTE:

FROM JERUSALEM TAXI RANK, LOAD, TURN RIGHT INTO BOOM STREET, PROCEED TO DR SALVAGE, PROCEED TO SOUTPAN ROAD, PROCEED AND TURN LEFT INTO SOUTPAN, PROCEED INTO MICHAEL BRINK, PROCEED TO STORMVOEL, PROCEED TO MASAKHANE ROAD, PROCEED AND TURN RIGHT INTO ZASM STREET, TURN RIGHT INTO MASAKHANE STREET, PROCEED AND ENTER DENNEBOOM TAXI RANK, OFFLOAD AND LOAD ALL THE WAY.

7.1.1.4 DENNEBOOM/MAMELODI MAIN TAXI RANK (Origin), PRETORIA CBD (Destination) -GPTSHMATA1901A1(1001MY1001OL00052038)ALTERNATIVE 1. FROM DENNEBOOM STATION MAIN TAXI RANK, PROCEED AND JOIN PRETORIUS STREET, COLBAYN, PROCEED AND TURN LEFT INTO HEMILTON ROAD, TURN RIGHT IN EASLYN STREET, PROCEED TO SUNNYSIDE, JOIN SKINNER STREET, TURN RIGHT VAN DER WALT STRET, PROCEED INTO BLOED STREET, PROCEED TO BLOED STREET MAIN TAXI RANK, OFFLOAD ONLY,

RETURN ROUTE:

FROM BLOED STREET MAIN TAXI RANK, TURN RIGHT INTO BOOM STREET, TURN RIGHT INTO PRINSLOO STREET, LOAD, PROCEED AND TURN LEFT INTO SCHOEMAN STREET, PROCEED STRAIGHT INTO N4 EAST, TURN LEFT INTO WATERMEYER STREET, PROCEED STRAIGHT INTO WATLOO ROAD, PROCEED AND TURN LEFT INTO ZASM STREET, PROCEED AND TURN RIGHT INTO MASAKHANE STREET, PROCEED AND ENTER DENNEBOOM STATION MAIN TAXI RANK. OFFLOAD AND LOAD.

7.1.1.4 DENNEBOOM STATION MAIN TAXI RANK (Origin), BOSMAN STATION TAXI RANK (Destination) -GPTSHMATA1902(1001MY1001K100052041)FROM DENNEBOOM STATION MAIN TAXI RANK, LOAD, PROCEED STRAIGHT INTO MASAKHANE ROAD, PROCEED STRAIGHT INTO WATLOO ROAD, PROCEED STRAIGHT INTO WATERMEYER ROAD, PROCEED AND TURN RIGHT INTO N4 WEST, PROCEED STRAIGHT INTO PRETORIUS STREET, PROCEED AND TURN LEFT INTO GORDON ROAD, LOAD AND OFFLOAD, PROCEED AND TURN RIGHT INTO DUNCAN STREET, OFFLOAD ONLY, PROCEED AND TURN RIGHT INTO LYNWOOD ROAD, LOAD AND OFFLOAD, PROCEED AND TURN RIGHT INTO PARK STREET, OFFLOAD, PROCEED AND PASS LOFTUS STADIUM, PROCEED AND TURN LEFT INTO ANDRIES STREET OFFLOAD PROCEED AND TURN RIGHT INTO BOSMAN STATION MAIN TAXI RANK, LOAD AND OFFLOAD.

RETURN USING SAME ROUTE:

7.2.) Current List of Routes

- 7.2.1.) Minibus taxi-type service
- 7.2.1.1. DENNEBOOM STATION MAIN TAXI RANK (Origin), BOSMAN STATION TAXI RANK (Destination) -GPTSHMATA1902(1001MY1001K100052041)FROM DENNEBOOM STATION MAIN TAXI RANK, LOAD, PROCEED STRAIGHT INTO MASAKHANE ROAD, PROCEED STRAIGHT INTO WATLOO ROAD, PROCEED STRAIGHT INTO WATERMEYER ROAD, PROCEED AND TURN RIGHT INTO N4 WEST, PROCEED STRAIGHT INTO PRETORIUS STREET, PROCEED AND TURN LEFT INTO GORDON ROAD, LOAD AND OFFLOAD, PROCEED AND TURN RIGHT INTO DUNCAN STREET, OFFLOAD ONLY, PROCEED AND TURN RIGHT INTO LYNWOOD ROAD, LOAD AND OFFLOAD, PROCEED AND TURN RIGHT INTO PARK STREET, OFFLOAD, PROCEED AND PASS LOFTUS STADIUM, PROCEED AND TURN LEFT INTO ANDRIES STREET OFFLOAD PROCEED AND TURN RIGHT INTO BOSMAN STATION MAIN TAXI RANK, LOAD AND OFFLOAD.

RETURN USING SAME ROUTE:

7.2.1.2. DENNEBOOM/MAMELODI EAST TAXI RANK (Origin), MARABASTAD VIA GEZINA/SOUTPAN/CHAMBELIN (Destination) - GPTSHMATA1903(1001MY1001IF00052042)(A) FROM DENNEBOOM TAXI RANK, LOAD, TURN LEFT INTO TSAMAYA ROAD, PROCEED TO STORMVEOL ROAD, PROCEED TO MICHAEL BRINK STREET, TURN LEFT INTO D.F. MALAN, TURN RIGHT INTO H.F VERWOED DRIVE, PROCEED AND TURN RIGHT INTO DR SALVAGE ROAD, PROCEED TURN LEFT INTO BLOED STREET, PROCEED TURN RIGHT INTO JERUSALEM STREET, PROCEED AND ENTER JERUSALEM TAXI RANK, OFFLOAD AND LOAD ALL THE WAY.

RETURN ROUTE:

FROM JERUSALEM TAXI RANK, LOAD, PROCEED TO BOOM STREET, PROCEED AND TURN LEFT INTO DR SALVAGE STREET, PROCEED AND TURN LEFT INTO VOORTREKKER ROAD, PROCEED TURN RIGHT INTO FREDERIKA STREET, PROCEED AND STURN RIGHT INTO FRATES STREET, PROCED AND TURN LEFT INTO MICHAEL BRIK, PROCEED TO STORMVOEL ROAD, PROCEED AND TURN RIGHT INTO MASAKHANE ROAD, PROCEED AND TURN RIGHT INTO ZASM STREET, TURN RIGHT INTO MASAKHANE STREET, PROCEED AND ENTER DENNEBOOM TAXI RANK, OFFLOAD AND LOAD ALL THE WAY.

7.2.1.3. DENNEBOOM/MAMELODI EAST TAXI RANK (Origin), MARABASTAD VIA GEZINA/SOUTPAN/CHAMBELIN (Destination) - GPTSHMATA1903A3(1001MY1001IF00052051)FROM MAMELODI EAST TAXI RANK, LOAD, TURN LEFT INTO TSAMAYA ROAD, TURN RIGHT INTO CROSS ROAD, PROCEED INTO LEDWABA STREET, PROCEED INTO SIBANDA STREET, TURN RIGHT INTO TSAMAYA ROAD, PASS DENNEBOOM TAXI RANK, PROCEED TO STORMVEOL ROAD, PROCEED TO MICHAEL BRINK STREET, TURN LEFT INTO D.F. MALAN, TURN RIGHT INTO H.F VERWOED DRIVE, PROCEED AND TURN RIGHT INTO DR SALVAGE ROAD, PROCEED TURN LEFT INTO BLOED STREET, PROCEED TURN RIGHT INTO JERUSALEM STREET, PROCEED AND ENTER JERUSALEM TAXI RANK, OFFLOAD AND LOAD ALL THE WAY.

RETURN ROUTE:

FROM JERUSALEM TAXI RANK, LOAD, PROCEED TO BOOM STREET, PROCEED AND TURN LEFT INTO DR SALVAGE STREET, PROCEED AND TURN LEFT INTO VOORTREKKER ROAD, PROCEED TURN RIGHT INTO FREDERIKA STREET, PROCEED AND TURN RIGHT INTO FRATES STREET, PROCEED AND TURN LEFT INTO MICHAEL BRINK, PROCEED TO STORMVOEL ROAD, PROCEED AND TURN RIGHT INTO MASAKHANE ROAD, PROCEED INTO TSAMAYA ROAD, TURN LEFT INTO SIBANDA STREET, TURN RIGHT INTO LEDWABA STREET, PROCEED INTO CROSS ROAD, PROCEED AND TURN LEFT INTO TSAMAYA ROAD, PROCEED AND ENTER MAMELODI EAST TAXI RANK, OFFLOAD AND ALL THE WAY.

7.2.1.4. DENNEBOOM/MAMELODI EAST TAXI RANK (Origin), MARABASTAD VIA GEZINA/SOUTPAN/CHAMBELIN (Destination) - GPTSHMATA1903A1(1001MY1001IF00052044)FROM DENNEBOOM TAXI RANK, LOAD, TURN LEFT INTO TSAMAYA ROAD, PROCEED TO STORMVOEL, PROCEED AND TURN LEFT INTO SOUTPAN ROAD, PROCEED TO BLOED STREET, OFFLOAD ONLY, TURN RIGHT INTO JERUSALEM STREET, PROCEED AND ENTER JERUSALEM TAXI RANK, OFFLOAD AND LOAD ALL THE WAY.

RETURN ROUTE:

FROM JERUSALEM TAXI RANK, LOAD, TURN RIGHT INTO BOOM STREET, PROCEED TO DR SALVAGE, PROCEED TO SOUTPAN ROAD, PROCEED AND TURN LEFT INTO SOUTPAN, PROCEED INTO MICHAEL BRINK, PROCEED TO STORMVOEL, PROCEED TO MASAKHANE ROAD, PROCEED AND TURN RIGHT INTO ZASM STREET, TURN RIGHT INTO MASAKHANE STREET, PROCEED AND ENTER DENNEBOOM TAXI RANK, OFFLOAD AND LOAD ALL THE WAY.

7.2.1.5. DENNEBOOM/MAMELODI EAST TAXI RANK (Origin), MARABASTAD VIA GEZINA/SOUTPAN/CHAMBELIN (Destination) - GPTSHMATA1903A2(1001MY1001IF00052045)FROM DENNEBOOM TAXI RANK, TURN RIGHT INTO TSAMAYA ROAD, PROCEED TO STORMVOEL ROAD,PROCEED TO MICHAEL BRINK, TURN LEFT INTO CHAMBERLIAN ROAD, PROCEED TURN RIGHT INTO SOUTPAN ROAD,PROCEED TO BLOED STREET, OFFLOAD ONLY, TURN RIGHT INTO JERUSALEM STREET, PROCEED AND ENTER JERUSALEM TAXI RANK, OFFLOAD AND LOAD ALL THE WAY.

RETURN ROUTE:

FROM JERUSALEM TAXI RANK, LOAD, TURN RIGHT INTO BOOM STREET, PROCEED TO DR SALVAGE, PROCEED TO SOUTPAN ROAD, PROCEED AND TURN LEFT INTO SOUTPAN, PROCEED TO STORMVOEL, PROCEED TO MASAKHANE ROAD, PROCEED AND TURN RIGHT INTO ZASM STREET, TURN RIGHT INTO MASAKHANE STREET, PROCEED AND ENTER DENNEBOOM TAXI RANK, OFFLOAD AND LOAD ALL THE WAY

7.2.1.6. NELLMAPIUS TAXI RANK (Origin), MARABASTAD\JERUSELEM TAXI RANK (Destination) -GPTSHMATA1904(1000PO1001IF00052069)FROM NELLMAPIUS TOWNSHIP MAIN TAXI RANK, LOAD, PROCEED TO ALWYN STREET, TURN RIGHT INTO OLD PRETORIA STREET,TURN RIGHT INTO HANS STRYDOM, TURN RIGHT INTO N4 WEST,PROCEED TO PRETORIUS STREET, PROCEED AND TURN RIGHT INTO BOSMAN STREET,PROCEED TURN LEFT INTO BLOEDSTREET, PROCEED TURN RIGHT INTO JERUSALEM STREET, PROCEED AND ENTER JERUSALEM TAXI RANK, OFFLOAD AND LOAD.

RETURN ROUTE:

FROM JERUSALEM TAXI RANK, LOAD, PROCEED TO BOOM STREET, PROCEED AND TURN RIGHTY INTO ANDRIES STREET, PROCEED AND TUR NLEFT INTO SCHOEMAN STREET, PROCEED TO N2 EAST, PROCEED, TURN HANS STRYDOM STREET, PROCEED AND TURN LEFT INTO OLD PRETORIA ROAD, PROCEED AND TURN ALWYN STREET, PROCEED AND ENTER NELLMAPIUS TOWN, OFFLAOD AND LOAD ALL THE WAY.

7.2.1.7. DENNEBOOM/MAMELODI EAST TAXI RANK (Origin), MARABASTAD VIA GEZINA/SOUTPAN/CHAMBELIN (Destination) - GPTSHMATA1903A4(1001MY1001IF00052052)FROM MAMELODI EAST TAXI RANK, LOAD, TURN LEFT INTO TSAMAYA ROAD, TURN RIGHT INTO CROSS ROAD, PROCEED INTO LEDWABA STREET, PROCEED INTO SIBANDA STREET, TURN RIGHT INTO TSAMAYA ROAD, PASS DENNEBOOM TAXI RANK, PROCEED STORMVEOL ROAD, TURN LEFT INTO SOUTPAN ROAD, PROCEED TO DR SALVAGE ROAD, PROCEED STRAIGHT INTO BLOED STREET, OFFLOAD AND LOAD, PROCEED AND TURN RIGHT INTO JERUSALEM STREET, PROCEED AND ENTER MARABASTAD MAIN TAXI RANK, OFFLOAD AND LOAD.

RETURN USING SAME ROUTE

7.2.1.8. NELLMAPIUS MAIN TAXI RANK (Origin), PRINSLOO TEMPORARY ALLOCATED TAXI RANK (Destination) -GPTSHMATA1905(1000PN1000LT00052070)FROM NELLMAPIUS MAIN TAXI RANK, LOAD, PROCEED TO ALWYN STREET, TURN RIGHT INTO OLD PRETORIA ROAD, PROCEED TO CHURCH STREET, PROCEED AND TUR NLEFT IJNTO PRINSLOO STREET, TURN RIGHT INTO PRETORIA STREET, PROCEED AND TURN RIGHT INTO VANDERWALT STREET, PROCEED TO BLOED TAXI RANK, OFFLOAD, PROCEED AND TURN RIGHT INTO BOOM STREET, PROCEED INTO PRINSLOO STREET, AND ENTER PRINSLOO STREET TEMPORARY RANK, OFFLOAD AND LOAD ALL THE WAY.

RETURN ROUTE:

FROM PRINSLOO STREET TEMPORARY TAXI RANK, LOAD, PROCEED AND TURN LEFT INTO CHURCH STREET, PROCEED TO OLD PRETORIA ROAD, PROCEED AND TURN LEFT INTO ALWYN STREET, AND ENTER NELLMAPIUS TAXI RANK, OFFLOAD AND LOAD ALL THE WAY.

7.2.1.9. NELLMAPIUS MAIN TAXI RANK (Origin), BOSMAN STATION TAXI RANK (Destination) -GPTSHMATA1906(1000PN10012J00052071)FROM NELLMAPIUS TAXI RANK, LOAD, PROCEED TO ALWYN STREET, TURN LEFT INTO LESEDI STREET, PROCEED TO OLD PRETORIA ROAD, TURN LEFT INTO SIMON VERMOTEN, PROCEED AND TURN RIGHT INTO N4, PROCEED TO PRETORIUS STREET, TURN LEFT INTO PAUL KRUGER STREET,TURN RIGHT INTO SCHIDING STREET,PROCEED TO BOSMAN STATION, OFFLOAD,

RETURN BY TURNING RIGHT INTO JACOB MAREE STREET, TURN RIGHT INTO SCHOEMAN STREET, BACK INTO N4 EAST, PROCEED TURN LEFT INTO SIMON VERMOTEN, PROCEED AND TURN RIGHT INTO OLD PRETORIA ROAD, PROCEED AND ENTER NELLMAPIUS TAXI RANK, OFFLOAD AND LOAD ALL THE WAY.

7.2.1.1 DENNEBOOM STATION MAIN TAXI RANK (Origin), BUFFERZONE/IKAGENG/PHOMOLONG/MAMELODI EXTENSION 6 TEMPORARY ALLOCATED TAXI RANK (Destination) -GPTSHMATA1908(1001MY1000GX00052074)FROM DENNEBOOM STATION MAIN TAXI RANK, LOAD, TURN RIGHT INTO TSAMAYA ROAD PROCEED INTO SERAPENG STREET, PASS MAMELODI DAY HOSPITAL PROCEED ,TURN LEFT INTO MOTIMALENYORA STREET, DROP OFF AND LOAD,PROCEED AND TURN RIGHT INTO POLOMETSI STREET, DROP OFF AND LOAD,TURN RIGHT INTO MOLOKOLOKO STREET DROP OFF AND LOAD ,PROCEED TURN RIGHT INTO HINTER LAND DRIVE,PROCEED AND PASS HANS STRYDOM ROAD, DROP OFF AND LOAD,PROCEED AND CHANGE INTO MOHWELERENG STREET PROCEED UP TO HANS STRYDOM ROAD DROP OFF AND LOAD.

RETURN BACK USING THE SAME ROUTES LOAD.

7.2.1.1 NELLMAPIUS MAIN TAXI RANK (Origin), PRETORIA BLOED STREET MAIN TAXI RANK (Destination) -GPTSHMATA1907(1000PN1001OL00052072)FROM NELLMIPIUS TAXI RANK, LOAD, PROCEED INTO ALWYN STREET, TURN RIGHT INTO OLD PRETORIA ROAD, PROCEED AND TURN LEFT INTO WATERMEYER ROAD, PROCEED AND TURN RIGHT INTO N4 WEST, PROCEED TO PRETORIA STREET, PROCEED AND TURN RIGHT INTO BEATRICE STREET, PROCEEDAND TURN LEFT INTO DR SALVAGE ROAD, PROCEED TO BLOED STREET, OFFLOAD AND LOAD ALL THE WAY.

RETURN ROUTE:

FROM BLOED STREET, LOAD, TURN RIGHT INTO BOOM STREET, PROCEED AND TURN RIGHT INTO PRINSLOO STREET, PROCEED AND TURN RIGHT INOT PRINSLOO STREET, PROCEED AND TURN LEFT INTO WATERMEYER ROAD, PROCEED AND TURN RIGHT INTO PRETORIA ROAD, PROCEED AND TURN LEFT INTO ALWYN STREET, PROCEED AND ENTER NELLMAPIUS TAXI RANK, OFFLOAD AND LOAD ALL THE WAY.

7.2.1.1 NELLMAPIUS MAIN TAXI RANK (Origin), PRETORIA BLOED STREET MAIN TAXI RANK (Destination) -GPTSHMATA1907A1(1000PN10010L00052073)FROM NELLMIPIUS TAXI RANK, LOAD, PROCEED ALWYN STREET, TURN RIGHT INTO OLD PRETORIA ROAD, PROCEED TRURN RIGHT INTO SILVERTON OAKLAND ROAD, PROCEED TO STORMVOEL ROAD, PROCEED TO MICHAEL BRINK ROAD, PROCEED AND TURN LEFT INTO H.F. VERWOED DRIVE, PROCEED AND TURN RIGHT INTO DOCTOR SAVAGE ROAD, PROCEDD TO BLOED STREET RANK OFFLOAD AND LOAD ALL THE WAY.

RETURN ROUTE:

FROM BLOED STREET TAXI RANK, TURN RIGHT INTO BOOM STREET, PROCEED TO DR SALVAGE ROAD, TURN LEFT INOT VOORTREKKER ROAD, PROCEED TURN RIGHT INTO FREDERIKA STREET, PROCEED AND TURN RIGHT INTO FRATES DRIVE, TURN LEFT INTO MICHAEL BRINK STREET, PROCEED TO STORMVOEL ROAD,

PROCEED AND TURN RIGHT INTO SILVERTON AUCKLAND ROAD, PROCEED AND TURN RIGHT INTO PRETORIA ROAD, PROCEED AND TURN LEFT INTO ALWYN ROAD, PROCEED AND ENTER NELLMAPIUS TAXI RANK, OFFLOAD AND LOAD ALL THE WAY.

7.2.1.1 DENNEBOOM STATION MAIN TAXI RANK (Origin), SHELL GARAGE\PHOMOLONG\EXT 6 TEMPORARY ALLOCATED TAXI RANK (Destination) - GPTSHMATA1909(1001MY1000GX00052075)FROM DENNEBOOM STATION MAIN TAXI RANK, LOAD, TURN RIGHT INTO TSAMAYA ROAD PROCEED AND TURN RIGHT INTO HINTER LAND DRIVE PROCEED AND PASS HANS STRYDOM ROAD, DROP OFF AND LOAD,PROCEED AND CHANGE INTO MOHWELERENG STREET PROCEED UP TO HANS STRYDOM ROAD DROP OFF AND LOAD.

RETURN1:

FROM MAHWELERENG TURN LEFT INTO HANS STRYDOM ROAD, PROCEED TURN RIGHT INTO HINTER LAND DRIVE, PROCEED TURN LEFT INTO TSAMAYA ROAD PROCEED TURN LEFT INTO DENNEBOOM MAIN TAXI RANK, DROP OFF AND LOAD.

- 7.2.1.1 DENNEBOOM STATION MAIN TAXI RANK (Origin), LION BRIDGE\MOTIMALENYORA\EXT 4 TEMPORARY ALLOCATED TAXI RANK (Destination) - GPTSHMATA1910(1001MY1001MY00052076)FROM DENNEBOOM STATION MAIN TAXI RANK .TURN RIGHT INTO TSAMAYA ROAD PROCEED AND TURN RIGHT INTO PHIRI STREET PROCEED TURN LEFT INTO HINTER LAND DRIVE PROCEED AND TURN LEFT INTO BROADWAY DRIVE ,PROCEED AND JOIN PHATUDI STREET,PROCEED TURN LEFT INTO TSAMAYA ROAD ,PROCEED NAD TURN LEFT INTO THE DENNEBOOM MAIN TAXI RANK.DROP OFF AND LOAD.
- 7.2.1.1 DENNEBOOM STATION MAIN TAXI RANK (Origin), PHASE 5\RDP\LUSAKA\EXT11\EXT 5 TEMPORARY ALLOACTED TAXI RANK (Destination) - GPTSHMATA1911(1001MY1205RN00052079)FROM DENNEBOOM STATION MAIN TAXI RANK .TURN RIGHT INTO TSAMAYA ROAD PROCEED AND TURN RIGHT INTO SHILOBANE STREET DROP OFF AND LOAD,PROCEED TURN LEFT INTO HANS STRYDOM ROAD,PROCEED AND TURN RIGHT INTO HECTOR PIETERSON DRIVE DROP OFF AND LOAD.

RETURN BACK USING THE SAME ROUTES.

- 7.2.1.1 DENNEBOOM STATION MAIN TAXI RANK (Origin), MAHUBE\EXT10\EXT17 TEMPORARY ALLOCATED TAXI RANK (Destination) GPTSHMATA1912(1001MY1000NP00052081)FROM DENNEBOOM STATION MAIN TAXI RANK .TURN RIGHT INTO TSAMAYA ROAD PROCEED AND TURN RIGHT INTO MALULEKE STREET, JOIN HANS STRYDOM,TURN LEFT IN TSAMAYA ROAD PROCEED AND TURN LEFT INTO DENNEBOOM STATION MAIN TAXI RANK.
- 7.2.1.1 DENNEBOOM STATION MAIN TAXI RANK (Origin), SANDS\KUBONE TEMPORARY ALLOCATED TAXI RANK (Destination) - GPTSHMATA1914(1001MY138AP600052094)FROM DENNEBOOM STATION MAIN TAXI RANK .TURN LEFT INTO TSAMAYA ROAD ,TURN RIGHT INTO MAKHUBELA STREET,DROP OFF AND LOAD ,JOIN KUBONE STREET,PROCEED INTO H.M PITJE STREET,TURN LEFT INTO TSOMO STREET DROP OFF AND LOAD,PROCEED TO BALEBOGENG CENTRE,DROP OFF AND LOAD.

RETURN BACK USING THE SAME ROUTES.

7.2.1.1 DENNEBOOM STATION MAIN TAXI RANK (Origin), NEW ROAD\B3 TEMPORARY ALLOCATED TAXI RANK (Destination) - GPTSHMATA1915(1001MY13743Y00052095)FROM DENNEBOOM STATION MAIN TAXI RANK LOAD, TURN LEFT INTO TSAMAYA ROAD ,TURN RIGHT INTO MAKHUBELA STREET, DROP OFF AND LOAD,TURN LEFT INTO SHABANGU STREET, DROP OFF AND LOAD, TURN RIGHT INTO SIBANDA STREET, DROP OFF AND LOAD, PROCEED AND TURN RIGHT INTO MASEHLE STREET, DROP OFF AND LOAD, TURN RIGHT INTO KUBONE STREET, DROP OFF AND LOAD,

RETURN

FROM KUBONE STREET, PROCEED INTO MAKHUBELA STREET, DROP OFF AND LOAD, PROCEED AND TURN LEFT INTO TSAMAYA ROAD, DROP OFF AND LOAD, TURN RIGHT INTO DENNEBOOM STATION MAIN TAXI RANK.DROP OFF AND LOAD.

7.2.1.1 DENNEBOOM STATION MAIN TAXI RANK (Origin), SANDS\MASEKO TEMPORARY ALLOCATED TAXI RANK (Destination) - GPTSHMATA1913(1001MY138EEQ00052086)FROM DENNEBOOM STATION MAIN TAXI RANK .TURN RIGHT INTO TSAMAYA ROAD PROCEED AND TURN LEFT INTO DR REBEIRO DRIVE, TURN RIGHT INTO SHABANGU STREET, AND PROCEED PASS MASEKO SHOPPING CENTRE, PROCEED AND JOIN TSOMO STREET, TURN LEFT INTO SIBANDA STREET, DROP OFF AND LOAD PROCEED TO WATERKLOOF STREET.THEN JOIN TSAMAYA ROAD, DROP OFF AND LOAD, THE PROCEED TO DENNEBOOM STATION MAIN 323 TAXI RANK,

RETURN BACK USING THE SAME ROUTES.

7.2.1.2 DENNEBOOM STATION MAIN TAXI RANK (Origin), PRETORIA BLOED STREET MAIN TAXI RANK (Destination) -GPTSHMATA1901(1001MY1001OL00052037)FROM DENNEBOOM/MAMELODI EAST TAXI RANK, LOAD, TURN LEFT INTO TSAMAYA ROAD,PROCEED TO WATLOO ROAD, TURN RIGHT INTO OLD PRETORIA ROAD, PROCEED INTO CHURCH STREET, PROCEED AND TURN LEFT INTO PRINSLOO STREET,TURN RIGHT INTO PRETORIUS STREET, TURN RIGHT INTO VANDER WALT STREET, PROCEED AND TURN RIGHT INTO BLOED STREET TAXI RANK, OFFLOAD AND LOAD. OFFLOAD AND LOAD ALL THE WAY.

RETURN ROUTE:

FROM BLOED STREET MAIN TAXI RANK, LOAD, TURN RIGHT INTO PRINSLOO STREET, PROCEED AND TURN LEFT INTO VERMELEUN STREET, PROCEED INTO CHURCH STREET, PROCEED TO OLD PRETORIA ROAD, PROCEED AND TURN LEFT INTO WATLOO ROAD, TURN INTO ZASM STREET, TURN INTO MASAKHANE ROAD, PROCEED AND ENTER DENNEBOOM/ MAMELODI EAST TAXI RANK, OFFLOAD AND LOAD ALL THE WAY.

7.2.1.2 DENNEBOOM\MAMELODI MAIN TAXI RANK (Origin), PRETORIA CBD (Destination) -GPTSHMATA1901A1(1001MY1001OL00052038)ALTERNATIVE 1. FROM DENNEBOOM STATION MAIN TAXI RANK, PROCEED AND JOIN PRETORIUS STREET, COLBAYN, PROCEED AND TURN LEFT INTO HEMILTON ROAD, TURN RIGHT IN EASLYN STREET, PROCEED TO SUNNYSIDE, JOIN SKINNER STREET, TURN RIGHT VAN DER WALT STRET, PROCEED INTO BLOED STREET, PROCEED TO BLOED STREET MAIN TAXI RANK, OFFLOAD ONLY,

RETURN ROUTE:

FROM BLOED STREET MAIN TAXI RANK, TURN RIGHT INTO BOOM STREET, TURN RIGHT INTO PRINSLOO STREET, LOAD, PROCEED AND TURN LEFT INTO SCHOEMAN STREET, PROCEED STRAIGHT INTO N4 EAST, TURN LEFT INTO WATERMEYER STREET, PROCEED STRAIGHT INTO WATLOO ROAD, PROCEED AND TURN LEFT INTO ZASM STREET, PROCEED AND TURN RIGHT INTO MASAKHANE STREET, PROCEED AND ENTER DENNEBOOM STATION MAIN TAXI RANK. OFFLOAD AND LOAD.

7.2.1.2 DENNEBOOM STATION MAIN TAXI RANK (Origin), NELLMAPIUS\EXT1,2,3,4 (Destination) -GPTSHMATA1916(1001MY1001PO00052312)FROM DENNEBOOM STATION MAIN TAXI RANK .TURN LEFT INTO MASAKHANE ROAD,JOIN SIMON VERMOOTEN ROAD,DROP OFF AND LOAD,TURN LEFT INTO PRETORIA ROAD,TURN LEFT INTO LOV DRIVE AVENUE INTO NELLMAPIUS. DROP OFF AND LOAD.

RETURN BACK THE SAME ROUTES.

7.2.1.2 DENNEBOOM/MAMELODI EAST TAXI RANK (Origin), WATERKLOOF VIA LYNWOOD ROAD (BROOKLYN SHOPPING CENTRE) (Destination) - GPTSHMATA1918(1001MY1205O400052098)FROM DENNEBOOM/MAMELODI EAST TAXI RANK LOAD, PROCEED INTO MASAKHANE ROAD, PROCEED AND JOIN WATLOO ROAD, PROCEED AND JOIN WATER MEYER ROAD DROP OFF AND LOAD, PROCEED AND JOIN UNTER MEYER ROAD DROP OFF AND LOAD, PROCEED AND JOIN UNTER MEYER ROAD DROP OFF AND LOAD, PROCEED AND JOIN LYNBURG STREET DROP OFF AND LOAD, PROCEED AND TURN LEFT INTO GLENWOOD ROAD DROP OFF AND LOAD, TURN RIGHT INTO LYNWOOD ROAD DROP OFF AND LOAD, PROCEED STRAIGHT AND TURN LEFT INTO DUNCAN ROAD DROP OFF AND LOAD, TURN LEFT INTO CROWN STREET DROP OFF AND LOAD, PROCEED AND TURN RIGHT INTO BROOKLYN SHOPPING CENTRE DROP OFF AND LOAD.

RETURN BACK THE SAME ROUTE, DROP OFF AND LOAD.

7.2.1.2 DENNEBOOM/MAMELODI EAST TAXI RANK (Origin), WATERKLOOF VIA HYPERAMA (INFORMALTAXI RANK) (Destination) - GPTSHMATA1917(1001MY1205O400052097)FROM DENNEBOOM/MAMELODI EAST TAXI RANK LOAD, PROCEED INTO MASAKHANE ROAD, DROP OFF AND LOAD PROCEED AND JOIN WATLOO ROAD, DROP OFF AND LOAD, PROCEED AND JOIN WATER MEYER STREET, DROP OFF AND LOAD, TURN LEFT INTO GLENWOOD ROAD, DROP OFF AND LOAD PROCEED AND TURN RIGHT INTO INGERSOL ROAD DROP OFF AND LOAD, PROCEED AND JOIN LOIS AVENUE DROP OFF AND LOAD, PROCEED STRAIGHT AND TURN RIGHT INTO HYPERAMA SHOPPING CENTRE DROP OFF AND LOAD.

RETURN BACK THE SAME ROUTE TO DENNEBOOM/ MAMELODI EAST TAXI RANK DROP OFF AND LOAD.

7.2.1.2 DENNEBOOM/MAMELODI EAST TAXI RANK (Origin), SILVERLAKE TEMORARY ALLOCATED TAXI RANK (Destination) - GPTSHMATA1920(1001MY1000MM00052112)FROM DENNEBOOM/MAMELODI EAST TAXI RANK LOAD, PROCEED AND JOIN MASAKHANE ROAD, PROCEED AND JOIN SIMON VER MOOTEN ROAD DROP OFF AND LOAD, PROCEED AND TURN LEFT INTO LYNWOOD ROAD DROP OFF AND LOAD, PROCEED AND PASS HANSDRIJDOM ROAD, PROCEED STRAIGHT INTO SILVERLAKE TEMPORARY ALLOCATED TAXI RANK DROP OFF AND LOAD.

RETURN

FROM SILVERLAKE TEMPORARY ALLOCATED TAXI RANK LOAD, PROCEED AND JOIN LYNWOOD ROAD, PROCEED STRAIGHT AND TURN RIGHT INTO SIMON VER MOOTEN ROAD DROP OFF AND LOAD, PROCEED AND JOIN ZASAM STREET DROP OFF AND LOAD, PROCEED AND TURN RIGHT INTO MASAKHANE ROAD, PROCEED INTO DENNEBOOM/MAMELODI EAST TAXI RANK.

7.2.1.2 DENNEBOOM/MAMELODI EAST TAXI RANK (Origin), ERASMUS KLOOF TAXI RANK (Destination) -GPTSHMATA1919(1001MY10011Q00052099)FROM DENNEBOOM/MAMELODI EAST TAXI RANK LOAD, PROCEED INTO MASAKHANE ROAD, TURN LEFT INTO SIMON VER MOOTEN ROAD DROP OFF AND LOAD, PROCEED STRAIGHT AND TURN LEFT INTO LYNWOOD ROAD DROP OFF AND LOAD, TURN RIGHT INTO HANS STRYDOM ROAD DROP OFF AND LOAD, PROCEED AND TURN LEFT INTO DELFY STREET DROP OFF AND LOAD, PROCEED AND TURN RIGHT INTO RUBEN STEIN ROAD DROP OFF AND LOAD, PROCEED STRAIGHT INTO ERASMUS KLOOF TAXI RANK DROP OFF AND LOAD.

RETURN BACK THE SAME ROUTE, AND DROPPING OFF AND LOAD.

7.2.1.2 DENNEBOOM/MAMELODI EAST TAXI RANK (Origin), CONSTANTIA PARK TEMPORARY ALLOCATED TAXI RANK (Destination) - GPTSHMATA1921(1001MY1205OE00052114)FROM DENNEBOOM/MAMELODI EAST TAXI RANK LOAD, PROCEED AND JOIN MASAKHANE ROAD, PROCEED AND JOIN SIMON VER MOOTEN ROAD DROP OFF AND LOAD, PROCEED AND TURN RIGHT INTO LYNWOOD ROAD DROP OFF AND LOAD, PROCEED AND TURN LEFT INTO GENERAL LOUIS BOTHA AVENUE DROP OFF AND LOAD, PROCEED STRAIGHT AND TURN LEFT INTO ATTER BURY ROAD DROP OFF AND LOAD, PROCEED TURN RIGHT INTO WINDSOR DRIVE DROP OFF AND LOAD, PROCEED AND TURN RIGHT INTO JAQUELINE STREET DROP OFF AND LOAD, PROCEED TURN LEFT INTO SERENE STREET DROP OFF AND LOAD, PROCEED AND TURN LEFT INTO SERENE STREET DROP OFF AND LOAD, PROCEED AND TURN LEFT INTO SERENE STREET DROP OFF AND LOAD, PROCEED AND TURN LEFT INTO SILE SMUTS STREET DROP OFF AND LOAD, PROCEED AND TURN LEFT INTO DUVERNOY STREET DROP OFF AND LOAD, PROCEED STRAIGHT INTO CONSTANTIA PARK TEMPORARY ALLOCATED TAXI RANK DROP OFF AND LOAD.

RETURN BACK THE SAME ROUTE, DROP OFF AND LOAD.

7.2.1.2 DENNEBOOM/MAMELODI EAST TAXI RANK (Origin), SILVERLAKE TEMORARY ALLOCATED TAXI RANK (Destination) - GPTSHMATA1920A1(1001MY1000MM00052113)FROM DENNEBOOM/MAMELODI EAST TAXI RANK LOAD, PROCEED INTO MASAKHANE ROAD, PROCEED AND JOIN SIMON VER MOOTEN ROAD DROP OFF AND LOAD, PROCEED AND TURN LEFT INTO OLD PRETORIA ROAD DROP OFF AND LOAD, PROCEED AND TURN RIGHT INTO LIBERTAS ROAD DROP OFF AND LOAD, PROCEED AND TURN LEFT INTO STELLENBERG ROAD DROP OFF AND LOAD, PROCEED AND PASS HANSDRIJDOM ROAD, PROCEED INTO TRADE CENTRE DROP OFF AND LOAD.

RETURN BACK THE SAME ROUTE, DROP OFF AND LOAD.

7.2.1.2 DENNEBOOM/MAMELODI EAST TAXI RANK (Origin), ELARDUSPARK VIA MORELETA PARK TEMPORARY ALLOCATED TAXI RANK (Destination) - GPTSHMATA1922(1001MY1205MT00052115)FROM DENNEBOOM/MAMELODI EAST TAXI RANK LOAD, PROCEED AND JOIN MASAKHANE ROAD, PROCEED AND JOIN WATLOO ROAD, PROCEED AND JOIN WATER MEYER STREET DROP OFF AND LOAD, PROCEED AND TURN RIGHT INTO CUSSONIA STREET DROP OFF AND LOAD, PROCEED AND TURN LEFT INTO MEIRING NAUDE STREET DROP OFF AND LOAD, PROCEED AND CROSS LYNWOOD ROAD, PROCEED STRAIGHT INTO N1 SOUTH, PROCEED STRIAGHT AND TURN LEFT INTO DELMAS OFF RAMP, TURN RIGHT INTO ELARDUS PARK SHOPPING CENTRE DROP OFF AND LOAD.

RETURN BACK THE SAME ROUTE, DROP OFF AND LOAD.

7.2.1.3 DENNEBOOM/MAMELODI EAST TAXI RANK (Origin), WOODLOANDS/MORELETA EAST TEMPORARY ALLOCATED TAXI RANK (Destination) - GPTSHMATA1923(1001MY1205MW00052116)FROM DENNEBOOM/MAMELODI EAST TAXI RANK LOAD, PROCEED AND JOIN MASAKHANE ROAD, TURN LEFT INTO SIMON VER MOOTEN ROAD DROP OFF AND LOAD, PROCEED AND TURN LEFT INTO OLD PRETORIA ROAD DROP OFF AND LOAD, PROCEED TURN RIGHT INTO LIBERTAS ROAD DROP OFF AND LOAD, PROCEED TURN LEFT INTO STELLENBERG AVENUE DROP OFF AND LOAD, PROCEED AND TURN RIGHT INTO HANS STRYDOM ROAD DROP OFF AND LOAD, PROCEED AND TURN LEFT INTO OLYMPUS DRIVE DROP OFF AND LOAD, PROCEED AND JOIN DEVILLE BOIS MARVIL DRIVE DROP OFF AND LOAD, PROCEED AND PROSED AND PROSED BOULEVARD AND GOLF COURT DROP OFF AND LOAD, PROCEED STRAIGHT UPTO OLIVEWOOD CENTRE DROP OFF AND LOAD, PROCEED STRAIGHT UPTO ELARDUS PARK SHOPPING CENTRE DROP OFF AND LOAD.

RETURN BACK THE SAME ROUTE, DROP OFF AND LOAD.

382 No. 40960

7.2.1.3 DENNEBOOM/MAMELODI EAST TAXI RANK (Origin), ONBEKEND/WELBEKEND TEMPORARY ALLOCATED TAXI RANK (Destination) - GPTSHMATA1924(1001MY1205UD00052118)FROM DENNEBOOM/MAMELODI EAST TAXI RANK LOAD, PROCEED AND JOIN MASAKHANE ROAD, PROCEED AND JOIN SIMON VER MOOTEN ROAD DROP OFF AND LOAD, PROCEED AND TURN LEFT INTO LYWOOD ROAD DROP OFF AND LOAD, PROCEED AND TURN RIGHT INTO HANS STRYDOM ROAD DROP OFF AND LOAD, PROCEED AND TURN LEFT INTO GARSFONTEIN ROAD DROP OFF AND LOAD, PROCEED AND PASS PRETORIA EAST HOSPITAL DROP OFF AND LOAD, PASS WOODLANDS BOULEVARD, MOOIKLOOF, RIETFONTIEN, GROOTFONTEIN, TIERPOORT, PROCEED AND TURN LEFT INTO R25 TO BRONKHORSPRUIT, PROCEED AND TURN LEFT INTO M6(LYNWOOD ROAD) DROP OFF AND LOAD.

RETURN BACK THE SAME ROUTE, DROP OFF AND LOAD.

7.2.1.3 DENNEBOOM/MAMELODI EAST TAXI RANK (Origin), BROOKLYN TAXI RANK (Destination) -GPTSHMATA1925(1001MY1000L300052119)FROM DENNEBOOM/MAMELODI EAST TAXI RANK LOAD, PROCEED AND JOIN MASAKHANE ROAD, PROCEED AND JOIN SIMON VER MOOTEN ROAD DROP OFF AND LOAD, PROCEED AND TURN RIGHT INTO N4, TO PRETORIA, PROCEED AND TURN LEFT INTO GORDON ROAD DROP OFF AND LOAD, PROCEED AND JOIN DUNCAN ROAD DROP OFF AND LOAD, PROCEED UPTO BROOKLYN SHOPPING CENTRE TAXI RANK DROP OFF AND LOAD.

RETURN ROUTE:

FROM BROOKLYN SHOPPING CENTRE TAXI RANK LOAD, PROCEED INTO DUNCAN STREET, PROCEED AND TURN RIGHT INTO LYNWOOD ROAD DROP OFF AND LOAD, PROCEED AND TURN LEFT INTO LYNBURN ROAD DROP OFF AND LOAD, PROCEED TURN RIGHT INTO WATER MEYER STREET DROP OFF AND LOAD, PROCEED AND JOIN WATLOO ROAD, TURN LEFT INTO ZASM ROAD, PROCEED STRAIGHT INTO DENNEBOOM/MAMELODI EAST TAXI RANK.

7.2.1.3 DENNEBOOM/MAMELODI EAST TAXI RANK (Origin), HAMMANSKRAAL/KOPANONG MAIN TAXI RANK (Destination) - GPTSHMATA1928(1001MY1001N100052122)FROM DENNEBOOM STATION MAIN TAXI RANK, LOAD, TURN LEFT INTO TSAMAYA ROAD, PROCEED STRAIGHT INTO STORMVOEL STREET, PROCEED AND TURN RIGHT INTO N1 NORTH, PROCEED TURN LEFT AT WALLMANSTHAL OFF RAMP, TURN RIGHT INTO R101 NORTH, PROCEED AND CROSS DOUGLAS ROAD, PROCEED AND TURN LEFT INTO HAMMANSKRAAL/KOPANONG MAIN TAXI RANK.

FROM HAMMANSKRAAL KOPANONG MAIN TAXI RANK, LOAD, TURN RIGHT INTO HERMAN STREET, TURN RIGHT INTO R101, TURN LEFT TOWARDS WALLMANSTHAL ROAD, PROCEED AND TURN RIGHT INTO N1 SOUTH, PROCEED AND TURN LEFT INTO STORMVOEL/MAMELODI OFF RAMP, PROCEED AND TURN LEFT STORMVOEL ROAD, PROCEED AND TURN RIGHT INTO MASAKHANE ROAD, TURN RIGHT INTO ZASM STREET, PROCEE INTO DENNEBOOM MAIN TAXI RANK. OFFLOAD AND LOAD

7.2.1.3 DENNEBOOM/MAMELODI EAST TAXI RANK (Origin), MIDRAND/ALEXANDRA/SANDTON CITY (Destination) -GPTSHMATA1927(1001MY1001KO10052121)FROM DENNEBOOM/MAMELODI EAST MAIN TAXI RANK, LOAD, PROCEED INTO MASAKHANE ROAD, PROCEED INTO WATLOO ROAD, PROCEED STRAIGHT INTO WATERMEYER ROAD, PROCEED AND TURN RIGHT INTO N4 WEST, PROCEED AND TURN LEFT N1 SOUTH, PROCEED AND PASS CENTURION, PROCEED TURN LEFT INTO OLD JOHANNESBURG ROAD, PROCEED AND TURN RIGHT INTO BRAKFONTEIN ROAD. PROCEED AND TURN LEFT INTO OLD JOHANNESBURG ROAD. PROCEED AND TURN RIGHT INTO R562 WEST, TURN LEFT INTO NOORDWYK LEYER ROAD, PLROCEED AND TURN LEFT INTO VODACOM BOULEVARD, OFFLOAD ONLY, TURN BACK INTO BOULEVARD ROAD, PROCEED AND TURN LEFT INTO NOORDWYK LEYER ROAD, PROCEED AND TURN LEFT INTO NEW ROAD AVENUE, PROCEED AND TURN RIGHT INTO OLD PRETORIA MAIN ROAD, PROCEED AND TURN LEFT INTO SUID STREET, PROCEED INTO MIDRAND TAXI RANK, OFFLOAD ONLY, TURN RIGHT INTO SUID STREET, TURN LEFT INTO OLD PRETORIA MAIN ROAD, PROCEED AND TURN RIGHT INTO ALLENDALE ROAD, TURN LEFT MI SOUTH, PROCEED AND OFFRAMP LEFT INTO WOODMEAD ROAD, PROCEED AND TURN LEFT INTO WOODMEAD DRIVE, PROCEED AND TURN RIGHT INTO PRETORIA MAIN ROAD, PROCEED AND TURN LEFT INTO WATT AVENUE, PROCEED AND TURN LEFT INTO THIRD AVENUE. PROCEED INTO ALEXANDER MAIN TAXI RANK. OFFLOAD ONLY, PROCEED AND TURN RIGHT INTO THIRD AVENUE, PROCEED AND TURN LEFT INTO OLD PRETORIA MAIN ROAD, PROCEED AND TURN RIGHT INTO M85 (ARTRIGHT DRIVE), PROCEED AND TURN LEFT INTO KATHERINE AVENUE, TURN RIGHT SANDTON CITY MAIN TAXI RANK, OFFLOAD AND LOAD.

RETURN BACK USING SAME ROUTE.

7.2.1.3 DENNEBOOM/MAMELODI EAST TAXI RANK (Origin), CENTURION TAXI RANK (Destination) -GPTSHMATA1926(1001MY1001KT00052120)FROM DENNEBOOM/MAMELODI EAST MAIN TAXI RANK, LOAD, PROCEED INTO MASAKHANE ROAD, PROCEED INTO WATLOO ROAD, PROCEED INTO WATERMEYER ROAD, PROCEED AND TURN RIGHT INTO N4 WEST, PROCEED ANDD TURN LEFT INTO N1 SOUTH, PROCEED AND OFFRAMP LEFT INTO JOHN VOSTER DRIVE, PROCEED AND TURN RIGHT INTO LENCHEN AVENUE, TURN LEFT INTO SOUTH STREET, TURN LEFT INTO CENTURION MAIN TAXI RANK, OFFLOAD AND LOAD.

RETURN TRIP.

FROM CENTURION MAIN TAXI RANK, LOAD, TURN RIGHT INTO SOUTH STREET, PROCEED AND TURN RIGHT INTO HEUEEL STREET, PROCEED AND TURN LEFT INTO JOHN VOSTER DRIVE, PROCEED AND TURN LEFT INTO N1 NORTH, PROCEED AND TURN LEFT INTO N4 EAST, PROCEED AND TURN LEFT INTO WATERMEYER ROAD, PROCEED AINTO WATLOO ROAD, TURN LEFT INTO ZASM STREET, PROCEED AND TURN RIGHT INTO MASAKHANE ROAD, PROCEED AND ENTER DENNEBOOM STATION MAIN TAXI RANK, OFFLOAD AND LOAD,

7.2.1.3 DENNEBOOM/MAMELODI EAST TAXI RANK (Origin), WONDERBOOM STATION/WONDERPARK/ROSSLYN (Destination) - GPTSHMATA1931(1001MY1000N800052124)FROM DENNEBOOM/MAMELODI EAST TAXI RANK LOAD, INTO TSAMAYA ROAD PROCEED AND JOIN STORMVOEL PROCEED TURN RIGHT INTO N1 TO PIETERSBURG PROCEED TURN LEFT INTO ZAMBESI DRIVE PROCEED PASS KOLONADE, SINOVILLE PROCEED AND TURN RIGHT INTO LAVENDER ROAD, TURN LEFT INTO ONDERSTEPOORT ROAD TURN LEFT INTO M1 TO PRETORIA PROCEED UPTO WONDERBOOM STATION DROP OFF AND LOAD, TURN RIGHT INTO RACHEL DE BEER STREET PROCEED PASS THERESA PARK DROP OFF, PROCEED ON RACHEL DE BEER, PROCEED AND JOIN BRITS ROAD, CROSS OVER (R80) MABOPANE HIGHWAY TURN RIGHT INTO HEINRICH AVENUE TURN RIGHT INTO WONDERPARK SHOPPING CENTRE DROP OFF AND LOAD, FROM WONDERPARK SHOPPING CENTRE TURN LEFT INTO HEINRICH AVENUE TURN LEFT INTO BRITS ROAD PROCEED AND TURN LEFT INTO R80 MABOPANE HIGHWAY PROCEED UNTIL AT ROSSLYN OFF RAMP TURN LEFT INTO BRITS ROAD PROCEED AND JOIN ROSSLYN ROAD INTO ROSSLYN SHOPPING CENTRE DROP OFF AND LOAD,

RETURN BACK SAME ROUTE TO WONDERBOOM STATION, TURN RIGHT INTO ONDERSTEPOORT ROAD PROCEED AND TURN RIGHT INTO LAVENDER ROAD PROCEED AND TURN LEFT INTO ZAMBESI ROAD PROCEED, PASS SINOVILLE, PASS KOLONADE PROCEED AND TURN RIGHT INTO N1 SOUTH PROCEED AND TURN LEFT INTO STORNVOEL / MAMELODI OFF RAMP PROCEED AND TURN LEFT STORMVOEL ROAD TURN RIGHT INTO MASAKHANE ROAD TURN RIGHT INTO ZASM STREET, TURN RIGHT INTO DENNEBOOM STATION DROP OFF.

7.2.1.3 DENNEBOOM/MAMELODI EAST TAXI RANK (Origin), WONDERBOOM STATION/WONDERPARK/ROSSLYN (Destination) - GPTSHMATA1931A1(1001MY1000N900052125)FROM DENNEBOOM/MAMELODI EAST TAXI RANK LOAD, INTO TSAMAYA ROAD PROCEED AND JOIN STORMVOEL PROCEED TURN RIGHT INTO N1 TO PIETERSBURG PROCEED TURN LEFT INTO ZAMBESI DRIVE PROCEED PASS KOLONADE, SINOVILLE PROCEED AND TURN RIGHT INTO LAVENDER ROAD, TURN LEFT INTO ONDERSTEPOORT, PROCEED AND PASS AKASIA, PROCEED AND JOIN BRITS ROAD PROCEED AND JOIN ROSSELYN ROAD, PROCEED STRAIGHT INTO ROSSLYN TAXI RANK DROP OFF AND LOAD.

RETURN BACK THE SAME ROUTE. DROP OFF AND LOAD.

7.2.1.3 DENNEBOOM STATION MAIN TAXI RANK (Origin), EKANGALA TEMPORARY ALLOCATED TAXI RANK (Destination) - GPTSHMATA1929(1001MY1201D410052123)FROM DENNEBOOM STATION LOAD, TURN RIGHT INTO TSAMAYA ROAD, PROCEED AND TURN LEFT INTO BAVIAAN ROAD,PROCEED AND RIGHT INTO CULLINAN ROAD, PROCEED AND PASS CULLINAN SHOPPING CENTRE, PROCEED AND TURN LEFT INTO BRONKORSPRUIT ROAD, PROCEED AND TURN RIGHT INTO EKANGALA TAXI RANK, OFFLOAD AND LOAD.

RETURN SAME ROUTE


7.2.1.3 DENNEBOOM/MAMELODI EAST TAXI RANK (Origin), TEMBISA OAKMOOR TAXI RANK (Destination) -GPTSHMATA1932(1001MY1001MK10052126)FROM DENNEBOOM/MAMELODI EAST TAXI RANK LOAD, PROCEED AND JOIN MASAKHANE ROAD, PROCEED AND JOIN WATLOO ROAD, PROCEED AND JOIN WATER MEYER ROAD, TURN RIGHT INTO N4 WEST, PROCEED AND TURN LEFT INTO N1 SOUTH, PROCEED TURN LEFT INTO JAN SMUTS OFF RAMP (R21) PROCEED AND TURN LEFT INTO OLIFANTSFONTEIN OFF RAMP, TURN RIGHT OLD KEMPTON PARK ROAD DROP OFF, PROCEED STRAIGHT AND TURN LEFT INTO OLD KEMPTON PARK DROP OFF ROAD, TURN RIGHT INTO TEMBISA SOUTH ROAD DROP OFF, PROCEED AND TURN LEFT INTO BRIAN MAZIBUKO STREET DROP OFF, PROCEED STRAIGHT INTO TEMBISA OAKMOOR TAXI RANK DROP OFF AND LOAD.

RETURN BACK THE SAME ROUTE.

7.2.1.4 DENNEBOOM/MAMELODI EAST TAXI RANK (Origin), TEMBISA OAKMOOR TAXI RANK (Destination) -GPTSHMATA1932A1(1001MY1001MK10052127)FROM DENNEBOOM/MAMELODI EAST TAXI RANK LOAD, PROCEED AND JOIN MASAKHANE ROAD, PROCEED AND JOIN WATLOO ROAD, PROCEED AND JOIN WATER MEYER ROAD, TURN RIGHT INTO N4 WEST, PROCEED AND TURN LEFT INTO N1 SOUTH, PROCEED TURN LEFT INTO BOTHA AVENUE, DROP OFF AT IRENE STATION, PROCEED AND JOIN IRENE ROAD, PROCEED STRAIGHT

CONTINUES ON PAGE 386 - PART 4

This gazette is also available free online at www.gpwonline.co.za



UNTIL AT OLIFANTS FONTEIN ROAD DROP OFF, PROCEED AND PASS TEMBISA HOSPITAL DROP OFF, PROCEED AND JOIN BRIAN MAZIBUKO STREET, PROCEED STRAIGHT INTO TEMBISA OAKMOOR TAXI RANK DROP OFF AND LOAD.

RETURN BACK THE SAME ROUTE.

1) AOGPGP0120902 2) GM MAHLANGU 6810085566087 5	3) 1648 MAMELODI GARDENS, MAMELODI EAST, PRETORIA, 0001 ELARDUS PARK TAXI ASSOCIATION
4) not available New OL 6)	5) 1 x 15 (Seating) Gazette Number: GPGTSHW816 (13 Dec 2016)
3)	

7.1.) Proposed List of Routes

7.1.1.) Minibus taxi-type service

7.1.1.1. DR SAVAGE MAIN TAXI RANK. (Origin), ELARDUS PARK 7 ELEVEN SHOPPING CENTER INFORMAL TAXI RANK. (Destination) - GPTSH(EPTA)1001(1001U41001U500054799)FROM DOCTOR SAVAGE MAIN TAXI RANK, LOAD, TURN RIGHT INTO PRINSLÓO STREET, PROCEED AND TÚRN LEFT INTO JACOB MAREE STREET, OFFLOAD AND LOAD, PROCEED INTO RISSIK STREET, OFFLOAD AND LOAD , PROCEED TO WALKER STREET, OFFLOAD AND LOAD , TURN RIGHT INTO QUEEN WELLEMINAH STREET, PROCEED STRAGHT AND TURN RIGHT INTO TITUS STREET, OFFLOAD AND LOAD, PROCEED AND TURN LEFT INTO GEORGE STORER STREET, OFFLOAD AND LOAD, PROCEED AND TURN RIGHT INTO QUEEN WILLEMINAH, OFFLOAD AND LOAD, PROCEED AND TURN LEFT RIGEL AVENUE, OFFLOAD AND LOAD , PROCEED AND TURN RIGHT INTO ERIDANUS STREET OFFLOAD AND LOAD , PROCEED AND TURN RIGHT INTO SKILPAD STREET, OFFLOAD AND LOAD , PROCEED AND TURN LEFT INTO ELEPHANT STREET , PROCEED AND TURN RIGHT INTO ORION STREET , PROCEED AND TURN RIGHT INTO MUSKETJAAT, OFFLOAD AND LOAD, PROCEED AND TURN LEFT INTO CLIFF AVENUE OFFLOAD AND LOAD , PROCEED AND TURN RIGHT KOEDOESNEK STREET , OFFLOAD AND LOAD , PROCEED AND TURN LEFT INTO HANS STRYDOM DRIVE , OFFLOAD AND LOAD , PROCEED AND TURN RIGHT INTO BOEING STREET, OFFLOAD AND LOAD, PROCEED AND TURN LEFT INTO ALLEN DALE STREET, OFFLOAD AND LOAD , PROCEED AND TURN LEFT INTO ALOETE STREET, OFFLOAD AND LOAD , PROCEED AND TURN LEFT VISCOT STREET, OFFLOAD AND LOAD, PROCEED AND TURN LEFT INTO PIERING STREET, OFFLOAD AND LOAD , PROCEED INTO DEVILLEBOSMAREE STREET , DROP OFF AND LOAD , PROCEED AND TURN RIGHT INTO 7 ELVEN SHOPPING CENTRE INFORMAL TAXI RANK IN ELARDUS PARK, OFFLOAD AND LOAD .

RETURN TO DR SAVAGE USING THE SAME ROUTE.

7.1.1.2. DR SAVAGE MAIN TAXI RANK. (Origin), ELARDUS PARK 7 ELEVEN SHOPPING CENTER INFORMAL TAXI RANK. (Destination) - GPTSH(EPTA)1001.A1(1001U41001U500054800)FROM DOCTOR SAVAGE MAIN TAXI RANK, LOAD, TURN RIGHT INTO PRINSLOO STREET, TURN LEFT INTO DOCTOR MANDELA DRIVE, TURN LEFT INTO R21, PROCEED AND TURN LEFT INTO HANS STRYDOM DRIVE, OFFLOAD AND LOAD, PROCEED STRAIGHT WITH HANS STRYDOM AND TURN LEFT INTO ELARDUS PARK INFORMAL TAXI RANK, OFFLOAD AND LOAD.

RETURN USING SAME ROUTE

7.1.1.3. DR SAVAGE MAIN TAXI RANK. (Origin), ERUSMASKLOOF BARNARD STREET INFORMAL TAXI RANK. (Destination) - GPTSH(EPTA)1002(1001U41001U600054801)FROM DR SAVAGE TAXI RANK, TURN RIGHT INTO PRINSLOO STREET, TURN LEFT INTO JACOB MARE, OFFLOAD AND LOAD, PROCEED INTO RISSIK STREET, PROCEED INTO WALKER STREET, OFFLOAD AND LOAD, PROCEED AND TURN RIGHT INTO QUEEN WELLEMINA ,PROCEED AND TURN RIGHT INTO TOTIUS STREET, OFFLOAD AND LOAD, PROCEED AND TURN LEFT INTO GEORGE STORRAR, OFFLOAD AND LOAD, PROCEED AND TURN RIGHT INTO QUEEN WILLEMIAH, OFFLOAD AND LOAD, PROCEED AND TURN LEFT INTO RIGEL AVENUE NORTH, OFFLOAD AND LOAD PROCEED AND TURN RIGHT INTO NOSOB STREET, PROCEED AND TURN RIGHT INTO LOUIS STREET OFF LOAD AND LOAD, PROCEED INTO REUBEN STEYN, PROCEED AND TURN RIGHT INTO PEDI STREET, OFFLOAD AND LOAD, PROCEED AND TURN RIGHT INTO KLIPBANK STREET, OFFLOAD AND LOAD, PROCEED AND TURN LEFT INTO BARNARD STREET, OFFLOAD AND LOAD.

RETURN ROUTE ERUSMASKLOOF TO DR SAVAGE. RETURN USING THE SAME ROUTE

7.1.1.4. DR SAVAGE MAIN TAXI RANK. (Origin), PIERRE VAN REYNEVELD INFORMAL TAXI RANK (Destination) -GPTSH(EPTA)1003(1001U41001U700054802)FROM DR SAVAGE TAXI RANK,LOAD, TURN RIGHT INTO PRINSLOO STREET, PROCEED AND TURN LEFT INTO JACOB MAREE STREET, OFFLOAD AND LOAD, PROCEED AND JOIN RISSIK STREET, OFFLOAD AND LOAD, PROCEED TO WALKER STREET, OFFLOAD AND LOAD, PROCEED

AND TURN RIGHT INTO QUEEN WILLEMINAH STREET, OFFLOAD AND LOAD, PROCEED AND TURN RIGHT INTO TITUS STREET, OFFLOAD AND LOAD, PROCEED AND TURN LEFT INTO GEORGE STORER ROAD, OFFLOAD AND LOAD, PROCEED AND TURN RIGHT INTO QUEEN WILLEMINAH, OFFLOAD AND LOAD, PROCEED AND TURN LEFT INTO RIGEL STREET, OFFLOAD AND LOAD, PROCEED AND TURN RIGHT INTO ERIDANUS, OFFLOAD AND LOAD, PROCEED AND TURN RIGHT INTO SKILPAD STREET, OFFLOAD AND LOAD, PROCEED TO CLIFF STREET, OFFLOAD AND LOAD, PROCEED AND TURN TO THE RIGHT INTO KIERRIE KLAPPER STREET, OFFLOAD AND LOAD, PROCEED INTO PIERIE VAN RYNEVELD ROAD, OFFLOAD AND LOAD, PROCEED TURN RIGHT INTO HERTZOG STREET, OFFLOAD AND LOAD, PROCEED AND TURN LEFT INTO DANIE PIENAAR STREET, OFFLOAD AND LOAD, PROCEED AND TURN LEFT INTO DANIE PIENAAR STREET, OFFLOAD AND LOAD, PROCEED AND TURN LEFT INTO DANIE PIENAAR STREET, OFFLOAD AND LOAD, PROCEED AND TURN LEFT INTO PIERRE VAN RYNEVELD TEMPORARY TAXI RANK, OFFLOAD AND LOAD.

RETURN BACK TO DR SAVAGE TAXI RANK USING THE SAME ROUTE

7.1.1.5. DR SAVAGE MAIN TAXI RANK. (Origin), PIERRE VAN REYNEVELD INFORMAL TAXI RANK (Destination) -GPTSH(EPTA)1003.A1(1001U41001U700054803)ALTERNATIVE ROUTE A1: FROM DR SAVAGE TAXI RANK ,LOAD, TURN RIGHT INTO PRINSLOO, PROCEED AND TURN LEFT INTO JACOB MAREE STREET , OFFLOAD AND LOAD , PROCEED AND JOIN RISSIK STREET , OFFLOAD AND LOAD , PROCEED TO WALKER STREET , OFFLOAD AND LOAD , PROCEED AND TURN RIGHT INTO QUEEN WILLEMINAH STREET, OFFLOAD AND LOAD , PROCEED AND TURN RIGHT INTO TITUS STREET , OFFLOAD AND LOAD , PROCEED AND TURN LEFT INTO GEORGE STORER ROAD , OFFLOAD AND LOAD , PROCEED AND TURN RIGHT INTO QUEEN WILLEMINAH STREET , OFFLOAD AND LOAD , PROCEED AND TURN LEFT INTO RIGEL STREET , OFFLOAD AND LOAD , PROCEEDAND TURN RIGHT INTO ERIDANUS STREET, OFFLOAD AND LOAD , PROCEED AND TURN RIGHT INTO SKILPAD STREET , OFFLOAD AND LOAD , PROCEED AND TURN LEFT INTO ELEPHANT STREET , OFFLOAD AND LOAD , PROCEED AND TURN RIGHT INTO ORION STREET , OFFLOAD AND LOAD , PROCEED AND TURN LOAD , PROCEED AND TURN RIGHT INTO ORION STREET , OFFLOAD AND LOAD , PROCEED AND TURN LEFT INTO MUSKEJAAT STREET , OFFLOAD AND LOAD , PROCEED AND TURN LEFT INTO CLIFF ROAD , OFFLOAD AND LOAD , PROCEED AND TURN RIGHT KIERRIE KLAPPER STREET , OFFLOAD AND LOAD , PROCEED INTO PIERRE VAN RYNEVELD ROAD TEMPORARY TAXI RANK , OFFLOAD AND LOAD .

RETURN BACK TO DR SAVAGE USING THE SAME ROUTE

7.1.1.6. DR SAVAGE MAIN TAXI RANK. (Origin), WATERKLOOF HEIGHTS CLUB STREET INFORMAL TAXI RANK (Destination) - GPTSH(EPTA)1004(1001U41001U800054804)FROM DR SAVAGE TAXI RANK LOAD, TURN RIGHT INTO PRINSLOO STREET , PROCEED TO JACOB MAREE , OFFLOAD AND LOAD , PROCEED AND JOIN RISSIK STREET , OFFLOAD AND LOAD , PROCEED INTO WALKER STREET , OFFLOAD AND LOAD , PROCEED AND TURN RIGHT INTO QUEEN WILLEMINAH STREET , OFFLOAD AND LOAD , PROCEED AND TURN RIGHT INTO TITUS STREET , OFFLOAD AND LOAD , PROCEED AND TURN LEFT INTO GEORGE STORER STREET, OFFLOAD AND LOAD , PROCEED AND TURN RIGHT INTO QUEEN WILLEMINAH STREET , OFFLOAD AND LOAD , PROCEED AND TURN LEFT INTO RIGEL STREET , OFFLOAD AND LOAD , PROCEED AND TURN LEFT INTO RIGHT INTO STREET , OFFLOAD AND LOAD , PROCEED INTO AURLES STREET , OFFLOAD AND LOAD , PROCEED AND TURN LEFT INTO RIGEL STREET , OFFLOAD AND LOAD , PROCEED AND TURN LEFT INTO ERIDINUS STREET , OFFLOAD AND LOAD , PROCEED INTO TAURUS STREET , OFFLOAD AND LOAD , PROCEED AND TURN RIGHT INTO FORBES STREET , OFFLOAD AND LOAD , PROCEED INTO CLUB STREET INFORMAL TAXI RANK , OFFLOAD AND LOAD .

RETURN ROUTE FROM CLUB STREET INFORMAL RANK TO DR SAVAGE TAXI RANK

RETURN USING THE SAME ROUTE

7.1.1.7. DR SAVAGE MAIN TAXI RANK. (Origin), Delmas NU (Delmas Rural) (Destination) -GPTSH(EPTA)1005(1001U48205RV10166817) DR SAVAGE MAIN TAXI RANK to MBALENHLE TAXI RANK (DELMAS) FROM DR. SAVAGE TAXI RANK TO PRINSLOO, STRAIGHT TO OR. TAMBO HIGH WAY, TURN LEFT TO HANSTRYDOM, TURN RIGHT INTO DELMAS ROAD OFFLOAD AND LOAD, PROCEED TO BAPSTONTEIN OFFLOAD AND LOAD, PROCEED STRAIGHT TO DELMAS OFFLOADD AND LOAD, PROCEED TO MBALENHLE AND RETURN BACK THE SAME ROUTE.

1) AOGPGP0120904 2) MADODA JOHANNES SIBANYONI	3) 7321 UNIT 01, TAAIMAN GOLF VIEW, TSHWANE,
0 6612095481087	0200 ERASMUS AKASIA TAXI ASSOCIATION
4) not available New OL	5) 1 x 15 (Seating)
6)	Gazette Number: GPGTSHW816 (13 Dec 2016)

7.1.) Proposed List of Routes

7.1.1.) Minibus taxi-type service

7.1.1.1. ERASMUS MAIN TAXI RANK (Origin), Central City(ok) (Central City(ok)) (Destination) -GPTSH(EATA)1106(1001QJ1000N000168192)FROM ERASMUS TAXI RANK TURN LEFT INTO M20, PROCEED AND TURN LEFT INTO M17, PROCEED STRAIGHT AND TURN LEFT INTO CENTRAL CITY TAXI RANK, ALTERNATIVELY PROCEED FROM M20 TO MANGOPE HIGH-WAY, PROCEED STRAIGHT AND TURN RIGHT AT IPELENG TRAFFIC

DEPARTMENT, TURN RIGHT INTO M17, TURN RIGHT INTO CENTRAL CITY TAXI RANK, RETURN BACK THE SAME ROUTE.

- 7.1.1.2. ERASMUS MAIN TAXI RANK (Origin), PRETORIA NORTH SHOPPING CENTRE MAIN TAXI RANK (Destination) -GPTSH(EATA)1108(1001QJ1001Q700168188)FROM ERASMUS TAXI RANK TURN LEFT INTO M20, TURN RIGHT INTO DOREEN AVENUE, TURN RIGHT INTO DAN DE WET NEL ROAD, PROCEED AND JOIN ORCHARDS STREET, TURN RIGHT INTO MISPEL AVENUE, PROCEED AND JOIN RAILWAY AVENUE THROUGH EXTENTION 21,22,23,42,43,46,47 AND 48 INTO LONGMORE STREET, TURN LEFT INTO HULTON STREET, TURN RIGHT INTO DOREEN ROAD, TURN LEFT INTO FIRST AVENUERIGHT INTO HEINRICK AVENUE, LEFT INTO R513, PROCEED TO RACHEL DE BEER THROUGH TO KAREN PARK, THERESA PARK TO FLORAUNA INTO PRETORIA NORTH, TURN LEFT INTO KOOS DE LA REY STREET AND LEFT INTO GERRIT MARITZ STREET, PROCEED INTO DAN DE WET NEL ROAD AND RIGHT INTO DOREEN AVENUE, PROCEED INTO M20 AND TURN LEFT INTO ERASMUS TAXI RANK
- 7.1.1.3. ERASMUS MAIN TAXI RANK (Origin), STEVE BIKO HOSPITAL TAXI RANK (Destination) -

GPTSH(EATA)1107(1001QJ10024B00168191)FROM ERASMUS TAXI RANK TURN LEFT INTO M20, PROCEED AND TURN LEFT INTO M17, PROCEED STRAIGHT AND TURN LEFT INTO GA-RANKUWA ROAD, PROCEED STRAIGHT AND TURN RIGHT INTO R566, PROCEED AND TURN LEFT INTO M17, TURN LEFT VAN DER HOFF STREET, TURN RIGHT INTO DF MALAN DRIVE, TURN LEFT INTO BOOM STREET, TURN LEFT INTO DR. SAVAGE DRIVE, TURN LEFT INTO VOORTREKKER ROAD, PROCEED INTO STEVE BIKO ACADEMIC HOSPITAL, RETURN BACK THE SAME ROUTE.

ALTERNATIVE1: FROM ERASMUS TAXI RANK TURN LEFT INTO M20, PROCEED AND TURN LEFT INTO R556, TURN RIGHT INTO PAUL KRUGER STREET, TURN LEFT INTO LOUIS TRICHARDT STREET, TURN RIGHT INTO VOORTREKKER STREET AND PROCEED STRAIGHT AND TURN RIGHT INTO STEVE BIKO ACADEMIC HOSPITAL. RETURN ROUTE: FROM STEVE BIKO LOAD, TURN LEFT INTO VOORTREKKER STREET, TURN LEFT INTO LOUIS TRICHARDT STREET, TURN RIGHT INTO PAUL KRUGER, TURN RIGHT INTO R566, TURN RIGHT INTO DOREEN AVENUE AND LEFT INTO M20, LEFT INTO ERASMUS TAXI RANK

7.1.1.4. ROSSLYN MAIN TAXI RANK (Origin), ERASMUS MAIN TAXI RANK (Destination) -GPTSHEATA1101(1001Q610011Q00052225)FROM ROSSLYN TAXI RANK, LOAD TURN LEFT INTO PIET PRETORIUS STREET, PROCEED AND TURN LEFT INTO M20, PROCEED AND CROSS M17, PROCEED AND TURN LEFT INTO ERUSMUS TAXI RANK. DROP OFF AND LOAD PICK UP AND DROP OFF ALONG THE ROUTE.

RETURN ROUTE:

FROM ERASMUS TAXI RANK, LOAD, TIRN RIGHT INTO M20, PROCEED AND CROSS M17, PROCEED AND TURN RIGHT INTO KITSHOF STREET, TURN LEFT INTO PIET RAUTEMBACH STREET, TURN LEFT INTO R566, TURN RIGHT INTO HAARDE MULLER STREET, TURN RIGHT INTO WILLIAM HOY STREET, TURN LEFT INTO HENDRIEK VAN DER BIJL STREET, TURN LEFT INTO HENDRIEK VAN ECK STREET, TURN RIGHT INTO HAARDE MULLER STREET, MAKE A U-TURN AT ROSSLYN STATION, BACK ONTO HAARDE MULLER STREET, TURN LEFT INTO HENDRIEK VAN ECK STREET, TURN RIGHT INTO HEARDE STREET, TURN RIGHT INTO HEARDE MULLER STREET, TURN STREET, PROCEED STRAIGHT AND TURN RIGHT INTO ERNEST OPPENHEIMER STREET, TURN RIGHT INTO R566, PROCEED AND TURN LEFT INTO M20, TURN RIGHT INTO FRED OTTO STREET, MAKE A U-TURN AT AKASIA STATION AND REJOIN FRED OTTO STREET, TURN LEFT INTO DEVAAL STREET, MAKE A U-TURN AT AKASIA STATION AND REJOIN FRED OTTO STREET, TURN LEFT INTO DEVAAL STREET, PROCEED UNTIL YOU ENTER ROSSLYN TAXI RANK. DROP OFF AND LOAD PICK UP AND DROP OFF ALONG THE ROUTE

7.1.1.5. ERASMUS MAIN TAXI RANK (Origin), ROSSLYN MAIN TAXI RANK (Destination) -

GPTSHEATA1103(10011Q1001Q600052226)FROM ERASMUS TAXÌ RANK, LOÁD, TURN RIGHT INTO M20, PROCEED AND CROSS M17, PROCEED AND TURN RIGHT INTO KITSHOF STREET, TURN LEFT INTO PIET RAUTEMBACH STREET, TURN LEFT INTO R566, TURN RIGHT INTO HAARDE MULLER STREET, TURN RIGHT INTO WILLIAM HOY STREET, TURN LEFT INTO HENDRIEK VAN DER BIJL STREET, TURN LEFT INTO HENDRIEK VAN ECK STREET, TURN RIGHT INTO HAARDE MULLER STREET, MAKE A U-TURN AT ROSSLYN STATION, BACK ONTO HAARDE MULLER STREET, TURN LEFT INTO HENDRIEK VAN ECK STREET, PROCEED STRAIGHT AND TURN RIGHT INTO ERNEST OPPENHEIMER STREET, TURN RIGHT INTO R566, PROCEED AND TURN LEFT INTO M20, TURN RIGHT INTO FRED OTTO STREET, MAKE A U-TURN AT AKASIA STATION AND REJOIN FRED OTTO STREET, TURN LEFT INTO DEVAAL STREET, PROCEED UNTIL YOU ENTER ROSSLYN TAXI RANK. DROP OFF AND LOAD

PICK UP AND DROP OFF ALONG THE ROUTE

RETURN ROUTE:

FROM ROSSLYN TAXI RANK, LOAD, TURN LEFT INTO PIET PRETORIUS STREET, PROCEED AND TURN LEFT INTO M20, PROCEED AND CROSS M17, PROCEED AND TURN LEFT INTO ERUSMUS MAIN TAXI RANK. PICK UP AND DROP OFF PICK UP AND DROP OFF ALONG THE ROUTE

7.1.1.6. ERASMUS MAIN TAXI RANK (Origin), PRETORIA MARABASTAD STATION MAIN TAXI RANK (Destination) -GPTSH(EATA)1102(1001QJ1001QC00168184)FROM ERASMUS MAIN TAXI RANK, LOAD, TURN RIGHT INTO M20,

TURN LEFT INTO SEKOKO ROAD, PROCEED AND TURN LEFT INTO M17, TURN LEFT INTO BLOCK TT, PROCEED THROUGH EXTENTIONS 2,3 & 4, TURN LEFT INTO M20. PROCEED STRAIGHT AND CROSS R566 INTERSECTION, PROCEED AND INTO DOREEN AVENUE, TURN LEFT INTO DAN DE WET NEL ROAD, TURN LEFT INTO GERT MARITZ STREET, PROCEED AND TURN RIGHT KOOS DE LA REY STREET, TURN LEFT INTO RACHEL DE BEER STREET, TURN RIGHT INTO PAUL KRUGER STREET, PROCEED AND TURN RIGHT INTO DF MALAN ROAD, TURN LEFT INOT BOOM STREET, TURN LEFT INTO POTGITER STREET, PROCEED AND ENTER PRETORIA MARABASTAD MAIN TAXI RANK.DROP OFF AND LOAD. PASSENGERS TO BE LOADED AND OFFLOADED ALONG THE ROUTE.

RETURN ROUTE:

FROM PRETORIA MARABASTAD MAIN TAXI RANK, LOAD, TURN LEFT INTO BOOM STREET, TURN LEFT INTO PAUL KRUGER STREET, PROCEED AND TURN LEFT INTO RACHEL DE BEER STREET, TURN LEFT INTO BRITS ROAD, TURN RIGHT INTO DOREEN AVENUE, PROCEED STRAIGHT INTO M20, PROCEED AND CROSS M35, PROCEED INTO EXTENTIONS 2 AND 4, PROCEED INTO BLOCK TT, TURN LEFT INTO M17, TURN RIGHT INTO M20, PROCEED AND TURN LEFT INTO ERASMUS MAIN TAXI RANK. DROP OFF AND LOAD PASSENGERS WILL BE PICKED UP ALONG THE ROUTE:

ALTERNATIVE A1

FROM ERASMUS MAIN TAXI RANK, LOAD, TURN RIGHT INTO M20, PROCEED TO ROSSLYN, TURN LEFT INTO R566, TURN RIGHT INTO PAUL KRUGER STREET, TURN LEFT INTO VERMOELEN STREET, TURN LEFT INTO BETRIX STREET, TURN LEFT INTO SOUTPANSBERG STREET, TURN LEFT INTO DOCTOR SAVAGE STREET, TURN RIGHT INTO BLOED STREET, PROCEED AND TURN RIGHT INTO POTGITER, PROCEED AND ENTER INTO PRETORIA MARABASTAD MAIN TAXI RANK. DROP OFF AND LOAD PASSENGERS WILL BE PICKED UP AND DROPPED OFF ALONG THE ROUTE.

RETURN ROUTE:

7.1.1.7. ERASMUS MAIN TAXI RANK (Origin), Brits Taxi Rank (Destination) -GPTSH(EATA)1105(1001QJ6000Z810169663)FROM ERASMUS TAXI RANK TURN LEFT INTO M20, PROCEED AND TURN RIGHT INTO M17, TURN RIGHT INTO R566, PROCEED AND TURN LEFT INTO BEHRENS AVENUE, PROCEED STRAIGHT AND TURN LEFT INTO BEHRENS TAXI RANK BRITS

ALTERNATIVE RETURN ROUTE:A1

FROM ERASMUS TAXI RANK TURN LEFT INTO M20, PROCEED STRAIGHT TO MANGOPE, HEBRON, KGABALATSANE, RABOKALA, OSKRAAL, CENTREVILLE TO LETLHABILE, TURN LEFT INTO LETLHABILE NEW ROAD, TURN RIGHT INTO R566, RIGHT INTO R511 AND LEFT INTO PIENAAR STREET, TURN LEFT INTO BEHRENS AVENUE TO BEHRENS TAXI RANK, RETURN BACK THE SAME ROUTE.

7.1.1.8. ERASMUS MAIN TAXI RANK (Origin), PRETORIA BLOED STREET MAIN TAXI RANK (Destination) -GPTSH(EATA)1104(1001QJ10010L00168185) FROM ERASMUS MAIN TAXI RANK, LOAD, TURN RIGHT INTO M20, PROCEED AND CROSS M17 INTERSECTION, TURN RIGHT INTO AYANDA SCHOOL ROAD, PROCEED INTO EXTENTIONS 8, 9 AND 10, PROCEED AND TURN RIGHT INTO M20, TURN LEFT INTO R566, TURN LEFT INTO R80, PROCEED AND TURN LEFT INTO R55, TURN LEFT INTO WILLEM STREET, TURN LEFT INTO CLEREMONT STREET, TURN LEFT INTO MOOT STREET, TURN RIGHT INTO DF MALAN ROAD, TURN LEFT INTO BOOM STREET, TURN RIGHT INTO SCHUBBAT STREET TURN LEFT INTO VERMOELEN STREET, TURN LEFT INTO DU TOIT STREET, TURN LEFT INTO BLOED STREET, PROCEED AND TURN RIGHT INTO PRETORIA BLOED STREET MAIN TAXI RANK. DROP OFF AND LOAD

PASSENGERS WILL BE PICKED UP AND DROPPED OFF ALONG THIS ROUTE EXCEPT ON R80 AND R55 ROADS.

RETURN ROUTE:

FROM PRETORIA BLOED STREET MAIN TAXI RANK, LOAD, TURN RIGHT INTO BLOED STREET, TURN RIGHT INTO PAUL KRUGER STREET, TURN LEFT INTO R566, TURN RIGHT INTO M20, TURN LEFT INTO AYANDA SCHOOL ROAD, TURN LEFT INTO M20, PROCEED AND TURN LEFT INTO ERASMUS MAIN TAXI RANK.

PASSENGERS WILL BE PICKED UP AND DROPPED OFF ALONG THIS ROUTE EXCEPT ON R80 AND R55 ROADS.

ALTERNATIVE RETURN ROUTE:A1

FROM PRETORIA BLOED STREET MAIN TAXI RANK, LOAD, TURN RIGHT INTO BLOED STREET, PROCEED AND TURN RIGHT INTO DF MALAN, TURN LEFT INTO R80, TURN LEFT INTO HEBRON ROAD, PROCEED AND TURN LEFT INTO ERASMUS MAIN TAXI RANK. DROP OFF AND LOAD.

PASSENGERS WILL BE PICKED UP AND DROPPED OFF ALONG THIS ROUTE EXCEPT ON R80 AND R55 ROADS.

7.1.1.9. ERASMUS MAIN TAXI RANK (Origin), WONDERBOOM STATION MAIN TAXI RANK (Destination) -GPTSH(EATA)1109(1001QJ1001U300168187)FROM ERASMUS TAXI RANK TURN LEFT INTO M20, PROCEED AND

JOIN DOREEN AVENUE IN ROSSLYN AND TURN LEFT INTO R566, TURN RIGHT INTO PAUL KRUGER STREET, TURN LEFT INTO LAVENDER ROAD, PROCEED AND TURN LEFT INTO WONDERBOOM JUNCTION MALL. ALTERNATIVE1: FROM ERASMUS TAXI RANK TURN LEFT INTO M20, PROCEED AND JOIN DOREEN AVENUE, TURN LEFT INTO R566, TURN LEFT INTO LAVENDER ROAD, PROCEED AND TURN RIGHT INTO WONDERBOOM JUNCTION MALL.

RETURN ROUTE: FROM WONDERBOOM JUNCTION TURN RIGHT INTO LAVENDER ROAD, TURN RIGHT INTO PAUL KRUGER STREET, PROCEED STRAIGHT AND TURN LEFT INTO R566, TURN RIGHT INTO DOREEN AVENUE, PROCEED STRAIGHT AND TURN LEFT INTO M20 AND LEFT INTO ERASMUS TAXI RANK / FROM WONDERBOOM JUNCTION TURN RIGHT INTO LAVENDER ROAD AND LEFT INTO R566, TURN LEFT INTO DOREEN AVENUE, PROCEED STRAIGHT AND TURN LEFT INTO M20 AND LEFT INTO R566, TURN LEFT INTO DOREEN AVENUE, PROCEED STRAIGHT AND TURN LEFT INTO M20 AND LEFT INTO R566, TURN LEFT INTO DOREEN AVENUE, PROCEED STRAIGHT AND TURN LEFT INTO M20 AND LEFT INTO R566, TURN LEFT INTO DOREEN AVENUE, PROCEED STRAIGHT AND TURN LEFT INTO M20 AND LEFT INTO R566, TURN LEFT INTO DOREEN AVENUE, PROCEED STRAIGHT AND TURN LEFT INTO M20 AND LEFT INTO R566, TURN LEFT INTO DOREEN AVENUE, PROCEED STRAIGHT AND TURN LEFT INTO M20 AND LEFT INTO R566, TURN LEFT INTO DOREEN AVENUE, PROCEED STRAIGHT AND TURN LEFT INTO M20 AND LEFT INTO R566, TURN LEFT INTO DOREEN AVENUE, PROCEED STRAIGHT AND TURN LEFT INTO M20 AND LEFT INTO R566, TURN LEFT INTO DOREEN AVENUE, PROCEED STRAIGHT AND TURN LEFT INTO M20 AND LEFT INTO R566, TURN LEFT INTO DOREEN AVENUE, PROCEED STRAIGHT AND TURN LEFT INTO M20 AND LEFT INTO R566, TURN LEFT INTO DOREEN AVENUE, PROCEED STRAIGHT AND TURN LEFT INTO M20 AND LEFT INTO R566, TURN LEFT INTO M20 AND LEFT INTO R566, TURN R500 TAXI R500

1) AOGPGP0120904 2) M	IADODA JOHANNES SIBANYONI	3) 7321 UNIT 01,	TAAIMAN GOLF VIEW, TSHWANE,
2 66	612095481087	0200 Soshangu	ve Taxi Owners Association
4) not available New	OL	5) 1 x 15 (Seating)	1
6)		Gazette Number:	GPGTSHW816 (13 Dec 2016)

7.1.) Proposed List of Routes

7.1.1.) Minibus taxi-type service

7.1.1.1. SOSHANGUVE RIETGAT MAIN TAXI RANK (Origin), PRETORIA BLOED STREET MAIN TAXI RANK (Destination) -GPTSHSOTOA3601A2(1000MW1001MX00051948)ALTERNATIVE ROUTE A2: FROM SOSHANGUVE RIETGAT MAIN TAXI RANK, LOAD, TURN RIGHT INTO BUITEKANT STREET, PROCEED AND PASS COMMISSIONER STREET, PROCEED ALONG SIDE BLOCK M, OFFLOAD AND LOAD, TURN RIGHT INTO RUTH FIRST, OFFLOAD AND LOAD, TURN LEFT INTO M17 CENTRAL HOUSE ROAD, OFF LOAD AND LOAD, PROCEEDAND TURN LEFT INTO M20 BETWEEN EXT.8 AND 3, PROCEED AND TURN RIGHT INTO M20, BETWEEN EXT.4,5, AND 9, PROCEED STRAIGHT INTO ROSSLYN, PASS R566 INTO DOREEN STREET, OFFLOAD AND LOAD, TURN LEFT INTO FIRST ROAD, TURN RIGHT INTO HENDRICH STREET, PROCEED AND ENTER WONERPARK SHOPPING COMPLEX, OFFLOAD AND LOAD, TURN LEFT INTO HENDRICH STREET, PROCEED AND TURN LEFT INTO R513, PROCEED STRAIGHT INTO PRETORIA NORTH, OFFLOAD AND LOAD, TURN LEFT DAN DE WIT NEL, OFFLOAD AND LOAD, TURN RIGHT INTO GERT MARITZ STREET, LOAD AND OFFLOAD, TURN LEFT INTO EMILY HOPHOUSE STREET, TURN RIGHT PRETORIA NORTH SHOPRITE CHECKERS TEMPORARY ALLOCATED TAXI RANK, OFFLOAD AND LOAD, TURN LEFT INTO FERT MARITZ STREET, TURN RIGHT INTO KOOS DE LA REY STREET, OFFLOAD AND LOAD, TURN LEFT INTO RACHEL DE BEER, PROCEED STRAIGHT INTO WONDERBOOM INFORMAL TAXI RANK, DROP OFF AND LOAD, PROCEED INTO PAUL KRUGER STREET, TURN LEFT INTO BOOM STREET, OFFLOAD ONLY, TURN RIGHT INTO ADRIES STREET, OFFLOAD ONLY, LEFT INTO VERMUELEN, OFFFLOAD ONLY, TURN LEFT INTO VAN DER WALT STREET, OFFLOAD ONLY, TURN RIGHT INTO BOOM STREET, OFFLOAD ONLY, TURN RIGHT INTO BLOED STREET, PROCEED AND TURN RIGHT INTO BLOED STREET TAXI RANK, OFFLOAD AND LOAD,

RETURN ROUTE:

FROM BLOED STREET MAIN TAXI RANK, LOAD, TURN RIGHT INTO BLOED STREET, TURN RIGHT INTO PAUL KRUGER STREET, PROCEED ON SAME ROUTE AS TAKEN WHEN COMING, UP UNTIL SOSHANGUVE REITGAT MAIN TAXI RANK.

7.1.1.2. SOSHANGUVE RIETGAT MAIN TAXI RANK (Origin), PRETORIA BLOED STREET MAIN TAXI RANK (Destination) -GPTSHSOTOA3601A3(1000MW1001MX00051947)ALTERNATIVE ROUTE: A3 FROM SOSHANGUVE RIETGAT MAIN TAXI RANK, LOAD, TURN RIGHT INTO BUITEKANT STREET, PROCEED AND PASS COMMISSIONER STREET, TURN RIGHT INTO RUTH FIRST STREET, OFFLOAD AND LOAD, TURN LEFT INTO M17, OFFLOAD AND LOAD, PROCEED AND TURN LEFT INTO M20, PROCEED TO BLOCK XX, LOAD AND OFFLOAD, AND TURN LEFT INTO R80, PROCEED AND TURN LEFT INTO BREMMER STREET, OFFLOAD ONLY, TURN LEFT INTO WILHELEM STREET, OFFLOAD ONLY, TURN LEFT INTO CLEREMONT STREET, OFFLOAD ONLY, TURN RIGHT INTO MOET STREET, OFFLOAD, TURN RIGHT INTO D.F MALAN STREET, OFFLOAD, TURN LEFT INTO BOOM STREET, OFFLOAD AND LOAD, PROCEED AND TURN RIGHT INTO BLOE STREET, PROCEED AND TURN RIGHT INTO BLOED STREET MAIN TAXI RANK, OFFLOAD AND LOAD.

RETURN ROUTE:

FORM PRETORIA BLOED STREET MAIN TAXI RANK, LOAD, TURN RIGHT INTO BLOED STREET, TURN RIGHT INTO D.F MALAN STREET,.....PROCEED ON THE SOME ROUTE AS TAKEN WHEN COMING, UP UNTIL SOSHANGUVE REITGAT MAIN TAXI RANK,

7.1.1.3. SOSHANGUVE RIETGAT MAIN TAXI RANK (Origin), WONDERPARK SHOPPING COMPLEX TAXI RANK (Destination) - GPTSH(SOTOA)3607.A1(10010K1001UM00055570)FROM SOSHANGUVE RIETGAT MAIN TAXI RANK, LOAD, TURN RIGHT INTO BUITEKANT STREET, PROCEED AND PASS COMMISSIONER STREET, PROCEED ALONG SIDE BLOCK M, OFFLOAD AND LOAD, PROCEED STAIGHT BETWENN BLOCK UU AND WW, OFFLOAD AND LOAD. TURN LEFT INTO M20, TURN RIGHT INTO BLOCK XX, PROCEED INTO BLOCK XX INFORMAL TAXI RANK, LOAD AND OFFLOAD, PROCEED AND TURN LEFT INTO M20, TURN LEFT INTO M20, BETWEEN EXT.4,5, AND 9,

PROCEED STRAIGHT INTO TURN RIGHT INTO PIET PRETORIUS STREET, TURN RIGHT INTO ROSSLYN TAXI RANK, LOAD AND OFFLOAD, PROCEED AND TURN RIGHT INTO PIET PRETORIUS STREET, TURN LEFT INTO R566, TURN RIGHT INTO DOREEN STREET, OFFLOAD AND LOAD, TURN LEFT INTO FIRST ROAD, TURN RIGHT INTO HENDRICH STREET, PROCEED AND ENTER WONERPARK SHOPPING COMPLEX INFORMAL TAXI RANK. OFFLOAD AND LOAD.

RETURN USING SAME ROUTE

7.1.1.4. SOSHANGUVE TRANSFER TEMPORARY TAXI RANK (Origin), WINTERVELD CHECKERS SHOPPING CENTRE (Destination) - GPTSHSOTOA3602(10010M12056F00052053)FROM SOSHANGUVE TRANSFER TEMPORARY TAXI RANK, LOAD, PROCEED STRAIGHT INTO COMMISSIONER STREET, OFFLOAD AND LOAD, PROCEED TO WALTER, OFFLOAD AND LOAD, PROCEED ALONG BLOCK E AND LEWATE POLICE STATION, OFFLOAD AND LOAD, PROCEED TO MAGATOE, OFFLOAD AND LOAD, PROCEED INTO CHECKERS SHOPPING CENTRE, OFFLOAD AND LOAD.

RETURN BACK USING THE SAME ROUTE.

- 7.1.1.5. SOSHANGUVE RIETGAT MAIN TAXI RANK (Origin), ALL LOCAL OPERATIONS (Destination) -GPTSH(SOTOA)3608(1001OK1001UN00055571)FROM ALL SECTIONS OF SOSHNGUVE i.e. BLOCKS AA, BB, CC, DD, FF, GG, HH, JJ, KK, MM, NN, SS, TT, XX, UU, YY, WW, F, G, L, M, N, P, R, S, T, U, V, W, X, Y AND EXTENSIONS 1 – 13 AND ALL FUTURE EXTENSIONS AND RETURN.
- 7.1.1.6. SOSHANGUVE RIETGAT MAIN TAXI RANK (Origin), PRETORIA BLOED STREET MAIN TAXI RANK (Destination) -GPTSHSOTOA3601(1000MW1001FJ00051943)FROM SOSHANGUVE RIETGART MAIN TAXI RANK, LOAD, TURN RIGHT INTO BUITEKANT STREET, PROCEED AND TURN LEFT INTO COMMISSIONER STREET, LOAD, PROCEED INTO R80, PROCEED AND WONDERPARK SHOPPING COMPLEX, PROCEED AND TURN RIGHT INTO D.F MALAN ROAD, LOAD AND OFFLOD, TURN LEFT INTO BOOM STREET, LOAD AND OFFLOAD, PROCEED AND TURN RIGHT INTO SCHUBBART STREET, LOAD AND OFFLOAD, TURN LEFT INTO VERMUELEN STREET, OFFLOAD AND LOAD, TURN LEFT INTO DU TOIT STREET, OFFLOAD AND LOAD, TURN RIGHT INTO BLOED STREET MAIN TAXI RANK. DROP OFF AND LOAD.

RETURN ROUTE

FROM PRETORIA BLOED STREET MAIN TAXI RANK, LOAD, TURN RIGHT INTO BLOED STREET, RIGHT INTO D.F. MALAN, PROCEED ON THE SAME ROUTE AS TAKEN ON FORWARD JOURNEY.

7.1.1.7. SOSHANGUVE RIETGAT MAIN TAXI RANK (Origin), GA-RANKUWA GEORGE MUKHARI HOSPITAL TAXI RANK (Destination) - GPTSHSOTOA3603(1000MW1000MP00051941)FROM SOSHANGUVE TRANSFER TAXI RANK, LOAD, PROCEED INTO COMMISSIONER STREET, PASS BUITEKANT STREET, PROCEED AND TURN LEFT AT WALTER'S GARAGE, LOAD AND OFFLOAD ALL THE WAY, TURN LEFT INTO LOVEDAY STREET, TURN RIGHT IN BETWEEN BLOCK C AND UX, PROCEED AND TURN LEFT INTO LUCAS MANGOPE HIGHWAY, PROCEED STRAIGHT INTO ZONE 16, PROCEED AND TURN LEFT INTO ZONE 1, TURN LEFT INTO GA-RANKUWA GEORGE MUKHARI HOSPITAL TAXI RANK, OFFLOAD AND LOAD.

RETURN BACK USING THE SAME ROUTE......UP UNTIL SOSHANGUVE TRANSFER TEMPORARY TAXI RANK.

7.1.1.8. SOSHANGUVE RIETGAT MAIN TAXI RANK (Origin), GA-RANKUWA GEORGE MUKHARI HOSPITAL TAXI RANK (Destination) - GPTSHSOTOA3604(1000MW1000MP00051942)FROM SOSHANGUVE TRANSFER TAXI RANK, LOAD, TURN RIGHT INTO BUITEKANT STREET,TURN RIGHT INTO RUTH FIRST STREET, LEFT INTO M17, PROCEED STRAIGHT BETWEEN BLOCK TT AND EXT 1, PASS M20, PROCEED STRAIGHT BETWEEN EXT 8 AND 11, AND FUTURE EXT 15, OFFLOAD AND LOAD ALL THE WAY, TURN RIGHT INTO GA-RANKUWA/ GEORGE MUKHARI HOSPITAL TAXI RANK, OFFLOAD AND LOAD.

RETURN BACK THE SAME ROUTE ... UP UNTIL SOSHANGUVE RIETGAT MAIN TAXI RANK.

7.1.1.9. SOSHANGUVE RIETGAT MAIN TAXI RANK (Origin), PRETORIA BLOED STREET MAIN TAXI RANK (Destination) -GPTSHSOTOA3601A4(1000MW1001MX00051945)FROM SOSHANGUVE REIGART MAIN TAXI RANK, LOAD, TURN LEFT INTO BUITEKANT STREET, PROCEED TO BLOCK BB, OFF LOAD AND LOAD, PROCEED TO BLOCK FF, LOAD AND OFF LOAD, PROCEED TO BLOCK NN, OFFLOAD AND LOAD, PROCEED TO BLOCK GG AND LL, OFFLOAD AND LOAD, PROCEED AND PASS MANGOPE HIGHWAY, PROCEED TO BLOCK JJ AND HH, LOAD AND OFFLOAD, PROCEED STRAIGHT BETWEEN APLA AND BLOCK HH, OFFLOAD AND LOAD, PROCEED STRAIGHT ALONGSIDE BLOCK HH AND ACA JOE, OFFLOAD AND LOAD, PROCEED TO KOPANONG POLICE STATION, OFFLOAD AND LOAD, PROCEED STRAIGHT ALONG BLOCK GG, OFFLOAD AND LOAD, PROCEED ALONG BLOCK FF, OFFLOAD AND LOAD, PROCEED ALONG BLOCK BB AND BLOCK DD, OFFLOAD AND LOAD, PROCEED STRAIGHT BETWEEN BLOCK AA AND CC, OFFLOAD AND LOAD, PROCEED TO BLOCK G AND F, OFFLOAD AND LOAD, PROCEED STRAIGHT ALONG SHOCK BB AND BLOCK DD, OFFLOAD AND LOAD, PROCEED STRAIGHT BETWEEN BLOCK AA AND CC, OFFLOAD AND LOAD, PROCEED TO BLOCK G AND F, OFFLOAD AND LOAD, PROCEED BETWEEN BLOCK F ND H, OFFLOAD AND LOAD, TURN LEFT INTO TOTAL GARAGE, OFF LOAD AND LOAD, TURN LEFT INTO COMMISSIONER STREET, OFFLOAD AND LOAD, PROCEED TO TRANSFER TAXI RANK,

OFFLOAD AND LOAD, TURN RIGHT INTO R80, PROCEED AND PASS WONDERPARK SHOPPING COMPLEX, PROCEED AND TURN RIGHT INTO D.F MALAN ROAD, LOAD AND OFFLOD, TURN LEFT INTO BOOM STREET, LOAD AND OFFLOAD, PROCEED AND TURN RIGHT INTO SCHUBBART STREET, LOAD AND OFFLOAD, TURN LEFT INTO VERMUELEN STREET, OFFLOAD AND LOAD, PROCEED STRAIGHT AND TURN LEFT INTO BEATRICE STREET, OFFLOAD AND LOAD, TURN LEFT INTO SOUTSPANBERG ROAD, OFFLOAD AND LOAD, PROCEED INTO DR SALVAGE ROAD,TURN RIGHT INTO BLOED STREET, PROCEED AND TURN RIGHT INTO PRETORIA BLOED STREET MAIN TAXI RANK OFF LOAD AND LOAD.

RETURN ROUTE:

FROM PRETORIA BLOED STREETMAIN TAXI RANK, LOAD, TURN RIGHT INTO BLOED STREET, PROCEED AND TURN RIGHT INTO DF MALAN DRIVE, PROCEED ON SAME ROUTE AS TAKEN WHEN COMING, UP TO RIETGAT TAXI RANK.

7.1.1.1 SOSHANGUVE RIETGAT MAIN TAXI RANK (Origin), PRETORIA BLOED STREET MAIN TAXI RANK (Destination) - GPTSHSOTOA3601A1(1000MW1001MX00051946)ALTERNATIVE ROUTE:A1

FROM MABOPANE STATION REITGART TAXI RANK, LOAD, TURN LEFT INTO BUITEKANT STREET, TURN RIGHT INTO MASHAMAITE FOURWAY STOP, PROCEED TO BLOCK BB AND FF, LOAD AND OFFLOAD, PROCEED TO BLOCK KK, LOAD AND OFFLOAD, TURN LEFT INTO SOUTPAN ROAD,LOAD AND OFFLOAD, PROCEED AND TURN RIGHT INTO SOSHANGUVE BLOCK T, LOAD AND OFFLOAD, PROCEED TO BLOCK V, LOAD AND OFFLOAD, TURN RIGHT INTO LUCAS MANGOPE HIGHWAY, TURN LEFT INTO BLOCK W AND BLOCK S, PROCEED STRAIGHT BETWEEN BLOCK X AND BLOCK R, LOAD AND OFFLOAD, PROCEED TO BLOCK Y AND BLOCK P, LOAD AND OFFLOAD, TURN RIGHT BETWEEN BLOCK R, LOAD AND OFFLOAD, PROCEED TO BLOCK Y AND BLOCK P, LOAD AND OFFLOAD, TURN RIGHT BETWEEN BLOCK MM AND BLOCK P, LOAD AND OFFLOAD, TURN LEFT INTO M35 (SOUTPAN ROAD), LOAD AND OFFLOAD, PROCEED AND TURN LEFT INTO R566, LOAD AND OFFLOAD, TURN RIGHT INTO LAVENDER STREET, LOAD AND OFFLOAD, TURN LEFT INTO VOORTREKKER STREET, LOAD AND OFFLOAD, TURN RIGHT INTO DOCTOR SAVAGE ROAD, OFFLOAD AND LOAD, TURN RIGHT INTO PRETORIA BLOED STREET MAIN TAXI RANK. LOAD AND OFFLOAD.

RETURN ROUTE

FROM BLOED STREET MAIN TAXI RANK. LOAD, TURN RIGHT INTO BLOED STREET, TURN RIGHT INTO VAN DER WALT STREET, TURN RIGHT INTO BOOM STREET, TURN LEFT INTO DOCTOR SAVAGE STREET, CONTINUE ON SAME ROUTE AS TAKEN WHEN COMING LOADING AND OFFLOADING FROM THIS POINT.

1) AOGPGP01209	04 2) MADODA JOHANNES SIBANYONI	3) 7321 UNIT 01, TAAIMAN GOLF VIEW, TSHWANE,
4	6612095481087	0200 ERASMUS AKASIA TAXI ASSOCIATION
not available	New OL	5) 1 x 15 (Seating)
6)		Gazette Number: GPGTSHW816 (13 Dec 2016)

- 7.1.) Proposed List of Routes
- 7.1.1.) Minibus taxi-type service

7.1.1.1. ERASMUS MAIN TAXI RANK (Origin), WONDERBOOM STATION MAIN TAXI RANK (Destination) -GPTSH(EATA)1109(1001QJ1001U300168187)FROM ERASMUS TAXI RANK TURN LEFT INTO M20, PROCEED AND JOIN DOREEN AVENUE IN ROSSLYN AND TURN LEFT INTO R566, TURN RIGHT INTO PAUL KRUGER STREET, TURN LEFT INTO LAVENDER ROAD, PROCEED AND TURN LEFT INTO WONDERBOOM JUNCTION MALL. ALTERNATIVE1: FROM ERASMUS TAXI RANK TURN LEFT INTO M20, PROCEED AND JOIN DOREEN AVENUE, TURN LEFT INTO R566, TURN LEFT INTO LAVENDER ROAD, PROCEED AND TURN RIGHT INTO WONDERBOOM JUNCTION MALL.

RETURN ROUTE: FROM WONDERBOOM JUNCTION TURN RIGHT INTO LAVENDER ROAD, TURN RIGHT INTO PAUL KRUGER STREET, PROCEED STRAIGHT AND TURN LEFT INTO R566, TURN RIGHT INTO DOREEN AVENUE, PROCEED STRAIGHT AND TURN LEFT INTO M20 AND LEFT INTO ERASMUS TAXI RANK / FROM WONDERBOOM JUNCTION TURN RIGHT INTO LAVENDER ROAD AND LEFT INTO R566, TURN LEFT INTO DOREEN AVENUE, PROCEED STRAIGHT AND TURN LEFT INTO M20 AND LEFT INTO R566, TURN LEFT INTO DOREEN AVENUE, PROCEED STRAIGHT AND TURN LEFT INTO M20 AND LEFT INTO R566, TURN LEFT INTO DOREEN AVENUE, PROCEED STRAIGHT AND TURN LEFT INTO M20 AND LEFT INTO R566, TURN LEFT INTO DOREEN AVENUE, PROCEED STRAIGHT AND TURN LEFT INTO M20 AND LEFT INTO R566, TURN LEFT INTO DOREEN AVENUE, PROCEED STRAIGHT AND TURN LEFT INTO M20 AND LEFT INTO R566, TURN LEFT INTO DOREEN AVENUE, PROCEED STRAIGHT AND TURN LEFT INTO M20 AND LEFT INTO R566, TURN LEFT INTO DOREEN AVENUE, PROCEED STRAIGHT AND TURN LEFT INTO M20 AND LEFT INTO R566, TURN LEFT INTO DOREEN AVENUE, PROCEED STRAIGHT AND TURN LEFT INTO M20 AND LEFT INTO R566, TURN LEFT INTO DOREEN AVENUE, PROCEED STRAIGHT AND TURN LEFT INTO M20 AND LEFT INTO R566, TURN LEFT INTO DOREEN AVENUE, PROCEED STRAIGHT AND TURN LEFT INTO M20 AND LEFT INTO R566, TURN LEFT INTO DOREEN AVENUE, PROCEED STRAIGHT AND TURN LEFT INTO M20 AND LEFT INTO R566, TURN LEFT INTO DOREEN AVENUE, PROCEED STRAIGHT AND TURN LEFT INTO M20 AND LEFT INTO R566, TURN LEFT INTO DOREEN AVENUE, PROCEED STRAIGHT AND TURN LEFT INTO M20 AND LEFT INTO R566, TURN R566

7.1.1.2. ERASMUS MAIN TAXI RANK (Origin), PRETORIA BLOED STREET MAIN TAXI RANK (Destination) -GPTSH(EATA)1104(1001QJ10010L00168185) FROM ERASMUS MAIN TAXI RANK, LOAD, TURN RIGHT INTO M20, PROCEED AND CROSS M17 INTERSECTION, TURN RIGHT INTO AYANDA SCHOOL ROAD, PROCEED INTO EXTENTIONS 8, 9 AND 10, PROCEED AND TURN RIGHT INTO M20, TURN LEFT INTO R566, TURN LEFT INTO R80, PROCEED AND TURN LEFT INTO R55, TURN LEFT INTO WILLEM STREET, TURN LEFT INTO CLEREMONT STREET, TURN LEFT INTO MOOT STREET, TURN RIGHT INTO DF MALAN ROAD, TURN LEFT INTO BOOM STREET, TURN RIGHT INTO SCHUBBAT STREET TURN LEFT INTO VERMOELEN STREET, TURN LEFT INTO DU TOIT STREET, TURN LEFT INTO BLOED STREET, PROCEED AND TURN RIGHT INTO PRETORIA BLOED STREET MAIN TAXI RANK. DROP OFF AND LOAD

PASSENGERS WILL BE PICKED UP AND DROPPED OFF ALONG THIS ROUTE EXCEPT ON R80 AND R55 ROADS.

RETURN ROUTE:

FROM PRETORIA BLOED STREET MAIN TAXI RANK, LOAD, TURN RIGHT INTO BLOED STREET, TURN RIGHT INTO PAUL KRUGER STREET, TURN LEFT INTO R566, TURN RIGHT INTO M20, TURN LEFT INTO AYANDA SCHOOL ROAD, TURN LEFT INTO M20, PROCEED AND TURN LEFT INTO ERASMUS MAIN TAXI RANK.

PASSENGERS WILL BE PICKED UP AND DROPPED OFF ALONG THIS ROUTE EXCEPT ON R80 AND R55 ROADS.

ALTERNATIVE RETURN ROUTE:A1

FROM PRETORIA BLOED STREET MAIN TAXI RANK, LOAD, TURN RIGHT INTO BLOED STREET, PROCEED AND TURN RIGHT INTO DF MALAN, TURN LEFT INTO R80, TURN LEFT INTO HEBRON ROAD, PROCEED AND TURN LEFT INTO ERASMUS MAIN TAXI RANK. DROP OFF AND LOAD.

PASSENGERS WILL BE PICKED UP AND DROPPED OFF ALONG THIS ROUTE EXCEPT ON R80 AND R55 ROADS.

- 7.1.1.3. ERASMUS MAIN TAXI RANK (Origin), PRETORIA NORTH SHOPPING CENTRE MAIN TAXI RANK (Destination) -GPTSH(EATA)1108(1001QJ1001Q700168188)FROM ERASMUS TAXI RANK TURN LEFT INTO M20, TURN RIGHT INTO DOREEN AVENUE, TURN RIGHT INTO DAN DE WET NEL ROAD, PROCEED AND JOIN ORCHARDS STREET, TURN RIGHT INTO MISPEL AVENUE, PROCEED AND JOIN RAILWAY AVENUE THROUGH EXTENTION 21,22,23,42,43,46,47 AND 48 INTO LONGMORE STREET, TURN LEFT INTO HULTON STREET, TURN RIGHT INTO DOREEN ROAD, TURN LEFT INTO FIRST AVENUERIGHT INTO HEINRICK AVENUE, LEFT INTO R513, PROCEED TO RACHEL DE BEER THROUGH TO KAREN PARK, THERESA PARK TO FLORAUNA INTO PRETORIA NORTH, TURN LEFT INTO KOOS DE LA REY STREET AND LEFT INTO GERRIT MARITZ STREET, PROCEED INTO DAN DE WET NEL ROAD AND RIGHT INTO DOREEN AVENUE, PROCEED INTO M20 AND TURN LEFT INTO ERASMUS TAXI RANK
- 7.1.1.4. ERASMUS MAIN TAXI RANK (Origin), Central City(ok) (Central City(ok)) (Destination) -GPTSH(EATA)1106(1001QJ1000N000168192)FROM ERASMUS TAXI RANK TURN LEFT INTO M20, PROCEED AND TURN LEFT INTO M17, PROCEED STRAIGHT AND TURN LEFT INTO CENTRAL CITY TAXI RANK, ALTERNATIVELY PROCEED FROM M20 TO MANGOPE HIGH-WAY, PROCEED STRAIGHT AND TURN RIGHT AT IPELENG TRAFFIC DEPARTMENT, TURN RIGHT INTO M17, TURN RIGHT INTO CENTRAL CITY TAXI RANK, RETURN BACK THE SAME ROUTE.
- 7.1.1.5. ERASMUS MAIN TAXI RANK (Origin), Brits Taxi Rank (Destination) -GPTSH(EATA)1105(1001QJ6000Z810169663)FROM ERASMUS TAXI RANK TURN LEFT INTO M20, PROCEED AND TURN RIGHT INTO M17, TURN RIGHT INTO R566, PROCEED AND TURN LEFT INTO BEHRENS AVENUE, PROCEED STRAIGHT AND TURN LEFT INTO BEHRENS TAXI RANK BRITS

ALTERNATIVE RETURN ROUTE:A1

FROM ERASMUS TAXI RANK TURN LEFT INTO M20, PROCEED STRAIGHT TO MANGOPE, HEBRON, KGABALATSANE, RABOKALA, OSKRAAL, CENTREVILLE TO LETLHABILE, TURN LEFT INTO LETLHABILE NEW ROAD, TURN RIGHT INTO R566, RIGHT INTO R511 AND LEFT INTO PIENAAR STREET, TURN LEFT INTO BEHRENS AVENUE TO BEHRENS TAXI RANK, RETURN BACK THE SAME ROUTE.

7.1.1.6. ERASMUS MAIN TAXI RANK (Origin), PRETORIA MARABASTAD STATION MAIN TAXI RANK (Destination) -GPTSH(EATA)1102(1001QJ1001QC00168184)FROM ERASMUS MAIN TAXI RANK, LOAD, TURN RIGHT INTO M20, TURN LEFT INTO SEKOKO ROAD, PROCEED AND TURN LEFT INTO M17, TURN LEFT INTO BLOCK TT, PROCEED THROUGH EXTENTIONS 2,3 & 4, TURN LEFT INTO M20. PROCEED STRAIGHT AND CROSS R566 INTERSECTION, PROCEED AND INTO DOREEN AVENUE, TURN LEFT INTO DAN DE WET NEL ROAD, TURN LEFT INTO GERT MARITZ STREET, PROCEED AND TURN RIGHT KOOS DE LA REY STREET, TURN LEFT INTO RACHEL DE BEER STREET, TURN RIGHT INTO PAUL KRUGER STREET, PROCEED AND TURN RIGHT INTO DF MALAN ROAD, TURN LEFT INOT BOOM STREET, TURN LEFT INTO POTGITER STREET, PROCEED AND ENTER PRETORIA MARABASTAD MAIN TAXI RANK.DROP OFF AND LOAD. PASSENGERS TO BE LOADED AND OFFLOADED ALONG THE ROUTE.

RETURN ROUTE:

FROM PRETORIA MARABASTAD MAIN TAXI RANK, LOAD, TURN LEFT INTO BOOM STREET, TURN LEFT INTO PAUL KRUGER STREET, PROCEED AND TURN LEFT INTO RACHEL DE BEER STREET, TURN LEFT INTO BRITS ROAD, TURN RIGHT INTO DOREEN AVENUE, PROCEED STRAIGHT INTO M20, PROCEED AND CROSS M35, PROCEED INTO EXTENTIONS 2 AND 4, PROCEED INTO BLOCK TT, TURN LEFT INTO M17, TURN RIGHT INTO M20, PROCEED AND TURN LEFT INTO ERASMUS MAIN TAXI RANK. DROP OFF AND LOAD PASSENGERS WILL BE PICKED UP ALONG THE ROUTE:

ALTERNATIVE A1

FROM ERASMUS MAIN TAXI RANK, LOAD, TURN RIGHT INTO M20, PROCEED TO ROSSLYN, TURN LEFT INTO R566, TURN RIGHT INTO PAUL KRUGER STREET, TURN LEFT INTO VERMOELEN STREET, TURN LEFT INTO BETRIX STREET, TURN LEFT INTO SOUTPANSBERG STREET, TURN LEFT INTO DOCTOR SAVAGE STREET, TURN RIGHT INTO BLOED STREET, PROCEED AND TURN RIGHT INTO POTGITER, PROCEED AND ENTER INTO PRETORIA MARABASTAD MAIN TAXI RANK. DROP OFF AND LOAD

PASSENGERS WILL BE PICKED UP AND DROPPED OFF ALONG THE ROUTE.

RETURN ROUTE:

7.1.1.7. ERASMUS MAIN TAXI RANK (Origin), ROSSLYN MAIN TAXI RANK (Destination) -

GPTSHEATA1103(10011Q1001Q600052226)FROM ERASMUS TAXI RANK, LOAD, TURN RIGHT INTO M20, PROCEED AND CROSS M17, PROCEED AND TURN RIGHT INTO KITSHOF STREET, TURN LEFT INTO PIET RAUTEMBACH STREET, TURN LEFT INTO R566, TURN RIGHT INTO HAARDE MULLER STREET, TURN RIGHT INTO WILLIAM HOY STREET, TURN LEFT INTO HENDRIEK VAN DER BIJL STREET, TURN LEFT INTO HENDRIEK VAN ECK STREET, TURN RIGHT INTO HAARDE MULLER STREET, MAKE A U-TURN AT ROSSLYN STATION, BACK ONTO HAARDE MULLER STREET, TURN LEFT INTO HENDRIEK VAN ECK STREET, PROCEED STRAIGHT AND TURN RIGHT INTO ERNEST OPPENHEIMER STREET, TURN RIGHT INTO R566, PROCEED AND TURN LEFT INTO M20, TURN RIGHT INTO FRED OTTO STREET, MAKE A U-TURN AT AKASIA STATION AND REJOIN FRED OTTO STREET, TURN LEFT INTO DEVAAL STREET, PROCEED UNTIL YOU ENTER ROSSLYN TAXI RANK. DROP OFF AND LOAD

PICK UP AND DROP OFF ALONG THE ROUTE

RETURN ROUTE: FROM ROSSLYN TAXI RANK, LOAD, TURN LEFT INTO PIET PRETORIUS STREET, PROCEED AND TURN LEFT INTO M20, PROCEED AND CROSS M17, PROCEED AND TURN LEFT INTO ERUSMUS MAIN TAXI RANK. PICK UP AND DROP OFF PICK UP AND DROP OFF ALONG THE ROUTE

7.1.1.8. ROSSLYN MAIN TAXI RANK (Origin), ERASMUS MAIN TAXI RANK (Destination) -GPTSHEATA1101(1001Q610011Q00052225)FROM ROSSLYN TAXI RANK, LOAD TURN LEFT INTO PIET PRETORIUS STREET, PROCEED AND TURN LEFT INTO M20, PROCEED AND CROSS M17, PROCEED AND TURN LEFT INTO ERUSMUS TAXI RANK. DROP OFF AND LOAD PICK UP AND DROP OFF ALONG THE ROUTE.

RETURN ROUTE:

7.1.1.) Minibus taxi-type service

FROM ERASMUS TAXI RANK, LOAD, TIRN RIGHT INTO M20, PROCEED AND CROSS M17, PROCEED AND TURN RIGHT INTO KITSHOF STREET, TURN LEFT INTO PIET RAUTEMBACH STREET, TURN LEFT INTO R566, TURN RIGHT INTO HAARDE MULLER STREET, TURN RIGHT INTO WILLIAM HOY STREET, TURN LEFT INTO HENDRIEK VAN DER BIJL STREET, TURN LEFT INTO HENDRIEK VAN ECK STREET, TURN RIGHT INTO HAARDE MULLER STREET, MAKE A U-TURN AT ROSSLYN STATION, BACK ONTO HAARDE MULLER STREET, TURN LEFT INTO HENDRIEK VAN ECK STREET, TURN EFT INTO HENDRIEK VAN ECK STREET, TURN RIGHT INTO R566, PROCEED STRAIGHT AND TURN RIGHT INTO ERNEST OPPENHEIMER STREET, TURN RIGHT INTO R566, PROCEED AND TURN LEFT INTO M20, TURN RIGHT INTO FRED OTTO STREET, MAKE A U-TURN AT AKASIA STATION AND REJOIN FRED OTTO STREET, TURN LEFT INTO DEVAAL STREET, PROCEED UNTIL YOU ENTER ROSSLYN TAXI RANK. DROP OFF AND LOAD PICK UP AND DROP OFF ALONG THE ROUTE

7.1.1.9. ERASMUS MAIN TAXI RANK (Origin), STEVE BIKO HOSPITAL TAXI RANK (Destination) -GPTSH(EATA)1107(1001QJ10024B00168191)FROM ERASMUS TAXI RANK TURN LEFT INTO M20, PROCEED AND TURN LEFT INTO M17, PROCEED STRAIGHT AND TURN LEFT INTO GA-RANKUWA ROAD, PROCEED STRAIGHT AND TURN RIGHT INTO R566, PROCEED AND TURN LEFT INTO M17, TURN LEFT VAN DER HOFF STREET, TURN RIGHT INTO DF MALAN DRIVE, TURN LEFT INTO BOOM STREET, TURN LEFT INTO DR. SAVAGE DRIVE, TURN LEFT INTO VOORTREKKER ROAD, PROCEED INTO STEVE BIKO ACADEMIC HOSPITAL, RETURN BACK THE SAME ROUTE.

ALTERNATIVE1: FROM ERASMUS TAXI RANK TURN LEFT INTO M20, PROCEED AND TURN LEFT INTO R556, TURN RIGHT INTO PAUL KRUGER STREET, TURN LEFT INTO LOUIS TRICHARDT STREET, TURN RIGHT INTO VOORTREKKER STREET AND PROCEED STRAIGHT AND TURN RIGHT INTO STEVE BIKO ACADEMIC HOSPITAL. RETURN ROUTE: FROM STEVE BIKO LOAD, TURN LEFT INTO VOORTREKKER STREET, TURN LEFT INTO LOUIS TRICHARDT STREET, TURN RIGHT INTO PAUL KRUGER, TURN RIGHT INTO R566, TURN RIGHT INTO DOREEN AVENUE AND LEFT INTO M20, LEFT INTO ERASMUS TAXI RANK

 AOGPGP0120905 2) S.R. MAMPURU 8102015509082 not available New OL New OL 	 3) 93 RYEGRASS AVENUE, THE ORCHARDS, TSHWANE, 0182 SOSHANGUVE LOCAL & LONG DISTANCE TAXI ASSOCIATION 5) 1 x 15 (Seating) Gazette Number: GPGTSHW816 (13 Dec 2016)
7.1.) Proposed List of Routes	

7.1.1.1. RIET-GAT TAXI RANK (MABOPANE) (Origin), SOSHANGUVE EXTENSION 10 (Destination) -

GPTSH(SOLLDTA)3523(1001KJ10021B00056742)FROM REITGAT MAIN TAXI RANK, LOAD, TURN RIGHT INTO BUITEKANT STREET, TURN RIGHT INTO RUTH FIRST ROAD, TURN LEFT INTO M17, TURN LEFT INTO BLOCK TT SHOPPING COMPLEX, PROCEED TO REFITLHILEPELE PRIMARY SCHOOL, OFFLOAD AND LOAD, TURN RIGHT INTO COLLEN TAVERN, OFFLOAD AND LOAD, TURN LEFT INTO MADIBA PRIMARY SCHOOL, OFFLOAD AND LOAD, PROCEED AND PASS DITAUNG SECTION NEXT TO ZCC CHURCH, TURN RIGHT INTO EXTENTION 3, OFFLOAD AND LOAD, PROCEED STRAIGHT UNTIL M20 CROSS ROAD, TURN RIGHT INTO KOPANONG RAILWAY STATION, DROP OFF AND LOAD, TURN RIGHT INTO SOSHANGUVE EXTENTION 4, DROP OFF AND LOAD, PROCEED TO PHOMOLONG STATION, OFFLOAD AND LOAD, TURN LEFT INTO M20, PROCEED UNTIL SOSHANGUVE EXTENTION 5, DROP OFF AND LOAD, TURN LEFT INTO SOSHANGUVE EXTENTION 9, DROP OFF AND LOAD, TURN RIGHT INTO EXTENTION 10, DROP OFF AND LOAD, PROCEED STRAIGHT AND PASS TUMISANG DAY CARE CENTRE, PROCEED TO BOIPELO DAY CARE CENTRE, DROP OFF AND LOAD, PROCEED TO KGETHEGO DAY CARE CENTRE, DROP OFF AND LOAD, PROCEED TO AYANDA PRIMARY SCHOOL OFFLOAD AND LOAD, PROCEED TO NEW SOUTH AFRICA HARDWARE, OFFLOAD AND LOAD, TURN LEFT INTO SOSHANGUVE EXTENTION 2, OFFLOAD AND LOAD, PROCEED AND TURN RIGHT INTO ITUMELENG PRIMARY SCHOOL ROAD, DROP OFF AND LOAD, TURN LEFT INTO SEKHIKHUNI STREET, PROCEED STRAIGHT AND JOIN M17. DROP OFF AND LOAD,

RETURN BACK THE SAME ROUTE

7.1.1.2. RIET-GAT TAXI RANK (MABOPANE) (Origin), Ga-Rankuwa Hospital (Ga-Rankuwa) (Destination) -GPTSH(SOLLDTA)3522.A2(1001KJ1000MP00056741)ALTERNATIVE: FROM REITGAT MAIN TAXI RANK, LOAD, TURN RIGHT INTO BUITERKANT STREET, TURN RIGHT INTO RUTH FIRST ROAD, TURN LEFT INTO M17, PROCEED STRAIGHT AND TURN RIGHT INTO GEORGE MOKHARI ROAD, PROCEED AND TURN RIGHT INTO GEORGE MOKHARI MAIN TAXI RANK ENTER MAIN TAXI RANK, DROP OFF AND LOAD,

RETURN BACK USING THE SAME ROUTE.

- 7.1.1.3. RIET-GAT TAXI RANK (MABOPANE) (Origin), GA-RANKUWA GEORGE MUKHARI HOSPITAL TAXI RANK (Destination) - GPTSH(SOLLDTA)3522.A1(1001KJ1001ON00056740)ALTERNATIVE: FROM RIETGAT MAIN TAXI RANK, LOAD, TURN RIGHT INTO BUITERKANT STREET, PROCEED AND TURN RIGHT INTO COMMISIONER STREET, PROCEED UNTIL WALTER GARAGE, TURN LEFT BETWEEN BLOCK A AND B, PROCEED UNTIL OLD BUS TERMINUS, TURN LEFT AND PROCEED AND PROCEED AND TURN RIGHT INTO LOVEDAY STREET AT TRAFFIC CIRCLE, TURN LEFT INTO MORULA SUN ROAD, PROCEED TO HEBRON ROAD, DROP OFF ONLY, PROCEED AND TURN LEFT INTO OK SHOPPING CENTRE, DROP OFF ONLY, PROCEED STRAIGHT AND JOIN GEORGE MOKHARI ROAD, PROCEED STRAIGHT AND TURN LEFT INTO GEORGE MOKHARI HOSPITAL MAIN TAXI RANK. DROP OFF AND LOAD, RETURN BACK USING SAME ROUTE.
- 7.1.1.4. RIET-GAT TAXI RANK (MABOPANE) (Origin), GA-RANKUWA MAIN TAXI RANK (Destination) -GPTSH(SOLLDTA)3522(1001KJ10021A00056739)FROM RIETGAT MAIN TAXI RANK, LOAD, TURN RIGHT INTO BUITERKANT STREET, PROCEED AND TURN RIGHT INTO COMMISIONER STREET, PROCEED UNTIL WALTER GARAGE, TURN LEFT BETWEEN BLOCK A AND B, DROP OFF ONLY, PROCEED INTO GARANKUWA ZONE 16, PROCEED TO RAMOGODU SECTION, OFFLOAD, TURN LEFT INTO TAILUS STATION, OFFLOAD, PROCEED AND TURN RIGHT INTO HOSPITAL ROAD, OFFLOAD, PROCEED AND TURN LEFT INTO GEORGE MOKHARI HOSPITAL MAIN TAXI RANK, DROP OFF AND LOAD.

RETURN BACK THE SAME ROUTE.

- 7.1.1.5. RIET-GAT TAXI RANK (MABOPANE) (Origin), SOUTPAN TEMPORARY ALLOCATED TAXI RANK (Destination) -GPTSH(SOLLDTA)3521(1001KJ10021900056738)FROM RIETGAT MAIN TAXI RANK, LOAD, PROCEED AND TURN LEFT INTO BUITEKANT STREET, PROCEED AND TURN RIGHT INTO MASHAMAITE ROAD, PROCEED STRAIGHT UNTIL BLOCK DD CROSSROAD, TURN LEFT INTO BLOCK FF OUTLINE, PROCEED AND TURN RIGHT INTO HAMMANSKRAL ROAD, TURN LEFT INTO M35, PROCEED STRAIGHT UNTIL SOUTPAN TRADING STORE, OFFLOAD AND LOAD, TURN RIGHT INTO SOSHANGUVE SOUTPAN SECTION, PROCEED TO SOUTPAN TEMPORARY ALLOCATED TAXI RANK, DROP OFF AND LOAD. RETURN USING SAME ROUTE:
- 7.1.1.6. RIET-GAT TAXI RANK (MABOPANE) (Origin), SOSHANGUVE BLOCK T AND V (Destination) -GPTSH(SOLLDTA)3520(1001KJ10021800056737)FROM RIETGAT MAIN TAXI RANK, LOAD, TURN LEFT INTO BUITEKANT STREET, PROCEED AND TURN RIGHT INTO MASHAMAITE ROAD, PROCEED STRAIGHT UNTIL BLOCK DD CROSSROAD, TURN LEFT INTO BLOCK FF OUTLINE, PROCEED AND TURN RIGHT INTO HAMMANSKRAL ROAD, PROCEED AND TURN LEFT INTO BLOCK T, OFFLOAD AND LOAD, PROCEED AND TURN RIGHT INTO BLOCK V, PROCEED AND TURN RIGHT INTO HAMMANSKRAAL ROAD,

RETURN

ROM SOSHANGUVE BLOCK V, PROCEED AND TURN RIGHT INTO HAMMANSKRAAL ROAD, PROCEED AND TURN LEFT INTO BLOCKS W, R, X, Y, P, S, MM, OFFLOAD AND LOD, TURN RIGHT INTO SOUTPAN ROAD, TURN LEFT INTO MASHAMAITE ROAD, PROCEED STRAIGHT AND TURN RIGHT INTO RIETGAT MAIN TAXI RANK, OFFLOAD AND LOAD, ALL THE WAY.

7.1.1.7. RIET-GAT TAXI RANK (MABOPANE) (Origin), SOSHANGUVE BLOCK FF, GG AND PP (Destination) -GPTSH(SOLLDTA)3518(1001KJ10021700056735)FROM RIETGAT MAIN TAXI RANK, LOAD, PROCEED AND TURN LEFT INTO BUITEKANT STREET, PROCEED AND TURN RIGHT INTO MASHAMAITE STREET, OFFLOAD AND LOAD, TURN LEFT INTO BLOCK FF, OFFLOAD AND LOAD, PROCEED AND TURN LEFT BETWEEN BLOCK FF AND GG, OFFLOAD AND LAOD, TURN RIGHT INTO BLOCK GG, OFFLOAD AND LOAD, PROCEED AND TURN RIGHT MANGOPE HIGHWAY, PROCEED AND TURN LEFT BETWEEN BLOCK HH AND CHRIS- HANI, OFFLOAD AND LOAD, PROCEED AND TURN RIGHT INTO BLOCK PP, OFFLOAD AND LOAD,

RETURN

FROM SOSHANGUVE CHRIS HANI (BLOCK PP), LOAD, PROCEED TO BLOCK HH, OFFLOAD AND LOAD, TURN LEFT BETWEEN BLOCK HH AND JJ, OFFLOAD AND LOAD, PROCEED STRAIGHT INTO BUITEKANT STREET, OFFLOAD AND LOAD, PROCEED AND TURN RIGHT INTO RIETGAT MAIN TAXI RANK, OFFLOAD AND LOAD.

7.1.1.8. RIET-GAT TAXI RANK (MABOPANE) (Origin), SOSHANGUVE BLOCK T AND V (Destination) -GPTSH(SOLLDTA)3519(1001KJ10021800056736)FROM RIETGAT MAIN TAXI RANK, LOAD, PROCEED AND TURN LEFT INTO BUITEKANT STREET, PROCEED AND TURN RIGHT INTO MASHAMAITE STREET, PROCEED AND TURN LEFT INTO SOUTPAN ROAD, PROCEED STRAIGHT UNTIL STOOTSKOOL, OFFLOAD AND LOAD, TURN RIGHT INTO HAMMANSKRAAL ROAD, TURN LEFT INTO BLOCK T, OFFLOAD AND LOAD, PROCEED AND TURN RIGHT INTO BLOCK V, OFFLOAD AND LOAD,

RETURN

FROM SOSHANGUVE BLOCK V, PROCEED AND TURN RIGHT INTO HAMMANSKRAAL ROAD, PROCEED AND TURN LEFT INTO BLOCKS W, R, X, Y, P, S, MM, OFFLOAD AND LOD, TURN RIGHT INTO SOUTPAN ROAD, TURN LEFT INTO MASHAMAITE ROAD, PROCEED STRAIGHT AND TURN RIGHT INTO RIETGAT MAIN TAXI RANK, OFFLOAD AND LOAD, ALL THE WAY.

7.1.1.9. RIET-GAT TAXI RANK (MABOPANE) (Origin), SOSHANGUVE BLOCK X (Destination) -GPTSH(SOLLDTA)3516(1001KJ10021500056733)FROM RIETGAT MAIN TAXI RANK, LOAD, TURN LEFT INTO BUITEKANT STREET, TURN RIGHT INTO MASHAMAITE ROAD, OFFLOAD AND LOAD, PROCEED TO BLOCK KK, OFFLAOD AND LOAD, PROCEED AND TURN LEFT INTO M35, PROCEED AND TURN RIGHT BETWEEN BLOCK S AND R, PROCEED STRAIGHT AND ENTER SOSHANGUVE BLOLCK X, PROCEED AND CIRCULATE WITHIN BLOCK X, OFFLOAD AND LOAD,

RETURN WITH THE SAME ROUTE BACK TO RIETGAT TAXI RANK, OFFLOADING AND LOAD ALL THE WAY.

7.1.1.1 RIET-GAT TAXI RANK (MABOPANE) (Origin), SOSHANGUVE BLOCK S AND W (Destination) -GPTSH(SOLLDTA)3517(1001KJ10021600056734)FROM RIETGAT MAIN TAXI RANK, LOAD, PROCEED AND TURN LEFT INTO BUITEKANT STREET, TURN RIGHT INTO MASHAMAITE ROAD, PROCEED TO KK, OFFLOAD AND LOAD, PROCEED AND TURN LEFT INTO SOUTPAN ROAD (M35), OFFLOAD AND LOAD, TURN RIGHT AND PROCEED BETWEEN BLOCK S AND R, OFFLOAD AND LOAD, TURN LEFT BETWEEN BLOCK S AND W, PROCEED AND TURN RIGHT INTO BLOCK W, OFFLOAD AND LOAD,

RETURN

FROM SOSHANGUVE BLOCK S AND W, LOAD, PROCEED AND TURN RIGHT BETWEEN S AND R, OFFLOAD AND LOAD, PROCEED AND TURN LEFT INTO SOUTPAN ROAD, OFFLOAD AND LOAD, TURN RIGHT INTO MASHAMAITE ROAD, OFFLOAD AND LOAD, TURN RIGHT INTO BUITEKANT ROAD, OFFLOAD AND LOAD, PROCEED AND TURN RIGHT INTO RIETGAT MAIN TAXI RANK, OFFLOAD AND LOAD

7.1.1.1 RIET-GAT TAXI RANK (MABOPANE) (Origin), SOSHANGUVE BLOCK MM (Destination) -GPTSH(SOLLDTA)3514(1001KJ10021300056729)FROM SOSHANGUVE RETGAT MAIN TAXI RANK, LOAD, TURN LEFT INTO BUITEKANT STREET, PROCEED AND TURN RIGHT IN TO MASHAMAITE GARAGE ROAD, OFFLOAD AND LOAD, PROCEED AND TURN RIGHT INTO BLOCK SS, OFFLOAD AND LOAD, PROCEED STRAIGHT AND TURN LEFT INTO BLOCK P, OFFLOAD AND LOAD, PROCEED STRAIGHT INTO BLOCK Y, DROP OFF AND LOAD, TURN LEFT WITHIN BLOCK Y, OFFLOAD AND LOAD, PROCEED STRAIGHT AND TURN LEFT AT INTERSECTION, TURN LEFT INTO BLOCK MM, DROP OFF AND LOAD WITHIN BLOCK MM.

RETURN USING SAME ROUTE (OFFLOAD AND LOAD ALL THE WAY)

7.1.1.1 RIET-GAT TAXI RANK (MABOPANE) (Origin), SOSHANGUVE BLOCK KK, R, S, X AND P (Destination) -

GPTSH(SOLLDTA)3515(1001KJ10021400056731)FROM RIETGAT MAIN TAXI RANK, LOAD, PROCEED AND TURN LEFT INTO BUITEKANT STREET, TURN RIGHT INTO MASHAMAITE ROAD, PROCEED TO BLOCK KK, OFFLOAD AND LOAD, TURN LEFT INTO BLOCK KK, TURN LEFT INTO SOUTPAN ROAD, PROCEED AND TURN RIGHT BETWEEEN BLOCK S AND R, OFFLOAD AND LOAD, PROCEED AND TURN RIGHT BETWEEEN BLOCK S AND R, OFFLOAD AND LOAD, PROCEED AND TURN RIGHT BETWEEEN BLOCK R AND P, OFFLOAD AND LOAD, PROCEED AND CROSS SOUTPAN ROAD, PROCEED STRAIGHT INTO MASHAMAITE ROAD, TURN LEFT INTO BUITEKANT STREET, OFFLOAD AND LOAD, PROCEED AND TURN RIGHT INTO MASHAMAITE ROAD, TURN LEFT INTO BUITEKANT STREET, OFFLOAD AND LOAD, PROCEED AND TURN RIGHT INTO RIETGAT MAIN TAXI RANK.

7.1.1.1 RIET-GAT TAXI RANK (MABOPANE) (Origin), SOSHANGUVE BLOCK F, G AND H. (TRANSFER) (Destination) -GPTSH(SOLLDTA)3512(1001KJ10020W00056726)FROM SOSHANGUVE REITGAT MAIN TAXI RANK, LOAD, PROCEED STRAIGHT INTO CARAVAN ROAD, TURN LEFT INTO SOSHANGUVE BLOCK BB, PROCEED ACROSS FOURWAY STOP, PROCEED INTO BLOCK DD, OFFLOAD AND OFFLOAD, PROCEED AND MAKE A U-TURN AT CIRCLE, OFFLOAD AND LOAD.

RETURN USING SAME ROUTE:

3512.A1 ALTERNATIVE:A1

FROM SOSHANGUVE RIETGAT MAIN TAXI RANK, LOAD, PROCEED STRAIGHT INTO CARAVAN ROAD, OFFLOAD AND LOAD, TURN LEFT BETWEEN BLOCK BB AND DD, OFFLOAD AND LOAD, TURN RIGHT INTO BLOCK DD, OFFLOAD AND LOAD, PROCEED AND MAKE AU-TURN AT END OF ROAD CIRCLE, DROP OFF AND LOAD,

RETURN

FROM BLOCK DD END OF ROAD CIRCLE, PROCEED AND TURN RIGHT BETWEEN BLOCK DD AND BB, OFFLOAD AND LOAD, PROCEED AND TURN LEFT INTO MASHAMAITE GARAGE ROAD, OFFLOAD AND LOAD, PROCEED AND TURN LEFT INTO BUITERKANT STREET, PROCEED AND TURN RIGHT INTO RIETGAT MAIN TAXI RANK, OFFLOAD AND LOAD.

7.1.1.1 SOSHANGUVE RIETGAT MAIN TAXI RANK (Origin), SOSHANGUVE APLA SECTION (Destination) -GPTSH(SOLLDTA)3509(10010K10021000056721)FROM RIETGAT MAIN TAXI RANK, LOAD, TURN LEFT INTO BUITEKANT STREET, PROCEED STRAIGHT TO BLOCK IA AND FF, DROP OFF AND LOAD, PROCEED TO BLOCK LL AND GG, DROP OFF AND LOAD, PROCEED TO BLOCK JJ AND HH, DROP OFF AND LOAD, TURN LEFT INTO BLOCK JJ, PROCEED STRAIGHT UNTIL SOSHANGUVE APLA SECTION, DROP OFF AND LOAD,

RETURN BACK USING THE SAME ROUTE

7.1.1.1 RIET-GAT TAXI RANK (MABOPANE) (Origin), SOSHANGUVE BLOCK P AND Y (Destination) -GPTSH(SOLLDTA)3513(1001KJ10021200056728)FROM SOSHANGUVE RETGAT MAIN TAXI RANK, LOAD, TURN LEFT INTO BUITEKANT STREET, PROCEED AND TURN RIGHT IN TO MASHAMAITE GARAGE ROAD, OFFLOAD AND LOAD, PROCEED AND TURN RIGHT INTO BLOCK SS, OFFLOAD AND LOAD, PROCEED STRAIGHT AND TURN LEFT INTO BLOCK P, OFFLOAD AND LOAD, PROCEED STRAIGHT INTO BLOCK Y, DROP OFF AND LOAD, TURN LEFT WITHIN BLOCK Y, OFFLOAD AND LOAD,

RETURN

FROM SOSHANGUVE BLOCK Y, LOAD, PROCEED INTO BLOCK P, TURN LEFT INTO MASHAMAITE ROAD, OFFLOAD AND LOAD, TURN LEFT INTO BUITERKANT STREET, OFFLOAD AND LOAD, PROCEED AND TURN RIGHT INTO RIETGAT MAIN TAXI RANK, DROP OFF AND LOAD.

7.1.1.1 RIET-GAT TAXI RANK (MABOPANE) (Origin), PRETORIA BLOED STREET RETAIL PARK MAIN TAXI RANK (Destination) - GPTSH(SOLLDTA)3507.A3(1001KJ1001MX00056719)ALTERNATIVE: FROM RIETGAT MAIN TAXI RANK, LOAD, TURN RIGHT INTO BUITEKANT STREET, PROCEED AND TURN LEFT INTO RUTH FIRST ROAD, PROCEED TO BLOCK UU, WW, LKK, LOAD, PROCEED AND TURN LEFT INTO M20, LOAD, TURN RIGHT INTO BLOCK XX, LOAD, TURN RIGHT INTO THAPELO KHUNGWANA FUNERAL PARLOUR, LOAD, TURN RIGHT WITHIN BLOCK XX, AND PROCEED TO WHITE HOUSE, LOAD, PROCEED TO BIG TIME CELL C, LOAD, TURN RIGHT INTO LETLAPENG PASSAGE, LOAD, TURN LEFT NEXT TO MASHIPISANE SHOP, LOAD, TURN RIGHT INTO UMPHOKO STREET, LAOD, TURN RIGHT INTO UMPHOKO STREET, LAOD, TURN RIGHT INTO MPHAFA STREET, LAOD, TURN LEFT INTO RETHUSASECHABA TUCK SHOP, LOAD, PROCEED TO THANDABANTU TUCK SHOP, LOAD, TURN AT PAULINE TACK SHOP, LOAD, TURN RIGHT INTO BLOED STREET, OFFLOAD, TURN RIGHT INTO BLOED STREET, OFFLOAD, TURN RIGHT INTO BLOED STREET MAIN TAXI RANK. OFFLOAD AND LOAD.

RETURN:

FROM BLOED STREET MAIN TAXI RANK, LOAD, TURN RIGHT INTO BLOED STREET, TURN RIGHT INTO DF MALAN ROAD, TURN LEFT INTO R80, PROCEED AND TURN LEFT INTO M20 (HEBRON ROAD), TURN LEFT INTO BLOCK XX, OFFLOAD, TURN RIGHT INTO THAPELO KHUNGWANA FUNERAL PARLOUR, OFFLOAD, TURN RIGHT AND PROCEED STRAIGHT TO WHITE HOUSE, OFFLOAD, PROCEED TO BIG TIME CELL C, OFFLOAD, TURN

RIGHT AND TURN LEFT INTO LETLAPENG, OFFLOAD, TURN LEFT NEXT TO MASHIPISANE SHOP, OFFLOAD, TURN RIGHT INTO UMPHOKO STREET, OFFLOAD, TURN RIGHT INTO UMPHAFA STREET, OFFLOAD, TURN LEFT AND RIGHT INTO RETHUSASECHABA TUCK SHOP, OFFLOAD, PROCEED TO THANDABANTU TUCK SHOP OFFLOAD, MAKE A U-TURN TURN AT PAULINE TACK SHOP, TURN LEFT INTO M20, PROCEED AND TURN RIGHT INTO BLCKS UU AND WW, PROCEED STRAIGHT INTO BUITEKANT STREET, PROCEED AND CROSS COMMISSIONER STREET, PROCEED AND TURN LEFT INTO RIETGAT MAIN TAXI RANK. OFFLOAD AND LOAD.

7.1.1.1 RIET-GAT TAXI RANK (MABOPANE) (Origin), PRETORIA BLOED STREET RETAIL PARK MAIN TAXI RANK (Destination) - GPTSH(SOLLDTA)3507.A1(1001KJ1001MX00056717)ALTERNATIVE: FROM RIETGAT MAIN TAXI RANK, LOAD, TURN RIGHT INTO BUITERKANT STREET, PROCEEED, TURN LEFT INTO COMMISIONER STREET, PROCEED STRAIGHT INTO R80, TURN LEFT INTO MOPANE ROAD, TURN RIGHT INTO SOUTPAN ROAD (M35), OFFLOAD, PROCEEED TO ONDERSTERPOORT HOSPITAL, OFFLOAD, TURN LEFT INTO R556, PROCEED AND TURN RIGHT INTO M1, PROCEED AND PASS PRETORIA ROAD, DROP OFF AND LOAD, PROCEED AND TURN RIGHT INTO PAUL KRUGER STREET, DROP OFF AND LOAD, PROCEED AND TURN LEFT INTO VERMEULIN STREET, OFFLOAD, TURN LEFT INTO VAN DER WALT STREET, OFFLOAD, TURN RIGHT

RIGHT INTO BLOED STREET RETAIL PARK MAIN TAXI RANK, DROP OFF AND LOAD.

INTO BOOM STREET, OFFLOAD, TURN RIGHT INTO PRINSLOO STREET, OFFLOAD, PROCEED AND TURN

RETURN[.]

FROM BLOED STREET MAIN TAXI RANK, LOAD, TURN RIGHT INTO BLOED STREET, TURN RIGHT INTO PAUL KRUGER STREET, PROCEED STRAIGHT INTO MANSFIELD ROAD OR PAUL KRUGER STREET, PROCEED STRAIGHT INTO DF MALAN ROAD, TURN LEFT INTO R566, TURN RIGHT INTO M35 SOUTPAN ROAD, OFFLOAD, TURN LEFT INTO MOPANE ROAD, OFFLOAD, TURN RIGHT INTO COMMISIONER STREET, OFFLOAD, PROCEED AND TURN RIGHT INTO BUITERKANT STREET OFFLOAD, PROCEED AND TURN LEFT INTO RIETGAT MAIN TAXI RANK.

ALTERNATIVE RETURN:

FROM BLOED STREET MAIN TAXI RANK, LOAD, TURN RIGHT INTO BLOED STREET, TURN RIGHT INTO PAUL KRUGER STREET, PROCEED STRAIGHT INTO MANSFIELD ROAD OR PAULKRUGER STREET, PROCEED STRAIGHT INTO DF MALAN ROAD, TURN LEFT INTO R566, PROCEED STRAIGHT AND TURN LEFT INTO R80, PROCEED STRAIGHT INTO COMMISINER STREET, OFFLOAD, TURN RIGHT INTO BUITERKANT STREET, OFFLOAD, PROCEED AND TURN LEFT INTO RIETGAT MAIN TAXI RANK.

7.1.1.1 SOSHANGUVE RIETGAT MAIN TAXI RANK (Origin), SOSHANGUVE BLOCK NN (Destination) -GPTSH(SOLLDTA)3508(1001OK10020200056720)FROM SOSHANGUVE RIETGAT MAIN TAXI RANK, LOAD, TURN LEFT INTO BUITEKANT STREET, PROCEED AND TURN LEFT INTO MASHAMAITE ROAD, TURN RIGHT INTO BUS DEPOT ROAD, TURN LEFT INTO BLOCK NN, DROP OFF AND LOAD,

RETURN

FROM SOSHANGUVE BLOCK NN, LOAD, TURN RIGHT INTO LUCAS MANGOPE HIGH-WAY, DROP OFF AND LOAD, TURN RIGHT INTO BUITEKANT STREET, TURN RIGHT INTO SOSHANGUVE RIETGAT MAIN TAXI RANK.

7.1.1.1 RIET-GAT TAXI RANK (MABOPANE) (Origin), SOSHANGUVE BLOCK F, G AND H. (TRANSFER) (Destination) -GPTSH(SOLLDTA)3511(1001KJ10020W00056722)3511 FROM REITGAT MAIN TAXI RANK, LOAD, TURN RIGHT INTO BUITERKANT STREET, DROP OFF AND LOAD, TURN LEFT INTO GARDEN CENTER ROAD, OFFLOAD AND LOAD, PROCEED BETWEEN BLOCK AA AND F, OFFLOAD AND LOAD, TURN LEFT INTO TOTAL GARAGE ROAD, OFFLOAD AND LOAD, TURN RIGHT INTO HALALA ROAD, DROP OFF AND LOAD, PROCEED AND TURN RIGHT INTO COLLEGE ROAD, PROCEED UNTIL TRANSFER, OFFLOAD AND LOAD.

RETURN BACK THE SAME ROUTE

7.1.1.2 RIET-GAT TAXI RANK (MABOPANE) (Origin), SOSHANGUVE BLOCK NN (Destination) -GPTSH(SOLLDTA)3512.A1(1001KJ1002000057152)ALTERNATIVE:A1 FROM SOSHANGUVE RIETGAT MAIN TAXI RANK, LOAD, PROCEED STRAIGHT INTO CARAVAN ROAD, OFFLOAD AND LOAD, TURN LEFT BETWEEN BLOCK BB AND DD, OFFLOAD AND LOAD, TURN RIGHT INTO BLOCK DD, OFFLOAD AND LOAD, PROCEED AND MAKE A U-TURN AT END OF ROAD CIRCLE, DROP OFF AND LOAD,

RETURN

FROM BLOCK DD END OF ROAD CIRCLE, PROCEED AND TURN RIGHT BETWEEN BLOCK DD AND BB, OFFLOAD AND LOAD, PROCEED AND TURN LEFT INTO MASHAMAITE GARAGE ROAD, OFFLOAD AND LOAD, PROCEED AND TURN LEFT INTO BUITERKANT STREET, PROCEED AND TURN RIGHT INTO RIETGAT MAIN TAXI RANK, OFFLOAD AND LOAD.

7.1.1.2 SOSHANGUVE RIETGAT MAIN TAXI RANK (Origin), polokwane pick `n pay taxi rank (Pietersburg) (Destination) -GPTSH(SOLLDTA)3525.A1.INP(1001OK520AJX10119561)FROM RIETGAT TAXI RANK LOAD, TURN LEFT INTO

BUITEKANT STREET, TURN RIGHT INTO MASHMAID STREET, PROCEED STRAIGHT AND TURN LEFT INTO OUTLINE ROAD, PROCEED AND TURN RIGHT INTO LUCAS MANGOPE ROAD, PROCEED STRAIGHT UNTIL HAMMANSKRAAL, PROCEED STRAIGHT ON LUCAS MANGOPE TURN RIGHT INTO TEMBA SHOPPING COMPLEX AND TURN RIGHT AN DPROCEED STRAIGHT SND TURN LEFT INTO R101, PASS MOKOPONG, PROCEED STRAIGHT ON MOKOPANE ON THABO MBEKI ROAD, PROCEED STRAIGHT ON R101 UNTIL POLOKWANE TURN LEFT INTO BOK STREET PROCEED STRAIGHT AND TURN RIGHT INTO RISSIK STREET, TURN RIGHT INTO PAUL KRUGER STREET UNTIL POLOKWANE PICK'N PAY TAXI RANK DROP OFF AND LOAD AND RETURN BACK SAME ROUTE TO RIETGAT TAXI RANK.

- 7.1.1.2 SOSHANGUVE RIETGAT MAIN TAXI RANK (Origin), polokwane pick 'n pay taxi rank (Pietersburg) (Destination) -GPTSH(SOLLDTA)3525.A2.INP(1001OK520AJX10119562)FROM RIETGAT TAXI RANK LOAD, TURN LEFT INTO BUITEKANT STREET, TURN LEFT INTO COMMISIONER STREET, TURN LEFT INTI MOPANE STREET TUTN LEFT INTO ROOIVAAL ROAD, TURN LEFT INTO BUILT ROAD, TURN LEFT INTO LESHOF ROAD, TURN LEFT INTO WARMBATH ROAD TURN LEFT INTO MARRY HILL ROAD, TURN LEFT INTO N1 NORTH, PROCEED STRAIGHT INTO POLOKWANE PICK'N PAY TAXI RANK AND RETURN BACK SAME ROUTE TO RIETGAT TAXI RANK.
- 7.1.1.2 SOSHANGUVE RIETGAT MAIN TAXI RANK (Origin), polokwane pick 'n pay taxi rank (Pietersburg) (Destination) -GPTSH(SOLLDTA)3525.INP(10010K520AJX10119560)FROM RIETGAT TAXI RANK LOAD, TURN LEFT INTO BUITEKANT STREET, TURN RIGHT INTO MASHMAID STREET, PROCEED STRAIGHT AND TURN LEFT INTO OUTLINE ROAD, PROCEED AND TURN RIGHT INTO LUCAS MANGOPE ROAD, PROCEED STRAIGHT UNTIL HAMMANSKRAAL AND TURN RIGHT INTO SAPS COLLEGE ROAD AND TURN RIGHT INTO R101, TURN LEFT INTO SECOND ROBOTS, PROCEED STRAIGHT AND TURN LEFT INTO N1 NORTH, PROCEED STRAIGHT AND PASS MANZOLE, MANTSOLE, OFF RAMP INTO MOKGOPONG, ON R101, PROCEED STRAIGHT ON MOKOPANE ON THABO MBEKI ROAD, PROCEED STRAIGHT INTO RISSIK STREET,TURN RIGHT INTO PAUL KRUGER STREET UNTIL POLOKWANE PICK'N PAY TAXI RANK DROP OFF AND LOAD AND RETURN BACK SAME ROUTE TO RIETGAT TAXI RANK.
- 7.1.1.2 RIET-GAT TAXI RANK (MABOPANE) (Origin), SOSHANGUVE BLOCK K, L AND M ENDING AT CIRCUIT OFFICE (Destination) - GPTSH(SOLLDTA)3501.A4(1001KJ10020X00056674)ALTERNATIVE:A4 FROM RIETGAT MAIN TAXI RANK, LOAD, TURN RIGHT INTO BUITERKANT STREET, PROCEED AND TURN RIGHT UNTIL BLOCK K (POWER STATION) PROCEED WITHIN BLOCK K, PROCEED AND PASS MASHIGO FUNERAL UNDERTAKER, PROCEED TURN RIGHT AT KALALA SHOPPING CENTRE (HILTOP), PROCEED STRAIGHT UNTIL T.JUNCTION AND TURN LEFT INTO T.U.T ROAD, TURN RIGHT AND PROCEED TOWARDS T.U.T MAIN GATE, PROCEED AND TURN LEFT INTO PHILLIP ROAD, DROP OFF AND LOAD, TURN RIGHT INTO BLOCK V V, PROCEED WITHIN BLOCK V V, TURN RIGHT INTO PHILLIP ROAD, PROCEED UNTIL TRANSFER ROAD, DROP OFF AND LOAD,

PROCEED STRAIGHT AND RETURN BACK TO RIERGAT MAIN TAXI RANK.

7.1.1.2 RIET-GAT TAXI RANK (MABOPANE) (Origin), SOSHANGUVE BLOCK K, L AND M ENDING AT CIRCUIT OFFICE (Destination) - GPTSH(SOLLDTA)3501.A3(1001KJ10020X00056672)ALTERNATIVE:3 FROM RIETGAT MAIN TAXI RANK, LOAD, TURN RIGHT INTO BUITERKANT STREET, PROCEED AND TURN RIGHT INTO BLOCK K, DROP OFF AND LOAD, PROCEED STRAIGHT INTO BLOCK M, DROP OFF AND LOAD, PROCEED UNTIL SOSHANGUVE TSHWANE UNIVERSITY OF TECHNOLOGY, DROP OFF AND LOAD, TURN RIGHT INTO T.U.T ROAD, PROCEED UNTIL CIRCUIT OFFICE, DROP OFF AND LOAD.

RETURN:

FROM CIRUIT OFFICE, LOAD, PROCEED STRAIGHT UNTIL T.U.T MAIN GATE, DROP OFF AND LOAD, PROCEED AND TURN RIGHT INTO PHILLIP ROAD, TURN RIGHT INTO BLOCK V V, PROCEED WITHIN BLOCK V V, TURN RIGHT INTO PHILLIP ROAD, PROCEED UNTIL TRANSFER ROAD, DROP OFF AND LOAD, PROCEED STRAIGHT AND RETURN BACK TO RIERGAT MAIN TAXI RANK.

- 7.1.1.2 SOSHANGUVE RIETGAT MAIN TAXI RANK (Origin), Giyani Taxi Rank (Destination) -GPTSH(SOLLDTA)3526.INP(1001OK520AJX10119563)FROM RIETGAT TAXI RANK LOAD, TURN TURN LEFT INTO BUITEKANT STREET, TURN RIGHT INTO MASHMAID STREET, PROCEED STRAIGHT AND TURN LEFT INTO OUTLINE ROAD, PROCEED AND TURN RIGHT INTO LUCAS MANGOPE ROAD, PROCEED STRAIGHT UNTIL HAMMANSKRAAL AND TURN RIGHT INTO SAPS COLLEGE ROAD AND TURN RIGHT INTO R101, TURN LEFT INTO SECOND ROBOTS, PROCEED STRAIGHT AND TURN LEFT INTO N1 NORTH, PROCEED STRAIGHT AND PASS MANZOLE, MANTSOLE, OFF RAMP INTO MOKGOPONG, ON R101, PROCEED STRAIGHT ON MOKOPANE ON THABO MBEKI ROAD,PROCEED STRAIGHT ON R101 UNTIL POLOKWANE, PROCEED STRIGHT IN GROBLER STREET, TURN LEFT INTO MOEKETSI ROAD, PROCEED STRIGHT INTO MAPALOLE AND PROCEED STRAIGHT INTO MAPAPATI VILLAGE, TURN RIGHT INTO GIYANE TAXI RANK LOFF LOAD AND LOAD AND RETURN BACK SAME ROUTE TO RIETGAT TAXI RANK.
- 7.1.1.2 SOSHANGUVE RIETGAT MAIN TAXI RANK (Origin), Kwamhlanga NU (Kwamahlanga) (Destination) -

GPTSH(SOLLDTA)3527(10010K8201D510119564)3527 FROM RIETGAT TAXI RANK LOAD TURN RIGHT INTO BUITEKANT STREET TURN LEFT INTO COMMISIONER TURNLEFT INTO MOPANE ROAD, TURN RIGHT INTO M35 SOUTPAN ROAD, TRUN LEFT INTO ROOIVAAL ROAD, TURN LEFT INTI WARMBATH ROAD, TURN LEFT INTO VAALMASDAL ROAD AND PASS VAALMANSDAL MILITARY BASE, PROCEED STRAIGHT AND TURN RIGHT INTO 573 ROAD MOLOTO ROAD, PROCEED STRAIGHT AND PASS MOLOTO PROCEED AND TURN INTO KWAMHLANGA TAXI RANK FROP OFF AND LOAD AND RETURN BACK SAME ROUTE TO RIETGAT TAXI RANK.

7.1.1.2 RIET-GAT TAXI RANK (MABOPANE) (Origin), PRETORIA BLOED STREET RETAIL PARK MAIN TAXI RANK (Destination) - GPTSH(SOLLDTA)3507(1001KJ1001MX00056716)FROM RIETGAT MAIN TAXI RANK, LOAD, TURN RIGHT INTO BUITERKANT STREET, PROCEEED AND TURN LEFT INTO COMMISIONER STREET, PROCEED STRAIGHT INTO R80, TURN LEFT INTO MOPANE ROAD, TURN RIGHT INTO SOUTPAN ROAD (M35), OFFLOAD, PROCEEED TO ONDERSTERPOORT HOSPITAL, OFFLOAD, TURN LEFT INTO R566, PROCEED AND TURN RIGHT INTO M1 SOUTH, PROCEED TO PRETORIA ROAD, DROP OFF AND LOAD, PROCEED AND TURN RIGHT INTO PAUL KRUGER STREET, OFFLOAD AND LOAD, TURN LEFT INTO BOOM STREET, OFFLOAD, TURN RIGHT INTO PRINSLOO STREET, OFFLOAD, TURN RIGHT INTO BLOED STREET, PROCEED AND TURN RIGHT INTO STREET MAIN TAXI RANK, DROP OFF AND LOAD.

RETURN:

FROM BLOED STREET MAIN TAXI RANK, LOAD, TURN RIGHT INTO BLOED STREET, TURN RIGHT INTO PAUL KRUGER STREET, PROCEED STRAIGHT INTO MANSFIELD ROAD OR PAULKRUGER STREET, OFFLOAD, PROCEED AND STRAIGHT INTO DF MALAN ROAD, TURN LEFT INTO R566, TURN RIGHT INTO M35 (SOUTPAN ROAD), OFFLOAD, TURN LEFT INTO MOPANE ROAD, OFFLOAD, TURN RIGHT INTO COMMISIONER STREET, OFFLOAD, PROCEED AND TURN RIGHT INTO BUITERKANT STREET, OFFLOAD, PROCEED AND TURN LEFT INTO RIETGAT MAIN TAXI RANK.

7.1.1.2 RIET-GAT TAXI RANK (MABOPANE) (Origin), BELLE OMBRE STATION MAIN TAXI RANK (Destination) -GPTSH(SOLLDTA)3506.A1(1001KJ1001RA00056715)ALTERNATIVE: FROM RIETGAT MAIN TAXI RANK, LOAD, TURN RIGHT INTO BUITERKANT STREET, PROCEED AND TURN LEFT INTO COMMISIONER STREET, PROCEED STAIGHT INTO R80, OFF RAMP AND TURN LEFT INTO BREMMER STREET, OFFLOAD, PROCEED AND TURN LEFT INTO MOOT STREET, OFFLOAD, TURN RIGHT INTO DF MALAN ROAD, OFFLOAD, PROCEED AND TURN LEFT INTO BOOM STREET, OFFLOAD, PROCEED AND TURN LEFT INTO COWIE STREET, PROCEED AND TURN RIGHT INTO BELLE OMBRE STATION MAIN TAXI RANK, DROP OFF AND LOAD.

RETURN:

FROM BELLE OMBRE MAIN TAXI RANK, LOAD, TURN LEFT INTO COWIE STREET, TURN RIGHT INTO BLOED STREET, PROCEED AND TURN RIGHT INTO DF MALAN ROAD, TURN LEFT INTO MABOPANE HIGH-WAY (R80), PROCEED STAIGHT INTO COMMISIONER STREET, OFFLOAD, PROCEED AND TURN RIGHT INTO BUITERKANT STREET, OFFLOAD, PROCEED AND TURN LEFT INTO RIETGAT MAIN TAXI RANK, DROP OFF AND LOAD.

7.1.1.3 RIET-GAT TAXI RANK (MABOPANE) (Origin), PRETORIA BELLE OMBRE MAIN TAXI RANK (Destination) -GPTSH(SOLLDTA)3506(1001KJ1001R800056714)FROM RIETGAT MAIN TAXI RANK, LOAD, TURN RIGHT INTO BUITERKANT STREET, PROCEED AND TURN LEFT INTO COMMISIONER STREET, PROCEED STRAIGHT INTO R80, OFF RAMP AND TURN LEFT INTO BREMMER STREET, OFFLOAD, PROCEED AND TURN LEFT INTO MOOT STREET, OFFLOAD, TURN RIGHT INTO DF MALAN ROAD, OFFLOAD, PROCEED AND TURN LEFT INTO BOOM STREET, OFFLOAD, PROCEED AND TURN LEFT INTO PORTGITER STREET, OFFLOAD, PROCEED AND TURN RIGHT INTO BELLE OMBRE PLAZA MAIN TAXI RANK, DROP OFF AND LOAD.

RETURN :

FROM BELLE OMBRE PLAZA MAIN TAXI RANK, LOAD, PROCEED STRAIGHT INTO SCHUBARD STREET, TURN RIGHT INTO BLOED STREET, PROCEED AND TURN RIGHT INTO DF MALAN ROAD, PROCEED AND TURN LEFT INTO R80, PROCEED STRAIGHT INTO COMMISSIONER STREET, OFFLOAD, PROCEED AND TURN RIGHT INTO BUITERKANT STREET, OFFLOAD, PROCEED AND TURN LEFT INTO RIETGAT MAIN TAXI RANK.

7.1.1.3 RIET-GAT TAXI RANK (MABOPANE) (Origin), PRETORIA BLOED STREET RETAIL PARK MAIN TAXI RANK (Destination) - GPTSH(SOLLDTA)3505.A2(1001KJ1001MX00056712)ALTERNATIVE: FROM RIETGAT MAIN TAXI RANK, LOAD, TURN RIGHT INTO BUITERKANT STREET, PROCEED AND TURN LEFT INTO COMMISIONER STREET, PROCEED STRAIGHT INTO R80, PROCEED STRAIGHT AND TURN RIGHT INTO DF MALAN, TURN LEFT INTO BOOM STREET, DROP OFF, TURN RIGH INTO SCHURBAT STREET, DROP OFF ONLY, TURN LEFT INTO VERMEULEN STREET, DROP OFF, PROCEED STRAIGHT AND TURN LEFT INTO BEATRIX STREET, DROP OFF, TURN RIGHT INTO DR SAVAGE ROAD, DROP OFF, PROCEED AND TURN RIGHT INTO BLOED STREET, DROP OFF, PROCEED AND TURN RIGHT INTO BLOED STREET MAIN TAXI RANK, DROP OFF AND LOAD.

RETURN :

FROM BLOED MAIN TAXI RANK, LOAD, TURN RIGHT INTO BLOED STREET, TURN RIGHT INTO DF MALAN ROAD, TURN LEFT INTO R80, PROCEED STRAIGHT INTO COMMISSIONER STREET, PROCEED AND TURN RIGHT INTO

BUITERKANT STREET, PROCEED AND TURN LEFT IINTO RIETGAT MAIN TAXI RANK. DROP OFF.

7.1.1.3 RIET-GAT TAXI RANK (MABOPANE) (Origin), PRETORIA BLOED STREET RETAIL PARK MAIN TAXI RANK (Destination) - GPTSH(SOLLDTA)3505.A3(1001KJ1001MX00056713)ALTERNATIVE : FROM RIETGAT MAIN TAXI RANK, LOAD, TURN RIGHT INTO BUITERKANT STREET, PROCEED AND TURN LEFT INTO COMMISIONER STREET, PROCEED UNTIL R80, PROCEED STRAIGHT AND TURN RIGHT INTO DF MALAN ROAD, TURN LEFT INTO BOOM STREET, OFFLOAD, TURN RIGHT INTO SCHURBAT STREET, DROP OFF ONLY, TURN LEFT INTO VERMEULEN STREET, OFFLOAD, PROCEED AND TURN LEFT INTO BEATRIX STREET, OFFLOAD, PROCEED AND TURN LEFT INTO PROES STREET, OFFLOAD, TURN RIGHT INTO DU TOIT STREET, OFFLOAD, PROCEED STRAIGHT AND JOIN BLOED STREET, TURN RIGHT INTO BLOED STREET MAIN TAXI RANK. DROP OFF AND LOAD.

RETURN :

FROM BLOED MAIN TAXI RANK, LOAD, TURN RIGHT INTO BLOED STREET, TURN RIGHT INTO DF MALAN ROAD, TURN LEFT INTO R80, PROCEED STRAIGHT INTO COMMISSIONER STREET, PROCEED AND TURN RIGHT INTO BUITERKANT STREET, PROCEED AND TURN LEFT IINTO RIETGAT MAIN TAXI RANK. DROP OFF.

7.1.1.3 RIET-GAT TAXI RANK (MABOPANE) (Origin), AKASIA STATION MAIN TAXI RANK (Destination) -GPTSH(SOLLDTA)3503(1001KJ10020Y00056685)FROM RIETGAT MAIN TAXI RANK, LOAD, TURN RIGHT INTO BUITEKANT STREET, PROCEED AND PASS COMMISIONER STREET, TURN RIGHT INTO RUTH FIRST STREET, TURN LEFT INTO M17, TURN LEFT INTO M20 (HEBRON ROAD), PROCEED AND TURN RIGHT INTO M20 (ROSSLYN ROAD), TURN RIGHT INTO PIET PRETORIUS STREET, PROCEED AND TURN LEFT INTO DE-WAAL STREET, TURN RIGHT INTO DOREEN LAAN STREEET, PROCEED AND TURN LEFT INTO FRED OTTO STREET, PROCEED AND ENTER AKASIA STATION MAIN TAXI RANK, DROP OFF AND LOAD.

RETURN USING SAME ROUTE

7.1.1.3 RIET-GAT TAXI RANK (MABOPANE) (Origin), SOSHANGUVE BLOCK HH (Destination) -GPTSH(SOLLDTA)3510(1001KJ10021100056710)FROM RIETGAT MAIN TAXI RANK, LOAD, TURN LEFT INTO BUITEKANT STREET, PROCEED TO BLOCK IA TO FF, DROP OFF AND LOAD, PROCEED TO BLOCK LL AND GG, OFFLOAD AND LOAD, PROCEED TO BLOCK JJ AND HH, DROP OFF AND LOAD, TURN RIGHT INTO BLOCK HH, DROP OFF AND LOAD,

RETURN:

FROM SOSHANGUVE BLOCK HH, LOAD, PROCEED AND TURN LEFT INTO LERATO BOTTLE STORE ROAD, OFFLOAD AND LOAD, TURN LEFT INTO BUITEKANT STREET, LOAD AND OFFLOAD, PROCEED AND TURN RIGHT INTO RIETGAT MAIN TAXI RANK.

7.1.1.3 SOSHANGUVE RIETGAT MAIN TAXI RANK (Origin), SOSHANGUVE BLOCK F, G AND H. (TRANSFER) (Destination) -GPTSH(SOLLDTA)3501.A2(10010K10020W00056711)ALTERNATIVE : FROM REITGAT MAIN TAXI RANK, LOAD, TURN RIGHT INTO BUITEKANT STREET, TURN LEFT AT GARDEN CENTRE, PROCEED STRAIGHT AND TURN LEFT INTO TOTAL GARAGE ROAD, PROCEED AND TURN RIGHT INTO HALALA ROAD, TURN RIGHT INTO COLLEGE ROAD. PROCEED STRAIGHT UNTIL TRANSFER, DROP OFF AND LOAD ALONG THE ROUTE.

RETURN BACK THE SAME ROUTE TO RIETGAT MAIN TAXI RANK.

7.1.1.3 RIET-GAT TAXI RANK (MABOPANE) (Origin), ROSSLYN MAIN TAXI RANK (Destination) -

GPTSH(SOLLDTA)3502(1001KJ1001Q600056680)NO INFORMATION ON ARTA FORM FROM REITGAT MAIN TAXI RANK, LOAD, TURN RIGHT INTO BUITERKANT STREET, PROCEED AND PASS COMMISIONER STREET, TURN RIGHT INTO RUTH FIRST STREET, TURN LEFT INTO M17, TURN LEFT INTO M20 (HEBRON ROAD), PROCEED AND TURN RIGHT INTO M20 (ROSSLYN ROAD), TURN RIGHT INTO KITSHOFF STREET, DROP OFF ONLY, TURN LEFT INTO PIET RAUTERNBACH STREET, DROP OFF ONLY, TURN LEFT INTO R566, DROP OFF, TURN RIGHT INTO HARDIE MULLER STREET, DROP OFF, PROCEED AND TURN RIGHT INTO FRANCE DU TOIT STREET, DROP OFF, PROCEED UNTIL BMW FACTORY, DROP OFF, TURN RIGHT INTO COR DELFOS STREET, DROP OFF, TURN RIGHT INTO HENDRIC VAN ECK STREET, DROP OFF, PROCEED AND TURN RIGHT INTO ERNEST OPPENHEIMER STREET, DROP OFF, PROCEED AND TURN LEFT INTO HILIUM STREET, DROP OFF, PROCEED AND TURN RIGHT INTO M20 (ROSSLYN ROAD), PROCEED AND TURN RIGHT INTO PIET PRETORIUS STREET, PROCEED AND TURN RIGHT INTO M20 ROSSLYN ROAD), PROCEED AND TURN RIGHT INTO PIET PRETORIUS STREET, PROCEED AND TURN RIGHT INTO ROSSLYN MAIN TAXI RANK, DROP OFF AND LOAD. RETURN

FROM ROSSLYN MAIN TAXI RANK, TURN LEFT INTO PIET PRETORIUS STREET, TURN LEFT INTO M20 ROSSLYN ROAD, PROCEED AND TURN LEFT M20 (HEBRON ROAD), TURN RIGHT INTO M17, PROCEED AND TURN RIGHT INTO RUTH FIRST ROAD, TURN LEFT INTO BUITEKANT STREET, PROCEED STRAIGHT TO RIETGAT MAIN TAXI RANK DROP OFF AND LOAD. 7.1.1.3 SOSHANGUVE RIETGAT MAIN TAXI RANK (Origin), SOSHANGUVE BLOCK F, G AND H. (TRANSFER) (Destination) - GPTSH(SOLLDTA)3501.A1(1001OK10020W00056663)ALTERNATIVE :A1

FROM RIETGAT MAIN TAXI RANK, LOAD, PROCEED STRAIGHT INTO CARAVAN ROAD, TURN RIGHT INTO BLOCK AA, DROP OFF AND LOAD, PROCEED INTO NYATHIKAZI ROAD. DROP OFF AND LOAD, PROCEED AND TURN LEFT INTO BUITEKANT STREET, DROP OFF AND LOAD, TURN LEFT INTO F WEST ROAD, DROP OFF AND LOAD, PROCEED STRAIGHT AND TURN LEFT INTO OLD OFFICE ROAD, AT 3 WAY STOP TURN LEFT INTO TOTAL GARAGE ROAD BLOCK F, PROCEED STRAIGHT BETWEEN BLOCK F AND H, PROCEED STRAIGHT PASS FALALA UNTIL ENGEN GARAGE, BLOCK CC. RETURN BACK LOADING AND OFFLOADING, TURN LEFT INTO VILAKAZI ROAD, PROCEED STRAIGHT AND TURN RIGHT INTO COLLEGE ROAD PROCEED STRAIGHT UNTIL TRANSFER, DROP OFF AND LOAD ALONG THE ROUTE.

7.1.1.3 SOSHANGUVE RIETGAT MAIN TAXI RANK (Origin), SOSHANGUVE BLOCK F, G AND H. (TRANSFER) (Destination) -GPTSH(SOLLDTA)3501(1001OK10020W00056661)FROM RIETGAT MAIN TAXI RANK, LOAD, TURN RIGHT INTO BUITEKANT STREET, TURN LEFT INTO F WEST ROUTE, PROCEED STRAIGHT, TURN LEFT INTO OLD OFFICE ROAD, AT 3 WAY STOP TURN LEFT INTO TOTAL GARAGE ROAD BLOCK F, PROCEED STRAIGHT BETWEEN BLOCK F AND H, PROCEED STRAIGHT PASS FALALA UNTIL ENGEN GARAGE, BLOCK CC. RETURN BACK LOADING AND OFFLOADING, TURN LEFT INTO VILAKAZI ROAD, PROCEED STRAIGHT AND TURN RIGHT INTO COLLEGE ROAD PROCEED STRAIGHT UNTIL TRANSFER, DROP OFF AND LOAD ALONG THE ROUTE.

RETURN BACK THE SAME ROUTE TO RIETGAT MAIN TAXI RANK.

7.1.1.3 RIET-GAT TAXI RANK (MABOPANE) (Origin), PRETORIA BLOED STREET RETAIL PARK MAIN TAXI RANK (Destination) - GPTSH(SOLLDTA)3505.A5(1001KJ1001MX00056709)ALTERNATIVE :A5 FROM RIETGAT MAIN TAXI RANK, LOAD, TURN RIGHT INTO BUITERKANT STREET, PROCEED AND TURN LEFT INTO COMMISIONER STREET, PROCEED STRAIGHT INTO R80, PROCEED AND OFF-RAMP LEFT INTO BREMMER STREET, OFFLOAD, PROCEED AND TURN LEFT INTO MOOT STREET, OFFLOAD, TURN RIGHT INTO DF MALAN ROAD, OFFLOAD, PROCEED AND TURN LEFT INTO BOOM STREET, OFFLOAD, PROCEED AND TURN RIGHT INTO PRINSLO STREET, OFFLOAD, TURN RIGHT INTO BLOED STREET, PROCEED AND TURN RIGHT INTO BLOED STREET MAIN TAXI RANK.

RETURN :

FROM BLOED MAIN TAXI RANK, LOAD, TURN RIGHT INTO BLOED STREET, TURN RIGHT INTO DF MALAN ROAD, TURN LEFT INTO R80, PROCEED STRAIGHT INTO COMMISSIONER STREET, PROCEED AND TURN RIGHT INTO BUITERKANT STREET, PROCEED AND TURN LEFT IINTO RIETGAT MAIN TAXI RANK. DROP OFF.

7.1.1.4 RIET-GAT TAXI RANK (MABOPANE) (Origin), PRETORIA BLOED STREET RETAIL PARK MAIN TAXI RANK (Destination) - GPTSH(SOLLDTA)3505.A4(1001KJ1001MX00056702)ALTERNATIVE:A4 FROM RIETGAT MAIN TAXI RANK, LOAD, TURN RIGHT INTO BUITERKANT STREET, PROCEED AND TURN LEFT INTO COMMISIONER STREET, PROCEED STRAIGHT INTO R80, PROCEED AND TURN RIGHT INTO DF MALAN ROAD, TURN LEFT INTO BOOM STREET, OFFLOAD, PROCEED AND TURN RIGHT INTO PAUL KRUGER, OFFOAD, TURNLEFT INTO VERMEULIN STREET, OFFLOAD, TURN LEFT INTO VANDER WALT STREET, OFFLOAD, TURN RIGHT INTO BOOM STREET, OFFLOAD, TURN RIGHT INTO PRINSLO STREET, PROCEED AND TURN RIGHT INTO BLOED STREET RATEIL PARK MAIN TAXI RANK.

RETURN :

FROM BLOED MAIN TAXI RANK, LOAD, TURN RIGHT INTO BLOED STREET, TURN RIGHT INTO DF MALAN ROAD, TURN LEFT INTO R80, PROCEED STRAIGHT INTO COMMISSIONER STREET, PROCEED AND TURN RIGHT INTO BUITERKANT STREET, PROCEED AND TURN LEFT IINTO RIETGAT MAIN TAXI RANK. DROP OFF.

7.1.1.4 RIET-GAT TAXI RANK (MABOPANE) (Origin), WONDERPARK SHOPPING COMPLEX TAXI RANK (Destination) -GPTSH(SOLLDTA)3504(1001KJ1001UM00056697)FROM RIETGAT MAIN TAXI RANK, LOAD, TURN RIGHT INTO BUITEKANT STREET, PROCEED AND PASS COMMISIONER STREET, TURN RIGHT INTO RUTH FIRST STREET, TURN LEFT INTO M17, TURN LEFT INTO M20 (HEBRON ROAD), PROCEED AND TURN RIGHT INTO M20 (ROSSLYN ROAD), TURN RIGHT INTO PIET PRETORIUS STREET, PROCEED AND TURN LEFT INTO DE-WAAL STREET, TURN RIGHT INTO DOREEN LAAN STREEET, TURN LEFT INTO FIRST AVENUE, TURN RIGHT INTO REGINALD LAAN STREET, TURN LEFT INTO DALE LAAN, DROP OFF AND LOAD, PROCEED TO AKASIA MUNICIPALITY OFFICES, OFFLOAD AND LOAD, TURN RIGHT INTO HENDRICK STREET, TURN LEFT INTO WONDERPARK SHOPPING COMPLEX, OFFLOAD AND LOAD.

RETURN BACK USING THE SAME ROUTE.

7.1.1.4 RIET-GAT TAXI RANK (MABOPANE) (Origin), SOSHANGUVE EXTENTION 1 (Destination) -

GPTSH(SOLLDTA)3523.A2(1001KJ10021D00056745)ALTERNATIVE:

FROM RIETGAT MAIN TAXI RANK, LOAD, TURN RIGHT INTO BUITERKANT STREET, TURN RIGHT INTO RUTH FIRST ROAD, TURN LEFT INTO M17, TURN RIGHT AT FOURWAY STOP, PROCEED AND ENTER EXTENTION 1, DROP OFF AND LOAD,

RETURN:

FROM SOSHANGUVE EXTENSION 1, LOAD, PROCEED STRAIGHT INTO HEBRON ROAD, OFFLOAD AND LOAD, PROCEED AND TURN LEFT INTO M17, PROCEED AND TURN RIGHT INTO RUTH FIRST ROAD, PROCEED AND TURN LEFT INTO BUITEKANT STREET, PROCEED AND TURN LEFT INTO RIETGAT MAIN TAXI RANK,

7.1.1.4 RIET-GAT TAXI RANK (MABOPANE) (Origin), PRETORIA BLOED STREET RETAIL PARK MAIN TAXI RANK (Destination) - GPTSH(SOLLDTA)3505.A1(1001KJ1001MX00056690)A1 ALTERNATIVE:A1 FROM RIETGAT MAIN TAXI RANK, LOAD, TURN RIGHT INTO BUITERKANT STREET, PROCEED AND TURN LEFT INTO COMMISIONER STREET, PROCEED STRAIGHT INTO R80, PROCEED STRAIGHT AND TURN RIGHT INTO DF MALAN ROAD, TURN LEFT INTO BOOM STREET, OFFLOAD, TURN RIGHT INTO SCHUBARD STREET, OFFLOAD, TURN LEFT INTO VERMEULEN STREET, OFFLOAD, TURN LEFT INTO DU TOIT STREET, OFFLOAD, PROCEED AND TURN LEFT INTO BLOED STREET, OFFLOAD, PROCEED AND TURN RIGHT INTO BLOED STREET RETAIL PARK MAIN TAXI RANK, DROP OFF AND LOAD.

RETURN :

FROM BLOED MAIN TAXI RANK, LOAD, TURN RIGHT INTO BLOED STREET, TURN RIGHT INTO DF MALAN ROAD, TURN LEFT INTO R80, PROCEED STRAIGHT INTO COMMISSIONER STREET, PROCEED AND TURN RIGHT INTO BUITERKANT STREET, PROCEED AND TURN LEFT IINTO RIETGAT MAIN TAXI RANK. DROP OFF.

7.1.1.4 RIET-GAT TAXI RANK (MABOPANE) (Origin), PRETORIA BLOED STREET RETAIL PARK MAIN TAXI RANK (Destination) - GPTSH(SOLLDTA)3505(1001KJ1001MX00056687)FROM RIETGAT MAIN TAXI RANK, LOAD, TURN RIGHT INTO BUITERKANT STREET, PROCEED AND TURN LEFT INTO COMMISIONER STREET, PROCEED STRAIGHT INTO R80, PROCEED STRAIGHT AND TURN RIGHT INTO DF MALAN ROAD, TURN LEFT INTO BOOM STREET, OFFLOAD, TURN RIGH INTO SCHURBAT STREET, DROP OFF ONLY, TURN LEFT INTO VERMEULEN STREET, DROP OFF, TURN LEFT INTO VAN DER- WALT STREET, DROP OFF ONLY, TURN RIGHT INTO BOOM STREET, DROP OFF, TURN RIGHT INTO PRINSLO STREET, TURN RIGHT INTO BLOED STREET, PROCEED AND TURN RIGHT INTO BLOED STREET RETAIL PARK MAIN TAXI RANK. DROP OFF AND LOAD.

RETURN :

FROM BLOED MAIN TAXI RANK, LOAD, TURN RIGHT INTO BLOED STREET, TURN RIGHT INTO DF MALAN ROAD, TURN LEFT INTO R80, PROCEED STRAIGHT INTO COMMISSIONER STREET, PROCEED AND TURN RIGHT INTO BUITERKANT STREET, PROCEED AND TURN LEFT IINTO RIETGAT MAIN TAXI RANK. DROP OFF.

7.1.1.4 RIET-GAT TAXI RANK (MABOPANE) (Origin), WONDERBOOM STATION MAIN TAXI RANK (Destination) -GPTSH(SOLLDTA)3524(1001KJ1001U300056747)FROM RIETGAT MAIN TAXI RANK, LOAD, TURN RIGHT INTO BUITERKANT STREET, TURN LEFT INTO COMMISIONER STREET, OFF- RAMP INTO R566 (ROSSLYN ROAD), TURN RIGHT INTO WILLEM KRUYWAGEL ROAD, DROP OFF AND LOAD, PROCEED AND TURN LEFT INTO DAAN DEWAT NEL ROAD, OFFLOAD AND LOAD, PROCEED AND TURN LEFT INTO GERRIET MARITZ STREET, OFFLOAD AND LOAD, PROCEED AND TO OK SHOPPING COMPLEX, OFFLOAD AND LOAD, PROCEED INTO GERITZ MARITZ STREET, OFFLOAD AND LOAD, TURN RIGHT INTO KOOS DELAREY STREET, OFFLAOD AND LOAD, TURN LEFT INTO RACHEL- DE BEER STREET, DROP OFF AND LOAD, PROCEED UNTIL WONDERBOOOM STATION MAIN TAXI RANK, DROP OFF AND LOAD.

RETURN:

FROM WONERBOOM MAIN TAXI RANK, LOAD, TURN RIGHT INTO RACHEL DE-BEER STREET, TURN LEFT INTO KOOS DELAREY ROAD, PROCEED AND TURN RIGHT INTO DAAN DE-WET NEL SREET, TURN LEFT INTO WILLEM KRYWAGEL ROAD, TURN RIGHT AND JOIN R566, PROCEED AND ON RAMP LEFT ONTO R80, PROCED INTO COMMISSIONER STREET, OFFLOAD, TURN RIGHT INTO BUITERKANT STREET, OFFLOAD, PROCEED AND TURN LEFT INTO RIETGAT MAIN TAXI RANK, OFFLOAD AND LAOD,

7.1.1.4 RIET-GAT TAXI RANK (MABOPANE) (Origin), SOSHANGUVE EXTENTION 10, 12 AND 13 (Destination) -GPTSH(SOLLDTA)3523.A1(1001KJ10021C00056744)ALTERNATIVE: FROM RIETGAT MAIN TAXI RANK, LOAD, TURN RIGHT INTO BUITERKANT STREET, TURN RIGHT INTO RUTH FIRST STREET, OFFLOAD AND LOAD, TURN LEFT INTO M17, OFFLOAD AND LOAD, PROCEED STRAIGHT BETWEEN BLOCK TT AND EXTENTION 1, OFFLOAD AND LOAD, PROCEED AND TURN LEFT IKNTO HEBRON ROAD, OFFLOAD AND LOAD, TURN LEFT INTO EXTENTION 13 AND 12, DROP OFF AND LOAD, PROCEED AND TURN LEFT INTO EXTENTION 10, DROP OFF AND LOAD, PROCEED AND TURN RIGHT INTO KGETHEGO DAY CARE CENTRE ROAD, OFFLOAD AND LOAD, PROCEED TO AYANDA DAY CARE CENTRE, OFFLOAD AND LOAD, RETURN BACK USING THE SAME ROUTE.

1) AOGPGP0120906 2) J.H. MOILA 7402185534089 0	 3) 34641 MONGNA STREET, MAMELODI EXTENTION 6, MAMELODI, 0122 Mamelodi Local Long Distance Taxi Association 		
4) not available New OL	5) 1 x 15 (Seating)		
6)	Gazette Number: GPGTSHW816 (13 Dec 2016)		

7.1.) Proposed List of Routes

7.1.1.) Minibus taxi-type service

7.1.1.1. DENNEBOOM STATION MAIN TAXI RANK (Origin), BELLE OMBRE MAIN TAXI RANK (Destination) -GPTSH(MALLDTA)2001.A1(1001MY1001R900056746)FROM DENNEBOOM STATION MAIN TAXI RANK, LOAD, TURN LEFT INTO TSAMAYA ROAD, PROCEED INTO STORMVOEL ROAD, PROCEED TO WATLOO STATION, OFFLOAD AND LOAD, PROCEED TO EERSTERUS STATION, OFFLOAD AND LOAD, PROCEED TO EASTLY SHOPPING CENTER, OFFLOAD AND LOAD, PROCEED AND TURN LEFT INTO C.R SWART AVENUE, PROCEED INTO MICHEAL BRINK STREET, PROCEED TO VILLERIA, DROP OFF AN DLOAD, PROCEED TO GEZINA, DROP OFF AND LOAD, PROCEED AND TURN LEFT INTO HVERWOERD 9TH AVENUE, DROP OFF AND LOAD, TURN RIGHT INTO DOCTOR SAVAGE ROAD, PROCEED TO HF VERWOERD HOSPITAL, DROP OFF AND LOAD, PROCEED AND TURN RIGHT INTO BLOED STREET, PROCEED TO PRINSLOO TAXI RANK, OFFLOAD, AND TURN RIGHT INTO JERUSALEM STREET, PROCEED AND TURN RIGHT INTO BOOM STREET, OFFLOAD, PROCEED TO MARABASTAD/BELLE OMBRE MAIN TAXI RANK, OFFLOAD AND LOAD,

RETURN ROUTE:

FROM MARABASTAD/BELLE OMBRE MAIN TAXI RANK, LOAD, TURN LEFT INTO BOOM STREET, TURN LEFT INTO VOORTEKKER ROAD, PROCEED AND TURN RIGHT INTO FREDERIKA STREET, OFFLOAD AND LOAD, TURN RIGHT INTO FRATES STRET, PROCEED AND TURN LEFT INTO MICHAEL BRINK STREET, OFFLOAD AND LOAD,...CONTINUE USING SAME ROUTE AS TAKEN WHEN COMING TO BELLE OMBRE, ALL THE WAY BACK TO DENNEBOOM STATIO MAIN TAXI RANK.

7.1.1.2. DENNEBOOM STATION MAIN TAXI RANK (Origin), Pretorius & Van Der Waldt (Pretorius & Van Der Waldt) (Destination) - GPTSH(MALLDTA)2002(1001MY1000L800056748)FROM DENNEBOOM STATION MAIN TAXI RANK, LOAD, TURN LEFT INTO MASAKHANE ROAD, PROCEED STRAIGHT INTO WATLOO ROAD, TURN RIGHT INTO PRETORIA STREET, PROCEED TO SILVERTON, OFFLOAD AND LOAD, PROCEED STRAIGHT INTO CHURCH STREET, OFFLOAD AND LOAD, PROCEED AND TURN RIGHT INTO VAN DER WALT STREET, OFFLOAD AND LOAD.

RETURN ROUTE:

FROM PRETORIA VAN DER WALT STREET INFORMAL TAXI, LOAD, TURN RIGHT INTO BOOM STREET, TURN RIGHT INTO PRINSLOO STREET, PROCEED AND TURN LEFT INTO CHURCH STREET,...PROCEED USING THE SAME ROUTE BACK TO DENNEBOOM STATION MAIN TAXI RANK.

7.1.1.3. MAHUBE VALLEY (MAMELODI EAST) (Origin), CENTURION CBD MAIN TAXI RANK (Destination) -GPTSH(MALLDTA)2114(1000PR1001U900195631)From Mahube Maxcity Taxi Rank turn left to Hans Strydjom Road proceed turn left into Hector Peterson Avenue proceed to Lusaka at Trafic Circle on Konyane Street offload and load and get back to Hector Peterson Road proceed into Hector Peterson Avenue proceed past Kgarara Avenue on the left proceed past Tepanyeko Avenue on the right proceed pick - up at corner at Tshukudu street next to Victory General Dealer proceed past Meetsee – A – Bophelo Primary School on the right proceed past Benjamin Seema street proceed past Maswanganye street proceed past Benjamin Seema street on the right proceed Shubane Street on the left past Napasadi Street on the right proceed past the clinic on the left past Ndwandwa Street on the right past Rev. Smith Street on the right turn left into Hans Strydjom proceed past Shilovane Street proceed past Mohwelere street / Hintercand Avenue and Vista University Campus on the right proceed past Hartherland Landfill Road on the left proceed past Nellmapuis on the right proceed past Alwyn street on the right proceed past Pretoria road (104) proceed and turn right into the N4 Pretoria highway past Gateway industrial park on the right proceed to Simon Vermooten drive off- ramp on the left past Rousseau road off - ramp on the left past Watermeyer street off -ramp on the left proceed past CSIR on the left and turn left into the (N1) Johannesburg proceed past the King highway bridge proceed past Meiring Nause (M6) off - ramp on the laft proceed past Lynnwood road off- ramp on the left past Garsfontein road bridge (M10) proceed past Rigel Avenue off-ramp on the left proceed past OR Tambo International Airport (21) proceed at (M18) Botha Avenue. From (N1) Johannesburg South proceed on (M18) Botha Avenue and turn right into Alexandra roads proceed past Jean Avenue proceed past Agri company offices on the right offload and load proceed and turn left into john Vooster Drive (M17) proceed past the engine garage on the right proceed past the highveld Spar shopping centre on the right offload and load proceed past Golf Estate on the left offload and load proceed past Golf Estate on the left offload and load past Damelin College on the right on the right and proceed past Nellmapius Raod and turn right into South downs Mall drop off and load proceed and back with John Vooster Drive (M17) to the CBD Taxi Rank, Centurion Drop Off. RETURN JOURNEY

Pick- up from the CBD Taxi Rank in Centurion turn right into Lechen Avenue and turn right into South Street past Continental Tyres and Tiger Wheel and tyre and turn right into Heuwel Street proceed and turn left into John Vooster Drive 0(M17) proceed past the Centurion gate Mall and turn left into (N1) Polokwane Highway and proceed in the same

route in reverse and drop - off Lusaka at the Traffic Circle on Kenyana street.

- 7.1.1.4. MAHUBE VALLEY (MAMELODI EAST) (Origin), Akasia (Northern Pretoria) (Destination) -
 - GPTSH(MALLDTA)2012A1(1000PR1201GG00195633)From Mamelodi East Taxi Rank (Mahube) turn left into Tsamaya Drive proceed at Balebogeng turn right into Cross Street proceed turn left into Ledwaba street proceed turn left into Sibande street proceed turn left into Tsomo Street proceed at the Traffic Circle turn left into Shabangu Street proceed at Maseko temporary allocated Taxi Rank load and turn right into Pitje Street proceed at Traffic Circle turn left into Sekhukhune Street proceed at Traffic Circle turn right into Kubone Street proceed at Traffic Circle turn left into Maphalla Street proceed at Traffic Circle load and turn left into Denneboom Drive proceed turn right at Stormvoel Road proceed turn right Jan Cotzee Street proceed at Spar Shopping Centre offload proceed at Baviaan Road turn right proceed turn left into Zambezi Drive using our original Road to Akasia and back.
- 7.1.1.5. MAMELODI DENNEBOOM TAXI RANK (Origin), Akasia (Northern Pretoria) (Destination) -GPTSH(MALLDTA)2012(1001KB1201GG00170129)MAMELODI TO WONDERPARK FROM MAMELODI EAST TAXI RANK(MAHUBE) TURN RIGHT INTO HANS STRYDJOM, TURN LEFT INTO BAVIAANSPOORT WEG, PROCEED INTO ZAMBESI DRIVE, PROCEED PASS KOLONADE SHOPPING COMPLEX OFFLOADING, PROCEED PASS SINOVILLE. OFFLOAD AND PROCEED PASS WONDERBOOM STATION, OFFLOAD AND TURN LEFT INTO GERITZ MARITZ STREET, PROCEED AND TURN LEFT INTO BRITS ROAD, PROCEED AND TURN RIGHT INTO WONDERPARK SHOPPING CENTRE. OFFLOAD AND LOAD, RETURN BACK TO MAMELODI EAST (MAHUBE) TAXI RANK USING THE SAME ROUTE.
- 7.1.1.6. MAMELODI DENNEBOOM TAXI RANK (Origin), Daveyton Square (Daveyton Square) (Destination) -GPTSH(MALLDTA) 2113(1001KB1000P610195630)From Mahube Maxcity Taxi Rank turn left into M8 proceed to Hans Strydom (Solomon Mahlangu) M10 road load and offload, pass Vista University load and offload proceed to Nellmaphius load and offload proceed to Trade Centre Six Fountains load and offload , proceed turn left into Graham road M6 (Onbekend), proceed pass Silverlakes offload and turn into R25 load and offload , proceed pass Wellbekend Police Station load and offload, turn left into R50 Delmas road proceed and turn right into Hollfontein road proceed into Ethwathwa proceed into Esselen street load and offload, proceed into the Circle turn left and proceed into SquareTaxi Rank load and offload using the same route back to Mamelodi Maxcity Taxi Rank.

On return:From Square Mall Taxi Rank turn right into Esselen street straight to the Circle Jan Heald street proceed straight to Kingsway road and turn right into Pretoria R51, proceed straight into M44 Bronkhorspruit road and turn left into Pamona M32, proceed straight into R24 and turn right, proceed into R21 to N1 North, proceed into N4 East ramp, proceed into Watermeyer off ramp North, proceed straight into Watloo road over Masakhane Bridge into Tsamaya turn right into Denneboom Taxi Rank load and offload, proceed into Tsamaya turn right and proceed to Mahube Maxcity Taxi Rank, turn back using the same route to Daveyton Square Taxi Rank.

From Square Mall Taxi Rank turn right into Esselen street straight to the Circle Jan Heald street proceed straight to Kingsway road and turn right straight to Springs road R51 turn right into M44 Bronkhorspruit road, turn left into M32 Pamona road, proceed into R23 and proceed into R21 to N1 North, proceed into Stormvoel offramp, proceed and turn right into Stormvoel road, proceed into baviaanspoort and turn left and proceed turn right into Eastlynn Satelite Taxi rank load and offload, proceed into Stormvoel road proceed load and offload pass Eersterust load and offload, proceed into Denlyn Satelite Taxi Rank load and offload, proceed into Tsamaya road turn right into Denneboom Taxi Rank load and offload, proceed to Mahube Maxcity Taxi Rank.

- 7.1.1.7. DENNEBOOM STATION MAIN TAXI RANK (Origin), BELLE OMBRE MAIN TAXI RANK (Destination) -GPTSH(MALLDTA)2001(1001MY1001R900056743)FROM DENNEBOOM STATION MAIN TAXI RANK, LOAD, TURN LEFT INTO TSAMAYA ROAD, PROCEED INTO STORMVOEL ROAD, PROCEED TO WATLOO STATION, OFFLOAD AND LOAD, PROCEED TO EERSTERUS STATION, OFFLOAD AND LOAD, PROCEED TO EASTLY SHOPPING CENTER, OFFLOAD AND LOAD, PROCEED AND TURN LEFT INTO C.R SWART AVENUE, PROCEED TO KILNER PARK SHOPPING CENTER, OFFLOAD AND LOAD, PROCEED AND TURN RIGHT INTO SOUTPANSBERG ROAD, OFFLOAD AND LOAD, PROCEED TO QUEENSWOOD SHOPPING CENTER, OFFLOAD AND LOAD, PROCEED TO RIETEN DALE OLD AGE HOSPITAL, OFFLOAD AND LOAD, PROCEED STRAIGHT INTO DOCTOR SAVAGE ROAD, TURN RIGHT INTO BLOED STREET, PROCEED TO BLOED STREET TAXI RANK, OFFLOAD, PROCEED AND TURN RIGHT INTO JERUSALEM STREET, OFFLOAD, TURN RIGHT INTO BOOM STREET, OFFLOAD, PROCEED TO MARABASTAD/BELLE OMBRE MAIN TAXI RANK, OFFLOAD AND LOAD, RETURN BACK USING THE SAME ROUTE.
- 7.1.1.8. DENNEBOOM STATION MAIN TAXI RANK (Origin), Monsterloos (Greater Groblersdal Rural) (Destination) -GPTSH(MALLDTA)2011(1001MY520B5S10170127)FROM DENNEBOOM TAXI RANK VIA TSAMAYA ROAD, TURN LEFT AT HANS STRYDJOM ROAD, PROCEED AND JOIN R573 ROAD, TURN RIGHT AT MOLOTO ROAD, PROCEED STRAIGHT PAST KWAMHLANGA, TURN RIGHT AT MOTETI ROAD PAST PHILADELPHIA HOSPITAL. TURN LEFT AT R25 ROAD, PROCEED RIGHT AT R33 ROAD AND PROCEED PAST GROBLERSOAL THROUGH JAN VAN RIEBECK STREET, TURN LEFT AT MOTETEMA ROAD, PROCEED PAST MOTETEMA, PROCEED PAST TAFELKOP, TURN RIGHT AT R759 ROAD PROCEED AND GET INTO MONSERLUS TAXI RANK, OFFLOAD AND LOAD RETURN BACK TO DENNEBOOM TAXI RANK USING THE SAME ROUTE.
- 7.1.1.9. DENNEBOOM STATION MAIN TAXI RANK (Origin), FALBANK MAIN TAXI RANK* (Destination) -

GPTSH(MALLDTA)2008.INP(1001MY10021S00056759)FROM DENNEBOOM STATION MAIN TAXI RANK, LOAD, TURN RIGHT INTO TSAMAYA ROAD, PROCEED AND TURN LEFT INTO HANS STRYDOM STREET, PROCEED STRAIGHT INTO R573, PROCEED AND TURN RIGHT INTO MOLOTO ROAD, PROCEED TO MOLOTO VILLAGE, OFFLOAD, PROCEED AND TURN INTO R568, PROCEED AND TURN LEFT INTO VALBANK ROAD, PROCEED AND TURN RIGHT INTO VALBANK MAIN TAXI RANK. OFFLOAD AND LOAD.

RETURN BACK USING SAME ROUTE

7.1.1.1 DENNEBOOM STATION MAIN TAXI RANK (Origin), KWANDEBELE – KWA MHLANGA MAIN TAXI RANK* (Destination) - GPTSH(MALLDTA)2007.INP(1001MY10021R00056758)FROM DENNEBOOM STATION MAIN TAXI RANK, LOAD, TURN RIGHT INTO TSAMAYA ROAD, PROCEED AND TURN LEFT INTO HANS STRYDOM ROAD, PROCEED STRAIGHT R573, PROCEED AND TURN RIGHT INTO MOLOTO ROAD, PROCEED AND TURN LEFT INTO KWA MHLANGA TAXI RANK, OFFLOAD AND LOAD.

RETURN BACK USING SAME ROUTE.

- 7.1.1.1 DENNEBOOM STATION MAIN TAXI RANK (Origin), MAMELODI DENNEBOOM TAXI RANK (Destination) -GPTSH(MALLDTA)2005(1001MY1001KB00056751)FROM DENNEBOOM TAXI RANK TURN RIGHT INTO TSAMAYA ROAD , PROCEED AND TURN RIGHT INTO SHILOVANE STREET , PROCEED AND TURN LEFT INTO HANS STRYDOM STREET , PROCEED AND TURN RIGHT INTO HECTOR PETERSON , PROCEED AND PASS PHASE 5 SECTION , PROCEED TO SECTION 11 ,OFFLOAD AND LOAD , PROCEED TO SECTION EXTENTION 22 , OFFLOAD AND LOAD AFTER TRAFFIC CIRCLE MAKE A U-TURN INTO HECTOR PETERSON AND RETURN USING THE SAME ROUTE.
- 7.1.1.1 DENNEBOOM STATION MAIN TAXI RANK (Origin), MACHIDING MAIN TAXI RANK* (Destination) -GPTSH(MALLDTA)2006.INP(1001MY10021Q00056755)FROM DENNEBOOM STATION MAIN TAXI RANK, LOAD, TURN RIGHT INTO TSAMAYA ROAD, TURN LEFT INTO HANS STRYDOM ROAD, PROCEED STRAIGHT INTO R573, PROCEED AND TURN RIGHT INTO MOLOTO ROAD, PROCEED AND PASS KWA MHLANGA, PROCEED AND TURN RIGHT INTO DENILTON TAXI RANK, OFFLOAD ONLY, PROCEED AND TURN RIGHT INTO MOLOTO ROAD, PROCEED AND TURN LEFT INTO MACHIDING ROAD, PROCEED AND TURN RIGHT INTO MOLOTO ROAD, PROCEED AND TURN LEFT INTO MACHIDING ROAD, PROCEED AND TURN RIGHT INTO MACHIDING MAIN TAXI RANK, OFFLOAD AND LOAD.

RETURN BACK USING SAME ROUTE:

7.1.1.1 DENNEBOOM STATION MAIN TAXI RANK (Origin), MAMELODI DENNEBOOM TAXI RANK (Destination) -GPTSH(MALLDTA)2003(1001MY1001KB00056749)FROM DENNEBOOM TAXI RANK LOAD AND PROCEED AND TURN RIGHT INTO TSAMAYA, PROCEED AND TURN RIGHT INTO BUFFERZONE SECTION, OFFLOAD AND LOAD, PROCEED TO IKAGENG SECTION, OFFLOAD AND LOAD, PROCEED TO EXTENTION 6, OFFLOAD AND LOAD ALL THE WAY, PROCEED TO EXTENTION 5, OFFLOAD AND LOAD.

RETURN ROUTE, FROM EXTENTION 5 TO DENNEBOOOM, FROM EXTENTION FIVE LOAD, RETURN USING THE SAME ROUTE, LOADING AND OFFLOADNG ALL THE WAY.

7.1.1.1 DENNEBOOM STATION MAIN TAXI RANK (Origin), MAMELODI DENNEBOOM TAXI RANK (Destination) -GPTSH(MALLDTA)2004(1001MY1001KB00056750)FROM DENNEBOOM TAXI RANK , LOAD AND TURN RIGHT INTO TSAMAYA ROAD , OFFLOAD AND LOAD , PROCEED TO MAHUBE VALLEY , TURN RIGHT INTO BOKAMOSO ROAD , OFFLOAD AND LOAD , PROCEED AND TURN RIGHT INTO HECTOR PETERSON STREET , OFFLOAD AND LOAD , PROCEED AND TURN LEFT INTO TSAMAYA ROAD , OFFLOADN AND LOAD ALONG THE WAY ,AND TURN LEFT INTO DENNEBOOM TAXI RANK , OFFLOAD AND LOAD.

RETURN USING SAME ROUTE

7.1.1.1 DENNEBOOM/MAMELODI EAST TAXI RANK (Origin), DENNEBOOM/MAMELODI MAIN TAXI RANK (Destination) -GPTSH(MALLDTA)2115(1001QA1001P900195634)Dennboom into Tsamaya road and turn left and proceed into Stormvoel road proceed and pass Eersterus load and offload and proceed straight to East Lynn load and offload and proceed into Traffic Circle turn right into Fry Street proceed and turn left into Benswart Street proceed into Cordonia street offload and load proceed into Waverley Mall load and offload turn left into Heritzog proceed into Frates road and turn left load and offload proceed into Benswart Street turn right load and offload proceed into D. F. Malan Drive proceed into Mayville mall load and offload using Van Rensberg road turn right Mansfield Ave proceed into Fred Nicholson Street load and offload proceed pass Eugen Marais Hospital load and offload proceed cross Voortrekker road load and offload turn right into Hendrick Verwoed Drive proceed and turn left into Benswart road load and offload proceed and turn left into Stormvoel road load and offload proceed pass EastLynn load and offload pass Eersterus load and offload proceed into 348 Denneboom.

7.1.1.1 Eerste Fabrieke (Eerste Fabrieke Station) (Origin), NELLMAPIUS MAIN TAXI RANK (Destination) -GPTSH(MALLDTA)2116(1000PP1001Q900195635)EERSTE FABRIEKE TAXI RANK TO LUSAKA VIA NELLMAPUIS From Eerste Fabrieke Taxi rank proceed turn left into Alwyn Street load and offload proceed into Traffic circle load and offload turn left into Hanstrydom road load and offload proceed turn right into Hatherley road load and offload proceed into Hatherley Cemetry and surrounding sections (Areas) load and offload turn and return back to Hanstrydom turn right proceed load and offload proceed turn right into Mohwelere Street load and offload proceed turn right to Hanstrydom proceed load and offload into Mahube Valley Maxcity proceed to StoffelPark load and offload return using the same route to Eerste Fabrieke Station.

7.1.1.1 DENNEBOOM STATION MAIN TAXI RANK (Origin), CENTURION CBD MAIN TAXI RANK (Destination) -GPTSH(MALLDTA)2117(1001MY1001U900195637)From DenneboomTaxi rank turn left into Tsamaya Road proceed at Masakhane Bridge ¡V turn left into Watloo road proceed and join Watermeyer road, turn right into N4 highway proceed and turn left into N1 Johannesburg highway ¡V proceed until John Vorster Drive offramp ¡V proceed until Lenchen Avenue North ¡V turn right and turn left into Centurion Taxi Rank and return (Back to Denneboom) turn into South street and turn left into Hendrick Verwoed (R25)street change into John Vorster drive Witbank and proceed / turn left into Watermeyer road ¡V change into Watloo road and turn left into Zasm road into Denneboom Taxi Rank. fæ ALTENATIVE ROAD FROM DENNEBOOM TO CENTURION TAXI RANK

From Denneboom Taxi rank turn left to Tsamaya road, proceed straight to Sternvoort Road ¡V turn left into Petrolium road, proceed, turn right to Watloo Road, turn left into Pretoria Road proceed and turn right into Hans Strydjom road ¡V proceed straight and join Delmas road join Littleton road ¡V turn right into Centurion Taxi rank ¡V offload and load turn right into Botha street, again go back to Denneboom Taxi Rank in Mamelodi using the same route.

Turn left into Botha Ave, proceed turn right into M10, left into Sunderland Ridge, proceed to M10 Garsfontein, proceed pass R21, proceed pass M29 proceed pass M57, proceed pass M50 Delmas Road, proceed pass M33 into Lynwood Ridge, proceed pass M30 into Menlyn proceed pass Gildah Street proceed pass S. T. Barnard Road proceed pass M11 Atterbury Road proceed pass M6 Onbekend Road, proceed pass Silverlake, proceed to Circle pass over N4 Witbank Highway turn into Pretoria Road, proceed turn left into Simon Vermoeten Road ¡V proceed into Watlooo Road and turn into right into Tsamaya Road into Denneboom Taxi Rank.

7.1.1.1 DENNEBOOM STATION MAIN TAXI RANK (Origin), BRONKHORSPRUIT MAIN TAXI RANK (Destination) -GPTSH(MALLDTA)2010.INP(1001MY10020800056761)FROM DENNEBOOM STATION MAIN TAXI RANK, LOAD, TURN LEFT INTO MASAKHANE ROAD, PROCEED STRAIGHT INTO WATLOO ROAD, TURN LEFT INTO CHURCH STREET, PROCEED SILVERTON, PROCEED INTO PRETORIA STREET, LOAD, PROCEED AND TURN LEFT INTO KRUGER STREET, PROCEED AND TURN RIGHT INTO BRONKHOSPRUIT MAIN TAXI RANK, OFFLAOD AND LOAD,

RETURN USING THE SAME ROUTE.

1) AOGPGP0120906 2) P SINDANE 7505185292084	 157 THIRD STREET, BELLE OMBRE, PRETORIA,		
5	0001 Zwanani Marabastad Taxi Association		
 not available New OL 6) 	5) 1 x 21 (Seating) Gazette Number: GPGTSHW816 (13 Dec 2016)		

7.1.) Proposed List of Routes

7.1.1.) Minibus taxi-type service

7.1.1.1 OLIVENHOUTBOSCH TAXI RANK (Origin), PRETORIA(MARABASTAD/BELLE OMBRE) MAIN TAXI RANK (Destination) - GPTSHZMTA3801(1000JQ1001N400052233)FROM OLIVENHOUTBOSCH TEMPORARY TAXI RANK,LOAD, PROCEED TO BOHLALE STREET, TURN RIGHT INTO NALEDI STREET, TURN LEFT INTO LEGONG STREET, TURN RIGHT INTO NALEDI, TURN LEFT INTO BOHLALE STREET, PROCEED BACK TO OLIVENHOUTBOSCH TEMPORARY TAXI RANK, TURN RIGHT INTO R55, OFFLOAD AND LOAD, PROCEED STRAIGHT AND TURN LEFT INTO LOGNER STREET, TURN RIGHT INTO JOHAN, AVENUE, TURN RIGHT INTO MIMOSA STREET, LOAD AND OFF LOAD, PROCEED AND TURN RIGHT INTO R55, OFFLOAD AND LOAD, PROCEED STRAIGHT AND PASS LADIUM, TURN RIGHT INTO M2 EAST, TURN LEFT INTO BUITEKANT STREET, RIGHT INTO SOUTER STREET, PROCEED STRAIGHT INTO SCHOEMAN STREET, OFFLOAD AND LOAD, TURN LEFT INTO VANDERWALT STREET, TURN LEFT INTO BLOED STREET, OFFLOAD AND LOAD, TURN RIGHT INTO VANDERWALT STREET, TURN LEFT INTO BLOED STREET, OFFLOAD AND LOAD, TURN RIGHT INTO VANDERWALT STREET, TURN LEFT INTO BLOED STREET, TURN LEFT INTO POTGOITER AND PRCOCEED INTO BELLE OMBRE/MARABASTAD TAXI RANK, OFF LOAD AND LOAD.

RETURN TRIP:

FROM BELLE OMBRE/MAARABATAD TAXI RANK, LOAD, PROCEED STRAIGH INTO SCHURBERT STREET, TURN RIGHT INTO M2 WEST, PROCEED AND TURN LEFT INTO MITCHELL STREET, OFFLOAD AND LOAD, PROCEED AND TURN LEFT INTO R55, PROCEED AND TURN RIGHT INTO MIMOSA STREET, TURN LEFT JOHAN AVENUE, OFF LOAD AND LOAD, TURN LEFT INTO LOCHNER STREET, OFFLOAD AND LOAD, AND TURN RIGHT INTO R55, OFFLOAD AND LOAD, PROCEED AND TURN RIGHT INTO SAAMRAND STREET, PROCEED AND ENTER

OLIVENHOUTBOSCH TEMPORARY TAXI RANK.

7.1.1.2. PRETORIA(MARABASTAD/BELLE OMBRE) MAIN TAXI RANK (Origin), WIERDAPARK MAIN TAXI RANK (Destination) - GPTSHZMTA3802(1001N41000JZ00052234)FROM BELLE OMBRE /MARABASTAD TAXI RANK, LOAD, PROCEED INTO SCHUBERT STREET, PROCED AND TURN LEFT INTO R101, OFFLOAD AND LOAD, PROCEED AND TURN RIGHT INTO R114, LOAD AND OFF LOAD, TURN LEFT INTO WILLEM BOTHA STREET, TURN INTO RUIMTE STREET, OFF LOAD ONLY, TURN LEFT INTO CHRIS HOUGAARD STREET, TRUN RIGHT SUSAN STREET, TURN LEFT INTO THUINS VAN NIEKERK STREET, PROCEED STRAIGHT LOAD AND OFF LOAD, TURN RIGHT INTO ROOIHUISKRAAL ROAD, OFF LOAD AND LOAD, TURN LEFT INTO REDDENBURG STREET, OFF LOAD AND LOAD, PROCEED STRAIGHT INTO LENCHEN STREET, TURN LEFT INTO ROOIHUISKRAAL ROAD, TURN RIGHT INTO RUIMTE STREET, PROCEED STRAIGHT AND ENTER WIEDAPARK MAIN TAXI RANK, OFF LOAD AND LOAD.

RETURN TRIP:

FROM WIERDAPARK MAIN TAXI RANK, LOAD, TURN RIGHT INTO RUIMTE STREET, LEFT INTO WILLEM BOTHA STREET, TURN RIGHT INTO R114, TURN LEFT R101, OFFLOAD AND LOAD, PROCEED STRAIGHTAND TURN LEFT INTO GULFOSS STREET, RIGHT INTO WIENDELA STREET, LEFT INTO BERENITIA STREET, TURN RIGHT INTO F. JORD STREET, PROCEED AND TURN RIGHT INTO M24, PROCEED AND TURN LEFT INTO R101, PROCEED INTO POTGITER STREET, TURN RIGHT INTO JACOB MAER STREET, TURN LEFT INTO WANDERWALT STREET, OFF LOAD ONLY, TURN LEFT INTO BLOED STREET, PROCEED STRAIGHT AND TURN RIGHT INTO JERUSALEM STREET, TURN RIGHT INTO BOOM STREET, TURN LEFT INTO POTGIETER STREET, PROCEED AND ENTER BELLE OMBRE/MARABASTAD TAXI RANK, OFF LOAD AND LOAD.

7.1.1.3. PRETORIA(MARABASTAD/BELLE OMBRE) MAIN TAXI RANK (Origin), ROOIHUISKRAAL TEMPORARY RANK (Destination) - GPTSHZMTA3803(1001N41205MA00052235)FROM BELLE OMBRE TAXI RANK, LOAD, PROCEED AND ENTER INTO SCHUBERT STREET, PROCEED AND TURN RIGHT INTO N14, PROCEED STRAIGHT AND TURN RIGHT INTO LITTLETEN ROAD,LOAD AND OFF LOAD, TURN LEFT INTO R101, PROCEED LOAD AND OFF LOAD, TURN RIGHT INTO UITSIG STREET, TURN LEFT INTO MARABOE STREET, TURN RIGHT INTO HOFSANGER STREET, TURN RIGHT INTO KESTREN STREET, TURN LEFT INTO VITSIG STREET, TURN LEFT INTO ROOIHUISKRAAL ROAD, TURN RIGHT INTO BOTHRILL STREET, TURN LEFT INTO SEDRICK STREET, TURN RIGHT INTO BRADLEY STREET, TURN INTO CROSSLEY STREET, TURN LEFT KATZ STREET, LEFT INTO PORTER STREET, TURN RIGHT INTO BECKER STREET, TURN RIGHT INTO BEDFORD STREET, TURN RIGHT INTO PANORAMA STREET, LOAD AND OFF LOAD , PROCEED STRAIGHT BACK TO ROOIHUISKRAAL TEMPORAY RANK OFF LOAD AND LOAD.

RETURN TRIP:

FROM ROOIHUISKRAALTEMPORAY RANK, TURN RIGHT INTO KESTREL STREET, TURN LEFT INTO HOFSANGER STREET, TURN LEFT INTO MARABOE STREET, TURN RIGHT INTO UITSIG STREET, TURN LEFT INTO R101, LOAD AND OFF LOAD, PROCEED STRAIGHTAND TURN RIGHT INTO LITTLETEN ROAD, TURN LEFT INTO N14, PROCEED INTO POTGIETER STREET, PROCEED AND TURGHT RIGHT INTO STRUBEN STREET, TURN LEFT INTO VANDERWLT STREET, OFF LOAD AND LOAD, TURN LEFT INTO BLOED STREET, TURN RIGHT INTO JERUSALEM STREET, TURN RIGHT INTO BOOM STREET, TURN LEFT INO POTGIETER STREET, PROCEED AND ENTER BELLE OMBRE/ MARABASTAD TAXI RANK OFF LOAD AND LOAD.

7.1.1.4. OLIVENHOUTBOSCH TAXI RANK (Origin), CENTURION MAIN TAXI RANK (Destination) -GPTSHZMTA3804(1000JQ1001PY00052236)FROM OLIVENHOUTBOSCH TEMPORARY TAXI RANK, LOAD, TURN RIGHT INTO R55, TURN RIGHT INTO N14, PROCEED STRAIGHT AND TURN LEFT INTO JOHN VORSTER DRIVE OFF LOAD AND LOAD, TURN RIGHT INTO LENCHEN STREET, TURN LEFT INTO SOUTH STREET, PROCEED AND ENTER CENTURION TAXI RANK, OFF LOAD AND LOAD.

RETURN TRIP:

FROM CENTURION TAXI RANK, LOAD AND TURN RIGHT INTO SOUTH STREET, TURN RIGHT INTO AKERBOOM STREET, TURN LEFT INTO JOHN VOSTER STREET, TURN RIGHT INTO KRUGERSDORP HIGHWAY, PROCEED AND TURN LEFT INTO R55, TURN LEFT INTO SAAMRAAND STREET, PROCEED AND ENTER OLIVENHOUTBOSCH TEMPORAY TAXI RANK, OFF LOAD AND LOAD.

7.1.1.5. OLIVENHOUTBOSCH TAXI RANK (Origin), CENTURION MAIN TAXI RANK (Destination) -

GPTSHZMTA3804A1(1000JQ1001PY00052237)ALTERNATIVE ROUTE: FROM OLIVENHOUTBOSCH TEMPORARY TAXI RANK, LOAD, TURN RIGHT INTO R55, TURN RIGHT INTO LOCHNER STREET, TURN RIGHT INTO BARD STREET, LEFT R114, RIGHT INTO CHRIS HOGAARD STREET, LEFT INTO RUIMTE STREET, LOAD AND OFF LOAD, TURN RIGHT INTO WILLEM BOTHA STREET, TURN LEFT INTO HENDRIEK VERWOED STREET, PROCEED AND TURN RIGHT INTO JOHN VOSTER DRIVE, TURN LEST INTO LENCHEN STREET, TURN LEFT INTO SOUTH STREET AND ENTER THE CENTURION TAXI RANK, LOAD AND OFF LOAD. RETURN ROUTE:

FROM CENTURION MAIN TAXI RANK, LOAD, TURN LEFT INTO LANCHEN STREET, TURN LEFT INTO SOUTH STREET, TURN LEFT INTO HENDRIEK VERWOERD STREET, OFFLOAD AND LOAD, TURN RIGTH INTO WILLEM BOTHA STREET, OFFLOAD AND LOAD, TURN LEFT INTO RUIMTE STREET, OFFLOAD AND LOAD, TURN RIGHT INTO CHRIS HOUGARD STREET, TURN LEFT INTO R114, OFFLOAD AND LOAD, TURN LEFT INTO R55, OFFLOAD AND LOAD, TURN LET INTO SAAMRAND STREET, PROCEED AND TURN LEFT INTO OLIVENHOUTSBOSCH MAIN TAXI RANK.

- 7.1.1.6. PRETORIA(MARABASTAD/BELLE OMBRE) MAIN TAXI RANK (Origin), KNOEPIESLANGTE K52 TEMPORARY RANK (Destination) - GPTSHZMTA3805(1001N41001PA00052238)FROM BELLE OMBRE TAXI RANK, LOAD, PROCEED AND ENTER INTO SCHUBERT STREET,PROCEED AND ENTER R101, PROCEED AND TURN RIGHT INTO M10, TURN LEFT INTO R55, TURN RIGHT INTO MIMOSA, PROCEED STRAIGHT AND TURN RIGHT INTO K52, OFF LOAD AND LOAD. RETURN USING THE SAME ROUTE
- 7.1.1.7. PRETORIA(MARABASTAD/BELLE OMBRE) MAIN TAXI RANK (Origin), VOORTREKKERHOOGTE TEMPORARY TAXI RANK (Destination) - GPTSHZMTA3806(1001N41000K800052239)FROM BELLE OMBRE TAXI RANK, LOAD, TURN LEFT INTO BOOM STREET, TURN RIGHT INTO PRINSLOO STREET, TURN RIGHT INTO PRETORIUS STREET,LOAD AND OFF LOAD, TURN LEFT INTO SCHUBERT STREET, PROCEED INTO R101, TURN RIGHT INTO ROGER DYASON STREET, PROCEED INTO VOORTREKKER ROAD, TURN RIGHT INTO HENDRICK POTGITIER STREET, TURN LEFT INTO ALBERT STREET, TURN RIGHT INTO TOBIAS STREET, TURN LEFT INTO JAN WOLMARANS STREET, TURN RIGHT INTO TOBIAS STREET, TURN RIGHT INTO ALBERT STREET, TURN RIGHT INTO ALBERT STREET, TURN LEFT INTO ANDRIES PIETORIOUS STREET, TURN RIGHT INTO VOORTREKKER ROAD, OFFLOAD AND LOAD, TURN LEFT INTO M24, PROCEED STRAIGHT AND ENTER VOORTREKKERHOOGTE TEMPORARY TAXI RANK, OFF LOAD AND LOAD. RETURN USING THE SAME ROUTE.
- 7.1.1.8. PRETORIA(MARABASTAD/BELLE OMBRE) MAIN TAXI RANK (Origin), THE REEDS INFORMAL TAXI RANK (Destination) GPTSHZMTA3807(1001N41001KL00052240)FROM BELLE OMBER MAIN TAXI RANK, LOAD, PROCEED AND TURN RIGHT INTO MOGAL STREET, TURN LEFT INTO COWIE STREET, TURN LEFT INTO STREUBEN STREET, TURN RIGHT INTO SCHUBART STREET, PROCEED INTO R101, OFFLOAD AND LOAD, TURN RIGHT INTO M10, OFFLOAD AND LOAD, TURN LEFT INTO WILLEM BOTHA STREET, OFFLOAD AND LOAD, TURN RIGHT INTO R114, OFFLOAD AND LOAD, TURN LEFT INTO ROOIHUISKRAAL ROAD, PROCEED STRAIGHT AND TURN LEFT INTO HENDRIEK VERWOERD STREET, TURN RIGHT INTO R101, OFFLOAD AND LOAD, TURN RIGHT INTO HENDRIEK VERWOERD STREET, OFFLOAD AND LOAD, TURN RIGHT INTO R101, OFFLOAD AND LOAD, TURN RIGHT INTO RIGHT INTO SCOURT STREET, OFFLOAD AND LOAD, TURN RIGHT INTO R101, OFFLOAD AND LOAD, TURN RIGHT INTO PANORAMA STREET, OFFLOAD AND LOAD, TURN LEFT INTO ROOIHUIKRAAL ROAD, OFFLOAD AND LOAD, TURN RIGHT INTO PANORAMA STREET, OFFLOAD AND LOAD, TURN LEFT INTO ROOIHUIKRAAL ROAD, OFFLOAD AND LOAD, TURN RIGHT INTO NAIL STREET, TURN RIGHT INTO NAIL STREET, TURN RIGHT INTO JAN ELLIS STREET, OFFLOAD AND LOAD, TURN LEFT INTO NAIL STREET, TURN RIGHT INTO JAN ELLIS STREET, OFFLOAD AND LOAD, TURN LEFT INTO PANORAMA STREET, OFFLOAD AND LOAD, TURN LEFT INTO PANORAMA STREET, PROCEED AND TURN LEFT INTO PANORAMA STREET, OFFLOAD AND LOAD, TURN RIGHT INTO NAIL STREET, TURN RIGHT INTO JAN ELLIS STREET, OFFLOAD AND LOAD, TURN LEFT INTO PANORAMA STREET, PROCEED AND TURN LEFT INTO PANORAMA STREET, PROCEED AND TURN LEFT INTO PANORAMA STREET, PROCEED TO THE REEDS INFORMAL TAXI RANK, OFFLOAD AND LOAD.

RETURN ROUTE: PROCEED WITH THE SAME ROUTE ON RETURN UNTIL R101, FROM THERE PROCEED STRAIGHT INTO POTGIETER STREET, PROCEED STRAIGHT AND ENTER BELLE OMBRE MAIN TAXI RANK, OFFLOAD AND LOAD.

1) AOGPGP0120906 2) K.T DHLAMINI 7307106066089 7	 PLOT 1355 MALULEKE STRAND, WINTERVELDT, PRETORIA, 0190 Mabopane Winterveldt Klipgat Taxi Association 			
4) not available New OL6)	5) 1 x 15 (Seating) Gazette Number: GPGTSHW816 (13 Dec 2016)			

7.1.) Proposed List of Routes

7.1.1.) Minibus taxi-type service

7.1.1.1. Mabopane railway Station Taxi Rank(Brits) (Origin), Bloed Street Taxi Rank(Pretoria) (Destination) -BRCNWMAWIKTA08(6000ZC10010010047802)From various parts of Winterveldt and Mabopane through Sun Valley,M17 into Ruth First into R80 Mabopane Highway, join Wellem street, Claremont street to Moot street, DF Malan street, Schubart street,Vermeulen street,DU Toit street,Beatrix street,Bloed street to Bloed street taxi rank and back. ALTENATIVE 1

From Mabopane to Pretoria through Sun valley,M17 into Ruth First join Bremmer street into Wellem street connecting Claremont street to Moot street,DF Malan street into Bloed street to Bloed street taxi rank and back. ALTERNATIVE 2

From Mabopane through Onderstepoort, Pretoria North into DF Malan, Boom street, Andries street, Du Toit street into Bloed street to Bloed street taxi rank.

ALTERNATIVE 3

From Mabopane through Onderstepoort into DF Malan, Boom street, PAUL kruger street, Andries street, Du Toit street into Bloed street taxi rank and back.

back.

ALTERNATIVE 4

Mabopane railway station taxi rank through M17, Ruth First turn right into Mabopane highway,turn left into N4 through N1 turn left into Atterbury turn left Menlyn Shopping Centre. From Mabopane railway station rank through Sun Valley, M17, Ruth First turn right to Mabopane Highway, turn left into Witbank highway N4,N1,turn into Lyn East turn off into Stormvoel street, Denneboon railway station to Mamelodi and

7.1.1.2. Mabopane railway Station Taxi Rank(Brits) (Origin), Brits Taxi Rank (Destination) -BRCNWMAWIKTA06(6000ZC6000Z800047428)From Mabopane Railway Station taxi rank through M17 Turn left into Rosslyn road turn right into Brits road to Brits taxi Rank.

ALTERNATIVE ROUTE

From Mabopane Railway station through Morula Sun, Hebron, Ga Rankuwa, through Zone 16, Ramogodi turn right into Brits road to Brits Taxi rank and back.

7.1.1.3. Mabopane railway Station Taxi Rank(Brits) (Origin), Winterveld (Destination) -BRCNEMAWIKTA02(6000ZC1100MW10047258)From Mabopane Railway Station Taxi Rank through Makgatho, Flats, Nkuna, Checkers to Makaunyane and back.

AI TERNATIVE 1

From Mabopane railway taxi rank through Manamelong School, Pinkies, Seloane, Mabitsela, Phalama, slovo and back.

ALTERNATIVE 2

From Mabopane ailway station taxi rank through Jakalas, Maloka, Nonyane and back

ALTERNATIVE 3

From Mabopane railway taxi rank through Cosmos, Boekenhout office, turn right at Anglican church straight toWinterveldt,Beirut,Slovo,Lebanon,Block U through Malatlheng to Terminus and back.

7.1.1.4. Mabopane railway Station Taxi Rank(Brits) (Origin), Klipgat (Brits Rural) (Destination) -BRCNWMAWIKTA03(6000ZC62062N00047261)From Mabopane railway station taxi rank through Odi prison to Klipgat and back. **ALTERNATIVE**

From Mabopane railway station taxi rank through Ipeleng Multipurpose Centre, Morula Sun turn right to Odi hospital to Klipgat and back.

- 7.1.1.5. Mabopane railway Station Taxi Rank(Brits) (Origin), Rosslyn(Main Rank) (Piet Pretorius) (Destination) -BRCNWMAWIKTA05(6000ZC1000MV10047306)From Mabopane Railway Station taxi rank through M17, turn left into Rosslyn road, to Rosslyn taxi rank and back.
- 7.1.1.6. Mabopane railway Station Taxi Rank(Brits) (Origin), Mafikeng (Destination) -BRCNWMAWIKTA07(6000ZC61000I10054639)FROM MABOPANE RAILWAY STATION THROUGH M17, TURN LEFT INTO ROSSLYN ROAD AT GA RANKUWA T JÚNCTION TURN RIGHT INTO BRITS ROAD TURN LEFT INTO HAARTEBEES ROAD TURN RIGHT INTO BAKWENA PLATINUM MINE HIGHWAY THROUGH RUSTERNBURG, SWARTRUGGENS, ZEERUST TO MAFIKENG TAXI RANK AND BACK. ALTERNATIVE ROUTE FROM MABOPANE RAILWAY STATION TRHOUGH M17 TURN LEFT INTO ROSSLYN ROAD AT GA-RANKUWA T JUNCTION, TURN RIGHT INTO BRITS ROAD, HARTEBEES ROAD, BAKWENA PLATINUM HIGHWAY, TURN LEFT INTO OLD RUSTERNBURG ROAD, REX ROADD, TURN LEFT INTO DERBY ROAD, RIGHT INTO KOSTER ROAD THROUGH LICHTERNBURG, ROOIGROND TO MAFIKENG TAXI RANK AND BACK.
- 7.1.1.7. Mabopane railway Station Taxi Rank(Brits) (Origin), Ga-Rankuwa NU (Brits Rural) (Destination) -BRCNWMAWIKTA01(6000ZC6201FP00047255)

From Mabopane railway station taxi rank through Winterveld at Ipeleng,turn left into Mangope highway to Zone Morula Sun, Hebron, Zone 16, Ramogodi, Zone 1 to George Mokhari hospital and back.

ALTERNATIVE 1

From Mabopane railway station taxi rank through Odi prison, Extention U,oDI hospital turn right into Hebron road, Zone 15, Garankuwa shopping complex, Sakkies road, Zone 2 to George Mokhari hospital and back.

ALTERNATIVE 2

From Mabopane railway station taxi rank through Soshanguve, M17 at George Mokhari hospital and back.

3) 14453 MAMELODI EAST, MAMELODI, TSHWANE, 0122 MAMELODI AMALGAMATED TAXI ASSOCIATION			
5) 1 x 15 (Seating) Gazette Number: GPGTSHW816 (13 Dec 2016) 352			

~,

7.1.) Proposed List of Routes

7.1.1.) Minibus taxi-type service

7.1.1.1. DENNEBOOM STATION MAIN TAXI RANK (Origin), NELLMAPIUS\EXT1,2,3,4 (Destination) -GPTSHMATA1916(1001MY1001PO00052312)FROM DENNEBOOM STATION MAIN TAXI RANK .TURN LEFT INTO MASAKHANE ROAD,JOIN SIMON VERMOOTEN ROAD,DROP OFF AND LOAD,TURN LEFT INTO PRETORIA ROAD,TURN LEFT INTO LOV DRIVE AVENUE INTO NELLMAPIUS. DROP OFF AND LOAD.

RETURN BACK THE SAME ROUTES.

7.1.1.2. DENNEBOOM STATION MAIN TAXI RANK (Origin), PRETORIA BLOED STREET MAIN TAXI RANK (Destination) -GPTSHMATA1901(1001MY1001OL00052037)FROM DENNEBOOM/MAMELODI EAST TAXI RANK, LOAD, TURN LEFT INTO TSAMAYA ROAD,PROCEED TO WATLOO ROAD, TURN RIGHT INTO OLD PRETORIA ROAD, PROCEED INTO CHURCH STREET, PROCEED AND TURN LEFT INTO PRINSLOO STREET,TURN RIGHT INTO PRETORIUS STREET, TURN RIGHT INTO VANDER WALT STREET, PROCEED AND TURN RIGHT INTO BLOED STREET TAXI RANK, OFFLOAD AND LOAD. OFFLOAD AND LOAD ALL THE WAY.

RETURN ROUTE:

FROM BLOED STREET MAIN TAXI RANK, LOAD, TURN RIGHT INTO PRINSLOO STREET, PROCEED AND TURN LEFT INTO VERMELEUN STREET, PROCEED INTO CHURCH STREET, PROCEED TO OLD PRETORIA ROAD, PROCEED AND TURN LEFT INTO WATLOO ROAD, TURN INTO ZASM STREET, TURN INTO MASAKHANE ROAD, PROCEED AND ENTER DENNEBOOM/ MAMELODI EAST TAXI RANK, OFFLOAD AND LOAD ALL THE WAY.

7.1.1.3. DENNEBOOM STATION MAIN TAXI RANK (Origin), SANDS\MASEKO TEMPORARY ALLOCATED TAXI RANK (Destination) - GPTSHMATA1913(1001MY138EEQ00052086)FROM DENNEBOOM STATION MAIN TAXI RANK .TURN RIGHT INTO TSAMAYA ROAD PROCEED AND TURN LEFT INTO DR REBEIRO DRIVE, TURN RIGHT INTO SHABANGU STREET, AND PROCEED PASS MASEKO SHOPPING CENTRE, PROCEED AND JOIN TSOMO STREET, TURN LEFT INTO SIBANDA STREET, DROP OFF AND LOAD PROCEED TO WATERKLOOF STREET.THEN JOIN TSAMAYA ROAD, DROP OFF AND LOAD, THE PROCEED TO DENNEBOOM STATION MAIN TAXI RANK,

RETURN BACK USING THE SAME ROUTES.

7.1.1.4. DENNEBOOM STATION MAIN TAXI RANK (Origin), SANDS\KUBONE TEMPORARY ALLOCATED TAXI RANK (Destination) - GPTSHMATA1914(1001MY138AP600052094)FROM DENNEBOOM STATION MAIN TAXI RANK .TURN LEFT INTO TSAMAYA ROAD ,TURN RIGHT INTO MAKHUBELA STREET,DROP OFF AND LOAD ,JOIN KUBONE STREET,PROCEED INTO H.M PITJE STREET,TURN LEFT INTO TSOMO STREET DROP OFF AND LOAD,PROCEED TO BALEBOGENG CENTRE,DROP OFF AND LOAD.

RETURN BACK USING THE SAME ROUTES.

- 7.1.1.5. DENNEBOOM STATION MAIN TAXI RANK (Origin), MAHUBE\EXT10\EXT17 TEMPORARY ALLOCATED TAXI RANK (Destination) - GPTSHMATA1912(1001MY1000NP00052081)FROM DENNEBOOM STATION MAIN TAXI RANK .TURN RIGHT INTO TSAMAYA ROAD PROCEED AND TURN RIGHT INTO MALULEKE STREET, JOIN HANS STRYDOM,TURN LEFT IN TSAMAYA ROAD PROCEED AND TURN LEFT INTO DENNEBOOM STATION MAIN TAXI RANK.
- 7.1.1.6. DENNEBOOM STATION MAIN TAXI RANK (Origin), PHASE 5\RDP\LUSAKA\EXT1\EXT 5 TEMPORARY ALLOACTED TAXI RANK (Destination) - GPTSHMATA1911(1001MY1205RN00052079)FROM DENNEBOOM STATION MAIN TAXI RANK .TURN RIGHT INTO TSAMAYA ROAD PROCEED AND TURN RIGHT INTO SHILOBANE STREET DROP OFF AND LOAD,PROCEED TURN LEFT INTO HANS STRYDOM ROAD,PROCEED AND TURN RIGHT INTO HECTOR PIETERSON DRIVE DROP OFF AND LOAD.

RETURN BACK USING THE SAME ROUTES.

7.1.1.7. DENNEBOOM STATION MAIN TAXI RANK (Origin), SHELL GARAGE\PHOMOLONG\EXT 6 TEMPORARY ALLOCATED TAXI RANK (Destination) - GPTSHMATA1909(1001MY1000GX00052075)FROM DENNEBOOM STATION MAIN TAXI RANK, LOAD, TURN RIGHT INTO TSAMAYA ROAD PROCEED AND TURN RIGHT INTO HINTER LAND DRIVE PROCEED AND PASS HANS STRYDOM ROAD, DROP OFF AND LOAD,PROCEED AND CHANGE INTO MOHWELERENG STREET PROCEED UP TO HANS STRYDOM ROAD DROP OFF AND LOAD.

RETURN1:

FROM MAHWELERENG TURN LEFT INTO HANS STRYDOM ROAD, PROCEED TURN RIGHT INTO HINTER LAND 353

DRIVE, PROCEED TURN LEFT INTO TSAMAYA ROAD PROCEED TURN LEFT INTO DENNEBOOM MAIN TAXI RANK, DROP OFF AND LOAD.

- 7.1.1.8. DENNEBOOM STATION MAIN TAXI RANK (Origin), LION BRIDGE\MOTIMALENYORA\EXT 4 TEMPORARY ALLOCATED TAXI RANK (Destination) - GPTSHMATA1910(1001MY1001MY00052076)FROM DENNEBOOM STATION MAIN TAXI RANK .TURN RIGHT INTO TSAMAYA ROAD PROCEED AND TURN RIGHT INTO PHIRI STREET PROCEED TURN LEFT INTO HINTER LAND DRIVE PROCEED AND TURN LEFT INTO BROADWAY DRIVE ,PROCEED AND JOIN PHATUDI STREET,PROCEED TURN LEFT INTO TSAMAYA ROAD ,PROCEED NAD TURN LEFT INTO THE DENNEBOOM MAIN TAXI RANK.DROP OFF AND LOAD.
- 7.1.1.9. NELLMAPIUS MAIN TAXI RANK (Origin), PRETORIA BLOED STREET MAIN TAXI RANK (Destination) -GPTSHMATA1907(1000PN1001OL00052072)FROM NELLMIPIUS TAXI RANK, LOAD, PROCEED INTO ALWYN STREET, TURN RIGHT INTO OLD PRETORIA ROAD, PROCEED AND TURN LEFT INTO WATERMEYER ROAD, PROCEED AND TURN RIGHT INTO N4 WEST, PROCEED TO PRETORIA STREET, PROCEED AND TURN RIGHT INTO BEATRICE STREET, PROCEEDAND TURN LEFT INTO DR SALVAGE ROAD, PROCEED TO BLOED STREET, OFFLOAD AND LOAD ALL THE WAY.

RETURN ROUTE:

FROM BLOED STREET, LOAD, TURN RIGHT INTO BOOM STREET, PROCEED AND TURN RIGHT INTO PRINSLOO STREET, PROCEED AND TURN RIGHT INOT PRINSLOO STREET, PROCEED AND TURN LEFT INTO WATERMEYER ROAD, PROCEED AND TURN RIGHT INTO PRETORIA ROAD, PROCEED AND TURN LEFT INTO ALWYN STREET, PROCEED AND ENTER NELLMAPIUS TAXI RANK, OFFLOAD AND LOAD ALL THE WAY.

7.1.1.1 DENNEBOOM STATION MAIN TAXI RANK (Origin), BUFFERZONE/IKAGENG/PHOMOLONG/MAMELODI EXTENSION 6 TEMPORARY ALLOCATED TAXI RANK (Destination) -GPTSHMATA1908(1001MY1000GX00052074)FROM DENNEBOOM STATION MAIN TAXI RANK, LOAD, TURN RIGHT INTO TSAMAYA ROAD PROCEED INTO SERAPENG STREET, PASS MAMELODI DAY HOSPITAL PROCEED ,TURN LEFT INTO MOTIMALENYORA STREET, DROP OFF AND LOAD,PROCEED AND TURN RIGHT INTO POLOMETSI STREET, DROP OFF AND LOAD,TURN RIGHT INTO MOLOKOLOKO STREET DROP OFF AND LOAD ,PROCEED TURN RIGHT INTO HINTER LAND DRIVE,PROCEED AND PASS HANS STRYDOM ROAD, DROP OFF AND LOAD,PROCEED AND CHANGE INTO MOHWELERENG STREET PROCEED UP TO HANS STRYDOM ROAD DROP OFF AND LOAD.

RETURN BACK USING THE SAME ROUTES LOAD.

7.1.1.1 NELLMAPIUS MAIN TAXI RANK (Origin), PRETORIA BLOED STREET MAIN TAXI RANK (Destination) -GPTSHMATA1907A1(1000PN10010L00052073)FROM NELLMIPIUS TAXI RANK, LOAD, PROCEED ALWYN STREET, TURN RIGHT INTO OLD PRETORIA ROAD, PROCEED TRURN RIGHT INTO SILVERTON OAKLAND ROAD, PROCEED TO STORMVOEL ROAD, PROCEED TO MICHAEL BRINK ROAD, PROCEED AND TURN LEFT INTO H.F. VERWOED DRIVE, PROCEED AND TURN RIGHT INTO DOCTOR SAVAGE ROAD, PROCEDD TO BLOED STREET RANK OFFLOAD AND LOAD ALL THE WAY.

RETURN ROUTE:

FROM BLOED STREET TAXI RANK, TURN RIGHT INTO BOOM STREET, PROCEED TO DR SALVAGE ROAD, TURN LEFT INOT VOORTREKKER ROAD, PROCEED TURN RIGHT INTO FREDERIKA STREET, PROCEED AND TURN RIGHT INTO FRATES DRIVE, TURN LEFT INTO MICHAEL BRINK STREET, PROCEED TO STORMVOEL ROAD, PROCEED AND TURN RIGHT INTO SILVERTON AUCKLAND ROAD, PROCEED AND TURN RIGHT INTO PRETORIA ROAD, PROCEED AND TURN LEFT INTO ALWYN ROAD, PROCEED AND ENTER NELLMAPIUS TAXI RANK, OFFLOAD AND LOAD ALL THE WAY.

7.1.1.1 NELLMAPIUS MAIN TAXI RANK (Origin), BOSMAN STATION TAXI RANK (Destination) -GPTSHMATA1906(1000PN10012J00052071)FROM NELLMAPIUS TAXI RANK, LOAD, PROCEED TO ALWYN STREET, TURN LEFT INTO LESEDI STREET, PROCEED TO OLD PRETORIA ROAD, TURN LEFT INTO SIMON VERMOTEN, PROCEED AND TURN RIGHT INTO N4, PROCEED TO PRETORIUS STREET, TURN LEFT INTO PAUL KRUGER STREET,TURN RIGHT INTO SCHIDING STREET,PROCEED TO BOSMAN STATION, OFFLOAD,

RETURN BY TURNING RIGHT INTO JACOB MAREE STREET, TURN RIGHT INTO SCHOEMAN STREET, BACK INTO N4 EAST, PROCEED TURN LEFT INTO SIMON VERMOTEN, PROCEED AND TURN RIGHT INTO OLD PRETORIA ROAD, PROCEED AND ENTER NELLMAPIUS TAXI RANK, OFFLOAD AND LOAD ALL THE WAY.

7.1.1.1 NELLMAPIUS MAIN TAXI RANK (Origin), PRINSLOO TEMPORARY ALLOCATED TAXI RANK (Destination) -GPTSHMATA1905(1000PN1000LT00052070)FROM NELLMAPIUS MAIN TAXI RANK, LOAD, PROCEED TO ALWYN STREET, TURN RIGHT INTO OLD PRETORIA ROAD, PROCEED TO CHURCH STREET, PROCEED AND TUR NLEFT IJNTO PRINSLOO STREET, TURN RIGHT INTO PRETORIA STREET, PROCEED AND TURN RIGHT INTO 354 VANDERWALT STREET, PROCEED TO BLOED TAXI RANK, OFFLOAD, PROCEED AND TURN RIGHT INTO BOOM STREET, PROCEED INTO PRINSLOO STREET, AND ENTER PRINSLOO STREET TEMPORARY RANK, OFFLOAD AND LOAD ALL THE WAY.

RETURN ROUTE:

FROM PRINSLOO STREET TEMPORARY TAXI RANK, LOAD, PROCEED AND TURN LEFT INTO CHURCH STREET, PROCEED TO OLD PRETORIA ROAD, PROCEED AND TURN LEFT INTO ALWYN STREET, AND ENTER NELLMAPIUS TAXI RANK, OFFLOAD AND LOAD ALL THE WAY.

7.1.1.1 DENNEBOOM/MAMELODI EAST TAXI RANK (Origin), MARABASTAD VIA GEZINA/SOUTPAN/CHAMBELIN (Destination) - GPTSHMATA1903A4(1001MY1001IF00052052)FROM MAMELODI EAST TAXI RANK, LOAD, TURN LEFT INTO TSAMAYA ROAD, TURN RIGHT INTO CROSS ROAD, PROCEED INTO LEDWABA STREET, PROCEED INTO SIBANDA STREET, TURN RIGHT INTO TSAMAYA ROAD, PASS DENNEBOOM TAXI RANK, PROCEED TO STORMVEOL ROAD, TURN LEFT INTO SOUTPAN ROAD, PROCEED TO DR SALVAGE ROAD, PROCEED STRAIGHT INTO BLOED STREET, OFFLOAD AND LOAD, PROCEED AND TURN RIGHT INTO JERUSALEM STREET, PROCEED AND ENTER MARABASTAD MAIN TAXI RANK, OFFLOAD AND LOAD.

RETURN USING SAME ROUTE

7.1.1.1 NELLMAPIUS TAXI RANK (Origin), MARABASTAD\JERUSELEM TAXI RANK (Destination) -GPTSHMATA1904(1000PO1001)F00052069)FROM NELLMAPIUS TOWNSHIP MAIN TAXI RANK, LOAD, PROCEED TO ALWYN STREET, TURN RIGHT INTO OLD PRETORIA STREET, TURN RIGHT INTO HANS STRYDOM, TURN RIGHT INTO N4 WEST, PROCEED TO PRETORIUS STREET, PROCEED AND TURN RIGHT INTO BOSMAN STREET,PROCEED TURN LEFT INTO BLOEDSTREET, PROCEED TURN RIGHT INTO JERUSALEM STREET, PROCEED AND ENTER JERUSALEM TAXI RANK, OFFLOAD AND LOAD.

RETURN ROUTE:

FROM JERUSALEM TAXI RANK, LOAD, PROCEED TO BOOM STREET, PROCEED AND TURN RIGHTY INTO ANDRIES STREET, PROCEED AND TUR NLEFT INTO SCHOEMAN STREET, PROCEED TO N2 EAST, PROCEED, TURN HANS STRYDOM STREET, PROCEED AN D TURN LEFT INTO OLD PRETORIA ROAD, PROCEED AND TURN ALWYN STREET, PROCEED AND ENTER NELLMAPIUS TOWN, OFFLAOD AND LOAD ALL THE WAY.

7.1.1.1 DENNEBOOM/MAMELODI EAST TAXI RANK (Origin), MARABASTAD VIA GEZINA/SOUTPAN/CHAMBELIN (Destination) - GPTSHMATA1903A2(1001MY1001IF00052045)FROM DENNEBOOM TAXI RANK, TURN RIGHT INTO TSAMAYA ROAD, PROCEED TO STORMVOEL ROAD,PROCEED TO MICHAEL BRINK, TURN LEFT INTO CHAMBERLIAN ROAD, PROCEED TURN RIGHT INTO SOUTPAN ROAD,PROCEED TO BLOED STREET, OFFLOAD ONLY, TURN RIGHT INTO JERUSALEM STREET, PROCEED AND ENTER JERUSALEM TAXI RANK, OFFLOAD AND LOAD ALL THE WAY.

RETURN ROUTE:

FROM JERUSALEM TAXI RANK, LOAD, TURN RIGHT INTO BOOM STREET, PROCEED TO DR SALVAGE, PROCEED TO SOUTPAN ROAD, PROCEED AND TURN LEFT INTO SOUTPAN, PROCEED TO STORMVOEL, PROCEED TO MASAKHANE ROAD, PROCEED AND TURN RIGHT INTO ZASM STREET, TURN RIGHT INTO MASAKHANE STREET, PROCEED AND ENTER DENNEBOOM TAXI RANK, OFFLOAD AND LOAD ALL THE WAY

7.1.1.1 DENNEBOOM/MAMELODI EAST TAXI RANK (Origin), MARABASTAD VIA GEZINA/SOUTPAN/CHAMBELIN (Destination) - GPTSHMATA1903A3(1001MY1001IF00052051)FROM MAMELODI EAST TAXI RANK, LOAD, TURN LEFT INTO TSAMAYA ROAD, TURN RIGHT INTO CROSS ROAD, PROCEED INTO LEDWABA STREET, PROCEED INTO SIBANDA STREET, TURN RIGHT INTO TSAMAYA ROAD, PASS DENNEBOOM TAXI RANK, PROCEED TO STORMVEOL ROAD, PROCEED TO MICHAEL BRINK STREET, TURN LEFT INTO D.F. MALAN, TURN RIGHT INTO H.F VERWOED DRIVE, PROCEED AND TURN RIGHT INTO DR SALVAGE ROAD, PROCEED TURN LEFT INTO BLOED STREET, PROCEED TURN RIGHT INTO JERUSALEM STREET, PROCEED AND ENTER JERUSALEM TAXI RANK, OFFLOAD AND LOAD ALL THE WAY.

RETURN ROUTE:

FROM JERUSALEM TAXI RANK, LOAD, PROCEED TO BOOM STREET, PROCEED AND TURN LEFT INTO DR SALVAGE STREET, PROCEED AND TURN LEFT INTO VOORTREKKER ROAD, PROCEED TURN RIGHT INTO FREDERIKA STREET, PROCEED AND TURN RIGHT INTO FRATES STREET, PROCEED AND TURN LEFT INTO MICHAEL BRINK, PROCEED TO STORMVOEL ROAD, PROCEED AND TURN RIGHT INTO MASAKHANE ROAD, PROCEED INTO TSAMAYA ROAD, TURN LEFT INTO SIBANDA STREET, TURN RIGHT INTO LEDWABA STREET, PROCEED INTO CROSS ROAD, PROCEED AND TURN LEFT INTO TSAMAYA ROAD, PROCEED AND ENTER MAMELODI EAST TAXI RANK, OFFLOAD AND ALL THE WAY.

7.1.1.1 DENNEBOOM/MAMELODI EAST TAXI RANK (Origin), MARABASTAD VIA GEZINA/SOUTPAN/CHAMBELIN

(Destination) - GPTSHMATA1903A1(1001MY1001IF00052044)FROM DENNEBOOM TAXI RANK, LOAD, TURN LEFT INTO TSAMAYA ROAD, PROCEED TO STORMVOEL, PROCEED AND TURN LEFT INTO SOUTPAN ROAD, PROCEED TO BLOED STREET, OFFLOAD ONLY, TURN RIGHT INTO JERUSALEM STREET, PROCEED AND ENTER JERUSALEM TAXI RANK, OFFLOAD AND LOAD ALL THE WAY.

RETURN ROUTE:

FROM JERUSALEM TAXI RANK, LOAD, TURN RIGHT INTO BOOM STREET, PROCEED TO DR SALVAGE, PROCEED TO SOUTPAN ROAD, PROCEED AND TURN LEFT INTO SOUTPAN, PROCEED INTO MICHAEL BRINK, PROCEED TO STORMVOEL, PROCEED TO MASAKHANE ROAD, PROCEED AND TURN RIGHT INTO ZASM STREET, TURN RIGHT INTO MASAKHANE STREET, PROCEED AND ENTER DENNEBOOM TAXI RANK, OFFLOAD AND LOAD ALL THE WAY.

7.1.1.1 DENNEBOOM/MAMELODI EAST TAXI RANK (Origin), MARABASTAD VIA GEZINA/SOUTPAN/CHAMBELIN (Destination) - GPTSHMATA1903(1001MY1001IF00052042)(A) FROM DENNEBOOM TAXI RANK, LOAD, TURN LEFT INTO TSAMAYA ROAD, PROCEED TO STORMVEOL ROAD, PROCEED TO MICHAEL BRINK STREET, TURN LEFT INTO D.F. MALAN, TURN RIGHT INTO H.F VERWOED DRIVE, PROCEED AND TURN RIGHT INTO DR SALVAGE ROAD, PROCEED TURN LEFT INTO BLOED STREET, PROCEED TURN RIGHT INTO JERUSALEM STREET, PROCEED AND ENTER JERUSALEM TAXI RANK, OFFLOAD AND LOAD ALL THE WAY.

RETURN ROUTE:

FROM JERUSALEM TAXI RANK, LOAD, PROCEED TO BOOM STREET, PROCEED AND TURN LEFT INTO DR SALVAGE STREET, PROCEED AND TURN LEFT INTO VOORTREKKER ROAD, PROCEED TURN RIGHT INTO FREDERIKA STREET, PROCEED AND STURN RIGHT INTO FRATES STREET, PROCED AND TURN LEFT INTO MICHAEL BRIK, PROCEED TO STORMVOEL ROAD, PROCEED AND TURN RIGHT INTO MASAKHANE ROAD, PROCEED AND TURN RIGHT INTO ZASM STREET, TURN RIGHT INTO MASAKHANE STREET, PROCEED AND ENTER DENNEBOOM TAXI RANK, OFFLOAD AND LOAD ALL THE WAY.

7.1.1.2 DENNEBOOM\MAMELODI MAIN TAXI RANK (Origin), PRETORIA CBD (Destination) -GPTSHMATA1901A1(1001MY1001OL00052038)ALTERNATIVE 1. FROM DENNEBOOM STATION MAIN TAXI RANK, PROCEED AND JOIN PRETORIUS STREET, COLBAYN, PROCEED AND TURN LEFT INTO HEMILTON ROAD, TURN RIGHT IN EASLYN STREET, PROCEED TO SUNNYSIDE, JOIN SKINNER STREET, TURN RIGHT VAN DER WALT STRET, PROCEED INTO BLOED STREET, PROCEED TO BLOED STREET MAIN TAXI RANK, OFFLOAD ONLY,

RETURN ROUTE:

FROM BLOED STREET MAIN TAXI RANK, TURN RIGHT INTO BOOM STREET, TURN RIGHT INTO PRINSLOO STREET, LOAD, PROCEED AND TURN LEFT INTO SCHOEMAN STREET, PROCEED STRAIGHT INTO N4 EAST, TURN LEFT INTO WATERMEYER STREET, PROCEED STRAIGHT INTO WATLOO ROAD, PROCEED AND TURN LEFT INTO ZASM STREET, PROCEED AND TURN RIGHT INTO MASAKHANE STREET, PROCEED AND ENTER DENNEBOOM STATION MAIN TAXI RANK. OFFLOAD AND LOAD.

7.1.1.2 DENNEBOOM STATION MAIN TAXI RANK (Origin), BOSMAN STATION TAXI RANK (Destination) -GPTSHMATA1902(1001MY1001K100052041)FROM DENNEBOOM STATION MAIN TAXI RANK, LOAD, PROCEED STRAIGHT INTO MASAKHANE ROAD, PROCEED STRAIGHT INTO WATLOO ROAD, PROCEED STRAIGHT INTO WATERMEYER ROAD, PROCEED AND TURN RIGHT INTO N4 WEST, PROCEED STRAIGHT INTO PRETORIUS STREET, PROCEED AND TURN LEFT INTO GORDON ROAD, LOAD AND OFFLOAD, PROCEED AND TURN RIGHT INTO DUNCAN STREET, OFFLOAD ONLY, PROCEED AND TURN RIGHT INTO LYNWOOD ROAD, LOAD AND OFFLOAD, PROCEED AND TURN RIGHT INTO PARK STREET, OFFLOAD, PROCEED AND TURN RIGHT STADIUM, PROCEED AND TURN LEFT INTO ANDRIES STREET OFFLOAD PROCEED AND TURN RIGHT INTO BOSMAN STATION MAIN TAXI RANK, LOAD AND OFFLOAD.

RETURN USING SAME ROUTE:

7.1.1.2 MAMELODI EAST TEMPORARY ALLOCATED TAXI RANK (Origin), ROSSLYN MAIN TAXI RANK (Destination) -GPTSH(MATA)1931A1(10024D1001Q600170903)From Mamelodi East informal Taxi Rank join Baviaan Road proceed and turn left into Zambezi/ cullinan Road proceed, drop and load at Baviaanspoort, kameeldrift, Zambezi Shopping mall, kolonade, Sinoville proceed and turn right into Lavender road, turn left into Onderstepoort, proceed and pass Akasia proceed and join Brits Road proceed and join Rosslyn road proceed and turn left into Rosslyn Shopping Centre proceed and turn left into Rosslyn Taxi Rank drop and load all the way.

7.1.1.2 DENNEBOOM/MAMELODI EAST TAXI RANK (Origin), SOSHANGUVE (SOSHANGUVE) (Destination) -GPTSH(MATA)1936A(1001QA1000MW00170899)From Denneboom Taxi Rank in Mamelodi via Stormvoel Road into N1 High way join to Bakwena Platinum Road- join Mabopane High Way (R80) – join Commissioner Street- proceed and turn right into Buitekant Street – proceed and turn left into Rietgat Taxi Rank and back to Mamelodi using the same route off loading only.
From Denneboom Taxi Rank and back to Mamelodi using the same route off loading only.

From Rietgat Taxi rank in Soshanguve- turn right into Buitekant Street- proceed into Commissioner Street – join Mabopane High Way (R80) join Bakwena Platinum Road join N1 High Way into Stormvoel Road turn right into

Denneboom Taxi rank off loading only and return back to Soshanguve using the same route. ALTERNATIVE ROUTE

From Denneboom Taxi Rank in Mamelodi turn left into Stormvoel road, proceed with Stormvoel road, turn right into N1 Pietersburg High Way proceed and turn left into Walmanstal R163 road proceed and turn right into Hammanskraal R101 road, turn right into Rooival R101 road proceed and turn right into Soutpans M35 road, proceed and turn left into Soshanguve road and turn right into Commissioner road proceed and turn right into Buitekant Street proceed and turn left into Rietgat Taxi Rank in Soshanguve and return using the same route(back to denneboom taxi rank) in Mamelodi.

7.1.1.2 Silverton (Old Pretoria Rd) (Origin), Silverton (Old Pretoria Rd) (Destination) -

GPTSH(MATA)1937(1000PH1000PH00170570)FROM SILVERTON RAILWAY STATION TO AROUND SILVERTON AREA

From Silverton station on Moreleta street towards west proceed straight turn left into Cresswell street proceed turn right into Pretoria Road proceed straight turn left into Cussonia street proceed straight turn left into Onida street proceed join Fakkel street proceed straight turn left into Moreleta street to Silverton station load and off load. Drop off and load all the way.

B. From Silverton station on Moreleta street toward west into Dykor street proceed straight turn left into Pretoria street proceed and turn right into Fakkel street proceed and turn left into President street proceed straight turn left into Van wyk street proceed straight turn left into Jansmyn street proceed and turn right into Fountain street proceed turn left into Moreleta street. Proceed up to Silverton station informal taxi rank, drop off and load all the way.

7.1.1.2 DENNEBOOM\MAMELODI MAIN TAXI RANK (Origin), DE LA REY (Lyttleton Manor) (Destination) -

GPTSH(MATA)1938(1001P91372YD00170574)ALTERNATIVE

From Denneboom – Simon Ver Mooten turn left proceed – drop and load on corner Hans Strydom (M10) and R104 (Bronkhorstpruit) proceed straight drop and load into Mooiplaas A.H. proceed into Pienaarspoort A.H. area drop and load proceed and turn right on R515 (R25) Kempton park.

Proceed into Bapsfontein A.H. Road. Proceed drop & load in Donkerhoek A.H. area proceed drop/load in Boschkop A.H. area proceed drop/load in Kanana informal settlement area.

Proceed and turn left into R25 drop/load on Rietfontein A.H. area proceed drop/load in Dorstfontein A.H. area proceed drop/load in Vaalbank A.H. area. Proceed and turn left into Dela Ray street proceed turn right into Lamhan street informal taxi rank.

Return the same route drop off and load all the way.

RETURN ROUTE

From Onbekend informal taxi rank proceed straight on R25 Bronkhorstpruit Road proceed and pass corner M6 and R25 informal taxi rank proceed on R25 north and turn left into R515 (R25) proceed and turn left into R104 proceed and turn right into Hans Strydom proceed into Mamelodi East taxi rank drop off and load all the way.

7.1.1.2 DENNEBOOM/MAMELODI EAST TAXI RANK (Origin), TEMBISA OAKMOOR TAXI RANK (Destination) -GPTSHMATA1932A1(1001MY1001MK10052127)FROM DENNEBOOM/MAMELODI EAST TAXI RANK LOAD, PROCEED AND JOIN MASAKHANE ROAD, PROCEED AND JOIN WATLOO ROAD, PROCEED AND JOIN WATER MEYER ROAD, TURN RIGHT INTO N4 WEST, PROCEED AND TURN LEFT INTO N1 SOUTH, PROCEED TURN LEFT INTO BOTHA AVENUE, DROP OFF AT IRENE STATION, PROCEED AND JOIN IRENE ROAD, PROCEED STRAIGHT UNTIL AT OLIFANTS FONTEIN ROAD DROP OFF, PROCEED AND PASS TEMBISA HOSPITAL DROP OFF, PROCEED AND JOIN BRIAN MAZIBUKO STREET, PROCEED STRAIGHT INTO TEMBISA OAKMOOR TAXI RANK DROP OFF AND LOAD.

RETURN BACK THE SAME ROUTE.

- 7.1.1.2 DENNEBOOM/MAMELODI EAST TAXI RANK (Origin), Cullinan (Oak Ave & R513) (Destination) -GPTSH(MATA)1930(1001QA1000Q210120460)FROM DENNEBOOM/ MAMELODI EAST TAXI RANK LOAD, TURN RIGHT INTO TSAMAYA ROAD, PROCEED AND TURN LEFT INTO BAVIAAN ROAD, PROCEED AND RIGHT INTO CULLINAN ROAD, PROCEED STRAIGHT INTO CULLINAN SHOPPING CENTRE DROP OFF AND LOAD, AND RETURN BACK SAME ROUTE TO DENNEBOOM /MAMELODI EAST TAXI RANK.
- 7.1.1.2 DENNEBOOM STATION MAIN TAXI RANK (Origin), DENNILTON MAIN TAXI RANK* (Destination) -GPSTH(MATA)1933 (1001MY10020G00170533)FROM DENNEBOOM/ MAMELODI EAST TAXI RANK LOAD, TURN RIGHT INTO TSAMAYA ROAD, PROCEED AND TURN LEFT INTO BAVIAAN ROAD, PROCEED STRAIGHT AND JOIN MOLOTO, PROCEED AND PASS MOLOTO VILLAGE, PROCEED AND TURN LEFT INTO KWAMHLANGA TAXI RANK, OFF LOAD AND RETURN BACK TO MOLOTO ROAD, PROCEED AND TURN RIGHT INTO DENNILTON ROAD, PROCEED AND OFFF LOAD AT MOTHETSI SHOPPING CENTER, PHILADELPHIA HOSPITAL, TURN RIGHT INTO VERINA ROAD, TURN LEFT INTO DENNILTON TAXI RANK, OFFLOAD AND LOAD.

RETURN BACK SAME ROUTE TO DENNEBOOM /MAMELODI EAST TAXI RANK.

7.1.1.2 DENNEBOOM STATION MAIN TAXI RANK (Origin), Gapamadi (Greater Groblersdal Rural) (Destination) -GPSTH(MATA)1934 (1001MY52096L10170534)DENNEBOOM /MAMELODI EAST TAXI RANK. GA-GAPANE MAIN TAXI RANK FROM DENNEBOOM/MAMELODI EAST TAXI RANK, LOAD, TURN LEFT INTO TSAMAYA ROAD, PROCEED STRAIGHT AND JOIN STORMVOEL ROAD, TURN RIGHT INTO N1 NORTH, OFFRAMP INTO TZANEEN ROAD, PROCEED AND PASS PIETERSBURG, TURN RIGHT INTO SOLOMON DALE ROAD, PROCE

AND PASS MOEKETSI RAILWAY STATION. JOIN DUIWELKLOOF ROAD. TURN LEFT INTO MODJADJI DRIVE . TURN LEFT INTO GA-KGAPANE MAIN TAXI RANK. OFF-LOAD AND LOAD. RETURN BACK SAME ROUTE TO DENNEBOOM /MAMELODI EAST TAXI RANK.

7.1.1.3 Silverton (Old Pretoria Rd) (Origin), EASTLYN PLAZA MAIN TAXI RANK (Destination) -

GPTSH(MATA)1936(1000PH1001TZ00170565)From Silverton station on Moreleta street proceed straight towards west turn right into Dykor street proceed straight, turn left into Stormvoel street proceed straight turn right into Malgas road and turn left into East Lynn taxi rank. Drop off and load all the way.

B. From Silverton station on Moreleta street towards west proceed straight turn right into Cresswell street proceed turn left into koedoespoort street proceed straight into Baviaanspoort road and turn left into Malgas street and turn left into East Lynn taxi tank. Drop off and load all the way.

7.1.1.3 DENNEBOOM/MAMELODI MAIN TAXI RANK (Origin), CENTURION TAXI RANK (Destination) -

GPTSH(MATA)1935(1001P91001KT00170561)ALTERNATIVE: From N1 turn left into Rigel Avenue, turn right into Rigel Avenue proceed straight and turn left into Nepture street proceed and turn left into Orion street and turn right into Muskejaad street proceed turn right into Cliff street proceed into Skilpal street proceed and turn left into Elephant street proceed and turn left into Cliff street.

Proceed and off rand into Delmas Road turn right into Hans strydom proceed and join M10 Sunderland Ridge turn left into Kruger Avenue turn right into Hofmeyer turn left into Botha Avenue proceed and turn right into M19 Cantonment Road

Proceed and join Rabie proceed and turn left into Jean Avenue proceed and turn right into Hendrick Verwoed Avenue. Proceed and turn left into Embarkment road proceed and turn right into Gordon Hood and turn left into Heuwel Avenue proceed and turn right into Mike Crawford street proceed into Centurion taxi rank. RETURN ROUTE FROM CENTURION TO MAMELODI

Nellmapius to John Voster.

From Centurion main taxi rank proceed and turn right into South street proceed and turn right into Heuwel street proceed and turn left into John Voster proceed and turn left into Nellmapius road proceed straight pass R21 proceed and turn left into Delmas Road proceed and turn right into N1 north proceed and join N4 proceed and turn left into Water Meyer proceed and join Watloo Road proceed and turn right into Tsamaya Road, proceed and turn right into Denneboom main taxi rank.

7.1.1.3 DENNEBOOM/MAMELODI EAST TAXI RANK (Origin), WONDERBOOM STATION/WONDERPARK/ROSSLYN (Destination) - GPTSHMATA1931A1(1001MY1000N900052125)FROM DENNEBOOM/MAMELODI EAST TAXI RANK LOAD, INTO TSAMAYA ROAD PROCEED AND JOIN STORMVOEL PROCEED TURN RIGHT INTO N1 TO PIETERSBURG PROCEED TURN LEFT INTO ZAMBESI DRIVE PROCEED PASS KOLONADE, SINOVILLE PROCEED AND TURN RIGHT INTO LAVENDER ROAD, TURN LEFT INTO ONDERSTEPOORT, PROCEED AND PASS AKASIA, PROCEED AND JOIN BRITS ROAD PROCEED AND JOIN ROSSELYN ROAD, PROCEED STRAIGHT INTO ROSSLYN TAXI RANK DROP OFF AND LOAD.

RETURN BACK THE SAME ROUTE. DROP OFF AND LOAD.

7.1.1.3 DENNEBOOM/MAMELODI EAST TAXI RANK (Origin), TEMBISA OAKMOOR TAXI RANK (Destination) -GPTSHMATA1932(1001MY1001MK10052126) FROM DENNEBOOM/MAMELODI EAST TAXI RANK LOAD, PROCEED AND JOIN MASAKHANE ROAD, PROCEED AND JOIN WATLOO ROAD, PROCEED AND JOIN WATER MEYER ROAD, TURN RIGHT INTO N4 WEST, PROCEED AND TURN LEFT INTO N1 SOUTH, PROCEED TURN LEFT INTO JAN SMUTS OFF RAMP (R21) PROCEED AND TURN LEFT INTO OLIFANTSFONTEIN OFF RAMP, TURN RIGHT OLD KEMPTON PARK ROAD DROP OFF, PROCEED STRAIGHT AND TURN LEFT INTO OLD KEMPTON PARK DROP OFF ROAD, TURN RIGHT INTO TEMBISA SOUTH ROAD DROP OFF, PROCEED AND TURN LEFT INTO BRIAN MAZIBUKO STREET DROP OFF, PROCEED STRAIGHT INTO TEMBISA OAKMOOR TAXI RANK DROP OFF AND LOAD.

RETURN BACK THE SAME ROUTE.

7.1.1.3 DENNEBOOM STATION MAIN TAXI RANK (Origin), EKANGALA TEMPORARY ALLOCATED TAXI RANK (Destination) - GPTSHMATA1929(1001MY1201D410052123)FROM DENNEBOOM STATION LOAD, TURN RIGHT INTO TSAMAYA ROAD, PROCEED AND TURN LEFT INTO BAVIAAN ROAD, PROCEED AND RIGHT INTO CULLINAN ROAD, PROCEED AND PASS CULLINAN SHOPPING CENTRE, PROCEED AND TURN LEFT INTO BRONKORSPRUIT ROAD, PROCEED AND TURN RIGHT INTO EKANGALA TAXI RANK, OFFLOAD AND LOAD .

RETURN SAME ROUTE

7.1.1.3 DENNEBOOM/MAMELODI EAST TAXI RANK (Origin), WONDERBOOM STATION/WONDERPARK/ROSSLYN (Destination) - GPTSHMATA1931(1001MY1000N800052124)FROM DENNEBOOM/MAMELODI EAST TAXI RANK LOAD, INTO TSAMAYA ROAD PROCEED AND JOIN STORMVOEL PROCEED TURN RIGHT INTO N1 TO PIETERSBURG PROCEED TURN LEFT INTO ZAMBESI DRIVE PROCEED PASS KOLONADE, SINOVILLE PROCEED AND TURN RIGHT INTO LAVENDER ROAD, TURN LEFT INTO ONDERSTEPOORT ROAD TURN LEFT INTO M1 TO

PRETORIA PROCEED UPTO WONDERBOOM STATION DROP OFF AND LOAD, TURN RIGHT INTO RACHEL DE BEER STREET PROCEED PASS THERESA PARK DROP OFF, PROCEED ON RACHEL DE BEER, PROCEED AND JOIN BRITS ROAD, CROSS OVER (R80) MABOPANE HIGHWAY TURN RIGHT INTO HEINRICH AVENUE TURN RIGHT INTO WONDERPARK SHOPPING CENTRE DROP OFF AND LOAD, FROM WONDERPARK SHOPPING CENTRE TURN LEFT INTO HEINRICH AVENUE TURN LEFT INTO BRITS ROAD PROCEED AND TURN LEFT INTO R80 MABOPANE HIGHWAY PROCEED UNTIL AT ROSSLYN OFF RAMP TURN LEFT INTO BRITS ROAD PROCEED AND JOIN ROSSLYN ROAD INTO ROSSLYN SHOPPING CENTRE DROP OFF AND LOAD,

RETURN BACK SAME ROUTE TO WONDERBOOM STATION, TURN RIGHT INTO ONDERSTEPOORT ROAD PROCEED AND TURN RIGHT INTO LAVENDER ROAD PROCEED AND TURN LEFT INTO ZAMBESI ROAD PROCEED, PASS SINOVILLE, PASS KOLONADE PROCEED AND TURN RIGHT INTO N1 SOUTH PROCEED AND TURN LEFT INTO STORNVOEL / MAMELODI OFF RAMP PROCEED AND TURN LEFT STORMVOEL ROAD TURN RIGHT INTO MASAKHANE ROAD TURN RIGHT INTO ZASM STREET, TURN RIGHT INTO DENNEBOOM STATION DROP OFF.

7.1.1.3 DENNEBOOM/MAMELODI EAST TAXI RANK (Origin), HAMMANSKRAAL/KOPANONG MAIN TAXI RANK (Destination) - GPTSHMATA1928(1001MY1001N100052122)FROM DENNEBOOM STATION MAIN TAXI RANK, LOAD, TURN LEFT INTO TSAMAYA ROAD, PROCEED STRAIGHT INTO STORMVOEL STREET, PROCEED AND TURN RIGHT INTO N1 NORTH, PROCEED TURN LEFT AT WALLMANSTHAL OFF RAMP, TURN RIGHT INTO R101 NORTH, PROCEED AND CROSS DOUGLAS ROAD, PROCEED AND TURN LEFT INTO HAMMANSKRAAL/KOPANONG MAIN TAXI RANK.

FROM HAMMANSKRAAL KOPANONG MAIN TAXI RANK, LOAD, TURN RIGHT INTO HERMAN STREET, TURN RIGHT INTO R101, TURN LEFT TOWARDS WALLMANSTHAL ROAD, PROCEED AND TURN RIGHT INTO N1 SOUTH, PROCEED AND TURN LEFT INTO STORMVOEL/MAMELODI OFF RAMP, PROCEED AND TURN LEFT STORMVOEL ROAD, PROCEED AND TURN RIGHT INTO MASAKHANE ROAD, TURN RIGHT INTO ZASM STREET, PROCEE INTO DENNEBOOM MAIN TAXI RANK. OFFLOAD AND LOAD

7.1.1.3 DENNEBOOM/MAMELODI EAST TAXI RANK (Origin), MIDRAND/ALEXANDRA/SANDTON CITY (Destination) -GPTSHMATA1927(1001MY1001KO10052121)FROM DENNEBOOM/MAMELODI EAST MAIN TAXI RANK, LOAD, PROCEED INTO MASAKHANE ROAD, PROCEED INTO WATLOO ROAD, PROCEED STRAIGHT INTO WATERMEYER ROAD, PROCEED AND TURN RIGHT INTO N4 WEST, PROCEED AND TURN LEFT N1 SOUTH, PROCEED AND PASS CENTURION, PROCEED TURN LEFT INTO OLD JOHANNESBURG ROAD, PROCEED AND TURN RIGHT INTO BRAKFONTEIN ROAD, PROCEED AND TURN LEFT INTO OLD JOHANNESBURG ROAD. PROCEED AND TURN RIGHT INTO R562 WEST, TURN LEFT INTO NOORDWYK LEYER ROAD, PLROCEED AND TURN LEFT INTO VODACOM BOULEVARD, OFFLOAD ONLY, TURN BACK INTO BOULEVARD ROAD, PROCEED AND TURN LEFT INTO NOORDWYK LEYER ROAD, PROCEED AND TURN LEFT INTO NEW ROAD AVENUE, PROCEED AND TURN RIGHT INTO OLD PRETORIA MAIN ROAD, PROCEED AND TURN LEFT INTO SUID STREET, PROCEED INTO MIDRAND TAXI RANK. OFFLOAD ONLY, TURN RIGHT INTO SUID STREET, TURN LEFT INTO OLD PRETORIA MAIN ROAD, PROCEED AND TURN RIGHT INTO ALLENDALE ROAD, TURN LEFT MI SOUTH, PROCEED AND OFFRAMP LEFT INTO WOODMEAD ROAD, PROCEED AND TURN LEFT INTO WOODMEAD DRIVE, PROCEED AND TURN RIGHT INTO PRETORIA MAIN ROAD, PROCEED AND TURN LEFT INTO WATT AVENUE, PROCEED AND TURN LEFT INTO THIRD AVENUE, PROCEED INTO ALEXANDER MAIN TAXI RANK, OFFLOAD ONLY, PROCEED AND TURN RIGHT INTO THIRD AVENUE, PROCEED AND TURN LEFT INTO OLD PRETORIA MAIN ROAD, PROCEED AND TURN RIGHT INTO M85 (ARTRIGHT DRIVE), PROCEED AND TURN LEFT INTO KATHERINE AVENUE, TURN RIGHT SANDTON CITY MAIN TAXI RANK, OFFLOAD AND LOAD.

RETURN BACK USING SAME ROUTE.

7.1.1.3 DENNEBOOM/MAMELODI EAST TAXI RANK (Origin), CENTURION TAXI RANK (Destination) -GPTSHMATA1926(1001MY1001KT00052120)FROM DENNEBOOM/MAMELODI EAST MAIN TAXI RANK, LOAD, PROCEED INTO MASAKHANE ROAD, PROCEED INTO WATLOO ROAD, PROCEED INTO WATERMEYER ROAD, PROCEED AND TURN RIGHT INTO N4 WEST, PROCEED ANDD TURN LEFT INTO N1 SOUTH, PROCEED AND OFFRAMP LEFT INTO JOHN VOSTER DRIVE, PROCEED AND TURN RIGHT INTO LENCHEN AVENUE, TURN LEFT INTO SOUTH STREET, TURN LEFT INTO CENTURION MAIN TAXI RANK, OFFLOAD AND LOAD.

RETURN TRIP.

FROM CENTURION MAIN TAXI RANK, LOAD, TURN RIGHT INTO SOUTH STREET, PROCEED AND TURN RIGHT INTO HEUEEL STREET, PROCEED AND TURN LEFT INTO JOHN VOSTER DRIVE, PROCEED AND TURN LEFT INTO N1 NORTH, PROCEED AND TURN LEFT INTO N4 EAST, PROCEED AND TURN LEFT INTO WATERMEYER ROAD, PROCEED AINTO WATLOO ROAD, TURN LEFT INTO ZASM STREET, PROCEED AND TURN RIGHT INTO MASAKHANE ROAD, PROCEED AND ENTER DENNEBOOM STATION MAIN TAXI RANK, OFFLOAD AND LOAD,

7.1.1.3 DENNEBOOM/MAMELODI EAST TAXI RANK (Origin), BROOKLYN TAXI RANK (Destination) -

GPTSHMATA1925(1001MY1000L300052119)FROM DENNEBOOM/MAMELODI EAST TAXI RANK LOAD, PROCEED AND JOIN MASAKHANE ROAD, PROCEED AND JOIN SIMON VER MOOTEN ROAD DROP OFF AND LOAD, PROCEED AND TURN RIGHT INTO N4, TO PRETORIA, PROCEED AND TURN LEFT INTO GORDON ROAD DROP OFF AND LOAD, PROCEED AND JOIN DUNCAN ROAD DROP OFF AND LOAD, PROCEED UPTO BROOKLYN SHOPPING CENTRE TAXI RANK DROP OFF AND LOAD.

RETURN ROUTE:

FROM BROOKLYN SHOPPING CENTRE TAXI RANK LOAD, PROCEED INTO DUNCAN STREET, PROCEED AND TURN RIGHT INTO LYNWOOD ROAD DROP OFF AND LOAD, PROCEED AND TURN LEFT INTO LYNBURN ROAD DROP OFF AND LOAD, PROCEED TURN RIGHT INTO WATER MEYER STREET DROP OFF AND LOAD, PROCEED AND JOIN WATLOO ROAD, TURN LEFT INTO ZASM ROAD, PROCEED STRAIGHT INTO DENNEBOOM/MAMELODI EAST TAXI RANK.

7.1.1.4 DENNEBOOM/MAMELODI EAST TAXI RANK (Origin), ONBEKEND/WELBEKEND TEMPORARY ALLOCATED TAXI RANK (Destination) - GPTSHMATA1924(1001MY1205UD00052118)FROM DENNEBOOM/MAMELODI EAST TAXI RANK LOAD, PROCEED AND JOIN MASAKHANE ROAD, PROCEED AND JOIN SIMON VER MOOTEN ROAD DROP OFF AND LOAD, PROCEED AND TURN LEFT INTO LYWOOD ROAD DROP OFF AND LOAD, PROCEED AND TURN RIGHT INTO HANS STRYDOM ROAD DROP OFF AND LOAD, PROCEED AND TURN LEFT INTO GARSFONTEIN ROAD DROP OFF AND LOAD, PROCEED AND PASS PRETORIA EAST HOSPITAL DROP OFF AND LOAD, PASS WOODLANDS BOULEVARD, MOOIKLOOF, RIETFONTIEN, GROOTFONTEIN, TIERPOORT, PROCEED AND TURN LEFT INTO R25 TO BRONKHORSPRUIT, PROCEED AND TURN LEFT INTO M6(LYNWOOD ROAD) DROP OFF AND LOAD.

RETURN BACK THE SAME ROUTE, DROP OFF AND LOAD.

7.1.1.4 DENNEBOOM/MAMELODI EAST TAXI RANK (Origin), WOODLOANDS/MORELETA EAST TEMPORARY ALLOCATED TAXI RANK (Destination) - GPTSHMATA1923(1001MY1205MW00052116)FROM DENNEBOOM/MAMELODI EAST TAXI RANK LOAD, PROCEED AND JOIN MASAKHANE ROAD, TURN LEFT INTO SIMON VER MOOTEN ROAD DROP OFF AND LOAD, PROCEED AND TURN LEFT INTO OLD PRETORIA ROAD DROP OFF AND LOAD, PROCEED TURN RIGHT INTO LIBERTAS ROAD DROP OFF AND LOAD, PROCEED TURN LEFT INTO STELLENBERG AVENUE DROP OFF AND LOAD, PROCEED AND TURN LEFT INTO OLYMPUS DRIVE DROP OFF AND LOAD, PROCEED AND TURN LEFT INTO OLYMPUS DRIVE DROP OFF AND LOAD, PROCEED AND JOIN DEVILLE BOIS MARVIL DRIVE DROP OFF AND LOAD, PROCEED AND PROCEED AND TURN LEFT INTO OLYMPUS DRIVE DROP OFF AND LOAD, PROCEED AND JOIN DEVILLE BOIS MARVIL DRIVE DROP OFF AND LOAD, PROCEED STRAIGHT UPTO OLIVEWOOD CENTRE DROP OFF AND LOAD, PROCEED STRAIGHT UPTO ELARDUS PARK SHOPPING CENTRE DROP OFF AND LOAD.

RETURN BACK THE SAME ROUTE, DROP OFF AND LOAD.

7.1.1.4 DENNEBOOM/MAMELODI EAST TAXI RANK (Origin), SILVERLAKE TEMORARY ALLOCATED TAXI RANK (Destination) - GPTSHMATA1920A1(1001MY1000MM00052113)FROM DENNEBOOM/MAMELODI EAST TAXI RANK LOAD, PROCEED INTO MASAKHANE ROAD, PROCEED AND JOIN SIMON VER MOOTEN ROAD DROP OFF AND LOAD, PROCEED AND TURN LEFT INTO OLD PRETORIA ROAD DROP OFF AND LOAD, PROCEED AND TURN RIGHT INTO LIBERTAS ROAD DROP OFF AND LOAD, PROCEED AND TURN LEFT INTO STELLENBERG ROAD DROP OFF AND LOAD, PROCEED AND PASS HANSDRIJDOM ROAD, PROCEED INTO TRADE CENTRE DROP OFF AND LOAD.

RETURN BACK THE SAME ROUTE, DROP OFF AND LOAD.

7.1.1.4 DENNEBOOM/MAMELODI EAST TAXI RANK (Origin), ELARDUSPARK VIA MORELETA PARK TEMPORARY ALLOCATED TAXI RANK (Destination) - GPTSHMATA1922(1001MY1205MT00052115)FROM DENNEBOOM/MAMELODI EAST TAXI RANK LOAD, PROCEED AND JOIN MASAKHANE ROAD, PROCEED AND JOIN WATLOO ROAD, PROCEED AND JOIN WATER MEYER STREET DROP OFF AND LOAD, PROCEED AND TURN RIGHT INTO CUSSONIA STREET DROP OFF AND LOAD, PROCEED AND TURN LEFT INTO MEIRING NAUDE STREET DROP OFF AND LOAD, PROCEED AND CROSS LYNWOOD ROAD, PROCEED STRAIGHT INTO N1 SOUTH, PROCEED STRIAGHT AND TURN LEFT INTO DELMAS OFF RAMP, TURN RIGHT INTO ELARDUS PARK SHOPPING CENTRE DROP OFF AND LOAD.

RETURN BACK THE SAME ROUTE, DROP OFF AND LOAD.

7.1.1.4 DENNEBOOM/MAMELODI EAST TAXI RANK (Origin), CONSTANTIA PARK TEMPORARY ALLOCATED TAXI RANK (Destination) - GPTSHMATA1921(1001MY1205OE00052114)FROM DENNEBOOM/MAMELODI EAST TAXI RANK LOAD, PROCEED AND JOIN MASAKHANE ROAD, PROCEED AND JOIN SIMON VER MOOTEN ROAD DROP OFF AND LOAD, PROCEED AND TURN RIGHT INTO LYNWOOD ROAD DROP OFF AND LOAD, PROCEED AND TURN LEFT INTO GENERAL LOUIS BOTHA AVENUE DROP OFF AND LOAD, PROCEED STRAIGHT AND TURN LEFT INTO ATTER BURY ROAD DROP OFF AND LOAD, PROCEED TURN RIGHT INTO WINDSOR DRIVE DROP OFF AND LOAD, PROCEED AND TURN RIGHT INTO JAQUELINE STREET DROP OFF AND LOAD, PROCEED TURN 360 LEFT INTO SERENE STREET DROP OFF AND LOAD, PROCEED AND TURN LEFT INTO ISIE SMUTS STREET DROP OFF AND LOAD, PROCEED AND TURN LEFT INTO DUVERNOY STREET DROP OFF AND LOAD, PROCEED STRAIGHT INTO CONSTANTIA PARK TEMPORARY ALLOCATED TAXI RANK DROP OFF AND LOAD.

RETURN BACK THE SAME ROUTE, DROP OFF AND LOAD.

7.1.1.4 DENNEBOOM/MAMELODI EAST TAXI RANK (Origin), WATERKLOOF VIA LYNWOOD ROAD (BROOKLYN SHOPPING CENTRE) (Destination) - GPTSHMATA1918(1001MY1205O400052098)FROM DENNEBOOM/MAMELODI EAST TAXI RANK LOAD, PROCEED INTO MASAKHANE ROAD, PROCEED AND JOIN WATLOO ROAD, PROCEED AND JOIN WATER MEYER ROAD DROP OFF AND LOAD, PROCEED AND JOIN LYNBURG STREET DROP OFF AND LOAD, PROCEED AND TURN LEFT INTO GLENWOOD ROAD DROP OFF AND LOAD, TURN RIGHT INTO LYNWOOD ROAD DROP OFF AND LOAD, PROCEED STRAIGHT AND TURN LEFT INTO DUNCAN ROAD DROP OFF AND LOAD, TURN LEFT INTO CROWN STREET DROP OFF AND LOAD, PROCEED AND TURN RIGHT INTO BROOKLYN SHOPPING CENTRE DROP OFF AND LOAD.

RETURN BACK THE SAME ROUTE, DROP OFF AND LOAD.

7.1.1.4 DENNEBOOM/MAMELODI EAST TAXI RANK (Origin), ERASMUS KLOOF TAXI RANK (Destination) -GPTSHMATA1919(1001MY10011Q00052099)FROM DENNEBOOM/MAMELODI EAST TAXI RANK LOAD, PROCEED INTO MASAKHANE ROAD, TURN LEFT INTO SIMON VER MOOTEN ROAD DROP OFF AND LOAD, PROCEED STRAIGHT AND TURN LEFT INTO LYNWOOD ROAD DROP OFF AND LOAD, TURN RIGHT INTO HANS STRYDOM ROAD DROP OFF AND LOAD, PROCEED AND TURN LEFT INTO DELFY STREET DROP OFF AND LOAD, PROCEED AND TURN RIGHT INTO RUBEN STEIN ROAD DROP OFF AND LOAD, PROCEED STRAIGHT INTO ERASMUS KLOOF TAXI RANK DROP OFF AND LOAD.

RETURN BACK THE SAME ROUTE, AND DROPPING OFF AND LOAD.

7.1.1.4 DENNEBOOM/MAMELODI EAST TAXI RANK (Origin), SILVERLAKE TEMORARY ALLOCATED TAXI RANK (Destination) - GPTSHMATA1920(1001MY1000MM00052112)FROM DENNEBOOM/MAMELODI EAST TAXI RANK LOAD, PROCEED AND JOIN MASAKHANE ROAD, PROCEED AND JOIN SIMON VER MOOTEN ROAD DROP OFF AND LOAD, PROCEED AND TURN LEFT INTO LYNWOOD ROAD DROP OFF AND LOAD, PROCEED AND PASS HANSDRIJDOM ROAD, PROCEED STRAIGHT INTO SILVERLAKE TEMPORARY ALLOCATED TAXI RANK DROP OFF AND LOAD.

RETURN

FROM SILVERLAKE TEMPORARY ALLOCATED TAXI RANK LOAD, PROCEED AND JOIN LYNWOOD ROAD, PROCEED STRAIGHT AND TURN RIGHT INTO SIMON VER MOOTEN ROAD DROP OFF AND LOAD, PROCEED AND JOIN ZASAM STREET DROP OFF AND LOAD, PROCEED AND TURN RIGHT INTO MASAKHANE ROAD, PROCEED INTO DENNEBOOM/MAMELODI EAST TAXI RANK.

7.1.1.4 DENNEBOOM/MAMELODI EAST TAXI RANK (Origin), WATERKLOOF VIA HYPERAMA (INFORMALTAXI RANK) (Destination) - GPTSHMATA1917(1001MY1205O400052097)FROM DENNEBOOM/MAMELODI EAST TAXI RANK LOAD, PROCEED INTO MASAKHANE ROAD, DROP OFF AND LOAD PROCEED AND JOIN WATLOO ROAD, DROP OFF AND LOAD, PROCEED AND JOIN WATER MEYER STREET, DROP OFF AND LOAD, TURN LEFT INTO GLENWOOD ROAD, DROP OFF AND LOAD PROCEED AND TURN RIGHT INTO INGERSOL ROAD DROP OFF AND LOAD, PROCEED AND JOIN LOIS AVENUE DROP OFF AND LOAD, PROCEED STRAIGHT AND TURN RIGHT INTO HYPERAMA SHOPPING CENTRE DROP OFF AND LOAD.

RETURN BACK THE SAME ROUTE TO DENNEBOOM/ MAMELODI EAST TAXI RANK DROP OFF AND LOAD.

7.1.1.4 DENNEBOOM STATION MAIN TAXI RANK (Origin), NEW ROAD\B3 TEMPORARY ALLOCATED TAXI RANK (Destination) - GPTSHMATA1915(1001MY13743Y00052095)FROM DENNEBOOM STATION MAIN TAXI RANK LOAD, TURN LEFT INTO TSAMAYA ROAD ,TURN RIGHT INTO MAKHUBELA STREET, DROP OFF AND LOAD,TURN LEFT INTO SHABANGU STREET, DROP OFF AND LOAD, TURN RIGHT INTO SIBANDA STREET, DROP OFF AND LOAD, PROCEED AND TURN RIGHT INTO MASEHLE STREET, DROP OFF AND LOAD, TURN RIGHT INTO KUBONE STREET, DROP OFF AND LOAD,

RETURN

FROM KUBONE STREET, PROCEED INTO MAKHUBELA STREET, DROP OFF AND LOAD, PROCEED AND TURN LEFT INTO TSAMAYA ROAD, DROP OFF AND LOAD, TURN RIGHT INTO DENNEBOOM STATION MAIN TAXI RANK.DROP OFF AND LOAD.

 AOGPGP0120907 2) GFM MAHLARE 6003230701086 7 not available New OL 6) 	 3) 14453 MAMELODI EAST, MAMELODI, TSHWANE, 0122 MAMELODI AMALGAMATED TAXI ASSOCIATION 5) 1 x 15 (Seating) Gazette Number: GPGTSHW816 (13 Dec 2016)
7.1.) Proposed List of Routes	

7.1.1.) Minibus taxi-type service

7.1.1.1. DENNEBOOM STATION MAIN TAXI RANK (Origin), NEW ROAD\B3 TEMPORARY ALLOCATED TAXI RANK (Destination) - GPTSHMATA1915(1001MY13743Y00052095)FROM DENNEBOOM STATION MAIN TAXI RANK LOAD, TURN LEFT INTO TSAMAYA ROAD, TURN RIGHT INTO MAKHUBELA STREET, DROP OFF AND LOAD, TURN LEFT INTO SHABANGU STREET, DROP OFF AND LOAD, TURN RIGHT INTO SIBANDA STREET, DROP OFF AND LOAD, PROCEED AND TURN RIGHT INTO MASEHLE STREET, DROP OFF AND LOAD, TURN RIGHT INTO KUBONE STREET, DROP OFF AND LOAD,

RETURN

FROM KUBONE STREET, PROCEED INTO MAKHUBELA STREET, DROP OFF AND LOAD, PROCEED AND TURN LEFT INTO TSAMAYA ROAD, DROP OFF AND LOAD, TURN RIGHT INTO DENNEBOOM STATION MAIN TAXI RANK.DROP OFF AND LOAD.

7.1.1.2. DENNEBOOM/MAMELODI EAST TAXI RANK (Origin), WATERKLOOF VIA HYPERAMA (INFORMALTAXI RANK) (Destination) - GPTSHMATA1917(1001MY1205O400052097)FROM DENNEBOOM/MAMELODI EAST TAXI RANK LOAD, PROCEED INTO MASAKHANE ROAD, DROP OFF AND LOAD PROCEED AND JOIN WATLOO ROAD, DROP OFF AND LOAD, PROCEED AND JOIN WATER MEYER STREET, DROP OFF AND LOAD, TURN LEFT INTO GLENWOOD ROAD, DROP OFF AND LOAD PROCEED AND TURN RIGHT INTO INGERSOL ROAD DROP OFF AND LOAD, PROCEED AND JOIN LOIS AVENUE DROP OFF AND LOAD, PROCEED STRAIGHT AND TURN RIGHT INTO HYPERAMA SHOPPING CENTRE DROP OFF AND LOAD.

RETURN BACK THE SAME ROUTE TO DENNEBOOM/ MAMELODI EAST TAXI RANK DROP OFF AND LOAD.

7.1.1.3. DENNEBOOM/MAMELODI EAST TAXI RANK (Origin), SILVERLAKE TEMORARY ALLOCATED TAXI RANK (Destination) - GPTSHMATA1920(1001MY1000MM00052112)FROM DENNEBOOM/MAMELODI EAST TAXI RANK LOAD, PROCEED AND JOIN MASAKHANE ROAD, PROCEED AND JOIN SIMON VER MOOTEN ROAD DROP OFF AND LOAD, PROCEED AND TURN LEFT INTO LYNWOOD ROAD DROP OFF AND LOAD, PROCEED AND PASS HANSDRIJDOM ROAD, PROCEED STRAIGHT INTO SILVERLAKE TEMPORARY ALLOCATED TAXI RANK DROP OFF AND LOAD.

RETURN

FROM SILVERLAKE TEMPORARY ALLOCATED TAXI RANK LOAD, PROCEED AND JOIN LYNWOOD ROAD, PROCEED STRAIGHT AND TURN RIGHT INTO SIMON VER MOOTEN ROAD DROP OFF AND LOAD, PROCEED AND JOIN ZASAM STREET DROP OFF AND LOAD, PROCEED AND TURN RIGHT INTO MASAKHANE ROAD, PROCEED INTO DENNEBOOM/MAMELODI EAST TAXI RANK.

7.1.1.4. DENNEBOOM/MAMELODI EAST TAXI RANK (Origin), SILVERLAKE TEMORARY ALLOCATED TAXI RANK (Destination) - GPTSHMATA1920A1(1001MY1000MM00052113)FROM DENNEBOOM/MAMELODI EAST TAXI RANK LOAD, PROCEED INTO MASAKHANE ROAD, PROCEED AND JOIN SIMON VER MOOTEN ROAD DROP OFF AND LOAD, PROCEED AND TURN LEFT INTO OLD PRETORIA ROAD DROP OFF AND LOAD, PROCEED AND TURN RIGHT INTO LIBERTAS ROAD DROP OFF AND LOAD, PROCEED AND TURN LEFT INTO STELLENBERG ROAD DROP OFF AND LOAD, PROCEED AND PASS HANSDRIJDOM ROAD, PROCEED INTO TRADE CENTRE DROP OFF AND LOAD.

RETURN BACK THE SAME ROUTE, DROP OFF AND LOAD.

7.1.1.5. DENNEBOOM/MAMELODI EAST TAXI RANK (Origin), WATERKLOOF VIA LYNWOOD ROAD (BROOKLYN SHOPPING CENTRE) (Destination) - GPTSHMATA1918(1001MY1205O400052098)FROM DENNEBOOM/MAMELODI EAST TAXI RANK LOAD, PROCEED INTO MASAKHANE ROAD, PROCEED AND JOIN WATLOO ROAD, PROCEED AND JOIN WATER MEYER ROAD DROP OFF AND LOAD, PROCEED AND JOIN LYNBURG STREET DROP OFF AND LOAD, PROCEED AND TURN LEFT INTO GLENWOOD ROAD DROP OFF AND LOAD, TURN RIGHT INTO LYNWOOD ROAD DROP OFF AND LOAD, PROCEED STRAIGHT AND TURN LEFT INTO DUNCAN ROAD DROP OFF AND LOAD, TURN LEFT INTO CROWN STREET DROP OFF AND LOAD, PROCEED AND TURN RIGHT INTO BROOKLYN SHOPPING CENTRE DROP OFF AND LOAD.

RETURN BACK THE SAME ROUTE, DROP OFF AND LOAD.

7.1.1.6. DENNEBOOM/MAMELODI EAST TAXI RANK (Origin), ERASMUS KLOOF TAXI RANK (Destination) -GPTSHMATA1919(1001MY10011Q00052099)FROM DENNEBOOM/MAMELODI EAST TAXI RANK LOAD, PROCEED INTO MASAKHANE ROAD, TURN LEFT INTO SIMON VER MOOTEN ROAD DROP OFF AND LOAD, PROCEED STRAIGHT AND TURN LEFT INTO LYNWOOD ROAD DROP OFF AND LOAD, TURN RIGHT INTO HANS STRYDOM ROAD DROP OFF AND LOAD, PROCEED AND TURN LEFT INTO DELFY STREET DROP OFF AND LOAD, PROCEED AND TURN RIGHT INTO RUBEN STEIN ROAD DROP OFF AND LOAD, PROCEED STRAIGHT INTO ERASMUS KLOOF TAXI RANK DROP OFF AND LOAD.

RETURN BACK THE SAME ROUTE, AND DROPPING OFF AND LOAD.

7.1.1.7. DENNEBOOM/MAMELODI EAST TAXI RANK (Origin), CONSTANTIA PARK TEMPORARY ALLOCATED TAXI RANK (Destination) - GPTSHMATA1921(1001MY1205OE00052114)FROM DENNEBOOM/MAMELODI EAST TAXI RANK LOAD, PROCEED AND JOIN MASAKHANE ROAD, PROCEED AND JOIN SIMON VER MOOTEN ROAD DROP OFF AND LOAD, PROCEED AND TURN RIGHT INTO LYNWOOD ROAD DROP OFF AND LOAD, PROCEED AND TURN LEFT INTO GENERAL LOUIS BOTHA AVENUE DROP OFF AND LOAD, PROCEED STRAIGHT AND TURN LEFT INTO ATTER BURY ROAD DROP OFF AND LOAD, PROCEED TURN RIGHT INTO WINDSOR DRIVE DROP OFF AND LOAD, PROCEED AND TURN RIGHT INTO JAQUELINE STREET DROP OFF AND LOAD, PROCEED TURN LEFT INTO SERENE STREET DROP OFF AND LOAD, PROCEED AND TURN LEFT INTO SERENE STREET DROP OFF AND LOAD, PROCEED AND TURN LEFT INTO SERENE STREET DROP OFF AND LOAD, PROCEED AND TURN LEFT INTO ISIE SMUTS STREET DROP OFF AND LOAD, PROCEED AND TURN LEFT INTO DUVERNOY STREET DROP OFF AND LOAD, PROCEED STRAIGHT INTO CONSTANTIA PARK TEMPORARY ALLOCATED TAXI RANK DROP OFF AND LOAD.

RETURN BACK THE SAME ROUTE, DROP OFF AND LOAD.

7.1.1.8. DENNEBOOM/MAMELODI EAST TAXI RANK (Origin), ELARDUSPARK VIA MORELETA PARK TEMPORARY ALLOCATED TAXI RANK (Destination) - GPTSHMATA1922(1001MY1205MT00052115)FROM DENNEBOOM/MAMELODI EAST TAXI RANK LOAD, PROCEED AND JOIN MASAKHANE ROAD, PROCEED AND JOIN WATLOO ROAD, PROCEED AND JOIN WATER MEYER STREET DROP OFF AND LOAD, PROCEED AND TURN RIGHT INTO CUSSONIA STREET DROP OFF AND LOAD, PROCEED AND TURN LEFT INTO MEIRING NAUDE STREET DROP OFF AND LOAD, PROCEED AND CROSS LYNWOOD ROAD, PROCEED STRAIGHT INTO N1 SOUTH, PROCEED STRIAGHT AND TURN LEFT INTO DELMAS OFF RAMP, TURN RIGHT INTO ELARDUS PARK SHOPPING CENTRE DROP OFF AND LOAD.

RETURN BACK THE SAME ROUTE, DROP OFF AND LOAD.

7.1.1.9. DENNEBOOM/MAMELODI EAST TAXI RANK (Origin), WOODLOANDS/MORELETA EAST TEMPORARY ALLOCATED TAXI RANK (Destination) - GPTSHMATA1923(1001MY1205MW00052116)FROM DENNEBOOM/MAMELODI EAST TAXI RANK LOAD, PROCEED AND JOIN MASAKHANE ROAD, TURN LEFT INTO SIMON VER MOOTEN ROAD DROP OFF AND LOAD, PROCEED AND TURN LEFT INTO OLD PRETORIA ROAD DROP OFF AND LOAD, PROCEED TURN RIGHT INTO LIBERTAS ROAD DROP OFF AND LOAD, PROCEED TURN LEFT INTO STELLENBERG AVENUE DROP OFF AND LOAD, PROCEED AND TURN RIGHT INTO HANS STRYDOM ROAD DROP OFF AND LOAD, PROCEED AND TURN LEFT INTO OLYMPUS DRIVE DROP OFF AND LOAD, PROCEED AND JOIN DEVILLE BOIS MARVIL DRIVE DROP OFF AND LOAD, PROCEED AND PASS WOOD LANDS BOULEVARD AND GOLF COURT DROP OFF AND LOAD, PROCEED STRAIGHT UPTO OLIVEWOOD CENTRE DROP OFF AND LOAD, PROCEED STRAIGHT UPTO ELARDUS PARK SHOPPING CENTRE DROP OFF AND LOAD.

RETURN BACK THE SAME ROUTE, DROP OFF AND LOAD.

7.1.1.1 DENNEBOOM/MAMELODI EAST TAXI RANK (Origin), ONBEKEND/WELBEKEND TEMPORARY ALLOCATED TAXI RANK (Destination) - GPTSHMATA1924(1001MY1205UD00052118)FROM DENNEBOOM/MAMELODI EAST TAXI RANK LOAD, PROCEED AND JOIN MASAKHANE ROAD, PROCEED AND JOIN SIMON VER MOOTEN ROAD DROP OFF AND LOAD, PROCEED AND TURN LEFT INTO LYWOOD ROAD DROP OFF AND LOAD, PROCEED AND TURN RIGHT INTO HANS STRYDOM ROAD DROP OFF AND LOAD, PROCEED AND TURN LEFT INTO GARSFONTEIN ROAD DROP OFF AND LOAD, PROCEED AND PASS PRETORIA EAST HOSPITAL DROP OFF AND LOAD, PASS WOODLANDS BOULEVARD, MOOIKLOOF, RIETFONTIEN, GROOTFONTEIN, TIERPOORT, PROCEED AND TURN LEFT INTO R25 TO BRONKHORSPRUIT, PROCEED AND TURN LEFT INTO M6(LYNWOOD ROAD) DROP OFF AND LOAD.

RETURN BACK THE SAME ROUTE, DROP OFF AND LOAD.

7.1.1.1 DENNEBOOM/MAMELODI EAST TAXI RANK (Origin), BROOKLYN TAXI RANK (Destination) -GPTSHMATA1925(1001MY1000L300052119)FROM DENNEBOOM/MAMELODI EAST TAXI RANK LOAD, PROCEED AND JOIN MASAKHANE ROAD, PROCEED AND JOIN SIMON VER MOOTEN ROAD DROP OFF AND LOAD, PROCEED AND TURN RIGHT INTO N4, TO PRETORIA, PROCEED AND TURN LEFT INTO GORDON ROAD DROP OFF AND LOAD, PROCEED AND JOIN DUNCAN ROAD DROP OFF AND LOAD, PROCEED UPTO BROOKLYN

SHOPPING CENTRE TAXI RANK DROP OFF AND LOAD.

RETURN ROUTE:

FROM BROOKLYN SHOPPING CENTRE TAXI RANK LOAD, PROCEED INTO DUNCAN STREET, PROCEED AND TURN RIGHT INTO LYNWOOD ROAD DROP OFF AND LOAD, PROCEED AND TURN LEFT INTO LYNBURN ROAD DROP OFF AND LOAD, PROCEED TURN RIGHT INTO WATER MEYER STREET DROP OFF AND LOAD, PROCEED AND JOIN WATLOO ROAD, TURN LEFT INTO ZASM ROAD, PROCEED STRAIGHT INTO DENNEBOOM/MAMELODI EAST TAXI RANK.

7.1.1.1 DENNEBOOM/MAMELODI EAST TAXI RANK (Origin), CENTURION TAXI RANK (Destination) -GPTSHMATA1926(1001MY1001KT00052120)FROM DENNEBOOM/MAMELODI EAST MAIN TAXI RANK, LOAD, PROCEED INTO MASAKHANE ROAD, PROCEED INTO WATLOO ROAD, PROCEED INTO WATERMEYER ROAD, PROCEED AND TURN RIGHT INTO N4 WEST, PROCEED ANDD TURN LEFT INTO N1 SOUTH, PROCEED AND OFFRAMP LEFT INTO JOHN VOSTER DRIVE, PROCEED AND TURN RIGHT INTO LENCHEN AVENUE, TURN LEFT INTO SOUTH STREET, TURN LEFT INTO CENTURION MAIN TAXI RANK, OFFLOAD AND LOAD.

RETURN TRIP.

FROM CENTURION MAIN TAXI RANK, LOAD, TURN RIGHT INTO SOUTH STREET, PROCEED AND TURN RIGHT INTO HEUEEL STREET, PROCEED AND TURN LEFT INTO JOHN VOSTER DRIVE, PROCEED AND TURN LEFT INTO N1 NORTH, PROCEED AND TURN LEFT INTO N4 EAST, PROCEED AND TURN LEFT INTO WATERMEYER ROAD, PROCEED AINTO WATLOO ROAD, TURN LEFT INTO ZASM STREET, PROCEED AND TURN RIGHT INTO MASAKHANE ROAD, PROCEED AND ENTER DENNEBOOM STATION MAIN TAXI RANK, OFFLOAD AND LOAD,

7.1.1.1 DENNEBOOM/MAMELODI EAST TAXI RANK (Origin), MIDRAND/ALEXANDRA/SANDTON CITY (Destination) GPTSHMATA1927(1001MY1001KO10052121)FROM DENNEBOOM/MAMELODI EAST MAIN TAXI RANK, LOAD, PROCEED INTO MASAKHANE ROAD, PROCEED INTO WATLOO ROAD, PROCEED STRAIGHT INTO WATERMEYER ROAD, PROCEED AND TURN RIGHT INTO N4 WEST, PROCEED AND TURN LEFT N1 SOUTH, PROCEED AND PASS CENTURION, PROCEED TURN LEFT INTO OLD JOHANNESBURG ROAD, PROCEED AND TURN RIGHT INTO BRAKFONTEIN ROAD, PROCEED AND TURN LEFT INTO OLD JOHANNESBURG ROAD, PROCEED AND TURN RIGHT INTO R562 WEST, TURN LEFT INTO NOORDWYK LEYER ROAD, PLROCEED AND TURN LEFT INTO VODACOM BOULEVARD, OFFLOAD ONLY, TURN BACK INTO BOULEVARD ROAD, PROCEED AND TURN LEFT INTO NOORDWYK LEYER ROAD, PROCEED AND TURN LEFT INTO NEW ROAD AVENUE PROCEED AND TURN RIGHT INTO OLD PRETORIA MAIN ROAD, PROCEED AND TURN LEFT INTO SUID STREET, PROCEED INTO MIDRAND TAXI RANK, OFFLOAD ONLY, TURN RIGHT INTO SUID STREET, TURN LEFT INTO OLD PRETORIA MAIN ROAD, PROCEED AND TURN RIGHT INTO ALLENDALE ROAD, TURN LEFT MI SOUTH, PROCEED AND OFFRAMP LEFT INTO WOODMEAD ROAD, PROCEED AND TURN LEFT INTO WOODMEAD DRIVE, PROCEED AND TURN RIGHT INTO PRETORIA MAIN ROAD. PROCEED AND TURN LEFT INTO WATT AVENUE. PROCEED AND TURN LEFT INTO THIRD AVENUE, PROCEED INTO ALEXANDER MAIN TAXI RANK, OFFLOAD ONLY, PROCEED AND TURN RIGHT INTO THIRD AVENUE, PROCEED AND TURN LEFT INTO OLD PRETORIA MAIN ROAD, PROCEED AND TURN RIGHT INTO M85 (ARTRIGHT DRIVE), PROCEED AND TURN LEFT INTO KATHERINE AVENUE, TURN RIGHT SANDTON CITY MAIN TAXI RANK, OFFLOAD AND LOAD.

RETURN BACK USING SAME ROUTE.

7.1.1.1 DENNEBOOM/MAMELODI EAST TAXI RANK (Origin), HAMMANSKRAAL/KOPANONG MAIN TAXI RANK (Destination) - GPTSHMATA1928(1001MY1001N100052122)FROM DENNEBOOM STATION MAIN TAXI RANK, LOAD, TURN LEFT INTO TSAMAYA ROAD, PROCEED STRAIGHT INTO STORMVOEL STREET, PROCEED AND TURN RIGHT INTO N1 NORTH, PROCEED TURN LEFT AT WALLMANSTHAL OFF RAMP, TURN RIGHT INTO R101 NORTH, PROCEED AND CROSS DOUGLAS ROAD, PROCEED AND TURN LEFT INTO HAMMANSKRAAL/KOPANONG MAIN TAXI RANK.

FROM HAMMANSKRAAL KOPANONG MAIN TAXI RANK, LOAD, TURN RIGHT INTO HERMAN STREET, TURN RIGHT INTO R101, TURN LEFT TOWARDS WALLMANSTHAL ROAD, PROCEED AND TURN RIGHT INTO N1 SOUTH, PROCEED AND TURN LEFT INTO STORMVOEL/MAMELODI OFF RAMP, PROCEED AND TURN LEFT STORMVOEL ROAD, PROCEED AND TURN RIGHT INTO MASAKHANE ROAD, TURN RIGHT INTO ZASM STREET, PROCEE INTO DENNEBOOM MAIN TAXI RANK. OFFLOAD AND LOAD

7.1.1.1 DENNEBOOM STATION MAIN TAXI RANK (Origin), EKANGALA TEMPORARY ALLOCATED TAXI RANK (Destination) - GPTSHMATA1929(1001MY1201D410052123)FROM DENNEBOOM STATION LOAD, TURN RIGHT INTO TSAMAYA ROAD, PROCEED AND TURN LEFT INTO BAVIAAN ROAD,PROCEED AND RIGHT INTO CULLINAN ROAD, PROCEED AND PASS CULLINAN SHOPPING CENTRE, PROCEED AND TURN LEFT INTO BRONKORSPRUIT ROAD, PROCEED AND TURN RIGHT INTO EKANGALA TAXI RANK, OFFLOAD AND LOAD.

RETURN SAME ROUTE

7.1.1.1 DENNEBOOM/MAMELODI EAST TAXI RANK (Origin), WONDERBOOM STATION/WONDERPARK/ROSSLYN (Destination) - GPTSHMATA1931(1001MY1000N800052124)FROM DENNEBOOM/MAMELODI EAST TAXI RANK LOAD, INTO TSAMAYA ROAD PROCEED AND JOIN STORMVOEL PROCEED TURN RIGHT INTO N1 TO PIETERSBURG PROCEED TURN LEFT INTO ZAMBESI DRIVE PROCEED PASS KOLONADE, SINOVILLE PROCEED AND TURN RIGHT INTO LAVENDER ROAD, TURN LEFT INTO ONDERSTEPOORT ROAD TURN LEFT INTO M1 TO PRETORIA PROCEED UPTO WONDERBOOM STATION DROP OFF AND LOAD, TURN RIGHT INTO RACHEL DE BEER STREET PROCEED PASS THERESA PARK DROP OFF, PROCEED ON RACHEL DE BEER, PROCEED AND JOIN BRITS ROAD, CROSS OVER (R80) MABOPANE HIGHWAY TURN RIGHT INTO HEINRICH AVENUE TURN RIGHT INTO WONDERPARK SHOPPING CENTRE DROP OFF AND LOAD, FROM WONDERPARK SHOPPING CENTRE TURN LEFT INTO HEINRICH AVENUE TURN LEFT INTO BRITS ROAD PROCEED AND TURN LEFT INTO R80 MABOPANE HIGHWAY PROCEED UNTIL AT ROSSLYN OFF RAMP TURN LEFT INTO BRITS ROAD PROCEED AND JOIN ROSSLYN ROAD INTO ROSSLYN SHOPPING CENTRE DROP OFF AND LOAD,

RETURN BACK SAME ROUTE TO WONDERBOOM STATION, TURN RIGHT INTO ONDERSTEPOORT ROAD PROCEED AND TURN RIGHT INTO LAVENDER ROAD PROCEED AND TURN LEFT INTO ZAMBESI ROAD PROCEED, PASS SINOVILLE, PASS KOLONADE PROCEED AND TURN RIGHT INTO N1 SOUTH PROCEED AND TURN LEFT INTO STORNVOEL / MAMELODI OFF RAMP PROCEED AND TURN LEFT STORMVOEL ROAD TURN RIGHT INTO MASAKHANE ROAD TURN RIGHT INTO ZASM STREET, TURN RIGHT INTO DENNEBOOM STATION DROP OFF.

7.1.1.1 DENNEBOOM/MAMELODI EAST TAXI RANK (Origin), WONDERBOOM STATION/WONDERPARK/ROSSLYN (Destination) - GPTSHMATA1931A1(1001MY1000N900052125)FROM DENNEBOOM/MAMELODI EAST TAXI RANK LOAD, INTO TSAMAYA ROAD PROCEED AND JOIN STORMVOEL PROCEED TURN RIGHT INTO N1 TO PIETERSBURG PROCEED TURN LEFT INTO ZAMBESI DRIVE PROCEED PASS KOLONADE, SINOVILLE PROCEED AND TURN RIGHT INTO LAVENDER ROAD, TURN LEFT INTO ONDERSTEPOORT, PROCEED AND PASS AKASIA, PROCEED AND JOIN BRITS ROAD PROCEED AND JOIN ROSSELYN ROAD, PROCEED STRAIGHT INTO ROSSLYN TAXI RANK DROP OFF AND LOAD.

RETURN BACK THE SAME ROUTE. DROP OFF AND LOAD.

7.1.1.1 DENNEBOOM/MAMELODI EAST TAXI RANK (Origin), TEMBISA OAKMOOR TAXI RANK (Destination) -GPTSHMATA1932(1001MY1001MK10052126)FROM DENNEBOOM/MAMELODI EAST TAXI RANK LOAD, PROCEED AND JOIN MASAKHANE ROAD, PROCEED AND JOIN WATLOO ROAD, PROCEED AND JOIN WATER MEYER ROAD, TURN RIGHT INTO N4 WEST, PROCEED AND TURN LEFT INTO N1 SOUTH, PROCEED TURN LEFT INTO JAN SMUTS OFF RAMP (R21) PROCEED AND TURN LEFT INTO OLIFANTSFONTEIN OFF RAMP, TURN RIGHT OLD KEMPTON PARK ROAD DROP OFF, PROCEED STRAIGHT AND TURN LEFT INTO OLD KEMPTON PARK DROP OFF ROAD, TURN RIGHT INTO TEMBISA SOUTH ROAD DROP OFF, PROCEED AND TURN LEFT INTO BRIAN MAZIBUKO STREET DROP OFF, PROCEED STRAIGHT INTO TEMBISA OAKMOOR TAXI RANK DROP OFF AND LOAD.

RETURN BACK THE SAME ROUTE.

7.1.1.1 DENNEBOOM\MAMELODI MAIN TAXI RANK (Origin), CENTURION TAXI RANK (Destination) -

GPTSH(MATA)1935(1001P91001KT00170561)ALTERNATIVE: From N1 turn left into Rigel Avenue, turn right into Rigel Avenue proceed straight and turn left into Nepture street proceed and turn left into Orion street and turn right into Muskejaad street proceed turn right into Cliff street proceed into Skilpal street proceed and turn left into Elephant street proceed and turn left into Cliff street.

Proceed and off rand into Delmas Road turn right into Hans strydom proceed and join M10 Sunderland Ridge turn left into Kruger Avenue turn right into Hofmeyer turn left into Botha Avenue proceed and turn right into M19 Cantonment Road.

Proceed and join Rabie proceed and turn left into Jean Avenue proceed and turn right into Hendrick Verwoed Avenue. Proceed and turn left into Embarkment road proceed and turn right into Gordon Hood and turn left into Heuwel Avenue proceed and turn right into Mike Crawford street proceed into Centurion taxi rank.

RETURN ROUTE FROM CENTURION TO MAMELODI

Nellmapius to John Voster.

From Centurion main taxi rank proceed and turn right into South street proceed and turn right into Heuwel street proceed and turn left into John Voster proceed and turn left into Nellmapius road proceed straight pass R21 proceed and turn left into Delmas Road proceed and turn right into N1 north proceed and join N4 proceed and turn left into Water Meyer proceed and join Watloo Road proceed and turn right into Tsamaya Road, proceed and turn right into Denneboom main taxi rank.

7.1.1.2 DENNEBOOM STATION MAIN TAXI RANK (Origin), Gapamadi (Greater Groblersdal Rural) (Destination) -GPSTH(MATA)1934 (1001MY52096L10170534)DENNEBOOM /MAMELODI EAST TAXI RANK. GA-GAPANE MAIN TAXI RANK FROM DENNEBOOM/MAMELODI EAST TAXI RANK, LOAD, TURN LEFT INTO TSAMAYA

ROAD, PROCEED STRAIGHT AND JOIN STORMVOEL ROAD, TURN RIGHT INTO N1 NORTH, OFFRAMP INTO TZANEEN ROAD, PROCEED AND PASS PIETERSBURG, TURN RIGHT INTO SOLOMON DALE ROAD, PROCEED AND PASS MOEKETSI RAILWAY STATION, JOIN DUIWELKLOOF ROAD, TURN LEFT INTO MODJADJI DRIVE, TURN LEFT INTO GA-KGAPANE MAIN TAXI RANK. OFF-LOAD AND LOAD. RETURN BACK SAME ROUTE TO DENNEBOOM /MAMELODI EAST TAXI RANK.

7.1.1.2 Silverton (Old Pretoria Rd) (Origin), Silverton (Old Pretoria Rd) (Destination) -

GPTSH(MATA)1937(1000PH1000PH00170570)FROM SILVERTON RAILWAY STATION TO AROUND SILVERTON AREA

From Silverton station on Moreleta street towards west proceed straight turn left into Cresswell street proceed turn right into Pretoria Road proceed straight turn left into Cussonia street proceed straight turn left into Onida street proceed join Fakkel street proceed straight turn left into Moreleta street to Silverton station load and off load. Drop off and load all the way.

B. From Silverton station on Moreleta street toward west into Dykor street proceed straight turn left into Pretoria street proceed and turn right into Fakkel street proceed and turn left into President street proceed straight turn left into Van wyk street proceed straight turn left into Jansmyn street proceed and turn right into Fountain street proceed turn left into Moreleta street. Proceed up to Silverton station informal taxi rank, drop off and load all the way.

- 7.1.1.2 Silverton (Old Pretoria Rd) (Origin), EASTLYN PLAZA MAIN TAXI RANK (Destination) -GPTSH(MATA)1936(1000PH1001TZ00170565)From Silverton station on Moreleta street proceed straight towards west turn right into Dykor street proceed straight, turn left into Stormvoel street proceed straight turn right into Malgas road and turn left into East Lynn taxi rank. Drop off and load all the way.
 B. From Silverton station on Moreleta street towards west proceed straight turn right into Cresswell street proceed turn left into koedoespoort street proceed straight into Baviaanspoort road and turn left into Malgas street and turn left into East Lynn taxi tank. Drop off and load all the way.
- 7.1.1.2 DENNEBOOM STATION MAIN TAXI RANK (Origin), DENNILTON MAIN TAXI RANK* (Destination) -GPSTH(MATA)1933 (1001MY10020G00170533)FROM DENNEBOOM/ MAMELODI EAST TAXI RANK LOAD, TURN RIGHT INTO TSAMAYA ROAD, PROCEED AND TURN LEFT INTO BAVIAAN ROAD, PROCEED STRAIGHT AND JOIN MOLOTO, PROCEED AND PASS MOLOTO VILLAGE, PROCEED AND TURN LEFT INTO KWAMHLANGA TAXI RANK, OFF LOAD AND RETURN BACK TO MOLOTO ROAD, PROCEED AND TURN RIGHT INTO DENNILTON ROAD, PROCEED AND OFFF LOAD AT MOTHETSI SHOPPING CENTER, PHILADELPHIA HOSPITAL, TURN RIGHT INTO VERINA ROAD, TURN LEFT INTO DENNILTON TAXI RANK, OFFLOAD AND LOAD.

RETURN BACK SAME ROUTE TO DENNEBOOM /MAMELODI EAST TAXI RANK.

- 7.1.1.2 DENNEBOOM/MAMELODI EAST TAXI RANK (Origin), Cullinan (Oak Ave & R513) (Destination) -GPTSH(MATA)1930(1001QA1000Q210120460)FROM DENNEBOOM/ MAMELODI EAST TAXI RANK LOAD, TURN RIGHT INTO TSAMAYA ROAD, PROCEED AND TURN LEFT INTO BAVIAAN ROAD, PROCEED AND RIGHT INTO CULLINAN ROAD, PROCEED STRAIGHT INTO CULLINAN SHOPPING CENTRE DROP OFF AND LOAD,AND RETURN BACK SAME ROUTE TO DENNEBOOM /MAMELODI EAST TAXI RANK.
- 7.1.1.2 DENNEBOOM/MAMELODI EAST TAXI RANK (Origin), TEMBISA OAKMOOR TAXI RANK (Destination) -GPTSHMATA1932A1(1001MY1001MK10052127)FROM DENNEBOOM/MAMELODI EAST TAXI RANK LOAD, PROCEED AND JOIN MASAKHANE ROAD, PROCEED AND JOIN WATLOO ROAD, PROCEED AND JOIN WATER MEYER ROAD, TURN RIGHT INTO N4 WEST, PROCEED AND TURN LEFT INTO N1 SOUTH, PROCEED TURN LEFT INTO BOTHA AVENUE, DROP OFF AT IRENE STATION, PROCEED AND JOIN IRENE ROAD, PROCEED STRAIGHT UNTIL AT OLIFANTS FONTEIN ROAD DROP OFF, PROCEED AND PASS TEMBISA HOSPITAL DROP OFF, PROCEED AND JOIN BRIAN MAZIBUKO STREET, PROCEED STRAIGHT INTO TEMBISA OAKMOOR TAXI RANK DROP OFF AND LOAD.

RETURN BACK THE SAME ROUTE.

7.1.1.2 DENNEBOOM/MAMELODI EAST TAXI RANK (Origin), SOSHANGUVE (SOSHANGUVE) (Destination) -GPTSH(MATA)1936A(1001QA1000MW00170899)From Denneboom Taxi Rank in Mamelodi via Stormvoel Road into N1 High way join to Bakwena Platinum Road- join Mabopane High Way (R80) – join Commissioner Street- proceed and turn right into Buitekant Street – proceed and turn left into Rietgat Taxi Rank and back to Mamelodi using the same route off loading only.

From Rietgat Taxi rank in Soshanguve- turn right into Buitekant Street- proceed into Commissioner Street – join Mabopane High Way (R80) join Bakwena Platinum Road join N1 High Way into Stormvoel Road turn right into Denneboom Taxi rank off loading only and return back to Soshanguve using the same route. ALTERNATIVE ROUTE

From Denneboom Taxi Rank in Mamelodi turn left into Stormvoel road, proceed with Stormvoel road, turn right into N1 Pietersburg High Way proceed and turn left into Walmanstal R163 road proceed and turn right into Hammanskraal R101 road, turn right into Rooival R101 road proceed and turn right into Soutpans M35 road, proceed and turn left into Soshanguve road and turn right into Commissioner road proceed and turn right into Buitekant Street proceed and turn left into Rietgat Taxi Rank in Soshanguve and return using the same route(back to denneboom taxi rank) in Mamelodi.

- 7.1.1.2 DENNEBOOM\MAMELODI MAIN TAXI RANK (Origin), DE LA REY (Lyttleton Manor) (Destination) -
 - GPTSH(MATA)1938(1001P91372YD00170574)ALTERNATIVE

From Denneboom – Simon Ver Mooten turn left proceed – drop and load on corner Hans Strydom (M10) and R104 (Bronkhorstpruit) proceed straight drop and load into Mooiplaas A.H. proceed into Pienaarspoort A.H. area drop and load proceed and turn right on R515 (R25) Kempton park.

Proceed into Bapsfontein A.H. Road. Proceed drop & load in Donkerhoek A.H. area proceed drop/load in Boschkop A.H. area proceed drop/load in Kanana informal settlement area.

Proceed and turn left into R25 drop/load on Rietfontein A.H. area proceed drop/load in Dorstfontein A.H. area proceed drop/load in Vaalbank A.H. area. Proceed and turn left into Dela Ray street proceed turn right into Lamhan street informal taxi rank.

Return the same route drop off and load all the way.

RETURN ROUTE

From Onbekend informal taxi rank proceed straight on R25 Bronkhorstpruit Road proceed and pass corner M6 and R25 informal taxi rank proceed on R25 north and turn left into R515 (R25) proceed and turn left into R104 proceed and turn right into Hans Strydom proceed into Mamelodi East taxi rank drop off and load all the way.

- 7.1.1.2 MAMELODI EAST TEMPORARY ALLOCATED TAXI RANK (Origin), ROSSLYN MAIN TAXI RANK (Destination) -GPTSH(MATA)1931A1(10024D1001Q600170903)From Mamelodi East informal Taxi Rank join Baviaan Road proceed and turn left into Zambezi/ cullinan Road proceed, drop and load at Baviaanspoort, kameeldrift, Zambezi Shopping mall, kolonade, Sinoville proceed and turn right into Lavender road, turn left into Onderstepoort, proceed and pass Akasia proceed and join Brits Road proceed and join Rosslyn road proceed and turn left into Rosslyn Shopping Centre proceed and turn left into Rosslyn Taxi Rank drop and load all the way.
- 7.1.1.2 DENNEBOOM STATION MAIN TAXI RANK (Origin), BOSMAN STATION TAXI RANK (Destination) -GPTSHMATA1902(1001MY1001K100052041)FROM DENNEBOOM STATION MAIN TAXI RANK, LOAD, PROCEED STRAIGHT INTO MASAKHANE ROAD, PROCEED STRAIGHT INTO WATLOO ROAD, PROCEED STRAIGHT INTO WATERMEYER ROAD, PROCEED AND TURN RIGHT INTO N4 WEST, PROCEED STRAIGHT INTO PRETORIUS STREET, PROCEED AND TURN LEFT INTO GORDON ROAD, LOAD AND OFFLOAD, PROCEED AND TURN RIGHT INTO DUNCAN STREET, OFFLOAD ONLY, PROCEED AND TURN RIGHT INTO LYNWOOD ROAD, LOAD AND OFFLOAD, PROCEED AND TURN RIGHT INTO PARK STREET, OFFLOAD, PROCEED AND PASS LOFTUS STADIUM, PROCEED AND TURN LEFT INTO ANDRIES STREET OFFLOAD PROCEED AND TURN RIGHT INTO BOSMAN STATION MAIN TAXI RANK, LOAD AND OFFLOAD.

RETURN USING SAME ROUTE:

7.1.1.3 DENNEBOOM/MAMELODI EAST TAXI RANK (Origin), MARABASTAD VIA GEZINA/SOUTPAN/CHAMBELIN (Destination) - GPTSHMATA1903(1001MY1001IF00052042)(A) FROM DENNEBOOM TAXI RANK, LOAD, TURN LEFT INTO TSAMAYA ROAD, PROCEED TO STORMVEOL ROAD, PROCEED TO MICHAEL BRINK STREET, TURN LEFT INTO D.F. MALAN, TURN RIGHT INTO H.F VERWOED DRIVE, PROCEED AND TURN RIGHT INTO DR SALVAGE ROAD, PROCEED TURN LEFT INTO BLOED STREET, PROCEED TURN RIGHT INTO JERUSALEM STREET, PROCEED AND ENTER JERUSALEM TAXI RANK, OFFLOAD AND LOAD ALL THE WAY.

RETURN ROUTE:

FROM JERUSALEM TAXI RANK, LOAD, PROCEED TO BOOM STREET, PROCEED AND TURN LEFT INTO DR SALVAGE STREET, PROCEED AND TURN LEFT INTO VOORTREKKER ROAD, PROCEED TURN RIGHT INTO FREDERIKA STREET, PROCEED AND STURN RIGHT INTO FRATES STREET, PROCED AND TURN LEFT INTO MICHAEL BRIK, PROCEED TO STORMVOEL ROAD, PROCEED AND TURN RIGHT INTO MASAKHANE ROAD, PROCEED AND TURN RIGHT INTO ZASM STREET, TURN RIGHT INTO MASAKHANE STREET, PROCEED AND ENTER DENNEBOOM TAXI RANK, OFFLOAD AND LOAD ALL THE WAY.

7.1.1.3 DENNEBOOM/MAMELODI EAST TAXI RANK (Origin), MARABASTAD VIA GEZINA/SOUTPAN/CHAMBELIN (Destination) - GPTSHMATA1903A1(1001MY1001IF00052044)FROM DENNEBOOM TAXI RANK, LOAD, TURN LEFT INTO TSAMAYA ROAD, PROCEED TO STORMVOEL, PROCEED AND TURN LEFT INTO SOUTPAN ROAD, PROCEED TO BLOED STREET, OFFLOAD ONLY, TURN RIGHT INTO JERUSALEM STREET, PROCEED AND ENTER JERUSALEM TAXI RANK, OFFLOAD AND LOAD ALL THE WAY.

RETURN ROUTE:

FROM JERUSALEM TAXI RANK, LOAD, TURN RIGHT INTO BOOM STREET, PROCEED TO DR SALVAGE, PROCEED TO SOUTPAN ROAD, PROCEED AND TURN LEFT INTO SOUTPAN, PROCEED INTO MICHAEL BRINK, PROCEED TO STORMVOEL, PROCEED TO MASAKHANE ROAD, PROCEED AND TURN RIGHT INTO ZASM STREET, TURN RIGHT INTO MASAKHANE STREET, PROCEED AND ENTER DENNEBOOM TAXI RANK, OFFLOAD AND LOAD ALL THE WAY.

7.1.1.3 DENNEBOOM/MAMELODI EAST TAXI RANK (Origin), MARABASTAD VIA GEZINA/SOUTPAN/CHAMBELIN (Destination) - GPTSHMATA1903A3(1001MY1001IF00052051)FROM MAMELODI EAST TAXI RANK, LOAD, TURN LEFT INTO TSAMAYA ROAD, TURN RIGHT INTO CROSS ROAD, PROCEED INTO LEDWABA STREET, PROCEED INTO SIBANDA STREET, TURN RIGHT INTO TSAMAYA ROAD, PASS DENNEBOOM TAXI RANK, PROCEED 000

STORMVEOL ROAD, PROCEED TO MICHAEL BRINK STREET, TURN LEFT INTO D.F. MALAN, TURN RIGHT INTO H.F VERWOED DRIVE, PROCEED AND TURN RIGHT INTO DR SALVAGE ROAD, PROCEED TURN LEFT INTO BLOED STREET, PROCEED TURN RIGHT INTO JERUSALEM STREET, PROCEED AND ENTER JERUSALEM TAXI RANK, OFFLOAD AND LOAD ALL THE WAY.

RETURN ROUTE:

FROM JERUSALEM TAXI RANK, LOAD, PROCEED TO BOOM STREET, PROCEED AND TURN LEFT INTO DR SALVAGE STREET, PROCEED AND TURN LEFT INTO VOORTREKKER ROAD, PROCEED TURN RIGHT INTO FREDERIKA STREET, PROCEED AND TURN RIGHT INTO FRATES STREET, PROCEED AND TURN LEFT INTO MICHAEL BRINK, PROCEED TO STORMVOEL ROAD, PROCEED AND TURN RIGHT INTO MASAKHANE ROAD, PROCEED INTO TSAMAYA ROAD, TURN LEFT INTO SIBANDA STREET, TURN RIGHT INTO LEDWABA STREET, PROCEED INTO CROSS ROAD, PROCEED AND TURN LEFT INTO TSAMAYA ROAD, PROCEED AND ENTER MAMELODI EAST TAXI RANK, OFFLOAD AND ALL THE WAY.

7.1.1.3 DENNEBOOM/MAMELODI EAST TAXI RANK (Origin), MARABASTAD VIA GEZINA/SOUTPAN/CHAMBELIN (Destination) - GPTSHMATA1903A2(1001MY1001IF00052045)FROM DENNEBOOM TAXI RANK, TURN RIGHT INTO TSAMAYA ROAD, PROCEED TO STORMVOEL ROAD,PROCEED TO MICHAEL BRINK, TURN LEFT INTO CHAMBERLIAN ROAD, PROCEED TURN RIGHT INTO SOUTPAN ROAD,PROCEED TO BLOED STREET, OFFLOAD ONLY, TURN RIGHT INTO JERUSALEM STREET, PROCEED AND ENTER JERUSALEM TAXI RANK, OFFLOAD AND LOAD ALL THE WAY.

RETURN ROUTE:

FROM JERUSALEM TAXI RANK, LOAD, TURN RIGHT INTO BOOM STREET, PROCEED TO DR SALVAGE, PROCEED TO SOUTPAN ROAD, PROCEED AND TURN LEFT INTO SOUTPAN, PROCEED TO STORMVOEL, PROCEED TO MASAKHANE ROAD, PROCEED AND TURN RIGHT INTO ZASM STREET, TURN RIGHT INTO MASAKHANE STREET, PROCEED AND ENTER DENNEBOOM TAXI RANK, OFFLOAD AND LOAD ALL THE WAY

7.1.1.3 NELLMAPIUS TAXI RANK (Origin), MARABASTAD\JERUSELEM TAXI RANK (Destination) -GPTSHMATA1904(1000PO1001IF00052069)FROM NELLMAPIUS TOWNSHIP MAIN TAXI RANK, LOAD, PROCEED TO ALWYN STREET, TURN RIGHT INTO OLD PRETORIA STREET,TURN RIGHT INTO HANS STRYDOM, TURN RIGHT INTO N4 WEST,PROCEED TO PRETORIUS STREET, PROCEED AND TURN RIGHT INTO BOSMAN STREET,PROCEED TURN LEFT INTO BLOEDSTREET, PROCEED TURN RIGHT INTO JERUSALEM STREET, PROCEED AND ENTER JERUSALEM TAXI RANK, OFFLOAD AND LOAD.

RETURN ROUTE:

FROM JERUSALEM TAXI RANK, LOAD, PROCEED TO BOOM STREET, PROCEED AND TURN RIGHTY INTO ANDRIES STREET, PROCEED AND TUR NLEFT INTO SCHOEMAN STREET, PROCEED TO N2 EAST, PROCEED, TURN HANS STRYDOM STREET, PROCEED AN D TURN LEFT INTO OLD PRETORIA ROAD, PROCEED AND TURN ALWYN STREET, PROCEED AND ENTER NELLMAPIUS TOWN, OFFLAOD AND LOAD ALL THE WAY.

7.1.1.3 NELLMAPIUS MAIN TAXI RANK (Origin), PRINSLOO TEMPORARY ALLOCATED TAXI RANK (Destination) -GPTSHMATA1905(1000PN1000LT00052070)FROM NELLMAPIUS MAIN TAXI RANK, LOAD, PROCEED TO ALWYN STREET, TURN RIGHT INTO OLD PRETORIA ROAD, PROCEED TO CHURCH STREET, PROCEED AND TUR NLEFT IJNTO PRINSLOO STREET, TURN RIGHT INTO PRETORIA STREET, PROCEED AND TURN RIGHT INTO VANDERWALT STREET, PROCEED TO BLOED TAXI RANK, OFFLOAD, PROCEED AND TURN RIGHT INTO BOOM STREET, PROCEED INTO PRINSLOO STREET, AND ENTER PRINSLOO STREET TEMPORARY RANK, OFFLOAD AND LOAD ALL THE WAY.

RETURN ROUTE:

FROM PRINSLOO STREET TEMPORARY TAXI RANK, LOAD, PROCEED AND TURN LEFT INTO CHURCH STREET, PROCEED TO OLD PRETORIA ROAD, PROCEED AND TURN LEFT INTO ALWYN STREET, AND ENTER NELLMAPIUS TAXI RANK, OFFLOAD AND LOAD ALL THE WAY.

7.1.1.3 DENNEBOOM/MAMELODI EAST TAXI RANK (Origin), MARABASTAD VIA GEZINA/SOUTPAN/CHAMBELIN (Destination) - GPTSHMATA1903A4(1001MY1001IF00052052)FROM MAMELODI EAST TAXI RANK, LOAD, TURN LEFT INTO TSAMAYA ROAD, TURN RIGHT INTO CROSS ROAD, PROCEED INTO LEDWABA STREET, PROCEED INTO SIBANDA STREET, TURN RIGHT INTO TSAMAYA ROAD, PASS DENNEBOOM TAXI RANK, PROCEED TO STORMVEOL ROAD, TURN LEFT INTO SOUTPAN ROAD, PROCEED TO DR SALVAGE ROAD, PROCEED STRAIGHT INTO BLOED STREET, OFFLOAD AND LOAD, PROCEED AND TURN RIGHT INTO JERUSALEM STREET, PROCEED AND ENTER MARABASTAD MAIN TAXI RANK, OFFLOAD AND LOAD.

RETURN USING SAME ROUTE

7.1.1.3 NELLMAPIUS MAIN TAXI RANK (Origin), BOSMAN STATION TAXI RANK (Destination) -

GPTSHMATA1906(1000PN10012J00052071)FROM NELLMAPIUS TAXI RANK, LOAD, PROCEED TO ALWYN STREET, TURN LEFT INTO LESEDI STREET, PROCEED TO OLD PRETORIA ROAD, TURN LEFT INTO SIMON VERMOTEN, PROCEED AND TURN RIGHT INTO N4, PROCEED TO PRETORIUS STREET, TURN LEFT INTO PAUL KRUGER STREET,TURN RIGHT INTO SCHIDING STREET,PROCEED TO BOSMAN STATION, OFFLOAD,

RETURN BY TURNING RIGHT INTO JACOB MAREE STREET, TURN RIGHT INTO SCHOEMAN STREET, BACK INTO N4 EAST, PROCEED TURN LEFT INTO SIMON VERMOTEN, PROCEED AND TURN RIGHT INTO OLD PRETORIA ROAD, PROCEED AND ENTER NELLMAPIUS TAXI RANK, OFFLOAD AND LOAD ALL THE WAY.

7.1.1.3 NELLMAPIUS MAIN TAXI RANK (Origin), PRETORIA BLOED STREET MAIN TAXI RANK (Destination) -GPTSHMATA1907(1000PN1001OL00052072)FROM NELLMIPIUS TAXI RANK, LOAD, PROCEED INTO ALWYN STREET, TURN RIGHT INTO OLD PRETORIA ROAD, PROCEED AND TURN LEFT INTO WATERMEYER ROAD, PROCEED AND TURN RIGHT INTO N4 WEST, PROCEED TO PRETORIA STREET, PROCEED AND TURN RIGHT INTO BEATRICE STREET, PROCEEDAND TURN LEFT INTO DR SALVAGE ROAD, PROCEED TO BLOED STREET, OFFLOAD AND LOAD ALL THE WAY.

RETURN ROUTE:

FROM BLOED STREET, LOAD, TURN RIGHT INTO BOOM STREET, PROCEED AND TURN RIGHT INTO PRINSLOO STREET, PROCEED AND TURN RIGHT INOT PRINSLOO STREET, PROCEED AND TURN LEFT INTO WATERMEYER ROAD, PROCEED AND TURN RIGHT INTO PRETORIA ROAD, PROCEED AND TURN LEFT INTO ALWYN STREET, PROCEED AND ENTER NELLMAPIUS TAXI RANK, OFFLOAD AND LOAD ALL THE WAY.

7.1.1.3 NELLMAPIUS MAIN TAXI RANK (Origin), PRETORIA BLOED STREET MAIN TAXI RANK (Destination) -GPTSHMATA1907A1(1000PN10010L00052073)FROM NELLMIPIUS TAXI RANK, LOAD, PROCEED ALWYN STREET, TURN RIGHT INTO OLD PRETORIA ROAD, PROCEED TRURN RIGHT INTO SILVERTON OAKLAND ROAD, PROCEED TO STORMVOEL ROAD, PROCEED TO MICHAEL BRINK ROAD, PROCEED AND TURN LEFT INTO H.F. VERWOED DRIVE, PROCEED AND TURN RIGHT INTO DOCTOR SAVAGE ROAD, PROCEDD TO BLOED STREET RANK OFFLOAD AND LOAD ALL THE WAY.

RETURN ROUTE:

FROM BLOED STREET TAXI RANK, TURN RIGHT INTO BOOM STREET, PROCEED TO DR SALVAGE ROAD, TURN LEFT INOT VOORTREKKER ROAD, PROCEED TURN RIGHT INTO FREDERIKA STREET, PROCEED AND TURN RIGHT INTO FRATES DRIVE, TURN LEFT INTO MICHAEL BRINK STREET, PROCEED TO STORMVOEL ROAD, PROCEED AND TURN RIGHT INTO SILVERTON AUCKLAND ROAD, PROCEED AND TURN RIGHT INTO PRETORIA ROAD, PROCEED AND TURN LEFT INTO ALWYN ROAD, PROCEED AND ENTER NELLMAPIUS TAXI RANK, OFFLOAD AND LOAD ALL THE WAY.

7.1.1.4 DENNEBOOM STATION MAIN TAXI RANK (Origin), BUFFERZONE/IKAGENG/PHOMOLONG/MAMELODI EXTENSION 6 TEMPORARY ALLOCATED TAXI RANK (Destination) -GPTSHMATA1908(1001MY1000GX00052074)FROM DENNEBOOM STATION MAIN TAXI RANK, LOAD, TURN RIGHT INTO TSAMAYA ROAD PROCEED INTO SERAPENG STREET, PASS MAMELODI DAY HOSPITAL PROCEED ,TURN LEFT INTO MOTIMALENYORA STREET, DROP OFF AND LOAD,PROCEED AND TURN RIGHT INTO POLOMETSI STREET, DROP OFF AND LOAD,TURN RIGHT INTO MOLOKOLOKO STREET DROP OFF AND LOAD ,PROCEED TURN RIGHT INTO HINTER LAND DRIVE,PROCEED AND PASS HANS STRYDOM ROAD, DROP OFF AND LOAD,PROCEED AND CHANGE INTO MOHWELERENG STREET PROCEED UP TO HANS STRYDOM ROAD DROP OFF AND LOAD.

RETURN BACK USING THE SAME ROUTES LOAD.

7.1.1.4 DENNEBOOM STATION MAIN TAXI RANK (Origin), SHELL GARAGE\PHOMOLONG\EXT 6 TEMPORARY ALLOCATED TAXI RANK (Destination) - GPTSHMATA1909(1001MY1000GX00052075)FROM DENNEBOOM STATION MAIN TAXI RANK, LOAD, TURN RIGHT INTO TSAMAYA ROAD PROCEED AND TURN RIGHT INTO HINTER LAND DRIVE PROCEED AND PASS HANS STRYDOM ROAD, DROP OFF AND LOAD,PROCEED AND CHANGE INTO MOHWELERENG STREET PROCEED UP TO HANS STRYDOM ROAD DROP OFF AND LOAD.

RETURN1:

FROM MAHWELERENG TURN LEFT INTO HANS STRYDOM ROAD, PROCEED TURN RIGHT INTO HINTER LAND DRIVE, PROCEED TURN LEFT INTO TSAMAYA ROAD PROCEED TURN LEFT INTO DENNEBOOM MAIN TAXI RANK, DROP OFF AND LOAD.

7.1.1.4 DENNEBOOM STATION MAIN TAXI RANK (Origin), LION BRIDGE\MOTIMALENYORA\EXT 4 TEMPORARY ALLOCATED TAXI RANK (Destination) - GPTSHMATA1910(1001MY1001MY00052076)FROM DENNEBOOM STATION MAIN TAXI RANK .TURN RIGHT INTO TSAMAYA ROAD PROCEED AND TURN RIGHT INTO PHIRI STREET PROCEED TURN LEFT INTO HINTER LAND DRIVE PROCEED AND TURN LEFT INTO BROADWAY DRIVE ,PROCEED AND JOIN PHATUDI STREET,PROCEED TURN LEFT INTO TSAMAYA ROAD ,PROCEED NAD TURN

LEFT INTO THE DENNEBOOM MAIN TAXI RANK.DROP OFF AND LOAD.

7.1.1.4 DENNEBOOM STATION MAIN TAXI RANK (Origin), PHASE 5\RDP\LUSAKA\EXT1\EXT 5 TEMPORARY ALLOACTED TAXI RANK (Destination) - GPTSHMATA1911(1001MY1205RN00052079)FROM DENNEBOOM STATION MAIN TAXI RANK .TURN RIGHT INTO TSAMAYA ROAD PROCEED AND TURN RIGHT INTO SHILOBANE STREET DROP OFF AND LOAD,PROCEED TURN LEFT INTO HANS STRYDOM ROAD,PROCEED AND TURN RIGHT INTO HECTOR PIETERSON DRIVE DROP OFF AND LOAD.

RETURN BACK USING THE SAME ROUTES.

- 7.1.1.4 DENNEBOOM STATION MAIN TAXI RANK (Origin), MAHUBE\EXT10\EXT17 TEMPORARY ALLOCATED TAXI RANK (Destination) - GPTSHMATA1912(1001MY1000NP00052081)FROM DENNEBOOM STATION MAIN TAXI RANK .TURN RIGHT INTO TSAMAYA ROAD PROCEED AND TURN RIGHT INTO MALULEKE STREET, JOIN HANS STRYDOM,TURN LEFT IN TSAMAYA ROAD PROCEED AND TURN LEFT INTO DENNEBOOM STATION MAIN TAXI RANK.
- 7.1.1.4 DENNEBOOM STATION MAIN TAXI RANK (Origin), SANDS\MASEKO TEMPORARY ALLOCATED TAXI RANK (Destination) - GPTSHMATA1913(1001MY138EEQ00052086)FROM DENNEBOOM STATION MAIN TAXI RANK .TURN RIGHT INTO TSAMAYA ROAD PROCEED AND TURN LEFT INTO DR REBEIRO DRIVE, TURN RIGHT INTO SHABANGU STREET, AND PROCEED PASS MASEKO SHOPPING CENTRE, PROCEED AND JOIN TSOMO STREET, TURN LEFT INTO SIBANDA STREET, DROP OFF AND LOAD PROCEED TO WATERKLOOF STREET.THEN JOIN TSAMAYA ROAD, DROP OFF AND LOAD, THE PROCEED TO DENNEBOOM STATION MAIN TAXI RANK,

RETURN BACK USING THE SAME ROUTES.

7.1.1.4 DENNEBOOM STATION MAIN TAXI RANK (Origin), SANDS\KUBONE TEMPORARY ALLOCATED TAXI RANK (Destination) - GPTSHMATA1914(1001MY138AP600052094)FROM DENNEBOOM STATION MAIN TAXI RANK .TURN LEFT INTO TSAMAYA ROAD ,TURN RIGHT INTO MAKHUBELA STREET,DROP OFF AND LOAD ,JOIN KUBONE STREET,PROCEED INTO H.M PITJE STREET,TURN LEFT INTO TSOMO STREET DROP OFF AND LOAD,PROCEED TO BALEBOGENG CENTRE,DROP OFF AND LOAD.

RETURN BACK USING THE SAME ROUTES.

7.1.1.4 DENNEBOOM STATION MAIN TAXI RANK (Origin), PRETORIA BLOED STREET MAIN TAXI RANK (Destination) -GPTSHMATA1901(1001MY1001OL00052037)FROM DENNEBOOM/MAMELODI EAST TAXI RANK, LOAD, TURN LEFT INTO TSAMAYA ROAD,PROCEED TO WATLOO ROAD, TURN RIGHT INTO OLD PRETORIA ROAD, PROCEED INTO CHURCH STREET, PROCEED AND TURN LEFT INTO PRINSLOO STREET,TURN RIGHT INTO PRETORIUS STREET, TURN RIGHT INTO VANDER WALT STREET, PROCEED AND TURN RIGHT INTO BLOED STREET TAXI RANK, OFFLOAD AND LOAD. OFFLOAD AND LOAD ALL THE WAY.

RETURN ROUTE:

FROM BLOED STREET MAIN TAXI RANK, LOAD, TURN RIGHT INTO PRINSLOO STREET, PROCEED AND TURN LEFT INTO VERMELEUN STREET, PROCEED INTO CHURCH STREET, PROCEED TO OLD PRETORIA ROAD, PROCEED AND TURN LEFT INTO WATLOO ROAD, TURN INTO ZASM STREET, TURN INTO MASAKHANE ROAD, PROCEED AND ENTER DENNEBOOM/ MAMELODI EAST TAXI RANK, OFFLOAD AND LOAD ALL THE WAY.

7.1.1.4 DENNEBOOM\MAMELODI MAIN TAXI RANK (Origin), PRETORIA CBD (Destination) -GPTSHMATA1901A1(1001MY1001OL00052038)ALTERNATIVE 1. FROM DENNEBOOM STATION MAIN TAXI RANK, PROCEED AND JOIN PRETORIUS STREET, COLBAYN, PROCEED AND TURN LEFT INTO HEMILTON ROAD, TURN RIGHT IN EASLYN STREET, PROCEED TO SUNNYSIDE, JOIN SKINNER STREET, TURN RIGHT VAN DER WALT STRET, PROCEED INTO BLOED STREET, PROCEED TO BLOED STREET MAIN TAXI RANK, OFFLOAD ONLY, RETURN ROUTE:

FROM BLOED STREET MAIN TAXI RANK, TURN RIGHT INTO BOOM STREET, TURN RIGHT INTO PRINSLOO STREET, LOAD, PROCEED AND TURN LEFT INTO SCHOEMAN STREET, PROCEED STRAIGHT INTO N4 EAST, TURN LEFT INTO WATERMEYER STREET, PROCEED STRAIGHT INTO WATLOO ROAD, PROCEED AND TURN LEFT INTO ZASM STREET, PROCEED AND TURN RIGHT INTO MASAKHANE STREET, PROCEED AND ENTER DENNEBOOM STATION MAIN TAXI RANK. OFFLOAD AND LOAD.

7.1.1.4 DENNEBOOM STATION MAIN TAXI RANK (Origin), NELLMAPIUS\EXT1,2,3,4 (Destination) -GPTSHMATA1916(1001MY1001PO00052312)FROM DENNEBOOM STATION MAIN TAXI RANK .TURN LEFT INTO MASAKHANE ROAD,JOIN SIMON VERMOOTEN ROAD,DROP OFF AND LOAD,TURN LEFT INTO PRETORIA

3) 5280 ZONE 4, GA-RANKUWA, GA-RANKUWA, 0208

Ga-Rankuwa United Taxi Association

ROAD, TURN LEFT INTO LOV DRIVE AVENUE INTO NELLMAPIUS. DROP OFF AND LOAD.

RETURN BACK THE SAME ROUTES.

1) AOGPGP0120909 2) A MATHE 5802155869088

8

4) not a 6)	vailable	New OL	5) 1 x 15 (Seating) Gazette Number:	GPGTSHW816 (13 Dec 2016)
,	oposed List o Minibus taxi-t			
7.1.1.1.	BRCNWGU	a NU (Brits Rural) (Origin), Mafikeng Taxi Ra TA07(6201FP6000YX10047271)From Gara Zeerust,Swartruggens,Mafikeng through De	nkuwa Taxi Rank,Kg	
7.1.1.2.		a NU (Brits Rural) (Origin), Rustenburg Taxi TA06(6201FP6000YJ10047269)From De-W		
7.1.1.3.	Ga-Rankuwa	a NU (Brits Rural) (Origin), Brits Taxi Rank (a Taxi Rank and areas within Ga-Rankuwa s Road to Zenex Garage turn right to Brits Ta	LC jurisdiction to Bi	
7.1.1.4.	BRCNWGU 1,2,3,4,5,6,7 Street,Termi Alternative	,8 Ga-Rankuwa Heights,Ga Rankuwa View nus to Walter Garage,Lebanon,MalatIheng,I	Rankuwa Taxi Rank (RDP)Hebron,Morul Manamelong School	to Mabopane Railway Station through Zones a sun,Morula View,Block B through Loveday
	From Ga-Ra	nkuwa Taxi Rank through M17 to Soshangu	ive and back.	
7.1.1.5.	BRCNWGU	a NU (Brits Rural) (Origin), Van Der Waldt & TA03(6201FP1000LF10047307)From Ga-Ri via Pretoria North, Wonderboom, Park Tow	ankuwa Taxi Rank to	
	ALTERNATI street, Paul	VE 1 From Ga-rankuwa taxi rank through kl Kruger street,Andries street, into Vermeulen ank and back.		
7.1.1.6.	BRCNWGU Ga-rankuwa	a NU (Brits Rural) (Origin), Mabopane railwa TA10(6201FP6000ZC00047800)From Ga-ra Heights,Ga-rankuwa view (RDP)Hebron, M anon,Malatlheng,Manamelong School to Ma	inkuwa hospital taxi orula View,Block B t	rank through Zones 1,2,3,4,5,6,7,8 and hrough Lovedy street,Terminus to Walter
	ALTERNATI From Ga-rar	VE hkuwa hospital taxi rank through M17, Sosha	anguve to Mabopane	e station taxi rank and back.
7.1.1.7.		a NU (Brits Rural) (Origin), Mothutlung Taxi 5201FP60010C00047761)From Ga-Rankuw		
7.1.1.8.	BRCNWGU Rankuwa Vie lebanon,mol	a NU (Brits Rural) (Origin), Rietgat (Brits Ru TA04(6201FP6201FN00047431)From G ara ew (RDP),Hebron,Morula Sun,Morola View, atlhegi,Manamelong, toMabopane Station , otal Garage through Block F to Rietgat Taxi	nkuwa Hospitaal Ta Block B,through Lov G a Rankuwa Hospit	
7.1.1.9.	GPTSH(GU PROCEED PROCEED DEWITS ST PROCEEDT DRIVE,TUR RUSTERNB	STŔAIHĠT AND TURN LEFT INTÓ KGWAF TO SPOORWEG R566,TURN RIGHT HERV REET INTO BRITS TAXI RANK OFFLOAD/ HROUGH SHELL ULTRA CITY MARIKANA N RIGHT BOSCH STREET,PROCEED TUF	GA-RANKUWA TAX RE ROAD (M21), TU VOED(R511),TURN LOAD BACK INTO I TOLL PLAZA OFF RN LEFT.PRESS ME ACK INTO WATSO	LEFT PIENAAR STREET, TURN LEFT RUGTER STREET, TURN RIGHT INTO(N4) RAMP(R30), NELSON MANDELA BEKI STREET STRAIGHT INTO NIA STREET, BACK INTO RUSTERNBURG

RUSTERNBURG TAXI RANK OFFLOAD /LOAD AND BACK INTO WATSONIA STREET, BACK INTO RUSTERNBURG KLOOF(N4), PROCEED STRAIGHT MOGWASE (R566)HIGHWAY LOST CITY (R566) PROCEED STRAIGHT INTO SWARTRUGENS (N4), TURN INTO (R509) PROCEED STRAIGHT TO TAXI RANK OFFLOAD, PROCEED STRAIGHT INTO (N4) HIGHWAY MAIN STREET TO MAFIKENG TURN LEFT GERRIT MARITS, TURN LEFT TO SHIPPART STREET (R49) TURN RIGHT INTO RISSIK STREET INTO MAFIKENG TAXI RANK AND RETURN THE SAME THE 371 SAME ROUTE.

- 7.1.1.1 Ga-Rankuwa NU (Brits Rural) (Origin), Mafikeng Taxi Rank (Destination) -GPTSH(GUTA)4001A1(1201FP6000YX10152886)FROM GARANKUWA TAXI RANK THROUGH PILANE STREET TURN LEFT KGWARE ROAD ,JUMP OLD (N4) HIGHWAY ,DE WILD (R566) ROAD PROCEED STRAIGHT BRITS (R512) ROAD PROCEED STRAIGHT MARIKANA TOLL PLAZA ,PROCEED STRAIGHT RUSTERNBURG (R513) TURN LEFT KOSTER ROAD (R52) PROCEED STRAIGHT LICHTENBURG(R503) TURN RIGHT RISSIK STREET TURN RIGHT GERRIT MARITS(R18) DRIVE PROCEED STRAIGHT TURN LEFT ROOIGROUND (ITSOSENG)DRIVE TURN RIGHT BAKERVILLE (505) ROAD TURN RIGHT INTO SHIPPORT (R49) TURN LEFT INTO SLURRY ROAD INTO MAFIKENG TAXI RANK OFFLOAD/LOAD BACK INTO MOFOLO STREET LEFT INTO VALLEY STRAIGHT PROCEED TO MMABATHO TAXI RANK OFFLOAD/LOAD RETURN THE SAME ROUTE.
- 7.1.1.1 Ga-Rankuwa NU (Brits Rural) (Origin), Rustenburg Taxi Rank(Rustenburg) (Destination) -GPTSH(GUTA)4002(1201FP6000YJ10152887)FROM GARANKUWA TAXI RANK TURN LEFT INTO PILANE STREET TURN LEFT INTO KGWARI ROAD (M21),TURN RIGHT INTO DE WILD (R566) ROAD PROCEED STRAIGHT BOKFONTEIN STREET TURN LEFT(R30) ROAD TURN RIGHT INTO (N4) FREEWAY NEXT TO SHELL GARAGE POROCEED STRAIGHT MOOI NOOI TOLL PLAZA,PROCEED INTO (N4) HIGHWAY INTO (R30) ROAD TURN LEFT ENGINE GARAGE ,LEFT INTO NELSON MANDELA DRIVE, STRAIGHT BETWEEN TWO BP GARAGE TURN LEFT,INTO MALAN STREET LEFT INTO RUSTERNBURG TAXI RANK OFFLOAD/LOAD AND RETURN THE SAME ROUTE.
- 7.1.1.1 Ga-Rankuwa NU (Brits Rural) (Origin), Rustenburg Taxi Rank(Rustenburg) (Destination) -GPTSH(GUTA)4002A1(1201FP6000YJ10152888)FROM GARANKUWA TAXI RANK MOLOTLE STREET TURN LEFT PILANE STREET, TURN LEFT INTO KWARI ROAD(M21) PROCEED UP TO SKIETFONTEIN BUTCHERY TURN RIGHT INTO SILKAATSNEK STREET TURN LEFT XANADU ROAD(R512) PELINDABA TOLL PLAZA BROEDESTROOM ROAD(R512) TURN LEFT INTO (R512) TUNNEL PROCEED STRAIGHT NEXT TO IFAFA MALL TURN LEFT ECO-PARK STREET TURN RIGHT INTO (R512) TUNNEL PROCEED STRAIGHT NEXT TO IFAFA MALL TURN LEFT ECO-PARK STREET) TURN RIGHT WESTLAKE STREET PROCEED STRAIGHT INTO RIETFONTEIN(CHARLES STREET) TURN RIGHT INTO BYEKOS STREET (R514) BEETHOVEN STREET (R511) TURN LEFT RUSTERNBURG ROAD THEN INTO SCOTT STREET HAKUNA MATATA TUNNEL NEXT TO ENGINE GARAGE PROCEED STRAIGHT(R512) ROAD TYHEN INTO MOOI NOOI ROAD(R104),BUFFELSFONTEIN STREET INTO MAJAKANENI STREET STRAIGHT INTO ELANDSDRIF ROAD (R104) AND PROCEED ALONG (R104) INTO (N4) FREEWAY OFFRAMP.TURN INTO VALENCIA STREET(R24) TURN RIGHT WATERVAL ROAD (R30) TURN LEFT MOLEM STREET INTO NELSON MANDELA DRIVE TURN RIGHT MALAN STREET LEFT INTO RUSTERNBURG TAXI RANK OFFLOAD/LOAD RETURN THE SAME ROUTE.
- 7.1.1.1 Ga-Rankuwa NU (Brits Rural) (Origin), Brits Taxi Rank (Destination) -GPTSH(GUTA)4004(1201FP1000Z800152889)FROM GOERGE MUKHARI HOSPITAL TAXI RANK LOAD,TURN RIGHT INTO PILANE STREET AND LEFT PROCEED STRAIGHT AND TURN LEFT INTO KGWARE ROAD PROCEED AND TURN RIGHT INTO (R566) PROCEED STRAIGHT INTO INDUSTRIAL SITE TURN RIGHT INTO KROKODIL DRIFT AVENUE PROCEED AND TURN RIGHT INTO PIET-PRETORIUS STREET PROCEED AND TURN LEFT INTO TARF STREET PROCEED AND TURN LEFT INTO MARTHINUS RUS STREET DROP OFF PROCEED TURN RIGHT INTO BRITS HENDRICK VERWOED AVENUE PROCEED STRAIGHT AND TURN RIGHT INTO PIETARA STREET BRITS C.B.D DROP OFF GO BACK AND JOIN CROCODILE,TURN RIGHT PROCEED,TURN LEFT INTO PIENAAR STREET BRITS C.B.D DROP OFF PROCEED AND TURN LEFT INTO BEHRENSSTREET PROCEED TURN RIGHT INTO BEHRENS GARAGE ,TAXI RANK DROP OFF/LOAD TURN RIGHT INTO BEHRENS STREET TURN LEFT INTO RAILWAY STREET PROCEED AND TURN RIGHT INTO RAILWAY LINE,TURN LEFT INTO TOM STREET PROCEED,STOP SIGN TURN INTO CAREL STREET PROCEED AND TURN LEFT INTO CROCODILE STREET PROCEED,ROBOT TURN RIGHT INTO HENDRIK VERWOED AVENUE GO BACK TO GARANKUWA USING THE SAME ROUTE.
- 7.1.1.1 Ga-Rankuwa NU (Brits Rural) (Origin), Mabopane railway Station Taxi Rank(Brits) (Destination) -GPTSH(GUTA)4005(1201FP1000ZC00152890)FROM GARANKUWA TAXI RANK, LOAD, TURN LEFT INTO MOLOTLEGI STREET, TURN RIGHT INTO GARANKUWA SHOPPING COMPLEX. DROPOFF/LOAD, TURN INTO Various ZONES (1,2,3,4,5,6,7,8,15RDP,16 & 20) TURN BACK INTO MOLOTLEGI STREET PROCEED AND TURN RIGHT INTO LUCAS MANGOPE DRIVE (M21) DROP OFF/LOAD PROCEED THROUGH TSUNAMI VILLAGE.DROP OFF/LOAD PROCEED INTO UNIT 17 DROP OFF/LOAD PROCEED INTO GARANKUWA INDUSTRIAL SITE DOP OFF/LOAD.PROCEED INTO HEBRON DROP OFF/LOAD PROCEED INTO ODI HOSPITAL DROP OFF/LOAD. PROCEED STRAIGHT WITH ODINBURG ROAD, PROCEED TO KLIPGAT TAXI RAK OFFLOAD, BACK TO ODINBURG ROAD TURN LEFT TO ODI PRESON STREET, TURN BACK INTO LUCAS MANGOPE DRIVE PROCEED INTO MORULA SUN DROP OFF/LOAD, PROCEED INTO MABOPANE TOWNSHIP DROP OFF/LOAD PROCEED TURN LEFT INTO LUCAS MANGOPE ROAD DROP OFF/LOAD PROCEED TO LEBANON STREET. TURN RIGHT INTO NGAKA MASEKO HIGH SCHOOL, DROP OFF/LOAD PROCEED TURN RIGHT MATHLENG STREET ,DROP OFF/LOAD PROCEED INTO SIAMISANG PRIMARY SCHOOL DROP OFF/LOAD. PROCEED AND TURN RIGHT AND LEFT DROP OFF/LOAD PROCEED INTO MABOPANE SHOPPING COMPLEX DROP OFF. PROCEED AND TURN RIGHT INTO MABOPANE STATION TAXI RANK.DROP OFF/LOAD TURN BACK THE SAME ROUTE TO GARANKUWA.
- 7.1.1.1 Ga-Rankuwa NU (Brits Rural) (Origin), BLOED STREET TAXI RANK (Destination) -GPTSH(GUTA)4007(1201FP1001O510152891)FROM GARANKUWA HOSPITAL TAXI RANK INTO PILANE PILANE

STREET.TURN RIGHT INTO MOLOTLEGI.TURN RIGHT INTO(R566)ROSSLYN ROAD PROCEED STRAIGHT.TURN RIGHT INTO DOREEN ROAD(M20) SPAR COMPLEX.TURN LEFT TO DAAN DE WET NEL DRIVE INTO FIRST STREET TO PRETORIA NORTH INTO GERRIT MARITZ, TURN RIGHT KOOS DE LANEY DROP OFF/LOAD TURN LEFT PRESIDENT STEYN, TURN RIGHT TO RACHEL DE BEER STREET DROP OFF/LOAD, PAUL KRUGER TO WONDERBOOM DROP OFF/LOAD, DF MALAN(M1) DRIVE.TURN LEFT TO LAVENDER DRIVE, MAKRO TO LOUIS TRIECHARTT STREET, TO FRED NICHOLSON STREET, FRANCINAHSTREET, VOORTREKKER STREET, Y-JUNCTION.HF VERWOED STREET TO VOORTREKKER STREET(M5), DR SAVAGE STREET SOUTPANSBERG STREET, BOOM STREET DROP OFF/LOAD AND TURN RIGHT INTO PRINSLOO STREET, TURN LEFT TO VAN DER WALDT STREET AND TO BLOED STREET TAXI RANK.

- 7.1.1.1 Ga-Rankuwa NU (Brits Rural) (Origin), Mothutlung Taxi Rank(Brits) (Destination) -GPTSH(GUTA)4003(1201FP10010C00152892)FROM GARANKUWA OK TAXI RANK,LOAD,TURN RIGHT AND LEFT INTO KĠWARÉ ROAD PROCEED STRAIGHT INTO ZONE 16. JEALOUS DOWN TURN RIGHT PROCEED-STRAIGHT INTO MMAKAU DROP OFF AND LOAD PROCEED STRAIGHT TO MOUMONG DROP OFF/LOAD TURN RIGHT INTO MOTHUTLUNG DROPOFF/LOAD, PROCEED TO ENGEN GARAGE TURN LEFT DROP OFF/LOAD. PROCEED STRAIGHT AND TURN RIGHT DROP OFF/ LOAD, PROCEED STRAIGHT TO STOP SIGN, TURN RIGHT DROP OFF/LOAD.PROCEED STRAIGHT BACK TO GARANKUWA SAME ROUTE.
- 7.1.1.1 Ga-Rankuwa Zone1 (Ga Rankuwa) (Origin), Soshanguve (Northern Pretoria) (Destination) -GPTSH(GUTA)4006(12062012055T00202094)GARANKUWA TAXI RANK TO SOSHANGUVE:FROM GARANKUWA TAXI RANK AND GEORGE MUKHARI HOSPITAL LOAD AND TURN LEFT PASS MEDUNSA AND MEDUNSA STATION.PROCEED AND TURN LEFT INTO (M17) DROP OFF/LOAD.PROCEED INTO EXTENSION 10 AND 11 DROP OFF/LOAD. PROCEED INTO T.T EXTENSIÓN DROP OFF/LOAD. PROCEED INTO SOSHANGUVE EXT UU AND WW DROP OFF/LOAD. PROCEED TURN LEFT INTO BUITEKANT ROAD (LEBALENG) DROP OFF/LOAD PROCEED, TURN LEFT INTO SOSHANGUVE BLUE MAIN TAXI RANK DROP OFF/LOAD TURN BACK SAME ROUTE TO GARANKUWA TAXI RANK AND GEORGE MUKHARI HOSPITAL.
- 7.1.1.1 GA-RANKUWA MAIN TAXI RANK (Origin), Bloed Street Taxi Rank(Pretoria) (Destination) -GPTSH(GUTA)4013(10021A10010O00202146)From Ga-rankuwa taxi rank to Pretoria Bloed Street Taxi rank via Rosslyn, Orchards, Chantelle, WonderPark, Tereza Park, PTA North, Wonderboom, Park town, DF Malan, Capital Park, Paul Kruger St, Andries St, Vermeulen St, Du Toit St, Bloed Street Taxi Rank and Back.
- 7.1.1.1 Ga-Rankuwa Taxi Rank(Ga-Rankuwa) (Origin), Van Der Waldt & Bloed (Van Der Waldt & Bloed) (Destination) -GPTSH(GUTA)4014(1000ZJ1000LF00202147)From Ga-Rankuwa taxi Rank to Pretoria Taxi Rank (Van der Walt Street) via Rosslyn, Orchards, WonderPark via R80, VanderHoff St, Marabastad to Pretoria Taxi Rank-Van Der Walt Street and return.ALTERNATIVE 1. From Ga-Rankuwa taxi Rank through Klersroord, Wonderboom, D.F. Malan drive, Boom Street, Schubart street, Paul Kruger, Andries street, into Vermeulen Street, Beatrix Street, Du Toit street into Bloed Street to Bloede Street Taxi Rank and Back.

1) AOGPGP0120913 2) KHENSANI MOSES TSHABANG	, , , , , , , , , , , , , , , , , , , ,
9 7001265739087	TSHWANE, 0122 MAMELODI AMALGAMATED TAXI ASSOCIATION
4) not available New OL	5) 1 x 15 (Seating)
	5) TX T5 (Sealing)
6)	Gazette Number: GPGTSHW816 (13 Dec 2016)

7.1.) Proposed List of Routes

7.1.1.) Minibus taxi-type service

7.1.1.1. DENNEBOOM STATION MAIN TAXI RANK (Origin), NELLMAPIUS\EXT1,2,3,4 (Destination) -GPTSHMATA1916(1001MY1001PO00052312)FROM DENNEBOOM STATION MAIN TAXI RANK .TURN LEFT INTO MASAKHANE ROAD, JOIN SIMON VERMOOTEN ROAD, DROP OFF AND LOAD, TURN LEFT INTO PRETORIA ROAD, TURN LEFT INTO LOV DRIVE AVENUE INTO NELLMAPIUS. DROP OFF AND LOAD.

RETURN BACK THE SAME ROUTES.

7.1.1.2. DENNEBOOM\MAMELODI MAIN TAXI RANK (Origin), PRETORIA CBD (Destination) -GPTSHMATA1901A1(1001MY1001OL00052038)ALTERNATIVE 1. FROM DENNEBOOM STATION MAIN TAXI RANK, PROCEED AND JOIN PRETORIUS STREET. COLBAYN, PROCEED AND TURN LEFT INTO HEMILTON ROAD, TURN RIGHT IN EASLYN STREET, PROCEED TO SUNNYSIDE, JOIN SKINNER STREET, TURN RIGHT VAN DER WALT STRET, PROCEED INTO BLOED STREET,

PROCEED TO BLOED STREET MAIN TAXI RANK, OFFLOAD ONLY,

						~ - ~
TURN LEFT INTO W	ATERMEYER STREET	I, PROCEED STRAI	GHT INTO WATLOO	D ROAD, PROCE	ED AND	TURN
STREET, LOAD, PRO	DCEED AND TURN LE	FT INTO SCHOEMA	N STREET, PROCE	EED STRAIGHT	INTO N4 E	EAST,
FROM BLOED STRE	ET MAIN TAXI RANK,	TURN RIGHT INTO	BOOM STREET, TI	URN RIGHT INT	O PRINSL	00
RETURN ROUTE.						

LEFT INTO ZASM STREET, PROCEED AND TURN RIGHT INTO MASAKHANE STREET, PROCEED AND ENTER DENNEBOOM STATION MAIN TAXI RANK. OFFLOAD AND LOAD.

7.1.1.3. DENNEBOOM STATION MAIN TAXI RANK (Origin), PRETORIA BLOED STREET MAIN TAXI RANK (Destination) -GPTSHMATA1901(1001MY1001OL00052037)FROM DENNEBOOM/MAMELODI EAST TAXI RANK, LOAD, TURN LEFT INTO TSAMAYA ROAD,PROCEED TO WATLOO ROAD, TURN RIGHT INTO OLD PRETORIA ROAD, PROCEED INTO CHURCH STREET, PROCEED AND TURN LEFT INTO PRINSLOO STREET,TURN RIGHT INTO PRETORIUS STREET, TURN RIGHT INTO VANDER WALT STREET, PROCEED AND TURN RIGHT INTO BLOED STREET TAXI RANK, OFFLOAD AND LOAD. OFFLOAD AND LOAD ALL THE WAY.

RETURN ROUTE: FROM BLOED STREET MAIN TAXI RANK, LOAD, TURN RIGHT INTO PRINSLOO STREET, PROCEED AND TURN LEFT INTO VERMELEUN STREET, PROCEED INTO CHURCH STREET, PROCEED TO OLD PRETORIA ROAD, PROCEED AND TURN LEFT INTO WATLOO ROAD, TURN INTO ZASM STREET, TURN INTO MASAKHANE ROAD, PROCEED AND ENTER DENNEBOOM/ MAMELODI EAST TAXI RANK, OFFLOAD AND LOAD ALL THE WAY.

7.1.1.4. DENNEBOOM STATION MAIN TAXI RANK (Origin), SANDS\KUBONE TEMPORARY ALLOCATED TAXI RANK (Destination) - GPTSHMATA1914(1001MY138AP600052094)FROM DENNEBOOM STATION MAIN TAXI RANK .TURN LEFT INTO TSAMAYA ROAD ,TURN RIGHT INTO MAKHUBELA STREET,DROP OFF AND LOAD ,JOIN KUBONE STREET,PROCEED INTO H.M PITJE STREET,TURN LEFT INTO TSOMO STREET DROP OFF AND LOAD,PROCEED TO BALEBOGENG CENTRE,DROP OFF AND LOAD.

RETURN BACK USING THE SAME ROUTES.

7.1.1.5. DENNEBOOM STATION MAIN TAXI RANK (Origin), SANDS\MASEKO TEMPORARY ALLOCATED TAXI RANK (Destination) - GPTSHMATA1913(1001MY138EEQ00052086)FROM DENNEBOOM STATION MAIN TAXI RANK .TURN RIGHT INTO TSAMAYA ROAD PROCEED AND TURN LEFT INTO DR REBEIRO DRIVE, TURN RIGHT INTO SHABANGU STREET, AND PROCEED PASS MASEKO SHOPPING CENTRE, PROCEED AND JOIN TSOMO STREET, TURN LEFT INTO SIBANDA STREET, DROP OFF AND LOAD PROCEED TO WATERKLOOF STREET.THEN JOIN TSAMAYA ROAD, DROP OFF AND LOAD, THE PROCEED TO DENNEBOOM STATION MAIN TAXI RANK,

RETURN BACK USING THE SAME ROUTES.

7.1.1.6. DENNEBOOM STATION MAIN TAXI RANK (Origin), PHASE 5\RDP\LUSAKA\EXT1\EXT 5 TEMPORARY ALLOACTED TAXI RANK (Destination) - GPTSHMATA1911(1001MY1205RN00052079)FROM DENNEBOOM STATION MAIN TAXI RANK .TURN RIGHT INTO TSAMAYA ROAD PROCEED AND TURN RIGHT INTO SHILOBANE STREET DROP OFF AND LOAD,PROCEED TURN LEFT INTO HANS STRYDOM ROAD,PROCEED AND TURN RIGHT INTO HECTOR PIETERSON DRIVE DROP OFF AND LOAD.

RETURN BACK USING THE SAME ROUTES.

- 7.1.1.7. DENNEBOOM STATION MAIN TAXI RANK (Origin), MAHUBE\EXT10\EXT17 TEMPORARY ALLOCATED TAXI RANK (Destination) - GPTSHMATA1912(1001MY1000NP00052081)FROM DENNEBOOM STATION MAIN TAXI RANK .TURN RIGHT INTO TSAMAYA ROAD PROCEED AND TURN RIGHT INTO MALULEKE STREET, JOIN HANS STRYDOM,TURN LEFT IN TSAMAYA ROAD PROCEED AND TURN LEFT INTO DENNEBOOM STATION MAIN TAXI RANK.
- 7.1.1.8. DENNEBOOM STATION MAIN TAXI RANK (Origin), LION BRIDGE\MOTIMALENYORA\EXT 4 TEMPORARY ALLOCATED TAXI RANK (Destination) - GPTSHMATA1910(1001MY1001MY00052076)FROM DENNEBOOM STATION MAIN TAXI RANK .TURN RIGHT INTO TSAMAYA ROAD PROCEED AND TURN RIGHT INTO PHIRI STREET PROCEED TURN LEFT INTO HINTER LAND DRIVE PROCEED AND TURN LEFT INTO BROADWAY DRIVE ,PROCEED AND JOIN PHATUDI STREET,PROCEED TURN LEFT INTO TSAMAYA ROAD ,PROCEED NAD TURN LEFT INTO THE DENNEBOOM MAIN TAXI RANK.DROP OFF AND LOAD.
- 7.1.1.9. DENNEBOOM STATION MAIN TAXI RANK (Origin), SHELL GARAGE\PHOMOLONG\EXT 6 TEMPORARY ALLOCATED TAXI RANK (Destination) - GPTSHMATA1909(1001MY1000GX00052075)FROM DENNEBOOM STATION MAIN TAXI RANK, LOAD, TURN RIGHT INTO TSAMAYA ROAD PROCEED AND TURN RIGHT INTO HINTER LAND DRIVE PROCEED AND PASS HANS STRYDOM ROAD, DROP OFF AND LOAD,PROCEED AND CHANGE INTO MOHWELERENG STREET PROCEED UP TO HANS STRYDOM ROAD DROP OFF AND LOAD.

RETURN1:

FROM MAHWELERENG TURN LEFT INTO HANS STRYDOM ROAD, PROCEED TURN RIGHT INTO HINTER LAND DRIVE, PROCEED TURN LEFT INTO TSAMAYA ROAD PROCEED TURN LEFT INTO DENNEBOOM MAIN TAXI

RANK, DROP OFF AND LOAD.

7.1.1.1 NELLMAPIUS MAIN TAXI RANK (Origin), PRETORIA BLOED STREET MAIN TAXI RANK (Destination) -GPTSHMATA1907A1(1000PN10010L00052073)FROM NELLMIPIUS TAXI RANK, LOAD, PROCEED ALWYN STREET, TURN RIGHT INTO OLD PRETORIA ROAD, PROCEED TRURN RIGHT INTO SILVERTON OAKLAND ROAD, PROCEED TO STORMVOEL ROAD, PROCEED TO MICHAEL BRINK ROAD, PROCEED AND TURN LEFT INTO H.F. VERWOED DRIVE, PROCEED AND TURN RIGHT INTO DOCTOR SAVAGE ROAD, PROCEDD TO BLOED STREET RANK OFFLOAD AND LOAD ALL THE WAY.

RETURN ROUTE:

FROM BLOED STREET TAXI RANK, TURN RIGHT INTO BOOM STREET, PROCEED TO DR SALVAGE ROAD, TURN LEFT INOT VOORTREKKER ROAD, PROCEED TURN RIGHT INTO FREDERIKA STREET, PROCEED AND TURN RIGHT INTO FRATES DRIVE, TURN LEFT INTO MICHAEL BRINK STREET, PROCEED TO STORMVOEL ROAD, PROCEED AND TURN RIGHT INTO SILVERTON AUCKLAND ROAD, PROCEED AND TURN RIGHT INTO PRETORIA ROAD, PROCEED AND TURN LEFT INTO ALWYN ROAD, PROCEED AND ENTER NELLMAPIUS TAXI RANK, OFFLOAD AND LOAD ALL THE WAY.

7.1.1.1 DENNEBOOM STATION MAIN TAXI RANK (Origin), BUFFERZONE/IKAGENG/PHOMOLONG/MAMELODI EXTENSION 6 TEMPORARY ALLOCATED TAXI RANK (Destination) -GPTSHMATA1908(1001MY1000GX00052074)FROM DENNEBOOM STATION MAIN TAXI RANK, LOAD, TURN RIGHT INTO TSAMAYA ROAD PROCEED INTO SERAPENG STREET, PASS MAMELODI DAY HOSPITAL PROCEED ,TURN LEFT INTO MOTIMALENYORA STREET, DROP OFF AND LOAD,PROCEED AND TURN RIGHT INTO POLOMETSI STREET, DROP OFF AND LOAD,TURN RIGHT INTO MOLOKOLOKO STREET DROP OFF AND LOAD ,PROCEED TURN RIGHT INTO HINTER LAND DRIVE,PROCEED AND PASS HANS STRYDOM ROAD, DROP OFF AND LOAD,PROCEED AND CHANGE INTO MOHWELERENG STREET PROCEED UP TO HANS STRYDOM ROAD DROP OFF AND LOAD.

RETURN BACK USING THE SAME ROUTES LOAD.

7.1.1.1 NELLMAPIUS MAIN TAXI RANK (Origin), PRETORIA BLOED STREET MAIN TAXI RANK (Destination) -GPTSHMATA1907(1000PN10010L00052072)FROM NELLMIPIUS TAXI RANK, LOAD, PROCEED INTO ALWYN STREET, TURN RIGHT INTO OLD PRETORIA ROAD, PROCEED AND TURN LEFT INTO WATERMEYER ROAD, PROCEED AND TURN RIGHT INTO N4 WEST, PROCEED TO PRETORIA STREET, PROCEED AND TURN RIGHT INTO BEATRICE STREET, PROCEEDAND TURN LEFT INTO DR SALVAGE ROAD, PROCEED TO BLOED STREET, OFFLOAD AND LOAD ALL THE WAY.

RETURN ROUTE:

FROM BLOED STREET, LOAD, TURN RIGHT INTO BOOM STREET, PROCEED AND TURN RIGHT INTO PRINSLOO STREET, PROCEED AND TURN RIGHT INOT PRINSLOO STREET, PROCEED AND TURN LEFT INTO WATERMEYER ROAD, PROCEED AND TURN RIGHT INTO PRETORIA ROAD, PROCEED AND TURN LEFT INTO ALWYN STREET, PROCEED AND ENTER NELLMAPIUS TAXI RANK, OFFLOAD AND LOAD ALL THE WAY.

7.1.1.1 NELLMAPIUS MAIN TAXI RANK (Origin), BOSMAN STATION TAXI RANK (Destination) -GPTSHMATA1906(1000PN10012J00052071)FROM NELLMAPIUS TAXI RANK, LOAD, PROCEED TO ALWYN STREET, TURN LEFT INTO LESEDI STREET, PROCEED TO OLD PRETORIA ROAD, TURN LEFT INTO SIMON VERMOTEN, PROCEED AND TURN RIGHT INTO N4, PROCEED TO PRETORIUS STREET, TURN LEFT INTO PAUL KRUGER STREET,TURN RIGHT INTO SCHIDING STREET,PROCEED TO BOSMAN STATION, OFFLOAD,

RETURN BY TURNING RIGHT INTO JACOB MAREE STREET, TURN RIGHT INTO SCHOEMAN STREET, BACK INTO N4 EAST, PROCEED TURN LEFT INTO SIMON VERMOTEN, PROCEED AND TURN RIGHT INTO OLD PRETORIA ROAD, PROCEED AND ENTER NELLMAPIUS TAXI RANK, OFFLOAD AND LOAD ALL THE WAY.

7.1.1.1 NELLMAPIUS MAIN TAXI RANK (Origin), PRINSLOO TEMPORARY ALLOCATED TAXI RANK (Destination) -GPTSHMATA1905(1000PN1000LT00052070)FROM NELLMAPIUS MAIN TAXI RANK, LOAD, PROCEED TO ALWYN STREET, TURN RIGHT INTO OLD PRETORIA ROAD, PROCEED TO CHURCH STREET, PROCEED AND TUR NLEFT IJNTO PRINSLOO STREET, TURN RIGHT INTO PRETORIA STREET, PROCEED AND TURN RIGHT INTO VANDERWALT STREET, PROCEED TO BLOED TAXI RANK, OFFLOAD, PROCEED AND TURN RIGHT INTO BOOM STREET, PROCEED INTO PRINSLOO STREET, AND ENTER PRINSLOO STREET TEMPORARY RANK, OFFLOAD AND LOAD ALL THE WAY.

RETURN ROUTE:

FROM PRINSLOO STREET TEMPORARY TAXI RANK, LOAD, PROCEED AND TURN LEFT INTO CHURCH STREET, PROCEED TO OLD PRETORIA ROAD, PROCEED AND TURN LEFT INTO ALWYN STREET, AND ENTER NELLMAPIUS TAXI RANK, OFFLOAD AND LOAD ALL THE WAY.

7.1.1.1 DENNEBOOM/MAMELODI EAST TAXI RANK (Origin), MARABASTAD VIA GEZINA/SOUTPAN/CHAMBELIN (Destination) - GPTSHMATA1903A4(1001MY1001IF00052052)FROM MAMELODI EAST TAXI RANK, LOAD, TURN LEFT INTO TSAMAYA ROAD, TURN RIGHT INTO CROSS ROAD, PROCEED INTO LEDWABA STREET, PROCEED INTO SIBANDA STREET, TURN RIGHT INTO TSAMAYA ROAD, PASS DENNEBOOM TAXI RANK, PROCEED TO STORMVEOL ROAD, TURN LEFT INTO SOUTPAN ROAD, PROCEED TO DR SALVAGE ROAD, PROCEED STRAIGHT INTO BLOED STREET, OFFLOAD AND LOAD, PROCEED AND TURN RIGHT INTO JERUSALEM STREET, PROCEED AND ENTER MARABASTAD MAIN TAXI RANK, OFFLOAD AND LOAD.

RETURN USING SAME ROUTE

7.1.1.1 NELLMAPIUS TAXI RANK (Origin), MARABASTAD\JERUSELEM TAXI RANK (Destination) -GPTSHMATA1904(1000PO1001IF00052069)FROM NELLMAPIUS TOWNSHIP MAIN TAXI RANK, LOAD, PROCEED TO ALWYN STREET, TURN RIGHT INTO OLD PRETORIA STREET,TURN RIGHT INTO HANS STRYDOM, TURN RIGHT INTO N4 WEST,PROCEED TO PRETORIUS STREET, PROCEED AND TURN RIGHT INTO BOSMAN STREET,PROCEED TURN LEFT INTO BLOEDSTREET, PROCEED TURN RIGHT INTO JERUSALEM STREET, PROCEED AND ENTER JERUSALEM TAXI RANK, OFFLOAD AND LOAD.

RETURN ROUTE:

FROM JERUSALEM TAXI RANK, LOAD, PROCEED TO BOOM STREET, PROCEED AND TURN RIGHTY INTO ANDRIES STREET, PROCEED AND TUR NLEFT INTO SCHOEMAN STREET, PROCEED TO N2 EAST, PROCEED, TURN HANS STRYDOM STREET, PROCEED AND TURN LEFT INTO OLD PRETORIA ROAD, PROCEED AND TURN ALWYN STREET, PROCEED AND ENTER NELLMAPIUS TOWN, OFFLAOD AND LOAD ALL THE WAY.

7.1.1.1 DENNEBOOM/MAMELODI EAST TAXI RANK (Origin), MARABASTAD VIA GEZINA/SOUTPAN/CHAMBELIN (Destination) - GPTSHMATA1903A2(1001MY1001IF00052045)FROM DENNEBOOM TAXI RANK, TURN RIGHT INTO TSAMAYA ROAD, PROCEED TO STORMVOEL ROAD,PROCEED TO MICHAEL BRINK, TURN LEFT INTO CHAMBERLIAN ROAD, PROCEED TURN RIGHT INTO SOUTPAN ROAD,PROCEED TO BLOED STREET, OFFLOAD ONLY, TURN RIGHT INTO JERUSALEM STREET, PROCEED AND ENTER JERUSALEM TAXI RANK, OFFLOAD AND LOAD ALL THE WAY.

RETURN ROUTE:

FROM JERUSALEM TAXI RANK, LOAD, TURN RIGHT INTO BOOM STREET, PROCEED TO DR SALVAGE, PROCEED TO SOUTPAN ROAD, PROCEED AND TURN LEFT INTO SOUTPAN, PROCEED TO STORMVOEL, PROCEED TO MASAKHANE ROAD, PROCEED AND TURN RIGHT INTO ZASM STREET, TURN RIGHT INTO MASAKHANE STREET, PROCEED AND ENTER DENNEBOOM TAXI RANK, OFFLOAD AND LOAD ALL THE WAY

7.1.1.1 DENNEBOOM/MAMELODI EAST TAXI RANK (Origin), MARABASTAD VIA GEZINA/SOUTPAN/CHAMBELIN (Destination) - GPTSHMATA1903A3(1001MY1001IF00052051)FROM MAMELODI EAST TAXI RANK, LOAD, TURN LEFT INTO TSAMAYA ROAD, TURN RIGHT INTO CROSS ROAD, PROCEED INTO LEDWABA STREET, PROCEED INTO SIBANDA STREET, TURN RIGHT INTO TSAMAYA ROAD, PASS DENNEBOOM TAXI RANK, PROCEED TO STORMVEOL ROAD, PROCEED TO MICHAEL BRINK STREET, TURN LEFT INTO D.F. MALAN, TURN RIGHT INTO H.F VERWOED DRIVE, PROCEED AND TURN RIGHT INTO DR SALVAGE ROAD, PROCEED TURN LEFT INTO BLOED STREET, PROCEED TURN RIGHT INTO JERUSALEM STREET, PROCEED AND ENTER JERUSALEM TAXI RANK, OFFLOAD AND LOAD ALL THE WAY.

RETURN ROUTE:

FROM JERUSALEM TAXI RANK, LOAD, PROCEED TO BOOM STREET, PROCEED AND TURN LEFT INTO DR SALVAGE STREET, PROCEED AND TURN LEFT INTO VOORTREKKER ROAD, PROCEED TURN RIGHT INTO FREDERIKA STREET, PROCEED AND TURN RIGHT INTO FRATES STREET, PROCEED AND TURN LEFT INTO MICHAEL BRINK, PROCEED TO STORMVOEL ROAD, PROCEED AND TURN RIGHT INTO MASAKHANE ROAD, PROCEED INTO TSAMAYA ROAD, TURN LEFT INTO SIBANDA STREET, TURN RIGHT INTO LEDWABA STREET, PROCEED INTO CROSS ROAD, PROCEED AND TURN LEFT INTO TSAMAYA ROAD, PROCEED AND ENTER MAMELODI EAST TAXI RANK, OFFLOAD AND ALL THE WAY.

7.1.1.1 DENNEBOOM/MAMELODI EAST TAXI RANK (Origin), MARABASTAD VIA GEZINA/SOUTPAN/CHAMBELIN (Destination) - GPTSHMATA1903A1(1001MY1001IF00052044)FROM DENNEBOOM TAXI RANK, LOAD, TURN LEFT INTO TSAMAYA ROAD, PROCEED TO STORMVOEL, PROCEED AND TURN LEFT INTO SOUTPAN ROAD, PROCEED TO BLOED STREET, OFFLOAD ONLY, TURN RIGHT INTO JERUSALEM STREET, PROCEED AND ENTER JERUSALEM TAXI RANK, OFFLOAD AND LOAD ALL THE WAY.

RETURN ROUTE:

FROM JERUSALEM TAXI RANK, LOAD, TURN RIGHT INTO BOOM STREET, PROCEED TO DR SALVAGE, PROCEED TO SOUTPAN ROAD, PROCEED AND TURN LEFT INTO SOUTPAN, PROCEED INTO MICHAEL BRINK, PROCEED TO STORMVOEL, PROCEED TO MASAKHANE ROAD, PROCEED AND TURN RIGHT INTO ZASM

STREET, TURN RIGHT INTO MASAKHANE STREET, PROCEED AND ENTER DENNEBOOM TAXI RANK, OFFLOAD AND LOAD ALL THE WAY.

7.1.1.2 DENNEBOOM/MAMELODI EAST TAXI RANK (Origin), MARABASTAD VIA GEZINA/SOUTPAN/CHAMBELIN (Destination) - GPTSHMATA1903(1001MY1001IF00052042)(A) FROM DENNEBOOM TAXI RANK, LOAD, TURN LEFT INTO TSAMAYA ROAD, PROCEED TO STORMVEOL ROAD, PROCEED TO MICHAEL BRINK STREET, TURN LEFT INTO D.F. MALAN, TURN RIGHT INTO H.F VERWOED DRIVE, PROCEED AND TURN RIGHT INTO DR SALVAGE ROAD, PROCEED TURN LEFT INTO BLOED STREET, PROCEED TURN RIGHT INTO JERUSALEM STREET, PROCEED AND ENTER JERUSALEM TAXI RANK, OFFLOAD AND LOAD ALL THE WAY.

RETURN ROUTE:

FROM JERUSALEM TAXI RANK, LOAD, PROCEED TO BOOM STREET, PROCEED AND TURN LEFT INTO DR SALVAGE STREET, PROCEED AND TURN LEFT INTO VOORTREKKER ROAD, PROCEED TURN RIGHT INTO FREDERIKA STREET, PROCEED AND STURN RIGHT INTO FRATES STREET, PROCED AND TURN LEFT INTO MICHAEL BRIK, PROCEED TO STORMVOEL ROAD, PROCEED AND TURN RIGHT INTO MASAKHANE ROAD, PROCEED AND TURN RIGHT INTO ZASM STREET, TURN RIGHT INTO MASAKHANE STREET, PROCEED AND ENTER DENNEBOOM TAXI RANK, OFFLOAD AND LOAD ALL THE WAY.

7.1.1.2 DENNEBOOM STATION MAIN TAXI RANK (Origin), BOSMAN STATION TAXI RANK (Destination) -GPTSHMATA1902(1001MY1001K100052041)FROM DENNEBOOM STATION MAIN TAXI RANK, LOAD, PROCEED STRAIGHT INTO MASAKHANE ROAD, PROCEED STRAIGHT INTO WATLOO ROAD, PROCEED STRAIGHT INTO WATERMEYER ROAD, PROCEED AND TURN RIGHT INTO N4 WEST, PROCEED STRAIGHT INTO PRETORIUS STREET, PROCEED AND TURN LEFT INTO GORDON ROAD, LOAD AND OFFLOAD, PROCEED AND TURN RIGHT INTO DUNCAN STREET, OFFLOAD ONLY, PROCEED AND TURN RIGHT INTO LYNWOOD ROAD, LOAD AND OFFLOAD, PROCEED AND TURN RIGHT INTO PARK STREET, OFFLOAD, PROCEED AND PASS LOFTUS STADIUM, PROCEED AND TURN LEFT INTO ANDRIES STREET OFFLOAD PROCEED AND TURN RIGHT INTO BOSMAN STATION MAIN TAXI RANK, LOAD AND OFFLOAD.

RETURN USING SAME ROUTE:

- 7.1.1.2 MAMELODI EAST TEMPORARY ALLOCATED TAXI RANK (Origin), ROSSLYN MAIN TAXI RANK (Destination) -GPTSH(MATA)1931A1(10024D1001Q600170903)From Mamelodi East informal Taxi Rank join Baviaan Road proceed and turn left into Zambezi/ cullinan Road proceed, drop and load at Baviaanspoort, kameeldrift, Zambezi Shopping mall, kolonade, Sinoville proceed and turn right into Lavender road, turn left into Onderstepoort, proceed and pass Akasia proceed and join Brits Road proceed and join Rosslyn road proceed and turn left into Rosslyn Shopping Centre proceed and turn left into Rosslyn Taxi Rank drop and load all the way.
- 7.1.1.2 DENNEBOOM\MAMELODI MAIN TAXI RANK (Origin), DE LA REY (Lyttleton Manor) (Destination) -GPTSH(MATA)1938(1001P91372YD00170574)ALTERNATIVE
 From Denneboom – Simon Ver Mooten turn left proceed – drop and load on corner Hans Strydom (M10) and R104 (Bronkhorstpruit) proceed straight drop and load into Mooiplaas A.H. proceed into Pienaarspoort A.H. area drop and load proceed and turn right on R515 (R25) Kempton park.
 Proceed into Bapsfontein A.H. Road. Proceed drop & load in Donkerhoek A.H. area proceed drop/load in Boschkop A.H. area proceed drop/load in Kanana informal settlement area.

Proceed and turn left into R25 drop/load on Rietfontein A.H. area proceed drop/load in Dorstfontein A.H. area proceed drop/load in Vaalbank A.H. area. Proceed and turn left into Dela Ray street proceed turn right into Lamhan street informal taxi rank.

Return the same route drop off and load all the way.

RETURN ROUTE

From Onbekend informal taxi rank proceed straight on R25 Bronkhorstpruit Road proceed and pass corner M6 and R25 informal taxi rank proceed on R25 north and turn left into R515 (R25) proceed and turn left into R104 proceed and turn right into Hans Strydom proceed into Mamelodi East taxi rank drop off and load all the way.

7.1.1.2 DENNEBOOM/MAMELODI EAST TAXI RANK (Origin), SOSHANGUVE (SOSHANGUVE) (Destination) -

GPTSH(MATA)1936A(1001QA1000MW00170899)From Denneboom Taxi Rank in Mamelodi via Stormvoel Road into N1 High way join to Bakwena Platinum Road- join Mabopane High Way (R80) – join Commissioner Street- proceed and turn right into Buitekant Street – proceed and turn left into Rietgat Taxi Rank and back to Mamelodi using the same route off loading only.

From Rietgat Taxi rank in Soshanguve- turn right into Buitekant Street- proceed into Commissioner Street – join Mabopane High Way (R80) join Bakwena Platinum Road join N1 High Way into Stormvoel Road turn right into Denneboom Taxi rank off loading only and return back to Soshanguve using the same route. ALTERNATIVE ROUTE

From Denneboom Taxi Rank in Mamelodi turn left into Stormvoel road, proceed with Stormvoel road, turn right into N1 Pietersburg High Way proceed and turn left into Walmanstal R163 road proceed and turn right into Hammanskraal R101 road, turn right into Rooival R101 road proceed and turn right into Soutpans M35 road, proceed and turn left into Soshanguve road and turn right into Commissioner road proceed and turn right into Buitekant Street proceed and turn left into Rietgat Taxi Rank in Soshanguve and return using the same route(back to denneboom taxi rank) in Mamelodi.

- 7.1.1.2 DENNEBOOM/MAMELODI EAST TAXI RANK (Origin), Cullinan (Oak Ave & R513) (Destination) -GPTSH(MATA)1930(1001QA1000Q210120460)FROM DENNEBOOM/ MAMELODI EAST TAXI RANK LOAD, TURN RIGHT INTO TSAMAYA ROAD, PROCEED AND TURN LEFT INTO BAVIAAN ROAD, PROCEED AND RIGHT INTO CULLINAN ROAD, PROCEED STRAIGHT INTO CULLINAN SHOPPING CENTRE DROP OFF AND LOAD,AND RETURN BACK SAME ROUTE TO DENNEBOOM /MAMELODI EAST TAXI RANK.
- 7.1.1.2 DENNEBOOM STATION MAIN TAXI RANK (Origin), DENNILTON MAIN TAXI RANK* (Destination) -GPSTH(MATA)1933 (1001MY10020G00170533)FROM DENNEBOOM/ MAMELODI EAST TAXI RANK LOAD, TURN RIGHT INTO TSAMAYA ROAD, PROCEED AND TURN LEFT INTO BAVIAAN ROAD, PROCEED STRAIGHT AND JOIN MOLOTO, PROCEED AND PASS MOLOTO VILLAGE, PROCEED AND TURN LEFT INTO KWAMHLANGA TAXI RANK, OFF LOAD AND RETURN BACK TO MOLOTO ROAD, PROCEED AND TURN RIGHT INTO DENNILTON ROAD, PROCEED AND OFFF LOAD AT MOTHETSI SHOPPING CENTER, PHILADELPHIA HOSPITAL, TURN RIGHT INTO VERINA ROAD, TURN LEFT INTO DENNILTON TAXI RANK, OFFLOAD AND LOAD.

RETURN BACK SAME ROUTE TO DENNEBOOM /MAMELODI EAST TAXI RANK.

- 7.1.1.2 Silverton (Old Pretoria Rd) (Origin), EASTLYN PLAZA MAIN TAXI RANK (Destination) -GPTSH(MATA)1936(1000PH1001TZ00170565)From Silverton station on Moreleta street proceed straight towards west turn right into Dykor street proceed straight, turn left into Stormvoel street proceed straight turn right into Malgas road and turn left into East Lynn taxi rank. Drop off and load all the way.
 B. From Silverton station on Moreleta street towards west proceed straight turn right into Cresswell street proceed turn left into koedoespoort street proceed straight into Baviaanspoort road and turn left into Malgas street and turn left into East Lynn taxi tank. Drop off and load all the way.
- 7.1.1.2 Silverton (Old Pretoria Rd) (Origin), Silverton (Old Pretoria Rd) (Destination) -GPTSH(MATA)1937(1000PH1000PH00170570)FROM SILVERTON RAILWAY STATION TO AROUND SILVERTON AREA From Silverton station on Moreleta street towards west proceed straight turn left into Cresswell street proceed turn right

From Silverton station on Moreleta street towards west proceed straight turn left into Cresswell street proceed turn right into Pretoria Road proceed straight turn left into Cussonia street proceed straight turn left into Onida street proceed join Fakkel street proceed straight turn left into Moreleta street to Silverton station load and off load. Drop off and load all the way.

B. From Silverton station on Moreleta street toward west into Dykor street proceed straight turn left into Pretoria street proceed and turn right into Fakkel street proceed and turn left into President street proceed straight turn left into Van wyk street proceed straight turn left into Jansmyn street proceed and turn right into Fountain street proceed turn left into Moreleta street. Proceed up to Silverton station informal taxi rank, drop off and load all the way.

7.1.1.2 DENNEBOOM STATION MAIN TAXI RANK (Origin), Gapamadi (Greater Groblersdal Rural) (Destination) -GPSTH(MATA)1934 (1001MY52096L10170534)DENNEBOOM /MAMELODI EAST TAXI RANK. GA-GAPANE MAIN TAXI RANK FROM DENNEBOOM/MAMELODI EAST TAXI RANK, LOAD, TURN LEFT INTO TSAMAYA ROAD, PROCEED STRAIGHT AND JOIN STORMVOEL ROAD, TURN RIGHT INTO N1 NORTH, OFFRAMP INTO TZANEEN ROAD, PROCEED AND PASS PIETERSBURG, TURN RIGHT INTO SOLOMON DALE ROAD, PROCEED AND PASS MOEKETSI RAILWAY STATION, JOIN DUIWELKLOOF ROAD, TURN LEFT INTO MODJADJI DRIVE , TURN LEFT INTO GA-KGAPANE MAIN TAXI RANK. OFF-LOAD AND LOAD. RETURN BACK SAME ROUTE TO DENNEBOOM /MAMELODI EAST TAXI RANK.

7.1.1.3 DENNEBOOM\MAMELODI MAIN TAXI RANK (Origin), CENTURION TAXI RANK (Destination) -GPTSH(MATA)1935(1001P91001KT00170561)ALTERNATIVE: From N1 turn left into Rigel Avenue, turn right into Rigel Avenue proceed straight and turn left into Nepture street proceed and turn left into Orion street and turn right into Muskejaad street proceed turn right into Cliff street proceed into Skilpal street proceed and turn left into Elephant street proceed and turn left into Cliff street.

Proceed and off rand into Delmas Road turn right into Hans strydom proceed and join M10 Sunderland Ridge turn left into Kruger Avenue turn right into Hofmeyer turn left into Botha Avenue proceed and turn right into M19 Cantonment Road.

Proceed and join Rabie proceed and turn left into Jean Avenue proceed and turn right into Hendrick Verwoed Avenue. Proceed and turn left into Embarkment road proceed and turn right into Gordon Hood and turn left into Heuwel Avenue proceed and turn right into Mike Crawford street proceed into Centurion taxi rank. RETURN ROUTE FROM CENTURION TO MAMELODI

Nellmapius to John Voster.

From Centurion main taxi rank proceed and turn right into South street proceed and turn right into Heuwel street proceed and turn left into John Voster proceed and turn left into Nellmapius road proceed straight pass R21 proceed and turn left into Delmas Road proceed and turn right into N1 north proceed and join N4 proceed and turn left into Water Meyer proceed and join Watloo Road proceed and turn right into Tsamaya Road, proceed and turn right into Denneboom main taxi rank.

7.1.1.3 DENNEBOOM/MAMELODI EAST TAXI RANK (Origin), TEMBISA OAKMOOR TAXI RANK (Destination) -GPTSHMATA1932(1001MY1001MK10052126)FROM DENNEBOOM/MAMELODI EAST TAXI RANK LOAD, PROCEED AND JOIN MASAKHANE ROAD, PROCEED AND JOIN WATLOO ROAD, PROCEED AND JOIN WATER MEYER ROAD, TURN RIGHT INTO N4 WEST, PROCEED AND TURN LEFT INTO N1 SOUTH, PROCEED TURN LEFT INTO

JAN SMUTS OFF RAMP (R21) PROCEED AND TURN LEFT INTO OLIFANTSFONTEIN OFF RAMP, TURN RIGHT OLD KEMPTON PARK ROAD DROP OFF, PROCEED STRAIGHT AND TURN LEFT INTO OLD KEMPTON PARK DROP OFF ROAD, TURN RIGHT INTO TEMBISA SOUTH ROAD DROP OFF, PROCEED AND TURN LEFT INTO BRIAN MAZIBUKO STREET DROP OFF, PROCEED STRAIGHT INTO TEMBISA OAKMOOR TAXI RANK DROP OFF AND LOAD.

RETURN BACK THE SAME ROUTE.

7.1.1.3 DENNEBOOM/MAMELODI EAST TAXI RANK (Origin), WONDERBOOM STATION/WONDERPARK/ROSSLYN (Destination) - GPTSHMATA1931A1(1001MY1000N900052125)FROM DENNEBOOM/MAMELODI EAST TAXI RANK LOAD, INTO TSAMAYA ROAD PROCEED AND JOIN STORMVOEL PROCEED TURN RIGHT INTO N1 TO PIETERSBURG PROCEED TURN LEFT INTO ZAMBESI DRIVE PROCEED PASS KOLONADE, SINOVILLE PROCEED AND TURN RIGHT INTO LAVENDER ROAD, TURN LEFT INTO ONDERSTEPOORT, PROCEED AND PASS AKASIA, PROCEED AND JOIN BRITS ROAD PROCEED AND JOIN ROSSELYN ROAD, PROCEED STRAIGHT INTO ROSSLYN TAXI RANK DROP OFF AND LOAD.

RETURN BACK THE SAME ROUTE. DROP OFF AND LOAD.

7.1.1.3 DENNEBOOM/MAMELODI EAST TAXI RANK (Origin), TEMBISA OAKMOOR TAXI RANK (Destination) -GPTSHMATA1932A1(1001MY1001MK10052127)FROM DENNEBOOM/MAMELODI EAST TAXI RANK LOAD, PROCEED AND JOIN MASAKHANE ROAD, PROCEED AND JOIN WATLOO ROAD, PROCEED AND JOIN WATER MEYER ROAD, TURN RIGHT INTO N4 WEST, PROCEED AND TURN LEFT INTO N1 SOUTH, PROCEED TURN LEFT INTO BOTHA AVENUE, DROP OFF AT IRENE STATION, PROCEED AND JOIN IRENE ROAD, PROCEED STRAIGHT UNTIL AT OLIFANTS FONTEIN ROAD DROP OFF, PROCEED AND PASS TEMBISA HOSPITAL DROP OFF, PROCEED AND JOIN BRIAN MAZIBUKO STREET, PROCEED STRAIGHT INTO TEMBISA OAKMOOR TAXI RANK DROP OFF AND LOAD.

RETURN BACK THE SAME ROUTE.

7.1.1.3 DENNEBOOM/MAMELODI EAST TAXI RANK (Origin), WONDERBOOM STATION/WONDERPARK/ROSSLYN (Destination) - GPTSHMATA1931(1001MY1000N800052124)FROM DENNEBOOM/MAMELODI EAST TAXI RANK LOAD, INTO TSAMAYA ROAD PROCEED AND JOIN STORMVOEL PROCEED TURN RIGHT INTO N1 TO PIETERSBURG PROCEED TURN LEFT INTO ZAMBESI DRIVE PROCEED PASS KOLONADE, SINOVILLE PROCEED AND TURN RIGHT INTO LAVENDER ROAD, TURN LEFT INTO ONDERSTEPOORT ROAD TURN LEFT INTO M1 TO PRETORIA PROCEED UPTO WONDERBOOM STATION DROP OFF AND LOAD, TURN RIGHT INTO RACHEL DE BEER STREET PROCEED PASS THERESA PARK DROP OFF, PROCEED ON RACHEL DE BEER, PROCEED AND JOIN BRITS ROAD, CROSS OVER (R80) MABOPANE HIGHWAY TURN RIGHT INTO HEINRICH AVENUE TURN RIGHT INTO WONDERPARK SHOPPING CENTRE DROP OFF AND LOAD, FROM WONDERPARK SHOPPING CENTRE TURN LEFT INTO HEINRICH AVENUE TURN LEFT INTO BRITS ROAD PROCEED AND TURN LEFT INTO R80 MABOPANE HIGHWAY PROCEED UNTIL AT ROSSLYN OFF RAMP TURN LEFT INTO BRITS ROAD PROCEED AND JOIN ROSSLYN ROAD INTO ROSSLYN SHOPPING CENTRE DROP OFF AND LOAD,

RETURN BACK SAME ROUTE TO WONDERBOOM STATION, TURN RIGHT INTO ONDERSTEPOORT ROAD PROCEED AND TURN RIGHT INTO LAVENDER ROAD PROCEED AND TURN LEFT INTO ZAMBESI ROAD PROCEED, PASS SINOVILLE, PASS KOLONADE PROCEED AND TURN RIGHT INTO N1 SOUTH PROCEED AND TURN LEFT INTO STORNVOEL / MAMELODI OFF RAMP PROCEED AND TURN LEFT STORMVOEL ROAD TURN RIGHT INTO MASAKHANE ROAD TURN RIGHT INTO ZASM STREET, TURN RIGHT INTO DENNEBOOM STATION DROP OFF.

7.1.1.3 DENNEBOOM STATION MAIN TAXI RANK (Origin), EKANGALA TEMPORARY ALLOCATED TAXI RANK (Destination) - GPTSHMATA1929(1001MY1201D410052123)FROM DENNEBOOM STATION LOAD, TURN RIGHT INTO TSAMAYA ROAD, PROCEED AND TURN LEFT INTO BAVIAAN ROAD,PROCEED AND RIGHT INTO CULLINAN ROAD, PROCEED AND PASS CULLINAN SHOPPING CENTRE, PROCEED AND TURN LEFT INTO BRONKORSPRUIT ROAD, PROCEED AND TURN RIGHT INTO EKANGALA TAXI RANK, OFFLOAD AND LOAD.

RETURN SAME ROUTE

7.1.1.3 DENNEBOOM/MAMELODI EAST TAXI RANK (Origin), HAMMANSKRAAL/KOPANONG MAIN TAXI RANK (Destination) - GPTSHMATA1928(1001MY1001N100052122)FROM DENNEBOOM STATION MAIN TAXI RANK, LOAD, TURN LEFT INTO TSAMAYA ROAD, PROCEED STRAIGHT INTO STORMVOEL STREET, PROCEED AND TURN RIGHT INTO N1 NORTH, PROCEED TURN LEFT AT WALLMANSTHAL OFF RAMP, TURN RIGHT INTO R101 NORTH, PROCEED AND CROSS DOUGLAS ROAD, PROCEED AND TURN LEFT INTO HAMMANSKRAAL/KOPANONG MAIN TAXI RANK.

FROM HAMMANSKRAAL KOPANONG MAIN TAXI RANK, LOAD, TURN RIGHT INTO HERMAN STREET, TURN RIGHT INTO R101, TURN LEFT TOWARDS WALLMANSTHAL ROAD, PROCEED AND TURN RIGHT INTO N1 SOUTH, PROCEED AND TURN LEFT INTO STORMVOEL/MAMELODI OFF RAMP, PROCEED AND TURN LEFT STORMVOEL ROAD, PROCEED AND TURN RIGHT INTO MASAKHANE ROAD, TURN RIGHT INTO ZASM STREET, PROCEE INTO DENNEBOOM MAIN TAXI RANK. OFFLOAD AND LOAD

7.1.1.3 DENNEBOOM/MAMELODI EAST TAXI RANK (Origin), MIDRAND/ALEXANDRA/SANDTON CITY (Destination) -GPTSHMATA1927(1001MY1001KO10052121)FROM DENNEBOOM/MAMELODI EAST MAIN TAXI RANK, LOAD, PROCEED INTO MASAKHANE ROAD, PROCEED INTO WATLOO ROAD, PROCEED STRAIGHT INTO WATERMEYER ROAD, PROCEED AND TURN RIGHT INTO N4 WEST, PROCEED AND TURN LEFT N1 SOUTH, PROCEED AND PASS CENTURION, PROCEED TURN LEFT INTO OLD JOHANNESBURG ROAD, PROCEED AND TURN RIGHT INTO BRAKFONTEIN ROAD, PROCEED AND TURN LEFT INTO OLD JOHANNESBURG ROAD. PROCEED AND TURN RIGHT INTO R562 WEST, TURN LEFT INTO NOORDWYK LEYER ROAD, PLROCEED AND TURN LEFT INTO VODACOM BOULEVARD, OFFLOAD ONLY, TURN BACK INTO BOULEVARD ROAD, PROCEED AND TURN LEFT INTO NOORDWYK LEYER ROAD, PROCEED AND TURN LEFT INTO NEW ROAD AVENUE. PROCEED AND TURN RIGHT INTO OLD PRETORIA MAIN ROAD, PROCEED AND TURN LEFT INTO SUID STREET, PROCEED INTO MIDRAND TAXI RANK, OFFLOAD ONLY, TURN RIGHT INTO SUID STREET, TURN LEFT INTO OLD PRETORIA MAIN ROAD, PROCEED AND TURN RIGHT INTO ALLENDALE ROAD, TURN LEFT MI SOUTH, PROCEED AND OFFRAMP LEFT INTO WOODMEAD ROAD, PROCEED AND TURN LEFT INTO WOODMEAD DRIVE, PROCEED AND TURN RIGHT INTO PRETORIA MAIN ROAD, PROCEED AND TURN LEFT INTO WATT AVENUE, PROCEED AND TURN LEFT INTO THIRD AVENUE, PROCEED INTO ALEXANDER MAIN TAXI RANK, OFFLOAD ONLY, PROCEED AND TURN RIGHT INTO THIRD AVENUE, PROCEED AND TURN LEFT INTO OLD PRETORIA MAIN ROAD, PROCEED AND TURN RIGHT INTO M85 (ARTRIGHT DRIVE), PROCEED AND TURN LEFT INTO KATHERINE AVENUE, TURN RIGHT SANDTON CITY MAIN TAXI RANK, OFFLOAD AND LOAD.

RETURN BACK USING SAME ROUTE.

7.1.1.3 DENNEBOOM/MAMELODI EAST TAXI RANK (Origin), BROOKLYN TAXI RANK (Destination) -GPTSHMATA1925(1001MY1000L300052119)FROM DENNEBOOM/MAMELODI EAST TAXI RANK LOAD, PROCEED AND JOIN MASAKHANE ROAD, PROCEED AND JOIN SIMON VER MOOTEN ROAD DROP OFF AND LOAD, PROCEED AND TURN RIGHT INTO N4, TO PRETORIA, PROCEED AND TURN LEFT INTO GORDON ROAD DROP OFF AND LOAD, PROCEED AND JOIN DUNCAN ROAD DROP OFF AND LOAD, PROCEED UPTO BROOKLYN SHOPPING CENTRE TAXI RANK DROP OFF AND LOAD.

RETURN ROUTE:

FROM BROOKLYN SHOPPING CENTRE TAXI RANK LOAD, PROCEED INTO DUNCAN STREET, PROCEED AND TURN RIGHT INTO LYNWOOD ROAD DROP OFF AND LOAD, PROCEED AND TURN LEFT INTO LYNBURN ROAD DROP OFF AND LOAD, PROCEED TURN RIGHT INTO WATER MEYER STREET DROP OFF AND LOAD, PROCEED AND JOIN WATLOO ROAD, TURN LEFT INTO ZASM ROAD, PROCEED STRAIGHT INTO DENNEBOOM/MAMELODI EAST TAXI RANK.

7.1.1.3 DENNEBOOM/MAMELODI EAST TAXI RANK (Origin), CENTURION TAXI RANK (Destination) -GPTSHMATA1926(1001MY1001KT00052120)FROM DENNEBOOM/MAMELODI EAST MAIN TAXI RANK, LOAD, PROCEED INTO MASAKHANE ROAD, PROCEED INTO WATLOO ROAD, PROCEED INTO WATERMEYER ROAD, PROCEED AND TURN RIGHT INTO N4 WEST, PROCEED ANDD TURN LEFT INTO N1 SOUTH, PROCEED AND OFFRAMP LEFT INTO JOHN VOSTER DRIVE, PROCEED AND TURN RIGHT INTO LENCHEN AVENUE, TURN LEFT INTO SOUTH STREET, TURN LEFT INTO CENTURION MAIN TAXI RANK, OFFLOAD AND LOAD.

RETURN TRIP.

FROM CENTURION MAIN TAXI RANK, LOAD, TURN RIGHT INTO SOUTH STREET, PROCEED AND TURN RIGHT INTO HEUEEL STREET, PROCEED AND TURN LEFT INTO JOHN VOSTER DRIVE, PROCEED AND TURN LEFT INTO N1 NORTH, PROCEED AND TURN LEFT INTO N4 EAST, PROCEED AND TURN LEFT INTO WATERMEYER ROAD, PROCEED AINTO WATLOO ROAD, TURN LEFT INTO ZASM STREET, PROCEED AND TURN RIGHT INTO MASAKHANE ROAD, PROCEED AND ENTER DENNEBOOM STATION MAIN TAXI RANK, OFFLOAD AND LOAD,

7.1.1.4 DENNEBOOM/MAMELODI EAST TAXI RANK (Origin), ONBEKEND/WELBEKEND TEMPORARY ALLOCATED TAXI RANK (Destination) - GPTSHMATA1924(1001MY1205UD00052118)FROM DENNEBOOM/MAMELODI EAST TAXI RANK LOAD, PROCEED AND JOIN MASAKHANE ROAD, PROCEED AND JOIN SIMON VER MOOTEN ROAD DROP OFF AND LOAD, PROCEED AND TURN LEFT INTO LYWOOD ROAD DROP OFF AND LOAD, PROCEED AND TURN RIGHT INTO HANS STRYDOM ROAD DROP OFF AND LOAD, PROCEED AND TURN LEFT INTO GARSFONTEIN ROAD DROP OFF AND LOAD, PROCEED AND PASS PRETORIA EAST HOSPITAL DROP OFF AND LOAD, PASS WOODLANDS BOULEVARD, MOOIKLOOF, RIETFONTIEN, GROOTFONTEIN, TIERPOORT, PROCEED AND TURN LEFT INTO R25 TO BRONKHORSPRUIT, PROCEED AND TURN LEFT INTO M6(LYNWOOD ROAD) DROP OFF AND LOAD.

RETURN BACK THE SAME ROUTE, DROP OFF AND LOAD.

7.1.1.4 DENNEBOOM/MAMELODI EAST TAXI RANK (Origin), WOODLOANDS/MORELETA EAST TEMPORARY ALLOCATED TAXI RANK (Destination) - GPTSHMATA1923(1001MY1205MW00052116)FROM DENNEBOOM/MAMELODI EAST TAXI RANK LOAD, PROCEED AND JOIN MASAKHANE ROAD, TURN LEFT INTO SIMON VER MOOTEN ROAD DROP OFF AND LOAD, PROCEED AND TURN LEFT INTO OLD PRETORIA ROAD DROP OFF AND LOAD, PROCEED TURN RIGHT INTO LIBERTAS ROAD DROP OFF AND LOAD, PROCEED TURN LEFT INTO STELLENBERG AVENUE DROP OFF AND LOAD, PROCEED AND TURN RIGHT INTO HANS STRYDOM ROAD DROP OFF AND LOAD, PROCEED AND TURN LEFT INTO OLYMPUS DRIVE DROP OFF AND LOAD, PROCEED AND JOIN DEVILLE BOIS MARVIL DRIVE DROP OFF AND LOAD, PROCEED AND PROSEED AND PROCEED AND S BOULEVARD AND GOLF COURT DROP OFF AND LOAD, PROCEED STRAIGHT UPTO OLIVEWOOD CENTRE DROP OFF AND LOAD, PROCEED STRAIGHT UPTO ELARDUS PARK SHOPPING CENTRE DROP OFF AND LOAD.

RETURN BACK THE SAME ROUTE, DROP OFF AND LOAD.

7.1.1.4 DENNEBOOM/MAMELODI EAST TAXI RANK (Origin), ELARDUSPARK VIA MORELETA PARK TEMPORARY ALLOCATED TAXI RANK (Destination) - GPTSHMATA1922(1001MY1205MT00052115)FROM DENNEBOOM/MAMELODI EAST TAXI RANK LOAD, PROCEED AND JOIN MASAKHANE ROAD, PROCEED AND JOIN WATLOO ROAD, PROCEED AND JOIN WATER MEYER STREET DROP OFF AND LOAD, PROCEED AND TURN RIGHT INTO CUSSONIA STREET DROP OFF AND LOAD, PROCEED AND TURN LEFT INTO MEIRING NAUDE STREET DROP OFF AND LOAD, PROCEED AND CROSS LYNWOOD ROAD, PROCEED STRAIGHT INTO N1 SOUTH, PROCEED STRIAGHT AND TURN LEFT INTO DELMAS OFF RAMP, TURN RIGHT INTO ELARDUS PARK SHOPPING CENTRE DROP OFF AND LOAD.

RETURN BACK THE SAME ROUTE, DROP OFF AND LOAD.

7.1.1.4 DENNEBOOM/MAMELODI EAST TAXI RANK (Origin), CONSTANTIA PARK TEMPORARY ALLOCATED TAXI RANK (Destination) - GPTSHMATA1921(1001MY1205OE00052114)FROM DENNEBOOM/MAMELODI EAST TAXI RANK LOAD, PROCEED AND JOIN MASAKHANE ROAD, PROCEED AND JOIN SIMON VER MOOTEN ROAD DROP OFF AND LOAD, PROCEED AND TURN RIGHT INTO LYNWOOD ROAD DROP OFF AND LOAD, PROCEED AND TURN LEFT INTO GENERAL LOUIS BOTHA AVENUE DROP OFF AND LOAD, PROCEED STRAIGHT AND TURN LEFT INTO ATTER BURY ROAD DROP OFF AND LOAD, PROCEED TURN RIGHT INTO WINDSOR DRIVE DROP OFF AND LOAD, PROCEED AND TURN RIGHT INTO JAQUELINE STREET DROP OFF AND LOAD, PROCEED TURN LEFT INTO SERENE STREET DROP OFF AND LOAD, PROCEED AND TURN LEFT INTO SERENE STREET DROP OFF AND LOAD, PROCEED AND TURN LEFT INTO ISIE SMUTS STREET DROP OFF AND LOAD, PROCEED AND TURN LEFT INTO DUVERNOY STREET DROP OFF AND LOAD, PROCEED STRAIGHT INTO CONSTANTIA PARK TEMPORARY ALLOCATED TAXI RANK DROP OFF AND LOAD.

RETURN BACK THE SAME ROUTE, DROP OFF AND LOAD.

7.1.1.4 DENNEBOOM/MAMELODI EAST TAXI RANK (Origin), SILVERLAKE TEMORARY ALLOCATED TAXI RANK (Destination) - GPTSHMATA1920A1(1001MY1000MM00052113)FROM DENNEBOOM/MAMELODI EAST TAXI RANK LOAD, PROCEED INTO MASAKHANE ROAD, PROCEED AND JOIN SIMON VER MOOTEN ROAD DROP OFF AND LOAD, PROCEED AND TURN LEFT INTO OLD PRETORIA ROAD DROP OFF AND LOAD, PROCEED AND TURN RIGHT INTO LIBERTAS ROAD DROP OFF AND LOAD, PROCEED AND TURN LEFT INTO STELLENBERG ROAD DROP OFF AND LOAD, PROCEED AND PASS HANSDRIJDOM ROAD, PROCEED INTO TRADE CENTRE DROP OFF AND LOAD.

RETURN BACK THE SAME ROUTE, DROP OFF AND LOAD.

7.1.1.4 DENNEBOOM/MAMELODI EAST TAXI RANK (Origin), ERASMUS KLOOF TAXI RANK (Destination) -GPTSHMATA1919(1001MY10011Q00052099)FROM DENNEBOOM/MAMELODI EAST TAXI RANK LOAD, PROCEED INTO MASAKHANE ROAD, TURN LEFT INTO SIMON VER MOOTEN ROAD DROP OFF AND LOAD, PROCEED STRAIGHT AND TURN LEFT INTO LYNWOOD ROAD DROP OFF AND LOAD, TURN RIGHT INTO HANS STRYDOM ROAD DROP OFF AND LOAD, PROCEED AND TURN LEFT INTO DELFY STREET DROP OFF AND LOAD, PROCEED AND TURN RIGHT INTO RUBEN STEIN ROAD DROP OFF AND LOAD, PROCEED STRAIGHT INTO ERASMUS KLOOF TAXI RANK DROP OFF AND LOAD.

RETURN BACK THE SAME ROUTE, AND DROPPING OFF AND LOAD.

7.1.1.4 DENNEBOOM/MAMELODI EAST TAXI RANK (Origin), SILVERLAKE TEMORARY ALLOCATED TAXI RANK (Destination) - GPTSHMATA1920(1001MY1000MM00052112)FROM DENNEBOOM/MAMELODI EAST TAXI RANK LOAD, PROCEED AND JOIN MASAKHANE ROAD, PROCEED AND JOIN SIMON VER MOOTEN ROAD DROP OFF AND LOAD, PROCEED AND TURN LEFT INTO LYNWOOD ROAD DROP OFF AND LOAD, PROCEED AND PASS HANSDRIJDOM ROAD, PROCEED STRAIGHT INTO SILVERLAKE TEMPORARY ALLOCATED TAXI RANK DROP

OFF AND LOAD.

RETURN

FROM SILVERLAKE TEMPORARY ALLOCATED TAXI RANK LOAD, PROCEED AND JOIN LYNWOOD ROAD, PROCEED STRAIGHT AND TURN RIGHT INTO SIMON VER MOOTEN ROAD DROP OFF AND LOAD, PROCEED AND JOIN ZASAM STREET DROP OFF AND LOAD, PROCEED AND TURN RIGHT INTO MASAKHANE ROAD, PROCEED INTO DENNEBOOM/MAMELODI EAST TAXI RANK.

7.1.1.4 DENNEBOOM STATION MAIN TAXI RANK (Origin), NEW ROAD\B3 TEMPORARY ALLOCATED TAXI RANK (Destination) - GPTSHMATA1915(1001MY13743Y00052095)FROM DENNEBOOM STATION MAIN TAXI RANK LOAD, TURN LEFT INTO TSAMAYA ROAD, TURN RIGHT INTO MAKHUBELA STREET, DROP OFF AND LOAD, TURN LEFT INTO SHABANGU STREET, DROP OFF AND LOAD, TURN RIGHT INTO SIBANDA STREET, DROP OFF AND LOAD, PROCEED AND TURN RIGHT INTO MASEHLE STREET, DROP OFF AND LOAD, TURN RIGHT INTO KUBONE STREET, DROP OFF AND LOAD,

RETURN

FROM KUBONE STREET, PROCEED INTO MAKHUBELA STREET, DROP OFF AND LOAD, PROCEED AND TURN LEFT INTO TSAMAYA ROAD, DROP OFF AND LOAD, TURN RIGHT INTO DENNEBOOM STATION MAIN TAXI RANK.DROP OFF AND LOAD.

7.1.1.4 DENNEBOOM/MAMELODI EAST TAXI RANK (Origin), WATERKLOOF VIA HYPERAMA (INFORMALTAXI RANK) (Destination) - GPTSHMATA1917(1001MY1205O400052097)FROM DENNEBOOM/MAMELODI EAST TAXI RANK LOAD, PROCEED INTO MASAKHANE ROAD, DROP OFF AND LOAD PROCEED AND JOIN WATLOO ROAD, DROP OFF AND LOAD, PROCEED AND JOIN WATER MEYER STREET, DROP OFF AND LOAD, TURN LEFT INTO GLENWOOD ROAD, DROP OFF AND LOAD PROCEED AND TURN RIGHT INTO INGERSOL ROAD DROP OFF AND LOAD, PROCEED AND JOIN LOIS AVENUE DROP OFF AND LOAD, PROCEED STRAIGHT AND TURN RIGHT INTO HYPERAMA SHOPPING CENTRE DROP OFF AND LOAD.

RETURN BACK THE SAME ROUTE TO DENNEBOOM/ MAMELODI EAST TAXI RANK DROP OFF AND LOAD.

7.1.1.4 DENNEBOOM/MAMELODI EAST TAXI RANK (Origin), WATERKLOOF VIA LYNWOOD ROAD (BROOKLYN SHOPPING CENTRE) (Destination) - GPTSHMATA1918(1001MY1205O400052098)FROM DENNEBOOM/MAMELODI EAST TAXI RANK LOAD, PROCEED INTO MASAKHANE ROAD, PROCEED AND JOIN WATLOO ROAD, PROCEED AND JOIN WATER MEYER ROAD DROP OFF AND LOAD, PROCEED AND JOIN LYNBURG STREET DROP OFF AND LOAD, PROCEED AND TURN LEFT INTO GLENWOOD ROAD DROP OFF AND LOAD, TURN RIGHT INTO LYNWOOD ROAD DROP OFF AND LOAD, PROCEED STRAIGHT AND TURN LEFT INTO DUNCAN ROAD DROP OFF AND LOAD, TURN LEFT INTO CROWN STREET DROP OFF AND LOAD, PROCEED AND TURN RIGHT INTO BROOKLYN SHOPPING CENTRE DROP OFF AND LOAD.

RETURN BACK THE SAME ROUTE, DROP OFF AND LOAD.

1) AOGPGP0120917 2) P MASEMOLA 8701210725086	 2012 MAKIA STREET, MAMELODI EAST, PRETORIA,
0	0122 Mamelodi Local Long Distance Taxi Association
4) not available New OL6)	5) 1 x 15 (Seating) Gazette Number: GPGTSHW816 (13 Dec 2016)

- 7.1.) Proposed List of Routes
- 7.1.1.) Minibus taxi-type service
- 7.1.1.1. DENNEBOOM STATION MAIN TAXI RANK (Origin), Pretorius & Van Der Waldt (Pretorius & Van Der Waldt) (Destination) - GPTSH(MALLDTA)2002(1001MY1000L800056748)FROM DENNEBOOM STATION MAIN TAXI RANK, LOAD, TURN LEFT INTO MASAKHANE ROAD, PROCEED STRAIGHT INTO WATLOO ROAD, TURN RIGHT INTO PRETORIA STREET, PROCEED TO SILVERTON, OFFLOAD AND LOAD, PROCEED STRAIGHT INTO CHURCH STREET, OFFLOAD AND LOAD, PROCEED AND TURN RIGHT INTO VAN DER WALT STREET, OFFLOAD AND LOAD.

RETURN ROUTE: FROM PRETORIA VAN DER WALT STREET INFORMAL TAXI, LOAD, TURN RIGHT INTO BOOM STREET, TURN RIGHT INTO PRINSLOO STREET, PROCEED AND TURN LEFT INTO CHURCH STREET,...PROCEED USING THE SAME ROUTE BACK TO DENNEBOOM STATION MAIN TAXI RANK.

7.1.1.2. DENNEBOOM STATION MAIN TAXI RANK (Origin), BELLE OMBRE MAIN TAXI RANK (Destination) -

GPTSH(MALLDTA)2001.A1(1001MY1001R900056746)FROM DENNEBOOM STATION MAIN TAXI RANK, LOAD, TURN LEFT INTO TSAMAYA ROAD, PROCEED INTO STORMVOEL ROAD, PROCEED TO WATLOO STATION, OFFLOAD AND LOAD, PROCEED TO EERSTERUS STATION, OFFLOAD AND LOAD, PROCEED TO EASTLY SHOPPING CENTER, OFFLOAD AND LOAD, PROCEED AND TURN LEFT INTO C.R SWART AVENUE, PROCEED INTO MICHEAL BRINK STREET, PROCEED TO VILLERIA, DROP OFF AN DLOAD, PROCEED TO GEZINA, DROP OFF AND LOAD, PROCEED AND TURN LEFT INTO HF VERWOERD 9TH AVENUE, DROP OFF AND LOAD, TURN RIGHT INTO DOCTOR SAVAGE ROAD, PROCEED TO HF VERWOERD HOSPITAL, DROP OFF AND LOAD, PROCEED AND TURN RIGHT INTO BLOED STREET, PROCEED TO PRINSLOO TAXI RANK, OFFLOA, PROCEED AND TURN RIGHT INTO JERUSALEM STREET, PROCEED AND TURN RIGHT INTO BOOM STREET, OFFLOAD, PROCEED TO MARABASTAD/BELLE OMBRE MAIN TAXI RANK, OFFLOAD AND LOAD,

RETURN ROUTE:

FROM MARABASTAD/BELLE OMBRE MAIN TAXI RANK, LOAD, TURN LEFT INTO BOOM STREET, TURN LEFT INTO VOORTEKKER ROAD, PROCEED AND TURN RIGHT INTO FREDERIKA STREET, OFFLOAD AND LOAD, TURN RIGHT INTO FRATES STRET, PROCEED AND TURN LEFT INTO MICHAEL BRINK STREET, OFFLOAD AND LOAD,...CONTINUE USING SAME ROUTE AS TAKEN WHEN COMING TO BELLE OMBRE, ALL THE WAY BACK TO DENNEBOOM STATIO MAIN TAXI RANK.

7.1.1.3. DENNEBOOM STATION MAIN TAXI RANK (Origin), MAMELODI DENNEBOOM TAXI RANK (Destination) -GPTSH(MALLDTA)2003(1001MY1001KB00056749)FROM DENNEBOOM TAXI RANK LOAD AND PROCEED AND TURN RIGHT INTO TSAMAYA, PROCEED AND TURN RIGHT INTO BUFFERZONE SECTION, OFFLOAD AND LOAD, PROCEED TO IKAGENG SECTION, OFFLOAD AND LOAD, PROCEED TO EXTENTION 6, OFFLOAD AND LOAD ALL THE WAY, PROCEED TO EXTENTION 5, OFFLOAD AND LOAD.

RETURN ROUTE, FROM EXTENTION 5 TO DENNEBOOOM, FROM EXTENTION FIVE LOAD, RETURN USING THE SAME ROUTE, LOADING AND OFFLOADNG ALL THE WAY.

- 7.1.1.4. DENNEBOOM STATION MAIN TAXI RANK (Origin), MAMELODI DENNEBOOM TAXI RANK (Destination) -GPTSH(MALLDTA)2005(1001MY1001KB00056751)FROM DENNEBOOM TAXI RANK TURN RIGHT INTO TSAMAYA ROAD , PROCEED AND TURN RIGHT INTO SHILOVANE STREET , PROCEED AND TURN LEFT INTO HANS STRYDOM STREET , PROCEED AND TURN RIGHT INTO HECTOR PETERSON , PROCEED AND PASS PHASE 5 SECTION , PROCEED TO SECTION 11 ,OFFLOAD AND LOAD , PROCEED TO SECTION EXTENTION 22 , OFFLOAD AND LOAD AFTER TRAFFIC CIRCLE MAKE A U-TURN INTO HECTOR PETERSON AND RETURN USING THE SAME ROUTE.
- 7.1.1.5. DENNEBOOM STATION MAIN TAXI RANK (Origin), MAMELODI DENNEBOOM TAXI RANK (Destination) -GPTSH(MALLDTA)2004(1001MY1001KB00056750)FROM DENNEBOOM TAXI RANK , LOAD AND TURN RIGHT INTO TSAMAYA ROAD , OFFLOAD AND LOAD , PROCEED TO MAHUBE VALLEY , TURN RIGHT INTO BOKAMOSO ROAD , OFFLOAD AND LOAD , PROCEED AND TURN RIGHT INTO HECTOR PETERSON STREET , OFFLOAD AND LOAD , PROCEED AND TURN LEFT INTO TSAMAYA ROAD , OFFLOADN AND LOAD ALONG THE WAY ,AND TURN LEFT INTO DENNEBOOM TAXI RANK , OFFLOAD AND LOAD.

RETURN USING SAME ROUTE

7.1.1.6. DENNEBOOM STATION MAIN TAXI RANK (Origin), MACHIDING MAIN TAXI RANK* (Destination) -GPTSH(MALLDTA)2006.INP(1001MY10021Q00056755)FROM DENNEBOOM STATION MAIN TAXI RANK, LOAD, TURN RIGHT INTO TSAMAYA ROAD, TURN LEFT INTO HANS STRYDOM ROAD, PROCEED STRAIGHT INTO R573, PROCEED AND TURN RIGHT INTO MOLOTO ROAD, PROCEED AND PASS KWA MHLANGA, PROCEED AND TURN RIGHT INTO DENILTON TAXI RANK, OFFLOAD ONLY, PROCEED AND TURN RIGHT INTO MOLOTO ROAD, PROCEED AND TURN LEFT INTO MACHIDING ROAD, PROCEED AND TURN RIGHT INTO MOLOTO ROAD, RIGHT INTO DENILTON TAXI RANK, OFFLOAD ONLY, PROCEED AND TURN RIGHT INTO MACHIDING MAIN TAXI RANK, OFFLOAD AND LOAD.

RETURN BACK USING SAME ROUTE:

7.1.1.7. DENNEBOOM STATION MAIN TAXI RANK (Origin), KWANDEBELE – KWA MHLANGA MAIN TAXI RANK* (Destination) - GPTSH(MALLDTA)2007.INP(1001MY10021R00056758)FROM DENNEBOOM STATION MAIN TAXI RANK, LOAD, TURN RIGHT INTO TSAMAYA ROAD, PROCEED AND TURN LEFT INTO HANS STRYDOM ROAD, PROCEED STRAIGHT R573, PROCEED AND TURN RIGHT INTO MOLOTO ROAD, PROCEED AND TURN LEFT INTO KWA MHLANGA TAXI RANK, OFFLOAD AND LOAD.

RETURN BACK USING SAME ROUTE.

7.1.1.8. DENNEBOOM STATION MAIN TAXI RANK (Origin), FALBANK MAIN TAXI RANK* (Destination) -

GPTSH(MALLDTA)2008.INP(1001MY10021S00056759)FROM DENNEBOOM STATION MAIN TAXI RANK, LOAD, TURN RIGHT INTO TSAMAYA ROAD, PROCEED AND TURN LEFT INTO HANS STRYDOM STREET, PROCEED STRAIGHT INTO R573, PROCEED AND TURN RIGHT INTO MOLOTO ROAD, PROCEED TO MOLOTO VILLAGE, OFFLOAD, PROCEED AND TURN INTO R568, PROCEED AND TURN LEFT INTO VALBANK ROAD, PROCEED AND TURN RIGHT INTO VALBANK MAIN TAXI RANK. OFFLOAD AND LOAD.

RETURN BACK USING SAME ROUTE

7.1.1.9. DENNEBOOM STATION MAIN TAXI RANK (Origin), BELLE OMBRE MAIN TAXI RANK (Destination) -GPTSH(MALLDTA)2001(1001MY1001R900056743)FROM DENNEBOOM STATION MAIN TAXI RANK, LOAD, TURN LEFT INTO TSAMAYA ROAD, PROCEED INTO STORMVOEL ROAD, PROCEED TO WATLOO STATION, OFFLOAD AND LOAD, PROCEED TO EERSTERUS STATION, OFFLOAD AND LOAD, PROCEED TO EASTLY SHOPPING CENTER, OFFLOAD AND LOAD, PROCEED AND TURN LEFT INTO C.R SWART AVENUE, PROCEED TO KILNER PARK SHOPPING CENTER, OFFLOAD AND LOAD, PROCEED AND TURN RIGHT INTO SOUTPANSBERG ROAD, OFFLOAD AND LOAD, PROCEED TO QUEENSWOOD SHOPPING CENTER, OFFLOAD AND LOAD, PROCEED TO RIETEN DALE OLD AGE HOSPITAL, OFFLOAD AND LOAD, PROCEED STRAIGHT INTO DOCTOR SAVAGE ROAD, TURN RIGHT INTO BLOED STREET, PROCEED TO BLOED STREET TAXI RANK, OFFLOAD, PROCEED AND TURN RIGHT INTO JERUSALEM STREET, OFFLOAD, TURN RIGHT INTO BOOM STREET, OFFLOAD, PROCEED TO MARABASTAD/BELLE OMBRE MAIN TAXI RANK, OFFLOAD AND LOAD, RETURN BACK USING THE SAME ROUTE.

7.1.1.1 DENNEBOOM STATION MAIN TAXI RANK (Origin), Monsterloos (Greater Groblersdal Rural) (Destination) -GPTSH(MALLDTA)2011(1001MY520B5S10170127)FROM DENNEBOOM TAXI RANK VIA TSAMAYA ROAD, TURN LEFT AT HANS STRYDJOM ROAD, PROCEED AND JOIN R573 ROAD, TURN RIGHT AT MOLOTO ROAD, PROCEED STRAIGHT PAST KWAMHLANGA, TURN RIGHT AT MOTETI ROAD PAST PHILADELPHIA HOSPITAL. TURN LEFT AT R25 ROAD, PROCEED RIGHT AT R33 ROAD AND PROCEED PAST GROBLERSOAL THROUGH JAN VAN RIEBECK STREET, TURN LEFT AT MOTETEMA ROAD, PROCEED PAST MOTETEMA, PROCEED PAST TAFELKOP, TURN RIGHT AT R759 ROAD PROCEED AND GET INTO MONSERLUS TAXI RANK, OFFLOAD AND LOAD RETURN BACK TO DENNEBOOM TAXI RANK USING THE SAME ROUTE.

7.1.1.1 MAMELODI DENNEBOOM TAXI RANK (Origin), Daveyton Square (Daveyton Square) (Destination) -GPTSH(MALLDTA) 2113(1001KB1000P610195630)From Mahube Maxcity Taxi Rank turn left into M8 proceed to Hans Strydom (Solomon Mahlangu) M10 road load and offload, pass Vista University load and offload proceed to Nellmaphius load and offload proceed to Trade Centre Six Fountains load and offload , proceed turn left into Graham road M6 (Onbekend), proceed pass Silverlakes offload and turn into R25 load and offload , proceed pass Wellbekend Police Station load and offload, turn left into R50 Delmas road proceed and turn right into Hollfontein road proceed into Ethwathwa proceed into Esselen street load and offload, proceed into the Circle turn left and proceed into SquareTaxi Rank load and offload using the same route back to Mamelodi Maxcity Taxi Rank. On return:From Square Mall Taxi Rank turn right into Esselen street straight to the Circle Jan Heald street proceed etraicht to Kingeurge and end turn right into Esselen street straight to the Circle Jan Heald street proceed etraicht to Kingeurge and end turn right into Esselen street straight into Hollfonter proceed and turn left into etraicht to Kingeurge and end turn right into Esselen street straight into Hollfonter proceed etraicht to Kingeurge and end turn right into Esselen street straight into Hollfonter proceed and turn left into etraicht to Kingeurge and turn right into Esselen street straight into Hollfonter proceed and turn left into

straight to Kingsway road and turn right into Pretoria R51, proceed straight into M44 Bronkhorspruit road and turn left into Pamona M32, proceed straight into R24 and turn right, proceed into R21 to N1 North, proceed into N4 East ramp, proceed into Watermeyer off ramp North, proceed straight into Watloo road over Masakhane Bridge into Tsamaya turn right into Denneboom Taxi Rank load and offload, proceed into Tsamaya turn right and proceed to Mahube Maxcity Taxi Rank, turn back using the same route to Daveyton Square Taxi Rank.

From Square Mall Taxi Rank turn right into Esselen street straight to the Circle Jan Heald street proceed straight to Kingsway road and turn right straight to Springs road R51 turn right into M44 Bronkhorspruit road, turn left into M32 Pamona road, proceed into R23 and proceed into R21 to N1 North, proceed into Stormvoel offramp, proceed and turn right into Stormvoel road, proceed into baviaanspoort and turn left and proceed turn right into Eastlynn Satelite Taxi rank load and offload, proceed into Stormvoel road proceed load and offload pass Eersterust load and offload, proceed into Denlyn Satelite Taxi Rank load and offload, proceed into Tsamaya road turn right into Denneboom Taxi Rank load and offload, proceed to Mahube Maxcity Taxi Rank.

- 7.1.1.1 MAMELODI DENNEBOOM TAXI RANK (Origin), Akasia (Northern Pretoria) (Destination) -GPTSH(MALLDTA)2012(1001KB1201GG00170129)MAMELODI TO WONDERPARK FROM MAMELODI EAST TAXI RANK(MAHUBE) TURN RIGHT INTO HANS STRYDJOM, TURN LEFT INTO BAVIAANSPOORT WEG, PROCEED INTO ZAMBESI DRIVE, PROCEED PASS KOLONADE SHOPPING COMPLEX OFFLOADING, PROCEED PASS SINOVILLE. OFFLOAD AND PROCEED PASS WONDERBOOM STATION, OFFLOAD AND TURN LEFT INTO GERITZ MARITZ STREET, PROCEED AND TURN LEFT INTO BRITS ROAD, PROCEED AND TURN RIGHT INTO WONDERPARK SHOPPING CENTRE. OFFLOAD AND LOAD, RETURN BACK TO MAMELODI EAST (MAHUBE) TAXI RANK USING THE SAME ROUTE.
- 7.1.1.1 MAHUBE VALLEY (MAMELODI EAST) (Origin), Akasia (Northern Pretoria) (Destination) -GPTSH(MALLDTA)2012A1(1000PR1201GG00195633)From Mamelodi East Taxi Rank (Mahube) turn left into Tsamaya Drive proceed at Balebogeng turn right into Cross Street proceed turn left into Ledwaba street proceed turn left into Sibande street proceed turn left into Tsomo Street proceed at the Traffic Circle turn left into Shabangu Street proceed at

Maseko temporary allocated Taxi Rank load and turn right into Pitje Street proceed at Traffic Circle turn left into Sekhukhune Street proceed at Traffic Circle turn left into Maphalla Street proceed at Traffic Circle load and turn left into Denneboom Drive proceed turn right at Stormvoel Road proceed turn right Jan Cotzee Street proceed at Spar Shopping Centre offload proceed at Baviaan Road turn right proceed turn left into Zambezi Drive using our original Road to Akasia and back.

7.1.1.1 MAHUBE VALLEY (MAMELODI EAST) (Origin), CENTURION CBD MAIN TAXI RANK (Destination) -

GPTSH(MALLDTA)2114(1000PR1001U900195631)From Mahube Maxcity Taxi Rank turn left to Hans Strydjom Road proceed turn left into Hector Peterson Avenue proceed to Lusaka at Trafic Circle on Konyane Street offload and load and get back to Hector Peterson Road proceed into Hector Peterson Avenue proceed past Kgarara Avenue on the left proceed past Tepanyeko Avenue on the right proceed pick - up at corner at Tshukudu street next to Victory General Dealer proceed past Meetsee – A – Bophelo Primary School on the right proceed past Benjamin Seema street proceed past Maswanganye street proceed past Benjamin Seema street on the right proceed Shubane Street on the left past Napasadi Street on the right proceed past the clinic on the left past Ndwandwa Street on the right past Rev. Smith Street on the right turn left into Hans Strydjom proceed past Shilovane Street proceed past Mohwelere street / Hintercand Avenue and Vista University Campus on the right proceed past Hartherland Landfill Road on the left proceed past Nellmapuis on the right proceed past Alwyn street on the right proceed past Pretoria road (104) proceed and turn right into the N4 Pretoria highway past Gateway industrial park on the right proceed to Simon Vermooten drive off- ramp on the left past Rousseau road off - ramp on the left past Watermeyer street off -ramp on the left proceed past CSIR on the left and turn left into the (N1) Johannesburg proceed past the King highway bridge proceed past Meiring Nause (M6) off - ramp on the laft proceed past Lynnwood road off- ramp on the left past Garsfontein road bridge (M10) proceed past Rigel Avenue off-ramp on the left proceed past OR Tambo International Airport (21) proceed at (M18) Botha Avenue. From (N1) Johannesburg South proceed on (M18) Botha Avenue and turn right into Alexandra roads proceed past Jean Avenue proceed past Agri company offices on the right offload and load proceed and turn left into john Vooster Drive (M17) proceed past the engine garage on the right proceed past the highveld Spar shopping centre on the right offload and load proceed past Golf Estate on the left offload and load proceed past Golf Estate on the left offload and load past Damelin College on the right on the right and proceed past Nellmapius Raod and turn right into South downs Mall drop off and load proceed and back with John Vooster Drive (M17) to the CBD Taxi Rank, Centurion Drop Off. RETURN JOURNEY

Pick- up from the CBD Taxi Rank in Centurion turn right into Lechen Avenue and turn right into South Street past Continental Tyres and Tiger Wheel and tyre and turn right into Heuwel Street proceed and turn left into John Vooster Drive 0(M17) proceed past the Centurion gate Mall and turn left into (N1) Polokwane Highway and proceed in the same route in reverse and drop – off Lusaka at the Traffic Circle on Kenyana street.

7.1.1.1 DENNEBOOM/MAMELODI EAST TAXI RANK (Origin), DENNEBOOM/MAMELODI MAIN TAXI RANK (Destination) -GPTSH(MALLDTA)2115(1001QA1001P900195634)Dennboom into Tsamaya road and turn left and proceed into Stormvoel road proceed and pass Eersterus load and offload and proceed straight to East Lynn load and offload and proceed into Traffic Circle turn right into Fry Street proceed and turn left into Benswart Street proceed into Cordonia street offload and load proceed into Waverley Mall load and offload turn left into Heritzog proceed into Frates road and turn left load and offload proceed into Benswart Street turn right load and offload proceed into Voortrekker road load and offload proceed into Lavender road pass Wonderboom Junction load and offload proceed into D. F. Malan Drive proceed into Mayville mall load and offload using Van Rensberg road turn right Mansfield Ave proceed into Fred Nicholson Street load and offload proceed pass Eugen Marais Hospital load and offload proceed cross Voortrekker road load and offload turn right into Hendrick Verwoed Drive proceed and turn left into Benswart road load and offload proceed and turn left into Stormvoel road load and offload proceed pass EastLynn load and offload pass Eersterus load and offload proceed into Denneboom.

7.1.1.1 DENNEBOOM STATION MAIN TAXI RANK (Origin), CENTURION CBD MAIN TAXI RANK (Destination) -GPTSH(MALLDTA)2117(1001MY1001U900195637)From DenneboomTaxi rank turn left into Tsamaya Road proceed at Masakhane Bridge ¡V turn left into Watloo road proceed and join Watermeyer road, turn right into N4 highway proceed and turn left into N1 Johannesburg highway ¡V proceed until John Vorster Drive offramp ¡V proceed until Lenchen Avenue North ¡V turn right and turn left into Centurion Taxi Rank and return (Back to Denneboom) turn into South street and turn left into Hendrick Verwoed (R25)street change into John Vorster drive Witbank and proceed / turn left into Watermeyer road ¡V change into Watloo road and turn left into Zasm road into Denneboom Taxi Rank. fæ ALTENATIVE ROAD FROM DENNEBOOM TO CENTURION TAXI RANK

From Denneboom Taxi rank turn left to Tsamaya road, proceed straight to Sternvoort Road iV turn left into Petrolium road, proceed, turn right to Watloo Road, turn left into Pretoria Road proceed and turn right into Hans Strydjom road iV proceed straight and join Delmas road join Littleton road iV turn right into Centurion Taxi rank iV offload and load turn right into Botha street, again go back to Denneboom Taxi Rank in Mamelodi using the same route. fæ ALTENATIVE ROAD FROM CENTURION TO DENNEBOOM TAXI RANK

Turn left into Botha Ave, proceed turn right into M10, left into Sunderland Ridge, proceed to M10 Garsfontein, proceed pass R21, proceed pass M29 proceed pass M57, proceed pass M50 Delmas Road, proceed pass M33 into Lynwood Ridge, proceed pass M30 into Menlyn proceed pass Gildah Street proceed pass S. T. Barnard Road proceed pass M11 Atterbury Road proceed pass M6 Onbekend Road, proceed pass Silverlake, proceed to Circle pass over N4 Witbank Highway turn into Pretoria Road, proceed turn left into Simon Vermoeten Road ¡V proceed into Watlooo Road and turn into right into Tsamaya Road into Denneboom Taxi Rank.

7.1.1.1 DENNEBOOM STATION MAIN TAXI RANK (Origin), BRONKHORSPRUIT MAIN TAXI RANK (Destination) -GPTSH(MALLDTA)2010.INP(1001MY10020800056761)FROM DENNEBOOM STATION MAIN TAXI RANK, LOAD, TURN LEFT INTO MASAKHANE ROAD, PROCEED STRAIGHT INTO WATLOO ROAD, TURN LEFT INTO CHURCH

STREET, PROCEED SILVERTON, PROCEED INTO PRETORIA STREET, LOAD, PROCEED AND TURN LEFT INTO KRUGER STREET, PROCEED AND TURN RIGHT INTO BRONKHOSPRUIT MAIN TAXI RANK, OFFLAOD AND LOAD,

5) 1 x 15 (Seating)

Gazette Number: GPGTSHW816 (13 Dec 2016)

RETURN USING THE SAME ROUTE.

7.1.1.1 Eerste Fabrieke (Eerste Fabrieke Station) (Origin), NELLMAPIUS MAIN TAXI RANK (Destination) -GPTSH(MALLDTA)2116(1000PP1001Q900195635)EERSTE FABRIEKE TAXI RANK TO LUSAKA VIA NELLMAPUIS From Eerste Fabrieke Taxi rank proceed turn left into Alwyn Street load and offload proceed into Traffic circle load and offload turn left into Hanstrydom road load and offload proceed turn right into Hatherley road load and offload proceed into Hatherley Cemetry and surrounding sections (Areas) load and offload turn and return back to Hanstrydom turn right proceed load and offload proceed turn right into Mohwelere Street load and offload proceed turn right to Hanstrydom proceed load and offload into Mahube Valley Maxcity proceed to StoffelPark load and offload return using the same route to Eerste Fabrieke Station.

1) AOGPGP0120949 2) AMOS SIMON MASHISHI 800610592208) P.O. BOX 7420, WATTVILLE, BENONI, 1501 2 MEHLARENG LONG DISTANCE TOP TEN TAXI ASSOCIATION

4) not available New OL

6)

- 7.1.) Proposed List of Routes
- 7.1.1.) Minibus taxi-type service
- 7.1.1.1. DENNEBOOM STATION MAIN TAXI RANK (Origin), Marble Hall (Marblehall) (Destination) -GPTSH(MELDTTTA)2103(1001MY8201N610058577)FROM DENNEBOOM TAXI RANK LOAD, TURN RIGHT INTO TSAMAYA ROAD, TURN LEFT ITNO M10, PROCEED STRAIGHT AND PASS CULLINAN PRETORIA FOURWAY STOP, PROCEED STRAIGHT AND TURN LEFT INTO WAGENSDRIFT, TURN RIGHT INTO T-JUNCTION R573,PROCEED STRAIGHT INTO KWA MHLANGA, TURTN LEFT INTO R568,PROCEED STRAIGHT AND TURN RIGHT INTO P256/1, PROCEED STRAIGHT AND TURN LEFT INTO R573,PROCEED STRAIGHT AND TURN LEFT INTO EWOUD MALAN STREET,TURN RIGHT INTO SECOND STREET, TURN RIGHT INTO MARBLE HALL TAXI RANK DROP OFF AND LOAD AND RETURN BACK SAME ROUTE TO DENNEBOOM TAXI RANK.
- 7.1.1.2. BELLE OMBRE MAIN TAXI RANK (Origin), Marble Hall (Marblehall) (Destination) -GPTSH(MELDTTTA)2204(1001R98201N610058578)FROM BELLE OMBRE TAXI RANK LOAD, TURN LEFT INTO BOOM STREET, PROCEED STRAIGHT INTO SOUTPANSBERG ROAD, TURN LEFT INTO M22 C.R. SWART DRIVE, PROCEED STRAIGHT TO WAVERLEY SQUARE, PROCEED STRAIGHT INTO STOROMVOEL ROAD, TURN LEFT INTO BAVIAN ROAD, PROCEED STRAIGHT INTO R573 MOLOTO ROAD, PROCEED STRAIGHT AND PASS KWAMHLANGA, KWAGGAFONTEIN, MOTETI KGOBOKWANE, TURN LEFT INTO EWOUD MALAN STREET, TURN RIGHT INTO 2ND STREET, AND TURN RIGHT INTO MARBLEHALL TAXI RANK OFF LOAD AND LOAD, AND RETURN BACK SAME ROUTE TO BELLE OMBRE TAXI RANK.
- 7.1.1.3. DENNEBOOM STATION MAIN TAXI RANK (Origin), Zebediela (Lepelle-Nkumpi Rural) (Destination) -GPTSH(MELDTTTA) 2201.INP(1001MY52089Y10058555)FROM DENNEBOOM TAXI RANK LOAD, TURN RIGHT INTO TSAMAYA ROAD TURN LEFT INTO M10, PROCEED STRAIGHT AND PASS CULLINAN PRETORIA FOURWAY STOP, TURN LEFT AND PROCEED STRAIGHT INTO WAGGENDRIFT, TURN RIGHT INTO T-JUNCTION R573, PROCEED STRAIGHT AND PASS KWAMHLANGA, KWAGGAFONTEIN, MOTETI, KGOBOKWANE, MARBLEHALL OFF LOAD AND LOAD, PROCEED STRAIGHT AND JOIN D3600, OFF LOAD ON D3600 IN ZEBEDIELA UNTIL ZEBEDIELA TAXI RANK OFF LOAD AND LOAD.

RETURN ROUTE RETURN BACK SAME ROUTE AND OFF LOAD ONLY FROM MOTETI TO DENNEBOOM TAXI RANK.

7.1.1.4. BELLE OMBRE MAIN TAXI RANK (Origin), Zebediela (Lepelle-Nkumpi Rural) (Destination) - GPTSH(MELDTTTA) 2202.INP(1001R952089Y10058557)FROM BELLE OMBRE TAXI RANK LOAD, TURN LEFT INTO BOOM STREET, PROCEED STRAIGHT INTO SOUTPANSBERG ROAD,TURN LEFT INTO M22 C.R. SWART DRIVE, PROCEED STRAIGHT TO WAVERLEY SQUARE, PROCEED STTRAIGHT INTO STOROMVOEL ROAD, TURN LEFT INTO BAVIAN ROAD,PROCEED STRAIGHT INTO R573 MOLOTO ROAD, PROCEED STRAIGHT AND PASS KWAMHLANGA,TURN LEFT INTO R568,PROCEED STRAIGHT AND TURN RIGHT INTO P256/1,PROCEED STRAIGHT AND TURN LEFT INTO R573, PROCEED STRAIGHT AND TURN LEFT P207/1,PROCEED STRAIGHT AND TURN LEFT INTO R573, OFF LOAD ON D3600 IN ZEBEDIELA UNTIL ZEBEDIELA TAXI RANK OFF LOAD AND LOAD, AND RETURN BACK SAME

RETURN ROUTE: RETURN UP TO PRINSLOO STREET OFF LOAD, PROCEED STRAIGHT AND TURN RIGHT INTO BLOED STREET, TURN RIGHT INTO POTGIETERS STREET AND PROCEED STRAIGHT INTO BELLE OMBRE TAXI RANK.

JOHANNESBURG

Address to which representations must be submitted: The Secretary, Local Road Transportation Board, Private Bag X12, Johannesburg, 2000, and the respective applicant.

Adres waarheen vertoë gerig moet word: Die Sekretaris, Plaaslike Padvervoerraad, Privaat Sak X12, Johannesburg, 2000, en die betrokke applikant.

Full particulars in respect of each application are open to inspection at the Local Road Transportation Board's office.

Volle besonderhede ten opsigte van elke aansoek lê ter insae by die Plaaslike Padvervoerraad se kantoor.

GPGWR283 and GPGWR284

- 1) AOGPGP0110374 2) ND DLONGOLO 6506085600088
- 3) ROOM193 BLOCK3, JEPPE HOSTEL, JEPPESTOWN, 2094 ALEXANDRA TAXI ASSOCIATION

- 4) not available New OL
- 6)

6

- 5) 1 x 13 (Seating) Gazette Number: GPGWR273(JHB)NEW APPL (30 Mar
- Gazette Number: GPGWR273(JHB)NEW APPL (30 Mar 2017)

- 7.1.) Proposed List of Routes
- 7.1.1.) Minibus taxi-type service
- 7.1.1.1. JOHANNESBURG PARK CENTRAL TAXI RANK/JACK MINCER (Origin), RANDBURG MAIN TAXI RANK @ HOMESTEAD ROAD (Destination) - GPCOJATA0325(1001KS1001L700051457)FROM JOHANNESBURG PARK CENTRAL TAXI RANK, LEFT INTO TWIST STREET PROCEED INTO EMPIRE ROAD, RIGHT INTO JAN SMUTS AVENUE, LEFT INTO RANDBURG TAXI RANK (OFF-LOAD), BACK INTO JAN SMUTS, RIGHT INTO HENDRICK VERWOERD DRIVE, LEFT INTO HOMESTEAD TAXI RANK (OFF-LOAD), BACK INTO HENDRICK VERWOERD INTO MAIN ROAD, TURN LEFT INTO WILLIAM NICOL, INTO SLOWNS SHOPPING CENTRE, BACK INTO WILLIAM NICOL, RIGHT INTO PETER PLACE, INTO HOMESTEAD TAXI RANK. RETURN WITH THE SAME ROUTE AS ABOVE
- 7.1.1.2. JOHANNESBURG PARK CENTRAL TAXI RANK/JACK MINCER (Origin), SANDTON MAIN TAXI RANK @ 5TH STREET (Destination) - GPCOJATA0329(1001KS1001KU00051458)FROM JOHANNESBURG PARK CENTRAL TAXI RANK, LEFT INTO TWIST STREET, RIGHT CLARENDON PLACE, PROCEED TO LOUIS BOTHA, LEFT HOUGHTON DRIVE, PROCEED TO JOE SLOVO DRIVE TURN INTO RIGHT 2ND STREET, LEFT INTO WEST STREET, PROCEED INTO CENTRAL STREET, RIGHT INTO KRUGER STREET, LEFT INTO ATHOL OAKLANDS, VIA BERNAM, LEFT INTO CORLETT DRIVE, RIGHT INTO RUDD, VIA ILLOVO, INTO RIVONIA ROAD, LEFT INTO WITKOPPEN, INTO CAMBRIDGE ROAD IN PETERVALE. BACK TO SANDTON MAIN TAXI RANK AT 5TH STREET AND BACK IN THE SAME ROUTE IN REVERSE.
- 7.1.1.3. JOHANNESBURG PARK CENTRAL TAXI RANK/JACK MINCER (Origin), CENTURION TAXI RANK (Destination) -GPCOJATA0310(1001KS1001KT10051459)FROM JOHANNESBURG PARK CENTRAL TAXI RANK, LEFT INTO TWIST STREET,TURN RIGHT CLARENDON PLACE, PROCEED INTO LOUIS BOTHA AVENUE, LEFT INTO HOUGHTON DRIVE, PROCEED TO JOE SLOVO DRIVE PROCEED INTO N1 NORTH, RIGHT INTO OLIFANTSFONTEIN OFF RAMP, LEFT INTO OLD PRETORIA ROAD, RIGHT BRAKFONTEIN ROAD, PROCEED INTO HIGHVELD CBD AREA, BACK INTO OLD PRETORIA ROAD, BACK INTO OLD JOHANESSBURG ROAD,RIGHT INTO ROOIHUIS KRAAL AVE INTO THE SHOPPING COMPLEX, BACK INTO OLD JOHANNESBURG ROAD R101, RIGHT INTO SAREL BAAND STREET, M25,PROCEED VICKI DRIVE (CICULAR), SAREL STREET (M25),RIGHT INTO OLD JOHANESSBURG ROAD, (R101), RIGHT INTO LENCHEN AVENUE, NORTH, SUID STREET, TO CENTURION EXISTING TAXI RANK AND RETURN VIA THE SAME ROUTE.
- 7.1.1.4. JOHANNESBURG PARK CENTRAL TAXI RANK/JACK MINCER (Origin), WATERFRONT/AVENTURA GOLF MAIN TAXI RANK (Destination) - GPCOJATA0318(1001KS1001L100051460)FROM JOHANNESBURG PARK CENTRAL TAXI RANK, LEFT INTO TWIST, PROCEED TO CLAREDON PLACE, PROCEED TO EMPIRE ROAD, RIGHT INTO JAN SMUTS, LEFT INTO REPUBLIC ROAD, LEFT INTO WATER FRONT SHOPPING CENTRE (AVENTURA GOLF MAIN TAXI RANK).

RETURN: THE SAME ROUTE IN REVERSE UP TO EMPIRE ROAD, RIGHT INTO CLAREDON PLACE, RIGHT INTO CLAIM STREET, RIGHT INTO PLEIN STREETINTO JACK MINCER TAXI RANK

7.1.1.5. JOHANNESBURG PARK CENTRAL TAXI RANK/JACK MINCER (Origin), BRYANSTON TEMPORARY ALLOCATED TAXI RANK (Destination) - GPCOJATA0317(1001KS1001L000051461)FROM JOHANNESBURG PARK CENTRAL TAXI RANK, TURN LEFT INTO TWIST STREET, INTO EMPIRE ROAD, RIGHT INTO JAN SMUTS AVENUE, RIGHT INTO WILLIAM NICOL HIGHWAY, INTO BRYANSTON SHOPPING CENTRE TEMPORARY ALLOCATED TAXI RANK AT CORNER HOBART ROAD AND WILLIAM NICOL HIGHWAY.

RETURN: INTO WILLIAM NICOL, VIA SILOWNS BACK INT WILLIAM NICOL, INTO JAN SMUTS, LEFT INTO EMPIRE, RIGHT INTO CLAIM STREET, AND RIGHT INTO PLEIN STREET INTO PARK CENTRAL.

7.1.1.6. JOHANNESBURG PARK CENTRAL TAXI RANK/JACK MINCER (Origin), MIDRAND MAIN TAXI RANK @ HALFWAY HOUSE (Destination) - GPCOJATA0339(1001KS1001KN00051463)FROM JOHANNESBURG PARK CENTRAL TAXI RANK/ JACK MINCER IN NOORD STREET INTO TWIST STREET, INTO CLARENDON PLACE, INTO LOUIS BOTHA AVENUE, INTO HOUGHTON DRIVE, INTO N1 NORTH. RIGHT MALBORO DRIVE, LEFT INTO MAIN PRETORIA ROAD VIA KELVIN, RIGHT INTO GIBSON DRIVE, INTO BUCCLEUCH SHOPPING CENTRE, BACK INTO MAIN PRETORIA ROAD, RIGHT INTO WOODMEAD DRIVE, RIGHT INTO WOODMEAD SHOPPING CENTRE (OFF-LOAD & PICK-UP PASSENGERS), BACK INTO WOODMEAD DRIVE, TURN RIGHT INTO R564, WOODMEAD NORTH, TURN LEFT INTO MAIN PRETORIA ROAD, TURN LEFT INTO ALLANDALE DRIVE, TURN RIGHT INTO BEKKER STREET, INTO WATERFALL PARK (OFF-LOAD & PICK-UP PASSENGERS), PROCEED INTO VORNA VALLEY SHOPPING CENTRE, BACK INTO LEVER ROAD, PROCEED TO HALFWAY SHOPPING CENTRE, BACK TO LEVER ROAD, INTO MIDWAY SHOPPING CENTRE, PROCEED TO CARLSWALD SURBURB, BACK INTO LEVER ROAD, PROCEED TO MIDWAY SHOPPING CENTRE, PROCEED TO CARLSWALD SURBURB, BACK INTO LEVER ROAD, PROCEED TO MIDWAY SHOPPING CENTRE, PROCEED INTO VODA WORLD, THEN PROCEED TO NOORDWYK SHOPPING CENTRE, BACK INTO LEVER ROAD, INTO VODA WORLD, THEN PROCEED TO NOORDWYK SHOPPING CENTRE, BACK INTO LEVER ROAD, INTO LE ROUX AVE, VIA CENETARY CENTRE, INTO GRAND CENTRAL (OFF-LOAD & PICK UP PASSENGERS), BACK INTO RICHARDS AVENUE, VIA GALLAGER ESTATE, TURN INTO MAIN PRETORIA ROAD, INTO HALFWAY HOUSE TAXI RANK, TURN RIGHT INTO MAIN PRETORIA ROAD VIA CROWTHRONE, BACK INTO MAIN PRETORIA ROAD, INTO COOPERATES PARK NORTH, TURN RIGHT INTO SAMRAND PARK, TURN LEFT INTO OLIEVENHOUTBOSCH VIA KOSMOSDAL INDUSTRY (PICK UP & OFF-LOAD), INTO SAMRAND INDUSTRIAL AREA, BACK WITH THE SAME ROUTE TO JOHANNESBURG IN REVERSE.

- 7.1.1.7. JOHANNESBURG PARK CENTRAL TAXI RANK/JACK MINCER (Origin), NORWOOD BUS AND TAXI TERMINAL AT ATHOL AND HAMLIN STREET (Destination) - GPCOJATA0321(1001KS1001L300051464)FROM JOHANNESBURG PARK CENTRAL TAXI RANK/ JACK MINCER TAXI RANK, LEFT INTO TWIST STREET, INTO CLAREDON PLACE, LOUIS BOTHA, TURN LEFT INTO OSBORN DRIVE, TURN RIGHT INTO GRANT AVENUE, PROCEED INTO 6TH AVENUE, TURN RIGHT INTO NORWOOD SHOPPING CENTRE, BACK INTO 6TH AVENUE, TURN RIGHT INTO HAMLIN EXTENSION, TURN INTO BUS AND TAXI TERMINAL AT ATHOL ROAD, BACK INTO HAMLIN STREET, TURN RIGHT INTO SCOTTS STREET (OFF-LOAD & PICK UP PASSENGERS), BACK INTO HAMLIN STREET, INTO BUS & TAXI TERMINAL AND RETURN VIA THE SAME ROUTE IN REVERSE.
- 7.1.1.8. JOHANNESBURG PARK CENTRAL TAXI RANK/JACK MINCER (Origin), FOURWAYS SHOPPING CENTRE MAIN TAXI RANK (Destination) - GPCOJATA0338(1001KS1001LE00051466)FROM JOHANNESBURG PARK CENTRAL TAXI RANK/ JACK MINCER, TURN LEFT INTO TWIST STREET, TURN RIGHT INTO CLAREDON PLACE, PROCEED TO LOUIS BOTHA AVENUE, TURN LEFT INTO HOUGHTON DRIVE, PROCEED TO JOE SLOVO DRIVE, INTO N1 NORTH , PROCEED TO BEN SCHOEMAN INTO ROODEPOORT HIGHWAY, TURN LEFT R511 WILLIAM NICOL DRIVE, TURN SLOWNS SHOPPING CENTER, BACK INTO WILLIAM NICOL, LEFT INTO KING FISCHER STREET, INTO DOUGLASDALE SHOPPING CENTRE, BACK INTO WILLIAM NICOL, TURN RIGHT INTO MONTE CASINO BULARVARD, INTO TAXI RANK AT MONTE CASINO (OFF-LOADING & PICK UP PASSENGERS), TURN LEFT INTO WITTENKOPEN ROAD, RIGHT INTO PINELOPE STREET, INTO FOURWAYS CROSSING SHOPPING CENTRE, LEFT INTO WILLIAM NICOL, INTO GRAIGAVON STREET, INTO FOURWAY SHOPPING CENTRE, DASSENGERS), PROCEED TO ROOS STREET, TURN RIGHT INTO URANIUM STREET, RIGHT INTO LONEHILL BULAVARD INTO LONHILLE SHOPPING CENTRE, INTO TAXI LOADING BAY,

RETURN JOURNEY:

TURN RIGHT INTO LONEHILLE BOULEVARD, TURN LEFT INTO MAIN ROAD LEFT INTO ZINNIA ROAD INTO CASTLE KAYALAMI. BACK INTO MAIN ROAD. TURN RIGHT INTO WITKOPPEN ROAD, RIGHT INTO WILLIAM NICOL, AND LEFT INTO GRAIGAVON INTO FOURWAYS TAXI RANK. BACK TO JOHANNESBURG USING THE SAME ROUTE.

7.1.1.9. JOHANNESBURG PARK CENTRAL TAXI RANK/JACK MINCER (Origin), SANDTON MAIN TAXI RANK @ 5TH STREET (Destination) - GPCOJATA0328(1001KS1001KU00051467) FROM JOHANNESBURG PARK CENTRAL TAXI RANK/ JACK MINCER, TURN LEFT INTO TWIST, TURN RIGHT INTO CLARENDEN PLACE, PROCEED TO LOUIS BOTHA AVENUE, LEFT INTO HOUGHTON DRIVE INTO JOE SLOVO DRIVE, TURN RIGHT INTO NEWTON ROAD, TURN LEFT WEST STREET, PROCEED STRAIGHT INTO CENTRAL STREET. TURN RIGHT INTO PRETORIA STREET VIA OAKLANDS, LEFT INTO KRUGER STREET, TURN LEFT INTO ATHOL OAKLANDS ROADS VIA BERNAM, TURN LEFT INTO CENTRAL AVENUE, TURN RIGHT INTO RIVONIA ROAD. LEFT INTO SANDTON TAXI RANK, BACK INTO RIVONIA ROAD, TURN LEFT INTO GRAYSTON DRIVE, TURN RIGHT INTO 11TH STREET IN BENMORE. VIA PARKMORE BUS AND TAXI TERMINAL, PROCEED TO PARKMORE GARDERNS, TURN RIGHT INTO OLYMPIA AVENUE, PROCEED INTO COLERAINE DRIVE TURN LEFT INTO BALLYCLARE DRIVE, RIGHT INTO RIVER CLUB SHOPPING CETRE, LFET INTO COLERAINE DRIVE, TURN LEFT INTO SUMMIT DRIVE INTO RIVERSIDE SHOPING CENTRE, BACK INTO BRYNSTON DRIVE, BACK INTO SUMMIT DRIVE VIA MORNING SHOPPING CENTRE, PROCEED TO MORNING SIDE MANOR, BACK INTO RIVONIA ROAD, RIGHT INTO RIVONIA BOULERVARD, LEFT INTO 12TH STREET, PETER VALE BACK INTO RIVONIA ROAD, LEFT INTO WITKOPEN, R564, LEFT INTO CAMBRIDGE BUSINESS PARK, INTO CAMBRIDGE ROAD INTO PETER VALE, TURN RIGHT INTO PAULSHOF PROCEED TO UMHLANGA AVENUE, LEFT INTO WITKOPEN ROAD(R564), LEFT INTO RIVONIA ROAD, PROCEED TO LEEUKOP GOLF COURSE RETURN TO LEEUKOP ROAD INTO THE SHOPPING CENTER. INTO RIVONIA ROAD, LEFT INTO WITKOPEN, LEFT INTO NANYUKI ROAD INT SUNNINGHILL BUSINNES PARK, BACK INTO NANYUKI ROAD INTO BOLLING AVENUE, INTO GALOR MANOR, RIGHT INTO GALOR MANOR SHOPPING CENTER, BACK INTO BOLLING ROAD, STRAIGHT INTO KRAMER VILLE CBD AREA, PROCEED TO CATHRINE STREET, INTO 5TH STREET TAXI RANK IN SANDTON.

7.1.1.1 RANDBURG MALL TAXI RANK @ JAN SMUTS & HENDRICK VERWOERD DRIVE (Origin), JOHANNESBURG PARK CENTRAL TAXI RANK/JACK MINCER (Destination) - GPCOJATA0340(1001L81001KS00051471)FROM RANDBURG MALL TAXI RANK AT JAN SMUTS AND HENDRICK VERWOERD AVENUES, TURN RIGHT INTO JAN SMUTS AVENUE, LEFT INTO WELLS AVENUE, PROCEED INTO MAIN AVENUE, RIGHT INTO 4TH AVENUE, PROCEED INTO 7TH AVENUE, LEFT INTO NEW TOWN AVENUE, VIA KILLARNEY, RIGHT INTO JOE SLOVO DRIVE, PROCEED INTO HOUGHTON DRIVE, RIGHT INTO LOUIS BOTHA AVENUE, TURN LEFT INTO CLAIM STREET, TURN RIGHT INTO PLEIN STREET INTO JACK MINCER/PARK CENTRAL TAXI RANK.

RETURN JOURNEY: LEFT INTO TWIST STREET, RIGHT INTO CLAREDON PLACE, THEN FOLLOW THE ROUTE AS ABOVE.

7.1.1.1 JOHANNESBURG JACK MINCER TAXI RANK (Origin), QUEENS (Parktown Estate) (Destination) -GPCOJATA0341(1001YI135KIH00058476)FROM JOHANNESBURG PARK CENTRAL / JACK MINCER TAXI RANK, LOAD, TURN RIGHT INTO TWIST STREET, TURN LEFT INTO CLARENDON PLACE, TURN LEFT INTO BOUNDARY ROAD, TURN LEFT INTO RIDGE ROAD, TURN RIGHT INTO YORK STREET, PROCEED INTO JUBILEE STREET, TURN RIGHT INTO QUEENS STREET, PROCEED TO JOHANNESBURG HOSPITAL TAXI RANK, DROP OFF AND LOAD.

RETURN ROUTE

FROM JOHANNEBSURG HOSPITAL TAXI RANK, LOAD, TURN LEFT INTO JUBILEE STREET, PROCEED AND TURN LEFT INTO RIDGE ROAD, TURN RIGHT INTO BOUNDARY ROAD, TURN RIGHT INTO WILLIES ROAD, TURN LEFT INTO CLAIM STREET, TURN RIGHT INTO PLEIN STREET, PROCEED INTO JOHANNESBURG PARK CENTRAL TAXI RANK, DROP OFF AND LOAD.

1) AOGPGP0110386 2) M NSELE 5903215521089 4	3) 194 EMNDENI SOUTH, KWA-XUMA, SOWETO, 1868 ALEXANDRA TAXI ASSOCIATION
4) not available New OL	5) 1 x 11 (Seating)
6)	Gazette Number: GPGWR273(JHB)NEW APPL (30 Mar 2017)

- 7.1.) Proposed List of Routes
- 7.1.1.) Minibus taxi-type service
- 7.1.1.1. JOHANNESBURG PARK CENTRAL TAXI RANK/JACK MINCER (Origin), RANDBURG MAIN TAXI RANK @ HOMESTEAD ROAD (Destination) - GPCOJATA0325(1001KS1001L700051457)FROM JOHANNESBURG PARK CENTRAL TAXI RANK, LEFT INTO TWIST STREET PROCEED INTO EMPIRE ROAD, RIGHT INTO JAN SMUTS AVENUE, LEFT INTO RANDBURG TAXI RANK (OFF-LOAD), BACK INTO JAN SMUTS, RIGHT INTO HENDRICK VERWOERD DRIVE, LEFT INTO HOMESTEAD TAXI RANK (OFF-LOAD), BACK INTO HENDRICK VERWOERD INTO MAIN ROAD, TURN LEFT INTO WILLIAM NICOL, INTO SLOWNS SHOPPING CENTRE, BACK INTO WILLIAM NICOL, RIGHT INTO PETER PLACE, INTO HOMESTEAD TAXI RANK. RETURN WITH THE SAME ROUTE AS ABOVE
- 7.1.1.2. JOHANNESBURG PARK CENTRAL TAXI RANK/JACK MINCER (Origin), SANDTON MAIN TAXI RANK @ 5TH STREET (Destination) - GPCOJATA0329(1001KS1001KU00051458)FROM JOHANNESBURG PARK CENTRAL TAXI RANK, LEFT INTO TWIST STREET, RIGHT CLARENDON PLACE, PROCEED TO LOUIS BOTHA, LEFT HOUGHTON DRIVE, PROCEED TO JOE SLOVO DRIVE TURN INTO RIGHT 2ND STREET, LEFT INTO WEST STREET, PROCEED INTO CENTRAL STREET, RIGHT INTO KRUGER STREET, LEFT INTO ATHOL OAKLANDS, VIA BERNAM, LEFT INTO CORLETT DRIVE, RIGHT INTO RUDD, VIA ILLOVO, INTO RIVONIA ROAD, LEFT INTO WITKOPPEN, INTO CAMBRIDGE ROAD IN PETERVALE. BACK TO SANDTON MAIN TAXI RANK AT 5TH STREET AND BACK IN THE SAME ROUTE IN REVERSE.
- 7.1.1.3. JOHANNESBURG PARK CENTRAL TAXI RANK/JACK MINCER (Origin), WATERFRONT/AVENTURA GOLF MAIN TAXI RANK (Destination) - GPCOJATA0318(1001KS1001L100051460)FROM JOHANNESBURG PARK CENTRAL TAXI RANK, LEFT INTO TWIST, PROCEED TO CLAREDON PLACE, PROCEED TO EMPIRE ROAD, RIGHT INTO JAN SMUTS, LEFT INTO REPUBLIC ROAD, LEFT INTO WATER FRONT SHOPPING CENTRE (AVENTURA GOLF MAIN TAXI RANK).

RETURN: THE SAME ROUTE IN REVERSE UP TO EMPIRE ROAD, RIGHT INTO CLAREDON PLACE, RIGHT INTO CLAIM STREET, RIGHT INTO PLEIN STREETINTO JACK MINCER TAXI RANK

7.1.1.4. JOHANNESBURG PARK CENTRAL TAXI RANK/JACK MINCER (Origin), BRYANSTON TEMPORARY ALLOCATED TAXI RANK (Destination) - GPCOJATA0317(1001KS1001L000051461)FROM JOHANNESBURG PARK CENTRAL TAXI RANK, TURN LEFT INTO TWIST STREET, INTO EMPIRE ROAD, RIGHT INTO JAN SMUTS AVENUE, RIGHT INTO WILLIAM NICOL HIGHWAY, INTO BRYANSTON SHOPPING CENTRE TEMPORARY ALLOCATED TAXI RANK AT CORNER HOBART ROAD AND WILLIAM NICOL HIGHWAY.

RETURN: INTO WILLIAM NICOL, VIA SILOWNS BACK INT WILLIAM NICOL, INTO JAN SMUTS, LEFT INTO EMPIRE, RIGHT INTO CLAIM STREET, AND RIGHT INTO PLEIN STREET INTO PARK CENTRAL.

7.1.1.5. JOHANNESBURG PARK CENTRAL TAXI RANK/JACK MINCER (Origin), FOURWAYS SHOPPING CENTRE MAIN TAXI RANK (Destination) - GPCOJATA0338(1001KS1001LE00051466)FROM JOHANNESBURG PARK CENTRAL TAXI RANK/ JACK MINCER, TURN LEFT INTO TWIST STREET, TURN RIGHT INTO CLAREDON PLACE, PROCEED TO LOUIS BOTHA AVENUE, TURN LEFT INTO HOUGHTON DRIVE, PROCEED TO JOE SLOVO DRIVE, INTO N1 NORTH, PROCEED TO BEN SCHOEMAN INTO ROODEPOORT HIGHWAY, TURN LEFT R511 WILLIAM NICOL DRIVE, TURN SLOWNS SHOPPING CENTER, BACK INTO WILLIAM NICOL, LEFT INTO KING FISCHER STREET, INTO DOUGLASDALE SHOPPING CENTRE, BACK INTO WILLIAM NICOL, TURN RIGHT INTO MONTE CASINO BULARVARD, INTO TAXI RANK AT MONTE CASINO (OFF-LOADING & PICK UP PASSENGERS), TURN LEFT INTO WITTENKOPEN ROAD, RIGHT INTO PINELOPE STREET, INTO FOURWAYS CROSSING SHOPPING CENTRE, LEFT INTO WILLIAM NICOL, INTO GRAIGAVON STREET, INTO FOURWAY SHOPPING CENTRE (OFF-LOADING PASSENGERS), PROCEED TO ROOS STREET, TURN RIGHT INTO URANIUM STREET, RIGHT INTO LONEHILL BULAVARD INTO LONHILLE SHOPPING CENTRE, INTO TAXI LOADING BAY,

RETURN JOURNEY:

TURN RIGHT INTO LONEHILLE BOULEVARD, TURN LEFT INTO MAIN ROAD LEFT INTO ZINNIA ROAD INTO CASTLE KAYALAMI. BACK INTO MAIN ROAD. TURN RIGHT INTO WITKOPPEN ROAD, RIGHT INTO WILLIAM NICOL, AND LEFT INTO GRAIGAVON INTO FOURWAYS TAXI RANK. BACK TO JOHANNESBURG USING THE SAME ROUTE.

- 7.1.1.6. JOHANNESBURG PARK CENTRAL TAXI RANK/JACK MINCER (Origin), SANDTON MAIN TAXI RANK @ 5TH STREET (Destination) - GPCOJATA0328(1001KS1001KU00051467)FROM JOHANNESBURG PARK CENTRAL TAXI RANK/ JACK MINCER, TURN LEFT INTO TWIST, TURN RIGHT INTO CLARENDEN PLACE, PROCEED TO LOUIS BOTHA AVENUE, LEFT INTO HOUGHTON DRIVE INTO JOE SLOVO DRIVE, TURN RIGHT INTO NEWTON ROAD, TURN LEFT WEST STREET, PROCEED STRAIGHT INTO CENTRAL STREET. TURN RIGHT INTO PRETORIA STREET VIA OAKLANDS, LEFT INTO KRUGER STREET, TURN LEFT INTO ATHOL OAKLANDS ROADS VIA BERNAM, TURN LEFT INTO CENTRAL AVENUE, TURN RIGHT INTO RIVONIA ROAD. LEFT INTO SANDTON TAXI RANK, BACK INTO RIVONIA ROAD, TURN LEFT INTO GRAYSTON DRIVE, TURN RIGHT INTO 11TH STREET IN BENMORE. VIA PARKMORE BUS AND TAXI TERMINAL, PROCEED TO PARKMORE GARDERNS, TURN RIGHT INTO OLYMPIA AVENUE, PROCEED INTO COLERAINE DRIVE TURN LEFT INTO BALLYCLARE DRIVE, RIGHT INTO RIVER CLUB SHOPPING CETRE, LFET INTO COLERAINE DRIVE, TURN LEFT INTO SUMMIT DRIVE INTO RIVERSIDE SHOPING CENTRE, BACK INTO BRYNSTON DRIVE, BACK INTO SUMMIT DRIVE VIA MORNING SHOPPING CENTRE, PROCEED TO MORNING SIDE MANOR, BACK INTO RIVONIA ROAD, RIGHT INTO RIVONIA BOULERVARD, LEFT INTO 12TH STREET, PETER VALE BACK INTO RIVONIA ROAD, LEFT INTO WITKOPEN, R564, LEFT INTO CAMBRIDGE BUSINESS PARK, INTO CAMBRIDGE ROAD INTO PETER VALE, TURN RIGHT INTO PAULSHOF PROCEED TO UMHLANGA AVENUE, LEFT INTO WITKOPEN ROAD(R564), LEFT INTO RIVONIA ROAD, PROCEED TO LEEUKOP GOLF COURSE.RETURN TO LEEUKOP ROAD INTO THE SHOPPING CENTER, INTO RIVONIA ROAD, LEFT INTO WITKOPEN, LEFT INTO NANYUKI ROAD INT SUNNINGHILL BUSINNES PARK, BACK INTO NANYUKI ROAD INTO BOLLING AVENUE, INTO GALOR MANOR, RIGHT INTO GALOR MANOR SHOPPING CENTER, BACK INTO BOLLING ROAD, STRAIGHT INTO KRAMER VILLE CBD AREA, PROCEED TO CATHRINE STREET, INTO 5TH STREET TAXI RANK IN SANDTON.
- 7.1.1.7. RANDBURG MALL TAXI RANK @ JAN SMUTS & HENDRICK VERWOERD DRIVE (Origin), JOHANNESBURG PARK CENTRAL TAXI RANK/JACK MINCER (Destination) - GPCOJATA0340(1001L81001KS00051471)FROM RANDBURG MALL TAXI RANK AT JAN SMUTS AND HENDRICK VERWOERD AVENUES, TURN RIGHT INTO JAN SMUTS AVENUE, LEFT INTO WELLS AVENUE, PROCEED INTO MAIN AVENUE, RIGHT INTO 4TH AVENUE, PROCEED INTO 7TH AVENUE, LEFT INTO NEW TOWN AVENUE, VIA KILLARNEY, RIGHT INTO JOE SLOVO DRIVE, PROCEED INTO HOUGHTON DRIVE, RIGHT INTO LOUIS BOTHA AVENUE, TURN LEFT INTO CLAIM STREET, TURN RIGHT INTO PLEIN STREET INTO JACK MINCER/PARK CENTRAL TAXI RANK.

RETURN JOURNEY: LEFT INTO TWIST STREET, RIGHT INTO CLAREDON PLACE, THEN FOLLOW THE ROUTE AS ABOVE.

7.1.1.8. JOHANNESBURG JACK MINCER TAXI RANK (Origin), QUEENS (Parktown Estate) (Destination) -

GPCOJATA0341(1001YI135KIH00058476)FROM JOHANNESBURG PARK CENTRAL / JACK MINCER TAXI RANK, LOAD, TURN RIGHT INTO TWIST STREET, TURN LEFT INTO CLARENDON PLACE, TURN LEFT INTO BOUNDARY ROAD, TURN LEFT INTO RIDGE ROAD, TURN RIGHT INTO YORK STREET, PROCEED INTO JUBILEE STREET, TURN RIGHT INTO QUEENS STREET, PROCEED TO JOHANNESBURG HOSPITAL TAXI RANK, DROP OFF AND LOAD.

RETURN ROUTE

FROM JOHANNEBSURG HOSPITAL TAXI RANK, LOAD, TURN LEFT INTO JUBILEE STREET, PROCEED AND TURN LEFT INTO RIDGE ROAD, TURN RIGHT INTO BOUNDARY ROAD, TURN RIGHT INTO WILLIES ROAD, TURN LEFT INTO CLAIM STREET, TURN RIGHT INTO PLEIN STREET, PROCEED INTO JOHANNESBURG PARK CENTRAL TAXI RANK, DROP OFF AND LOAD.

1) AOGPGP0110392 2) BM Mntungwa 5005185525080 2	3) ROOM 14 BLOCK B NANCEFIELD, PIMVILLE, SOWETO, JOHANNESBURG, 1809 ALEXANDRA TAXI ASSOCIATION
4) not available New OL	5) 1 x 14 (Seating)
6)	Gazette Number: GPGWR273(JHB)NEW APPL (30 Mar 2017)

7.1.) Proposed List of Routes

7.1.1.) Minibus taxi-type service

- 7.1.1.1. JOHANNESBURG PARK CENTRAL TAXI RANK/JACK MINCER (Origin), RANDBURG MAIN TAXI RANK @ HOMESTEAD ROAD (Destination) - GPCOJATA0325(1001KS1001L700051457)FROM JOHANNESBURG PARK CENTRAL TAXI RANK, LEFT INTO TWIST STREET PROCEED INTO EMPIRE ROAD, RIGHT INTO JAN SMUTS AVENUE, LEFT INTO RANDBURG TAXI RANK (OFF-LOAD), BACK INTO JAN SMUTS, RIGHT INTO HENDRICK VERWOERD DRIVE, LEFT INTO HOMESTEAD TAXI RANK (OFF-LOAD), BACK INTO HENDRICK VERWOERD INTO MAIN ROAD, TURN LEFT INTO WILLIAM NICOL, INTO SLOWNS SHOPPING CENTRE, BACK INTO WILLIAM NICOL, RIGHT INTO PETER PLACE, INTO HOMESTEAD TAXI RANK. RETURN WITH THE SAME ROUTE AS ABOVE
- 7.1.1.2. JOHANNESBURG PARK CENTRAL TAXI RANK/JACK MINCER (Origin), SANDTON MAIN TAXI RANK @ 5TH STREET (Destination) - GPCOJATA0329(1001KS1001KU00051458)FROM JOHANNESBURG PARK CENTRAL TAXI RANK, LEFT INTO TWIST STREET, RIGHT CLARENDON PLACE, PROCEED TO LOUIS BOTHA, LEFT HOUGHTON DRIVE, PROCEED TO JOE SLOVO DRIVE TURN INTO RIGHT 2ND STREET, LEFT INTO WEST STREET, PROCEED INTO CENTRAL STREET, RIGHT INTO KRUGER STREET, LEFT INTO ATHOL OAKLANDS, VIA BERNAM, LEFT INTO CORLETT DRIVE, RIGHT INTO RUDD, VIA ILLOVO, INTO RIVONIA ROAD, LEFT INTO WITKOPPEN, INTO CAMBRIDGE ROAD IN PETERVALE. BACK TO SANDTON MAIN TAXI RANK AT 5TH STREET AND BACK IN THE SAME ROUTE IN REVERSE.
- 7.1.1.3. JOHANNESBURG PARK CENTRAL TAXI RANK/JACK MINCER (Origin), CENTURION TAXI RANK (Destination) -GPCOJATA0310(1001KS1001KT10051459)FROM JOHANNESBURG PARK CENTRAL TAXI RANK, LEFT INTO TWIST STREET, TURN RIGHT CLARENDON PLACE, PROCEED INTO LOUIS BOTHA AVENUE, LEFT INTO HOUGHTON DRIVE, PROCEED TO JOE SLOVO DRIVE PROCEED INTO N1 NORTH, RIGHT INTO OLIFANTSFONTEIN OFF RAMP, LEFT INTO OLD PRETORIA ROAD, RIGHT BRAKFONTEIN ROAD, PROCEED INTO HIGHVELD CBD AREA, BACK INTO OLD PRETORIA ROAD, BACK INTO OLD JOHANNESSBURG ROAD, RIGHT INTO ROOIHUIS KRAAL AVE INTO THE SHOPPING COMPLEX, BACK INTO OLD JOHANNESBURG ROAD R101, RIGHT INTO SAREL BAAND STREET, M25,PROCEED VICKI DRIVE (CICULAR), SAREL STREET (M25),RIGHT INTO OLD JOHANESSBURG ROAD, (R101), RIGHT INTO LENCHEN AVENUE, NORTH, SUID STREET, TO CENTURION EXISTING TAXI RANK AND RETURN VIA THE SAME ROUTE.
- 7.1.1.4. JOHANNESBURG PARK CENTRAL TAXI RANK/JACK MINCER (Origin), WATERFRONT/AVENTURA GOLF MAIN TAXI RANK (Destination) - GPCOJATA0318(1001KS1001L100051460)FROM JOHANNESBURG PARK CENTRAL TAXI RANK, LEFT INTO TWIST, PROCEED TO CLAREDON PLACE, PROCEED TO EMPIRE ROAD, RIGHT INTO JAN SMUTS, LEFT INTO REPUBLIC ROAD, LEFT INTO WATER FRONT SHOPPING CENTRE (AVENTURA GOLF MAIN TAXI RANK).

RETURN: THE SAME ROUTE IN REVERSE UP TO EMPIRE ROAD, RIGHT INTO CLAREDON PLACE, RIGHT INTO CLAIM STREET, RIGHT INTO PLEIN STREETINTO JACK MINCER TAXI RANK

7.1.1.5. JOHANNESBURG PARK CENTRAL TAXI RANK/JACK MINCER (Origin), BRYANSTON TEMPORARY ALLOCATED TAXI RANK (Destination) - GPCOJATA0317(1001KS1001L000051461)FROM JOHANNESBURG PARK CENTRAL TAXI

RANK, TURN LEFT INTO TWIST STREET, INTO EMPIRE ROAD, RIGHT INTO JAN SMUTS AVENUE, RIGHT INTO WILLIAM NICOL HIGHWAY, INTO BRYANSTON SHOPPING CENTRE TEMPORARY ALLOCATED TAXI RANK AT CORNER HOBART ROAD AND WILLIAM NICOL HIGHWAY.

RETURN: INTO WILLIAM NICOL, VIA SILOWNS BACK INT WILLIAM NICOL, INTO JAN SMUTS, LEFT INTO EMPIRE, RIGHT INTO CLAIM STREET, AND RIGHT INTO PLEIN STREET INTO PARK CENTRAL.

- 7.1.1.6. JOHANNESBURG PARK CENTRAL TAXI RANK/JACK MINCER (Origin), MIDRAND MAIN TAXI RANK @ HALFWAY HOUSE (Destination) - GPCOJATA0339(1001KS1001KN00051463)FROM JOHANNESBURG PARK CENTRAL TAXI RANK/ JACK MINCER IN NOORD STREET INTO TWIST STREET, INTO CLARENDON PLACE, INTO LOUIS BOTHA AVENUE, INTO HOUGHTON DRIVE, INTO N1 NORTH. RIGHT MALBORO DRIVE, LEFT INTO MAIN PRETORIA ROAD VIA KELVIN, RIGHT INTO GIBSON DRIVE, INTO BUCCLEUCH SHOPPING CENTRE, BACK INTO MAIN PRETORIA ROAD, RIGHT INTO WOODMEAD DRIVE, RIGHT INTO WOODMEAD SHOPPING CENTRE (OFF-LOAD & PICK-UP PASSENGERS), BACK INTO WOODMEAD DRIVE, TURN RIGHT INTO R564, WOODMEAD NORTH, TURN LEFT INTO MAIN PRETORIA ROAD, TURN LEFT INTO ALLANDALE DRIVE, TURN RIGHT INTO BEKKER STREET, INTO WATERFALL PARK (OFF-LOAD & PICK-UP PASSENGERS), PROCEED INTO VORNA VALLEY SHOPPING CENTRE, BACK INTO LEVER ROAD, PROCEED TO HALFWAY SHOPPING CENTRE, BACK TO LEVER ROAD, INTO MIDWAY SHOPPING CENTRE, PROCEED TO SUPER SPAR SHOPPING CENTRE, PROCEED TO CARLSWALD SURBURB, BACK INTO LEVER ROAD, PROCEED TO MIDWAY SHOPPING CENTRE, PROCEED INTO VODA WORLD, THEN PROCEED TO NOORDWYK SHOPPING CENTRE, BACK INTO LEVER ROAD, INTO LE ROUX AVE, VIA CENETARY CENTRE, INTO GRAND CENTRAL (OFF-LOAD & PICK UP PASSENGERS), BACK INTO RICHARDS AVENUE, VIA GALLAGER ESTATE, TURN INTO MAIN PRETORIA ROAD, INTO HALFWAY HOUSE TAXI RANK, TURN RIGHT INTO MAIN PRETORIA ROAD VIA CROWTHRONE, BACK INTO MAIN PRETORIA ROAD, INTO COOPERATE PARK INDUSTRY, BACK TO PRETORIA ROAD INTO COOPERATES PARK NORTH, TURN RIGHT INTO SAMRAND PARK. TURN LEFT INTO OLIEVENHOUTBOSCH VIA KOSMOSDAL INDUSTRY (PICK UP & OFF-LOAD), INTO SAMRAND INDUSTRIAL AREA, BACK WITH THE SAME ROUTE TO JOHANNESBURG IN REVERSE.
- 7.1.1.7. JOHANNESBURG PARK CENTRAL TAXI RANK/JACK MINCER (Origin), NORWOOD BUS AND TAXI TERMINAL AT ATHOL AND HAMLIN STREET (Destination) - GPCOJATA0321(1001KS1001L300051464)FROM JOHANNESBURG PARK CENTRAL TAXI RANK/ JACK MINCER TAXI RANK, LEFT INTO TWIST STREET, INTO CLAREDON PLACE, LOUIS BOTHA, TURN LEFT INTO OSBORN DRIVE, TURN RIGHT INTO GRANT AVENUE, PROCEED INTO 6TH AVENUE, TURN RIGHT INTO NORWOOD SHOPPING CENTRE, BACK INTO 6TH AVENUE, TURN RIGHT INTO HAMLIN EXTENSION, TURN INTO BUS AND TAXI TERMINAL AT ATHOL ROAD, BACK INTO HAMLIN STREET, TURN RIGHT INTO SCOTTS STREET (OFF-LOAD & PICK UP PASSENGERS), BACK INTO HAMLIN STREET, INTO BUS & TAXI TERMINAL AND RETURN VIA THE SAME ROUTE IN REVERSE.
- 7.1.1.8. JOHANNESBURG PARK CENTRAL TAXI RANK/JACK MINCER (Origin), FOURWAYS SHOPPING CENTRE MAIN TAXI RANK (Destination) - GPCOJATA0338(1001KS1001LE00051466)FROM JOHANNESBURG PARK CENTRAL TAXI RANK/ JACK MINCER, TURN LEFT INTO TWIST STREET, TURN RIGHT INTO CLAREDON PLACE, PROCEED TO LOUIS BOTHA AVENUE, TURN LEFT INTO HOUGHTON DRIVE, PROCEED TO JOE SLOVO DRIVE, INTO N1 NORTH , PROCEED TO BEN SCHOEMAN INTO ROODEPOORT HIGHWAY, TURN LEFT R511 WILLIAM NICOL DRIVE, TURN SLOWNS SHOPPING CENTRE, BACK INTO WILLIAM NICOL, LEFT INTO KING FISCHER STREET, INTO DOUGLASDALE SHOPPING CENTRE, BACK INTO WILLIAM NICOL, TURN RIGHT INTO MONTE CASINO BULARVARD, INTO TAXI RANK AT MONTE CASINO (OFF-LOADING & PICK UP PASSENGERS), TURN LEFT INTO WITTENKOPEN ROAD, RIGHT INTO PINELOPE STREET, INTO FOURWAYS CROSSING SHOPPING CENTRE, LEFT INTO WILLIAM NICOL, INTO GRAIGAVON STREET, INTO FOURWAY SHOPPING CENTRE (OFF-LOADING PASSENGERS), PROCEED TO ROOS STREET, TURN RIGHT INTO URANIUM STREET, RIGHT INTO LONEHILL BULAVARD INTO LONHILLE SHOPPING CENTRE, INTO TAXI LOADING BAY,

RETURN JOURNEY:

TURN RIGHT INTO LONEHILLE BOULEVARD, TURN LEFT INTO MAIN ROAD LEFT INTO ZINNIA ROAD INTO CASTLE KAYALAMI. BACK INTO MAIN ROAD. TURN RIGHT INTO WITKOPPEN ROAD, RIGHT INTO WILLIAM NICOL, AND LEFT INTO GRAIGAVON INTO FOURWAYS TAXI RANK. BACK TO JOHANNESBURG USING THE SAME ROUTE.

7.1.1.9. JOHANNESBURG PARK CENTRAL TAXI RANK/JACK MINCER (Origin), SANDTON MAIN TAXI RANK @ 5TH STREET (Destination) - GPCOJATA0328(1001KS1001KU00051467)FROM JOHANNESBURG PARK CENTRAL TAXI RANK/ JACK MINCER, TURN LEFT INTO TWIST, TURN RIGHT INTO CLARENDEN PLACE, PROCEED TO LOUIS BOTHA AVENUE, LEFT INTO HOUGHTON DRIVE INTO JOE SLOVO DRIVE, TURN RIGHT INTO NEWTON ROAD, TURN LEFT WEST STREET, PROCEED STRAIGHT INTO CENTRAL STREET. TURN RIGHT INTO PRETORIA STREET VIA OAKLANDS, LEFT INTO KRUGER STREET, TURN LEFT INTO ATHOL OAKLANDS ROADS VIA

BERNAM, TURN LEFT INTO CENTRAL AVENUE, TURN RIGHT INTO RIVONIA ROAD. LEFT INTO SANDTON TAXI RANK, BACK INTO RIVONIA ROAD, TURN LEFT INTO GRAYSTON DRIVE, TURN RIGHT INTO 11TH STREET IN BENMORE. VIA PARKMORE BUS AND TAXI TERMINAL, PROCEED TO PARKMORE GARDERNS, TURN RIGHT INTO OLYMPIA AVENUE, PROCEED INTO COLERAINE DRIVE TURN LEFT INTO BALLYCLARE DRIVE, RIGHT INTO RIVER CLUB SHOPPING CETRE, LFET INTO COLERAINE DRIVE, TURN LEFT INTO SUMMIT DRIVE INTO RIVERSIDE SHOPING CENTRE, BACK INTO BRYNSTON DRIVE, BACK INTO SUMMIT DRIVE VIA MORNING SHOPPING CENTRE, PROCEED TO MORNING SIDE MANOR, BACK INTO RIVONIA ROAD, RIGHT INTO RIVONIA BOULERVARD, LEFT INTO 12TH STREET, PETER VALE BACK INTO RIVONIA ROAD, LEFT INTO WITKOPEN, R564, LEFT INTO CAMBRIDGE BUSINESS PARK, INTO CAMBRIDGE ROAD INTO PETER VALE, TURN RIGHT INTO PAULSHOF PROCEED TO UMHLANGA AVENUE, LEFT INTO WITKOPEN ROAD(R564), LEFT INTO RIVONIA ROAD, RIVONIA ROAD, LEFT INTO WITKOPEN, LEFT INTO NANYUKI ROAD INTO THE SHOPPING CENTER, INTO RIVONIA ROAD, LEFT INTO WITKOPEN, LEFT INTO NANYUKI ROAD INTO THE SHOPPING CENTER, NTO RIVONIA ROAD, LEFT INTO WITKOPEN, LEFT INTO NANYUKI ROAD INTO THE SHOPPING CENTER, NTO RIVONIA ROAD, LEFT INTO BOLLING AVENUE, INTO GALOR MANOR, RIGHT INTO GALOR MANOR SHOPPING CENTER, BACK INTO BOLLING ROAD, STRAIGHT INTO KRAMER VILLE CBD AREA, PROCEED TO CATHRINE STREET, INTO 5TH STREET TAXI RANK IN SANDTON.

7.1.1.1 RANDBURG MALL TAXI RANK @ JAN SMUTS & HENDRICK VERWOERD DRIVE (Origin), JOHANNESBURG PARK CENTRAL TAXI RANK/JACK MINCER (Destination) - GPCOJATA0340(1001L81001KS00051471)FROM RANDBURG MALL TAXI RANK AT JAN SMUTS AND HENDRICK VERWOERD AVENUES, TURN RIGHT INTO JAN SMUTS AVENUE, LEFT INTO WELLS AVENUE, PROCEED INTO MAIN AVENUE, RIGHT INTO 4TH AVENUE, PROCEED INTO 7TH AVENUE, LEFT INTO NEW TOWN AVENUE, VIA KILLARNEY, RIGHT INTO JOE SLOVO DRIVE, PROCEED INTO HOUGHTON DRIVE, RIGHT INTO LOUIS BOTHA AVENUE, TURN LEFT INTO CLAIM STREET, TURN RIGHT INTO PLEIN STREET INTO JACK MINCER/PARK CENTRAL TAXI RANK.

RETURN JOURNEY: LEFT INTO TWIST STREET, RIGHT INTO CLAREDON PLACE, THEN FOLLOW THE ROUTE AS ABOVE.

7.1.1.1 JOHANNESBURG JACK MINCER TAXI RANK (Origin), QUEENS (Parktown Estate) (Destination) -GPCOJATA0341(1001YI135KIH00058476)FROM JOHANNESBURG PARK CENTRAL / JACK MINCER TAXI RANK, LOAD, TURN RIGHT INTO TWIST STREET, TURN LEFT INTO CLARENDON PLACE, TURN LEFT INTO BOUNDARY ROAD, TURN LEFT INTO RIDGE ROAD, TURN RIGHT INTO YORK STREET, PROCEED INTO JUBILEE STREET, TURN RIGHT INTO QUEENS STREET, PROCEED TO JOHANNESBURG HOSPITAL TAXI RANK, DROP OFF AND LOAD.

RETURN ROUTE FROM JOHANNEBSURG HOSPITAL TAXI RANK, LOAD, TURN LEFT INTO JUBILEE STREET, PROCEED AND TURN LEFT INTO RIDGE ROAD, TURN RIGHT INTO BOUNDARY ROAD, TURN RIGHT INTO WILLIES ROAD, TURN LEFT INTO CLAIM STREET, TURN RIGHT INTO PLEIN STREET, PROCEED INTO JOHANNESBURG PARK CENTRAL TAXI RANK, DROP OFF AND LOAD.

1) AOGPGP0110392 5	2) BM Mntungwa 5005185525080	,	CK B NANCEFIELD, PIMVILLE, ANNESBURG, 1809 ALEXANDRA TION
 4) not available 6) 	New OL	5) 1 x 14 (Seating) Gazette Number:) GPGWR273(JHB)NEW APPL (30 Mar 2017)

7.1.) Proposed List of Routes

7.1.1.) Minibus taxi-type service

- 7.1.1.1. JOHANNESBURG PARK CENTRAL TAXI RANK/JACK MINCER (Origin), RANDBURG MAIN TAXI RANK @ HOMESTEAD ROAD (Destination) - GPCOJATA0325(1001KS1001L700051457)FROM JOHANNESBURG PARK CENTRAL TAXI RANK, LEFT INTO TWIST STREET PROCEED INTO EMPIRE ROAD, RIGHT INTO JAN SMUTS AVENUE, LEFT INTO RANDBURG TAXI RANK (OFF-LOAD), BACK INTO JAN SMUTS, RIGHT INTO HENDRICK VERWOERD DRIVE, LEFT INTO HOMESTEAD TAXI RANK (OFF-LOAD), BACK INTO HENDRICK VERWOERD INTO MAIN ROAD, TURN LEFT INTO WILLIAM NICOL, INTO SLOWNS SHOPPING CENTRE, BACK INTO WILLIAM NICOL, RIGHT INTO PETER PLACE, INTO HOMESTEAD TAXI RANK. RETURN WITH THE SAME ROUTE AS ABOVE
- 7.1.1.2. JOHANNESBURG PARK CENTRAL TAXI RANK/JACK MINCER (Origin), SANDTON MAIN TAXI RANK @ 5TH STREET (Destination) - GPCOJATA0329(1001KS1001KU00051458)FROM JOHANNESBURG PARK CENTRAL TAXI RANK, LEFT INTO TWIST STREET, RIGHT CLARENDON PLACE, PROCEED TO LOUIS BOTHA, LEFT HOUGHTON DRIVE, PROCEED TO JOE SLOVO DRIVE TURN INTO RIGHT 2ND STREET, LEFT INTO WEST STREET, PROCEED INTO CENTRAL STREET, RIGHT INTO KRUGER STREET, LEFT INTO ATHOL OAKLANDS, VIA BERNAM, LEFT INTO CORLETT DRIVE, RIGHT INTO RUDD, VIA ILLOVO, INTO RIVONIA ROAD, LEFT INTO WITKOPPEN, INTO

CAMBRIDGE ROAD IN PETERVALE. BACK TO SANDTON MAIN TAXI RANK AT 5TH STREET AND BACK IN THE SAME ROUTE IN REVERSE.

- 7.1.1.3. JOHANNESBURG PARK CENTRAL TAXI RANK/JACK MINCER (Origin), CENTURION TAXI RANK (Destination) -GPCOJATA0310(1001KS1001KT10051459)FROM JOHANNESBURG PARK CENTRAL TAXI RANK, LEFT INTO TWIST STREET,TURN RIGHT CLARENDON PLACE, PROCEED INTO LOUIS BOTHA AVENUE, LEFT INTO HOUGHTON DRIVE, PROCEED TO JOE SLOVO DRIVE PROCEED INTO N1 NORTH, RIGHT INTO OLIFANTSFONTEIN OFF RAMP, LEFT INTO OLD PRETORIA ROAD, RIGHT BRAKFONTEIN ROAD, PROCEED INTO HIGHVELD CBD AREA, BACK INTO OLD PRETORIA ROAD, BACK INTO OLD JOHANESSBURG ROAD,RIGHT INTO ROOIHUIS KRAAL AVE INTO THE SHOPPING COMPLEX, BACK INTO OLD JOHANESSBURG ROAD R101, RIGHT INTO SAREL BAAND STREET, M25,PROCEED VICKI DRIVE (CICULAR), SAREL STREET (M25),RIGHT INTO OLD JOHANESSBURG ROAD, (R101), RIGHT INTO LENCHEN AVENUE, NORTH, SUID STREET, TO CENTURION EXISTING TAXI RANK AND RETURN VIA THE SAME ROUTE.
- 7.1.1.4. JOHANNESBURG PARK CENTRAL TAXI RANK/JACK MINCER (Origin), WATERFRONT/AVENTURA GOLF MAIN TAXI RANK (Destination) - GPCOJATA0318(1001KS1001L100051460)FROM JOHANNESBURG PARK CENTRAL TAXI RANK, LEFT INTO TWIST, PROCEED TO CLAREDON PLACE, PROCEED TO EMPIRE ROAD, RIGHT INTO JAN SMUTS, LEFT INTO REPUBLIC ROAD, LEFT INTO WATER FRONT SHOPPING CENTRE (AVENTURA GOLF MAIN TAXI RANK).

RETURN: THE SAME ROUTE IN REVERSE UP TO EMPIRE ROAD, RIGHT INTO CLAREDON PLACE, RIGHT INTO CLAIM STREET, RIGHT INTO PLEIN STREETINTO JACK MINCER TAXI RANK

7.1.1.5. JOHANNESBURG PARK CENTRAL TAXI RANK/JACK MINCER (Origin), BRYANSTON TEMPORARY ALLOCATED TAXI RANK (Destination) - GPCOJATA0317(1001KS1001L000051461)FROM JOHANNESBURG PARK CENTRAL TAXI RANK, TURN LEFT INTO TWIST STREET, INTO EMPIRE ROAD, RIGHT INTO JAN SMUTS AVENUE, RIGHT INTO WILLIAM NICOL HIGHWAY, INTO BRYANSTON SHOPPING CENTRE TEMPORARY ALLOCATED TAXI RANK AT CORNER HOBART ROAD AND WILLIAM NICOL HIGHWAY.

RETURN: INTO WILLIAM NICOL, VIA SILOWNS BACK INT WILLIAM NICOL, INTO JAN SMUTS, LEFT INTO EMPIRE, RIGHT INTO CLAIM STREET, AND RIGHT INTO PLEIN STREET INTO PARK CENTRAL.

- 7.1.1.6. JOHANNESBURG PARK CENTRAL TAXI RANK/JACK MINCER (Origin), MIDRAND MAIN TAXI RANK @ HALFWAY HOUSE (Destination) - GPCOJATA0339(1001KS1001KN00051463)FROM JOHANNESBURG PARK CENTRAL TAXI RANK/ JACK MINCER IN NOORD STREET INTO TWIST STREET, INTO CLARENDON PLACE, INTO LOUIS BOTHA AVENUE, INTO HOUGHTON DRIVE, INTO N1 NORTH. RIGHT MALBORO DRIVE, LEFT INTO MAIN PRETORIA ROAD VIA KELVIN, RIGHT INTO GIBSON DRIVE, INTO BUCCLEUCH SHOPPING CENTRE, BACK INTO MAIN PRETORIA ROAD, RIGHT INTO WOODMEAD DRIVE, RIGHT INTO WOODMEAD SHOPPING CENTRE (OFF-LOAD & PICK-UP PASSENGERS), BACK INTO WOODMEAD DRIVE, TURN RIGHT INTO R564, WOODMEAD NORTH, TURN LEFT INTO MAIN PRETORIA ROAD, TURN LEFT INTO ALLANDALE DRIVE, TURN RIGHT INTO BEKKER STREET, INTO WATERFALL PARK (OFF-LOAD & PICK-UP PASSENGERS), PROCEED INTO VORNA VALLEY SHOPPING CENTRE, BACK INTO LEVER ROAD, PROCEED TO HALFWAY SHOPPING CENTRE, BACK TO LEVER ROAD, INTO MIDWAY SHOPPING CENTRE, PROCEED TO SUPER SPAR SHOPPING CENTRE, PROCEED TO CARLSWALD SURBURB, BACK INTO LEVER ROAD, PROCEED TO MIDWAY SHOPPING CENTRE, PROCEED INTO VODA WORLD, THEN PROCEED TO NOORDWYK SHOPPING CENTRE, BACK INTO LEVER ROAD, INTO LE ROUX AVE, VIA CENETARY CENTRE, INTO GRAND CENTRAL (OFF-LOAD & PICK UP PASSENGERS), BACK INTO RICHARDS AVENUE, VIA GALLAGER ESTATE, TURN INTO MAIN PRETORIA ROAD, INTO HALFWAY HOUSE TAXI RANK, TURN RIGHT INTO MAIN PRETORIA ROAD VIA CROWTHRONE, BACK INTO MAIN PRETORIA ROAD, INTO COOPERATE PARK INDUSTRY, BACK TO PRETORIA ROAD INTO COOPERATES PARK NORTH, TURN RIGHT INTO SAMRAND PARK. TURN LEFT INTO OLIEVENHOUTBOSCH VIA KOSMOSDAL INDUSTRY (PICK UP & OFF-LOAD), INTO SAMRAND INDUSTRIAL AREA, BACK WITH THE SAME ROUTE TO JOHANNESBURG IN REVERSE.
- 7.1.1.7. JOHANNESBURG PARK CENTRAL TAXI RANK/JACK MINCER (Origin), NORWOOD BUS AND TAXI TERMINAL AT ATHOL AND HAMLIN STREET (Destination) - GPCOJATA0321(1001KS1001L300051464)FROM JOHANNESBURG PARK CENTRAL TAXI RANK/ JACK MINCER TAXI RANK, LEFT INTO TWIST STREET, INTO CLAREDON PLACE, LOUIS BOTHA, TURN LEFT INTO OSBORN DRIVE, TURN RIGHT INTO GRANT AVENUE, PROCEED INTO 6TH AVENUE, TURN RIGHT INTO NORWOOD SHOPPING CENTRE, BACK INTO 6TH AVENUE, TURN RIGHT INTO HAMLIN EXTENSION, TURN INTO BUS AND TAXI TERMINAL AT ATHOL ROAD, BACK INTO HAMLIN STREET, TURN RIGHT INTO SCOTTS STREET (OFF-LOAD & PICK UP PASSENGERS), BACK INTO HAMLIN STREET, INTO BUS & TAXI TERMINAL AND RETURN VIA THE SAME ROUTE IN REVERSE.

7.1.1.8. JOHANNESBURG PARK CENTRAL TAXI RANK/JACK MINCER (Origin), FOURWAYS SHOPPING CENTRE MAIN TAXI RANK (Destination) - GPCOJATA0338(1001KS1001LE00051466)FROM JOHANNESBURG PARK CENTRAL TAXI RANK/ JACK MINCER, TURN LEFT INTO TWIST STREET, TURN RIGHT INTO CLAREDON PLACE, PROCEED TO LOUIS BOTHA AVENUE, TURN LEFT INTO HOUGHTON DRIVE, PROCEED TO JOE SLOVO DRIVE, INTO N1 NORTH, PROCEED TO BEN SCHOEMAN INTO ROODEPOORT HIGHWAY, TURN LEFT R511 WILLIAM NICOL DRIVE, TURN SLOWNS SHOPPING CENTER, BACK INTO WILLIAM NICOL, LEFT INTO KING FISCHER STREET, INTO DOUGLASDALE SHOPPING CENTRE, BACK INTO WILLIAM NICOL, TURN RIGHT INTO MONTE CASINO BULARVARD, INTO TAXI RANK AT MONTE CASINO (OFF-LOADING & PICK UP PASSENGERS), TURN LEFT INTO WITTENKOPEN ROAD, RIGHT INTO PINELOPE STREET, INTO FOURWAYS CROSSING SHOPPING CENTRE, LEFT INTO WILLIAM NICOL, INTO GRAIGAVON STREET, INTO FOURWAY SHOPPING CENTRE, BULAVARD INTO LONHILLE SHOPPING CENTRE, INTO TAXI LOADING BAY,

RETURN JOURNEY:

TURN RIGHT INTO LONEHILLE BOULEVARD, TURN LEFT INTO MAIN ROAD LEFT INTO ZINNIA ROAD INTO CASTLE KAYALAMI. BACK INTO MAIN ROAD. TURN RIGHT INTO WITKOPPEN ROAD, RIGHT INTO WILLIAM NICOL, AND LEFT INTO GRAIGAVON INTO FOURWAYS TAXI RANK. BACK TO JOHANNESBURG USING THE SAME ROUTE.

- 7.1.1.9. JOHANNESBURG PARK CENTRAL TAXI RANK/JACK MINCER (Origin), SANDTON MAIN TAXI RANK @ 5TH STREET (Destination) - GPCOJATA0328(1001KS1001KU00051467)FROM JOHANNESBURG PARK CENTRAL TAXI RANK/ JACK MINCER, TURN LEFT INTO TWIST, TURN RIGHT INTO CLARENDEN PLACE, PROCEED TO LOUIS BOTHA AVENUE, LEFT INTO HOUGHTON DRIVE INTO JOE SLOVO DRIVE, TURN RIGHT INTO NEWTON ROAD, TURN LEFT WEST STREET, PROCEED STRAIGHT INTO CENTRAL STREET, TURN RIGHT INTO PRETORIA STREET VIA OAKLANDS, LEFT INTO KRUGER STREET, TURN LEFT INTO ATHOL OAKLANDS ROADS VIA BERNAM, TURN LEFT INTO CENTRAL AVENUE, TURN RIGHT INTO RIVONIA ROAD. LEFT INTO SANDTON TAXI RANK, BACK INTO RIVONIA ROAD, TURN LEFT INTO GRAYSTON DRIVE, TURN RIGHT INTO 11TH STREET IN BENMORE. VIA PARKMORE BUS AND TAXI TERMINAL , PROCEED TO PARKMORE GARDERNS, TURN RIGHT INTO OLYMPIA AVENUE, PROCEED INTO COLERAINE DRIVE TURN LEFT INTO BALLYCLARE DRIVE, RIGHT INTO RIVER CLUB SHOPPING CETRE, LFET INTO COLERAINE DRIVE, TURN LEFT INTO SUMMIT DRIVE INTO RIVERSIDE SHOPING CENTRE, BACK INTO BRYNSTON DRIVE, BACK INTO SUMMIT DRIVE VIA MORNING SHOPPING CENTRE, PROCEED TO MORNING SIDE MANOR, BACK INTO RIVONIA ROAD, RIGHT INTO RIVONIA BOULERVARD, LEFT INTO 12TH STREET, PETER VALE BACK INTO RIVONIA ROAD, LEFT INTO WITKOPEN, R564, LEFT INTO CAMBRIDGE BUSINESS PARK, INTO CAMBRIDGE ROAD INTO PETER VALE, TURN RIGHT INTO PAULSHOF PROCEED TO UMHLANGA AVENUE, LEFT INTO WITKOPEN ROAD(R564), LEFT INTO RIVONIA ROAD, PROCEED TO LEEUKOP GOLF COURSE RETURN TO LEEUKOP ROAD INTO THE SHOPPING CENTER, INTO RIVONIA ROAD, LEFT INTO WITKOPEN, LEFT INTO NANYUKI ROAD INT SUNNINGHILL BUSINNES PARK, BACK INTO NANYUKI ROAD INTO BOLLING AVENUE, INTO GALOR MANOR, RIGHT INTO GALOR MANOR SHOPPING CENTER, BACK INTO BOLLING ROAD, STRAIGHT INTO KRAMER VILLE CBD AREA, PROCEED TO CATHRINE STREET, INTO 5TH STREET TAXI RANK IN SANDTON.
- 7.1.1.1 RANDBURG MALL TAXI RANK @ JAN SMUTS & HENDRICK VERWOERD DRIVE (Origin), JOHANNESBURG PARK CENTRAL TAXI RANK/JACK MINCER (Destination) - GPCOJATA0340(1001L81001KS00051471)FROM RANDBURG MALL TAXI RANK AT JAN SMUTS AND HENDRICK VERWOERD AVENUES, TURN RIGHT INTO JAN SMUTS AVENUE, LEFT INTO WELLS AVENUE, PROCEED INTO MAIN AVENUE, RIGHT INTO 4TH AVENUE, PROCEED INTO 7TH AVENUE, LEFT INTO NEW TOWN AVENUE, VIA KILLARNEY, RIGHT INTO JOE SLOVO DRIVE, PROCEED INTO HOUGHTON DRIVE, RIGHT INTO LOUIS BOTHA AVENUE, TURN LEFT INTO CLAIM STREET, TURN RIGHT INTO PLEIN STREET INTO JACK MINCER/PARK CENTRAL TAXI RANK.

RETURN JOURNEY: LEFT INTO TWIST STREET, RIGHT INTO CLAREDON PLACE, THEN FOLLOW THE ROUTE AS ABOVE.

7.1.1.1 JOHANNESBURG JACK MINCER TAXI RANK (Origin), QUEENS (Parktown Estate) (Destination) -GPCOJATA0341(1001YI135KIH00058476)FROM JOHANNESBURG PARK CENTRAL / JACK MINCER TAXI RANK, LOAD, TURN RIGHT INTO TWIST STREET, TURN LEFT INTO CLARENDON PLACE, TURN LEFT INTO BOUNDARY ROAD, TURN LEFT INTO RIDGE ROAD, TURN RIGHT INTO YORK STREET, PROCEED INTO JUBILEE STREET, TURN RIGHT INTO QUEENS STREET, PROCEED TO JOHANNESBURG HOSPITAL TAXI RANK, DROP OFF AND LOAD.

RETURN ROUTE

FROM JOHANNEBSURG HOSPITAL TAXI RANK, LOAD, TURN LEFT INTO JUBILEE STREET, PROCEED AND TURN LEFT INTO RIDGE ROAD, TURN RIGHT INTO BOUNDARY ROAD, TURN RIGHT INTO WILLIES ROAD, TURN LEFT INTO CLAIM STREET, TURN RIGHT INTO PLEIN STREET, PROCEED INTO JOHANNESBURG PARK

No. 40960 455

CENTRAL TAXI RANK, DROP OFF AND LOAD.

1) AOGPGP0110392 2) BM Mntungwa 5005185525080	 ROOM 14 BLOCK B NANCEFIELD, PIMVILLE, SOWETO, JOHANNESBURG, 1809 ALEXANDRA
4) not available New OL	TAXI ASSOCIATION 5) 1 x 14 (Seating)
6)	Gazette Number: GPGWR273(JHB)NEW APPL (30 Mar 2017)

7.1.) Proposed List of Routes

7.1.1.) Minibus taxi-type service

- 7.1.1.1. JOHANNESBURG PARK CENTRAL TAXI RANK/JACK MINCER (Origin), RANDBURG MAIN TAXI RANK @ HOMESTEAD ROAD (Destination) - GPCOJATA0325(1001KS1001L700051457)FROM JOHANNESBURG PARK CENTRAL TAXI RANK, LEFT INTO TWIST STREET PROCEED INTO EMPIRE ROAD, RIGHT INTO JAN SMUTS AVENUE, LEFT INTO RANDBURG TAXI RANK (OFF-LOAD), BACK INTO JAN SMUTS, RIGHT INTO HENDRICK VERWOERD DRIVE, LEFT INTO HOMESTEAD TAXI RANK (OFF-LOAD), BACK INTO HENDRICK VERWOERD INTO MAIN ROAD, TURN LEFT INTO WILLIAM NICOL, INTO SLOWNS SHOPPING CENTRE, BACK INTO WILLIAM NICOL, RIGHT INTO PETER PLACE, INTO HOMESTEAD TAXI RANK. RETURN WITH THE SAME ROUTE AS ABOVE
- 7.1.1.2. JOHANNESBURG PARK CENTRAL TAXI RANK/JACK MINCER (Origin), SANDTON MAIN TAXI RANK @ 5TH STREET (Destination) - GPCOJATA0329(1001KS1001KU00051458)FROM JOHANNESBURG PARK CENTRAL TAXI RANK, LEFT INTO TWIST STREET, RIGHT CLARENDON PLACE, PROCEED TO LOUIS BOTHA, LEFT HOUGHTON DRIVE, PROCEED TO JOE SLOVO DRIVE TURN INTO RIGHT 2ND STREET, LEFT INTO WEST STREET, PROCEED INTO CENTRAL STREET, RIGHT INTO KRUGER STREET, LEFT INTO ATHOL OAKLANDS, VIA BERNAM, LEFT INTO CORLETT DRIVE, RIGHT INTO RUDD, VIA ILLOVO, INTO RIVONIA ROAD, LEFT INTO WITKOPPEN, INTO CAMBRIDGE ROAD IN PETERVALE. BACK TO SANDTON MAIN TAXI RANK AT 5TH STREET AND BACK IN THE SAME ROUTE IN REVERSE.
- 7.1.1.3. JOHANNESBURG PARK CENTRAL TAXI RANK/JACK MINCER (Origin), CENTURION TAXI RANK (Destination) -GPCOJATA0310(1001KS1001KT10051459)FROM JOHANNESBURG PARK CENTRAL TAXI RANK, LEFT INTO TWIST STREET, TURN RIGHT CLARENDON PLACE, PROCEED INTO LOUIS BOTHA AVENUE, LEFT INTO HOUGHTON DRIVE, PROCEED TO JOE SLOVO DRIVE PROCEED INTO N1 NORTH, RIGHT INTO OLIFANTSFONTEIN OFF RAMP, LEFT INTO OLD PRETORIA ROAD, RIGHT BRAKFONTEIN ROAD, PROCEED INTO HIGHVELD CBD AREA, BACK INTO OLD PRETORIA ROAD, BACK INTO OLD JOHANESSBURG ROAD,RIGHT INTO ROOIHUIS KRAAL AVE INTO THE SHOPPING COMPLEX, BACK INTO OLD JOHANNESBURG ROAD R101, RIGHT INTO SAREL BAAND STREET, M25,PROCEED VICKI DRIVE (CICULAR), SAREL STREET (M25),RIGHT INTO OLD JOHANESSBURG ROAD, (R101), RIGHT INTO LENCHEN AVENUE, NORTH, SUID STREET, TO CENTURION EXISTING TAXI RANK AND RETURN VIA THE SAME ROUTE.
- 7.1.1.4. JOHANNESBURG PARK CENTRAL TAXI RANK/JACK MINCER (Origin), BRYANSTON TEMPORARY ALLOCATED TAXI RANK (Destination) - GPCOJATA0317(1001KS1001L000051461)FROM JOHANNESBURG PARK CENTRAL TAXI RANK, TURN LEFT INTO TWIST STREET, INTO EMPIRE ROAD, RIGHT INTO JAN SMUTS AVENUE, RIGHT INTO WILLIAM NICOL HIGHWAY, INTO BRYANSTON SHOPPING CENTRE TEMPORARY ALLOCATED TAXI RANK AT CORNER HOBART ROAD AND WILLIAM NICOL HIGHWAY.

RETURN: INTO WILLIAM NICOL, VIA SILOWNS BACK INT WILLIAM NICOL, INTO JAN SMUTS, LEFT INTO EMPIRE, RIGHT INTO CLAIM STREET, AND RIGHT INTO PLEIN STREET INTO PARK CENTRAL.

7.1.1.5. JOHANNESBURG PARK CENTRAL TAXI RANK/JACK MINCER (Origin), MIDRAND MAIN TAXI RANK @ HALFWAY HOUSE (Destination) - GPCOJATA0339(1001KS1001KN00051463)FROM JOHANNESBURG PARK CENTRAL TAXI RANK/ JACK MINCER IN NOORD STREET INTO TWIST STREET, INTO CLARENDON PLACE, INTO LOUIS BOTHA AVENUE, INTO HOUGHTON DRIVE, INTO N1 NORTH. RIGHT MALBORO DRIVE, LEFT INTO MAIN PRETORIA ROAD VIA KELVIN, RIGHT INTO GIBSON DRIVE, INTO BUCCLEUCH SHOPPING CENTRE, BACK INTO MAIN PRETORIA ROAD, RIGHT INTO WOODMEAD DRIVE, RIGHT INTO WOODMEAD SHOPPING CENTRE (OFF-LOAD & PICK-UP PASSENGERS), BACK INTO WOODMEAD DRIVE, TURN RIGHT INTO R564, WOODMEAD NORTH, TURN LEFT INTO MAIN PRETORIA ROAD, TURN LEFT INTO ALLANDALE DRIVE, TURN RIGHT INTO BEKKER STREET, INTO WATERFALL PARK (OFF-LOAD & PICK-UP PASSENGERS), PROCEED INTO VORNA VALLEY SHOPPING CENTRE, BACK INTO LEVER ROAD, PROCEED TO HALFWAY SHOPPING CENTRE, BACK TO LEVER ROAD, INTO MIDWAY SHOPPING CENTRE, PROCEED TO SUPER SPAR SHOPPING CENTRE, PROCEED TO CARLSWALD SURBURB, BACK INTO LEVER ROAD, PROCEED TO MIDWAY SHOPPING CENTRE, PROCEED INTO VODA WORLD, THEN PROCEED TO NOORDWYK SHOPPING CENTRE, BACK INTO LE ROUX AVE,

VIA CENETARY CENTRE, INTO GRAND CENTRAL (OFF-LOAD & PICK UP PASSENGERS), BACK INTO RICHARDS AVENUE, VIA GALLAGER ESTATE, TURN INTO MAIN PRETORIA ROAD, INTO HALFWAY HOUSE TAXI RANK, TURN RIGHT INTO MAIN PRETORIA ROAD VIA CROWTHRONE, BACK INTO MAIN PRETORIA ROAD, INTO COOPERATE PARK INDUSTRY, BACK TO PRETORIA ROAD INTO COOPERATES PARK NORTH, TURN RIGHT INTO SAMRAND PARK, TURN LEFT INTO OLIEVENHOUTBOSCH VIA KOSMOSDAL INDUSTRY (PICK UP & OFF-LOAD), INTO SAMRAND INDUSTRIAL AREA, BACK WITH THE SAME ROUTE TO JOHANNESBURG IN REVERSE.

- 7.1.1.6. JOHANNESBURG PARK CENTRAL TAXI RANK/JACK MINCER (Origin), NORWOOD BUS AND TAXI TERMINAL AT ATHOL AND HAMLIN STREET (Destination) - GPCOJATA0321(1001KS1001L300051464)FROM JOHANNESBURG PARK CENTRAL TAXI RANK/ JACK MINCER TAXI RANK, LEFT INTO TWIST STREET, INTO CLAREDON PLACE, LOUIS BOTHA, TURN LEFT INTO OSBORN DRIVE, TURN RIGHT INTO GRANT AVENUE, PROCEED INTO 6TH AVENUE, TURN RIGHT INTO NORWOOD SHOPPING CENTRE, BACK INTO 6TH AVENUE, TURN RIGHT INTO HAMLIN EXTENSION, TURN INTO BUS AND TAXI TERMINAL AT ATHOL ROAD, BACK INTO HAMLIN STREET, TURN RIGHT INTO SCOTTS STREET (OFF-LOAD & PICK UP PASSENGERS), BACK INTO HAMLIN STREET, INTO BUS & TAXI TERMINAL AND RETURN VIA THE SAME ROUTE IN REVERSE.
- 7.1.1.7. JOHANNESBURG PARK CENTRAL TAXI RANK/JACK MINCER (Origin), FOURWAYS SHOPPING CENTRE MAIN TAXI RANK (Destination) - GPCOJATA0338(1001KS1001LE00051466)FROM JOHANNESBURG PARK CENTRAL TAXI RANK/ JACK MINCER, TURN LEFT INTO TWIST STREET, TURN RIGHT INTO CLAREDON PLACE, PROCEED TO LOUIS BOTHA AVENUE, TURN LEFT INTO HOUGHTON DRIVE, PROCEED TO JOE SLOVO DRIVE, INTO N1 NORTH, PROCEED TO BEN SCHOEMAN INTO ROODEPOORT HIGHWAY, TURN LEFT R511 WILLIAM NICOL DRIVE, TURN SLOWNS SHOPPING CENTER, BACK INTO WILLIAM NICOL, LEFT INTO KING FISCHER STREET, INTO DOUGLASDALE SHOPPING CENTRE, BACK INTO WILLIAM NICOL, TURN RIGHT INTO MONTE CASINO BULARVARD, INTO TAXI RANK AT MONTE CASINO (OFF-LOADING & PICK UP PASSENGERS), TURN LEFT INTO WITTENKOPEN ROAD, RIGHT INTO PINELOPE STREET, INTO FOURWAYS CROSSING SHOPPING CENTRE, LEFT INTO WILLIAM NICOL, INTO GRAIGAVON STREET, INTO FOURWAY SHOPPING CENTRE, BULAVARD INTO LONHILLE SHOPPING CENTRE, INTO TAXI LOADING BAY,

RETURN JOURNEY:

TURN RIGHT INTO LONEHILLE BOULEVARD, TURN LEFT INTO MAIN ROAD LEFT INTO ZINNIA ROAD INTO CASTLE KAYALAMI. BACK INTO MAIN ROAD. TURN RIGHT INTO WITKOPPEN ROAD, RIGHT INTO WILLIAM NICOL, AND LEFT INTO GRAIGAVON INTO FOURWAYS TAXI RANK. BACK TO JOHANNESBURG USING THE SAME ROUTE.

- 7.1.1.8. JOHANNESBURG PARK CENTRAL TAXI RANK/JACK MINCER (Origin), SANDTON MAIN TAXI RANK @ 5TH STREET (Destination) - GPCOJATA0328(1001KS1001KU00051467)FROM JOHANNESBURG PARK CENTRAL TAXI RANK/ JACK MINCER, TURN LEFT INTO TWIST, TURN RIGHT INTO CLARENDEN PLACE, PROCEED TO LOUIS BOTHA AVENUE, LEFT INTO HOUGHTON DRIVE INTO JOE SLOVO DRIVE, TURN RIGHT INTO NEWTON ROAD, TURN LEFT WEST STREET, PROCEED STRAIGHT INTO CENTRAL STREET. TURN RIGHT INTO PRETORIA STREET VIA OAKLANDS, LEFT INTO KRUGER STREET, TURN LEFT INTO ATHOL OAKLANDS ROADS VIA BERNAM, TURN LEFT INTO CENTRAL AVENUE, TURN RIGHT INTO RIVONIA ROAD. LEFT INTO SANDTON TAXI RANK, BACK INTO RIVONIA ROAD, TURN LEFT INTO GRAYSTON DRIVE, TURN RIGHT INTO 11TH STREET IN BENMORE. VIA PARKMORE BUS AND TAXI TERMINAL, PROCEED TO PARKMORE GARDERNS, TURN RIGHT INTO OLYMPIA AVENUE, PROCEED INTO COLERAINE DRIVE TURN LEFT INTO BALLYCLARE DRIVE, RIGHT INTO RIVER CLUB SHOPPING CETRE, LFET INTO COLERAINE DRIVE, TURN LEFT INTO SUMMIT DRIVE INTO RIVERSIDE SHOPING CENTRE, BACK INTO BRYNSTON DRIVE, BACK INTO SUMMIT DRIVE VIA MORNING SHOPPING CENTRE, PROCEED TO MORNING SIDE MANOR, BACK INTO RIVONIA ROAD, RIGHT INTO RIVONIA BOULERVARD, LEFT INTO 12TH STREET, PETER VALE BACK INTO RIVONIA ROAD, LEFT INTO WITKOPEN, R564, LEFT INTO CAMBRIDGE BUSINESS PARK, INTO CAMBRIDGE ROAD INTO PETER VALE, TURN RIGHT INTO PAULSHOF PROCEED TO UMHLANGA AVENUE, LEFT INTO WITKOPEN ROAD(R564), LEFT INTO RIVONIA ROAD, PROCEED TO LEEUKOP GOLF COURSE RETURN TO LEEUKOP ROAD INTO THE SHOPPING CENTER, INTO RIVONIA ROAD, LEFT INTO WITKOPEN, LEFT INTO NANYUKI ROAD INT SUNNINGHILL BUSINNES PARK, BACK INTO NANYUKI ROAD INTO BOLLING AVENUE, INTO GALOR MANOR, RIGHT INTO GALOR MANOR SHOPPING CENTER, BACK INTO BOLLING ROAD, STRAIGHT INTO KRAMER VILLE CBD AREA, PROCEED TO CATHRINE STREET, INTO 5TH STREET TAXI RANK IN SANDTON.
- 7.1.1.9. RANDBURG MALL TAXI RANK @ JAN SMUTS & HENDRICK VERWOERD DRIVE (Origin), JOHANNESBURG PARK CENTRAL TAXI RANK/JACK MINCER (Destination) - GPCOJATA0340(1001L81001KS00051471)FROM RANDBURG MALL TAXI RANK AT JAN SMUTS AND HENDRICK VERWOERD AVENUES, TURN RIGHT INTO JAN SMUTS AVENUE, LEFT INTO WELLS AVENUE, PROCEED INTO MAIN AVENUE, RIGHT INTO 4TH AVENUE, PROCEED

INTO 7TH AVENUE, LEFT INTO NEW TOWN AVENUE, VIA KILLARNEY, RIGHT INTO JOE SLOVO DRIVE, PROCEED INTO HOUGHTON DRIVE, RIGHT INTO LOUIS BOTHA AVENUE, TURN LEFT INTO CLAIM STREET, TURN RIGHT INTO PLEIN STREET INTO JACK MINCER/PARK CENTRAL TAXI RANK.

RETURN JOURNEY: LEFT INTO TWIST STREET, RIGHT INTO CLAREDON PLACE, THEN FOLLOW THE ROUTE AS ABOVE.

7.1.1.1 JOHANNESBURG JACK MINCER TAXI RANK (Origin), QUEENS (Parktown Estate) (Destination) -GPCOJATA0341(1001YI135KIH00058476)FROM JOHANNESBURG PARK CENTRAL / JACK MINCER TAXI RANK, LOAD, TURN RIGHT INTO TWIST STREET, TURN LEFT INTO CLARENDON PLACE, TURN LEFT INTO BOUNDARY ROAD, TURN LEFT INTO RIDGE ROAD, TURN RIGHT INTO YORK STREET, PROCEED INTO JUBILEE STREET, TURN RIGHT INTO QUEENS STREET, PROCEED TO JOHANNESBURG HOSPITAL TAXI RANK, DROP OFF AND LOAD.

RETURN ROUTE

FROM JOHANNEBSURG HOSPITAL TAXI RANK, LOAD, TURN LEFT INTO JUBILEE STREET, PROCEED AND TURN LEFT INTO RIDGE ROAD, TURN RIGHT INTO BOUNDARY ROAD, TURN RIGHT INTO WILLIES ROAD, TURN LEFT INTO CLAIM STREET, TURN RIGHT INTO PLEIN STREET, PROCEED INTO JOHANNESBURG PARK CENTRAL TAXI RANK, DROP OFF AND LOAD.

1) AOGPGP0110392 2) BM 7	, , , , , , , , , , , , , , , , , , ,		CK B NANCEFIELD, PIMVILLE, ANNESBURG, 1809 ALEXANDRA FION
4) not availableNew C6)	,	1 x 14 (Seating) zette Number:	GPGWR273(JHB)NEW APPL (30 Mar 2017)

7.1.) Proposed List of Routes

7.1.1.) Minibus taxi-type service

- 7.1.1.1. JOHANNESBURG PARK CENTRAL TAXI RANK/JACK MINCER (Origin), RANDBURG MAIN TAXI RANK @ HOMESTEAD ROAD (Destination) - GPCOJATA0325(1001KS1001L700051457)FROM JOHANNESBURG PARK CENTRAL TAXI RANK, LEFT INTO TWIST STREET PROCEED INTO EMPIRE ROAD, RIGHT INTO JAN SMUTS AVENUE, LEFT INTO RANDBURG TAXI RANK (OFF-LOAD), BACK INTO JAN SMUTS, RIGHT INTO HENDRICK VERWOERD DRIVE, LEFT INTO HOMESTEAD TAXI RANK (OFF-LOAD), BACK INTO HENDRICK VERWOERD INTO MAIN ROAD, TURN LEFT INTO WILLIAM NICOL, INTO SLOWNS SHOPPING CENTRE, BACK INTO WILLIAM NICOL, RIGHT INTO PETER PLACE, INTO HOMESTEAD TAXI RANK. RETURN WITH THE SAME ROUTE AS ABOVE
- 7.1.1.2. JOHANNESBURG PARK CENTRAL TAXI RANK/JACK MINCER (Origin), SANDTON MAIN TAXI RANK @ 5TH STREET (Destination) - GPCOJATA0329(1001KS1001KU00051458)FROM JOHANNESBURG PARK CENTRAL TAXI RANK, LEFT INTO TWIST STREET, RIGHT CLARENDON PLACE, PROCEED TO LOUIS BOTHA, LEFT HOUGHTON DRIVE, PROCEED TO JOE SLOVO DRIVE TURN INTO RIGHT 2ND STREET, LEFT INTO WEST STREET, PROCEED INTO CENTRAL STREET, RIGHT INTO KRUGER STREET, LEFT INTO ATHOL OAKLANDS, VIA BERNAM, LEFT INTO CORLETT DRIVE, RIGHT INTO RUDD, VIA ILLOVO, INTO RIVONIA ROAD, LEFT INTO WITKOPPEN, INTO CAMBRIDGE ROAD IN PETERVALE. BACK TO SANDTON MAIN TAXI RANK AT 5TH STREET AND BACK IN THE SAME ROUTE IN REVERSE.
- 7.1.1.3. JOHANNESBURG PARK CENTRAL TAXI RANK/JACK MINCER (Origin), WATERFRONT/AVENTURA GOLF MAIN TAXI RANK (Destination) - GPCOJATA0318(1001KS1001L100051460)FROM JOHANNESBURG PARK CENTRAL TAXI RANK, LEFT INTO TWIST, PROCEED TO CLAREDON PLACE, PROCEED TO EMPIRE ROAD, RIGHT INTO JAN SMUTS, LEFT INTO REPUBLIC ROAD, LEFT INTO WATER FRONT SHOPPING CENTRE (AVENTURA GOLF MAIN TAXI RANK).

RETURN: THE SAME ROUTE IN REVERSE UP TO EMPIRE ROAD, RIGHT INTO CLAREDON PLACE, RIGHT INTO CLAIM STREET, RIGHT INTO PLEIN STREETINTO JACK MINCER TAXI RANK

7.1.1.4. JOHANNESBURG PARK CENTRAL TAXI RANK/JACK MINCER (Origin), MIDRAND MAIN TAXI RANK @ HALFWAY HOUSE (Destination) - GPCOJATA0339(1001KS1001KN00051463)FROM JOHANNESBURG PARK CENTRAL TAXI RANK/ JACK MINCER IN NOORD STREET INTO TWIST STREET, INTO CLARENDON PLACE, INTO LOUIS BOTHA AVENUE, INTO HOUGHTON DRIVE, INTO N1 NORTH. RIGHT MALBORO DRIVE, LEFT INTO MAIN PRETORIA ROAD VIA KELVIN, RIGHT INTO GIBSON DRIVE, INTO BUCCLEUCH SHOPPING CENTRE, BACK INTO MAIN

PRETORIA ROAD, RIGHT INTO WOODMEAD DRIVE, RIGHT INTO WOODMEAD SHOPPING CENTRE (OFF-LOAD & PICK-UP PASSENGERS), BACK INTO WOODMEAD DRIVE, TURN RIGHT INTO R564, WOODMEAD NORTH, TURN LEFT INTO MAIN PRETORIA ROAD, TURN LEFT INTO ALLANDALE DRIVE, TURN RIGHT INTO BEKKER STREET, INTO WATERFALL PARK (OFF-LOAD & PICK-UP PASSENGERS), PROCEED INTO VORNA VALLEY SHOPPING CENTRE, BACK INTO LEVER ROAD, PROCEED TO HALFWAY SHOPPING CENTRE, BACK TO LEVER ROAD, INTO MIDWAY SHOPPING CENTRE, PROCEED TO SUPER SPAR SHOPPING CENTRE, PROCEED TO CARLSWALD SURBURB, BACK INTO LEVER ROAD, PROCEED TO MIDWAY SHOPPING CENTRE, PROCEED TO NOORDWYK SHOPPING CENTRE, BACK INTO LEVER ROAD, INTO VORA VORLD, THEN PROCEED TO NOORDWYK SHOPPING CENTRE, BACK INTO LEVER ROAD, INTO VODA WORLD, THEN PROCEED TO NOORDWYK SHOPPING CENTRE, BACK INTO LEVER ROAD, INTO VODA WORLD, THEN PROCEED TO NOORDWYK SHOPPING CENTRE, BACK INTO LEVER ROAD, INTO VODA WORLD, THEN PROCEED TO NOORDWYK SHOPPING CENTRE, BACK INTO LEVER ROAD, INTO LE ROUX AVE, VIA CENETARY CENTRE, INTO GRAND CENTRAL (OFF-LOAD & PICK UP PASSENGERS), BACK INTO RICHARDS AVENUE, VIA GALLAGER ESTATE, TURN INTO MAIN PRETORIA ROAD, INTO HALFWAY HOUSE TAXI RANK, TURN RIGHT INTO MAIN PRETORIA ROAD VIA CROWTHRONE, BACK INTO MAIN PRETORIA ROAD, INTO COOPERATES PARK NORTH, TURN RIGHT INTO SAMRAND PARK, TURN LEFT INTO OLIEVENHOUTBOSCH VIA KOSMOSDAL INDUSTRY (PICK UP & OFF-LOAD), INTO SAMRAND PARK, TURN LEFT INTO OLIEVENHOUTBOSCH VIA KOSMOSDAL INDUSTRY (PICK UP & OFF-LOAD), INTO SAMRAND INDUSTRIAL AREA, BACK WITH THE SAME ROUTE TO JOHANNESBURG IN REVERSE.

- 7.1.1.5. JOHANNESBURG PARK CENTRAL TAXI RANK/JACK MINCER (Origin), NORWOOD BUS AND TAXI TERMINAL AT ATHOL AND HAMLIN STREET (Destination) - GPCOJATA0321(1001KS1001L300051464)FROM JOHANNESBURG PARK CENTRAL TAXI RANK/ JACK MINCER TAXI RANK, LEFT INTO TWIST STREET, INTO CLAREDON PLACE, LOUIS BOTHA, TURN LEFT INTO OSBORN DRIVE, TURN RIGHT INTO GRANT AVENUE, PROCEED INTO 6TH AVENUE, TURN RIGHT INTO NORWOOD SHOPPING CENTRE, BACK INTO 6TH AVENUE, TURN RIGHT INTO HAMLIN EXTENSION, TURN INTO BUS AND TAXI TERMINAL AT ATHOL ROAD, BACK INTO HAMLIN STREET, TURN RIGHT INTO SCOTTS STREET (OFF-LOAD & PICK UP PASSENGERS), BACK INTO HAMLIN STREET, INTO BUS & TAXI TERMINAL AND RETURN VIA THE SAME ROUTE IN REVERSE.
- 7.1.1.6. JOHANNESBURG PARK CENTRAL TAXI RANK/JACK MINCER (Origin), FOURWAYS SHOPPING CENTRE MAIN TAXI RANK (Destination) - GPCOJATA0338(1001KS1001LE00051466)FROM JOHANNESBURG PARK CENTRAL TAXI RANK/ JACK MINCER, TURN LEFT INTO TWIST STREET, TURN RIGHT INTO CLAREDON PLACE, PROCEED TO LOUIS BOTHA AVENUE, TURN LEFT INTO HOUGHTON DRIVE, PROCEED TO JOE SLOVO DRIVE, INTO N1 NORTH, PROCEED TO BEN SCHOEMAN INTO ROODEPOORT HIGHWAY, TURN LEFT R511 WILLIAM NICOL DRIVE, TURN SLOWNS SHOPPING CENTER, BACK INTO WILLIAM NICOL, LEFT INTO KING FISCHER STREET, INTO DOUGLASDALE SHOPPING CENTRE, BACK INTO WILLIAM NICOL, TURN RIGHT INTO MONTE CASINO BULARVARD, INTO TAXI RANK AT MONTE CASINO (OFF-LOADING & PICK UP PASSENGERS), TURN LEFT INTO WITTENKOPEN ROAD, RIGHT INTO PINELOPE STREET, INTO FOURWAYS CROSSING SHOPPING CENTRE, LEFT INTO WILLIAM NICOL, INTO GRAIGAVON STREET, INTO FOURWAY SHOPPING CENTRE, DASSENGERS), PROCEED TO ROOS STREET, TURN RIGHT INTO URANIUM STREET, RIGHT INTO LONEHILL BULAVARD INTO LONHILLE SHOPPING CENTRE, INTO TAXI LOADING BAY,

RETURN JOURNEY:

TURN RIGHT INTO LONEHILLE BOULEVARD, TURN LEFT INTO MAIN ROAD LEFT INTO ZINNIA ROAD INTO CASTLE KAYALAMI. BACK INTO MAIN ROAD. TURN RIGHT INTO WITKOPPEN ROAD, RIGHT INTO WILLIAM NICOL, AND LEFT INTO GRAIGAVON INTO FOURWAYS TAXI RANK. BACK TO JOHANNESBURG USING THE SAME ROUTE.

7.1.1.7. JOHANNESBURG PARK CENTRAL TAXI RANK/JACK MINCER (Origin), SANDTON MAIN TAXI RANK @ 5TH STREET (Destination) - GPCOJATA0328(1001KS1001KU00051467)FROM JOHANNESBURG PARK CENTRAL TAXI RANK/ JACK MINCER, TURN LEFT INTO TWIST, TURN RIGHT INTO CLARENDEN PLACE, PROCEED TO LOUIS BOTHA AVENUE, LEFT INTO HOUGHTON DRIVE INTO JOE SLOVO DRIVE, TURN RIGHT INTO NEWTON ROAD, TURN LEFT WEST STREET. PROCEED STRAIGHT INTO CENTRAL STREET. TURN RIGHT INTO PRETORIA STREET VIA OAKLANDS, LEFT INTO KRUGER STREET, TURN LEFT INTO ATHOL OAKLANDS ROADS VIA BERNAM, TURN LEFT INTO CENTRAL AVENUE, TURN RIGHT INTO RIVONIA ROAD. LEFT INTO SANDTON TAXI RANK, BACK INTO RIVONIA ROAD, TURN LEFT INTO GRAYSTON DRIVE, TURN RIGHT INTO 11TH STREET IN BENMORE. VIA PARKMORE BUS AND TAXI TERMINAL , PROCEED TO PARKMORE GARDERNS, TURN RIGHT INTO OLYMPIA AVENUE, PROCEED INTO COLERAINE DRIVE TURN LEFT INTO BALLYCLARE DRIVE, RIGHT INTO RIVER CLUB SHOPPING CETRE, LFET INTO COLERAINE DRIVE, TURN LEFT INTO SUMMIT DRIVE INTO RIVERSIDE SHOPING CENTRE, BACK INTO BRYNSTON DRIVE, BACK INTO SUMMIT DRIVE VIA MORNING SHOPPING CENTRE, PROCEED TO MORNING SIDE MANOR, BACK INTO RIVONIA ROAD, RIGHT INTO RIVONIA BOULERVARD, LEFT INTO 12TH STREET, PETER VALE BACK INTO RIVONIA ROAD, LEFT INTO WITKOPEN, R564, LEFT INTO CAMBRIDGE BUSINESS PARK, INTO CAMBRIDGE ROAD INTO PETER VALE, TURN RIGHT INTO PAULSHOF PROCEED TO UMHLANGA AVENUE, LEFT INTO WITKOPEN ROAD(R564), LEFT INTO RIVONIA ROAD, PROCEED TO LEEUKOP GOLF COURSE RETURN TO LEEUKOP ROAD INTO THE SHOPPING CENTER, INTO RIVONIA ROAD, LEFT INTO WITKOPEN, LEFT INTO NANYUKI ROAD INT SUNNINGHILL BUSINNES PARK, BACK INTO NANYUKI ROAD INTO BOLLING AVENUE, INTO GALOR MANOR, RIGHT INTO GALOR MANOR SHOPPING

CENTER, BACK INTO BOLLING ROAD, STRAIGHT INTO KRAMER VILLE CBD AREA, PROCEED TO CATHRINE STREET, INTO 5TH STREET TAXI RANK IN SANDTON.

7.1.1.8. RANDBURG MALL TAXI RANK @ JAN SMUTS & HENDRICK VERWOERD DRIVE (Origin), JOHANNESBURG PARK CENTRAL TAXI RANK/JACK MINCER (Destination) - GPCOJATA0340(1001L81001KS00051471)FROM RANDBURG MALL TAXI RANK AT JAN SMUTS AND HENDRICK VERWOERD AVENUES, TURN RIGHT INTO JAN SMUTS AVENUE, LEFT INTO WELLS AVENUE, PROCEED INTO MAIN AVENUE, RIGHT INTO 4TH AVENUE, PROCEED INTO 7TH AVENUE, LEFT INTO NEW TOWN AVENUE, VIA KILLARNEY, RIGHT INTO JOE SLOVO DRIVE, PROCEED INTO HOUGHTON DRIVE, RIGHT INTO LOUIS BOTHA AVENUE, TURN LEFT INTO CLAIM STREET, TURN RIGHT INTO PLEIN STREET INTO JACK MINCER/PARK CENTRAL TAXI RANK.

RETURN JOURNEY: LEFT INTO TWIST STREET, RIGHT INTO CLAREDON PLACE, THEN FOLLOW THE ROUTE AS ABOVE.

7.1.1.9. JOHANNESBURG JACK MINCER TAXI RANK (Origin), QUEENS (Parktown Estate) (Destination) -GPCOJATA0341(1001YI135KIH00058476)FROM JOHANNESBURG PARK CENTRAL / JACK MINCER TAXI RANK, LOAD, TURN RIGHT INTO TWIST STREET, TURN LEFT INTO CLARENDON PLACE, TURN LEFT INTO BOUNDARY ROAD, TURN LEFT INTO RIDGE ROAD, TURN RIGHT INTO YORK STREET, PROCEED INTO JUBILEE STREET, TURN RIGHT INTO QUEENS STREET, PROCEED TO JOHANNESBURG HOSPITAL TAXI RANK, DROP OFF AND LOAD.

RETURN ROUTE

FROM JOHANNEBSURG HOSPITAL TAXI RANK, LOAD, TURN LEFT INTO JUBILEE STREET, PROCEED AND TURN LEFT INTO RIDGE ROAD, TURN RIGHT INTO BOUNDARY ROAD, TURN RIGHT INTO WILLIES ROAD, TURN LEFT INTO CLAIM STREET, TURN RIGHT INTO PLEIN STREET, PROCEED INTO JOHANNESBURG PARK CENTRAL TAXI RANK, DROP OFF AND LOAD.

1) AOGPGP0110392 2) BM Mntungwa 5005185525080 8	3) ROOM 14 BLOCK B NANCEFIELD, PIMVILLE, SOWETO, JOHANNESBURG, 1809 ALEXANDRA TAXI ASSOCIATION
4) not available New OL6)	5) 1 x 14 (Seating) Gazette Number: GPGWR273(JHB)NEW APPL (30 Mar 2017)

- 7.1.) Proposed List of Routes
- 7.1.1.) Minibus taxi-type service
- 7.1.1.1. JOHANNESBURG PARK CENTRAL TAXI RANK/JACK MINCER (Origin), RANDBURG MAIN TAXI RANK @ HOMESTEAD ROAD (Destination) - GPCOJATA0325(1001KS1001L700051457)FROM JOHANNESBURG PARK CENTRAL TAXI RANK, LEFT INTO TWIST STREET PROCEED INTO EMPIRE ROAD, RIGHT INTO JAN SMUTS AVENUE, LEFT INTO RANDBURG TAXI RANK (OFF-LOAD), BACK INTO JAN SMUTS, RIGHT INTO HENDRICK VERWOERD DRIVE, LEFT INTO HOMESTEAD TAXI RANK (OFF-LOAD), BACK INTO HENDRICK VERWOERD INTO MAIN ROAD, TURN LEFT INTO WILLIAM NICOL, INTO SLOWNS SHOPPING CENTRE, BACK INTO WILLIAM NICOL, RIGHT INTO PETER PLACE, INTO HOMESTEAD TAXI RANK. RETURN WITH THE SAME ROUTE AS ABOVE
- 7.1.1.2. JOHANNESBURG PARK CENTRAL TAXI RANK/JACK MINCER (Origin), SANDTON MAIN TAXI RANK @ 5TH STREET (Destination) - GPCOJATA0329(1001KS1001KU00051458)FROM JOHANNESBURG PARK CENTRAL TAXI RANK, LEFT INTO TWIST STREET, RIGHT CLARENDON PLACE, PROCEED TO LOUIS BOTHA, LEFT HOUGHTON DRIVE, PROCEED TO JOE SLOVO DRIVE TURN INTO RIGHT 2ND STREET, LEFT INTO WEST STREET, PROCEED INTO CENTRAL STREET, RIGHT INTO KRUGER STREET, LEFT INTO ATHOL OAKLANDS, VIA BERNAM, LEFT INTO CORLETT DRIVE, RIGHT INTO RUDD, VIA ILLOVO, INTO RIVONIA ROAD, LEFT INTO WITKOPPEN, INTO CAMBRIDGE ROAD IN PETERVALE. BACK TO SANDTON MAIN TAXI RANK AT 5TH STREET AND BACK IN THE SAME ROUTE IN REVERSE.
- 7.1.1.3. JOHANNESBURG PARK CENTRAL TAXI RANK/JACK MINCER (Origin), BRYANSTON TEMPORARY ALLOCATED TAXI RANK (Destination) - GPCOJATA0317(1001KS1001L000051461)FROM JOHANNESBURG PARK CENTRAL TAXI RANK, TURN LEFT INTO TWIST STREET, INTO EMPIRE ROAD, RIGHT INTO JAN SMUTS AVENUE, RIGHT INTO WILLIAM NICOL HIGHWAY, INTO BRYANSTON SHOPPING CENTRE TEMPORARY ALLOCATED TAXI RANK AT CORNER HOBART ROAD AND WILLIAM NICOL HIGHWAY.

RETURN: INTO WILLIAM NICOL, VIA SILOWNS BACK INT WILLIAM NICOL, INTO JAN SMUTS, LEFT INTO EMPIRE, RIGHT INTO CLAIM STREET, AND RIGHT INTO PLEIN STREET INTO PARK CENTRAL.

- 7.1.1.4. JOHANNESBURG PARK CENTRAL TAXI RANK/JACK MINCER (Origin), NORWOOD BUS AND TAXI TERMINAL AT ATHOL AND HAMLIN STREET (Destination) - GPCOJATA0321(1001KS1001L300051464)FROM JOHANNESBURG PARK CENTRAL TAXI RANK/ JACK MINCER TAXI RANK, LEFT INTO TWIST STREET, INTO CLAREDON PLACE, LOUIS BOTHA, TURN LEFT INTO OSBORN DRIVE, TURN RIGHT INTO GRANT AVENUE, PROCEED INTO 6TH AVENUE, TURN RIGHT INTO NORWOOD SHOPPING CENTRE, BACK INTO 6TH AVENUE, TURN RIGHT INTO HAMLIN EXTENSION, TURN INTO BUS AND TAXI TERMINAL AT ATHOL ROAD, BACK INTO HAMLIN STREET, TURN RIGHT INTO SCOTTS STREET (OFF-LOAD & PICK UP PASSENGERS), BACK INTO HAMLIN STREET, INTO BUS & TAXI TERMINAL AND RETURN VIA THE SAME ROUTE IN REVERSE.
- 7.1.1.5. JOHANNESBURG PARK CENTRAL TAXI RANK/JACK MINCER (Origin), FOURWAYS SHOPPING CENTRE MAIN TAXI RANK (Destination) - GPCOJATA0338(1001KS1001LE00051466)FROM JOHANNESBURG PARK CENTRAL TAXI RANK/ JACK MINCER, TURN LEFT INTO TWIST STREET, TURN RIGHT INTO CLAREDON PLACE, PROCEED TO LOUIS BOTHA AVENUE, TURN LEFT INTO HOUGHTON DRIVE, PROCEED TO JOE SLOVO DRIVE, INTO N1 NORTH, PROCEED TO BEN SCHOEMAN INTO ROODEPOORT HIGHWAY, TURN LEFT R511 WILLIAM NICOL DRIVE, TURN SLOWNS SHOPPING CENTER, BACK INTO WILLIAM NICOL, LEFT INTO KING FISCHER STREET, INTO DOUGLASDALE SHOPPING CENTRE, BACK INTO WILLIAM NICOL, TURN RIGHT INTO MONTE CASINO BULARVARD, INTO TAXI RANK AT MONTE CASINO (OFF-LOADING & PICK UP PASSENGERS), TURN LEFT INTO WITTENKOPEN ROAD, RIGHT INTO PINELOPE STREET, INTO FOURWAYS CROSSING SHOPPING CENTRE, LEFT INTO WILLIAM NICOL, INTO GRAIGAVON STREET, INTO FOURWAY SHOPPING CENTRE (OFF-LOADING PASSENGERS), PROCEED TO ROOS STREET, TURN RIGHT INTO URANIUM STREET, RIGHT INTO LONEHILL BULAVARD INTO LONHILLE SHOPPING CENTRE, INTO TAXI LOADING BAY,

RETURN JOURNEY:

TURN RIGHT INTO LONEHILLE BOULEVARD, TURN LEFT INTO MAIN ROAD LEFT INTO ZINNIA ROAD INTO CASTLE KAYALAMI. BACK INTO MAIN ROAD. TURN RIGHT INTO WITKOPPEN ROAD, RIGHT INTO WILLIAM NICOL, AND LEFT INTO GRAIGAVON INTO FOURWAYS TAXI RANK. BACK TO JOHANNESBURG USING THE SAME ROUTE.

- 7.1.1.6. JOHANNESBURG PARK CENTRAL TAXI RANK/JACK MINCER (Origin), SANDTON MAIN TAXI RANK @ 5TH STREET (Destination) - GPCOJATA0328(1001KS1001KU00051467)FROM JOHANNESBURG PARK CENTRAL TAXI RANK/ JACK MINCER, TURN LEFT INTO TWIST, TURN RIGHT INTO CLARENDEN PLACE, PROCEED TO LOUIS BOTHA AVENUE, LEFT INTO HOUGHTON DRIVE INTO JOE SLOVO DRIVE, TURN RIGHT INTO NEWTON ROAD, TURN LEFT WEST STREET, PROCEED STRAIGHT INTO CENTRAL STREET. TURN RIGHT INTO PRETORIA STREET VIA OAKLANDS, LEFT INTO KRUGER STREET, TURN LEFT INTO ATHOL OAKLANDS ROADS VIA BERNAM, TURN LEFT INTO CENTRAL AVENUE, TURN RIGHT INTO RIVONIA ROAD. LEFT INTO SANDTON TAXI RANK, BACK INTO RIVONIA ROAD, TURN LEFT INTO GRAYSTON DRIVE, TURN RIGHT INTO 11TH STREET IN BENMORE. VIA PARKMORE BUS AND TAXI TERMINAL, PROCEED TO PARKMORE GARDERNS, TURN RIGHT INTO OLYMPIA AVENUE, PROCEED INTO COLERAINE DRIVE TURN LEFT INTO BALLYCLARE DRIVE, RIGHT INTO RIVER CLUB SHOPPING CETRE, LFET INTO COLERAINE DRIVE, TURN LEFT INTO SUMMIT DRIVE INTO RIVERSIDE SHOPING CENTRE, BACK INTO BRYNSTON DRIVE, BACK INTO SUMMIT DRIVE VIA MORNING SHOPPING CENTRE, PROCEED TO MORNING SIDE MANOR, BACK INTO RIVONIA ROAD, RIGHT INTO RIVONIA BOULERVARD, LEFT INTO 12TH STREET, PETER VALE BACK INTO RIVONIA ROAD, LEFT INTO WITKOPEN, R564, LEFT INTO CAMBRIDGE BUSINESS PARK, INTO CAMBRIDGE ROAD INTO PETER VALE, TURN RIGHT INTO PAULSHOF PROCEED TO UMHLANGA AVENUE, LEFT INTO WITKOPEN ROAD(R564), LEFT INTO RIVONIA ROAD. PROCEED TO LEEUKOP GOLF COURSE RETURN TO LEEUKOP ROAD INTO THE SHOPPING CENTER, INTO RIVONIA ROAD, LEFT INTO WITKOPEN, LEFT INTO NANYUKI ROAD INT SUNNINGHILL BUSINNES PARK, BACK INTO NANYUKI ROAD INTO BOLLING AVENUE. INTO GALOR MANOR. RIGHT INTO GALOR MANOR SHOPPING CENTER, BACK INTO BOLLING ROAD, STRAIGHT INTO KRAMER VILLE CBD AREA, PROCEED TO CATHRINE STREET, INTO 5TH STREET TAXI RANK IN SANDTON.
- 7.1.1.7. JOHANNESBURG PARK CENTRAL TAXI RANK/JACK MINCER (Origin), JABULA MAIN TAXI RANK IN EDENVALE (Destination) - GPCOJATA0334(1001KS1001LB10051468)FROM JOHNNESBURG PARK CENTRAL TAXI RANK, TURN LEFT INTO TWIST STREET, TURN RIGHT INTO CLARENDON PLACE, PROCEED TO LOUIS BOTHA, TURN RIGHT INTO 7TH STR, LEFT INTO 9TH, RIGHT INTO 8TH AVENUE, PROCEED TO CLUB STR PROCEED INTO LINKSFIELD ROAD VIA GLENDOWER, INTO 8TH AVENUE, RIGHT INTO 4TH STREET, RIGHT INTO VAN RIEBECK AVENUE (OFF-LOAD AT EDENMALL RANK) BACK INTO VAN RIEBECK STREET (OFF-LOADING AT EASTLEIGH), BACK INTO EDENVALE ROAD, RIGHT INTO GREENSTONE SHOPPING CENTRE, BACK INTO EDENVALE ROAD INTO LONG MEADOW CIRCLE, BACK INTO EDENVALE ROAD, INTO VAN RIEBECK STREET, RIGHT INTO 7TH STREET, PROCEED INTO JABULA TAXI RANK IN EDENVALE.

RETURN: FROM 7TH STREET, TURN RIGHT INTO POTGIETER STREET, USING THE SAME ROUTE AS ABOVE IN REVERSE.

7.1.1.8. RANDBURG MALL TAXI RANK @ JAN SMUTS & HENDRICK VERWOERD DRIVE (Origin), JOHANNESBURG PARK CENTRAL TAXI RANK/JACK MINCER (Destination) - GPCOJATA0340(1001L81001KS00051471)FROM RANDBURG MALL TAXI RANK AT JAN SMUTS AND HENDRICK VERWOERD AVENUES, TURN RIGHT INTO JAN SMUTS AVENUE, LEFT INTO WELLS AVENUE, PROCEED INTO MAIN AVENUE, RIGHT INTO 4TH AVENUE, PROCEED INTO 7TH AVENUE, LEFT INTO NEW TOWN AVENUE, VIA KILLARNEY, RIGHT INTO JOE SLOVO DRIVE, PROCEED INTO HOUGHTON DRIVE, RIGHT INTO LOUIS BOTHA AVENUE, TURN LEFT INTO CLAIM STREET, TURN RIGHT INTO PLEIN STREET INTO JACK MINCER/PARK CENTRAL TAXI RANK.

RETURN JOURNEY: LEFT INTO TWIST STREET, RIGHT INTO CLAREDON PLACE, THEN FOLLOW THE ROUTE AS ABOVE.

7.1.1.9. JOHANNESBURG JACK MINCER TAXI RANK (Origin), QUEENS (Parktown Estate) (Destination) -GPCOJATA0341(1001YI135KIH00058476)FROM JOHANNESBURG PARK CENTRAL / JACK MINCER TAXI RANK, LOAD, TURN RIGHT INTO TWIST STREET, TURN LEFT INTO CLARENDON PLACE, TURN LEFT INTO BOUNDARY ROAD, TURN LEFT INTO RIDGE ROAD, TURN RIGHT INTO YORK STREET, PROCEED INTO JUBILEE STREET, TURN RIGHT INTO QUEENS STREET, PROCEED TO JOHANNESBURG HOSPITAL TAXI RANK, DROP OFF AND LOAD.

RETURN ROUTE

FROM JOHANNEBSURG HOSPITAL TAXI RANK, LOAD, TURN LEFT INTO JUBILEE STREET, PROCEED AND TURN LEFT INTO RIDGE ROAD, TURN RIGHT INTO BOUNDARY ROAD, TURN RIGHT INTO WILLIES ROAD, TURN LEFT INTO CLAIM STREET, TURN RIGHT INTO PLEIN STREET, PROCEED INTO JOHANNESBURG PARK CENTRAL TAXI RANK, DROP OFF AND LOAD.

1) AOGPGP0110392 9	2 2) BM Mntungwa 5005185525080	ŚOWETO, JOH	CK B NANCEFIELD, PIMVILLE, IANNESBURG, 1809 ALEXANDRA
4) not available	New OL	TAXI ASSOCIA 5) 1 x 14 (Seating)	
6)		Gazette Number:	GPGWR273(JHB)NEW APPL (30 Mar 2017)

- 7.1.) Proposed List of Routes
- 7.1.1.) Minibus taxi-type service
- 7.1.1.1. JOHANNESBURG PARK CENTRAL TAXI RANK/JACK MINCER (Origin), RANDBURG MAIN TAXI RANK @ HOMESTEAD ROAD (Destination) - GPCOJATA0325(1001KS1001L700051457)FROM JOHANNESBURG PARK CENTRAL TAXI RANK, LEFT INTO TWIST STREET PROCEED INTO EMPIRE ROAD, RIGHT INTO JAN SMUTS AVENUE, LEFT INTO RANDBURG TAXI RANK (OFF-LOAD), BACK INTO JAN SMUTS, RIGHT INTO HENDRICK VERWOERD DRIVE, LEFT INTO HOMESTEAD TAXI RANK (OFF-LOAD), BACK INTO HENDRICK VERWOERD INTO MAIN ROAD, TURN LEFT INTO WILLIAM NICOL, INTO SLOWNS SHOPPING CENTRE, BACK INTO WILLIAM NICOL, RIGHT INTO PETER PLACE, INTO HOMESTEAD TAXI RANK. RETURN WITH THE SAME ROUTE AS ABOVE
- 7.1.1.2. JOHANNESBURG PARK CENTRAL TAXI RANK/JACK MINCER (Origin), SANDTON MAIN TAXI RANK @ 5TH STREET (Destination) - GPCOJATA0329(1001KS1001KU00051458)FROM JOHANNESBURG PARK CENTRAL TAXI RANK, LEFT INTO TWIST STREET, RIGHT CLARENDON PLACE, PROCEED TO LOUIS BOTHA, LEFT HOUGHTON DRIVE, PROCEED TO JOE SLOVO DRIVE TURN INTO RIGHT 2ND STREET, LEFT INTO WEST STREET, PROCEED INTO CENTRAL STREET, RIGHT INTO KRUGER STREET, LEFT INTO ATHOL OAKLANDS, VIA BERNAM, LEFT INTO CORLETT DRIVE, RIGHT INTO RUDD, VIA ILLOVO, INTO RIVONIA ROAD, LEFT INTO WITKOPPEN, INTO CAMBRIDGE ROAD IN PETERVALE. BACK TO SANDTON MAIN TAXI RANK AT 5TH STREET AND BACK IN THE SAME ROUTE IN REVERSE.
- 7.1.1.3. JOHANNESBURG PARK CENTRAL TAXI RANK/JACK MINCER (Origin), CENTURION TAXI RANK (Destination) -GPCOJATA0310(1001KS1001KT10051459)FROM JOHANNESBURG PARK CENTRAL TAXI RANK, LEFT INTO TWIST STREET, TURN RIGHT CLARENDON PLACE, PROCEED INTO LOUIS BOTHA AVENUE, LEFT INTO HOUGHTON DRIVE, PROCEED TO JOE SLOVO DRIVE PROCEED INTO N1 NORTH, RIGHT INTO OLIFANTSFONTEIN OFF RAMP, LEFT INTO OLD PRETORIA ROAD, RIGHT BRAKFONTEIN ROAD, PROCEED INTO HIGHVELD CBD AREA, BACK INTO OLD PRETORIA ROAD, BACK INTO OLD JOHANNESBURG ROAD, RIGHT INTO ROOIHUIS KRAAL AVE INTO THE SHOPPING COMPLEX, BACK INTO OLD JOHANNESBURG ROAD R101, RIGHT

INTO SAREL BAAND STREET, M25, PROCEED VICKI DRIVE (CICULAR), SAREL STREET (M25), RIGHT INTO OLD JOHANESSBURG ROAD, (R101), RIGHT INTO LENCHEN AVENUE, NORTH, SUID STREET, TO CENTURION EXISTING TAXI RANK AND RETURN VIA THE SAME ROUTE.

7.1.1.4. JOHANNESBURG PARK CENTRAL TAXI RANK/JACK MINCER (Origin), WATERFRONT/AVENTURA GOLF MAIN TAXI RANK (Destination) - GPCOJATA0318(1001KS1001L100051460)FROM JOHANNESBURG PARK CENTRAL TAXI RANK, LEFT INTO TWIST, PROCEED TO CLAREDON PLACE, PROCEED TO EMPIRE ROAD, RIGHT INTO JAN SMUTS, LEFT INTO REPUBLIC ROAD, LEFT INTO WATER FRONT SHOPPING CENTRE (AVENTURA GOLF MAIN TAXI RANK).

RETURN: THE SAME ROUTE IN REVERSE UP TO EMPIRE ROAD, RIGHT INTO CLAREDON PLACE, RIGHT INTO CLAIM STREET, RIGHT INTO PLEIN STREETINTO JACK MINCER TAXI RANK

7.1.1.5. JOHANNESBURG PARK CENTRAL TAXI RANK/JACK MINCER (Origin), BRYANSTON TEMPORARY ALLOCATED TAXI RANK (Destination) - GPCOJATA0317(1001KS1001L000051461)FROM JOHANNESBURG PARK CENTRAL TAXI RANK, TURN LEFT INTO TWIST STREET, INTO EMPIRE ROAD, RIGHT INTO JAN SMUTS AVENUE, RIGHT INTO WILLIAM NICOL HIGHWAY, INTO BRYANSTON SHOPPING CENTRE TEMPORARY ALLOCATED TAXI RANK AT CORNER HOBART ROAD AND WILLIAM NICOL HIGHWAY.

RETURN: INTO WILLIAM NICOL, VIA SILOWNS BACK INT WILLIAM NICOL, INTO JAN SMUTS, LEFT INTO EMPIRE, RIGHT INTO CLAIM STREET, AND RIGHT INTO PLEIN STREET INTO PARK CENTRAL.

- 7.1.1.6. JOHANNESBURG PARK CENTRAL TAXI RANK/JACK MINCER (Origin), NORWOOD BUS AND TAXI TERMINAL AT ATHOL AND HAMLIN STREET (Destination) - GPCOJATA0321(1001KS1001L300051464)FROM JOHANNESBURG PARK CENTRAL TAXI RANK/ JACK MINCER TAXI RANK, LEFT INTO TWIST STREET, INTO CLAREDON PLACE, LOUIS BOTHA, TURN LEFT INTO OSBORN DRIVE, TURN RIGHT INTO GRANT AVENUE, PROCEED INTO 6TH AVENUE, TURN RIGHT INTO NORWOOD SHOPPING CENTRE, BACK INTO 6TH AVENUE, TURN RIGHT INTO HAMLIN EXTENSION, TURN INTO BUS AND TAXI TERMINAL AT ATHOL ROAD, BACK INTO HAMLIN STREET, TURN RIGHT INTO SCOTTS STREET (OFF-LOAD & PICK UP PASSENGERS), BACK INTO HAMLIN STREET, INTO BUS & TAXI TERMINAL AND RETURN VIA THE SAME ROUTE IN REVERSE.
- 7.1.1.7. JOHANNESBURG PARK CENTRAL TAXI RANK/JACK MINCER (Origin), FOURWAYS SHOPPING CENTRE MAIN TAXI RANK (Destination) - GPCOJATA0338(1001KS1001LE00051466)FROM JOHANNESBURG PARK CENTRAL TAXI RANK/ JACK MINCER, TURN LEFT INTO TWIST STREET, TURN RIGHT INTO CLAREDON PLACE, PROCEED TO LOUIS BOTHA AVENUE, TURN LEFT INTO HOUGHTON DRIVE, PROCEED TO JOE SLOVO DRIVE, INTO N1 NORTH , PROCEED TO BEN SCHOEMAN INTO ROODEPOORT HIGHWAY, TURN LEFT R511 WILLIAM NICOL DRIVE, TURN SLOWNS SHOPPING CENTRE, BACK INTO WILLIAM NICOL, LEFT INTO KING FISCHER STREET, INTO DOUGLASDALE SHOPPING CENTRE, BACK INTO WILLIAM NICOL, TURN RIGHT INTO MONTE CASINO BULARVARD, INTO TAXI RANK AT MONTE CASINO (OFF-LOADING & PICK UP PASSENGERS), TURN LEFT INTO WITTENKOPEN ROAD, RIGHT INTO PINELOPE STREET, INTO FOURWAYS CROSSING SHOPPING CENTRE, LEFT INTO WILLIAM NICOL, INTO GRAIGAVON STREET, INTO FOURWAY SHOPPING CENTRE, OFF-LOADING PASSENGERS), PROCEED TO ROOS STREET, TURN RIGHT INTO URANIUM STREET, RIGHT INTO LONEHILL BULAVARD INTO LONHILLE SHOPPING CENTRE, INTO TAXI LOADING BAY,

RETURN JOURNEY:

TURN RIGHT INTO LONEHILLE BOULEVARD, TURN LEFT INTO MAIN ROAD LEFT INTO ZINNIA ROAD INTO CASTLE KAYALAMI. BACK INTO MAIN ROAD. TURN RIGHT INTO WITKOPPEN ROAD, RIGHT INTO WILLIAM NICOL, AND LEFT INTO GRAIGAVON INTO FOURWAYS TAXI RANK. BACK TO JOHANNESBURG USING THE SAME ROUTE.

7.1.1.8. JOHANNESBURG PARK CENTRAL TAXI RANK/JACK MINCER (Origin), SANDTON MAIN TAXI RANK @ 5TH STREET (Destination) - GPCOJATA0328(1001KS1001KU00051467)FROM JOHANNESBURG PARK CENTRAL TAXI RANK/ JACK MINCER, TURN LEFT INTO TWIST, TURN RIGHT INTO CLARENDEN PLACE, PROCEED TO LOUIS BOTHA AVENUE, LEFT INTO HOUGHTON DRIVE INTO JOE SLOVO DRIVE, TURN RIGHT INTO NEWTON ROAD, TURN LEFT WEST STREET, PROCEED STRAIGHT INTO CENTRAL STREET. TURN RIGHT INTO PRETORIA STREET VIA OAKLANDS, LEFT INTO KRUGER STREET, TURN LEFT INTO ATHOL OAKLANDS ROADS VIA BERNAM, TURN LEFT INTO CENTRAL AVENUE, TURN RIGHT INTO RIVONIA ROAD. LEFT INTO SANDTON TAXI RANK, BACK INTO RIVONIA ROAD, TURN LEFT INTO GRAYSTON DRIVE, TURN RIGHT INTO 11TH STREET IN BENMORE. VIA PARKMORE BUS AND TAXI TERMINAL , PROCEED TO PARKMORE GARDERNS, TURN RIGHT INTO OLYMPIA AVENUE, PROCEED INTO COLERAINE DRIVE TURN LEFT INTO BALLYCLARE DRIVE, RIGHT INTO RIVER CLUB SHOPPING CETRE, LFET INTO COLERAINE DRIVE, TURN LEFT INTO SUMMIT DRIVE INTO RIVERSIDE SHOPING CENTRE, BACK INTO BRYNSTON DRIVE, BACK INTO SUMMIT DRIVE VIA MORNING SHOPPING CENTRE, PROCEED TO MORNING SIDE MANOR, BACK INTO RIVONIA ROAD, RIGHT INTO RIVONIA BOULERVARD, LEFT INTO 12TH STREET, PETER VALE BACK INTO RIVONIA ROAD, LEFT INTO WITKOPEN, R564, LEFT INTO CAMBRIDGE BUSINESS PARK, INTO CAMBRIDGE ROAD INTO PETER VALE, TURN RIGHT INTO PAULSHOF PROCEED TO UMHLANGA AVENUE, LEFT INTO WITKOPEN ROAD(R564), LEFT INTO RIVONIA ROAD, PROCEED TO LEEUKOP GOLF COURSE.RETURN TO LEEUKOP ROAD INTO THE SHOPPING CENTER, INTO RIVONIA ROAD, LEFT INTO WITKOPEN, LEFT INTO NANYUKI ROAD INT SUNNINGHILL BUSINNES PARK, BACK INTO NANYUKI ROAD INTO BOLLING AVENUE, INTO GALOR MANOR, RIGHT INTO GALOR MANOR SHOPPING CENTER, BACK INTO BOLLING ROAD, STRAIGHT INTO KRAMER VILLE CBD AREA, PROCEED TO CATHRINE STREET, INTO 5TH STREET TAXI RANK IN SANDTON.

7.1.1.9. RANDBURG MALL TAXI RANK @ JAN SMUTS & HENDRICK VERWOERD DRIVE (Origin), JOHANNESBURG PARK CENTRAL TAXI RANK/JACK MINCER (Destination) - GPCOJATA0340(1001L81001KS00051471)FROM RANDBURG MALL TAXI RANK AT JAN SMUTS AND HENDRICK VERWOERD AVENUES, TURN RIGHT INTO JAN SMUTS AVENUE, LEFT INTO WELLS AVENUE, PROCEED INTO MAIN AVENUE, RIGHT INTO 4TH AVENUE, PROCEED INTO 7TH AVENUE, LEFT INTO NEW TOWN AVENUE, VIA KILLARNEY, RIGHT INTO JOE SLOVO DRIVE, PROCEED INTO HOUGHTON DRIVE, RIGHT INTO LOUIS BOTHA AVENUE, TURN LEFT INTO CLAIM STREET, TURN RIGHT INTO PLEIN STREET INTO JACK MINCER/PARK CENTRAL TAXI RANK.

RETURN JOURNEY: LEFT INTO TWIST STREET, RIGHT INTO CLAREDON PLACE, THEN FOLLOW THE ROUTE AS ABOVE.

7.1.1.1 JOHANNESBURG JACK MINCER TAXI RANK (Origin), QUEENS (Parktown Estate) (Destination) -GPCOJATA0341(1001YI135KIH00058476)FROM JOHANNESBURG PARK CENTRAL / JACK MINCER TAXI RANK, LOAD, TURN RIGHT INTO TWIST STREET, TURN LEFT INTO CLARENDON PLACE, TURN LEFT INTO BOUNDARY ROAD, TURN LEFT INTO RIDGE ROAD, TURN RIGHT INTO YORK STREET, PROCEED INTO JUBILEE STREET, TURN RIGHT INTO QUEENS STREET, PROCEED TO JOHANNESBURG HOSPITAL TAXI RANK, DROP OFF AND LOAD.

RETURN ROUTE

FROM JOHANNEBSURG HOSPITAL TAXI RANK, LOAD, TURN LEFT INTO JUBILEE STREET, PROCEED AND TURN LEFT INTO RIDGE ROAD, TURN RIGHT INTO BOUNDARY ROAD, TURN RIGHT INTO WILLIES ROAD, TURN LEFT INTO CLAIM STREET, TURN RIGHT INTO PLEIN STREET, PROCEED INTO JOHANNESBURG PARK CENTRAL TAXI RANK, DROP OFF AND LOAD.

1) AOGPGP011046 4	64 2) PM MNGADI 6205025652081	3) 31 PENDY STREET, LADYSMITH, LADYSMITH, 3370 ALEXANDRA TAXI ASSOCIATION	0
4) not available	New OL	5) 1 x 11 (Seating)	
6)		Gazette Number: GPGWR273(JHB)NEW APPL (30 Ma 2017)	ar

7.1.) Proposed List of Routes

7.1.1.) Minibus taxi-type service

- 7.1.1.1. JOHANNESBURG PARK CENTRAL TAXI RANK/JACK MINCER (Origin), RANDBURG MAIN TAXI RANK @ HOMESTEAD ROAD (Destination) - GPCOJATA0325(1001KS1001L700051457)FROM JOHANNESBURG PARK CENTRAL TAXI RANK, LEFT INTO TWIST STREET PROCEED INTO EMPIRE ROAD, RIGHT INTO JAN SMUTS AVENUE, LEFT INTO RANDBURG TAXI RANK (OFF-LOAD), BACK INTO JAN SMUTS, RIGHT INTO HENDRICK VERWOERD DRIVE, LEFT INTO HOMESTEAD TAXI RANK (OFF-LOAD), BACK INTO HENDRICK VERWOERD INTO MAIN ROAD, TURN LEFT INTO WILLIAM NICOL, INTO SLOWNS SHOPPING CENTRE, BACK INTO WILLIAM NICOL, RIGHT INTO PETER PLACE, INTO HOMESTEAD TAXI RANK. RETURN WITH THE SAME ROUTE AS ABOVE
- 7.1.1.2. JOHANNESBURG PARK CENTRAL TAXI RANK/JACK MINCER (Origin), SANDTON MAIN TAXI RANK @ 5TH STREET (Destination) - GPCOJATA0329(1001KS1001KU00051458)FROM JOHANNESBURG PARK CENTRAL TAXI RANK, LEFT INTO TWIST STREET, RIGHT CLARENDON PLACE, PROCEED TO LOUIS BOTHA, LEFT HOUGHTON DRIVE, PROCEED TO JOE SLOVO DRIVE TURN INTO RIGHT 2ND STREET, LEFT INTO WEST STREET, PROCEED INTO CENTRAL STREET, RIGHT INTO KRUGER STREET, LEFT INTO ATHOL OAKLANDS, VIA BERNAM, LEFT INTO CORLETT DRIVE, RIGHT INTO RUDD, VIA ILLOVO, INTO RIVONIA ROAD, LEFT INTO WITKOPPEN, INTO CAMBRIDGE ROAD IN PETERVALE. BACK TO SANDTON MAIN TAXI RANK AT 5TH STREET AND BACK IN THE SAME ROUTE IN REVERSE.

7.1.1.3. JOHANNESBURG PARK CENTRAL TAXI RANK/JACK MINCER (Origin), WATERFRONT/AVENTURA GOLF MAIN TAXI RANK (Destination) - GPCOJATA0318(1001KS1001L100051460)FROM JOHANNESBURG PARK CENTRAL TAXI RANK, LEFT INTO TWIST, PROCEED TO CLAREDON PLACE, PROCEED TO EMPIRE ROAD, RIGHT INTO JAN SMUTS, LEFT INTO REPUBLIC ROAD, LEFT INTO WATER FRONT SHOPPING CENTRE (AVENTURA GOLF MAIN TAXI RANK).

RETURN: THE SAME ROUTE IN REVERSE UP TO EMPIRE ROAD, RIGHT INTO CLAREDON PLACE, RIGHT INTO CLAIM STREET, RIGHT INTO PLEIN STREETINTO JACK MINCER TAXI RANK

7.1.1.4. JOHANNESBURG PARK CENTRAL TAXI RANK/JACK MINCER (Origin), BRYANSTON TEMPORARY ALLOCATED TAXI RANK (Destination) - GPCOJATA0317(1001KS1001L000051461)FROM JOHANNESBURG PARK CENTRAL TAXI RANK, TURN LEFT INTO TWIST STREET, INTO EMPIRE ROAD, RIGHT INTO JAN SMUTS AVENUE, RIGHT INTO WILLIAM NICOL HIGHWAY, INTO BRYANSTON SHOPPING CENTRE TEMPORARY ALLOCATED TAXI RANK AT CORNER HOBART ROAD AND WILLIAM NICOL HIGHWAY.

RETURN: INTO WILLIAM NICOL, VIA SILOWNS BACK INT WILLIAM NICOL, INTO JAN SMUTS, LEFT INTO EMPIRE, RIGHT INTO CLAIM STREET, AND RIGHT INTO PLEIN STREET INTO PARK CENTRAL.

- 7.1.1.5. JOHANNESBURG PARK CENTRAL TAXI RANK/JACK MINCER (Origin), NORWOOD BUS AND TAXI TERMINAL AT ATHOL AND HAMLIN STREET (Destination) - GPCOJATA0321(1001KS1001L300051464)FROM JOHANNESBURG PARK CENTRAL TAXI RANK/ JACK MINCER TAXI RANK, LEFT INTO TWIST STREET, INTO CLAREDON PLACE, LOUIS BOTHA, TURN LEFT INTO OSBORN DRIVE, TURN RIGHT INTO GRANT AVENUE, PROCEED INTO 6TH AVENUE, TURN RIGHT INTO NORWOOD SHOPPING CENTRE, BACK INTO 6TH AVENUE, TURN RIGHT INTO HAMLIN EXTENSION, TURN INTO BUS AND TAXI TERMINAL AT ATHOL ROAD, BACK INTO HAMLIN STREET, TURN RIGHT INTO SCOTTS STREET (OFF-LOAD & PICK UP PASSENGERS), BACK INTO HAMLIN STREET, INTO BUS & TAXI TERMINAL AND RETURN VIA THE SAME ROUTE IN REVERSE.
- 7.1.1.6. JOHANNESBURG PARK CENTRAL TAXI RANK/JACK MINCER (Origin), FOURWAYS SHOPPING CENTRE MAIN TAXI RANK (Destination) - GPCOJATA0338(1001KS1001LE00051466)FROM JOHANNESBURG PARK CENTRAL TAXI RANK/ JACK MINCER, TURN LEFT INTO TWIST STREET, TURN RIGHT INTO CLAREDON PLACE, PROCEED TO LOUIS BOTHA AVENUE, TURN LEFT INTO HOUGHTON DRIVE, PROCEED TO JOE SLOVO DRIVE, INTO N1 NORTH, PROCEED TO BEN SCHOEMAN INTO ROODEPOORT HIGHWAY, TURN LEFT R511 WILLIAM NICOL DRIVE, TURN SLOWNS SHOPPING CENTER, BACK INTO WILLIAM NICOL, LEFT INTO KING FISCHER STREET, INTO DOUGLASDALE SHOPPING CENTRE, BACK INTO WILLIAM NICOL, TURN RIGHT INTO MONTE CASINO BULARVARD, INTO TAXI RANK AT MONTE CASINO (OFF-LOADING & PICK UP PASSENGERS), TURN LEFT INTO WITTENKOPEN ROAD, RIGHT INTO PINELOPE STREET, INTO FOURWAYS CROSSING SHOPPING CENTRE, LEFT INTO WILLIAM NICOL, INTO GRAIGAVON STREET, INTO FOURWAY SHOPPING CENTRE, BULAVARD INTO LONHILLE SHOPPING CENTRE, INTO TAXI LOADING BAY,

RETURN JOURNEY:

TURN RIGHT INTO LONEHILLE BOULEVARD, TURN LEFT INTO MAIN ROAD LEFT INTO ZINNIA ROAD INTO CASTLE KAYALAMI. BACK INTO MAIN ROAD. TURN RIGHT INTO WITKOPPEN ROAD, RIGHT INTO WILLIAM NICOL, AND LEFT INTO GRAIGAVON INTO FOURWAYS TAXI RANK. BACK TO JOHANNESBURG USING THE SAME ROUTE.

7.1.1.7. JOHANNESBURG PARK CENTRAL TAXI RANK/JACK MINCER (Origin), SANDTON MAIN TAXI RANK @ 5TH STREET (Destination) - GPCOJATA0328(1001KS1001KU00051467)FROM JOHANNESBURG PARK CENTRAL TAXI RANK/ JACK MINCER, TURN LEFT INTO TWIST, TURN RIGHT INTO CLARENDEN PLACE, PROCEED TO LOUIS BOTHA AVENUE, LEFT INTO HOUGHTON DRIVE INTO JOE SLOVO DRIVE, TURN RIGHT INTO NEWTON ROAD, TURN LEFT WEST STREET, PROCEED STRAIGHT INTO CENTRAL STREET. TURN RIGHT INTO PRETORIA STREET VIA OAKLANDS, LEFT INTO KRUGER STREET, TURN LEFT INTO ATHOL OAKLANDS ROADS VIA BERNAM, TURN LEFT INTO CENTRAL AVENUE, TURN RIGHT INTO RIVONIA ROAD. LEFT INTO SANDTON TAXI RANK, BACK INTO RIVONIA ROAD, TURN LEFT INTO GRAYSTON DRIVE, TURN RIGHT INTO 11TH STREET IN BENMORE. VIA PARKMORE BUS AND TAXI TERMINAL , PROCEED TO PARKMORE GARDERNS, TURN RIGHT INTO OLYMPIA AVENUE, PROCEED INTO COLERAINE DRIVE TURN LEFT INTO BALLYCLARE DRIVE, RIGHT INTO RIVER CLUB SHOPPING CETRE, LFET INTO COLERAINE DRIVE, TURN LEFT INTO SUMMIT DRIVE INTO RIVERSIDE SHOPING CENTRE, BACK INTO BRYNSTON DRIVE, BACK INTO SUMMIT DRIVE INTO SHOPPING CENTRE, PROCEED TO MORNING SIDE MANOR, BACK INTO RIVONIA ROAD, RIGHT INTO RIVONIA BOULERVARD, LEFT INTO 12TH STREET, PETER VALE BACK INTO RIVONIA ROAD, LEFT INTO WITKOPEN, R564, LEFT INTO CAMBRIDGE BUSINESS PARK, INTO CAMBRIDGE ROAD INTO PETER VALE, TURN RIGHT INTO PAULSHOF PROCEED TO UMHLANGA AVENUE, LEFT INTO WITKOPEN ROAD(R564), LEFT INTO RIVONIA ROAD, PROCEED TO LEEUKOP GOLF COURSE. RETURN TO LEEUKOP ROAD INTO THE SHOPPING CENTER, INTO RIVONIA ROAD, LEFT INTO WITKOPEN, LEFT INTO NANYUKI ROAD INTO SUNNINGHILL BUSINNES PARK, BACK INTO NANYUKI ROAD INTO BOLLING AVENUE, INTO GALOR MANOR, RIGHT INTO GALOR MANOR SHOPPING CENTER, BACK INTO BOLLING ROAD, STRAIGHT INTO KRAMER VILLE CBD AREA, PROCEED TO CATHRINE STREET, INTO 5TH STREET TAXI RANK IN SANDTON.

7.1.1.8. RANDBURG MALL TAXI RANK @ JAN SMUTS & HENDRICK VERWOERD DRIVE (Origin), JOHANNESBURG PARK CENTRAL TAXI RANK/JACK MINCER (Destination) - GPCOJATA0340(1001L81001KS00051471)FROM RANDBURG MALL TAXI RANK AT JAN SMUTS AND HENDRICK VERWOERD AVENUES, TURN RIGHT INTO JAN SMUTS AVENUE, LEFT INTO WELLS AVENUE, PROCEED INTO MAIN AVENUE, RIGHT INTO 4TH AVENUE, PROCEED INTO 7TH AVENUE, LEFT INTO NEW TOWN AVENUE, VIA KILLARNEY, RIGHT INTO JOE SLOVO DRIVE, PROCEED INTO HOUGHTON DRIVE, RIGHT INTO LOUIS BOTHA AVENUE, TURN LEFT INTO CLAIM STREET, TURN RIGHT INTO PLEIN STREET INTO JACK MINCER/PARK CENTRAL TAXI RANK.

RETURN JOURNEY: LEFT INTO TWIST STREET, RIGHT INTO CLAREDON PLACE, THEN FOLLOW THE ROUTE AS ABOVE.

7.1.1.9. SANDTON MAIN TAXI RANK @ 5TH STREET (Origin), BELLE OMBRE BUS AND TAXI TERMINUS (Destination) -GPCOJATA0311(1001KU1001KK10051472)FROM SANDTON MAIN TAXI RANK AT 5TH STREET, INTO KATHRINE STREET TURN RIGHT INTO MARLBORO DRIVE, TURN LEFT INTO N1 NORTH PROCEED INTO POTGIETER STREET, INTO BELLE OMBRE TAXI AND BUS AND TERMINALS.

RETURN JOURNEY : INTO SCHUBART AND INTO N1 NO SOUTH, TURN LEFT INTO ROODEPOORT HIGHWAY, TURN LEFT INTO RIVONIA OFF-RAMP INTO RIVONIA ROAD VIA RIVONIA MORNING SIDE , TURN RIGHT INTO SANDTON TAXI RANK.

7.1.1.1 JOHANNESBURG JACK MINCER TAXI RANK (Origin), QUEENS (Parktown Estate) (Destination) -GPCOJATA0341(1001YI135KIH00058476)FROM JOHANNESBURG PARK CENTRAL / JACK MINCER TAXI RANK, LOAD, TURN RIGHT INTO TWIST STREET, TURN LEFT INTO CLARENDON PLACE, TURN LEFT INTO BOUNDARY ROAD, TURN LEFT INTO RIDGE ROAD, TURN RIGHT INTO YORK STREET, PROCEED INTO JUBILEE STREET, TURN RIGHT INTO QUEENS STREET, PROCEED TO JOHANNESBURG HOSPITAL TAXI RANK, DROP OFF AND LOAD.

RETURN ROUTE FROM JOHANNEBSURG HOSPITAL TAXI RANK, LOAD, TURN LEFT INTO JUBILEE STREET, PROCEED AND TURN LEFT INTO RIDGE ROAD, TURN RIGHT INTO BOUNDARY ROAD, TURN RIGHT INTO WILLIES ROAD, TURN LEFT INTO CLAIM STREET, TURN RIGHT INTO PLEIN STREET, PROCEED INTO JOHANNESBURG PARK CENTRAL TAXI RANK, DROP OFF AND LOAD.

1) AOGPGP0110494 2) MP 4	MTSHALI 6907095466082	, , ,	ORGEGOCH, JOHANNESBURG, 2001 AXI ASSOCIATION
4) not available New O)L	5) 1 x 14 (Seating)	
6)		Gazette Number:	GPGWR273(JHB)NEW APPL (30 Mar
			2017)

- 7.1.) Proposed List of Routes
- 7.1.1.) Minibus taxi-type service
- 7.1.1.1. ALEXANDRA MAIN TAXI RANK @ 15TH AVENUE (Origin), SANDTON MAIN TAXI RANK @ 5TH STREET (Destination) - GPCOJATA0331(1001KI1001KU00051436)FROM ALEXANDRA MAIN TAXI RANK @ 15TH AVENUE, TURN RIGHT INTO ROOSEVELDT, RIGHT INTO WATT STREET, INTO PAN AFRICA TAXI RANK, LEFT INTO 3RD STREET, TURN RIGHT INTO WATT STREET, LEFT INTO MAIN PRETORIA ROAD, TURN RIGHT ARKWRITE ROAD, PROCEED TO GRAYSTON DRIVE, TURN LEFT INTO KATHERINE STREET, TURN RIGHT INTO 5TH STREET TAXI RANK, LEFT INTO RIVONIA ROAD, TURN LEFT INTO WEST STREET, LEFT INTO GRAYSTON DRIVE, TURN RIGHT INTO 11TH AVENUE IN BENMORE, PROCEED INTO PARKMORE BUS TAXI TERMINALS, PROCEED TO PARKMORE GARDEN, TURN RIGHT INTO OLYMPIA AVENUE, PROCEED INTO CALORAIN DRIVE, TURN LEFT INTO BALLYCLARE DRIVE, RIGHT INTO RIVER CLUB SHOPPING CEBTRE, BACK INTO COLORANE DRIVE, LEFT INTO SUMMIT DRIVE, INTO BRYANSTON, TURN RIGHT INTO RIVERSIDE SHOPPING CENTRE, BACK INTO BRYNSTON DRIVE, INTO BRYNSTON SHOPPING CENTRE, BACK INTO BRYSTON DRIVE, INTO SUMMIT DIVE, INTO MORNING SIDE SHOPPING CENTRE, LEFT INTO RIVONIA ROAD VI AMORNING SIDE MANOR, INO RIVONIA BOULEVARD, BACK TO RIVONIA ROAD, LEFT INTO 12TH AVENUE, INTO PAULSHOF, BACK INTO WITKOPEN

ROAD, TURN LEFT IN WILLIAM NICOL INOT MONTECASINO BOULEVARD, BACK IN WILLIAM NICOL DRIVE, VIA SLOWNS SHOPPING CENTER, BACK INTO WILLIAM NICOL, LEFT INTO KING FISHER STREET, PROCEED INTO DOUGLAS SHOPPING CENTRE, BACK INTO WILLIAM NICOL, LEFT INTO FOURWAY SHOPPING CENTRE, BACK INTO WILLIAM NICOL VIA FOURWAYS GARDEN VIA LONEHILL SHOPPING CENTRE, BACK INTO MAIN ROAD, LEFT INTO WITKOPEN, LEFT INTO SUNNINGHILL BUSINESS PARK, TURN BACK WITH NANYUKA STREET INTO BOWLING STREET INTO GALOR MANOR, INTO GALOR MANOR SHOPPING CENTRE, LEFT INTO KELVIN DRIVE, INTO WOODMEAD SHOPPING CENTRE, LEFT INTO MAIN PRETORIA ROAD, INTO GINTE, INTO KELVIN SHOPPING CENTRE, BACK INTO MAIN PRETORIA, INTO BOWLING STREET, INTO KELVIN SHOPPING CENTRE, BACK INTO MAIN PRETORIA, INTO WOODLANDS DRIVE, LEFT INTO BOWLING STREET, INTO KRAMERVILLE CBD AREA, INTO CATHRINE STREET, RIGHT INTO 5TH STREET TAXI RANK

RETURN WITH THE SAME ROUTE AS ABOVE IN REVERSE

- 7.1.1.2. ALEXANDRA MAIN TAXI RANK @ 15TH AVENUE (Origin), REEDS SHOPPING CENTRE IN ROOIHUISKRAAL (Destination) - GPCOJATA0303(1001KI1001KL10051454)FROM ALEXANDRA MAIN TAXI RANK AT 15TH AVENUE, TURN RIGHT INTO ROOSEVELT, TURN LEFT INTO WATT STREET VIA PAN AFRICA TAXI RANK, BACK INTO WATT STREET, TURN RIGHT INTO MAIN PRETORIA ROAD, TURN LEFT INTO MALBORO AVENUE, TURN RIGHT INTO N1 NORTH, TURN LEFT INTO ROOI HUISKRAAL OFF RAMP (121) OLD JOHANNESBURG ROAD (R101), TURN LEFT INTO UITSIG AVENUE, TURN LEFT INTO ROOI HUISKRAAL AVENUE, THE REEDS MALL TAXI RANK AND RETURN VIA THE SAME ROUTE IN REVERSE.
- 7.1.1.3. MIDRAND MAIN TAXI RANK @ HALFWAY HOUSE (Origin), CENTURION TAXI RANK (Destination) -GPCOJATA0305(1001KN1001KT10051455)FROM HALFWAY TAXI RANK, RIGHT INTO OLD PRETORIA MAIN ROAD , RIGHT INTO BRAKFONTEIN ROAD, BACK INTO OLD JOHANNESBURG ROAD (R101), RIGHT INTO ROOIHUISKRAAL AVENUE INTO SHOPPING CENTRE , BACK INTO OLD JOHANNESBURG ROAD, RIGHT INTO SAREL BAARD STREET (M25), DROP OFF AND PICK UP AT VICKI DRIVE (CICULAR), BACK INTO SAREL STREET (M25), RIGHT INTO OLD JOHANNESBURG ROAD (R101), RIGHT INTO LENCHEN-AVENUE, PROCCED INTO LENCHEN-AVENUE NORTH, PROCEED INTO SUID STREET, LEFT INTO THE BUS AND TAXI TERMINAL IN CENTURION AND RETURN VIA THE SAME ROUTE IN REVERSE.
- 7.1.1.4. JOHANNESBURG PARK CENTRAL TAXI RANK/JACK MINCER (Origin), LIMBRO PARK BUSINESS CENTRE TEMPORARY ALLOCATED TAXI RANK (Destination) - GPCOJATA0332(1001KS1001KW00051456)FROM JCK MINCER PARK CENTRAL TAXI RANK, TURN LEFT INTO TWIST, TURN RIGHT INTO CLARANDON PLACE, PROCEED INTO LOUI BOTHA AVE, TURN RIGHT INTO HATHON STREET, TURNLEFT INTO JOSEPH STREET, TURN RIGHT INTO ATHOL, TURN LEFT INTO JHB ROAD, TURN LEFT MODDERFONTEIN ROAD, TURN LEFT WORDSWORTH STREET, TURN RIGHT INTO SHAKESPEAR STREET,
- 7.1.1.5. JOHANNESBURG PARK CENTRAL TAXI RANK/JACK MINCER (Origin), RANDBURG MAIN TAXI RANK @ HOMESTEAD ROAD (Destination) - GPCOJATA0325(1001KS1001L700051457)FROM JOHANNESBURG PARK CENTRAL TAXI RANK, LEFT INTO TWIST STREET PROCEED INTO EMPIRE ROAD, RIGHT INTO JAN SMUTS AVENUE, LEFT INTO RANDBURG TAXI RANK (OFF-LOAD), BACK INTO JAN SMUTS, RIGHT INTO HENDRICK VERWOERD DRIVE, LEFT INTO HOMESTEAD TAXI RANK (OFF-LOAD), BACK INTO HENDRICK VERWOERD INTO MAIN ROAD, TURN LEFT INTO WILLIAM NICOL, INTO SLOWNS SHOPPING CENTRE, BACK INTO WILLIAM NICOL, RIGHT INTO PETER PLACE, INTO HOMESTEAD TAXI RANK. RETURN WITH THE SAME ROUTE AS ABOVE
- 7.1.1.6. JOHANNESBURG PARK CENTRAL TAXI RANK/JACK MINCER (Origin), SANDTON MAIN TAXI RANK @ 5TH STREET (Destination) - GPCOJATA0329(1001KS1001KU00051458)FROM JOHANNESBURG PARK CENTRAL TAXI RANK, LEFT INTO TWIST STREET, RIGHT CLARENDON PLACE, PROCEED TO LOUIS BOTHA, LEFT HOUGHTON DRIVE, PROCEED TO JOE SLOVO DRIVE TURN INTO RIGHT 2ND STREET, LEFT INTO WEST STREET, PROCEED INTO CENTRAL STREET, RIGHT INTO KRUGER STREET, LEFT INTO ATHOL OAKLANDS, VIA BERNAM, LEFT INTO CORLETT DRIVE, RIGHT INTO RUDD, VIA ILLOVO, INTO RIVONIA ROAD, LEFT INTO WITKOPPEN, INTO CAMBRIDGE ROAD IN PETERVALE. BACK TO SANDTON MAIN TAXI RANK AT 5TH STREET AND BACK IN THE SAME ROUTE IN REVERSE.
- 7.1.1.7. JOHANNESBURG PARK CENTRAL TAXI RANK/JACK MINCER (Origin), CENTURION TAXI RANK (Destination) -GPCOJATA0310(1001KS1001KT10051459)FROM JOHANNESBURG PARK CENTRAL TAXI RANK, LEFT INTO TWIST STREET,TURN RIGHT CLARENDON PLACE, PROCEED INTO LOUIS BOTHA AVENUE, LEFT INTO

HOUGHTON DRIVE, PROCEED TO JOE SLOVO DRIVE PROCEED INTO N1 NORTH, RIGHT INTO OLIFANTSFONTEIN OFF RAMP, LEFT INTO OLD PRETORIA ROAD, RIGHT BRAKFONTEIN ROAD, PROCEED INTO HIGHVELD CBD AREA, BACK INTO OLD PRETORIA ROAD, BACK INTO OLD JOHANESSBURG ROAD, RIGHT INTO ROOIHUIS KRAAL AVE INTO THE SHOPPING COMPLEX, BACK INTO OLD JOHANNESBURG ROAD R101, RIGHT INTO SAREL BAAND STREET, M25, PROCEED VICKI DRIVE (CICULAR), SAREL STREET (M25), RIGHT INTO OLD JOHANESSBURG ROAD, (R101), RIGHT INTO LENCHEN AVENUE, NORTH, SUID STREET, TO CENTURION EXISTING TAXI RANK AND RETURN VIA THE SAME ROUTE.

7.1.1.8. JOHANNESBURG PARK CENTRAL TAXI RANK/JACK MINCER (Origin), WATERFRONT/AVENTURA GOLF MAIN TAXI RANK (Destination) - GPCOJATA0318(1001KS1001L100051460)FROM JOHANNESBURG PARK CENTRAL TAXI RANK, LEFT INTO TWIST, PROCEED TO CLAREDON PLACE, PROCEED TO EMPIRE ROAD, RIGHT INTO JAN SMUTS, LEFT INTO REPUBLIC ROAD, LEFT INTO WATER FRONT SHOPPING CENTRE (AVENTURA GOLF MAIN TAXI RANK).

RETURN: THE SAME ROUTE IN REVERSE UP TO EMPIRE ROAD, RIGHT INTO CLAREDON PLACE, RIGHT INTO CLAIM STREET, RIGHT INTO PLEIN STREETINTO JACK MINCER TAXI RANK

7.1.1.9. JOHANNESBURG PARK CENTRAL TAXI RANK/JACK MINCER (Origin), BRYANSTON TEMPORARY ALLOCATED TAXI RANK (Destination) - GPCOJATA0317(1001KS1001L000051461)FROM JOHANNESBURG PARK CENTRAL TAXI RANK, TURN LEFT INTO TWIST STREET, INTO EMPIRE ROAD, RIGHT INTO JAN SMUTS AVENUE, RIGHT INTO WILLIAM NICOL HIGHWAY, INTO BRYANSTON SHOPPING CENTRE TEMPORARY ALLOCATED TAXI RANK AT CORNER HOBART ROAD AND WILLIAM NICOL HIGHWAY.

RETURN: INTO WILLIAM NICOL, VIA SILOWNS BACK INT WILLIAM NICOL, INTO JAN SMUTS, LEFT INTO EMPIRE, RIGHT INTO CLAIM STREET, AND RIGHT INTO PLEIN STREET INTO PARK CENTRAL.

- 7.1.1.1 JOHANNESBURG PARK CENTRAL TAXI RANK/JACK MINCER (Origin), LIMBRO PARK BUSINESS CENTRE TEMPORARY ALLOCATED TAXI RANK (Destination) - GPCOJATA0313(1001KS1001KW00051462)FROM JOHANNESBURG PARK CENTRAL TAXI RANK, TURN RIGHT INTO TWIST, CLAREDON PLACE, LOUIS BOTHA AVENUE, RIGHT INTO DUNNATOR, HATHORN, LEFT VILJOEN, JOSEPH AVENUE, ATHOL, JOHANESSBURG ROAD. LEFT INTO 2ND STREET, CORLET DRIVE, VAN DER LINDE, CANNING ROAD, MAIN ROAD, SHAKESPEARE ROAD, RIGHT VICTORIA ROAD, LEFT INTO SHERDIDAN ROAD, RIGHT INTO LONDON ROAD, LEFT INTO 1ST ROAD, LEFT INTO 2ND AVENUE, RIGHT INTO 3RD ROAD, LEFT INTO MALBORO ROAD, RIGHT INTO LIMBRO PARK BUSINESS CENTRE TEMPORARY ALLOCATED TAXI RANK AND RETURN WITH THE SAME ROUTE IN REVERSE.
- 7.1.1.1 JOHANNESBURG PARK CENTRAL TAXI RANK/JACK MINCER (Origin), MIDRAND MAIN TAXI RANK @ HALFWAY HOUSE (Destination) - GPCOJATA0339(1001KS1001KN00051463)FROM JOHANNESBURG PARK CENTRAL TAXI RANK/ JACK MINCER IN NOORD STREET INTO TWIST STREET, INTO CLARENDON PLACE, INTO LOUIS BOTHA AVENUE, INTO HOUGHTON DRIVE, INTO N1 NORTH. RIGHT MALBORO DRIVE, LEFT INTO MAIN PRETORIA ROAD VIA KELVIN, RIGHT INTO GIBSON DRIVE, INTO BUCCLEUCH SHOPPING CENTRE, BACK INTO MAIN PRETORIA ROAD, RIGHT INTO WOODMEAD DRIVE, RIGHT INTO WOODMEAD SHOPPING CENTRE (OFF-LOAD & PICK-UP PASSENGERS), BACK INTO WOODMEAD DRIVE, TURN RIGHT INTO R564, WOODMEAD NORTH, TURN LEFT INTO MAIN PRETORIA ROAD, TURN LEFT INTO ALLANDALE DRIVE, TURN RIGHT INTO BEKKER STREET, INTO WATERFALL PARK (OFF-LOAD & PICK-UP PASSENGERS), PROCEED INTO VORNA VALLEY SHOPPING CENTRE, BACK INTO LEVER ROAD, PROCEED TO HALFWAY SHOPPING CENTRE, BACK TO LEVER ROAD, INTO MIDWAY SHOPPING CENTRE, PROCEED TO SUPER SPAR SHOPPING CENTRE, PROCEED TO CARLSWALD SURBURB, BACK INTO LEVER ROAD, PROCEED TO MIDWAY SHOPPING CENTRE, PROCEED INTO VODA WORLD, THEN PROCEED TO NOORDWYK SHOPPING CENTRE, BACK INTO LEVER ROAD, INTO LE ROUX AVE, VIA CENETARY CENTRE, INTO GRAND CENTRAL (OFF-LOAD & PICK UP PASSENGERS), BACK INTO RICHARDS AVENUE, VIA GALLAGER ESTATE, TURN INTO MAIN PRETORIA ROAD, INTO HALFWAY HOUSE TAXI RANK. TURN RIGHT INTO MAIN PRETORIA ROAD VIA CROWTHRONE, BACK INTO MAIN PRETORIA ROAD, INTO COOPERATE PARK INDUSTRY, BACK TO PRETORIA ROAD INTO COOPERATES PARK NORTH, TURN RIGHT INTO SAMRAND PARK, TURN LEFT INTO OLIEVENHOUTBOSCH VIA KOSMOSDAL INDUSTRY (PICK UP & OFF-LOAD), INTO SAMRAND INDUSTRIAL AREA, BACK WITH THE SAME ROUTE TO JOHANNESBURG IN REVERSE.
- 7.1.1.1 JOHANNESBURG PARK CENTRAL TAXI RANK/JACK MINCER (Origin), NORWOOD BUS AND TAXI TERMINAL AT ATHOL AND HAMLIN STREET (Destination) - GPCOJATA0321(1001KS1001L300051464)FROM JOHANNESBURG PARK CENTRAL TAXI RANK/ JACK MINCER TAXI RANK, LEFT INTO TWIST STREET, INTO CLAREDON PLACE, LOUIS BOTHA, TURN LEFT INTO OSBORN DRIVE, TURN RIGHT INTO GRANT AVENUE, PROCEED INTO 6TH AVENUE, TURN RIGHT INTO NORWOOD SHOPPING CENTRE, BACK INTO 6TH AVENUE, TURN RIGHT INTO HAMLIN EXTENSION, TURN INTO BUS AND TAXI TERMINAL AT ATHOL ROAD, BACK INTO HAMLIN STREET, TURN RIGHT INTO SCOTTS STREET (OFF-LOAD & PICK UP PASSENGERS), BACK INTO HAMLIN STREET, INTO BUS & TAXI TERMINAL AND RETURN VIA THE SAME ROUTE IN REVERSE.

7.1.1.1 JOHANNESBURG PARK CENTRAL TAXI RANK/JACK MINCER (Origin), MODDERFONTEIN BUS AND TAXI TERMINUS (Destination) - GPCOJATA0322(1001KS1001L400051465)FROM JOHANNESBURG PARK CENTRAL TAXI RANK/ JACK MINCER, TURN LEFT INTO TWIST STREET AND TURN RIGHT INTO CLARENDON PLACE JOINING LOUIS BOTHA AVENUE. PROCEEDING TO ORANGE GROVE AND RIGHT INTO DUNNATOR STREET, LEFT INTO HATHORN STREET STRAIGHT INTO GEORGE AVENUE AND RIGHT INTO CLUB STREET, RIGHT INTO 8TH AVENUE, RIGHT INTO 4TH STREET, TURN LEFT INTO VAN RIEBEECK IN EDENVALE AND PROCEED WITH VAN RIEBEECK STREET, TURN RIGHT INTO GREENSTONE SHOPPING CENTRE, BACK INTO EDENVALE ROAD THEN PROCEED LONGMEADOW BUSSINESS PARK (OFF-LOAD AND LOAD PASSENGERS AT EAST CIRCLE), TURN LEFT INTO MODDERFONTEIN ROAD, (R25), CURVE LEFT INTO JOHANNESBURG ROAD, PROCEEDING INTO CANRENARY STREET, LEFT HIGH STREET, LEFT AGAIN INTO BLOEMFONTEIN AVENUE, UP TO MODDERFONTEIN BUS AND TAXI TERMINUS.

RETURN JOURNEY: BACK INTO BLOEFONTEIN AVENUE, INTO GEORGE STREET, RIGHT INTO MODDERFONTEIN ROAD (R25) CIRCLE, INTO FOUNDERS VIEW BUSINESS INDUSTRY, BACK INTO MODDERFONTEIN ROAD (R25) INTO THE SAME ROUTE DESCRIBED ABOVE TO JOHANNESBURG.

7.1.1.1 JOHANNESBURG PARK CENTRAL TAXI RANK/JACK MINCER (Origin), FOURWAYS SHOPPING CENTRE MAIN TAXI RANK (Destination) - GPCOJATA0338(1001KS1001LE00051466)FROM JOHANNESBURG PARK CENTRAL TAXI RANK/ JACK MINCER, TURN LEFT INTO TWIST STREET, TURN RIGHT INTO CLAREDON PLACE, PROCEED TO LOUIS BOTHA AVENUE, TURN LEFT INTO HOUGHTON DRIVE, PROCEED TO JOE SLOVO DRIVE, INTO N1 NORTH, PROCEED TO BEN SCHOEMAN INTO ROODEPOORT HIGHWAY, TURN LEFT R511 WILLIAM NICOL DRIVE, TURN SLOWNS SHOPPING CENTER, BACK INTO WILLIAM NICOL, LEFT INTO KING FISCHER STREET, INTO DOUGLASDALE SHOPPING CENTRE, BACK INTO WILLIAM NICOL, TURN RIGHT INTO MONTE CASINO BULARVARD, INTO TAXI RANK AT MONTE CASINO (OFF-LOADING & PICK UP PASSENGERS), TURN LEFT INTO WITTENKOPEN ROAD, RIGHT INTO PINELOPE STREET, INTO FOURWAYS CROSSING SHOPPING CENTRE, LEFT INTO WILLIAM NICOL, INTO GRAIGAVON STREET, INTO FOURWAY SHOPPING CENTRE, BULAVARD INTO LONHILLE SHOPPING CENTRE, TURN RIGHT INTO URANIUM STREET, RIGHT INTO LONEHILL BULAVARD INTO LONHILLE SHOPPING CENTRE, INTO TAXI LOADING BAY,

RETURN JOURNEY:

TURN RIGHT INTO LONEHILLE BOULEVARD, TURN LEFT INTO MAIN ROAD LEFT INTO ZINNIA ROAD INTO CASTLE KAYALAMI. BACK INTO MAIN ROAD. TURN RIGHT INTO WITKOPPEN ROAD, RIGHT INTO WILLIAM NICOL, AND LEFT INTO GRAIGAVON INTO FOURWAYS TAXI RANK. BACK TO JOHANNESBURG USING THE SAME ROUTE.

- 7.1.1.1 JOHANNESBURG PARK CENTRAL TAXI RANK/JACK MINCER (Origin), SANDTON MAIN TAXI RANK @ 5TH STREET (Destination) - GPCOJATA0328(1001KS1001KU00051467)FROM JOHANNESBURG PARK CENTRAL TAXI RANK/ JACK MINCER, TURN LEFT INTO TWIST, TURN RIGHT INTO CLARENDEN PLACE, PROCEED TO LOUIS BOTHA AVENUE, LEFT INTO HOUGHTON DRIVE INTO JOE SLOVO DRIVE, TURN RIGHT INTO NEWTON ROAD, TURN LEFT WEST STREET, PROCEED STRAIGHT INTO CENTRAL STREET. TURN RIGHT INTO PRETORIA STREET VIA OAKLANDS, LEFT INTO KRUGER STREET, TURN LEFT INTO ATHOL OAKLANDS ROADS VIA BERNAM, TURN LEFT INTO CENTRAL AVENUE, TURN RIGHT INTO RIVONIA ROAD. LEFT INTO SANDTON TAXI RANK, BACK INTO RIVONIA ROAD, TURN LEFT INTO GRAYSTON DRIVE, TURN RIGHT INTO 11TH STREET IN BENMORE. VIA PARKMORE BUS AND TAXI TERMINAL , PROCEED TO PARKMORE GARDERNS, TURN RIGHT INTO OLYMPIA AVENUE, PROCEED INTO COLERAINE DRIVE TURN LEFT INTO BALLYCLARE DRIVE, RIGHT INTO RIVER CLUB SHOPPING CETRE, LFET INTO COLERAINE DRIVE, TURN LEFT INTO SUMMIT DRIVE INTO RIVERSIDE SHOPING CENTRE, BACK INTO BRYNSTON DRIVE, BACK INTO SUMMIT DRIVE VIA MORNING SHOPPING CENTRE, PROCEED TO MORNING SIDE MANOR, BACK INTO RIVONIA ROAD, RIGHT INTO RIVONIA BOULERVARD, LEFT INTO 12TH STREET, PETER VALE BACK INTO RIVONIA ROAD, LEFT INTO WITKOPEN, R564, LEFT INTO CAMBRIDGE BUSINESS PARK, INTO CAMBRIDGE ROAD INTO PETER VALE, TURN RIGHT INTO PAULSHOF PROCEED TO UMHLANGA AVENUE, LEFT INTO WITKOPEN ROAD(R564), LEFT INTO RIVONIA ROAD, PROCEED TO LEEUKOP GOLF COURSE.RETURN TO LEEUKOP ROAD INTO THE SHOPPING CENTER, INTO RIVONIA ROAD, LEFT INTO WITKOPEN, LEFT INTO NANYUKI ROAD INT SUNNINGHILL BUSINNES PARK, BACK INTO NANYUKI ROAD INTO BOLLING AVENUE, INTO GALOR MANOR, RIGHT INTO GALOR MANOR SHOPPING CENTER, BACK INTO BOLLING ROAD, STRAIGHT INTO KRAMER VILLE CBD AREA, PROCEED TO CATHRINE STREET, INTO 5TH STREET TAXI RANK IN SANDTON.
- 7.1.1.1 JOHANNESBURG PARK CENTRAL TAXI RANK/JACK MINCER (Origin), JABULA MAIN TAXI RANK IN EDENVALE (Destination) - GPCOJATA0334(1001KS1001LB10051468)FROM JOHNNESBURG PARK CENTRAL TAXI RANK, TURN LEFT INTO TWIST STREET, TURN RIGHT INTO CLARENDON PLACE, PROCEED TO LOUIS BOTHA, TURN

RIGHT INTO 7TH STR, LEFT INTO 9TH, RIGHT INTO 8TH AVENUE, PROCEED TO CLUB STR PROCEED INTO LINKSFIELD ROAD VIA GLENDOWER, INTO 8TH AVENUE, RIGHT INTO 4TH STREET, RIGHT INTO VAN RIEBECK AVENUE (OFF-LOAD AT EDENMALL RANK) BACK INTO VAN RIEBECK STREET (OFF-LOADING AT EASTLEIGH), BACK INTO EDENVALE ROAD, RIGHT INTO GREENSTONE SHOPPING CENTRE, BACK INTO EDENVALE ROAD INTO LONG MEADOW CIRCLE, BACK INTO EDENVALE ROAD, INTO VAN RIEBECK STREET, RIGHT INTO 7TH STREET, PROCEED INTO JABULA TAXI RANK IN EDENVALE.

RETURN: FROM 7TH STREET, TURN RIGHT INTO POTGIETER STREET, USING THE SAME ROUTE AS ABOVE IN REVERSE.

- 7.1.1.1 MIDRAND MAIN TAXI RANK @ HALFWAY HOUSE (Origin), BELLE OMBRE BUS AND TAXI TERMINUS (Destination) -GPCOJATA0307(1001KN1001KK10051469)FROM MIDRAND MAIN TAXI RANK, TURN RIGHT INTO MAIN STREET, TURN RIGHT INTO PRETORIA MAIN ROAD, TURN RIGHT INTO BRAKFONTEIN ROAD, PROCEED TO HIGHVELD CBD AREA, BACK INTO OLD JOHANNESBURG ROAD, TURN RIGHT INTO ROOIHUISKRAAL INTO THE SHOPPING COMPLEX, BACK INTO OLD JOHANNESBURG ROAD, VIA VALHALLA, PROCEED TO VOORTREKKER HOOGTE, INTO POTGIETER STREET, INTO BELLE OMBRE TAXI AND BUS TERMINALS. RETURN JOURNEY INTO SCHUBART STREET INTO THE SAME ROUTE DESCRIBED ABOVE.
- 7.1.1.1 MIDRAND MAIN TAXI RANK @ HALFWAY HOUSE (Origin), RIET-GAT TAXI RANK (MABOPANE) (Destination) -GPCOJATA0333(1001KN1001KJ10051470)FROM MIDRAND TAXI RANK, LOAD, TURN RIGHT INTO SOUTH STREET, tURN RIGHT INTO OLD PRETORIA MAIN ROAD, PROCEED STRAIGHT INTO VALLALA VOORTREKKER HOOGTER, PROCEED STRAIGHT INTO POTGIETER STREET, TURN LEFT BLOED STREET, TURN RIGHT INTO DF MALAN DRIVE WEST, TURN LEFT INTO R80 (MABOPANE HIGHWAY), PROCEED AND TURN LEFT INTO MABOPANE STATION REITGAT TAXI RANK, DROP OFF AND LOAD
- 7.1.1.1 RANDBURG MALL TAXI RANK @ JAN SMUTS & HENDRICK VERWOERD DRIVE (Origin), JOHANNESBURG PARK CENTRAL TAXI RANK/JACK MINCER (Destination) - GPCOJATA0340(1001L81001KS00051471)FROM RANDBURG MALL TAXI RANK AT JAN SMUTS AND HENDRICK VERWOERD AVENUES, TURN RIGHT INTO JAN SMUTS AVENUE, LEFT INTO WELLS AVENUE, PROCEED INTO MAIN AVENUE, RIGHT INTO 4TH AVENUE, PROCEED INTO 7TH AVENUE, LEFT INTO NEW TOWN AVENUE, VIA KILLARNEY, RIGHT INTO JOE SLOVO DRIVE, PROCEED INTO HOUGHTON DRIVE, RIGHT INTO LOUIS BOTHA AVENUE, TURN LEFT INTO CLAIM STREET, TURN RIGHT INTO PLEIN STREET INTO JACK MINCER/PARK CENTRAL TAXI RANK.

RETURN JOURNEY: LEFT INTO TWIST STREET, RIGHT INTO CLAREDON PLACE, THEN FOLLOW THE ROUTE AS ABOVE.

7.1.1.2 SANDTON MAIN TAXI RANK @ 5TH STREET (Origin), BELLE OMBRE BUS AND TAXI TERMINUS (Destination) -GPCOJATA0311(1001KU1001KK10051472)FROM SANDTON MAIN TAXI RANK AT 5TH STREET, INTO KATHRINE STREET TURN RIGHT INTO MARLBORO DRIVE, TURN LEFT INTO N1 NORTH PROCEED INTO POTGIETER STREET, INTO BELLE OMBRE TAXI AND BUS AND TERMINALS.

RETURN JOURNEY : INTO SCHUBART AND INTO N1 NO SOUTH, TURN LEFT INTO ROODEPOORT HIGHWAY, TURN LEFT INTO RIVONIA OFF-RAMP INTO RIVONIA ROAD VIA RIVONIA MORNING SIDE , TURN RIGHT INTO SANDTON TAXI RANK.

7.1.1.2 ALEXANDRA MAIN TAXI RANK @ 15TH AVENUE (Origin), EASTGATE MAIN TAXI RANK @ THE SHOPPING CENTRE (Destination) - GPCOJATA0336(1001KI1001LD10051473)STARTING FROM ALEXANDRA MAIN TAXI RANK AT 15TH AVENUE TAXI RANK, TURN RIGHT INTO ROOSEVELDT, RIGHT INTO WATT STREET, INTO PAN AFRICA TAXI RANK, LEFT INTO 3RD STREET, RIGHT INTO WATT STREET, LEFT INTO MAIN PRETORIA ROAD, PROCEED TO LOUIS BOTHA AVENUE, LEFT INTO ATHOL AVENUE, PROCEED LEFT INTO FREDERICK STREET. PROCEED INTO FRIEDLAND AVENUE, INTO QUEENS STREET, LEFT INTO CUMBERLAND ROAD, PROCEED INTO BRADFORD ROAD, LEFT INTO EASTGATE TAXI RANK. (OFFLOAD AND PICK-UP PASSENGERS). RETURN INTO CUMBERLAND ROAD, LEFT INTO BEDFORDVIEW SHOPPING COMPLEX, BACK INTO CUMBERLAND ROAD, LEFT INTO KITCHENER AVENUE THROUGH TO MARATHON STREET, RIGHT INTO JULES STREET, TURN LEFT INTO 1ST STREET JOIN MAIN REEF ROAD, LEFT INTO LOWER GERMISTON ROAD, BACK TO MAIN REEF ROAD, USING THE SAME ROUTES UP TO EASTGATE TAXI RANK.

RETURN JOURNEY: USING THE SAME ROUTE TO PAN AFRICA TAXI RANK, LEFT INTO 2ND STREET, PROCEED TO SELBOURNE, LEFT INTO 12TH AVENUE, RIGHT INTO SELBOURNE NORTH, RIGHT INTO 15TH AVENUE, LEFT INTO SELBOURNE, RIGHT INTO 18TH AVENUE VIA EASTBANK, VIA FAR EASTBANK, RIGHT INTO FAR EASTBANK DRIVE, LEFT INTO SA AVENUE, PROCEED TO SA CRESCENT INTO TSUTSUMANI VILLAGE, BACK INTO TAXI RANK @ 15TH AVENUE

7.1.1.2 ALEXANDRA MAIN TAXI RANK @ 15TH AVENUE (Origin), RANDBURG MAIN TAXI RANK @ HOMESTEAD AND HENDRICK VERWOERD DRIVE (Destination) - GPCOJATA0330(1001KI1001LA00051474)FROM 15TH AVENUE TAXI RANK, TURN RIGHT INTO ROOSEVELT, TURN RIGHT WATT STREET, INTO PAN AFRICA TAXI RANK, LEFT INTO 3RD STREET, RIGHT INTO WATT, LEFT INTO MAIN PRETORIA ROAD, TURN RIGHT ARKWRIGHT ROAD, PROCEED INTO KATHRINE STREET, PROCEED TO GRAYSTON DRIVE, TURN RIGHT INTO SANDTON DRIVE, TURN RIGHT INTO WILLIAM NICO, TURN LEFT REPUBLIC ROAD, TURN RIGHT JAN SMUTS AVENUE, LEFT INTO RANDBURG MALL TAXI RANK(OFF-LOAD & PICK- UP), LEFT INTO JAN SMUTS AVENUE, RIGHT INTO HENDRICK VERWOERD DRIVE, LEFT INTO HOMESTEAD TAXI RANK

RETURN: TURN LEFT INTO HENDRIK VERWORED DRIVE, RIGHT INTO PETER PLACE, LEFT INTO THE SHOPPING CENTER, RETURN TO HENDRIK VERWOERD DRIVE, LEFT INTO JAN SMUTS, RIGHT INTO RANBURG MALL TAXI RANK, PICK-UP, TRAVEL BACK WITH THE SAME ROUTE AS ABOVE.

7.1.1.2 ALEXANDRA MAIN TAXI RANK @ 15TH AVENUE (Origin), MIDRAND MAIN TAXI RANK @ HALFWAY HOUSE (Destination) - GPCOJATA0337(1001KI1001KN00051475)FROM ALEXANDRA MAIN TAXI RANK @ 15TH AVENUE, RIGHT INTO ROOSEVELDT STREET, RIGHT INTO WATT STREET, INTO PAN AFRICA TAXI RANK, LEFT INTO 3RD STREET, RIGHT INTO WATT STREET, RIGHT INTO PRETORIA MAIN ROAD, VIA KELVIN, LEFT INTO ALLANDALE ROAD, RIGHT INTO PRETORIA MAIN ROAD, RIGHT INTO PRETORIA MAIN ROAD, VIA KELVIN, LEFT INTO ALLANDALE ROAD, RIGHT INTO PRETORIA MAIN ROAD, RIGHT INTO OLD PRETORIA ROAD, RIGHT INTO GRAND CENTRAL (OFF-LOAD), BACK TO MAIN STREET, RIGHT INTO OLD PRETORIA ROAD, RIGHT INTO GRAND CENTRAL (OFF-LOAD PASSENGERS), BACK TO PRETORIA MAIN ROAD, LEFT INTO COOPERATE PARK, BACK TO MAIN PRETORIA ROAD, INTO COOPERATE PARK NORTH, RETURN TO MAIN PRETORIA ROAD, RIGHT INTO OLIFANTS ROAD, LEFT INTO LEVER ROAD IN NOORDWYK, LEFT INTO VODA WORLD, LEFT INTO LE ROUX AVENUE, PROCEED TO CRESWALD STREET, PROCEED TO MIDWAY SHOPPING CENTRE, PROCEED VORNA VALLEY, BACK TO LEVER ROAD, INTO LE ROUX TO HALFWAY HOUSE MAIN TAXI RANK IN MIDRAND.

RETURN JOURNEY: AS DESCRIBED ABOVE IN REVERSE.

7.1.1.2 ALEXANDRA MAIN TAXI RANK @ 15TH AVENUE (Origin), JOHANNESBURG PARK CENTRAL TAXI RANK/JACK MINCER (Destination) - GPCOJATA0326(1001KI1001KS00051476)FROM ALEXANDRA MAIN TAXI RANK @ 15TH AVENUE, RIGHT INTO ROOSEVELDT, RIGHT INTO WATT STREET INTO PAN AFRICA TAXI RANK, LEFT INTO 3RD STREET, RIGHT INTO WATT STREET, LEFT INTO MAIN PRETORIA ROAD PROCEED INTO LOUIS BOTHA AVENUE VIA BALFOUR SHOPPING CENTRE VIA ORANGE GROVE VIA YEOVILLE PROCEED TO CLAREDON PLACE PROCEED TO KLEIN STREET, LEFT INTO BREE STREET, LEFT INTO TWIST STREET INTO JACK MINCER/PARK CENTRAL TAXI RANK.

RETURN JOURNEY: TURN LEFT INTO TWIST INTO CLAREDON PLACE THEN USE THE SAME ROUTE AS ABOVE.

ALTERNATIVE RETURN JOURNEY:

FROM JACK MINCER, LEFT INTO TWIST, TURN RIGHT INTO CLAREDON PLACE, PROCEED TO LOUIS BOTHA, TURN LEFT INTO HOUGHTON DRIVE, PROCEED TO JOE SLOVO DRIVE, RIGHT INTO N1 SOUTH INTO N1 NORTH, OFF-RAMP INTO GREYSTON DRIVE, TURN RIGHT INTO GREYSTON DRIVE, PROCEED TO RAUTENBACH STREET, LEFT INTO FOX STREET, RIGHT INTO THORA CRESENT, LEFT MAIN PRETORIA ROAD, RIGHT INTO 4TH STREET IN MALBORO, RIGHT INTO 1ST AVENUE, LEFT INTO VASCO DA GAMA, RIGHT INTO 16TH AVENUE, RIGHT INTO SELBOURNE STREET INTO 15 TH AVENUE MAIN TAXI RANK.

7.1.1.2 ALEXANDRA MAIN TAXI RANK @ 15TH AVENUE (Origin), DENVER BUS AND TAXI TERMINUS @ MAIN REEF ROAD (Destination) - GPCOJATA0335(1001KI1001LC10051477)FROM ALEXANDRA MAIN TAXI RANK @ 15TH AVENUE, TURN RIGHT INTO ROOSEVELDT STREET, RIGHT INTO WATT STREET, INTO PAN AFRICA TAXI RANK, LEFT INTO 3RD STREET, RIGHT INTO WATT STREET, INTO MAIN PRETORIA ROAD, PROCEED TO LOUIS BOTHA, TURN , LEFT INTO ACORN AVENUE, LEFT INTO ST PETER ROAD, PROCEED TO BEZUIDENHOUT STREET, PROCEED ECKSTEIN STREET, PROCEED INNES STREET, PROCEED INTO OBSERVATORY AVENUE, JOINING THE CURVE, 5TH STREET, INTO KITCHENER AVENUE, PROCEED TO MARATHON STREET, RIGHT INTO JULES STREET, THEN LEFT INTO 1ST STREET, PROCEED INTO MAIN REEF IN DENVER PROCEED THROUGH TO LOWER GERMISTON(OFF-LOAD AND PICK-UP)

RETURN: USE SAME ROAD UNTIL PAN AFRICA TAXI RANK, LEFT INTO 2ND STREET, PROCEED INTO SELBOURNE, LEFT TO 12TH AVENUE, RIGHT INTO SELBOURNE NORTH, RIGHT INTO 15TH AVENUE, LEFT INTO SELBOURNE, RIGHT TO 18TH AVENUE, LEFT TO ROOSEVELDT VIA EASTBANK, VIA FAR EASTBANK, RIGHT INOT FAR EASTBANK DRIVE,LEFT INTO SOUTH AFRICA CRESCENT IN TSUTSUMANI VILLAGE. BACK TO TAXI RANK IN 15TH AVENUE.

7.1.1.2 ALEXANDRA MAIN TAXI RANK @ 15TH AVENUE (Origin), NATALSPRUIT HOSPITAL TAXI RANK IN KATLEHONG (Destination) - GPCOJATA0323(1001KI1001L510051478)FROM ALEXANDRA MAIN TAXI RANK @ 15TH AVENUE, TURN RIGHT INTO ROOSEVELT, TURN RIGHT INTO WATT STREET, TURN LEFT INTO 2ND STREET, TURN INTO PAN AFRICA TAXI RANK, TURN LEFT INTO LONDON ROAD, TURN RIGHT INTO CANNING ROAD, INTO MAIN ROAD THEN PROCEED TO WORDSWORTH ROAD, TURN LEFT INTO MODDERFONTEIN ROAD, LEFT INTO N3, LEFT INTO R103, INTO REEF ROAD, INTO MASAKHANE STREET, INTO KGOTSO STREET, RIGHT INTO NATALSPRUIT TAXI RANK IN KATLEHONG.

RETURN JOURNEY: FROM KATLEHONG WITH THE SAME ROUTE UP TO PAN AFRICA TAXI RANK, LEFT INTO SECOND STREET, RIGHT INTO SELBOURNE STREET, LEFT INTO 12TH AVENUE, RIGHT INTO SELBOURNE NORTH, RIGHT INTO 15TH AVENUE, LEFT INTO SELBOURNE, RIGHT INTO 18TH AVENUE, LEFT INTO ROOSEVELDT VIA FAR EASTBANK, RIGHT INTO FAR EASTBANK DRIVE, LEFT INTO AFRICA STREET, INTO SOUTH AFIRICA CRESCENT INTO TSUTSUMANI VILLAGE AND RETURN TO 15TH AVENUE TAXI RANK.

- 7.1.1.2 ALEXANDRA MAIN TAXI RANK @ 15TH AVENUE (Origin), KEMPTON PARK STATION TAXI RANK (Destination) -GPCOJATA0309(1001KI1001K610051479)FROM ALEXANDRA MAIN TAXI RANK AT 15TH AVENUE, TURN RIGHT INTO ROOSEVELT ROAD, RIGHT INTO WATT STREET, INTO PAN AFRICA TAXI RANK, RIGHT INTO 2ND STREET, TURN LEFT INTO LONDON ROAD, RIGHT INTO CANNING ROAD, PROCEED INTO MAIN ROAD, PROCEED INTO WORDSWORTH ROAD, TURN LEFT INTO MODDERFONTEIN ROAD, CURVE RIGHT INTO JOHANNESBURG ROAD, PROCEED INTO CENTENARY ROAD, LEFT INTO HIGH STREET, LEFT INTO BLOEMFONTEIN AVENUE, INTO BUS AND TAXI TERMINALS IN MODDERFONTEIN, RETURN BACK INTO BLOEMFONTIEN AVENUE, VIA HIGH STREET, VIA FOUNDERS VIEW (DROP OFF & PICK UP) LEFT INTO (R25) KEMPTON PARK PROCEED TO (M39) KEMPTON PARK, TURN LEFT INTO C.R. SWART STREET, TURN RIGHT INTO PRETORIA ROAD, TURN RIGHT INTO KEMPTON PARK TAXI RANK AND BACK, RETURN THE SAME ROUTE IN REVERSE.
- 7.1.1.2 ALEXANDRA MAIN TAXI RANK @ 15TH AVENUE (Origin), CRADOCK MAIN TAXI RANK IN ROSEBANK (Destination) - GPCOJATA0320(1001KI1001L200051480)FROM ALEXANDRA MAIN TAXI RANK AT 15TH AVENUE, TURN RIGHT INTO ROOSEVELDT, RIGHT INTO WATT STREET, INTO PAN AFRICA TAXI RANK, LEFT INTO 3RD STREET, RIGHT INTO WATT STREET, LEFT INTO MAIN PRETORIA STREET, PROCEED IN LOUIS BOTHA AVENUE, RIGHT INTO CORLETTE DRIVE, LEFT INTO OXFORD ROAD, RIGHT INTO JELLICO STREET, LEFT INTO JAN SMUTS AVENUE, LEFT INTO BOLTON DRIVE, LEFT INTO OXFORD ROAD, TURN LEFT INTO BIERMAN ROAD, RIGHT INTO CRADOCK TAXI RANK IN ROSEBANK AND RETURN SAME ROUTE IN REVERSE.
- 7.1.1.2 ALEXANDRA MAIN TAXI RANK @ 15TH AVENUE (Origin), GATEWAY/CENTURION MAIN TAXI RANK (Destination) -GPCOJATA0304(1001KI1001KM10051481)FROM ALEXANDRA MAIN TAXI RANK AT 15TH AVENUE, TURN RIGHT INTO ROOSEVELDT, TURN LEFT INTO WATT STREET, VIA PAN AFRICA TAXI RANK, TURN RIGHT INTO MAIN PRETORIA ROAD VIA HALFWAY HOUSE TAXI RANK TURN INTO MAIN PRETORIA ROAD, TURN RIGHT INTO BRAKFONTEIN ROAD OFF-LOAD PROCEED INTO HIGHVELD CBD AREA, BACK INTO OLD JOHANESSBURG ROAD, TURN RIGHT INTO ROOIHUISKRAAL AVENUE, TURN INTO SHOPPING COMPLEX IN CENTURION, BACK TO OLD JOHANNESBURG ROAD TURN RIGHT INTO AT VICKI DRIVE CICULAR), BACK TO SAREL BAARD STREET (M25), (OFF LOAD AND PICK UP AT VICKI DRIVE CICULAR), BACK TO SAREL BAARD STREET (M25), BACK TO OLD JOHANESSBURG ROAD (101), RIGHT INTO LENCHEN-AVENUE, PROCEED INTO LENCHEN-AVENUE NORTH, INTO SUID STREET, LEFT INTO THE EXISTING TAXI RANK IN CENTURION AND RETURN VIA THE SAME ROUTE IN REVERSE.
- 7.1.1.3 ALEXANDRA MAIN TAXI RANK @ 15TH AVENUE (Origin), CRAIGHALL PARK TEMPORARY ALLOCATED TAXI RANK (Destination) - GPCOJATA0316(1001KI1001KZ00051482)FROM ALEXANDRA MAIN TAXI RANK AT 15TH AVENUE, TURN RIGHT ROOSEVELT, RIGHT INTO WATT STREET,INTO PAN AFRICA TAXI RANK, LEFT INT 3RD STREET TURN RIGHT INTO WATT STREET, LEFT INTO PRETORIA MAIN ROAD, PROCEED TO LOUIS BOTHA AVENUE, TURN RIGHT INTO CORLETT DRIVE, TURN LEFT INTO OXFORD, TURN RIGHT INTO JELLICOE, TURN RIGHT INTO JAN SMUTS AVENUE, TURN LEFT INTO CORNRAD DRIVE, TURN LEFT INTO BARKSTON, TURN BACK AT THE PINEGORIE POST OFFICE INTO CORNARD DRIVE, TURN LEFT INTO JAN SMUTS AVENUE, TURN LEFT INTO RANDBURG TAXI MALL.

RETURN JOURNEY: RIGHT INTO JAN SMUTS, LEFT INTO BOMBAS STREET, LEFT INTO OXFORD ROAD, RIGHT INTO CORLETT DRIVE, LEFT INTO LOUIS BOTHA AVENUE, INTO MAIN PRETORIA ROAD, LEFT INTO WATT STREET VIA PAN AFRICA TAXI RANK, LEFT INTO 2ND STREET INTO SELBOURNE, LEFT INTO 12TH AVENUE, RIGHT INTO SELBOURNE NORTH, RIGHT INTO 15TH AVENUE, LEFT INTO SELBOURNE RIGHT INTO 18TH AVENUE, LEFT INTO ROOSEVELDT, VIA EASTBANK, VIA FAR EASTBANK, RIGHT INTO EASTBANK DRIVE, LEFT INTO SOUTH AFRICA, INTO TSUTSUMANI VILLAGE, TRAVEL BACK USING SAME ROUTE TO 15TH AVENUE TAXI RANK

7.1.1.3 ALEXANDRA MAIN TAXI RANK @ 15TH AVENUE (Origin), ALEXANDRA LOCAL OPERATIONS (Destination) -GPCOJATA0327(1001KI1001L900051483)FROM ALEXANDRA MAIN TAXI RANK AT 15TH AVENUE ALEXANDRA VIA THE FOLLOWING ROUTES TO PAN AFRICA: SELBOURNE STREET, INTO JOE NHLANHLA STREET, VASCO DA

GAM, MALBORO, ROOSEVELT, EASTBANK, TSUTSUMANI VILLAGE AND LONDON ROAD, AND BACK INTO THE RANK AT 15TH AVENUE RANK, IN REVERSE.

7.1.1.3 ALEXANDRA MAIN TAXI RANK @ 15TH AVENUE (Origin), JOHANNESBURG TEMPORARY ALLOCATED TAXI RANK @ CNR ALBERT & DELVERS STREET (Destination) - GPCOJATA0324(1001KI1001L600051484)FROM ALEXANDRA MAIN TAXI RANK AT 15TH AVENUE, RIGHT INTO ROOSEVELDT STREET, RIGHT INTO WATT STREET INTO PAN AFRICA TAXI RANK, LEFT INTO 3RD STREET, RIGHT INTO WATT STREET, LEFT INTO MAIN PRETORIA ROAD, PROCEED TO LOUIS BOTHA AVENUE, PROCEED TO CLARENDON PLACE, PROCEED TO KLEIN STREET, PROCEED INTO VON WILLIEGH STREET, LEFT INTO JOHANNESBURG TEMPOARY ALLOCATED TAXI RANK @ CORNER OF ALBERT AND DELVERS STREET).

RETURN JOURNEY, WITH THE SAME ROUTE UP TO PAN AFRICA TAXI RANK, LEFT INTO 2ND STREET, PROCEED TO SELBOURNE STREET, LEFT INTO 12TH AVENUE, RIGHT INTO SELBOURNE NORTH, RIGHT INTO 15TH AVENUE, LEFT INTO SELBOURNE, RIGHT INTO 18TH AVENUE, LEFT INTO ROOSEVELDT VIA EASTBANK, FAR EASTBANK, RIGHT INTO FAR EASTBANK DRIVE, LEFT INTO SOUTH AFRICA CRESCENT IN TSUTSUMANI VILLAGE, BACK USING SAME ROUTE TO 15TH AVENUE TAXI RANK.

- 7.1.1.3 ALEXANDRA MAIN TAXI RANK @ 15TH AVENUE (Origin), RIET-GAT TAXI RANK (MABOPANE) (Destination) -GPCOJATA0301(1001KI1001KJ10051486)FROM ALEXANDRA MAIN TAXI RANK AT 15TH AVENUE, RIGHT INTO ROOSEVELT, INTO WATT STREET, VIA PAN AFRICA TAXI RANK, BACK TO INTO MAIN PRETORIA ROAD VIA HALFWAY HOUSE INTO OLD JOHANNESBURG ROAD VIA VALHALLA AND VOORTREKKER HOOGTE INTO POTGIETER STREET. TURN LEFT INTO BLOED STREET, TURN RIGHT INTO D.F MALAN DRIVE WEST, LEFT INTO R80, LEFT CURVE AND PROCEED STRAIGHT INTO R80, TURN RIGHT INTO MABOPANE STATION INTO RIET-GAT TAXI RANK, RETURN VIA THE SAME ROUTE IN REVERSE.
- 7.1.1.3 ALEXANDRA MAIN TAXI RANK @ 15TH AVENUE (Origin), BELLE OMBRE BUS AND TAXI TERMINUS (Destination) -GPCOJATA0302(1001KI1001KK10051487)FROM ALEXANDRA MAIN TAXI RANK AT 15TH AVENUE, TURN RIGHT INTO ROOSEVELDT STREET, INTO WATT STREET, VIA PAN AFRICA TAXI RANK, BACK INTO WATT STREET, TURN LEFT INTO MAIN PRETORIA ROAD VIA HALFWAY HOUSE, INTO OLD JOHANESSBURG ROAD VIA VALHALLA, VIA VOORTREKKER HOOGTE INTO POTGIETER STREET, TURN RIGHT INTO SCHUBART STREET, INTO BELLE OMBRE BUS AND TAXI TERMINUS, RETURN VIA SCHUBART STREET, TURN RIGHT INTO STRUBEN STREET, TURN RIGHT INTO POTGIETER STREET AND RETURN VIA THE SAME ROUTE IN REVERSE.
- 7.1.1.3 ALEXANDRA MAIN TAXI RANK @ 15TH AVENUE (Origin), DOORNFONEIN BUS AND TAXI TERMINALS (RANK) (Destination) - GPCOJATA0314(1001KI1001KX00051488)FROM ALEXANDRA MAIN TAXI RANK AT 15TH AVENUE, TURN RIGHT INTO ROOSEVELDT, RIGHT INTO WATT STREET, PROCEED TO PAN AFRICA TAXI RANK TURN LEFT INTO 3RD STREET, TURN RIGHT INTO WATT STREET, TURN LEFT INTO MAIN PRETORIA ROAD PROCEED INTO LOUIS BOTHA AVENUE, TURN LEFT INTO JOE SLOVO DRIVE, LEFT INTO ST ANDREWS STREET, TURN RIGHT INTO BUS AND TAXI TERMINALS IN DOORFONTEIN.

RETURN JOURNEY: TURN RIGHT INTO CHARLES STREET, BACK INTO JOE SLOVO, RETURN JOUNEY AS DESCRIBED ABOVE IN REVERSE.

7.1.1.3 ALEXANDRA MAIN TAXI RANK @ 15TH AVENUE (Origin), SANDRINGHAM MAIN TAXI RANK (Destination) -GPCOJATA0312(1001KI1001KV00051489)FROM ALEXANDRA MAIN TAXI RANK AT 15TH AVENUE, TURN RIGHT INTO ROOSEVELDT, RIGHT INTO WATT STREET, TURN RIGHT INTO PAN AFRICA TAXI RANK, TURN RIGHT INTO 2ND STREET,TURN LEFT INTO JOHANNESBURG ROAD, PROCEED TO PRETORIA ROAD, LEFT INTO MODDERFONTEIN ROAD, PROCEED INTO GEORGE AVENUE, LEFT INTO ANNE STREET, INTO THE SANDRINGHAM MAIN TAXI RANK.

RETURN JOURNEY: SAME AS ROUTE VERIFIED BY KHUTHELE! (* TO BE COPIED AND PASTE)

7.1.1.3 ALEXANDRA MAIN TAXI RANK @ 15TH AVENUE (Origin), EDEN MALL MAIN TAXI RANK (EDENVALE) (Destination) - GPCOJATA0308(1001KI1001KQ00051490)FROM ALEXANDRA MAIN TAXI RANK AT 15TH AVENUE, TURN RIGHT INTO ROOSEVELDT, RIGHT INTO WATT STREET, VIA PAN AFRICA TAXI RANK. TURN RIGHT INTO 2NDSTREET, TURN LEFT INTO LONDON ROAD, RIGHT INTO CANNING AVENUE, PROCEED INTO MAIN ROAD, PROCEED INTO WORDSWORTH ROAD, LEFT INTO MODDERFONTEIN ROAD, RIGHT INTO M37 EDENVALE ROAD, LEFT INTO TERRACE ROAD, VIA SHAKA TAXI RANK, BACK INTO TERRACE ROAD, RIGHT INTO COLUMBUS STREET, PROCEED INTO FOUNTAIN ROAD, TURN LEFT INTO EDENVALE ROAD, OFF LOAD AND PICK UP AT EASTELEIGH TAXI RANK. PROCEED INTO EDENVALE ROAD, TURN LEFT INTO VOORTREKKER AVENUE, TURN LEFT INTO EDEN MALL TAXI RANK, TURN LEFT INTO THIRD STREET, RIGHT INTO VAN RIEBEECK AVENUE, IN RETURN USING THE SAME ROUTES INDICATED ABOVE. 7.1.1.3 ALEXANDRA MAIN TAXI RANK @ 15TH AVENUE (Origin), KILLARNEY TEMPORARY ALLOCATED TAXI RANK @KILLARNEY AVENUE AND 3RD STREET (Destination) - GPCOJATA0315(1001KI1001KY00051492)FROM ALEXANDRA MAIN TAXI RANK AT 15TH AVENUE, TURN RIGHT INTO ROOSEVELDT, RIGHT INTO WATT STREET, INTO PAN AFRICA TAXI RANK, LEFT INTO 3RD STREET, RIGHT INTO WATT STREET, LEFT INTO MAIN PRETORIA ROAD, PROCEED TO LOUIS BOTHA AVENUE, RIGHT INTO CORLETT DRIVE, LEFT INTO SCOTT STREET, PROCEED TO ATHOL OAKLANDS STREET, RIGHT INTO KRUGER STREEET, RIGHT INTO 17TH STREET, LEFT INTO CENTRE STREET, RIGHT INTO RIVIERA ROAD, LEFT INTO KILLARNEY AVENUE, INTO 3RD STREET AVENUE TAXI RANK.

RETURN JOURNEY: INTO 3TH STREET, INTO KILLARNEY AVENUE INTO 5TH STREET, BECOMES THE SAME AS ABOVE UP TO PAN AFRICA TAXI RANK. OFF-LOAD PASSENGERS THEN TURN LEFT IN 2ND STREET, RIGHT INTO SELBOURNE, LEFT INTO 12TH AVENUE, RIGHT INTO SELBOURNE NORTH, RIGHT INTO 15TH AVENUE, LEFT INTO SELBOURNE, RIGHT INTO 18TH AVENUE, LEFT INTO ROOSEVELDT, RIGHT INTO FAR EASTBANK DRIVE, LEFT INTO SA AVENUE, RIGHT INTO SA CRESCENT INTO TSUTSUNAMI VILLAGE AND RETURN TO 15TH AVENUE TAXI RANK.

7.1.1.3 JOHANNESBURG JACK MINCER TAXI RANK (Origin), QUEENS (Parktown Estate) (Destination) -GPCOJATA0341(1001YI135KIH00058476)FROM JOHANNESBURG PARK CENTRAL / JACK MINCER TAXI RANK, LOAD, TURN RIGHT INTO TWIST STREET, TURN LEFT INTO CLARENDON PLACE, TURN LEFT INTO BOUNDARY ROAD, TURN LEFT INTO RIDGE ROAD, TURN RIGHT INTO YORK STREET, PROCEED INTO JUBILEE STREET, TURN RIGHT INTO QUEENS STREET, PROCEED TO JOHANNESBURG HOSPITAL TAXI RANK, DROP OFF AND LOAD.

RETURN ROUTE

FROM JOHANNEBSURG HOSPITAL TAXI RANK, LOAD, TURN LEFT INTO JUBILEE STREET, PROCEED AND TURN LEFT INTO RIDGE ROAD, TURN RIGHT INTO BOUNDARY ROAD, TURN RIGHT INTO WILLIES ROAD, TURN LEFT INTO CLAIM STREET, TURN RIGHT INTO PLEIN STREET, PROCEED INTO JOHANNESBURG PARK CENTRAL TAXI RANK, DROP OFF AND LOAD.

7.1.1.4 JOHANNESBURG JACK MINCER TAXI RANK (Origin), Cresta Mall (Beyers Naude Street) (Destination) -GPCOJ(ATA)0348(1001YI1000EL00123462)FROM 15TH AVENUE TAXI RANK, LOAD, PROCEED INTO ROOSEVELT STREET, PROCEED INTO WATT STREET, PROCEED INTO PAN AFRICA TAXI RANK, PROCEED INTO OLD MAIN PRETORIA ROAD, PROCEED INTO LOUIS BOTHA AVENUE, TURN RIGHT INTO CORLETT DRIVE, TURN LEFT INTO OXFORD ROAD, TURN RIGHT INTO JILICOE DRIVE, TURN LEFT INTO JAN SMUTS AVENUE, TURN RIGHT INTO 7TH AVENUE, PROCEED PASS PARKHURST INTO TANA ROAD, TURN RIGHT INTO LINDEN ROAD, PROCEED INTO 3RD AVENUE, PROCEED AND PASS LINDEN, PROCEED INTO REPUBLIC ROAD, TURN LEFT INTO CRESTA SHOPPING CENTER PARKING AND RETURN

1) AOGPGP0110494 2) MP MTSHALI 6907095466082		 ROOM 109, GEORGEGOCH, JOHANNESBURG, 2001 ALEXANDRA TAXI ASSOCIATION 	
8		ALEXANDRA TAXI ASSOCIATION	
not available	New OL	5) 1 x 15 (Seating)	
6)		Gazette Number: GPGWR273(JHB)NEW APPL (30	Mar
		2017)	

7.1.) Proposed List of Routes

7.1.1.) Minibus taxi-type service

7.1.1.1. ALEXANDRA MAIN TAXI RANK @ 15TH AVENUE (Origin), SANDTON MAIN TAXI RANK @ 5TH STREET (Destination) - GPCOJATA0331(1001KI1001KU00051436)FROM ALEXANDRA MAIN TAXI RANK @ 15TH AVENUE, TURN RIGHT INTO ROOSEVELDT, RIGHT INTO WATT STREET, INTO PAN AFRICA TAXI RANK, LEFT INTO 3RD STREET, TURN RIGHT INTO WATT STREET, LEFT INTO MAIN PRETORIA ROAD, TURN RIGHT ARKWRITE ROAD, PROCEED TO GRAYSTON DRIVE, TURN LEFT INTO KATHERINE STREET, TURN RIGHT INTO 5TH STREET TAXI RANK, LEFT INTO RIVONIA ROAD, TURN LEFT INTO WEST STREET, LEFT INTO GRAYSTON DRIVE, TURN RIGHT INTO 11TH AVENUE IN BENMORE, PROCEED INTO PARKMORE BUS TAXI TERMINALS, PROCEED TO PARKMORE GARDEN, TURN RIGHT INTO OLYMPIA AVENUE, PROCEED INTO CALORAIN DRIVE, TURN LEFT INTO BALLYCLARE DRIVE, RIGHT INTO RIVER CLUB SHOPPING CEBTRE, BACK INTO COLORANE DRIVE, LEFT INTO SUMMIT DRIVE, INTO BRYANSTON, TURN RIGHT INTO RIVERSIDE SHOPPING CENTRE, BACK INTO BRYNSTON DRIVE, INTO BRYNSTON SHOPPING CENTRE, BACK INTO BRYSTON DRIVE, INTO SUMMIT DIVE, INTO MORNING SIDE SHOPPING CENTRE, LEFT INTO RIVONIA ROAD VI AMORNING SIDE MANOR, INO RIVONIA BOULEVARD, BACK TO RIVONIA ROAD, LEFT INTO 12TH AVENUE, INTO PETERVALE SHOPPING CETRE, BACK INTO RIVONIA ROAD, LEFT INTO WITKOPEN ROAD, TURN RIGHT INTO PAULSHOF, BACK INTO WITKOPEN ROAD, TURN LEFT IN WILLIAM NICOL INOT MONTECASINO BOULEVARD, BACK IN WILLIAM NICOL DRIVE, VIA SLOWNS SHOPPING CENTER, BACK INTO WILLIAM NICOL, LEFT INTO KING FISHER STREET, PROCEED INTO DOUGLAS SHOPPING CENTRE, BACK INTO WILLIAM NICOL, LEFT INTO FOURWAY SHOPPING CENTRE, BACK INTO WILLIAM NICOL VIA FOURWAYS GARDEN VIA LONEHILL SHOPPING CENTRE, BACK INTO MAIN ROAD,

LEFT INTO WITKOPEN, LEFT INTO SUNNINGHILL BUSINESS PARK, TURN BACK WITH NANYUKA STREET INTO BOWLING STREET INTO GALOR MANOR, INTO GALOR MANOR SHOPPING CENTRE, LEFT INTO KELVIN DRIVE, INTO WOODMEAD SHOPPING CENTRE, LEFT INTO MAIN PRETORIA ROAD, INTO GIBSON DRIVE, INTO BARKLEY SHOPPING CENTRE, INTO KELVIN SHOPPING CENTRE, BACK INTO MAIN PRETORIA, INTO WOODLANDS DRIVE, LEFT INTO BOWLING STREET, INTO KRAMERVILLE CBD AREA, INTO CATHRINE STREET, RIGHT INTO 5TH STREET TAXI RANK

RETURN WITH THE SAME ROUTE AS ABOVE IN REVERSE

- 7.1.1.2. ALEXANDRA MAIN TAXI RANK @ 15TH AVENUE (Origin), REEDS SHOPPING CENTRE IN ROOIHUISKRAAL (Destination) - GPCOJATA0303(1001KI1001KL10051454)FROM ALEXANDRA MAIN TAXI RANK AT 15TH AVENUE, TURN RIGHT INTO ROOSEVELT, TURN LEFT INTO WATT STREET VIA PAN AFRICA TAXI RANK, BACK INTO WATT STREET, TURN RIGHT INTO MAIN PRETORIA ROAD, TURN LEFT INTO MALBORO AVENUE, TURN RIGHT INTO N1 NORTH, TURN LEFT INTO ROOI HUISKRAAL OFF RAMP (121) OLD JOHANNESBURG ROAD (R101), TURN LEFT INTO UITSIG AVENUE, TURN LEFT INTO ROOI HUISKRAAL AVENUE, THE REEDS MALL TAXI RANK AND RETURN VIA THE SAME ROUTE IN REVERSE.
- 7.1.1.3. MIDRAND MAIN TAXI RANK @ HALFWAY HOUSE (Origin), CENTURION TAXI RANK (Destination) -GPCOJATA0305(1001KN1001KT10051455)FROM HALFWAY TAXI RANK, RIGHT INTO OLD PRETORIA MAIN ROAD , RIGHT INTO BRAKFONTEIN ROAD, BACK INTO OLD JOHANNESBURG ROAD (R101), RIGHT INTO ROOIHUISKRAAL AVENUE INTO SHOPPING CENTRE , BACK INTO OLD JOHANNESBURG ROAD, RIGHT INTO SAREL BAARD STREET (M25), DROP OFF AND PICK UP AT VICKI DRIVE (CICULAR), BACK INTO SAREL STREET (M25), RIGHT INTO OLD JOHANNESBURG ROAD (R101), RIGHT INTO LENCHEN-AVENUE, PROCCED INTO LENCHEN-AVENUE NORTH, PROCEED INTO SUID STREET, LEFT INTO THE BUS AND TAXI TERMINAL IN CENTURION AND RETURN VIA THE SAME ROUTE IN REVERSE.
- 7.1.1.4. JOHANNESBURG PARK CENTRAL TAXI RANK/JACK MINCER (Origin), LIMBRO PARK BUSINESS CENTRE TEMPORARY ALLOCATED TAXI RANK (Destination) - GPCOJATA0332(1001KS1001KW00051456)FROM JCK MINCER PARK CENTRAL TAXI RANK, TURN LEFT INTO TWIST, TURN RIGHT INTO CLARANDON PLACE, PROCEED INTO LOUI BOTHA AVE, TURN RIGHT INTO HATHON STREET, TURNLEFT INTO JOSEPH STREET, TURN RIGHT INTO ATHOL, TURN LEFT INTO JHB ROAD, TURN LEFT MODDERFONTEIN ROAD, TURN LEFT WORDSWORTH STREET, TURN RIGHT INTO SHAKESPEAR STREET,
- 7.1.1.5. JOHANNESBURG PARK CENTRAL TAXI RANK/JACK MINCER (Origin), RANDBURG MAIN TAXI RANK @ HOMESTEAD ROAD (Destination) - GPCOJATA0325(1001KS1001L700051457)FROM JOHANNESBURG PARK CENTRAL TAXI RANK, LEFT INTO TWIST STREET PROCEED INTO EMPIRE ROAD, RIGHT INTO JAN SMUTS AVENUE, LEFT INTO RANDBURG TAXI RANK (OFF-LOAD), BACK INTO JAN SMUTS, RIGHT INTO HENDRICK VERWOERD DRIVE, LEFT INTO HOMESTEAD TAXI RANK (OFF-LOAD), BACK INTO HENDRICK VERWOERD INTO MAIN ROAD, TURN LEFT INTO WILLIAM NICOL, INTO SLOWNS SHOPPING CENTRE, BACK INTO WILLIAM NICOL, RIGHT INTO PETER PLACE, INTO HOMESTEAD TAXI RANK. RETURN WITH THE SAME ROUTE AS ABOVE
- 7.1.1.6. JOHANNESBURG PARK CENTRAL TAXI RANK/JACK MINCER (Origin), SANDTON MAIN TAXI RANK @ 5TH STREET (Destination) - GPCOJATA0329(1001KS1001KU00051458)FROM JOHANNESBURG PARK CENTRAL TAXI RANK, LEFT INTO TWIST STREET, RIGHT CLARENDON PLACE, PROCEED TO LOUIS BOTHA, LEFT HOUGHTON DRIVE, PROCEED TO JOE SLOVO DRIVE TURN INTO RIGHT 2ND STREET, LEFT INTO WEST STREET, PROCEED INTO CENTRAL STREET, RIGHT INTO KRUGER STREET, LEFT INTO ATHOL OAKLANDS, VIA BERNAM, LEFT INTO CORLETT DRIVE, RIGHT INTO RUDD, VIA ILLOVO, INTO RIVONIA ROAD, LEFT INTO WITKOPPEN, INTO CAMBRIDGE ROAD IN PETERVALE. BACK TO SANDTON MAIN TAXI RANK AT 5TH STREET AND BACK IN THE SAME ROUTE IN REVERSE.
- 7.1.1.7. JOHANNESBURG PARK CENTRAL TAXI RANK/JACK MINCER (Origin), CENTURION TAXI RANK (Destination) -GPCOJATA0310(1001KS1001KT10051459)FROM JOHANNESBURG PARK CENTRAL TAXI RANK, LEFT INTO TWIST STREET, TURN RIGHT CLARENDON PLACE, PROCEED INTO LOUIS BOTHA AVENUE, LEFT INTO HOUGHTON DRIVE, PROCEED TO JOE SLOVO DRIVE PROCEED INTO N1 NORTH, RIGHT INTO OLIFANTSFONTEIN OFF RAMP, LEFT INTO OLD PRETORIA ROAD, RIGHT BRAKFONTEIN ROAD, PROCEED INTO HIGHVELD CBD AREA, BACK INTO OLD PRETORIA ROAD, BACK INTO OLD JOHANESSBURG ROAD, RIGHT INTO ROOIHUIS KRAAL AVE INTO THE SHOPPING COMPLEX, BACK INTO OLD JOHANNESBURG ROAD R101, RIGHT

INTO SAREL BAAND STREET, M25, PROCEED VICKI DRIVE (CICULAR), SAREL STREET (M25), RIGHT INTO OLD JOHANESSBURG ROAD, (R101), RIGHT INTO LENCHEN AVENUE, NORTH, SUID STREET, TO CENTURION EXISTING TAXI RANK AND RETURN VIA THE SAME ROUTE.

7.1.1.8. JOHANNESBURG PARK CENTRAL TAXI RANK/JACK MINCER (Origin), WATERFRONT/AVENTURA GOLF MAIN TAXI RANK (Destination) - GPCOJATA0318(1001KS1001L100051460)FROM JOHANNESBURG PARK CENTRAL TAXI RANK, LEFT INTO TWIST, PROCEED TO CLAREDON PLACE, PROCEED TO EMPIRE ROAD, RIGHT INTO JAN SMUTS, LEFT INTO REPUBLIC ROAD, LEFT INTO WATER FRONT SHOPPING CENTRE (AVENTURA GOLF MAIN TAXI RANK).

RETURN: THE SAME ROUTE IN REVERSE UP TO EMPIRE ROAD, RIGHT INTO CLAREDON PLACE, RIGHT INTO CLAIM STREET, RIGHT INTO PLEIN STREETINTO JACK MINCER TAXI RANK

7.1.1.9. JOHANNESBURG PARK CENTRAL TAXI RANK/JACK MINCER (Origin), BRYANSTON TEMPORARY ALLOCATED TAXI RANK (Destination) - GPCOJATA0317(1001KS1001L000051461)FROM JOHANNESBURG PARK CENTRAL TAXI RANK, TURN LEFT INTO TWIST STREET, INTO EMPIRE ROAD, RIGHT INTO JAN SMUTS AVENUE, RIGHT INTO WILLIAM NICOL HIGHWAY, INTO BRYANSTON SHOPPING CENTRE TEMPORARY ALLOCATED TAXI RANK AT CORNER HOBART ROAD AND WILLIAM NICOL HIGHWAY.

RETURN: INTO WILLIAM NICOL, VIA SILOWNS BACK INT WILLIAM NICOL, INTO JAN SMUTS, LEFT INTO EMPIRE, RIGHT INTO CLAIM STREET, AND RIGHT INTO PLEIN STREET INTO PARK CENTRAL.

- 7.1.1.1 JOHANNESBURG PARK CENTRAL TAXI RANK/JACK MINCER (Origin), LIMBRO PARK BUSINESS CENTRE TEMPORARY ALLOCATED TAXI RANK (Destination) - GPCOJATA0313(1001KS1001KW00051462)FROM JOHANNESBURG PARK CENTRAL TAXI RANK, TURN RIGHT INTO TWIST, CLAREDON PLACE, LOUIS BOTHA AVENUE, RIGHT INTO DUNNATOR, HATHORN, LEFT VILJOEN, JOSEPH AVENUE, ATHOL, JOHANESSBURG ROAD. LEFT INTO 2ND STREET, CORLET DRIVE, VAN DER LINDE, CANNING ROAD, MAIN ROAD, SHAKESPEARE ROAD, RIGHT VICTORIA ROAD, LEFT INTO SHERDIDAN ROAD, RIGHT INTO LONDON ROAD, LEFT INTO 1ST ROAD, LEFT INTO 2ND AVENUE, RIGHT INTO 3RD ROAD, LEFT INTO MALBORO ROAD, RIGHT INTO LIMBRO PARK BUSINESS CENTRE TEMPORARY ALLOCATED TAXI RANK AND RETURN WITH THE SAME ROUTE IN REVERSE.
- 7.1.1.1 JOHANNESBURG PARK CENTRAL TAXI RANK/JACK MINCER (Origin), MIDRAND MAIN TAXI RANK @ HALFWAY HOUSE (Destination) - GPCOJATA0339(1001KS1001KN00051463)FROM JOHANNESBURG PARK CENTRAL TAXI RANK/ JACK MINCER IN NOORD STREET INTO TWIST STREET, INTO CLARENDON PLACE, INTO LOUIS BOTHA AVENUE, INTO HOUGHTON DRIVE, INTO N1 NORTH. RIGHT MALBORO DRIVE, LEFT INTO MAIN PRETORIA ROAD VIA KELVIN, RIGHT INTO GIBSON DRIVE, INTO BUCCLEUCH SHOPPING CENTRE, BACK INTO MAIN PRETORIA ROAD, RIGHT INTO WOODMEAD DRIVE, RIGHT INTO WOODMEAD SHOPPING CENTRE (OFF-LOAD & PICK-UP PASSENGERS), BACK INTO WOODMEAD DRIVE, TURN RIGHT INTO R564, WOODMEAD NORTH, TURN LEFT INTO MAIN PRETORIA ROAD, TURN LEFT INTO ALLANDALE DRIVE, TURN RIGHT INTO BEKKER STREET, INTO WATERFALL PARK (OFF-LOAD & PICK-UP PASSENGERS), PROCEED INTO VORNA VALLEY SHOPPING CENTRE, BACK INTO LEVER ROAD, PROCEED TO HALFWAY SHOPPING CENTRE, BACK TO LEVER ROAD, INTO MIDWAY SHOPPING CENTRE, PROCEED TO SUPER SPAR SHOPPING CENTRE, PROCEED TO CARLSWALD SURBURB, BACK INTO LEVER ROAD, PROCEED TO MIDWAY SHOPPING CENTRE, PROCEED INTO VODA WORLD, THEN PROCEED TO NOORDWYK SHOPPING CENTRE, BACK INTO LEVER ROAD, INTO LE ROUX AVE, VIA CENETARY CENTRE, INTO GRAND CENTRAL (OFF-LOAD & PICK UP PASSENGERS), BACK INTO RICHARDS AVENUE, VIA GALLAGER ESTATE, TURN INTO MAIN PRETORIA ROAD, INTO HALFWAY HOUSE TAXI RANK, TURN RIGHT INTO MAIN PRETORIA ROAD VIA CROWTHRONE, BACK INTO MAIN PRETORIA ROAD, INTO COOPERATE PARK INDUSTRY, BACK TO PRETORIA ROAD INTO COOPERATES PARK NORTH, TURN RIGHT INTO SAMRAND PARK, TURN LEFT INTO OLIEVENHOUTBOSCH VIA KOSMOSDAL INDUSTRY (PICK UP & OFF-LOAD), INTO SAMRAND INDUSTRIAL AREA, BACK WITH THE SAME ROUTE TO JOHANNESBURG IN REVERSE.
- 7.1.1.1 JOHANNESBURG PARK CENTRAL TAXI RANK/JACK MINCER (Origin), NORWOOD BUS AND TAXI TERMINAL AT ATHOL AND HAMLIN STREET (Destination) - GPCOJATA0321(1001KS1001L300051464)FROM JOHANNESBURG PARK CENTRAL TAXI RANK/ JACK MINCER TAXI RANK, LEFT INTO TWIST STREET, INTO CLAREDON PLACE, LOUIS BOTHA, TURN LEFT INTO OSBORN DRIVE, TURN RIGHT INTO GRANT AVENUE, PROCEED INTO 6TH AVENUE, TURN RIGHT INTO NORWOOD SHOPPING CENTRE, BACK INTO 6TH AVENUE, TURN RIGHT INTO HAMLIN EXTENSION, TURN INTO BUS AND TAXI TERMINAL AT ATHOL ROAD, BACK INTO HAMLIN STREET, TURN RIGHT INTO SCOTTS STREET (OFF-LOAD & PICK UP PASSENGERS), BACK INTO HAMLIN STREET, INTO BUS & TAXI TERMINAL AND RETURN VIA THE SAME ROUTE IN REVERSE.
- 7.1.1.1 JOHANNESBURG PARK CENTRAL TAXI RANK/JACK MINCER (Origin), MODDERFONTEIN BUS AND TAXI

TERMINUS (Destination) - GPCOJATA0322(1001KS1001L400051465)FROM JOHANNESBURG PARK CENTRAL TAXI RANK/ JACK MINCER, TURN LEFT INTO TWIST STREET AND TURN RIGHT INTO CLARENDON PLACE JOINING LOUIS BOTHA AVENUE. PROCEEDING TO ORANGE GROVE AND RIGHT INTO DUNNATOR STREET, LEFT INTO HATHORN STREET STRAIGHT INTO GEORGE AVENUE AND RIGHT INTO CLUB STREET, RIGHT INTO 8TH AVENUE, RIGHT INTO 4TH STREET, TURN LEFT INTO VAN RIEBEECK IN EDENVALE AND PROCEED WITH VAN RIEBEECK STREET, TURN RIGHT INTO GREENSTONE SHOPPING CENTRE, BACK INTO EDENVALE ROAD THEN PROCEED LONGMEADOW BUSSINESS PARK (OFF-LOAD AND LOAD PASSENGERS AT EAST CIRCLE), TURN LEFT INTO MODDERFONTEIN ROAD, (R25), CURVE LEFT INTO JOHANNESBURG ROAD, PROCEEDING INTO CANRENARY STREET, LEFT HIGH STREET, LEFT AGAIN INTO BLOEMFONTEIN AVENUE, UP TO MODDERFONTEIN BUS AND TAXI TERMINUS.

RETURN JOURNEY: BACK INTO BLOEFONTEIN AVENUE, INTO GEORGE STREET, RIGHT INTO MODDERFONTEIN ROAD (R25) CIRCLE, INTO FOUNDERS VIEW BUSINESS INDUSTRY, BACK INTO MODDERFONTEIN ROAD (R25) INTO THE SAME ROUTE DESCRIBED ABOVE TO JOHANNESBURG.

7.1.1.1 JOHANNESBURG PARK CENTRAL TAXI RANK/JACK MINCER (Origin), FOURWAYS SHOPPING CENTRE MAIN TAXI RANK (Destination) - GPCOJATA0338(1001KS1001LE00051466)FROM JOHANNESBURG PARK CENTRAL TAXI RANK/ JACK MINCER, TURN LEFT INTO TWIST STREET, TURN RIGHT INTO CLAREDON PLACE, PROCEED TO LOUIS BOTHA AVENUE, TURN LEFT INTO HOUGHTON DRIVE, PROCEED TO JOE SLOVO DRIVE, INTO N1 NORTH , PROCEED TO BEN SCHOEMAN INTO ROODEPOORT HIGHWAY, TURN LEFT R511 WILLIAM NICOL DRIVE, TURN SLOWNS SHOPPING CENTER, BACK INTO WILLIAM NICOL, LEFT INTO KING FISCHER STREET, INTO DOUGLASDALE SHOPPING CENTRE, BACK INTO WILLIAM NICOL, TURN RIGHT INTO MONTE CASINO BULARVARD, INTO TAXI RANK AT MONTE CASINO (OFF-LOADING & PICK UP PASSENGERS), TURN LEFT INTO WITTENKOPEN ROAD, RIGHT INTO PINELOPE STREET, INTO FOURWAYS CROSSING SHOPPING CENTRE, LEFT INTO WILLIAM NICOL, INTO GRAIGAVON STREET, INTO FOURWAY SHOPPING CENTRE (OFF-LOADING PASSENGERS), PROCEED TO ROOS STREET, TURN RIGHT INTO URANIUM STREET, RIGHT INTO LONEHILL BULAVARD INTO LONHILLE SHOPPING CENTRE, INTO TAXI LOADING BAY,

RETURN JOURNEY:

TURN RIGHT INTO LONEHILLE BOULEVARD, TURN LEFT INTO MAIN ROAD LEFT INTO ZINNIA ROAD INTO CASTLE KAYALAMI. BACK INTO MAIN ROAD. TURN RIGHT INTO WITKOPPEN ROAD, RIGHT INTO WILLIAM NICOL, AND LEFT INTO GRAIGAVON INTO FOURWAYS TAXI RANK. BACK TO JOHANNESBURG USING THE SAME ROUTE.

- 7.1.1.1 JOHANNESBURG PARK CENTRAL TAXI RANK/JACK MINCER (Origin). SANDTON MAIN TAXI RANK @ 5TH STREET (Destination) - GPCOJATA0328(1001KS1001KU00051467) FROM JOHANNESBURG PARK CENTRAL TAXI RANK/ JACK MINCER, TURN LEFT INTO TWIST, TURN RIGHT INTO CLARENDEN PLACE, PROCEED TO LOUIS BOTHA AVENUE, LEFT INTO HOUGHTON DRIVE INTO JOE SLOVO DRIVE, TURN RIGHT INTO NEWTON ROAD, TURN LEFT WEST STREET, PROCEED STRAIGHT INTO CENTRAL STREET. TURN RIGHT INTO PRETORIA STREET VIA OAKLANDS, LEFT INTO KRUGER STREET, TURN LEFT INTO ATHOL OAKLANDS ROADS VIA BERNAM, TURN LEFT INTO CENTRAL AVENUE, TURN RIGHT INTO RIVONIA ROAD. LEFT INTO SANDTON TAXI RANK, BACK INTO RIVONIA ROAD, TURN LEFT INTO GRAYSTON DRIVE, TURN RIGHT INTO 11TH STREET IN BENMORE. VIA PARKMORE BUS AND TAXI TERMINAL, PROCEED TO PARKMORE GARDERNS, TURN RIGHT INTO OLYMPIA AVENUE, PROCEED INTO COLERAINE DRIVE TURN LEFT INTO BALLYCLARE DRIVE, RIGHT INTO RIVER CLUB SHOPPING CETRE, LFET INTO COLERAINE DRIVE, TURN LEFT INTO SUMMIT DRIVE INTO RIVERSIDE SHOPING CENTRE, BACK INTO BRYNSTON DRIVE, BACK INTO SUMMIT DRIVE VIA MORNING SHOPPING CENTRE, PROCEED TO MORNING SIDE MANOR, BACK INTO RIVONIA ROAD, RIGHT INTO RIVONIA BOULERVARD, LEFT INTO 12TH STREET, PETER VALE BACK INTO RIVONIA ROAD, LEFT INTO WITKOPEN, R564, LEFT INTO CAMBRIDGE BUSINESS PARK, INTO CAMBRIDGE ROAD INTO PETER VALE, TURN RIGHT INTO PAULSHOF PROCEED TO UMHLANGA AVENUE, LEFT INTO WITKOPEN ROAD(R564), LEFT INTO RIVONIA ROAD. PROCEED TO LEEUKOP GOLF COURSE.RETURN TO LEEUKOP ROAD INTO THE SHOPPING CENTER, INTO RIVONIA ROAD, LEFT INTO WITKOPEN, LEFT INTO NANYUKI ROAD INT SUNNINGHILL BUSINNES PARK, BACK INTO NANYUKI ROAD INTO BOLLING AVENUE, INTO GALOR MANOR, RIGHT INTO GALOR MANOR SHOPPING CENTER, BACK INTO BOLLING ROAD, STRAIGHT INTO KRAMER VILLE CBD AREA, PROCEED TO CATHRINE STREET, INTO 5TH STREET TAXI RANK IN SANDTON.
- 7.1.1.1 JOHANNESBURG PARK CENTRAL TAXI RANK/JACK MINCER (Origin), JABULA MAIN TAXI RANK IN EDENVALE (Destination) - GPCOJATA0334(1001KS1001LB10051468)FROM JOHNNESBURG PARK CENTRAL TAXI RANK, TURN LEFT INTO TWIST STREET, TURN RIGHT INTO CLARENDON PLACE, PROCEED TO LOUIS BOTHA, TURN RIGHT INTO 7TH STR, LEFT INTO 9TH, RIGHT INTO 8TH AVENUE, PROCEED TO CLUB STR PROCEED INTO LINKSFIELD ROAD VIA GLENDOWER, INTO 8TH AVENUE, RIGHT INTO 4TH STREET, RIGHT INTO VAN RIEBECK AVENUE (OFF-LOAD AT EDENMALL RANK) BACK INTO VAN RIEBECK STREET (OFF-LOADING AT EASTLEIGH), BACK INTO EDENVALE ROAD, RIGHT INTO GREENSTONE SHOPPING CENTRE, BACK INTO EDENVALE ROAD

INTO LONG MEADOW CIRCLE, BACK INTO EDENVALE ROAD, INTO VAN RIEBECK STREET, RIGHT INTO 7TH STREET, PROCEED INTO JABULA TAXI RANK IN EDENVALE.

RETURN: FROM 7TH STREET, TURN RIGHT INTO POTGIETER STREET, USING THE SAME ROUTE AS ABOVE IN REVERSE.

- 7.1.1.1 MIDRAND MAIN TAXI RANK @ HALFWAY HOUSE (Origin), BELLE OMBRE BUS AND TAXI TERMINUS (Destination) -GPCOJATA0307(1001KN1001KK10051469)FROM MIDRAND MAIN TAXI RANK, TURN RIGHT INTO MAIN STREET, TURN RIGHT INTO PRETORIA MAIN ROAD, TURN RIGHT INTO BRAKFONTEIN ROAD, PROCEED TO HIGHVELD CBD AREA, BACK INTO OLD JOHANNESBURG ROAD, TURN RIGHT INTO ROOIHUISKRAAL INTO THE SHOPPING COMPLEX, BACK INTO OLD JOHANNESBURG ROAD, VIA VALHALLA, PROCEED TO VOORTREKKER HOOGTE, INTO POTGIETER STREET, INTO BELLE OMBRE TAXI AND BUS TERMINALS. RETURN JOURNEY INTO SCHUBART STREET INTO THE SAME ROUTE DESCRIBED ABOVE.
- 7.1.1.1 MIDRAND MAIN TAXI RANK @ HALFWAY HOUSE (Origin), RIET-GAT TAXI RANK (MABOPANE) (Destination) -GPCOJATA0333(1001KN1001KJ10051470)FROM MIDRAND TAXI RANK, LOAD, TURN RIGHT INTO SOUTH STREET, tURN RIGHT INTO OLD PRETORIA MAIN ROAD, PROCEED STRAIGHT INTO VALLALA VOORTREKKER HOOGTER, PROCEED STRAIGHT INTO POTGIETER STREET, TURN LEFT BLOED STREET, TURN RIGHT INTO DF MALAN DRIVE WEST, TURN LEFT INTO R80 (MABOPANE HIGHWAY), PROCEED AND TURN LEFT INTO MABOPANE STATION REITGAT TAXI RANK, DROP OFF AND LOAD
- 7.1.1.1 RANDBURG MALL TAXI RANK @ JAN SMUTS & HENDRICK VERWOERD DRIVE (Origin), JOHANNESBURG PARK CENTRAL TAXI RANK/JACK MINCER (Destination) - GPCOJATA0340(1001L81001KS00051471)FROM RANDBURG MALL TAXI RANK AT JAN SMUTS AND HENDRICK VERWOERD AVENUES, TURN RIGHT INTO JAN SMUTS AVENUE, LEFT INTO WELLS AVENUE, PROCEED INTO MAIN AVENUE, RIGHT INTO 4TH AVENUE, PROCEED INTO 7TH AVENUE, LEFT INTO NEW TOWN AVENUE, VIA KILLARNEY, RIGHT INTO JOE SLOVO DRIVE, PROCEED INTO HOUGHTON DRIVE, RIGHT INTO LOUIS BOTHA AVENUE, TURN LEFT INTO CLAIM STREET, TURN RIGHT INTO PLEIN STREET INTO JACK MINCER/PARK CENTRAL TAXI RANK.

RETURN JOURNEY: LEFT INTO TWIST STREET, RIGHT INTO CLAREDON PLACE, THEN FOLLOW THE ROUTE AS ABOVE.

7.1.1.2 SANDTON MAIN TAXI RANK @ 5TH STREET (Origin), BELLE OMBRE BUS AND TAXI TERMINUS (Destination) -GPCOJATA0311(1001KU1001KK10051472)FROM SANDTON MAIN TAXI RANK AT 5TH STREET, INTO KATHRINE STREET TURN RIGHT INTO MARLBORO DRIVE, TURN LEFT INTO N1 NORTH PROCEED INTO POTGIETER STREET, INTO BELLE OMBRE TAXI AND BUS AND TERMINALS.

RETURN JOURNEY : INTO SCHUBART AND INTO N1 NO SOUTH, TURN LEFT INTO ROODEPOORT HIGHWAY, TURN LEFT INTO RIVONIA OFF-RAMP INTO RIVONIA ROAD VIA RIVONIA MORNING SIDE , TURN RIGHT INTO SANDTON TAXI RANK.

7.1.1.2 ALEXANDRA MAIN TAXI RANK @ 15TH AVENUE (Origin), EASTGATE MAIN TAXI RANK @ THE SHOPPING CENTRE (Destination) - GPCOJATA0336(1001KI1001LD10051473)STARTING FROM ALEXANDRA MAIN TAXI RANK AT 15TH AVENUE TAXI RANK, TURN RIGHT INTO ROOSEVELDT, RIGHT INTO WATT STREET, INTO PAN AFRICA TAXI RANK, LEFT INTO 3RD STREET, RIGHT INTO WATT STREET, LEFT INTO MAIN PRETORIA ROAD, PROCEED TO LOUIS BOTHA AVENUE, LEFT INTO ATHOL AVENUE, PROCEED LEFT INTO FREDERICK STREET. PROCEED INTO FRIEDLAND AVENUE, INTO QUEENS STREET, LEFT INTO CUMBERLAND ROAD, PROCEED INTO BRADFORD ROAD, LEFT INTO EASTGATE TAXI RANK. (OFFLOAD AND PICK-UP PASSENGERS). RETURN INTO CUMBERLAND ROAD, LEFT INTO BEDFORDVIEW SHOPPING COMPLEX, BACK INTO CUMBERLAND ROAD, LEFT INTO KITCHENER AVENUE THROUGH TO MARATHON STREET, RIGHT INTO JULES STREET, TURN LEFT INTO 1ST STREET JOIN MAIN REEF ROAD, LEFT INTO LOWER GERMISTON ROAD, BACK TO MAIN REEF ROAD, USING THE SAME ROUTES UP TO EASTGATE TAXI RANK.

RETURN JOURNEY: USING THE SAME ROUTE TO PAN AFRICA TAXI RANK, LEFT INTO 2ND STREET, PROCEED TO SELBOURNE, LEFT INTO 12TH AVENUE, RIGHT INTO SELBOURNE NORTH, RIGHT INTO 15TH AVENUE, LEFT INTO SELBOURNE, RIGHT INTO 18TH AVENUE VIA EASTBANK, VIA FAR EASTBANK, RIGHT INTO FAR EASTBANK DRIVE, LEFT INTO SA AVENUE, PROCEED TO SA CRESCENT INTO TSUTSUMANI VILLAGE, BACK INTO TAXI RANK @ 15TH AVENUE

7.1.1.2 ALEXANDRA MAIN TAXI RANK @ 15TH AVENUE (Origin), RANDBURG MAIN TAXI RANK @ HOMESTEAD AND HENDRICK VERWOERD DRIVE (Destination) - GPCOJATA0330(1001KI1001LA00051474)FROM 15TH AVENUE TAXI RANK, TURN RIGHT INTO ROOSEVELT, TURN RIGHT WATT STREET, INTO PAN AFRICA TAXI RANK, LEFT INTO

3RD STREET, RIGHT INTO WATT, LEFT INTO MAIN PRETORIA ROAD, TURN RIGHT ARKWRIGHT ROAD, PROCEED INTO KATHRINE STREET, PROCEED TO GRAYSTON DRIVE, TURN RIGHT INTO SANDTON DRIVE, TURN RIGHT INTO WILLIAM NICO, TURN LEFT REPUBLIC ROAD, TURN RIGHT JAN SMUTS AVENUE, LEFT INTO RANDBURG MALL TAXI RANK(OFF-LOAD & PICK- UP), LEFT INTO JAN SMUTS AVENUE, RIGHT INTO HENDRICK VERWOERD DRIVE, LEFT INTO HOMESTEAD TAXI RANK

RETURN: TURN LEFT INTO HENDRIK VERWORED DRIVE, RIGHT INTO PETER PLACE, LEFT INTO THE SHOPPING CENTER, RETURN TO HENDRIK VERWOERD DRIVE, LEFT INTO JAN SMUTS, RIGHT INTO RANBURG MALL TAXI RANK, PICK-UP, TRAVEL BACK WITH THE SAME ROUTE AS ABOVE.

7.1.1.2 ALEXANDRA MAIN TAXI RANK @ 15TH AVENUE (Origin), MIDRAND MAIN TAXI RANK @ HALFWAY HOUSE (Destination) - GPCOJATA0337(1001KI1001KN00051475)FROM ALEXANDRA MAIN TAXI RANK @ 15TH AVENUE, RIGHT INTO ROOSEVELDT STREET, RIGHT INTO WATT STREET, INTO PAN AFRICA TAXI RANK, LEFT INTO 3RD STREET, RIGHT INTO WATT STREET, RIGHT INTO PRETORIA MAIN ROAD, VIA KELVIN, LEFT INTO ALLANDALE ROAD, RIGHT INTO PRETORIA MAIN ROAD, RIGHT INTO PRETORIA MAIN STREET AT MIDRAND MAIN TAXI RANK (OFF-LOAD), BACK TO MAIN STREET, RIGHT INTO OLD PRETORIA ROAD, RIGHT INTO GRAND CENTRAL (OFF-LOAD PASSENGERS), BACK TO PRETORIA MAIN ROAD, LEFT INTO COOPERATE PARK, BACK TO MAIN PRETORIA ROAD, INTO COOPERATE PARK NORTH, RETURN TO MAIN PRETORIA ROAD, RIGHT INTO OLIFANTS ROAD, LEFT INTO LEVER ROAD IN NOORDWYK, LEFT INTO VODA WORLD, LEFT INTO LE ROUX AVENUE, PROCEED TO CRESWALD STREET, PROCEED TO MIDWAY SHOPPING CENTRE, PROCEED VORNA VALLEY, BACK TO LEVER ROAD, INTO LE ROUX TO HALFWAY HOUSE MAIN TAXI RANK IN MIDRAND.

RETURN JOURNEY: AS DESCRIBED ABOVE IN REVERSE.

7.1.1.2 ALEXANDRA MAIN TAXI RANK @ 15TH AVENUE (Origin), JOHANNESBURG PARK CENTRAL TAXI RANK/JACK MINCER (Destination) - GPCOJATA0326(1001KI1001KS00051476)FROM ALEXANDRA MAIN TAXI RANK @ 15TH AVENUE, RIGHT INTO ROOSEVELDT, RIGHT INTO WATT STREET INTO PAN AFRICA TAXI RANK, LEFT INTO 3RD STREET, RIGHT INTO WATT STREET, LEFT INTO MAIN PRETORIA ROAD PROCEED INTO LOUIS BOTHA AVENUE VIA BALFOUR SHOPPING CENTRE VIA ORANGE GROVE VIA YEOVILLE PROCEED TO CLAREDON PLACE PROCEED TO KLEIN STREET, LEFT INTO BREE STREET, LEFT INTO TWIST STREET INTO JACK MINCER/PARK CENTRAL TAXI RANK.

RETURN JOURNEY: TURN LEFT INTO TWIST INTO CLAREDON PLACE THEN USE THE SAME ROUTE AS ABOVE.

ALTERNATIVE RETURN JOURNEY:

FROM JACK MINCER, LEFT INTO TWIST, TURN RIGHT INTO CLAREDON PLACE, PROCEED TO LOUIS BOTHA, TURN LEFT INTO HOUGHTON DRIVE, PROCEED TO JOE SLOVO DRIVE, RIGHT INTO N1 SOUTH INTO N1 NORTH, OFF-RAMP INTO GREYSTON DRIVE, TURN RIGHT INTO GREYSTON DRIVE, PROCEED TO RAUTENBACH STREET, LEFT INTO FOX STREET, RIGHT INTO THORA CRESENT, LEFT MAIN PRETORIA ROAD, RIGHT INTO 4TH STREET IN MALBORO, RIGHT INTO 1ST AVENUE, LEFT INTO VASCO DA GAMA, RIGHT INTO 16TH AVENUE, RIGHT INTO SELBOURNE STREET INTO 15 TH AVENUE MAIN TAXI RANK.

7.1.1.2 ALEXANDRA MAIN TAXI RANK @ 15TH AVENUE (Origin), DENVER BUS AND TAXI TERMINUS @ MAIN REEF ROAD (Destination) - GPCOJATA0335(1001KI1001LC10051477)FROM ALEXANDRA MAIN TAXI RANK @ 15TH AVENUE, TURN RIGHT INTO ROOSEVELDT STREET, RIGHT INTO WATT STREET, INTO PAN AFRICA TAXI RANK, LEFT INTO 3RD STREET, RIGHT INTO WATT STREET, INTO MAIN PRETORIA ROAD, PROCEED TO LOUIS BOTHA, TURN , LEFT INTO ACORN AVENUE, LEFT INTO ST PETER ROAD, PROCEED TO BEZUIDENHOUT STREET, PROCEED ECKSTEIN STREET, PROCEED INNES STREET, PROCEED INTO OBSERVATORY AVENUE, JOINING THE CURVE, 5TH STREET, INTO KITCHENER AVENUE, PROCEED TO MARATHON STREET, RIGHT INTO JULES STREET, THEN LEFT INTO 1ST STREET, PROCEED INTO MAIN REEF IN DENVER PROCEED THROUGH TO LOWER GERMISTON(OFF-LOAD AND PICK-UP)

RETURN: USE SAME ROAD UNTIL PAN AFRICA TAXI RANK, LEFT INTO 2ND STREET, PROCEED INTO SELBOURNE, LEFT TO 12TH AVENUE, RIGHT INTO SELBOURNE NORTH, RIGHT INTO 15TH AVENUE, LEFT INTO SELBOURNE, RIGHT TO 18TH AVENUE, LEFT TO ROOSEVELDT VIA EASTBANK, VIA FAR EASTBANK, RIGHT INOT FAR EASTBANK DRIVE,LEFT INTO SOUTH AFRICA CRESCENT IN TSUTSUMANI VILLAGE. BACK TO TAXI RANK IN 15TH AVENUE.

7.1.1.2 ALEXANDRA MAIN TAXI RANK @ 15TH AVENUE (Origin), NATALSPRUIT HOSPITAL TAXI RANK IN KATLEHONG (Destination) - GPCOJATA0323(1001KI1001L510051478)FROM ALEXANDRA MAIN TAXI RANK @ 15TH AVENUE, TURN RIGHT INTO ROOSEVELT, TURN RIGHT INTO WATT STREET, TURN LEFT INTO 2ND STREET, TURN INTO PAN AFRICA TAXI RANK, TURN LEFT INTO LONDON ROAD, TURN RIGHT INTO CANNING ROAD, INTO MAIN

ROAD THEN PROCEED TO WORDSWORTH ROAD, TURN LEFT INTO MODDERFONTEIN ROAD, LEFT INTO N3, LEFT INTO R103, INTO REEF ROAD, INTO MASAKHANE STREET, INTO KGOTSO STREET, RIGHT INTO NATALSPRUIT TAXI RANK IN KATLEHONG.

RETURN JOURNEY: FROM KATLEHONG WITH THE SAME ROUTE UP TO PAN AFRICA TAXI RANK, LEFT INTO SECOND STREET, RIGHT INTO SELBOURNE STREET, LEFT INTO 12TH AVENUE, RIGHT INTO SELBOURNE NORTH, RIGHT INTO 15TH AVENUE, LEFT INTO SELBOURNE, RIGHT INTO 18TH AVENUE, LEFT INTO ROOSEVELDT VIA FAR EASTBANK, RIGHT INTO FAR EASTBANK DRIVE, LEFT INTO AFRICA STREET, INTO SOUTH AFIRICA CRESCENT INTO TSUTSUMANI VILLAGE AND RETURN TO 15TH AVENUE TAXI RANK.

- 7.1.1.2 ALEXANDRA MAIN TAXI RANK @ 15TH AVENUE (Origin), KEMPTON PARK STATION TAXI RANK (Destination) -GPCOJATA0309(1001KI1001K610051479)FROM ALEXANDRA MAIN TAXI RANK AT 15TH AVENUE, TURN RIGHT INTO ROOSEVELT ROAD, RIGHT INTO WATT STREET, INTO PAN AFRICA TAXI RANK, RIGHT INTO 2ND STREET, TURN LEFT INTO LONDON ROAD, RIGHT INTO CANNING ROAD, PROCEED INTO MAIN ROAD, PROCEED INTO WORDSWORTH ROAD, TURN LEFT INTO MODDERFONTEIN ROAD, CURVE RIGHT INTO JOHANNESBURG ROAD, PROCEED INTO CENTENARY ROAD, LEFT INTO HIGH STREET, LEFT INTO BLOEMFONTEIN AVENUE, INTO BUS AND TAXI TERMINALS IN MODDERFONTEIN, RETURN BACK INTO BLOEMFONTIEN AVENUE, VIA HIGH STREET, VIA FOUNDERS VIEW (DROP OFF & PICK UP) LEFT INTO (R25) KEMPTON PARK PROCEED TO (M39) KEMPTON PARK, TURN LEFT INTO C.R. SWART STREET, TURN RIGHT INTO PRETORIA ROAD, TURN RIGHT INTO KEMPTON PARK TAXI RANK AND BACK, RETURN THE SAME ROUTE IN REVERSE.
- 7.1.1.2 ALEXANDRA MAIN TAXI RANK @ 15TH AVENUE (Origin), CRADOCK MAIN TAXI RANK IN ROSEBANK (Destination) - GPCOJATA0320(1001KI1001L200051480)FROM ALEXANDRA MAIN TAXI RANK AT 15TH AVENUE, TURN RIGHT INTO ROOSEVELDT, RIGHT INTO WATT STREET, INTO PAN AFRICA TAXI RANK, LEFT INTO 3RD STREET, RIGHT INTO WATT STREET, LEFT INTO MAIN PRETORIA STREET, PROCEED IN LOUIS BOTHA AVENUE, RIGHT INTO CORLETTE DRIVE, LEFT INTO OXFORD ROAD, RIGHT INTO JELLICO STREET, LEFT INTO JAN SMUTS AVENUE, LEFT INTO BOLTON DRIVE, LEFT INTO OXFORD ROAD, TURN LEFT INTO BIERMAN ROAD, RIGHT INTO CRADOCK TAXI RANK IN ROSEBANK AND RETURN SAME ROUTE IN REVERSE.
- 7.1.1.2 ALEXANDRA MAIN TAXI RANK @ 15TH AVENUE (Origin), GATEWAY/CENTURION MAIN TAXI RANK (Destination) -GPCOJATA0304(1001KI1001KM10051481)FROM ALEXANDRA MAIN TAXI RANK AT 15TH AVENUE, TURN RIGHT INTO ROOSEVELDT, TURN LEFT INTO WATT STREET, VIA PAN AFRICA TAXI RANK, TURN RIGHT INTO MAIN PRETORIA ROAD VIA HALFWAY HOUSE TAXI RANK TURN INTO MAIN PRETORIA ROAD, TURN RIGHT INTO BRAKFONTEIN ROAD OFF-LOAD PROCEED INTO HIGHVELD CBD AREA, BACK INTO OLD JOHANESSBURG ROAD, TURN RIGHT INTO ROOIHUISKRAAL AVENUE, TURN INTO SHOPPING COMPLEX IN CENTURION, BACK TO OLD JOHANNESBURG ROAD TURN RIGHT INTO SAREL BAARD STREET (M25), (OFF LOAD AND PICK UP AT VICKI DRIVE CICULAR), BACK TO SAREL BAARD STREET (M25), BACK TO OLD JOHANESSBURG ROAD (101), RIGHT INTO LENCHEN-AVENUE, PROCEED INTO LENCHEN-AVENUE NORTH, INTO SUID STREET, LEFT INTO THE EXISTING TAXI RANK IN CENTURION AND RETURN VIA THE SAME ROUTE IN REVERSE.
- 7.1.1.3 ALEXANDRA MAIN TAXI RANK @ 15TH AVENUE (Origin), CRAIGHALL PARK TEMPORARY ALLOCATED TAXI RANK (Destination) - GPCOJATA0316(1001KI1001KZ00051482)FROM ALEXANDRA MAIN TAXI RANK AT 15TH AVENUE, TURN RIGHT ROOSEVELT, RIGHT INTO WATT STREET,INTO PAN AFRICA TAXI RANK, LEFT INT 3RD STREET TURN RIGHT INTO WATT STREET, LEFT INTO PRETORIA MAIN ROAD, PROCEED TO LOUIS BOTHA AVENUE, TURN RIGHT INTO CORLETT DRIVE, TURN LEFT INTO OXFORD, TURN RIGHT INTO JELLICOE, TURN RIGHT INTO JAN SMUTS AVENUE, TURN LEFT INTO CORNRAD DRIVE, TURN LEFT INTO BARKSTON, TURN BACK AT THE PINEGORIE POST OFFICE INTO CORNARD DRIVE, TURN LEFT INTO JAN SMUTS AVENUE, TURN LEFT INTO RANDBURG TAXI MALL.

RETURN JOURNEY: RIGHT INTO JAN SMUTS, LEFT INTO BOMBAS STREET, LEFT INTO OXFORD ROAD, RIGHT INTO CORLETT DRIVE, LEFT INTO LOUIS BOTHA AVENUE, INTO MAIN PRETORIA ROAD, LEFT INTO WATT STREET VIA PAN AFRICA TAXI RANK, LEFT INTO 2ND STREET INTO SELBOURNE, LEFT INTO 12TH AVENUE, RIGHT INTO SELBOURNE NORTH, RIGHT INTO 15TH AVENUE, LEFT INTO SELBOURNE RIGHT INTO 18TH AVENUE, LEFT INTO ROOSEVELDT, VIA EASTBANK, VIA FAR EASTBANK, RIGHT INTO EASTBANK DRIVE, LEFT INTO SOUTH AFRICA, INTO TSUTSUMANI VILLAGE, TRAVEL BACK USING SAME ROUTE TO 15TH AVENUE TAXI RANK

7.1.1.3 ALEXANDRA MAIN TAXI RANK @ 15TH AVENUE (Origin), ALEXANDRA LOCAL OPERATIONS (Destination) -GPCOJATA0327(1001KI1001L900051483)FROM ALEXANDRA MAIN TAXI RANK AT 15TH AVENUE ALEXANDRA VIA THE FOLLOWING ROUTES TO PAN AFRICA: SELBOURNE STREET, INTO JOE NHLANHLA STREET, VASCO DA GAM, MALBORO, ROOSEVELT, EASTBANK, TSUTSUMANI VILLAGE AND LONDON ROAD, AND BACK INTO THE RANK AT 15TH AVENUE RANK, IN REVERSE. 7.1.1.3 ALEXANDRA MAIN TAXI RANK @ 15TH AVENUE (Origin), JOHANNESBURG TEMPORARY ALLOCATED TAXI RANK @ CNR ALBERT & DELVERS STREET (Destination) - GPCOJATA0324(1001KI1001L600051484)FROM ALEXANDRA MAIN TAXI RANK AT 15TH AVENUE, RIGHT INTO ROOSEVELDT STREET, RIGHT INTO WATT STREET INTO PAN AFRICA TAXI RANK, LEFT INTO 3RD STREET, RIGHT INTO WATT STREET, LEFT INTO MAIN PRETORIA ROAD, PROCEED TO LOUIS BOTHA AVENUE, PROCEED TO CLARENDON PLACE, PROCEED TO KLEIN STREET, PROCEED INTO VON WILLIEGH STREET, LEFT INTO JOHANNESBURG TEMPOARY ALLOCATED TAXI RANK @ CORNER OF ALBERT AND DELVERS STREET).

RETURN JOURNEY, WITH THE SAME ROUTE UP TO PAN AFRICA TAXI RANK, LEFT INTO 2ND STREET, PROCEED TO SELBOURNE STREET, LEFT INTO 12TH AVENUE, RIGHT INTO SELBOURNE NORTH, RIGHT INTO 15TH AVENUE, LEFT INTO SELBOURNE, RIGHT INTO 18TH AVENUE, LEFT INTO ROOSEVELDT VIA EASTBANK, FAR EASTBANK, RIGHT INTO FAR EASTBANK DRIVE, LEFT INTO SOUTH AFRICA CRESCENT IN TSUTSUMANI VILLAGE, BACK USING SAME ROUTE TO 15TH AVENUE TAXI RANK.

- 7.1.1.3 ALEXANDRA MAIN TAXI RANK @ 15TH AVENUE (Origin), RIET-GAT TAXI RANK (MABOPANE) (Destination) -GPCOJATA0301(1001KI1001KJ10051486)FROM ALEXANDRA MAIN TAXI RANK AT 15TH AVENUE, RIGHT INTO ROOSEVELT, INTO WATT STREET, VIA PAN AFRICA TAXI RANK, BACK TO INTO MAIN PRETORIA ROAD VIA HALFWAY HOUSE INTO OLD JOHANNESBURG ROAD VIA VALHALLA AND VOORTREKKER HOOGTE INTO POTGIETER STREET. TURN LEFT INTO BLOED STREET, TURN RIGHT INTO D.F MALAN DRIVE WEST, LEFT INTO R80, LEFT CURVE AND PROCEED STRAIGHT INTO R80, TURN RIGHT INTO MABOPANE STATION INTO RIET-GAT TAXI RANK, RETURN VIA THE SAME ROUTE IN REVERSE.
- 7.1.1.3 ALEXANDRA MAIN TAXI RANK @ 15TH AVENUE (Origin), BELLE OMBRE BUS AND TAXI TERMINUS (Destination) -GPCOJATA0302(1001KI1001KK10051487)FROM ALEXANDRA MAIN TAXI RANK AT 15TH AVENUE, TURN RIGHT INTO ROOSEVELDT STREET, INTO WATT STREET, VIA PAN AFRICA TAXI RANK, BACK INTO WATT STREET, TURN LEFT INTO MAIN PRETORIA ROAD VIA HALFWAY HOUSE, INTO OLD JOHANESSBURG ROAD VIA VALHALLA, VIA VOORTREKKER HOOGTE INTO POTGIETER STREET, TURN RIGHT INTO SCHUBART STREET, INTO BELLE OMBRE BUS AND TAXI TERMINUS, RETURN VIA SCHUBART STREET, TURN RIGHT INTO STRUBEN STREET, TURN RIGHT INTO POTGIETER STREET AND RETURN VIA THE SAME ROUTE IN REVERSE.
- 7.1.1.3 ALEXANDRA MAIN TAXI RANK @ 15TH AVENUE (Origin), DOORNFONEIN BUS AND TAXI TERMINALS (RANK) (Destination) - GPCOJATA0314(1001KI1001KX00051488)FROM ALEXANDRA MAIN TAXI RANK AT 15TH AVENUE, TURN RIGHT INTO ROOSEVELDT, RIGHT INTO WATT STREET, PROCEED TO PAN AFRICA TAXI RANK TURN LEFT INTO 3RD STREET, TURN RIGHT INTO WATT STREET, TURN LEFT INTO MAIN PRETORIA ROAD PROCEED INTO LOUIS BOTHA AVENUE, TURN LEFT INTO JOE SLOVO DRIVE, LEFT INTO ST ANDREWS STREET, TURN RIGHT INTO BUS AND TAXI TERMINALS IN DOORFONTEIN.

RETURN JOURNEY: TURN RIGHT INTO CHARLES STREET, BACK INTO JOE SLOVO, RETURN JOUNEY AS DESCRIBED ABOVE IN REVERSE.

7.1.1.3 ALEXANDRA MAIN TAXI RANK @ 15TH AVENUE (Origin), SANDRINGHAM MAIN TAXI RANK (Destination) -GPCOJATA0312(1001KI1001KV00051489)FROM ALEXANDRA MAIN TAXI RANK AT 15TH AVENUE, TURN RIGHT INTO ROOSEVELDT, RIGHT INTO WATT STREET, TURN RIGHT INTO PAN AFRICA TAXI RANK, TURN RIGHT INTO 2ND STREET,TURN LEFT INTO JOHANNESBURG ROAD, PROCEED TO PRETORIA ROAD, LEFT INTO MODDERFONTEIN ROAD, PROCEED INTO GEORGE AVENUE, LEFT INTO ANNE STREET, INTO THE SANDRINGHAM MAIN TAXI RANK.

RETURN JOURNEY: SAME AS ROUTE VERIFIED BY KHUTHELE! (* TO BE COPIED AND PASTE)

- 7.1.1.3 ALEXANDRA MAIN TAXI RANK @ 15TH AVENUE (Origin), EDEN MALL MAIN TAXI RANK (EDENVALE) (Destination) - GPCOJATA0308(1001KI1001KQ00051490)FROM ALEXANDRA MAIN TAXI RANK AT 15TH AVENUE, TURN RIGHT INTO ROOSEVELDT, RIGHT INTO WATT STREET, VIA PAN AFRICA TAXI RANK. TURN RIGHT INTO 2NDSTREET, TURN LEFT INTO LONDON ROAD, RIGHT INTO CANNING AVENUE, PROCEED INTO MAIN ROAD, PROCEED INTO WORDSWORTH ROAD, LEFT INTO MODDERFONTEIN ROAD, RIGHT INTO M37 EDENVALE ROAD, LEFT INTO TERRACE ROAD, VIA SHAKA TAXI RANK, BACK INTO TERRACE ROAD, RIGHT INTO COLUMBUS STREET, PROCEED INTO FOUNTAIN ROAD, TURN LEFT INTO EDENVALE ROAD, OFF LOAD AND PICK UP AT EASTELEIGH TAXI RANK, PROCEED INTO EDENVALE ROAD, TURN LEFT INTO VONTREKKER AVENUE, TURN LEFT INTO EDEN MALL TAXI RANK, TURN LEFT INTO THIRD STREET, RIGHT INTO VAN RIEBEECK AVENUE, IN RETURN USING THE SAME ROUTES INDICATED ABOVE.
- 7.1.1.3 ALEXANDRA MAIN TAXI RANK @ 15TH AVENUE (Origin), KILLARNEY TEMPORARY ALLOCATED TAXI RANK @KILLARNEY AVENUE AND 3RD STREET (Destination) - GPCOJATA0315(1001KI1001KY00051492)FROM

ALEXANDRA MAIN TAXI RANK AT 15TH AVENUE, TURN RIGHT INTO ROOSEVELDT, RIGHT INTO WATT STREET, INTO PAN AFRICA TAXI RANK, LEFT INTO 3RD STREET, RIGHT INTO WATT STREET, LEFT INTO MAIN PRETORIA ROAD, PROCEED TO LOUIS BOTHA AVENUE, RIGHT INTO CORLETT DRIVE, LEFT INTO SCOTT STREET, PROCEED TO ATHOL OAKLANDS STREET, RIGHT INTO KRUGER STREEET, RIGHT INTO 17TH STREET, LEFT INTO CENTRE STREET, RIGHT INTO RIVIERA ROAD, LEFT INTO KILLARNEY AVENUE, INTO 3RD STREET AVENUE TAXI RANK.

RETURN JOURNEY: INTO 3TH STREET, INTO KILLARNEY AVENUE INTO 5TH STREET, BECOMES THE SAME AS ABOVE UP TO PAN AFRICA TAXI RANK. OFF-LOAD PASSENGERS THEN TURN LEFT IN 2ND STREET, RIGHT INTO SELBOURNE, LEFT INTO 12TH AVENUE, RIGHT INTO SELBOURNE NORTH, RIGHT INTO 15TH AVENUE, LEFT INTO SELBOURNE, RIGHT INTO 18TH AVENUE, LEFT INTO ROOSEVELDT, RIGHT INTO FAR EASTBANK DRIVE, LEFT INTO SA AVENUE, RIGHT INTO SA CRESCENT INTO TSUTSUNAMI VILLAGE AND RETURN TO 15TH AVENUE TAXI RANK.

7.1.1.3 JOHANNESBURG JACK MINCER TAXI RANK (Origin), QUEENS (Parktown Estate) (Destination) -GPCOJATA0341(1001YI135KIH00058476)FROM JOHANNESBURG PARK CENTRAL / JACK MINCER TAXI RANK, LOAD, TURN RIGHT INTO TWIST STREET, TURN LEFT INTO CLARENDON PLACE, TURN LEFT INTO BOUNDARY ROAD, TURN LEFT INTO RIDGE ROAD, TURN RIGHT INTO YORK STREET, PROCEED INTO JUBILEE STREET, TURN RIGHT INTO QUEENS STREET, PROCEED TO JOHANNESBURG HOSPITAL TAXI RANK, DROP OFF AND LOAD.

RETURN ROUTE

FROM JOHANNEBSURG HOSPITAL TAXI RANK, LOAD, TURN LEFT INTO JUBILEE STREET, PROCEED AND TURN LEFT INTO RIDGE ROAD, TURN RIGHT INTO BOUNDARY ROAD, TURN RIGHT INTO WILLIES ROAD, TURN LEFT INTO CLAIM STREET, TURN RIGHT INTO PLEIN STREET, PROCEED INTO JOHANNESBURG PARK CENTRAL TAXI RANK, DROP OFF AND LOAD.

7.1.1.4 JOHANNESBURG JACK MINCER TAXI RANK (Origin), Cresta Mall (Beyers Naude Street) (Destination) -GPCOJ(ATA)0348(1001YI1000EL00123462)FROM 15TH AVENUE TAXI RANK, LOAD, PROCEED INTO ROOSEVELT STREET, PROCEED INTO WATT STREET, PROCEED INTO PAN AFRICA TAXI RANK, PROCEED INTO OLD MAIN PRETORIA ROAD, PROCEED INTO LOUIS BOTHA AVENUE, TURN RIGHT INTO CORLETT DRIVE, TURN LEFT INTO OXFORD ROAD, TURN RIGHT INTO JILICOE DRIVE, TURN LEFT INTO JAN SMUTS AVENUE, TURN RIGHT INTO 7TH AVENUE, PROCEED PASS PARKHURST INTO TANA ROAD, TURN RIGHT INTO LINDEN ROAD, PROCEED INTO 3RD AVENUE, PROCEED AND PASS LINDEN, PROCEED INTO REPUBLIC ROAD, TURN LEFT INTO CRESTA SHOPPING CENTER PARKING AND RETURN

1) AOGPGP0110498 2) N.M MAPOTSE 4410105828088 5	3) 66 PHASE 1, ALEXANDRA, JOHANNESBURG, 2090 ALEXANDRA TAXI ASSOCIATION	
4) not available New OL	5) 1 x 14 (Seating)	
6)	Gazette Number: GPGWR273(JHB)NEW APPL (30 Mar 2017)	

7.1.) Proposed List of Routes

7.1.1.) Minibus taxi-type service

7.1.1.1. ALEXANDRA MAIN TAXI RANK @ 15TH AVENUE (Origin), SANDTON MAIN TAXI RANK @ 5TH STREET (Destination) - GPCOJATA0331(1001KI1001KU00051436)FROM ALEXANDRA MAIN TAXI RANK @ 15TH AVENUE, TURN RIGHT INTO ROOSEVELDT, RIGHT INTO WATT STREET, INTO PAN AFRICA TAXI RANK, LEFT INTO 3RD STREET, TURN RIGHT INTO WATT STREET, LEFT INTO MAIN PRETORIA ROAD, TURN RIGHT ARKWRITE ROAD, PROCEED TO GRAYSTON DRIVE, TURN LEFT INTO KATHERINE STREET, TURN RIGHT INTO 5TH STREET TAXI RANK, LEFT INTO RIVONIA ROAD, TURN LEFT INTO WEST STREET, LEFT INTO GRAYSTON DRIVE, TURN RIGHT INTO 11TH AVENUE IN BENMORE, PROCEED INTO PARKMORE BUS TAXI TERMINALS, PROCEED TO PARKMORE GARDEN, TURN RIGHT INTO OLYMPIA AVENUE, PROCEED INTO CALORAIN DRIVE, TURN LEFT INTO BALLYCLARE DRIVE, RIGHT INTO RIVER CLUB SHOPPING CEBTRE, BACK INTO COLORANE DRIVE, LEFT INTO SUMMIT DRIVE, INTO BRYANSTON, TURN RIGHT INTO RIVERSIDE SHOPPING CENTRE, BACK INTO BRYNSTON DRIVE, INTO BRYNSTON SHOPPING CENTRE, BACK INTO BRYSTON DRIVE, INTO SUMMIT DIVE INTO MORNING SIDE SHOPPING CENTRE, LEFT INTO RIVONIA ROAD VI AMORNING SIDE MANOR, INO RIVONIA BOULEVARD, BACK TO RIVONIA ROAD, LEFT INTO 12TH AVENUE, INTO PETERVALE SHOPPING CETRE, BACK INTO RIVONIA ROAD, LEFT INTO WITKOPEN ROAD, TURN RIGHT INTO PAULSHOF, BACK INTO WITKOPEN ROAD, TURN LEFT IN WILLIAM NICOL INOT MONTECASINO BOULEVARD, BACK IN WILLIAM NICOL DRIVE, VIA SLOWNS SHOPPING CENTER, BACK INTO WILLIAM NICOL, LEFT INTO KING FISHER STREET, PROCEED INTO DOUGLAS SHOPPING CENTRE. BACK INTO WILLIAM NICOL, LEFT INTO FOURWAY SHOPPING CENTRE, BACK INTO WILLIAM NICOL VIA FOURWAYS GARDEN VIA LONEHILL SHOPPING CENTRE, BACK INTO MAIN ROAD, LEFT INTO WITKOPEN, LEFT INTO SUNNINGHILL BUSINESS PARK, TURN BACK WITH NANYUKA STREET INTO BOWLING STREET INTO GALOR MANOR, INTO GALOR MANOR SHOPPING CENTRE, LEFT INTO KELVIN DRIVE, INTO WOODMEAD SHOPPING CENTRE, LEFT INTO MAIN PRETORIA ROAD, INTO GIBSON DRIVE, INTO BARKLEY SHOPPING CENTRE, INTO KELVIN SHOPPING CENTRE, BACK INTO MAIN PRETORIA, INTO

WOODLANDS DRIVE, LEFT INTO BOWLING STREET, INTO KRAMERVILLE CBD AREA, INTO CATHRINE STREET, RIGHT INTO 5TH STREET TAXI RANK

RETURN WITH THE SAME ROUTE AS ABOVE IN REVERSE

- 7.1.1.2. ALEXANDRA MAIN TAXI RANK @ 15TH AVENUE (Origin), REEDS SHOPPING CENTRE IN ROOIHUISKRAAL (Destination) - GPCOJATA0303(1001KI1001KL10051454)FROM ALEXANDRA MAIN TAXI RANK AT 15TH AVENUE, TURN RIGHT INTO ROOSEVELT, TURN LEFT INTO WATT STREET VIA PAN AFRICA TAXI RANK, BACK INTO WATT STREET, TURN RIGHT INTO MAIN PRETORIA ROAD, TURN LEFT INTO MALBORO AVENUE, TURN RIGHT INTO N1 NORTH, TURN LEFT INTO ROOI HUISKRAAL OFF RAMP (121) OLD JOHANNESBURG ROAD (R101), TURN LEFT INTO UITSIG AVENUE, TURN LEFT INTO ROOI HUISKRAAL AVENUE, THE REEDS MALL TAXI RANK AND RETURN VIA THE SAME ROUTE IN REVERSE.
- 7.1.1.3. MIDRAND MAIN TAXI RANK @ HALFWAY HOUSE (Origin), CENTURION TAXI RANK (Destination) -GPCOJATA0305(1001KN1001KT10051455)FROM HALFWAY TAXI RANK, RIGHT INTO OLD PRETORIA MAIN ROAD , RIGHT INTO BRAKFONTEIN ROAD, BACK INTO OLD JOHANNESBURG ROAD (R101), RIGHT INTO ROOIHUISKRAAL AVENUE INTO SHOPPING CENTRE , BACK INTO OLD JOHANNESBURG ROAD, RIGHT INTO SAREL BAARD STREET (M25), DROP OFF AND PICK UP AT VICKI DRIVE (CICULAR), BACK INTO SAREL STREET (M25), RIGHT INTO OLD JOHANNESBURG ROAD (R101), RIGHT INTO LENCHEN-AVENUE, PROCCED INTO LENCHEN-AVENUE NORTH, PROCEED INTO SUID STREET, LEFT INTO THE BUS AND TAXI TERMINAL IN CENTURION AND RETURN VIA THE SAME ROUTE IN REVERSE.
- 7.1.1.4. JOHANNESBURG PARK CENTRAL TAXI RANK/JACK MINCER (Origin), LIMBRO PARK BUSINESS CENTRE TEMPORARY ALLOCATED TAXI RANK (Destination) - GPCOJATA0332(1001KS1001KW00051456)FROM JCK MINCER PARK CENTRAL TAXI RANK, TURN LEFT INTO TWIST, TURN RIGHT INTO CLARANDON PLACE, PROCEED INTO LOUI BOTHA AVE, TURN RIGHT INTO HATHON STREET, TURNLEFT INTO JOSEPH STREET, TURN RIGHT INTO ATHOL, TURN LEFT INTO JHB ROAD, TURN LEFT MODDERFONTEIN ROAD, TURN LEFT WORDSWORTH STREET, TURN RIGHT INTO SHAKESPEAR STREET,
- 7.1.1.5. JOHANNESBURG PARK CENTRAL TAXI RANK/JACK MINCER (Origin), RANDBURG MAIN TAXI RANK @ HOMESTEAD ROAD (Destination) - GPCOJATA0325(1001KS1001L700051457)FROM JOHANNESBURG PARK CENTRAL TAXI RANK, LEFT INTO TWIST STREET PROCEED INTO EMPIRE ROAD, RIGHT INTO JAN SMUTS AVENUE, LEFT INTO RANDBURG TAXI RANK (OFF-LOAD), BACK INTO JAN SMUTS, RIGHT INTO HENDRICK VERWOERD DRIVE, LEFT INTO HOMESTEAD TAXI RANK (OFF-LOAD), BACK INTO HENDRICK VERWOERD INTO MAIN ROAD, TURN LEFT INTO WILLIAM NICOL, INTO SLOWNS SHOPPING CENTRE, BACK INTO WILLIAM NICOL, RIGHT INTO PETER PLACE, INTO HOMESTEAD TAXI RANK. RETURN WITH THE SAME ROUTE AS ABOVE
- 7.1.1.6. JOHANNESBURG PARK CENTRAL TAXI RANK/JACK MINCER (Origin), SANDTON MAIN TAXI RANK @ 5TH STREET (Destination) - GPCOJATA0329(1001KS1001KU00051458)FROM JOHANNESBURG PARK CENTRAL TAXI RANK, LEFT INTO TWIST STREET, RIGHT CLARENDON PLACE, PROCEED TO LOUIS BOTHA, LEFT HOUGHTON DRIVE, PROCEED TO JOE SLOVO DRIVE TURN INTO RIGHT 2ND STREET, LEFT INTO WEST STREET, PROCEED INTO CENTRAL STREET, RIGHT INTO KRUGER STREET, LEFT INTO ATHOL OAKLANDS, VIA BERNAM, LEFT INTO CORLETT DRIVE, RIGHT INTO RUDD, VIA ILLOVO, INTO RIVONIA ROAD, LEFT INTO WITKOPPEN, INTO CAMBRIDGE ROAD IN PETERVALE. BACK TO SANDTON MAIN TAXI RANK AT 5TH STREET AND BACK IN THE SAME ROUTE IN REVERSE.
- 7.1.1.7. JOHANNESBURG PARK CENTRAL TAXI RANK/JACK MINCER (Origin), CENTURION TAXI RANK (Destination) -GPCOJATA0310(1001KS1001KT10051459)FROM JOHANNESBURG PARK CENTRAL TAXI RANK, LEFT INTO TWIST STREET, TURN RIGHT CLARENDON PLACE, PROCEED INTO LOUIS BOTHA AVENUE, LEFT INTO HOUGHTON DRIVE, PROCEED TO JOE SLOVO DRIVE PROCEED INTO N1 NORTH, RIGHT INTO OLIFANTSFONTEIN OFF RAMP, LEFT INTO OLD PRETORIA ROAD, RIGHT BRAKFONTEIN ROAD, PROCEED INTO HIGHVELD CBD AREA, BACK INTO OLD PRETORIA ROAD, BACK INTO OLD JOHANESSBURG ROAD, RIGHT INTO ROOIHUIS KRAAL AVE INTO THE SHOPPING COMPLEX, BACK INTO OLD JOHANNESBURG ROAD R101, RIGHT INTO SAREL BAAND STREET, M25,PROCEED VICKI DRIVE (CICULAR), SAREL STREET (M25),RIGHT INTO OLD JOHANESSBURG ROAD, (R101), RIGHT INTO LENCHEN AVENUE, NORTH, SUID STREET, TO CENTURION EXISTING TAXI RANK AND RETURN VIA THE SAME ROUTE.

7.1.1.8. JOHANNESBURG PARK CENTRAL TAXI RANK/JACK MINCER (Origin), WATERFRONT/AVENTURA GOLF MAIN TAXI RANK (Destination) - GPCOJATA0318(1001KS1001L100051460)FROM JOHANNESBURG PARK CENTRAL TAXI RANK, LEFT INTO TWIST, PROCEED TO CLAREDON PLACE, PROCEED TO EMPIRE ROAD, RIGHT INTO JAN SMUTS, LEFT INTO REPUBLIC ROAD, LEFT INTO WATER FRONT SHOPPING CENTRE (AVENTURA GOLF MAIN TAXI RANK).

RETURN: THE SAME ROUTE IN REVERSE UP TO EMPIRE ROAD, RIGHT INTO CLAREDON PLACE, RIGHT INTO CLAIM STREET, RIGHT INTO PLEIN STREETINTO JACK MINCER TAXI RANK

7.1.1.9. JOHANNESBURG PARK CENTRAL TAXI RANK/JACK MINCER (Origin), BRYANSTON TEMPORARY ALLOCATED TAXI RANK (Destination) - GPCOJATA0317(1001KS1001L000051461)FROM JOHANNESBURG PARK CENTRAL TAXI RANK, TURN LEFT INTO TWIST STREET, INTO EMPIRE ROAD, RIGHT INTO JAN SMUTS AVENUE, RIGHT INTO WILLIAM NICOL HIGHWAY, INTO BRYANSTON SHOPPING CENTRE TEMPORARY ALLOCATED TAXI RANK AT CORNER HOBART ROAD AND WILLIAM NICOL HIGHWAY.

RETURN: INTO WILLIAM NICOL, VIA SILOWNS BACK INT WILLIAM NICOL, INTO JAN SMUTS, LEFT INTO EMPIRE, RIGHT INTO CLAIM STREET, AND RIGHT INTO PLEIN STREET INTO PARK CENTRAL.

- 7.1.1.1 JOHANNESBURG PARK CENTRAL TAXI RANK/JACK MINCER (Origin), LIMBRO PARK BUSINESS CENTRE TEMPORARY ALLOCATED TAXI RANK (Destination) - GPCOJATA0313(1001KS1001KW00051462)FROM JOHANNESBURG PARK CENTRAL TAXI RANK, TURN RIGHT INTO TWIST, CLAREDON PLACE, LOUIS BOTHA AVENUE, RIGHT INTO DUNNATOR, HATHORN, LEFT VILJOEN, JOSEPH AVENUE, ATHOL, JOHANESSBURG ROAD. LEFT INTO 2ND STREET, CORLET DRIVE, VAN DER LINDE, CANNING ROAD, MAIN ROAD, SHAKESPEARE ROAD, RIGHT VICTORIA ROAD, LEFT INTO SHERDIDAN ROAD, RIGHT INTO LONDON ROAD, LEFT INTO 1ST ROAD, LEFT INTO 2ND AVENUE, RIGHT INTO 3RD ROAD, LEFT INTO MALBORO ROAD, RIGHT INTO LIMBRO PARK BUSINESS CENTRE TEMPORARY ALLOCATED TAXI RANK AND RETURN WITH THE SAME ROUTE IN REVERSE.
- 7.1.1.1 JOHANNESBURG PARK CENTRAL TAXI RANK/JACK MINCER (Origin), MIDRAND MAIN TAXI RANK @ HALFWAY HOUSE (Destination) - GPCOJATA0339(1001KS1001KN00051463)FROM JOHANNESBURG PARK CENTRAL TAXI RANK/ JACK MINCER IN NOORD STREET INTO TWIST STREET, INTO CLARENDON PLACE, INTO LOUIS BOTHA AVENUE, INTO HOUGHTON DRIVE, INTO N1 NORTH. RIGHT MALBORO DRIVE, LEFT INTO MAIN PRETORIA ROAD VIA KELVIN, RIGHT INTO GIBSON DRIVE, INTO BUCCLEUCH SHOPPING CENTRE, BACK INTO MAIN PRETORIA ROAD, RIGHT INTO WOODMEAD DRIVE, RIGHT INTO WOODMEAD SHOPPING CENTRE (OFF-LOAD & PICK-UP PASSENGERS), BACK INTO WOODMEAD DRIVE, TURN RIGHT INTO R564, WOODMEAD NORTH, TURN LEFT INTO MAIN PRETORIA ROAD, TURN LEFT INTO ALLANDALE DRIVE, TURN RIGHT INTO BEKKER STREET, INTO WATERFALL PARK (OFF-LOAD & PICK-UP PASSENGERS), PROCEED INTO VORNA VALLEY SHOPPING CENTRE, BACK INTO LEVER ROAD, PROCEED TO HALFWAY SHOPPING CENTRE, BACK TO LEVER ROAD, INTO MIDWAY SHOPPING CENTRE, PROCEED TO SUPER SPAR SHOPPING CENTRE, PROCEED TO CARLSWALD SURBURB, BACK INTO LEVER ROAD, PROCEED TO MIDWAY SHOPPING CENTRE, PROCEED INTO VODA WORLD, THEN PROCEED TO NOORDWYK SHOPPING CENTRE, BACK INTO LEVER ROAD, INTO LE ROUX AVE, VIA CENETARY CENTRE, INTO GRAND CENTRAL (OFF-LOAD & PICK UP PASSENGERS), BACK INTO RICHARDS AVENUE, VIA GALLAGER ESTATE, TURN INTO MAIN PRETORIA ROAD, INTO HALFWAY HOUSE TAXI RANK, TURN RIGHT INTO MAIN PRETORIA ROAD VIA CROWTHRONE, BACK INTO MAIN PRETORIA ROAD, INTO COOPERATE PARK INDUSTRY, BACK TO PRETORIA ROAD INTO COOPERATES PARK NORTH, TURN RIGHT INTO SAMRAND PARK, TURN LEFT INTO OLIEVENHOUTBOSCH VIA KOSMOSDAL INDUSTRY (PICK UP & OFF-LOAD), INTO SAMRAND INDUSTRIAL AREA, BACK WITH THE SAME ROUTE TO JOHANNESBURG IN REVERSE.
- 7.1.1.1 JOHANNESBURG PARK CENTRAL TAXI RANK/JACK MINCER (Origin), NORWOOD BUS AND TAXI TERMINAL AT ATHOL AND HAMLIN STREET (Destination) - GPCOJATA0321(1001KS1001L300051464)FROM JOHANNESBURG PARK CENTRAL TAXI RANK/ JACK MINCER TAXI RANK, LEFT INTO TWIST STREET, INTO CLAREDON PLACE, LOUIS BOTHA, TURN LEFT INTO OSBORN DRIVE, TURN RIGHT INTO GRANT AVENUE, PROCEED INTO 6TH AVENUE, TURN RIGHT INTO NORWOOD SHOPPING CENTRE, BACK INTO 6TH AVENUE, TURN RIGHT INTO HAMLIN EXTENSION, TURN INTO BUS AND TAXI TERMINAL AT ATHOL ROAD, BACK INTO HAMLIN STREET, TURN RIGHT INTO SCOTTS STREET (OFF-LOAD & PICK UP PASSENGERS), BACK INTO HAMLIN STREET, INTO BUS & TAXI TERMINAL AND RETURN VIA THE SAME ROUTE IN REVERSE.
- 7.1.1.1 JOHANNESBURG PARK CENTRAL TAXI RANK/JACK MINCER (Origin), MODDERFONTEIN BUS AND TAXI TERMINUS (Destination) - GPCOJATA0322(1001KS1001L400051465)FROM JOHANNESBURG PARK CENTRAL TAXI RANK/ JACK MINCER, TURN LEFT INTO TWIST STREET AND TURN RIGHT INTO CLARENDON PLACE JOINING LOUIS BOTHA AVENUE. PROCEEDING TO ORANGE GROVE AND RIGHT INTO DUNNATOR STREET, LEFT INTO HATHORN STREET STRAIGHT INTO GEORGE AVENUE AND RIGHT INTO CLUB STREET, RIGHT INTO 8TH

AVENUE, RIGHT INTO 4TH STREET, TURN LEFT INTO VAN RIEBEECK IN EDENVALE AND PROCEED WITH VAN RIEBEECK STREET, TURN RIGHT INTO GREENSTONE SHOPPING CENTRE, BACK INTO EDENVALE ROAD THEN PROCEED LONGMEADOW BUSSINESS PARK (OFF-LOAD AND LOAD PASSENGERS AT EAST CIRCLE), TURN LEFT INTO MODDERFONTEIN ROAD, (R25), CURVE LEFT INTO JOHANNESBURG ROAD, PROCEEDING INTO CANRENARY STREET, LEFT HIGH STREET, LEFT AGAIN INTO BLOEMFONTEIN AVENUE, UP TO MODDERFONTEIN BUS AND TAXI TERMINUS.

RETURN JOURNEY: BACK INTO BLOEFONTEIN AVENUE, INTO GEORGE STREET, RIGHT INTO MODDERFONTEIN ROAD (R25) CIRCLE, INTO FOUNDERS VIEW BUSINESS INDUSTRY, BACK INTO MODDERFONTEIN ROAD (R25) INTO THE SAME ROUTE DESCRIBED ABOVE TO JOHANNESBURG.

7.1.1.1 JOHANNESBURG PARK CENTRAL TAXI RANK/JACK MINCER (Origin), FOURWAYS SHOPPING CENTRE MAIN TAXI RANK (Destination) - GPCOJATA0338(1001KS1001LE00051466)FROM JOHANNESBURG PARK CENTRAL TAXI RANK/ JACK MINCER, TURN LEFT INTO TWIST STREET, TURN RIGHT INTO CLAREDON PLACE, PROCEED TO LOUIS BOTHA AVENUE, TURN LEFT INTO HOUGHTON DRIVE, PROCEED TO JOE SLOVO DRIVE, INTO N1 NORTH, PROCEED TO BEN SCHOEMAN INTO ROODEPOORT HIGHWAY, TURN LEFT R511 WILLIAM NICOL DRIVE, TURN SLOWNS SHOPPING CENTER, BACK INTO WILLIAM NICOL, LEFT INTO KING FISCHER STREET, INTO DOUGLASDALE SHOPPING CENTRE, BACK INTO WILLIAM NICOL, TURN RIGHT INTO MONTE CASINO BULARVARD, INTO TAXI RANK AT MONTE CASINO (OFF-LOADING & PICK UP PASSENGERS), TURN LEFT INTO WITTENKOPEN ROAD, RIGHT INTO PINELOPE STREET, INTO FOURWAYS CROSSING SHOPPING CENTRE, LEFT INTO WILLIAM NICOL, INTO GRAIGAVON STREET, INTO FOURWAY SHOPPING CENTRE, DASSENGERS), PROCEED TO ROOS STREET, TURN RIGHT INTO URANIUM STREET, RIGHT INTO LONEHILL BULAVARD INTO LONHILLE SHOPPING CENTRE, INTO TAXI LOADING BAY,

RETURN JOURNEY:

TURN RIGHT INTO LONEHILLE BOULEVARD, TURN LEFT INTO MAIN ROAD LEFT INTO ZINNIA ROAD INTO CASTLE KAYALAMI. BACK INTO MAIN ROAD. TURN RIGHT INTO WITKOPPEN ROAD, RIGHT INTO WILLIAM NICOL, AND LEFT INTO GRAIGAVON INTO FOURWAYS TAXI RANK. BACK TO JOHANNESBURG USING THE SAME ROUTE.

- 7.1.1.1 JOHANNESBURG PARK CENTRAL TAXI RANK/JACK MINCER (Origin), SANDTON MAIN TAXI RANK @ 5TH STREET (Destination) - GPCOJATA0328(1001KS1001KU00051467)FROM JOHANNESBURG PARK CENTRAL TAXI RANK/ JACK MINCER, TURN LEFT INTO TWIST, TURN RIGHT INTO CLARENDEN PLACE, PROCEED TO LOUIS BOTHA AVENUE, LEFT INTO HOUGHTON DRIVE INTO JOE SLOVO DRIVE, TURN RIGHT INTO NEWTON ROAD, TURN LEFT WEST STREET. PROCEED STRAIGHT INTO CENTRAL STREET, TURN RIGHT INTO PRETORIA STREET VIA OAKLANDS, LEFT INTO KRUGER STREET, TURN LEFT INTO ATHOL OAKLANDS ROADS VIA BERNAM, TURN LEFT INTO CENTRAL AVENUE, TURN RIGHT INTO RIVONIA ROAD. LEFT INTO SANDTON TAXI RANK, BACK INTO RIVONIA ROAD, TURN LEFT INTO GRAYSTON DRIVE, TURN RIGHT INTO 11TH STREET IN BENMORE. VIA PARKMORE BUS AND TAXI TERMINAL , PROCEED TO PARKMORE GARDERNS, TURN RIGHT INTO OLYMPIA AVENUE, PROCEED INTO COLERAINE DRIVE TURN LEFT INTO BALLYCLARE DRIVE, RIGHT INTO RIVER CLUB SHOPPING CETRE, LFET INTO COLERAINE DRIVE, TURN LEFT INTO SUMMIT DRIVE INTO RIVERSIDE SHOPING CENTRE, BACK INTO BRYNSTON DRIVE, BACK INTO SUMMIT DRIVE VIA MORNING SHOPPING CENTRE, PROCEED TO MORNING SIDE MANOR, BACK INTO RIVONIA ROAD, RIGHT INTO RIVONIA BOULERVARD, LEFT INTO 12TH STREET, PETER VALE BACK INTO RIVONIA ROAD, LEFT INTO WITKOPEN, R564, LEFT INTO CAMBRIDGE BUSINESS PARK, INTO CAMBRIDGE ROAD INTO PETER VALE, TURN RIGHT INTO PAULSHOF PROCEED TO UMHLANGA AVENUE, LEFT INTO WITKOPEN ROAD(R564), LEFT INTO RIVONIA ROAD, PROCEED TO LEEUKOP GOLF COURSE.RETURN TO LEEUKOP ROAD INTO THE SHOPPING CENTER, INTO RIVONIA ROAD, LEFT INTO WITKOPEN, LEFT INTO NANYUKI ROAD INT SUNNINGHILL BUSINNES PARK, BACK INTO NANYUKI ROAD INTO BOLLING AVENUE, INTO GALOR MANOR, RIGHT INTO GALOR MANOR SHOPPING CENTER, BACK INTO BOLLING ROAD, STRAIGHT INTO KRAMER VILLE CBD AREA, PROCEED TO CATHRINE STREET, INTO 5TH STREET TAXI RANK IN SANDTON.
- 7.1.1.1 JOHANNESBURG PARK CENTRAL TAXI RANK/JACK MINCER (Origin), JABULA MAIN TAXI RANK IN EDENVALE (Destination) - GPCOJATA0334(1001KS1001LB10051468)FROM JOHNNESBURG PARK CENTRAL TAXI RANK, TURN LEFT INTO TWIST STREET, TURN RIGHT INTO CLARENDON PLACE, PROCEED TO LOUIS BOTHA, TURN RIGHT INTO 7TH STR, LEFT INTO 9TH, RIGHT INTO 8TH AVENUE, PROCEED TO CLUB STR PROCEED INTO LINKSFIELD ROAD VIA GLENDOWER, INTO 8TH AVENUE, RIGHT INTO 4TH STREET, RIGHT INTO VAN RIEBECK AVENUE (OFF-LOAD AT EDENMALL RANK) BACK INTO VAN RIEBECK STREET (OFF-LOADING AT EASTLEIGH), BACK INTO EDENVALE ROAD, RIGHT INTO GEENSTONE SHOPPING CENTRE, BACK INTO EDENVALE ROAD INTO LONG MEADOW CIRCLE, BACK INTO EDENVALE ROAD, INTO VAN RIEBECK STREET, RIGHT INTO 7TH STREET, PROCEED INTO JABULA TAXI RANK IN EDENVALE.

RETURN: FROM 7TH STREET, TURN RIGHT INTO POTGIETER STREET, USING THE SAME ROUTE AS ABOVE IN

REVERSE.

- 7.1.1.1 MIDRAND MAIN TAXI RANK @ HALFWAY HOUSE (Origin), BELLE OMBRE BUS AND TAXI TERMINUS (Destination) -GPCOJATA0307(1001KN1001KK10051469)FROM MIDRAND MAIN TAXI RANK, TURN RIGHT INTO MAIN STREET, TURN RIGHT INTO PRETORIA MAIN ROAD, TURN RIGHT INTO BRAKFONTEIN ROAD, PROCEED TO HIGHVELD CBD AREA, BACK INTO OLD JOHANNESBURG ROAD, TURN RIGHT INTO ROOIHUISKRAAL INTO THE SHOPPING COMPLEX, BACK INTO OLD JOHANNESBURG ROAD, VIA VALHALLA, PROCEED TO VOORTREKKER HOOGTE, INTO POTGIETER STREET, INTO BELLE OMBRE TAXI AND BUS TERMINALS. RETURN JOURNEY INTO SCHUBART STREET INTO THE SAME ROUTE DESCRIBED ABOVE.
- 7.1.1.1 MIDRAND MAIN TAXI RANK @ HALFWAY HOUSE (Origin), RIET-GAT TAXI RANK (MABOPANE) (Destination) -GPCOJATA0333(1001KN1001KJ10051470)FROM MIDRAND TAXI RANK, LOAD, TURN RIGHT INTO SOUTH STREET, tURN RIGHT INTO OLD PRETORIA MAIN ROAD, PROCEED STRAIGHT INTO VALLALA VOORTREKKER HOOGTER, PROCEED STRAIGHT INTO POTGIETER STREET, TURN LEFT BLOED STREET, TURN RIGHT INTO DF MALAN DRIVE WEST, TURN LEFT INTO R80 (MABOPANE HIGHWAY), PROCEED AND TURN LEFT INTO MABOPANE STATION REITGAT TAXI RANK, DROP OFF AND LOAD
- 7.1.1.1 RANDBURG MALL TAXI RANK @ JAN SMUTS & HENDRICK VERWOERD DRIVE (Origin), JOHANNESBURG PARK CENTRAL TAXI RANK/JACK MINCER (Destination) - GPCOJATA0340(1001L81001KS00051471)FROM RANDBURG MALL TAXI RANK AT JAN SMUTS AND HENDRICK VERWOERD AVENUES, TURN RIGHT INTO JAN SMUTS AVENUE, LEFT INTO WELLS AVENUE, PROCEED INTO MAIN AVENUE, RIGHT INTO 4TH AVENUE, PROCEED INTO 7TH AVENUE, LEFT INTO NEW TOWN AVENUE, VIA KILLARNEY, RIGHT INTO JOE SLOVO DRIVE, PROCEED INTO HOUGHTON DRIVE, RIGHT INTO LOUIS BOTHA AVENUE, TURN LEFT INTO CLAIM STREET, TURN RIGHT INTO PLEIN STREET INTO JACK MINCER/PARK CENTRAL TAXI RANK.

RETURN JOURNEY: LEFT INTO TWIST STREET, RIGHT INTO CLAREDON PLACE, THEN FOLLOW THE ROUTE AS ABOVE.

7.1.1.2 SANDTON MAIN TAXI RANK @ 5TH STREET (Origin), BELLE OMBRE BUS AND TAXI TERMINUS (Destination) -GPCOJATA0311(1001KU1001KK10051472)FROM SANDTON MAIN TAXI RANK AT 5TH STREET, INTO KATHRINE STREET TURN RIGHT INTO MARLBORO DRIVE, TURN LEFT INTO N1 NORTH PROCEED INTO POTGIETER STREET, INTO BELLE OMBRE TAXI AND BUS AND TERMINALS.

RETURN JOURNEY : INTO SCHUBART AND INTO N1 NO SOUTH, TURN LEFT INTO ROODEPOORT HIGHWAY, TURN LEFT INTO RIVONIA OFF-RAMP INTO RIVONIA ROAD VIA RIVONIA MORNING SIDE , TURN RIGHT INTO SANDTON TAXI RANK.

7.1.1.2 ALEXANDRA MAIN TAXI RANK @ 15TH AVENUE (Origin), EASTGATE MAIN TAXI RANK @ THE SHOPPING CENTRE (Destination) - GPCOJATA0336(1001KI1001LD10051473)STARTING FROM ALEXANDRA MAIN TAXI RANK AT 15TH AVENUE TAXI RANK, TURN RIGHT INTO ROOSEVELDT, RIGHT INTO WATT STREET, INTO PAN AFRICA TAXI RANK, LEFT INTO 3RD STREET, RIGHT INTO WATT STREET, LEFT INTO MAIN PRETORIA ROAD, PROCEED TO LOUIS BOTHA AVENUE, LEFT INTO ATHOL AVENUE, PROCEED LEFT INTO FREDERICK STREET. PROCEED INTO FRIEDLAND AVENUE, INTO QUEENS STREET, LEFT INTO CUMBERLAND ROAD, PROCEED INTO BRADFORD ROAD, LEFT INTO BEASTGATE TAXI RANK. (OFFLOAD AND PICK-UP PASSENGERS). RETURN INTO CUMBERLAND ROAD, LEFT INTO BEDFORDVIEW SHOPPING COMPLEX, BACK INTO CUMBERLAND ROAD, LEFT INTO BEDFORDVIEW SHOPPING COMPLEX, BACK INTO CUMBERLAND ROAD, LEFT INTO INTO KITCHENER AVENUE THROUGH TO MARATHON STREET, RIGHT INTO JULES STREET, TURN LEFT INTO 1ST STREET JOIN MAIN REEF ROAD, LEFT INTO LOWER GERMISTON ROAD, BACK TO MAIN REEF ROAD, USING THE SAME ROUTES UP TO EASTGATE TAXI RANK.

RETURN JOURNEY: USING THE SAME ROUTE TO PAN AFRICA TAXI RANK, LEFT INTO 2ND STREET, PROCEED TO SELBOURNE, LEFT INTO 12TH AVENUE, RIGHT INTO SELBOURNE NORTH, RIGHT INTO 15TH AVENUE, LEFT INTO SELBOURNE, RIGHT INTO 18TH AVENUE VIA EASTBANK, VIA FAR EASTBANK, RIGHT INTO FAR EASTBANK DRIVE, LEFT INTO SA AVENUE, PROCEED TO SA CRESCENT INTO TSUTSUMANI VILLAGE, BACK INTO TAXI RANK @ 15TH AVENUE

7.1.1.2 ALEXANDRA MAIN TAXI RANK @ 15TH AVENUE (Origin), RANDBURG MAIN TAXI RANK @ HOMESTEAD AND HENDRICK VERWOERD DRIVE (Destination) - GPCOJATA0330(1001KI1001LA00051474)FROM 15TH AVENUE TAXI RANK, TURN RIGHT INTO ROOSEVELT, TURN RIGHT WATT STREET, INTO PAN AFRICA TAXI RANK, LEFT INTO 3RD STREET, RIGHT INTO WATT, LEFT INTO MAIN PRETORIA ROAD, TURN RIGHT ARKWRIGHT ROAD, PROCEED INTO KATHRINE STREET, PROCEED TO GRAYSTON DRIVE, TURN RIGHT INTO SANDTON DRIVE, TURN RIGHT INTO WILLIAM NICO, TURN LEFT REPUBLIC ROAD, TURN RIGHT JAN SMUTS AVENUE, LEFT INTO RANDBURG MALL TAXI RANK(OFF-LOAD & PICK- UP), LEFT INTO JAN SMUTS AVENUE, RIGHT INTO HENDRICK VERWOERD DRIVE, LEFT INTO HOMESTEAD TAXI RANK

RETURN: TURN LEFT INTO HENDRIK VERWORED DRIVE, RIGHT INTO PETER PLACE, LEFT INTO THE SHOPPING CENTER, RETURN TO HENDRIK VERWOERD DRIVE, LEFT INTO JAN SMUTS, RIGHT INTO RANBURG MALL TAXI RANK, PICK-UP, TRAVEL BACK WITH THE SAME ROUTE AS ABOVE.

7.1.1.2 ALEXANDRA MAIN TAXI RANK @ 15TH AVENUE (Origin), MIDRAND MAIN TAXI RANK @ HALFWAY HOUSE (Destination) - GPCOJATA0337(1001KI1001KN00051475)FROM ALEXANDRA MAIN TAXI RANK @ 15TH AVENUE, RIGHT INTO ROOSEVELDT STREET, RIGHT INTO WATT STREET, INTO PAN AFRICA TAXI RANK, LEFT INTO 3RD STREET, RIGHT INTO WATT STREET, RIGHT INTO PRETORIA MAIN ROAD, VIA KELVIN, LEFT INTO ALLANDALE ROAD, RIGHT INTO PRETORIA MAIN ROAD, RIGHT INTO MAIN STREET AT MIDRAND MAIN TAXI RANK (OFF-LOAD), BACK TO MAIN STREET, RIGHT INTO OLD PRETORIA ROAD, RIGHT INTO GRAND CENTRAL (OFF-LOAD), BACK TO MAIN STREET, RIGHT INTO OLD PRETORIA ROAD, RIGHT INTO GRAND CENTRAL (OFF-LOAD, DASSENGERS), BACK TO PRETORIA MAIN ROAD, LEFT INTO COOPERATE PARK, BACK TO MAIN PRETORIA ROAD, INTO COOPERATE PARK NORTH, RETURN TO MAIN PRETORIA ROAD, RIGHT INTO OLIFANTS ROAD, LEFT INTO LEVER ROAD IN NOORDWYK, LEFT INTO VODA WORLD, LEFT INTO LE ROUX AVENUE, PROCEED TO CRESWALD STREET, PROCEED TO MIDWAY SHOPPING CENTRE, PROCEED VORNA VALLEY, BACK TO LEVER ROAD, INTO LE ROUX TO HALFWAY HOUSE MAIN TAXI RANK IN MIDRAND.

RETURN JOURNEY: AS DESCRIBED ABOVE IN REVERSE.

7.1.1.2 ALEXANDRA MAIN TAXI RANK @ 15TH AVENUE (Origin), JOHANNESBURG PARK CENTRAL TAXI RANK/JACK MINCER (Destination) - GPCOJATA0326(1001KI1001KS00051476)FROM ALEXANDRA MAIN TAXI RANK @ 15TH AVENUE, RIGHT INTO ROOSEVELDT, RIGHT INTO WATT STREET INTO PAN AFRICA TAXI RANK, LEFT INTO 3RD STREET, RIGHT INTO WATT STREET, LEFT INTO MAIN PRETORIA ROAD PROCEED INTO LOUIS BOTHA AVENUE VIA BALFOUR SHOPPING CENTRE VIA ORANGE GROVE VIA YEOVILLE PROCEED TO CLAREDON PLACE PROCEED TO KLEIN STREET, LEFT INTO BREE STREET, LEFT INTO TWIST STREET INTO JACK MINCER/PARK CENTRAL TAXI RANK.

RETURN JOURNEY: TURN LEFT INTO TWIST INTO CLAREDON PLACE THEN USE THE SAME ROUTE AS ABOVE.

ALTERNATIVE RETURN JOURNEY:

FROM JACK MINCER, LEFT INTO TWIST, TURN RIGHT INTO CLAREDON PLACE, PROCEED TO LOUIS BOTHA, TURN LEFT INTO HOUGHTON DRIVE, PROCEED TO JOE SLOVO DRIVE, RIGHT INTO N1 SOUTH INTO N1 NORTH, OFF-RAMP INTO GREYSTON DRIVE, TURN RIGHT INTO GREYSTON DRIVE, PROCEED TO RAUTENBACH STREET, LEFT INTO FOX STREET, RIGHT INTO THORA CRESENT, LEFT MAIN PRETORIA ROAD, RIGHT INTO 4TH STREET IN MALBORO, RIGHT INTO 1ST AVENUE, LEFT INTO VASCO DA GAMA, RIGHT INTO 16TH AVENUE, RIGHT INTO SELBOURNE STREET INTO 15 TH AVENUE MAIN TAXI RANK.

7.1.1.2 ALEXANDRA MAIN TAXI RANK @ 15TH AVENUE (Origin), DENVER BUS AND TAXI TERMINUS @ MAIN REEF ROAD (Destination) - GPCOJATA0335(1001KI1001LC10051477)FROM ALEXANDRA MAIN TAXI RANK @ 15TH AVENUE, TURN RIGHT INTO ROOSEVELDT STREET, RIGHT INTO WATT STREET, INTO PAN AFRICA TAXI RANK, LEFT INTO 3RD STREET, RIGHT INTO WATT STREET, INTO MAIN PRETORIA ROAD, PROCEED TO LOUIS BOTHA, TURN , LEFT INTO ACORN AVENUE, LEFT INTO ST PETER ROAD, PROCEED TO BEZUIDENHOUT STREET, PROCEED ECKSTEIN STREET, PROCEED INNES STREET, PROCEED INTO OBSERVATORY AVENUE, JOINING THE CURVE, 5TH STREET, INTO KITCHENER AVENUE, PROCEED TO MARATHON STREET, RIGHT INTO JULES STREET, THEN LEFT INTO 1ST STREET, PROCEED INTO MAIN REEF IN DENVER PROCEED THROUGH TO LOWER GERMISTON(OFF-LOAD AND PICK-UP)

RETURN: USE SAME ROAD UNTIL PAN AFRICA TAXI RANK, LEFT INTO 2ND STREET, PROCEED INTO SELBOURNE, LEFT TO 12TH AVENUE, RIGHT INTO SELBOURNE NORTH, RIGHT INTO 15TH AVENUE, LEFT INTO SELBOURNE, RIGHT TO 18TH AVENUE, LEFT TO ROOSEVELDT VIA EASTBANK, VIA FAR EASTBANK, RIGHT INOT FAR EASTBANK DRIVE, LEFT INTO SOUTH AFRICA CRESCENT IN TSUTSUMANI VILLAGE. BACK TO TAXI RANK IN 15TH AVENUE.

7.1.1.2 ALEXANDRA MAIN TAXI RANK @ 15TH AVENUE (Origin), NATALSPRUIT HOSPITAL TAXI RANK IN KATLEHONG (Destination) - GPCOJATA0323(1001KI1001L510051478)FROM ALEXANDRA MAIN TAXI RANK @ 15TH AVENUE, TURN RIGHT INTO ROOSEVELT, TURN RIGHT INTO WATT STREET, TURN LEFT INTO 2ND STREET, TURN INTO PAN AFRICA TAXI RANK, TURN LEFT INTO LONDON ROAD, TURN RIGHT INTO CANNING ROAD, INTO MAIN ROAD THEN PROCEED TO WORDSWORTH ROAD, TURN LEFT INTO MODDERFONTEIN ROAD, LEFT INTO N3, LEFT INTO R103, INTO REEF ROAD, INTO MASAKHANE STREET, INTO KGOTSO STREET, RIGHT INTO NATALSPRUIT TAXI RANK IN KATLEHONG. RETURN JOURNEY: FROM KATLEHONG WITH THE SAME ROUTE UP TO PAN AFRICA TAXI RANK, LEFT INTO SECOND STREET, RIGHT INTO SELBOURNE STREET, LEFT INTO 12TH AVENUE, RIGHT INTO SELBOURNE NORTH, RIGHT INTO 15TH AVENUE, LEFT INTO SELBOURNE, RIGHT INTO 18TH AVENUE, LEFT INTO ROOSEVELDT VIA FAR EASTBANK, RIGHT INTO FAR EASTBANK DRIVE, LEFT INTO AFRICA STREET, INTO SOUTH AFIRICA CRESCENT INTO TSUTSUMANI VILLAGE AND RETURN TO 15TH AVENUE TAXI RANK.

- 7.1.1.2 ALEXANDRA MAIN TAXI RANK @ 15TH AVENUE (Origin), KEMPTON PARK STATION TAXI RANK (Destination) -GPCOJATA0309(1001KI1001K610051479)FROM ALEXANDRA MAIN TAXI RANK AT 15TH AVENUE, TURN RIGHT INTO ROOSEVELT ROAD, RIGHT INTO WATT STREET, INTO PAN AFRICA TAXI RANK, RIGHT INTO 2ND STREET, TURN LEFT INTO LONDON ROAD, RIGHT INTO CANNING ROAD, PROCEED INTO MAIN ROAD, PROCEED INTO WORDSWORTH ROAD, TURN LEFT INTO MODDERFONTEIN ROAD, CURVE RIGHT INTO JOHANNESBURG ROAD, PROCEED INTO CENTENARY ROAD, LEFT INTO HIGH STREET, LEFT INTO BLOEMFONTEIN AVENUE, INTO BUS AND TAXI TERMINALS IN MODDERFONTEIN, RETURN BACK INTO BLOEMFONTIEN AVENUE, VIA HIGH STREET, VIA FOUNDERS VIEW (DROP OFF & PICK UP) LEFT INTO (R25) KEMPTON PARK PROCEED TO (M39) KEMPTON PARK, TURN LEFT INTO C.R. SWART STREET, TURN RIGHT INTO PRETORIA ROAD, TURN RIGHT INTO KEMPTON PARK TAXI RANK AND BACK, RETURN THE SAME ROUTE IN REVERSE.
- 7.1.1.2 ALEXANDRA MAIN TAXI RANK @ 15TH AVENUE (Origin), CRADOCK MAIN TAXI RANK IN ROSEBANK (Destination) - GPCOJATA0320(1001KI1001L200051480)FROM ALEXANDRA MAIN TAXI RANK AT 15TH AVENUE, TURN RIGHT INTO ROOSEVELDT, RIGHT INTO WATT STREET, INTO PAN AFRICA TAXI RANK, LEFT INTO 3RD STREET, RIGHT INTO WATT STREET, LEFT INTO MAIN PRETORIA STREET, PROCEED IN LOUIS BOTHA AVENUE, RIGHT INTO CORLETTE DRIVE, LEFT INTO OXFORD ROAD, RIGHT INTO JELLICO STREET, LEFT INTO JAN SMUTS AVENUE, LEFT INTO BOLTON DRIVE, LEFT INTO OXFORD ROAD, TURN LEFT INTO BIERMAN ROAD, RIGHT INTO CRADOCK TAXI RANK IN ROSEBANK AND RETURN SAME ROUTE IN REVERSE.
- 7.1.1.2 ALEXANDRA MAIN TAXI RANK @ 15TH AVENUE (Origin), GATEWAY/CENTURION MAIN TAXI RANK (Destination) -GPCOJATA0304(1001KI1001KM10051481)FROM ALEXANDRA MAIN TAXI RANK AT 15TH AVENUE, TURN RIGHT INTO ROOSEVELDT, TURN LEFT INTO WATT STREET, VIA PAN AFRICA TAXI RANK, TURN RIGHT INTO MAIN PRETORIA ROAD VIA HALFWAY HOUSE TAXI RANK TURN INTO MAIN PRETORIA ROAD, TURN RIGHT INTO BRAKFONTEIN ROAD OFF-LOAD PROCEED INTO HIGHVELD CBD AREA, BACK INTO OLD JOHANESSBURG ROAD, TURN RIGHT INTO ROOIHUISKRAAL AVENUE, TURN INTO SHOPPING COMPLEX IN CENTURION, BACK TO OLD JOHANNESBURG ROAD TURN RIGHT INTO SAREL BAARD STREET (M25), (OFF LOAD AND PICK UP AT VICKI DRIVE CICULAR), BACK TO SAREL BAARD STREET (M25), BACK TO OLD JOHANESSBURG ROAD (101), RIGHT INTO LENCHEN-AVENUE, PROCEED INTO LENCHEN-AVENUE NORTH, INTO SUID STREET, LEFT INTO THE EXISTING TAXI RANK IN CENTURION AND RETURN VIA THE SAME ROUTE IN REVERSE.
- 7.1.1.3 ALEXANDRA MAIN TAXI RANK @ 15TH AVENUE (Origin), CRAIGHALL PARK TEMPORARY ALLOCATED TAXI RANK (Destination) - GPCOJATA0316(1001KI1001KZ00051482)FROM ALEXANDRA MAIN TAXI RANK AT 15TH AVENUE, TURN RIGHT ROOSEVELT, RIGHT INTO WATT STREET,INTO PAN AFRICA TAXI RANK, LEFT INT 3RD STREET TURN RIGHT INTO WATT STREET, LEFT INTO PRETORIA MAIN ROAD, PROCEED TO LOUIS BOTHA AVENUE, TURN RIGHT INTO CORLETT DRIVE, TURN LEFT INTO OXFORD, TURN RIGHT INTO JELLICOE, TURN RIGHT INTO JAN SMUTS AVENUE, TURN LEFT INTO CORNRAD DRIVE, TURN LEFT INTO BARKSTON, TURN BACK AT THE PINEGORIE POST OFFICE INTO CORNARD DRIVE, TURN LEFT INTO JAN SMUTS AVENUE, TURN LEFT INTO RANDBURG TAXI MALL.

RETURN JOURNEY: RIGHT INTO JAN SMUTS, LEFT INTO BOMBAS STREET, LEFT INTO OXFORD ROAD, RIGHT INTO CORLETT DRIVE, LEFT INTO LOUIS BOTHA AVENUE, INTO MAIN PRETORIA ROAD, LEFT INTO WATT STREET VIA PAN AFRICA TAXI RANK, LEFT INTO 2ND STREET INTO SELBOURNE, LEFT INTO 12TH AVENUE, RIGHT INTO SELBOURNE NORTH, RIGHT INTO 15TH AVENUE, LEFT INTO SELBOURNE RIGHT INTO 18TH AVENUE, LEFT INTO ROOSEVELDT, VIA EASTBANK, VIA FAR EASTBANK, RIGHT INTO EASTBANK DRIVE, LEFT INTO SOUTH AFRICA, INTO TSUTSUMANI VILLAGE, TRAVEL BACK USING SAME ROUTE TO 15TH AVENUE TAXI RANK

- 7.1.1.3 ALEXANDRA MAIN TAXI RANK @ 15TH AVENUE (Origin), ALEXANDRA LOCAL OPERATIONS (Destination) -GPCOJATA0327(1001KI1001L900051483)FROM ALEXANDRA MAIN TAXI RANK AT 15TH AVENUE ALEXANDRA VIA THE FOLLOWING ROUTES TO PAN AFRICA: SELBOURNE STREET, INTO JOE NHLANHLA STREET, VASCO DA GAM, MALBORO, ROOSEVELT, EASTBANK, TSUTSUMANI VILLAGE AND LONDON ROAD, AND BACK INTO THE RANK AT 15TH AVENUE RANK, IN REVERSE.
- 7.1.1.3 ALEXANDRA MAIN TAXI RANK @ 15TH AVENUE (Origin), JOHANNESBURG TEMPORARY ALLOCATED TAXI RANK @ CNR ALBERT & DELVERS STREET (Destination) - GPCOJATA0324(1001KI1001L600051484)FROM ALEXANDRA MAIN TAXI RANK AT 15TH AVENUE, RIGHT INTO ROOSEVELDT STREET, RIGHT INTO WATT STREET INTO PAN AFRICA TAXI RANK, LEFT INTO 3RD STREET, RIGHT INTO WATT STREET, LEFT INTO MAIN PRETORIA ROAD,

PROCEED TO LOUIS BOTHA AVENUE, PROCEED TO CLARENDON PLACE, PROCEED TO KLEIN STREET, PROCEED INTO VON WILLIEGH STREET, LEFT INTO JOHANNESBURG TEMPOARY ALLOCATED TAXI RANK @ CORNER OF ALBERT AND DELVERS STREET).

RETURN JOURNEY, WITH THE SAME ROUTE UP TO PAN AFRICA TAXI RANK, LEFT INTO 2ND STREET, PROCEED TO SELBOURNE STREET, LEFT INTO 12TH AVENUE, RIGHT INTO SELBOURNE NORTH, RIGHT INTO 15TH AVENUE, LEFT INTO SELBOURNE, RIGHT INTO 18TH AVENUE, LEFT INTO ROOSEVELDT VIA EASTBANK, FAR EASTBANK, RIGHT INTO FAR EASTBANK DRIVE, LEFT INTO SOUTH AFRICA CRESCENT IN TSUTSUMANI VILLAGE, BACK USING SAME ROUTE TO 15TH AVENUE TAXI RANK.

- 7.1.1.3 ALEXANDRA MAIN TAXI RANK @ 15TH AVENUE (Origin), RIET-GAT TAXI RANK (MABOPANE) (Destination) -GPCOJATA0301(1001KI1001KJ10051486)FROM ALEXANDRA MAIN TAXI RANK AT 15TH AVENUE, RIGHT INTO ROOSEVELT, INTO WATT STREET, VIA PAN AFRICA TAXI RANK, BACK TO INTO MAIN PRETORIA ROAD VIA HALFWAY HOUSE INTO OLD JOHANNESBURG ROAD VIA VALHALLA AND VOORTREKKER HOOGTE INTO POTGIETER STREET. TURN LEFT INTO BLOED STREET, TURN RIGHT INTO D.F MALAN DRIVE WEST, LEFT INTO R80, LEFT CURVE AND PROCEED STRAIGHT INTO R80, TURN RIGHT INTO MABOPANE STATION INTO RIET-GAT TAXI RANK, RETURN VIA THE SAME ROUTE IN REVERSE.
- 7.1.1.3 ALEXANDRA MAIN TAXI RANK @ 15TH AVENUE (Origin), BELLE OMBRE BUS AND TAXI TERMINUS (Destination) -GPCOJATA0302(1001KI1001KK10051487)FROM ALEXANDRA MAIN TAXI RANK AT 15TH AVENUE, TURN RIGHT INTO ROOSEVELDT STREET, INTO WATT STREET, VIA PAN AFRICA TAXI RANK, BACK INTO WATT STREET, TURN LEFT INTO MAIN PRETORIA ROAD VIA HALFWAY HOUSE, INTO OLD JOHANESSBURG ROAD VIA VALHALLA, VIA VOORTREKKER HOOGTE INTO POTGIETER STREET, TURN RIGHT INTO SCHUBART STREET, INTO BELLE OMBRE BUS AND TAXI TERMINUS, RETURN VIA SCHUBART STREET, TURN RIGHT INTO STRUBEN STREET, TURN RIGHT INTO POTGIETER STREET AND RETURN VIA THE SAME ROUTE IN REVERSE.
- 7.1.1.3 ALEXANDRA MAIN TAXI RANK @ 15TH AVENUE (Origin), DOORNFONEIN BUS AND TAXI TERMINALS (RANK) (Destination) - GPCOJATA0314(1001KI1001KX00051488)FROM ALEXANDRA MAIN TAXI RANK AT 15TH AVENUE, TURN RIGHT INTO ROOSEVELDT, RIGHT INTO WATT STREET, PROCEED TO PAN AFRICA TAXI RANK TURN LEFT INTO 3RD STREET, TURN RIGHT INTO WATT STREET, TURN LEFT INTO MAIN PRETORIA ROAD PROCEED INTO LOUIS BOTHA AVENUE, TURN LEFT INTO JOE SLOVO DRIVE, LEFT INTO ST ANDREWS STREET, TURN RIGHT INTO BUS AND TAXI TERMINALS IN DOORFONTEIN.

RETURN JOURNEY: TURN RIGHT INTO CHARLES STREET, BACK INTO JOE SLOVO, RETURN JOUNEY AS DESCRIBED ABOVE IN REVERSE.

7.1.1.3 ALEXANDRA MAIN TAXI RANK @ 15TH AVENUE (Origin), SANDRINGHAM MAIN TAXI RANK (Destination) -GPCOJATA0312(1001KI1001KV00051489)FROM ALEXANDRA MAIN TAXI RANK AT 15TH AVENUE, TURN RIGHT INTO ROOSEVELDT, RIGHT INTO WATT STREET, TURN RIGHT INTO PAN AFRICA TAXI RANK, TURN RIGHT INTO 2ND STREET,TURN LEFT INTO JOHANNESBURG ROAD, PROCEED TO PRETORIA ROAD, LEFT INTO MODDERFONTEIN ROAD, PROCEED INTO GEORGE AVENUE, LEFT INTO ANNE STREET, INTO THE SANDRINGHAM MAIN TAXI RANK.

RETURN JOURNEY: SAME AS ROUTE VERIFIED BY KHUTHELE! (* TO BE COPIED AND PASTE)

- 7.1.1.3 ALEXANDRA MAIN TAXI RANK @ 15TH AVENUE (Origin), EDEN MALL MAIN TAXI RANK (EDENVALE) (Destination) - GPCOJATA0308(1001KI1001KQ00051490)FROM ALEXANDRA MAIN TAXI RANK AT 15TH AVENUE, TURN RIGHT INTO ROOSEVELDT, RIGHT INTO WATT STREET, VIA PAN AFRICA TAXI RANK. TURN RIGHT INTO 2NDSTREET, TURN LEFT INTO LONDON ROAD, RIGHT INTO CANNING AVENUE, PROCEED INTO MAIN ROAD, PROCEED INTO WORDSWORTH ROAD, LEFT INTO MODDERFONTEIN ROAD, RIGHT INTO M37 EDENVALE ROAD, LEFT INTO TERRACE ROAD, VIA SHAKA TAXI RANK, BACK INTO TERRACE ROAD, RIGHT INTO COLUMBUS STREET, PROCEED INTO FOUNTAIN ROAD, TURN LEFT INTO EDENVALE ROAD, OFF LOAD AND PICK UP AT EASTELEIGH TAXI RANK. PROCEED INTO EDENVALE ROAD, TURN LEFT INTO VOORTREKKER AVENUE, TURN LEFT INTO EDEN MALL TAXI RANK, TURN LEFT INTO THIRD STREET, RIGHT INTO VAN RIEBEECK AVENUE, IN RETURN USING THE SAME ROUTES INDICATED ABOVE.
- 7.1.1.3 ALEXANDRA MAIN TAXI RANK @ 15TH AVENUE (Origin), KILLARNEY TEMPORARY ALLOCATED TAXI RANK @KILLARNEY AVENUE AND 3RD STREET (Destination) - GPCOJATA0315(1001KI1001KY00051492)FROM ALEXANDRA MAIN TAXI RANK AT 15TH AVENUE, TURN RIGHT INTO ROOSEVELDT, RIGHT INTO WATT STREET, INTO PAN AFRICA TAXI RANK, LEFT INTO 3RD STREET, RIGHT INTO WATT STREET, LEFT INTO MAIN PRETORIA ROAD, PROCEED TO LOUIS BOTHA AVENUE, RIGHT INTO CORLETT DRIVE, LEFT INTO SCOTT STREET, PROCEED TO ATHOL OAKLANDS STREET, RIGHT INTO KRUGER STREEET, RIGHT INTO 17TH

STREET, LEFT INTO CENTRE STREET, RIGHT INTO RIVIERA ROAD, LEFT INTO KILLARNEY AVENUE, INTO 3RD STREET AVENUE TAXI RANK.

RETURN JOURNEY: INTO 3TH STREET, INTO KILLARNEY AVENUE INTO 5TH STREET, BECOMES THE SAME AS ABOVE UP TO PAN AFRICA TAXI RANK. OFF-LOAD PASSENGERS THEN TURN LEFT IN 2ND STREET, RIGHT INTO SELBOURNE, LEFT INTO 12TH AVENUE, RIGHT INTO SELBOURNE NORTH, RIGHT INTO 15TH AVENUE, LEFT INTO SELBOURNE, RIGHT INTO 18TH AVENUE, LEFT INTO ROOSEVELDT, RIGHT INTO FAR EASTBANK DRIVE, LEFT INTO SA AVENUE, RIGHT INTO SA CRESCENT INTO TSUTSUNAMI VILLAGE AND RETURN TO 15TH AVENUE TAXI RANK.

7.1.1.3 JOHANNESBURG JACK MINCER TAXI RANK (Origin), QUEENS (Parktown Estate) (Destination) -GPCOJATA0341(1001YI135KIH00058476)FROM JOHANNESBURG PARK CENTRAL / JACK MINCER TAXI RANK, LOAD, TURN RIGHT INTO TWIST STREET, TURN LEFT INTO CLARENDON PLACE, TURN LEFT INTO BOUNDARY ROAD, TURN LEFT INTO RIDGE ROAD, TURN RIGHT INTO YORK STREET, PROCEED INTO JUBILEE STREET, TURN RIGHT INTO QUEENS STREET, PROCEED TO JOHANNESBURG HOSPITAL TAXI RANK, DROP OFF AND LOAD.

RETURN ROUTE

FROM JOHANNEBSURG HOSPITAL TAXI RANK, LOAD, TURN LEFT INTO JUBILEE STREET, PROCEED AND TURN LEFT INTO RIDGE ROAD, TURN RIGHT INTO BOUNDARY ROAD, TURN RIGHT INTO WILLIES ROAD, TURN LEFT INTO CLAIM STREET, TURN RIGHT INTO PLEIN STREET, PROCEED INTO JOHANNESBURG PARK CENTRAL TAXI RANK, DROP OFF AND LOAD.

7.1.1.4 JOHANNESBURG JACK MINCER TAXI RANK (Origin), Cresta Mall (Beyers Naude Street) (Destination) -GPCOJ(ATA)0348(1001YI1000EL00123462)FROM 15TH AVENUE TAXI RANK, LOAD, PROCEED INTO ROOSEVELT STREET, PROCEED INTO WATT STREET, PROCEED INTO PAN AFRICA TAXI RANK, PROCEED INTO OLD MAIN PRETORIA ROAD, PROCEED INTO LOUIS BOTHA AVENUE, TURN RIGHT INTO CORLETT DRIVE, TURN LEFT INTO OXFORD ROAD, TURN RIGHT INTO JILICOE DRIVE, TURN LEFT INTO JAN SMUTS AVENUE, TURN RIGHT INTO 7TH AVENUE, PROCEED PASS PARKHURST INTO TANA ROAD, TURN RIGHT INTO LINDEN ROAD, PROCEED INTO 3RD AVENUE, PROCEED AND PASS LINDEN, PROCEED INTO REPUBLIC ROAD, TURN LEFT INTO CRESTA SHOPPING CENTER PARKING AND RETURN

1) AOGPGP0110498 2) N.M MAPOTSE 4410105828088 7		2) N.M MAPOTSE 4410105828088	3) 66 PHASE 1, ALEXANDRA, JOHANNESBURG, 2090 ALEXANDRA TAXI ASSOCIATION	
4)	not available	New OL	5) 1 x 14 (Seating)	
6)			Gazette Number:	GPGWR273(JHB)NEW APPL (30 Mar 2017)

7.1.) Proposed List of Routes

7.1.1.) Minibus taxi-type service

7.1.1.1. ALEXANDRA MAIN TAXI RANK @ 15TH AVENUE (Origin), SANDTON MAIN TAXI RANK @ 5TH STREET (Destination) - GPCOJATA0331(1001KI1001KU00051436)FROM ALEXANDRA MAIN TAXI RANK @ 15TH AVENUE. TURN RIGHT INTO ROOSEVELDT, RIGHT INTO WATT STREET, INTO PAN AFRICA TAXI RANK, LEFT INTO 3RD STREET, TURN RIGHT INTO WATT STREET, LEFT INTO MAIN PRETORIA ROAD, TURN RIGHT ARKWRITE ROAD, PROCEED TO GRAYSTON DRIVE, TURN LEFT INTO KATHERINE STREET, TURN RIGHT INTO 5TH STREET TAXI RANK, LEFT INTO RIVONIA ROAD, TURN LEFT INTO WEST STREET, LEFT INTO GRAYSTON DRIVE, TURN RIGHT INTO 11TH AVENUE IN BENMORE, PROCEED INTO PARKMORE BUS TAXI TERMINALS, PROCEED TO PARKMORE GARDEN, TURN RIGHT INTO OLYMPIA AVENUE, PROCEED INTO CALORAIN DRIVE, TURN LEFT INTO BALLYCLARE DRIVE, RIGHT INTO RIVER CLUB SHOPPING CEBTRE, BACK INTO COLORANE DRIVE, LEFT INTO SUMMIT DRIVE, INTO BRYANSTON, TURN RIGHT INTO RIVERSIDE SHOPPING CENTRE, BACK INTO BRYNSTON DRIVE, INTO BRYNSTON SHOPPING CENTRE, BACK INTO BRYSTON DRIVE, INTO SUMMIT DIVE INTO MORNING SIDE SHOPPING CENTRE, LEFT INTO RIVONIA ROAD VI AMORNING SIDE MANOR, INO RIVONIA BOULEVARD, BACK TO RIVONIA ROAD, LEFT INTO 12TH AVENUE, INTO PETERVALE SHOPPING CETRE, BACK INTO RIVONIA ROAD, LEFT INTO WITKOPEN ROAD, TURN RIGHT INTO PAULSHOF, BACK INTO WITKOPEN ROAD, TURN LEFT IN WILLIAM NICOL INOT MONTECASINO BOULEVARD, BACK IN WILLIAM NICOL DRIVE, VIA SLOWNS SHOPPING CENTER, BACK INTO WILLIAM NICOL, LEFT INTO KING FISHER STREET, PROCEED INTO DOUGLAS SHOPPING CENTRE, BACK INTO WILLIAM NICOL, LEFT INTO FOURWAY SHOPPING CENTRE, BACK INTO WILLIAM NICOL VIA FOURWAYS GARDEN VIA LONEHILL SHOPPING CENTRE, BACK INTO MAIN ROAD, LEFT INTO WITKOPEN, LEFT INTO SUNNINGHILL BUSINESS PARK, TURN BACK WITH NANYUKA STREET INTO BOWLING STREET INTO GALOR MANOR, INTO GALOR MANOR SHOPPING CENTRE, LEFT INTO KELVIN DRIVE, INTO WOODMEAD SHOPPING CENTRE, LEFT INTO MAIN PRETORIA ROAD, INTO GIBSON DRIVE, INTO BARKLEY SHOPPING CENTRE, INTO KELVIN SHOPPING CENTRE, BACK INTO MAIN PRETORIA, INTO WOODLANDS DRIVE, LEFT INTO BOWLING STREET, INTO KRAMERVILLE CBD AREA, INTO CATHRINE STREET, **RIGHT INTO 5TH STREET TAXI RANK**

RETURN WITH THE SAME ROUTE AS ABOVE IN REVERSE

- 7.1.1.2. ALEXANDRA MAIN TAXI RANK @ 15TH AVENUE (Origin), REEDS SHOPPING CENTRE IN ROOIHUISKRAAL (Destination) - GPCOJATA0303(1001KI1001KL10051454)FROM ALEXANDRA MAIN TAXI RANK AT 15TH AVENUE, TURN RIGHT INTO ROOSEVELT, TURN LEFT INTO WATT STREET VIA PAN AFRICA TAXI RANK, BACK INTO WATT STREET, TURN RIGHT INTO MAIN PRETORIA ROAD, TURN LEFT INTO MALBORO AVENUE, TURN RIGHT INTO N1 NORTH, TURN LEFT INTO ROOI HUISKRAAL OFF RAMP (121) OLD JOHANNESBURG ROAD (R101), TURN LEFT INTO UITSIG AVENUE, TURN LEFT INTO ROOI HUISKRAAL AVENUE, THE REEDS MALL TAXI RANK AND RETURN VIA THE SAME ROUTE IN REVERSE.
- 7.1.1.3. MIDRAND MAIN TAXI RANK @ HALFWAY HOUSE (Origin), CENTURION TAXI RANK (Destination) -GPCOJATA0305(1001KN1001KT10051455)FROM HALFWAY TAXI RANK, RIGHT INTO OLD PRETORIA MAIN ROAD , RIGHT INTO BRAKFONTEIN ROAD, BACK INTO OLD JOHANNESBURG ROAD (R101), RIGHT INTO ROOIHUISKRAAL AVENUE INTO SHOPPING CENTRE , BACK INTO OLD JOHANNESBURG ROAD, RIGHT INTO SAREL BAARD STREET (M25), DROP OFF AND PICK UP AT VICKI DRIVE (CICULAR), BACK INTO SAREL STREET (M25), RIGHT INTO OLD JOHANNESBURG ROAD (R101), RIGHT INTO LENCHEN-AVENUE, PROCCED INTO LENCHEN-AVENUE NORTH, PROCEED INTO SUID STREET, LEFT INTO THE BUS AND TAXI TERMINAL IN CENTURION AND RETURN VIA THE SAME ROUTE IN REVERSE.
- 7.1.1.4. JOHANNESBURG PARK CENTRAL TAXI RANK/JACK MINCER (Origin), LIMBRO PARK BUSINESS CENTRE TEMPORARY ALLOCATED TAXI RANK (Destination) - GPCOJATA0332(1001KS1001KW00051456)FROM JCK MINCER PARK CENTRAL TAXI RANK, TURN LEFT INTO TWIST, TURN RIGHT INTO CLARANDON PLACE, PROCEED INTO LOUI BOTHA AVE, TURN RIGHT INTO HATHON STREET, TURNLEFT INTO JOSEPH STREET, TURN RIGHT INTO ATHOL, TURN LEFT INTO JHB ROAD, TURN LEFT MODDERFONTEIN ROAD, TURN LEFT WORDSWORTH STREET, TURN RIGHT INTO SHAKESPEAR STREET,
- 7.1.1.5. JOHANNESBURG PARK CENTRAL TAXI RANK/JACK MINCER (Origin), RANDBURG MAIN TAXI RANK @ HOMESTEAD ROAD (Destination) - GPCOJATA0325(1001KS1001L700051457)FROM JOHANNESBURG PARK CENTRAL TAXI RANK, LEFT INTO TWIST STREET PROCEED INTO EMPIRE ROAD, RIGHT INTO JAN SMUTS AVENUE, LEFT INTO RANDBURG TAXI RANK (OFF-LOAD), BACK INTO JAN SMUTS, RIGHT INTO HENDRICK VERWOERD DRIVE, LEFT INTO HOMESTEAD TAXI RANK (OFF-LOAD), BACK INTO HENDRICK VERWOERD INTO MAIN ROAD, TURN LEFT INTO WILLIAM NICOL, INTO SLOWNS SHOPPING CENTRE, BACK INTO WILLIAM NICOL, RIGHT INTO PETER PLACE, INTO HOMESTEAD TAXI RANK. RETURN WITH THE SAME ROUTE AS ABOVE
- 7.1.1.6. JOHANNESBURG PARK CENTRAL TAXI RANK/JACK MINCER (Origin), SANDTON MAIN TAXI RANK @ 5TH STREET (Destination) - GPCOJATA0329(1001KS1001KU00051458)FROM JOHANNESBURG PARK CENTRAL TAXI RANK, LEFT INTO TWIST STREET, RIGHT CLARENDON PLACE, PROCEED TO LOUIS BOTHA, LEFT HOUGHTON DRIVE, PROCEED TO JOE SLOVO DRIVE TURN INTO RIGHT 2ND STREET, LEFT INTO WEST STREET, PROCEED INTO CENTRAL STREET, RIGHT INTO KRUGER STREET, LEFT INTO ATHOL OAKLANDS, VIA BERNAM, LEFT INTO CORLETT DRIVE, RIGHT INTO RUDD, VIA ILLOVO, INTO RIVONIA ROAD, LEFT INTO WITKOPPEN, INTO CAMBRIDGE ROAD IN PETERVALE. BACK TO SANDTON MAIN TAXI RANK AT 5TH STREET AND BACK IN THE SAME ROUTE IN REVERSE.
- 7.1.1.7. JOHANNESBURG PARK CENTRAL TAXI RANK/JACK MINCER (Origin), CENTURION TAXI RANK (Destination) -GPCOJATA0310(1001KS1001KT10051459)FROM JOHANNESBURG PARK CENTRAL TAXI RANK, LEFT INTO TWIST STREET, TURN RIGHT CLARENDON PLACE, PROCEED INTO LOUIS BOTHA AVENUE, LEFT INTO HOUGHTON DRIVE, PROCEED TO JOE SLOVO DRIVE PROCEED INTO N1 NORTH, RIGHT INTO OLIFANTSFONTEIN OFF RAMP, LEFT INTO OLD PRETORIA ROAD, RIGHT BRAKFONTEIN ROAD, PROCEED INTO HIGHVELD CBD AREA, BACK INTO OLD PRETORIA ROAD, BACK INTO OLD JOHANESSBURG ROAD, RIGHT INTO ROOIHUIS KRAAL AVE INTO THE SHOPPING COMPLEX, BACK INTO OLD JOHANESSBURG ROAD R101, RIGHT INTO SAREL BAAND STREET, M25,PROCEED VICKI DRIVE (CICULAR), SAREL STREET (M25),RIGHT INTO OLD JOHANESSBURG ROAD, (R101), RIGHT INTO LENCHEN AVENUE, NORTH, SUID STREET, TO CENTURION EXISTING TAXI RANK AND RETURN VIA THE SAME ROUTE.
- 7.1.1.8. JOHANNESBURG PARK CENTRAL TAXI RANK/JACK MINCER (Origin), WATERFRONT/AVENTURA GOLF MAIN TAXI RANK (Destination) - GPCOJATA0318(1001KS1001L100051460)FROM JOHANNESBURG PARK CENTRAL TAXI RANK, LEFT INTO TWIST, PROCEED TO CLAREDON PLACE, PROCEED TO EMPIRE ROAD, RIGHT INTO JAN

SMUTS, LEFT INTO REPUBLIC ROAD, LEFT INTO WATER FRONT SHOPPING CENTRE (AVENTURA GOLF MAIN TAXI RANK).

RETURN: THE SAME ROUTE IN REVERSE UP TO EMPIRE ROAD, RIGHT INTO CLAREDON PLACE, RIGHT INTO CLAIM STREET, RIGHT INTO PLEIN STREETINTO JACK MINCER TAXI RANK

7.1.1.9. JOHANNESBURG PARK CENTRAL TAXI RANK/JACK MINCER (Origin), BRYANSTON TEMPORARY ALLOCATED TAXI RANK (Destination) - GPCOJATA0317(1001KS1001L000051461)FROM JOHANNESBURG PARK CENTRAL TAXI RANK, TURN LEFT INTO TWIST STREET, INTO EMPIRE ROAD, RIGHT INTO JAN SMUTS AVENUE, RIGHT INTO WILLIAM NICOL HIGHWAY, INTO BRYANSTON SHOPPING CENTRE TEMPORARY ALLOCATED TAXI RANK AT CORNER HOBART ROAD AND WILLIAM NICOL HIGHWAY.

RETURN: INTO WILLIAM NICOL, VIA SILOWNS BACK INT WILLIAM NICOL, INTO JAN SMUTS, LEFT INTO EMPIRE, RIGHT INTO CLAIM STREET, AND RIGHT INTO PLEIN STREET INTO PARK CENTRAL.

- 7.1.1.1 JOHANNESBURG PARK CENTRAL TAXI RANK/JACK MINCER (Origin), LIMBRO PARK BUSINESS CENTRE TEMPORARY ALLOCATED TAXI RANK (Destination) - GPCOJATA0313(1001KS1001KW00051462)FROM JOHANNESBURG PARK CENTRAL TAXI RANK, TURN RIGHT INTO TWIST, CLAREDON PLACE, LOUIS BOTHA AVENUE, RIGHT INTO DUNNATOR, HATHORN, LEFT VILJOEN, JOSEPH AVENUE, ATHOL, JOHANESSBURG ROAD. LEFT INTO 2ND STREET, CORLET DRIVE, VAN DER LINDE, CANNING ROAD, MAIN ROAD, SHAKESPEARE ROAD, RIGHT VICTORIA ROAD, LEFT INTO SHERDIDAN ROAD, RIGHT INTO LONDON ROAD, LEFT INTO 1ST ROAD, LEFT INTO 2ND AVENUE, RIGHT INTO 3RD ROAD, LEFT INTO MALBORO ROAD, RIGHT INTO LIMBRO PARK BUSINESS CENTRE TEMPORARY ALLOCATED TAXI RANK AND RETURN WITH THE SAME ROUTE IN REVERSE.
- 7.1.1.1 JOHANNESBURG PARK CENTRAL TAXI RANK/JACK MINCER (Origin), MIDRAND MAIN TAXI RANK @ HALFWAY HOUSE (Destination) - GPCOJATA0339(1001KS1001KN00051463)FROM JOHANNESBURG PARK CENTRAL TAXI RANK/ JACK MINCER IN NOORD STREET INTO TWIST STREET, INTO CLARENDON PLACE, INTO LOUIS BOTHA AVENUE, INTO HOUGHTON DRIVE, INTO N1 NORTH. RIGHT MALBORO DRIVE, LEFT INTO MAIN PRETORIA ROAD VIA KELVIN, RIGHT INTO GIBSON DRIVE, INTO BUCCLEUCH SHOPPING CENTRE, BACK INTO MAIN PRETORIA ROAD, RIGHT INTO WOODMEAD DRIVE, RIGHT INTO WOODMEAD SHOPPING CENTRE (OFF-LOAD & PICK-UP PASSENGERS), BACK INTO WOODMEAD DRIVE, TURN RIGHT INTO R564, WOODMEAD NORTH, TURN LEFT INTO MAIN PRETORIA ROAD, TURN LEFT INTO ALLANDALE DRIVE, TURN RIGHT INTO BEKKER STREET, INTO WATERFALL PARK (OFF-LOAD & PICK-UP PASSENGERS), PROCEED INTO VORNA VALLEY SHOPPING CENTRE, BACK INTO LEVER ROAD, PROCEED TO HALFWAY SHOPPING CENTRE, BACK TO LEVER ROAD, INTO MIDWAY SHOPPING CENTRE, PROCEED TO SUPER SPAR SHOPPING CENTRE, PROCEED TO CARLSWALD SURBURB, BACK INTO LEVER ROAD, PROCEED TO MIDWAY SHOPPING CENTRE, PROCEED INTO VODA WORLD, THEN PROCEED TO NOORDWYK SHOPPING CENTRE, BACK INTO LEVER ROAD, INTO LE ROUX AVE, VIA CENETARY CENTRE, INTO GRAND CENTRAL (OFF-LOAD & PICK UP PASSENGERS), BACK INTO RICHARDS AVENUE, VIA GALLAGER ESTATE, TURN INTO MAIN PRETORIA ROAD, INTO HALFWAY HOUSE TAXI RANK, TURN RIGHT INTO MAIN PRETORIA ROAD VIA CROWTHRONE, BACK INTO MAIN PRETORIA ROAD, INTO COOPERATE PARK INDUSTRY, BACK TO PRETORIA ROAD INTO COOPERATES PARK NORTH, TURN RIGHT INTO SAMRAND PARK, TURN LEFT INTO OLIEVENHOUTBOSCH VIA KOSMOSDAL INDUSTRY (PICK UP & OFF-LOAD), INTO SAMRAND INDUSTRIAL AREA, BACK WITH THE SAME ROUTE TO JOHANNESBURG IN REVERSE.
- 7.1.1.1 JOHANNESBURG PARK CENTRAL TAXI RANK/JACK MINCER (Origin), NORWOOD BUS AND TAXI TERMINAL AT ATHOL AND HAMLIN STREET (Destination) - GPCOJATA0321(1001KS1001L300051464)FROM JOHANNESBURG PARK CENTRAL TAXI RANK/ JACK MINCER TAXI RANK, LEFT INTO TWIST STREET, INTO CLAREDON PLACE, LOUIS BOTHA, TURN LEFT INTO OSBORN DRIVE, TURN RIGHT INTO GRANT AVENUE, PROCEED INTO 6TH AVENUE, TURN RIGHT INTO NORWOOD SHOPPING CENTRE, BACK INTO 6TH AVENUE, TURN RIGHT INTO HAMLIN EXTENSION, TURN INTO BUS AND TAXI TERMINAL AT ATHOL ROAD, BACK INTO HAMLIN STREET, TURN RIGHT INTO SCOTTS STREET (OFF-LOAD & PICK UP PASSENGERS), BACK INTO HAMLIN STREET, INTO BUS & TAXI TERMINAL AND RETURN VIA THE SAME ROUTE IN REVERSE.
- 7.1.1.1 JOHANNESBURG PARK CENTRAL TAXI RANK/JACK MINCER (Origin), MODDERFONTEIN BUS AND TAXI TERMINUS (Destination) - GPCOJATA0322(1001KS1001L400051465)FROM JOHANNESBURG PARK CENTRAL TAXI RANK/ JACK MINCER, TURN LEFT INTO TWIST STREET AND TURN RIGHT INTO CLARENDON PLACE JOINING LOUIS BOTHA AVENUE. PROCEEDING TO ORANGE GROVE AND RIGHT INTO DUNNATOR STREET, LEFT INTO HATHORN STREET STRAIGHT INTO GEORGE AVENUE AND RIGHT INTO CLUB STREET, RIGHT INTO 8TH AVENUE, RIGHT INTO 4TH STREET, TURN LEFT INTO VAN RIEBEECK IN EDENVALE AND PROCEED WITH VAN RIEBEECK STREET, TURN RIGHT INTO GREENSTONE SHOPPING CENTRE, BACK INTO EDENVALE ROAD THEN PROCEED LONGMEADOW BUSSINESS PARK (OFF-LOAD AND LOAD PASSENGERS AT EAST CIRCLE), TURN LEFT INTO MODDERFONTEIN ROAD, (R25), CURVE LEFT INTO JOHANNESBURG ROAD, PROCEEDING INTO

CANRENARY STREET, LEFT HIGH STREET, LEFT AGAIN INTO BLOEMFONTEIN AVENUE, UP TO MODDERFONTEIN BUS AND TAXI TERMINUS.

RETURN JOURNEY: BACK INTO BLOEFONTEIN AVENUE, INTO GEORGE STREET, RIGHT INTO MODDERFONTEIN ROAD (R25) CIRCLE, INTO FOUNDERS VIEW BUSINESS INDUSTRY, BACK INTO MODDERFONTEIN ROAD (R25) INTO THE SAME ROUTE DESCRIBED ABOVE TO JOHANNESBURG.

7.1.1.1 JOHANNESBURG PARK CENTRAL TAXI RANK/JACK MINCER (Origin), FOURWAYS SHOPPING CENTRE MAIN TAXI RANK (Destination) - GPCOJATA0338(1001KS1001LE00051466)FROM JOHANNESBURG PARK CENTRAL TAXI RANK/ JACK MINCER, TURN LEFT INTO TWIST STREET, TURN RIGHT INTO CLAREDON PLACE, PROCEED TO LOUIS BOTHA AVENUE, TURN LEFT INTO HOUGHTON DRIVE, PROCEED TO JOE SLOVO DRIVE, INTO N1 NORTH, PROCEED TO BEN SCHOEMAN INTO ROODEPOORT HIGHWAY, TURN LEFT R511 WILLIAM NICOL DRIVE, TURN SLOWNS SHOPPING CENTER, BACK INTO WILLIAM NICOL, LEFT INTO KING FISCHER STREET, INTO DOUGLASDALE SHOPPING CENTRE, BACK INTO WILLIAM NICOL, TURN RIGHT INTO MONTE CASINO BULARVARD, INTO TAXI RANK AT MONTE CASINO (OFF-LOADING & PICK UP PASSENGERS), TURN LEFT INTO WITTENKOPEN ROAD, RIGHT INTO PINELOPE STREET, INTO FOURWAYS CROSSING SHOPPING CENTRE, LEFT INTO WILLIAM NICOL, INTO GRAIGAVON STREET, INTO FOURWAY SHOPPING CENTRE, BULAVARD INTO LONHILLE SHOPPING CENTRE, INTO TAXI LOADING BAY,

RETURN JOURNEY:

TURN RIGHT INTO LONEHILLE BOULEVARD, TURN LEFT INTO MAIN ROAD LEFT INTO ZINNIA ROAD INTO CASTLE KAYALAMI. BACK INTO MAIN ROAD. TURN RIGHT INTO WITKOPPEN ROAD, RIGHT INTO WILLIAM NICOL, AND LEFT INTO GRAIGAVON INTO FOURWAYS TAXI RANK. BACK TO JOHANNESBURG USING THE SAME ROUTE.

- 7.1.1.1 JOHANNESBURG PARK CENTRAL TAXI RANK/JACK MINCER (Origin), SANDTON MAIN TAXI RANK @ 5TH STREET (Destination) - GPCOJATA0328(1001KS1001KU00051467)FROM JOHANNESBURG PARK CENTRAL TAXI RANK/ JACK MINCER. TURN LEFT INTO TWIST, TURN RIGHT INTO CLARENDEN PLACE, PROCEED TO LOUIS BOTHA AVENUE, LEFT INTO HOUGHTON DRIVE INTO JOE SLOVO DRIVE, TURN RIGHT INTO NEWTON ROAD, TURN LEFT WEST STREET, PROCEED STRAIGHT INTO CENTRAL STREET. TURN RIGHT INTO PRETORIA STREET VIA OAKLANDS, LEFT INTO KRUGER STREET, TURN LEFT INTO ATHOL OAKLANDS ROADS VIA BERNAM, TURN LEFT INTO CENTRAL AVENUE, TURN RIGHT INTO RIVONIA ROAD. LEFT INTO SANDTON TAXI RANK, BACK INTO RIVONIA ROAD, TURN LEFT INTO GRAYSTON DRIVE, TURN RIGHT INTO 11TH STREET IN BENMORE. VIA PARKMORE BUS AND TAXI TERMINAL , PROCEED TO PARKMORE GARDERNS, TURN RIGHT INTO OLYMPIA AVENUE, PROCEED INTO COLERAINE DRIVE TURN LEFT INTO BALLYCLARE DRIVE, RIGHT INTO RIVER CLUB SHOPPING CETRE, LFET INTO COLERAINE DRIVE, TURN LEFT INTO SUMMIT DRIVE INTO RIVERSIDE SHOPING CENTRE, BACK INTO BRYNSTON DRIVE, BACK INTO SUMMIT DRIVE VIA MORNING SHOPPING CENTRE, PROCEED TO MORNING SIDE MANOR, BACK INTO RIVONIA ROAD, RIGHT INTO RIVONIA BOULERVARD, LEFT INTO 12TH STREET, PETER VALE BACK INTO RIVONIA ROAD, LEFT INTO WITKOPEN, R564, LEFT INTO CAMBRIDGE BUSINESS PARK. INTO CAMBRIDGE ROAD INTO PETER VALE, TURN RIGHT INTO PAULSHOF PROCEED TO UMHLANGA AVENUE, LEFT INTO WITKOPEN ROAD(R564), LEFT INTO RIVONIA ROAD, PROCEED TO LEEUKOP GOLF COURSE.RETURN TO LEEUKOP ROAD INTO THE SHOPPING CENTER, INTO RIVONIA ROAD, LEFT INTO WITKOPEN, LEFT INTO NANYUKI ROAD INT SUNNINGHILL BUSINNES PARK, BACK INTO NANYUKI ROAD INTO BOLLING AVENUE, INTO GALOR MANOR, RIGHT INTO GALOR MANOR SHOPPING CENTER, BACK INTO BOLLING ROAD, STRAIGHT INTO KRAMER VILLE CBD AREA, PROCEED TO CATHRINE STREET, INTO 5TH STREET TAXI RANK IN SANDTON.
- 7.1.1.1 JOHANNESBURG PARK CENTRAL TAXI RANK/JACK MINCER (Origin), JABULA MAIN TAXI RANK IN EDENVALE (Destination) - GPCOJATA0334(1001KS1001LB10051468)FROM JOHNNESBURG PARK CENTRAL TAXI RANK, TURN LEFT INTO TWIST STREET, TURN RIGHT INTO CLARENDON PLACE, PROCEED TO LOUIS BOTHA, TURN RIGHT INTO 7TH STR, LEFT INTO 9TH, RIGHT INTO 8TH AVENUE, PROCEED TO CLUB STR PROCEED INTO LINKSFIELD ROAD VIA GLENDOWER, INTO 8TH AVENUE, RIGHT INTO 4TH STREET, RIGHT INTO VAN RIEBECK AVENUE (OFF-LOAD AT EDENMALL RANK) BACK INTO VAN RIEBECK STREET (OFF-LOADING AT EASTLEIGH), BACK INTO EDENVALE ROAD, RIGHT INTO GREENSTONE SHOPPING CENTRE, BACK INTO EDENVALE ROAD INTO LONG MEADOW CIRCLE, BACK INTO EDENVALE ROAD, INTO VAN RIEBECK STREET, RIGHT INTO 7TH STREET, PROCEED INTO JABULA TAXI RANK IN EDENVALE.

RETURN: FROM 7TH STREET, TURN RIGHT INTO POTGIETER STREET, USING THE SAME ROUTE AS ABOVE IN REVERSE.

- 7.1.1.1 MIDRAND MAIN TAXI RANK @ HALFWAY HOUSE (Origin), BELLE OMBRE BUS AND TAXI TERMINUS (Destination) -GPCOJATA0307(1001KN1001KK10051469)FROM MIDRAND MAIN TAXI RANK, TURN RIGHT INTO MAIN STREET, TURN RIGHT INTO PRETORIA MAIN ROAD, TURN RIGHT INTO BRAKFONTEIN ROAD, PROCEED TO HIGHVELD CBD AREA, BACK INTO OLD JOHANNESBURG ROAD, TURN RIGHT INTO ROOIHUISKRAAL INTO THE SHOPPING COMPLEX, BACK INTO OLD JOHANNESBURG ROAD, VIA VALHALLA, PROCEED TO VOORTREKKER HOOGTE, INTO POTGIETER STREET, INTO BELLE OMBRE TAXI AND BUS TERMINALS. RETURN JOURNEY INTO SCHUBART STREET INTO THE SAME ROUTE DESCRIBED ABOVE.
- 7.1.1.1 MIDRAND MAIN TAXI RANK @ HALFWAY HOUSE (Origin), RIET-GAT TAXI RANK (MABOPANE) (Destination) -GPCOJATA0333(1001KN1001KJ10051470)FROM MIDRAND TAXI RANK, LOAD, TURN RIGHT INTO SOUTH STREET, tURN RIGHT INTO OLD PRETORIA MAIN ROAD, PROCEED STRAIGHT INTO VALLALA VOORTREKKER HOOGTER, PROCEED STRAIGHT INTO POTGIETER STREET, TURN LEFT BLOED STREET, TURN RIGHT INTO DF MALAN DRIVE WEST, TURN LEFT INTO R80 (MABOPANE HIGHWAY), PROCEED AND TURN LEFT INTO MABOPANE STATION REITGAT TAXI RANK, DROP OFF AND LOAD
- 7.1.1.1 RANDBURG MALL TAXI RANK @ JAN SMUTS & HENDRICK VERWOERD DRIVE (Origin), JOHANNESBURG PARK CENTRAL TAXI RANK/JACK MINCER (Destination) - GPCOJATA0340(1001L81001KS00051471)FROM RANDBURG MALL TAXI RANK AT JAN SMUTS AND HENDRICK VERWOERD AVENUES, TURN RIGHT INTO JAN SMUTS AVENUE, LEFT INTO WELLS AVENUE, PROCEED INTO MAIN AVENUE, RIGHT INTO 4TH AVENUE, PROCEED INTO 7TH AVENUE, LEFT INTO NEW TOWN AVENUE, VIA KILLARNEY, RIGHT INTO JOE SLOVO DRIVE, PROCEED INTO HOUGHTON DRIVE, RIGHT INTO LOUIS BOTHA AVENUE, TURN LEFT INTO CLAIM STREET, TURN RIGHT INTO PLEIN STREET INTO JACK MINCER/PARK CENTRAL TAXI RANK.

RETURN JOURNEY: LEFT INTO TWIST STREET, RIGHT INTO CLAREDON PLACE, THEN FOLLOW THE ROUTE AS ABOVE.

7.1.1.2 SANDTON MAIN TAXI RANK @ 5TH STREET (Origin), BELLE OMBRE BUS AND TAXI TERMINUS (Destination) -GPCOJATA0311(1001KU1001KK10051472)FROM SANDTON MAIN TAXI RANK AT 5TH STREET, INTO KATHRINE STREET TURN RIGHT INTO MARLBORO DRIVE, TURN LEFT INTO N1 NORTH PROCEED INTO POTGIETER STREET, INTO BELLE OMBRE TAXI AND BUS AND TERMINALS.

RETURN JOURNEY : INTO SCHUBART AND INTO N1 NO SOUTH, TURN LEFT INTO ROODEPOORT HIGHWAY, TURN LEFT INTO RIVONIA OFF-RAMP INTO RIVONIA ROAD VIA RIVONIA MORNING SIDE , TURN RIGHT INTO SANDTON TAXI RANK.

7.1.1.2 ALEXANDRA MAIN TAXI RANK @ 15TH AVENUE (Origin), EASTGATE MAIN TAXI RANK @ THE SHOPPING CENTRE (Destination) - GPCOJATA0336(1001KI1001LD10051473)STARTING FROM ALEXANDRA MAIN TAXI RANK AT 15TH AVENUE TAXI RANK, TURN RIGHT INTO ROOSEVELDT, RIGHT INTO WATT STREET, INTO PAN AFRICA TAXI RANK, LEFT INTO 3RD STREET, RIGHT INTO WATT STREET, LEFT INTO MAIN PRETORIA ROAD, PROCEED TO LOUIS BOTHA AVENUE, LEFT INTO ATHOL AVENUE, PROCEED LEFT INTO FREDERICK STREET. PROCEED INTO FRIEDLAND AVENUE, INTO QUEENS STREET, LEFT INTO CUMBERLAND ROAD, PROCEED INTO BRADFORD ROAD, LEFT INTO EASTGATE TAXI RANK. (OFFLOAD AND PICK-UP PASSENGERS). RETURN INTO CUMBERLAND ROAD, LEFT INTO BEDFORDVIEW SHOPPING COMPLEX, BACK INTO CUMBERLAND ROAD, LEFT INTO KITCHENER AVENUE THROUGH TO MARATHON STREET, RIGHT INTO JULES STREET, TURN LEFT INTO 1ST STREET JOIN MAIN REEF ROAD, LEFT INTO LOWER GERMISTON ROAD, BACK TO MAIN REEF ROAD, USING THE SAME ROUTES UP TO EASTGATE TAXI RANK.

RETURN JOURNEY: USING THE SAME ROUTE TO PAN AFRICA TAXI RANK, LEFT INTO 2ND STREET, PROCEED TO SELBOURNE, LEFT INTO 12TH AVENUE, RIGHT INTO SELBOURNE NORTH, RIGHT INTO 15TH AVENUE, LEFT INTO SELBOURNE, RIGHT INTO 18TH AVENUE VIA EASTBANK, VIA FAR EASTBANK, RIGHT INTO FAR EASTBANK DRIVE, LEFT INTO SA AVENUE, PROCEED TO SA CRESCENT INTO TSUTSUMANI VILLAGE, BACK INTO TAXI RANK @ 15TH AVENUE

7.1.1.2 ALEXANDRA MAIN TAXI RANK @ 15TH AVENUE (Origin), RANDBURG MAIN TAXI RANK @ HOMESTEAD AND HENDRICK VERWOERD DRIVE (Destination) - GPCOJATA0330(1001KI1001LA00051474)FROM 15TH AVENUE TAXI RANK, TURN RIGHT INTO ROOSEVELT, TURN RIGHT WATT STREET, INTO PAN AFRICA TAXI RANK, LEFT INTO 3RD STREET, RIGHT INTO WATT, LEFT INTO MAIN PRETORIA ROAD, TURN RIGHT ARKWRIGHT ROAD, PROCEED INTO KATHRINE STREET, PROCEED TO GRAYSTON DRIVE, TURN RIGHT INTO SANDTON DRIVE, TURN RIGHT INTO WILLIAM NICO, TURN LEFT REPUBLIC ROAD, TURN RIGHT JAN SMUTS AVENUE, LEFT INTO RANDBURG MALL TAXI RANK(OFF-LOAD & PICK- UP), LEFT INTO JAN SMUTS AVENUE, RIGHT INTO HENDRICK VERWOERD DRIVE, LEFT INTO HOMESTEAD TAXI RANK

RETURN: TURN LEFT INTO HENDRIK VERWORED DRIVE, RIGHT INTO PETER PLACE, LEFT INTO THE SHOPPING CENTER, RETURN TO HENDRIK VERWOERD DRIVE, LEFT INTO JAN SMUTS, RIGHT INTO RANBURG

MALL TAXI RANK, PICK-UP, TRAVEL BACK WITH THE SAME ROUTE AS ABOVE.

7.1.1.2 ALEXANDRA MAIN TAXI RANK @ 15TH AVENUE (Origin), MIDRAND MAIN TAXI RANK @ HALFWAY HOUSE (Destination) - GPCOJATA0337(1001KI1001KN00051475)FROM ALEXANDRA MAIN TAXI RANK @ 15TH AVENUE, RIGHT INTO ROOSEVELDT STREET, RIGHT INTO WATT STREET, INTO PAN AFRICA TAXI RANK, LEFT INTO 3RD STREET, RIGHT INTO WATT STREET, RIGHT INTO PRETORIA MAIN ROAD, VIA KELVIN, LEFT INTO ALLANDALE ROAD, RIGHT INTO PRETORIA MAIN ROAD, RIGHT INTO MAIN STREET AT MIDRAND MAIN TAXI RANK (OFF-LOAD), BACK TO MAIN STREET, RIGHT INTO OLD PRETORIA ROAD, RIGHT INTO GRAND CENTRAL (OFF-LOAD), BACK TO MAIN STREET, RIGHT INTO OLD PRETORIA ROAD, RIGHT INTO GRAND CENTRAL (OFF-LOAD PASSENGERS), BACK TO PRETORIA MAIN ROAD, LEFT INTO COOPERATE PARK, BACK TO MAIN PRETORIA ROAD, INTO COOPERATE PARK NORTH, RETURN TO MAIN PRETORIA ROAD, RIGHT INTO OLIFANTS ROAD, LEFT INTO LEVER ROAD IN NOORDWYK, LEFT INTO VODA WORLD, LEFT INTO LE ROUX AVENUE, PROCEED TO CRESWALD STREET, PROCEED TO MIDWAY SHOPPING CENTRE, PROCEED VORNA VALLEY, BACK TO LEVER ROAD, INTO LE ROUX TO HALFWAY HOUSE MAIN TAXI RANK IN MIDRAND.

RETURN JOURNEY: AS DESCRIBED ABOVE IN REVERSE.

7.1.1.2 ALEXANDRA MAIN TAXI RANK @ 15TH AVENUE (Origin), JOHANNESBURG PARK CENTRAL TAXI RANK/JACK MINCER (Destination) - GPCOJATA0326(1001KI1001KS00051476)FROM ALEXANDRA MAIN TAXI RANK @ 15TH AVENUE, RIGHT INTO ROOSEVELDT, RIGHT INTO WATT STREET INTO PAN AFRICA TAXI RANK, LEFT INTO 3RD STREET, RIGHT INTO WATT STREET, LEFT INTO MAIN PRETORIA ROAD PROCEED INTO LOUIS BOTHA AVENUE VIA BALFOUR SHOPPING CENTRE VIA ORANGE GROVE VIA YEOVILLE PROCEED TO CLAREDON PLACE PROCEED TO KLEIN STREET, LEFT INTO BREE STREET, LEFT INTO TWIST STREET INTO JACK MINCER/PARK CENTRAL TAXI RANK.

RETURN JOURNEY: TURN LEFT INTO TWIST INTO CLAREDON PLACE THEN USE THE SAME ROUTE AS ABOVE.

ALTERNATIVE RETURN JOURNEY:

FROM JACK MINCER, LEFT INTO TWIST, TURN RIGHT INTO CLAREDON PLACE, PROCEED TO LOUIS BOTHA, TURN LEFT INTO HOUGHTON DRIVE, PROCEED TO JOE SLOVO DRIVE, RIGHT INTO N1 SOUTH INTO N1 NORTH, OFF-RAMP INTO GREYSTON DRIVE, TURN RIGHT INTO GREYSTON DRIVE, PROCEED TO RAUTENBACH STREET, LEFT INTO FOX STREET, RIGHT INTO THORA CRESENT, LEFT MAIN PRETORIA ROAD, RIGHT INTO 4TH STREET IN MALBORO, RIGHT INTO 1ST AVENUE, LEFT INTO VASCO DA GAMA, RIGHT INTO 16TH AVENUE, RIGHT INTO SELBOURNE STREET INTO 15 TH AVENUE MAIN TAXI RANK.

7.1.1.2 ALEXANDRA MAIN TAXI RANK @ 15TH AVENUE (Origin), DENVER BUS AND TAXI TERMINUS @ MAIN REEF ROAD (Destination) - GPCOJATA0335(1001KI1001LC10051477)FROM ALEXANDRA MAIN TAXI RANK @ 15TH AVENUE, TURN RIGHT INTO ROOSEVELDT STREET, RIGHT INTO WATT STREET, INTO PAN AFRICA TAXI RANK, LEFT INTO 3RD STREET, RIGHT INTO WATT STREET, INTO MAIN PRETORIA ROAD, PROCEED TO LOUIS BOTHA, TURN , LEFT INTO ACORN AVENUE, LEFT INTO ST PETER ROAD, PROCEED TO BEZUIDENHOUT STREET, PROCEED ECKSTEIN STREET, PROCEED INNES STREET, PROCEED INTO OBSERVATORY AVENUE, JOINING THE CURVE, 5TH STREET, INTO KITCHENER AVENUE, PROCEED TO MARATHON STREET, RIGHT INTO JULES STREET, THEN LEFT INTO 1ST STREET, PROCEED INTO MAIN REEF IN DENVER PROCEED THROUGH TO LOWER GERMISTON(OFF-LOAD AND PICK-UP)

RETURN: USE SAME ROAD UNTIL PAN AFRICA TAXI RANK, LEFT INTO 2ND STREET, PROCEED INTO SELBOURNE, LEFT TO 12TH AVENUE, RIGHT INTO SELBOURNE NORTH, RIGHT INTO 15TH AVENUE, LEFT INTO SELBOURNE, RIGHT TO 18TH AVENUE, LEFT TO ROOSEVELDT VIA EASTBANK, VIA FAR EASTBANK, RIGHT INOT FAR EASTBANK DRIVE,LEFT INTO SOUTH AFRICA CRESCENT IN TSUTSUMANI VILLAGE. BACK TO TAXI RANK IN 15TH AVENUE.

7.1.1.2 ALEXANDRA MAIN TAXI RANK @ 15TH AVENUE (Origin), NATALSPRUIT HOSPITAL TAXI RANK IN KATLEHONG (Destination) - GPCOJATA0323(1001KI1001L510051478)FROM ALEXANDRA MAIN TAXI RANK @ 15TH AVENUE, TURN RIGHT INTO ROOSEVELT, TURN RIGHT INTO WATT STREET, TURN LEFT INTO 2ND STREET, TURN INTO PAN AFRICA TAXI RANK, TURN LEFT INTO LONDON ROAD, TURN RIGHT INTO CANNING ROAD, INTO MAIN ROAD THEN PROCEED TO WORDSWORTH ROAD, TURN LEFT INTO MODDERFONTEIN ROAD, LEFT INTO N3, LEFT INTO R103, INTO REEF ROAD, INTO MASAKHANE STREET, INTO KGOTSO STREET, RIGHT INTO NATALSPRUIT TAXI RANK IN KATLEHONG.

RETURN JOURNEY: FROM KATLEHONG WITH THE SAME ROUTE UP TO PAN AFRICA TAXI RANK, LEFT INTO SECOND STREET, RIGHT INTO SELBOURNE STREET, LEFT INTO 12TH AVENUE, RIGHT INTO SELBOURNE NORTH, RIGHT INTO 15TH AVENUE, LEFT INTO SELBOURNE, RIGHT INTO 18TH AVENUE, LEFT INTO ROOSEVELDT VIA FAR EASTBANK, RIGHT INTO FAR EASTBANK DRIVE, LEFT INTO AFRICA STREET, INTO

SOUTH AFIRICA CRESCENT INTO TSUTSUMANI VILLAGE AND RETURN TO 15TH AVENUE TAXI RANK.

- 7.1.1.2 ALEXANDRA MAIN TAXI RANK @ 15TH AVENUE (Origin), KEMPTON PARK STATION TAXI RANK (Destination) -GPCOJATA0309(1001KI1001K610051479)FROM ALEXANDRA MAIN TAXI RANK AT 15TH AVENUE, TURN RIGHT INTO ROOSEVELT ROAD, RIGHT INTO WATT STREET, INTO PAN AFRICA TAXI RANK, RIGHT INTO 2ND STREET, TURN LEFT INTO LONDON ROAD, RIGHT INTO CANNING ROAD, PROCEED INTO MAIN ROAD, PROCEED INTO WORDSWORTH ROAD, TURN LEFT INTO MODDERFONTEIN ROAD, CURVE RIGHT INTO JOHANNESBURG ROAD, PROCEED INTO CENTENARY ROAD, LEFT INTO HIGH STREET, LEFT INTO BLOEMFONTEIN AVENUE, INTO BUS AND TAXI TERMINALS IN MODDERFONTEIN, RETURN BACK INTO BLOEMFONTIEN AVENUE, VIA HIGH STREET, VIA FOUNDERS VIEW (DROP OFF & PICK UP) LEFT INTO (R25) KEMPTON PARK PROCEED TO (M39) KEMPTON PARK, TURN LEFT INTO C.R. SWART STREET, TURN RIGHT INTO PRETORIA ROAD, TURN RIGHT INTO KEMPTON PARK TAXI RANK AND BACK, RETURN THE SAME ROUTE IN REVERSE.
- 7.1.1.2 ALEXANDRA MAIN TAXI RANK @ 15TH AVENUE (Origin), CRADOCK MAIN TAXI RANK IN ROSEBANK (Destination) - GPCOJATA0320(1001KI1001L200051480)FROM ALEXANDRA MAIN TAXI RANK AT 15TH AVENUE, TURN RIGHT INTO ROOSEVELDT, RIGHT INTO WATT STREET, INTO PAN AFRICA TAXI RANK, LEFT INTO 3RD STREET, RIGHT INTO WATT STREET, LEFT INTO MAIN PRETORIA STREET, PROCEED IN LOUIS BOTHA AVENUE, RIGHT INTO CORLETTE DRIVE, LEFT INTO OXFORD ROAD, RIGHT INTO JELLICO STREET, LEFT INTO JAN SMUTS AVENUE, LEFT INTO BOLTON DRIVE, LEFT INTO OXFORD ROAD, TURN LEFT INTO BIERMAN ROAD, RIGHT INTO CRADOCK TAXI RANK IN ROSEBANK AND RETURN SAME ROUTE IN REVERSE.
- 7.1.1.2 ALEXANDRA MAIN TAXI RANK @ 15TH AVENUE (Origin), GATEWAY/CENTURION MAIN TAXI RANK (Destination) -GPCOJATA0304(1001KI1001KM10051481)FROM ALEXANDRA MAIN TAXI RANK AT 15TH AVENUE, TURN RIGHT INTO ROOSEVELDT, TURN LEFT INTO WATT STREET, VIA PAN AFRICA TAXI RANK, TURN RIGHT INTO MAIN PRETORIA ROAD VIA HALFWAY HOUSE TAXI RANK TURN INTO MAIN PRETORIA ROAD, TURN RIGHT INTO BRAKFONTEIN ROAD OFF-LOAD PROCEED INTO HIGHVELD CBD AREA, BACK INTO OLD JOHANESSBURG ROAD, TURN RIGHT INTO ROOIHUISKRAAL AVENUE, TURN INTO SHOPPING COMPLEX IN CENTURION, BACK TO OLD JOHANNESBURG ROAD TURN RIGHT INTO SAREL BAARD STREET (M25), (OFF LOAD AND PICK UP AT VICKI DRIVE CICULAR), BACK TO SAREL BAARD STREET (M25), BACK TO OLD JOHANESSBURG ROAD (101), RIGHT INTO LENCHEN-AVENUE, PROCEED INTO LENCHEN-AVENUE NORTH, INTO SUID STREET, LEFT INTO THE EXISTING TAXI RANK IN CENTURION AND RETURN VIA THE SAME ROUTE IN REVERSE.
- 7.1.1.3 ALEXANDRA MAIN TAXI RANK @ 15TH AVENUE (Origin), CRAIGHALL PARK TEMPORARY ALLOCATED TAXI RANK (Destination) - GPCOJATA0316(1001KI1001KZ00051482)FROM ALEXANDRA MAIN TAXI RANK AT 15TH AVENUE, TURN RIGHT ROOSEVELT, RIGHT INTO WATT STREET,INTO PAN AFRICA TAXI RANK, LEFT INT 3RD STREET TURN RIGHT INTO WATT STREET, LEFT INTO PRETORIA MAIN ROAD, PROCEED TO LOUIS BOTHA AVENUE, TURN RIGHT INTO CORLETT DRIVE, TURN LEFT INTO OXFORD, TURN RIGHT INTO JELLICOE, TURN RIGHT INTO JAN SMUTS AVENUE, TURN LEFT INTO CORNRAD DRIVE, TURN LEFT INTO BARKSTON, TURN BACK AT THE PINEGORIE POST OFFICE INTO CORNARD DRIVE, TURN LEFT INTO JAN SMUTS AVENUE, TURN LEFT INTO RANDBURG TAXI MALL.

RETURN JOURNEY: RIGHT INTO JAN SMUTS, LEFT INTO BOMBAS STREET, LEFT INTO OXFORD ROAD, RIGHT INTO CORLETT DRIVE, LEFT INTO LOUIS BOTHA AVENUE, INTO MAIN PRETORIA ROAD, LEFT INTO WATT STREET VIA PAN AFRICA TAXI RANK, LEFT INTO 2ND STREET INTO SELBOURNE, LEFT INTO 12TH AVENUE, RIGHT INTO SELBOURNE NORTH, RIGHT INTO 15TH AVENUE, LEFT INTO SELBOURNE RIGHT INTO 18TH AVENUE, LEFT INTO ROOSEVELDT, VIA EASTBANK, VIA FAR EASTBANK, RIGHT INTO EASTBANK DRIVE, LEFT INTO SOUTH AFRICA, INTO TSUTSUMANI VILLAGE, TRAVEL BACK USING SAME ROUTE TO 15TH AVENUE TAXI RANK

- 7.1.1.3 ALEXANDRA MAIN TAXI RANK @ 15TH AVENUE (Origin), ALEXANDRA LOCAL OPERATIONS (Destination) -GPCOJATA0327(1001KI1001L900051483)FROM ALEXANDRA MAIN TAXI RANK AT 15TH AVENUE ALEXANDRA VIA THE FOLLOWING ROUTES TO PAN AFRICA: SELBOURNE STREET, INTO JOE NHLANHLA STREET, VASCO DA GAM, MALBORO, ROOSEVELT, EASTBANK, TSUTSUMANI VILLAGE AND LONDON ROAD, AND BACK INTO THE RANK AT 15TH AVENUE RANK, IN REVERSE.
- 7.1.1.3 ALEXANDRA MAIN TAXI RANK @ 15TH AVENUE (Origin), JOHANNESBURG TEMPORARY ALLOCATED TAXI RANK @ CNR ALBERT & DELVERS STREET (Destination) - GPCOJATA0324(1001KI1001L600051484)FROM ALEXANDRA MAIN TAXI RANK AT 15TH AVENUE, RIGHT INTO ROOSEVELDT STREET, RIGHT INTO WATT STREET INTO PAN AFRICA TAXI RANK, LEFT INTO 3RD STREET, RIGHT INTO WATT STREET, LEFT INTO MAIN PRETORIA ROAD, PROCEED TO LOUIS BOTHA AVENUE, PROCEED TO CLARENDON PLACE, PROCEED TO KLEIN STREET, PROCEED INTO VON WILLIEGH STREET, LEFT INTO JOHANNESBURG TEMPOARY ALLOCATED TAXI RANK @ CORNER OF ALBERT AND DELVERS STREET).

RETURN JOURNEY, WITH THE SAME ROUTE UP TO PAN AFRICA TAXI RANK, LEFT INTO 2ND STREET, PROCEED TO SELBOURNE STREET, LEFT INTO 12TH AVENUE, RIGHT INTO SELBOURNE NORTH, RIGHT INTO 15TH AVENUE, LEFT INTO SELBOURNE, RIGHT INTO 18TH AVENUE, LEFT INTO ROOSEVELDT VIA EASTBANK, FAR EASTBANK, RIGHT INTO FAR EASTBANK DRIVE, LEFT INTO SOUTH AFRICA CRESCENT IN TSUTSUMANI VILLAGE, BACK USING SAME ROUTE TO 15TH AVENUE TAXI RANK.

- 7.1.1.3 ALEXANDRA MAIN TAXI RANK @ 15TH AVENUE (Origin), RIET-GAT TAXI RANK (MABOPANE) (Destination) -GPCOJATA0301(1001KI1001KJ10051486)FROM ALEXANDRA MAIN TAXI RANK AT 15TH AVENUE, RIGHT INTO ROOSEVELT, INTO WATT STREET, VIA PAN AFRICA TAXI RANK, BACK TO INTO MAIN PRETORIA ROAD VIA HALFWAY HOUSE INTO OLD JOHANNESBURG ROAD VIA VALHALLA AND VOORTREKKER HOOGTE INTO POTGIETER STREET. TURN LEFT INTO BLOED STREET, TURN RIGHT INTO D.F MALAN DRIVE WEST, LEFT INTO R80, LEFT CURVE AND PROCEED STRAIGHT INTO R80, TURN RIGHT INTO MABOPANE STATION INTO RIET-GAT TAXI RANK, RETURN VIA THE SAME ROUTE IN REVERSE.
- 7.1.1.3 ALEXANDRA MAIN TAXI RANK @ 15TH AVENUE (Origin), BELLE OMBRE BUS AND TAXI TERMINUS (Destination) -GPCOJATA0302(1001KI1001KK10051487)FROM ALEXANDRA MAIN TAXI RANK AT 15TH AVENUE, TURN RIGHT INTO ROOSEVELDT STREET, INTO WATT STREET, VIA PAN AFRICA TAXI RANK, BACK INTO WATT STREET, TURN LEFT INTO MAIN PRETORIA ROAD VIA HALFWAY HOUSE, INTO OLD JOHANESSBURG ROAD VIA VALHALLA, VIA VOORTREKKER HOOGTE INTO POTGIETER STREET, TURN RIGHT INTO SCHUBART STREET, INTO BELLE OMBRE BUS AND TAXI TERMINUS, RETURN VIA SCHUBART STREET, TURN RIGHT INTO STRUBEN STREET, TURN RIGHT INTO POTGIETER STREET AND RETURN VIA THE SAME ROUTE IN REVERSE.
- 7.1.1.3 ALEXANDRA MAIN TAXI RANK @ 15TH AVENUE (Origin), DOORNFONEIN BUS AND TAXI TERMINALS (RANK) (Destination) - GPCOJATA0314(1001KI1001KX00051488)FROM ALEXANDRA MAIN TAXI RANK AT 15TH AVENUE, TURN RIGHT INTO ROOSEVELDT, RIGHT INTO WATT STREET, PROCEED TO PAN AFRICA TAXI RANK TURN LEFT INTO 3RD STREET, TURN RIGHT INTO WATT STREET, TURN LEFT INTO MAIN PRETORIA ROAD PROCEED INTO LOUIS BOTHA AVENUE, TURN LEFT INTO JOE SLOVO DRIVE, LEFT INTO ST ANDREWS STREET, TURN RIGHT INTO BUS AND TAXI TERMINALS IN DOORFONTEIN.

RETURN JOURNEY: TURN RIGHT INTO CHARLES STREET, BACK INTO JOE SLOVO, RETURN JOUNEY AS DESCRIBED ABOVE IN REVERSE.

7.1.1.3 ALEXANDRA MAIN TAXI RANK @ 15TH AVENUE (Origin), SANDRINGHAM MAIN TAXI RANK (Destination) -GPCOJATA0312(1001KI1001KV00051489)FROM ALEXANDRA MAIN TAXI RANK AT 15TH AVENUE, TURN RIGHT INTO ROOSEVELDT, RIGHT INTO WATT STREET, TURN RIGHT INTO PAN AFRICA TAXI RANK, TURN RIGHT INTO 2ND STREET,TURN LEFT INTO JOHANNESBURG ROAD, PROCEED TO PRETORIA ROAD, LEFT INTO MODDERFONTEIN ROAD, PROCEED INTO GEORGE AVENUE, LEFT INTO ANNE STREET, INTO THE SANDRINGHAM MAIN TAXI RANK.

RETURN JOURNEY: SAME AS ROUTE VERIFIED BY KHUTHELE! (* TO BE COPIED AND PASTE)

- 7.1.1.3 ALEXANDRA MAIN TAXI RANK @ 15TH AVENUE (Origin), EDEN MALL MAIN TAXI RANK (EDENVALE) (Destination) - GPCOJATA0308(1001KI1001KQ00051490)FROM ALEXANDRA MAIN TAXI RANK AT 15TH AVENUE, TURN RIGHT INTO ROOSEVELDT, RIGHT INTO WATT STREET, VIA PAN AFRICA TAXI RANK. TURN RIGHT INTO 2NDSTREET, TURN LEFT INTO LONDON ROAD, RIGHT INTO CANNING AVENUE, PROCEED INTO MAIN ROAD, PROCEED INTO WORDSWORTH ROAD, LEFT INTO MODDERFONTEIN ROAD, RIGHT INTO M37 EDENVALE ROAD, LEFT INTO TERRACE ROAD, VIA SHAKA TAXI RANK, BACK INTO TERRACE ROAD, RIGHT INTO COLUMBUS STREET, PROCEED INTO FOUNTAIN ROAD, TURN LEFT INTO EDENVALE ROAD, OFF LOAD AND PICK UP AT EASTELEIGH TAXI RANK. PROCEED INTO EDENVALE ROAD, TURN LEFT INTO VOORTREKKER AVENUE, TURN LEFT INTO EDEN MALL TAXI RANK, TURN LEFT INTO THIRD STREET, RIGHT INTO VAN RIEBEECK AVENUE, IN RETURN USING THE SAME ROUTES INDICATED ABOVE.
- 7.1.1.3 ALEXANDRA MAIN TAXI RANK @ 15TH AVENUE (Origin), KILLARNEY TEMPORARY ALLOCATED TAXI RANK @KILLARNEY AVENUE AND 3RD STREET (Destination) - GPCOJATA0315(1001KI1001KY00051492)FROM ALEXANDRA MAIN TAXI RANK AT 15TH AVENUE, TURN RIGHT INTO ROOSEVELDT, RIGHT INTO WATT STREET, INTO PAN AFRICA TAXI RANK, LEFT INTO 3RD STREET, RIGHT INTO WATT STREET, LEFT INTO MAIN PRETORIA ROAD, PROCEED TO LOUIS BOTHA AVENUE, RIGHT INTO CORLETT DRIVE, LEFT INTO SCOTT STREET, PROCEED TO ATHOL OAKLANDS STREET, RIGHT INTO KRUGER STREEET, RIGHT INTO 17TH STREET, LEFT INTO CENTRE STREET, RIGHT INTO RIVIERA ROAD, LEFT INTO KILLARNEY AVENUE, INTO 3RD STREET AVENUE TAXI RANK.

RETURN JOURNEY: INTO 3TH STREET, INTO KILLARNEY AVENUE INTO 5TH STREET, BECOMES THE SAME AS

ABOVE UP TO PAN AFRICA TAXI RANK. OFF-LOAD PASSENGERS THEN TURN LEFT IN 2ND STREET, RIGHT INTO SELBOURNE, LEFT INTO 12TH AVENUE, RIGHT INTO SELBOURNE NORTH, RIGHT INTO 15TH AVENUE, LEFT INTO SELBOURNE, RIGHT INTO 18TH AVENUE, LEFT INTO ROOSEVELDT, RIGHT INTO FAR EASTBANK DRIVE, LEFT INTO SA AVENUE, RIGHT INTO SA CRESCENT INTO TSUTSUNAMI VILLAGE AND RETURN TO 15TH AVENUE TAXI RANK.

7.1.1.3 JOHANNESBURG JACK MINCER TAXI RANK (Origin), QUEENS (Parktown Estate) (Destination) -GPCOJATA0341(1001YI135KIH00058476)FROM JOHANNESBURG PARK CENTRAL / JACK MINCER TAXI RANK, LOAD, TURN RIGHT INTO TWIST STREET, TURN LEFT INTO CLARENDON PLACE, TURN LEFT INTO BOUNDARY ROAD, TURN LEFT INTO RIDGE ROAD, TURN RIGHT INTO YORK STREET, PROCEED INTO JUBILEE STREET, TURN RIGHT INTO QUEENS STREET, PROCEED TO JOHANNESBURG HOSPITAL TAXI RANK, DROP OFF AND LOAD.

RETURN ROUTE

FROM JOHANNEBSURG HOSPITAL TAXI RANK, LOAD, TURN LEFT INTO JUBILEE STREET, PROCEED AND TURN LEFT INTO RIDGE ROAD, TURN RIGHT INTO BOUNDARY ROAD, TURN RIGHT INTO WILLIES ROAD, TURN LEFT INTO CLAIM STREET, TURN RIGHT INTO PLEIN STREET, PROCEED INTO JOHANNESBURG PARK CENTRAL TAXI RANK, DROP OFF AND LOAD.

7.1.1.4 JOHANNESBURG JACK MINCER TAXI RANK (Origin), Cresta Mall (Beyers Naude Street) (Destination) -GPCOJ(ATA)0348(1001YI1000EL00123462)FROM 15TH AVENUE TAXI RANK, LOAD, PROCEED INTO ROOSEVELT STREET, PROCEED INTO WATT STREET, PROCEED INTO PAN AFRICA TAXI RANK, PROCEED INTO OLD MAIN PRETORIA ROAD, PROCEED INTO LOUIS BOTHA AVENUE, TURN RIGHT INTO CORLETT DRIVE, TURN LEFT INTO OXFORD ROAD, TURN RIGHT INTO JILICOE DRIVE, TURN LEFT INTO JAN SMUTS AVENUE, TURN RIGHT INTO 7TH AVENUE, PROCEED PASS PARKHURST INTO TANA ROAD, TURN RIGHT INTO LINDEN ROAD, PROCEED INTO 3RD AVENUE, PROCEED AND PASS LINDEN, PROCEED INTO REPUBLIC ROAD, TURN LEFT INTO CRESTA SHOPPING CENTER PARKING AND RETURN

1) AOGPGP0110498 2) VL VILAKAZI 7005055770087	 11 ANDRIES STR, TROYVILLE, JOHANNESBURG,	
8	2001 ALEXANDRA TAXI ASSOCIATION	
4) not available New OL6)	5) 1 x 13 (Seating) Gazette Number: GPGWR273(JHB)NEW APPL (30 Mar 2017)	

7.1.) Proposed List of Routes

- 7.1.1.) Minibus taxi-type service
- 7.1.1.1. JOHANNESBURG PARK CENTRAL TAXI RANK/JACK MINCER (Origin), RANDBURG MAIN TAXI RANK @ HOMESTEAD ROAD (Destination) - GPCOJATA0325(1001KS1001L700051457)FROM JOHANNESBURG PARK CENTRAL TAXI RANK, LEFT INTO TWIST STREET PROCEED INTO EMPIRE ROAD, RIGHT INTO JAN SMUTS AVENUE, LEFT INTO RANDBURG TAXI RANK (OFF-LOAD), BACK INTO JAN SMUTS, RIGHT INTO HENDRICK VERWOERD DRIVE, LEFT INTO HOMESTEAD TAXI RANK (OFF-LOAD), BACK INTO HENDRICK VERWOERD INTO MAIN ROAD, TURN LEFT INTO WILLIAM NICOL, INTO SLOWNS SHOPPING CENTRE, BACK INTO WILLIAM NICOL, RIGHT INTO PETER PLACE, INTO HOMESTEAD TAXI RANK. RETURN WITH THE SAME ROUTE AS ABOVE
- 7.1.1.2. JOHANNESBURG PARK CENTRAL TAXI RANK/JACK MINCER (Origin), LIMBRO PARK BUSINESS CENTRE TEMPORARY ALLOCATED TAXI RANK (Destination) - GPCOJATA0332(1001KS1001KW00051456)FROM JCK MINCER PARK CENTRAL TAXI RANK, TURN LEFT INTO TWIST, TURN RIGHT INTO CLARANDON PLACE, PROCEED INTO LOUI BOTHA AVE, TURN RIGHT INTO HATHON STREET, TURNLEFT INTO JOSEPH STREET, TURN RIGHT INTO ATHOL, TURN LEFT INTO JHB ROAD, TURN LEFT MODDERFONTEIN ROAD, TURN LEFT WORDSWORTH STREET, TURN RIGHT INTO SHAKESPEAR STREET,
- 7.1.1.3. MIDRAND MAIN TAXI RANK @ HALFWAY HOUSE (Origin), CENTURION TAXI RANK (Destination) -GPCOJATA0305(1001KN1001KT10051455)FROM HALFWAY TAXI RANK, RIGHT INTO OLD PRETORIA MAIN ROAD , RIGHT INTO BRAKFONTEIN ROAD, BACK INTO OLD JOHANNESBURG ROAD (R101), RIGHT INTO ROOIHUISKRAAL AVENUE INTO SHOPPING CENTRE , BACK INTO OLD JOHANNESBURG ROAD, RIGHT INTO SAREL BAARD STREET (M25), DROP OFF AND PICK UP AT VICKI DRIVE (CICULAR), BACK INTO SAREL STREET (M25), RIGHT INTO OLD JOHANNESBURG ROAD (R101), RIGHT INTO LENCHEN-AVENUE, PROCCED INTO LENCHEN-AVENUE NORTH, PROCEED INTO SUID STREET, LEFT INTO THE BUS AND TAXI TERMINAL IN CENTURION AND RETURN VIA THE SAME ROUTE IN REVERSE.
- 7.1.1.4. ALEXANDRA MAIN TAXI RANK @ 15TH AVENUE (Origin), REEDS SHOPPING CENTRE IN ROOIHUISKRAAL (Destination) - GPCOJATA0303(1001KI1001KL10051454)FROM ALEXANDRA MAIN TAXI RANK AT 15TH AVENUE, TURN RIGHT INTO ROOSEVELT, TURN LEFT INTO WATT STREET VIA PAN AFRICA TAXI RANK, BACK INTO

WATT STREET, TURN RIGHT INTO MAIN PRETORIA ROAD, TURN LEFT INTO MALBORO AVENUE, TURN RIGHT INTO N1 NORTH, TURN LEFT INTO ROOI HUISKRAAL OFF RAMP (121) OLD JOHANNESBURG ROAD (R101), TURN LEFT INTO UITSIG AVENUE, TURN LEFT INTO ROOI HUISKRAAL AVENUE, THE REEDS MALL TAXI RANK AND RETURN VIA THE SAME ROUTE IN REVERSE.

7.1.1.5. ALEXANDRA MAIN TAXI RANK @ 15TH AVENUE (Origin), SANDTON MAIN TAXI RANK @ 5TH STREET (Destination) - GPCOJATA0331(1001KI1001KU00051436)FROM ALEXANDRA MAIN TAXI RANK @ 15TH AVENUE, TURN RIGHT INTO ROOSEVELDT, RIGHT INTO WATT STREET, INTO PAN AFRICA TAXI RANK, LEFT INTO 3RD STREET, TURN RIGHT INTO WATT STREET, LEFT INTO MAIN PRETORIA ROAD, TURN RIGHT ARKWRITE ROAD, PROCEED TO GRAYSTON DRIVE, TURN LEFT INTO KATHERINE STREET, TURN RIGHT INTO 5TH STREET TAXI RANK, LEFT INTO RIVONIA ROAD, TURN LEFT INTO WEST STREET, LEFT INTO GRAYSTON DRIVE, TURN RIGHT INTO 11TH AVENUE IN BENMORE, PROCEED INTO PARKMORE BUS TAXI TERMINALS, PROCEED TO PARKMORE GARDEN, TURN RIGHT INTO OLYMPIA AVENUE, PROCEED INTO CALORAIN DRIVE, TURN LEFT INTO BALLYCLARE DRIVE, RIGHT INTO RIVER CLUB SHOPPING CEBTRE, BACK INTO COLORANE DRIVE, LEFT INTO SUMMIT DRIVE, INTO BRYANSTON, TURN RIGHT INTO RIVERSIDE SHOPPING CENTRE, BACK INTO BRYNSTON DRIVE, INTO BRYNSTON SHOPPING CENTRE, BACK INTO BRYSTON DRIVE, INTO SUMMIT DIVE. INTO MORNING SIDE SHOPPING CENTRE, LEFT INTO RIVONIA ROAD VI AMORNING SIDE MANOR, INO RIVONIA BOULEVARD, BACK TO RIVONIA ROAD, LEFT INTO 12TH AVENUE, INTO PETERVALE SHOPPING CETRE, BACK INTO RIVONIA ROAD, LEFT INTO WITKOPEN ROAD, TURN RIGHT INTO PAULSHOF, BACK INTO WITKOPEN ROAD, TURN LEFT IN WILLIAM NICOL INOT MONTECASINO BOULEVARD, BACK IN WILLIAM NICOL DRIVE, VIA SLOWNS SHOPPING CENTER, BACK INTO WILLIAM NICOL, LEFT INTO KING FISHER STREET, PROCEED INTO DOUGLAS SHOPPING CENTRE. BACK INTO WILLIAM NICOL, LEFT INTO FOURWAY SHOPPING CENTRE, BACK INTO WILLIAM NICOL VIA FOURWAYS GARDEN VIA LONEHILL SHOPPING CENTRE, BACK INTO MAIN ROAD, LEFT INTO WITKOPEN, LEFT INTO SUNNINGHILL BUSINESS PARK, TURN BACK WITH NANYUKA STREET INTO BOWLING STREET INTO GALOR MANOR, INTO GALOR MANOR SHOPPING CENTRE, LEFT INTO KELVIN DRIVE, INTO WOODMEAD SHOPPING CENTRE, LEFT INTO MAIN PRETORIA ROAD, INTO GIBSON DRIVE, INTO BARKLEY SHOPPING CENTRE, INTO KELVIN SHOPPING CENTRE, BACK INTO MAIN PRETORIA, INTO WOODLANDS DRIVE, LEFT INTO BOWLING STREET, INTO KRAMERVILLE CBD AREA, INTO CATHRINE STREET, **RIGHT INTO 5TH STREET TAXI RANK**

RETURN WITH THE SAME ROUTE AS ABOVE IN REVERSE

- 7.1.1.6. JOHANNESBURG JACK MINCER TAXI RANK (Origin), Cresta Mall (Beyers Naude Street) (Destination) -GPCOJ(ATA)0348(1001YI1000EL00123462)FROM 15TH AVENUE TAXI RANK, LOAD, PROCEED INTO ROOSEVELT STREET, PROCEED INTO WATT STREET, PROCEED INTO PAN AFRICA TAXI RANK, PROCEED INTO OLD MAIN PRETORIA ROAD, PROCEED INTO LOUIS BOTHA AVENUE, TURN RIGHT INTO CORLETT DRIVE, TURN LEFT INTO OXFORD ROAD, TURN RIGHT INTO JILICOE DRIVE, TURN LEFT INTO JAN SMUTS AVENUE, TURN RIGHT INTO 7TH AVENUE, PROCEED PASS PARKHURST INTO TANA ROAD, TURN RIGHT INTO LINDEN ROAD, PROCEED INTO 3RD AVENUE, PROCEED AND PASS LINDEN, PROCEED INTO REPUBLIC ROAD, TURN LEFT INTO CRESTA SHOPPING CENTER PARKING AND RETURN
- 7.1.1.7. JOHANNESBURG PARK CENTRAL TAXI RANK/JACK MINCER (Origin), FOURWAYS SHOPPING CENTRE MAIN TAXI RANK (Destination) - GPCOJATA0338(1001KS1001LE00051466)FROM JOHANNESBURG PARK CENTRAL TAXI RANK/ JACK MINCER, TURN LEFT INTO TWIST STREET, TURN RIGHT INTO CLAREDON PLACE, PROCEED TO LOUIS BOTHA AVENUE, TURN LEFT INTO HOUGHTON DRIVE, PROCEED TO JOE SLOVO DRIVE, INTO N1 NORTH, PROCEED TO BEN SCHOEMAN INTO ROODEPOORT HIGHWAY, TURN LEFT R511 WILLIAM NICOL DRIVE, TURN SLOWNS SHOPPING CENTER, BACK INTO WILLIAM NICOL, LEFT INTO KING FISCHER STREET, INTO DOUGLASDALE SHOPPING CENTRE, BACK INTO WILLIAM NICOL, TURN RIGHT INTO MONTE CASINO BULARVARD, INTO TAXI RANK AT MONTE CASINO (OFF-LOADING & PICK UP PASSENGERS), TURN LEFT INTO WITTENKOPEN ROAD, RIGHT INTO PINELOPE STREET, INTO FOURWAYS CROSSING SHOPPING CENTRE, LEFT INTO WILLIAM NICOL, INTO GRAIGAVON STREET, INTO FOURWAY SHOPPING CENTRE, DASSENGERS), PROCEED TO ROOS STREET, TURN RIGHT INTO URANIUM STREET, RIGHT INTO LONEHILL BULAVARD INTO LONHILLE SHOPPING CENTRE, INTO TAXI LOADING BAY,

RETURN JOURNEY:

TURN RIGHT INTO LONEHILLE BOULEVARD, TURN LEFT INTO MAIN ROAD LEFT INTO ZINNIA ROAD INTO CASTLE KAYALAMI. BACK INTO MAIN ROAD. TURN RIGHT INTO WITKOPPEN ROAD, RIGHT INTO WILLIAM NICOL, AND LEFT INTO GRAIGAVON INTO FOURWAYS TAXI RANK. BACK TO JOHANNESBURG USING THE SAME ROUTE.

- 7.1.1.8. JOHANNESBURG PARK CENTRAL TAXI RANK/JACK MINCER (Origin), SANDTON MAIN TAXI RANK @ 5TH STREET (Destination) - GPCOJATA0328(1001KS1001KU00051467)FROM JOHANNESBURG PARK CENTRAL TAXI RANK/ JACK MINCER, TURN LEFT INTO TWIST, TURN RIGHT INTO CLARENDEN PLACE, PROCEED TO LOUIS BOTHA AVENUE, LEFT INTO HOUGHTON DRIVE INTO JOE SLOVO DRIVE, TURN RIGHT INTO NEWTON ROAD, TURN LEFT WEST STREET, PROCEED STRAIGHT INTO CENTRAL STREET. TURN RIGHT INTO PRETORIA STREET VIA OAKLANDS, LEFT INTO KRUGER STREET, TURN LEFT INTO ATHOL OAKLANDS ROADS VIA BERNAM, TURN LEFT INTO CENTRAL AVENUE, TURN RIGHT INTO RIVONIA ROAD. LEFT INTO SANDTON TAXI RANK, BACK INTO RIVONIA ROAD, TURN LEFT INTO GRAYSTON DRIVE, TURN RIGHT INTO 11TH STREET IN BENMORE. VIA PARKMORE BUS AND TAXI TERMINAL, PROCEED TO PARKMORE GARDERNS, TURN RIGHT INTO OLYMPIA AVENUE, PROCEED INTO COLERAINE DRIVE TURN LEFT INTO BALLYCLARE DRIVE, RIGHT INTO RIVER CLUB SHOPPING CETRE, LFET INTO COLERAINE DRIVE, TURN LEFT INTO SUMMIT DRIVE INTO RIVERSIDE SHOPING CENTRE, BACK INTO BRYNSTON DRIVE, BACK INTO SUMMIT DRIVE VIA MORNING SHOPPING CENTRE, PROCEED TO MORNING SIDE MANOR, BACK INTO RIVONIA ROAD, RIGHT INTO RIVONIA BOULERVARD, LEFT INTO 12TH STREET, PETER VALE BACK INTO RIVONIA ROAD, LEFT INTO WITKOPEN, R564, LEFT INTO CAMBRIDGE BUSINESS PARK, INTO CAMBRIDGE ROAD INTO PETER VALE, TURN RIGHT INTO PAULSHOF PROCEED TO UMHLANGA AVENUE, LEFT INTO WITKOPEN ROAD(R564), LEFT INTO RIVONIA ROAD, PROCEED TO LEEUKOP GOLF COURSE.RETURN TO LEEUKOP ROAD INTO THE SHOPPING CENTER, INTO RIVONIA ROAD, LEFT INTO WITKOPEN, LEFT INTO NANYUKI ROAD INT SUNNINGHILL BUSINNES PARK, BACK INTO NANYUKI ROAD INTO BOLLING AVENUE, INTO GALOR MANOR, RIGHT INTO GALOR MANOR SHOPPING CENTER, BACK INTO BOLLING ROAD, STRAIGHT INTO KRAMER VILLE CBD AREA, PROCEED TO CATHRINE STREET, INTO 5TH STREET TAXI RANK IN SANDTON.
- 7.1.1.9. JOHANNESBURG PARK CENTRAL TAXI RANK/JACK MINCER (Origin), JABULA MAIN TAXI RANK IN EDENVALE (Destination) - GPCOJATA0334(1001KS1001LB10051468)FROM JOHNNESBURG PARK CENTRAL TAXI RANK, TURN LEFT INTO TWIST STREET, TURN RIGHT INTO CLARENDON PLACE, PROCEED TO LOUIS BOTHA, TURN RIGHT INTO 7TH STR, LEFT INTO 9TH, RIGHT INTO 8TH AVENUE, PROCEED TO CLUB STR PROCEED INTO LINKSFIELD ROAD VIA GLENDOWER, INTO 8TH AVENUE, RIGHT INTO 4TH STREET, RIGHT INTO VAN RIEBECK AVENUE (OFF-LOAD AT EDENMALL RANK) BACK INTO VAN RIEBECK STREET (OFF-LOADING AT EASTLEIGH), BACK INTO EDENVALE ROAD, RIGHT INTO GREENSTONE SHOPPING CENTRE, BACK INTO EDENVALE ROAD INTO LONG MEADOW CIRCLE, BACK INTO EDENVALE ROAD, INTO VAN RIEBECK STREET, RIGHT INTO 7TH STREET, PROCEED INTO JABULA TAXI RANK IN EDENVALE.

RETURN: FROM 7TH STREET, TURN RIGHT INTO POTGIETER STREET, USING THE SAME ROUTE AS ABOVE IN REVERSE.

- 7.1.1.1 MIDRAND MAIN TAXI RANK @ HALFWAY HOUSE (Origin), BELLE OMBRE BUS AND TAXI TERMINUS (Destination) -GPCOJATA0307(1001KN1001KK10051469)FROM MIDRAND MAIN TAXI RANK, TURN RIGHT INTO MAIN STREET, TURN RIGHT INTO PRETORIA MAIN ROAD, TURN RIGHT INTO BRAKFONTEIN ROAD, PROCEED TO HIGHVELD CBD AREA, BACK INTO OLD JOHANNESBURG ROAD, TURN RIGHT INTO ROOIHUISKRAAL INTO THE SHOPPING COMPLEX, BACK INTO OLD JOHANNESBURG ROAD, VIA VALHALLA, PROCEED TO VOORTREKKER HOOGTE, INTO POTGIETER STREET, INTO BELLE OMBRE TAXI AND BUS TERMINALS. RETURN JOURNEY INTO SCHUBART STREET INTO THE SAME ROUTE DESCRIBED ABOVE.
- 7.1.1.1 MIDRAND MAIN TAXI RANK @ HALFWAY HOUSE (Origin), RIET-GAT TAXI RANK (MABOPANE) (Destination) -GPCOJATA0333(1001KN1001KJ10051470)FROM MIDRAND TAXI RANK, LOAD, TURN RIGHT INTO SOUTH STREET, tURN RIGHT INTO OLD PRETORIA MAIN ROAD, PROCEED STRAIGHT INTO VALLALA VOORTREKKER HOOGTER, PROCEED STRAIGHT INTO POTGIETER STREET, TURN LEFT BLOED STREET, TURN RIGHT INTO DF MALAN DRIVE WEST, TURN LEFT INTO R80 (MABOPANE HIGHWAY), PROCEED AND TURN LEFT INTO MABOPANE STATION REITGAT TAXI RANK, DROP OFF AND LOAD
- 7.1.1.1 RANDBURG MALL TAXI RANK @ JAN SMUTS & HENDRICK VERWOERD DRIVE (Origin), JOHANNESBURG PARK CENTRAL TAXI RANK/JACK MINCER (Destination) - GPCOJATA0340(1001L81001KS00051471)FROM RANDBURG MALL TAXI RANK AT JAN SMUTS AND HENDRICK VERWOERD AVENUES, TURN RIGHT INTO JAN SMUTS AVENUE, LEFT INTO WELLS AVENUE, PROCEED INTO MAIN AVENUE, RIGHT INTO 4TH AVENUE, PROCEED INTO 7TH AVENUE, LEFT INTO NEW TOWN AVENUE, VIA KILLARNEY, RIGHT INTO JOE SLOVO DRIVE, PROCEED INTO HOUGHTON DRIVE, RIGHT INTO LOUIS BOTHA AVENUE, TURN LEFT INTO CLAIM STREET, TURN RIGHT INTO PLEIN STREET INTO JACK MINCER/PARK CENTRAL TAXI RANK.

RETURN JOURNEY: LEFT INTO TWIST STREET, RIGHT INTO CLAREDON PLACE, THEN FOLLOW THE ROUTE AS ABOVE.

7.1.1.1 SANDTON MAIN TAXI RANK @ 5TH STREET (Origin), BELLE OMBRE BUS AND TAXI TERMINUS (Destination) -GPCOJATA0311(1001KU1001KK10051472)FROM SANDTON MAIN TAXI RANK AT 5TH STREET, INTO KATHRINE STREET TURN RIGHT INTO MARLBORO DRIVE, TURN LEFT INTO N1 NORTH PROCEED INTO POTGIETER STREET, INTO BELLE OMBRE TAXI AND BUS AND TERMINALS.

RETURN JOURNEY : INTO SCHUBART AND INTO N1 NO SOUTH, TURN LEFT INTO ROODEPOORT HIGHWAY, TURN LEFT INTO RIVONIA OFF-RAMP INTO RIVONIA ROAD VIA RIVONIA MORNING SIDE , TURN RIGHT INTO SANDTON TAXI RANK.

7.1.1.1 ALEXANDRA MAIN TAXI RANK @ 15TH AVENUE (Origin), EASTGATE MAIN TAXI RANK @ THE SHOPPING CENTRE (Destination) - GPCOJATA0336(1001KI1001LD10051473)STARTING FROM ALEXANDRA MAIN TAXI RANK AT 15TH AVENUE TAXI RANK, TURN RIGHT INTO ROOSEVELDT, RIGHT INTO WATT STREET, INTO PAN AFRICA TAXI RANK, LEFT INTO 3RD STREET, RIGHT INTO WATT STREET, LEFT INTO MAIN PRETORIA ROAD, PROCEED TO LOUIS BOTHA AVENUE, LEFT INTO ATHOL AVENUE, PROCEED LEFT INTO FREDERICK STREET. PROCEED INTO FRIEDLAND AVENUE, INTO QUEENS STREET, LEFT INTO CUMBERLAND ROAD, PROCEED INTO BRADFORD ROAD, LEFT INTO BEDFORDVIEW SHOPPING COMPLEX, BACK INTO CUMBERLAND ROAD, LEFT INTO KITCHENER AVENUE THROUGH TO MARATHON STREET, RIGHT INTO JULES STREET, TURN LEFT INTO 1ST STREET JOIN MAIN REEF ROAD, LEFT INTO LOWER GERMISTON ROAD, BACK TO MAIN REEF ROAD, USING THE SAME ROUTES UP TO EASTGATE TAXI RANK.

RETURN JOURNEY: USING THE SAME ROUTE TO PAN AFRICA TAXI RANK, LEFT INTO 2ND STREET, PROCEED TO SELBOURNE, LEFT INTO 12TH AVENUE, RIGHT INTO SELBOURNE NORTH, RIGHT INTO 15TH AVENUE, LEFT INTO SELBOURNE, RIGHT INTO 18TH AVENUE VIA EASTBANK, VIA FAR EASTBANK, RIGHT INTO FAR EASTBANK DRIVE, LEFT INTO SA AVENUE, PROCEED TO SA CRESCENT INTO TSUTSUMANI VILLAGE, BACK INTO TAXI RANK @ 15TH AVENUE

7.1.1.1 ALEXANDRA MAIN TAXI RANK @ 15TH AVENUE (Origin), RANDBURG MAIN TAXI RANK @ HOMESTEAD AND HENDRICK VERWOERD DRIVE (Destination) - GPCOJATA0330(1001KI1001LA00051474)FROM 15TH AVENUE TAXI RANK, TURN RIGHT INTO ROOSEVELT, TURN RIGHT WATT STREET, INTO PAN AFRICA TAXI RANK, LEFT INTO 3RD STREET, RIGHT INTO WATT, LEFT INTO MAIN PRETORIA ROAD, TURN RIGHT ARKWRIGHT ROAD, PROCEED INTO KATHRINE STREET, PROCEED TO GRAYSTON DRIVE, TURN RIGHT INTO SANDTON DRIVE, TURN RIGHT INTO WILLIAM NICO, TURN LEFT REPUBLIC ROAD, TURN RIGHT JAN SMUTS AVENUE, LEFT INTO RANDBURG MALL TAXI RANK(OFF-LOAD & PICK- UP), LEFT INTO JAN SMUTS AVENUE, RIGHT INTO HENDRICK VERWOERD DRIVE, LEFT INTO HOMESTEAD TAXI RANK

RETURN: TURN LEFT INTO HENDRIK VERWORED DRIVE, RIGHT INTO PETER PLACE, LEFT INTO THE SHOPPING CENTER, RETURN TO HENDRIK VERWOERD DRIVE, LEFT INTO JAN SMUTS, RIGHT INTO RANBURG MALL TAXI RANK, PICK-UP, TRAVEL BACK WITH THE SAME ROUTE AS ABOVE.

7.1.1.1 ALEXANDRA MAIN TAXI RANK @ 15TH AVENUE (Origin), MIDRAND MAIN TAXI RANK @ HALFWAY HOUSE (Destination) - GPCOJATA0337(1001KI1001KN00051475)FROM ALEXANDRA MAIN TAXI RANK @ 15TH AVENUE, RIGHT INTO ROOSEVELDT STREET, RIGHT INTO WATT STREET, INTO PAN AFRICA TAXI RANK, LEFT INTO 3RD STREET, RIGHT INTO WATT STREET, RIGHT INTO PRETORIA MAIN ROAD, VIA KELVIN, LEFT INTO ALLANDALE ROAD, RIGHT INTO PRETORIA MAIN ROAD, RIGHT INTO MAIN STREET AT MIDRAND MAIN TAXI RANK (OFF-LOAD), BACK TO MAIN STREET, RIGHT INTO OLD PRETORIA ROAD, RIGHT INTO GRAND CENTRAL (OFF-LOAD PASSENGERS), BACK TO PRETORIA MAIN ROAD, LEFT INTO COOPERATE PARK, BACK TO MAIN PRETORIA ROAD, INTO COOPERATE PARK NORTH, RETURN TO MAIN PRETORIA ROAD, RIGHT INTO OLIFANTS ROAD, LEFT INTO LEVER ROAD IN NOORDWYK, LEFT INTO VODA WORLD, LEFT INTO LE ROUX AVENUE, PROCEED TO CRESWALD STREET, PROCEED TO MIDWAY SHOPPING CENTRE, PROCEED VORNA VALLEY, BACK TO LEVER ROAD, INTO LE ROUX TO HALFWAY HOUSE MAIN TAXI RANK IN MIDRAND.

RETURN JOURNEY: AS DESCRIBED ABOVE IN REVERSE.

7.1.1.1 ALEXANDRA MAIN TAXI RANK @ 15TH AVENUE (Origin), JOHANNESBURG PARK CENTRAL TAXI RANK/JACK MINCER (Destination) - GPCOJATA0326(1001KI1001KS00051476)FROM ALEXANDRA MAIN TAXI RANK @ 15TH AVENUE, RIGHT INTO ROOSEVELDT, RIGHT INTO WATT STREET INTO PAN AFRICA TAXI RANK, LEFT INTO 3RD STREET, RIGHT INTO WATT STREET, LEFT INTO MAIN PRETORIA ROAD PROCEED INTO LOUIS BOTHA AVENUE VIA BALFOUR SHOPPING CENTRE VIA ORANGE GROVE VIA YEOVILLE PROCEED TO CLAREDON PLACE PROCEED TO KLEIN STREET, LEFT INTO BREE STREET, LEFT INTO TWIST STREET INTO JACK MINCER/PARK CENTRAL TAXI RANK.

RETURN JOURNEY: TURN LEFT INTO TWIST INTO CLAREDON PLACE THEN USE THE SAME ROUTE AS ABOVE.

ALTERNATIVE RETURN JOURNEY:

FROM JACK MINCER, LEFT INTO TWIST, TURN RIGHT INTO CLAREDON PLACE, PROCEED TO LOUIS BOTHA, TURN LEFT INTO HOUGHTON DRIVE, PROCEED TO JOE SLOVO DRIVE, RIGHT INTO N1 SOUTH INTO N1 NORTH, OFF-RAMP INTO GREYSTON DRIVE, TURN RIGHT INTO GREYSTON DRIVE, PROCEED TO RAUTENBACH STREET, LEFT INTO FOX STREET, RIGHT INTO THORA CRESENT, LEFT MAIN PRETORIA ROAD, RIGHT INTO 4TH STREET IN MALBORO, RIGHT INTO 1ST AVENUE, LEFT INTO VASCO DA GAMA, RIGHT INTO 16TH AVENUE, RIGHT INTO SELBOURNE STREET INTO 15 TH AVENUE MAIN TAXI RANK.

7.1.1.1 ALEXANDRA MAIN TAXI RANK @ 15TH AVENUE (Origin), DENVER BUS AND TAXI TERMINUS @ MAIN REEF ROAD (Destination) - GPCOJATA0335(1001KI1001LC10051477)FROM ALEXANDRA MAIN TAXI RANK @ 15TH AVENUE, TURN RIGHT INTO ROOSEVELDT STREET, RIGHT INTO WATT STREET, INTO PAN AFRICA TAXI RANK, LEFT INTO 3RD STREET, RIGHT INTO WATT STREET, INTO MAIN PRETORIA ROAD, PROCEED TO LOUIS BOTHA, TURN , LEFT INTO ACORN AVENUE, LEFT INTO ST PETER ROAD, PROCEED TO BEZUIDENHOUT STREET, PROCEED ECKSTEIN STREET, PROCEED INNES STREET, PROCEED INTO OBSERVATORY AVENUE, JOINING THE CURVE, 5TH STREET, INTO KITCHENER AVENUE, PROCEED TO MARATHON STREET, RIGHT INTO JULES STREET, THEN LEFT INTO 1ST STREET, PROCEED INTO MAIN REEF IN DENVER PROCEED THROUGH TO LOWER GERMISTON(OFF-LOAD AND PICK-UP)

RETURN: USE SAME ROAD UNTIL PAN AFRICA TAXI RANK, LEFT INTO 2ND STREET, PROCEED INTO SELBOURNE, LEFT TO 12TH AVENUE, RIGHT INTO SELBOURNE NORTH, RIGHT INTO 15TH AVENUE, LEFT INTO SELBOURNE, RIGHT TO 18TH AVENUE, LEFT TO ROOSEVELDT VIA EASTBANK, VIA FAR EASTBANK, RIGHT INOT FAR EASTBANK DRIVE,LEFT INTO SOUTH AFRICA CRESCENT IN TSUTSUMANI VILLAGE. BACK TO TAXI RANK IN 15TH AVENUE.

7.1.1.1 ALEXANDRA MAIN TAXI RANK @ 15TH AVENUE (Origin), NATALSPRUIT HOSPITAL TAXI RANK IN KATLEHONG (Destination) - GPCOJATA0323(1001KI1001L510051478)FROM ALEXANDRA MAIN TAXI RANK @ 15TH AVENUE, TURN RIGHT INTO ROOSEVELT, TURN RIGHT INTO WATT STREET, TURN LEFT INTO 2ND STREET, TURN INTO PAN AFRICA TAXI RANK, TURN LEFT INTO LONDON ROAD, TURN RIGHT INTO CANNING ROAD, INTO MAIN ROAD THEN PROCEED TO WORDSWORTH ROAD, TURN LEFT INTO MODDERFONTEIN ROAD, LEFT INTO N3, LEFT INTO R103, INTO REEF ROAD, INTO MASAKHANE STREET, INTO KGOTSO STREET, RIGHT INTO NATALSPRUIT TAXI RANK IN KATLEHONG.

RETURN JOURNEY: FROM KATLEHONG WITH THE SAME ROUTE UP TO PAN AFRICA TAXI RANK, LEFT INTO SECOND STREET, RIGHT INTO SELBOURNE STREET, LEFT INTO 12TH AVENUE, RIGHT INTO SELBOURNE NORTH, RIGHT INTO 15TH AVENUE, LEFT INTO SELBOURNE, RIGHT INTO 18TH AVENUE, LEFT INTO ROOSEVELDT VIA FAR EASTBANK, RIGHT INTO FAR EASTBANK DRIVE, LEFT INTO AFRICA STREET, INTO SOUTH AFIRICA CRESCENT INTO TSUTSUMANI VILLAGE AND RETURN TO 15TH AVENUE TAXI RANK.

- 7.1.1.2 ALEXANDRA MAIN TAXI RANK @ 15TH AVENUE (Origin), KEMPTON PARK STATION TAXI RANK (Destination) -GPCOJATA0309(1001KI1001K610051479)FROM ALEXANDRA MAIN TAXI RANK AT 15TH AVENUE, TURN RIGHT INTO ROOSEVELT ROAD, RIGHT INTO WATT STREET, INTO PAN AFRICA TAXI RANK, RIGHT INTO 2ND STREET, TURN LEFT INTO LONDON ROAD, RIGHT INTO CANNING ROAD, PROCEED INTO MAIN ROAD, PROCEED INTO WORDSWORTH ROAD, TURN LEFT INTO MODDERFONTEIN ROAD, CURVE RIGHT INTO JOHANNESBURG ROAD, PROCEED INTO CENTENARY ROAD, LEFT INTO HIGH STREET, LEFT INTO BLOEMFONTEIN AVENUE, INTO BUS AND TAXI TERMINALS IN MODDERFONTEIN, RETURN BACK INTO BLOEMFONTIEN AVENUE, VIA HIGH STREET, VIA FOUNDERS VIEW (DROP OFF & PICK UP) LEFT INTO (R25) KEMPTON PARK PROCEED TO (M39) KEMPTON PARK, TURN LEFT INTO C.R. SWART STREET, TURN RIGHT INTO PRETORIA ROAD, TURN RIGHT INTO KEMPTON PARK TAXI RANK AND BACK, RETURN THE SAME ROUTE IN REVERSE.
- 7.1.1.2 ALEXANDRA MAIN TAXI RANK @ 15TH AVENUE (Origin), CRADOCK MAIN TAXI RANK IN ROSEBANK (Destination) - GPCOJATA0320(1001KI1001L200051480)FROM ALEXANDRA MAIN TAXI RANK AT 15TH AVENUE, TURN RIGHT INTO ROOSEVELDT, RIGHT INTO WATT STREET, INTO PAN AFRICA TAXI RANK, LEFT INTO 3RD STREET, RIGHT INTO WATT STREET, LEFT INTO MAIN PRETORIA STREET, PROCEED IN LOUIS BOTHA AVENUE, RIGHT INTO CORLETTE DRIVE, LEFT INTO OXFORD ROAD, RIGHT INTO JELLICO STREET, LEFT INTO JAN SMUTS AVENUE, LEFT INTO BOLTON DRIVE, LEFT INTO OXFORD ROAD, TURN LEFT INTO BIERMAN ROAD, RIGHT INTO CRADOCK TAXI RANK IN ROSEBANK AND RETURN SAME ROUTE IN REVERSE.
- 7.1.1.2 ALEXANDRA MAIN TAXI RANK @ 15TH AVENUE (Origin), GATEWAY/CENTURION MAIN TAXI RANK (Destination) -GPCOJATA0304(1001KI1001KM10051481)FROM ALEXANDRA MAIN TAXI RANK AT 15TH AVENUE, TURN RIGHT INTO ROOSEVELDT, TURN LEFT INTO WATT STREET, VIA PAN AFRICA TAXI RANK, TURN RIGHT INTO MAIN PRETORIA ROAD VIA HALFWAY HOUSE TAXI RANK TURN INTO MAIN PRETORIA ROAD, TURN RIGHT INTO

BRAKFONTEIN ROAD OFF-LOAD PROCEED INTO HIGHVELD CBD AREA, BACK INTO OLD JOHANESSBURG ROAD, TURN RIGHT INTO ROOIHUISKRAAL AVENUE, TURN INTO SHOPPING COMPLEX IN CENTURION, BACK TO OLD JOHANNESBURG ROAD TURN RIGHT INTO SAREL BAARD STREET (M25), (OFF LOAD AND PICK UP AT VICKI DRIVE CICULAR), BACK TO SAREL BAARD STREET (M25), BACK TO OLD JOHANESSBURG ROAD (101), RIGHT INTO LENCHEN-AVENUE, PROCEED INTO LENCHEN-AVENUE NORTH, INTO SUID STREET, LEFT INTO THE EXISTING TAXI RANK IN CENTURION AND RETURN VIA THE SAME ROUTE IN REVERSE.

7.1.1.2 ALEXANDRA MAIN TAXI RANK @ 15TH AVENUE (Origin), CRAIGHALL PARK TEMPORARY ALLOCATED TAXI RANK (Destination) - GPCOJATA0316(1001KI1001KZ00051482)FROM ALEXANDRA MAIN TAXI RANK AT 15TH AVENUE, TURN RIGHT ROOSEVELT, RIGHT INTO WATT STREET,INTO PAN AFRICA TAXI RANK, LEFT INT 3RD STREET TURN RIGHT INTO WATT STREET, LEFT INTO PRETORIA MAIN ROAD, PROCEED TO LOUIS BOTHA AVENUE, TURN RIGHT INTO CORLETT DRIVE, TURN LEFT INTO OXFORD, TURN RIGHT INTO JELLICOE, TURN RIGHT INTO JAN SMUTS AVENUE, TURN LEFT INTO CORNRAD DRIVE, TURN LEFT INTO BARKSTON, TURN BACK AT THE PINEGORIE POST OFFICE INTO CORNARD DRIVE, TURN LEFT INTO JAN SMUTS AVENUE, TURN LEFT INTO RANDBURG TAXI MALL.

RETURN JOURNEY: RIGHT INTO JAN SMUTS, LEFT INTO BOMBAS STREET, LEFT INTO OXFORD ROAD, RIGHT INTO CORLETT DRIVE, LEFT INTO LOUIS BOTHA AVENUE, INTO MAIN PRETORIA ROAD, LEFT INTO WATT STREET VIA PAN AFRICA TAXI RANK, LEFT INTO 2ND STREET INTO SELBOURNE, LEFT INTO 12TH AVENUE, RIGHT INTO SELBOURNE NORTH, RIGHT INTO 15TH AVENUE, LEFT INTO SELBOURNE RIGHT INTO 18TH AVENUE, LEFT INTO ROOSEVELDT, VIA EASTBANK, VIA FAR EASTBANK, RIGHT INTO EASTBANK DRIVE, LEFT INTO SOUTH AFRICA, INTO TSUTSUMANI VILLAGE, TRAVEL BACK USING SAME ROUTE TO 15TH AVENUE TAXI RANK

- 7.1.1.2 ALEXANDRA MAIN TAXI RANK @ 15TH AVENUE (Origin), ALEXANDRA LOCAL OPERATIONS (Destination) -GPCOJATA0327(1001KI1001L900051483)FROM ALEXANDRA MAIN TAXI RANK AT 15TH AVENUE ALEXANDRA VIA THE FOLLOWING ROUTES TO PAN AFRICA: SELBOURNE STREET, INTO JOE NHLANHLA STREET, VASCO DA GAM, MALBORO, ROOSEVELT, EASTBANK, TSUTSUMANI VILLAGE AND LONDON ROAD, AND BACK INTO THE RANK AT 15TH AVENUE RANK, IN REVERSE.
- 7.1.1.2 ALEXANDRA MAIN TAXI RANK @ 15TH AVENUE (Origin), JOHANNESBURG TEMPORARY ALLOCATED TAXI RANK @ CNR ALBERT & DELVERS STREET (Destination) - GPCOJATA0324(1001KI1001L600051484)FROM ALEXANDRA MAIN TAXI RANK AT 15TH AVENUE, RIGHT INTO ROOSEVELDT STREET, RIGHT INTO WATT STREET INTO PAN AFRICA TAXI RANK, LEFT INTO 3RD STREET, RIGHT INTO WATT STREET, LEFT INTO MAIN PRETORIA ROAD, PROCEED TO LOUIS BOTHA AVENUE, PROCEED TO CLARENDON PLACE, PROCEED TO KLEIN STREET, PROCEED INTO VON WILLIEGH STREET, LEFT INTO JOHANNESBURG TEMPOARY ALLOCATED TAXI RANK @ CORNER OF ALBERT AND DELVERS STREET).

RETURN JOURNEY, WITH THE SAME ROUTE UP TO PAN AFRICA TAXI RANK, LEFT INTO 2ND STREET, PROCEED TO SELBOURNE STREET, LEFT INTO 12TH AVENUE, RIGHT INTO SELBOURNE NORTH, RIGHT INTO 15TH AVENUE, LEFT INTO SELBOURNE, RIGHT INTO 18TH AVENUE, LEFT INTO ROOSEVELDT VIA EASTBANK, FAR EASTBANK, RIGHT INTO FAR EASTBANK DRIVE, LEFT INTO SOUTH AFRICA CRESCENT IN TSUTSUMANI VILLAGE, BACK USING SAME ROUTE TO 15TH AVENUE TAXI RANK.

- 7.1.1.2 ALEXANDRA MAIN TAXI RANK @ 15TH AVENUE (Origin), RIET-GAT TAXI RANK (MABOPANE) (Destination) -GPCOJATA0301(1001KI1001KJ10051486)FROM ALEXANDRA MAIN TAXI RANK AT 15TH AVENUE, RIGHT INTO ROOSEVELT, INTO WATT STREET, VIA PAN AFRICA TAXI RANK, BACK TO INTO MAIN PRETORIA ROAD VIA HALFWAY HOUSE INTO OLD JOHANNESBURG ROAD VIA VALHALLA AND VOORTREKKER HOOGTE INTO POTGIETER STREET. TURN LEFT INTO BLOED STREET, TURN RIGHT INTO D.F MALAN DRIVE WEST, LEFT INTO R80, LEFT CURVE AND PROCEED STRAIGHT INTO R80, TURN RIGHT INTO MABOPANE STATION INTO RIET-GAT TAXI RANK, RETURN VIA THE SAME ROUTE IN REVERSE.
- 7.1.1.2 ALEXANDRA MAIN TAXI RANK @ 15TH AVENUE (Origin), BELLE OMBRE BUS AND TAXI TERMINUS (Destination) -GPCOJATA0302(1001KI1001KK10051487)FROM ALEXANDRA MAIN TAXI RANK AT 15TH AVENUE, TURN RIGHT INTO ROOSEVELDT STREET, INTO WATT STREET, VIA PAN AFRICA TAXI RANK, BACK INTO WATT STREET, TURN LEFT INTO MAIN PRETORIA ROAD VIA HALFWAY HOUSE, INTO OLD JOHANESSBURG ROAD VIA VALHALLA, VIA VOORTREKKER HOOGTE INTO POTGIETER STREET, TURN RIGHT INTO SCHUBART STREET, INTO BELLE OMBRE BUS AND TAXI TERMINUS, RETURN VIA SCHUBART STREET, TURN RIGHT INTO STRUBEN STREET, TURN RIGHT INTO POTGIETER STREET AND RETURN VIA THE SAME ROUTE IN REVERSE.
- 7.1.1.2 ALEXANDRA MAIN TAXI RANK @ 15TH AVENUE (Origin), DOORNFONEIN BUS AND TAXI TERMINALS (RANK) (Destination) - GPCOJATA0314(1001KI1001KX00051488)FROM ALEXANDRA MAIN TAXI RANK AT 15TH AVENUE, TURN RIGHT INTO ROOSEVELDT, RIGHT INTO WATT STREET, PROCEED TO PAN AFRICA TAXI RANK TURN

LEFT INTO 3RD STREET, TURN RIGHT INTO WATT STREET, TURN LEFT INTO MAIN PRETORIA ROAD PROCEED INTO LOUIS BOTHA AVENUE, TURN LEFT INTO JOE SLOVO DRIVE, LEFT INTO ST ANDREWS STREET, TURN RIGHT INTO BUS AND TAXI TERMINALS IN DOORFONTEIN.

RETURN JOURNEY: TURN RIGHT INTO CHARLES STREET, BACK INTO JOE SLOVO, RETURN JOUNEY AS DESCRIBED ABOVE IN REVERSE.

7.1.1.2 ALEXANDRA MAIN TAXI RANK @ 15TH AVENUE (Origin), SANDRINGHAM MAIN TAXI RANK (Destination) -GPCOJATA0312(1001KI1001KV00051489)FROM ALEXANDRA MAIN TAXI RANK AT 15TH AVENUE, TURN RIGHT INTO ROOSEVELDT, RIGHT INTO WATT STREET, TURN RIGHT INTO PAN AFRICA TAXI RANK, TURN RIGHT INTO 2ND STREET,TURN LEFT INTO JOHANNESBURG ROAD, PROCEED TO PRETORIA ROAD, LEFT INTO MODDERFONTEIN ROAD, PROCEED INTO GEORGE AVENUE, LEFT INTO ANNE STREET, INTO THE SANDRINGHAM MAIN TAXI RANK.

RETURN JOURNEY: SAME AS ROUTE VERIFIED BY KHUTHELE! (* TO BE COPIED AND PASTE)

- 7.1.1.3 ALEXANDRA MAIN TAXI RANK @ 15TH AVENUE (Origin), EDEN MALL MAIN TAXI RANK (EDENVALE) (Destination) - GPCOJATA0308(1001KI1001KQ00051490)FROM ALEXANDRA MAIN TAXI RANK AT 15TH AVENUE, TURN RIGHT INTO ROOSEVELDT, RIGHT INTO WATT STREET, VIA PAN AFRICA TAXI RANK. TURN RIGHT INTO 2NDSTREET, TURN LEFT INTO LONDON ROAD, RIGHT INTO CANNING AVENUE, PROCEED INTO MAIN ROAD, PROCEED INTO WORDSWORTH ROAD, LEFT INTO MODDERFONTEIN ROAD, RIGHT INTO M37 EDENVALE ROAD, LEFT INTO TERRACE ROAD, VIA SHAKA TAXI RANK, BACK INTO TERRACE ROAD, RIGHT INTO COLUMBUS STREET, PROCEED INTO FOUNTAIN ROAD, TURN LEFT INTO EDENVALE ROAD, OFF LOAD AND PICK UP AT EASTELEIGH TAXI RANK. PROCEED INTO EDENVALE ROAD, TURN LEFT INTO VOORTREKKER AVENUE, TURN LEFT INTO EDEN MALL TAXI RANK, TURN LEFT INTO THIRD STREET, RIGHT INTO VAN RIEBEECK AVENUE, IN RETURN USING THE SAME ROUTES INDICATED ABOVE.
- 7.1.1.3 ALEXANDRA MAIN TAXI RANK @ 15TH AVENUE (Origin), KILLARNEY TEMPORARY ALLOCATED TAXI RANK @KILLARNEY AVENUE AND 3RD STREET (Destination) - GPCOJATA0315(1001KI1001KY00051492)FROM ALEXANDRA MAIN TAXI RANK AT 15TH AVENUE, TURN RIGHT INTO ROOSEVELDT, RIGHT INTO WATT STREET, INTO PAN AFRICA TAXI RANK, LEFT INTO 3RD STREET, RIGHT INTO WATT STREET, LEFT INTO MAIN PRETORIA ROAD, PROCEED TO LOUIS BOTHA AVENUE, RIGHT INTO CORLETT DRIVE, LEFT INTO SCOTT STREET, PROCEED TO ATHOL OAKLANDS STREET, RIGHT INTO KRUGER STREEET, RIGHT INTO 17TH STREET, LEFT INTO CENTRE STREET, RIGHT INTO RIVIERA ROAD, LEFT INTO KILLARNEY AVENUE, INTO 3RD STREET AVENUE TAXI RANK.

RETURN JOURNEY: INTO 3TH STREET, INTO KILLARNEY AVENUE INTO 5TH STREET, BECOMES THE SAME AS ABOVE UP TO PAN AFRICA TAXI RANK. OFF-LOAD PASSENGERS THEN TURN LEFT IN 2ND STREET, RIGHT INTO SELBOURNE, LEFT INTO 12TH AVENUE, RIGHT INTO SELBOURNE NORTH, RIGHT INTO 15TH AVENUE, LEFT INTO SELBOURNE, RIGHT INTO 18TH AVENUE, LEFT INTO ROOSEVELDT, RIGHT INTO FAR EASTBANK DRIVE, LEFT INTO SA AVENUE, RIGHT INTO SA CRESCENT INTO TSUTSUNAMI VILLAGE AND RETURN TO 15TH AVENUE TAXI RANK.

- 7.1.1.3 JOHANNESBURG PARK CENTRAL TAXI RANK/JACK MINCER (Origin), CENTURION TAXI RANK (Destination) -GPCOJATA0310(1001KS1001KT10051459)FROM JOHANNESBURG PARK CENTRAL TAXI RANK, LEFT INTO TWIST STREET, TURN RIGHT CLARENDON PLACE, PROCEED INTO LOUIS BOTHA AVENUE, LEFT INTO HOUGHTON DRIVE, PROCEED TO JOE SLOVO DRIVE PROCEED INTO N1 NORTH, RIGHT INTO OLIFANTSFONTEIN OFF RAMP, LEFT INTO OLD PRETORIA ROAD, RIGHT BRAKFONTEIN ROAD, PROCEED INTO HIGHVELD CBD AREA, BACK INTO OLD PRETORIA ROAD, BACK INTO OLD JOHANESSBURG ROAD, RIGHT INTO ROOIHUIS KRAAL AVE INTO THE SHOPPING COMPLEX, BACK INTO OLD JOHANNESBURG ROAD R101, RIGHT INTO SAREL BAAND STREET, M25,PROCEED VICKI DRIVE (CICULAR), SAREL STREET (M25),RIGHT INTO OLD JOHANESSBURG ROAD, (R101), RIGHT INTO LENCHEN AVENUE, NORTH, SUID STREET, TO CENTURION EXISTING TAXI RANK AND RETURN VIA THE SAME ROUTE.
- 7.1.1.3 JOHANNESBURG PARK CENTRAL TAXI RANK/JACK MINCER (Origin), SANDTON MAIN TAXI RANK @ 5TH STREET (Destination) - GPCOJATA0329(1001KS1001KU00051458)FROM JOHANNESBURG PARK CENTRAL TAXI RANK, LEFT INTO TWIST STREET, RIGHT CLARENDON PLACE, PROCEED TO LOUIS BOTHA, LEFT HOUGHTON DRIVE, PROCEED TO JOE SLOVO DRIVE TURN INTO RIGHT 2ND STREET, LEFT INTO WEST STREET, PROCEED INTO CENTRAL STREET, RIGHT INTO KRUGER STREET, LEFT INTO ATHOL OAKLANDS, VIA BERNAM, LEFT INTO CORLETT DRIVE, RIGHT INTO RUDD, VIA ILLOVO, INTO RIVONIA ROAD, LEFT INTO WITKOPPEN, INTO CAMBRIDGE ROAD IN PETERVALE. BACK TO SANDTON MAIN TAXI RANK AT 5TH STREET AND BACK IN THE SAME ROUTE IN REVERSE.

7.1.1.3 JOHANNESBURG PARK CENTRAL TAXI RANK/JACK MINCER (Origin), MODDERFONTEIN BUS AND TAXI TERMINUS (Destination) - GPCOJATA0322(1001KS1001L400051465)FROM JOHANNESBURG PARK CENTRAL TAXI RANK/ JACK MINCER, TURN LEFT INTO TWIST STREET AND TURN RIGHT INTO CLARENDON PLACE JOINING LOUIS BOTHA AVENUE. PROCEEDING TO ORANGE GROVE AND RIGHT INTO DUNNATOR STREET, LEFT INTO HATHORN STREET STRAIGHT INTO GEORGE AVENUE AND RIGHT INTO CLUB STREET, RIGHT INTO 8TH AVENUE, RIGHT INTO 4TH STREET, TURN LEFT INTO VAN RIEBEECK IN EDENVALE AND PROCEED WITH VAN RIEBEECK STREET, TURN RIGHT INTO GREENSTONE SHOPPING CENTRE, BACK INTO EDENVALE ROAD THEN PROCEED LONGMEADOW BUSSINESS PARK (OFF-LOAD AND LOAD PASSENGERS AT EAST CIRCLE), TURN LEFT INTO MODDERFONTEIN ROAD, (R25), CURVE LEFT INTO JOHANNESBURG ROAD, PROCEEDING INTO CANRENARY STREET, LEFT HIGH STREET, LEFT AGAIN INTO BLOEMFONTEIN AVENUE, UP TO MODDERFONTEIN BUS AND TAXI TERMINUS.

RETURN JOURNEY: BACK INTO BLOEFONTEIN AVENUE, INTO GEORGE STREET, RIGHT INTO MODDERFONTEIN ROAD (R25) CIRCLE, INTO FOUNDERS VIEW BUSINESS INDUSTRY, BACK INTO MODDERFONTEIN ROAD (R25) INTO THE SAME ROUTE DESCRIBED ABOVE TO JOHANNESBURG.

- 7.1.1.3 JOHANNESBURG PARK CENTRAL TAXI RANK/JACK MINCER (Origin), NORWOOD BUS AND TAXI TERMINAL AT ATHOL AND HAMLIN STREET (Destination) - GPCOJATA0321(1001KS1001L300051464)FROM JOHANNESBURG PARK CENTRAL TAXI RANK/ JACK MINCER TAXI RANK, LEFT INTO TWIST STREET, INTO CLAREDON PLACE, LOUIS BOTHA, TURN LEFT INTO OSBORN DRIVE, TURN RIGHT INTO GRANT AVENUE, PROCEED INTO 6TH AVENUE, TURN RIGHT INTO NORWOOD SHOPPING CENTRE, BACK INTO 6TH AVENUE, TURN RIGHT INTO HAMLIN EXTENSION, TURN INTO BUS AND TAXI TERMINAL AT ATHOL ROAD, BACK INTO HAMLIN STREET, TURN RIGHT INTO SCOTTS STREET (OFF-LOAD & PICK UP PASSENGERS), BACK INTO HAMLIN STREET, INTO BUS & TAXI TERMINAL AND RETURN VIA THE SAME ROUTE IN REVERSE.
- 7.1.1.3 JOHANNESBURG PARK CENTRAL TAXI RANK/JACK MINCER (Origin), MIDRAND MAIN TAXI RANK @ HALFWAY HOUSE (Destination) - GPCOJATA0339(1001KS1001KN00051463)FROM JOHANNESBURG PARK CENTRAL TAXI RANK/ JACK MINCER IN NOORD STREET INTO TWIST STREET, INTO CLARENDON PLACE, INTO LOUIS BOTHA AVENUE, INTO HOUGHTON DRIVE, INTO N1 NORTH. RIGHT MALBORO DRIVE, LEFT INTO MAIN PRETORIA ROAD VIA KELVIN, RIGHT INTO GIBSON DRIVE, INTO BUCCLEUCH SHOPPING CENTRE, BACK INTO MAIN PRETORIA ROAD, RIGHT INTO WOODMEAD DRIVE, RIGHT INTO WOODMEAD SHOPPING CENTRE (OFF-LOAD & PICK-UP PASSENGERS), BACK INTO WOODMEAD DRIVE, TURN RIGHT INTO R564, WOODMEAD NORTH, TURN LEFT INTO MAIN PRETORIA ROAD, TURN LEFT INTO ALLANDALE DRIVE, TURN RIGHT INTO BEKKER STREET, INTO WATERFALL PARK (OFF-LOAD & PICK-UP PASSENGERS), PROCEED INTO VORNA VALLEY SHOPPING CENTRE, BACK INTO LEVER ROAD, PROCEED TO HALFWAY SHOPPING CENTRE, BACK TO LEVER ROAD, INTO MIDWAY SHOPPING CENTRE, PROCEED TO SUPER SPAR SHOPPING CENTRE, PROCEED TO CARLSWALD SURBURB, BACK INTO LEVER ROAD, PROCEED TO MIDWAY SHOPPING CENTRE, PROCEED INTO VODA WORLD, THEN PROCEED TO NOORDWYK SHOPPING CENTRE, BACK INTO LEVER ROAD, INTO LE ROUX AVE. VIA CENETARY CENTRE, INTO GRAND CENTRAL (OFF-LOAD & PICK UP PASSENGERS), BACK INTO RICHARDS AVENUE, VIA GALLAGER ESTATE, TURN INTO MAIN PRETORIA ROAD, INTO HALFWAY HOUSE TAXI RANK, TURN RIGHT INTO MAIN PRETORIA ROAD VIA CROWTHRONE, BACK INTO MAIN PRETORIA ROAD, INTO COOPERATE PARK INDUSTRY, BACK TO PRETORIA ROAD INTO COOPERATES PARK NORTH, TURN RIGHT INTO SAMRAND PARK, TURN LEFT INTO OLIEVENHOUTBOSCH VIA KOSMOSDAL INDUSTRY (PICK UP & OFF-LOAD), INTO SAMRAND INDUSTRIAL AREA, BACK WITH THE SAME ROUTE TO JOHANNESBURG IN REVERSE
- 7.1.1.3 JOHANNESBURG PARK CENTRAL TAXI RANK/JACK MINCER (Origin), LIMBRO PARK BUSINESS CENTRE TEMPORARY ALLOCATED TAXI RANK (Destination) - GPCOJATA0313(1001KS1001KW00051462)FROM JOHANNESBURG PARK CENTRAL TAXI RANK, TURN RIGHT INTO TWIST, CLAREDON PLACE, LOUIS BOTHA AVENUE, RIGHT INTO DUNNATOR, HATHORN, LEFT VILJOEN, JOSEPH AVENUE, ATHOL, JOHANESSBURG ROAD. LEFT INTO 2ND STREET, CORLET DRIVE, VAN DER LINDE, CANNING ROAD, MAIN ROAD, SHAKESPEARE ROAD, RIGHT VICTORIA ROAD, LEFT INTO SHERDIDAN ROAD, RIGHT INTO LONDON ROAD, LEFT INTO 1ST ROAD, LEFT INTO 2ND AVENUE, RIGHT INTO 3RD ROAD, LEFT INTO MALBORO ROAD, RIGHT INTO LIMBRO PARK BUSINESS CENTRE TEMPORARY ALLOCATED TAXI RANK AND RETURN WITH THE SAME ROUTE IN REVERSE.
- 7.1.1.3 JOHANNESBURG PARK CENTRAL TAXI RANK/JACK MINCER (Origin), BRYANSTON TEMPORARY ALLOCATED TAXI RANK (Destination) - GPCOJATA0317(1001KS1001L000051461)FROM JOHANNESBURG PARK CENTRAL TAXI RANK, TURN LEFT INTO TWIST STREET, INTO EMPIRE ROAD, RIGHT INTO JAN SMUTS AVENUE, RIGHT INTO WILLIAM NICOL HIGHWAY, INTO BRYANSTON SHOPPING CENTRE TEMPORARY ALLOCATED TAXI RANK AT CORNER HOBART ROAD AND WILLIAM NICOL HIGHWAY.

RETURN: INTO WILLIAM NICOL, VIA SILOWNS BACK INT WILLIAM NICOL, INTO JAN SMUTS, LEFT INTO EMPIRE, RIGHT INTO CLAIM STREET, AND RIGHT INTO PLEIN STREET INTO PARK CENTRAL.

7.1.1.3 JOHANNESBURG PARK CENTRAL TAXI RANK/JACK MINCER (Origin), WATERFRONT/AVENTURA GOLF MAIN TAXI RANK (Destination) - GPCOJATA0318(1001KS1001L100051460)FROM JOHANNESBURG PARK CENTRAL TAXI RANK, LEFT INTO TWIST, PROCEED TO CLAREDON PLACE, PROCEED TO EMPIRE ROAD, RIGHT INTO JAN SMUTS, LEFT INTO REPUBLIC ROAD, LEFT INTO WATER FRONT SHOPPING CENTRE (AVENTURA GOLF MAIN TAXI RANK).

RETURN: THE SAME ROUTE IN REVERSE UP TO EMPIRE ROAD, RIGHT INTO CLAREDON PLACE, RIGHT INTO CLAIM STREET, RIGHT INTO PLEIN STREETINTO JACK MINCER TAXI RANK

7.1.1.4 JOHANNESBURG JACK MINCER TAXI RANK (Origin), QUEENS (Parktown Estate) (Destination) -GPCOJATA0341(1001YI135KIH00058476)FROM JOHANNESBURG PARK CENTRAL / JACK MINCER TAXI RANK, LOAD, TURN RIGHT INTO TWIST STREET, TURN LEFT INTO CLARENDON PLACE, TURN LEFT INTO BOUNDARY ROAD, TURN LEFT INTO RIDGE ROAD, TURN RIGHT INTO YORK STREET, PROCEED INTO JUBILEE STREET, TURN RIGHT INTO QUEENS STREET, PROCEED TO JOHANNESBURG HOSPITAL TAXI RANK, DROP OFF AND LOAD.

RETURN ROUTE

FROM JOHANNEBSURG HOSPITAL TAXI RANK, LOAD, TURN LEFT INTO JUBILEE STREET, PROCEED AND TURN LEFT INTO RIDGE ROAD, TURN RIGHT INTO BOUNDARY ROAD, TURN RIGHT INTO WILLIES ROAD, TURN LEFT INTO CLAIM STREET, TURN RIGHT INTO PLEIN STREET, PROCEED INTO JOHANNESBURG PARK CENTRAL TAXI RANK, DROP OFF AND LOAD.

1) AOGPGP0110499 2) VL VILAKAZI 7005055770087	 11 ANDRIES STR, TROYVILLE, JOHANNESBURG,	
1	2001 ALEXANDRA TAXI ASSOCIATION	
4) not available New OL6)	5) 1 x 13 (Seating) Gazette Number: GPGWR273(JHB)NEW APPL (30 Mar 2017)	

7.1.) Proposed List of Routes

7.1.1.) Minibus taxi-type service

- 7.1.1.1. JOHANNESBURG PARK CENTRAL TAXI RANK/JACK MINCER (Origin), CENTURION TAXI RANK (Destination) -GPCOJATA0310(1001KS1001KT10051459)FROM JOHANNESBURG PARK CENTRAL TAXI RANK, LEFT INTO TWIST STREET, TURN RIGHT CLARENDON PLACE, PROCEED INTO LOUIS BOTHA AVENUE, LEFT INTO HOUGHTON DRIVE, PROCEED TO JOE SLOVO DRIVE PROCEED INTO N1 NORTH, RIGHT INTO OLIFANTSFONTEIN OFF RAMP, LEFT INTO OLD PRETORIA ROAD, RIGHT BRAKFONTEIN ROAD, PROCEED INTO HIGHVELD CBD AREA, BACK INTO OLD PRETORIA ROAD, BACK INTO OLD JOHANESSBURG ROAD, RIGHT INTO ROOIHUIS KRAAL AVE INTO THE SHOPPING COMPLEX, BACK INTO OLD JOHANNESBURG ROAD R101, RIGHT INTO SAREL BAAND STREET, M25,PROCEED VICKI DRIVE (CICULAR), SAREL STREET (M25),RIGHT INTO OLD JOHANESSBURG ROAD, (R101), RIGHT INTO LENCHEN AVENUE, NORTH, SUID STREET, TO CENTURION EXISTING TAXI RANK AND RETURN VIA THE SAME ROUTE.
- 7.1.1.2. JOHANNESBURG PARK CENTRAL TAXI RANK/JACK MINCER (Origin), WATERFRONT/AVENTURA GOLF MAIN TAXI RANK (Destination) - GPCOJATA0318(1001KS1001L100051460)FROM JOHANNESBURG PARK CENTRAL TAXI RANK, LEFT INTO TWIST, PROCEED TO CLAREDON PLACE, PROCEED TO EMPIRE ROAD, RIGHT INTO JAN SMUTS, LEFT INTO REPUBLIC ROAD, LEFT INTO WATER FRONT SHOPPING CENTRE (AVENTURA GOLF MAIN TAXI RANK).

RETURN: THE SAME ROUTE IN REVERSE UP TO EMPIRE ROAD, RIGHT INTO CLAREDON PLACE, RIGHT INTO CLAIM STREET, RIGHT INTO PLEIN STREETINTO JACK MINCER TAXI RANK

7.1.1.3. JOHANNESBURG PARK CENTRAL TAXI RANK/JACK MINCER (Origin), BRYANSTON TEMPORARY ALLOCATED TAXI RANK (Destination) - GPCOJATA0317(1001KS1001L000051461)FROM JOHANNESBURG PARK CENTRAL TAXI RANK, TURN LEFT INTO TWIST STREET, INTO EMPIRE ROAD, RIGHT INTO JAN SMUTS AVENUE, RIGHT INTO WILLIAM NICOL HIGHWAY, INTO BRYANSTON SHOPPING CENTRE TEMPORARY ALLOCATED TAXI RANK AT CORNER HOBART ROAD AND WILLIAM NICOL HIGHWAY.

RETURN: INTO WILLIAM NICOL, VIA SILOWNS BACK INT WILLIAM NICOL, INTO JAN SMUTS, LEFT INTO EMPIRE, RIGHT INTO CLAIM STREET, AND RIGHT INTO PLEIN STREET INTO PARK CENTRAL.

7.1.1.4. JOHANNESBURG PARK CENTRAL TAXI RANK/JACK MINCER (Origin), LIMBRO PARK BUSINESS CENTRE TEMPORARY ALLOCATED TAXI RANK (Destination) - GPCOJATA0313(1001KS1001KW00051462)FROM

JOHANNESBURG PARK CENTRAL TAXI RANK, TURN RIGHT INTO TWIST, CLAREDON PLACE, LOUIS BOTHA AVENUE, RIGHT INTO DUNNATOR, HATHORN, LEFT VILJOEN, JOSEPH AVENUE, ATHOL, JOHANESSBURG ROAD. LEFT INTO 2ND STREET, CORLET DRIVE, VAN DER LINDE, CANNING ROAD, MAIN ROAD, SHAKESPEARE ROAD, RIGHT VICTORIA ROAD, LEFT INTO SHERDIDAN ROAD, RIGHT INTO LONDON ROAD, LEFT INTO 1ST ROAD, LEFT INTO 2ND AVENUE, RIGHT INTO 3RD ROAD, LEFT INTO MALBORO ROAD, RIGHT INTO LIMBRO PARK BUSINESS CENTRE TEMPORARY ALLOCATED TAXI RANK AND RETURN WITH THE SAME ROUTE IN REVERSE.

- 7.1.1.5. JOHANNESBURG PARK CENTRAL TAXI RANK/JACK MINCER (Origin), MIDRAND MAIN TAXI RANK @ HALFWAY HOUSE (Destination) - GPCOJATA0339(1001KS1001KN00051463)FROM JOHANNESBURG PARK CENTRAL TAXI RANK/ JACK MINCER IN NOORD STREET INTO TWIST STREET, INTO CLARENDON PLACE, INTO LOUIS BOTHA AVENUE, INTO HOUGHTON DRIVE, INTO N1 NORTH. RIGHT MALBORO DRIVE, LEFT INTO MAIN PRETORIA ROAD VIA KELVIN, RIGHT INTO GIBSON DRIVE, INTO BUCCLEUCH SHOPPING CENTRE, BACK INTO MAIN PRETORIA ROAD, RIGHT INTO WOODMEAD DRIVE, RIGHT INTO WOODMEAD SHOPPING CENTRE (OFF-LOAD & PICK-UP PASSENGERS), BACK INTO WOODMEAD DRIVE, TURN RIGHT INTO R564, WOODMEAD NORTH, TURN LEFT INTO MAIN PRETORIA ROAD, TURN LEFT INTO ALLANDALE DRIVE, TURN RIGHT INTO BEKKER STREET, INTO WATERFALL PARK (OFF-LOAD & PICK-UP PASSENGERS), PROCEED INTO VORNA VALLEY SHOPPING CENTRE, BACK INTO LEVER ROAD, PROCEED TO HALFWAY SHOPPING CENTRE, BACK TO LEVER ROAD, INTO MIDWAY SHOPPING CENTRE, PROCEED TO SUPER SPAR SHOPPING CENTRE, PROCEED TO CARLSWALD SURBURB, BACK INTO LEVER ROAD, PROCEED TO MIDWAY SHOPPING CENTRE, PROCEED INTO VODA WORLD, THEN PROCEED TO NOORDWYK SHOPPING CENTRE, BACK INTO LEVER ROAD, INTO LE ROUX AVE. VIA CENETARY CENTRE, INTO GRAND CENTRAL (OFF-LOAD & PICK UP PASSENGERS), BACK INTO RICHARDS AVENUE, VIA GALLAGER ESTATE, TURN INTO MAIN PRETORIA ROAD, INTO HALFWAY HOUSE TAXI RANK, TURN RIGHT INTO MAIN PRETORIA ROAD VIA CROWTHRONE, BACK INTO MAIN PRETORIA ROAD, INTO COOPERATE PARK INDUSTRY, BACK TO PRETORIA ROAD INTO COOPERATES PARK NORTH, TURN RIGHT INTO SAMRAND PARK, TURN LEFT INTO OLIEVENHOUTBOSCH VIA KOSMOSDAL INDUSTRY (PICK UP & OFF-LOAD), INTO SAMRAND INDUSTRIAL AREA, BACK WITH THE SAME ROUTE TO JOHANNESBURG IN REVERSE.
- 7.1.1.6. JOHANNESBURG PARK CENTRAL TAXI RANK/JACK MINCER (Origin), NORWOOD BUS AND TAXI TERMINAL AT ATHOL AND HAMLIN STREET (Destination) - GPCOJATA0321(1001KS1001L300051464)FROM JOHANNESBURG PARK CENTRAL TAXI RANK/ JACK MINCER TAXI RANK, LEFT INTO TWIST STREET, INTO CLAREDON PLACE, LOUIS BOTHA, TURN LEFT INTO OSBORN DRIVE, TURN RIGHT INTO GRANT AVENUE, PROCEED INTO 6TH AVENUE, TURN RIGHT INTO NORWOOD SHOPPING CENTRE, BACK INTO 6TH AVENUE, TURN RIGHT INTO HAMLIN EXTENSION, TURN INTO BUS AND TAXI TERMINAL AT ATHOL ROAD, BACK INTO HAMLIN STREET, TURN RIGHT INTO SCOTTS STREET (OFF-LOAD & PICK UP PASSENGERS), BACK INTO HAMLIN STREET, INTO BUS & TAXI TERMINAL AND RETURN VIA THE SAME ROUTE IN REVERSE.
- 7.1.1.7. JOHANNESBURG PARK CENTRAL TAXI RANK/JACK MINCER (Origin), MODDERFONTEIN BUS AND TAXI TERMINUS (Destination) - GPCOJATA0322(1001KS1001L400051465)FROM JOHANNESBURG PARK CENTRAL TAXI RANK/ JACK MINCER, TURN LEFT INTO TWIST STREET AND TURN RIGHT INTO CLARENDON PLACE JOINING LOUIS BOTHA AVENUE. PROCEEDING TO ORANGE GROVE AND RIGHT INTO DUNNATOR STREET, LEFT INTO HATHORN STREET STRAIGHT INTO GEORGE AVENUE AND RIGHT INTO CLUB STREET, RIGHT INTO 8TH AVENUE, RIGHT INTO 4TH STREET, TURN LEFT INTO VAN RIEBEECK IN EDENVALE AND PROCEED WITH VAN RIEBEECK STREET, TURN RIGHT INTO GREENSTONE SHOPPING CENTRE, BACK INTO EDENVALE ROAD THEN PROCEED LONGMEADOW BUSSINESS PARK (OFF-LOAD AND LOAD PASSENGERS AT EAST CIRCLE), TURN LEFT INTO MODDERFONTEIN ROAD, (R25), CURVE LEFT INTO JOHANNESBURG ROAD, PROCEEDING INTO CANRENARY STREET, LEFT HIGH STREET, LEFT AGAIN INTO BLOEMFONTEIN AVENUE, UP TO MODDERFONTEIN BUS AND TAXI TERMINUS.

RETURN JOURNEY: BACK INTO BLOEFONTEIN AVENUE, INTO GEORGE STREET, RIGHT INTO MODDERFONTEIN ROAD (R25) CIRCLE, INTO FOUNDERS VIEW BUSINESS INDUSTRY, BACK INTO MODDERFONTEIN ROAD (R25) INTO THE SAME ROUTE DESCRIBED ABOVE TO JOHANNESBURG.

7.1.1.8. JOHANNESBURG PARK CENTRAL TAXI RANK/JACK MINCER (Origin), FOURWAYS SHOPPING CENTRE MAIN TAXI RANK (Destination) - GPCOJATA0338(1001KS1001LE00051466)FROM JOHANNESBURG PARK CENTRAL TAXI RANK/ JACK MINCER, TURN LEFT INTO TWIST STREET, TURN RIGHT INTO CLAREDON PLACE, PROCEED TO LOUIS BOTHA AVENUE, TURN LEFT INTO HOUGHTON DRIVE, PROCEED TO JOE SLOVO DRIVE, INTO N1 NORTH, PROCEED TO BEN SCHOEMAN INTO ROODEPOORT HIGHWAY, TURN LEFT R511 WILLIAM NICOL DRIVE, TURN SLOWNS SHOPPING CENTER, BACK INTO WILLIAM NICOL, LEFT INTO KING FISCHER STREET, INTO DOUGLASDALE SHOPPING CENTRE, BACK INTO WILLIAM NICOL, TURN RIGHT INTO MONTE CASINO BULARVARD, INTO TAXI RANK AT MONTE CASINO (OFF-LOADING & PICK UP PASSENGERS), TURN LEFT INTO WITTENKOPEN ROAD, RIGHT INTO PINELOPE STREET, INTO FOURWAYS CROSSING SHOPPING CENTRE, LEFT INTO WILLIAM NICOL, INTO GRAIGAVON STREET, INTO FOURWAY SHOPPING CENTRE (OFF-LOADING PASSENGERS), PROCEED TO ROOS STREET, TURN RIGHT INTO URANIUM STREET, RIGHT INTO LONEHILL BULAVARD INTO LONHILLE SHOPPING CENTRE, INTO TAXI LOADING BAY,

RETURN JOURNEY:

TURN RIGHT INTO LONEHILLE BOULEVARD, TURN LEFT INTO MAIN ROAD LEFT INTO ZINNIA ROAD INTO CASTLE KAYALAMI. BACK INTO MAIN ROAD. TURN RIGHT INTO WITKOPPEN ROAD, RIGHT INTO WILLIAM NICOL, AND LEFT INTO GRAIGAVON INTO FOURWAYS TAXI RANK. BACK TO JOHANNESBURG USING THE SAME ROUTE.

- 7.1.1.9. JOHANNESBURG PARK CENTRAL TAXI RANK/JACK MINCER (Origin), SANDTON MAIN TAXI RANK @ 5TH STREET (Destination) - GPCOJATA0328(1001KS1001KU00051467)FROM JOHANNESBURG PARK CENTRAL TAXI RANK/ JACK MINCER, TURN LEFT INTO TWIST, TURN RIGHT INTO CLARENDEN PLACE, PROCEED TO LOUIS BOTHA AVENUE, LEFT INTO HOUGHTON DRIVE INTO JOE SLOVO DRIVE, TURN RIGHT INTO NEWTON ROAD, TURN LEFT WEST STREET, PROCEED STRAIGHT INTO CENTRAL STREET. TURN RIGHT INTO PRETORIA STREET VIA OAKLANDS, LEFT INTO KRUGER STREET, TURN LEFT INTO ATHOL OAKLANDS ROADS VIA BERNAM, TURN LEFT INTO CENTRAL AVENUE, TURN RIGHT INTO RIVONIA ROAD. LEFT INTO SANDTON TAXI RANK, BACK INTO RIVONIA ROAD, TURN LEFT INTO GRAYSTON DRIVE, TURN RIGHT INTO 11TH STREET IN BENMORE. VIA PARKMORE BUS AND TAXI TERMINAL, PROCEED TO PARKMORE GARDERNS, TURN RIGHT INTO OLYMPIA AVENUE, PROCEED INTO COLERAINE DRIVE TURN LEFT INTO BALLYCLARE DRIVE, RIGHT INTO RIVER CLUB SHOPPING CETRE, LFET INTO COLERAINE DRIVE, TURN LEFT INTO SUMMIT DRIVE INTO RIVERSIDE SHOPING CENTRE, BACK INTO BRYNSTON DRIVE, BACK INTO SUMMIT DRIVE VIA MORNING SHOPPING CENTRE, PROCEED TO MORNING SIDE MANOR, BACK INTO RIVONIA ROAD, RIGHT INTO RIVONIA BOULERVARD, LEFT INTO 12TH STREET, PETER VALE BACK INTO RIVONIA ROAD, LEFT INTO WITKOPEN, R564, LEFT INTO CAMBRIDGE BUSINESS PARK, INTO CAMBRIDGE ROAD INTO PETER VALE, TURN RIGHT INTO PAULSHOF PROCEED TO UMHLANGA AVENUE, LEFT INTO WITKOPEN ROAD(R564), LEFT INTO RIVONIA ROAD, PROCEED TO LEEUKOP GOLF COURSE.RETURN TO LEEUKOP ROAD INTO THE SHOPPING CENTER, INTO RIVONIA ROAD, LEFT INTO WITKOPEN, LEFT INTO NANYUKI ROAD INT SUNNINGHILL BUSINNES PARK, BACK INTO NANYUKI ROAD INTO BOLLING AVENUE, INTO GALOR MANOR, RIGHT INTO GALOR MANOR SHOPPING CENTER, BACK INTO BOLLING ROAD, STRAIGHT INTO KRAMER VILLE CBD AREA, PROCEED TO CATHRINE STREET, INTO 5TH STREET TAXI RANK IN SANDTON.
- 7.1.1.1 JOHANNESBURG PARK CENTRAL TAXI RANK/JACK MINCER (Origin), JABULA MAIN TAXI RANK IN EDENVALE (Destination) - GPCOJATA0334(1001KS1001LB10051468)FROM JOHNNESBURG PARK CENTRAL TAXI RANK, TURN LEFT INTO TWIST STREET, TURN RIGHT INTO CLARENDON PLACE, PROCEED TO LOUIS BOTHA, TURN RIGHT INTO 7TH STR, LEFT INTO 9TH, RIGHT INTO 8TH AVENUE, PROCEED TO CLUB STR PROCEED INTO LINKSFIELD ROAD VIA GLENDOWER, INTO 8TH AVENUE, RIGHT INTO 4TH STREET, RIGHT INTO VAN RIEBECK AVENUE (OFF-LOAD AT EDENMALL RANK) BACK INTO VAN RIEBECK STREET (OFF-LOADING AT EASTLEIGH), BACK INTO EDENVALE ROAD, RIGHT INTO GREENSTONE SHOPPING CENTRE, BACK INTO EDENVALE ROAD INTO LONG MEADOW CIRCLE, BACK INTO EDENVALE ROAD, INTO VAN RIEBECK STREET, RIGHT INTO 7TH STREET, PROCEED INTO JABULA TAXI RANK IN EDENVALE.

RETURN: FROM 7TH STREET, TURN RIGHT INTO POTGIETER STREET, USING THE SAME ROUTE AS ABOVE IN REVERSE.

- 7.1.1.1 MIDRAND MAIN TAXI RANK @ HALFWAY HOUSE (Origin), BELLE OMBRE BUS AND TAXI TERMINUS (Destination) -GPCOJATA0307(1001KN1001KK10051469)FROM MIDRAND MAIN TAXI RANK, TURN RIGHT INTO MAIN STREET, TURN RIGHT INTO PRETORIA MAIN ROAD, TURN RIGHT INTO BRAKFONTEIN ROAD, PROCEED TO HIGHVELD CBD AREA, BACK INTO OLD JOHANNESBURG ROAD, TURN RIGHT INTO ROOIHUISKRAAL INTO THE SHOPPING COMPLEX, BACK INTO OLD JOHANNESBURG ROAD, VIA VALHALLA, PROCEED TO VOORTREKKER HOOGTE, INTO POTGIETER STREET, INTO BELLE OMBRE TAXI AND BUS TERMINALS. RETURN JOURNEY INTO SCHUBART STREET INTO THE SAME ROUTE DESCRIBED ABOVE.
- 7.1.1.1 MIDRAND MAIN TAXI RANK @ HALFWAY HOUSE (Origin), RIET-GAT TAXI RANK (MABOPANE) (Destination) -GPCOJATA0333(1001KN1001KJ10051470)FROM MIDRAND TAXI RANK, LOAD, TURN RIGHT INTO SOUTH STREET, tURN RIGHT INTO OLD PRETORIA MAIN ROAD, PROCEED STRAIGHT INTO VALLALA VOORTREKKER HOOGTER, PROCEED STRAIGHT INTO POTGIETER STREET, TURN LEFT BLOED STREET, TURN RIGHT INTO DF MALAN DRIVE WEST, TURN LEFT INTO R80 (MABOPANE HIGHWAY), PROCEED AND TURN LEFT INTO MABOPANE STATION REITGAT TAXI RANK, DROP OFF AND LOAD
- 7.1.1.1 RANDBURG MALL TAXI RANK @ JAN SMUTS & HENDRICK VERWOERD DRIVE (Origin), JOHANNESBURG PARK CENTRAL TAXI RANK/JACK MINCER (Destination) GPCOJATA0340(1001L81001KS00051471)FROM RANDBURG

MALL TAXI RANK AT JAN SMUTS AND HENDRICK VERWOERD AVENUES, TURN RIGHT INTO JAN SMUTS AVENUE, LEFT INTO WELLS AVENUE, PROCEED INTO MAIN AVENUE, RIGHT INTO 4TH AVENUE, PROCEED INTO 7TH AVENUE, LEFT INTO NEW TOWN AVENUE, VIA KILLARNEY, RIGHT INTO JOE SLOVO DRIVE, PROCEED INTO HOUGHTON DRIVE, RIGHT INTO LOUIS BOTHA AVENUE, TURN LEFT INTO CLAIM STREET, TURN RIGHT INTO PLEIN STREET INTO JACK MINCER/PARK CENTRAL TAXI RANK.

RETURN JOURNEY: LEFT INTO TWIST STREET, RIGHT INTO CLAREDON PLACE, THEN FOLLOW THE ROUTE AS ABOVE.

7.1.1.1 SANDTON MAIN TAXI RANK @ 5TH STREET (Origin), BELLE OMBRE BUS AND TAXI TERMINUS (Destination) -GPCOJATA0311(1001KU1001KK10051472)FROM SANDTON MAIN TAXI RANK AT 5TH STREET, INTO KATHRINE STREET TURN RIGHT INTO MARLBORO DRIVE, TURN LEFT INTO N1 NORTH PROCEED INTO POTGIETER STREET, INTO BELLE OMBRE TAXI AND BUS AND TERMINALS.

RETURN JOURNEY : INTO SCHUBART AND INTO N1 NO SOUTH, TURN LEFT INTO ROODEPOORT HIGHWAY, TURN LEFT INTO RIVONIA OFF-RAMP INTO RIVONIA ROAD VIA RIVONIA MORNING SIDE , TURN RIGHT INTO SANDTON TAXI RANK.

7.1.1.1 ALEXANDRA MAIN TAXI RANK @ 15TH AVENUE (Origin), EASTGATE MAIN TAXI RANK @ THE SHOPPING CENTRE (Destination) - GPCOJATA0336(1001KI1001LD10051473)STARTING FROM ALEXANDRA MAIN TAXI RANK AT 15TH AVENUE TAXI RANK, TURN RIGHT INTO ROOSEVELDT, RIGHT INTO WATT STREET, INTO PAN AFRICA TAXI RANK, LEFT INTO 3RD STREET, RIGHT INTO WATT STREET, LEFT INTO MAIN PRETORIA ROAD, PROCEED TO LOUIS BOTHA AVENUE, LEFT INTO ATHOL AVENUE, PROCEED LEFT INTO FREDERICK STREET. PROCEED INTO FRIEDLAND AVENUE, INTO QUEENS STREET, LEFT INTO CUMBERLAND ROAD, PROCEED INTO BRADFORD ROAD, LEFT INTO BEDFORDVIEW SHOPPING COMPLEX, BACK INTO CUMBERLAND ROAD, LEFT INTO BEDFORDVIEW SHOPPING COMPLEX, BACK INTO CUMBERLAND ROAD, LEFT INTO STREET NTO MARATHON STREET, RIGHT INTO JULES STREET, TURN LEFT INTO IST STREET JOIN MAIN REEF ROAD, LEFT INTO LOWER GERMISTON ROAD, BACK TO MAIN REEF ROAD, USING THE SAME ROUTES UP TO EASTGATE TAXI RANK.

RETURN JOURNEY: USING THE SAME ROUTE TO PAN AFRICA TAXI RANK, LEFT INTO 2ND STREET, PROCEED TO SELBOURNE, LEFT INTO 12TH AVENUE, RIGHT INTO SELBOURNE NORTH, RIGHT INTO 15TH AVENUE, LEFT INTO SELBOURNE, RIGHT INTO 18TH AVENUE VIA EASTBANK, VIA FAR EASTBANK, RIGHT INTO FAR EASTBANK DRIVE, LEFT INTO SA AVENUE, PROCEED TO SA CRESCENT INTO TSUTSUMANI VILLAGE, BACK INTO TAXI RANK @ 15TH AVENUE

7.1.1.1 ALEXANDRA MAIN TAXI RANK @ 15TH AVENUE (Origin), RANDBURG MAIN TAXI RANK @ HOMESTEAD AND HENDRICK VERWOERD DRIVE (Destination) - GPCOJATA0330(1001KI1001LA00051474)FROM 15TH AVENUE TAXI RANK, TURN RIGHT INTO ROOSEVELT, TURN RIGHT WATT STREET, INTO PAN AFRICA TAXI RANK, LEFT INTO 3RD STREET, RIGHT INTO WATT, LEFT INTO MAIN PRETORIA ROAD, TURN RIGHT ARKWRIGHT ROAD, PROCEED INTO KATHRINE STREET, PROCEED TO GRAYSTON DRIVE, TURN RIGHT INTO SANDTON DRIVE, TURN RIGHT INTO WILLIAM NICO, TURN LEFT REPUBLIC ROAD, TURN RIGHT JAN SMUTS AVENUE, LEFT INTO RANDBURG MALL TAXI RANK(OFF-LOAD & PICK- UP), LEFT INTO JAN SMUTS AVENUE, RIGHT INTO HENDRICK VERWOERD DRIVE, LEFT INTO HOMESTEAD TAXI RANK

RETURN: TURN LEFT INTO HENDRIK VERWORED DRIVE, RIGHT INTO PETER PLACE, LEFT INTO THE SHOPPING CENTER, RETURN TO HENDRIK VERWOERD DRIVE, LEFT INTO JAN SMUTS, RIGHT INTO RANBURG MALL TAXI RANK, PICK-UP, TRAVEL BACK WITH THE SAME ROUTE AS ABOVE.

7.1.1.1 ALEXANDRA MAIN TAXI RANK @ 15TH AVENUE (Origin), MIDRAND MAIN TAXI RANK @ HALFWAY HOUSE (Destination) - GPCOJATA0337(1001KI1001KN00051475)FROM ALEXANDRA MAIN TAXI RANK @ 15TH AVENUE, RIGHT INTO ROOSEVELDT STREET, RIGHT INTO WATT STREET, INTO PAN AFRICA TAXI RANK, LEFT INTO 3RD STREET, RIGHT INTO WATT STREET, RIGHT INTO PRETORIA MAIN ROAD,VIA KELVIN, LEFT INTO ALLANDALE ROAD, RIGHT INTO PRETORIA MAIN ROAD, RIGHT INTO PRETORIA MAIN STREET AT MIDRAND MAIN TAXI RANK (OFF-LOAD), BACK TO MAIN STREET, RIGHT INTO OLD PRETORIA ROAD, RIGHT INTO GRAND CENTRAL (OFF-LOAD), BACK TO MAIN STREET, RIGHT INTO OLD PRETORIA ROAD, RIGHT INTO GRAND CENTRAL (OFF-LOAD PASSENGERS), BACK TO PRETORIA MAIN ROAD, LEFT INTO COOPERATE PARK, BACK TO MAIN PRETORIA ROAD, INTO COOPERATE PARK NORTH, RETURN TO MAIN PRETORIA ROAD, RIGHT INTO OLIFANTS ROAD, LEFT INTO LEVER ROAD IN NOORDWYK, LEFT INTO VODA WORLD, LEFT INTO LE ROUX AVENUE, PROCEED TO CRESWALD STREET, PROCEED TO MIDWAY SHOPPING CENTRE, PROCEED VORNA VALLEY, BACK TO LEVER ROAD, INTO LE ROUX TO HALFWAY HOUSE MAIN TAXI RANK IN MIDRAND.

RETURN JOURNEY: AS DESCRIBED ABOVE IN REVERSE.

7.1.1.1 ALEXANDRA MAIN TAXI RANK @ 15TH AVENUE (Origin), JOHANNESBURG PARK CENTRAL TAXI RANK/JACK MINCER (Destination) - GPCOJATA0326(1001KI1001KS00051476)FROM ALEXANDRA MAIN TAXI RANK @ 15TH

AVENUE, RIGHT INTO ROOSEVELDT, RIGHT INTO WATT STREET INTO PAN AFRICA TAXI RANK, LEFT INTO 3RD STREET, RIGHT INTO WATT STREET, LEFT INTO MAIN PRETORIA ROAD PROCEED INTO LOUIS BOTHA AVENUE VIA BALFOUR SHOPPING CENTRE VIA ORANGE GROVE VIA YEOVILLE PROCEED TO CLAREDON PLACE PROCEED TO KLEIN STREET, LEFT INTO BREE STREET, LEFT INTO TWIST STREET INTO JACK MINCER/PARK CENTRAL TAXI RANK.

RETURN JOURNEY: TURN LEFT INTO TWIST INTO CLAREDON PLACE THEN USE THE SAME ROUTE AS ABOVE.

ALTERNATIVE RETURN JOURNEY:

FROM JACK MINCER, LEFT INTO TWIST, TURN RIGHT INTO CLAREDON PLACE, PROCEED TO LOUIS BOTHA, TURN LEFT INTO HOUGHTON DRIVE, PROCEED TO JOE SLOVO DRIVE, RIGHT INTO N1 SOUTH INTO N1 NORTH, OFF-RAMP INTO GREYSTON DRIVE, TURN RIGHT INTO GREYSTON DRIVE, PROCEED TO RAUTENBACH STREET, LEFT INTO FOX STREET, RIGHT INTO THORA CRESENT, LEFT MAIN PRETORIA ROAD, RIGHT INTO 4TH STREET IN MALBORO, RIGHT INTO 1ST AVENUE, LEFT INTO VASCO DA GAMA, RIGHT INTO 16TH AVENUE, RIGHT INTO SELBOURNE STREET INTO 15 TH AVENUE MAIN TAXI RANK.

7.1.1.1 ALEXANDRA MAIN TAXI RANK @ 15TH AVENUE (Origin), DENVER BUS AND TAXI TERMINUS @ MAIN REEF ROAD (Destination) - GPCOJATA0335(1001KI1001LC10051477)FROM ALEXANDRA MAIN TAXI RANK @ 15TH AVENUE, TURN RIGHT INTO ROOSEVELDT STREET, RIGHT INTO WATT STREET, INTO PAN AFRICA TAXI RANK, LEFT INTO 3RD STREET, RIGHT INTO WATT STREET, INTO MAIN PRETORIA ROAD, PROCEED TO LOUIS BOTHA, TURN , LEFT INTO ACORN AVENUE, LEFT INTO ST PETER ROAD, PROCEED TO BEZUIDENHOUT STREET, PROCEED ECKSTEIN STREET, PROCEED INNES STREET, PROCEED INTO OBSERVATORY AVENUE, JOINING THE CURVE, 5TH STREET, INTO KITCHENER AVENUE, PROCEED TO MARATHON STREET, RIGHT INTO JULES STREET, THEN LEFT INTO 1ST STREET, PROCEED INTO MAIN REEF IN DENVER PROCEED THROUGH TO LOWER GERMISTON(OFF-LOAD AND PICK-UP)

RETURN: USE SAME ROAD UNTIL PAN AFRICA TAXI RANK, LEFT INTO 2ND STREET, PROCEED INTO SELBOURNE, LEFT TO 12TH AVENUE, RIGHT INTO SELBOURNE NORTH, RIGHT INTO 15TH AVENUE, LEFT INTO SELBOURNE, RIGHT TO 18TH AVENUE, LEFT TO ROOSEVELDT VIA EASTBANK, VIA FAR EASTBANK, RIGHT INOT FAR EASTBANK DRIVE, LEFT INTO SOUTH AFRICA CRESCENT IN TSUTSUMANI VILLAGE. BACK TO TAXI RANK IN 15TH AVENUE.

7.1.1.2 ALEXANDRA MAIN TAXI RANK @ 15TH AVENUE (Origin), NATALSPRUIT HOSPITAL TAXI RANK IN KATLEHONG (Destination) - GPCOJATA0323(1001KI1001L510051478)FROM ALEXANDRA MAIN TAXI RANK @ 15TH AVENUE, TURN RIGHT INTO ROOSEVELT, TURN RIGHT INTO WATT STREET, TURN LEFT INTO 2ND STREET, TURN INTO PAN AFRICA TAXI RANK, TURN LEFT INTO LONDON ROAD, TURN RIGHT INTO CANNING ROAD, INTO MAIN ROAD THEN PROCEED TO WORDSWORTH ROAD, TURN LEFT INTO MODDERFONTEIN ROAD, LEFT INTO N3, LEFT INTO R103, INTO REEF ROAD, INTO MASAKHANE STREET, INTO KGOTSO STREET, RIGHT INTO NATALSPRUIT TAXI RANK IN KATLEHONG.

RETURN JOURNEY: FROM KATLEHONG WITH THE SAME ROUTE UP TO PAN AFRICA TAXI RANK, LEFT INTO SECOND STREET, RIGHT INTO SELBOURNE STREET, LEFT INTO 12TH AVENUE, RIGHT INTO SELBOURNE NORTH, RIGHT INTO 15TH AVENUE, LEFT INTO SELBOURNE, RIGHT INTO 18TH AVENUE, LEFT INTO ROOSEVELDT VIA FAR EASTBANK, RIGHT INTO FAR EASTBANK DRIVE, LEFT INTO AFRICA STREET, INTO SOUTH AFIRICA CRESCENT INTO TSUTSUMANI VILLAGE AND RETURN TO 15TH AVENUE TAXI RANK.

- 7.1.1.2 ALEXANDRA MAIN TAXI RANK @ 15TH AVENUE (Origin), KEMPTON PARK STATION TAXI RANK (Destination) -GPCOJATA0309(1001KI1001K610051479)FROM ALEXANDRA MAIN TAXI RANK AT 15TH AVENUE, TURN RIGHT INTO ROOSEVELT ROAD, RIGHT INTO WATT STREET, INTO PAN AFRICA TAXI RANK, RIGHT INTO 2ND STREET, TURN LEFT INTO LONDON ROAD, RIGHT INTO CANNING ROAD, PROCEED INTO MAIN ROAD, PROCEED INTO WORDSWORTH ROAD, TURN LEFT INTO MODDERFONTEIN ROAD, CURVE RIGHT INTO JOHANNESBURG ROAD, PROCEED INTO CENTENARY ROAD, LEFT INTO HIGH STREET, LEFT INTO BLOEMFONTEIN AVENUE, INTO BUS AND TAXI TERMINALS IN MODDERFONTEIN, RETURN BACK INTO BLOEMFONTIEN AVENUE, VIA HIGH STREET, VIA FOUNDERS VIEW (DROP OFF & PICK UP) LEFT INTO (R25) KEMPTON PARK PROCEED TO (M39) KEMPTON PARK, TURN LEFT INTO C.R. SWART STREET, TURN RIGHT INTO PRETORIA ROAD, TURN RIGHT INTO KEMPTON PARK TAXI RANK AND BACK, RETURN THE SAME ROUTE IN REVERSE.
- 7.1.1.2 ALEXANDRA MAIN TAXI RANK @ 15TH AVENUE (Origin), CRADOCK MAIN TAXI RANK IN ROSEBANK (Destination) - GPCOJATA0320(1001KI1001L200051480)FROM ALEXANDRA MAIN TAXI RANK AT 15TH AVENUE, TURN RIGHT INTO ROOSEVELDT, RIGHT INTO WATT STREET, INTO PAN AFRICA TAXI RANK, LEFT INTO 3RD STREET, RIGHT INTO WATT STREET, LEFT INTO MAIN PRETORIA STREET, PROCEED IN LOUIS BOTHA AVENUE, RIGHT

INTO CORLETTE DRIVE, LEFT INTO OXFORD ROAD, RIGHT INTO JELLICO STREET, LEFT INTO JAN SMUTS AVENUE, LEFT INTO BOLTON DRIVE, LEFT INTO OXFORD ROAD, TURN LEFT INTO BIERMAN ROAD, RIGHT INTO CRADOCK TAXI RANK IN ROSEBANK AND RETURN SAME ROUTE IN REVERSE.

- 7.1.1.2 ALEXANDRA MAIN TAXI RANK @ 15TH AVENUE (Origin), GATEWAY/CENTURION MAIN TAXI RANK (Destination) -GPCOJATA0304(1001KI1001KM10051481)FROM ALEXANDRA MAIN TAXI RANK AT 15TH AVENUE, TURN RIGHT INTO ROOSEVELDT, TURN LEFT INTO WATT STREET, VIA PAN AFRICA TAXI RANK, TURN RIGHT INTO MAIN PRETORIA ROAD VIA HALFWAY HOUSE TAXI RANK TURN INTO MAIN PRETORIA ROAD, TURN RIGHT INTO BRAKFONTEIN ROAD OFF-LOAD PROCEED INTO HIGHVELD CBD AREA, BACK INTO OLD JOHANESSBURG ROAD, TURN RIGHT INTO ROOIHUISKRAAL AVENUE, TURN INTO SHOPPING COMPLEX IN CENTURION, BACK TO OLD JOHANNESBURG ROAD TURN RIGHT INTO AT VICKI DRIVE CICULAR), BACK TO SAREL BAARD STREET (M25), BACK TO OLD JOHANESSBURG ROAD (101), RIGHT INTO LENCHEN-AVENUE, PROCEED INTO LENCHEN-AVENUE NORTH, INTO SUID STREET, LEFT INTO THE EXISTING TAXI RANK IN CENTURION AND RETURN VIA THE SAME ROUTE IN REVERSE.
- 7.1.1.2 ALEXANDRA MAIN TAXI RANK @ 15TH AVENUE (Origin), CRAIGHALL PARK TEMPORARY ALLOCATED TAXI RANK (Destination) - GPCOJATA0316(1001KI1001KZ00051482)FROM ALEXANDRA MAIN TAXI RANK AT 15TH AVENUE, TURN RIGHT ROOSEVELT, RIGHT INTO WATT STREET,INTO PAN AFRICA TAXI RANK, LEFT INT 3RD STREET TURN RIGHT INTO WATT STREET, LEFT INTO PRETORIA MAIN ROAD, PROCEED TO LOUIS BOTHA AVENUE, TURN RIGHT INTO CORLETT DRIVE, TURN LEFT INTO OXFORD, TURN RIGHT INTO JELLICOE, TURN RIGHT INTO JAN SMUTS AVENUE, TURN LEFT INTO CORNRAD DRIVE, TURN LEFT INTO BARKSTON, TURN BACK AT THE PINEGORIE POST OFFICE INTO CORNARD DRIVE, TURN LEFT INTO JAN SMUTS AVENUE, TURN LEFT INTO RANDBURG TAXI MALL.

RETURN JOURNEY: RIGHT INTO JAN SMUTS, LEFT INTO BOMBAS STREET, LEFT INTO OXFORD ROAD, RIGHT INTO CORLETT DRIVE, LEFT INTO LOUIS BOTHA AVENUE, INTO MAIN PRETORIA ROAD, LEFT INTO WATT STREET VIA PAN AFRICA TAXI RANK, LEFT INTO 2ND STREET INTO SELBOURNE, LEFT INTO 12TH AVENUE, RIGHT INTO SELBOURNE NORTH, RIGHT INTO 15TH AVENUE, LEFT INTO SELBOURNE RIGHT INTO 18TH AVENUE, LEFT INTO ROOSEVELDT, VIA EASTBANK, VIA FAR EASTBANK, RIGHT INTO EASTBANK DRIVE, LEFT INTO SOUTH AFRICA, INTO TSUTSUMANI VILLAGE, TRAVEL BACK USING SAME ROUTE TO 15TH AVENUE TAXI RANK

7.1.1.2 ALEXANDRA MAIN TAXI RANK @ 15TH AVENUE (Origin), ALEXANDRA LOCAL OPERATIONS (Destination) -GPCOJATA0327(1001KI1001L900051483)FROM ALEXANDRA MAIN TAXI RANK AT 15TH AVENUE ALEXANDRA VIA THE FOLLOWING ROUTES TO PAN AFRICA: SELBOURNE STREET, INTO JOE NHLANHLA STREET, VASCO DA GAM, MALBORO, ROOSEVELT, EASTBANK, TSUTSUMANI VILLAGE AND LONDON ROAD, AND BACK INTO THE RANK AT 15TH AVENUE RANK, IN REVERSE.

7.1.1.2 ALEXANDRA MAIN TAXI RANK @ 15TH AVENUE (Origin), JOHANNESBURG TEMPORARY ALLOCATED TAXI RANK @ CNR ALBERT & DELVERS STREET (Destination) - GPCOJATA0324(1001KI1001L600051484)FROM ALEXANDRA MAIN TAXI RANK AT 15TH AVENUE, RIGHT INTO ROOSEVELDT STREET, RIGHT INTO WATT STREET INTO PAN AFRICA TAXI RANK, LEFT INTO 3RD STREET, RIGHT INTO WATT STREET, LEFT INTO MAIN PRETORIA ROAD, PROCEED TO LOUIS BOTHA AVENUE, PROCEED TO CLARENDON PLACE, PROCEED TO KLEIN STREET, PROCEED INTO VON WILLIEGH STREET, LEFT INTO JOHANNESBURG TEMPOARY ALLOCATED TAXI RANK @ CORNER OF ALBERT AND DELVERS STREET).

RETURN JOURNEY, WITH THE SAME ROUTE UP TO PAN AFRICA TAXI RANK, LEFT INTO 2ND STREET, PROCEED TO SELBOURNE STREET, LEFT INTO 12TH AVENUE, RIGHT INTO SELBOURNE NORTH, RIGHT INTO 15TH AVENUE, LEFT INTO SELBOURNE, RIGHT INTO 18TH AVENUE, LEFT INTO ROOSEVELDT VIA EASTBANK, FAR EASTBANK, RIGHT INTO FAR EASTBANK DRIVE, LEFT INTO SOUTH AFRICA CRESCENT IN TSUTSUMANI VILLAGE, BACK USING SAME ROUTE TO 15TH AVENUE TAXI RANK.

7.1.1.2 ALEXANDRA MAIN TAXI RANK @ 15TH AVENUE (Origin), SANDTON MAIN TAXI RANK @ 5TH STREET (Destination) - GPCOJATA0331(1001KI1001KU00051436)FROM ALEXANDRA MAIN TAXI RANK @ 15TH AVENUE, TURN RIGHT INTO ROOSEVELDT, RIGHT INTO WATT STREET, INTO PAN AFRICA TAXI RANK, LEFT INTO 3RD STREET, TURN RIGHT INTO WATT STREET, LEFT INTO MAIN PRETORIA ROAD, TURN RIGHT ARKWRITE ROAD, PROCEED TO GRAYSTON DRIVE, TURN LEFT INTO KATHERINE STREET, TURN RIGHT INTO 5TH STREET TAXI RANK, LEFT INTO RIVONIA ROAD, TURN LEFT INTO WEST STREET, LEFT INTO GRAYSTON DRIVE, TURN RIGHT INTO 11TH AVENUE IN BENMORE, PROCEED INTO PARKMORE BUS TAXI TERMINALS, PROCEED TO PARKMORE GARDEN, TURN RIGHT INTO OLYMPIA AVENUE, PROCEED INTO CALORAIN DRIVE, TURN LEFT INTO BALLYCLARE DRIVE, RIGHT INTO RIVER CLUB SHOPPING CEBTRE, BACK INTO COLORANE DRIVE, LEFT INTO SUMMIT DRIVE, INTO BRYANSTON, TURN RIGHT INTO RIVERSIDE SHOPPING CENTRE, BACK INTO BRYNSTON DRIVE, INTO BRYNSTON SHOPPING CENTRE, BACK INTO BRYSTON DRIVE, INTO SUMMIT DIVE, INTO MORNING SIDE SHOPPING CENTRE, LEFT INTO RIVONIA ROAD VI AMORNING SIDE MANOR, INO RIVONIA BOULEVARD, BACK TO RIVONIA ROAD, LEFT INTO 12TH AVENUE, INTO PETERVALE SHOPPING CETRE, BACK INTO RIVONIA ROAD, LEFT INTO WITKOPEN ROAD, TURN RIGHT INTO PAULSHOF, BACK INTO WITKOPEN ROAD, TURN LEFT IN WILLIAM NICOL INOT MONTECASINO BOULEVARD, BACK IN WILLIAM NICOL DRIVE, VIA SLOWNS SHOPPING CENTER, BACK INTO WILLIAM NICOL, LEFT INTO KING FISHER STREET, PROCEED INTO DOUGLAS SHOPPING CENTRE, BACK INTO WILLIAM NICOL, LEFT INTO FOURWAY SHOPPING CENTRE, BACK INTO WILLIAM NICOL, LEFT INTO FOURWAY SHOPPING CENTRE, BACK INTO WILLIAM NICOL, LEFT INTO FOURWAY SHOPPING CENTRE, BACK INTO WILLIAM NICOL, LEFT INTO FOURWAY SHOPPING CENTRE, BACK INTO WILLIAM NICOL VIA FOURWAYS GARDEN VIA LONEHILL SHOPPING CENTRE, BACK INTO MAIN ROAD, LEFT INTO WITKOPEN, LEFT INTO SUNNINGHILL BUSINESS PARK, TURN BACK WITH NANYUKA STREET INTO BOWLING STREET INTO GALOR MANOR SHOPPING CENTRE, LEFT INTO KELVIN DRIVE, INTO WOODMEAD SHOPPING CENTRE, LEFT INTO MAIN PRETORIA ROAD, INTO GINTO WOODMEAD SHOPPING CENTRE, LEFT INTO MAIN PRETORIA ROAD, INTO GINTO WOODMEAD SHOPPING CENTRE, LEFT INTO MAIN PRETORIA ROAD, INTO GINTO, INTO BARKLEY SHOPPING CENTRE, INTO KELVIN SHOPPING CENTRE, BACK INTO MAIN PRETORIA, INTO WOODLANDS DRIVE, LEFT INTO BOWLING STREET, INTO KRAMERVILLE CBD AREA, INTO CATHRINE STREET, RIGHT INTO 5TH STREET TAXI RANK


RETURN WITH THE SAME ROUTE AS ABOVE IN REVERSE

- 7.1.1.2 ALEXANDRA MAIN TAXI RANK @ 15TH AVENUE (Origin), REEDS SHOPPING CENTRE IN ROOIHUISKRAAL (Destination) - GPCOJATA0303(1001KI1001KL10051454)FROM ALEXANDRA MAIN TAXI RANK AT 15TH AVENUE, TURN RIGHT INTO ROOSEVELT, TURN LEFT INTO WATT STREET VIA PAN AFRICA TAXI RANK, BACK INTO WATT STREET, TURN RIGHT INTO MAIN PRETORIA ROAD, TURN LEFT INTO MALBORO AVENUE, TURN RIGHT INTO N1 NORTH, TURN LEFT INTO ROOI HUISKRAAL OFF RAMP (121) OLD JOHANNESBURG ROAD (R101), TURN LEFT INTO UITSIG AVENUE, TURN LEFT INTO ROOI HUISKRAAL AVENUE, THE REEDS MALL TAXI RANK AND RETURN VIA THE SAME ROUTE IN REVERSE.
- 7.1.1.2 MIDRAND MAIN TAXI RANK @ HALFWAY HOUSE (Origin), CENTURION TAXI RANK (Destination) -GPCOJATA0305(1001KN1001KT10051455)FROM HALFWAY TAXI RANK, RIGHT INTO OLD PRETORIA MAIN ROAD , RIGHT INTO BRAKFONTEIN ROAD, BACK INTO OLD JOHANNESBURG ROAD (R101), RIGHT INTO ROOIHUISKRAAL AVENUE INTO SHOPPING CENTRE , BACK INTO OLD JOHANNESBURG ROAD, RIGHT INTO SAREL BAARD STREET (M25), DROP OFF AND PICK UP AT VICKI DRIVE (CICULAR), BACK INTO SAREL STREET (M25), RIGHT INTO OLD JOHANNESBURG ROAD (R101), RIGHT INTO LENCHEN-AVENUE, PROCCED INTO LENCHEN-AVENUE NORTH, PROCEED INTO SUID STREET, LEFT INTO THE BUS AND TAXI TERMINAL IN CENTURION AND RETURN VIA THE SAME ROUTE IN REVERSE.
- 7.1.1.3 JOHANNESBURG PARK CENTRAL TAXI RANK/JACK MINCER (Origin), LIMBRO PARK BUSINESS CENTRE TEMPORARY ALLOCATED TAXI RANK (Destination) - GPCOJATA0332(1001KS1001KW00051456)FROM JCK MINCER PARK CENTRAL TAXI RANK, TURN LEFT INTO TWIST, TURN RIGHT INTO CLARANDON PLACE, PROCEED INTO LOUI BOTHA AVE, TURN RIGHT INTO HATHON STREET, TURNLEFT INTO JOSEPH STREET, TURN RIGHT INTO ATHOL, TURN LEFT INTO JHB ROAD, TURN LEFT MODDERFONTEIN ROAD, TURN LEFT WORDSWORTH STREET, TURN RIGHT INTO SHAKESPEAR STREET,
- 7.1.1.3 JOHANNESBURG PARK CENTRAL TAXI RANK/JACK MINCER (Origin), RANDBURG MAIN TAXI RANK @ HOMESTEAD ROAD (Destination) - GPCOJATA0325(1001KS1001L700051457)FROM JOHANNESBURG PARK CENTRAL TAXI RANK, LEFT INTO TWIST STREET PROCEED INTO EMPIRE ROAD, RIGHT INTO JAN SMUTS AVENUE, LEFT INTO RANDBURG TAXI RANK (OFF-LOAD), BACK INTO JAN SMUTS, RIGHT INTO HENDRICK VERWOERD DRIVE, LEFT INTO HOMESTEAD TAXI RANK (OFF-LOAD), BACK INTO HENDRICK VERWOERD INTO MAIN ROAD, TURN LEFT INTO WILLIAM NICOL, INTO SLOWNS SHOPPING CENTRE, BACK INTO WILLIAM NICOL, RIGHT INTO PETER PLACE, INTO HOMESTEAD TAXI RANK. RETURN WITH THE SAME ROUTE AS ABOVE
- 7.1.1.3 JOHANNESBURG PARK CENTRAL TAXI RANK/JACK MINCER (Origin), SANDTON MAIN TAXI RANK @ 5TH STREET (Destination) - GPCOJATA0329(1001KS1001KU00051458)FROM JOHANNESBURG PARK CENTRAL TAXI RANK, LEFT INTO TWIST STREET, RIGHT CLARENDON PLACE, PROCEED TO LOUIS BOTHA, LEFT HOUGHTON DRIVE, PROCEED TO JOE SLOVO DRIVE TURN INTO RIGHT 2ND STREET, LEFT INTO WEST STREET, PROCEED INTO CENTRAL STREET, RIGHT INTO KRUGER STREET, LEFT INTO ATHOL OAKLANDS, VIA BERNAM, LEFT INTO CORLETT DRIVE, RIGHT INTO RUDD, VIA ILLOVO, INTO RIVONIA ROAD, LEFT INTO WITKOPPEN, INTO CAMBRIDGE ROAD IN PETERVALE. BACK TO SANDTON MAIN TAXI RANK AT 5TH STREET AND BACK IN THE SAME ROUTE IN REVERSE.

7.1.1.3 ALEXANDRA MAIN TAXI RANK @ 15TH AVENUE (Origin), RIET-GAT TAXI RANK (MABOPANE) (Destination) -

CONTINUES ON PAGE 514 - PART 5

This gazette is also available free online at www.gpwonline.co.za



GPCOJATA0301(1001KI1001KJ10051486)FROM ALEXANDRA MAIN TAXI RANK AT 15TH AVENUE, RIGHT INTO ROOSEVELT, INTO WATT STREET, VIA PAN AFRICA TAXI RANK, BACK TO INTO MAIN PRETORIA ROAD VIA HALFWAY HOUSE INTO OLD JOHANNESBURG ROAD VIA VALHALLA AND VOORTREKKER HOOGTE INTO POTGIETER STREET. TURN LEFT INTO BLOED STREET, TURN RIGHT INTO D.F MALAN DRIVE WEST, LEFT INTO R80, LEFT CURVE AND PROCEED STRAIGHT INTO R80, TURN RIGHT INTO MABOPANE STATION INTO RIET-GAT TAXI RANK, RETURN VIA THE SAME ROUTE IN REVERSE.

- 7.1.1.3 ALEXANDRA MAIN TAXI RANK @ 15TH AVENUE (Origin), BELLE OMBRE BUS AND TAXI TERMINUS (Destination) -GPCOJATA0302(1001KI1001KK10051487)FROM ALEXANDRA MAIN TAXI RANK AT 15TH AVENUE, TURN RIGHT INTO ROOSEVELDT STREET, INTO WATT STREET, VIA PAN AFRICA TAXI RANK, BACK INTO WATT STREET, TURN LEFT INTO MAIN PRETORIA ROAD VIA HALFWAY HOUSE, INTO OLD JOHANESSBURG ROAD VIA VALHALLA, VIA VOORTREKKER HOOGTE INTO POTGIETER STREET, TURN RIGHT INTO SCHUBART STREET, INTO BELLE OMBRE BUS AND TAXI TERMINUS, RETURN VIA SCHUBART STREET, TURN RIGHT INTO STRUBEN STREET, TURN RIGHT INTO POTGIETER STREET AND RETURN VIA THE SAME ROUTE IN REVERSE.
- 7.1.1.3 ALEXANDRA MAIN TAXI RANK @ 15TH AVENUE (Origin), DOORNFONEIN BUS AND TAXI TERMINALS (RANK) (Destination) - GPCOJATA0314(1001KI1001KX00051488)FROM ALEXANDRA MAIN TAXI RANK AT 15TH AVENUE, TURN RIGHT INTO ROOSEVELDT, RIGHT INTO WATT STREET, PROCEED TO PAN AFRICA TAXI RANK TURN LEFT INTO 3RD STREET, TURN RIGHT INTO WATT STREET, TURN LEFT INTO MAIN PRETORIA ROAD PROCEED INTO LOUIS BOTHA AVENUE, TURN LEFT INTO JOE SLOVO DRIVE, LEFT INTO ST ANDREWS STREET, TURN RIGHT INTO BUS AND TAXI TERMINALS IN DOORFONTEIN.

RETURN JOURNEY: TURN RIGHT INTO CHARLES STREET, BACK INTO JOE SLOVO, RETURN JOUNEY AS DESCRIBED ABOVE IN REVERSE.

7.1.1.3 ALEXANDRA MAIN TAXI RANK @ 15TH AVENUE (Origin), SANDRINGHAM MAIN TAXI RANK (Destination) -GPCOJATA0312(1001KI1001KV00051489)FROM ALEXANDRA MAIN TAXI RANK AT 15TH AVENUE, TURN RIGHT INTO ROOSEVELDT, RIGHT INTO WATT STREET, TURN RIGHT INTO PAN AFRICA TAXI RANK, TURN RIGHT INTO 2ND STREET,TURN LEFT INTO JOHANNESBURG ROAD, PROCEED TO PRETORIA ROAD, LEFT INTO MODDERFONTEIN ROAD, PROCEED INTO GEORGE AVENUE, LEFT INTO ANNE STREET, INTO THE SANDRINGHAM MAIN TAXI RANK.

RETURN JOURNEY: SAME AS ROUTE VERIFIED BY KHUTHELE! (* TO BE COPIED AND PASTE)

- 7.1.1.3 ALEXANDRA MAIN TAXI RANK @ 15TH AVENUE (Origin), EDEN MALL MAIN TAXI RANK (EDENVALE) (Destination) - GPCOJATA0308(1001KI1001KQ00051490)FROM ALEXANDRA MAIN TAXI RANK AT 15TH AVENUE, TURN RIGHT INTO ROOSEVELDT, RIGHT INTO WATT STREET, VIA PAN AFRICA TAXI RANK. TURN RIGHT INTO 2NDSTREET, TURN LEFT INTO LONDON ROAD, RIGHT INTO CANNING AVENUE, PROCEED INTO MAIN ROAD, PROCEED INTO WORDSWORTH ROAD, LEFT INTO MODDERFONTEIN ROAD, RIGHT INTO M37 EDENVALE ROAD, LEFT INTO TERRACE ROAD, VIA SHAKA TAXI RANK, BACK INTO TERRACE ROAD, RIGHT INTO COLUMBUS STREET, PROCEED INTO FOUNTAIN ROAD, TURN LEFT INTO EDENVALE ROAD, OFF LOAD AND PICK UP AT EASTELEIGH TAXI RANK. PROCEED INTO EDENVALE ROAD, TURN LEFT INTO VOORTREKKER AVENUE, TURN LEFT INTO EDEN MALL TAXI RANK, TURN LEFT INTO THIRD STREET, RIGHT INTO VAN RIEBEECK AVENUE, IN RETURN USING THE SAME ROUTES INDICATED ABOVE.
- 7.1.1.3 ALEXANDRA MAIN TAXI RANK @ 15TH AVENUE (Origin), KILLARNEY TEMPORARY ALLOCATED TAXI RANK @KILLARNEY AVENUE AND 3RD STREET (Destination) - GPCOJATA0315(1001KI1001KY00051492)FROM ALEXANDRA MAIN TAXI RANK AT 15TH AVENUE, TURN RIGHT INTO ROOSEVELDT, RIGHT INTO WATT STREET, INTO PAN AFRICA TAXI RANK, LEFT INTO 3RD STREET, RIGHT INTO WATT STREET, LEFT INTO MAIN PRETORIA ROAD, PROCEED TO LOUIS BOTHA AVENUE, RIGHT INTO CORLETT DRIVE, LEFT INTO SCOTT STREET, PROCEED TO ATHOL OAKLANDS STREET, RIGHT INTO KRUGER STREEET, RIGHT INTO 17TH STREET, LEFT INTO CENTRE STREET, RIGHT INTO RIVIERA ROAD, LEFT INTO KILLARNEY AVENUE, INTO 3RD STREET AVENUE TAXI RANK.

RETURN JOURNEY: INTO 3TH STREET, INTO KILLARNEY AVENUE INTO 5TH STREET, BECOMES THE SAME AS ABOVE UP TO PAN AFRICA TAXI RANK. OFF-LOAD PASSENGERS THEN TURN LEFT IN 2ND STREET, RIGHT INTO SELBOURNE, LEFT INTO 12TH AVENUE, RIGHT INTO SELBOURNE NORTH, RIGHT INTO 15TH AVENUE, LEFT INTO SELBOURNE, RIGHT INTO 18TH AVENUE, LEFT INTO ROOSEVELDT, RIGHT INTO FAR EASTBANK DRIVE, LEFT INTO SA AVENUE, RIGHT INTO SA CRESCENT INTO TSUTSUNAMI VILLAGE AND RETURN TO 15TH AVENUE TAXI RANK.

7.1.1.3 JOHANNESBURG JACK MINCER TAXI RANK (Origin), QUEENS (Parktown Estate) (Destination) -GPCOJATA0341(1001YI135KIH00058476)FROM JOHANNESBURG PARK CENTRAL / JACK MINCER TAXI RANK,

LOAD, TURN RIGHT INTO TWIST STREET, TURN LEFT INTO CLARENDON PLACE, TURN LEFT INTO BOUNDARY ROAD, TURN LEFT INTO RIDGE ROAD, TURN RIGHT INTO YORK STREET, PROCEED INTO JUBILEE STREET, TURN RIGHT INTO QUEENS STREET, PROCEED TO JOHANNESBURG HOSPITAL TAXI RANK, DROP OFF AND LOAD.

RETURN ROUTE

FROM JOHANNEBSURG HOSPITAL TAXI RANK, LOAD, TURN LEFT INTO JUBILEE STREET, PROCEED AND TURN LEFT INTO RIDGE ROAD, TURN RIGHT INTO BOUNDARY ROAD, TURN RIGHT INTO WILLIES ROAD, TURN LEFT INTO CLAIM STREET, TURN RIGHT INTO PLEIN STREET, PROCEED INTO JOHANNESBURG PARK CENTRAL TAXI RANK, DROP OFF AND LOAD.

7.1.1.4 JOHANNESBURG JACK MINCER TAXI RANK (Origin), Cresta Mall (Beyers Naude Street) (Destination) -GPCOJ(ATA)0348(1001YI1000EL00123462)FROM 15TH AVENUE TAXI RANK, LOAD, PROCEED INTO ROOSEVELT STREET, PROCEED INTO WATT STREET, PROCEED INTO PAN AFRICA TAXI RANK, PROCEED INTO OLD MAIN PRETORIA ROAD, PROCEED INTO LOUIS BOTHA AVENUE, TURN RIGHT INTO CORLETT DRIVE, TURN LEFT INTO OXFORD ROAD, TURN RIGHT INTO JILICOE DRIVE, TURN LEFT INTO JAN SMUTS AVENUE, TURN RIGHT INTO 7TH AVENUE, PROCEED PASS PARKHURST INTO TANA ROAD, TURN RIGHT INTO LINDEN ROAD, PROCEED INTO 3RD AVENUE, PROCEED AND PASS LINDEN, PROCEED INTO REPUBLIC ROAD, TURN LEFT INTO CRESTA SHOPPING CENTER PARKING AND RETURN

1) AOGPGP0110499 2) VL VILAKAZI 7005055770087	3) 11 ANDRIES STR, TROYVILLE, JOHANNESBURG,
2	2001 ALEXANDRA TAXI ASSOCIATION
4) not available New OL6)	5) 1 x 13 (Seating) Gazette Number: GPGWR273(JHB)NEW APPL (30 Mar 2017)

7.1.) Proposed List of Routes

7.1.1.) Minibus taxi-type service

7.1.1.1. ALEXANDRA MAIN TAXI RANK @ 15TH AVENUE (Origin), SANDTON MAIN TAXI RANK @ 5TH STREET (Destination) - GPCOJATA0331(1001KI1001KU00051436)FROM ALEXANDRA MAIN TAXI RANK @ 15TH AVENUE, TURN RIGHT INTO ROOSEVELDT, RIGHT INTO WATT STREET, INTO PAN AFRICA TAXI RANK, LEFT INTO 3RD STREET, TURN RIGHT INTO WATT STREET, LEFT INTO MAIN PRETORIA ROAD, TURN RIGHT ARKWRITE ROAD, PROCEED TO GRAYSTON DRIVE, TURN LEFT INTO KATHERINE STREET, TURN RIGHT INTO 5TH STREET TAXI RANK, LEFT INTO RIVONIA ROAD, TURN LEFT INTO WEST STREET, LEFT INTO GRAYSTON DRIVE, TURN RIGHT INTO 11TH AVENUE IN BENMORE, PROCEED INTO PARKMORE BUS TAXI TERMINALS, PROCEED TO PARKMORE GARDEN, TURN RIGHT INTO OLYMPIA AVENUE, PROCEED INTO CALORAIN DRIVE, TURN LEFT INTO BALLYCLARE DRIVE, RIGHT INTO RIVER CLUB SHOPPING CEBTRE, BACK INTO COLORANE DRIVE, LEFT INTO SUMMIT DRIVE, INTO BRYANSTON, TURN RIGHT INTO RIVERSIDE SHOPPING CENTRE, BACK INTO BRYNSTON DRIVE, INTO BRYNSTON SHOPPING CENTRE, BACK INTO BRYSTON DRIVE, INTO SUMMIT DIVE. INTO MORNING SIDE SHOPPING CENTRE, LEFT INTO RIVONIA ROAD VI AMORNING SIDE MANOR, INO RIVONIA BOULEVARD, BACK TO RIVONIA ROAD, LEFT INTO 12TH AVENUE, INTO PETERVALE SHOPPING CETRE, BACK INTO RIVONIA ROAD, LEFT INTO WITKOPEN ROAD, TURN RIGHT INTO PAULSHOF, BACK INTO WITKOPEN ROAD, TURN LEFT IN WILLIAM NICOL INOT MONTECASINO BOULEVARD, BACK IN WILLIAM NICOL DRIVE, VIA SLOWNS SHOPPING CENTER, BACK INTO WILLIAM NICOL, LEFT INTO KING FISHER STREET, PROCEED INTO DOUGLAS SHOPPING CENTRE, BACK INTO WILLIAM NICOL, LEFT INTO FOURWAY SHOPPING CENTRE, BACK INTO WILLIAM NICOL VIA FOURWAYS GARDEN VIA LONEHILL SHOPPING CENTRE, BACK INTO MAIN ROAD, LEFT INTO WITKOPEN, LEFT INTO SUNNINGHILL BUSINESS PARK, TURN BACK WITH NANYUKA STREET INTO BOWLING STREET INTO GALOR MANOR, INTO GALOR MANOR SHOPPING CENTRE, LEFT INTO KELVIN DRIVE, INTO WOODMEAD SHOPPING CENTRE, LEFT INTO MAIN PRETORIA ROAD, INTO GIBSON DRIVE, INTO BARKLEY SHOPPING CENTRE, INTO KELVIN SHOPPING CENTRE, BACK INTO MAIN PRETORIA, INTO WOODLANDS DRIVE, LEFT INTO BOWLING STREET, INTO KRAMERVILLE CBD AREA, INTO CATHRINE STREET, **RIGHT INTO 5TH STREET TAXI RANK**

RETURN WITH THE SAME ROUTE AS ABOVE IN REVERSE

7.1.1.2. ALEXANDRA MAIN TAXI RANK @ 15TH AVENUE (Origin), REEDS SHOPPING CENTRE IN ROOIHUISKRAAL (Destination) - GPCOJATA0303(1001KI1001KL10051454)FROM ALEXANDRA MAIN TAXI RANK AT 15TH AVENUE, TURN RIGHT INTO ROOSEVELT, TURN LEFT INTO WATT STREET VIA PAN AFRICA TAXI RANK, BACK INTO WATT STREET, TURN RIGHT INTO MAIN PRETORIA ROAD, TURN LEFT INTO MALBORO AVENUE, TURN RIGHT INTO N1 NORTH, TURN LEFT INTO ROOI HUISKRAAL OFF RAMP (121) OLD JOHANNESBURG ROAD (R101), TURN LEFT INTO UITSIG AVENUE, TURN LEFT INTO ROOI HUISKRAAL AVENUE, THE REEDS MALL TAXI RANK AND RETURN VIA THE SAME ROUTE IN REVERSE.

- 7.1.1.3. MIDRAND MAIN TAXI RANK @ HALFWAY HOUSE (Origin), CENTURION TAXI RANK (Destination) -GPCOJATA0305(1001KN1001KT10051455)FROM HALFWAY TAXI RANK, RIGHT INTO OLD PRETORIA MAIN ROAD , RIGHT INTO BRAKFONTEIN ROAD, BACK INTO OLD JOHANNESBURG ROAD (R101), RIGHT INTO ROOIHUISKRAAL AVENUE INTO SHOPPING CENTRE , BACK INTO OLD JOHANNESBURG ROAD, RIGHT INTO SAREL BAARD STREET (M25), DROP OFF AND PICK UP AT VICKI DRIVE (CICULAR), BACK INTO SAREL STREET (M25), RIGHT INTO OLD JOHANNESBURG ROAD (R101), RIGHT INTO LENCHEN-AVENUE, PROCCED INTO LENCHEN-AVENUE NORTH, PROCEED INTO SUID STREET, LEFT INTO THE BUS AND TAXI TERMINAL IN CENTURION AND RETURN VIA THE SAME ROUTE IN REVERSE.
- 7.1.1.4. JOHANNESBURG PARK CENTRAL TAXI RANK/JACK MINCER (Origin), LIMBRO PARK BUSINESS CENTRE TEMPORARY ALLOCATED TAXI RANK (Destination) - GPCOJATA0332(1001KS1001KW00051456)FROM JCK MINCER PARK CENTRAL TAXI RANK, TURN LEFT INTO TWIST, TURN RIGHT INTO CLARANDON PLACE, PROCEED INTO LOUI BOTHA AVE, TURN RIGHT INTO HATHON STREET, TURNLEFT INTO JOSEPH STREET, TURN RIGHT INTO ATHOL, TURN LEFT INTO JHB ROAD, TURN LEFT MODDERFONTEIN ROAD, TURN LEFT WORDSWORTH STREET, TURN RIGHT INTO SHAKESPEAR STREET,
- 7.1.1.5. JOHANNESBURG PARK CENTRAL TAXI RANK/JACK MINCER (Origin), RANDBURG MAIN TAXI RANK @ HOMESTEAD ROAD (Destination) - GPCOJATA0325(1001KS1001L700051457)FROM JOHANNESBURG PARK CENTRAL TAXI RANK, LEFT INTO TWIST STREET PROCEED INTO EMPIRE ROAD, RIGHT INTO JAN SMUTS AVENUE, LEFT INTO RANDBURG TAXI RANK (OFF-LOAD), BACK INTO JAN SMUTS, RIGHT INTO HENDRICK VERWOERD DRIVE, LEFT INTO HOMESTEAD TAXI RANK (OFF-LOAD), BACK INTO HENDRICK VERWOERD INTO MAIN ROAD, TURN LEFT INTO WILLIAM NICOL, INTO SLOWNS SHOPPING CENTRE, BACK INTO WILLIAM NICOL, RIGHT INTO PETER PLACE, INTO HOMESTEAD TAXI RANK. RETURN WITH THE SAME ROUTE AS ABOVE
- 7.1.1.6. JOHANNESBURG PARK CENTRAL TAXI RANK/JACK MINCER (Origin), SANDTON MAIN TAXI RANK @ 5TH STREET (Destination) - GPCOJATA0329(1001KS1001KU00051458)FROM JOHANNESBURG PARK CENTRAL TAXI RANK, LEFT INTO TWIST STREET, RIGHT CLARENDON PLACE, PROCEED TO LOUIS BOTHA, LEFT HOUGHTON DRIVE, PROCEED TO JOE SLOVO DRIVE TURN INTO RIGHT 2ND STREET, LEFT INTO WEST STREET, PROCEED INTO CENTRAL STREET, RIGHT INTO KRUGER STREET, LEFT INTO ATHOL OAKLANDS, VIA BERNAM, LEFT INTO CORLETT DRIVE, RIGHT INTO RUDD, VIA ILLOVO, INTO RIVONIA ROAD, LEFT INTO WITKOPPEN, INTO CAMBRIDGE ROAD IN PETERVALE. BACK TO SANDTON MAIN TAXI RANK AT 5TH STREET AND BACK IN THE SAME ROUTE IN REVERSE.
- 7.1.1.7. JOHANNESBURG PARK CENTRAL TAXI RANK/JACK MINCER (Origin), CENTURION TAXI RANK (Destination) -GPCOJATA0310(1001KS1001KT10051459)FROM JOHANNESBURG PARK CENTRAL TAXI RANK, LEFT INTO TWIST STREET, TURN RIGHT CLARENDON PLACE, PROCEED INTO LOUIS BOTHA AVENUE, LEFT INTO HOUGHTON DRIVE, PROCEED TO JOE SLOVO DRIVE PROCEED INTO N1 NORTH, RIGHT INTO OLIFANTSFONTEIN OFF RAMP, LEFT INTO OLD PRETORIA ROAD, RIGHT BRAKFONTEIN ROAD, PROCEED INTO HIGHVELD CBD AREA, BACK INTO OLD PRETORIA ROAD, BACK INTO OLD JOHANESSBURG ROAD, RIGHT INTO ROOIHUIS KRAAL AVE INTO THE SHOPPING COMPLEX, BACK INTO OLD JOHANNESBURG ROAD R101, RIGHT INTO SAREL BAAND STREET, M25,PROCEED VICKI DRIVE (CICULAR), SAREL STREET (M25),RIGHT INTO OLD JOHANESSBURG ROAD, (R101), RIGHT INTO LENCHEN AVENUE, NORTH, SUID STREET, TO CENTURION EXISTING TAXI RANK AND RETURN VIA THE SAME ROUTE.
- 7.1.1.8. JOHANNESBURG PARK CENTRAL TAXI RANK/JACK MINCER (Origin), WATERFRONT/AVENTURA GOLF MAIN TAXI RANK (Destination) - GPCOJATA0318(1001KS1001L100051460)FROM JOHANNESBURG PARK CENTRAL TAXI RANK, LEFT INTO TWIST, PROCEED TO CLAREDON PLACE, PROCEED TO EMPIRE ROAD, RIGHT INTO JAN SMUTS, LEFT INTO REPUBLIC ROAD, LEFT INTO WATER FRONT SHOPPING CENTRE (AVENTURA GOLF MAIN TAXI RANK).

RETURN: THE SAME ROUTE IN REVERSE UP TO EMPIRE ROAD, RIGHT INTO CLAREDON PLACE, RIGHT INTO CLAIM STREET, RIGHT INTO PLEIN STREETINTO JACK MINCER TAXI RANK

7.1.1.9. JOHANNESBURG PARK CENTRAL TAXI RANK/JACK MINCER (Origin), BRYANSTON TEMPORARY ALLOCATED TAXI RANK (Destination) - GPCOJATA0317(1001KS1001L000051461)FROM JOHANNESBURG PARK CENTRAL TAXI RANK, TURN LEFT INTO TWIST STREET, INTO EMPIRE ROAD, RIGHT INTO JAN SMUTS AVENUE, RIGHT INTO WILLIAM NICOL HIGHWAY, INTO BRYANSTON SHOPPING CENTRE TEMPORARY ALLOCATED TAXI RANK AT CORNER HOBART ROAD AND WILLIAM NICOL HIGHWAY.

RETURN: INTO WILLIAM NICOL, VIA SILOWNS BACK INT WILLIAM NICOL, INTO JAN SMUTS, LEFT INTO EMPIRE, RIGHT INTO CLAIM STREET, AND RIGHT INTO PLEIN STREET INTO PARK CENTRAL.

- 7.1.1.1 JOHANNESBURG PARK CENTRAL TAXI RANK/JACK MINCER (Origin), LIMBRO PARK BUSINESS CENTRE TEMPORARY ALLOCATED TAXI RANK (Destination) - GPCOJATA0313(1001KS1001KW00051462)FROM JOHANNESBURG PARK CENTRAL TAXI RANK, TURN RIGHT INTO TWIST, CLAREDON PLACE, LOUIS BOTHA AVENUE, RIGHT INTO DUNNATOR, HATHORN, LEFT VILJOEN, JOSEPH AVENUE, ATHOL, JOHANESSBURG ROAD. LEFT INTO 2ND STREET, CORLET DRIVE, VAN DER LINDE, CANNING ROAD, MAIN ROAD, SHAKESPEARE ROAD, RIGHT VICTORIA ROAD, LEFT INTO SHERDIDAN ROAD, RIGHT INTO LONDON ROAD, LEFT INTO 1ST ROAD, LEFT INTO 2ND AVENUE, RIGHT INTO 3RD ROAD, LEFT INTO MALBORO ROAD, RIGHT INTO LIMBRO PARK BUSINESS CENTRE TEMPORARY ALLOCATED TAXI RANK AND RETURN WITH THE SAME ROUTE IN REVERSE.
- 7.1.1.1 JOHANNESBURG PARK CENTRAL TAXI RANK/JACK MINCER (Origin), MIDRAND MAIN TAXI RANK @ HALFWAY HOUSE (Destination) - GPCOJATA0339(1001KS1001KN00051463)FROM JOHANNESBURG PARK CENTRAL TAXI RANK/ JACK MINCER IN NOORD STREET INTO TWIST STREET, INTO CLARENDON PLACE, INTO LOUIS BOTHA AVENUE, INTO HOUGHTON DRIVE, INTO N1 NORTH. RIGHT MALBORO DRIVE, LEFT INTO MAIN PRETORIA ROAD VIA KELVIN, RIGHT INTO GIBSON DRIVE, INTO BUCCLEUCH SHOPPING CENTRE, BACK INTO MAIN PRETORIA ROAD, RIGHT INTO WOODMEAD DRIVE, RIGHT INTO WOODMEAD SHOPPING CENTRE (OFF-LOAD & PICK-UP PASSENGERS), BACK INTO WOODMEAD DRIVE, TURN RIGHT INTO R564, WOODMEAD NORTH, TURN LEFT INTO MAIN PRETORIA ROAD, TURN LEFT INTO ALLANDALE DRIVE, TURN RIGHT INTO BEKKER STREET, INTO WATERFALL PARK (OFF-LOAD & PICK-UP PASSENGERS), PROCEED INTO VORNA VALLEY SHOPPING CENTRE, BACK INTO LEVER ROAD, PROCEED TO HALFWAY SHOPPING CENTRE, BACK TO LEVER ROAD, INTO MIDWAY SHOPPING CENTRE, PROCEED TO SUPER SPAR SHOPPING CENTRE, PROCEED TO CARLSWALD SURBURB, BACK INTO LEVER ROAD, PROCEED TO MIDWAY SHOPPING CENTRE, PROCEED INTO VODA WORLD. THEN PROCEED TO NOORDWYK SHOPPING CENTRE, BACK INTO LEVER ROAD, INTO LE ROUX AVE, VIA CENETARY CENTRE, INTO GRAND CENTRAL (OFF-LOAD & PICK UP PASSENGERS), BACK INTO RICHARDS AVENUE, VIA GALLAGER ESTATE, TURN INTO MAIN PRETORIA ROAD, INTO HALFWAY HOUSE TAXI RANK, TURN RIGHT INTO MAIN PRETORIA ROAD VIA CROWTHRONE, BACK INTO MAIN PRETORIA ROAD, INTO COOPERATE PARK INDUSTRY, BACK TO PRETORIA ROAD INTO COOPERATES PARK NORTH, TURN RIGHT INTO SAMRAND PARK, TURN LEFT INTO OLIEVENHOUTBOSCH VIA KOSMOSDAL INDUSTRY (PICK UP & OFF-LOAD), INTO SAMRAND INDUSTRIAL AREA, BACK WITH THE SAME ROUTE TO JOHANNESBURG IN REVERSE.
- 7.1.1.1 JOHANNESBURG PARK CENTRAL TAXI RANK/JACK MINCER (Origin), NORWOOD BUS AND TAXI TERMINAL AT ATHOL AND HAMLIN STREET (Destination) - GPCOJATA0321(1001KS1001L300051464)FROM JOHANNESBURG PARK CENTRAL TAXI RANK/ JACK MINCER TAXI RANK, LEFT INTO TWIST STREET, INTO CLAREDON PLACE, LOUIS BOTHA, TURN LEFT INTO OSBORN DRIVE, TURN RIGHT INTO GRANT AVENUE, PROCEED INTO 6TH AVENUE, TURN RIGHT INTO NORWOOD SHOPPING CENTRE, BACK INTO 6TH AVENUE, TURN RIGHT INTO HAMLIN EXTENSION, TURN INTO BUS AND TAXI TERMINAL AT ATHOL ROAD, BACK INTO HAMLIN STREET, TURN RIGHT INTO SCOTTS STREET (OFF-LOAD & PICK UP PASSENGERS), BACK INTO HAMLIN STREET, INTO BUS & TAXI TERMINAL AND RETURN VIA THE SAME ROUTE IN REVERSE.
- 7.1.1.1 JOHANNESBURG PARK CENTRAL TAXI RANK/JACK MINCER (Origin), MODDERFONTEIN BUS AND TAXI TERMINUS (Destination) - GPCOJATA0322(1001KS1001L400051465)FROM JOHANNESBURG PARK CENTRAL TAXI RANK/ JACK MINCER, TURN LEFT INTO TWIST STREET AND TURN RIGHT INTO CLARENDON PLACE JOINING LOUIS BOTHA AVENUE. PROCEEDING TO ORANGE GROVE AND RIGHT INTO DUNNATOR STREET, LEFT INTO HATHORN STREET STRAIGHT INTO GEORGE AVENUE AND RIGHT INTO CLUB STREET, RIGHT INTO 8TH AVENUE, RIGHT INTO 4TH STREET, TURN LEFT INTO VAN RIEBEECK IN EDENVALE AND PROCEED WITH VAN RIEBEECK STREET, TURN RIGHT INTO GREENSTONE SHOPPING CENTRE, BACK INTO EDENVALE ROAD THEN PROCEED LONGMEADOW BUSSINESS PARK (OFF-LOAD AND LOAD PASSENGERS AT EAST CIRCLE), TURN LEFT INTO MODDERFONTEIN ROAD, (R25), CURVE LEFT INTO JOHANNESBURG ROAD, PROCEEDING INTO CANRENARY STREET, LEFT HIGH STREET, LEFT AGAIN INTO BLOEMFONTEIN AVENUE, UP TO MODDERFONTEIN BUS AND TAXI TERMINUS.

RETURN JOURNEY: BACK INTO BLOEFONTEIN AVENUE, INTO GEORGE STREET, RIGHT INTO MODDERFONTEIN ROAD (R25) CIRCLE, INTO FOUNDERS VIEW BUSINESS INDUSTRY, BACK INTO MODDERFONTEIN ROAD (R25) INTO THE SAME ROUTE DESCRIBED ABOVE TO JOHANNESBURG.

7.1.1.1 JOHANNESBURG PARK CENTRAL TAXI RANK/JACK MINCER (Origin), FOURWAYS SHOPPING CENTRE MAIN TAXI RANK (Destination) - GPCOJATA0338(1001KS1001LE00051466)FROM JOHANNESBURG PARK CENTRAL TAXI RANK/ JACK MINCER, TURN LEFT INTO TWIST STREET, TURN RIGHT INTO CLAREDON PLACE, PROCEED TO LOUIS BOTHA AVENUE, TURN LEFT INTO HOUGHTON DRIVE, PROCEED TO JOE SLOVO DRIVE, INTO N1 NORTH , PROCEED TO BEN SCHOEMAN INTO ROODEPOORT HIGHWAY, TURN LEFT R511 WILLIAM NICOL

DRIVE, TURN SLOWNS SHOPPING CENTER, BACK INTO WILLIAM NICOL, LEFT INTO KING FISCHER STREET, INTO DOUGLASDALE SHOPPING CENTRE, BACK INTO WILLIAM NICOL, TURN RIGHT INTO MONTE CASINO BULARVARD, INTO TAXI RANK AT MONTE CASINO (OFF-LOADING & PICK UP PASSENGERS), TURN LEFT INTO WITTENKOPEN ROAD, RIGHT INTO PINELOPE STREET, INTO FOURWAYS CROSSING SHOPPING CENTRE, LEFT INTO WILLIAM NICOL, INTO GRAIGAVON STREET, INTO FOURWAY SHOPPING CENTRE (OFF-LOADING PASSENGERS), PROCEED TO ROOS STREET, TURN RIGHT INTO URANIUM STREET, RIGHT INTO LONEHILL BULAVARD INTO LONHILLE SHOPPING CENTRE, INTO TAXI LOADING BAY,

RETURN JOURNEY:

TURN RIGHT INTO LONEHILLE BOULEVARD, TURN LEFT INTO MAIN ROAD LEFT INTO ZINNIA ROAD INTO CASTLE KAYALAMI. BACK INTO MAIN ROAD. TURN RIGHT INTO WITKOPPEN ROAD, RIGHT INTO WILLIAM NICOL, AND LEFT INTO GRAIGAVON INTO FOURWAYS TAXI RANK. BACK TO JOHANNESBURG USING THE SAME ROUTE.

- 7.1.1.1 JOHANNESBURG PARK CENTRAL TAXI RANK/JACK MINCER (Origin), SANDTON MAIN TAXI RANK @ 5TH STREET (Destination) - GPCOJATA0328(1001KS1001KU00051467)FROM JOHANNESBURG PARK CENTRAL TAXI RANK/ JACK MINCER, TURN LEFT INTO TWIST, TURN RIGHT INTO CLARENDEN PLACE, PROCEED TO LOUIS BOTHA AVENUE, LEFT INTO HOUGHTON DRIVE INTO JOE SLOVO DRIVE, TURN RIGHT INTO NEWTON ROAD, TURN LEFT WEST STREET, PROCEED STRAIGHT INTO CENTRAL STREET. TURN RIGHT INTO PRETORIA STREET VIA OAKLANDS, LEFT INTO KRUGER STREET, TURN LEFT INTO ATHOL OAKLANDS ROADS VIA BERNAM, TURN LEFT INTO CENTRAL AVENUE, TURN RIGHT INTO RIVONIA ROAD. LEFT INTO SANDTON TAXI RANK, BACK INTO RIVONIA ROAD, TURN LEFT INTO GRAYSTON DRIVE, TURN RIGHT INTO 11TH STREET IN BENMORE. VIA PARKMORE BUS AND TAXI TERMINAL, PROCEED TO PARKMORE GARDERNS, TURN RIGHT INTO OLYMPIA AVENUE, PROCEED INTO COLERAINE DRIVE TURN LEFT INTO BALLYCLARE DRIVE, RIGHT INTO RIVER CLUB SHOPPING CETRE, LFET INTO COLERAINE DRIVE, TURN LEFT INTO SUMMIT DRIVE INTO RIVERSIDE SHOPING CENTRE, BACK INTO BRYNSTON DRIVE, BACK INTO SUMMIT DRIVE VIA MORNING SHOPPING CENTRE, PROCEED TO MORNING SIDE MANOR, BACK INTO RIVONIA ROAD, RIGHT INTO RIVONIA BOULERVARD, LEFT INTO 12TH STREET, PETER VALE BACK INTO RIVONIA ROAD, LEFT INTO WITKOPEN, R564, LEFT INTO CAMBRIDGE BUSINESS PARK, INTO CAMBRIDGE ROAD INTO PETER VALE, TURN RIGHT INTO PAULSHOF PROCEED TO UMHLANGA AVENUE, LEFT INTO WITKOPEN ROAD(R564), LEFT INTO RIVONIA ROAD. PROCEED TO LEEUKOP GOLF COURSE.RETURN TO LEEUKOP ROAD INTO THE SHOPPING CENTER, INTO RIVONIA ROAD, LEFT INTO WITKOPEN, LEFT INTO NANYUKI ROAD INT SUNNINGHILL BUSINNES PARK, BACK INTO NANYUKI ROAD INTO BOLLING AVENUE, INTO GALOR MANOR, RIGHT INTO GALOR MANOR SHOPPING CENTER, BACK INTO BOLLING ROAD, STRAIGHT INTO KRAMER VILLE CBD AREA, PROCEED TO CATHRINE STREET, INTO 5TH STREET TAXI RANK IN SANDTON.
- 7.1.1.1 JOHANNESBURG PARK CENTRAL TAXI RANK/JACK MINCER (Origin), JABULA MAIN TAXI RANK IN EDENVALE (Destination) - GPCOJATA0334(1001KS1001LB10051468)FROM JOHNNESBURG PARK CENTRAL TAXI RANK, TURN LEFT INTO TWIST STREET, TURN RIGHT INTO CLARENDON PLACE, PROCEED TO LOUIS BOTHA, TURN RIGHT INTO 7TH STR, LEFT INTO 9TH, RIGHT INTO 8TH AVENUE, PROCEED TO CLUB STR PROCEED INTO LINKSFIELD ROAD VIA GLENDOWER, INTO 8TH AVENUE, RIGHT INTO 4TH STREET, RIGHT INTO VAN RIEBECK AVENUE (OFF-LOAD AT EDENMALL RANK) BACK INTO VAN RIEBECK STREET (OFF-LOADING AT EASTLEIGH), BACK INTO EDENVALE ROAD, RIGHT INTO GREENSTONE SHOPPING CENTRE, BACK INTO EDENVALE ROAD INTO LONG MEADOW CIRCLE, BACK INTO EDENVALE ROAD, INTO VAN RIEBECK STREET, RIGHT INTO 7TH STREET, PROCEED INTO JABULA TAXI RANK IN EDENVALE.

RETURN: FROM 7TH STREET, TURN RIGHT INTO POTGIETER STREET, USING THE SAME ROUTE AS ABOVE IN REVERSE.

- 7.1.1.1 MIDRAND MAIN TAXI RANK @ HALFWAY HOUSE (Origin), BELLE OMBRE BUS AND TAXI TERMINUS (Destination) -GPCOJATA0307(1001KN1001KK10051469)FROM MIDRAND MAIN TAXI RANK, TURN RIGHT INTO MAIN STREET, TURN RIGHT INTO PRETORIA MAIN ROAD, TURN RIGHT INTO BRAKFONTEIN ROAD, PROCEED TO HIGHVELD CBD AREA, BACK INTO OLD JOHANNESBURG ROAD, TURN RIGHT INTO ROOIHUISKRAAL INTO THE SHOPPING COMPLEX, BACK INTO OLD JOHANNESBURG ROAD, VIA VALHALLA, PROCEED TO VOORTREKKER HOOGTE, INTO POTGIETER STREET, INTO BELLE OMBRE TAXI AND BUS TERMINALS. RETURN JOURNEY INTO SCHUBART STREET INTO THE SAME ROUTE DESCRIBED ABOVE.
- 7.1.1.1 MIDRAND MAIN TAXI RANK @ HALFWAY HOUSE (Origin), RIET-GAT TAXI RANK (MABOPANE) (Destination) -GPCOJATA0333(1001KN1001KJ10051470)FROM MIDRAND TAXI RANK, LOAD, TURN RIGHT INTO SOUTH

STREET, IURN RIGHT INTO OLD PRETORIA MAIN ROAD, PROCEED STRAIGHT INTO VALLALA VOORTREKKER HOOGTER, PROCEED STRAIGHT INTO POTGIETER STREET, TURN LEFT BLOED STREET, TURN RIGHT INTO DF MALAN DRIVE WEST, TURN LEFT INTO R80 (MABOPANE HIGHWAY), PROCEED AND TURN LEFT INTO MABOPANE STATION REITGAT TAXI RANK, DROP OFF AND LOAD

7.1.1.1 RANDBURG MALL TAXI RANK @ JAN SMUTS & HENDRICK VERWOERD DRIVE (Origin), JOHANNESBURG PARK CENTRAL TAXI RANK/JACK MINCER (Destination) - GPCOJATA0340(1001L81001KS00051471)FROM RANDBURG MALL TAXI RANK AT JAN SMUTS AND HENDRICK VERWOERD AVENUES, TURN RIGHT INTO JAN SMUTS AVENUE, LEFT INTO WELLS AVENUE, PROCEED INTO MAIN AVENUE, RIGHT INTO 4TH AVENUE, PROCEED INTO 7TH AVENUE, LEFT INTO NEW TOWN AVENUE, VIA KILLARNEY, RIGHT INTO JOE SLOVO DRIVE, PROCEED INTO HOUGHTON DRIVE, RIGHT INTO LOUIS BOTHA AVENUE, TURN LEFT INTO CLAIM STREET, TURN RIGHT INTO PLEIN STREET INTO JACK MINCER/PARK CENTRAL TAXI RANK.

RETURN JOURNEY: LEFT INTO TWIST STREET, RIGHT INTO CLAREDON PLACE, THEN FOLLOW THE ROUTE AS ABOVE.

7.1.1.2 SANDTON MAIN TAXI RANK @ 5TH STREET (Origin), BELLE OMBRE BUS AND TAXI TERMINUS (Destination) -GPCOJATA0311(1001KU1001KK10051472)FROM SANDTON MAIN TAXI RANK AT 5TH STREET, INTO KATHRINE STREET TURN RIGHT INTO MARLBORO DRIVE, TURN LEFT INTO N1 NORTH PROCEED INTO POTGIETER STREET, INTO BELLE OMBRE TAXI AND BUS AND TERMINALS.

RETURN JOURNEY : INTO SCHUBART AND INTO N1 NO SOUTH, TURN LEFT INTO ROODEPOORT HIGHWAY, TURN LEFT INTO RIVONIA OFF-RAMP INTO RIVONIA ROAD VIA RIVONIA MORNING SIDE , TURN RIGHT INTO SANDTON TAXI RANK.

7.1.1.2 ALEXANDRA MAIN TAXI RANK @ 15TH AVENUE (Origin), EASTGATE MAIN TAXI RANK @ THE SHOPPING CENTRE (Destination) - GPCOJATA0336(1001KI1001LD10051473)STARTING FROM ALEXANDRA MAIN TAXI RANK AT 15TH AVENUE TAXI RANK, TURN RIGHT INTO ROOSEVELDT, RIGHT INTO WATT STREET, INTO PAN AFRICA TAXI RANK, LEFT INTO 3RD STREET, RIGHT INTO WATT STREET, LEFT INTO MAIN PRETORIA ROAD, PROCEED TO LOUIS BOTHA AVENUE, LEFT INTO ATHOL AVENUE, PROCEED LEFT INTO FREDERICK STREET. PROCEED INTO FRIEDLAND AVENUE, INTO QUEENS STREET, LEFT INTO CUMBERLAND ROAD, PROCEED INTO BRADFORD ROAD, LEFT INTO EASTGATE TAXI RANK. (OFFLOAD AND PICK-UP PASSENGERS). RETURN INTO CUMBERLAND ROAD, LEFT INTO BEDFORDVIEW SHOPPING COMPLEX, BACK INTO CUMBERLAND ROAD, LEFT INTO KITCHENER AVENUE THROUGH TO MARATHON STREET, RIGHT INTO JULES STREET, TURN LEFT INTO 1ST STREET JOIN MAIN REEF ROAD, LEFT INTO LOWER GERMISTON ROAD, BACK TO MAIN REEF ROAD, USING THE SAME ROUTES UP TO EASTGATE TAXI RANK.

RETURN JOURNEY: USING THE SAME ROUTE TO PAN AFRICA TAXI RANK, LEFT INTO 2ND STREET, PROCEED TO SELBOURNE, LEFT INTO 12TH AVENUE, RIGHT INTO SELBOURNE NORTH, RIGHT INTO 15TH AVENUE, LEFT INTO SELBOURNE, RIGHT INTO 18TH AVENUE VIA EASTBANK, VIA FAR EASTBANK, RIGHT INTO FAR EASTBANK DRIVE, LEFT INTO SA AVENUE, PROCEED TO SA CRESCENT INTO TSUTSUMANI VILLAGE, BACK INTO TAXI RANK @ 15TH AVENUE

7.1.1.2 ALEXANDRA MAIN TAXI RANK @ 15TH AVENUE (Origin), RANDBURG MAIN TAXI RANK @ HOMESTEAD AND HENDRICK VERWOERD DRIVE (Destination) - GPCOJATA0330(1001KI1001LA00051474)FROM 15TH AVENUE TAXI RANK, TURN RIGHT INTO ROOSEVELT, TURN RIGHT WATT STREET, INTO PAN AFRICA TAXI RANK, LEFT INTO 3RD STREET, RIGHT INTO WATT, LEFT INTO MAIN PRETORIA ROAD, TURN RIGHT ARKWRIGHT ROAD, PROCEED INTO KATHRINE STREET, PROCEED TO GRAYSTON DRIVE, TURN RIGHT INTO SANDTON DRIVE, TURN RIGHT INTO WILLIAM NICO, TURN LEFT REPUBLIC ROAD, TURN RIGHT JAN SMUTS AVENUE, LEFT INTO RANDBURG MALL TAXI RANK(OFF-LOAD & PICK- UP), LEFT INTO JAN SMUTS AVENUE, RIGHT INTO HENDRICK VERWOERD DRIVE, LEFT INTO HOMESTEAD TAXI RANK

RETURN: TURN LEFT INTO HENDRIK VERWORED DRIVE, RIGHT INTO PETER PLACE, LEFT INTO THE SHOPPING CENTER, RETURN TO HENDRIK VERWOERD DRIVE, LEFT INTO JAN SMUTS, RIGHT INTO RANBURG MALL TAXI RANK, PICK-UP, TRAVEL BACK WITH THE SAME ROUTE AS ABOVE.

7.1.1.2 ALEXANDRA MAIN TAXI RANK @ 15TH AVENUE (Origin), MIDRAND MAIN TAXI RANK @ HALFWAY HOUSE (Destination) - GPCOJATA0337(1001KI1001KN00051475)FROM ALEXANDRA MAIN TAXI RANK @ 15TH AVENUE, RIGHT INTO ROOSEVELDT STREET, RIGHT INTO WATT STREET, INTO PAN AFRICA TAXI RANK, LEFT INTO 3RD STREET, RIGHT INTO WATT STREET, RIGHT INTO PRETORIA MAIN ROAD, VIA KELVIN, LEFT INTO ALLANDALE ROAD, RIGHT INTO PRETORIA MAIN ROAD, RIGHT INTO MAIN STREET AT MIDRAND MAIN TAXI RANK (OFF-LOAD), BACK TO MAIN STREET, RIGHT INTO OLD PRETORIA ROAD, RIGHT INTO GRAND CENTRAL (OFF-LOAD PASSENGERS), BACK TO PRETORIA MAIN ROAD, LEFT INTO COOPERATE PARK, BACK TO MAIN PRETORIA ROAD, INTO COOPERATE PARK NORTH, RETURN TO MAIN PRETORIA ROAD, RIGHT INTO OLIFANTS ROAD, LEFT INTO LEVER ROAD IN NOORDWYK, LEFT INTO VODA WORLD, LEFT INTO LE ROUX

AVENUE, PROCEED TO CRESWALD STREET, PROCEED TO MIDWAY SHOPPING CENTRE, PROCEED VORNA VALLEY, BACK TO LEVER ROAD, INTO LE ROUX TO HALFWAY HOUSE MAIN TAXI RANK IN MIDRAND.

RETURN JOURNEY: AS DESCRIBED ABOVE IN REVERSE.

7.1.1.2 ALEXANDRA MAIN TAXI RANK @ 15TH AVENUE (Origin), JOHANNESBURG PARK CENTRAL TAXI RANK/JACK MINCER (Destination) - GPCOJATA0326(1001KI1001KS00051476)FROM ALEXANDRA MAIN TAXI RANK @ 15TH AVENUE, RIGHT INTO ROOSEVELDT, RIGHT INTO WATT STREET INTO PAN AFRICA TAXI RANK, LEFT INTO 3RD STREET, RIGHT INTO WATT STREET, LEFT INTO MAIN PRETORIA ROAD PROCEED INTO LOUIS BOTHA AVENUE VIA BALFOUR SHOPPING CENTRE VIA ORANGE GROVE VIA YEOVILLE PROCEED TO CLAREDON PLACE PROCEED TO KLEIN STREET, LEFT INTO BREE STREET, LEFT INTO TWIST STREET INTO JACK MINCER/PARK CENTRAL TAXI RANK.

RETURN JOURNEY: TURN LEFT INTO TWIST INTO CLAREDON PLACE THEN USE THE SAME ROUTE AS ABOVE.

ALTERNATIVE RETURN JOURNEY:

FROM JACK MINCER, LEFT INTO TWIST, TURN RIGHT INTO CLAREDON PLACE, PROCEED TO LOUIS BOTHA, TURN LEFT INTO HOUGHTON DRIVE, PROCEED TO JOE SLOVO DRIVE, RIGHT INTO N1 SOUTH INTO N1 NORTH, OFF-RAMP INTO GREYSTON DRIVE, TURN RIGHT INTO GREYSTON DRIVE, PROCEED TO RAUTENBACH STREET, LEFT INTO FOX STREET, RIGHT INTO THORA CRESENT, LEFT MAIN PRETORIA ROAD, RIGHT INTO 4TH STREET IN MALBORO, RIGHT INTO 1ST AVENUE, LEFT INTO VASCO DA GAMA, RIGHT INTO 16TH AVENUE, RIGHT INTO SELBOURNE STREET INTO 15 TH AVENUE MAIN TAXI RANK.

7.1.1.2 ALEXANDRA MAIN TAXI RANK @ 15TH AVENUE (Origin), DENVER BUS AND TAXI TERMINUS @ MAIN REEF ROAD (Destination) - GPCOJATA0335(1001KI1001LC10051477)FROM ALEXANDRA MAIN TAXI RANK @ 15TH AVENUE, TURN RIGHT INTO ROOSEVELDT STREET, RIGHT INTO WATT STREET, INTO PAN AFRICA TAXI RANK, LEFT INTO 3RD STREET, RIGHT INTO WATT STREET, INTO MAIN PRETORIA ROAD, PROCEED TO LOUIS BOTHA, TURN , LEFT INTO ACORN AVENUE, LEFT INTO ST PETER ROAD, PROCEED TO BEZUIDENHOUT STREET, PROCEED ECKSTEIN STREET, PROCEED INNES STREET, PROCEED INTO OBSERVATORY AVENUE, JOINING THE CURVE, 5TH STREET, INTO KITCHENER AVENUE, PROCEED TO MARATHON STREET, RIGHT INTO JULES STREET, THEN LEFT INTO 1ST STREET, PROCEED INTO MAIN REEF IN DENVER PROCEED THROUGH TO LOWER GERMISTON(OFF-LOAD AND PICK-UP)

RETURN: USE SAME ROAD UNTIL PAN AFRICA TAXI RANK, LEFT INTO 2ND STREET, PROCEED INTO SELBOURNE, LEFT TO 12TH AVENUE, RIGHT INTO SELBOURNE NORTH, RIGHT INTO 15TH AVENUE, LEFT INTO SELBOURNE, RIGHT TO 18TH AVENUE, LEFT TO ROOSEVELDT VIA EASTBANK, VIA FAR EASTBANK, RIGHT INOT FAR EASTBANK DRIVE,LEFT INTO SOUTH AFRICA CRESCENT IN TSUTSUMANI VILLAGE. BACK TO TAXI RANK IN 15TH AVENUE.

7.1.1.2 ALEXANDRA MAIN TAXI RANK @ 15TH AVENUE (Origin), NATALSPRUIT HOSPITAL TAXI RANK IN KATLEHONG (Destination) - GPCOJATA0323(1001KI1001L510051478)FROM ALEXANDRA MAIN TAXI RANK @ 15TH AVENUE, TURN RIGHT INTO ROOSEVELT, TURN RIGHT INTO WATT STREET, TURN LEFT INTO 2ND STREET, TURN INTO PAN AFRICA TAXI RANK, TURN LEFT INTO LONDON ROAD, TURN RIGHT INTO CANNING ROAD, INTO MAIN ROAD THEN PROCEED TO WORDSWORTH ROAD, TURN LEFT INTO MODDERFONTEIN ROAD, LEFT INTO N3, LEFT INTO R103, INTO REEF ROAD, INTO MASAKHANE STREET, INTO KGOTSO STREET, RIGHT INTO NATALSPRUIT TAXI RANK IN KATLEHONG.

RETURN JOURNEY: FROM KATLEHONG WITH THE SAME ROUTE UP TO PAN AFRICA TAXI RANK, LEFT INTO SECOND STREET, RIGHT INTO SELBOURNE STREET, LEFT INTO 12TH AVENUE, RIGHT INTO SELBOURNE NORTH, RIGHT INTO 15TH AVENUE, LEFT INTO SELBOURNE, RIGHT INTO 18TH AVENUE, LEFT INTO ROOSEVELDT VIA FAR EASTBANK, RIGHT INTO FAR EASTBANK DRIVE, LEFT INTO AFRICA STREET, INTO SOUTH AFIRICA CRESCENT INTO TSUTSUMANI VILLAGE AND RETURN TO 15TH AVENUE TAXI RANK.

7.1.1.2 ALEXANDRA MAIN TAXI RANK @ 15TH AVENUE (Origin), KEMPTON PARK STATION TAXI RANK (Destination) -GPCOJATA0309(1001KI1001K610051479)FROM ALEXANDRA MAIN TAXI RANK AT 15TH AVENUE, TURN RIGHT INTO ROOSEVELT ROAD, RIGHT INTO WATT STREET, INTO PAN AFRICA TAXI RANK, RIGHT INTO 2ND STREET, TURN LEFT INTO LONDON ROAD, RIGHT INTO CANNING ROAD, PROCEED INTO MAIN ROAD, PROCEED INTO WORDSWORTH ROAD, TURN LEFT INTO MODDERFONTEIN ROAD, CURVE RIGHT INTO JOHANNESBURG ROAD, PROCEED INTO CENTENARY ROAD, LEFT INTO HIGH STREET, LEFT INTO BLOEMFONTEIN AVENUE, INTO BUS AND TAXI TERMINALS IN MODDERFONTEIN, RETURN BACK INTO BLOEMFONTIEN AVENUE, VIA HIGH STREET, VIA FOUNDERS VIEW (DROP OFF & PICK UP) LEFT INTO (R25) KEMPTON PARK PROCEED TO (M39) KEMPTON PARK, TURN LEFT INTO C.R. SWART STREET, TURN RIGHT INTO PRETORIA ROAD, TURN RIGHT INTO KEMPTON PARK TAXI RANK AND BACK, RETURN THE SAME ROUTE IN REVERSE.

- 7.1.1.2 ALEXANDRA MAIN TAXI RANK @ 15TH AVENUE (Origin), CRADOCK MAIN TAXI RANK IN ROSEBANK (Destination) - GPCOJATA0320(1001KI1001L200051480)FROM ALEXANDRA MAIN TAXI RANK AT 15TH AVENUE, TURN RIGHT INTO ROOSEVELDT, RIGHT INTO WATT STREET, INTO PAN AFRICA TAXI RANK, LEFT INTO 3RD STREET, RIGHT INTO WATT STREET, LEFT INTO MAIN PRETORIA STREET, PROCEED IN LOUIS BOTHA AVENUE, RIGHT INTO CORLETTE DRIVE, LEFT INTO OXFORD ROAD, RIGHT INTO JELLICO STREET, LEFT INTO JAN SMUTS AVENUE, LEFT INTO BOLTON DRIVE, LEFT INTO OXFORD ROAD, TURN LEFT INTO BIERMAN ROAD, RIGHT INTO CRADOCK TAXI RANK IN ROSEBANK AND RETURN SAME ROUTE IN REVERSE.
- 7.1.1.2 ALEXANDRA MAIN TAXI RANK @ 15TH AVENUE (Origin), GATEWAY/CENTURION MAIN TAXI RANK (Destination) -GPCOJATA0304(1001KI1001KM10051481)FROM ALEXANDRA MAIN TAXI RANK AT 15TH AVENUE, TURN RIGHT INTO ROOSEVELDT, TURN LEFT INTO WATT STREET, VIA PAN AFRICA TAXI RANK, TURN RIGHT INTO MAIN PRETORIA ROAD VIA HALFWAY HOUSE TAXI RANK TURN INTO MAIN PRETORIA ROAD, TURN RIGHT INTO BRAKFONTEIN ROAD OFF-LOAD PROCEED INTO HIGHVELD CBD AREA, BACK INTO OLD JOHANESSBURG ROAD, TURN RIGHT INTO ROOIHUISKRAAL AVENUE, TURN INTO SHOPPING COMPLEX IN CENTURION, BACK TO OLD JOHANNESBURG ROAD TURN RIGHT INTO AT VICKI DRIVE CICULAR), BACK TO SAREL BAARD STREET (M25), (OFF LOAD AND PICK UP AT VICKI DRIVE CICULAR), BACK TO SAREL BAARD STREET (M25), BACK TO OLD JOHANESSBURG ROAD (101), RIGHT INTO LENCHEN-AVENUE, PROCEED INTO LENCHEN-AVENUE NORTH, INTO SUID STREET, LEFT INTO THE EXISTING TAXI RANK IN CENTURION AND RETURN VIA THE SAME ROUTE IN REVERSE.
- 7.1.1.3 ALEXANDRA MAIN TAXI RANK @ 15TH AVENUE (Origin), CRAIGHALL PARK TEMPORARY ALLOCATED TAXI RANK (Destination) - GPCOJATA0316(1001KI1001KZ00051482)FROM ALEXANDRA MAIN TAXI RANK AT 15TH AVENUE, TURN RIGHT ROOSEVELT, RIGHT INTO WATT STREET,INTO PAN AFRICA TAXI RANK, LEFT INT 3RD STREET TURN RIGHT INTO WATT STREET, LEFT INTO PRETORIA MAIN ROAD, PROCEED TO LOUIS BOTHA AVENUE, TURN RIGHT INTO CORLETT DRIVE, TURN LEFT INTO OXFORD, TURN RIGHT INTO JELLICOE, TURN RIGHT INTO JAN SMUTS AVENUE, TURN LEFT INTO CORNRAD DRIVE, TURN LEFT INTO BARKSTON, TURN BACK AT THE PINEGORIE POST OFFICE INTO CORNARD DRIVE, TURN LEFT INTO JAN SMUTS AVENUE, TURN LEFT INTO RANDBURG TAXI MALL.

RETURN JOURNEY: RIGHT INTO JAN SMUTS, LEFT INTO BOMBAS STREET, LEFT INTO OXFORD ROAD, RIGHT INTO CORLETT DRIVE, LEFT INTO LOUIS BOTHA AVENUE, INTO MAIN PRETORIA ROAD, LEFT INTO WATT STREET VIA PAN AFRICA TAXI RANK, LEFT INTO 2ND STREET INTO SELBOURNE, LEFT INTO 12TH AVENUE, RIGHT INTO SELBOURNE NORTH, RIGHT INTO 15TH AVENUE, LEFT INTO SELBOURNE RIGHT INTO 18TH AVENUE, LEFT INTO ROOSEVELDT, VIA EASTBANK, VIA FAR EASTBANK, RIGHT INTO EASTBANK DRIVE, LEFT INTO SOUTH AFRICA, INTO TSUTSUMANI VILLAGE, TRAVEL BACK USING SAME ROUTE TO 15TH AVENUE TAXI RANK

- 7.1.1.3 ALEXANDRA MAIN TAXI RANK @ 15TH AVENUE (Origin), ALEXANDRA LOCAL OPERATIONS (Destination) -GPCOJATA0327(1001KI1001L900051483)FROM ALEXANDRA MAIN TAXI RANK AT 15TH AVENUE ALEXANDRA VIA THE FOLLOWING ROUTES TO PAN AFRICA: SELBOURNE STREET, INTO JOE NHLANHLA STREET, VASCO DA GAM, MALBORO, ROOSEVELT, EASTBANK, TSUTSUMANI VILLAGE AND LONDON ROAD, AND BACK INTO THE RANK AT 15TH AVENUE RANK, IN REVERSE.
- 7.1.1.3 ALEXANDRA MAIN TAXI RANK @ 15TH AVENUE (Origin), JOHANNESBURG TEMPORARY ALLOCATED TAXI RANK @ CNR ALBERT & DELVERS STREET (Destination) - GPCOJATA0324(1001KI1001L600051484)FROM ALEXANDRA MAIN TAXI RANK AT 15TH AVENUE, RIGHT INTO ROOSEVELDT STREET, RIGHT INTO WATT STREET INTO PAN AFRICA TAXI RANK, LEFT INTO 3RD STREET, RIGHT INTO WATT STREET, LEFT INTO MAIN PRETORIA ROAD, PROCEED TO LOUIS BOTHA AVENUE, PROCEED TO CLARENDON PLACE, PROCEED TO KLEIN STREET, PROCEED INTO VON WILLIEGH STREET, LEFT INTO JOHANNESBURG TEMPOARY ALLOCATED TAXI RANK @ CORNER OF ALBERT AND DELVERS STREET).

RETURN JOURNEY, WITH THE SAME ROUTE UP TO PAN AFRICA TAXI RANK, LEFT INTO 2ND STREET, PROCEED T0 SELBOURNE STREET, LEFT INTO 12TH AVENUE, RIGHT INTO SELBOURNE NORTH, RIGHT INTO 15TH AVENUE, LEFT INTO SELBOURNE, RIGHT INTO 18TH AVENUE, LEFT INTO ROOSEVELDT VIA EASTBANK, FAR EASTBANK, RIGHT INTO FAR EASTBANK DRIVE, LEFT INTO SOUTH AFRICA CRESCENT IN TSUTSUMANI VILLAGE, BACK USING SAME ROUTE TO 15TH AVENUE TAXI RANK.

7.1.1.3 ALEXANDRA MAIN TAXI RANK @ 15TH AVENUE (Origin), RIET-GAT TAXI RANK (MABOPANE) (Destination) -GPCOJATA0301(1001KI1001KJ10051486)FROM ALEXANDRA MAIN TAXI RANK AT 15TH AVENUE, RIGHT INTO ROOSEVELT, INTO WATT STREET, VIA PAN AFRICA TAXI RANK, BACK TO INTO MAIN PRETORIA ROAD VIA HALFWAY HOUSE INTO OLD JOHANNESBURG ROAD VIA VALHALLA AND VOORTREKKER HOOGTE INTO POTGIETER STREET. TURN LEFT INTO BLOED STREET, TURN RIGHT INTO D.F MALAN DRIVE WEST, LEFT INTO R80, LEFT CURVE AND PROCEED STRAIGHT INTO R80, TURN RIGHT INTO MABOPANE STATION INTO RIET-GAT TAXI RANK, RETURN VIA THE SAME ROUTE IN REVERSE.

- 7.1.1.3 ALEXANDRA MAIN TAXI RANK @ 15TH AVENUE (Origin), BELLE OMBRE BUS AND TAXI TERMINUS (Destination) -GPCOJATA0302(1001KI1001KK10051487)FROM ALEXANDRA MAIN TAXI RANK AT 15TH AVENUE, TURN RIGHT INTO ROOSEVELDT STREET, INTO WATT STREET, VIA PAN AFRICA TAXI RANK, BACK INTO WATT STREET, TURN LEFT INTO MAIN PRETORIA ROAD VIA HALFWAY HOUSE, INTO OLD JOHANESSBURG ROAD VIA VALHALLA, VIA VOORTREKKER HOOGTE INTO POTGIETER STREET, TURN RIGHT INTO SCHUBART STREET, INTO BELLE OMBRE BUS AND TAXI TERMINUS, RETURN VIA SCHUBART STREET, TURN RIGHT INTO STRUBEN STREET, TURN RIGHT INTO POTGIETER STREET AND RETURN VIA THE SAME ROUTE IN REVERSE.
- 7.1.1.3 ALEXANDRA MAIN TAXI RANK @ 15TH AVENUE (Origin), DOORNFONEIN BUS AND TAXI TERMINALS (RANK) (Destination) - GPCOJATA0314(1001KI1001KX00051488)FROM ALEXANDRA MAIN TAXI RANK AT 15TH AVENUE, TURN RIGHT INTO ROOSEVELDT, RIGHT INTO WATT STREET, PROCEED TO PAN AFRICA TAXI RANK TURN LEFT INTO 3RD STREET, TURN RIGHT INTO WATT STREET, TURN LEFT INTO MAIN PRETORIA ROAD PROCEED INTO LOUIS BOTHA AVENUE, TURN LEFT INTO JOE SLOVO DRIVE, LEFT INTO ST ANDREWS STREET, TURN RIGHT INTO BUS AND TAXI TERMINALS IN DOORFONTEIN.

RETURN JOURNEY: TURN RIGHT INTO CHARLES STREET, BACK INTO JOE SLOVO, RETURN JOUNEY AS DESCRIBED ABOVE IN REVERSE.

7.1.1.3 ALEXANDRA MAIN TAXI RANK @ 15TH AVENUE (Origin), SANDRINGHAM MAIN TAXI RANK (Destination) -GPCOJATA0312(1001KI1001KV00051489)FROM ALEXANDRA MAIN TAXI RANK AT 15TH AVENUE, TURN RIGHT INTO ROOSEVELDT, RIGHT INTO WATT STREET, TURN RIGHT INTO PAN AFRICA TAXI RANK, TURN RIGHT INTO 2ND STREET,TURN LEFT INTO JOHANNESBURG ROAD, PROCEED TO PRETORIA ROAD, LEFT INTO MODDERFONTEIN ROAD, PROCEED INTO GEORGE AVENUE, LEFT INTO ANNE STREET, INTO THE SANDRINGHAM MAIN TAXI RANK.

RETURN JOURNEY: SAME AS ROUTE VERIFIED BY KHUTHELE! (* TO BE COPIED AND PASTE)

- 7.1.1.3 ALEXANDRA MAIN TAXI RANK @ 15TH AVENUE (Origin), EDEN MALL MAIN TAXI RANK (EDENVALE) (Destination) - GPCOJATA0308(1001KI1001KQ00051490)FROM ALEXANDRA MAIN TAXI RANK AT 15TH AVENUE, TURN RIGHT INTO ROOSEVELDT, RIGHT INTO WATT STREET, VIA PAN AFRICA TAXI RANK. TURN RIGHT INTO 2NDSTREET, TURN LEFT INTO LONDON ROAD, RIGHT INTO CANNING AVENUE, PROCEED INTO MAIN ROAD, PROCEED INTO WORDSWORTH ROAD, LEFT INTO MODDERFONTEIN ROAD, RIGHT INTO M37 EDENVALE ROAD, LEFT INTO TERRACE ROAD, VIA SHAKA TAXI RANK, BACK INTO TERRACE ROAD, RIGHT INTO COLUMBUS STREET, PROCEED INTO FOUNTAIN ROAD, TURN LEFT INTO EDENVALE ROAD, OFF LOAD AND PICK UP AT EASTELEIGH TAXI RANK. PROCEED INTO EDENVALE ROAD, TURN LEFT INTO VOORTREKKER AVENUE, TURN LEFT INTO EDEN MALL TAXI RANK, TURN LEFT INTO THIRD STREET, RIGHT INTO VAN RIEBEECK AVENUE, IN RETURN USING THE SAME ROUTES INDICATED ABOVE.
- 7.1.1.3 ALEXANDRA MAIN TAXI RANK @ 15TH AVENUE (Origin), KILLARNEY TEMPORARY ALLOCATED TAXI RANK @KILLARNEY AVENUE AND 3RD STREET (Destination) - GPCOJATA0315(1001KI1001KY00051492)FROM ALEXANDRA MAIN TAXI RANK AT 15TH AVENUE, TURN RIGHT INTO ROOSEVELDT, RIGHT INTO WATT STREET, INTO PAN AFRICA TAXI RANK, LEFT INTO 3RD STREET, RIGHT INTO WATT STREET, LEFT INTO MAIN PRETORIA ROAD, PROCEED TO LOUIS BOTHA AVENUE, RIGHT INTO CORLETT DRIVE, LEFT INTO SCOTT STREET, PROCEED TO ATHOL OAKLANDS STREET, RIGHT INTO KRUGER STREEET, RIGHT INTO 17TH STREET, LEFT INTO CENTRE STREET, RIGHT INTO RIVIERA ROAD, LEFT INTO KILLARNEY AVENUE, INTO 3RD STREET AVENUE TAXI RANK.

RETURN JOURNEY: INTO 3TH STREET, INTO KILLARNEY AVENUE INTO 5TH STREET, BECOMES THE SAME AS ABOVE UP TO PAN AFRICA TAXI RANK. OFF-LOAD PASSENGERS THEN TURN LEFT IN 2ND STREET, RIGHT INTO SELBOURNE, LEFT INTO 12TH AVENUE, RIGHT INTO SELBOURNE NORTH, RIGHT INTO 15TH AVENUE, LEFT INTO SELBOURNE, RIGHT INTO 18TH AVENUE, LEFT INTO ROOSEVELDT, RIGHT INTO FAR EASTBANK DRIVE, LEFT INTO SA AVENUE, RIGHT INTO SA CRESCENT INTO TSUTSUNAMI VILLAGE AND RETURN TO 15TH AVENUE TAXI RANK.

7.1.1.3 JOHANNESBURG JACK MINCER TAXI RANK (Origin), QUEENS (Parktown Estate) (Destination) -GPCOJATA0341(1001YI135KIH00058476)FROM JOHANNESBURG PARK CENTRAL / JACK MINCER TAXI RANK, LOAD, TURN RIGHT INTO TWIST STREET, TURN LEFT INTO CLARENDON PLACE, TURN LEFT INTO BOUNDARY ROAD, TURN LEFT INTO RIDGE ROAD, TURN RIGHT INTO YORK STREET, PROCEED INTO JUBILEE STREET, TURN RIGHT INTO QUEENS STREET, PROCEED TO JOHANNESBURG HOSPITAL TAXI RANK, DROP OFF AND LOAD. RETURN ROUTE

FROM JOHANNEBSURG HOSPITAL TAXI RANK, LOAD, TURN LEFT INTO JUBILEE STREET, PROCEED AND TURN LEFT INTO RIDGE ROAD, TURN RIGHT INTO BOUNDARY ROAD, TURN RIGHT INTO WILLIES ROAD, TURN LEFT INTO CLAIM STREET, TURN RIGHT INTO PLEIN STREET, PROCEED INTO JOHANNESBURG PARK CENTRAL TAXI RANK, DROP OFF AND LOAD.

7.1.1.4 JOHANNESBURG JACK MINCER TAXI RANK (Origin), Cresta Mall (Beyers Naude Street) (Destination) -GPCOJ(ATA)0348(1001YI1000EL00123462)FROM 15TH AVENUE TAXI RANK, LOAD, PROCEED INTO ROOSEVELT STREET, PROCEED INTO WATT STREET, PROCEED INTO PAN AFRICA TAXI RANK, PROCEED INTO OLD MAIN PRETORIA ROAD, PROCEED INTO LOUIS BOTHA AVENUE, TURN RIGHT INTO CORLETT DRIVE, TURN LEFT INTO OXFORD ROAD, TURN RIGHT INTO JILICOE DRIVE, TURN LEFT INTO JAN SMUTS AVENUE, TURN RIGHT INTO 7TH AVENUE, PROCEED PASS PARKHURST INTO TANA ROAD, TURN RIGHT INTO LINDEN ROAD, PROCEED INTO 3RD AVENUE, PROCEED AND PASS LINDEN, PROCEED INTO REPUBLIC ROAD, TURN LEFT INTO CRESTA SHOPPING CENTER PARKING AND RETURN

1) AOGPGP0110501 2) MM BUTHELEZI 6702035283089	3) 22-2ND AVENUE, ALEXANDRA TOWNSHIP,
5	SANDTON, 2090 ALEXANDRA TAXI ASSOCIATION
4) not available New OL6)	5) 1 x 14 (Seating) Gazette Number: GPGWR273(JHB)NEW APPL (30 Mar 2017)

- 7.1.) Proposed List of Routes
- 7.1.1.) Minibus taxi-type service
- 7.1.1.1. ALEXANDRA MAIN TAXI RANK @ 15TH AVENUE (Origin), SANDTON MAIN TAXI RANK @ 5TH STREET (Destination) - GPCOJATA0331(1001KI1001KU00051436)FROM ALEXANDRA MAIN TAXI RANK @ 15TH AVENUE, TURN RIGHT INTO ROOSEVELDT, RIGHT INTO WATT STREET, INTO PAN AFRICA TAXI RANK, LEFT INTO 3RD STREET, TURN RIGHT INTO WATT STREET, LEFT INTO MAIN PRETORIA ROAD, TURN RIGHT ARKWRITE ROAD, PROCEED TO GRAYSTON DRIVE, TURN LEFT INTO KATHERINE STREET, TURN RIGHT INTO 5TH STREET TAXI RANK, LEFT INTO RIVONIA ROAD, TURN LEFT INTO WEST STREET, LEFT INTO GRAYSTON DRIVE, TURN RIGHT INTO 11TH AVENUE IN BENMORE, PROCEED INTO PARKMORE BUS TAXI TERMINALS, PROCEED TO PARKMORE GARDEN, TURN RIGHT INTO OLYMPIA AVENUE, PROCEED INTO CALORAIN DRIVE, TURN LEFT INTO BALLYCLARE DRIVE, RIGHT INTO RIVER CLUB SHOPPING CEBTRE, BACK INTO COLORANE DRIVE, LEFT INTO SUMMIT DRIVE, INTO BRYANSTON, TURN RIGHT INTO RIVERSIDE SHOPPING CENTRE, BACK INTO BRYNSTON DRIVE, INTO BRYNSTON SHOPPING CENTRE, BACK INTO BRYSTON DRIVE, INTO SUMMIT DIVE, INTO MORNING SIDE SHOPPING CENTRE, LEFT INTO RIVONIA ROAD VI AMORNING SIDE MANOR, INO RIVONIA BOULEVARD, BACK TO RIVONIA ROAD, LEFT INTO 12TH AVENUE, INTO PETERVALE SHOPPING CETRE, BACK INTO RIVONIA ROAD, LEFT INTO WITKOPEN ROAD, TURN RIGHT INTO PAULSHOF, BACK INTO WITKOPEN ROAD, TURN LEFT IN WILLIAM NICOL INOT MONTECASINO BOULEVARD, BACK IN WILLIAM NICOL DRIVE, VIA SLOWNS SHOPPING CENTER, BACK INTO WILLIAM NICOL, LEFT INTO KING FISHER STREET, PROCEED INTO DOUGLAS SHOPPING CENTRE, BACK INTO WILLIAM NICOL, LEFT INTO FOURWAY SHOPPING CENTRE, BACK INTO WILLIAM NICOL VIA FOURWAYS GARDEN VIA LONEHILL SHOPPING CENTRE, BACK INTO MAIN ROAD, LEFT INTO WITKOPEN, LEFT INTO SUNNINGHILL BUSINESS PARK, TURN BACK WITH NANYUKA STREET INTO BOWLING STREET INTO GALOR MANOR, INTO GALOR MANOR SHOPPING CENTRE, LEFT INTO KELVIN DRIVE, INTO WOODMEAD SHOPPING CENTRE, LEFT INTO MAIN PRETORIA ROAD, INTO GIBSON DRIVE, INTO BARKLEY SHOPPING CENTRE, INTO KELVIN SHOPPING CENTRE, BACK INTO MAIN PRETORIA, INTO WOODLANDS DRIVE, LEFT INTO BOWLING STREET, INTO KRAMERVILLE CBD AREA, INTO CATHRINE STREET, **RIGHT INTO 5TH STREET TAXI RANK**

RETURN WITH THE SAME ROUTE AS ABOVE IN REVERSE

7.1.1.2. ALEXANDRA MAIN TAXI RANK @ 15TH AVENUE (Origin), REEDS SHOPPING CENTRE IN ROOIHUISKRAAL (Destination) - GPCOJATA0303(1001KI1001KL10051454)FROM ALEXANDRA MAIN TAXI RANK AT 15TH AVENUE, TURN RIGHT INTO ROOSEVELT, TURN LEFT INTO WATT STREET VIA PAN AFRICA TAXI RANK, BACK INTO WATT STREET, TURN RIGHT INTO MAIN PRETORIA ROAD, TURN LEFT INTO MALBORO AVENUE, TURN RIGHT INTO N1 NORTH, TURN LEFT INTO ROOI HUISKRAAL OFF RAMP (121) OLD JOHANNESBURG ROAD (R101), TURN LEFT INTO UITSIG AVENUE, TURN LEFT INTO ROOI HUISKRAAL AVENUE, THE REEDS MALL TAXI RANK AND RETURN VIA THE SAME ROUTE IN REVERSE.

- 7.1.1.3. MIDRAND MAIN TAXI RANK @ HALFWAY HOUSE (Origin), CENTURION TAXI RANK (Destination) -GPCOJATA0305(1001KN1001KT10051455)FROM HALFWAY TAXI RANK, RIGHT INTO OLD PRETORIA MAIN ROAD , RIGHT INTO BRAKFONTEIN ROAD, BACK INTO OLD JOHANNESBURG ROAD (R101), RIGHT INTO ROOIHUISKRAAL AVENUE INTO SHOPPING CENTRE , BACK INTO OLD JOHANNESBURG ROAD, RIGHT INTO SAREL BAARD STREET (M25), DROP OFF AND PICK UP AT VICKI DRIVE (CICULAR), BACK INTO SAREL STREET (M25), RIGHT INTO OLD JOHANNESBURG ROAD (R101), RIGHT INTO LENCHEN-AVENUE, PROCCED INTO LENCHEN-AVENUE NORTH, PROCEED INTO SUID STREET, LEFT INTO THE BUS AND TAXI TERMINAL IN CENTURION AND RETURN VIA THE SAME ROUTE IN REVERSE.
- 7.1.1.4. JOHANNESBURG PARK CENTRAL TAXI RANK/JACK MINCER (Origin), LIMBRO PARK BUSINESS CENTRE TEMPORARY ALLOCATED TAXI RANK (Destination) - GPCOJATA0332(1001KS1001KW00051456)FROM JCK MINCER PARK CENTRAL TAXI RANK, TURN LEFT INTO TWIST, TURN RIGHT INTO CLARANDON PLACE, PROCEED INTO LOUI BOTHA AVE, TURN RIGHT INTO HATHON STREET, TURNLEFT INTO JOSEPH STREET, TURN RIGHT INTO ATHOL, TURN LEFT INTO JHB ROAD, TURN LEFT MODDERFONTEIN ROAD, TURN LEFT WORDSWORTH STREET, TURN RIGHT INTO SHAKESPEAR STREET,
- 7.1.1.5. JOHANNESBURG PARK CENTRAL TAXI RANK/JACK MINCER (Origin), RANDBURG MAIN TAXI RANK @ HOMESTEAD ROAD (Destination) - GPCOJATA0325(1001KS1001L700051457)FROM JOHANNESBURG PARK CENTRAL TAXI RANK, LEFT INTO TWIST STREET PROCEED INTO EMPIRE ROAD, RIGHT INTO JAN SMUTS AVENUE, LEFT INTO RANDBURG TAXI RANK (OFF-LOAD), BACK INTO JAN SMUTS, RIGHT INTO HENDRICK VERWOERD DRIVE, LEFT INTO HOMESTEAD TAXI RANK (OFF-LOAD), BACK INTO HENDRICK VERWOERD INTO MAIN ROAD, TURN LEFT INTO WILLIAM NICOL, INTO SLOWNS SHOPPING CENTRE, BACK INTO WILLIAM NICOL, RIGHT INTO PETER PLACE, INTO HOMESTEAD TAXI RANK. RETURN WITH THE SAME ROUTE AS ABOVE
- 7.1.1.6. JOHANNESBURG PARK CENTRAL TAXI RANK/JACK MINCER (Origin), SANDTON MAIN TAXI RANK @ 5TH STREET (Destination) - GPCOJATA0329(1001KS1001KU00051458)FROM JOHANNESBURG PARK CENTRAL TAXI RANK, LEFT INTO TWIST STREET, RIGHT CLARENDON PLACE, PROCEED TO LOUIS BOTHA, LEFT HOUGHTON DRIVE, PROCEED TO JOE SLOVO DRIVE TURN INTO RIGHT 2ND STREET, LEFT INTO WEST STREET, PROCEED INTO CENTRAL STREET, RIGHT INTO KRUGER STREET, LEFT INTO ATHOL OAKLANDS, VIA BERNAM, LEFT INTO CORLETT DRIVE, RIGHT INTO RUDD, VIA ILLOVO, INTO RIVONIA ROAD, LEFT INTO WITKOPPEN, INTO CAMBRIDGE ROAD IN PETERVALE. BACK TO SANDTON MAIN TAXI RANK AT 5TH STREET AND BACK IN THE SAME ROUTE IN REVERSE.
- 7.1.1.7. JOHANNESBURG PARK CENTRAL TAXI RANK/JACK MINCER (Origin), CENTURION TAXI RANK (Destination) -GPCOJATA0310(1001KS1001KT10051459)FROM JOHANNESBURG PARK CENTRAL TAXI RANK, LEFT INTO TWIST STREET,TURN RIGHT CLARENDON PLACE, PROCEED INTO LOUIS BOTHA AVENUE, LEFT INTO HOUGHTON DRIVE, PROCEED TO JOE SLOVO DRIVE PROCEED INTO N1 NORTH, RIGHT INTO OLIFANTSFONTEIN OFF RAMP, LEFT INTO OLD PRETORIA ROAD, RIGHT BRAKFONTEIN ROAD, PROCEED INTO HIGHVELD CBD AREA, BACK INTO OLD PRETORIA ROAD, BACK INTO OLD JOHANESSBURG ROAD,RIGHT INTO ROOIHUIS KRAAL AVE INTO THE SHOPPING COMPLEX, BACK INTO OLD JOHANNESBURG ROAD R101, RIGHT INTO SAREL BAAND STREET, M25,PROCEED VICKI DRIVE (CICULAR), SAREL STREET (M25),RIGHT INTO OLD JOHANESSBURG ROAD, (R101), RIGHT INTO LENCHEN AVENUE, NORTH, SUID STREET, TO CENTURION EXISTING TAXI RANK AND RETURN VIA THE SAME ROUTE.
- 7.1.1.8. JOHANNESBURG PARK CENTRAL TAXI RANK/JACK MINCER (Origin), WATERFRONT/AVENTURA GOLF MAIN TAXI RANK (Destination) - GPCOJATA0318(1001KS1001L100051460)FROM JOHANNESBURG PARK CENTRAL TAXI RANK, LEFT INTO TWIST, PROCEED TO CLAREDON PLACE, PROCEED TO EMPIRE ROAD, RIGHT INTO JAN SMUTS, LEFT INTO REPUBLIC ROAD, LEFT INTO WATER FRONT SHOPPING CENTRE (AVENTURA GOLF MAIN TAXI RANK).

RETURN: THE SAME ROUTE IN REVERSE UP TO EMPIRE ROAD, RIGHT INTO CLAREDON PLACE, RIGHT INTO CLAIM STREET, RIGHT INTO PLEIN STREETINTO JACK MINCER TAXI RANK

7.1.1.9. JOHANNESBURG PARK CENTRAL TAXI RANK/JACK MINCER (Origin), BRYANSTON TEMPORARY ALLOCATED TAXI RANK (Destination) - GPCOJATA0317(1001KS1001L000051461)FROM JOHANNESBURG PARK CENTRAL TAXI RANK, TURN LEFT INTO TWIST STREET, INTO EMPIRE ROAD, RIGHT INTO JAN SMUTS AVENUE, RIGHT INTO WILLIAM NICOL HIGHWAY, INTO BRYANSTON SHOPPING CENTRE TEMPORARY ALLOCATED TAXI RANK AT CORNER HOBART ROAD AND WILLIAM NICOL HIGHWAY.

RETURN: INTO WILLIAM NICOL, VIA SILOWNS BACK INT WILLIAM NICOL, INTO JAN SMUTS, LEFT INTO EMPIRE, RIGHT INTO CLAIM STREET, AND RIGHT INTO PLEIN STREET INTO PARK CENTRAL.

- 7.1.1.1 JOHANNESBURG PARK CENTRAL TAXI RANK/JACK MINCER (Origin), LIMBRO PARK BUSINESS CENTRE TEMPORARY ALLOCATED TAXI RANK (Destination) - GPCOJATA0313(1001KS1001KW00051462)FROM JOHANNESBURG PARK CENTRAL TAXI RANK, TURN RIGHT INTO TWIST, CLAREDON PLACE, LOUIS BOTHA AVENUE, RIGHT INTO DUNNATOR, HATHORN, LEFT VILJOEN, JOSEPH AVENUE, ATHOL, JOHANESSBURG ROAD. LEFT INTO 2ND STREET, CORLET DRIVE, VAN DER LINDE, CANNING ROAD, MAIN ROAD, SHAKESPEARE ROAD, RIGHT VICTORIA ROAD, LEFT INTO SHERDIDAN ROAD, RIGHT INTO LONDON ROAD, LEFT INTO 1ST ROAD, LEFT INTO 2ND AVENUE, RIGHT INTO 3RD ROAD, LEFT INTO MALBORO ROAD, RIGHT INTO LIMBRO PARK BUSINESS CENTRE TEMPORARY ALLOCATED TAXI RANK AND RETURN WITH THE SAME ROUTE IN REVERSE.
- 7.1.1.1 JOHANNESBURG PARK CENTRAL TAXI RANK/JACK MINCER (Origin), MIDRAND MAIN TAXI RANK @ HALFWAY HOUSE (Destination) - GPCOJATA0339(1001KS1001KN00051463)FROM JOHANNESBURG PARK CENTRAL TAXI RANK/ JACK MINCER IN NOORD STREET INTO TWIST STREET, INTO CLARENDON PLACE, INTO LOUIS BOTHA AVENUE, INTO HOUGHTON DRIVE, INTO N1 NORTH. RIGHT MALBORO DRIVE, LEFT INTO MAIN PRETORIA ROAD VIA KELVIN, RIGHT INTO GIBSON DRIVE, INTO BUCCLEUCH SHOPPING CENTRE, BACK INTO MAIN PRETORIA ROAD, RIGHT INTO WOODMEAD DRIVE, RIGHT INTO WOODMEAD SHOPPING CENTRE (OFF-LOAD & PICK-UP PASSENGERS), BACK INTO WOODMEAD DRIVE, TURN RIGHT INTO R564, WOODMEAD NORTH, TURN LEFT INTO MAIN PRETORIA ROAD, TURN LEFT INTO ALLANDALE DRIVE, TURN RIGHT INTO BEKKER STREET. INTO WATERFALL PARK (OFF-LOAD & PICK-UP PASSENGERS), PROCEED INTO VORNA VALLEY SHOPPING CENTRE, BACK INTO LEVER ROAD, PROCEED TO HALFWAY SHOPPING CENTRE, BACK TO LEVER ROAD, INTO MIDWAY SHOPPING CENTRE, PROCEED TO SUPER SPAR SHOPPING CENTRE, PROCEED TO CARLSWALD SURBURB, BACK INTO LEVER ROAD, PROCEED TO MIDWAY SHOPPING CENTRE, PROCEED INTO VODA WORLD, THEN PROCEED TO NOORDWYK SHOPPING CENTRE, BACK INTO LEVER ROAD, INTO LE ROUX AVE, VIA CENETARY CENTRE, INTO GRAND CENTRAL (OFF-LOAD & PICK UP PASSENGERS), BACK INTO RICHARDS AVENUE, VIA GALLAGER ESTATE, TURN INTO MAIN PRETORIA ROAD, INTO HALFWAY HOUSE TAXI RANK, TURN RIGHT INTO MAIN PRETORIA ROAD VIA CROWTHRONE, BACK INTO MAIN PRETORIA ROAD, INTO COOPERATE PARK INDUSTRY, BACK TO PRETORIA ROAD INTO COOPERATES PARK NORTH, TURN RIGHT INTO SAMRAND PARK, TURN LEFT INTO OLIEVENHOUTBOSCH VIA KOSMOSDAL INDUSTRY (PICK UP & OFF-LOAD), INTO SAMRAND INDUSTRIAL AREA, BACK WITH THE SAME ROUTE TO JOHANNESBURG IN REVERSE.
- 7.1.1.1 JOHANNESBURG PARK CENTRAL TAXI RANK/JACK MINCER (Origin), NORWOOD BUS AND TAXI TERMINAL AT ATHOL AND HAMLIN STREET (Destination) - GPCOJATA0321(1001KS1001L300051464)FROM JOHANNESBURG PARK CENTRAL TAXI RANK/ JACK MINCER TAXI RANK, LEFT INTO TWIST STREET, INTO CLAREDON PLACE, LOUIS BOTHA, TURN LEFT INTO OSBORN DRIVE, TURN RIGHT INTO GRANT AVENUE, PROCEED INTO 6TH AVENUE, TURN RIGHT INTO NORWOOD SHOPPING CENTRE, BACK INTO 6TH AVENUE, TURN RIGHT INTO HAMLIN EXTENSION, TURN INTO BUS AND TAXI TERMINAL AT ATHOL ROAD, BACK INTO HAMLIN STREET, TURN RIGHT INTO SCOTTS STREET (OFF-LOAD & PICK UP PASSENGERS), BACK INTO HAMLIN STREET, INTO BUS & TAXI TERMINAL AND RETURN VIA THE SAME ROUTE IN REVERSE.
- 7.1.1.1 JOHANNESBURG PARK CENTRAL TAXI RANK/JACK MINCER (Origin), MODDERFONTEIN BUS AND TAXI TERMINUS (Destination) - GPCOJATA0322(1001KS1001L400051465)FROM JOHANNESBURG PARK CENTRAL TAXI RANK/ JACK MINCER, TURN LEFT INTO TWIST STREET AND TURN RIGHT INTO CLARENDON PLACE JOINING LOUIS BOTHA AVENUE. PROCEEDING TO ORANGE GROVE AND RIGHT INTO DUNNATOR STREET, LEFT INTO HATHORN STREET STRAIGHT INTO GEORGE AVENUE AND RIGHT INTO CLUB STREET, RIGHT INTO 8TH AVENUE, RIGHT INTO 4TH STREET, TURN LEFT INTO VAN RIEBEECK IN EDENVALE AND PROCEED WITH VAN RIEBEECK STREET, TURN RIGHT INTO GREENSTONE SHOPPING CENTRE, BACK INTO EDENVALE ROAD THEN PROCEED LONGMEADOW BUSSINESS PARK (OFF-LOAD AND LOAD PASSENGERS AT EAST CIRCLE), TURN LEFT INTO MODDERFONTEIN ROAD, (R25), CURVE LEFT INTO JOHANNESBURG ROAD, PROCEEDING INTO CANRENARY STREET, LEFT HIGH STREET, LEFT AGAIN INTO BLOEMFONTEIN AVENUE, UP TO MODDERFONTEIN BUS AND TAXI TERMINUS.

RETURN JOURNEY: BACK INTO BLOEFONTEIN AVENUE, INTO GEORGE STREET, RIGHT INTO MODDERFONTEIN ROAD (R25) CIRCLE, INTO FOUNDERS VIEW BUSINESS INDUSTRY, BACK INTO MODDERFONTEIN ROAD (R25) INTO THE SAME ROUTE DESCRIBED ABOVE TO JOHANNESBURG.

7.1.1.1 JOHANNESBURG PARK CENTRAL TAXI RANK/JACK MINCER (Origin), FOURWAYS SHOPPING CENTRE MAIN TAXI RANK (Destination) - GPCOJATA0338(1001KS1001LE00051466)FROM JOHANNESBURG PARK CENTRAL TAXI RANK/ JACK MINCER, TURN LEFT INTO TWIST STREET, TURN RIGHT INTO CLAREDON PLACE, PROCEED TO LOUIS BOTHA AVENUE, TURN LEFT INTO HOUGHTON DRIVE, PROCEED TO JOE SLOVO DRIVE, INTO N1 NORTH, PROCEED TO BEN SCHOEMAN INTO ROODEPOORT HIGHWAY, TURN LEFT R511 WILLIAM NICOL DRIVE, TURN SLOWNS SHOPPING CENTER, BACK INTO WILLIAM NICOL, LEFT INTO KING FISCHER STREET, INTO DOUGLASDALE SHOPPING CENTRE, BACK INTO WILLIAM NICOL, TURN RIGHT INTO MONTE CASINO BULARVARD, INTO TAXI RANK AT MONTE CASINO (OFF-LOADING & PICK UP PASSENGERS), TURN LEFT INTO WITTENKOPEN ROAD, RIGHT INTO PINELOPE STREET, INTO FOURWAYS CROSSING SHOPPING CENTRE,

LEFT INTO WILLIAM NICOL, INTO GRAIGAVON STREET, INTO FOURWAY SHOPPING CENTRE (OFF-LOADING PASSENGERS), PROCEED TO ROOS STREET, TURN RIGHT INTO URANIUM STREET, RIGHT INTO LONEHILL BULAVARD INTO LONHILLE SHOPPING CENTRE, INTO TAXI LOADING BAY,

RETURN JOURNEY:

TURN RIGHT INTO LONEHILLE BOULEVARD, TURN LEFT INTO MAIN ROAD LEFT INTO ZINNIA ROAD INTO CASTLE KAYALAMI. BACK INTO MAIN ROAD. TURN RIGHT INTO WITKOPPEN ROAD, RIGHT INTO WILLIAM NICOL, AND LEFT INTO GRAIGAVON INTO FOURWAYS TAXI RANK. BACK TO JOHANNESBURG USING THE SAME ROUTE.

- 7.1.1.1 JOHANNESBURG PARK CENTRAL TAXI RANK/JACK MINCER (Origin), SANDTON MAIN TAXI RANK @ 5TH STREET (Destination) - GPCOJATA0328(1001KS1001KU00051467)FROM JOHANNESBURG PARK CENTRAL TAXI RANK/ JACK MINCER, TURN LEFT INTO TWIST, TURN RIGHT INTO CLARENDEN PLACE, PROCEED TO LOUIS BOTHA AVENUE, LEFT INTO HOUGHTON DRIVE INTO JOE SLOVO DRIVE, TURN RIGHT INTO NEWTON ROAD, TURN LEFT WEST STREET, PROCEED STRAIGHT INTO CENTRAL STREET. TURN RIGHT INTO PRETORIA STREET VIA OAKLANDS, LEFT INTO KRUGER STREET, TURN LEFT INTO ATHOL OAKLANDS ROADS VIA BERNAM, TURN LEFT INTO CENTRAL AVENUE, TURN RIGHT INTO RIVONIA ROAD. LEFT INTO SANDTON TAXI RANK, BACK INTO RIVONIA ROAD, TURN LEFT INTO GRAYSTON DRIVE, TURN RIGHT INTO 11TH STREET IN BENMORE. VIA PARKMORE BUS AND TAXI TERMINAL , PROCEED TO PARKMORE GARDERNS, TURN RIGHT INTO OLYMPIA AVENUE, PROCEED INTO COLERAINE DRIVE TURN LEFT INTO BALLYCLARE DRIVE, RIGHT INTO RIVER CLUB SHOPPING CETRE, LFET INTO COLERAINE DRIVE, TURN LEFT INTO SUMMIT DRIVE INTO RIVERSIDE SHOPING CENTRE, BACK INTO BRYNSTON DRIVE, BACK INTO SUMMIT DRIVE VIA MORNING SHOPPING CENTRE, PROCEED TO MORNING SIDE MANOR, BACK INTO RIVONIA ROAD, RIGHT INTO RIVONIA BOULERVARD, LEFT INTO 12TH STREET, PETER VALE BACK INTO RIVONIA ROAD, LEFT INTO WITKOPEN, R564, LEFT INTO CAMBRIDGE BUSINESS PARK, INTO CAMBRIDGE ROAD INTO PETER VALE, TURN RIGHT INTO PAULSHOF PROCEED TO UMHLANGA AVENUE, LEFT INTO WITKOPEN ROAD(R564), LEFT INTO RIVONIA ROAD, PROCEED TO LEEUKOP GOLF COURSE.RETURN TO LEEUKOP ROAD INTO THE SHOPPING CENTER, INTO RIVONIA ROAD, LEFT INTO WITKOPEN, LEFT INTO NANYUKI ROAD INT SUNNINGHILL BUSINNES PARK, BACK INTO NANYUKI ROAD INTO BOLLING AVENUE, INTO GALOR MANOR, RIGHT INTO GALOR MANOR SHOPPING CENTER. BACK INTO BOLLING ROAD. STRAIGHT INTO KRAMER VILLE CBD AREA. PROCEED TO CATHRINE STREET, INTO 5TH STREET TAXI RANK IN SANDTON.
- 7.1.1.1 JOHANNESBURG PARK CENTRAL TAXI RANK/JACK MINCER (Origin), JABULA MAIN TAXI RANK IN EDENVALE (Destination) - GPCOJATA0334(1001KS1001LB10051468)FROM JOHNNESBURG PARK CENTRAL TAXI RANK, TURN LEFT INTO TWIST STREET, TURN RIGHT INTO CLARENDON PLACE, PROCEED TO LOUIS BOTHA, TURN RIGHT INTO 7TH STR, LEFT INTO 9TH, RIGHT INTO 8TH AVENUE, PROCEED TO CLUB STR PROCEED INTO LINKSFIELD ROAD VIA GLENDOWER, INTO 8TH AVENUE, RIGHT INTO 4TH STREET, RIGHT INTO VAN RIEBECK AVENUE (OFF-LOAD AT EDENMALL RANK) BACK INTO VAN RIEBECK STREET (OFF-LOADING AT EASTLEIGH), BACK INTO EDENVALE ROAD, RIGHT INTO GREENSTONE SHOPPING CENTRE, BACK INTO EDENVALE ROAD INTO LONG MEADOW CIRCLE, BACK INTO EDENVALE ROAD, INTO VAN RIEBECK STREET, RIGHT INTO 7TH STREET, PROCEED INTO JABULA TAXI RANK IN EDENVALE.

RETURN: FROM 7TH STREET, TURN RIGHT INTO POTGIETER STREET, USING THE SAME ROUTE AS ABOVE IN REVERSE.

- 7.1.1.1 MIDRAND MAIN TAXI RANK @ HALFWAY HOUSE (Origin), BELLE OMBRE BUS AND TAXI TERMINUS (Destination) -GPCOJATA0307(1001KN1001KK10051469)FROM MIDRAND MAIN TAXI RANK, TURN RIGHT INTO MAIN STREET, TURN RIGHT INTO PRETORIA MAIN ROAD, TURN RIGHT INTO BRAKFONTEIN ROAD, PROCEED TO HIGHVELD CBD AREA, BACK INTO OLD JOHANNESBURG ROAD, TURN RIGHT INTO ROOIHUISKRAAL INTO THE SHOPPING COMPLEX, BACK INTO OLD JOHANNESBURG ROAD, VIA VALHALLA, PROCEED TO VOORTREKKER HOOGTE, INTO POTGIETER STREET, INTO BELLE OMBRE TAXI AND BUS TERMINALS. RETURN JOURNEY INTO SCHUBART STREET INTO THE SAME ROUTE DESCRIBED ABOVE.
- 7.1.1.1 MIDRAND MAIN TAXI RANK @ HALFWAY HOUSE (Origin), RIET-GAT TAXI RANK (MABOPANE) (Destination) -GPCOJATA0333(1001KN1001KJ10051470)FROM MIDRAND TAXI RANK, LOAD, TURN RIGHT INTO SOUTH STREET, tURN RIGHT INTO OLD PRETORIA MAIN ROAD, PROCEED STRAIGHT INTO VALLALA VOORTREKKER HOOGTER, PROCEED STRAIGHT INTO POTGIETER STREET, TURN LEFT BLOED STREET, TURN RIGHT INTO DF MALAN DRIVE WEST, TURN LEFT INTO R80 (MABOPANE HIGHWAY), PROCEED AND TURN LEFT INTO MABOPANE STATION REITGAT TAXI RANK, DROP OFF AND LOAD

7.1.1.1 RANDBURG MALL TAXI RANK @ JAN SMUTS & HENDRICK VERWOERD DRIVE (Origin), JOHANNESBURG PARK CENTRAL TAXI RANK/JACK MINCER (Destination) - GPCOJATA0340(1001L81001KS00051471)FROM RANDBURG MALL TAXI RANK AT JAN SMUTS AND HENDRICK VERWOERD AVENUES, TURN RIGHT INTO JAN SMUTS AVENUE, LEFT INTO WELLS AVENUE, PROCEED INTO MAIN AVENUE, RIGHT INTO 4TH AVENUE, PROCEED INTO 7TH AVENUE, LEFT INTO NEW TOWN AVENUE, VIA KILLARNEY, RIGHT INTO JOE SLOVO DRIVE, PROCEED INTO HOUGHTON DRIVE, RIGHT INTO LOUIS BOTHA AVENUE, TURN LEFT INTO CLAIM STREET, TURN RIGHT INTO PLEIN STREET INTO JACK MINCER/PARK CENTRAL TAXI RANK.

RETURN JOURNEY: LEFT INTO TWIST STREET, RIGHT INTO CLAREDON PLACE, THEN FOLLOW THE ROUTE AS ABOVE.

7.1.1.2 SANDTON MAIN TAXI RANK @ 5TH STREET (Origin), BELLE OMBRE BUS AND TAXI TERMINUS (Destination) -GPCOJATA0311(1001KU1001KK10051472)FROM SANDTON MAIN TAXI RANK AT 5TH STREET, INTO KATHRINE STREET TURN RIGHT INTO MARLBORO DRIVE, TURN LEFT INTO N1 NORTH PROCEED INTO POTGIETER STREET, INTO BELLE OMBRE TAXI AND BUS AND TERMINALS.

RETURN JOURNEY : INTO SCHUBART AND INTO N1 NO SOUTH, TURN LEFT INTO ROODEPOORT HIGHWAY, TURN LEFT INTO RIVONIA OFF-RAMP INTO RIVONIA ROAD VIA RIVONIA MORNING SIDE , TURN RIGHT INTO SANDTON TAXI RANK.

7.1.1.2 ALEXANDRA MAIN TAXI RANK @ 15TH AVENUE (Origin), EASTGATE MAIN TAXI RANK @ THE SHOPPING CENTRE (Destination) - GPCOJATA0336(1001KI1001LD10051473)STARTING FROM ALEXANDRA MAIN TAXI RANK AT 15TH AVENUE TAXI RANK, TURN RIGHT INTO ROOSEVELDT, RIGHT INTO WATT STREET, INTO PAN AFRICA TAXI RANK, LEFT INTO 3RD STREET, RIGHT INTO WATT STREET, LEFT INTO MAIN PRETORIA ROAD, PROCEED TO LOUIS BOTHA AVENUE, LEFT INTO ATHOL AVENUE, PROCEED LEFT INTO FREDERICK STREET. PROCEED INTO FRIEDLAND AVENUE, INTO QUEENS STREET, LEFT INTO CUMBERLAND ROAD, PROCEED INTO BRADFORD ROAD, LEFT INTO EASTGATE TAXI RANK. (OFFLOAD AND PICK-UP PASSENGERS). RETURN INTO CUMBERLAND ROAD, LEFT INTO BEDFORDVIEW SHOPPING COMPLEX, BACK INTO CUMBERLAND ROAD, LEFT INTO KITCHENER AVENUE THROUGH TO MARATHON STREET, RIGHT INTO JULES STREET, TURN LEFT INTO 1ST STREET JOIN MAIN REEF ROAD, LEFT INTO LOWER GERMISTON ROAD, BACK TO MAIN REEF ROAD, USING THE SAME ROUTES UP TO EASTGATE TAXI RANK.

RETURN JOURNEY: USING THE SAME ROUTE TO PAN AFRICA TAXI RANK, LEFT INTO 2ND STREET, PROCEED TO SELBOURNE, LEFT INTO 12TH AVENUE, RIGHT INTO SELBOURNE NORTH, RIGHT INTO 15TH AVENUE, LEFT INTO SELBOURNE, RIGHT INTO 18TH AVENUE VIA EASTBANK, VIA FAR EASTBANK, RIGHT INTO FAR EASTBANK DRIVE, LEFT INTO SA AVENUE, PROCEED TO SA CRESCENT INTO TSUTSUMANI VILLAGE, BACK INTO TAXI RANK @ 15TH AVENUE

7.1.1.2 ALEXANDRA MAIN TAXI RANK @ 15TH AVENUE (Origin), RANDBURG MAIN TAXI RANK @ HOMESTEAD AND HENDRICK VERWOERD DRIVE (Destination) - GPCOJATA0330(1001KI1001LA00051474)FROM 15TH AVENUE TAXI RANK, TURN RIGHT INTO ROOSEVELT, TURN RIGHT WATT STREET, INTO PAN AFRICA TAXI RANK, LEFT INTO 3RD STREET, RIGHT INTO WATT, LEFT INTO MAIN PRETORIA ROAD, TURN RIGHT ARKWRIGHT ROAD, PROCEED INTO KATHRINE STREET, PROCEED TO GRAYSTON DRIVE, TURN RIGHT INTO SANDTON DRIVE, TURN RIGHT INTO WILLIAM NICO, TURN LEFT REPUBLIC ROAD, TURN RIGHT JAN SMUTS AVENUE, LEFT INTO RANDBURG MALL TAXI RANK(OFF-LOAD & PICK- UP), LEFT INTO JAN SMUTS AVENUE, RIGHT INTO HENDRICK VERWOERD DRIVE, LEFT INTO HOMESTEAD TAXI RANK

RETURN: TURN LEFT INTO HENDRIK VERWORED DRIVE, RIGHT INTO PETER PLACE, LEFT INTO THE SHOPPING CENTER, RETURN TO HENDRIK VERWOERD DRIVE, LEFT INTO JAN SMUTS, RIGHT INTO RANBURG MALL TAXI RANK, PICK-UP, TRAVEL BACK WITH THE SAME ROUTE AS ABOVE.

7.1.1.2 ALEXANDRA MAIN TAXI RANK @ 15TH AVENUE (Origin), MIDRAND MAIN TAXI RANK @ HALFWAY HOUSE (Destination) - GPCOJATA0337(1001KI1001KN00051475)FROM ALEXANDRA MAIN TAXI RANK @ 15TH AVENUE, RIGHT INTO ROOSEVELDT STREET, RIGHT INTO WATT STREET, INTO PAN AFRICA TAXI RANK, LEFT INTO 3RD STREET, RIGHT INTO WATT STREET, RIGHT INTO PRETORIA MAIN ROAD, VIA KELVIN, LEFT INTO ALLANDALE ROAD, RIGHT INTO PRETORIA MAIN ROAD, RIGHT INTO MAIN STREET AT MIDRAND MAIN TAXI RANK (OFF-LOAD), BACK TO MAIN STREET, RIGHT INTO OLD PRETORIA ROAD, RIGHT INTO GRAND CENTRAL (OFF-LOAD), BACK TO MAIN STREET, RIGHT INTO OLD PRETORIA ROAD, RIGHT INTO GRAND CENTRAL (OFF-LOAD, NICO COPERATE, RIGHT INTO OLD PRETORIA ROAD, RIGHT INTO GRAND CENTRAL OFF-LOAD, INTO COPERATE PARK NORTH, RETURN TO MAIN PRETORIA ROAD, RIGHT INTO OLIFANTS ROAD, LEFT INTO LEVER ROAD IN NOORDWYK, LEFT INTO VODA WORLD, LEFT INTO LE ROUX AVENUE, PROCEED TO CRESWALD STREET, PROCEED TO MIDWAY SHOPPING CENTRE, PROCEED VORNA VALLEY, BACK TO LEVER ROAD, INTO LE ROUX TO HALFWAY HOUSE MAIN TAXI RANK IN MIDRAND.

RETURN JOURNEY: AS DESCRIBED ABOVE IN REVERSE.

7.1.1.2 ALEXANDRA MAIN TAXI RANK @ 15TH AVENUE (Origin), JOHANNESBURG PARK CENTRAL TAXI RANK/JACK MINCER (Destination) - GPCOJATA0326(1001KI1001KS00051476)FROM ALEXANDRA MAIN TAXI RANK @ 15TH AVENUE, RIGHT INTO ROOSEVELDT, RIGHT INTO WATT STREET INTO PAN AFRICA TAXI RANK, LEFT INTO 3RD STREET, RIGHT INTO WATT STREET, LEFT INTO MAIN PRETORIA ROAD PROCEED INTO LOUIS BOTHA AVENUE VIA BALFOUR SHOPPING CENTRE VIA ORANGE GROVE VIA YEOVILLE PROCEED TO CLAREDON PLACE PROCEED TO KLEIN STREET, LEFT INTO BREE STREET, LEFT INTO TWIST STREET INTO JACK MINCER/PARK CENTRAL TAXI RANK.

RETURN JOURNEY: TURN LEFT INTO TWIST INTO CLAREDON PLACE THEN USE THE SAME ROUTE AS ABOVE.

ALTERNATIVE RETURN JOURNEY:

FROM JACK MINCER, LEFT INTO TWIST, TURN RIGHT INTO CLAREDON PLACE, PROCEED TO LOUIS BOTHA, TURN LEFT INTO HOUGHTON DRIVE, PROCEED TO JOE SLOVO DRIVE, RIGHT INTO N1 SOUTH INTO N1 NORTH, OFF-RAMP INTO GREYSTON DRIVE, TURN RIGHT INTO GREYSTON DRIVE, PROCEED TO RAUTENBACH STREET, LEFT INTO FOX STREET, RIGHT INTO THORA CRESENT, LEFT MAIN PRETORIA ROAD, RIGHT INTO 4TH STREET IN MALBORO, RIGHT INTO 1ST AVENUE, LEFT INTO VASCO DA GAMA, RIGHT INTO 16TH AVENUE, RIGHT INTO SELBOURNE STREET INTO 15 TH AVENUE MAIN TAXI RANK.

7.1.1.2 ALEXANDRA MAIN TAXI RANK @ 15TH AVENUE (Origin), DENVER BUS AND TAXI TERMINUS @ MAIN REEF ROAD (Destination) - GPCOJATA0335(1001KI1001LC10051477)FROM ALEXANDRA MAIN TAXI RANK @ 15TH AVENUE, TURN RIGHT INTO ROOSEVELDT STREET, RIGHT INTO WATT STREET, INTO PAN AFRICA TAXI RANK, LEFT INTO 3RD STREET, RIGHT INTO WATT STREET, INTO MAIN PRETORIA ROAD, PROCEED TO LOUIS BOTHA, TURN , LEFT INTO ACORN AVENUE, LEFT INTO ST PETER ROAD, PROCEED TO BEZUIDENHOUT STREET, PROCEED ECKSTEIN STREET, PROCEED INNES STREET, PROCEED INTO OBSERVATORY AVENUE, JOINING THE CURVE, 5TH STREET, INTO KITCHENER AVENUE, PROCEED TO MARATHON STREET, RIGHT INTO JULES STREET, THEN LEFT INTO 1ST STREET, PROCEED INTO MAIN REEF IN DENVER PROCEED THROUGH TO LOWER GERMISTON(OFF-LOAD AND PICK-UP)

RETURN: USE SAME ROAD UNTIL PAN AFRICA TAXI RANK, LEFT INTO 2ND STREET, PROCEED INTO SELBOURNE, LEFT TO 12TH AVENUE, RIGHT INTO SELBOURNE NORTH, RIGHT INTO 15TH AVENUE, LEFT INTO SELBOURNE, RIGHT TO 18TH AVENUE, LEFT TO ROOSEVELDT VIA EASTBANK, VIA FAR EASTBANK, RIGHT INOT FAR EASTBANK DRIVE,LEFT INTO SOUTH AFRICA CRESCENT IN TSUTSUMANI VILLAGE. BACK TO TAXI RANK IN 15TH AVENUE.

7.1.1.2 ALEXANDRA MAIN TAXI RANK @ 15TH AVENUE (Origin), NATALSPRUIT HOSPITAL TAXI RANK IN KATLEHONG (Destination) - GPCOJATA0323(1001KI1001L510051478)FROM ALEXANDRA MAIN TAXI RANK @ 15TH AVENUE, TURN RIGHT INTO ROOSEVELT, TURN RIGHT INTO WATT STREET, TURN LEFT INTO 2ND STREET, TURN INTO PAN AFRICA TAXI RANK, TURN LEFT INTO LONDON ROAD, TURN RIGHT INTO CANNING ROAD, INTO MAIN ROAD THEN PROCEED TO WORDSWORTH ROAD, TURN LEFT INTO MODDERFONTEIN ROAD, LEFT INTO N3, LEFT INTO R103, INTO REEF ROAD, INTO MASAKHANE STREET, INTO KGOTSO STREET, RIGHT INTO NATALSPRUIT TAXI RANK IN KATLEHONG.

RETURN JOURNEY: FROM KATLEHONG WITH THE SAME ROUTE UP TO PAN AFRICA TAXI RANK, LEFT INTO SECOND STREET, RIGHT INTO SELBOURNE STREET, LEFT INTO 12TH AVENUE, RIGHT INTO SELBOURNE NORTH, RIGHT INTO 15TH AVENUE, LEFT INTO SELBOURNE, RIGHT INTO 18TH AVENUE, LEFT INTO ROOSEVELDT VIA FAR EASTBANK, RIGHT INTO FAR EASTBANK DRIVE, LEFT INTO AFRICA STREET, INTO SOUTH AFIRICA CRESCENT INTO TSUTSUMANI VILLAGE AND RETURN TO 15TH AVENUE TAXI RANK.

7.1.1.2 ALEXANDRA MAIN TAXI RANK @ 15TH AVENUE (Origin), KEMPTON PARK STATION TAXI RANK (Destination) -GPCOJATA0309(1001KI1001K610051479)FROM ALEXANDRA MAIN TAXI RANK AT 15TH AVENUE, TURN RIGHT INTO ROOSEVELT ROAD, RIGHT INTO WATT STREET, INTO PAN AFRICA TAXI RANK, RIGHT INTO 2ND STREET, TURN LEFT INTO LONDON ROAD, RIGHT INTO CANNING ROAD, PROCEED INTO MAIN ROAD, PROCEED INTO WORDSWORTH ROAD, TURN LEFT INTO MODDERFONTEIN ROAD, CURVE RIGHT INTO JOHANNESBURG ROAD, PROCEED INTO CENTENARY ROAD, LEFT INTO HIGH STREET, LEFT INTO BLOEMFONTEIN AVENUE, INTO BUS AND TAXI TERMINALS IN MODDERFONTEIN, RETURN BACK INTO BLOEMFONTIEN AVENUE, VIA HIGH STREET, VIA FOUNDERS VIEW (DROP OFF & PICK UP) LEFT INTO (R25) KEMPTON PARK PROCEED TO (M39) KEMPTON PARK, TURN LEFT INTO C.R. SWART STREET, TURN RIGHT INTO PRETORIA ROAD, TURN RIGHT INTO KEMPTON PARK TAXI RANK AND BACK, RETURN THE SAME ROUTE IN REVERSE.

7.1.1.2 ALEXANDRA MAIN TAXI RANK @ 15TH AVENUE (Origin), CRADOCK MAIN TAXI RANK IN ROSEBANK (Destination)

- GPCOJATA0320(1001KI1001L200051480)FROM ALEXANDRA MAIN TAXI RANK AT 15TH AVENUE, TURN RIGHT INTO ROOSEVELDT, RIGHT INTO WATT STREET, INTO PAN AFRICA TAXI RANK, LEFT INTO 3RD STREET, RIGHT INTO WATT STREET, LEFT INTO MAIN PRETORIA STREET, PROCEED IN LOUIS BOTHA AVENUE, RIGHT INTO CORLETTE DRIVE, LEFT INTO OXFORD ROAD, RIGHT INTO JELLICO STREET, LEFT INTO JAN SMUTS AVENUE, LEFT INTO BOLTON DRIVE, LEFT INTO OXFORD ROAD, TURN LEFT INTO BIERMAN ROAD, RIGHT INTO CRADOCK TAXI RANK IN ROSEBANK AND RETURN SAME ROUTE IN REVERSE.

- 7.1.1.2 ALEXANDRA MAIN TAXI RANK @ 15TH AVENUE (Origin), GATEWAY/CENTURION MAIN TAXI RANK (Destination) -GPCOJATA0304(1001KI1001KM10051481)FROM ALEXANDRA MAIN TAXI RANK AT 15TH AVENUE, TURN RIGHT INTO ROOSEVELDT, TURN LEFT INTO WATT STREET, VIA PAN AFRICA TAXI RANK, TURN RIGHT INTO MAIN PRETORIA ROAD VIA HALFWAY HOUSE TAXI RANK TURN INTO MAIN PRETORIA ROAD, TURN RIGHT INTO BRAKFONTEIN ROAD OFF-LOAD PROCEED INTO HIGHVELD CBD AREA, BACK INTO OLD JOHANESSBURG ROAD, TURN RIGHT INTO ROOIHUISKRAAL AVENUE, TURN INTO SHOPPING COMPLEX IN CENTURION, BACK TO OLD JOHANNESBURG ROAD TURN RIGHT INTO AT VICKI DRIVE CICULAR), BACK TO SAREL BAARD STREET (M25), BACK TO OLD JOHANESSBURG ROAD (101), RIGHT INTO LENCHEN-AVENUE, PROCEED INTO LENCHEN-AVENUE NORTH, INTO SUID STREET, LEFT INTO THE EXISTING TAXI RANK IN CENTURION AND RETURN VIA THE SAME ROUTE IN REVERSE.
- 7.1.1.3 ALEXANDRA MAIN TAXI RANK @ 15TH AVENUE (Origin), CRAIGHALL PARK TEMPORARY ALLOCATED TAXI RANK (Destination) - GPCOJATA0316(1001KI1001KZ00051482)FROM ALEXANDRA MAIN TAXI RANK AT 15TH AVENUE, TURN RIGHT ROOSEVELT, RIGHT INTO WATT STREET,INTO PAN AFRICA TAXI RANK, LEFT INT 3RD STREET TURN RIGHT INTO WATT STREET, LEFT INTO PRETORIA MAIN ROAD, PROCEED TO LOUIS BOTHA AVENUE, TURN RIGHT INTO CORLETT DRIVE, TURN LEFT INTO OXFORD, TURN RIGHT INTO JELLICOE, TURN RIGHT INTO JAN SMUTS AVENUE, TURN LEFT INTO CORNRAD DRIVE, TURN LEFT INTO BARKSTON, TURN BACK AT THE PINEGORIE POST OFFICE INTO CORNARD DRIVE, TURN LEFT INTO JAN SMUTS AVENUE, TURN LEFT INTO RANDBURG TAXI MALL.

RETURN JOURNEY: RIGHT INTO JAN SMUTS, LEFT INTO BOMBAS STREET, LEFT INTO OXFORD ROAD, RIGHT INTO CORLETT DRIVE, LEFT INTO LOUIS BOTHA AVENUE, INTO MAIN PRETORIA ROAD, LEFT INTO WATT STREET VIA PAN AFRICA TAXI RANK, LEFT INTO 2ND STREET INTO SELBOURNE, LEFT INTO 12TH AVENUE, RIGHT INTO SELBOURNE NORTH, RIGHT INTO 15TH AVENUE, LEFT INTO SELBOURNE RIGHT INTO 18TH AVENUE, LEFT INTO ROOSEVELDT, VIA EASTBANK, VIA FAR EASTBANK, RIGHT INTO EASTBANK DRIVE, LEFT INTO SOUTH AFRICA, INTO TSUTSUMANI VILLAGE, TRAVEL BACK USING SAME ROUTE TO 15TH AVENUE TAXI RANK

- 7.1.1.3 ALEXANDRA MAIN TAXI RANK @ 15TH AVENUE (Origin), ALEXANDRA LOCAL OPERATIONS (Destination) -GPCOJATA0327(1001KI1001L900051483)FROM ALEXANDRA MAIN TAXI RANK AT 15TH AVENUE ALEXANDRA VIA THE FOLLOWING ROUTES TO PAN AFRICA: SELBOURNE STREET, INTO JOE NHLANHLA STREET, VASCO DA GAM, MALBORO, ROOSEVELT, EASTBANK, TSUTSUMANI VILLAGE AND LONDON ROAD, AND BACK INTO THE RANK AT 15TH AVENUE RANK, IN REVERSE.
- 7.1.1.3 ALEXANDRA MAIN TAXI RANK @ 15TH AVENUE (Origin), JOHANNESBURG TEMPORARY ALLOCATED TAXI RANK @ CNR ALBERT & DELVERS STREET (Destination) - GPCOJATA0324(1001KI1001L600051484)FROM ALEXANDRA MAIN TAXI RANK AT 15TH AVENUE, RIGHT INTO ROOSEVELDT STREET, RIGHT INTO WATT STREET INTO PAN AFRICA TAXI RANK, LEFT INTO 3RD STREET, RIGHT INTO WATT STREET, LEFT INTO MAIN PRETORIA ROAD, PROCEED TO LOUIS BOTHA AVENUE, PROCEED TO CLARENDON PLACE, PROCEED TO KLEIN STREET, PROCEED INTO VON WILLIEGH STREET, LEFT INTO JOHANNESBURG TEMPOARY ALLOCATED TAXI RANK @ CORNER OF ALBERT AND DELVERS STREET).

RETURN JOURNEY, WITH THE SAME ROUTE UP TO PAN AFRICA TAXI RANK, LEFT INTO 2ND STREET, PROCEED T0 SELBOURNE STREET, LEFT INTO 12TH AVENUE, RIGHT INTO SELBOURNE NORTH, RIGHT INTO 15TH AVENUE, LEFT INTO SELBOURNE, RIGHT INTO 18TH AVENUE, LEFT INTO ROOSEVELDT VIA EASTBANK, FAR EASTBANK, RIGHT INTO FAR EASTBANK DRIVE, LEFT INTO SOUTH AFRICA CRESCENT IN TSUTSUMANI VILLAGE, BACK USING SAME ROUTE TO 15TH AVENUE TAXI RANK.

7.1.1.3 ALEXANDRA MAIN TAXI RANK @ 15TH AVENUE (Origin), RIET-GAT TAXI RANK (MABOPANE) (Destination) -GPCOJATA0301(1001KI1001KJ10051486)FROM ALEXANDRA MAIN TAXI RANK AT 15TH AVENUE, RIGHT INTO ROOSEVELT, INTO WATT STREET, VIA PAN AFRICA TAXI RANK, BACK TO INTO MAIN PRETORIA ROAD VIA HALFWAY HOUSE INTO OLD JOHANNESBURG ROAD VIA VALHALLA AND VOORTREKKER HOOGTE INTO POTGIETER STREET. TURN LEFT INTO BLOED STREET, TURN RIGHT INTO D.F MALAN DRIVE WEST, LEFT INTO R80, LEFT CURVE AND PROCEED STRAIGHT INTO R80, TURN RIGHT INTO MABOPANE STATION INTO RIET-GAT TAXI RANK, RETURN VIA THE SAME ROUTE IN REVERSE.

- 7.1.1.3 ALEXANDRA MAIN TAXI RANK @ 15TH AVENUE (Origin), BELLE OMBRE BUS AND TAXI TERMINUS (Destination) -GPCOJATA0302(1001KI1001KK10051487)FROM ALEXANDRA MAIN TAXI RANK AT 15TH AVENUE, TURN RIGHT INTO ROOSEVELDT STREET, INTO WATT STREET, VIA PAN AFRICA TAXI RANK, BACK INTO WATT STREET, TURN LEFT INTO MAIN PRETORIA ROAD VIA HALFWAY HOUSE, INTO OLD JOHANESSBURG ROAD VIA VALHALLA, VIA VOORTREKKER HOOGTE INTO POTGIETER STREET, TURN RIGHT INTO SCHUBART STREET, INTO BELLE OMBRE BUS AND TAXI TERMINUS, RETURN VIA SCHUBART STREET, TURN RIGHT INTO STRUBEN STREET, TURN RIGHT INTO POTGIETER STREET AND RETURN VIA THE SAME ROUTE IN REVERSE.
- 7.1.1.3 ALEXANDRA MAIN TAXI RANK @ 15TH AVENUE (Origin), DOORNFONEIN BUS AND TAXI TERMINALS (RANK) (Destination) - GPCOJATA0314(1001KI1001KX00051488)FROM ALEXANDRA MAIN TAXI RANK AT 15TH AVENUE, TURN RIGHT INTO ROOSEVELDT, RIGHT INTO WATT STREET, PROCEED TO PAN AFRICA TAXI RANK TURN LEFT INTO 3RD STREET, TURN RIGHT INTO WATT STREET, TURN LEFT INTO MAIN PRETORIA ROAD PROCEED INTO LOUIS BOTHA AVENUE, TURN LEFT INTO JOE SLOVO DRIVE, LEFT INTO ST ANDREWS STREET, TURN RIGHT INTO BUS AND TAXI TERMINALS IN DOORFONTEIN.

RETURN JOURNEY: TURN RIGHT INTO CHARLES STREET, BACK INTO JOE SLOVO, RETURN JOUNEY AS DESCRIBED ABOVE IN REVERSE.

7.1.1.3 ALEXANDRA MAIN TAXI RANK @ 15TH AVENUE (Origin), SANDRINGHAM MAIN TAXI RANK (Destination) -GPCOJATA0312(1001KI1001KV00051489)FROM ALEXANDRA MAIN TAXI RANK AT 15TH AVENUE, TURN RIGHT INTO ROOSEVELDT, RIGHT INTO WATT STREET, TURN RIGHT INTO PAN AFRICA TAXI RANK, TURN RIGHT INTO 2ND STREET,TURN LEFT INTO JOHANNESBURG ROAD, PROCEED TO PRETORIA ROAD, LEFT INTO MODDERFONTEIN ROAD, PROCEED INTO GEORGE AVENUE, LEFT INTO ANNE STREET, INTO THE SANDRINGHAM MAIN TAXI RANK.

RETURN JOURNEY: SAME AS ROUTE VERIFIED BY KHUTHELE! (* TO BE COPIED AND PASTE)

- 7.1.1.3 ALEXANDRA MAIN TAXI RANK @ 15TH AVENUE (Origin), EDEN MALL MAIN TAXI RANK (EDENVALE) (Destination) - GPCOJATA0308(1001KI1001KQ00051490)FROM ALEXANDRA MAIN TAXI RANK AT 15TH AVENUE, TURN RIGHT INTO ROOSEVELDT, RIGHT INTO WATT STREET, VIA PAN AFRICA TAXI RANK. TURN RIGHT INTO 2NDSTREET, TURN LEFT INTO LONDON ROAD, RIGHT INTO CANNING AVENUE, PROCEED INTO MAIN ROAD, PROCEED INTO WORDSWORTH ROAD, LEFT INTO MODDERFONTEIN ROAD, RIGHT INTO M37 EDENVALE ROAD, LEFT INTO TERRACE ROAD, VIA SHAKA TAXI RANK, BACK INTO TERRACE ROAD, RIGHT INTO COLUMBUS STREET, PROCEED INTO FOUNTAIN ROAD, TURN LEFT INTO EDENVALE ROAD, OFF LOAD AND PICK UP AT EASTELEIGH TAXI RANK. PROCEED INTO EDENVALE ROAD, TURN LEFT INTO VOORTREKKER AVENUE, TURN LEFT INTO EDEN MALL TAXI RANK, TURN LEFT INTO THIRD STREET, RIGHT INTO VAN RIEBEECK AVENUE, IN RETURN USING THE SAME ROUTES INDICATED ABOVE.
- 7.1.1.3 ALEXANDRA MAIN TAXI RANK @ 15TH AVENUE (Origin), KILLARNEY TEMPORARY ALLOCATED TAXI RANK @KILLARNEY AVENUE AND 3RD STREET (Destination) - GPCOJATA0315(1001KI1001KY00051492)FROM ALEXANDRA MAIN TAXI RANK AT 15TH AVENUE, TURN RIGHT INTO ROOSEVELDT, RIGHT INTO WATT STREET, INTO PAN AFRICA TAXI RANK, LEFT INTO 3RD STREET, RIGHT INTO WATT STREET, LEFT INTO MAIN PRETORIA ROAD, PROCEED TO LOUIS BOTHA AVENUE, RIGHT INTO CORLETT DRIVE, LEFT INTO SCOTT STREET, PROCEED TO ATHOL OAKLANDS STREET, RIGHT INTO KRUGER STREEET, RIGHT INTO 17TH STREET, LEFT INTO CENTRE STREET, RIGHT INTO RIVIERA ROAD, LEFT INTO KILLARNEY AVENUE, INTO 3RD STREET AVENUE TAXI RANK.

RETURN JOURNEY: INTO 3TH STREET, INTO KILLARNEY AVENUE INTO 5TH STREET, BECOMES THE SAME AS ABOVE UP TO PAN AFRICA TAXI RANK. OFF-LOAD PASSENGERS THEN TURN LEFT IN 2ND STREET, RIGHT INTO SELBOURNE, LEFT INTO 12TH AVENUE, RIGHT INTO SELBOURNE NORTH, RIGHT INTO 15TH AVENUE, LEFT INTO SELBOURNE, RIGHT INTO 18TH AVENUE, LEFT INTO ROOSEVELDT, RIGHT INTO FAR EASTBANK DRIVE, LEFT INTO SA AVENUE, RIGHT INTO SA CRESCENT INTO TSUTSUNAMI VILLAGE AND RETURN TO 15TH AVENUE TAXI RANK.

7.1.1.3 JOHANNESBURG JACK MINCER TAXI RANK (Origin), QUEENS (Parktown Estate) (Destination) -GPCOJATA0341(1001YI135KIH00058476)FROM JOHANNESBURG PARK CENTRAL / JACK MINCER TAXI RANK, LOAD, TURN RIGHT INTO TWIST STREET, TURN LEFT INTO CLARENDON PLACE, TURN LEFT INTO BOUNDARY ROAD, TURN LEFT INTO RIDGE ROAD, TURN RIGHT INTO YORK STREET, PROCEED INTO JUBILEE STREET, TURN RIGHT INTO QUEENS STREET, PROCEED TO JOHANNESBURG HOSPITAL TAXI RANK, DROP OFF AND LOAD.

RETURN ROUTE

FROM JOHANNEBSURG HOSPITAL TAXI RANK, LOAD, TURN LEFT INTO JUBILEE STREET, PROCEED AND TURN LEFT INTO RIDGE ROAD, TURN RIGHT INTO BOUNDARY ROAD, TURN RIGHT INTO WILLIES ROAD, TURN

LEFT INTO CLAIM STREET, TURN RIGHT INTO PLEIN STREET, PROCEED INTO JOHANNESBURG PARK CENTRAL TAXI RANK, DROP OFF AND LOAD.

7.1.1.4 JOHANNESBURG JACK MINCER TAXI RANK (Origin), Cresta Mall (Beyers Naude Street) (Destination) -GPCOJ(ATA)0348(1001YI1000EL00123462)FROM 15TH AVENUE TAXI RANK, LOAD, PROCEED INTO ROOSEVELT STREET, PROCEED INTO WATT STREET, PROCEED INTO PAN AFRICA TAXI RANK, PROCEED INTO OLD MAIN PRETORIA ROAD, PROCEED INTO LOUIS BOTHA AVENUE, TURN RIGHT INTO CORLETT DRIVE, TURN LEFT INTO OXFORD ROAD, TURN RIGHT INTO JILICOE DRIVE, TURN LEFT INTO JAN SMUTS AVENUE, TURN RIGHT INTO 7TH AVENUE, PROCEED PASS PARKHURST INTO TANA ROAD, TURN RIGHT INTO LINDEN ROAD, PROCEED INTO 3RD AVENUE, PROCEED AND PASS LINDEN, PROCEED INTO REPUBLIC ROAD, TURN LEFT INTO CRESTA SHOPPING CENTER PARKING AND RETURN

1) AOGPGP0110503 2) BP MABASO 6710105554081		 3) 140 PERSIMON STREET, MALVERN, JHB, 2094 ALEXANDRA TAXI ASSOCIATION 		
4		ALEXANDRA L	AXIASSOCIATION	
not available	New OL	5) 1 x 21 (Seating)		
6)		Gazette Number:	GPGWR273(JHB)NEW APPL (30 Mar	
,			2017)	

- 7.1.) Proposed List of Routes
- 7.1.1.) Minibus taxi-type service
- 7.1.1.1. ALEXANDRA MAIN TAXI RANK @ 15TH AVENUE (Origin), SANDTON MAIN TAXI RANK @ 5TH STREET (Destination) - GPCOJATA0331(1001KI1001KU00051436)FROM ALEXANDRA MAIN TAXI RANK @ 15TH AVENUE, TURN RIGHT INTO ROOSEVELDT, RIGHT INTO WATT STREET, INTO PAN AFRICA TAXI RANK, LEFT INTO 3RD STREET, TURN RIGHT INTO WATT STREET, LEFT INTO MAIN PRETORIA ROAD, TURN RIGHT ARKWRITE ROAD, PROCEED TO GRAYSTON DRIVE, TURN LEFT INTO KATHERINE STREET, TURN RIGHT INTO 5TH STREET TAXI RANK, LEFT INTO RIVONIA ROAD, TURN LEFT INTO WEST STREET, LEFT INTO GRAYSTON DRIVE, TURN RIGHT INTO 11TH AVENUE IN BENMORE, PROCEED INTO PARKMORE BUS TAXI TERMINALS, PROCEED TO PARKMORE GARDEN, TURN RIGHT INTO OLYMPIA AVENUE, PROCEED INTO CALORAIN DRIVE, TURN LEFT INTO BALLYCLARE DRIVE, RIGHT INTO RIVER CLUB SHOPPING CEBTRE, BACK INTO COLORANE DRIVE, LEFT INTO SUMMIT DRIVE, INTO BRYANSTON, TURN RIGHT INTO RIVERSIDE SHOPPING CENTRE, BACK INTO BRYNSTON DRIVE, INTO BRYNSTON SHOPPING CENTRE, BACK INTO BRYSTON DRIVE, INTO SUMMIT DIVE. INTO MORNING SIDE SHOPPING CENTRE, LEFT INTO RIVONIA ROAD VI AMORNING SIDE MANOR, INO RIVONIA BOULEVARD, BACK TO RIVONIA ROAD, LEFT INTO 12TH AVENUE, INTO PETERVALE SHOPPING CETRE, BACK INTO RIVONIA ROAD, LEFT INTO WITKOPEN ROAD, TURN RIGHT INTO PAULSHOF, BACK INTO WITKOPEN ROAD, TURN LEFT IN WILLIAM NICOL INOT MONTECASINO BOULEVARD, BACK IN WILLIAM NICOL DRIVE, VIA SLOWNS SHOPPING CENTER, BACK INTO WILLIAM NICOL, LEFT INTO KING FISHER STREET, PROCEED INTO DOUGLAS SHOPPING CENTRE, BACK INTO WILLIAM NICOL, LEFT INTO FOURWAY SHOPPING CENTRE, BACK INTO WILLIAM NICOL VIA FOURWAYS GARDEN VIA LONEHILL SHOPPING CENTRE, BACK INTO MAIN ROAD, LEFT INTO WITKOPEN, LEFT INTO SUNNINGHILL BUSINESS PARK, TURN BACK WITH NANYUKA STREET INTO BOWLING STREET INTO GALOR MANOR, INTO GALOR MANOR SHOPPING CENTRE, LEFT INTO KELVIN DRIVE, INTO WOODMEAD SHOPPING CENTRE, LEFT INTO MAIN PRETORIA ROAD, INTO GIBSON DRIVE, INTO BARKLEY SHOPPING CENTRE, INTO KELVIN SHOPPING CENTRE, BACK INTO MAIN PRETORIA, INTO WOODLANDS DRIVE, LEFT INTO BOWLING STREET, INTO KRAMERVILLE CBD AREA, INTO CATHRINE STREET, **RIGHT INTO 5TH STREET TAXI RANK**

RETURN WITH THE SAME ROUTE AS ABOVE IN REVERSE

- 7.1.1.2. ALEXANDRA MAIN TAXI RANK @ 15TH AVENUE (Origin), REEDS SHOPPING CENTRE IN ROOIHUISKRAAL (Destination) - GPCOJATA0303(1001KI1001KL10051454)FROM ALEXANDRA MAIN TAXI RANK AT 15TH AVENUE, TURN RIGHT INTO ROOSEVELT, TURN LEFT INTO WATT STREET VIA PAN AFRICA TAXI RANK, BACK INTO WATT STREET, TURN RIGHT INTO MAIN PRETORIA ROAD, TURN LEFT INTO MALBORO AVENUE, TURN RIGHT INTO N1 NORTH, TURN LEFT INTO ROOI HUISKRAAL OFF RAMP (121) OLD JOHANNESBURG ROAD (R101), TURN LEFT INTO UITSIG AVENUE, TURN LEFT INTO ROOI HUISKRAAL AVENUE, THE REEDS MALL TAXI RANK AND RETURN VIA THE SAME ROUTE IN REVERSE.
- 7.1.1.3. MIDRAND MAIN TAXI RANK @ HALFWAY HOUSE (Origin), CENTURION TAXI RANK (Destination) -GPCOJATA0305(1001KN1001KT10051455)FROM HALFWAY TAXI RANK, RIGHT INTO OLD PRETORIA MAIN ROAD , RIGHT INTO BRAKFONTEIN ROAD, BACK INTO OLD JOHANNESBURG ROAD (R101), RIGHT INTO ROOIHUISKRAAL AVENUE INTO SHOPPING CENTRE , BACK INTO OLD JOHANNESBURG ROAD, RIGHT INTO

SAREL BAARD STREET (M25), DROP OFF AND PICK UP AT VICKI DRIVE (CICULAR), BACK INTO SAREL STREET (M25), RIGHT INTO OLD JOHANNESBURG ROAD (R101), RIGHT INTO LENCHEN-AVENUE, PROCCED INTO LENCHEN-AVENUE NORTH, PROCEED INTO SUID STREET, LEFT INTO THE BUS AND TAXI TERMINAL IN CENTURION AND RETURN VIA THE SAME ROUTE IN REVERSE.

- 7.1.1.4. JOHANNESBURG PARK CENTRAL TAXI RANK/JACK MINCER (Origin), LIMBRO PARK BUSINESS CENTRE TEMPORARY ALLOCATED TAXI RANK (Destination) - GPCOJATA0332(1001KS1001KW00051456)FROM JCK MINCER PARK CENTRAL TAXI RANK, TURN LEFT INTO TWIST, TURN RIGHT INTO CLARANDON PLACE, PROCEED INTO LOUI BOTHA AVE, TURN RIGHT INTO HATHON STREET, TURNLEFT INTO JOSEPH STREET, TURN RIGHT INTO ATHOL, TURN LEFT INTO JHB ROAD, TURN LEFT MODDERFONTEIN ROAD, TURN LEFT WORDSWORTH STREET, TURN RIGHT INTO SHAKESPEAR STREET,
- 7.1.1.5. JOHANNESBURG PARK CENTRAL TAXI RANK/JACK MINCER (Origin), RANDBURG MAIN TAXI RANK @ HOMESTEAD ROAD (Destination) - GPCOJATA0325(1001KS1001L700051457)FROM JOHANNESBURG PARK CENTRAL TAXI RANK, LEFT INTO TWIST STREET PROCEED INTO EMPIRE ROAD, RIGHT INTO JAN SMUTS AVENUE, LEFT INTO RANDBURG TAXI RANK (OFF-LOAD), BACK INTO JAN SMUTS, RIGHT INTO HENDRICK VERWOERD DRIVE, LEFT INTO HOMESTEAD TAXI RANK (OFF-LOAD), BACK INTO HENDRICK VERWOERD INTO MAIN ROAD, TURN LEFT INTO WILLIAM NICOL, INTO SLOWNS SHOPPING CENTRE, BACK INTO WILLIAM NICOL, RIGHT INTO PETER PLACE, INTO HOMESTEAD TAXI RANK. RETURN WITH THE SAME ROUTE AS ABOVE
- 7.1.1.6. JOHANNESBURG PARK CENTRAL TAXI RANK/JACK MINCER (Origin), SANDTON MAIN TAXI RANK @ 5TH STREET (Destination) - GPCOJATA0329(1001KS1001KU00051458)FROM JOHANNESBURG PARK CENTRAL TAXI RANK, LEFT INTO TWIST STREET, RIGHT CLARENDON PLACE, PROCEED TO LOUIS BOTHA, LEFT HOUGHTON DRIVE, PROCEED TO JOE SLOVO DRIVE TURN INTO RIGHT 2ND STREET, LEFT INTO WEST STREET, PROCEED INTO CENTRAL STREET, RIGHT INTO KRUGER STREET, LEFT INTO ATHOL OAKLANDS, VIA BERNAM, LEFT INTO CORLETT DRIVE, RIGHT INTO RUDD, VIA ILLOVO, INTO RIVONIA ROAD, LEFT INTO WITKOPPEN, INTO CAMBRIDGE ROAD IN PETERVALE. BACK TO SANDTON MAIN TAXI RANK AT 5TH STREET AND BACK IN THE SAME ROUTE IN REVERSE.
- 7.1.1.7. JOHANNESBURG PARK CENTRAL TAXI RANK/JACK MINCER (Origin), CENTURION TAXI RANK (Destination) -GPCOJATA0310(1001KS1001KT10051459)FROM JOHANNESBURG PARK CENTRAL TAXI RANK, LEFT INTO TWIST STREET, TURN RIGHT CLARENDON PLACE, PROCEED INTO LOUIS BOTHA AVENUE, LEFT INTO HOUGHTON DRIVE, PROCEED TO JOE SLOVO DRIVE PROCEED INTO N1 NORTH, RIGHT INTO OLIFANTSFONTEIN OFF RAMP, LEFT INTO OLD PRETORIA ROAD, RIGHT BRAKFONTEIN ROAD, PROCEED INTO HIGHVELD CBD AREA, BACK INTO OLD PRETORIA ROAD, BACK INTO OLD JOHANESSBURG ROAD, RIGHT INTO ROOIHUIS KRAAL AVE INTO THE SHOPPING COMPLEX, BACK INTO OLD JOHANESSBURG ROAD R101, RIGHT INTO SAREL BAAND STREET, M25,PROCEED VICKI DRIVE (CICULAR), SAREL STREET (M25),RIGHT INTO OLD JOHANESSBURG ROAD, (R101), RIGHT INTO LENCHEN AVENUE, NORTH, SUID STREET, TO CENTURION EXISTING TAXI RANK AND RETURN VIA THE SAME ROUTE.
- 7.1.1.8. JOHANNESBURG PARK CENTRAL TAXI RANK/JACK MINCER (Origin), WATERFRONT/AVENTURA GOLF MAIN TAXI RANK (Destination) - GPCOJATA0318(1001KS1001L100051460)FROM JOHANNESBURG PARK CENTRAL TAXI RANK, LEFT INTO TWIST, PROCEED TO CLAREDON PLACE, PROCEED TO EMPIRE ROAD, RIGHT INTO JAN SMUTS, LEFT INTO REPUBLIC ROAD, LEFT INTO WATER FRONT SHOPPING CENTRE (AVENTURA GOLF MAIN TAXI RANK).

RETURN: THE SAME ROUTE IN REVERSE UP TO EMPIRE ROAD, RIGHT INTO CLAREDON PLACE, RIGHT INTO CLAIM STREET, RIGHT INTO PLEIN STREETINTO JACK MINCER TAXI RANK

7.1.1.9. JOHANNESBURG PARK CENTRAL TAXI RANK/JACK MINCER (Origin), BRYANSTON TEMPORARY ALLOCATED TAXI RANK (Destination) - GPCOJATA0317(1001KS1001L000051461)FROM JOHANNESBURG PARK CENTRAL TAXI RANK, TURN LEFT INTO TWIST STREET, INTO EMPIRE ROAD, RIGHT INTO JAN SMUTS AVENUE, RIGHT INTO WILLIAM NICOL HIGHWAY, INTO BRYANSTON SHOPPING CENTRE TEMPORARY ALLOCATED TAXI RANK AT CORNER HOBART ROAD AND WILLIAM NICOL HIGHWAY.

RETURN: INTO WILLIAM NICOL, VIA SILOWNS BACK INT WILLIAM NICOL, INTO JAN SMUTS, LEFT INTO EMPIRE, RIGHT INTO CLAIM STREET, AND RIGHT INTO PLEIN STREET INTO PARK CENTRAL.

7.1.1.1 JOHANNESBURG PARK CENTRAL TAXI RANK/JACK MINCER (Origin), LIMBRO PARK BUSINESS CENTRE TEMPORARY ALLOCATED TAXI RANK (Destination) - GPCOJATA0313(1001KS1001KW00051462)FROM JOHANNESBURG PARK CENTRAL TAXI RANK, TURN RIGHT INTO TWIST, CLAREDON PLACE, LOUIS BOTHA

AVENUE, RIGHT INTO DUNNATOR, HATHORN, LEFT VILJOEN, JOSEPH AVENUE, ATHOL, JOHANESSBURG ROAD. LEFT INTO 2ND STREET, CORLET DRIVE, VAN DER LINDE, CANNING ROAD, MAIN ROAD, SHAKESPEARE ROAD, RIGHT VICTORIA ROAD, LEFT INTO SHERDIDAN ROAD, RIGHT INTO LONDON ROAD, LEFT INTO 1ST ROAD, LEFT INTO 2ND AVENUE, RIGHT INTO 3RD ROAD, LEFT INTO MALBORO ROAD, RIGHT INTO LIMBRO PARK BUSINESS CENTRE TEMPORARY ALLOCATED TAXI RANK AND RETURN WITH THE SAME ROUTE IN REVERSE.

- 7.1.1.1 JOHANNESBURG PARK CENTRAL TAXI RANK/JACK MINCER (Origin), MIDRAND MAIN TAXI RANK @ HALFWAY HOUSE (Destination) - GPCOJATA0339(1001KS1001KN00051463)FROM JOHANNESBURG PARK CENTRAL TAXI RANK/ JACK MINCER IN NOORD STREET INTO TWIST STREET, INTO CLARENDON PLACE, INTO LOUIS BOTHA AVENUE, INTO HOUGHTON DRIVE, INTO N1 NORTH. RIGHT MALBORO DRIVE, LEFT INTO MAIN PRETORIA ROAD VIA KELVIN, RIGHT INTO GIBSON DRIVE, INTO BUCCLEUCH SHOPPING CENTRE, BACK INTO MAIN PRETORIA ROAD, RIGHT INTO WOODMEAD DRIVE, RIGHT INTO WOODMEAD SHOPPING CENTRE (OFF-LOAD & PICK-UP PASSENGERS), BACK INTO WOODMEAD DRIVE, TURN RIGHT INTO R564, WOODMEAD NORTH, TURN LEFT INTO MAIN PRETORIA ROAD, TURN LEFT INTO ALLANDALE DRIVE, TURN RIGHT INTO BEKKER STREET, INTO WATERFALL PARK (OFF-LOAD & PICK-UP PASSENGERS), PROCEED INTO VORNA VALLEY SHOPPING CENTRE, BACK INTO LEVER ROAD, PROCEED TO HALFWAY SHOPPING CENTRE, BACK TO LEVER ROAD, INTO MIDWAY SHOPPING CENTRE, PROCEED TO SUPER SPAR SHOPPING CENTRE, PROCEED TO CARLSWALD SURBURB, BACK INTO LEVER ROAD, PROCEED TO MIDWAY SHOPPING CENTRE, PROCEED INTO VODA WORLD, THEN PROCEED TO NOORDWYK SHOPPING CENTRE, BACK INTO LEVER ROAD, INTO LE ROUX AVE. VIA CENETARY CENTRE, INTO GRAND CENTRAL (OFF-LOAD & PICK UP PASSENGERS), BACK INTO RICHARDS AVENUE, VIA GALLAGER ESTATE, TURN INTO MAIN PRETORIA ROAD, INTO HALFWAY HOUSE TAXI RANK, TURN RIGHT INTO MAIN PRETORIA ROAD VIA CROWTHRONE, BACK INTO MAIN PRETORIA ROAD, INTO COOPERATE PARK INDUSTRY, BACK TO PRETORIA ROAD INTO COOPERATES PARK NORTH, TURN RIGHT INTO SAMRAND PARK. TURN LEFT INTO OLIEVENHOUTBOSCH VIA KOSMOSDAL INDUSTRY (PICK UP & OFF-LOAD), INTO SAMRAND INDUSTRIAL AREA, BACK WITH THE SAME ROUTE TO JOHANNESBURG IN REVERSE.
- 7.1.1.1 JOHANNESBURG PARK CENTRAL TAXI RANK/JACK MINCER (Origin), NORWOOD BUS AND TAXI TERMINAL AT ATHOL AND HAMLIN STREET (Destination) - GPCOJATA0321(1001KS1001L300051464)FROM JOHANNESBURG PARK CENTRAL TAXI RANK/ JACK MINCER TAXI RANK, LEFT INTO TWIST STREET, INTO CLAREDON PLACE, LOUIS BOTHA, TURN LEFT INTO OSBORN DRIVE, TURN RIGHT INTO GRANT AVENUE, PROCEED INTO 6TH AVENUE, TURN RIGHT INTO NORWOOD SHOPPING CENTRE, BACK INTO 6TH AVENUE, TURN RIGHT INTO HAMLIN EXTENSION, TURN INTO BUS AND TAXI TERMINAL AT ATHOL ROAD, BACK INTO HAMLIN STREET, TURN RIGHT INTO SCOTTS STREET (OFF-LOAD & PICK UP PASSENGERS), BACK INTO HAMLIN STREET, INTO BUS & TAXI TERMINAL AND RETURN VIA THE SAME ROUTE IN REVERSE.
- 7.1.1.1 JOHANNESBURG PARK CENTRAL TAXI RANK/JACK MINCER (Origin), MODDERFONTEIN BUS AND TAXI TERMINUS (Destination) - GPCOJATA0322(1001KS1001L400051465)FROM JOHANNESBURG PARK CENTRAL TAXI RANK/ JACK MINCER, TURN LEFT INTO TWIST STREET AND TURN RIGHT INTO CLARENDON PLACE JOINING LOUIS BOTHA AVENUE. PROCEEDING TO ORANGE GROVE AND RIGHT INTO DUNNATOR STREET, LEFT INTO HATHORN STREET STRAIGHT INTO GEORGE AVENUE AND RIGHT INTO CLUB STREET, RIGHT INTO 8TH AVENUE, RIGHT INTO 4TH STREET, TURN LEFT INTO VAN RIEBEECK IN EDENVALE AND PROCEED WITH VAN RIEBEECK STREET, TURN RIGHT INTO GREENSTONE SHOPPING CENTRE, BACK INTO EDENVALE ROAD THEN PROCEED LONGMEADOW BUSSINESS PARK (OFF-LOAD AND LOAD PASSENGERS AT EAST CIRCLE), TURN LEFT INTO MODDERFONTEIN ROAD, (R25), CURVE LEFT INTO JOHANNESBURG ROAD, PROCEEDING INTO CANRENARY STREET, LEFT HIGH STREET, LEFT AGAIN INTO BLOEMFONTEIN AVENUE, UP TO MODDERFONTEIN BUS AND TAXI TERMINUS.

RETURN JOURNEY: BACK INTO BLOEFONTEIN AVENUE, INTO GEORGE STREET, RIGHT INTO MODDERFONTEIN ROAD (R25) CIRCLE, INTO FOUNDERS VIEW BUSINESS INDUSTRY, BACK INTO MODDERFONTEIN ROAD (R25) INTO THE SAME ROUTE DESCRIBED ABOVE TO JOHANNESBURG.

7.1.1.1 JOHANNESBURG PARK CENTRAL TAXI RANK/JACK MINCER (Origin), FOURWAYS SHOPPING CENTRE MAIN TAXI RANK (Destination) - GPCOJATA0338(1001KS1001LE00051466)FROM JOHANNESBURG PARK CENTRAL TAXI RANK/ JACK MINCER, TURN LEFT INTO TWIST STREET, TURN RIGHT INTO CLAREDON PLACE, PROCEED TO LOUIS BOTHA AVENUE, TURN LEFT INTO HOUGHTON DRIVE, PROCEED TO JOE SLOVO DRIVE, INTO N1 NORTH , PROCEED TO BEN SCHOEMAN INTO ROODEPOORT HIGHWAY, TURN LEFT R511 WILLIAM NICOL DRIVE, TURN SLOWNS SHOPPING CENTER, BACK INTO WILLIAM NICOL, LEFT INTO KING FISCHER STREET, INTO DOUGLASDALE SHOPPING CENTRE, BACK INTO WILLIAM NICOL, TURN RIGHT INTO MONTE CASINO BULARVARD, INTO TAXI RANK AT MONTE CASINO (OFF-LOADING & PICK UP PASSENGERS), TURN LEFT INTO WITTENKOPEN ROAD, RIGHT INTO PINELOPE STREET, INTO FOURWAYS CROSSING SHOPPING CENTRE, LEFT INTO WILLIAM NICOL, INTO GRAIGAVON STREET, INTO FOURWAY SHOPPING CENTRE (OFF-LOADING PASSENGERS), PROCEED TO ROOS STREET, TURN RIGHT INTO URANIUM STREET, RIGHT INTO LONEHILL BULAVARD INTO LONHILLE SHOPPING CENTRE, INTO TAXI LOADING BAY,

RETURN JOURNEY:

TURN RIGHT INTO LONEHILLE BOULEVARD, TURN LEFT INTO MAIN ROAD LEFT INTO ZINNIA ROAD INTO CASTLE KAYALAMI. BACK INTO MAIN ROAD. TURN RIGHT INTO WITKOPPEN ROAD, RIGHT INTO WILLIAM NICOL, AND LEFT INTO GRAIGAVON INTO FOURWAYS TAXI RANK. BACK TO JOHANNESBURG USING THE SAME ROUTE.

- 7.1.1.1 JOHANNESBURG PARK CENTRAL TAXI RANK/JACK MINCER (Origin), SANDTON MAIN TAXI RANK @ 5TH STREET (Destination) - GPCOJATA0328(1001KS1001KU00051467)FROM JOHANNESBURG PARK CENTRAL TAXI RANK/ JACK MINCER, TURN LEFT INTO TWIST, TURN RIGHT INTO CLARENDEN PLACE, PROCEED TO LOUIS BOTHA AVENUE, LEFT INTO HOUGHTON DRIVE INTO JOE SLOVO DRIVE, TURN RIGHT INTO NEWTON ROAD, TURN LEFT WEST STREET, PROCEED STRAIGHT INTO CENTRAL STREET. TURN RIGHT INTO PRETORIA STREET VIA OAKLANDS, LEFT INTO KRUGER STREET, TURN LEFT INTO ATHOL OAKLANDS ROADS VIA BERNAM, TURN LEFT INTO CENTRAL AVENUE, TURN RIGHT INTO RIVONIA ROAD. LEFT INTO SANDTON TAXI RANK, BACK INTO RIVONIA ROAD, TURN LEFT INTO GRAYSTON DRIVE, TURN RIGHT INTO 11TH STREET IN BENMORE. VIA PARKMORE BUS AND TAXI TERMINAL , PROCEED TO PARKMORE GARDERNS, TURN RIGHT INTO OLYMPIA AVENUE, PROCEED INTO COLERAINE DRIVE TURN LEFT INTO BALLYCLARE DRIVE, RIGHT INTO RIVER CLUB SHOPPING CETRE, LFET INTO COLERAINE DRIVE, TURN LEFT INTO SUMMIT DRIVE INTO RIVERSIDE SHOPING CENTRE, BACK INTO BRYNSTON DRIVE, BACK INTO SUMMIT DRIVE VIA MORNING SHOPPING CENTRE, PROCEED TO MORNING SIDE MANOR, BACK INTO RIVONIA ROAD, RIGHT INTO RIVONIA BOULERVARD, LEFT INTO 12TH STREET, PETER VALE BACK INTO RIVONIA ROAD, LEFT INTO WITKOPEN, R564, LEFT INTO CAMBRIDGE BUSINESS PARK, INTO CAMBRIDGE ROAD INTO PETER VALE, TURN RIGHT INTO PAULSHOF PROCEED TO UMHLANGA AVENUE, LEFT INTO WITKOPEN ROAD(R564), LEFT INTO RIVONIA ROAD, PROCEED TO LEEUKOP GOLF COURSE.RETURN TO LEEUKOP ROAD INTO THE SHOPPING CENTER, INTO RIVONIA ROAD, LEFT INTO WITKOPEN, LEFT INTO NANYUKI ROAD INT SUNNINGHILL BUSINNES PARK, BACK INTO NANYUKI ROAD INTO BOLLING AVENUE, INTO GALOR MANOR, RIGHT INTO GALOR MANOR SHOPPING CENTER, BACK INTO BOLLING ROAD, STRAIGHT INTO KRAMER VILLE CBD AREA, PROCEED TO CATHRINE STREET, INTO 5TH STREET TAXI RANK IN SANDTON.
- 7.1.1.1 JOHANNESBURG PARK CENTRAL TAXI RANK/JACK MINCER (Origin), JABULA MAIN TAXI RANK IN EDENVALE (Destination) - GPCOJATA0334(1001KS1001LB10051468)FROM JOHNNESBURG PARK CENTRAL TAXI RANK, TURN LEFT INTO TWIST STREET, TURN RIGHT INTO CLARENDON PLACE, PROCEED TO LOUIS BOTHA, TURN RIGHT INTO 7TH STR, LEFT INTO 9TH, RIGHT INTO 8TH AVENUE, PROCEED TO CLUB STR PROCEED INTO LINKSFIELD ROAD VIA GLENDOWER, INTO 8TH AVENUE, RIGHT INTO 4TH STREET, RIGHT INTO VAN RIEBECK AVENUE (OFF-LOAD AT EDENMALL RANK) BACK INTO VAN RIEBECK STREET (OFF-LOADING AT EASTLEIGH), BACK INTO EDENVALE ROAD, RIGHT INTO GREENSTONE SHOPPING CENTRE, BACK INTO EDENVALE ROAD INTO LONG MEADOW CIRCLE, BACK INTO EDENVALE ROAD, INTO VAN RIEBECK STREET, RIGHT INTO 7TH STREET, PROCEED INTO JABULA TAXI RANK IN EDENVALE.

RETURN: FROM 7TH STREET, TURN RIGHT INTO POTGIETER STREET, USING THE SAME ROUTE AS ABOVE IN REVERSE.

- 7.1.1.1 MIDRAND MAIN TAXI RANK @ HALFWAY HOUSE (Origin), BELLE OMBRE BUS AND TAXI TERMINUS (Destination) -GPCOJATA0307(1001KN1001KK10051469)FROM MIDRAND MAIN TAXI RANK, TURN RIGHT INTO MAIN STREET, TURN RIGHT INTO PRETORIA MAIN ROAD, TURN RIGHT INTO BRAKFONTEIN ROAD, PROCEED TO HIGHVELD CBD AREA, BACK INTO OLD JOHANNESBURG ROAD, TURN RIGHT INTO ROOIHUISKRAAL INTO THE SHOPPING COMPLEX, BACK INTO OLD JOHANNESBURG ROAD, VIA VALHALLA, PROCEED TO VOORTREKKER HOOGTE, INTO POTGIETER STREET, INTO BELLE OMBRE TAXI AND BUS TERMINALS. RETURN JOURNEY INTO SCHUBART STREET INTO THE SAME ROUTE DESCRIBED ABOVE.
- 7.1.1.1 MIDRAND MAIN TAXI RANK @ HALFWAY HOUSE (Origin), RIET-GAT TAXI RANK (MABOPANE) (Destination) -GPCOJATA0333(1001KN1001KJ10051470)FROM MIDRAND TAXI RANK, LOAD, TURN RIGHT INTO SOUTH STREET, tURN RIGHT INTO OLD PRETORIA MAIN ROAD, PROCEED STRAIGHT INTO VALLALA VOORTREKKER HOOGTER, PROCEED STRAIGHT INTO POTGIETER STREET, TURN LEFT BLOED STREET, TURN RIGHT INTO DF MALAN DRIVE WEST, TURN LEFT INTO R80 (MABOPANE HIGHWAY), PROCEED AND TURN LEFT INTO MABOPANE STATION REITGAT TAXI RANK, DROP OFF AND LOAD
- 7.1.1.1 RANDBURG MALL TAXI RANK @ JAN SMUTS & HENDRICK VERWOERD DRIVE (Origin), JOHANNESBURG PARK CENTRAL TAXI RANK/JACK MINCER (Destination) - GPCOJATA0340(1001L81001KS00051471)FROM RANDBURG MALL TAXI RANK AT JAN SMUTS AND HENDRICK VERWOERD AVENUES, TURN RIGHT INTO JAN SMUTS

AVENUE, LEFT INTO WELLS AVENUE, PROCEED INTO MAIN AVENUE, RIGHT INTO 4TH AVENUE, PROCEED INTO 7TH AVENUE, LEFT INTO NEW TOWN AVENUE, VIA KILLARNEY, RIGHT INTO JOE SLOVO DRIVE, PROCEED INTO HOUGHTON DRIVE, RIGHT INTO LOUIS BOTHA AVENUE, TURN LEFT INTO CLAIM STREET, TURN RIGHT INTO PLEIN STREET INTO JACK MINCER/PARK CENTRAL TAXI RANK.

RETURN JOURNEY: LEFT INTO TWIST STREET, RIGHT INTO CLAREDON PLACE, THEN FOLLOW THE ROUTE AS ABOVE.

7.1.1.2 SANDTON MAIN TAXI RANK @ 5TH STREET (Origin), BELLE OMBRE BUS AND TAXI TERMINUS (Destination) -GPCOJATA0311(1001KU1001KK10051472)FROM SANDTON MAIN TAXI RANK AT 5TH STREET, INTO KATHRINE STREET TURN RIGHT INTO MARLBORO DRIVE, TURN LEFT INTO N1 NORTH PROCEED INTO POTGIETER STREET, INTO BELLE OMBRE TAXI AND BUS AND TERMINALS.

RETURN JOURNEY : INTO SCHUBART AND INTO N1 NO SOUTH, TURN LEFT INTO ROODEPOORT HIGHWAY, TURN LEFT INTO RIVONIA OFF-RAMP INTO RIVONIA ROAD VIA RIVONIA MORNING SIDE , TURN RIGHT INTO SANDTON TAXI RANK.

7.1.1.2 ALEXANDRA MAIN TAXI RANK @ 15TH AVENUE (Origin), EASTGATE MAIN TAXI RANK @ THE SHOPPING CENTRE (Destination) - GPCOJATA0336(1001KI1001LD10051473)STARTING FROM ALEXANDRA MAIN TAXI RANK AT 15TH AVENUE TAXI RANK, TURN RIGHT INTO ROOSEVELDT, RIGHT INTO WATT STREET, INTO PAN AFRICA TAXI RANK, LEFT INTO 3RD STREET, RIGHT INTO WATT STREET, LEFT INTO MAIN PRETORIA ROAD, PROCEED TO LOUIS BOTHA AVENUE, LEFT INTO ATHOL AVENUE, PROCEED LEFT INTO FREDERICK STREET. PROCEED INTO FRIEDLAND AVENUE, INTO QUEENS STREET, LEFT INTO CUMBERLAND ROAD, PROCEED INTO BRADFORD ROAD, LEFT INTO EASTGATE TAXI RANK. (OFFLOAD AND PICK-UP PASSENGERS). RETURN INTO CUMBERLAND ROAD, LEFT INTO BEDFORDVIEW SHOPPING COMPLEX, BACK INTO CUMBERLAND ROAD, LEFT INTO KITCHENER AVENUE THROUGH TO MARATHON STREET, RIGHT INTO JULES STREET, TURN LEFT INTO 1ST STREET JOIN MAIN REEF ROAD, LEFT INTO LOWER GERMISTON ROAD, BACK TO MAIN REEF ROAD, USING THE SAME ROUTES UP TO EASTGATE TAXI RANK.

RETURN JOURNEY: USING THE SAME ROUTE TO PAN AFRICA TAXI RANK, LEFT INTO 2ND STREET, PROCEED TO SELBOURNE, LEFT INTO 12TH AVENUE, RIGHT INTO SELBOURNE NORTH, RIGHT INTO 15TH AVENUE, LEFT INTO SELBOURNE, RIGHT INTO 18TH AVENUE VIA EASTBANK, VIA FAR EASTBANK, RIGHT INTO FAR EASTBANK DRIVE, LEFT INTO SA AVENUE, PROCEED TO SA CRESCENT INTO TSUTSUMANI VILLAGE, BACK INTO TAXI RANK @ 15TH AVENUE

7.1.1.2 ALEXANDRA MAIN TAXI RANK @ 15TH AVENUE (Origin), RANDBURG MAIN TAXI RANK @ HOMESTEAD AND HENDRICK VERWOERD DRIVE (Destination) - GPCOJATA0330(1001KI1001LA00051474)FROM 15TH AVENUE TAXI RANK, TURN RIGHT INTO ROOSEVELT, TURN RIGHT WATT STREET, INTO PAN AFRICA TAXI RANK, LEFT INTO 3RD STREET, RIGHT INTO WATT, LEFT INTO MAIN PRETORIA ROAD, TURN RIGHT ARKWRIGHT ROAD, PROCEED INTO KATHRINE STREET, PROCEED TO GRAYSTON DRIVE, TURN RIGHT INTO SANDTON DRIVE, TURN RIGHT INTO WILLIAM NICO, TURN LEFT REPUBLIC ROAD, TURN RIGHT JAN SMUTS AVENUE, LEFT INTO RANDBURG MALL TAXI RANK(OFF-LOAD & PICK- UP), LEFT INTO JAN SMUTS AVENUE, RIGHT INTO HENDRICK VERWOERD DRIVE, LEFT INTO HOMESTEAD TAXI RANK

RETURN: TURN LEFT INTO HENDRIK VERWORED DRIVE, RIGHT INTO PETER PLACE, LEFT INTO THE SHOPPING CENTER, RETURN TO HENDRIK VERWOERD DRIVE, LEFT INTO JAN SMUTS, RIGHT INTO RANBURG MALL TAXI RANK, PICK-UP, TRAVEL BACK WITH THE SAME ROUTE AS ABOVE.

7.1.1.2 ALEXANDRA MAIN TAXI RANK @ 15TH AVENUE (Origin), MIDRAND MAIN TAXI RANK @ HALFWAY HOUSE (Destination) - GPCOJATA0337(1001KI1001KN00051475)FROM ALEXANDRA MAIN TAXI RANK @ 15TH AVENUE, RIGHT INTO ROOSEVELDT STREET, RIGHT INTO WATT STREET, INTO PAN AFRICA TAXI RANK, LEFT INTO 3RD STREET, RIGHT INTO WATT STREET, RIGHT INTO PRETORIA MAIN ROAD, VIA KELVIN, LEFT INTO ALLANDALE ROAD, RIGHT INTO PRETORIA MAIN ROAD, RIGHT INTO PRETORIA MAIN ROAD, VIA KELVIN, LEFT INTO ALLANDALE ROAD, RIGHT INTO PRETORIA MAIN ROAD, RIGHT INTO OLD PRETORIA ROAD, RIGHT INTO GRAND CENTRAL (OFF-LOAD), BACK TO MAIN STREET, RIGHT INTO OLD PRETORIA ROAD, RIGHT INTO GRAND CENTRAL (OFF-LOAD PASSENGERS), BACK TO PRETORIA MAIN ROAD, LEFT INTO COOPERATE PARK, BACK TO MAIN PRETORIA ROAD, INTO COOPERATE PARK NORTH, RETURN TO MAIN PRETORIA ROAD, RIGHT INTO OLIFANTS ROAD, LEFT INTO LEVER ROAD IN NOORDWYK, LEFT INTO VODA WORLD, LEFT INTO LE ROUX AVENUE, PROCEED TO CRESWALD STREET, PROCEED TO MIDWAY SHOPPING CENTRE, PROCEED VORNA VALLEY, BACK TO LEVER ROAD, INTO LE ROUX TO HALFWAY HOUSE MAIN TAXI RANK IN MIDRAND.

RETURN JOURNEY: AS DESCRIBED ABOVE IN REVERSE.

7.1.1.2 ALEXANDRA MAIN TAXI RANK @ 15TH AVENUE (Origin), JOHANNESBURG PARK CENTRAL TAXI RANK/JACK MINCER (Destination) - GPCOJATA0326(1001KI1001KS00051476)FROM ALEXANDRA MAIN TAXI RANK @ 15TH AVENUE, RIGHT INTO ROOSEVELDT, RIGHT INTO WATT STREET INTO PAN AFRICA TAXI RANK, LEFT INTO 3RD

STREET, RIGHT INTO WATT STREET, LEFT INTO MAIN PRETORIA ROAD PROCEED INTO LOUIS BOTHA AVENUE VIA BALFOUR SHOPPING CENTRE VIA ORANGE GROVE VIA YEOVILLE PROCEED TO CLAREDON PLACE PROCEED TO KLEIN STREET, LEFT INTO BREE STREET, LEFT INTO TWIST STREET INTO JACK MINCER/PARK CENTRAL TAXI RANK.

RETURN JOURNEY: TURN LEFT INTO TWIST INTO CLAREDON PLACE THEN USE THE SAME ROUTE AS ABOVE.

ALTERNATIVE RETURN JOURNEY:

FROM JACK MINCER, LEFT INTO TWIST, TURN RIGHT INTO CLAREDON PLACE, PROCEED TO LOUIS BOTHA, TURN LEFT INTO HOUGHTON DRIVE, PROCEED TO JOE SLOVO DRIVE, RIGHT INTO N1 SOUTH INTO N1 NORTH, OFF-RAMP INTO GREYSTON DRIVE, TURN RIGHT INTO GREYSTON DRIVE, PROCEED TO RAUTENBACH STREET, LEFT INTO FOX STREET, RIGHT INTO THORA CRESENT, LEFT MAIN PRETORIA ROAD, RIGHT INTO 4TH STREET IN MALBORO, RIGHT INTO 1ST AVENUE, LEFT INTO VASCO DA GAMA, RIGHT INTO 16TH AVENUE, RIGHT INTO SELBOURNE STREET INTO 15 TH AVENUE MAIN TAXI RANK.

7.1.1.2 ALEXANDRA MAIN TAXI RANK @ 15TH AVENUE (Origin), DENVER BUS AND TAXI TERMINUS @ MAIN REEF ROAD (Destination) - GPCOJATA0335(1001KI1001LC10051477)FROM ALEXANDRA MAIN TAXI RANK @ 15TH AVENUE, TURN RIGHT INTO ROOSEVELDT STREET, RIGHT INTO WATT STREET, INTO PAN AFRICA TAXI RANK, LEFT INTO 3RD STREET, RIGHT INTO WATT STREET, INTO MAIN PRETORIA ROAD, PROCEED TO LOUIS BOTHA, TURN , LEFT INTO ACORN AVENUE, LEFT INTO ST PETER ROAD, PROCEED TO BEZUIDENHOUT STREET, PROCEED ECKSTEIN STREET, PROCEED INNES STREET, PROCEED INTO OBSERVATORY AVENUE, JOINING THE CURVE, 5TH STREET, INTO KITCHENER AVENUE, PROCEED TO MARATHON STREET, RIGHT INTO JULES STREET, THEN LEFT INTO 1ST STREET, PROCEED INTO MAIN REEF IN DENVER PROCEED THROUGH TO LOWER GERMISTON(OFF-LOAD AND PICK-UP)

RETURN: USE SAME ROAD UNTIL PAN AFRICA TAXI RANK, LEFT INTO 2ND STREET, PROCEED INTO SELBOURNE, LEFT TO 12TH AVENUE, RIGHT INTO SELBOURNE NORTH, RIGHT INTO 15TH AVENUE, LEFT INTO SELBOURNE, RIGHT TO 18TH AVENUE, LEFT TO ROOSEVELDT VIA EASTBANK, VIA FAR EASTBANK, RIGHT INOT FAR EASTBANK DRIVE,LEFT INTO SOUTH AFRICA CRESCENT IN TSUTSUMANI VILLAGE. BACK TO TAXI RANK IN 15TH AVENUE.

7.1.1.2 ALEXANDRA MAIN TAXI RANK @ 15TH AVENUE (Origin), NATALSPRUIT HOSPITAL TAXI RANK IN KATLEHONG (Destination) - GPCOJATA0323(1001KI1001L510051478)FROM ALEXANDRA MAIN TAXI RANK @ 15TH AVENUE, TURN RIGHT INTO ROOSEVELT, TURN RIGHT INTO WATT STREET, TURN LEFT INTO 2ND STREET, TURN INTO PAN AFRICA TAXI RANK, TURN LEFT INTO LONDON ROAD, TURN RIGHT INTO CANNING ROAD, INTO MAIN ROAD THEN PROCEED TO WORDSWORTH ROAD, TURN LEFT INTO MODDERFONTEIN ROAD, LEFT INTO N3, LEFT INTO R103, INTO REEF ROAD, INTO MASAKHANE STREET, INTO KGOTSO STREET, RIGHT INTO NATALSPRUIT TAXI RANK IN KATLEHONG.

RETURN JOURNEY: FROM KATLEHONG WITH THE SAME ROUTE UP TO PAN AFRICA TAXI RANK, LEFT INTO SECOND STREET, RIGHT INTO SELBOURNE STREET, LEFT INTO 12TH AVENUE, RIGHT INTO SELBOURNE NORTH, RIGHT INTO 15TH AVENUE, LEFT INTO SELBOURNE, RIGHT INTO 18TH AVENUE, LEFT INTO ROOSEVELDT VIA FAR EASTBANK, RIGHT INTO FAR EASTBANK DRIVE, LEFT INTO AFRICA STREET, INTO SOUTH AFIRICA CRESCENT INTO TSUTSUMANI VILLAGE AND RETURN TO 15TH AVENUE TAXI RANK.

- 7.1.1.2 ALEXANDRA MAIN TAXI RANK @ 15TH AVENUE (Origin), KEMPTON PARK STATION TAXI RANK (Destination) -GPCOJATA0309(1001KI1001K610051479)FROM ALEXANDRA MAIN TAXI RANK AT 15TH AVENUE, TURN RIGHT INTO ROOSEVELT ROAD, RIGHT INTO WATT STREET, INTO PAN AFRICA TAXI RANK, RIGHT INTO 2ND STREET, TURN LEFT INTO LONDON ROAD, RIGHT INTO CANNING ROAD, PROCEED INTO MAIN ROAD, PROCEED INTO WORDSWORTH ROAD, TURN LEFT INTO MODDERFONTEIN ROAD, CURVE RIGHT INTO JOHANNESBURG ROAD, PROCEED INTO CENTENARY ROAD, LEFT INTO HIGH STREET, LEFT INTO BLOEMFONTEIN AVENUE, INTO BUS AND TAXI TERMINALS IN MODDERFONTEIN, RETURN BACK INTO BLOEMFONTIEN AVENUE, VIA HIGH STREET, VIA FOUNDERS VIEW (DROP OFF & PICK UP) LEFT INTO (R25) KEMPTON PARK PROCEED TO (M39) KEMPTON PARK, TURN LEFT INTO C.R. SWART STREET, TURN RIGHT INTO PRETORIA ROAD, TURN RIGHT INTO KEMPTON PARK TAXI RANK AND BACK, RETURN THE SAME ROUTE IN REVERSE.
- 7.1.1.2 ALEXANDRA MAIN TAXI RANK @ 15TH AVENUE (Origin), CRADOCK MAIN TAXI RANK IN ROSEBANK (Destination) - GPCOJATA0320(1001KI1001L200051480)FROM ALEXANDRA MAIN TAXI RANK AT 15TH AVENUE, TURN RIGHT INTO ROOSEVELDT, RIGHT INTO WATT STREET, INTO PAN AFRICA TAXI RANK, LEFT INTO 3RD STREET, RIGHT INTO WATT STREET, LEFT INTO MAIN PRETORIA STREET, PROCEED IN LOUIS BOTHA AVENUE, RIGHT INTO CORLETTE DRIVE, LEFT INTO OXFORD ROAD, RIGHT INTO JELLICO STREET, LEFT INTO JAN SMUTS

AVENUE, LEFT INTO BOLTON DRIVE, LEFT INTO OXFORD ROAD, TURN LEFT INTO BIERMAN ROAD, RIGHT INTO CRADOCK TAXI RANK IN ROSEBANK AND RETURN SAME ROUTE IN REVERSE.

- 7.1.1.2 ALEXANDRA MAIN TAXI RANK @ 15TH AVENUE (Origin), GATEWAY/CENTURION MAIN TAXI RANK (Destination) -GPCOJATA0304(1001KI1001KM10051481)FROM ALEXANDRA MAIN TAXI RANK AT 15TH AVENUE, TURN RIGHT INTO ROOSEVELDT, TURN LEFT INTO WATT STREET, VIA PAN AFRICA TAXI RANK, TURN RIGHT INTO MAIN PRETORIA ROAD VIA HALFWAY HOUSE TAXI RANK TURN INTO MAIN PRETORIA ROAD, TURN RIGHT INTO BRAKFONTEIN ROAD OFF-LOAD PROCEED INTO HIGHVELD CBD AREA, BACK INTO OLD JOHANESSBURG ROAD, TURN RIGHT INTO ROOIHUISKRAAL AVENUE, TURN INTO SHOPPING COMPLEX IN CENTURION, BACK TO OLD JOHANNESBURG ROAD TURN RIGHT INTO SAREL BAARD STREET (M25), (OFF LOAD AND PICK UP AT VICKI DRIVE CICULAR), BACK TO SAREL BAARD STREET (M25), BACK TO OLD JOHANESSBURG ROAD (101), RIGHT INTO LENCHEN-AVENUE, PROCEED INTO LENCHEN-AVENUE NORTH, INTO SUID STREET, LEFT INTO THE EXISTING TAXI RANK IN CENTURION AND RETURN VIA THE SAME ROUTE IN REVERSE.
- 7.1.1.3 ALEXANDRA MAIN TAXI RANK @ 15TH AVENUE (Origin), CRAIGHALL PARK TEMPORARY ALLOCATED TAXI RANK (Destination) - GPCOJATA0316(1001KI1001KZ00051482)FROM ALEXANDRA MAIN TAXI RANK AT 15TH AVENUE, TURN RIGHT ROOSEVELT, RIGHT INTO WATT STREET,INTO PAN AFRICA TAXI RANK, LEFT INT 3RD STREET TURN RIGHT INTO WATT STREET, LEFT INTO PRETORIA MAIN ROAD, PROCEED TO LOUIS BOTHA AVENUE, TURN RIGHT INTO CORLETT DRIVE, TURN LEFT INTO OXFORD, TURN RIGHT INTO JELLICOE, TURN RIGHT INTO JAN SMUTS AVENUE, TURN LEFT INTO CORNRAD DRIVE, TURN LEFT INTO BARKSTON, TURN BACK AT THE PINEGORIE POST OFFICE INTO CORNARD DRIVE, TURN LEFT INTO JAN SMUTS AVENUE, TURN LEFT INTO RANDBURG TAXI MALL.

RETURN JOURNEY: RIGHT INTO JAN SMUTS, LEFT INTO BOMBAS STREET, LEFT INTO OXFORD ROAD, RIGHT INTO CORLETT DRIVE, LEFT INTO LOUIS BOTHA AVENUE, INTO MAIN PRETORIA ROAD, LEFT INTO WATT STREET VIA PAN AFRICA TAXI RANK, LEFT INTO 2ND STREET INTO SELBOURNE, LEFT INTO 12TH AVENUE, RIGHT INTO SELBOURNE NORTH, RIGHT INTO 15TH AVENUE, LEFT INTO SELBOURNE RIGHT INTO 18TH AVENUE, LEFT INTO ROOSEVELDT, VIA EASTBANK, VIA FAR EASTBANK, RIGHT INTO EASTBANK DRIVE, LEFT INTO SOUTH AFRICA, INTO TSUTSUMANI VILLAGE, TRAVEL BACK USING SAME ROUTE TO 15TH AVENUE TAXI RANK

- 7.1.1.3 ALEXANDRA MAIN TAXI RANK @ 15TH AVENUE (Origin), ALEXANDRA LOCAL OPERATIONS (Destination) -GPCOJATA0327(1001KI1001L900051483)FROM ALEXANDRA MAIN TAXI RANK AT 15TH AVENUE ALEXANDRA VIA THE FOLLOWING ROUTES TO PAN AFRICA: SELBOURNE STREET, INTO JOE NHLANHLA STREET, VASCO DA GAM, MALBORO, ROOSEVELT, EASTBANK, TSUTSUMANI VILLAGE AND LONDON ROAD, AND BACK INTO THE RANK AT 15TH AVENUE RANK, IN REVERSE.
- 7.1.1.3 ALEXANDRA MAIN TAXI RANK @ 15TH AVENUE (Origin), JOHANNESBURG TEMPORARY ALLOCATED TAXI RANK @ CNR ALBERT & DELVERS STREET (Destination) - GPCOJATA0324(1001KI1001L600051484)FROM ALEXANDRA MAIN TAXI RANK AT 15TH AVENUE, RIGHT INTO ROOSEVELDT STREET, RIGHT INTO WATT STREET INTO PAN AFRICA TAXI RANK, LEFT INTO 3RD STREET, RIGHT INTO WATT STREET, LEFT INTO MAIN PRETORIA ROAD, PROCEED TO LOUIS BOTHA AVENUE, PROCEED TO CLARENDON PLACE, PROCEED TO KLEIN STREET, PROCEED INTO VON WILLIEGH STREET, LEFT INTO JOHANNESBURG TEMPOARY ALLOCATED TAXI RANK @ CORNER OF ALBERT AND DELVERS STREET).

RETURN JOURNEY, WITH THE SAME ROUTE UP TO PAN AFRICA TAXI RANK, LEFT INTO 2ND STREET, PROCEED TO SELBOURNE STREET, LEFT INTO 12TH AVENUE, RIGHT INTO SELBOURNE NORTH, RIGHT INTO 15TH AVENUE, LEFT INTO SELBOURNE, RIGHT INTO 18TH AVENUE, LEFT INTO ROOSEVELDT VIA EASTBANK, FAR EASTBANK, RIGHT INTO FAR EASTBANK DRIVE, LEFT INTO SOUTH AFRICA CRESCENT IN TSUTSUMANI VILLAGE, BACK USING SAME ROUTE TO 15TH AVENUE TAXI RANK.

- 7.1.1.3 ALEXANDRA MAIN TAXI RANK @ 15TH AVENUE (Origin), RIET-GAT TAXI RANK (MABOPANE) (Destination) -GPCOJATA0301(1001KI1001KJ10051486)FROM ALEXANDRA MAIN TAXI RANK AT 15TH AVENUE, RIGHT INTO ROOSEVELT, INTO WATT STREET, VIA PAN AFRICA TAXI RANK, BACK TO INTO MAIN PRETORIA ROAD VIA HALFWAY HOUSE INTO OLD JOHANNESBURG ROAD VIA VALHALLA AND VOORTREKKER HOOGTE INTO POTGIETER STREET. TURN LEFT INTO BLOED STREET, TURN RIGHT INTO D.F MALAN DRIVE WEST, LEFT INTO R80, LEFT CURVE AND PROCEED STRAIGHT INTO R80, TURN RIGHT INTO MABOPANE STATION INTO RIET-GAT TAXI RANK, RETURN VIA THE SAME ROUTE IN REVERSE.
- 7.1.1.3 ALEXANDRA MAIN TAXI RANK @ 15TH AVENUE (Origin), BELLE OMBRE BUS AND TAXI TERMINUS (Destination) -GPCOJATA0302(1001KI1001KK10051487)FROM ALEXANDRA MAIN TAXI RANK AT 15TH AVENUE, TURN RIGHT INTO ROOSEVELDT STREET, INTO WATT STREET, VIA PAN AFRICA TAXI RANK, BACK INTO WATT STREET, TURN LEFT INTO MAIN PRETORIA ROAD VIA HALFWAY HOUSE, INTO OLD JOHANESSBURG ROAD VIA

VALHALLA, VIA VOORTREKKER HOOGTE INTO POTGIETER STREET, TURN RIGHT INTO SCHUBART STREET, INTO BELLE OMBRE BUS AND TAXI TERMINUS, RETURN VIA SCHUBART STREET, TURN RIGHT INTO STRUBEN STREET, TURN RIGHT INTO POTGIETER STREET AND RETURN VIA THE SAME ROUTE IN REVERSE.

7.1.1.3 ALEXANDRA MAIN TAXI RANK @ 15TH AVENUE (Origin), DOORNFONEIN BUS AND TAXI TERMINALS (RANK) (Destination) - GPCOJATA0314(1001KI1001KX00051488)FROM ALEXANDRA MAIN TAXI RANK AT 15TH AVENUE, TURN RIGHT INTO ROOSEVELDT, RIGHT INTO WATT STREET, PROCEED TO PAN AFRICA TAXI RANK TURN LEFT INTO 3RD STREET, TURN RIGHT INTO WATT STREET, TURN LEFT INTO MAIN PRETORIA ROAD PROCEED INTO LOUIS BOTHA AVENUE, TURN LEFT INTO JOE SLOVO DRIVE, LEFT INTO ST ANDREWS STREET, TURN RIGHT INTO BUS AND TAXI TERMINALS IN DOORFONTEIN.

RETURN JOURNEY: TURN RIGHT INTO CHARLES STREET, BACK INTO JOE SLOVO, RETURN JOUNEY AS DESCRIBED ABOVE IN REVERSE.

7.1.1.3 ALEXANDRA MAIN TAXI RANK @ 15TH AVENUE (Origin), SANDRINGHAM MAIN TAXI RANK (Destination) -GPCOJATA0312(1001KI1001KV00051489)FROM ALEXANDRA MAIN TAXI RANK AT 15TH AVENUE, TURN RIGHT INTO ROOSEVELDT, RIGHT INTO WATT STREET, TURN RIGHT INTO PAN AFRICA TAXI RANK, TURN RIGHT INTO 2ND STREET,TURN LEFT INTO JOHANNESBURG ROAD, PROCEED TO PRETORIA ROAD, LEFT INTO MODDERFONTEIN ROAD, PROCEED INTO GEORGE AVENUE, LEFT INTO ANNE STREET, INTO THE SANDRINGHAM MAIN TAXI RANK.

RETURN JOURNEY: SAME AS ROUTE VERIFIED BY KHUTHELE! (* TO BE COPIED AND PASTE)

- 7.1.1.3 ALEXANDRA MAIN TAXI RANK @ 15TH AVENUE (Origin), EDEN MALL MAIN TAXI RANK (EDENVALE) (Destination) - GPCOJATA0308(1001KI1001KQ00051490)FROM ALEXANDRA MAIN TAXI RANK AT 15TH AVENUE, TURN RIGHT INTO ROOSEVELDT, RIGHT INTO WATT STREET, VIA PAN AFRICA TAXI RANK. TURN RIGHT INTO 2NDSTREET, TURN LEFT INTO LONDON ROAD, RIGHT INTO CANNING AVENUE, PROCEED INTO MAIN ROAD, PROCEED INTO WORDSWORTH ROAD, LEFT INTO MODDERFONTEIN ROAD, RIGHT INTO M37 EDENVALE ROAD, LEFT INTO TERRACE ROAD, VIA SHAKA TAXI RANK, BACK INTO TERRACE ROAD, RIGHT INTO COLUMBUS STREET, PROCEED INTO FOUNTAIN ROAD, TURN LEFT INTO EDENVALE ROAD, OFF LOAD AND PICK UP AT EASTELEIGH TAXI RANK. PROCEED INTO EDENVALE ROAD, TURN LEFT INTO VONTREKKER AVENUE, TURN LEFT INTO EDEN MALL TAXI RANK, TURN LEFT INTO THIRD STREET, RIGHT INTO VAN RIEBEECK AVENUE, IN RETURN USING THE SAME ROUTES INDICATED ABOVE.
- 7.1.1.3 ALEXANDRA MAIN TAXI RANK @ 15TH AVENUE (Origin), KILLARNEY TEMPORARY ALLOCATED TAXI RANK @KILLARNEY AVENUE AND 3RD STREET (Destination) - GPCOJATA0315(1001KI1001KY00051492)FROM ALEXANDRA MAIN TAXI RANK AT 15TH AVENUE, TURN RIGHT INTO ROOSEVELDT, RIGHT INTO WATT STREET, INTO PAN AFRICA TAXI RANK, LEFT INTO 3RD STREET, RIGHT INTO WATT STREET, LEFT INTO MAIN PRETORIA ROAD, PROCEED TO LOUIS BOTHA AVENUE, RIGHT INTO CORLETT DRIVE, LEFT INTO SCOTT STREET, PROCEED TO ATHOL OAKLANDS STREET, RIGHT INTO KRUGER STREEET, RIGHT INTO 17TH STREET, LEFT INTO CENTRE STREET, RIGHT INTO RIVIERA ROAD, LEFT INTO KILLARNEY AVENUE, INTO 3RD STREET AVENUE TAXI RANK.

RETURN JOURNEY: INTO 3TH STREET, INTO KILLARNEY AVENUE INTO 5TH STREET, BECOMES THE SAME AS ABOVE UP TO PAN AFRICA TAXI RANK. OFF-LOAD PASSENGERS THEN TURN LEFT IN 2ND STREET, RIGHT INTO SELBOURNE, LEFT INTO 12TH AVENUE, RIGHT INTO SELBOURNE NORTH, RIGHT INTO 15TH AVENUE, LEFT INTO SELBOURNE, RIGHT INTO 18TH AVENUE, LEFT INTO ROOSEVELDT, RIGHT INTO FAR EASTBANK DRIVE, LEFT INTO SA AVENUE, RIGHT INTO SA CRESCENT INTO TSUTSUNAMI VILLAGE AND RETURN TO 15TH AVENUE TAXI RANK.

7.1.1.3 JOHANNESBURG JACK MINCER TAXI RANK (Origin), QUEENS (Parktown Estate) (Destination) -GPCOJATA0341(1001YI135KIH00058476)FROM JOHANNESBURG PARK CENTRAL / JACK MINCER TAXI RANK, LOAD, TURN RIGHT INTO TWIST STREET, TURN LEFT INTO CLARENDON PLACE, TURN LEFT INTO BOUNDARY ROAD, TURN LEFT INTO RIDGE ROAD, TURN RIGHT INTO YORK STREET, PROCEED INTO JUBILEE STREET, TURN RIGHT INTO QUEENS STREET, PROCEED TO JOHANNESBURG HOSPITAL TAXI RANK, DROP OFF AND LOAD.

RETURN ROUTE

FROM JOHANNEBSURG HOSPITAL TAXI RANK, LOAD, TURN LEFT INTO JUBILEE STREET, PROCEED AND TURN LEFT INTO RIDGE ROAD, TURN RIGHT INTO BOUNDARY ROAD, TURN RIGHT INTO WILLIES ROAD, TURN LEFT INTO CLAIM STREET, TURN RIGHT INTO PLEIN STREET, PROCEED INTO JOHANNESBURG PARK CENTRAL TAXI RANK, DROP OFF AND LOAD.

7.1.1.4 JOHANNESBURG JACK MINCER TAXI RANK (Origin), Cresta Mall (Beyers Naude Street) (Destination) -

GPCOJ(ATA)0348(1001YI1000EL00123462)FROM 15TH AVENUE TAXI RANK, LOAD, PROCEED INTO ROOSEVELT STREET, PROCEED INTO WATT STREET, PROCEED INTO PAN AFRICA TAXI RANK, PROCEED INTO OLD MAIN PRETORIA ROAD, PROCEED INTO LOUIS BOTHA AVENUE, TURN RIGHT INTO CORLETT DRIVE, TURN LEFT INTO OXFORD ROAD, TURN RIGHT INTO JILICOE DRIVE, TURN LEFT INTO JAN SMUTS AVENUE, TURN RIGHT INTO 7TH AVENUE, PROCEED PASS PARKHURST INTO TANA ROAD, TURN RIGHT INTO LINDEN ROAD, PROCEED INTO 3RD AVENUE, PROCEED AND PASS LINDEN, PROCEED INTO REPUBLIC ROAD, TURN LEFT INTO CRESTA SHOPPING CENTER PARKING AND RETURN

1) AOGPGP01105 7	03 2) BP MABASO 6710105554081	3) 140 PERSIMON S ALEXANDRA TAX	STREET, MALVERN, JHB, 2094 KI ASSOCIATION
4) not available	New OL	5) 1 x 21 (Seating)	
6)			GPGWR273(JHB)NEW APPL (30 Mar 2017)

7.1.) Proposed List of Routes

- 7.1.1.) Minibus taxi-type service
- 7.1.1.1. ALEXANDRA MAIN TAXI RANK @ 15TH AVENUE (Origin), SANDTON MAIN TAXI RANK @ 5TH STREET (Destination) - GPCOJATA0331(1001KI1001KU00051436)FROM ALEXANDRA MAIN TAXI RANK @ 15TH AVENUE, TURN RIGHT INTO ROOSEVELDT, RIGHT INTO WATT STREET, INTO PAN AFRICA TAXI RANK, LEFT INTO 3RD STREET, TURN RIGHT INTO WATT STREET, LEFT INTO MAIN PRETORIA ROAD, TURN RIGHT ARKWRITE ROAD, PROCEED TO GRAYSTON DRIVE, TURN LEFT INTO KATHERINE STREET, TURN RIGHT INTO 5TH STREET TAXI RANK, LEFT INTO RIVONIA ROAD, TURN LEFT INTO WEST STREET, LEFT INTO GRAYSTON DRIVE, TURN RIGHT INTO 11TH AVENUE IN BENMORE, PROCEED INTO PARKMORE BUS TAXI TERMINALS, PROCEED TO PARKMORE GARDEN, TURN RIGHT INTO OLYMPIA AVENUE, PROCEED INTO CALORAIN DRIVE, TURN LEFT INTO BALLYCLARE DRIVE, RIGHT INTO RIVER CLUB SHOPPING CEBTRE, BACK INTO COLORANE DRIVE, LEFT INTO SUMMIT DRIVE, INTO BRYANSTON, TURN RIGHT INTO RIVERSIDE SHOPPING CENTRE, BACK INTO BRYNSTON DRIVE, INTO BRYNSTON SHOPPING CENTRE, BACK INTO BRYSTON DRIVE, INTO SUMMIT DIVE. INTO MORNING SIDE SHOPPING CENTRE, LEFT INTO RIVONIA ROAD VI AMORNING SIDE MANOR, INO RIVONIA BOULEVARD, BACK TO RIVONIA ROAD, LEFT INTO 12TH AVENUE, INTO PETERVALE SHOPPING CETRE, BACK INTO RIVONIA ROAD, LEFT INTO WITKOPEN ROAD, TURN RIGHT INTO PAULSHOF, BACK INTO WITKOPEN ROAD, TURN LEFT IN WILLIAM NICOL INOT MONTECASINO BOULEVARD, BACK IN WILLIAM NICOL DRIVE, VIA SLOWNS SHOPPING CENTER, BACK INTO WILLIAM NICOL, LEFT INTO KING FISHER STREET, PROCEED INTO DOUGLAS SHOPPING CENTRE, BACK INTO WILLIAM NICOL, LEFT INTO FOURWAY SHOPPING CENTRE, BACK INTO WILLIAM NICOL VIA FOURWAYS GARDEN VIA LONEHILL SHOPPING CENTRE, BACK INTO MAIN ROAD, LEFT INTO WITKOPEN, LEFT INTO SUNNINGHILL BUSINESS PARK, TURN BACK WITH NANYUKA STREET INTO BOWLING STREET INTO GALOR MANOR, INTO GALOR MANOR SHOPPING CENTRE, LEFT INTO KELVIN DRIVE, INTO WOODMEAD SHOPPING CENTRE, LEFT INTO MAIN PRETORIA ROAD, INTO GIBSON DRIVE, INTO BARKLEY SHOPPING CENTRE, INTO KELVIN SHOPPING CENTRE, BACK INTO MAIN PRETORIA, INTO WOODLANDS DRIVE, LEFT INTO BOWLING STREET, INTO KRAMERVILLE CBD AREA, INTO CATHRINE STREET, **RIGHT INTO 5TH STREET TAXI RANK**

RETURN WITH THE SAME ROUTE AS ABOVE IN REVERSE

- 7.1.1.2. ALEXANDRA MAIN TAXI RANK @ 15TH AVENUE (Origin), REEDS SHOPPING CENTRE IN ROOIHUISKRAAL (Destination) - GPCOJATA0303(1001KI1001KL10051454)FROM ALEXANDRA MAIN TAXI RANK AT 15TH AVENUE, TURN RIGHT INTO ROOSEVELT, TURN LEFT INTO WATT STREET VIA PAN AFRICA TAXI RANK, BACK INTO WATT STREET, TURN RIGHT INTO MAIN PRETORIA ROAD, TURN LEFT INTO MALBORO AVENUE, TURN RIGHT INTO N1 NORTH, TURN LEFT INTO ROOI HUISKRAAL OFF RAMP (121) OLD JOHANNESBURG ROAD (R101), TURN LEFT INTO UITSIG AVENUE, TURN LEFT INTO ROOI HUISKRAAL AVENUE, THE REEDS MALL TAXI RANK AND RETURN VIA THE SAME ROUTE IN REVERSE.
- 7.1.1.3. MIDRAND MAIN TAXI RANK @ HALFWAY HOUSE (Origin), CENTURION TAXI RANK (Destination) -GPCOJATA0305(1001KN1001KT10051455)FROM HALFWAY TAXI RANK, RIGHT INTO OLD PRETORIA MAIN ROAD , RIGHT INTO BRAKFONTEIN ROAD, BACK INTO OLD JOHANNESBURG ROAD (R101), RIGHT INTO ROOIHUISKRAAL AVENUE INTO SHOPPING CENTRE , BACK INTO OLD JOHANNESBURG ROAD, RIGHT INTO SAREL BAARD STREET (M25), DROP OFF AND PICK UP AT VICKI DRIVE (CICULAR), BACK INTO SAREL STREET (M25), RIGHT INTO OLD JOHANNESBURG ROAD (R101), RIGHT INTO LENCHEN-AVENUE, PROCCED INTO LENCHEN-AVENUE NORTH, PROCEED INTO SUID STREET, LEFT INTO THE BUS AND TAXI TERMINAL IN CENTURION AND RETURN VIA THE SAME ROUTE IN REVERSE.

- 7.1.1.4. JOHANNESBURG PARK CENTRAL TAXI RANK/JACK MINCER (Origin), LIMBRO PARK BUSINESS CENTRE TEMPORARY ALLOCATED TAXI RANK (Destination) - GPCOJATA0332(1001KS1001KW00051456)FROM JCK MINCER PARK CENTRAL TAXI RANK, TURN LEFT INTO TWIST, TURN RIGHT INTO CLARANDON PLACE, PROCEED INTO LOUI BOTHA AVE, TURN RIGHT INTO HATHON STREET, TURNLEFT INTO JOSEPH STREET, TURN RIGHT INTO ATHOL, TURN LEFT INTO JHB ROAD, TURN LEFT MODDERFONTEIN ROAD, TURN LEFT WORDSWORTH STREET, TURN RIGHT INTO SHAKESPEAR STREET,
- 7.1.1.5. JOHANNESBURG PARK CENTRAL TAXI RANK/JACK MINCER (Origin), RANDBURG MAIN TAXI RANK @ HOMESTEAD ROAD (Destination) - GPCOJATA0325(1001KS1001L700051457)FROM JOHANNESBURG PARK CENTRAL TAXI RANK, LEFT INTO TWIST STREET PROCEED INTO EMPIRE ROAD, RIGHT INTO JAN SMUTS AVENUE, LEFT INTO RANDBURG TAXI RANK (OFF-LOAD), BACK INTO JAN SMUTS, RIGHT INTO HENDRICK VERWOERD DRIVE, LEFT INTO HOMESTEAD TAXI RANK (OFF-LOAD), BACK INTO HENDRICK VERWOERD INTO MAIN ROAD, TURN LEFT INTO WILLIAM NICOL, INTO SLOWNS SHOPPING CENTRE, BACK INTO WILLIAM NICOL, RIGHT INTO PETER PLACE, INTO HOMESTEAD TAXI RANK. RETURN WITH THE SAME ROUTE AS ABOVE
- 7.1.1.6. JOHANNESBURG PARK CENTRAL TAXI RANK/JACK MINCER (Origin), SANDTON MAIN TAXI RANK @ 5TH STREET (Destination) - GPCOJATA0329(1001KS1001KU00051458)FROM JOHANNESBURG PARK CENTRAL TAXI RANK, LEFT INTO TWIST STREET, RIGHT CLARENDON PLACE, PROCEED TO LOUIS BOTHA, LEFT HOUGHTON DRIVE, PROCEED TO JOE SLOVO DRIVE TURN INTO RIGHT 2ND STREET, LEFT INTO WEST STREET, PROCEED INTO CENTRAL STREET, RIGHT INTO KRUGER STREET, LEFT INTO ATHOL OAKLANDS, VIA BERNAM, LEFT INTO CORLETT DRIVE, RIGHT INTO RUDD, VIA ILLOVO, INTO RIVONIA ROAD, LEFT INTO WITKOPPEN, INTO CAMBRIDGE ROAD IN PETERVALE. BACK TO SANDTON MAIN TAXI RANK AT 5TH STREET AND BACK IN THE SAME ROUTE IN REVERSE.
- 7.1.1.7. JOHANNESBURG PARK CENTRAL TAXI RANK/JACK MINCER (Origin), CENTURION TAXI RANK (Destination) -GPCOJATA0310(1001KS1001KT10051459)FROM JOHANNESBURG PARK CENTRAL TAXI RANK, LEFT INTO TWIST STREET, TURN RIGHT CLARENDON PLACE, PROCEED INTO LOUIS BOTHA AVENUE, LEFT INTO HOUGHTON DRIVE, PROCEED TO JOE SLOVO DRIVE PROCEED INTO N1 NORTH, RIGHT INTO OLIFANTSFONTEIN OFF RAMP, LEFT INTO OLD PRETORIA ROAD, RIGHT BRAKFONTEIN ROAD, PROCEED INTO HIGHVELD CBD AREA, BACK INTO OLD PRETORIA ROAD, BACK INTO OLD JOHANNESSBURG ROAD, RIGHT INTO ROOIHUIS KRAAL AVE INTO THE SHOPPING COMPLEX, BACK INTO OLD JOHANNESBURG ROAD R101, RIGHT INTO SAREL BAAND STREET, M25,PROCEED VICKI DRIVE (CICULAR), SAREL STREET (M25),RIGHT INTO OLD JOHANESSBURG ROAD, (R101), RIGHT INTO LENCHEN AVENUE, NORTH, SUID STREET, TO CENTURION EXISTING TAXI RANK AND RETURN VIA THE SAME ROUTE.
- 7.1.1.8. JOHANNESBURG PARK CENTRAL TAXI RANK/JACK MINCER (Origin), WATERFRONT/AVENTURA GOLF MAIN TAXI RANK (Destination) - GPCOJATA0318(1001KS1001L100051460)FROM JOHANNESBURG PARK CENTRAL TAXI RANK, LEFT INTO TWIST, PROCEED TO CLAREDON PLACE, PROCEED TO EMPIRE ROAD, RIGHT INTO JAN SMUTS, LEFT INTO REPUBLIC ROAD, LEFT INTO WATER FRONT SHOPPING CENTRE (AVENTURA GOLF MAIN TAXI RANK).

RETURN: THE SAME ROUTE IN REVERSE UP TO EMPIRE ROAD, RIGHT INTO CLAREDON PLACE, RIGHT INTO CLAIM STREET, RIGHT INTO PLEIN STREETINTO JACK MINCER TAXI RANK

7.1.1.9. JOHANNESBURG PARK CENTRAL TAXI RANK/JACK MINCER (Origin), BRYANSTON TEMPORARY ALLOCATED TAXI RANK (Destination) - GPCOJATA0317(1001KS1001L000051461)FROM JOHANNESBURG PARK CENTRAL TAXI RANK, TURN LEFT INTO TWIST STREET, INTO EMPIRE ROAD, RIGHT INTO JAN SMUTS AVENUE, RIGHT INTO WILLIAM NICOL HIGHWAY, INTO BRYANSTON SHOPPING CENTRE TEMPORARY ALLOCATED TAXI RANK AT CORNER HOBART ROAD AND WILLIAM NICOL HIGHWAY.

RETURN: INTO WILLIAM NICOL, VIA SILOWNS BACK INT WILLIAM NICOL, INTO JAN SMUTS, LEFT INTO EMPIRE, RIGHT INTO CLAIM STREET, AND RIGHT INTO PLEIN STREET INTO PARK CENTRAL.

7.1.1.1 JOHANNESBURG PARK CENTRAL TAXI RANK/JACK MINCER (Origin), LIMBRO PARK BUSINESS CENTRE TEMPORARY ALLOCATED TAXI RANK (Destination) - GPCOJATA0313(1001KS1001KW00051462)FROM JOHANNESBURG PARK CENTRAL TAXI RANK, TURN RIGHT INTO TWIST, CLAREDON PLACE, LOUIS BOTHA AVENUE, RIGHT INTO DUNNATOR, HATHORN, LEFT VILJOEN, JOSEPH AVENUE, ATHOL, JOHANESSBURG ROAD. LEFT INTO 2ND STREET, CORLET DRIVE, VAN DER LINDE, CANNING ROAD, MAIN ROAD, SHAKESPEARE ROAD, RIGHT VICTORIA ROAD, LEFT INTO SHERDIDAN ROAD, RIGHT INTO LONDON ROAD, LEFT INTO 1ST ROAD, LEFT INTO 2ND AVENUE, RIGHT INTO 3RD ROAD, LEFT INTO MALBORO ROAD, RIGHT INTO LIMBRO 93 PARK BUSINESS CENTRE TEMPORARY ALLOCATED TAXI RANK AND RETURN WITH THE SAME ROUTE IN REVERSE.

- 7.1.1.1 JOHANNESBURG PARK CENTRAL TAXI RANK/JACK MINCER (Origin), MIDRAND MAIN TAXI RANK @ HALFWAY HOUSE (Destination) - GPCOJATA0339(1001KS1001KN00051463)FROM JOHANNESBURG PARK CENTRAL TAXI RANK/ JACK MINCER IN NOORD STREET INTO TWIST STREET, INTO CLARENDON PLACE, INTO LOUIS BOTHA AVENUE, INTO HOUGHTON DRIVE, INTO N1 NORTH. RIGHT MALBORO DRIVE, LEFT INTO MAIN PRETORIA ROAD VIA KELVIN, RIGHT INTO GIBSON DRIVE, INTO BUCCLEUCH SHOPPING CENTRE, BACK INTO MAIN PRETORIA ROAD, RIGHT INTO WOODMEAD DRIVE, RIGHT INTO WOODMEAD SHOPPING CENTRE (OFF-LOAD & PICK-UP PASSENGERS), BACK INTO WOODMEAD DRIVE, TURN RIGHT INTO R564, WOODMEAD NORTH, TURN LEFT INTO MAIN PRETORIA ROAD, TURN LEFT INTO ALLANDALE DRIVE, TURN RIGHT INTO BEKKER STREET, INTO WATERFALL PARK (OFF-LOAD & PICK-UP PASSENGERS), PROCEED INTO VORNA VALLEY SHOPPING CENTRE, BACK INTO LEVER ROAD, PROCEED TO HALFWAY SHOPPING CENTRE, BACK TO LEVER ROAD, INTO MIDWAY SHOPPING CENTRE, PROCEED TO SUPER SPAR SHOPPING CENTRE, PROCEED TO CARLSWALD SURBURB, BACK INTO LEVER ROAD, PROCEED TO MIDWAY SHOPPING CENTRE, PROCEED INTO VODA WORLD, THEN PROCEED TO NOORDWYK SHOPPING CENTRE, BACK INTO LEVER ROAD, INTO LE ROUX AVE, VIA CENETARY CENTRE, INTO GRAND CENTRAL (OFF-LOAD & PICK UP PASSENGERS), BACK INTO RICHARDS AVENUE, VIA GALLAGER ESTATE, TURN INTO MAIN PRETORIA ROAD, INTO HALFWAY HOUSE TAXI RANK, TURN RIGHT INTO MAIN PRETORIA ROAD VIA CROWTHRONE, BACK INTO MAIN PRETORIA ROAD, INTO COOPERATE PARK INDUSTRY, BACK TO PRETORIA ROAD INTO COOPERATES PARK NORTH, TURN RIGHT INTO SAMRAND PARK, TURN LEFT INTO OLIEVENHOUTBOSCH VIA KOSMOSDAL INDUSTRY (PICK UP & OFF-LOAD), INTO SAMRAND INDUSTRIAL AREA, BACK WITH THE SAME ROUTE TO JOHANNESBURG IN REVERSE.
- 7.1.1.1 JOHANNESBURG PARK CENTRAL TAXI RANK/JACK MINCER (Origin), NORWOOD BUS AND TAXI TERMINAL AT ATHOL AND HAMLIN STREET (Destination) - GPCOJATA0321(1001KS1001L300051464)FROM JOHANNESBURG PARK CENTRAL TAXI RANK/ JACK MINCER TAXI RANK, LEFT INTO TWIST STREET, INTO CLAREDON PLACE, LOUIS BOTHA, TURN LEFT INTO OSBORN DRIVE, TURN RIGHT INTO GRANT AVENUE, PROCEED INTO 6TH AVENUE, TURN RIGHT INTO NORWOOD SHOPPING CENTRE, BACK INTO 6TH AVENUE, TURN RIGHT INTO HAMLIN EXTENSION, TURN INTO BUS AND TAXI TERMINAL AT ATHOL ROAD, BACK INTO HAMLIN STREET, TURN RIGHT INTO SCOTTS STREET (OFF-LOAD & PICK UP PASSENGERS), BACK INTO HAMLIN STREET, INTO BUS & TAXI TERMINAL AND RETURN VIA THE SAME ROUTE IN REVERSE.
- 7.1.1.1 JOHANNESBURG PARK CENTRAL TAXI RANK/JACK MINCER (Origin), MODDERFONTEIN BUS AND TAXI TERMINUS (Destination) - GPCOJATA0322(1001KS1001L400051465)FROM JOHANNESBURG PARK CENTRAL TAXI RANK/ JACK MINCER, TURN LEFT INTO TWIST STREET AND TURN RIGHT INTO CLARENDON PLACE JOINING LOUIS BOTHA AVENUE. PROCEEDING TO ORANGE GROVE AND RIGHT INTO DUNNATOR STREET, LEFT INTO HATHORN STREET STRAIGHT INTO GEORGE AVENUE AND RIGHT INTO CLUB STREET, RIGHT INTO 8TH AVENUE, RIGHT INTO 4TH STREET, TURN LEFT INTO VAN RIEBEECK IN EDENVALE AND PROCEED WITH VAN RIEBEECK STREET, TURN RIGHT INTO GREENSTONE SHOPPING CENTRE, BACK INTO EDENVALE ROAD THEN PROCEED LONGMEADOW BUSSINESS PARK (OFF-LOAD AND LOAD PASSENGERS AT EAST CIRCLE), TURN LEFT INTO MODDERFONTEIN ROAD, (R25), CURVE LEFT INTO JOHANNESBURG ROAD, PROCEEDING INTO CANRENARY STREET, LEFT HIGH STREET, LEFT AGAIN INTO BLOEMFONTEIN AVENUE, UP TO MODDERFONTEIN BUS AND TAXI TERMINUS.

RETURN JOURNEY: BACK INTO BLOEFONTEIN AVENUE, INTO GEORGE STREET, RIGHT INTO MODDERFONTEIN ROAD (R25) CIRCLE, INTO FOUNDERS VIEW BUSINESS INDUSTRY, BACK INTO MODDERFONTEIN ROAD (R25) INTO THE SAME ROUTE DESCRIBED ABOVE TO JOHANNESBURG.

7.1.1.1 JOHANNESBURG PARK CENTRAL TAXI RANK/JACK MINCER (Origin), FOURWAYS SHOPPING CENTRE MAIN TAXI RANK (Destination) - GPCOJATA0338(1001KS1001LE00051466)FROM JOHANNESBURG PARK CENTRAL TAXI RANK/ JACK MINCER, TURN LEFT INTO TWIST STREET, TURN RIGHT INTO CLAREDON PLACE, PROCEED TO LOUIS BOTHA AVENUE, TURN LEFT INTO HOUGHTON DRIVE, PROCEED TO JOE SLOVO DRIVE, INTO N1 NORTH , PROCEED TO BEN SCHOEMAN INTO ROODEPOORT HIGHWAY, TURN LEFT R511 WILLIAM NICOL DRIVE, TURN SLOWNS SHOPPING CENTER, BACK INTO WILLIAM NICOL, LEFT INTO KING FISCHER STREET, INTO DOUGLASDALE SHOPPING CENTRE, BACK INTO WILLIAM NICOL, TURN RIGHT INTO MONTE CASINO BULARVARD, INTO TAXI RANK AT MONTE CASINO (OFF-LOADING & PICK UP PASSENGERS), TURN LEFT INTO WITTENKOPEN ROAD, RIGHT INTO PINELOPE STREET, INTO FOURWAYS CROSSING SHOPPING CENTRE, LEFT INTO WILLIAM NICOL, INTO GRAIGAVON STREET, INTO FOURWAY SHOPPING CENTRE, DASSENGERS), PROCEED TO ROOS STREET, TURN RIGHT INTO URANIUM STREET, RIGHT INTO LONEHILL BULAVARD INTO LONHILLE SHOPPING CENTRE, INTO TAXI LOADING BAY,

RETURN JOURNEY:

TURN RIGHT INTO LONEHILLE BOULEVARD, TURN LEFT INTO MAIN ROAD LEFT INTO ZINNIA ROAD INTO CASTLE KAYALAMI. BACK INTO MAIN ROAD. TURN RIGHT INTO WITKOPPEN ROAD, RIGHT INTO WILLIAM

NICOL, AND LEFT INTO GRAIGAVON INTO FOURWAYS TAXI RANK. BACK TO JOHANNESBURG USING THE SAME ROUTE.

- 7.1.1.1 JOHANNESBURG PARK CENTRAL TAXI RANK/JACK MINCER (Origin), SANDTON MAIN TAXI RANK @ 5TH STREET (Destination) - GPCOJATA0328(1001KS1001KU00051467)FROM JOHANNESBURG PARK CENTRAL TAXI RANK/ JACK MINCER, TURN LEFT INTO TWIST, TURN RIGHT INTO CLARENDEN PLACE, PROCEED TO LOUIS BOTHA AVENUE, LEFT INTO HOUGHTON DRIVE INTO JOE SLOVO DRIVE, TURN RIGHT INTO NEWTON ROAD, TURN LEFT WEST STREET, PROCEED STRAIGHT INTO CENTRAL STREET. TURN RIGHT INTO PRETORIA STREET VIA OAKLANDS, LEFT INTO KRUGER STREET, TURN LEFT INTO ATHOL OAKLANDS ROADS VIA BERNAM, TURN LEFT INTO CENTRAL AVENUE, TURN RIGHT INTO RIVONIA ROAD. LEFT INTO SANDTON TAXI RANK, BACK INTO RIVONIA ROAD, TURN LEFT INTO GRAYSTON DRIVE, TURN RIGHT INTO 11TH STREET IN BENMORE. VIA PARKMORE BUS AND TAXI TERMINAL , PROCEED TO PARKMORE GARDERNS, TURN RIGHT INTO OLYMPIA AVENUE, PROCEED INTO COLERAINE DRIVE TURN LEFT INTO BALLYCLARE DRIVE, RIGHT INTO RIVER CLUB SHOPPING CETRE, LFET INTO COLERAINE DRIVE, TURN LEFT INTO SUMMIT DRIVE INTO RIVERSIDE SHOPING CENTRE, BACK INTO BRYNSTON DRIVE, BACK INTO SUMMIT DRIVE VIA MORNING SHOPPING CENTRE, PROCEED TO MORNING SIDE MANOR, BACK INTO RIVONIA ROAD, RIGHT INTO RIVONIA BOULERVARD, LEFT INTO 12TH STREET, PETER VALE BACK INTO RIVONIA ROAD, LEFT INTO WITKOPEN, R564, LEFT INTO CAMBRIDGE BUSINESS PARK. INTO CAMBRIDGE ROAD INTO PETER VALE, TURN RIGHT INTO PAULSHOF PROCEED TO UMHLANGA AVENUE, LEFT INTO WITKOPEN ROAD(R564), LEFT INTO RIVONIA ROAD, PROCEED TO LEEUKOP GOLF COURSE.RETURN TO LEEUKOP ROAD INTO THE SHOPPING CENTER, INTO RIVONIA ROAD, LEFT INTO WITKOPEN, LEFT INTO NANYUKI ROAD INT SUNNINGHILL BUSINNES PARK, BACK INTO NANYUKI ROAD INTO BOLLING AVENUE, INTO GALOR MANOR, RIGHT INTO GALOR MANOR SHOPPING CENTER, BACK INTO BOLLING ROAD, STRAIGHT INTO KRAMER VILLE CBD AREA, PROCEED TO CATHRINE STREET. INTO 5TH STREET TAXI RANK IN SANDTON.
- 7.1.1.1 JOHANNESBURG PARK CENTRAL TAXI RANK/JACK MINCER (Origin), JABULA MAIN TAXI RANK IN EDENVALE (Destination) - GPCOJATA0334(1001KS1001LB10051468)FROM JOHNNESBURG PARK CENTRAL TAXI RANK, TURN LEFT INTO TWIST STREET, TURN RIGHT INTO CLARENDON PLACE, PROCEED TO LOUIS BOTHA, TURN RIGHT INTO 7TH STR, LEFT INTO 9TH, RIGHT INTO 8TH AVENUE, PROCEED TO CLUB STR PROCEED INTO LINKSFIELD ROAD VIA GLENDOWER, INTO 8TH AVENUE, RIGHT INTO 4TH STREET, RIGHT INTO VAN RIEBECK AVENUE (OFF-LOAD AT EDENMALL RANK) BACK INTO VAN RIEBECK STREET (OFF-LOADING AT EASTLEIGH), BACK INTO EDENVALE ROAD, RIGHT INTO GREENSTONE SHOPPING CENTRE, BACK INTO EDENVALE ROAD INTO LONG MEADOW CIRCLE, BACK INTO EDENVALE ROAD, INTO VAN RIEBECK STREET, RIGHT INTO 7TH STREET, PROCEED INTO JABULA TAXI RANK IN EDENVALE.

RETURN: FROM 7TH STREET, TURN RIGHT INTO POTGIETER STREET, USING THE SAME ROUTE AS ABOVE IN REVERSE.

- 7.1.1.1 MIDRAND MAIN TAXI RANK @ HALFWAY HOUSE (Origin), BELLE OMBRE BUS AND TAXI TERMINUS (Destination) -GPCOJATA0307(1001KN1001KK10051469)FROM MIDRAND MAIN TAXI RANK, TURN RIGHT INTO MAIN STREET, TURN RIGHT INTO PRETORIA MAIN ROAD, TURN RIGHT INTO BRAKFONTEIN ROAD, PROCEED TO HIGHVELD CBD AREA, BACK INTO OLD JOHANNESBURG ROAD, TURN RIGHT INTO ROOIHUISKRAAL INTO THE SHOPPING COMPLEX, BACK INTO OLD JOHANNESBURG ROAD, VIA VALHALLA, PROCEED TO VOORTREKKER HOOGTE, INTO POTGIETER STREET, INTO BELLE OMBRE TAXI AND BUS TERMINALS. RETURN JOURNEY INTO SCHUBART STREET INTO THE SAME ROUTE DESCRIBED ABOVE.
- 7.1.1.1 MIDRAND MAIN TAXI RANK @ HALFWAY HOUSE (Origin), RIET-GAT TAXI RANK (MABOPANE) (Destination) -GPCOJATA0333(1001KN1001KJ10051470)FROM MIDRAND TAXI RANK, LOAD, TURN RIGHT INTO SOUTH STREET, tURN RIGHT INTO OLD PRETORIA MAIN ROAD, PROCEED STRAIGHT INTO VALLALA VOORTREKKER HOOGTER, PROCEED STRAIGHT INTO POTGIETER STREET, TURN LEFT BLOED STREET, TURN RIGHT INTO DF MALAN DRIVE WEST, TURN LEFT INTO R80 (MABOPANE HIGHWAY), PROCEED AND TURN LEFT INTO MABOPANE STATION REITGAT TAXI RANK, DROP OFF AND LOAD
- 7.1.1.1 RANDBURG MALL TAXI RANK @ JAN SMUTS & HENDRICK VERWOERD DRIVE (Origin), JOHANNESBURG PARK CENTRAL TAXI RANK/JACK MINCER (Destination) - GPCOJATA0340(1001L81001KS00051471)FROM RANDBURG MALL TAXI RANK AT JAN SMUTS AND HENDRICK VERWOERD AVENUES, TURN RIGHT INTO JAN SMUTS AVENUE, LEFT INTO WELLS AVENUE, PROCEED INTO MAIN AVENUE, RIGHT INTO 4TH AVENUE, PROCEED INTO 7TH AVENUE, LEFT INTO NEW TOWN AVENUE, VIA KILLARNEY, RIGHT INTO JOE SLOVO DRIVE, PROCEED INTO HOUGHTON DRIVE, RIGHT INTO LOUIS BOTHA AVENUE, TURN LEFT INTO CLAIM STREET, TURN RIGHT INTO PLEIN STREET INTO JACK MINCER/PARK CENTRAL TAXI RANK.

RETURN JOURNEY: LEFT INTO TWIST STREET, RIGHT INTO CLAREDON PLACE, THEN FOLLOW THE ROUTE AS ABOVE.

7.1.1.2 SANDTON MAIN TAXI RANK @ 5TH STREET (Origin), BELLE OMBRE BUS AND TAXI TERMINUS (Destination) -GPCOJATA0311(1001KU1001KK10051472)FROM SANDTON MAIN TAXI RANK AT 5TH STREET, INTO KATHRINE STREET TURN RIGHT INTO MARLBORO DRIVE, TURN LEFT INTO N1 NORTH PROCEED INTO POTGIETER STREET, INTO BELLE OMBRE TAXI AND BUS AND TERMINALS.

RETURN JOURNEY : INTO SCHUBART AND INTO N1 NO SOUTH, TURN LEFT INTO ROODEPOORT HIGHWAY, TURN LEFT INTO RIVONIA OFF-RAMP INTO RIVONIA ROAD VIA RIVONIA MORNING SIDE , TURN RIGHT INTO SANDTON TAXI RANK.

7.1.1.2 ALEXANDRA MAIN TAXI RANK @ 15TH AVENUE (Origin), EASTGATE MAIN TAXI RANK @ THE SHOPPING CENTRE (Destination) - GPCOJATA0336(1001KI1001LD10051473)STARTING FROM ALEXANDRA MAIN TAXI RANK AT 15TH AVENUE TAXI RANK, TURN RIGHT INTO ROOSEVELDT, RIGHT INTO WATT STREET, INTO PAN AFRICA TAXI RANK, LEFT INTO 3RD STREET, RIGHT INTO WATT STREET, LEFT INTO MAIN PRETORIA ROAD, PROCEED TO LOUIS BOTHA AVENUE, LEFT INTO ATHOL AVENUE, PROCEED LEFT INTO FREDERICK STREET. PROCEED INTO FRIEDLAND AVENUE, INTO QUEENS STREET, LEFT INTO CUMBERLAND ROAD, PROCEED INTO BRADFORD ROAD, LEFT INTO EASTGATE TAXI RANK. (OFFLOAD AND PICK-UP PASSENGERS). RETURN INTO CUMBERLAND ROAD, LEFT INTO BEDFORDVIEW SHOPPING COMPLEX, BACK INTO CUMBERLAND ROAD, LEFT INTO KITCHENER AVENUE THROUGH TO MARATHON STREET, RIGHT INTO JULES STREET, TURN LEFT INTO 1ST STREET JOIN MAIN REEF ROAD, LEFT INTO LOWER GERMISTON ROAD, BACK TO MAIN REEF ROAD, USING THE SAME ROUTES UP TO EASTGATE TAXI RANK.

RETURN JOURNEY: USING THE SAME ROUTE TO PAN AFRICA TAXI RANK, LEFT INTO 2ND STREET, PROCEED TO SELBOURNE, LEFT INTO 12TH AVENUE, RIGHT INTO SELBOURNE NORTH, RIGHT INTO 15TH AVENUE, LEFT INTO SELBOURNE, RIGHT INTO 18TH AVENUE VIA EASTBANK, VIA FAR EASTBANK, RIGHT INTO FAR EASTBANK DRIVE, LEFT INTO SA AVENUE, PROCEED TO SA CRESCENT INTO TSUTSUMANI VILLAGE, BACK INTO TAXI RANK @ 15TH AVENUE

7.1.1.2 ALEXANDRA MAIN TAXI RANK @ 15TH AVENUE (Origin), RANDBURG MAIN TAXI RANK @ HOMESTEAD AND HENDRICK VERWOERD DRIVE (Destination) - GPCOJATA0330(1001KI1001LA00051474)FROM 15TH AVENUE TAXI RANK, TURN RIGHT INTO ROOSEVELT, TURN RIGHT WATT STREET, INTO PAN AFRICA TAXI RANK, LEFT INTO 3RD STREET, RIGHT INTO WATT, LEFT INTO MAIN PRETORIA ROAD, TURN RIGHT ARKWRIGHT ROAD, PROCEED INTO KATHRINE STREET, PROCEED TO GRAYSTON DRIVE, TURN RIGHT INTO SANDTON DRIVE, TURN RIGHT INTO WILLIAM NICO, TURN LEFT REPUBLIC ROAD, TURN RIGHT JAN SMUTS AVENUE, LEFT INTO RANDBURG MALL TAXI RANK(OFF-LOAD & PICK- UP), LEFT INTO JAN SMUTS AVENUE, RIGHT INTO HENDRICK VERWOERD DRIVE, LEFT INTO HOMESTEAD TAXI RANK

RETURN: TURN LEFT INTO HENDRIK VERWORED DRIVE, RIGHT INTO PETER PLACE, LEFT INTO THE SHOPPING CENTER, RETURN TO HENDRIK VERWOERD DRIVE, LEFT INTO JAN SMUTS, RIGHT INTO RANBURG MALL TAXI RANK, PICK-UP, TRAVEL BACK WITH THE SAME ROUTE AS ABOVE.

7.1.1.2 ALEXANDRA MAIN TAXI RANK @ 15TH AVENUE (Origin), MIDRAND MAIN TAXI RANK @ HALFWAY HOUSE (Destination) - GPCOJATA0337(1001KI1001KN00051475)FROM ALEXANDRA MAIN TAXI RANK @ 15TH AVENUE, RIGHT INTO ROOSEVELDT STREET, RIGHT INTO WATT STREET, INTO PAN AFRICA TAXI RANK, LEFT INTO 3RD STREET, RIGHT INTO WATT STREET, RIGHT INTO PRETORIA MAIN ROAD, VIA KELVIN, LEFT INTO ALLANDALE ROAD, RIGHT INTO PRETORIA MAIN ROAD, RIGHT INTO MAIN STREET AT MIDRAND MAIN TAXI RANK (OFF-LOAD), BACK TO MAIN STREET, RIGHT INTO OLD PRETORIA ROAD, RIGHT INTO GRAND CENTRAL (OFF-LOAD), BACK TO MAIN STREET, RIGHT INTO OLD PRETORIA ROAD, RIGHT INTO GRAND CENTRAL (OFF-LOAD PASSENGERS), BACK TO PRETORIA MAIN ROAD, LEFT INTO COOPERATE PARK, BACK TO MAIN PRETORIA ROAD, INTO COOPERATE PARK NORTH, RETURN TO MAIN PRETORIA ROAD, RIGHT INTO OLIFANTS ROAD, LEFT INTO LEVER ROAD IN NOORDWYK, LEFT INTO VODA WORLD, LEFT INTO LE ROUX AVENUE, PROCEED TO CRESWALD STREET, PROCEED TO MIDWAY SHOPPING CENTRE, PROCEED VORNA VALLEY, BACK TO LEVER ROAD, INTO LE ROUX TO HALFWAY HOUSE MAIN TAXI RANK IN MIDRAND.

RETURN JOURNEY: AS DESCRIBED ABOVE IN REVERSE.

7.1.1.2 ALEXANDRA MAIN TAXI RANK @ 15TH AVENUE (Origin), JOHANNESBURG PARK CENTRAL TAXI RANK/JACK MINCER (Destination) - GPCOJATA0326(1001KI1001KS00051476)FROM ALEXANDRA MAIN TAXI RANK @ 15TH AVENUE, RIGHT INTO ROOSEVELDT, RIGHT INTO WATT STREET INTO PAN AFRICA TAXI RANK, LEFT INTO 3RD STREET, RIGHT INTO WATT STREET, LEFT INTO MAIN PRETORIA ROAD PROCEED INTO LOUIS BOTHA AVENUE VIA BALFOUR SHOPPING CENTRE VIA ORANGE GROVE VIA YEOVILLE PROCEED TO CLAREDON PLACE PROCEED TO KLEIN STREET, LEFT INTO BREE STREET, LEFT INTO TWIST STREET INTO JACK MINCER/PARK CENTRAL TAXI RANK.

RETURN JOURNEY: TURN LEFT INTO TWIST INTO CLAREDON PLACE THEN USE THE SAME ROUTE AS ABOVE.

ALTERNATIVE RETURN JOURNEY:

FROM JACK MINCER, LEFT INTO TWIST, TURN RIGHT INTO CLAREDON PLACE, PROCEED TO LOUIS BOTHA, TURN LEFT INTO HOUGHTON DRIVE, PROCEED TO JOE SLOVO DRIVE, RIGHT INTO N1 SOUTH INTO N1 NORTH, OFF-RAMP INTO GREYSTON DRIVE, TURN RIGHT INTO GREYSTON DRIVE, PROCEED TO RAUTENBACH STREET, LEFT INTO FOX STREET, RIGHT INTO THORA CRESENT, LEFT MAIN PRETORIA ROAD, RIGHT INTO 4TH STREET IN MALBORO, RIGHT INTO 1ST AVENUE, LEFT INTO VASCO DA GAMA, RIGHT INTO 16TH AVENUE, RIGHT INTO SELBOURNE STREET INTO 15 TH AVENUE MAIN TAXI RANK.

7.1.1.2 ALEXANDRA MAIN TAXI RANK @ 15TH AVENUE (Origin), DENVER BUS AND TAXI TERMINUS @ MAIN REEF ROAD (Destination) - GPCOJATA0335(1001KI1001LC10051477)FROM ALEXANDRA MAIN TAXI RANK @ 15TH AVENUE, TURN RIGHT INTO ROOSEVELDT STREET, RIGHT INTO WATT STREET, INTO PAN AFRICA TAXI RANK, LEFT INTO 3RD STREET, RIGHT INTO WATT STREET, INTO MAIN PRETORIA ROAD, PROCEED TO LOUIS BOTHA, TURN , LEFT INTO ACORN AVENUE, LEFT INTO ST PETER ROAD, PROCEED TO BEZUIDENHOUT STREET, PROCEED ECKSTEIN STREET, PROCEED INNES STREET, PROCEED INTO OBSERVATORY AVENUE, JOINING THE CURVE, 5TH STREET, INTO KITCHENER AVENUE, PROCEED TO MARATHON STREET, RIGHT INTO JULES STREET, THEN LEFT INTO 1ST STREET, PROCEED INTO MAIN REEF IN DENVER PROCEED THROUGH TO LOWER GERMISTON(OFF-LOAD AND PICK-UP)

RETURN: USE SAME ROAD UNTIL PAN AFRICA TAXI RANK, LEFT INTO 2ND STREET, PROCEED INTO SELBOURNE, LEFT TO 12TH AVENUE, RIGHT INTO SELBOURNE NORTH, RIGHT INTO 15TH AVENUE, LEFT INTO SELBOURNE, RIGHT TO 18TH AVENUE, LEFT TO ROOSEVELDT VIA EASTBANK, VIA FAR EASTBANK, RIGHT INOT FAR EASTBANK DRIVE,LEFT INTO SOUTH AFRICA CRESCENT IN TSUTSUMANI VILLAGE. BACK TO TAXI RANK IN 15TH AVENUE.

7.1.1.2 ALEXANDRA MAIN TAXI RANK @ 15TH AVENUE (Origin), NATALSPRUIT HOSPITAL TAXI RANK IN KATLEHONG (Destination) - GPCOJATA0323(1001KI1001L510051478)FROM ALEXANDRA MAIN TAXI RANK @ 15TH AVENUE, TURN RIGHT INTO ROOSEVELT, TURN RIGHT INTO WATT STREET, TURN LEFT INTO 2ND STREET, TURN INTO PAN AFRICA TAXI RANK, TURN LEFT INTO LONDON ROAD, TURN RIGHT INTO CANNING ROAD, INTO MAIN ROAD THEN PROCEED TO WORDSWORTH ROAD, TURN LEFT INTO MODDERFONTEIN ROAD, LEFT INTO N3, LEFT INTO R103, INTO REEF ROAD, INTO MASAKHANE STREET, INTO KGOTSO STREET, RIGHT INTO NATALSPRUIT TAXI RANK IN KATLEHONG.

RETURN JOURNEY: FROM KATLEHONG WITH THE SAME ROUTE UP TO PAN AFRICA TAXI RANK, LEFT INTO SECOND STREET, RIGHT INTO SELBOURNE STREET, LEFT INTO 12TH AVENUE, RIGHT INTO SELBOURNE NORTH, RIGHT INTO 15TH AVENUE, LEFT INTO SELBOURNE, RIGHT INTO 18TH AVENUE, LEFT INTO ROOSEVELDT VIA FAR EASTBANK, RIGHT INTO FAR EASTBANK DRIVE, LEFT INTO AFRICA STREET, INTO SOUTH AFIRICA CRESCENT INTO TSUTSUMANI VILLAGE AND RETURN TO 15TH AVENUE TAXI RANK.

- 7.1.1.2 ALEXANDRA MAIN TAXI RANK @ 15TH AVENUE (Origin), KEMPTON PARK STATION TAXI RANK (Destination) -GPCOJATA0309(1001KI1001K610051479)FROM ALEXANDRA MAIN TAXI RANK AT 15TH AVENUE, TURN RIGHT INTO ROOSEVELT ROAD, RIGHT INTO WATT STREET, INTO PAN AFRICA TAXI RANK, RIGHT INTO 2ND STREET, TURN LEFT INTO LONDON ROAD, RIGHT INTO CANNING ROAD, PROCEED INTO MAIN ROAD, PROCEED INTO WORDSWORTH ROAD, TURN LEFT INTO MODDERFONTEIN ROAD, CURVE RIGHT INTO JOHANNESBURG ROAD, PROCEED INTO CENTENARY ROAD, LEFT INTO HIGH STREET, LEFT INTO BLOEMFONTEIN AVENUE, INTO BUS AND TAXI TERMINALS IN MODDERFONTEIN, RETURN BACK INTO BLOEMFONTIEN AVENUE, VIA HIGH STREET, VIA FOUNDERS VIEW (DROP OFF & PICK UP) LEFT INTO (R25) KEMPTON PARK PROCEED TO (M39) KEMPTON PARK, TURN LEFT INTO C.R. SWART STREET, TURN RIGHT INTO PRETORIA ROAD, TURN RIGHT INTO KEMPTON PARK TAXI RANK AND BACK, RETURN THE SAME ROUTE IN REVERSE.
- 7.1.1.2 ALEXANDRA MAIN TAXI RANK @ 15TH AVENUE (Origin), CRADOCK MAIN TAXI RANK IN ROSEBANK (Destination) - GPCOJATA0320(1001KI1001L200051480)FROM ALEXANDRA MAIN TAXI RANK AT 15TH AVENUE, TURN RIGHT INTO ROOSEVELDT, RIGHT INTO WATT STREET, INTO PAN AFRICA TAXI RANK, LEFT INTO 3RD STREET, RIGHT INTO WATT STREET, LEFT INTO MAIN PRETORIA STREET, PROCEED IN LOUIS BOTHA AVENUE, RIGHT INTO CORLETTE DRIVE, LEFT INTO OXFORD ROAD, RIGHT INTO JELLICO STREET, LEFT INTO JAN SMUTS AVENUE, LEFT INTO BOLTON DRIVE, LEFT INTO OXFORD ROAD, TURN LEFT INTO BIERMAN ROAD, RIGHT INTO CRADOCK TAXI RANK IN ROSEBANK AND RETURN SAME ROUTE IN REVERSE.

- 7.1.1.2 ALEXANDRA MAIN TAXI RANK @ 15TH AVENUE (Origin), GATEWAY/CENTURION MAIN TAXI RANK (Destination) -GPCOJATA0304(1001KI1001KM10051481)FROM ALEXANDRA MAIN TAXI RANK AT 15TH AVENUE, TURN RIGHT INTO ROOSEVELDT, TURN LEFT INTO WATT STREET, VIA PAN AFRICA TAXI RANK, TURN RIGHT INTO MAIN PRETORIA ROAD VIA HALFWAY HOUSE TAXI RANK TURN INTO MAIN PRETORIA ROAD, TURN RIGHT INTO BRAKFONTEIN ROAD OFF-LOAD PROCEED INTO HIGHVELD CBD AREA, BACK INTO OLD JOHANESSBURG ROAD, TURN RIGHT INTO ROOIHUISKRAAL AVENUE, TURN INTO SHOPPING COMPLEX IN CENTURION, BACK TO OLD JOHANNESBURG ROAD TURN RIGHT INTO SAREL BAARD STREET (M25), (OFF LOAD AND PICK UP AT VICKI DRIVE CICULAR), BACK TO SAREL BAARD STREET (M25), BACK TO OLD JOHANESSBURG ROAD (101), RIGHT INTO LENCHEN-AVENUE, PROCEED INTO LENCHEN-AVENUE NORTH, INTO SUID STREET, LEFT INTO THE EXISTING TAXI RANK IN CENTURION AND RETURN VIA THE SAME ROUTE IN REVERSE.
- 7.1.1.3 ALEXANDRA MAIN TAXI RANK @ 15TH AVENUE (Origin), CRAIGHALL PARK TEMPORARY ALLOCATED TAXI RANK (Destination) - GPCOJATA0316(1001KI1001KZ00051482)FROM ALEXANDRA MAIN TAXI RANK AT 15TH AVENUE, TURN RIGHT ROOSEVELT, RIGHT INTO WATT STREET,INTO PAN AFRICA TAXI RANK, LEFT INT 3RD STREET TURN RIGHT INTO WATT STREET, LEFT INTO PRETORIA MAIN ROAD, PROCEED TO LOUIS BOTHA AVENUE, TURN RIGHT INTO CORLETT DRIVE, TURN LEFT INTO OXFORD, TURN RIGHT INTO JELLICOE, TURN RIGHT INTO JAN SMUTS AVENUE, TURN LEFT INTO CORNRAD DRIVE, TURN LEFT INTO BARKSTON, TURN BACK AT THE PINEGORIE POST OFFICE INTO CORNARD DRIVE, TURN LEFT INTO JAN SMUTS AVENUE, TURN LEFT INTO RANDBURG TAXI MALL.

RETURN JOURNEY: RIGHT INTO JAN SMUTS, LEFT INTO BOMBAS STREET, LEFT INTO OXFORD ROAD, RIGHT INTO CORLETT DRIVE, LEFT INTO LOUIS BOTHA AVENUE, INTO MAIN PRETORIA ROAD, LEFT INTO WATT STREET VIA PAN AFRICA TAXI RANK, LEFT INTO 2ND STREET INTO SELBOURNE, LEFT INTO 12TH AVENUE, RIGHT INTO SELBOURNE NORTH, RIGHT INTO 15TH AVENUE, LEFT INTO SELBOURNE RIGHT INTO 18TH AVENUE, LEFT INTO ROOSEVELDT, VIA EASTBANK, VIA FAR EASTBANK, RIGHT INTO EASTBANK DRIVE, LEFT INTO SOUTH AFRICA, INTO TSUTSUMANI VILLAGE, TRAVEL BACK USING SAME ROUTE TO 15TH AVENUE TAXI RANK

- 7.1.1.3 ALEXANDRA MAIN TAXI RANK @ 15TH AVENUE (Origin), ALEXANDRA LOCAL OPERATIONS (Destination) -GPCOJATA0327(1001KI1001L900051483)FROM ALEXANDRA MAIN TAXI RANK AT 15TH AVENUE ALEXANDRA VIA THE FOLLOWING ROUTES TO PAN AFRICA: SELBOURNE STREET, INTO JOE NHLANHLA STREET, VASCO DA GAM, MALBORO, ROOSEVELT, EASTBANK, TSUTSUMANI VILLAGE AND LONDON ROAD, AND BACK INTO THE RANK AT 15TH AVENUE RANK, IN REVERSE.
- 7.1.1.3 ALEXANDRA MAIN TAXI RANK @ 15TH AVENUE (Origin), JOHANNESBURG TEMPORARY ALLOCATED TAXI RANK @ CNR ALBERT & DELVERS STREET (Destination) - GPCOJATA0324(1001KI1001L600051484)FROM ALEXANDRA MAIN TAXI RANK AT 15TH AVENUE, RIGHT INTO ROOSEVELDT STREET, RIGHT INTO WATT STREET INTO PAN AFRICA TAXI RANK, LEFT INTO 3RD STREET, RIGHT INTO WATT STREET, LEFT INTO MAIN PRETORIA ROAD, PROCEED TO LOUIS BOTHA AVENUE, PROCEED TO CLARENDON PLACE, PROCEED TO KLEIN STREET, PROCEED INTO VON WILLIEGH STREET, LEFT INTO JOHANNESBURG TEMPOARY ALLOCATED TAXI RANK @ CORNER OF ALBERT AND DELVERS STREET).

RETURN JOURNEY, WITH THE SAME ROUTE UP TO PAN AFRICA TAXI RANK, LEFT INTO 2ND STREET, PROCEED TO SELBOURNE STREET, LEFT INTO 12TH AVENUE, RIGHT INTO SELBOURNE NORTH, RIGHT INTO 15TH AVENUE, LEFT INTO SELBOURNE, RIGHT INTO 18TH AVENUE, LEFT INTO ROOSEVELDT VIA EASTBANK, FAR EASTBANK, RIGHT INTO FAR EASTBANK DRIVE, LEFT INTO SOUTH AFRICA CRESCENT IN TSUTSUMANI VILLAGE, BACK USING SAME ROUTE TO 15TH AVENUE TAXI RANK.

- 7.1.1.3 ALEXANDRA MAIN TAXI RANK @ 15TH AVENUE (Origin), RIET-GAT TAXI RANK (MABOPANE) (Destination) -GPCOJATA0301(1001KI1001KJ10051486)FROM ALEXANDRA MAIN TAXI RANK AT 15TH AVENUE, RIGHT INTO ROOSEVELT, INTO WATT STREET, VIA PAN AFRICA TAXI RANK, BACK TO INTO MAIN PRETORIA ROAD VIA HALFWAY HOUSE INTO OLD JOHANNESBURG ROAD VIA VALHALLA AND VOORTREKKER HOOGTE INTO POTGIETER STREET. TURN LEFT INTO BLOED STREET, TURN RIGHT INTO D.F MALAN DRIVE WEST, LEFT INTO R80, LEFT CURVE AND PROCEED STRAIGHT INTO R80, TURN RIGHT INTO MABOPANE STATION INTO RIET-GAT TAXI RANK, RETURN VIA THE SAME ROUTE IN REVERSE.
- 7.1.1.3 ALEXANDRA MAIN TAXI RANK @ 15TH AVENUE (Origin), BELLE OMBRE BUS AND TAXI TERMINUS (Destination) -GPCOJATA0302(1001KI1001KK10051487)FROM ALEXANDRA MAIN TAXI RANK AT 15TH AVENUE, TURN RIGHT INTO ROOSEVELDT STREET, INTO WATT STREET, VIA PAN AFRICA TAXI RANK, BACK INTO WATT STREET, TURN LEFT INTO MAIN PRETORIA ROAD VIA HALFWAY HOUSE, INTO OLD JOHANESSBURG ROAD VIA VALHALLA, VIA VOORTREKKER HOOGTE INTO POTGIETER STREET, TURN RIGHT INTO SCHUBART STREET, INTO BELLE OMBRE BUS AND TAXI TERMINUS, RETURN VIA SCHUBART STREET, TURN RIGHT INTO STRUBEN STREET, TURN RIGHT INTO POTGIETER STREET AND RETURN VIA THE SAME ROUTE IN REVERSE.

7.1.1.3 ALEXANDRA MAIN TAXI RANK @ 15TH AVENUE (Origin), DOORNFONEIN BUS AND TAXI TERMINALS (RANK) (Destination) - GPCOJATA0314(1001KI1001KX00051488)FROM ALEXANDRA MAIN TAXI RANK AT 15TH AVENUE, TURN RIGHT INTO ROOSEVELDT, RIGHT INTO WATT STREET, PROCEED TO PAN AFRICA TAXI RANK TURN LEFT INTO 3RD STREET, TURN RIGHT INTO WATT STREET, TURN LEFT INTO MAIN PRETORIA ROAD PROCEED INTO LOUIS BOTHA AVENUE, TURN LEFT INTO JOE SLOVO DRIVE, LEFT INTO ST ANDREWS STREET, TURN RIGHT INTO BUS AND TAXI TERMINALS IN DOORFONTEIN.

RETURN JOURNEY: TURN RIGHT INTO CHARLES STREET, BACK INTO JOE SLOVO, RETURN JOUNEY AS DESCRIBED ABOVE IN REVERSE.

7.1.1.3 ALEXANDRA MAIN TAXI RANK @ 15TH AVENUE (Origin), SANDRINGHAM MAIN TAXI RANK (Destination) -GPCOJATA0312(1001KI1001KV00051489)FROM ALEXANDRA MAIN TAXI RANK AT 15TH AVENUE, TURN RIGHT INTO ROOSEVELDT, RIGHT INTO WATT STREET, TURN RIGHT INTO PAN AFRICA TAXI RANK, TURN RIGHT INTO 2ND STREET,TURN LEFT INTO JOHANNESBURG ROAD, PROCEED TO PRETORIA ROAD, LEFT INTO MODDERFONTEIN ROAD, PROCEED INTO GEORGE AVENUE, LEFT INTO ANNE STREET, INTO THE SANDRINGHAM MAIN TAXI RANK.

RETURN JOURNEY: SAME AS ROUTE VERIFIED BY KHUTHELE! (* TO BE COPIED AND PASTE)

- 7.1.1.3 ALEXANDRA MAIN TAXI RANK @ 15TH AVENUE (Origin), EDEN MALL MAIN TAXI RANK (EDENVALE) (Destination) - GPCOJATA0308(1001KI1001KQ00051490)FROM ALEXANDRA MAIN TAXI RANK AT 15TH AVENUE, TURN RIGHT INTO ROOSEVELDT, RIGHT INTO WATT STREET, VIA PAN AFRICA TAXI RANK. TURN RIGHT INTO 2NDSTREET, TURN LEFT INTO LONDON ROAD, RIGHT INTO CANNING AVENUE, PROCEED INTO MAIN ROAD, PROCEED INTO WORDSWORTH ROAD, LEFT INTO MODDERFONTEIN ROAD, RIGHT INTO M37 EDENVALE ROAD, LEFT INTO TERRACE ROAD, VIA SHAKA TAXI RANK, BACK INTO TERRACE ROAD, RIGHT INTO COLUMBUS STREET, PROCEED INTO FOUNTAIN ROAD, TURN LEFT INTO EDENVALE ROAD, OFF LOAD AND PICK UP AT EASTELEIGH TAXI RANK. PROCEED INTO EDENVALE ROAD, TURN LEFT INTO VOORTREKKER AVENUE, TURN LEFT INTO EDEN MALL TAXI RANK, TURN LEFT INTO THIRD STREET, RIGHT INTO VAN RIEBEECK AVENUE, IN RETURN USING THE SAME ROUTES INDICATED ABOVE.
- 7.1.1.3 ALEXANDRA MAIN TAXI RANK @ 15TH AVENUE (Origin), KILLARNEY TEMPORARY ALLOCATED TAXI RANK @KILLARNEY AVENUE AND 3RD STREET (Destination) - GPCOJATA0315(1001KI1001KY00051492)FROM ALEXANDRA MAIN TAXI RANK AT 15TH AVENUE, TURN RIGHT INTO ROOSEVELDT, RIGHT INTO WATT STREET, INTO PAN AFRICA TAXI RANK, LEFT INTO 3RD STREET, RIGHT INTO WATT STREET, LEFT INTO MAIN PRETORIA ROAD, PROCEED TO LOUIS BOTHA AVENUE, RIGHT INTO CORLETT DRIVE, LEFT INTO SCOTT STREET, PROCEED TO ATHOL OAKLANDS STREET, RIGHT INTO KRUGER STREEET, RIGHT INTO 17TH STREET, LEFT INTO CENTRE STREET, RIGHT INTO RIVIERA ROAD, LEFT INTO KILLARNEY AVENUE, INTO 3RD STREET AVENUE TAXI RANK.

RETURN JOURNEY: INTO 3TH STREET, INTO KILLARNEY AVENUE INTO 5TH STREET, BECOMES THE SAME AS ABOVE UP TO PAN AFRICA TAXI RANK. OFF-LOAD PASSENGERS THEN TURN LEFT IN 2ND STREET, RIGHT INTO SELBOURNE, LEFT INTO 12TH AVENUE, RIGHT INTO SELBOURNE NORTH, RIGHT INTO 15TH AVENUE, LEFT INTO SELBOURNE, RIGHT INTO 18TH AVENUE, LEFT INTO ROOSEVELDT, RIGHT INTO FAR EASTBANK DRIVE, LEFT INTO SA AVENUE, RIGHT INTO SA CRESCENT INTO TSUTSUNAMI VILLAGE AND RETURN TO 15TH AVENUE TAXI RANK.

7.1.1.3 JOHANNESBURG JACK MINCER TAXI RANK (Origin), QUEENS (Parktown Estate) (Destination) -GPCOJATA0341(1001YI135KIH00058476)FROM JOHANNESBURG PARK CENTRAL / JACK MINCER TAXI RANK, LOAD, TURN RIGHT INTO TWIST STREET, TURN LEFT INTO CLARENDON PLACE, TURN LEFT INTO BOUNDARY ROAD, TURN LEFT INTO RIDGE ROAD, TURN RIGHT INTO YORK STREET, PROCEED INTO JUBILEE STREET, TURN RIGHT INTO QUEENS STREET, PROCEED TO JOHANNESBURG HOSPITAL TAXI RANK, DROP OFF AND LOAD.

RETURN ROUTE

FROM JOHANNEBSURG HOSPITAL TAXI RANK, LOAD, TURN LEFT INTO JUBILEE STREET, PROCEED AND TURN LEFT INTO RIDGE ROAD, TURN RIGHT INTO BOUNDARY ROAD, TURN RIGHT INTO WILLIES ROAD, TURN LEFT INTO CLAIM STREET, TURN RIGHT INTO PLEIN STREET, PROCEED INTO JOHANNESBURG PARK CENTRAL TAXI RANK, DROP OFF AND LOAD.

7.1.1.4 JOHANNESBURG JACK MINCER TAXI RANK (Origin), Cresta Mall (Beyers Naude Street) (Destination) -GPCOJ(ATA)0348(1001YI1000EL00123462)FROM 15TH AVENUE TAXI RANK, LOAD, PROCEED INTO ROOSEVELT STREET, PROCEED INTO WATT STREET, PROCEED INTO PAN AFRICA TAXI RANK, PROCEED INTO OLD MAIN PRETORIA ROAD, PROCEED INTO LOUIS BOTHA AVENUE, TURN RIGHT INTO CORLETT DRIVE, TURN LEFT INTO OXFORD ROAD, TURN RIGHT INTO JILICOE DRIVE, TURN LEFT INTO JAN SMUTS AVENUE, TURN RIGHT

INTO 7TH AVENUE, PROCEED PASS PARKHURST INTO TANA ROAD, TURN RIGHT INTO LINDEN ROAD, PROCEED INTO 3RD AVENUE, PROCEED AND PASS LINDEN, PROCEED INTO REPUBLIC ROAD, TURN LEFT INTO CRESTA SHOPPING CENTER PARKING AND RETURN

1) AOGPGP0110507 6	2) K.E MASHIMBYE 6405285627084	,	TYPE, 46 WINDSOR PLACE, 090 ALEXANDRA TAXI ASSOCIATION
4) not available	New OL	5) 1 x 11 (Seating)	
6)		Gazette Number:	GPGWR273(JHB)NEW APPL (30 Mar
			2017)

- 7.1.) Proposed List of Routes
- 7.1.1.) Minibus taxi-type service
- 7.1.1.1. ALEXANDRA MAIN TAXI RANK @ 15TH AVENUE (Origin), SANDTON MAIN TAXI RANK @ 5TH STREET (Destination) - GPCOJATA0331(1001KI1001KU00051436)FROM ALEXANDRA MAIN TAXI RANK @ 15TH AVENUE, TURN RIGHT INTO ROOSEVELDT, RIGHT INTO WATT STREET, INTO PAN AFRICA TAXI RANK, LEFT INTO 3RD STREET, TURN RIGHT INTO WATT STREET, LEFT INTO MAIN PRETORIA ROAD, TURN RIGHT ARKWRITE ROAD, PROCEED TO GRAYSTON DRIVE, TURN LEFT INTO KATHERINE STREET, TURN RIGHT INTO 5TH STREET TAXI RANK, LEFT INTO RIVONIA ROAD, TURN LEFT INTO WEST STREET, LEFT INTO GRAYSTON DRIVE, TURN RIGHT INTO 11TH AVENUE IN BENMORE, PROCEED INTO PARKMORE BUS TAXI TERMINALS, PROCEED TO PARKMORE GARDEN, TURN RIGHT INTO OLYMPIA AVENUE, PROCEED INTO CALORAIN DRIVE, TURN LEFT INTO BALLYCLARE DRIVE, RIGHT INTO RIVER CLUB SHOPPING CEBTRE, BACK INTO COLORANE DRIVE, LEFT INTO SUMMIT DRIVE, INTO BRYANSTON, TURN RIGHT INTO RIVERSIDE SHOPPING CENTRE, BACK INTO BRYNSTON DRIVE, INTO BRYNSTON SHOPPING CENTRE, BACK INTO BRYSTON DRIVE, INTO SUMMIT DIVE INTO MORNING SIDE SHOPPING CENTRE, LEFT INTO RIVONIA ROAD VI AMORNING SIDE MANOR, INO RIVONIA BOULEVARD, BACK TO RIVONIA ROAD, LEFT INTO 12TH AVENUE, INTO PETERVALE SHOPPING CETRE, BACK INTO RIVONIA ROAD, LEFT INTO WITKOPEN ROAD, TURN RIGHT INTO PAULSHOF, BACK INTO WITKOPEN ROAD, TURN LEFT IN WILLIAM NICOL INOT MONTECASINO BOULEVARD, BACK IN WILLIAM NICOL DRIVE, VIA SLOWNS SHOPPING CENTER, BACK INTO WILLIAM NICOL, LEFT INTO KING FISHER STREET, PROCEED INTO DOUGLAS SHOPPING CENTRE, BACK INTO WILLIAM NICOL, LEFT INTO FOURWAY SHOPPING CENTRE, BACK INTO WILLIAM NICOL VIA FOURWAYS GARDEN VIA LONEHILL SHOPPING CENTRE, BACK INTO MAIN ROAD, LEFT INTO WITKOPEN, LEFT INTO SUNNINGHILL BUSINESS PARK, TURN BACK WITH NANYUKA STREET INTO BOWLING STREET INTO GALOR MANOR, INTO GALOR MANOR SHOPPING CENTRE, LEFT INTO KELVIN DRIVE, INTO WOODMEAD SHOPPING CENTRE, LEFT INTO MAIN PRETORIA ROAD, INTO GIBSON DRIVE, INTO BARKLEY SHOPPING CENTRE, INTO KELVIN SHOPPING CENTRE, BACK INTO MAIN PRETORIA, INTO WOODLANDS DRIVE, LEFT INTO BOWLING STREET, INTO KRAMERVILLE CBD AREA, INTO CATHRINE STREET, **RIGHT INTO 5TH STREET TAXI RANK**

RETURN WITH THE SAME ROUTE AS ABOVE IN REVERSE

- 7.1.1.2. ALEXANDRA MAIN TAXI RANK @ 15TH AVENUE (Origin), REEDS SHOPPING CENTRE IN ROOIHUISKRAAL (Destination) - GPCOJATA0303(1001KI1001KL10051454)FROM ALEXANDRA MAIN TAXI RANK AT 15TH AVENUE, TURN RIGHT INTO ROOSEVELT, TURN LEFT INTO WATT STREET VIA PAN AFRICA TAXI RANK, BACK INTO WATT STREET, TURN RIGHT INTO MAIN PRETORIA ROAD, TURN LEFT INTO MALBORO AVENUE, TURN RIGHT INTO N1 NORTH, TURN LEFT INTO ROOI HUISKRAAL OFF RAMP (121) OLD JOHANNESBURG ROAD (R101), TURN LEFT INTO UITSIG AVENUE, TURN LEFT INTO ROOI HUISKRAAL AVENUE, THE REEDS MALL TAXI RANK AND RETURN VIA THE SAME ROUTE IN REVERSE.
- 7.1.1.3. MIDRAND MAIN TAXI RANK @ HALFWAY HOUSE (Origin), CENTURION TAXI RANK (Destination) -GPCOJATA0305(1001KN1001KT10051455)FROM HALFWAY TAXI RANK, RIGHT INTO OLD PRETORIA MAIN ROAD , RIGHT INTO BRAKFONTEIN ROAD, BACK INTO OLD JOHANNESBURG ROAD (R101), RIGHT INTO ROOIHUISKRAAL AVENUE INTO SHOPPING CENTRE , BACK INTO OLD JOHANNESBURG ROAD, RIGHT INTO SAREL BAARD STREET (M25), DROP OFF AND PICK UP AT VICKI DRIVE (CICULAR), BACK INTO SAREL STREET (M25), RIGHT INTO OLD JOHANNESBURG ROAD (R101), RIGHT INTO LENCHEN-AVENUE, PROCCED INTO LENCHEN-AVENUE NORTH, PROCEED INTO SUID STREET, LEFT INTO THE BUS AND TAXI TERMINAL IN CENTURION AND RETURN VIA THE SAME ROUTE IN REVERSE.
- 7.1.1.4. JOHANNESBURG PARK CENTRAL TAXI RANK/JACK MINCER (Origin), LIMBRO PARK BUSINESS CENTRE TEMPORARY ALLOCATED TAXI RANK (Destination) - GPCOJATA0332(1001KS1001KW00051456)FROM JCK

MINCER PARK CENTRAL TAXI RANK, TURN LEFT INTO TWIST, TURN RIGHT INTO CLARANDON PLACE, PROCEED INTO LOUI BOTHA AVE, TURN RIGHT INTO HATHON STREET, TURNLEFT INTO JOSEPH STREET, TURN RIGHT INTO ATHOL, TURN LEFT INTO JHB ROAD, TURN LEFT MODDERFONTEIN ROAD, TURN LEFT WORDSWORTH STREET, TURN RIGHT INTO SHAKESPEAR STREET,

- 7.1.1.5. JOHANNESBURG PARK CENTRAL TAXI RANK/JACK MINCER (Origin), RANDBURG MAIN TAXI RANK @ HOMESTEAD ROAD (Destination) - GPCOJATA0325(1001KS1001L700051457)FROM JOHANNESBURG PARK CENTRAL TAXI RANK, LEFT INTO TWIST STREET PROCEED INTO EMPIRE ROAD, RIGHT INTO JAN SMUTS AVENUE, LEFT INTO RANDBURG TAXI RANK (OFF-LOAD), BACK INTO JAN SMUTS, RIGHT INTO HENDRICK VERWOERD DRIVE, LEFT INTO HOMESTEAD TAXI RANK (OFF-LOAD), BACK INTO HENDRICK VERWOERD INTO MAIN ROAD, TURN LEFT INTO WILLIAM NICOL, INTO SLOWNS SHOPPING CENTRE, BACK INTO WILLIAM NICOL, RIGHT INTO PETER PLACE, INTO HOMESTEAD TAXI RANK. RETURN WITH THE SAME ROUTE AS ABOVE
- 7.1.1.6. JOHANNESBURG PARK CENTRAL TAXI RANK/JACK MINCER (Origin), SANDTON MAIN TAXI RANK @ 5TH STREET (Destination) - GPCOJATA0329(1001KS1001KU00051458)FROM JOHANNESBURG PARK CENTRAL TAXI RANK, LEFT INTO TWIST STREET, RIGHT CLARENDON PLACE, PROCEED TO LOUIS BOTHA, LEFT HOUGHTON DRIVE, PROCEED TO JOE SLOVO DRIVE TURN INTO RIGHT 2ND STREET, LEFT INTO WEST STREET, PROCEED INTO CENTRAL STREET, RIGHT INTO KRUGER STREET, LEFT INTO ATHOL OAKLANDS, VIA BERNAM, LEFT INTO CORLETT DRIVE, RIGHT INTO RUDD, VIA ILLOVO, INTO RIVONIA ROAD, LEFT INTO WITKOPPEN, INTO CAMBRIDGE ROAD IN PETERVALE. BACK TO SANDTON MAIN TAXI RANK AT 5TH STREET AND BACK IN THE SAME ROUTE IN REVERSE.
- 7.1.1.7. JOHANNESBURG PARK CENTRAL TAXI RANK/JACK MINCER (Origin), CENTURION TAXI RANK (Destination) -GPCOJATA0310(1001KS1001KT10051459)FROM JOHANNESBURG PARK CENTRAL TAXI RANK, LEFT INTO TWIST STREET, TURN RIGHT CLARENDON PLACE, PROCEED INTO LOUIS BOTHA AVENUE, LEFT INTO HOUGHTON DRIVE, PROCEED TO JOE SLOVO DRIVE PROCEED INTO N1 NORTH, RIGHT INTO OLIFANTSFONTEIN OFF RAMP, LEFT INTO OLD PRETORIA ROAD, RIGHT BRAKFONTEIN ROAD, PROCEED INTO HIGHVELD CBD AREA, BACK INTO OLD PRETORIA ROAD, BACK INTO OLD JOHANESSBURG ROAD,RIGHT INTO ROOIHUIS KRAAL AVE INTO THE SHOPPING COMPLEX, BACK INTO OLD JOHANNESBURG ROAD R101, RIGHT INTO SAREL BAAND STREET, M25,PROCEED VICKI DRIVE (CICULAR), SAREL STREET (M25),RIGHT INTO OLD JOHANESSBURG ROAD, (R101), RIGHT INTO LENCHEN AVENUE, NORTH, SUID STREET, TO CENTURION EXISTING TAXI RANK AND RETURN VIA THE SAME ROUTE.
- 7.1.1.8. JOHANNESBURG PARK CENTRAL TAXI RANK/JACK MINCER (Origin), WATERFRONT/AVENTURA GOLF MAIN TAXI RANK (Destination) - GPCOJATA0318(1001KS1001L100051460)FROM JOHANNESBURG PARK CENTRAL TAXI RANK, LEFT INTO TWIST, PROCEED TO CLAREDON PLACE, PROCEED TO EMPIRE ROAD, RIGHT INTO JAN SMUTS, LEFT INTO REPUBLIC ROAD, LEFT INTO WATER FRONT SHOPPING CENTRE (AVENTURA GOLF MAIN TAXI RANK).

RETURN: THE SAME ROUTE IN REVERSE UP TO EMPIRE ROAD, RIGHT INTO CLAREDON PLACE, RIGHT INTO CLAIM STREET, RIGHT INTO PLEIN STREETINTO JACK MINCER TAXI RANK

7.1.1.9. JOHANNESBURG PARK CENTRAL TAXI RANK/JACK MINCER (Origin), BRYANSTON TEMPORARY ALLOCATED TAXI RANK (Destination) - GPCOJATA0317(1001KS1001L000051461)FROM JOHANNESBURG PARK CENTRAL TAXI RANK, TURN LEFT INTO TWIST STREET, INTO EMPIRE ROAD, RIGHT INTO JAN SMUTS AVENUE, RIGHT INTO WILLIAM NICOL HIGHWAY, INTO BRYANSTON SHOPPING CENTRE TEMPORARY ALLOCATED TAXI RANK AT CORNER HOBART ROAD AND WILLIAM NICOL HIGHWAY.

RETURN: INTO WILLIAM NICOL, VIA SILOWNS BACK INT WILLIAM NICOL, INTO JAN SMUTS, LEFT INTO EMPIRE, RIGHT INTO CLAIM STREET, AND RIGHT INTO PLEIN STREET INTO PARK CENTRAL.

7.1.1.1 JOHANNESBURG PARK CENTRAL TAXI RANK/JACK MINCER (Origin), LIMBRO PARK BUSINESS CENTRE TEMPORARY ALLOCATED TAXI RANK (Destination) - GPCOJATA0313(1001KS1001KW00051462)FROM JOHANNESBURG PARK CENTRAL TAXI RANK, TURN RIGHT INTO TWIST, CLAREDON PLACE, LOUIS BOTHA AVENUE, RIGHT INTO DUNNATOR, HATHORN, LEFT VILJOEN, JOSEPH AVENUE, ATHOL, JOHANESSBURG ROAD. LEFT INTO 2ND STREET, CORLET DRIVE, VAN DER LINDE, CANNING ROAD, MAIN ROAD, SHAKESPEARE ROAD, RIGHT VICTORIA ROAD, LEFT INTO SHERDIDAN ROAD, RIGHT INTO LONDON ROAD, LEFT INTO 1ST ROAD, LEFT INTO 2ND AVENUE, RIGHT INTO 3RD ROAD, LEFT INTO MALBORO ROAD, RIGHT INTO LIMBRO PARK BUSINESS CENTRE TEMPORARY ALLOCATED TAXI RANK AND RETURN WITH THE SAME ROUTE IN REVERSE.

- 7.1.1.1 JOHANNESBURG PARK CENTRAL TAXI RANK/JACK MINCER (Origin), MIDRAND MAIN TAXI RANK @ HALFWAY HOUSE (Destination) - GPCOJATA0339(1001KS1001KN00051463)FROM JOHANNESBURG PARK CENTRAL TAXI RANK/ JACK MINCER IN NOORD STREET INTO TWIST STREET, INTO CLARENDON PLACE, INTO LOUIS BOTHA AVENUE, INTO HOUGHTON DRIVE, INTO N1 NORTH. RIGHT MALBORO DRIVE, LEFT INTO MAIN PRETORIA ROAD VIA KELVIN, RIGHT INTO GIBSON DRIVE, INTO BUCCLEUCH SHOPPING CENTRE, BACK INTO MAIN PRETORIA ROAD, RIGHT INTO WOODMEAD DRIVE, RIGHT INTO WOODMEAD SHOPPING CENTRE (OFF-LOAD & PICK-UP PASSENGERS), BACK INTO WOODMEAD DRIVE, TURN RIGHT INTO R564, WOODMEAD NORTH, TURN LEFT INTO MAIN PRETORIA ROAD, TURN LEFT INTO ALLANDALE DRIVE, TURN RIGHT INTO BEKKER STREET, INTO WATERFALL PARK (OFF-LOAD & PICK-UP PASSENGERS), PROCEED INTO VORNA VALLEY SHOPPING CENTRE, BACK INTO LEVER ROAD, PROCEED TO HALFWAY SHOPPING CENTRE, BACK TO LEVER ROAD, INTO MIDWAY SHOPPING CENTRE, PROCEED TO SUPER SPAR SHOPPING CENTRE, PROCEED TO CARLSWALD SURBURB, BACK INTO LEVER ROAD, PROCEED TO MIDWAY SHOPPING CENTRE, PROCEED INTO VODA WORLD, THEN PROCEED TO NOORDWYK SHOPPING CENTRE, BACK INTO LEVER ROAD, INTO LE ROUX AVE. VIA CENETARY CENTRE, INTO GRAND CENTRAL (OFF-LOAD & PICK UP PASSENGERS), BACK INTO RICHARDS AVENUE, VIA GALLAGER ESTATE, TURN INTO MAIN PRETORIA ROAD, INTO HALFWAY HOUSE TAXI RANK, TURN RIGHT INTO MAIN PRETORIA ROAD VIA CROWTHRONE, BACK INTO MAIN PRETORIA ROAD, INTO COOPERATE PARK INDUSTRY, BACK TO PRETORIA ROAD INTO COOPERATES PARK NORTH, TURN RIGHT INTO SAMRAND PARK, TURN LEFT INTO OLIEVENHOUTBOSCH VIA KOSMOSDAL INDUSTRY (PICK UP & OFF-LOAD), INTO SAMRAND INDUSTRIAL AREA, BACK WITH THE SAME ROUTE TO JOHANNESBURG IN REVERSE.
- 7.1.1.1 JOHANNESBURG PARK CENTRAL TAXI RANK/JACK MINCER (Origin), NORWOOD BUS AND TAXI TERMINAL AT ATHOL AND HAMLIN STREET (Destination) - GPCOJATA0321(1001KS1001L300051464)FROM JOHANNESBURG PARK CENTRAL TAXI RANK/ JACK MINCER TAXI RANK, LEFT INTO TWIST STREET, INTO CLAREDON PLACE, LOUIS BOTHA, TURN LEFT INTO OSBORN DRIVE, TURN RIGHT INTO GRANT AVENUE, PROCEED INTO 6TH AVENUE, TURN RIGHT INTO NORWOOD SHOPPING CENTRE, BACK INTO 6TH AVENUE, TURN RIGHT INTO HAMLIN EXTENSION, TURN INTO BUS AND TAXI TERMINAL AT ATHOL ROAD, BACK INTO HAMLIN STREET, TURN RIGHT INTO SCOTTS STREET (OFF-LOAD & PICK UP PASSENGERS), BACK INTO HAMLIN STREET, INTO BUS & TAXI TERMINAL AND RETURN VIA THE SAME ROUTE IN REVERSE.
- 7.1.1.1 JOHANNESBURG PARK CENTRAL TAXI RANK/JACK MINCER (Origin), MODDERFONTEIN BUS AND TAXI TERMINUS (Destination) - GPCOJATA0322(1001KS1001L400051465)FROM JOHANNESBURG PARK CENTRAL TAXI RANK/ JACK MINCER, TURN LEFT INTO TWIST STREET AND TURN RIGHT INTO CLARENDON PLACE JOINING LOUIS BOTHA AVENUE. PROCEEDING TO ORANGE GROVE AND RIGHT INTO DUNNATOR STREET, LEFT INTO HATHORN STREET STRAIGHT INTO GEORGE AVENUE AND RIGHT INTO CLUB STREET, RIGHT INTO 8TH AVENUE, RIGHT INTO 4TH STREET, TURN LEFT INTO VAN RIEBEECK IN EDENVALE AND PROCEED WITH VAN RIEBEECK STREET, TURN RIGHT INTO GREENSTONE SHOPPING CENTRE, BACK INTO EDENVALE ROAD THEN PROCEED LONGMEADOW BUSSINESS PARK (OFF-LOAD AND LOAD PASSENGERS AT EAST CIRCLE), TURN LEFT INTO MODDERFONTEIN ROAD, (R25), CURVE LEFT INTO JOHANNESBURG ROAD, PROCEEDING INTO CANRENARY STREET, LEFT HIGH STREET, LEFT AGAIN INTO BLOEMFONTEIN AVENUE, UP TO MODDERFONTEIN BUS AND TAXI TERMINUS.

RETURN JOURNEY: BACK INTO BLOEFONTEIN AVENUE, INTO GEORGE STREET, RIGHT INTO MODDERFONTEIN ROAD (R25) CIRCLE, INTO FOUNDERS VIEW BUSINESS INDUSTRY, BACK INTO MODDERFONTEIN ROAD (R25) INTO THE SAME ROUTE DESCRIBED ABOVE TO JOHANNESBURG.

7.1.1.1 JOHANNESBURG PARK CENTRAL TAXI RANK/JACK MINCER (Origin), FOURWAYS SHOPPING CENTRE MAIN TAXI RANK (Destination) - GPCOJATA0338(1001KS1001LE00051466)FROM JOHANNESBURG PARK CENTRAL TAXI RANK/ JACK MINCER, TURN LEFT INTO TWIST STREET, TURN RIGHT INTO CLAREDON PLACE, PROCEED TO LOUIS BOTHA AVENUE, TURN LEFT INTO HOUGHTON DRIVE, PROCEED TO JOE SLOVO DRIVE, INTO N1 NORTH, PROCEED TO BEN SCHOEMAN INTO ROODEPOORT HIGHWAY, TURN LEFT R511 WILLIAM NICOL DRIVE, TURN SLOWNS SHOPPING CENTER, BACK INTO WILLIAM NICOL, LEFT INTO KING FISCHER STREET, INTO DOUGLASDALE SHOPPING CENTRE, BACK INTO WILLIAM NICOL, TURN RIGHT INTO MONTE CASINO BULARVARD, INTO TAXI RANK AT MONTE CASINO (OFF-LOADING & PICK UP PASSENGERS), TURN LEFT INTO WITTENKOPEN ROAD, RIGHT INTO PINELOPE STREET, INTO FOURWAYS CROSSING SHOPPING CENTRE, LEFT INTO WILLIAM NICOL, INTO GRAIGAVON STREET, INTO FOURWAY SHOPPING CENTRE, DASSENGERS), PROCEED TO ROOS STREET, TURN RIGHT INTO URANIUM STREET, RIGHT INTO LONEHILL BULAVARD INTO LONHILLE SHOPPING CENTRE, INTO TAXI LOADING BAY,

RETURN JOURNEY:

TURN RIGHT INTO LONEHILLE BOULEVARD, TURN LEFT INTO MAIN ROAD LEFT INTO ZINNIA ROAD INTO CASTLE KAYALAMI. BACK INTO MAIN ROAD. TURN RIGHT INTO WITKOPPEN ROAD, RIGHT INTO WILLIAM NICOL, AND LEFT INTO GRAIGAVON INTO FOURWAYS TAXI RANK. BACK TO JOHANNESBURG USING THE SAME ROUTE.

- 7.1.1.1 JOHANNESBURG PARK CENTRAL TAXI RANK/JACK MINCER (Origin), SANDTON MAIN TAXI RANK @ 5TH STREET (Destination) - GPCOJATA0328(1001KS1001KU00051467)FROM JOHANNESBURG PARK CENTRAL TAXI RANK/ JACK MINCER, TURN LEFT INTO TWIST, TURN RIGHT INTO CLARENDEN PLACE, PROCEED TO LOUIS BOTHA AVENUE, LEFT INTO HOUGHTON DRIVE INTO JOE SLOVO DRIVE, TURN RIGHT INTO NEWTON ROAD, TURN LEFT WEST STREET, PROCEED STRAIGHT INTO CENTRAL STREET. TURN RIGHT INTO PRETORIA STREET VIA OAKLANDS, LEFT INTO KRUGER STREET, TURN LEFT INTO ATHOL OAKLANDS ROADS VIA BERNAM, TURN LEFT INTO CENTRAL AVENUE, TURN RIGHT INTO RIVONIA ROAD. LEFT INTO SANDTON TAXI RANK, BACK INTO RIVONIA ROAD, TURN LEFT INTO GRAYSTON DRIVE, TURN RIGHT INTO 11TH STREET IN BENMORE. VIA PARKMORE BUS AND TAXI TERMINAL, PROCEED TO PARKMORE GARDERNS, TURN RIGHT INTO OLYMPIA AVENUE, PROCEED INTO COLERAINE DRIVE TURN LEFT INTO BALLYCLARE DRIVE, RIGHT INTO RIVER CLUB SHOPPING CETRE, LFET INTO COLERAINE DRIVE, TURN LEFT INTO SUMMIT DRIVE INTO RIVERSIDE SHOPING CENTRE, BACK INTO BRYNSTON DRIVE, BACK INTO SUMMIT DRIVE VIA MORNING SHOPPING CENTRE, PROCEED TO MORNING SIDE MANOR, BACK INTO RIVONIA ROAD, RIGHT INTO RIVONIA BOULERVARD, LEFT INTO 12TH STREET, PETER VALE BACK INTO RIVONIA ROAD, LEFT INTO WITKOPEN, R564, LEFT INTO CAMBRIDGE BUSINESS PARK, INTO CAMBRIDGE ROAD INTO PETER VALE, TURN RIGHT INTO PAULSHOF PROCEED TO UMHLANGA AVENUE, LEFT INTO WITKOPEN ROAD(R564), LEFT INTO RIVONIA ROAD, PROCEED TO LEEUKOP GOLF COURSE.RETURN TO LEEUKOP ROAD INTO THE SHOPPING CENTER, INTO RIVONIA ROAD, LEFT INTO WITKOPEN, LEFT INTO NANYUKI ROAD INT SUNNINGHILL BUSINNES PARK, BACK INTO NANYUKI ROAD INTO BOLLING AVENUE, INTO GALOR MANOR, RIGHT INTO GALOR MANOR SHOPPING CENTER, BACK INTO BOLLING ROAD, STRAIGHT INTO KRAMER VILLE CBD AREA, PROCEED TO CATHRINE STREET, INTO 5TH STREET TAXI RANK IN SANDTON.
- 7.1.1.1 JOHANNESBURG PARK CENTRAL TAXI RANK/JACK MINCER (Origin), JABULA MAIN TAXI RANK IN EDENVALE (Destination) - GPCOJATA0334(1001KS1001LB10051468)FROM JOHNNESBURG PARK CENTRAL TAXI RANK, TURN LEFT INTO TWIST STREET, TURN RIGHT INTO CLARENDON PLACE, PROCEED TO LOUIS BOTHA, TURN RIGHT INTO 7TH STR, LEFT INTO 9TH, RIGHT INTO 8TH AVENUE, PROCEED TO CLUB STR PROCEED INTO LINKSFIELD ROAD VIA GLENDOWER, INTO 8TH AVENUE, RIGHT INTO 4TH STREET, RIGHT INTO VAN RIEBECK AVENUE (OFF-LOAD AT EDENMALL RANK) BACK INTO VAN RIEBECK STREET (OFF-LOADING AT EASTLEIGH), BACK INTO EDENVALE ROAD, RIGHT INTO GREENSTONE SHOPPING CENTRE, BACK INTO EDENVALE ROAD INTO LONG MEADOW CIRCLE, BACK INTO EDENVALE ROAD, INTO VAN RIEBECK STREET, RIGHT INTO 7TH STREET, PROCEED INTO JABULA TAXI RANK IN EDENVALE.

RETURN: FROM 7TH STREET, TURN RIGHT INTO POTGIETER STREET, USING THE SAME ROUTE AS ABOVE IN REVERSE.

- 7.1.1.1 MIDRAND MAIN TAXI RANK @ HALFWAY HOUSE (Origin), BELLE OMBRE BUS AND TAXI TERMINUS (Destination) -GPCOJATA0307(1001KN1001KK10051469)FROM MIDRAND MAIN TAXI RANK, TURN RIGHT INTO MAIN STREET, TURN RIGHT INTO PRETORIA MAIN ROAD, TURN RIGHT INTO BRAKFONTEIN ROAD, PROCEED TO HIGHVELD CBD AREA, BACK INTO OLD JOHANNESBURG ROAD, TURN RIGHT INTO ROOIHUISKRAAL INTO THE SHOPPING COMPLEX, BACK INTO OLD JOHANNESBURG ROAD, VIA VALHALLA, PROCEED TO VOORTREKKER HOOGTE, INTO POTGIETER STREET, INTO BELLE OMBRE TAXI AND BUS TERMINALS. RETURN JOURNEY INTO SCHUBART STREET INTO THE SAME ROUTE DESCRIBED ABOVE.
- 7.1.1.1 MIDRAND MAIN TAXI RANK @ HALFWAY HOUSE (Origin), RIET-GAT TAXI RANK (MABOPANE) (Destination) -GPCOJATA0333(1001KN1001KJ10051470)FROM MIDRAND TAXI RANK, LOAD, TURN RIGHT INTO SOUTH STREET, tURN RIGHT INTO OLD PRETORIA MAIN ROAD, PROCEED STRAIGHT INTO VALLALA VOORTREKKER HOOGTER, PROCEED STRAIGHT INTO POTGIETER STREET, TURN LEFT BLOED STREET, TURN RIGHT INTO DF MALAN DRIVE WEST, TURN LEFT INTO R80 (MABOPANE HIGHWAY), PROCEED AND TURN LEFT INTO MABOPANE STATION REITGAT TAXI RANK, DROP OFF AND LOAD
- 7.1.1.1 RANDBURG MALL TAXI RANK @ JAN SMUTS & HENDRICK VERWOERD DRIVE (Origin), JOHANNESBURG PARK CENTRAL TAXI RANK/JACK MINCER (Destination) - GPCOJATA0340(1001L81001KS00051471)FROM RANDBURG MALL TAXI RANK AT JAN SMUTS AND HENDRICK VERWOERD AVENUES, TURN RIGHT INTO JAN SMUTS AVENUE, LEFT INTO WELLS AVENUE, PROCEED INTO MAIN AVENUE, RIGHT INTO 4TH AVENUE, PROCEED INTO 7TH AVENUE, LEFT INTO NEW TOWN AVENUE, VIA KILLARNEY, RIGHT INTO JOE SLOVO DRIVE, PROCEED INTO HOUGHTON DRIVE, RIGHT INTO LOUIS BOTHA AVENUE, TURN LEFT INTO CLAIM STREET, TURN RIGHT INTO PLEIN STREET INTO JACK MINCER/PARK CENTRAL TAXI RANK.

RETURN JOURNEY: LEFT INTO TWIST STREET, RIGHT INTO CLAREDON PLACE, THEN FOLLOW THE ROUTE AS ABOVE.

7.1.1.2 SANDTON MAIN TAXI RANK @ 5TH STREET (Origin), BELLE OMBRE BUS AND TAXI TERMINUS (Destination) -GPCOJATA0311(1001KU1001KK10051472)FROM SANDTON MAIN TAXI RANK AT 5TH STREET, INTO KATHRINE STREET TURN RIGHT INTO MARLBORO DRIVE, TURN LEFT INTO N1 NORTH PROCEED INTO POTGIETER STREET, INTO BELLE OMBRE TAXI AND BUS AND TERMINALS.

RETURN JOURNEY : INTO SCHUBART AND INTO N1 NO SOUTH, TURN LEFT INTO ROODEPOORT HIGHWAY, TURN LEFT INTO RIVONIA OFF-RAMP INTO RIVONIA ROAD VIA RIVONIA MORNING SIDE , TURN RIGHT INTO SANDTON TAXI RANK.

7.1.1.2 ALEXANDRA MAIN TAXI RANK @ 15TH AVENUE (Origin), EASTGATE MAIN TAXI RANK @ THE SHOPPING CENTRE (Destination) - GPCOJATA0336(1001KI1001LD10051473)STARTING FROM ALEXANDRA MAIN TAXI RANK AT 15TH AVENUE TAXI RANK, TURN RIGHT INTO ROOSEVELDT, RIGHT INTO WATT STREET, INTO PAN AFRICA TAXI RANK, LEFT INTO 3RD STREET, RIGHT INTO WATT STREET, LEFT INTO MAIN PRETORIA ROAD, PROCEED TO LOUIS BOTHA AVENUE, LEFT INTO ATHOL AVENUE, PROCEED LEFT INTO FREDERICK STREET. PROCEED INTO FRIEDLAND AVENUE, INTO QUEENS STREET, LEFT INTO CUMBERLAND ROAD, PROCEED INTO BRADFORD ROAD, LEFT INTO EASTGATE TAXI RANK. (OFFLOAD AND PICK-UP PASSENGERS). RETURN INTO CUMBERLAND ROAD, LEFT INTO BEDFORDVIEW SHOPPING COMPLEX, BACK INTO CUMBERLAND ROAD, LEFT INTO KITCHENER AVENUE THROUGH TO MARATHON STREET, RIGHT INTO JULES STREET, TURN LEFT INTO 1ST STREET JOIN MAIN REEF ROAD, LEFT INTO LOWER GERMISTON ROAD, BACK TO MAIN REEF ROAD, USING THE SAME ROUTES UP TO EASTGATE TAXI RANK.

RETURN JOURNEY: USING THE SAME ROUTE TO PAN AFRICA TAXI RANK, LEFT INTO 2ND STREET, PROCEED TO SELBOURNE, LEFT INTO 12TH AVENUE, RIGHT INTO SELBOURNE NORTH, RIGHT INTO 15TH AVENUE, LEFT INTO SELBOURNE, RIGHT INTO 18TH AVENUE VIA EASTBANK, VIA FAR EASTBANK, RIGHT INTO FAR EASTBANK DRIVE, LEFT INTO SA AVENUE, PROCEED TO SA CRESCENT INTO TSUTSUMANI VILLAGE, BACK INTO TAXI RANK @ 15TH AVENUE

7.1.1.2 ALEXANDRA MAIN TAXI RANK @ 15TH AVENUE (Origin), RANDBURG MAIN TAXI RANK @ HOMESTEAD AND HENDRICK VERWOERD DRIVE (Destination) - GPCOJATA0330(1001KI1001LA00051474)FROM 15TH AVENUE TAXI RANK, TURN RIGHT INTO ROOSEVELT, TURN RIGHT WATT STREET, INTO PAN AFRICA TAXI RANK, LEFT INTO 3RD STREET, RIGHT INTO WATT, LEFT INTO MAIN PRETORIA ROAD, TURN RIGHT ARKWRIGHT ROAD, PROCEED INTO KATHRINE STREET, PROCEED TO GRAYSTON DRIVE, TURN RIGHT INTO SANDTON DRIVE, TURN RIGHT INTO WILLIAM NICO, TURN LEFT REPUBLIC ROAD, TURN RIGHT JAN SMUTS AVENUE, LEFT INTO RANDBURG MALL TAXI RANK(OFF-LOAD & PICK- UP), LEFT INTO JAN SMUTS AVENUE, RIGHT INTO HENDRICK VERWOERD DRIVE, LEFT INTO HOMESTEAD TAXI RANK

RETURN: TURN LEFT INTO HENDRIK VERWORED DRIVE, RIGHT INTO PETER PLACE, LEFT INTO THE SHOPPING CENTER, RETURN TO HENDRIK VERWOERD DRIVE, LEFT INTO JAN SMUTS, RIGHT INTO RANBURG MALL TAXI RANK, PICK-UP, TRAVEL BACK WITH THE SAME ROUTE AS ABOVE.

7.1.1.2 ALEXANDRA MAIN TAXI RANK @ 15TH AVENUE (Origin), MIDRAND MAIN TAXI RANK @ HALFWAY HOUSE (Destination) - GPCOJATA0337(1001KI1001KN00051475)FROM ALEXANDRA MAIN TAXI RANK @ 15TH AVENUE, RIGHT INTO ROOSEVELDT STREET, RIGHT INTO WATT STREET, INTO PAN AFRICA TAXI RANK, LEFT INTO 3RD STREET, RIGHT INTO WATT STREET, RIGHT INTO PRETORIA MAIN ROAD, VIA KELVIN, LEFT INTO ALLANDALE ROAD, RIGHT INTO PRETORIA MAIN ROAD, RIGHT INTO PRETORIA MAIN STREET AT MIDRAND MAIN TAXI RANK (OFF-LOAD), BACK TO MAIN STREET, RIGHT INTO OLD PRETORIA ROAD, RIGHT INTO GRAND CENTRAL (OFF-LOAD), BACK TO MAIN STREET, RIGHT INTO OLD PRETORIA ROAD, RIGHT INTO GRAND CENTRAL (OFF-LOAD PASSENGERS), BACK TO PRETORIA MAIN ROAD, LEFT INTO COOPERATE PARK, BACK TO MAIN PRETORIA ROAD, INTO COOPERATE PARK NORTH, RETURN TO MAIN PRETORIA ROAD, RIGHT INTO OLIFANTS ROAD, LEFT INTO LEVER ROAD IN NOORDWYK, LEFT INTO VODA WORLD, LEFT INTO LE ROUX AVENUE, PROCEED TO CRESWALD STREET, PROCEED TO MIDWAY SHOPPING CENTRE, PROCEED VORNA VALLEY, BACK TO LEVER ROAD, INTO LE ROUX TO HALFWAY HOUSE MAIN TAXI RANK IN MIDRAND.

RETURN JOURNEY: AS DESCRIBED ABOVE IN REVERSE.

7.1.1.2 ALEXANDRA MAIN TAXI RANK @ 15TH AVENUE (Origin), JOHANNESBURG PARK CENTRAL TAXI RANK/JACK MINCER (Destination) - GPCOJATA0326(1001KI1001KS00051476)FROM ALEXANDRA MAIN TAXI RANK @ 15TH AVENUE, RIGHT INTO ROOSEVELDT, RIGHT INTO WATT STREET INTO PAN AFRICA TAXI RANK, LEFT INTO 3RD STREET, RIGHT INTO WATT STREET, LEFT INTO MAIN PRETORIA ROAD PROCEED INTO LOUIS BOTHA AVENUE VIA BALFOUR SHOPPING CENTRE VIA ORANGE GROVE VIA YEOVILLE PROCEED TO CLAREDON PLACE PROCEED TO KLEIN STREET, LEFT INTO BREE STREET, LEFT INTO TWIST STREET INTO JACK MINCER/PARK CENTRAL TAXI RANK.

RETURN JOURNEY: TURN LEFT INTO TWIST INTO CLAREDON PLACE THEN USE THE SAME ROUTE AS ABOVE.

ALTERNATIVE RETURN JOURNEY:

FROM JACK MINCER, LEFT INTO TWIST, TURN RIGHT INTO CLAREDON PLACE, PROCEED TO LOUIS BOTHA, TURN LEFT INTO HOUGHTON DRIVE, PROCEED TO JOE SLOVO DRIVE, RIGHT INTO N1 SOUTH INTO N1 NORTH, OFF-RAMP INTO GREYSTON DRIVE, TURN RIGHT INTO GREYSTON DRIVE, PROCEED TO RAUTENBACH STREET, LEFT INTO FOX STREET, RIGHT INTO THORA CRESENT, LEFT MAIN PRETORIA ROAD, RIGHT INTO 4TH STREET IN MALBORO, RIGHT INTO 1ST AVENUE, LEFT INTO VASCO DA GAMA, RIGHT INTO 16TH AVENUE, RIGHT INTO SELBOURNE STREET INTO 15 TH AVENUE MAIN TAXI RANK.

7.1.1.2 ALEXANDRA MAIN TAXI RANK @ 15TH AVENUE (Origin), DENVER BUS AND TAXI TERMINUS @ MAIN REEF ROAD (Destination) - GPCOJATA0335(1001KI1001LC10051477)FROM ALEXANDRA MAIN TAXI RANK @ 15TH AVENUE, TURN RIGHT INTO ROOSEVELDT STREET, RIGHT INTO WATT STREET, INTO PAN AFRICA TAXI RANK, LEFT INTO 3RD STREET, RIGHT INTO WATT STREET, INTO MAIN PRETORIA ROAD, PROCEED TO LOUIS BOTHA, TURN , LEFT INTO ACORN AVENUE, LEFT INTO ST PETER ROAD, PROCEED TO BEZUIDENHOUT STREET, PROCEED ECKSTEIN STREET, PROCEED INNES STREET, PROCEED INTO OBSERVATORY AVENUE, JOINING THE CURVE, 5TH STREET, INTO KITCHENER AVENUE, PROCEED TO MARATHON STREET, RIGHT INTO JULES STREET, THEN LEFT INTO 1ST STREET, PROCEED INTO MAIN REEF IN DENVER PROCEED THROUGH TO LOWER GERMISTON(OFF-LOAD AND PICK-UP)

RETURN: USE SAME ROAD UNTIL PAN AFRICA TAXI RANK, LEFT INTO 2ND STREET, PROCEED INTO SELBOURNE, LEFT TO 12TH AVENUE, RIGHT INTO SELBOURNE NORTH, RIGHT INTO 15TH AVENUE, LEFT INTO SELBOURNE, RIGHT TO 18TH AVENUE, LEFT TO ROOSEVELDT VIA EASTBANK, VIA FAR EASTBANK, RIGHT INOT FAR EASTBANK DRIVE,LEFT INTO SOUTH AFRICA CRESCENT IN TSUTSUMANI VILLAGE. BACK TO TAXI RANK IN 15TH AVENUE.

7.1.1.2 ALEXANDRA MAIN TAXI RANK @ 15TH AVENUE (Origin), NATALSPRUIT HOSPITAL TAXI RANK IN KATLEHONG (Destination) - GPCOJATA0323(1001KI1001L510051478)FROM ALEXANDRA MAIN TAXI RANK @ 15TH AVENUE, TURN RIGHT INTO ROOSEVELT, TURN RIGHT INTO WATT STREET, TURN LEFT INTO 2ND STREET, TURN INTO PAN AFRICA TAXI RANK, TURN LEFT INTO LONDON ROAD, TURN RIGHT INTO CANNING ROAD, INTO MAIN ROAD THEN PROCEED TO WORDSWORTH ROAD, TURN LEFT INTO MODDERFONTEIN ROAD, LEFT INTO N3, LEFT INTO R103, INTO REEF ROAD, INTO MASAKHANE STREET, INTO KGOTSO STREET, RIGHT INTO NATALSPRUIT TAXI RANK IN KATLEHONG.

RETURN JOURNEY: FROM KATLEHONG WITH THE SAME ROUTE UP TO PAN AFRICA TAXI RANK, LEFT INTO SECOND STREET, RIGHT INTO SELBOURNE STREET, LEFT INTO 12TH AVENUE, RIGHT INTO SELBOURNE NORTH, RIGHT INTO 15TH AVENUE, LEFT INTO SELBOURNE, RIGHT INTO 18TH AVENUE, LEFT INTO ROOSEVELDT VIA FAR EASTBANK, RIGHT INTO FAR EASTBANK DRIVE, LEFT INTO AFRICA STREET, INTO SOUTH AFIRICA CRESCENT INTO TSUTSUMANI VILLAGE AND RETURN TO 15TH AVENUE TAXI RANK.

- 7.1.1.2 ALEXANDRA MAIN TAXI RANK @ 15TH AVENUE (Origin), KEMPTON PARK STATION TAXI RANK (Destination) -GPCOJATA0309(1001KI1001K610051479)FROM ALEXANDRA MAIN TAXI RANK AT 15TH AVENUE, TURN RIGHT INTO ROOSEVELT ROAD, RIGHT INTO WATT STREET, INTO PAN AFRICA TAXI RANK, RIGHT INTO 2ND STREET, TURN LEFT INTO LONDON ROAD, RIGHT INTO CANNING ROAD, PROCEED INTO MAIN ROAD, PROCEED INTO WORDSWORTH ROAD, TURN LEFT INTO MODDERFONTEIN ROAD, CURVE RIGHT INTO JOHANNESBURG ROAD, PROCEED INTO CENTENARY ROAD, LEFT INTO HIGH STREET, LEFT INTO BLOEMFONTEIN AVENUE, INTO BUS AND TAXI TERMINALS IN MODDERFONTEIN, RETURN BACK INTO BLOEMFONTIEN AVENUE, VIA HIGH STREET, VIA FOUNDERS VIEW (DROP OFF & PICK UP) LEFT INTO (R25) KEMPTON PARK PROCEED TO (M39) KEMPTON PARK, TURN LEFT INTO C.R. SWART STREET, TURN RIGHT INTO PRETORIA ROAD, TURN RIGHT INTO KEMPTON PARK TAXI RANK AND BACK, RETURN THE SAME ROUTE IN REVERSE.
- 7.1.1.2 ALEXANDRA MAIN TAXI RANK @ 15TH AVENUE (Origin), CRADOCK MAIN TAXI RANK IN ROSEBANK (Destination) - GPCOJATA0320(1001KI1001L200051480)FROM ALEXANDRA MAIN TAXI RANK AT 15TH AVENUE, TURN RIGHT INTO ROOSEVELDT, RIGHT INTO WATT STREET, INTO PAN AFRICA TAXI RANK, LEFT INTO 3RD STREET, RIGHT INTO WATT STREET, LEFT INTO MAIN PRETORIA STREET, PROCEED IN LOUIS BOTHA AVENUE, RIGHT INTO CORLETTE DRIVE, LEFT INTO OXFORD ROAD, RIGHT INTO JELLICO STREET, LEFT INTO JAN SMUTS AVENUE, LEFT INTO BOLTON DRIVE, LEFT INTO OXFORD ROAD, TURN LEFT INTO BIERMAN ROAD, RIGHT INTO CRADOCK TAXI RANK IN ROSEBANK AND RETURN SAME ROUTE IN REVERSE.
- 7.1.1.2 ALEXANDRA MAIN TAXI RANK @ 15TH AVENUE (Origin), GATEWAY/CENTURION MAIN TAXI RANK (Destination) -GPCOJATA0304(1001KI1001KM10051481)FROM ALEXANDRA MAIN TAXI RANK AT 15TH AVENUE, TURN RIGHT INTO ROOSEVELDT, TURN LEFT INTO WATT STREET, VIA PAN AFRICA TAXI RANK, TURN RIGHT INTO MAIN PRETORIA ROAD VIA HALFWAY HOUSE TAXI RANK TURN INTO MAIN PRETORIA ROAD, TURN RIGHT INTO 105

BRAKFONTEIN ROAD OFF-LOAD PROCEED INTO HIGHVELD CBD AREA, BACK INTO OLD JOHANESSBURG ROAD, TURN RIGHT INTO ROOIHUISKRAAL AVENUE, TURN INTO SHOPPING COMPLEX IN CENTURION, BACK TO OLD JOHANNESBURG ROAD TURN RIGHT INTO SAREL BAARD STREET (M25), (OFF LOAD AND PICK UP AT VICKI DRIVE CICULAR), BACK TO SAREL BAARD STREET (M25), BACK TO OLD JOHANESSBURG ROAD (101), RIGHT INTO LENCHEN-AVENUE, PROCEED INTO LENCHEN-AVENUE NORTH, INTO SUID STREET, LEFT INTO THE EXISTING TAXI RANK IN CENTURION AND RETURN VIA THE SAME ROUTE IN REVERSE.

7.1.1.3 ALEXANDRA MAIN TAXI RANK @ 15TH AVENUE (Origin), CRAIGHALL PARK TEMPORARY ALLOCATED TAXI RANK (Destination) - GPCOJATA0316(1001KI1001KZ00051482)FROM ALEXANDRA MAIN TAXI RANK AT 15TH AVENUE, TURN RIGHT ROOSEVELT, RIGHT INTO WATT STREET,INTO PAN AFRICA TAXI RANK, LEFT INT 3RD STREET TURN RIGHT INTO WATT STREET, LEFT INTO PRETORIA MAIN ROAD, PROCEED TO LOUIS BOTHA AVENUE, TURN RIGHT INTO CORLETT DRIVE, TURN LEFT INTO OXFORD, TURN RIGHT INTO JELLICOE, TURN RIGHT INTO JAN SMUTS AVENUE, TURN LEFT INTO CORNRAD DRIVE, TURN LEFT INTO BARKSTON, TURN BACK AT THE PINEGORIE POST OFFICE INTO CORNARD DRIVE, TURN LEFT INTO JAN SMUTS AVENUE, TURN LEFT INTO RANDBURG TAXI MALL.

RETURN JOURNEY: RIGHT INTO JAN SMUTS, LEFT INTO BOMBAS STREET, LEFT INTO OXFORD ROAD, RIGHT INTO CORLETT DRIVE, LEFT INTO LOUIS BOTHA AVENUE, INTO MAIN PRETORIA ROAD, LEFT INTO WATT STREET VIA PAN AFRICA TAXI RANK, LEFT INTO 2ND STREET INTO SELBOURNE, LEFT INTO 12TH AVENUE, RIGHT INTO SELBOURNE NORTH, RIGHT INTO 15TH AVENUE, LEFT INTO SELBOURNE RIGHT INTO 18TH AVENUE, LEFT INTO ROOSEVELDT, VIA EASTBANK, VIA FAR EASTBANK, RIGHT INTO EASTBANK DRIVE, LEFT INTO SOUTH AFRICA, INTO TSUTSUMANI VILLAGE, TRAVEL BACK USING SAME ROUTE TO 15TH AVENUE TAXI RANK

- 7.1.1.3 ALEXANDRA MAIN TAXI RANK @ 15TH AVENUE (Origin), ALEXANDRA LOCAL OPERATIONS (Destination) -GPCOJATA0327(1001KI1001L900051483)FROM ALEXANDRA MAIN TAXI RANK AT 15TH AVENUE ALEXANDRA VIA THE FOLLOWING ROUTES TO PAN AFRICA: SELBOURNE STREET, INTO JOE NHLANHLA STREET, VASCO DA GAM, MALBORO, ROOSEVELT, EASTBANK, TSUTSUMANI VILLAGE AND LONDON ROAD, AND BACK INTO THE RANK AT 15TH AVENUE RANK, IN REVERSE.
- 7.1.1.3 ALEXANDRA MAIN TAXI RANK @ 15TH AVENUE (Origin), JOHANNESBURG TEMPORARY ALLOCATED TAXI RANK @ CNR ALBERT & DELVERS STREET (Destination) - GPCOJATA0324(1001KI1001L600051484)FROM ALEXANDRA MAIN TAXI RANK AT 15TH AVENUE, RIGHT INTO ROOSEVELDT STREET, RIGHT INTO WATT STREET INTO PAN AFRICA TAXI RANK, LEFT INTO 3RD STREET, RIGHT INTO WATT STREET, LEFT INTO MAIN PRETORIA ROAD, PROCEED TO LOUIS BOTHA AVENUE, PROCEED TO CLARENDON PLACE, PROCEED TO KLEIN STREET, PROCEED INTO VON WILLIEGH STREET, LEFT INTO JOHANNESBURG TEMPOARY ALLOCATED TAXI RANK @ CORNER OF ALBERT AND DELVERS STREET).

RETURN JOURNEY, WITH THE SAME ROUTE UP TO PAN AFRICA TAXI RANK, LEFT INTO 2ND STREET, PROCEED T0 SELBOURNE STREET, LEFT INTO 12TH AVENUE, RIGHT INTO SELBOURNE NORTH, RIGHT INTO 15TH AVENUE, LEFT INTO SELBOURNE, RIGHT INTO 18TH AVENUE, LEFT INTO ROOSEVELDT VIA EASTBANK, FAR EASTBANK, RIGHT INTO FAR EASTBANK DRIVE, LEFT INTO SOUTH AFRICA CRESCENT IN TSUTSUMANI VILLAGE, BACK USING SAME ROUTE TO 15TH AVENUE TAXI RANK.

- 7.1.1.3 ALEXANDRA MAIN TAXI RANK @ 15TH AVENUE (Origin), RIET-GAT TAXI RANK (MABOPANE) (Destination) -GPCOJATA0301(1001KI1001KJ10051486)FROM ALEXANDRA MAIN TAXI RANK AT 15TH AVENUE, RIGHT INTO ROOSEVELT, INTO WATT STREET, VIA PAN AFRICA TAXI RANK, BACK TO INTO MAIN PRETORIA ROAD VIA HALFWAY HOUSE INTO OLD JOHANNESBURG ROAD VIA VALHALLA AND VOORTREKKER HOOGTE INTO POTGIETER STREET. TURN LEFT INTO BLOED STREET, TURN RIGHT INTO D.F MALAN DRIVE WEST, LEFT INTO R80, LEFT CURVE AND PROCEED STRAIGHT INTO R80, TURN RIGHT INTO MABOPANE STATION INTO RIET-GAT TAXI RANK, RETURN VIA THE SAME ROUTE IN REVERSE.
- 7.1.1.3 ALEXANDRA MAIN TAXI RANK @ 15TH AVENUE (Origin), BELLE OMBRE BUS AND TAXI TERMINUS (Destination) -GPCOJATA0302(1001KI1001KK10051487)FROM ALEXANDRA MAIN TAXI RANK AT 15TH AVENUE, TURN RIGHT INTO ROOSEVELDT STREET, INTO WATT STREET, VIA PAN AFRICA TAXI RANK, BACK INTO WATT STREET, TURN LEFT INTO MAIN PRETORIA ROAD VIA HALFWAY HOUSE, INTO OLD JOHANESSBURG ROAD VIA VALHALLA, VIA VOORTREKKER HOOGTE INTO POTGIETER STREET, TURN RIGHT INTO SCHUBART STREET, INTO BELLE OMBRE BUS AND TAXI TERMINUS, RETURN VIA SCHUBART STREET, TURN RIGHT INTO STRUBEN STREET, TURN RIGHT INTO POTGIETER STREET AND RETURN VIA THE SAME ROUTE IN REVERSE.
- 7.1.1.3 ALEXANDRA MAIN TAXI RANK @ 15TH AVENUE (Origin), DOORNFONEIN BUS AND TAXI TERMINALS (RANK) (Destination) - GPCOJATA0314(1001KI1001KX00051488)FROM ALEXANDRA MAIN TAXI RANK AT 15TH AVENUE, TURN RIGHT INTO ROOSEVELDT, RIGHT INTO WATT STREET, PROCEED TO PAN AFRICA TAXI RANK TURN 106

LEFT INTO 3RD STREET, TURN RIGHT INTO WATT STREET, TURN LEFT INTO MAIN PRETORIA ROAD PROCEED INTO LOUIS BOTHA AVENUE, TURN LEFT INTO JOE SLOVO DRIVE, LEFT INTO ST ANDREWS STREET, TURN RIGHT INTO BUS AND TAXI TERMINALS IN DOORFONTEIN.

RETURN JOURNEY: TURN RIGHT INTO CHARLES STREET, BACK INTO JOE SLOVO, RETURN JOUNEY AS DESCRIBED ABOVE IN REVERSE.

7.1.1.3 ALEXANDRA MAIN TAXI RANK @ 15TH AVENUE (Origin), SANDRINGHAM MAIN TAXI RANK (Destination) -GPCOJATA0312(1001KI1001KV00051489)FROM ALEXANDRA MAIN TAXI RANK AT 15TH AVENUE, TURN RIGHT INTO ROOSEVELDT, RIGHT INTO WATT STREET, TURN RIGHT INTO PAN AFRICA TAXI RANK, TURN RIGHT INTO 2ND STREET,TURN LEFT INTO JOHANNESBURG ROAD, PROCEED TO PRETORIA ROAD, LEFT INTO MODDERFONTEIN ROAD, PROCEED INTO GEORGE AVENUE, LEFT INTO ANNE STREET, INTO THE SANDRINGHAM MAIN TAXI RANK.

RETURN JOURNEY: SAME AS ROUTE VERIFIED BY KHUTHELE! (* TO BE COPIED AND PASTE)

- 7.1.1.3 ALEXANDRA MAIN TAXI RANK @ 15TH AVENUE (Origin), EDEN MALL MAIN TAXI RANK (EDENVALE) (Destination) - GPCOJATA0308(1001KI1001KQ00051490)FROM ALEXANDRA MAIN TAXI RANK AT 15TH AVENUE, TURN RIGHT INTO ROOSEVELDT, RIGHT INTO WATT STREET, VIA PAN AFRICA TAXI RANK. TURN RIGHT INTO 2NDSTREET, TURN LEFT INTO LONDON ROAD, RIGHT INTO CANNING AVENUE, PROCEED INTO MAIN ROAD, PROCEED INTO WORDSWORTH ROAD, LEFT INTO MODDERFONTEIN ROAD, RIGHT INTO M37 EDENVALE ROAD, LEFT INTO TERRACE ROAD, VIA SHAKA TAXI RANK, BACK INTO TERRACE ROAD, RIGHT INTO COLUMBUS STREET, PROCEED INTO FOUNTAIN ROAD, TURN LEFT INTO EDENVALE ROAD, OFF LOAD AND PICK UP AT EASTELEIGH TAXI RANK. PROCEED INTO EDENVALE ROAD, TURN LEFT INTO VONRTREKKER AVENUE, TURN LEFT INTO EDEN MALL TAXI RANK, TURN LEFT INTO THIRD STREET, RIGHT INTO VAN RIEBEECK AVENUE, IN RETURN USING THE SAME ROUTES INDICATED ABOVE.
- 7.1.1.3 ALEXANDRA MAIN TAXI RANK @ 15TH AVENUE (Origin), KILLARNEY TEMPORARY ALLOCATED TAXI RANK @KILLARNEY AVENUE AND 3RD STREET (Destination) - GPCOJATA0315(1001KI1001KY00051492)FROM ALEXANDRA MAIN TAXI RANK AT 15TH AVENUE, TURN RIGHT INTO ROOSEVELDT, RIGHT INTO WATT STREET, INTO PAN AFRICA TAXI RANK, LEFT INTO 3RD STREET, RIGHT INTO WATT STREET, LEFT INTO MAIN PRETORIA ROAD, PROCEED TO LOUIS BOTHA AVENUE, RIGHT INTO CORLETT DRIVE, LEFT INTO SCOTT STREET, PROCEED TO ATHOL OAKLANDS STREET, RIGHT INTO KRUGER STREEET, RIGHT INTO 17TH STREET, LEFT INTO CENTRE STREET, RIGHT INTO RIVIERA ROAD, LEFT INTO KILLARNEY AVENUE, INTO 3RD STREET AVENUE TAXI RANK.

RETURN JOURNEY: INTO 3TH STREET, INTO KILLARNEY AVENUE INTO 5TH STREET, BECOMES THE SAME AS ABOVE UP TO PAN AFRICA TAXI RANK. OFF-LOAD PASSENGERS THEN TURN LEFT IN 2ND STREET, RIGHT INTO SELBOURNE, LEFT INTO 12TH AVENUE, RIGHT INTO SELBOURNE NORTH, RIGHT INTO 15TH AVENUE, LEFT INTO SELBOURNE, RIGHT INTO 18TH AVENUE, LEFT INTO ROOSEVELDT, RIGHT INTO FAR EASTBANK DRIVE, LEFT INTO SA AVENUE, RIGHT INTO SA CRESCENT INTO TSUTSUNAMI VILLAGE AND RETURN TO 15TH AVENUE TAXI RANK.

7.1.1.3 JOHANNESBURG JACK MINCER TAXI RANK (Origin), QUEENS (Parktown Estate) (Destination) -GPCOJATA0341(1001YI135KIH00058476)FROM JOHANNESBURG PARK CENTRAL / JACK MINCER TAXI RANK, LOAD, TURN RIGHT INTO TWIST STREET, TURN LEFT INTO CLARENDON PLACE, TURN LEFT INTO BOUNDARY ROAD, TURN LEFT INTO RIDGE ROAD, TURN RIGHT INTO YORK STREET, PROCEED INTO JUBILEE STREET, TURN RIGHT INTO QUEENS STREET, PROCEED TO JOHANNESBURG HOSPITAL TAXI RANK, DROP OFF AND LOAD.

RETURN ROUTE

FROM JOHANNEBSURG HOSPITAL TAXI RANK, LOAD, TURN LEFT INTO JUBILEE STREET, PROCEED AND TURN LEFT INTO RIDGE ROAD, TURN RIGHT INTO BOUNDARY ROAD, TURN RIGHT INTO WILLIES ROAD, TURN LEFT INTO CLAIM STREET, TURN RIGHT INTO PLEIN STREET, PROCEED INTO JOHANNESBURG PARK CENTRAL TAXI RANK, DROP OFF AND LOAD.

7.1.1.4 JOHANNESBURG JACK MINCER TAXI RANK (Origin), Cresta Mall (Beyers Naude Street) (Destination) -GPCOJ(ATA)0348(1001YI1000EL00123462)FROM 15TH AVENUE TAXI RANK, LOAD, PROCEED INTO ROOSEVELT STREET, PROCEED INTO WATT STREET, PROCEED INTO PAN AFRICA TAXI RANK, PROCEED INTO OLD MAIN PRETORIA ROAD, PROCEED INTO LOUIS BOTHA AVENUE, TURN RIGHT INTO CORLETT DRIVE, TURN LEFT INTO OXFORD ROAD, TURN RIGHT INTO JILICOE DRIVE, TURN LEFT INTO JAN SMUTS AVENUE, TURN RIGHT INTO 7TH AVENUE, PROCEED PASS PARKHURST INTO TANA ROAD, TURN RIGHT INTO LINDEN ROAD, PROCEED INTO 3RD AVENUE, PROCEED AND PASS LINDEN, PROCEED INTO REPUBLIC ROAD, TURN LEFT INTO CRESTA SHOPPING CENTER PARKING AND RETURN

1) AOGPGP0110507 2) K.E MASHIMBYE 6405285627084 7	 MINIBUS TAXI TYPE, 46 WINDSOR PLACE, ALEXANDRA, 2090 ALEXANDRA TAXI ASSOCIATION 	
4) not available New OL	5) 1 x 14 (Seating)	
6)	Gazette Number: GPGWR273(JHB)NEW APPL (30 Mar 2017)	

- 7.1.) Proposed List of Routes
- 7.1.1.) Minibus taxi-type service
- 7.1.1.1. ALEXANDRA MAIN TAXI RANK @ 15TH AVENUE (Origin), SANDTON MAIN TAXI RANK @ 5TH STREET (Destination) - GPCOJATA0331(1001KI1001KU00051436)FROM ALEXANDRA MAIN TAXI RANK @ 15TH AVENUE, TURN RIGHT INTO ROOSEVELDT, RIGHT INTO WATT STREET, INTO PAN AFRICA TAXI RANK, LEFT INTO 3RD STREET, TURN RIGHT INTO WATT STREET, LEFT INTO MAIN PRETORIA ROAD, TURN RIGHT ARKWRITE ROAD, PROCEED TO GRAYSTON DRIVE, TURN LEFT INTO KATHERINE STREET, TURN RIGHT INTO 5TH STREET TAXI RANK, LEFT INTO RIVONIA ROAD, TURN LEFT INTO WEST STREET, LEFT INTO GRAYSTON DRIVE, TURN RIGHT INTO 11TH AVENUE IN BENMORE, PROCEED INTO PARKMORE BUS TAXI TERMINALS, PROCEED TO PARKMORE GARDEN, TURN RIGHT INTO OLYMPIA AVENUE, PROCEED INTO CALORAIN DRIVE, TURN LEFT INTO BALLYCLARE DRIVE, RIGHT INTO RIVER CLUB SHOPPING CEBTRE, BACK INTO COLORANE DRIVE, LEFT INTO SUMMIT DRIVE, INTO BRYANSTON, TURN RIGHT INTO RIVERSIDE SHOPPING CENTRE, BACK INTO BRYNSTON DRIVE, INTO BRYNSTON SHOPPING CENTRE, BACK INTO BRYSTON DRIVE, INTO SUMMIT DIVE INTO MORNING SIDE SHOPPING CENTRE, LEFT INTO RIVONIA ROAD VI AMORNING SIDE MANOR, INO RIVONIA BOULEVARD, BACK TO RIVONIA ROAD, LEFT INTO 12TH AVENUE, INTO PETERVALE SHOPPING CETRE, BACK INTO RIVONIA ROAD, LEFT INTO WITKOPEN ROAD, TURN RIGHT INTO PAULSHOF, BACK INTO WITKOPEN ROAD, TURN LEFT IN WILLIAM NICOL INOT MONTECASINO BOULEVARD, BACK IN WILLIAM NICOL DRIVE, VIA SLOWNS SHOPPING CENTER, BACK INTO WILLIAM NICOL, LEFT INTO KING FISHER STREET, PROCEED INTO DOUGLAS SHOPPING CENTRE, BACK INTO WILLIAM NICOL, LEFT INTO FOURWAY SHOPPING CENTRE, BACK INTO WILLIAM NICOL VIA FOURWAYS GARDEN VIA LONEHILL SHOPPING CENTRE, BACK INTO MAIN ROAD, LEFT INTO WITKOPEN, LEFT INTO SUNNINGHILL BUSINESS PARK, TURN BACK WITH NANYUKA STREET INTO BOWLING STREET INTO GALOR MANOR, INTO GALOR MANOR SHOPPING CENTRE, LEFT INTO KELVIN DRIVE. INTO WOODMEAD SHOPPING CENTRE, LEFT INTO MAIN PRETORIA ROAD, INTO GIBSON DRIVE, INTO BARKLEY SHOPPING CENTRE, INTO KELVIN SHOPPING CENTRE, BACK INTO MAIN PRETORIA, INTO WOODLANDS DRIVE, LEFT INTO BOWLING STREET, INTO KRAMERVILLE CBD AREA, INTO CATHRINE STREET, **RIGHT INTO 5TH STREET TAXI RANK**

RETURN WITH THE SAME ROUTE AS ABOVE IN REVERSE

- 7.1.1.2. ALEXANDRA MAIN TAXI RANK @ 15TH AVENUE (Origin), REEDS SHOPPING CENTRE IN ROOIHUISKRAAL (Destination) - GPCOJATA0303(1001KI1001KL10051454)FROM ALEXANDRA MAIN TAXI RANK AT 15TH AVENUE, TURN RIGHT INTO ROOSEVELT, TURN LEFT INTO WATT STREET VIA PAN AFRICA TAXI RANK, BACK INTO WATT STREET, TURN RIGHT INTO MAIN PRETORIA ROAD, TURN LEFT INTO MALBORO AVENUE, TURN RIGHT INTO N1 NORTH, TURN LEFT INTO ROOI HUISKRAAL OFF RAMP (121) OLD JOHANNESBURG ROAD (R101), TURN LEFT INTO UITSIG AVENUE, TURN LEFT INTO ROOI HUISKRAAL AVENUE, THE REEDS MALL TAXI RANK AND RETURN VIA THE SAME ROUTE IN REVERSE.
- 7.1.1.3. MIDRAND MAIN TAXI RANK @ HALFWAY HOUSE (Origin), CENTURION TAXI RANK (Destination) -GPCOJATA0305(1001KN1001KT10051455)FROM HALFWAY TAXI RANK, RIGHT INTO OLD PRETORIA MAIN ROAD , RIGHT INTO BRAKFONTEIN ROAD, BACK INTO OLD JOHANNESBURG ROAD (R101), RIGHT INTO ROOIHUISKRAAL AVENUE INTO SHOPPING CENTRE , BACK INTO OLD JOHANNESBURG ROAD, RIGHT INTO SAREL BAARD STREET (M25), DROP OFF AND PICK UP AT VICKI DRIVE (CICULAR), BACK INTO SAREL STREET (M25), RIGHT INTO OLD JOHANNESBURG ROAD (R101), RIGHT INTO LENCHEN-AVENUE, PROCCED INTO LENCHEN-AVENUE NORTH, PROCEED INTO SUID STREET, LEFT INTO THE BUS AND TAXI TERMINAL IN CENTURION AND RETURN VIA THE SAME ROUTE IN REVERSE.
- 7.1.1.4. JOHANNESBURG PARK CENTRAL TAXI RANK/JACK MINCER (Origin), LIMBRO PARK BUSINESS CENTRE TEMPORARY ALLOCATED TAXI RANK (Destination) - GPCOJATA0332(1001KS1001KW00051456)FROM JCK MINCER PARK CENTRAL TAXI RANK, TURN LEFT INTO TWIST, TURN RIGHT INTO CLARANDON PLACE, PROCEED INTO LOUI BOTHA AVE, TURN RIGHT INTO HATHON STREET, TURNLEFT INTO JOSEPH STREET, TURN RIGHT INTO ATHOL, TURN LEFT INTO JHB ROAD, TURN LEFT MODDERFONTEIN ROAD, TURN LEFT WORDSWORTH STREET, TURN RIGHT INTO SHAKESPEAR STREET,

- 7.1.1.5. JOHANNESBURG PARK CENTRAL TAXI RANK/JACK MINCER (Origin), RANDBURG MAIN TAXI RANK @ HOMESTEAD ROAD (Destination) - GPCOJATA0325(1001KS1001L700051457)FROM JOHANNESBURG PARK CENTRAL TAXI RANK, LEFT INTO TWIST STREET PROCEED INTO EMPIRE ROAD, RIGHT INTO JAN SMUTS AVENUE, LEFT INTO RANDBURG TAXI RANK (OFF-LOAD), BACK INTO JAN SMUTS, RIGHT INTO HENDRICK VERWOERD DRIVE, LEFT INTO HOMESTEAD TAXI RANK (OFF-LOAD), BACK INTO HENDRICK VERWOERD INTO MAIN ROAD, TURN LEFT INTO WILLIAM NICOL, INTO SLOWNS SHOPPING CENTRE, BACK INTO WILLIAM NICOL, RIGHT INTO PETER PLACE, INTO HOMESTEAD TAXI RANK. RETURN WITH THE SAME ROUTE AS ABOVE
- 7.1.1.6. JOHANNESBURG PARK CENTRAL TAXI RANK/JACK MINCER (Origin), SANDTON MAIN TAXI RANK @ 5TH STREET (Destination) - GPCOJATA0329(1001KS1001KU00051458)FROM JOHANNESBURG PARK CENTRAL TAXI RANK, LEFT INTO TWIST STREET, RIGHT CLARENDON PLACE, PROCEED TO LOUIS BOTHA, LEFT HOUGHTON DRIVE, PROCEED TO JOE SLOVO DRIVE TURN INTO RIGHT 2ND STREET, LEFT INTO WEST STREET, PROCEED INTO CENTRAL STREET, RIGHT INTO KRUGER STREET, LEFT INTO ATHOL OAKLANDS, VIA BERNAM, LEFT INTO CORLETT DRIVE, RIGHT INTO RUDD, VIA ILLOVO, INTO RIVONIA ROAD, LEFT INTO WITKOPPEN, INTO CAMBRIDGE ROAD IN PETERVALE. BACK TO SANDTON MAIN TAXI RANK AT 5TH STREET AND BACK IN THE SAME ROUTE IN REVERSE.
- 7.1.1.7. JOHANNESBURG PARK CENTRAL TAXI RANK/JACK MINCER (Origin), CENTURION TAXI RANK (Destination) -GPCOJATA0310(1001KS1001KT10051459)FROM JOHANNESBURG PARK CENTRAL TAXI RANK, LEFT INTO TWIST STREET, TURN RIGHT CLARENDON PLACE, PROCEED INTO LOUIS BOTHA AVENUE, LEFT INTO HOUGHTON DRIVE, PROCEED TO JOE SLOVO DRIVE PROCEED INTO N1 NORTH, RIGHT INTO OLIFANTSFONTEIN OFF RAMP, LEFT INTO OLD PRETORIA ROAD, RIGHT BRAKFONTEIN ROAD, PROCEED INTO HIGHVELD CBD AREA, BACK INTO OLD PRETORIA ROAD, BACK INTO OLD JOHANESSBURG ROAD, RIGHT INTO ROOIHUIS KRAAL AVE INTO THE SHOPPING COMPLEX, BACK INTO OLD JOHANNESBURG ROAD R101, RIGHT INTO SAREL BAAND STREET, M25,PROCEED VICKI DRIVE (CICULAR), SAREL STREET (M25),RIGHT INTO OLD JOHANESSBURG ROAD, (R101), RIGHT INTO LENCHEN AVENUE, NORTH, SUID STREET, TO CENTURION EXISTING TAXI RANK AND RETURN VIA THE SAME ROUTE.
- 7.1.1.8. JOHANNESBURG PARK CENTRAL TAXI RANK/JACK MINCER (Origin), WATERFRONT/AVENTURA GOLF MAIN TAXI RANK (Destination) - GPCOJATA0318(1001KS1001L100051460)FROM JOHANNESBURG PARK CENTRAL TAXI RANK, LEFT INTO TWIST, PROCEED TO CLAREDON PLACE, PROCEED TO EMPIRE ROAD, RIGHT INTO JAN SMUTS, LEFT INTO REPUBLIC ROAD, LEFT INTO WATER FRONT SHOPPING CENTRE (AVENTURA GOLF MAIN TAXI RANK).

RETURN: THE SAME ROUTE IN REVERSE UP TO EMPIRE ROAD, RIGHT INTO CLAREDON PLACE, RIGHT INTO CLAIM STREET, RIGHT INTO PLEIN STREETINTO JACK MINCER TAXI RANK

7.1.1.9. JOHANNESBURG PARK CENTRAL TAXI RANK/JACK MINCER (Origin), BRYANSTON TEMPORARY ALLOCATED TAXI RANK (Destination) - GPCOJATA0317(1001KS1001L000051461)FROM JOHANNESBURG PARK CENTRAL TAXI RANK, TURN LEFT INTO TWIST STREET, INTO EMPIRE ROAD, RIGHT INTO JAN SMUTS AVENUE, RIGHT INTO WILLIAM NICOL HIGHWAY, INTO BRYANSTON SHOPPING CENTRE TEMPORARY ALLOCATED TAXI RANK AT CORNER HOBART ROAD AND WILLIAM NICOL HIGHWAY.

RETURN: INTO WILLIAM NICOL, VIA SILOWNS BACK INT WILLIAM NICOL, INTO JAN SMUTS, LEFT INTO EMPIRE, RIGHT INTO CLAIM STREET, AND RIGHT INTO PLEIN STREET INTO PARK CENTRAL.

- 7.1.1.1 JOHANNESBURG PARK CENTRAL TAXI RANK/JACK MINCER (Origin), LIMBRO PARK BUSINESS CENTRE TEMPORARY ALLOCATED TAXI RANK (Destination) - GPCOJATA0313(1001KS1001KW00051462)FROM JOHANNESBURG PARK CENTRAL TAXI RANK, TURN RIGHT INTO TWIST, CLAREDON PLACE, LOUIS BOTHA AVENUE, RIGHT INTO DUNNATOR, HATHORN, LEFT VILJOEN, JOSEPH AVENUE, ATHOL, JOHANESSBURG ROAD. LEFT INTO 2ND STREET, CORLET DRIVE, VAN DER LINDE, CANNING ROAD, MAIN ROAD, SHAKESPEARE ROAD, RIGHT VICTORIA ROAD, LEFT INTO SHERDIDAN ROAD, RIGHT INTO LONDON ROAD, LEFT INTO 1ST ROAD, LEFT INTO 2ND AVENUE, RIGHT INTO 3RD ROAD, LEFT INTO MALBORO ROAD, RIGHT INTO LIMBRO PARK BUSINESS CENTRE TEMPORARY ALLOCATED TAXI RANK AND RETURN WITH THE SAME ROUTE IN REVERSE.
- 7.1.1.1 JOHANNESBURG PARK CENTRAL TAXI RANK/JACK MINCER (Origin), MIDRAND MAIN TAXI RANK @ HALFWAY HOUSE (Destination) - GPCOJATA0339(1001KS1001KN00051463)FROM JOHANNESBURG PARK CENTRAL TAXI RANK/ JACK MINCER IN NOORD STREET INTO TWIST STREET, INTO CLARENDON PLACE, INTO LOUIS BOTHA AVENUE, INTO HOUGHTON DRIVE, INTO N1 NORTH. RIGHT MALBORO DRIVE, LEFT INTO MAIN PRETORIA ROAD VIA KELVIN, RIGHT INTO GIBSON DRIVE, INTO BUCCLEUCH SHOPPING CENTRE, BACK INTO MAIN 109

This gazette is also available free online at www.gpwonline.co.za

PRETORIA ROAD, RIGHT INTO WOODMEAD DRIVE, RIGHT INTO WOODMEAD SHOPPING CENTRE (OFF-LOAD & PICK-UP PASSENGERS), BACK INTO WOODMEAD DRIVE, TURN RIGHT INTO R564, WOODMEAD NORTH, TURN LEFT INTO MAIN PRETORIA ROAD, TURN LEFT INTO ALLANDALE DRIVE, TURN RIGHT INTO BEKKER STREET, INTO WATERFALL PARK (OFF-LOAD & PICK-UP PASSENGERS), PROCEED INTO VORNA VALLEY SHOPPING CENTRE, BACK INTO LEVER ROAD, PROCEED TO HALFWAY SHOPPING CENTRE, BACK TO LEVER ROAD, INTO MIDWAY SHOPPING CENTRE, PROCEED TO SUPER SPAR SHOPPING CENTRE, PROCEED TO CARLSWALD SURBURB, BACK INTO LEVER ROAD, PROCEED TO MIDWAY SHOPPING CENTRE, PROCEED TO NOORDWYK SHOPPING CENTRE, BACK INTO LEVER ROAD, INTO VODA WORLD, THEN PROCEED TO NOORDWYK SHOPPING CENTRE, BACK INTO LEVER ROAD, INTO VODA WORLD, THEN PROCEED TO NOORDWYK SHOPPING CENTRE, BACK INTO LEVER ROAD, INTO VODA WORLD, THEN PROCEED TO NOORDWYK SHOPPING CENTRE, BACK INTO LEVER ROAD, INTO VODA WORLD, THEN PROCEED TO NOORDWYK SHOPPING CENTRE, BACK INTO LEVER ROAD, INTO VODA WORLD, THEN PROCEED TO NOORDWYK SHOPPING CENTRE, BACK INTO LEVER ROAD, INTO VODA WORLD, THEN PROCEED TO NOORDWYK SHOPPING CENTRE, BACK INTO LEVER ROAD, INTO VODA WORLD, THEN PROCEED TO NOORDWYK SHOPPING CENTRE, BACK INTO LEVER ROAD, INTO NORDWYK, VIA CENETARY CENTRE, INTO GRAND CENTRAL (OFF-LOAD & PICK UP PASSENGERS), BACK INTO RICHARDS AVENUE, VIA GALLAGER ESTATE, TURN INTO MAIN PRETORIA ROAD, INTO HALFWAY HOUSE TAXI RANK, TURN RIGHT INTO MAIN PRETORIA ROAD VIA CROWTHRONE, BACK INTO HALFWAY HOUSE TAXI RANK, TURN RIGHT INTO MAIN PRETORIA ROAD VIA CROWTHRONE, BACK INTO MAIN PRETORIA ROAD, INTO COOPERATES PARK NORTH, TURN RIGHT INTO SAMRAND PARK, TURN LEFT INTO OLIEVENHOUTBOSCH VIA KOSMOSDAL INDUSTRY (PICK UP & OFF-LOAD), INTO SAMRAND INDUSTRIAL AREA, BACK WITH THE SAME ROUTE TO JOHANNESBURG IN REVERSE.

- 7.1.1.1 JOHANNESBURG PARK CENTRAL TAXI RANK/JACK MINCER (Origin), NORWOOD BUS AND TAXI TERMINAL AT ATHOL AND HAMLIN STREET (Destination) - GPCOJATA0321(1001KS1001L300051464)FROM JOHANNESBURG PARK CENTRAL TAXI RANK/ JACK MINCER TAXI RANK, LEFT INTO TWIST STREET, INTO CLAREDON PLACE, LOUIS BOTHA, TURN LEFT INTO OSBORN DRIVE, TURN RIGHT INTO GRANT AVENUE, PROCEED INTO 6TH AVENUE, TURN RIGHT INTO NORWOOD SHOPPING CENTRE, BACK INTO 6TH AVENUE, TURN RIGHT INTO HAMLIN EXTENSION, TURN INTO BUS AND TAXI TERMINAL AT ATHOL ROAD, BACK INTO HAMLIN STREET, TURN RIGHT INTO SCOTTS STREET (OFF-LOAD & PICK UP PASSENGERS), BACK INTO HAMLIN STREET, INTO BUS & TAXI TERMINAL AND RETURN VIA THE SAME ROUTE IN REVERSE.
- 7.1.1.1 JOHANNESBURG PARK CENTRAL TAXI RANK/JACK MINCER (Origin), MODDERFONTEIN BUS AND TAXI TERMINUS (Destination) - GPCOJATA0322(1001KS1001L400051465)FROM JOHANNESBURG PARK CENTRAL TAXI RANK/ JACK MINCER, TURN LEFT INTO TWIST STREET AND TURN RIGHT INTO CLARENDON PLACE JOINING LOUIS BOTHA AVENUE. PROCEEDING TO ORANGE GROVE AND RIGHT INTO DUNNATOR STREET, LEFT INTO HATHORN STREET STRAIGHT INTO GEORGE AVENUE AND RIGHT INTO CLUB STREET, RIGHT INTO 8TH AVENUE, RIGHT INTO 4TH STREET, TURN LEFT INTO VAN RIEBEECK IN EDENVALE AND PROCEED WITH VAN RIEBEECK STREET, TURN RIGHT INTO GREENSTONE SHOPPING CENTRE, BACK INTO EDENVALE ROAD THEN PROCEED LONGMEADOW BUSSINESS PARK (OFF-LOAD AND LOAD PASSENGERS AT EAST CIRCLE), TURN LEFT INTO MODDERFONTEIN ROAD, (R25), CURVE LEFT INTO JOHANNESBURG ROAD, PROCEEDING INTO CANRENARY STREET, LEFT HIGH STREET, LEFT AGAIN INTO BLOEMFONTEIN AVENUE, UP TO MODDERFONTEIN BUS AND TAXI TERMINUS.

RETURN JOURNEY: BACK INTO BLOEFONTEIN AVENUE, INTO GEORGE STREET, RIGHT INTO MODDERFONTEIN ROAD (R25) CIRCLE, INTO FOUNDERS VIEW BUSINESS INDUSTRY, BACK INTO MODDERFONTEIN ROAD (R25) INTO THE SAME ROUTE DESCRIBED ABOVE TO JOHANNESBURG.

7.1.1.1 JOHANNESBURG PARK CENTRAL TAXI RANK/JACK MINCER (Origin), FOURWAYS SHOPPING CENTRE MAIN TAXI RANK (Destination) - GPCOJATA0338(1001KS1001LE00051466)FROM JOHANNESBURG PARK CENTRAL TAXI RANK/ JACK MINCER, TURN LEFT INTO TWIST STREET, TURN RIGHT INTO CLAREDON PLACE, PROCEED TO LOUIS BOTHA AVENUE, TURN LEFT INTO HOUGHTON DRIVE, PROCEED TO JOE SLOVO DRIVE, INTO N1 NORTH , PROCEED TO BEN SCHOEMAN INTO ROODEPOORT HIGHWAY, TURN LEFT R511 WILLIAM NICOL DRIVE, TURN SLOWNS SHOPPING CENTER, BACK INTO WILLIAM NICOL, LEFT INTO KING FISCHER STREET, INTO DOUGLASDALE SHOPPING CENTRE, BACK INTO WILLIAM NICOL, TURN RIGHT INTO MONTE CASINO BULARVARD, INTO TAXI RANK AT MONTE CASINO (OFF-LOADING & PICK UP PASSENGERS), TURN LEFT INTO WITTENKOPEN ROAD, RIGHT INTO PINELOPE STREET, INTO FOURWAYS CROSSING SHOPPING CENTRE, LEFT INTO WILLIAM NICOL, INTO GRAIGAVON STREET, INTO FOURWAY SHOPPING CENTRE (OFF-LOADING PASSENGERS), PROCEED TO ROOS STREET, TURN RIGHT INTO URANIUM STREET, RIGHT INTO LONEHILL BULAVARD INTO LONHILLE SHOPPING CENTRE, INTO TAXI LOADING BAY,

RETURN JOURNEY:

TURN RIGHT INTO LONEHILLE BOULEVARD, TURN LEFT INTO MAIN ROAD LEFT INTO ZINNIA ROAD INTO CASTLE KAYALAMI. BACK INTO MAIN ROAD. TURN RIGHT INTO WITKOPPEN ROAD, RIGHT INTO WILLIAM NICOL, AND LEFT INTO GRAIGAVON INTO FOURWAYS TAXI RANK. BACK TO JOHANNESBURG USING THE SAME ROUTE.

7.1.1.1 JOHANNESBURG PARK CENTRAL TAXI RANK/JACK MINCER (Origin), SANDTON MAIN TAXI RANK @ 5TH STREET (Destination) - GPCOJATA0328(1001KS1001KU00051467)FROM JOHANNESBURG PARK CENTRAL TAXI

RANK/ JACK MINCER, TURN LEFT INTO TWIST, TURN RIGHT INTO CLARENDEN PLACE, PROCEED TO LOUIS BOTHA AVENUE, LEFT INTO HOUGHTON DRIVE INTO JOE SLOVO DRIVE, TURN RIGHT INTO NEWTON ROAD, TURN LEFT WEST STREET, PROCEED STRAIGHT INTO CENTRAL STREET. TURN RIGHT INTO PRETORIA STREET VIA OAKLANDS, LEFT INTO KRUGER STREET, TURN LEFT INTO ATHOL OAKLANDS ROADS VIA BERNAM, TURN LEFT INTO CENTRAL AVENUE, TURN RIGHT INTO RIVONIA ROAD. LEFT INTO SANDTON TAXI RANK, BACK INTO RIVONIA ROAD, TURN LEFT INTO GRAYSTON DRIVE, TURN RIGHT INTO 11TH STREET IN BENMORE. VIA PARKMORE BUS AND TAXI TERMINAL, PROCEED TO PARKMORE GARDERNS, TURN RIGHT INTO OLYMPIA AVENUE, PROCEED INTO COLERAINE DRIVE TURN LEFT INTO BALLYCLARE DRIVE, RIGHT INTO RIVER CLUB SHOPPING CETRE, LFET INTO COLERAINE DRIVE, TURN LEFT INTO SUMMIT DRIVE INTO RIVERSIDE SHOPING CENTRE, BACK INTO BRYNSTON DRIVE, BACK INTO SUMMIT DRIVE VIA MORNING SHOPPING CENTRE, PROCEED TO MORNING SIDE MANOR, BACK INTO RIVONIA ROAD, RIGHT INTO RIVONIA BOULERVARD, LEFT INTO 12TH STREET, PETER VALE BACK INTO RIVONIA ROAD, LEFT INTO WITKOPEN, R564, LEFT INTO CAMBRIDGE BUSINESS PARK, INTO CAMBRIDGE ROAD INTO PETER VALE, TURN RIGHT INTO PAULSHOF PROCEED TO UMHLANGA AVENUE, LEFT INTO WITKOPEN ROAD(R564), LEFT INTO RIVONIA ROAD, PROCEED TO LEEUKOP GOLF COURSE RETURN TO LEEUKOP ROAD INTO THE SHOPPING CENTER, INTO RIVONIA ROAD, LEFT INTO WITKOPEN, LEFT INTO NANYUKI ROAD INT SUNNINGHILL BUSINNES PARK, BACK INTO NANYUKI ROAD INTO BOLLING AVENUE, INTO GALOR MANOR, RIGHT INTO GALOR MANOR SHOPPING CENTER, BACK INTO BOLLING ROAD, STRAIGHT INTO KRAMER VILLE CBD AREA, PROCEED TO CATHRINE STREET, INTO 5TH STREET TAXI RANK IN SANDTON.

7.1.1.1 JOHANNESBURG PARK CENTRAL TAXI RANK/JACK MINCER (Origin), JABULA MAIN TAXI RANK IN EDENVALE (Destination) - GPCOJATA0334(1001KS1001LB10051468)FROM JOHNNESBURG PARK CENTRAL TAXI RANK, TURN LEFT INTO TWIST STREET, TURN RIGHT INTO CLARENDON PLACE, PROCEED TO LOUIS BOTHA, TURN RIGHT INTO 7TH STR, LEFT INTO 9TH, RIGHT INTO 8TH AVENUE, PROCEED TO CLUB STR PROCEED INTO LINKSFIELD ROAD VIA GLENDOWER, INTO 8TH AVENUE, RIGHT INTO 4TH STREET, RIGHT INTO VAN RIEBECK AVENUE (OFF-LOAD AT EDENMALL RANK) BACK INTO VAN RIEBECK STREET (OFF-LOADING AT EASTLEIGH), BACK INTO EDENVALE ROAD, RIGHT INTO GREENSTONE SHOPPING CENTRE, BACK INTO EDENVALE ROAD INTO LONG MEADOW CIRCLE, BACK INTO EDENVALE ROAD, INTO VAN RIEBECK STREET, RIGHT INTO 7TH STREET, PROCEED INTO JABULA TAXI RANK IN EDENVALE.

RETURN: FROM 7TH STREET, TURN RIGHT INTO POTGIETER STREET, USING THE SAME ROUTE AS ABOVE IN REVERSE.

- 7.1.1.1 MIDRAND MAIN TAXI RANK @ HALFWAY HOUSE (Origin), BELLE OMBRE BUS AND TAXI TERMINUS (Destination) -GPCOJATA0307(1001KN1001KK10051469)FROM MIDRAND MAIN TAXI RANK, TURN RIGHT INTO MAIN STREET, TURN RIGHT INTO PRETORIA MAIN ROAD, TURN RIGHT INTO BRAKFONTEIN ROAD, PROCEED TO HIGHVELD CBD AREA, BACK INTO OLD JOHANNESBURG ROAD, TURN RIGHT INTO ROOIHUISKRAAL INTO THE SHOPPING COMPLEX, BACK INTO OLD JOHANNESBURG ROAD, VIA VALHALLA, PROCEED TO VOORTREKKER HOOGTE, INTO POTGIETER STREET, INTO BELLE OMBRE TAXI AND BUS TERMINALS. RETURN JOURNEY INTO SCHUBART STREET INTO THE SAME ROUTE DESCRIBED ABOVE.
- 7.1.1.1 MIDRAND MAIN TAXI RANK @ HALFWAY HOUSE (Origin), RIET-GAT TAXI RANK (MABOPANE) (Destination) -GPCOJATA0333(1001KN1001KJ10051470)FROM MIDRAND TAXI RANK, LOAD, TURN RIGHT INTO SOUTH STREET, tURN RIGHT INTO OLD PRETORIA MAIN ROAD, PROCEED STRAIGHT INTO VALLALA VOORTREKKER HOOGTER, PROCEED STRAIGHT INTO POTGIETER STREET, TURN LEFT BLOED STREET, TURN RIGHT INTO DF MALAN DRIVE WEST, TURN LEFT INTO R80 (MABOPANE HIGHWAY), PROCEED AND TURN LEFT INTO MABOPANE STATION REITGAT TAXI RANK, DROP OFF AND LOAD
- 7.1.1.1 RANDBURG MALL TAXI RANK @ JAN SMUTS & HENDRICK VERWOERD DRIVE (Origin), JOHANNESBURG PARK CENTRAL TAXI RANK/JACK MINCER (Destination) - GPCOJATA0340(1001L81001KS00051471)FROM RANDBURG MALL TAXI RANK AT JAN SMUTS AND HENDRICK VERWOERD AVENUES, TURN RIGHT INTO JAN SMUTS AVENUE, LEFT INTO WELLS AVENUE, PROCEED INTO MAIN AVENUE, RIGHT INTO 4TH AVENUE, PROCEED INTO 7TH AVENUE, LEFT INTO NEW TOWN AVENUE, VIA KILLARNEY, RIGHT INTO JOE SLOVO DRIVE, PROCEED INTO HOUGHTON DRIVE, RIGHT INTO LOUIS BOTHA AVENUE, TURN LEFT INTO CLAIM STREET, TURN RIGHT INTO PLEIN STREET INTO JACK MINCER/PARK CENTRAL TAXI RANK.

RETURN JOURNEY: LEFT INTO TWIST STREET, RIGHT INTO CLAREDON PLACE, THEN FOLLOW THE ROUTE AS ABOVE.

7.1.1.2 SANDTON MAIN TAXI RANK @ 5TH STREET (Origin), BELLE OMBRE BUS AND TAXI TERMINUS (Destination) -GPCOJATA0311(1001KU1001KK10051472)FROM SANDTON MAIN TAXI RANK AT 5TH STREET, INTO KATHRINE STREET TURN RIGHT INTO MARLBORO DRIVE, TURN LEFT INTO N1 NORTH PROCEED INTO POTGIETER STREET, INTO BELLE OMBRE TAXI AND BUS AND TERMINALS.

RETURN JOURNEY : INTO SCHUBART AND INTO N1 NO SOUTH, TURN LEFT INTO ROODEPOORT HIGHWAY, TURN LEFT INTO RIVONIA OFF-RAMP INTO RIVONIA ROAD VIA RIVONIA MORNING SIDE , TURN RIGHT INTO SANDTON TAXI RANK.

7.1.1.2 ALEXANDRA MAIN TAXI RANK @ 15TH AVENUE (Origin), EASTGATE MAIN TAXI RANK @ THE SHOPPING CENTRE (Destination) - GPCOJATA0336(1001KI1001LD10051473)STARTING FROM ALEXANDRA MAIN TAXI RANK AT 15TH AVENUE TAXI RANK, TURN RIGHT INTO ROOSEVELDT, RIGHT INTO WATT STREET, INTO PAN AFRICA TAXI RANK, LEFT INTO 3RD STREET, RIGHT INTO WATT STREET, LEFT INTO MAIN PRETORIA ROAD, PROCEED TO LOUIS BOTHA AVENUE, LEFT INTO ATHOL AVENUE, PROCEED LEFT INTO FREDERICK STREET. PROCEED INTO FRIEDLAND AVENUE, INTO QUEENS STREET, LEFT INTO CUMBERLAND ROAD, PROCEED INTO BRADFORD ROAD, LEFT INTO EASTGATE TAXI RANK. (OFFLOAD AND PICK-UP PASSENGERS). RETURN INTO CUMBERLAND ROAD, LEFT INTO BEDFORDVIEW SHOPPING COMPLEX, BACK INTO CUMBERLAND ROAD, LEFT INTO KITCHENER AVENUE THROUGH TO MARATHON STREET, RIGHT INTO JULES STREET, TURN LEFT INTO 1ST STREET JOIN MAIN REEF ROAD, LEFT INTO LOWER GERMISTON ROAD, BACK TO MAIN REEF ROAD, USING THE SAME ROUTES UP TO EASTGATE TAXI RANK.

RETURN JOURNEY: USING THE SAME ROUTE TO PAN AFRICA TAXI RANK, LEFT INTO 2ND STREET, PROCEED TO SELBOURNE, LEFT INTO 12TH AVENUE, RIGHT INTO SELBOURNE NORTH, RIGHT INTO 15TH AVENUE, LEFT INTO SELBOURNE, RIGHT INTO 18TH AVENUE VIA EASTBANK, VIA FAR EASTBANK, RIGHT INTO FAR EASTBANK DRIVE, LEFT INTO SA AVENUE, PROCEED TO SA CRESCENT INTO TSUTSUMANI VILLAGE, BACK INTO TAXI RANK @ 15TH AVENUE

7.1.1.2 ALEXANDRA MAIN TAXI RANK @ 15TH AVENUE (Origin), RANDBURG MAIN TAXI RANK @ HOMESTEAD AND HENDRICK VERWOERD DRIVE (Destination) - GPCOJATA0330(1001KI1001LA00051474)FROM 15TH AVENUE TAXI RANK, TURN RIGHT INTO ROOSEVELT, TURN RIGHT WATT STREET, INTO PAN AFRICA TAXI RANK, LEFT INTO 3RD STREET, RIGHT INTO WATT, LEFT INTO MAIN PRETORIA ROAD, TURN RIGHT ARKWRIGHT ROAD, PROCEED INTO KATHRINE STREET, PROCEED TO GRAYSTON DRIVE, TURN RIGHT INTO SANDTON DRIVE, TURN RIGHT INTO WILLIAM NICO, TURN LEFT REPUBLIC ROAD, TURN RIGHT JAN SMUTS AVENUE, LEFT INTO RANDBURG MALL TAXI RANK(OFF-LOAD & PICK- UP), LEFT INTO JAN SMUTS AVENUE, RIGHT INTO HENDRICK VERWOERD DRIVE, LEFT INTO HOMESTEAD TAXI RANK

RETURN: TURN LEFT INTO HENDRIK VERWORED DRIVE, RIGHT INTO PETER PLACE, LEFT INTO THE SHOPPING CENTER, RETURN TO HENDRIK VERWOERD DRIVE, LEFT INTO JAN SMUTS, RIGHT INTO RANBURG MALL TAXI RANK, PICK-UP, TRAVEL BACK WITH THE SAME ROUTE AS ABOVE.

7.1.1.2 ALEXANDRA MAIN TAXI RANK @ 15TH AVENUE (Origin), MIDRAND MAIN TAXI RANK @ HALFWAY HOUSE (Destination) - GPCOJATA0337(1001KI1001KN00051475)FROM ALEXANDRA MAIN TAXI RANK @ 15TH AVENUE, RIGHT INTO ROOSEVELDT STREET, RIGHT INTO WATT STREET, INTO PAN AFRICA TAXI RANK, LEFT INTO 3RD STREET, RIGHT INTO WATT STREET, RIGHT INTO PRETORIA MAIN ROAD, VIA KELVIN, LEFT INTO ALLANDALE ROAD, RIGHT INTO PRETORIA MAIN ROAD, RIGHT INTO MAIN STREET AT MIDRAND MAIN TAXI RANK (OFF-LOAD), BACK TO MAIN STREET, RIGHT INTO OLD PRETORIA ROAD, RIGHT INTO GRAND CENTRAL (OFF-LOAD PASSENGERS), BACK TO PRETORIA MAIN ROAD, LEFT INTO COOPERATE PARK, BACK TO MAIN PRETORIA ROAD, INTO COOPERATE PARK NORTH, RETURN TO MAIN PRETORIA ROAD, RIGHT INTO OLIFANTS ROAD, LEFT INTO LEVER ROAD IN NOORDWYK, LEFT INTO VODA WORLD, LEFT INTO LE ROUX AVENUE, PROCEED TO CRESWALD STREET, PROCEED TO MIDWAY SHOPPING CENTRE, PROCEED VORNA VALLEY, BACK TO LEVER ROAD, INTO LE ROUX TO HALFWAY HOUSE MAIN TAXI RANK IN MIDRAND.

RETURN JOURNEY: AS DESCRIBED ABOVE IN REVERSE.

7.1.1.2 ALEXANDRA MAIN TAXI RANK @ 15TH AVENUE (Origin), JOHANNESBURG PARK CENTRAL TAXI RANK/JACK MINCER (Destination) - GPCOJATA0326(1001KI1001KS00051476)FROM ALEXANDRA MAIN TAXI RANK @ 15TH AVENUE, RIGHT INTO ROOSEVELDT, RIGHT INTO WATT STREET INTO PAN AFRICA TAXI RANK, LEFT INTO 3RD STREET, RIGHT INTO WATT STREET, LEFT INTO MAIN PRETORIA ROAD PROCEED INTO LOUIS BOTHA AVENUE VIA BALFOUR SHOPPING CENTRE VIA ORANGE GROVE VIA YEOVILLE PROCEED TO CLAREDON PLACE PROCEED TO KLEIN STREET, LEFT INTO BREE STREET, LEFT INTO TWIST STREET INTO JACK MINCER/PARK CENTRAL TAXI RANK.

RETURN JOURNEY: TURN LEFT INTO TWIST INTO CLAREDON PLACE THEN USE THE SAME ROUTE AS ABOVE.

ALTERNATIVE RETURN JOURNEY:

FROM JACK MINCER, LEFT INTO TWIST, TURN RIGHT INTO CLAREDON PLACE, PROCEED TO LOUIS BOTHA, TURN LEFT INTO HOUGHTON DRIVE, PROCEED TO JOE SLOVO DRIVE, RIGHT INTO N1 SOUTH INTO N1 NORTH, OFF-RAMP INTO GREYSTON DRIVE, TURN RIGHT INTO GREYSTON DRIVE, PROCEED TO RAUTENBACH STREET, LEFT INTO FOX STREET, RIGHT INTO THORA CRESENT, LEFT MAIN PRETORIA ROAD,

RIGHT INTO 4TH STREET IN MALBORO, RIGHT INTO 1ST AVENUE, LEFT INTO VASCO DA GAMA, RIGHT INTO 16TH AVENUE, RIGHT INTO SELBOURNE STREET INTO 15 TH AVENUE MAIN TAXI RANK.

7.1.1.2 ALEXANDRA MAIN TAXI RANK @ 15TH AVENUE (Origin), DENVER BUS AND TAXI TERMINUS @ MAIN REEF ROAD (Destination) - GPCOJATA0335(1001KI1001LC10051477)FROM ALEXANDRA MAIN TAXI RANK @ 15TH AVENUE, TURN RIGHT INTO ROOSEVELDT STREET, RIGHT INTO WATT STREET, INTO PAN AFRICA TAXI RANK, LEFT INTO 3RD STREET, RIGHT INTO WATT STREET, INTO MAIN PRETORIA ROAD, PROCEED TO LOUIS BOTHA, TURN , LEFT INTO ACORN AVENUE, LEFT INTO ST PETER ROAD, PROCEED TO BEZUIDENHOUT STREET, PROCEED ECKSTEIN STREET, PROCEED INNES STREET, PROCEED INTO OBSERVATORY AVENUE, JOINING THE CURVE, 5TH STREET, INTO KITCHENER AVENUE, PROCEED TO MARATHON STREET, RIGHT INTO JULES STREET, THEN LEFT INTO 1ST STREET, PROCEED INTO MAIN REEF IN DENVER PROCEED THROUGH TO LOWER GERMISTON(OFF-LOAD AND PICK-UP)

RETURN: USE SAME ROAD UNTIL PAN AFRICA TAXI RANK, LEFT INTO 2ND STREET, PROCEED INTO SELBOURNE, LEFT TO 12TH AVENUE, RIGHT INTO SELBOURNE NORTH, RIGHT INTO 15TH AVENUE, LEFT INTO SELBOURNE, RIGHT TO 18TH AVENUE, LEFT TO ROOSEVELDT VIA EASTBANK, VIA FAR EASTBANK, RIGHT INOT FAR EASTBANK DRIVE,LEFT INTO SOUTH AFRICA CRESCENT IN TSUTSUMANI VILLAGE. BACK TO TAXI RANK IN 15TH AVENUE.

7.1.1.2 ALEXANDRA MAIN TAXI RANK @ 15TH AVENUE (Origin), NATALSPRUIT HOSPITAL TAXI RANK IN KATLEHONG (Destination) - GPCOJATA0323(1001KI1001L510051478)FROM ALEXANDRA MAIN TAXI RANK @ 15TH AVENUE, TURN RIGHT INTO ROOSEVELT, TURN RIGHT INTO WATT STREET, TURN LEFT INTO 2ND STREET, TURN INTO PAN AFRICA TAXI RANK, TURN LEFT INTO LONDON ROAD, TURN RIGHT INTO CANNING ROAD, INTO MAIN ROAD THEN PROCEED TO WORDSWORTH ROAD, TURN LEFT INTO MODDERFONTEIN ROAD, LEFT INTO N3, LEFT INTO R103, INTO REEF ROAD, INTO MASAKHANE STREET, INTO KGOTSO STREET, RIGHT INTO NATALSPRUIT TAXI RANK IN KATLEHONG.

RETURN JOURNEY: FROM KATLEHONG WITH THE SAME ROUTE UP TO PAN AFRICA TAXI RANK, LEFT INTO SECOND STREET, RIGHT INTO SELBOURNE STREET, LEFT INTO 12TH AVENUE, RIGHT INTO SELBOURNE NORTH, RIGHT INTO 15TH AVENUE, LEFT INTO SELBOURNE, RIGHT INTO 18TH AVENUE, LEFT INTO ROOSEVELDT VIA FAR EASTBANK, RIGHT INTO FAR EASTBANK DRIVE, LEFT INTO AFRICA STREET, INTO SOUTH AFIRICA CRESCENT INTO TSUTSUMANI VILLAGE AND RETURN TO 15TH AVENUE TAXI RANK.

- 7.1.1.2 ALEXANDRA MAIN TAXI RANK @ 15TH AVENUE (Origin), KEMPTON PARK STATION TAXI RANK (Destination) -GPCOJATA0309(1001KI1001K610051479)FROM ALEXANDRA MAIN TAXI RANK AT 15TH AVENUE, TURN RIGHT INTO ROOSEVELT ROAD, RIGHT INTO WATT STREET, INTO PAN AFRICA TAXI RANK, RIGHT INTO 2ND STREET, TURN LEFT INTO LONDON ROAD, RIGHT INTO CANNING ROAD, PROCEED INTO MAIN ROAD, PROCEED INTO WORDSWORTH ROAD, TURN LEFT INTO MODDERFONTEIN ROAD, CURVE RIGHT INTO JOHANNESBURG ROAD, PROCEED INTO CENTENARY ROAD, LEFT INTO HIGH STREET, LEFT INTO BLOEMFONTEIN AVENUE, INTO BUS AND TAXI TERMINALS IN MODDERFONTEIN, RETURN BACK INTO BLOEMFONTIEN AVENUE, VIA HIGH STREET, VIA FOUNDERS VIEW (DROP OFF & PICK UP) LEFT INTO (R25) KEMPTON PARK PROCEED TO (M39) KEMPTON PARK, TURN LEFT INTO C.R. SWART STREET, TURN RIGHT INTO PRETORIA ROAD, TURN RIGHT INTO KEMPTON PARK TAXI RANK AND BACK, RETURN THE SAME ROUTE IN REVERSE.
- 7.1.1.2 ALEXANDRA MAIN TAXI RANK @ 15TH AVENUE (Origin), CRADOCK MAIN TAXI RANK IN ROSEBANK (Destination) - GPCOJATA0320(1001KI1001L200051480)FROM ALEXANDRA MAIN TAXI RANK AT 15TH AVENUE, TURN RIGHT INTO ROOSEVELDT, RIGHT INTO WATT STREET, INTO PAN AFRICA TAXI RANK, LEFT INTO 3RD STREET, RIGHT INTO WATT STREET, LEFT INTO MAIN PRETORIA STREET, PROCEED IN LOUIS BOTHA AVENUE, RIGHT INTO CORLETTE DRIVE, LEFT INTO OXFORD ROAD, RIGHT INTO JELLICO STREET, LEFT INTO JAN SMUTS AVENUE, LEFT INTO BOLTON DRIVE, LEFT INTO OXFORD ROAD, TURN LEFT INTO BIERMAN ROAD, RIGHT INTO CRADOCK TAXI RANK IN ROSEBANK AND RETURN SAME ROUTE IN REVERSE.
- 7.1.1.2 ALEXANDRA MAIN TAXI RANK @ 15TH AVENUE (Origin), GATEWAY/CENTURION MAIN TAXI RANK (Destination) -GPCOJATA0304(1001KI1001KM10051481)FROM ALEXANDRA MAIN TAXI RANK AT 15TH AVENUE, TURN RIGHT INTO ROOSEVELDT, TURN LEFT INTO WATT STREET, VIA PAN AFRICA TAXI RANK, TURN RIGHT INTO MAIN PRETORIA ROAD VIA HALFWAY HOUSE TAXI RANK TURN INTO MAIN PRETORIA ROAD, TURN RIGHT INTO BRAKFONTEIN ROAD OFF-LOAD PROCEED INTO HIGHVELD CBD AREA, BACK INTO OLD JOHANESSBURG ROAD, TURN RIGHT INTO ROOIHUISKRAAL AVENUE, TURN INTO SHOPPING COMPLEX IN CENTURION, BACK TO OLD JOHANNESBURG ROAD TURN RIGHT INTO AT VICKI DRIVE CICULAR), BACK TO SAREL BAARD STREET (M25), GOFF LOAD AND PICK UP AT VICKI DRIVE CICULAR), BACK TO SAREL BAARD STREET (M25), BACK TO OLD JOHANESSBURG ROAD (101), RIGHT INTO LENCHEN-AVENUE, PROCEED INTO LENCHEN-AVENUE NORTH, INTO SUID STREET, LEFT

INTO THE EXISTING TAXI RANK IN CENTURION AND RETURN VIA THE SAME ROUTE IN REVERSE.

7.1.1.3 ALEXANDRA MAIN TAXI RANK @ 15TH AVENUE (Origin), CRAIGHALL PARK TEMPORARY ALLOCATED TAXI RANK (Destination) - GPCOJATA0316(1001KI1001KZ00051482)FROM ALEXANDRA MAIN TAXI RANK AT 15TH AVENUE, TURN RIGHT ROOSEVELT, RIGHT INTO WATT STREET,INTO PAN AFRICA TAXI RANK, LEFT INT 3RD STREET TURN RIGHT INTO WATT STREET, LEFT INTO PRETORIA MAIN ROAD, PROCEED TO LOUIS BOTHA AVENUE, TURN RIGHT INTO CORLETT DRIVE, TURN LEFT INTO OXFORD, TURN RIGHT INTO JELLICOE, TURN RIGHT INTO JAN SMUTS AVENUE, TURN LEFT INTO CORNRAD DRIVE, TURN LEFT INTO BARKSTON, TURN BACK AT THE PINEGORIE POST OFFICE INTO CORNARD DRIVE, TURN LEFT INTO JAN SMUTS AVENUE, TURN LEFT INTO RANDBURG TAXI MALL.

RETURN JOURNEY: RIGHT INTO JAN SMUTS, LEFT INTO BOMBAS STREET, LEFT INTO OXFORD ROAD, RIGHT INTO CORLETT DRIVE, LEFT INTO LOUIS BOTHA AVENUE, INTO MAIN PRETORIA ROAD, LEFT INTO WATT STREET VIA PAN AFRICA TAXI RANK, LEFT INTO 2ND STREET INTO SELBOURNE, LEFT INTO 12TH AVENUE, RIGHT INTO SELBOURNE NORTH, RIGHT INTO 15TH AVENUE, LEFT INTO SELBOURNE RIGHT INTO 18TH AVENUE, LEFT INTO ROOSEVELDT, VIA EASTBANK, VIA FAR EASTBANK, RIGHT INTO EASTBANK DRIVE, LEFT INTO SOUTH AFRICA, INTO TSUTSUMANI VILLAGE, TRAVEL BACK USING SAME ROUTE TO 15TH AVENUE TAXI RANK

- 7.1.1.3 ALEXANDRA MAIN TAXI RANK @ 15TH AVENUE (Origin), ALEXANDRA LOCAL OPERATIONS (Destination) -GPCOJATA0327(1001KI1001L900051483)FROM ALEXANDRA MAIN TAXI RANK AT 15TH AVENUE ALEXANDRA VIA THE FOLLOWING ROUTES TO PAN AFRICA: SELBOURNE STREET, INTO JOE NHLANHLA STREET, VASCO DA GAM, MALBORO, ROOSEVELT, EASTBANK, TSUTSUMANI VILLAGE AND LONDON ROAD, AND BACK INTO THE RANK AT 15TH AVENUE RANK, IN REVERSE.
- 7.1.1.3 ALEXANDRA MAIN TAXI RANK @ 15TH AVENUE (Origin), JOHANNESBURG TEMPORARY ALLOCATED TAXI RANK @ CNR ALBERT & DELVERS STREET (Destination) - GPCOJATA0324(1001KI1001L600051484)FROM ALEXANDRA MAIN TAXI RANK AT 15TH AVENUE, RIGHT INTO ROOSEVELDT STREET, RIGHT INTO WATT STREET INTO PAN AFRICA TAXI RANK, LEFT INTO 3RD STREET, RIGHT INTO WATT STREET, LEFT INTO MAIN PRETORIA ROAD, PROCEED TO LOUIS BOTHA AVENUE, PROCEED TO CLARENDON PLACE, PROCEED TO KLEIN STREET, PROCEED INTO VON WILLIEGH STREET, LEFT INTO JOHANNESBURG TEMPOARY ALLOCATED TAXI RANK @ CORNER OF ALBERT AND DELVERS STREET).

RETURN JOURNEY, WITH THE SAME ROUTE UP TO PAN AFRICA TAXI RANK, LEFT INTO 2ND STREET, PROCEED TO SELBOURNE STREET, LEFT INTO 12TH AVENUE, RIGHT INTO SELBOURNE NORTH, RIGHT INTO 15TH AVENUE, LEFT INTO SELBOURNE, RIGHT INTO 18TH AVENUE, LEFT INTO ROOSEVELDT VIA EASTBANK, FAR EASTBANK, RIGHT INTO FAR EASTBANK DRIVE, LEFT INTO SOUTH AFRICA CRESCENT IN TSUTSUMANI VILLAGE, BACK USING SAME ROUTE TO 15TH AVENUE TAXI RANK.

- 7.1.1.3 ALEXANDRA MAIN TAXI RANK @ 15TH AVENUE (Origin), RIET-GAT TAXI RANK (MABOPANE) (Destination) -GPCOJATA0301(1001KI1001KJ10051486)FROM ALEXANDRA MAIN TAXI RANK AT 15TH AVENUE, RIGHT INTO ROOSEVELT, INTO WATT STREET, VIA PAN AFRICA TAXI RANK, BACK TO INTO MAIN PRETORIA ROAD VIA HALFWAY HOUSE INTO OLD JOHANNESBURG ROAD VIA VALHALLA AND VOORTREKKER HOOGTE INTO POTGIETER STREET. TURN LEFT INTO BLOED STREET, TURN RIGHT INTO D.F MALAN DRIVE WEST, LEFT INTO R80, LEFT CURVE AND PROCEED STRAIGHT INTO R80, TURN RIGHT INTO MABOPANE STATION INTO RIET-GAT TAXI RANK, RETURN VIA THE SAME ROUTE IN REVERSE.
- 7.1.1.3 ALEXANDRA MAIN TAXI RANK @ 15TH AVENUE (Origin), BELLE OMBRE BUS AND TAXI TERMINUS (Destination) -GPCOJATA0302(1001KI1001KK10051487)FROM ALEXANDRA MAIN TAXI RANK AT 15TH AVENUE, TURN RIGHT INTO ROOSEVELDT STREET, INTO WATT STREET, VIA PAN AFRICA TAXI RANK, BACK INTO WATT STREET, TURN LEFT INTO MAIN PRETORIA ROAD VIA HALFWAY HOUSE, INTO OLD JOHANESSBURG ROAD VIA VALHALLA, VIA VOORTREKKER HOOGTE INTO POTGIETER STREET, TURN RIGHT INTO SCHUBART STREET, INTO BELLE OMBRE BUS AND TAXI TERMINUS, RETURN VIA SCHUBART STREET, TURN RIGHT INTO STRUBEN STREET, TURN RIGHT INTO POTGIETER STREET AND RETURN VIA THE SAME ROUTE IN REVERSE.
- 7.1.1.3 ALEXANDRA MAIN TAXI RANK @ 15TH AVENUE (Origin), DOORNFONEIN BUS AND TAXI TERMINALS (RANK) (Destination) - GPCOJATA0314(1001KI1001KX00051488)FROM ALEXANDRA MAIN TAXI RANK AT 15TH AVENUE, TURN RIGHT INTO ROOSEVELDT, RIGHT INTO WATT STREET, PROCEED TO PAN AFRICA TAXI RANK TURN LEFT INTO 3RD STREET, TURN RIGHT INTO WATT STREET, TURN LEFT INTO MAIN PRETORIA ROAD PROCEED INTO LOUIS BOTHA AVENUE, TURN LEFT INTO JOE SLOVO DRIVE, LEFT INTO ST ANDREWS STREET, TURN RIGHT INTO BUS AND TAXI TERMINALS IN DOORFONTEIN.

RETURN JOURNEY: TURN RIGHT INTO CHARLES STREET, BACK INTO JOE SLOVO, RETURN JOUNEY AS

DESCRIBED ABOVE IN REVERSE.

7.1.1.3 ALEXANDRA MAIN TAXI RANK @ 15TH AVENUE (Origin), SANDRINGHAM MAIN TAXI RANK (Destination) -GPCOJATA0312(1001KI1001KV00051489)FROM ALEXANDRA MAIN TAXI RANK AT 15TH AVENUE, TURN RIGHT INTO ROOSEVELDT, RIGHT INTO WATT STREET, TURN RIGHT INTO PAN AFRICA TAXI RANK, TURN RIGHT INTO 2ND STREET,TURN LEFT INTO JOHANNESBURG ROAD, PROCEED TO PRETORIA ROAD, LEFT INTO MODDERFONTEIN ROAD, PROCEED INTO GEORGE AVENUE, LEFT INTO ANNE STREET, INTO THE SANDRINGHAM MAIN TAXI RANK.

RETURN JOURNEY: SAME AS ROUTE VERIFIED BY KHUTHELE! (* TO BE COPIED AND PASTE)

- 7.1.1.3 ALEXANDRA MAIN TAXI RANK @ 15TH AVENUE (Origin), EDEN MALL MAIN TAXI RANK (EDENVALE) (Destination) - GPCOJATA0308(1001KI1001KQ00051490)FROM ALEXANDRA MAIN TAXI RANK AT 15TH AVENUE, TURN RIGHT INTO ROOSEVELDT, RIGHT INTO WATT STREET, VIA PAN AFRICA TAXI RANK. TURN RIGHT INTO 2NDSTREET, TURN LEFT INTO LONDON ROAD, RIGHT INTO CANNING AVENUE, PROCEED INTO MAIN ROAD, PROCEED INTO WORDSWORTH ROAD, LEFT INTO MODDERFONTEIN ROAD, RIGHT INTO M37 EDENVALE ROAD, LEFT INTO TERRACE ROAD, VIA SHAKA TAXI RANK, BACK INTO TERRACE ROAD, RIGHT INTO COLUMBUS STREET, PROCEED INTO FOUNTAIN ROAD, TURN LEFT INTO EDENVALE ROAD, OFF LOAD AND PICK UP AT EASTELEIGH TAXI RANK. PROCEED INTO EDENVALE ROAD, TURN LEFT INTO VOORTREKKER AVENUE, TURN LEFT INTO EDEN MALL TAXI RANK, TURN LEFT INTO THIRD STREET, RIGHT INTO VAN RIEBEECK AVENUE, IN RETURN USING THE SAME ROUTES INDICATED ABOVE.
- 7.1.1.3 ALEXANDRA MAIN TAXI RANK @ 15TH AVENUE (Origin), KILLARNEY TEMPORARY ALLOCATED TAXI RANK @KILLARNEY AVENUE AND 3RD STREET (Destination) - GPCOJATA0315(1001KI1001KY00051492)FROM ALEXANDRA MAIN TAXI RANK AT 15TH AVENUE, TURN RIGHT INTO ROOSEVELDT, RIGHT INTO WATT STREET, INTO PAN AFRICA TAXI RANK, LEFT INTO 3RD STREET, RIGHT INTO WATT STREET, LEFT INTO MAIN PRETORIA ROAD, PROCEED TO LOUIS BOTHA AVENUE, RIGHT INTO CORLETT DRIVE, LEFT INTO SCOTT STREET, PROCEED TO ATHOL OAKLANDS STREET, RIGHT INTO KRUGER STREEET, RIGHT INTO 17TH STREET, LEFT INTO CENTRE STREET, RIGHT INTO RIVIERA ROAD, LEFT INTO KILLARNEY AVENUE, INTO 3RD STREET AVENUE TAXI RANK.

RETURN JOURNEY: INTO 3TH STREET, INTO KILLARNEY AVENUE INTO 5TH STREET, BECOMES THE SAME AS ABOVE UP TO PAN AFRICA TAXI RANK. OFF-LOAD PASSENGERS THEN TURN LEFT IN 2ND STREET, RIGHT INTO SELBOURNE, LEFT INTO 12TH AVENUE, RIGHT INTO SELBOURNE NORTH, RIGHT INTO 15TH AVENUE, LEFT INTO SELBOURNE, RIGHT INTO 18TH AVENUE, LEFT INTO ROOSEVELDT, RIGHT INTO FAR EASTBANK DRIVE, LEFT INTO SA AVENUE, RIGHT INTO SA CRESCENT INTO TSUTSUNAMI VILLAGE AND RETURN TO 15TH AVENUE TAXI RANK.

7.1.1.3 JOHANNESBURG JACK MINCER TAXI RANK (Origin), QUEENS (Parktown Estate) (Destination) -GPCOJATA0341(1001YI135KIH00058476)FROM JOHANNESBURG PARK CENTRAL / JACK MINCER TAXI RANK, LOAD, TURN RIGHT INTO TWIST STREET, TURN LEFT INTO CLARENDON PLACE, TURN LEFT INTO BOUNDARY ROAD, TURN LEFT INTO RIDGE ROAD, TURN RIGHT INTO YORK STREET, PROCEED INTO JUBILEE STREET, TURN RIGHT INTO QUEENS STREET, PROCEED TO JOHANNESBURG HOSPITAL TAXI RANK, DROP OFF AND LOAD.

RETURN ROUTE

FROM JOHANNEBSURG HOSPITAL TAXI RANK, LOAD, TURN LEFT INTO JUBILEE STREET, PROCEED AND TURN LEFT INTO RIDGE ROAD, TURN RIGHT INTO BOUNDARY ROAD, TURN RIGHT INTO WILLIES ROAD, TURN LEFT INTO CLAIM STREET, TURN RIGHT INTO PLEIN STREET, PROCEED INTO JOHANNESBURG PARK CENTRAL TAXI RANK, DROP OFF AND LOAD.

7.1.1.4 JOHANNESBURG JACK MINCER TAXI RANK (Origin), Cresta Mall (Beyers Naude Street) (Destination) -GPCOJ(ATA)0348(1001YI1000EL00123462)FROM 15TH AVENUE TAXI RANK, LOAD, PROCEED INTO ROOSEVELT STREET, PROCEED INTO WATT STREET, PROCEED INTO PAN AFRICA TAXI RANK, PROCEED INTO OLD MAIN PRETORIA ROAD, PROCEED INTO LOUIS BOTHA AVENUE, TURN RIGHT INTO CORLETT DRIVE, TURN LEFT INTO OXFORD ROAD, TURN RIGHT INTO JILICOE DRIVE, TURN LEFT INTO JAN SMUTS AVENUE, TURN RIGHT INTO 7TH AVENUE, PROCEED PASS PARKHURST INTO TANA ROAD, TURN RIGHT INTO LINDEN ROAD, PROCEED INTO 3RD AVENUE, PROCEED AND PASS LINDEN, PROCEED INTO REPUBLIC ROAD, TURN LEFT INTO CRESTA SHOPPING CENTER PARKING AND RETURN

1) AOGPGP0110508 2) K.E MASHIMBYE 6405285627084		3) MINIBUS TAXI TYPE, 46 WINDSOR PLACE,
0		ALEXANDRA, 2090 ALEXANDRA TAXI ASSOCIATION
4) not available	New OL	5) 1 x 14 (Seating)

Gazette Number: GPGWR273(JHB)NEW APPL (30 Mar 2017)

7.1.) Proposed List of Routes

6)

7.1.1.) Minibus taxi-type service

7.1.1.1. ALEXANDRA MAIN TAXI RANK @ 15TH AVENUE (Origin), SANDTON MAIN TAXI RANK @ 5TH STREET (Destination) - GPCOJATA0331(1001KI1001KU00051436)FROM ALEXANDRA MAIN TAXI RANK @ 15TH AVENUE, TURN RIGHT INTO ROOSEVELDT, RIGHT INTO WATT STREET, INTO PAN AFRICA TAXI RANK, LEFT INTO 3RD STREET, TURN RIGHT INTO WATT STREET, LEFT INTO MAIN PRETORIA ROAD, TURN RIGHT ARKWRITE ROAD, PROCEED TO GRAYSTON DRIVE, TURN LEFT INTO KATHERINE STREET, TURN RIGHT INTO 5TH STREET TAXI RANK, LEFT INTO RIVONIA ROAD, TURN LEFT INTO WEST STREET, LEFT INTO GRAYSTON DRIVE, TURN RIGHT INTO 11TH AVENUE IN BENMORE, PROCEED INTO PARKMORE BUS TAXI TERMINALS, PROCEED TO PARKMORE GARDEN, TURN RIGHT INTO OLYMPIA AVENUE, PROCEED INTO CALORAIN DRIVE, TURN LEFT INTO BALLYCLARE DRIVE, RIGHT INTO RIVER CLUB SHOPPING CEBTRE, BACK INTO COLORANE DRIVE, LEFT INTO SUMMIT DRIVE, INTO BRYANSTON, TURN RIGHT INTO RIVERSIDE SHOPPING CENTRE, BACK INTO BRYNSTON DRIVE, INTO BRYNSTON SHOPPING CENTRE, BACK INTO BRYSTON DRIVE, INTO SUMMIT DIVE INTO MORNING SIDE SHOPPING CENTRE, LEFT INTO RIVONIA ROAD VI AMORNING SIDE MANOR, INO RIVONIA BOULEVARD, BACK TO RIVONIA ROAD, LEFT INTO 12TH AVENUE, INTO PETERVALE SHOPPING CETRE, BACK INTO RIVONIA ROAD, LEFT INTO WITKOPEN ROAD, TURN RIGHT INTO PAULSHOF, BACK INTO WITKOPEN ROAD, TURN LEFT IN WILLIAM NICOL INOT MONTECASINO BOULEVARD, BACK IN WILLIAM NICOL DRIVE, VIA SLOWNS SHOPPING CENTER, BACK INTO WILLIAM NICOL, LEFT INTO KING FISHER STREET, PROCEED INTO DOUGLAS SHOPPING CENTRE, BACK INTO WILLIAM NICOL, LEFT INTO FOURWAY SHOPPING CENTRE, BACK INTO WILLIAM NICOL VIA FOURWAYS GARDEN VIA LONEHILL SHOPPING CENTRE, BACK INTO MAIN ROAD, LEFT INTO WITKOPEN, LEFT INTO SUNNINGHILL BUSINESS PARK, TURN BACK WITH NANYUKA STREET INTO BOWLING STREET INTO GALOR MANOR, INTO GALOR MANOR SHOPPING CENTRE, LEFT INTO KELVIN DRIVE, INTO WOODMEAD SHOPPING CENTRE, LEFT INTO MAIN PRETORIA ROAD, INTO GIBSON DRIVE, INTO BARKLEY SHOPPING CENTRE, INTO KELVIN SHOPPING CENTRE, BACK INTO MAIN PRETORIA, INTO WOODLANDS DRIVE, LEFT INTO BOWLING STREET, INTO KRAMERVILLE CBD AREA, INTO CATHRINE STREET, **RIGHT INTO 5TH STREET TAXI RANK**

RETURN WITH THE SAME ROUTE AS ABOVE IN REVERSE

- 7.1.1.2. ALEXANDRA MAIN TAXI RANK @ 15TH AVENUE (Origin), REEDS SHOPPING CENTRE IN ROOIHUISKRAAL (Destination) - GPCOJATA0303(1001KI1001KL10051454)FROM ALEXANDRA MAIN TAXI RANK AT 15TH AVENUE, TURN RIGHT INTO ROOSEVELT, TURN LEFT INTO WATT STREET VIA PAN AFRICA TAXI RANK, BACK INTO WATT STREET, TURN RIGHT INTO MAIN PRETORIA ROAD, TURN LEFT INTO MALBORO AVENUE, TURN RIGHT INTO N1 NORTH, TURN LEFT INTO ROOI HUISKRAAL OFF RAMP (121) OLD JOHANNESBURG ROAD (R101), TURN LEFT INTO UITSIG AVENUE, TURN LEFT INTO ROOI HUISKRAAL AVENUE, THE REEDS MALL TAXI RANK AND RETURN VIA THE SAME ROUTE IN REVERSE.
- 7.1.1.3. MIDRAND MAIN TAXI RANK @ HALFWAY HOUSE (Origin), CENTURION TAXI RANK (Destination) -GPCOJATA0305(1001KN1001KT10051455)FROM HALFWAY TAXI RANK, RIGHT INTO OLD PRETORIA MAIN ROAD , RIGHT INTO BRAKFONTEIN ROAD, BACK INTO OLD JOHANNESBURG ROAD (R101), RIGHT INTO ROOIHUISKRAAL AVENUE INTO SHOPPING CENTRE , BACK INTO OLD JOHANNESBURG ROAD, RIGHT INTO SAREL BAARD STREET (M25), DROP OFF AND PICK UP AT VICKI DRIVE (CICULAR), BACK INTO SAREL STREET (M25), RIGHT INTO OLD JOHANNESBURG ROAD (R101), RIGHT INTO LENCHEN-AVENUE, PROCCED INTO LENCHEN-AVENUE NORTH, PROCEED INTO SUID STREET, LEFT INTO THE BUS AND TAXI TERMINAL IN CENTURION AND RETURN VIA THE SAME ROUTE IN REVERSE.
- 7.1.1.4. JOHANNESBURG PARK CENTRAL TAXI RANK/JACK MINCER (Origin), LIMBRO PARK BUSINESS CENTRE TEMPORARY ALLOCATED TAXI RANK (Destination) - GPCOJATA0332(1001KS1001KW00051456)FROM JCK MINCER PARK CENTRAL TAXI RANK, TURN LEFT INTO TWIST, TURN RIGHT INTO CLARANDON PLACE, PROCEED INTO LOUI BOTHA AVE, TURN RIGHT INTO HATHON STREET, TURNLEFT INTO JOSEPH STREET, TURN RIGHT INTO ATHOL, TURN LEFT INTO JHB ROAD, TURN LEFT MODDERFONTEIN ROAD, TURN LEFT WORDSWORTH STREET, TURN RIGHT INTO SHAKESPEAR STREET,
- 7.1.1.5. JOHANNESBURG PARK CENTRAL TAXI RANK/JACK MINCER (Origin), RANDBURG MAIN TAXI RANK @ HOMESTEAD ROAD (Destination) - GPCOJATA0325(1001KS1001L700051457)FROM JOHANNESBURG PARK CENTRAL TAXI RANK, LEFT INTO TWIST STREET PROCEED INTO EMPIRE ROAD, RIGHT INTO JAN SMUTS AVENUE, LEFT INTO RANDBURG TAXI RANK (OFF-LOAD), BACK INTO JAN SMUTS, RIGHT INTO HENDRICK

VERWOERD DRIVE, LEFT INTO HOMESTEAD TAXI RANK (OFF-LOAD), BACK INTO HENDRICK VERWOERD INTO MAIN ROAD, TURN LEFT INTO WILLIAM NICOL, INTO SLOWNS SHOPPING CENTRE, BACK INTO WILLIAM NICOL, RIGHT INTO PETER PLACE, INTO HOMESTEAD TAXI RANK. RETURN WITH THE SAME ROUTE AS ABOVE

- 7.1.1.6. JOHANNESBURG PARK CENTRAL TAXI RANK/JACK MINCER (Origin), SANDTON MAIN TAXI RANK @ 5TH STREET (Destination) - GPCOJATA0329(1001KS1001KU00051458)FROM JOHANNESBURG PARK CENTRAL TAXI RANK, LEFT INTO TWIST STREET, RIGHT CLARENDON PLACE, PROCEED TO LOUIS BOTHA, LEFT HOUGHTON DRIVE, PROCEED TO JOE SLOVO DRIVE TURN INTO RIGHT 2ND STREET, LEFT INTO WEST STREET, PROCEED INTO CENTRAL STREET, RIGHT INTO KRUGER STREET, LEFT INTO ATHOL OAKLANDS, VIA BERNAM, LEFT INTO CORLETT DRIVE, RIGHT INTO RUDD, VIA ILLOVO, INTO RIVONIA ROAD, LEFT INTO WITKOPPEN, INTO CAMBRIDGE ROAD IN PETERVALE. BACK TO SANDTON MAIN TAXI RANK AT 5TH STREET AND BACK IN THE SAME ROUTE IN REVERSE.
- 7.1.1.7. JOHANNESBURG PARK CENTRAL TAXI RANK/JACK MINCER (Origin), CENTURION TAXI RANK (Destination) -GPCOJATA0310(1001KS1001KT10051459)FROM JOHANNESBURG PARK CENTRAL TAXI RANK, LEFT INTO TWIST STREET, TURN RIGHT CLARENDON PLACE, PROCEED INTO LOUIS BOTHA AVENUE, LEFT INTO HOUGHTON DRIVE, PROCEED TO JOE SLOVO DRIVE PROCEED INTO N1 NORTH, RIGHT INTO OLIFANTSFONTEIN OFF RAMP, LEFT INTO OLD PRETORIA ROAD, RIGHT BRAKFONTEIN ROAD, PROCEED INTO HIGHVELD CBD AREA, BACK INTO OLD PRETORIA ROAD, BACK INTO OLD JOHANESSBURG ROAD,RIGHT INTO ROOIHUIS KRAAL AVE INTO THE SHOPPING COMPLEX, BACK INTO OLD JOHANNESSBURG ROAD R101, RIGHT INTO SAREL BAAND STREET, M25,PROCEED VICKI DRIVE (CICULAR), SAREL STREET (M25),RIGHT INTO OLD JOHANESSBURG ROAD, (R101), RIGHT INTO LENCHEN AVENUE, NORTH, SUID STREET, TO CENTURION EXISTING TAXI RANK AND RETURN VIA THE SAME ROUTE.
- 7.1.1.8. JOHANNESBURG PARK CENTRAL TAXI RANK/JACK MINCER (Origin), WATERFRONT/AVENTURA GOLF MAIN TAXI RANK (Destination) - GPCOJATA0318(1001KS1001L100051460)FROM JOHANNESBURG PARK CENTRAL TAXI RANK, LEFT INTO TWIST, PROCEED TO CLAREDON PLACE, PROCEED TO EMPIRE ROAD, RIGHT INTO JAN SMUTS, LEFT INTO REPUBLIC ROAD, LEFT INTO WATER FRONT SHOPPING CENTRE (AVENTURA GOLF MAIN TAXI RANK).

RETURN: THE SAME ROUTE IN REVERSE UP TO EMPIRE ROAD, RIGHT INTO CLAREDON PLACE, RIGHT INTO CLAIM STREET, RIGHT INTO PLEIN STREETINTO JACK MINCER TAXI RANK

7.1.1.9. JOHANNESBURG PARK CENTRAL TAXI RANK/JACK MINCER (Origin), BRYANSTON TEMPORARY ALLOCATED TAXI RANK (Destination) - GPCOJATA0317(1001KS1001L000051461)FROM JOHANNESBURG PARK CENTRAL TAXI RANK, TURN LEFT INTO TWIST STREET, INTO EMPIRE ROAD, RIGHT INTO JAN SMUTS AVENUE, RIGHT INTO WILLIAM NICOL HIGHWAY, INTO BRYANSTON SHOPPING CENTRE TEMPORARY ALLOCATED TAXI RANK AT CORNER HOBART ROAD AND WILLIAM NICOL HIGHWAY.

RETURN: INTO WILLIAM NICOL, VIA SILOWNS BACK INT WILLIAM NICOL, INTO JAN SMUTS, LEFT INTO EMPIRE, RIGHT INTO CLAIM STREET, AND RIGHT INTO PLEIN STREET INTO PARK CENTRAL.

- 7.1.1.1 JOHANNESBURG PARK CENTRAL TAXI RANK/JACK MINCER (Origin), LIMBRO PARK BUSINESS CENTRE TEMPORARY ALLOCATED TAXI RANK (Destination) - GPCOJATA0313(1001KS1001KW00051462)FROM JOHANNESBURG PARK CENTRAL TAXI RANK, TURN RIGHT INTO TWIST, CLAREDON PLACE, LOUIS BOTHA AVENUE, RIGHT INTO DUNNATOR, HATHORN, LEFT VILJOEN, JOSEPH AVENUE, ATHOL, JOHANESSBURG ROAD. LEFT INTO 2ND STREET, CORLET DRIVE, VAN DER LINDE, CANNING ROAD, MAIN ROAD, SHAKESPEARE ROAD, RIGHT VICTORIA ROAD, LEFT INTO SHERDIDAN ROAD, RIGHT INTO LONDON ROAD, LEFT INTO 1ST ROAD, LEFT INTO 2ND AVENUE, RIGHT INTO 3RD ROAD, LEFT INTO MALBORO ROAD, RIGHT INTO LIMBRO PARK BUSINESS CENTRE TEMPORARY ALLOCATED TAXI RANK AND RETURN WITH THE SAME ROUTE IN REVERSE.
- 7.1.1.1 JOHANNESBURG PARK CENTRAL TAXI RANK/JACK MINCER (Origin), MIDRAND MAIN TAXI RANK @ HALFWAY HOUSE (Destination) - GPCOJATA0339(1001KS1001KN00051463)FROM JOHANNESBURG PARK CENTRAL TAXI RANK/ JACK MINCER IN NOORD STREET INTO TWIST STREET, INTO CLARENDON PLACE, INTO LOUIS BOTHA AVENUE, INTO HOUGHTON DRIVE, INTO N1 NORTH. RIGHT MALBORO DRIVE, LEFT INTO MAIN PRETORIA ROAD VIA KELVIN, RIGHT INTO GIBSON DRIVE, INTO BUCCLEUCH SHOPPING CENTRE, BACK INTO MAIN PRETORIA ROAD, RIGHT INTO WOODMEAD DRIVE, RIGHT INTO WOODMEAD SHOPPING CENTRE (OFF-LOAD & PICK-UP PASSENGERS), BACK INTO WOODMEAD DRIVE, TURN RIGHT INTO R564, WOODMEAD NORTH, TURN LEFT INTO MAIN PRETORIA ROAD, TURN LEFT INTO ALLANDALE DRIVE, TURN RIGHT INTO BEKKER STREET, INTO WATERFALL PARK (OFF-LOAD & PICK-UP PASSENGERS), PROCEED INTO VORNA VALLEY SHOPPING

CENTRE, BACK INTO LEVER ROAD, PROCEED TO HALFWAY SHOPPING CENTRE, BACK TO LEVER ROAD, INTO MIDWAY SHOPPING CENTRE, PROCEED TO SUPER SPAR SHOPPING CENTRE, PROCEED TO CARLSWALD SURBURB, BACK INTO LEVER ROAD, PROCEED TO MIDWAY SHOPPING CENTRE, PROCEED INTO VODA WORLD, THEN PROCEED TO NOORDWYK SHOPPING CENTRE, BACK INTO LEVER ROAD, INTO LE ROUX AVE, VIA CENETARY CENTRE, INTO GRAND CENTRAL (OFF-LOAD & PICK UP PASSENGERS), BACK INTO RICHARDS AVENUE, VIA GALLAGER ESTATE, TURN INTO MAIN PRETORIA ROAD, INTO HALFWAY HOUSE TAXI RANK, TURN RIGHT INTO MAIN PRETORIA ROAD VIA CROWTHRONE, BACK INTO MAIN PRETORIA ROAD, INTO COOPERATES PARK NORTH, TURN RIGHT INTO SAMRAND PARK, TURN LEFT INTO OLIEVENHOUTBOSCH VIA KOSMOSDAL INDUSTRY (PICK UP & OFF-LOAD), INTO SAMRAND INDUSTRIAL AREA, BACK WITH THE SAME ROUTE TO JOHANNESBURG IN REVERSE.

- 7.1.1.1 JOHANNESBURG PARK CENTRAL TAXI RANK/JACK MINCER (Origin), NORWOOD BUS AND TAXI TERMINAL AT ATHOL AND HAMLIN STREET (Destination) - GPCOJATA0321(1001KS1001L300051464)FROM JOHANNESBURG PARK CENTRAL TAXI RANK/ JACK MINCER TAXI RANK, LEFT INTO TWIST STREET, INTO CLAREDON PLACE, LOUIS BOTHA, TURN LEFT INTO OSBORN DRIVE, TURN RIGHT INTO GRANT AVENUE, PROCEED INTO 6TH AVENUE, TURN RIGHT INTO NORWOOD SHOPPING CENTRE, BACK INTO 6TH AVENUE, TURN RIGHT INTO HAMLIN EXTENSION, TURN INTO BUS AND TAXI TERMINAL AT ATHOL ROAD, BACK INTO HAMLIN STREET, TURN RIGHT INTO SCOTTS STREET (OFF-LOAD & PICK UP PASSENGERS), BACK INTO HAMLIN STREET, INTO BUS & TAXI TERMINAL AND RETURN VIA THE SAME ROUTE IN REVERSE.
- 7.1.1.1 JOHANNESBURG PARK CENTRAL TAXI RANK/JACK MINCER (Origin), MODDERFONTEIN BUS AND TAXI TERMINUS (Destination) - GPCOJATA0322(1001KS1001L400051465)FROM JOHANNESBURG PARK CENTRAL TAXI RANK/ JACK MINCER, TURN LEFT INTO TWIST STREET AND TURN RIGHT INTO CLARENDON PLACE JOINING LOUIS BOTHA AVENUE. PROCEEDING TO ORANGE GROVE AND RIGHT INTO DUNNATOR STREET, LEFT INTO HATHORN STREET STRAIGHT INTO GEORGE AVENUE AND RIGHT INTO CLUB STREET, RIGHT INTO 8TH AVENUE, RIGHT INTO 4TH STREET, TURN LEFT INTO VAN RIEBEECK IN EDENVALE AND PROCEED WITH VAN RIEBEECK STREET, TURN RIGHT INTO GREENSTONE SHOPPING CENTRE, BACK INTO EDENVALE ROAD THEN PROCEED LONGMEADOW BUSSINESS PARK (OFF-LOAD AND LOAD PASSENGERS AT EAST CIRCLE), TURN LEFT INTO MODDERFONTEIN ROAD, (R25), CURVE LEFT INTO JOHANNESBURG ROAD, PROCEEDING INTO CANRENARY STREET, LEFT HIGH STREET, LEFT AGAIN INTO BLOEMFONTEIN AVENUE, UP TO MODDERFONTEIN BUS AND TAXI TERMINUS.

RETURN JOURNEY: BACK INTO BLOEFONTEIN AVENUE, INTO GEORGE STREET, RIGHT INTO MODDERFONTEIN ROAD (R25) CIRCLE, INTO FOUNDERS VIEW BUSINESS INDUSTRY, BACK INTO MODDERFONTEIN ROAD (R25) INTO THE SAME ROUTE DESCRIBED ABOVE TO JOHANNESBURG.

7.1.1.1 JOHANNESBURG PARK CENTRAL TAXI RANK/JACK MINCER (Origin), FOURWAYS SHOPPING CENTRE MAIN TAXI RANK (Destination) - GPCOJATA0338(1001KS1001LE00051466)FROM JOHANNESBURG PARK CENTRAL TAXI RANK/ JACK MINCER, TURN LEFT INTO TWIST STREET, TURN RIGHT INTO CLAREDON PLACE, PROCEED TO LOUIS BOTHA AVENUE, TURN LEFT INTO HOUGHTON DRIVE, PROCEED TO JOE SLOVO DRIVE, INTO N1 NORTH , PROCEED TO BEN SCHOEMAN INTO ROODEPOORT HIGHWAY, TURN LEFT R511 WILLIAM NICOL DRIVE, TURN SLOWNS SHOPPING CENTER, BACK INTO WILLIAM NICOL, LEFT INTO KING FISCHER STREET, INTO DOUGLASDALE SHOPPING CENTRE, BACK INTO WILLIAM NICOL, TURN RIGHT INTO MONTE CASINO BULARVARD, INTO TAXI RANK AT MONTE CASINO (OFF-LOADING & PICK UP PASSENGERS), TURN LEFT INTO WITTENKOPEN ROAD, RIGHT INTO PINELOPE STREET, INTO FOURWAYS CROSSING SHOPPING CENTRE, LEFT INTO WILLIAM NICOL, INTO GRAIGAVON STREET, INTO FOURWAY SHOPPING CENTRE (OFF-LOADING PASSENGERS), PROCEED TO ROOS STREET, TURN RIGHT INTO URANIUM STREET, RIGHT INTO LONEHILL BULAVARD INTO LONHILLE SHOPPING CENTRE, INTO TAXI LOADING BAY,

RETURN JOURNEY:

TURN RIGHT INTO LONEHILLE BOULEVARD, TURN LEFT INTO MAIN ROAD LEFT INTO ZINNIA ROAD INTO CASTLE KAYALAMI. BACK INTO MAIN ROAD. TURN RIGHT INTO WITKOPPEN ROAD, RIGHT INTO WILLIAM NICOL, AND LEFT INTO GRAIGAVON INTO FOURWAYS TAXI RANK. BACK TO JOHANNESBURG USING THE SAME ROUTE.

7.1.1.1 JOHANNESBURG PARK CENTRAL TAXI RANK/JACK MINCER (Origin), SANDTON MAIN TAXI RANK @ 5TH STREET (Destination) - GPCOJATA0328(1001KS1001KU00051467)FROM JOHANNESBURG PARK CENTRAL TAXI RANK/ JACK MINCER, TURN LEFT INTO TWIST, TURN RIGHT INTO CLARENDEN PLACE, PROCEED TO LOUIS BOTHA AVENUE, LEFT INTO HOUGHTON DRIVE INTO JOE SLOVO DRIVE, TURN RIGHT INTO NEWTON ROAD, TURN LEFT WEST STREET, PROCEED STRAIGHT INTO CENTRAL STREET. TURN RIGHT INTO PRETORIA STREET VIA OAKLANDS, LEFT INTO KRUGER STREET, TURN LEFT INTO ATHOL OAKLANDS ROADS VIA

BERNAM, TURN LEFT INTO CENTRAL AVENUE, TURN RIGHT INTO RIVONIA ROAD. LEFT INTO SANDTON TAXI RANK, BACK INTO RIVONIA ROAD, TURN LEFT INTO GRAYSTON DRIVE, TURN RIGHT INTO 11TH STREET IN BENMORE. VIA PARKMORE BUS AND TAXI TERMINAL, PROCEED TO PARKMORE GARDERNS, TURN RIGHT INTO OLYMPIA AVENUE, PROCEED INTO COLERAINE DRIVE TURN LEFT INTO BALLYCLARE DRIVE, RIGHT INTO RIVER CLUB SHOPPING CETRE, LFET INTO COLERAINE DRIVE, TURN LEFT INTO SUMMIT DRIVE, RIGHT INTO RIVER CLUB SHOPPING CETRE, LFET INTO COLERAINE DRIVE, TURN LEFT INTO SUMMIT DRIVE INTO RIVERSIDE SHOPING CENTRE, BACK INTO BRYNSTON DRIVE, BACK INTO SUMMIT DRIVE VIA MORNING SHOPPING CENTRE, PROCEED TO MORNING SIDE MANOR, BACK INTO RIVONIA ROAD, RIGHT INTO RIVONIA BOULERVARD, LEFT INTO 12TH STREET, PETER VALE BACK INTO RIVONIA ROAD, LEFT INTO WITKOPEN, R564, LEFT INTO CAMBRIDGE BUSINESS PARK, INTO CAMBRIDGE ROAD INTO PETER VALE, TURN RIGHT INTO PAULSHOF PROCEED TO UMHLANGA AVENUE, LEFT INTO WITKOPEN ROAD(R564), LEFT INTO RIVONIA ROAD, PROCEED TO LEEUKOP GOLF COURSE.RETURN TO LEEUKOP ROAD INTO THE SHOPPING CENTER, INTO RIVONIA ROAD, LEFT INTO WITKOPEN, LEFT INTO NANYUKI ROAD INTO THE SHOPPING CENTER, BACK INTO NANYUKI ROAD INTO BOLLING AVENUE, INTO GALOR MANOR, RIGHT INTO GALOR MANOR SHOPPING CENTER, BACK INTO BOLLING ROAD, STRAIGHT INTO KRAMER VILLE CBD AREA, PROCEED TO CATHRINE STREET, INTO 5TH STREET TAXI RANK IN SANDTON.

7.1.1.1 JOHANNESBURG PARK CENTRAL TAXI RANK/JACK MINCER (Origin), JABULA MAIN TAXI RANK IN EDENVALE (Destination) - GPCOJATA0334(1001KS1001LB10051468)FROM JOHNNESBURG PARK CENTRAL TAXI RANK, TURN LEFT INTO TWIST STREET, TURN RIGHT INTO CLARENDON PLACE, PROCEED TO LOUIS BOTHA, TURN RIGHT INTO 7TH STR, LEFT INTO 9TH, RIGHT INTO 8TH AVENUE, PROCEED TO CLUB STR PROCEED INTO LINKSFIELD ROAD VIA GLENDOWER, INTO 8TH AVENUE, RIGHT INTO 4TH STREET, RIGHT INTO VAN RIEBECK AVENUE (OFF-LOAD AT EDENMALL RANK) BACK INTO VAN RIEBECK STREET (OFF-LOADING AT EASTLEIGH), BACK INTO EDENVALE ROAD, RIGHT INTO GREENSTONE SHOPPING CENTRE, BACK INTO EDENVALE ROAD INTO LONG MEADOW CIRCLE, BACK INTO EDENVALE ROAD, INTO VAN RIEBECK STREET, RIGHT INTO 7TH STREET, PROCEED INTO JABULA TAXI RANK IN EDENVALE.

RETURN: FROM 7TH STREET, TURN RIGHT INTO POTGIETER STREET, USING THE SAME ROUTE AS ABOVE IN REVERSE.

- 7.1.1.1 MIDRAND MAIN TAXI RANK @ HALFWAY HOUSE (Origin), BELLE OMBRE BUS AND TAXI TERMINUS (Destination) -GPCOJATA0307(1001KN1001KK10051469)FROM MIDRAND MAIN TAXI RANK, TURN RIGHT INTO MAIN STREET, TURN RIGHT INTO PRETORIA MAIN ROAD, TURN RIGHT INTO BRAKFONTEIN ROAD, PROCEED TO HIGHVELD CBD AREA, BACK INTO OLD JOHANNESBURG ROAD, TURN RIGHT INTO ROOIHUISKRAAL INTO THE SHOPPING COMPLEX, BACK INTO OLD JOHANNESBURG ROAD, VIA VALHALLA, PROCEED TO VOORTREKKER HOOGTE, INTO POTGIETER STREET, INTO BELLE OMBRE TAXI AND BUS TERMINALS. RETURN JOURNEY INTO SCHUBART STREET INTO THE SAME ROUTE DESCRIBED ABOVE.
- 7.1.1.1 MIDRAND MAIN TAXI RANK @ HALFWAY HOUSE (Origin), RIET-GAT TAXI RANK (MABOPANE) (Destination) -GPCOJATA0333(1001KN1001KJ10051470)FROM MIDRAND TAXI RANK, LOAD, TURN RIGHT INTO SOUTH STREET, tURN RIGHT INTO OLD PRETORIA MAIN ROAD, PROCEED STRAIGHT INTO VALLALA VOORTREKKER HOOGTER, PROCEED STRAIGHT INTO POTGIETER STREET, TURN LEFT BLOED STREET, TURN RIGHT INTO DF MALAN DRIVE WEST, TURN LEFT INTO R80 (MABOPANE HIGHWAY), PROCEED AND TURN LEFT INTO MABOPANE STATION REITGAT TAXI RANK, DROP OFF AND LOAD
- 7.1.1.1 RANDBURG MALL TAXI RANK @ JAN SMUTS & HENDRICK VERWOERD DRIVE (Origin), JOHANNESBURG PARK CENTRAL TAXI RANK/JACK MINCER (Destination) - GPCOJATA0340(1001L81001KS00051471)FROM RANDBURG MALL TAXI RANK AT JAN SMUTS AND HENDRICK VERWOERD AVENUES, TURN RIGHT INTO JAN SMUTS AVENUE, LEFT INTO WELLS AVENUE, PROCEED INTO MAIN AVENUE, RIGHT INTO 4TH AVENUE, PROCEED INTO 7TH AVENUE, LEFT INTO NEW TOWN AVENUE, VIA KILLARNEY, RIGHT INTO JOE SLOVO DRIVE, PROCEED INTO HOUGHTON DRIVE, RIGHT INTO LOUIS BOTHA AVENUE, TURN LEFT INTO CLAIM STREET, TURN RIGHT INTO PLEIN STREET INTO JACK MINCER/PARK CENTRAL TAXI RANK.

RETURN JOURNEY: LEFT INTO TWIST STREET, RIGHT INTO CLAREDON PLACE, THEN FOLLOW THE ROUTE AS ABOVE.

7.1.1.2 SANDTON MAIN TAXI RANK @ 5TH STREET (Origin), BELLE OMBRE BUS AND TAXI TERMINUS (Destination) -GPCOJATA0311(1001KU1001KK10051472)FROM SANDTON MAIN TAXI RANK AT 5TH STREET, INTO KATHRINE STREET TURN RIGHT INTO MARLBORO DRIVE, TURN LEFT INTO N1 NORTH PROCEED INTO POTGIETER STREET, INTO BELLE OMBRE TAXI AND BUS AND TERMINALS.

RETURN JOURNEY : INTO SCHUBART AND INTO N1 NO SOUTH, TURN LEFT INTO ROODEPOORT HIGHWAY, TURN LEFT INTO RIVONIA OFF-RAMP INTO RIVONIA ROAD VIA RIVONIA MORNING SIDE , TURN RIGHT INTO SANDTON TAXI RANK.

7.1.1.2 ALEXANDRA MAIN TAXI RANK @ 15TH AVENUE (Origin), EASTGATE MAIN TAXI RANK @ THE SHOPPING CENTRE (Destination) - GPCOJATA0336(1001KI1001LD10051473)STARTING FROM ALEXANDRA MAIN TAXI RANK AT 15TH AVENUE TAXI RANK, TURN RIGHT INTO ROOSEVELDT, RIGHT INTO WATT STREET, INTO PAN AFRICA TAXI RANK, LEFT INTO 3RD STREET, RIGHT INTO WATT STREET, LEFT INTO MAIN PRETORIA ROAD, PROCEED TO LOUIS BOTHA AVENUE, LEFT INTO ATHOL AVENUE, PROCEED LEFT INTO FREDERICK STREET. PROCEED INTO FRIEDLAND AVENUE, INTO QUEENS STREET, LEFT INTO CUMBERLAND ROAD, PROCEED INTO BRADFORD ROAD, LEFT INTO EASTGATE TAXI RANK. (OFFLOAD AND PICK-UP PASSENGERS). RETURN INTO CUMBERLAND ROAD, LEFT INTO BEDFORDVIEW SHOPPING COMPLEX, BACK INTO CUMBERLAND ROAD, LEFT INTO KITCHENER AVENUE THROUGH TO MARATHON STREET, RIGHT INTO JULES STREET, TURN LEFT INTO 1ST STREET JOIN MAIN REEF ROAD, LEFT INTO LOWER GERMISTON ROAD, BACK TO MAIN REEF ROAD, USING THE SAME ROUTES UP TO EASTGATE TAXI RANK.

RETURN JOURNEY: USING THE SAME ROUTE TO PAN AFRICA TAXI RANK, LEFT INTO 2ND STREET, PROCEED TO SELBOURNE, LEFT INTO 12TH AVENUE, RIGHT INTO SELBOURNE NORTH, RIGHT INTO 15TH AVENUE, LEFT INTO SELBOURNE, RIGHT INTO 18TH AVENUE VIA EASTBANK, VIA FAR EASTBANK, RIGHT INTO FAR EASTBANK DRIVE, LEFT INTO SA AVENUE, PROCEED TO SA CRESCENT INTO TSUTSUMANI VILLAGE, BACK INTO TAXI RANK @ 15TH AVENUE

7.1.1.2 ALEXANDRA MAIN TAXI RANK @ 15TH AVENUE (Origin), RANDBURG MAIN TAXI RANK @ HOMESTEAD AND HENDRICK VERWOERD DRIVE (Destination) - GPCOJATA0330(1001KI1001LA00051474)FROM 15TH AVENUE TAXI RANK, TURN RIGHT INTO ROOSEVELT, TURN RIGHT WATT STREET, INTO PAN AFRICA TAXI RANK, LEFT INTO 3RD STREET, RIGHT INTO WATT, LEFT INTO MAIN PRETORIA ROAD, TURN RIGHT ARKWRIGHT ROAD, PROCEED INTO KATHRINE STREET, PROCEED TO GRAYSTON DRIVE, TURN RIGHT INTO SANDTON DRIVE, TURN RIGHT INTO WILLIAM NICO, TURN LEFT REPUBLIC ROAD, TURN RIGHT JAN SMUTS AVENUE, LEFT INTO RANDBURG MALL TAXI RANK(OFF-LOAD & PICK- UP), LEFT INTO JAN SMUTS AVENUE, RIGHT INTO HENDRICK VERWOERD DRIVE, LEFT INTO HOMESTEAD TAXI RANK

RETURN: TURN LEFT INTO HENDRIK VERWORED DRIVE, RIGHT INTO PETER PLACE, LEFT INTO THE SHOPPING CENTER, RETURN TO HENDRIK VERWOERD DRIVE, LEFT INTO JAN SMUTS, RIGHT INTO RANBURG MALL TAXI RANK, PICK-UP, TRAVEL BACK WITH THE SAME ROUTE AS ABOVE.

7.1.1.2 ALEXANDRA MAIN TAXI RANK @ 15TH AVENUE (Origin), MIDRAND MAIN TAXI RANK @ HALFWAY HOUSE (Destination) - GPCOJATA0337(1001KI1001KN00051475)FROM ALEXANDRA MAIN TAXI RANK @ 15TH AVENUE, RIGHT INTO ROOSEVELDT STREET, RIGHT INTO WATT STREET, INTO PAN AFRICA TAXI RANK, LEFT INTO 3RD STREET, RIGHT INTO WATT STREET, RIGHT INTO PRETORIA MAIN ROAD, VIA KELVIN, LEFT INTO ALLANDALE ROAD, RIGHT INTO PRETORIA MAIN ROAD, RIGHT INTO MAIN STREET AT MIDRAND MAIN TAXI RANK (OFF-LOAD), BACK TO MAIN STREET, RIGHT INTO OLD PRETORIA ROAD, RIGHT INTO GRAND CENTRAL (OFF-LOAD), BACK TO MAIN STREET, RIGHT INTO OLD PRETORIA ROAD, RIGHT INTO GRAND CENTRAL (OFF-LOAD PASSENGERS), BACK TO PRETORIA MAIN ROAD, LEFT INTO COOPERATE PARK, BACK TO MAIN PRETORIA ROAD, INTO COOPERATE PARK NORTH, RETURN TO MAIN PRETORIA ROAD, RIGHT INTO OLIFANTS ROAD, LEFT INTO LEVER ROAD IN NOORDWYK, LEFT INTO VODA WORLD, LEFT INTO LE ROUX AVENUE, PROCEED TO CRESWALD STREET, PROCEED TO MIDWAY SHOPPING CENTRE, PROCEED VORNA VALLEY, BACK TO LEVER ROAD, INTO LE ROUX TO HALFWAY HOUSE MAIN TAXI RANK IN MIDRAND.

RETURN JOURNEY: AS DESCRIBED ABOVE IN REVERSE.

7.1.1.2 ALEXANDRA MAIN TAXI RANK @ 15TH AVENUE (Origin), JOHANNESBURG PARK CENTRAL TAXI RANK/JACK MINCER (Destination) - GPCOJATA0326(1001KI1001KS00051476)FROM ALEXANDRA MAIN TAXI RANK @ 15TH AVENUE, RIGHT INTO ROOSEVELDT, RIGHT INTO WATT STREET INTO PAN AFRICA TAXI RANK, LEFT INTO 3RD STREET, RIGHT INTO WATT STREET, LEFT INTO MAIN PRETORIA ROAD PROCEED INTO LOUIS BOTHA AVENUE VIA BALFOUR SHOPPING CENTRE VIA ORANGE GROVE VIA YEOVILLE PROCEED TO CLAREDON PLACE PROCEED TO KLEIN STREET, LEFT INTO BREE STREET, LEFT INTO TWIST STREET INTO JACK MINCER/PARK CENTRAL TAXI RANK.

RETURN JOURNEY: TURN LEFT INTO TWIST INTO CLAREDON PLACE THEN USE THE SAME ROUTE AS ABOVE.

ALTERNATIVE RETURN JOURNEY:

FROM JACK MINCER, LEFT INTO TWIST, TURN RIGHT INTO CLAREDON PLACE, PROCEED TO LOUIS BOTHA, TURN LEFT INTO HOUGHTON DRIVE, PROCEED TO JOE SLOVO DRIVE, RIGHT INTO N1 SOUTH INTO N1 NORTH, OFF-RAMP INTO GREYSTON DRIVE, TURN RIGHT INTO GREYSTON DRIVE, PROCEED TO RAUTENBACH STREET, LEFT INTO FOX STREET, RIGHT INTO THORA CRESENT, LEFT MAIN PRETORIA ROAD, RIGHT INTO 4TH STREET IN MALBORO, RIGHT INTO 1ST AVENUE, LEFT INTO VASCO DA GAMA, RIGHT INTO 16TH AVENUE, RIGHT INTO SELBOURNE STREET INTO 15 TH AVENUE MAIN TAXI RANK. 7.1.1.2 ALEXANDRA MAIN TAXI RANK @ 15TH AVENUE (Origin), DENVER BUS AND TAXI TERMINUS @ MAIN REEF ROAD (Destination) - GPCOJATA0335(1001KI1001LC10051477)FROM ALEXANDRA MAIN TAXI RANK @ 15TH AVENUE, TURN RIGHT INTO ROOSEVELDT STREET, RIGHT INTO WATT STREET, INTO PAN AFRICA TAXI RANK, LEFT INTO 3RD STREET, RIGHT INTO WATT STREET, INTO MAIN PRETORIA ROAD, PROCEED TO LOUIS BOTHA, TURN , LEFT INTO ACORN AVENUE, LEFT INTO ST PETER ROAD, PROCEED TO BEZUIDENHOUT STREET, PROCEED ECKSTEIN STREET, PROCEED INNES STREET, PROCEED INTO OBSERVATORY AVENUE, JOINING THE CURVE, 5TH STREET, INTO KITCHENER AVENUE, PROCEED TO MARATHON STREET, RIGHT INTO JULES STREET, THEN LEFT INTO 1ST STREET, PROCEED INTO MAIN REEF IN DENVER PROCEED THROUGH TO LOWER GERMISTON(OFF-LOAD AND PICK-UP)

RETURN: USE SAME ROAD UNTIL PAN AFRICA TAXI RANK, LEFT INTO 2ND STREET, PROCEED INTO SELBOURNE, LEFT TO 12TH AVENUE, RIGHT INTO SELBOURNE NORTH, RIGHT INTO 15TH AVENUE, LEFT INTO SELBOURNE, RIGHT TO 18TH AVENUE, LEFT TO ROOSEVELDT VIA EASTBANK, VIA FAR EASTBANK, RIGHT INOT FAR EASTBANK DRIVE,LEFT INTO SOUTH AFRICA CRESCENT IN TSUTSUMANI VILLAGE. BACK TO TAXI RANK IN 15TH AVENUE.

7.1.1.2 ALEXANDRA MAIN TAXI RANK @ 15TH AVENUE (Origin), NATALSPRUIT HOSPITAL TAXI RANK IN KATLEHONG (Destination) - GPCOJATA0323(1001KI1001L510051478)FROM ALEXANDRA MAIN TAXI RANK @ 15TH AVENUE, TURN RIGHT INTO ROOSEVELT, TURN RIGHT INTO WATT STREET, TURN LEFT INTO 2ND STREET, TURN INTO PAN AFRICA TAXI RANK, TURN LEFT INTO LONDON ROAD, TURN RIGHT INTO CANNING ROAD, INTO MAIN ROAD THEN PROCEED TO WORDSWORTH ROAD, TURN LEFT INTO MODDERFONTEIN ROAD, LEFT INTO N3, LEFT INTO R103, INTO REEF ROAD, INTO MASAKHANE STREET, INTO KGOTSO STREET, RIGHT INTO NATALSPRUIT TAXI RANK IN KATLEHONG.

RETURN JOURNEY: FROM KATLEHONG WITH THE SAME ROUTE UP TO PAN AFRICA TAXI RANK, LEFT INTO SECOND STREET, RIGHT INTO SELBOURNE STREET, LEFT INTO 12TH AVENUE, RIGHT INTO SELBOURNE NORTH, RIGHT INTO 15TH AVENUE, LEFT INTO SELBOURNE, RIGHT INTO 18TH AVENUE, LEFT INTO ROOSEVELDT VIA FAR EASTBANK, RIGHT INTO FAR EASTBANK DRIVE, LEFT INTO AFRICA STREET, INTO SOUTH AFIRICA CRESCENT INTO TSUTSUMANI VILLAGE AND RETURN TO 15TH AVENUE TAXI RANK.

- 7.1.1.2 ALEXANDRA MAIN TAXI RANK @ 15TH AVENUE (Origin), KEMPTON PARK STATION TAXI RANK (Destination) -GPCOJATA0309(1001KI1001K610051479)FROM ALEXANDRA MAIN TAXI RANK AT 15TH AVENUE, TURN RIGHT INTO ROOSEVELT ROAD, RIGHT INTO WATT STREET, INTO PAN AFRICA TAXI RANK, RIGHT INTO 2ND STREET, TURN LEFT INTO LONDON ROAD, RIGHT INTO CANNING ROAD, PROCEED INTO MAIN ROAD, PROCEED INTO WORDSWORTH ROAD, TURN LEFT INTO MODDERFONTEIN ROAD, CURVE RIGHT INTO JOHANNESBURG ROAD, PROCEED INTO CENTENARY ROAD, LEFT INTO HIGH STREET, LEFT INTO BLOEMFONTEIN AVENUE, INTO BUS AND TAXI TERMINALS IN MODDERFONTEIN, RETURN BACK INTO BLOEMFONTIEN AVENUE, VIA HIGH STREET, VIA FOUNDERS VIEW (DROP OFF & PICK UP) LEFT INTO (R25) KEMPTON PARK PROCEED TO (M39) KEMPTON PARK, TURN LEFT INTO C.R. SWART STREET, TURN RIGHT INTO PRETORIA ROAD, TURN RIGHT INTO KEMPTON PARK TAXI RANK AND BACK, RETURN THE SAME ROUTE IN REVERSE.
- 7.1.1.2 ALEXANDRA MAIN TAXI RANK @ 15TH AVENUE (Origin), CRADOCK MAIN TAXI RANK IN ROSEBANK (Destination) - GPCOJATA0320(1001KI1001L200051480)FROM ALEXANDRA MAIN TAXI RANK AT 15TH AVENUE, TURN RIGHT INTO ROOSEVELDT, RIGHT INTO WATT STREET, INTO PAN AFRICA TAXI RANK, LEFT INTO 3RD STREET, RIGHT INTO WATT STREET, LEFT INTO MAIN PRETORIA STREET, PROCEED IN LOUIS BOTHA AVENUE, RIGHT INTO CORLETTE DRIVE, LEFT INTO OXFORD ROAD, RIGHT INTO JELLICO STREET, LEFT INTO JAN SMUTS AVENUE, LEFT INTO BOLTON DRIVE, LEFT INTO OXFORD ROAD, TURN LEFT INTO BIERMAN ROAD, RIGHT INTO CRADOCK TAXI RANK IN ROSEBANK AND RETURN SAME ROUTE IN REVERSE.
- 7.1.1.2 ALEXANDRA MAIN TAXI RANK @ 15TH AVENUE (Origin), GATEWAY/CENTURION MAIN TAXI RANK (Destination) -GPCOJATA0304(1001KI1001KM10051481)FROM ALEXANDRA MAIN TAXI RANK AT 15TH AVENUE, TURN RIGHT INTO ROOSEVELDT, TURN LEFT INTO WATT STREET, VIA PAN AFRICA TAXI RANK, TURN RIGHT INTO MAIN PRETORIA ROAD VIA HALFWAY HOUSE TAXI RANK TURN INTO MAIN PRETORIA ROAD, TURN RIGHT INTO BRAKFONTEIN ROAD OFF-LOAD PROCEED INTO HIGHVELD CBD AREA, BACK INTO OLD JOHANESSBURG ROAD, TURN RIGHT INTO ROOIHUISKRAAL AVENUE, TURN INTO SHOPPING COMPLEX IN CENTURION, BACK TO OLD JOHANNESBURG ROAD TURN RIGHT INTO AT VICKI DRIVE CICULAR), BACK TO SAREL BAARD STREET (M25), BACK TO OLD JOHANESSBURG ROAD (101), RIGHT INTO LENCHEN-AVENUE, PROCEED INTO LENCHEN-AVENUE NORTH, INTO SUID STREET, LEFT INTO THE EXISTING TAXI RANK IN CENTURION AND RETURN VIA THE SAME ROUTE IN REVERSE.
- 7.1.1.3 ALEXANDRA MAIN TAXI RANK @ 15TH AVENUE (Origin), CRAIGHALL PARK TEMPORARY ALLOCATED TAXI 121

RANK (Destination) - GPCOJATA0316(1001KI1001KZ00051482)FROM ALEXANDRA MAIN TAXI RANK AT 15TH AVENUE, TURN RIGHT ROOSEVELT, RIGHT INTO WATT STREET,INTO PAN AFRICA TAXI RANK, LEFT INT 3RD STREET TURN RIGHT INTO WATT STREET, LEFT INTO PRETORIA MAIN ROAD, PROCEED TO LOUIS BOTHA AVENUE, TURN RIGHT INTO CORLETT DRIVE, TURN LEFT INTO OXFORD, TURN RIGHT INTO JELLICOE, TURN RIGHT INTO JAN SMUTS AVENUE, TURN LEFT INTO CORNRAD DRIVE, TURN LEFT INTO BARKSTON, TURN BACK AT THE PINEGORIE POST OFFICE INTO CORNARD DRIVE, TURN LEFT INTO JAN SMUTS AVENUE, TURN LEFT INTO RANDBURG TAXI MALL.

RETURN JOURNEY: RIGHT INTO JAN SMUTS, LEFT INTO BOMBAS STREET, LEFT INTO OXFORD ROAD, RIGHT INTO CORLETT DRIVE, LEFT INTO LOUIS BOTHA AVENUE, INTO MAIN PRETORIA ROAD, LEFT INTO WATT STREET VIA PAN AFRICA TAXI RANK, LEFT INTO 2ND STREET INTO SELBOURNE, LEFT INTO 12TH AVENUE, RIGHT INTO SELBOURNE NORTH, RIGHT INTO 15TH AVENUE, LEFT INTO SELBOURNE RIGHT INTO 18TH AVENUE, LEFT INTO ROOSEVELDT, VIA EASTBANK, VIA FAR EASTBANK, RIGHT INTO EASTBANK DRIVE, LEFT INTO SOUTH AFRICA, INTO TSUTSUMANI VILLAGE, TRAVEL BACK USING SAME ROUTE TO 15TH AVENUE TAXI RANK

- 7.1.1.3 ALEXANDRA MAIN TAXI RANK @ 15TH AVENUE (Origin), ALEXANDRA LOCAL OPERATIONS (Destination) -GPCOJATA0327(1001KI1001L900051483)FROM ALEXANDRA MAIN TAXI RANK AT 15TH AVENUE ALEXANDRA VIA THE FOLLOWING ROUTES TO PAN AFRICA: SELBOURNE STREET, INTO JOE NHLANHLA STREET, VASCO DA GAM, MALBORO, ROOSEVELT, EASTBANK, TSUTSUMANI VILLAGE AND LONDON ROAD, AND BACK INTO THE RANK AT 15TH AVENUE RANK, IN REVERSE.
- 7.1.1.3 ALEXANDRA MAIN TAXI RANK @ 15TH AVENUE (Origin), JOHANNESBURG TEMPORARY ALLOCATED TAXI RANK @ CNR ALBERT & DELVERS STREET (Destination) - GPCOJATA0324(1001KI1001L600051484)FROM ALEXANDRA MAIN TAXI RANK AT 15TH AVENUE, RIGHT INTO ROOSEVELDT STREET, RIGHT INTO WATT STREET INTO PAN AFRICA TAXI RANK, LEFT INTO 3RD STREET, RIGHT INTO WATT STREET, LEFT INTO MAIN PRETORIA ROAD, PROCEED TO LOUIS BOTHA AVENUE, PROCEED TO CLARENDON PLACE, PROCEED TO KLEIN STREET, PROCEED INTO VON WILLIEGH STREET, LEFT INTO JOHANNESBURG TEMPOARY ALLOCATED TAXI RANK @ CORNER OF ALBERT AND DELVERS STREET).

RETURN JOURNEY, WITH THE SAME ROUTE UP TO PAN AFRICA TAXI RANK, LEFT INTO 2ND STREET, PROCEED T0 SELBOURNE STREET, LEFT INTO 12TH AVENUE, RIGHT INTO SELBOURNE NORTH, RIGHT INTO 15TH AVENUE, LEFT INTO SELBOURNE, RIGHT INTO 18TH AVENUE, LEFT INTO ROOSEVELDT VIA EASTBANK, FAR EASTBANK, RIGHT INTO FAR EASTBANK DRIVE, LEFT INTO SOUTH AFRICA CRESCENT IN TSUTSUMANI VILLAGE, BACK USING SAME ROUTE TO 15TH AVENUE TAXI RANK.

- 7.1.1.3 ALEXANDRA MAIN TAXI RANK @ 15TH AVENUE (Origin), RIET-GAT TAXI RANK (MABOPANE) (Destination) -GPCOJATA0301(1001KI1001KJ10051486)FROM ALEXANDRA MAIN TAXI RANK AT 15TH AVENUE, RIGHT INTO ROOSEVELT, INTO WATT STREET, VIA PAN AFRICA TAXI RANK, BACK TO INTO MAIN PRETORIA ROAD VIA HALFWAY HOUSE INTO OLD JOHANNESBURG ROAD VIA VALHALLA AND VOORTREKKER HOOGTE INTO POTGIETER STREET. TURN LEFT INTO BLOED STREET, TURN RIGHT INTO D.F MALAN DRIVE WEST, LEFT INTO R80, LEFT CURVE AND PROCEED STRAIGHT INTO R80, TURN RIGHT INTO MABOPANE STATION INTO RIET-GAT TAXI RANK, RETURN VIA THE SAME ROUTE IN REVERSE.
- 7.1.1.3 ALEXANDRA MAIN TAXI RANK @ 15TH AVENUE (Origin), BELLE OMBRE BUS AND TAXI TERMINUS (Destination) -GPCOJATA0302(1001KI1001KK10051487)FROM ALEXANDRA MAIN TAXI RANK AT 15TH AVENUE, TURN RIGHT INTO ROOSEVELDT STREET, INTO WATT STREET, VIA PAN AFRICA TAXI RANK, BACK INTO WATT STREET, TURN LEFT INTO MAIN PRETORIA ROAD VIA HALFWAY HOUSE, INTO OLD JOHANESSBURG ROAD VIA VALHALLA, VIA VOORTREKKER HOOGTE INTO POTGIETER STREET, TURN RIGHT INTO SCHUBART STREET, INTO BELLE OMBRE BUS AND TAXI TERMINUS, RETURN VIA SCHUBART STREET, TURN RIGHT INTO STRUBEN STREET, TURN RIGHT INTO POTGIETER STREET AND RETURN VIA THE SAME ROUTE IN REVERSE.
- 7.1.1.3 ALEXANDRA MAIN TAXI RANK @ 15TH AVENUE (Origin), DOORNFONEIN BUS AND TAXI TERMINALS (RANK) (Destination) - GPCOJATA0314(1001KI1001KX00051488)FROM ALEXANDRA MAIN TAXI RANK AT 15TH AVENUE, TURN RIGHT INTO ROOSEVELDT, RIGHT INTO WATT STREET, PROCEED TO PAN AFRICA TAXI RANK TURN LEFT INTO 3RD STREET, TURN RIGHT INTO WATT STREET, TURN LEFT INTO MAIN PRETORIA ROAD PROCEED INTO LOUIS BOTHA AVENUE, TURN LEFT INTO JOE SLOVO DRIVE, LEFT INTO ST ANDREWS STREET, TURN RIGHT INTO BUS AND TAXI TERMINALS IN DOORFONTEIN.

RETURN JOURNEY: TURN RIGHT INTO CHARLES STREET, BACK INTO JOE SLOVO, RETURN JOUNEY AS DESCRIBED ABOVE IN REVERSE.

7.1.1.3 ALEXANDRA MAIN TAXI RANK @ 15TH AVENUE (Origin), SANDRINGHAM MAIN TAXI RANK (Destination) -GPCOJATA0312(1001KI1001KV00051489)FROM ALEXANDRA MAIN TAXI RANK AT 15TH AVENUE, TURN RIGHT INTO ROOSEVELDT, RIGHT INTO WATT STREET, TURN RIGHT INTO PAN AFRICA TAXI RANK, TURN RIGHT INTO 2ND STREET,TURN LEFT INTO JOHANNESBURG ROAD, PROCEED TO PRETORIA ROAD, LEFT INTO MODDERFONTEIN ROAD, PROCEED INTO GEORGE AVENUE, LEFT INTO ANNE STREET, INTO THE SANDRINGHAM MAIN TAXI RANK.

RETURN JOURNEY: SAME AS ROUTE VERIFIED BY KHUTHELE! (* TO BE COPIED AND PASTE)

- 7.1.1.3 ALEXANDRA MAIN TAXI RANK @ 15TH AVENUE (Origin), EDEN MALL MAIN TAXI RANK (EDENVALE) (Destination) - GPCOJATA0308(1001KI1001KQ00051490)FROM ALEXANDRA MAIN TAXI RANK AT 15TH AVENUE, TURN RIGHT INTO ROOSEVELDT, RIGHT INTO WATT STREET, VIA PAN AFRICA TAXI RANK. TURN RIGHT INTO 2NDSTREET, TURN LEFT INTO LONDON ROAD, RIGHT INTO CANNING AVENUE, PROCEED INTO MAIN ROAD, PROCEED INTO WORDSWORTH ROAD, LEFT INTO MODDERFONTEIN ROAD, RIGHT INTO M37 EDENVALE ROAD, LEFT INTO TERRACE ROAD, VIA SHAKA TAXI RANK, BACK INTO TERRACE ROAD, RIGHT INTO COLUMBUS STREET, PROCEED INTO FOUNTAIN ROAD, TURN LEFT INTO EDENVALE ROAD, OFF LOAD AND PICK UP AT EASTELEIGH TAXI RANK. PROCEED INTO EDENVALE ROAD, TURN LEFT INTO VOORTREKKER AVENUE, TURN LEFT INTO EDEN MALL TAXI RANK, TURN LEFT INTO THIRD STREET, RIGHT INTO VAN RIEBEECK AVENUE, IN RETURN USING THE SAME ROUTES INDICATED ABOVE.
- 7.1.1.3 ALEXANDRA MAIN TAXI RANK @ 15TH AVENUE (Origin), KILLARNEY TEMPORARY ALLOCATED TAXI RANK @KILLARNEY AVENUE AND 3RD STREET (Destination) - GPCOJATA0315(1001KI1001KY00051492)FROM ALEXANDRA MAIN TAXI RANK AT 15TH AVENUE, TURN RIGHT INTO ROOSEVELDT, RIGHT INTO WATT STREET, INTO PAN AFRICA TAXI RANK, LEFT INTO 3RD STREET, RIGHT INTO WATT STREET, LEFT INTO MAIN PRETORIA ROAD, PROCEED TO LOUIS BOTHA AVENUE, RIGHT INTO CORLETT DRIVE, LEFT INTO SCOTT STREET, PROCEED TO ATHOL OAKLANDS STREET, RIGHT INTO KRUGER STREEET, RIGHT INTO 17TH STREET, LEFT INTO CENTRE STREET, RIGHT INTO RIVIERA ROAD, LEFT INTO KILLARNEY AVENUE, INTO 3RD STREET AVENUE TAXI RANK.

RETURN JOURNEY: INTO 3TH STREET, INTO KILLARNEY AVENUE INTO 5TH STREET, BECOMES THE SAME AS ABOVE UP TO PAN AFRICA TAXI RANK. OFF-LOAD PASSENGERS THEN TURN LEFT IN 2ND STREET, RIGHT INTO SELBOURNE, LEFT INTO 12TH AVENUE, RIGHT INTO SELBOURNE NORTH, RIGHT INTO 15TH AVENUE, LEFT INTO SELBOURNE, RIGHT INTO 18TH AVENUE, LEFT INTO ROOSEVELDT, RIGHT INTO FAR EASTBANK DRIVE, LEFT INTO SA AVENUE, RIGHT INTO SA CRESCENT INTO TSUTSUNAMI VILLAGE AND RETURN TO 15TH AVENUE TAXI RANK.

7.1.1.3 JOHANNESBURG JACK MINCER TAXI RANK (Origin), QUEENS (Parktown Estate) (Destination) -GPCOJATA0341(1001YI135KIH00058476)FROM JOHANNESBURG PARK CENTRAL / JACK MINCER TAXI RANK, LOAD, TURN RIGHT INTO TWIST STREET, TURN LEFT INTO CLARENDON PLACE, TURN LEFT INTO BOUNDARY ROAD, TURN LEFT INTO RIDGE ROAD, TURN RIGHT INTO YORK STREET, PROCEED INTO JUBILEE STREET, TURN RIGHT INTO QUEENS STREET, PROCEED TO JOHANNESBURG HOSPITAL TAXI RANK, DROP OFF AND LOAD.

RETURN ROUTE

FROM JOHANNEBSURG HOSPITAL TAXI RANK, LOAD, TURN LEFT INTO JUBILEE STREET, PROCEED AND TURN LEFT INTO RIDGE ROAD, TURN RIGHT INTO BOUNDARY ROAD, TURN RIGHT INTO WILLIES ROAD, TURN LEFT INTO CLAIM STREET, TURN RIGHT INTO PLEIN STREET, PROCEED INTO JOHANNESBURG PARK CENTRAL TAXI RANK, DROP OFF AND LOAD.

7.1.1.4 JOHANNESBURG JACK MINCER TAXI RANK (Origin), Cresta Mall (Beyers Naude Street) (Destination) -GPCOJ(ATA)0348(1001YI1000EL00123462)FROM 15TH AVENUE TAXI RANK, LOAD, PROCEED INTO ROOSEVELT STREET, PROCEED INTO WATT STREET, PROCEED INTO PAN AFRICA TAXI RANK, PROCEED INTO OLD MAIN PRETORIA ROAD, PROCEED INTO LOUIS BOTHA AVENUE, TURN RIGHT INTO CORLETT DRIVE, TURN LEFT INTO OXFORD ROAD, TURN RIGHT INTO JILICOE DRIVE, TURN LEFT INTO JAN SMUTS AVENUE, TURN RIGHT INTO 7TH AVENUE, PROCEED PASS PARKHURST INTO TANA ROAD, TURN RIGHT INTO LINDEN ROAD, PROCEED INTO 3RD AVENUE, PROCEED AND PASS LINDEN, PROCEED INTO REPUBLIC ROAD, TURN LEFT INTO CRESTA SHOPPING CENTER PARKING AND RETURN

1) AOGPGP0110	510 2) SARAPHINA BUYISIV	VE HLATSHWAYOB) 1508 LANDROST FLAT, CNR PLAIN AND TWIST,	
4	7106280600089	JOHANNESBURG, 2000 ALEXANDRA TAXI	
		ASSOCIATION	
not available	New OL	5) 1 x 14 (Seating)	
6)		Gazette Number: GPGWR273(JHB)NEW APPL (30 Mar 2017)	

- 7.1.) Proposed List of Routes
- 7.1.1.) Minibus taxi-type service
- 7.1.1.1. ALEXANDRA MAIN TAXI RANK @ 15TH AVENUE (Origin), SANDTON MAIN TAXI RANK @ 5TH STREET (Destination) - GPCOJATA0331(1001KI1001KU00051436)FROM ALEXANDRA MAIN TAXI RANK @ 15TH AVENUE, TURN RIGHT INTO ROOSEVELDT, RIGHT INTO WATT STREET, INTO PAN AFRICA TAXI RANK, LEFT INTO 3RD STREET, TURN RIGHT INTO WATT STREET, LEFT INTO MAIN PRETORIA ROAD, TURN RIGHT ARKWRITE ROAD, PROCEED TO GRAYSTON DRIVE, TURN LEFT INTO KATHERINE STREET, TURN RIGHT INTO 5TH STREET TAXI RANK, LEFT INTO RIVONIA ROAD, TURN LEFT INTO WEST STREET, LEFT INTO GRAYSTON DRIVE, TURN RIGHT INTO 11TH AVENUE IN BENMORE, PROCEED INTO PARKMORE BUS TAXI TERMINALS, PROCEED TO PARKMORE GARDEN, TURN RIGHT INTO OLYMPIA AVENUE, PROCEED INTO CALORAIN DRIVE, TURN LEFT INTO BALLYCLARE DRIVE, RIGHT INTO RIVER CLUB SHOPPING CEBTRE, BACK INTO COLORANE DRIVE, LEFT INTO SUMMIT DRIVE, INTO BRYANSTON, TURN RIGHT INTO RIVERSIDE SHOPPING CENTRE, BACK INTO BRYNSTON DRIVE, INTO BRYNSTON SHOPPING CENTRE, BACK INTO BRYSTON DRIVE, INTO SUMMIT DIVE INTO MORNING SIDE SHOPPING CENTRE, LEFT INTO RIVONIA ROAD VI AMORNING SIDE MANOR, INO RIVONIA BOULEVARD, BACK TO RIVONIA ROAD, LEFT INTO 12TH AVENUE, INTO PETERVALE SHOPPING CETRE, BACK INTO RIVONIA ROAD, LEFT INTO WITKOPEN ROAD, TURN RIGHT INTO PAULSHOF, BACK INTO WITKOPEN ROAD, TURN LEFT IN WILLIAM NICOL INOT MONTECASINO BOULEVARD, BACK IN WILLIAM NICOL DRIVE, VIA SLOWNS SHOPPING CENTER, BACK INTO WILLIAM NICOL, LEFT INTO KING FISHER STREET, PROCEED INTO DOUGLAS SHOPPING CENTRE, BACK INTO WILLIAM NICOL, LEFT INTO FOURWAY SHOPPING CENTRE, BACK INTO WILLIAM NICOL VIA FOURWAYS GARDEN VIA LONEHILL SHOPPING CENTRE, BACK INTO MAIN ROAD, LEFT INTO WITKOPEN, LEFT INTO SUNNINGHILL BUSINESS PARK, TURN BACK WITH NANYUKA STREET INTO BOWLING STREET INTO GALOR MANOR, INTO GALOR MANOR SHOPPING CENTRE, LEFT INTO KELVIN DRIVE, INTO WOODMEAD SHOPPING CENTRE, LEFT INTO MAIN PRETORIA ROAD, INTO GIBSON DRIVE, INTO BARKLEY SHOPPING CENTRE, INTO KELVIN SHOPPING CENTRE, BACK INTO MAIN PRETORIA, INTO WOODLANDS DRIVE, LEFT INTO BOWLING STREET, INTO KRAMERVILLE CBD AREA, INTO CATHRINE STREET, **RIGHT INTO 5TH STREET TAXI RANK**

RETURN WITH THE SAME ROUTE AS ABOVE IN REVERSE

- 7.1.1.2. ALEXANDRA MAIN TAXI RANK @ 15TH AVENUE (Origin), REEDS SHOPPING CENTRE IN ROOIHUISKRAAL (Destination) - GPCOJATA0303(1001KI1001KL10051454)FROM ALEXANDRA MAIN TAXI RANK AT 15TH AVENUE, TURN RIGHT INTO ROOSEVELT, TURN LEFT INTO WATT STREET VIA PAN AFRICA TAXI RANK, BACK INTO WATT STREET, TURN RIGHT INTO MAIN PRETORIA ROAD, TURN LEFT INTO MALBORO AVENUE, TURN RIGHT INTO N1 NORTH, TURN LEFT INTO ROOI HUISKRAAL OFF RAMP (121) OLD JOHANNESBURG ROAD (R101), TURN LEFT INTO UITSIG AVENUE, TURN LEFT INTO ROOI HUISKRAAL AVENUE, THE REEDS MALL TAXI RANK AND RETURN VIA THE SAME ROUTE IN REVERSE.
- 7.1.1.3. MIDRAND MAIN TAXI RANK @ HALFWAY HOUSE (Origin), CENTURION TAXI RANK (Destination) -GPCOJATA0305(1001KN1001KT10051455)FROM HALFWAY TAXI RANK, RIGHT INTO OLD PRETORIA MAIN ROAD , RIGHT INTO BRAKFONTEIN ROAD, BACK INTO OLD JOHANNESBURG ROAD (R101), RIGHT INTO ROOIHUISKRAAL AVENUE INTO SHOPPING CENTRE , BACK INTO OLD JOHANNESBURG ROAD, RIGHT INTO SAREL BAARD STREET (M25), DROP OFF AND PICK UP AT VICKI DRIVE (CICULAR), BACK INTO SAREL STREET (M25), RIGHT INTO OLD JOHANNESBURG ROAD (R101), RIGHT INTO LENCHEN-AVENUE, PROCCED INTO LENCHEN-AVENUE NORTH, PROCEED INTO SUID STREET, LEFT INTO THE BUS AND TAXI TERMINAL IN CENTURION AND RETURN VIA THE SAME ROUTE IN REVERSE.
- 7.1.1.4. JOHANNESBURG PARK CENTRAL TAXI RANK/JACK MINCER (Origin), LIMBRO PARK BUSINESS CENTRE TEMPORARY ALLOCATED TAXI RANK (Destination) - GPCOJATA0332(1001KS1001KW00051456)FROM JCK MINCER PARK CENTRAL TAXI RANK, TURN LEFT INTO TWIST, TURN RIGHT INTO CLARANDON PLACE, PROCEED INTO LOUI BOTHA AVE, TURN RIGHT INTO HATHON STREET, TURNLEFT INTO JOSEPH STREET, TURN RIGHT INTO ATHOL, TURN LEFT INTO JHB ROAD, TURN LEFT MODDERFONTEIN ROAD, TURN LEFT WORDSWORTH STREET, TURN RIGHT INTO SHAKESPEAR STREET,
- 7.1.1.5. JOHANNESBURG PARK CENTRAL TAXI RANK/JACK MINCER (Origin), RANDBURG MAIN TAXI RANK @ HOMESTEAD ROAD (Destination) - GPCOJATA0325(1001KS1001L700051457)FROM JOHANNESBURG PARK CENTRAL TAXI RANK, LEFT INTO TWIST STREET PROCEED INTO EMPIRE ROAD, RIGHT INTO JAN SMUTS AVENUE, LEFT INTO RANDBURG TAXI RANK (OFF-LOAD), BACK INTO JAN SMUTS, RIGHT INTO HENDRICK VERWOERD DRIVE, LEFT INTO HOMESTEAD TAXI RANK (OFF-LOAD), BACK INTO HENDRICK VERWOERD INTO MAIN ROAD, TURN LEFT INTO WILLIAM NICOL, INTO SLOWNS SHOPPING CENTRE, BACK INTO WILLIAM NICOL, RIGHT INTO PETER PLACE, INTO HOMESTEAD TAXI RANK. RETURN WITH THE SAME ROUTE AS ABOVE

- 7.1.1.6. JOHANNESBURG PARK CENTRAL TAXI RANK/JACK MINCER (Origin), SANDTON MAIN TAXI RANK @ 5TH STREET (Destination) - GPCOJATA0329(1001KS1001KU00051458)FROM JOHANNESBURG PARK CENTRAL TAXI RANK, LEFT INTO TWIST STREET, RIGHT CLARENDON PLACE, PROCEED TO LOUIS BOTHA, LEFT HOUGHTON DRIVE, PROCEED TO JOE SLOVO DRIVE TURN INTO RIGHT 2ND STREET, LEFT INTO WEST STREET, PROCEED INTO CENTRAL STREET, RIGHT INTO KRUGER STREET, LEFT INTO ATHOL OAKLANDS, VIA BERNAM, LEFT INTO CORLETT DRIVE, RIGHT INTO RUDD, VIA ILLOVO, INTO RIVONIA ROAD, LEFT INTO WITKOPPEN, INTO CAMBRIDGE ROAD IN PETERVALE. BACK TO SANDTON MAIN TAXI RANK AT 5TH STREET AND BACK IN THE SAME ROUTE IN REVERSE.
- 7.1.1.7. JOHANNESBURG PARK CENTRAL TAXI RANK/JACK MINCER (Origin), CENTURION TAXI RANK (Destination) -GPCOJATA0310(1001KS1001KT10051459)FROM JOHANNESBURG PARK CENTRAL TAXI RANK, LEFT INTO TWIST STREET, TURN RIGHT CLARENDON PLACE, PROCEED INTO LOUIS BOTHA AVENUE, LEFT INTO HOUGHTON DRIVE, PROCEED TO JOE SLOVO DRIVE PROCEED INTO N1 NORTH, RIGHT INTO OLIFANTSFONTEIN OFF RAMP, LEFT INTO OLD PRETORIA ROAD, RIGHT BRAKFONTEIN ROAD, PROCEED INTO HIGHVELD CBD AREA, BACK INTO OLD PRETORIA ROAD, BACK INTO OLD JOHANESSBURG ROAD, RIGHT INTO ROOIHUIS KRAAL AVE INTO THE SHOPPING COMPLEX, BACK INTO OLD JOHANNESBURG ROAD R101, RIGHT INTO SAREL BAAND STREET, M25,PROCEED VICKI DRIVE (CICULAR), SAREL STREET (M25),RIGHT INTO OLD JOHANESSBURG ROAD, (R101), RIGHT INTO LENCHEN AVENUE, NORTH, SUID STREET, TO CENTURION EXISTING TAXI RANK AND RETURN VIA THE SAME ROUTE.
- 7.1.1.8. JOHANNESBURG PARK CENTRAL TAXI RANK/JACK MINCER (Origin), WATERFRONT/AVENTURA GOLF MAIN TAXI RANK (Destination) - GPCOJATA0318(1001KS1001L100051460)FROM JOHANNESBURG PARK CENTRAL TAXI RANK, LEFT INTO TWIST, PROCEED TO CLAREDON PLACE, PROCEED TO EMPIRE ROAD, RIGHT INTO JAN SMUTS, LEFT INTO REPUBLIC ROAD, LEFT INTO WATER FRONT SHOPPING CENTRE (AVENTURA GOLF MAIN TAXI RANK).

RETURN: THE SAME ROUTE IN REVERSE UP TO EMPIRE ROAD, RIGHT INTO CLAREDON PLACE, RIGHT INTO CLAIM STREET, RIGHT INTO PLEIN STREETINTO JACK MINCER TAXI RANK

7.1.1.9. JOHANNESBURG PARK CENTRAL TAXI RANK/JACK MINCER (Origin), BRYANSTON TEMPORARY ALLOCATED TAXI RANK (Destination) - GPCOJATA0317(1001KS1001L000051461)FROM JOHANNESBURG PARK CENTRAL TAXI RANK, TURN LEFT INTO TWIST STREET, INTO EMPIRE ROAD, RIGHT INTO JAN SMUTS AVENUE, RIGHT INTO WILLIAM NICOL HIGHWAY, INTO BRYANSTON SHOPPING CENTRE TEMPORARY ALLOCATED TAXI RANK AT CORNER HOBART ROAD AND WILLIAM NICOL HIGHWAY.

RETURN: INTO WILLIAM NICOL, VIA SILOWNS BACK INT WILLIAM NICOL, INTO JAN SMUTS, LEFT INTO EMPIRE, RIGHT INTO CLAIM STREET, AND RIGHT INTO PLEIN STREET INTO PARK CENTRAL.

- 7.1.1.1 JOHANNESBURG PARK CENTRAL TAXI RANK/JACK MINCER (Origin), LIMBRO PARK BUSINESS CENTRE TEMPORARY ALLOCATED TAXI RANK (Destination) - GPCOJATA0313(1001KS1001KW00051462)FROM JOHANNESBURG PARK CENTRAL TAXI RANK, TURN RIGHT INTO TWIST, CLAREDON PLACE, LOUIS BOTHA AVENUE, RIGHT INTO DUNNATOR, HATHORN, LEFT VILJOEN, JOSEPH AVENUE, ATHOL, JOHANESSBURG ROAD. LEFT INTO 2ND STREET, CORLET DRIVE, VAN DER LINDE, CANNING ROAD, MAIN ROAD, SHAKESPEARE ROAD, RIGHT VICTORIA ROAD, LEFT INTO SHERDIDAN ROAD, RIGHT INTO LONDON ROAD, LEFT INTO 1ST ROAD, LEFT INTO 2ND AVENUE, RIGHT INTO 3RD ROAD, LEFT INTO MALBORO ROAD, RIGHT INTO LIMBRO PARK BUSINESS CENTRE TEMPORARY ALLOCATED TAXI RANK AND RETURN WITH THE SAME ROUTE IN REVERSE.
- 7.1.1.1 JOHANNESBURG PARK CENTRAL TAXI RANK/JACK MINCER (Origin), MIDRAND MAIN TAXI RANK @ HALFWAY HOUSE (Destination) - GPCOJATA0339(1001KS1001KN00051463)FROM JOHANNESBURG PARK CENTRAL TAXI RANK/ JACK MINCER IN NOORD STREET INTO TWIST STREET, INTO CLARENDON PLACE, INTO LOUIS BOTHA AVENUE, INTO HOUGHTON DRIVE, INTO N1 NORTH. RIGHT MALBORO DRIVE, LEFT INTO MAIN PRETORIA ROAD VIA KELVIN, RIGHT INTO GIBSON DRIVE, INTO BUCCLEUCH SHOPPING CENTRE, BACK INTO MAIN PRETORIA ROAD, RIGHT INTO WOODMEAD DRIVE, RIGHT INTO WOODMEAD SHOPPING CENTRE (OFF-LOAD & PICK-UP PASSENGERS), BACK INTO WOODMEAD DRIVE, TURN RIGHT INTO R564, WOODMEAD NORTH, TURN LEFT INTO MAIN PRETORIA ROAD, TURN LEFT INTO ALLANDALE DRIVE, TURN RIGHT INTO BEKKER STREET, INTO WATERFALL PARK (OFF-LOAD & PICK-UP PASSENGERS), PROCEED INTO VORNA VALLEY SHOPPING CENTRE, BACK INTO LEVER ROAD, PROCEED TO HALFWAY SHOPPING CENTRE, BACK TO LEVER ROAD, INTO MIDWAY SHOPPING CENTRE, PROCEED TO SUPER SPAR SHOPPING CENTRE, PROCEED TO CARLSWALD SURBURB, BACK INTO LEVER ROAD, PROCEED TO MIDWAY SHOPPING CENTRE, PROCEED INTO VODA

WORLD, THEN PROCEED TO NOORDWYK SHOPPING CENTRE, BACK INTO LEVER ROAD, INTO LE ROUX AVE, VIA CENETARY CENTRE, INTO GRAND CENTRAL (OFF-LOAD & PICK UP PASSENGERS), BACK INTO RICHARDS AVENUE, VIA GALLAGER ESTATE, TURN INTO MAIN PRETORIA ROAD, INTO HALFWAY HOUSE TAXI RANK, TURN RIGHT INTO MAIN PRETORIA ROAD VIA CROWTHRONE, BACK INTO MAIN PRETORIA ROAD, INTO COOPERATE PARK INDUSTRY, BACK TO PRETORIA ROAD INTO COOPERATES PARK NORTH, TURN RIGHT INTO SAMRAND PARK, TURN LEFT INTO OLIEVENHOUTBOSCH VIA KOSMOSDAL INDUSTRY (PICK UP & OFF-LOAD), INTO SAMRAND INDUSTRIAL AREA, BACK WITH THE SAME ROUTE TO JOHANNESBURG IN REVERSE.

- 7.1.1.1 JOHANNESBURG PARK CENTRAL TAXI RANK/JACK MINCER (Origin), NORWOOD BUS AND TAXI TERMINAL AT ATHOL AND HAMLIN STREET (Destination) - GPCOJATA0321(1001KS1001L300051464)FROM JOHANNESBURG PARK CENTRAL TAXI RANK/ JACK MINCER TAXI RANK, LEFT INTO TWIST STREET, INTO CLAREDON PLACE, LOUIS BOTHA, TURN LEFT INTO OSBORN DRIVE, TURN RIGHT INTO GRANT AVENUE, PROCEED INTO 6TH AVENUE, TURN RIGHT INTO NORWOOD SHOPPING CENTRE, BACK INTO 6TH AVENUE, TURN RIGHT INTO HAMLIN EXTENSION, TURN INTO BUS AND TAXI TERMINAL AT ATHOL ROAD, BACK INTO HAMLIN STREET, TURN RIGHT INTO SCOTTS STREET (OFF-LOAD & PICK UP PASSENGERS), BACK INTO HAMLIN STREET, INTO BUS & TAXI TERMINAL AND RETURN VIA THE SAME ROUTE IN REVERSE.
- 7.1.1.1 JOHANNESBURG PARK CENTRAL TAXI RANK/JACK MINCER (Origin), MODDERFONTEIN BUS AND TAXI TERMINUS (Destination) - GPCOJATA0322(1001KS1001L400051465)FROM JOHANNESBURG PARK CENTRAL TAXI RANK/ JACK MINCER, TURN LEFT INTO TWIST STREET AND TURN RIGHT INTO CLARENDON PLACE JOINING LOUIS BOTHA AVENUE. PROCEEDING TO ORANGE GROVE AND RIGHT INTO DUNNATOR STREET, LEFT INTO HATHORN STREET STRAIGHT INTO GEORGE AVENUE AND RIGHT INTO CLUB STREET, RIGHT INTO 8TH AVENUE, RIGHT INTO 4TH STREET, TURN LEFT INTO VAN RIEBEECK IN EDENVALE AND PROCEED WITH VAN RIEBEECK STREET, TURN RIGHT INTO GREENSTONE SHOPPING CENTRE, BACK INTO EDENVALE ROAD THEN PROCEED LONGMEADOW BUSSINESS PARK (OFF-LOAD AND LOAD PASSENGERS AT EAST CIRCLE), TURN LEFT INTO MODDERFONTEIN ROAD, (R25), CURVE LEFT INTO JOHANNESBURG ROAD, PROCEEDING INTO CANRENARY STREET, LEFT HIGH STREET, LEFT AGAIN INTO BLOEMFONTEIN AVENUE, UP TO MODDERFONTEIN BUS AND TAXI TERMINUS.

RETURN JOURNEY: BACK INTO BLOEFONTEIN AVENUE, INTO GEORGE STREET, RIGHT INTO MODDERFONTEIN ROAD (R25) CIRCLE, INTO FOUNDERS VIEW BUSINESS INDUSTRY, BACK INTO MODDERFONTEIN ROAD (R25) INTO THE SAME ROUTE DESCRIBED ABOVE TO JOHANNESBURG.

7.1.1.1 JOHANNESBURG PARK CENTRAL TAXI RANK/JACK MINCER (Origin), FOURWAYS SHOPPING CENTRE MAIN TAXI RANK (Destination) - GPCOJATA0338(1001KS1001LE00051466)FROM JOHANNESBURG PARK CENTRAL TAXI RANK/ JACK MINCER, TURN LEFT INTO TWIST STREET, TURN RIGHT INTO CLAREDON PLACE, PROCEED TO LOUIS BOTHA AVENUE, TURN LEFT INTO HOUGHTON DRIVE, PROCEED TO JOE SLOVO DRIVE, INTO N1 NORTH, PROCEED TO BEN SCHOEMAN INTO ROODEPOORT HIGHWAY, TURN LEFT R511 WILLIAM NICOL DRIVE, TURN SLOWNS SHOPPING CENTRE, BACK INTO WILLIAM NICOL, LEFT INTO KING FISCHER STREET, INTO DOUGLASDALE SHOPPING CENTRE, BACK INTO WILLIAM NICOL, TURN RIGHT INTO MONTE CASINO BULARVARD, INTO TAXI RANK AT MONTE CASINO (OFF-LOADING & PICK UP PASSENGERS), TURN LEFT INTO WITTENKOPEN ROAD, RIGHT INTO PINELOPE STREET, INTO FOURWAYS CROSSING SHOPPING CENTRE, LEFT INTO WILLIAM NICOL, INTO GRAIGAVON STREET, INTO FOURWAY SHOPPING CENTRE, OFF-LOADING PASSENGERS), PROCEED TO ROOS STREET, TURN RIGHT INTO URANIUM STREET, RIGHT INTO LONEHILL BULAVARD INTO LONHILLE SHOPPING CENTRE, INTO TAXI LOADING BAY,

RETURN JOURNEY:

TURN RIGHT INTO LONEHILLE BOULEVARD, TURN LEFT INTO MAIN ROAD LEFT INTO ZINNIA ROAD INTO CASTLE KAYALAMI. BACK INTO MAIN ROAD. TURN RIGHT INTO WITKOPPEN ROAD, RIGHT INTO WILLIAM NICOL, AND LEFT INTO GRAIGAVON INTO FOURWAYS TAXI RANK. BACK TO JOHANNESBURG USING THE SAME ROUTE.

7.1.1.1 JOHANNESBURG PARK CENTRAL TAXI RANK/JACK MINCER (Origin), SANDTON MAIN TAXI RANK @ 5TH STREET (Destination) - GPCOJATA0328(1001KS1001KU00051467)FROM JOHANNESBURG PARK CENTRAL TAXI RANK/ JACK MINCER, TURN LEFT INTO TWIST, TURN RIGHT INTO CLARENDEN PLACE, PROCEED TO LOUIS BOTHA AVENUE, LEFT INTO HOUGHTON DRIVE INTO JOE SLOVO DRIVE, TURN RIGHT INTO NEWTON ROAD, TURN LEFT WEST STREET, PROCEED STRAIGHT INTO CENTRAL STREET. TURN RIGHT INTO PRETORIA STREET VIA OAKLANDS, LEFT INTO KRUGER STREET, TURN LEFT INTO ATHOL OAKLANDS ROADS VIA BERNAM, TURN LEFT INTO CENTRAL AVENUE, TURN RIGHT INTO RIVONIA ROAD. LEFT INTO SANDTON TAXI RANK, BACK INTO RIVONIA ROAD, TURN LEFT INTO GRAYSTON DRIVE, TURN RIGHT INTO 11TH STREET IN BENMORE. VIA PARKMORE BUS AND TAXI TERMINAL, PROCEED TO PARKMORE GARDERNS, TURN RIGHT

INTO OLYMPIA AVENUE, PROCEED INTO COLERAINE DRIVE TURN LEFT INTO BALLYCLARE DRIVE, RIGHT INTO RIVER CLUB SHOPPING CETRE, LFET INTO COLERAINE DRIVE, TURN LEFT INTO SUMMIT DRIVE INTO RIVERSIDE SHOPING CENTRE, BACK INTO BRYNSTON DRIVE, BACK INTO SUMMIT DRIVE VIA MORNING SHOPPING CENTRE, PROCEED TO MORNING SIDE MANOR, BACK INTO RIVONIA ROAD, RIGHT INTO RIVONIA BOULERVARD, LEFT INTO 12TH STREET, PETER VALE BACK INTO RIVONIA ROAD, LEFT INTO WITKOPEN, R564, LEFT INTO CAMBRIDGE BUSINESS PARK, INTO CAMBRIDGE ROAD INTO PETER VALE, TURN RIGHT INTO PAULSHOF PROCEED TO UMHLANGA AVENUE, LEFT INTO WITKOPEN ROAD(R564), LEFT INTO RIVONIA ROAD, PROCEED TO LEEUKOP GOLF COURSE.RETURN TO LEEUKOP ROAD INTO THE SHOPPING CENTER, INTO RIVONIA ROAD, LEFT INTO WITKOPEN, LEFT INTO NANYUKI ROAD INTO THE SHOPPING CENTER, BACK INTO NANYUKI ROAD INTO BOLLING AVENUE, INTO GALOR MANOR, RIGHT INTO GALOR MANOR SHOPPING CENTER, BACK INTO BOLLING ROAD, STRAIGHT INTO KRAMER VILLE CBD AREA, PROCEED TO CATHRINE STREET, INTO 5TH STREET TAXI RANK IN SANDTON.

7.1.1.1 JOHANNESBURG PARK CENTRAL TAXI RANK/JACK MINCER (Origin), JABULA MAIN TAXI RANK IN EDENVALE (Destination) - GPCOJATA0334(1001KS1001LB10051468)FROM JOHNNESBURG PARK CENTRAL TAXI RANK, TURN LEFT INTO TWIST STREET, TURN RIGHT INTO CLARENDON PLACE, PROCEED TO LOUIS BOTHA, TURN RIGHT INTO 7TH STR, LEFT INTO 9TH, RIGHT INTO 8TH AVENUE, PROCEED TO CLUB STR PROCEED INTO LINKSFIELD ROAD VIA GLENDOWER, INTO 8TH AVENUE, RIGHT INTO 4TH STREET, RIGHT INTO VAN RIEBECK AVENUE (OFF-LOAD AT EDENMALL RANK) BACK INTO VAN RIEBECK STREET (OFF-LOADING AT EASTLEIGH), BACK INTO EDENVALE ROAD, RIGHT INTO GREENSTONE SHOPPING CENTRE, BACK INTO EDENVALE ROAD INTO LONG MEADOW CIRCLE, BACK INTO EDENVALE ROAD, INTO VAN RIEBECK STREET, RIGHT INTO 7TH STREET, PROCEED INTO JABULA TAXI RANK IN EDENVALE.

RETURN: FROM 7TH STREET, TURN RIGHT INTO POTGIETER STREET, USING THE SAME ROUTE AS ABOVE IN REVERSE.

- 7.1.1.1 MIDRAND MAIN TAXI RANK @ HALFWAY HOUSE (Origin), BELLE OMBRE BUS AND TAXI TERMINUS (Destination) -GPCOJATA0307(1001KN1001KK10051469)FROM MIDRAND MAIN TAXI RANK, TURN RIGHT INTO MAIN STREET, TURN RIGHT INTO PRETORIA MAIN ROAD, TURN RIGHT INTO BRAKFONTEIN ROAD, PROCEED TO HIGHVELD CBD AREA, BACK INTO OLD JOHANNESBURG ROAD, TURN RIGHT INTO ROOIHUISKRAAL INTO THE SHOPPING COMPLEX, BACK INTO OLD JOHANNESBURG ROAD, VIA VALHALLA, PROCEED TO VOORTREKKER HOOGTE, INTO POTGIETER STREET, INTO BELLE OMBRE TAXI AND BUS TERMINALS. RETURN JOURNEY INTO SCHUBART STREET INTO THE SAME ROUTE DESCRIBED ABOVE.
- 7.1.1.1 MIDRAND MAIN TAXI RANK @ HALFWAY HOUSE (Origin), RIET-GAT TAXI RANK (MABOPANE) (Destination) -GPCOJATA0333(1001KN1001KJ10051470)FROM MIDRAND TAXI RANK, LOAD, TURN RIGHT INTO SOUTH STREET, tURN RIGHT INTO OLD PRETORIA MAIN ROAD, PROCEED STRAIGHT INTO VALLALA VOORTREKKER HOOGTER, PROCEED STRAIGHT INTO POTGIETER STREET, TURN LEFT BLOED STREET, TURN RIGHT INTO DF MALAN DRIVE WEST, TURN LEFT INTO R80 (MABOPANE HIGHWAY), PROCEED AND TURN LEFT INTO MABOPANE STATION REITGAT TAXI RANK, DROP OFF AND LOAD
- 7.1.1.1 RANDBURG MALL TAXI RANK @ JAN SMUTS & HENDRICK VERWOERD DRIVE (Origin), JOHANNESBURG PARK CENTRAL TAXI RANK/JACK MINCER (Destination) - GPCOJATA0340(1001L81001KS00051471)FROM RANDBURG MALL TAXI RANK AT JAN SMUTS AND HENDRICK VERWOERD AVENUES, TURN RIGHT INTO JAN SMUTS AVENUE, LEFT INTO WELLS AVENUE, PROCEED INTO MAIN AVENUE, RIGHT INTO 4TH AVENUE, PROCEED INTO 7TH AVENUE, LEFT INTO NEW TOWN AVENUE, VIA KILLARNEY, RIGHT INTO JOE SLOVO DRIVE, PROCEED INTO HOUGHTON DRIVE, RIGHT INTO LOUIS BOTHA AVENUE, TURN LEFT INTO CLAIM STREET, TURN RIGHT INTO PLEIN STREET INTO JACK MINCER/PARK CENTRAL TAXI RANK.

RETURN JOURNEY: LEFT INTO TWIST STREET, RIGHT INTO CLAREDON PLACE, THEN FOLLOW THE ROUTE AS ABOVE.

7.1.1.2 SANDTON MAIN TAXI RANK @ 5TH STREET (Origin), BELLE OMBRE BUS AND TAXI TERMINUS (Destination) -GPCOJATA0311(1001KU1001KK10051472)FROM SANDTON MAIN TAXI RANK AT 5TH STREET, INTO KATHRINE STREET TURN RIGHT INTO MARLBORO DRIVE, TURN LEFT INTO N1 NORTH PROCEED INTO POTGIETER STREET, INTO BELLE OMBRE TAXI AND BUS AND TERMINALS.

RETURN JOURNEY : INTO SCHUBART AND INTO N1 NO SOUTH, TURN LEFT INTO ROODEPOORT HIGHWAY, TURN LEFT INTO RIVONIA OFF-RAMP INTO RIVONIA ROAD VIA RIVONIA MORNING SIDE , TURN RIGHT INTO SANDTON TAXI RANK.

7.1.1.2 ALEXANDRA MAIN TAXI RANK @ 15TH AVENUE (Origin), EASTGATE MAIN TAXI RANK @ THE SHOPPING

CENTRE (Destination) - GPCOJATA0336(1001KI1001LD10051473)STARTING FROM ALEXANDRA MAIN TAXI RANK AT 15TH AVENUE TAXI RANK, TURN RIGHT INTO ROOSEVELDT, RIGHT INTO WATT STREET, INTO PAN AFRICA TAXI RANK, LEFT INTO 3RD STREET, RIGHT INTO WATT STREET, LEFT INTO MAIN PRETORIA ROAD, PROCEED TO LOUIS BOTHA AVENUE, LEFT INTO ATHOL AVENUE, PROCEED LEFT INTO FREDERICK STREET. PROCEED INTO FRIEDLAND AVENUE, INTO QUEENS STREET, LEFT INTO CUMBERLAND ROAD, PROCEED INTO BRADFORD ROAD, LEFT INTO EASTGATE TAXI RANK. (OFFLOAD AND PICK-UP PASSENGERS). RETURN INTO CUMBERLAND ROAD, LEFT INTO BEDFORDVIEW SHOPPING COMPLEX, BACK INTO CUMBERLAND ROAD, LEFT INTO KITCHENER AVENUE THROUGH TO MARATHON STREET, RIGHT INTO JULES STREET, TURN LEFT INTO 1ST STREET JOIN MAIN REEF ROAD, LEFT INTO LOWER GERMISTON ROAD, BACK TO MAIN REEF ROAD, USING THE SAME ROUTES UP TO EASTGATE TAXI RANK.

RETURN JOURNEY: USING THE SAME ROUTE TO PAN AFRICA TAXI RANK, LEFT INTO 2ND STREET, PROCEED TO SELBOURNE, LEFT INTO 12TH AVENUE, RIGHT INTO SELBOURNE NORTH, RIGHT INTO 15TH AVENUE, LEFT INTO SELBOURNE, RIGHT INTO 18TH AVENUE VIA EASTBANK, VIA FAR EASTBANK, RIGHT INTO FAR EASTBANK DRIVE, LEFT INTO SA AVENUE, PROCEED TO SA CRESCENT INTO TSUTSUMANI VILLAGE, BACK INTO TAXI RANK @ 15TH AVENUE

7.1.1.2 ALEXANDRA MAIN TAXI RANK @ 15TH AVENUE (Origin), RANDBURG MAIN TAXI RANK @ HOMESTEAD AND HENDRICK VERWOERD DRIVE (Destination) - GPCOJATA0330(1001KI1001LA00051474)FROM 15TH AVENUE TAXI RANK, TURN RIGHT INTO ROOSEVELT, TURN RIGHT WATT STREET, INTO PAN AFRICA TAXI RANK, LEFT INTO 3RD STREET, RIGHT INTO WATT, LEFT INTO MAIN PRETORIA ROAD, TURN RIGHT ARKWRIGHT ROAD, PROCEED INTO KATHRINE STREET, PROCEED TO GRAYSTON DRIVE, TURN RIGHT INTO SANDTON DRIVE, TURN RIGHT INTO WILLIAM NICO, TURN LEFT REPUBLIC ROAD, TURN RIGHT JAN SMUTS AVENUE, LEFT INTO RANDBURG MALL TAXI RANK(OFF-LOAD & PICK- UP), LEFT INTO JAN SMUTS AVENUE, RIGHT INTO HENDRICK VERWOERD DRIVE, LEFT INTO HOMESTEAD TAXI RANK

RETURN: TURN LEFT INTO HENDRIK VERWORED DRIVE, RIGHT INTO PETER PLACE, LEFT INTO THE SHOPPING CENTER, RETURN TO HENDRIK VERWOERD DRIVE, LEFT INTO JAN SMUTS, RIGHT INTO RANBURG MALL TAXI RANK, PICK-UP, TRAVEL BACK WITH THE SAME ROUTE AS ABOVE.

7.1.1.2 ALEXANDRA MAIN TAXI RANK @ 15TH AVENUE (Origin), MIDRAND MAIN TAXI RANK @ HALFWAY HOUSE (Destination) - GPCOJATA0337(1001KI1001KN00051475)FROM ALEXANDRA MAIN TAXI RANK @ 15TH AVENUE, RIGHT INTO ROOSEVELDT STREET, RIGHT INTO WATT STREET, INTO PAN AFRICA TAXI RANK, LEFT INTO 3RD STREET, RIGHT INTO WATT STREET, RIGHT INTO PRETORIA MAIN ROAD, VIA KELVIN, LEFT INTO ALLANDALE ROAD, RIGHT INTO PRETORIA MAIN ROAD, RIGHT INTO MAIN STREET AT MIDRAND MAIN TAXI RANK (OFF-LOAD), BACK TO MAIN STREET, RIGHT INTO OLD PRETORIA ROAD, RIGHT INTO GRAND CENTRAL (OFF-LOAD PASSENGERS), BACK TO PRETORIA MAIN ROAD, LEFT INTO COOPERATE PARK, BACK TO MAIN PRETORIA ROAD, INTO COOPERATE PARK NORTH, RETURN TO MAIN PRETORIA ROAD, RIGHT INTO OLIFANTS ROAD, LEFT INTO LEVER ROAD IN NOORDWYK, LEFT INTO VODA WORLD, LEFT INTO LE ROUX AVENUE, PROCEED TO CRESWALD STREET, PROCEED TO MIDWAY SHOPPING CENTRE, PROCEED VORNA VALLEY, BACK TO LEVER ROAD, INTO LE ROUX TO HALFWAY HOUSE MAIN TAXI RANK IN MIDRAND.

RETURN JOURNEY: AS DESCRIBED ABOVE IN REVERSE.

7.1.1.2 ALEXANDRA MAIN TAXI RANK @ 15TH AVENUE (Origin), JOHANNESBURG PARK CENTRAL TAXI RANK/JACK MINCER (Destination) - GPCOJATA0326(1001KI1001KS00051476)FROM ALEXANDRA MAIN TAXI RANK @ 15TH AVENUE, RIGHT INTO ROOSEVELDT, RIGHT INTO WATT STREET INTO PAN AFRICA TAXI RANK, LEFT INTO 3RD STREET, RIGHT INTO WATT STREET, LEFT INTO MAIN PRETORIA ROAD PROCEED INTO LOUIS BOTHA AVENUE VIA BALFOUR SHOPPING CENTRE VIA ORANGE GROVE VIA YEOVILLE PROCEED TO CLAREDON PLACE PROCEED TO KLEIN STREET, LEFT INTO BREE STREET, LEFT INTO TWIST STREET INTO JACK MINCER/PARK CENTRAL TAXI RANK.

RETURN JOURNEY: TURN LEFT INTO TWIST INTO CLAREDON PLACE THEN USE THE SAME ROUTE AS ABOVE.

ALTERNATIVE RETURN JOURNEY:

FROM JACK MINCER, LEFT INTO TWIST, TURN RIGHT INTO CLAREDON PLACE, PROCEED TO LOUIS BOTHA, TURN LEFT INTO HOUGHTON DRIVE, PROCEED TO JOE SLOVO DRIVE, RIGHT INTO N1 SOUTH INTO N1 NORTH, OFF-RAMP INTO GREYSTON DRIVE, TURN RIGHT INTO GREYSTON DRIVE, PROCEED TO RAUTENBACH STREET, LEFT INTO FOX STREET, RIGHT INTO THORA CRESENT, LEFT MAIN PRETORIA ROAD, RIGHT INTO 4TH STREET IN MALBORO, RIGHT INTO 1ST AVENUE, LEFT INTO VASCO DA GAMA, RIGHT INTO 16TH AVENUE, RIGHT INTO SELBOURNE STREET INTO 15 TH AVENUE MAIN TAXI RANK.

7.1.1.2 ALEXANDRA MAIN TAXI RANK @ 15TH AVENUE (Origin), DENVER BUS AND TAXI TERMINUS @ MAIN REEF ROAD (Destination) - GPCOJATA0335(1001KI1001LC10051477)FROM ALEXANDRA MAIN TAXI RANK @ 15TH AVENUE, TURN RIGHT INTO ROOSEVELDT STREET, RIGHT INTO WATT STREET, INTO PAN AFRICA TAXI RANK,

LEFT INTO 3RD STREET, RIGHT INTO WATT STREET, INTO MAIN PRETORIA ROAD, PROCEED TO LOUIS BOTHA, TURN, LEFT INTO ACORN AVENUE, LEFT INTO ST PETER ROAD, PROCEED TO BEZUIDENHOUT STREET, PROCEED ECKSTEIN STREET, PROCEED INNES STREET, PROCEED INTO OBSERVATORY AVENUE, JOINING THE CURVE, 5TH STREET, INTO KITCHENER AVENUE, PROCEED TO MARATHON STREET, RIGHT INTO JULES STREET, THEN LEFT INTO 1ST STREET, PROCEED INTO MAIN REEF IN DENVER PROCEED THROUGH TO LOWER GERMISTON(OFF-LOAD AND PICK-UP)

RETURN: USE SAME ROAD UNTIL PAN AFRICA TAXI RANK, LEFT INTO 2ND STREET, PROCEED INTO SELBOURNE, LEFT TO 12TH AVENUE, RIGHT INTO SELBOURNE NORTH, RIGHT INTO 15TH AVENUE, LEFT INTO SELBOURNE, RIGHT TO 18TH AVENUE, LEFT TO ROOSEVELDT VIA EASTBANK, VIA FAR EASTBANK, RIGHT INOT FAR EASTBANK DRIVE,LEFT INTO SOUTH AFRICA CRESCENT IN TSUTSUMANI VILLAGE. BACK TO TAXI RANK IN 15TH AVENUE.

7.1.1.2 ALEXANDRA MAIN TAXI RANK @ 15TH AVENUE (Origin), NATALSPRUIT HOSPITAL TAXI RANK IN KATLEHONG (Destination) - GPCOJATA0323(1001KI1001L510051478)FROM ALEXANDRA MAIN TAXI RANK @ 15TH AVENUE, TURN RIGHT INTO ROOSEVELT, TURN RIGHT INTO WATT STREET, TURN LEFT INTO 2ND STREET, TURN INTO PAN AFRICA TAXI RANK, TURN LEFT INTO LONDON ROAD, TURN RIGHT INTO CANNING ROAD, INTO MAIN ROAD THEN PROCEED TO WORDSWORTH ROAD, TURN LEFT INTO MODDERFONTEIN ROAD, LEFT INTO N3, LEFT INTO R103, INTO REEF ROAD, INTO MASAKHANE STREET, INTO KGOTSO STREET, RIGHT INTO NATALSPRUIT TAXI RANK IN KATLEHONG.

RETURN JOURNEY: FROM KATLEHONG WITH THE SAME ROUTE UP TO PAN AFRICA TAXI RANK, LEFT INTO SECOND STREET, RIGHT INTO SELBOURNE STREET, LEFT INTO 12TH AVENUE, RIGHT INTO SELBOURNE NORTH, RIGHT INTO 15TH AVENUE, LEFT INTO SELBOURNE, RIGHT INTO 18TH AVENUE, LEFT INTO ROOSEVELDT VIA FAR EASTBANK, RIGHT INTO FAR EASTBANK DRIVE, LEFT INTO AFRICA STREET, INTO SOUTH AFIRICA CRESCENT INTO TSUTSUMANI VILLAGE AND RETURN TO 15TH AVENUE TAXI RANK.

- 7.1.1.2 ALEXANDRA MAIN TAXI RANK @ 15TH AVENUE (Origin), KEMPTON PARK STATION TAXI RANK (Destination) -GPCOJATA0309(1001KI1001K610051479)FROM ALEXANDRA MAIN TAXI RANK AT 15TH AVENUE, TURN RIGHT INTO ROOSEVELT ROAD, RIGHT INTO WATT STREET, INTO PAN AFRICA TAXI RANK, RIGHT INTO 2ND STREET, TURN LEFT INTO LONDON ROAD, RIGHT INTO CANNING ROAD, PROCEED INTO MAIN ROAD, PROCEED INTO WORDSWORTH ROAD, TURN LEFT INTO MODDERFONTEIN ROAD, CURVE RIGHT INTO JOHANNESBURG ROAD, PROCEED INTO CENTENARY ROAD, LEFT INTO HIGH STREET, LEFT INTO BLOEMFONTEIN AVENUE, INTO BUS AND TAXI TERMINALS IN MODDERFONTEIN, RETURN BACK INTO BLOEMFONTIEN AVENUE, VIA HIGH STREET, VIA FOUNDERS VIEW (DROP OFF & PICK UP) LEFT INTO (R25) KEMPTON PARK PROCEED TO (M39) KEMPTON PARK, TURN LEFT INTO C.R. SWART STREET, TURN RIGHT INTO PRETORIA ROAD, TURN RIGHT INTO KEMPTON PARK TAXI RANK AND BACK, RETURN THE SAME ROUTE IN REVERSE.
- 7.1.1.2 ALEXANDRA MAIN TAXI RANK @ 15TH AVENUE (Origin), CRADOCK MAIN TAXI RANK IN ROSEBANK (Destination) - GPCOJATA0320(1001KI1001L200051480)FROM ALEXANDRA MAIN TAXI RANK AT 15TH AVENUE, TURN RIGHT INTO ROOSEVELDT, RIGHT INTO WATT STREET, INTO PAN AFRICA TAXI RANK, LEFT INTO 3RD STREET, RIGHT INTO WATT STREET, LEFT INTO MAIN PRETORIA STREET, PROCEED IN LOUIS BOTHA AVENUE, RIGHT INTO CORLETTE DRIVE, LEFT INTO OXFORD ROAD, RIGHT INTO JELLICO STREET, LEFT INTO JAN SMUTS AVENUE, LEFT INTO BOLTON DRIVE, LEFT INTO OXFORD ROAD, TURN LEFT INTO BIERMAN ROAD, RIGHT INTO CRADOCK TAXI RANK IN ROSEBANK AND RETURN SAME ROUTE IN REVERSE.
- 7.1.1.2 ALEXANDRA MAIN TAXI RANK @ 15TH AVENUE (Origin), GATEWAY/CENTURION MAIN TAXI RANK (Destination) -GPCOJATA0304(1001KI1001KM10051481)FROM ALEXANDRA MAIN TAXI RANK AT 15TH AVENUE, TURN RIGHT INTO ROOSEVELDT, TURN LEFT INTO WATT STREET, VIA PAN AFRICA TAXI RANK, TURN RIGHT INTO MAIN PRETORIA ROAD VIA HALFWAY HOUSE TAXI RANK TURN INTO MAIN PRETORIA ROAD, TURN RIGHT INTO BRAKFONTEIN ROAD OFF-LOAD PROCEED INTO HIGHVELD CBD AREA, BACK INTO OLD JOHANESSBURG ROAD, TURN RIGHT INTO ROOIHUISKRAAL AVENUE, TURN INTO SHOPPING COMPLEX IN CENTURION, BACK TO OLD JOHANNESBURG ROAD TURN RIGHT INTO AT VICKI DRIVE CICULAR), BACK TO SAREL BAARD STREET (M25), BACK TO OLD JOHANESSBURG ROAD (101), RIGHT INTO LENCHEN-AVENUE, PROCEED INTO LENCHEN-AVENUE NORTH, INTO SUID STREET, LEFT INTO THE EXISTING TAXI RANK IN CENTURION AND RETURN VIA THE SAME ROUTE IN REVERSE.
- 7.1.1.3 ALEXANDRA MAIN TAXI RANK @ 15TH AVENUE (Origin), CRAIGHALL PARK TEMPORARY ALLOCATED TAXI RANK (Destination) - GPCOJATA0316(1001KI1001KZ00051482)FROM ALEXANDRA MAIN TAXI RANK AT 15TH AVENUE, TURN RIGHT ROOSEVELT, RIGHT INTO WATT STREET,INTO PAN AFRICA TAXI RANK, LEFT INT 3RD STREET TURN RIGHT INTO WATT STREET, LEFT INTO PRETORIA MAIN ROAD, PROCEED TO LOUIS BOTHA 129

AVENUE, TURN RIGHT INTO CORLETT DRIVE, TURN LEFT INTO OXFORD, TURN RIGHT INTO JELLICOE, TURN RIGHT INTO JAN SMUTS AVENUE, TURN LEFT INTO CORNRAD DRIVE, TURN LEFT INTO BARKSTON, TURN BACK AT THE PINEGORIE POST OFFICE INTO CORNARD DRIVE, TURN LEFT INTO JAN SMUTS AVENUE, TURN LEFT INTO RANDBURG TAXI MALL.

RETURN JOURNEY: RIGHT INTO JAN SMUTS, LEFT INTO BOMBAS STREET, LEFT INTO OXFORD ROAD, RIGHT INTO CORLETT DRIVE, LEFT INTO LOUIS BOTHA AVENUE, INTO MAIN PRETORIA ROAD, LEFT INTO WATT STREET VIA PAN AFRICA TAXI RANK, LEFT INTO 2ND STREET INTO SELBOURNE, LEFT INTO 12TH AVENUE, RIGHT INTO SELBOURNE NORTH, RIGHT INTO 15TH AVENUE, LEFT INTO SELBOURNE RIGHT INTO 18TH AVENUE, LEFT INTO ROOSEVELDT, VIA EASTBANK, VIA FAR EASTBANK, RIGHT INTO EASTBANK DRIVE, LEFT INTO SOUTH AFRICA, INTO TSUTSUMANI VILLAGE, TRAVEL BACK USING SAME ROUTE TO 15TH AVENUE TAXI RANK

- 7.1.1.3 ALEXANDRA MAIN TAXI RANK @ 15TH AVENUE (Origin), ALEXANDRA LOCAL OPERATIONS (Destination) -GPCOJATA0327(1001KI1001L900051483)FROM ALEXANDRA MAIN TAXI RANK AT 15TH AVENUE ALEXANDRA VIA THE FOLLOWING ROUTES TO PAN AFRICA: SELBOURNE STREET, INTO JOE NHLANHLA STREET, VASCO DA GAM, MALBORO, ROOSEVELT, EASTBANK, TSUTSUMANI VILLAGE AND LONDON ROAD, AND BACK INTO THE RANK AT 15TH AVENUE RANK, IN REVERSE.
- 7.1.1.3 ALEXANDRA MAIN TAXI RANK @ 15TH AVENUE (Origin), JOHANNESBURG TEMPORARY ALLOCATED TAXI RANK @ CNR ALBERT & DELVERS STREET (Destination) - GPCOJATA0324(1001KI1001L600051484)FROM ALEXANDRA MAIN TAXI RANK AT 15TH AVENUE, RIGHT INTO ROOSEVELDT STREET, RIGHT INTO WATT STREET INTO PAN AFRICA TAXI RANK, LEFT INTO 3RD STREET, RIGHT INTO WATT STREET, LEFT INTO MAIN PRETORIA ROAD, PROCEED TO LOUIS BOTHA AVENUE, PROCEED TO CLARENDON PLACE, PROCEED TO KLEIN STREET, PROCEED INTO VON WILLIEGH STREET, LEFT INTO JOHANNESBURG TEMPOARY ALLOCATED TAXI RANK @ CORNER OF ALBERT AND DELVERS STREET).

RETURN JOURNEY, WITH THE SAME ROUTE UP TO PAN AFRICA TAXI RANK, LEFT INTO 2ND STREET, PROCEED T0 SELBOURNE STREET, LEFT INTO 12TH AVENUE, RIGHT INTO SELBOURNE NORTH, RIGHT INTO 15TH AVENUE, LEFT INTO SELBOURNE, RIGHT INTO 18TH AVENUE, LEFT INTO ROOSEVELDT VIA EASTBANK, FAR EASTBANK, RIGHT INTO FAR EASTBANK DRIVE, LEFT INTO SOUTH AFRICA CRESCENT IN TSUTSUMANI VILLAGE, BACK USING SAME ROUTE TO 15TH AVENUE TAXI RANK.

- 7.1.1.3 ALEXANDRA MAIN TAXI RANK @ 15TH AVENUE (Origin), RIET-GAT TAXI RANK (MABOPANE) (Destination) -GPCOJATA0301(1001KI1001KJ10051486)FROM ALEXANDRA MAIN TAXI RANK AT 15TH AVENUE, RIGHT INTO ROOSEVELT, INTO WATT STREET, VIA PAN AFRICA TAXI RANK, BACK TO INTO MAIN PRETORIA ROAD VIA HALFWAY HOUSE INTO OLD JOHANNESBURG ROAD VIA VALHALLA AND VOORTREKKER HOOGTE INTO POTGIETER STREET. TURN LEFT INTO BLOED STREET, TURN RIGHT INTO D.F MALAN DRIVE WEST, LEFT INTO R80, LEFT CURVE AND PROCEED STRAIGHT INTO R80, TURN RIGHT INTO MABOPANE STATION INTO RIET-GAT TAXI RANK, RETURN VIA THE SAME ROUTE IN REVERSE.
- 7.1.1.3 ALEXANDRA MAIN TAXI RANK @ 15TH AVENUE (Origin), BELLE OMBRE BUS AND TAXI TERMINUS (Destination) -GPCOJATA0302(1001KI1001KK10051487)FROM ALEXANDRA MAIN TAXI RANK AT 15TH AVENUE, TURN RIGHT INTO ROOSEVELDT STREET, INTO WATT STREET, VIA PAN AFRICA TAXI RANK, BACK INTO WATT STREET, TURN LEFT INTO MAIN PRETORIA ROAD VIA HALFWAY HOUSE, INTO OLD JOHANESSBURG ROAD VIA VALHALLA, VIA VOORTREKKER HOOGTE INTO POTGIETER STREET, TURN RIGHT INTO SCHUBART STREET, INTO BELLE OMBRE BUS AND TAXI TERMINUS, RETURN VIA SCHUBART STREET, TURN RIGHT INTO STRUBEN STREET, TURN RIGHT INTO POTGIETER STREET AND RETURN VIA THE SAME ROUTE IN REVERSE.
- 7.1.1.3 ALEXANDRA MAIN TAXI RANK @ 15TH AVENUE (Origin), DOORNFONEIN BUS AND TAXI TERMINALS (RANK) (Destination) - GPCOJATA0314(1001KI1001KX00051488)FROM ALEXANDRA MAIN TAXI RANK AT 15TH AVENUE, TURN RIGHT INTO ROOSEVELDT, RIGHT INTO WATT STREET, PROCEED TO PAN AFRICA TAXI RANK TURN LEFT INTO 3RD STREET, TURN RIGHT INTO WATT STREET, TURN LEFT INTO MAIN PRETORIA ROAD PROCEED INTO LOUIS BOTHA AVENUE, TURN LEFT INTO JOE SLOVO DRIVE, LEFT INTO ST ANDREWS STREET, TURN RIGHT INTO BUS AND TAXI TERMINALS IN DOORFONTEIN.

RETURN JOURNEY: TURN RIGHT INTO CHARLES STREET, BACK INTO JOE SLOVO, RETURN JOUNEY AS DESCRIBED ABOVE IN REVERSE.

7.1.1.3 ALEXANDRA MAIN TAXI RANK @ 15TH AVENUE (Origin), SANDRINGHAM MAIN TAXI RANK (Destination) -GPCOJATA0312(1001KI1001KV00051489)FROM ALEXANDRA MAIN TAXI RANK AT 15TH AVENUE, TURN RIGHT INTO ROOSEVELDT, RIGHT INTO WATT STREET, TURN RIGHT INTO PAN AFRICA TAXI RANK, TURN RIGHT INTO

2ND STREET, TURN LEFT INTO JOHANNESBURG ROAD, PROCEED TO PRETORIA ROAD, LEFT INTO MODDERFONTEIN ROAD, PROCEED INTO GEORGE AVENUE, LEFT INTO ANNE STREET, INTO THE SANDRINGHAM MAIN TAXI RANK.

RETURN JOURNEY: SAME AS ROUTE VERIFIED BY KHUTHELE! (* TO BE COPIED AND PASTE)

- 7.1.1.3 ALEXANDRA MAIN TAXI RANK @ 15TH AVENUE (Origin), EDEN MALL MAIN TAXI RANK (EDENVALE) (Destination) - GPCOJATA0308(1001KI1001KQ00051490)FROM ALEXANDRA MAIN TAXI RANK AT 15TH AVENUE, TURN RIGHT INTO ROOSEVELDT, RIGHT INTO WATT STREET, VIA PAN AFRICA TAXI RANK. TURN RIGHT INTO 2NDSTREET, TURN LEFT INTO LONDON ROAD, RIGHT INTO CANNING AVENUE, PROCEED INTO MAIN ROAD, PROCEED INTO WORDSWORTH ROAD, LEFT INTO MODDERFONTEIN ROAD, RIGHT INTO M37 EDENVALE ROAD, LEFT INTO TERRACE ROAD, VIA SHAKA TAXI RANK, BACK INTO TERRACE ROAD, RIGHT INTO COLUMBUS STREET, PROCEED INTO FOUNTAIN ROAD, TURN LEFT INTO EDENVALE ROAD, OFF LOAD AND PICK UP AT EASTELEIGH TAXI RANK. PROCEED INTO EDENVALE ROAD, TURN LEFT INTO VOORTREKKER AVENUE, TURN LEFT INTO EDEN MALL TAXI RANK, TURN LEFT INTO THIRD STREET, RIGHT INTO VAN RIEBEECK AVENUE, IN RETURN USING THE SAME ROUTES INDICATED ABOVE.
- 7.1.1.3 ALEXANDRA MAIN TAXI RANK @ 15TH AVENUE (Origin), KILLARNEY TEMPORARY ALLOCATED TAXI RANK @KILLARNEY AVENUE AND 3RD STREET (Destination) - GPCOJATA0315(1001KI1001KY00051492)FROM ALEXANDRA MAIN TAXI RANK AT 15TH AVENUE, TURN RIGHT INTO ROOSEVELDT, RIGHT INTO WATT STREET, INTO PAN AFRICA TAXI RANK, LEFT INTO 3RD STREET, RIGHT INTO WATT STREET, LEFT INTO MAIN PRETORIA ROAD, PROCEED TO LOUIS BOTHA AVENUE, RIGHT INTO CORLETT DRIVE, LEFT INTO SCOTT STREET, PROCEED TO ATHOL OAKLANDS STREET, RIGHT INTO KRUGER STREEET, RIGHT INTO 17TH STREET, LEFT INTO CENTRE STREET, RIGHT INTO RIVIERA ROAD, LEFT INTO KILLARNEY AVENUE, INTO 3RD STREET AVENUE TAXI RANK.

RETURN JOURNEY: INTO 3TH STREET, INTO KILLARNEY AVENUE INTO 5TH STREET, BECOMES THE SAME AS ABOVE UP TO PAN AFRICA TAXI RANK. OFF-LOAD PASSENGERS THEN TURN LEFT IN 2ND STREET, RIGHT INTO SELBOURNE, LEFT INTO 12TH AVENUE, RIGHT INTO SELBOURNE NORTH, RIGHT INTO 15TH AVENUE, LEFT INTO SELBOURNE, RIGHT INTO 18TH AVENUE, LEFT INTO ROOSEVELDT, RIGHT INTO FAR EASTBANK DRIVE, LEFT INTO SA AVENUE, RIGHT INTO SA CRESCENT INTO TSUTSUNAMI VILLAGE AND RETURN TO 15TH AVENUE TAXI RANK.

7.1.1.3 JOHANNESBURG JACK MINCER TAXI RANK (Origin), QUEENS (Parktown Estate) (Destination) -GPCOJATA0341(1001YI135KIH00058476)FROM JOHANNESBURG PARK CENTRAL / JACK MINCER TAXI RANK, LOAD, TURN RIGHT INTO TWIST STREET, TURN LEFT INTO CLARENDON PLACE, TURN LEFT INTO BOUNDARY ROAD, TURN LEFT INTO RIDGE ROAD, TURN RIGHT INTO YORK STREET, PROCEED INTO JUBILEE STREET, TURN RIGHT INTO QUEENS STREET, PROCEED TO JOHANNESBURG HOSPITAL TAXI RANK, DROP OFF AND LOAD.

RETURN ROUTE

FROM JOHANNEBSURG HOSPITAL TAXI RANK, LOAD, TURN LEFT INTO JUBILEE STREET, PROCEED AND TURN LEFT INTO RIDGE ROAD, TURN RIGHT INTO BOUNDARY ROAD, TURN RIGHT INTO WILLIES ROAD, TURN LEFT INTO CLAIM STREET, TURN RIGHT INTO PLEIN STREET, PROCEED INTO JOHANNESBURG PARK CENTRAL TAXI RANK, DROP OFF AND LOAD.

7.1.1.4 JOHANNESBURG JACK MINCER TAXI RANK (Origin), Cresta Mall (Beyers Naude Street) (Destination) -GPCOJ(ATA)0348(1001YI1000EL00123462)FROM 15TH AVENUE TAXI RANK, LOAD, PROCEED INTO ROOSEVELT STREET, PROCEED INTO WATT STREET, PROCEED INTO PAN AFRICA TAXI RANK, PROCEED INTO OLD MAIN PRETORIA ROAD, PROCEED INTO LOUIS BOTHA AVENUE, TURN RIGHT INTO CORLETT DRIVE, TURN LEFT INTO OXFORD ROAD, TURN RIGHT INTO JILICOE DRIVE, TURN LEFT INTO JAN SMUTS AVENUE, TURN RIGHT INTO 7TH AVENUE, PROCEED PASS PARKHURST INTO TANA ROAD, TURN RIGHT INTO LINDEN ROAD, PROCEED INTO 3RD AVENUE, PROCEED AND PASS LINDEN, PROCEED INTO REPUBLIC ROAD, TURN LEFT INTO CRESTA SHOPPING CENTER PARKING AND RETURN

1) AOGPGP01105	10 2) SARAPHINA BUYISIWE HLATSH	WAYOB) 1508 LANDROST FLAT, CNR PLAIN AND TWIST,
6	7106280600089	JOHANNESBURG, 2000 ALEXANDRA TAXI
		ASSOCIATION
not available	New OL	5) 1 x 14 (Seating)
6)		Gazette Number: GPGWR273(JHB)NEW APPL (30 Mar 2017)

7.1.) Proposed List of Routes

^{7.1.1.)} Minibus taxi-type service

7.1.1.1. ALEXANDRA MAIN TAXI RANK @ 15TH AVENUE (Origin), SANDTON MAIN TAXI RANK @ 5TH STREET (Destination) - GPCOJATA0331(1001KI1001KU00051436)FROM ALEXANDRA MAIN TAXI RANK @ 15TH AVENUE, TURN RIGHT INTO ROOSEVELDT, RIGHT INTO WATT STREET, INTO PAN AFRICA TAXI RANK, LEFT INTO 3RD STREET, TURN RIGHT INTO WATT STREET, LEFT INTO MAIN PRETORIA ROAD, TURN RIGHT ARKWRITE ROAD, PROCEED TO GRAYSTON DRIVE, TURN LEFT INTO KATHERINE STREET, TURN RIGHT INTO 5TH STREET TAXI RANK, LEFT INTO RIVONIA ROAD, TURN LEFT INTO WEST STREET, LEFT INTO GRAYSTON DRIVE, TURN RIGHT INTO 11TH AVENUE IN BENMORE, PROCEED INTO PARKMORE BUS TAXI TERMINALS, PROCEED TO PARKMORE GARDEN, TURN RIGHT INTO OLYMPIA AVENUE, PROCEED INTO CALORAIN DRIVE, TURN LEFT INTO BALLYCLARE DRIVE, RIGHT INTO RIVER CLUB SHOPPING CEBTRE, BACK INTO COLORANE DRIVE, LEFT INTO SUMMIT DRIVE, INTO BRYANSTON, TURN RIGHT INTO RIVERSIDE SHOPPING CENTRE, BACK INTO BRYNSTON DRIVE, INTO BRYNSTON SHOPPING CENTRE, BACK INTO BRYSTON DRIVE, INTO SUMMIT DIVE, INTO MORNING SIDE SHOPPING CENTRE, LEFT INTO RIVONIA ROAD VI AMORNING SIDE MANOR, INO RIVONIA BOULEVARD, BACK TO RIVONIA ROAD, LEFT INTO 12TH AVENUE, INTO PETERVALE SHOPPING CETRE, BACK INTO RIVONIA ROAD, LEFT INTO WITKOPEN ROAD, TURN RIGHT INTO PAULSHOF, BACK INTO WITKOPEN ROAD, TURN LEFT IN WILLIAM NICOL INOT MONTECASINO BOULEVARD, BACK IN WILLIAM NICOL DRIVE, VIA SLOWNS SHOPPING CENTER, BACK INTO WILLIAM NICOL, LEFT INTO KING FISHER STREET, PROCEED INTO DOUGLAS SHOPPING CENTRE, BACK INTO WILLIAM NICOL, LEFT INTO FOURWAY SHOPPING CENTRE, BACK INTO WILLIAM NICOL VIA FOURWAYS GARDEN VIA LONEHILL SHOPPING CENTRE, BACK INTO MAIN ROAD, LEFT INTO WITKOPEN, LEFT INTO SUNNINGHILL BUSINESS PARK, TURN BACK WITH NANYUKA STREET INTO BOWLING STREET INTO GALOR MANOR, INTO GALOR MANOR SHOPPING CENTRE, LEFT INTO KELVIN DRIVE. INTO WOODMEAD SHOPPING CENTRE, LEFT INTO MAIN PRETORIA ROAD, INTO GIBSON DRIVE, INTO BARKLEY SHOPPING CENTRE, INTO KELVIN SHOPPING CENTRE, BACK INTO MAIN PRETORIA, INTO WOODLANDS DRIVE, LEFT INTO BOWLING STREET, INTO KRAMERVILLE CBD AREA, INTO CATHRINE STREET, **RIGHT INTO 5TH STREET TAXI RANK**

RETURN WITH THE SAME ROUTE AS ABOVE IN REVERSE

- 7.1.1.2. ALEXANDRA MAIN TAXI RANK @ 15TH AVENUE (Origin), REEDS SHOPPING CENTRE IN ROOIHUISKRAAL (Destination) - GPCOJATA0303(1001KI1001KL10051454)FROM ALEXANDRA MAIN TAXI RANK AT 15TH AVENUE, TURN RIGHT INTO ROOSEVELT, TURN LEFT INTO WATT STREET VIA PAN AFRICA TAXI RANK, BACK INTO WATT STREET, TURN RIGHT INTO MAIN PRETORIA ROAD, TURN LEFT INTO MALBORO AVENUE, TURN RIGHT INTO N1 NORTH, TURN LEFT INTO ROOI HUISKRAAL OFF RAMP (121) OLD JOHANNESBURG ROAD (R101), TURN LEFT INTO UITSIG AVENUE, TURN LEFT INTO ROOI HUISKRAAL AVENUE, THE REEDS MALL TAXI RANK AND RETURN VIA THE SAME ROUTE IN REVERSE.
- 7.1.1.3. MIDRAND MAIN TAXI RANK @ HALFWAY HOUSE (Origin), CENTURION TAXI RANK (Destination) -GPCOJATA0305(1001KN1001KT10051455)FROM HALFWAY TAXI RANK, RIGHT INTO OLD PRETORIA MAIN ROAD , RIGHT INTO BRAKFONTEIN ROAD, BACK INTO OLD JOHANNESBURG ROAD (R101), RIGHT INTO ROOIHUISKRAAL AVENUE INTO SHOPPING CENTRE , BACK INTO OLD JOHANNESBURG ROAD, RIGHT INTO SAREL BAARD STREET (M25), DROP OFF AND PICK UP AT VICKI DRIVE (CICULAR), BACK INTO SAREL STREET (M25), RIGHT INTO OLD JOHANNESBURG ROAD (R101), RIGHT INTO LENCHEN-AVENUE, PROCCED INTO LENCHEN-AVENUE NORTH, PROCEED INTO SUID STREET, LEFT INTO THE BUS AND TAXI TERMINAL IN CENTURION AND RETURN VIA THE SAME ROUTE IN REVERSE.
- 7.1.1.4. JOHANNESBURG PARK CENTRAL TAXI RANK/JACK MINCER (Origin), LIMBRO PARK BUSINESS CENTRE TEMPORARY ALLOCATED TAXI RANK (Destination) - GPCOJATA0332(1001KS1001KW00051456)FROM JCK MINCER PARK CENTRAL TAXI RANK, TURN LEFT INTO TWIST, TURN RIGHT INTO CLARANDON PLACE, PROCEED INTO LOUI BOTHA AVE, TURN RIGHT INTO HATHON STREET, TURNLEFT INTO JOSEPH STREET, TURN RIGHT INTO ATHOL, TURN LEFT INTO JHB ROAD, TURN LEFT MODDERFONTEIN ROAD, TURN LEFT WORDSWORTH STREET, TURN RIGHT INTO SHAKESPEAR STREET,
- 7.1.1.5. JOHANNESBURG PARK CENTRAL TAXI RANK/JACK MINCER (Origin), RANDBURG MAIN TAXI RANK @ HOMESTEAD ROAD (Destination) - GPCOJATA0325(1001KS1001L700051457)FROM JOHANNESBURG PARK CENTRAL TAXI RANK, LEFT INTO TWIST STREET PROCEED INTO EMPIRE ROAD, RIGHT INTO JAN SMUTS AVENUE, LEFT INTO RANDBURG TAXI RANK (OFF-LOAD), BACK INTO JAN SMUTS, RIGHT INTO HENDRICK VERWOERD DRIVE, LEFT INTO HOMESTEAD TAXI RANK (OFF-LOAD), BACK INTO HENDRICK VERWOERD INTO MAIN ROAD, TURN LEFT INTO WILLIAM NICOL, INTO SLOWNS SHOPPING CENTRE, BACK INTO WILLIAM NICOL, RIGHT INTO PETER PLACE, INTO HOMESTEAD TAXI RANK. RETURN WITH THE SAME ROUTE AS ABOVE

- 7.1.1.6. JOHANNESBURG PARK CENTRAL TAXI RANK/JACK MINCER (Origin), SANDTON MAIN TAXI RANK @ 5TH STREET (Destination) - GPCOJATA0329(1001KS1001KU00051458)FROM JOHANNESBURG PARK CENTRAL TAXI RANK, LEFT INTO TWIST STREET, RIGHT CLARENDON PLACE, PROCEED TO LOUIS BOTHA, LEFT HOUGHTON DRIVE, PROCEED TO JOE SLOVO DRIVE TURN INTO RIGHT 2ND STREET, LEFT INTO WEST STREET, PROCEED INTO CENTRAL STREET, RIGHT INTO KRUGER STREET, LEFT INTO ATHOL OAKLANDS, VIA BERNAM, LEFT INTO CORLETT DRIVE, RIGHT INTO RUDD, VIA ILLOVO, INTO RIVONIA ROAD, LEFT INTO WITKOPPEN, INTO CAMBRIDGE ROAD IN PETERVALE. BACK TO SANDTON MAIN TAXI RANK AT 5TH STREET AND BACK IN THE SAME ROUTE IN REVERSE.
- 7.1.1.7. JOHANNESBURG PARK CENTRAL TAXI RANK/JACK MINCER (Origin), CENTURION TAXI RANK (Destination) -GPCOJATA0310(1001KS1001KT10051459)FROM JOHANNESBURG PARK CENTRAL TAXI RANK, LEFT INTO TWIST STREET, TURN RIGHT CLARENDON PLACE, PROCEED INTO LOUIS BOTHA AVENUE, LEFT INTO HOUGHTON DRIVE, PROCEED TO JOE SLOVO DRIVE PROCEED INTO N1 NORTH, RIGHT INTO OLIFANTSFONTEIN OFF RAMP, LEFT INTO OLD PRETORIA ROAD, RIGHT BRAKFONTEIN ROAD, PROCEED INTO HIGHVELD CBD AREA, BACK INTO OLD PRETORIA ROAD, BACK INTO OLD JOHANESSBURG ROAD, RIGHT INTO ROOIHUIS KRAAL AVE INTO THE SHOPPING COMPLEX, BACK INTO OLD JOHANNESBURG ROAD R101, RIGHT INTO SAREL BAAND STREET, M25,PROCEED VICKI DRIVE (CICULAR), SAREL STREET (M25),RIGHT INTO OLD JOHANESSBURG ROAD, (R101), RIGHT INTO LENCHEN AVENUE, NORTH, SUID STREET, TO CENTURION EXISTING TAXI RANK AND RETURN VIA THE SAME ROUTE.
- 7.1.1.8. JOHANNESBURG PARK CENTRAL TAXI RANK/JACK MINCER (Origin), WATERFRONT/AVENTURA GOLF MAIN TAXI RANK (Destination) - GPCOJATA0318(1001KS1001L100051460)FROM JOHANNESBURG PARK CENTRAL TAXI RANK, LEFT INTO TWIST, PROCEED TO CLAREDON PLACE, PROCEED TO EMPIRE ROAD, RIGHT INTO JAN SMUTS, LEFT INTO REPUBLIC ROAD, LEFT INTO WATER FRONT SHOPPING CENTRE (AVENTURA GOLF MAIN TAXI RANK).

RETURN: THE SAME ROUTE IN REVERSE UP TO EMPIRE ROAD, RIGHT INTO CLAREDON PLACE, RIGHT INTO CLAIM STREET, RIGHT INTO PLEIN STREETINTO JACK MINCER TAXI RANK

7.1.1.9. JOHANNESBURG PARK CENTRAL TAXI RANK/JACK MINCER (Origin), BRYANSTON TEMPORARY ALLOCATED TAXI RANK (Destination) - GPCOJATA0317(1001KS1001L000051461)FROM JOHANNESBURG PARK CENTRAL TAXI RANK, TURN LEFT INTO TWIST STREET, INTO EMPIRE ROAD, RIGHT INTO JAN SMUTS AVENUE, RIGHT INTO WILLIAM NICOL HIGHWAY, INTO BRYANSTON SHOPPING CENTRE TEMPORARY ALLOCATED TAXI RANK AT CORNER HOBART ROAD AND WILLIAM NICOL HIGHWAY.

RETURN: INTO WILLIAM NICOL, VIA SILOWNS BACK INT WILLIAM NICOL, INTO JAN SMUTS, LEFT INTO EMPIRE, RIGHT INTO CLAIM STREET, AND RIGHT INTO PLEIN STREET INTO PARK CENTRAL.

- 7.1.1.1 JOHANNESBURG PARK CENTRAL TAXI RANK/JACK MINCER (Origin), LIMBRO PARK BUSINESS CENTRE TEMPORARY ALLOCATED TAXI RANK (Destination) - GPCOJATA0313(1001KS1001KW00051462)FROM JOHANNESBURG PARK CENTRAL TAXI RANK, TURN RIGHT INTO TWIST, CLAREDON PLACE, LOUIS BOTHA AVENUE, RIGHT INTO DUNNATOR, HATHORN, LEFT VILJOEN, JOSEPH AVENUE, ATHOL, JOHANESSBURG ROAD. LEFT INTO 2ND STREET, CORLET DRIVE, VAN DER LINDE, CANNING ROAD, MAIN ROAD, SHAKESPEARE ROAD, RIGHT VICTORIA ROAD, LEFT INTO SRD ROAD, RIGHT INTO LONDON ROAD, LEFT INTO 1ST ROAD, LEFT INTO 2ND AVENUE, RIGHT INTO 3RD ROAD, LEFT INTO MALBORO ROAD, RIGHT INTO LIMBRO PARK BUSINESS CENTRE TEMPORARY ALLOCATED TAXI RANK AND RETURN WITH THE SAME ROUTE IN REVERSE.
- 7.1.1.1 JOHANNESBURG PARK CENTRAL TAXI RANK/JACK MINCER (Origin), MIDRAND MAIN TAXI RANK @ HALFWAY HOUSE (Destination) - GPCOJATA0339(1001KS1001KN00051463)FROM JOHANNESBURG PARK CENTRAL TAXI RANK/ JACK MINCER IN NOORD STREET INTO TWIST STREET, INTO CLARENDON PLACE, INTO LOUIS BOTHA AVENUE, INTO HOUGHTON DRIVE, INTO N1 NORTH. RIGHT MALBORO DRIVE, LEFT INTO MAIN PRETORIA ROAD VIA KELVIN, RIGHT INTO GIBSON DRIVE, INTO BUCCLEUCH SHOPPING CENTRE, BACK INTO MAIN PRETORIA ROAD, RIGHT INTO WOODMEAD DRIVE, RIGHT INTO WOODMEAD SHOPPING CENTRE (OFF-LOAD & PICK-UP PASSENGERS), BACK INTO WOODMEAD DRIVE, TURN RIGHT INTO R564, WOODMEAD NORTH, TURN LEFT INTO MAIN PRETORIA ROAD, TURN LEFT INTO ALLANDALE DRIVE, TURN RIGHT INTO BEKKER STREET, INTO WATERFALL PARK (OFF-LOAD & PICK-UP PASSENGERS), PROCEED INTO VORNA VALLEY SHOPPING CENTRE, BACK INTO LEVER ROAD, PROCEED TO HALFWAY SHOPPING CENTRE, BACK TO LEVER ROAD, INTO MIDWAY SHOPPING CENTRE, PROCEED TO SUPER SPAR SHOPPING CENTRE, PROCEED INTO VODA WORLD, THEN PROCEED TO NOORDWYK SHOPPING CENTRE, BACK INTO LE ROUX AVE, VIA CENETARY CENTRE, INTO GRAND CENTRAL (OFF-LOAD & PICK UP PASSENGERS), BACK INTO LE ROUX AVE, VIA CENETARY CENTRE, INTO GRAND CENTRAL (OFF-LOAD & PICK UP PASSENGERS), BACK INTO LE ROUX AVE, VIA CENETARY CENTRE, INTO GRAND CENTRAL (OFF-LOAD & PICK UP PASSENGERS), BACK INTO RICHARDS AVENUE, VIA GALLAGER ESTATE, TURN INTO MAIN PRETORIA ROAD, INTO HALFWAY HOUSE TAXI RANK,

TURN RIGHT INTO MAIN PRETORIA ROAD VIA CROWTHRONE, BACK INTO MAIN PRETORIA ROAD, INTO COOPERATE PARK INDUSTRY, BACK TO PRETORIA ROAD INTO COOPERATES PARK NORTH, TURN RIGHT INTO SAMRAND PARK, TURN LEFT INTO OLIEVENHOUTBOSCH VIA KOSMOSDAL INDUSTRY (PICK UP & OFF-LOAD), INTO SAMRAND INDUSTRIAL AREA, BACK WITH THE SAME ROUTE TO JOHANNESBURG IN REVERSE.

- 7.1.1.1 JOHANNESBURG PARK CENTRAL TAXI RANK/JACK MINCER (Origin), NORWOOD BUS AND TAXI TERMINAL AT ATHOL AND HAMLIN STREET (Destination) - GPCOJATA0321(1001KS1001L300051464)FROM JOHANNESBURG PARK CENTRAL TAXI RANK/ JACK MINCER TAXI RANK, LEFT INTO TWIST STREET, INTO CLAREDON PLACE, LOUIS BOTHA, TURN LEFT INTO OSBORN DRIVE, TURN RIGHT INTO GRANT AVENUE, PROCEED INTO 6TH AVENUE, TURN RIGHT INTO NORWOOD SHOPPING CENTRE, BACK INTO 6TH AVENUE, TURN RIGHT INTO HAMLIN EXTENSION, TURN INTO BUS AND TAXI TERMINAL AT ATHOL ROAD, BACK INTO HAMLIN STREET, TURN RIGHT INTO SCOTTS STREET (OFF-LOAD & PICK UP PASSENGERS), BACK INTO HAMLIN STREET, INTO BUS & TAXI TERMINAL AND RETURN VIA THE SAME ROUTE IN REVERSE.
- 7.1.1.1 JOHANNESBURG PARK CENTRAL TAXI RANK/JACK MINCER (Origin), MODDERFONTEIN BUS AND TAXI TERMINUS (Destination) - GPCOJATA0322(1001KS1001L400051465)FROM JOHANNESBURG PARK CENTRAL TAXI RANK/ JACK MINCER, TURN LEFT INTO TWIST STREET AND TURN RIGHT INTO CLARENDON PLACE JOINING LOUIS BOTHA AVENUE. PROCEEDING TO ORANGE GROVE AND RIGHT INTO DUNNATOR STREET, LEFT INTO HATHORN STREET STRAIGHT INTO GEORGE AVENUE AND RIGHT INTO CLUB STREET, RIGHT INTO 8TH AVENUE, RIGHT INTO 4TH STREET, TURN LEFT INTO VAN RIEBEECK IN EDENVALE AND PROCEED WITH VAN RIEBEECK STREET, TURN RIGHT INTO GREENSTONE SHOPPING CENTRE, BACK INTO EDENVALE ROAD THEN PROCEED LONGMEADOW BUSSINESS PARK (OFF-LOAD AND LOAD PASSENGERS AT EAST CIRCLE), TURN LEFT INTO MODDERFONTEIN ROAD, (R25), CURVE LEFT INTO JOHANNESBURG ROAD, PROCEEDING INTO CANRENARY STREET, LEFT HIGH STREET, LEFT AGAIN INTO BLOEMFONTEIN AVENUE, UP TO MODDERFONTEIN BUS AND TAXI TERMINUS.

RETURN JOURNEY: BACK INTO BLOEFONTEIN AVENUE, INTO GEORGE STREET, RIGHT INTO MODDERFONTEIN ROAD (R25) CIRCLE, INTO FOUNDERS VIEW BUSINESS INDUSTRY, BACK INTO MODDERFONTEIN ROAD (R25) INTO THE SAME ROUTE DESCRIBED ABOVE TO JOHANNESBURG.

7.1.1.1 JOHANNESBURG PARK CENTRAL TAXI RANK/JACK MINCER (Origin), FOURWAYS SHOPPING CENTRE MAIN TAXI RANK (Destination) - GPCOJATA0338(1001KS1001LE00051466)FROM JOHANNESBURG PARK CENTRAL TAXI RANK/ JACK MINCER, TURN LEFT INTO TWIST STREET, TURN RIGHT INTO CLAREDON PLACE, PROCEED TO LOUIS BOTHA AVENUE, TURN LEFT INTO HOUGHTON DRIVE, PROCEED TO JOE SLOVO DRIVE, INTO N1 NORTH , PROCEED TO BEN SCHOEMAN INTO ROODEPOORT HIGHWAY, TURN LEFT R511 WILLIAM NICOL DRIVE, TURN SLOWNS SHOPPING CENTER, BACK INTO WILLIAM NICOL, LEFT INTO KING FISCHER STREET, INTO DOUGLASDALE SHOPPING CENTRE, BACK INTO WILLIAM NICOL, TURN RIGHT INTO MONTE CASINO BULARVARD, INTO TAXI RANK AT MONTE CASINO (OFF-LOADING & PICK UP PASSENGERS), TURN LEFT INTO WITTENKOPEN ROAD, RIGHT INTO PINELOPE STREET, INTO FOURWAYS CROSSING SHOPPING CENTRE, LEFT INTO WILLIAM NICOL, INTO GRAIGAVON STREET, INTO FOURWAY SHOPPING CENTRE (OFF-LOADING PASSENGERS), PROCEED TO ROOS STREET, TURN RIGHT INTO URANIUM STREET, RIGHT INTO LONEHILL BULAVARD INTO LONHILLE SHOPPING CENTRE, INTO TAXI LOADING BAY,

RETURN JOURNEY:

TURN RIGHT INTO LONEHILLE BOULEVARD, TURN LEFT INTO MAIN ROAD LEFT INTO ZINNIA ROAD INTO CASTLE KAYALAMI. BACK INTO MAIN ROAD. TURN RIGHT INTO WITKOPPEN ROAD, RIGHT INTO WILLIAM NICOL, AND LEFT INTO GRAIGAVON INTO FOURWAYS TAXI RANK. BACK TO JOHANNESBURG USING THE SAME ROUTE.

7.1.1.1 JOHANNESBURG PARK CENTRAL TAXI RANK/JACK MINCER (Origin), SANDTON MAIN TAXI RANK @ 5TH STREET (Destination) - GPCOJATA0328(1001KS1001KU00051467)FROM JOHANNESBURG PARK CENTRAL TAXI RANK/ JACK MINCER, TURN LEFT INTO TWIST, TURN RIGHT INTO CLARENDEN PLACE, PROCEED TO LOUIS BOTHA AVENUE, LEFT INTO HOUGHTON DRIVE INTO JOE SLOVO DRIVE, TURN RIGHT INTO NEWTON ROAD, TURN LEFT WEST STREET, PROCEED STRAIGHT INTO CENTRAL STREET. TURN RIGHT INTO PRETORIA STREET VIA OAKLANDS, LEFT INTO KRUGER STREET, TURN LEFT INTO ATHOL OAKLANDS ROADS VIA BERNAM, TURN LEFT INTO CENTRAL AVENUE, TURN RIGHT INTO RIVONIA ROAD. LEFT INTO SANDTON TAXI RANK, BACK INTO RIVONIA ROAD, TURN LEFT INTO GRAYSTON DRIVE, TURN RIGHT INTO 11TH STREET IN BENMORE. VIA PARKMORE BUS AND TAXI TERMINAL , PROCEED TO PARKMORE GARDERNS, TURN RIGHT INTO OLYMPIA AVENUE, PROCEED INTO COLERAINE DRIVE TURN LEFT INTO BALLYCLARE DRIVE, RIGHT INTO RIVER CLUB SHOPPING CETRE, LFET INTO COLERAINE DRIVE, TURN LEFT INTO SUMMIT DRIVE INTO RIVERSIDE SHOPING CENTRE, BACK INTO BRYNSTON DRIVE, BACK INTO SUMMIT DRIVE VIA MORNING

SHOPPING CENTRE, PROCEED TO MORNING SIDE MANOR, BACK INTO RIVONIA ROAD, RIGHT INTO RIVONIA BOULERVARD,LEFT INTO 12TH STREET, PETER VALE BACK INTO RIVONIA ROAD, LEFT INTO WITKOPEN,R564, LEFT INTO CAMBRIDGE BUSINESS PARK, INTO CAMBRIDGE ROAD INTO PETER VALE, TURN RIGHT INTO PAULSHOF PROCEED TO UMHLANGA AVENUE, LEFT INTO WITKOPEN ROAD(R564), LEFT INTO RIVONIA ROAD, PROCEED TO LEEUKOP GOLF COURSE.RETURN TO LEEUKOP ROAD INTO THE SHOPPING CENTER, INTO RIVONIA ROAD,LEFT INTO WITKOPEN, LEFT INTO NANYUKI ROAD INT SUNNINGHILL BUSINNES PARK, BACK INTO NANYUKI ROAD INTO BOLLING AVENUE, INTO GALOR MANOR, RIGHT INTO GALOR MANOR SHOPPING CENTER, BACK INTO BOLLING ROAD, STRAIGHT INTO KRAMER VILLE CBD AREA, PROCEED TO CATHRINE STREET, INTO 5TH STREET TAXI RANK IN SANDTON.

7.1.1.1 JOHANNESBURG PARK CENTRAL TAXI RANK/JACK MINCER (Origin), JABULA MAIN TAXI RANK IN EDENVALE (Destination) - GPCOJATA0334(1001KS1001LB10051468)FROM JOHNNESBURG PARK CENTRAL TAXI RANK, TURN LEFT INTO TWIST STREET, TURN RIGHT INTO CLARENDON PLACE, PROCEED TO LOUIS BOTHA, TURN RIGHT INTO 7TH STR, LEFT INTO 9TH, RIGHT INTO 8TH AVENUE, PROCEED TO CLUB STR PROCEED INTO LINKSFIELD ROAD VIA GLENDOWER, INTO 8TH AVENUE, RIGHT INTO 4TH STREET, RIGHT INTO VAN RIEBECK AVENUE (OFF-LOAD AT EDENMALL RANK) BACK INTO VAN RIEBECK STREET (OFF-LOADING AT EASTLEIGH), BACK INTO EDENVALE ROAD, RIGHT INTO GREENSTONE SHOPPING CENTRE, BACK INTO EDENVALE ROAD INTO LONG MEADOW CIRCLE, BACK INTO EDENVALE ROAD, INTO VAN RIEBECK STREET, RIGHT INTO 7TH STREET, PROCEED INTO JABULA TAXI RANK IN EDENVALE.

RETURN: FROM 7TH STREET, TURN RIGHT INTO POTGIETER STREET, USING THE SAME ROUTE AS ABOVE IN REVERSE.

- 7.1.1.1 MIDRAND MAIN TAXI RANK @ HALFWAY HOUSE (Origin), BELLE OMBRE BUS AND TAXI TERMINUS (Destination) -GPCOJATA0307(1001KN1001KK10051469)FROM MIDRAND MAIN TAXI RANK, TURN RIGHT INTO MAIN STREET, TURN RIGHT INTO PRETORIA MAIN ROAD, TURN RIGHT INTO BRAKFONTEIN ROAD, PROCEED TO HIGHVELD CBD AREA, BACK INTO OLD JOHANNESBURG ROAD, TURN RIGHT INTO ROOIHUISKRAAL INTO THE SHOPPING COMPLEX, BACK INTO OLD JOHANNESBURG ROAD, VIA VALHALLA, PROCEED TO VOORTREKKER HOOGTE, INTO POTGIETER STREET, INTO BELLE OMBRE TAXI AND BUS TERMINALS. RETURN JOURNEY INTO SCHUBART STREET INTO THE SAME ROUTE DESCRIBED ABOVE.
- 7.1.1.1 MIDRAND MAIN TAXI RANK @ HALFWAY HOUSE (Origin), RIET-GAT TAXI RANK (MABOPANE) (Destination) -GPCOJATA0333(1001KN1001KJ10051470)FROM MIDRAND TAXI RANK, LOAD, TURN RIGHT INTO SOUTH STREET, tURN RIGHT INTO OLD PRETORIA MAIN ROAD, PROCEED STRAIGHT INTO VALLALA VOORTREKKER HOOGTER, PROCEED STRAIGHT INTO POTGIETER STREET, TURN LEFT BLOED STREET, TURN RIGHT INTO DF MALAN DRIVE WEST, TURN LEFT INTO R80 (MABOPANE HIGHWAY), PROCEED AND TURN LEFT INTO MABOPANE STATION REITGAT TAXI RANK, DROP OFF AND LOAD
- 7.1.1.1 RANDBURG MALL TAXI RANK @ JAN SMUTS & HENDRICK VERWOERD DRIVE (Origin), JOHANNESBURG PARK CENTRAL TAXI RANK/JACK MINCER (Destination) - GPCOJATA0340(1001L81001KS00051471)FROM RANDBURG MALL TAXI RANK AT JAN SMUTS AND HENDRICK VERWOERD AVENUES, TURN RIGHT INTO JAN SMUTS AVENUE, LEFT INTO WELLS AVENUE, PROCEED INTO MAIN AVENUE, RIGHT INTO 4TH AVENUE, PROCEED INTO 7TH AVENUE, LEFT INTO NEW TOWN AVENUE, VIA KILLARNEY, RIGHT INTO JOE SLOVO DRIVE, PROCEED INTO HOUGHTON DRIVE, RIGHT INTO LOUIS BOTHA AVENUE, TURN LEFT INTO CLAIM STREET, TURN RIGHT INTO PLEIN STREET INTO JACK MINCER/PARK CENTRAL TAXI RANK.

RETURN JOURNEY: LEFT INTO TWIST STREET, RIGHT INTO CLAREDON PLACE, THEN FOLLOW THE ROUTE AS ABOVE.

7.1.1.2 SANDTON MAIN TAXI RANK @ 5TH STREET (Origin), BELLE OMBRE BUS AND TAXI TERMINUS (Destination) -GPCOJATA0311(1001KU1001KK10051472)FROM SANDTON MAIN TAXI RANK AT 5TH STREET, INTO KATHRINE STREET TURN RIGHT INTO MARLBORO DRIVE, TURN LEFT INTO N1 NORTH PROCEED INTO POTGIETER STREET, INTO BELLE OMBRE TAXI AND BUS AND TERMINALS.

RETURN JOURNEY : INTO SCHUBART AND INTO N1 NO SOUTH, TURN LEFT INTO ROODEPOORT HIGHWAY, TURN LEFT INTO RIVONIA OFF-RAMP INTO RIVONIA ROAD VIA RIVONIA MORNING SIDE , TURN RIGHT INTO SANDTON TAXI RANK.

7.1.1.2 ALEXANDRA MAIN TAXI RANK @ 15TH AVENUE (Origin), EASTGATE MAIN TAXI RANK @ THE SHOPPING CENTRE (Destination) - GPCOJATA0336(1001KI1001LD10051473)STARTING FROM ALEXANDRA MAIN TAXI RANK AT 15TH AVENUE TAXI RANK, TURN RIGHT INTO ROOSEVELDT, RIGHT INTO WATT STREET, INTO PAN AFRICA TAXI RANK, LEFT INTO 3RD STREET, RIGHT INTO WATT STREET, LEFT INTO MAIN PRETORIA ROAD, PROCEED

TO LOUIS BOTHA AVENUE, LEFT INTO ATHOL AVENUE, PROCEED LEFT INTO FREDERICK STREET. PROCEED INTO FRIEDLAND AVENUE, INTO QUEENS STREET, LEFT INTO CUMBERLAND ROAD, PROCEED INTO BRADFORD ROAD, LEFT INTO EASTGATE TAXI RANK. (OFFLOAD AND PICK-UP PASSENGERS). RETURN INTO CUMBERLAND ROAD, LEFT INTO BEDFORDVIEW SHOPPING COMPLEX, BACK INTO CUMBERLAND ROAD, LEFT INTO KITCHENER AVENUE THROUGH TO MARATHON STREET, RIGHT INTO JULES STREET, TURN LEFT INTO 1ST STREET JOIN MAIN REEF ROAD, LEFT INTO LOWER GERMISTON ROAD, BACK TO MAIN REEF ROAD, USING THE SAME ROUTES UP TO EASTGATE TAXI RANK.

RETURN JOURNEY: USING THE SAME ROUTE TO PAN AFRICA TAXI RANK, LEFT INTO 2ND STREET, PROCEED TO SELBOURNE, LEFT INTO 12TH AVENUE, RIGHT INTO SELBOURNE NORTH, RIGHT INTO 15TH AVENUE, LEFT INTO SELBOURNE, RIGHT INTO 18TH AVENUE VIA EASTBANK, VIA FAR EASTBANK, RIGHT INTO FAR EASTBANK DRIVE, LEFT INTO SA AVENUE, PROCEED TO SA CRESCENT INTO TSUTSUMANI VILLAGE, BACK INTO TAXI RANK @ 15TH AVENUE

7.1.1.2 ALEXANDRA MAIN TAXI RANK @ 15TH AVENUE (Origin), RANDBURG MAIN TAXI RANK @ HOMESTEAD AND HENDRICK VERWOERD DRIVE (Destination) - GPCOJATA0330(1001KI1001LA00051474)FROM 15TH AVENUE TAXI RANK, TURN RIGHT INTO ROOSEVELT, TURN RIGHT WATT STREET, INTO PAN AFRICA TAXI RANK, LEFT INTO 3RD STREET, RIGHT INTO WATT, LEFT INTO MAIN PRETORIA ROAD, TURN RIGHT ARKWRIGHT ROAD, PROCEED INTO KATHRINE STREET, PROCEED TO GRAYSTON DRIVE, TURN RIGHT INTO SANDTON DRIVE, TURN RIGHT INTO WILLIAM NICO, TURN LEFT REPUBLIC ROAD, TURN RIGHT JAN SMUTS AVENUE, LEFT INTO RANDBURG MALL TAXI RANK(OFF-LOAD & PICK- UP), LEFT INTO JAN SMUTS AVENUE, RIGHT INTO HENDRICK VERWOERD DRIVE, LEFT INTO HOMESTEAD TAXI RANK

RETURN: TURN LEFT INTO HENDRIK VERWORED DRIVE, RIGHT INTO PETER PLACE, LEFT INTO THE SHOPPING CENTER, RETURN TO HENDRIK VERWOERD DRIVE, LEFT INTO JAN SMUTS, RIGHT INTO RANBURG MALL TAXI RANK, PICK-UP, TRAVEL BACK WITH THE SAME ROUTE AS ABOVE.

7.1.1.2 ALEXANDRA MAIN TAXI RANK @ 15TH AVENUE (Origin), MIDRAND MAIN TAXI RANK @ HALFWAY HOUSE (Destination) - GPCOJATA0337(1001KI1001KN00051475)FROM ALEXANDRA MAIN TAXI RANK @ 15TH AVENUE, RIGHT INTO ROOSEVELDT STREET, RIGHT INTO WATT STREET, INTO PAN AFRICA TAXI RANK, LEFT INTO 3RD STREET, RIGHT INTO WATT STREET, RIGHT INTO PRETORIA MAIN ROAD, VIA KELVIN, LEFT INTO ALLANDALE ROAD, RIGHT INTO PRETORIA MAIN ROAD, RIGHT INTO PRETORIA MAIN STREET AT MIDRAND MAIN TAXI RANK (OFF-LOAD), BACK TO MAIN STREET, RIGHT INTO OLD PRETORIA ROAD, RIGHT INTO GRAND CENTRAL (OFF-LOAD PASSENGERS), BACK TO PRETORIA MAIN ROAD, LEFT INTO COOPERATE PARK, BACK TO MAIN PRETORIA ROAD, INTO COOPERATE PARK NORTH, RETURN TO MAIN PRETORIA ROAD, RIGHT INTO OLIFANTS ROAD, LEFT INTO LEVER ROAD IN NOORDWYK, LEFT INTO VODA WORLD, LEFT INTO LE ROUX AVENUE, PROCEED TO CRESWALD STREET, PROCEED TO MIDWAY SHOPPING CENTRE, PROCEED VORNA VALLEY, BACK TO LEVER ROAD, INTO LE ROUX TO HALFWAY HOUSE MAIN TAXI RANK IN MIDRAND.

RETURN JOURNEY: AS DESCRIBED ABOVE IN REVERSE.

7.1.1.2 ALEXANDRA MAIN TAXI RANK @ 15TH AVENUE (Origin), JOHANNESBURG PARK CENTRAL TAXI RANK/JACK MINCER (Destination) - GPCOJATA0326(1001KI1001KS00051476)FROM ALEXANDRA MAIN TAXI RANK @ 15TH AVENUE, RIGHT INTO ROOSEVELDT, RIGHT INTO WATT STREET INTO PAN AFRICA TAXI RANK, LEFT INTO 3RD STREET, RIGHT INTO WATT STREET, LEFT INTO MAIN PRETORIA ROAD PROCEED INTO LOUIS BOTHA AVENUE VIA BALFOUR SHOPPING CENTRE VIA ORANGE GROVE VIA YEOVILLE PROCEED TO CLAREDON PLACE PROCEED TO KLEIN STREET, LEFT INTO BREE STREET, LEFT INTO TWIST STREET INTO JACK MINCER/PARK CENTRAL TAXI RANK.

RETURN JOURNEY: TURN LEFT INTO TWIST INTO CLAREDON PLACE THEN USE THE SAME ROUTE AS ABOVE.

ALTERNATIVE RETURN JOURNEY:

FROM JACK MINCER, LEFT INTO TWIST, TURN RIGHT INTO CLAREDON PLACE, PROCEED TO LOUIS BOTHA, TURN LEFT INTO HOUGHTON DRIVE, PROCEED TO JOE SLOVO DRIVE, RIGHT INTO N1 SOUTH INTO N1 NORTH, OFF-RAMP INTO GREYSTON DRIVE, TURN RIGHT INTO GREYSTON DRIVE, PROCEED TO RAUTENBACH STREET, LEFT INTO FOX STREET, RIGHT INTO THORA CRESENT, LEFT MAIN PRETORIA ROAD, RIGHT INTO 4TH STREET IN MALBORO, RIGHT INTO 1ST AVENUE, LEFT INTO VASCO DA GAMA, RIGHT INTO 16TH AVENUE, RIGHT INTO SELBOURNE STREET INTO 15 TH AVENUE MAIN TAXI RANK.

7.1.1.2 ALEXANDRA MAIN TAXI RANK @ 15TH AVENUE (Origin), DENVER BUS AND TAXI TERMINUS @ MAIN REEF ROAD (Destination) - GPCOJATA0335(1001KI1001LC10051477)FROM ALEXANDRA MAIN TAXI RANK @ 15TH AVENUE, TURN RIGHT INTO ROOSEVELDT STREET, RIGHT INTO WATT STREET, INTO PAN AFRICA TAXI RANK, LEFT INTO 3RD STREET, RIGHT INTO WATT STREET, INTO MAIN PRETORIA ROAD, PROCEED TO LOUIS BOTHA, TURN , LEFT INTO ACORN AVENUE, LEFT INTO ST PETER ROAD, PROCEED TO BEZUIDENHOUT STREET, PROCEED ECKSTEIN STREET, PROCEED INNES STREET, PROCEED INTO OBSERVATORY AVENUE, JOINING THE CURVE, 5TH STREET, INTO KITCHENER AVENUE, PROCEED TO MARATHON STREET, RIGHT INTO JULES STREET, THEN LEFT INTO 1ST STREET, PROCEED INTO MAIN REEF IN DENVER PROCEED THROUGH TO LOWER GERMISTON(OFF-LOAD AND PICK-UP)

RETURN: USE SAME ROAD UNTIL PAN AFRICA TAXI RANK, LEFT INTO 2ND STREET, PROCEED INTO SELBOURNE, LEFT TO 12TH AVENUE, RIGHT INTO SELBOURNE NORTH, RIGHT INTO 15TH AVENUE, LEFT INTO SELBOURNE, RIGHT TO 18TH AVENUE, LEFT TO ROOSEVELDT VIA EASTBANK, VIA FAR EASTBANK, RIGHT INOT FAR EASTBANK DRIVE,LEFT INTO SOUTH AFRICA CRESCENT IN TSUTSUMANI VILLAGE. BACK TO TAXI RANK IN 15TH AVENUE.

7.1.1.2 ALEXANDRA MAIN TAXI RANK @ 15TH AVENUE (Origin), NATALSPRUIT HOSPITAL TAXI RANK IN KATLEHONG (Destination) - GPCOJATA0323(1001KI1001L510051478)FROM ALEXANDRA MAIN TAXI RANK @ 15TH AVENUE, TURN RIGHT INTO ROOSEVELT, TURN RIGHT INTO WATT STREET, TURN LEFT INTO 2ND STREET, TURN INTO PAN AFRICA TAXI RANK, TURN LEFT INTO LONDON ROAD, TURN RIGHT INTO CANNING ROAD, INTO MAIN ROAD THEN PROCEED TO WORDSWORTH ROAD, TURN LEFT INTO MODDERFONTEIN ROAD, LEFT INTO N3, LEFT INTO R103, INTO REEF ROAD, INTO MASAKHANE STREET, INTO KGOTSO STREET, RIGHT INTO NATALSPRUIT TAXI RANK IN KATLEHONG.

RETURN JOURNEY: FROM KATLEHONG WITH THE SAME ROUTE UP TO PAN AFRICA TAXI RANK, LEFT INTO SECOND STREET, RIGHT INTO SELBOURNE STREET, LEFT INTO 12TH AVENUE, RIGHT INTO SELBOURNE NORTH, RIGHT INTO 15TH AVENUE, LEFT INTO SELBOURNE, RIGHT INTO 18TH AVENUE, LEFT INTO ROOSEVELDT VIA FAR EASTBANK, RIGHT INTO FAR EASTBANK DRIVE, LEFT INTO AFRICA STREET, INTO SOUTH AFIRICA CRESCENT INTO TSUTSUMANI VILLAGE AND RETURN TO 15TH AVENUE TAXI RANK.

- 7.1.1.2 ALEXANDRA MAIN TAXI RANK @ 15TH AVENUE (Origin), KEMPTON PARK STATION TAXI RANK (Destination) -GPCOJATA0309(1001KI1001K610051479)FROM ALEXANDRA MAIN TAXI RANK AT 15TH AVENUE, TURN RIGHT INTO ROOSEVELT ROAD, RIGHT INTO WATT STREET, INTO PAN AFRICA TAXI RANK, RIGHT INTO 2ND STREET, TURN LEFT INTO LONDON ROAD, RIGHT INTO CANNING ROAD, PROCEED INTO MAIN ROAD, PROCEED INTO WORDSWORTH ROAD, TURN LEFT INTO MODDERFONTEIN ROAD, CURVE RIGHT INTO JOHANNESBURG ROAD, PROCEED INTO CENTENARY ROAD, LEFT INTO HIGH STREET, LEFT INTO BLOEMFONTEIN AVENUE, INTO BUS AND TAXI TERMINALS IN MODDERFONTEIN, RETURN BACK INTO BLOEMFONTIEN AVENUE, VIA HIGH STREET, VIA FOUNDERS VIEW (DROP OFF & PICK UP) LEFT INTO (R25) KEMPTON PARK PROCEED TO (M39) KEMPTON PARK, TURN LEFT INTO C.R. SWART STREET, TURN RIGHT INTO PRETORIA ROAD, TURN RIGHT INTO KEMPTON PARK TAXI RANK AND BACK, RETURN THE SAME ROUTE IN REVERSE.
- 7.1.1.2 ALEXANDRA MAIN TAXI RANK @ 15TH AVENUE (Origin), CRADOCK MAIN TAXI RANK IN ROSEBANK (Destination) - GPCOJATA0320(1001KI1001L200051480)FROM ALEXANDRA MAIN TAXI RANK AT 15TH AVENUE, TURN RIGHT INTO ROOSEVELDT, RIGHT INTO WATT STREET, INTO PAN AFRICA TAXI RANK, LEFT INTO 3RD STREET, RIGHT INTO WATT STREET, LEFT INTO MAIN PRETORIA STREET, PROCEED IN LOUIS BOTHA AVENUE, RIGHT INTO CORLETTE DRIVE, LEFT INTO OXFORD ROAD, RIGHT INTO JELLICO STREET, LEFT INTO JAN SMUTS AVENUE, LEFT INTO BOLTON DRIVE, LEFT INTO OXFORD ROAD, TURN LEFT INTO BIERMAN ROAD, RIGHT INTO CRADOCK TAXI RANK IN ROSEBANK AND RETURN SAME ROUTE IN REVERSE.
- 7.1.1.2 ALEXANDRA MAIN TAXI RANK @ 15TH AVENUE (Origin), GATEWAY/CENTURION MAIN TAXI RANK (Destination) -GPCOJATA0304(1001KI1001KM10051481)FROM ALEXANDRA MAIN TAXI RANK AT 15TH AVENUE, TURN RIGHT INTO ROOSEVELDT, TURN LEFT INTO WATT STREET, VIA PAN AFRICA TAXI RANK, TURN RIGHT INTO MAIN PRETORIA ROAD VIA HALFWAY HOUSE TAXI RANK TURN INTO MAIN PRETORIA ROAD, TURN RIGHT INTO BRAKFONTEIN ROAD OFF-LOAD PROCEED INTO HIGHVELD CBD AREA, BACK INTO OLD JOHANESSBURG ROAD, TURN RIGHT INTO ROOIHUISKRAAL AVENUE, TURN INTO SHOPPING COMPLEX IN CENTURION, BACK TO OLD JOHANNESBURG ROAD TURN RIGHT INTO AT VICKI DRIVE CICULAR), BACK TO SAREL BAARD STREET (M25), BACK TO OLD JOHANESSBURG ROAD (101), RIGHT INTO LENCHEN-AVENUE, PROCEED INTO LENCHEN-AVENUE NORTH, INTO SUID STREET, LEFT INTO THE EXISTING TAXI RANK IN CENTURION AND RETURN VIA THE SAME ROUTE IN REVERSE.
- 7.1.1.3 ALEXANDRA MAIN TAXI RANK @ 15TH AVENUE (Origin), CRAIGHALL PARK TEMPORARY ALLOCATED TAXI RANK (Destination) - GPCOJATA0316(1001KI1001KZ00051482)FROM ALEXANDRA MAIN TAXI RANK AT 15TH AVENUE, TURN RIGHT ROOSEVELT, RIGHT INTO WATT STREET,INTO PAN AFRICA TAXI RANK, LEFT INT 3RD STREET TURN RIGHT INTO WATT STREET, LEFT INTO PRETORIA MAIN ROAD, PROCEED TO LOUIS BOTHA AVENUE, TURN RIGHT INTO CORLETT DRIVE, TURN LEFT INTO OXFORD, TURN RIGHT INTO JELLICOE, TURN RIGHT INTO JAN SMUTS AVENUE, TURN LEFT INTO CORNRAD DRIVE, TURN LEFT INTO BARKSTON, TURN BACK AT THE PINEGORIE POST OFFICE INTO CORNARD DRIVE, TURN LEFT INTO JAN SMUTS AVENUE, TURN 137

LEFT INTO RANDBURG TAXI MALL.

RETURN JOURNEY: RIGHT INTO JAN SMUTS, LEFT INTO BOMBAS STREET, LEFT INTO OXFORD ROAD, RIGHT INTO CORLETT DRIVE, LEFT INTO LOUIS BOTHA AVENUE, INTO MAIN PRETORIA ROAD, LEFT INTO WATT STREET VIA PAN AFRICA TAXI RANK, LEFT INTO 2ND STREET INTO SELBOURNE, LEFT INTO 12TH AVENUE, RIGHT INTO SELBOURNE NORTH, RIGHT INTO 15TH AVENUE, LEFT INTO SELBOURNE RIGHT INTO 18TH AVENUE, LEFT INTO ROOSEVELDT, VIA EASTBANK, VIA FAR EASTBANK, RIGHT INTO EASTBANK DRIVE, LEFT INTO SOUTH AFRICA, INTO TSUTSUMANI VILLAGE, TRAVEL BACK USING SAME ROUTE TO 15TH AVENUE TAXI RANK

- 7.1.1.3 ALEXANDRA MAIN TAXI RANK @ 15TH AVENUE (Origin), ALEXANDRA LOCAL OPERATIONS (Destination) -GPCOJATA0327(1001KI1001L900051483)FROM ALEXANDRA MAIN TAXI RANK AT 15TH AVENUE ALEXANDRA VIA THE FOLLOWING ROUTES TO PAN AFRICA: SELBOURNE STREET, INTO JOE NHLANHLA STREET, VASCO DA GAM, MALBORO, ROOSEVELT, EASTBANK, TSUTSUMANI VILLAGE AND LONDON ROAD, AND BACK INTO THE RANK AT 15TH AVENUE RANK, IN REVERSE.
- 7.1.1.3 ALEXANDRA MAIN TAXI RANK @ 15TH AVENUE (Origin), JOHANNESBURG TEMPORARY ALLOCATED TAXI RANK @ CNR ALBERT & DELVERS STREET (Destination) - GPCOJATA0324(1001KI1001L600051484)FROM ALEXANDRA MAIN TAXI RANK AT 15TH AVENUE, RIGHT INTO ROOSEVELDT STREET, RIGHT INTO WATT STREET INTO PAN AFRICA TAXI RANK, LEFT INTO 3RD STREET, RIGHT INTO WATT STREET, LEFT INTO MAIN PRETORIA ROAD, PROCEED TO LOUIS BOTHA AVENUE, PROCEED TO CLARENDON PLACE, PROCEED TO KLEIN STREET, PROCEED INTO VON WILLIEGH STREET, LEFT INTO JOHANNESBURG TEMPOARY ALLOCATED TAXI RANK @ CORNER OF ALBERT AND DELVERS STREET).

RETURN JOURNEY, WITH THE SAME ROUTE UP TO PAN AFRICA TAXI RANK, LEFT INTO 2ND STREET, PROCEED T0 SELBOURNE STREET, LEFT INTO 12TH AVENUE, RIGHT INTO SELBOURNE NORTH, RIGHT INTO 15TH AVENUE, LEFT INTO SELBOURNE, RIGHT INTO 18TH AVENUE, LEFT INTO ROOSEVELDT VIA EASTBANK, FAR EASTBANK, RIGHT INTO FAR EASTBANK DRIVE, LEFT INTO SOUTH AFRICA CRESCENT IN TSUTSUMANI VILLAGE, BACK USING SAME ROUTE TO 15TH AVENUE TAXI RANK.

- 7.1.1.3 ALEXANDRA MAIN TAXI RANK @ 15TH AVENUE (Origin), RIET-GAT TAXI RANK (MABOPANE) (Destination) -GPCOJATA0301(1001KI1001KJ10051486)FROM ALEXANDRA MAIN TAXI RANK AT 15TH AVENUE, RIGHT INTO ROOSEVELT, INTO WATT STREET, VIA PAN AFRICA TAXI RANK, BACK TO INTO MAIN PRETORIA ROAD VIA HALFWAY HOUSE INTO OLD JOHANNESBURG ROAD VIA VALHALLA AND VOORTREKKER HOOGTE INTO POTGIETER STREET. TURN LEFT INTO BLOED STREET, TURN RIGHT INTO D.F MALAN DRIVE WEST, LEFT INTO R80, LEFT CURVE AND PROCEED STRAIGHT INTO R80, TURN RIGHT INTO MABOPANE STATION INTO RIET-GAT TAXI RANK, RETURN VIA THE SAME ROUTE IN REVERSE.
- 7.1.1.3 ALEXANDRA MAIN TAXI RANK @ 15TH AVENUE (Origin), BELLE OMBRE BUS AND TAXI TERMINUS (Destination) -GPCOJATA0302(1001KI1001KK10051487)FROM ALEXANDRA MAIN TAXI RANK AT 15TH AVENUE, TURN RIGHT INTO ROOSEVELDT STREET, INTO WATT STREET, VIA PAN AFRICA TAXI RANK, BACK INTO WATT STREET, TURN LEFT INTO MAIN PRETORIA ROAD VIA HALFWAY HOUSE, INTO OLD JOHANESSBURG ROAD VIA VALHALLA, VIA VOORTREKKER HOOGTE INTO POTGIETER STREET, TURN RIGHT INTO SCHUBART STREET, INTO BELLE OMBRE BUS AND TAXI TERMINUS, RETURN VIA SCHUBART STREET, TURN RIGHT INTO STRUBEN STREET, TURN RIGHT INTO POTGIETER STREET AND RETURN VIA THE SAME ROUTE IN REVERSE.
- 7.1.1.3 ALEXANDRA MAIN TAXI RANK @ 15TH AVENUE (Origin), DOORNFONEIN BUS AND TAXI TERMINALS (RANK) (Destination) - GPCOJATA0314(1001KI1001KX00051488)FROM ALEXANDRA MAIN TAXI RANK AT 15TH AVENUE, TURN RIGHT INTO ROOSEVELDT, RIGHT INTO WATT STREET, PROCEED TO PAN AFRICA TAXI RANK TURN LEFT INTO 3RD STREET, TURN RIGHT INTO WATT STREET, TURN LEFT INTO MAIN PRETORIA ROAD PROCEED INTO LOUIS BOTHA AVENUE, TURN LEFT INTO JOE SLOVO DRIVE, LEFT INTO ST ANDREWS STREET, TURN RIGHT INTO BUS AND TAXI TERMINALS IN DOORFONTEIN.

RETURN JOURNEY: TURN RIGHT INTO CHARLES STREET, BACK INTO JOE SLOVO, RETURN JOUNEY AS DESCRIBED ABOVE IN REVERSE.

7.1.1.3 ALEXANDRA MAIN TAXI RANK @ 15TH AVENUE (Origin), SANDRINGHAM MAIN TAXI RANK (Destination) -GPCOJATA0312(1001KI1001KV00051489)FROM ALEXANDRA MAIN TAXI RANK AT 15TH AVENUE, TURN RIGHT INTO ROOSEVELDT, RIGHT INTO WATT STREET, TURN RIGHT INTO PAN AFRICA TAXI RANK, TURN RIGHT INTO 2ND STREET,TURN LEFT INTO JOHANNESBURG ROAD, PROCEED TO PRETORIA ROAD, LEFT INTO MODDERFONTEIN ROAD, PROCEED INTO GEORGE AVENUE, LEFT INTO ANNE STREET, INTO THE SANDRINGHAM MAIN TAXI RANK.

RETURN JOURNEY: SAME AS ROUTE VERIFIED BY KHUTHELE! (* TO BE COPIED AND PASTE)

- 7.1.1.3 ALEXANDRA MAIN TAXI RANK @ 15TH AVENUE (Origin), EDEN MALL MAIN TAXI RANK (EDENVALE) (Destination) - GPCOJATA0308(1001KI1001KQ00051490)FROM ALEXANDRA MAIN TAXI RANK AT 15TH AVENUE, TURN RIGHT INTO ROOSEVELDT, RIGHT INTO WATT STREET, VIA PAN AFRICA TAXI RANK. TURN RIGHT INTO 2NDSTREET, TURN LEFT INTO LONDON ROAD, RIGHT INTO CANNING AVENUE, PROCEED INTO MAIN ROAD, PROCEED INTO WORDSWORTH ROAD, LEFT INTO MODDERFONTEIN ROAD, RIGHT INTO M37 EDENVALE ROAD, LEFT INTO TERRACE ROAD, VIA SHAKA TAXI RANK, BACK INTO TERRACE ROAD, RIGHT INTO COULMBUS STREET, PROCEED INTO FOUNTAIN ROAD, TURN LEFT INTO EDENVALE ROAD, OFF LOAD AND PICK UP AT EASTELEIGH TAXI RANK. PROCEED INTO EDENVALE ROAD, TURN LEFT INTO VOORTREKKER AVENUE, TURN LEFT INTO EDEN MALL TAXI RANK, TURN LEFT INTO THIRD STREET, RIGHT INTO VAN RIEBEECK AVENUE, IN RETURN USING THE SAME ROUTES INDICATED ABOVE.
- 7.1.1.3 ALEXANDRA MAIN TAXI RANK @ 15TH AVENUE (Origin), KILLARNEY TEMPORARY ALLOCATED TAXI RANK @KILLARNEY AVENUE AND 3RD STREET (Destination) - GPCOJATA0315(1001KI1001KY00051492)FROM ALEXANDRA MAIN TAXI RANK AT 15TH AVENUE, TURN RIGHT INTO ROOSEVELDT, RIGHT INTO WATT STREET, INTO PAN AFRICA TAXI RANK, LEFT INTO 3RD STREET, RIGHT INTO WATT STREET, LEFT INTO MAIN PRETORIA ROAD, PROCEED TO LOUIS BOTHA AVENUE, RIGHT INTO CORLETT DRIVE, LEFT INTO SCOTT STREET, PROCEED TO ATHOL OAKLANDS STREET, RIGHT INTO KRUGER STREEET, RIGHT INTO 17TH STREET, LEFT INTO CENTRE STREET, RIGHT INTO RIVIERA ROAD, LEFT INTO KILLARNEY AVENUE, INTO 3RD STREET AVENUE TAXI RANK.

RETURN JOURNEY: INTO 3TH STREET, INTO KILLARNEY AVENUE INTO 5TH STREET, BECOMES THE SAME AS ABOVE UP TO PAN AFRICA TAXI RANK. OFF-LOAD PASSENGERS THEN TURN LEFT IN 2ND STREET, RIGHT INTO SELBOURNE, LEFT INTO 12TH AVENUE, RIGHT INTO SELBOURNE NORTH, RIGHT INTO 15TH AVENUE, LEFT INTO SELBOURNE, RIGHT INTO 18TH AVENUE, LEFT INTO ROOSEVELDT, RIGHT INTO FAR EASTBANK DRIVE, LEFT INTO SA AVENUE, RIGHT INTO SA CRESCENT INTO TSUTSUNAMI VILLAGE AND RETURN TO 15TH AVENUE TAXI RANK.

7.1.1.3 JOHANNESBURG JACK MINCER TAXI RANK (Origin), QUEENS (Parktown Estate) (Destination) -GPCOJATA0341(1001YI135KIH00058476)FROM JOHANNESBURG PARK CENTRAL / JACK MINCER TAXI RANK, LOAD, TURN RIGHT INTO TWIST STREET, TURN LEFT INTO CLARENDON PLACE, TURN LEFT INTO BOUNDARY ROAD, TURN LEFT INTO RIDGE ROAD, TURN RIGHT INTO YORK STREET, PROCEED INTO JUBILEE STREET, TURN RIGHT INTO QUEENS STREET, PROCEED TO JOHANNESBURG HOSPITAL TAXI RANK, DROP OFF AND LOAD.

RETURN ROUTE

FROM JOHANNEBSURG HOSPITAL TAXI RANK, LOAD, TURN LEFT INTO JUBILEE STREET, PROCEED AND TURN LEFT INTO RIDGE ROAD, TURN RIGHT INTO BOUNDARY ROAD, TURN RIGHT INTO WILLIES ROAD, TURN LEFT INTO CLAIM STREET, TURN RIGHT INTO PLEIN STREET, PROCEED INTO JOHANNESBURG PARK CENTRAL TAXI RANK, DROP OFF AND LOAD.

7.1.1.4 JOHANNESBURG JACK MINCER TAXI RANK (Origin), Cresta Mall (Beyers Naude Street) (Destination) -GPCOJ(ATA)0348(1001YI1000EL00123462)FROM 15TH AVENUE TAXI RANK, LOAD, PROCEED INTO ROOSEVELT STREET, PROCEED INTO WATT STREET, PROCEED INTO PAN AFRICA TAXI RANK, PROCEED INTO OLD MAIN PRETORIA ROAD, PROCEED INTO LOUIS BOTHA AVENUE, TURN RIGHT INTO CORLETT DRIVE, TURN LEFT INTO OXFORD ROAD, TURN RIGHT INTO JILICOE DRIVE, TURN LEFT INTO JAN SMUTS AVENUE, TURN RIGHT INTO 7TH AVENUE, PROCEED PASS PARKHURST INTO TANA ROAD, TURN RIGHT INTO LINDEN ROAD, PROCEED INTO 3RD AVENUE, PROCEED AND PASS LINDEN, PROCEED INTO REPUBLIC ROAD, TURN LEFT INTO CRESTA SHOPPING CENTER PARKING AND RETURN

1) AOGPGP0110512 2) JL HOBYANI 6003225532082 5	3) 94 3RD AVE, ALEXANDRA, JOHANNESBURG, 2090 ALEXANDRA TAXI ASSOCIATION
4) not available New OL	5) 1 x 14 (Seating)
6)	Gazette Number: GPGWR273(JHB)NEW APPL (30 Mar 2017)

7.1.) Proposed List of Routes

7.1.1.) Minibus taxi-type service

7.1.1.1. ALEXANDRA MAIN TAXI RANK @ 15TH AVENUE (Origin), SANDTON MAIN TAXI RANK @ 5TH STREET (Destination) - GPCOJATA0331(1001KI1001KU00051436)FROM ALEXANDRA MAIN TAXI RANK @ 15TH AVENUE, TURN RIGHT INTO ROOSEVELDT, RIGHT INTO WATT STREET, INTO PAN AFRICA TAXI RANK, LEFT INTO 3RD STREET, TURN RIGHT INTO WATT STREET, LEFT INTO MAIN PRETORIA ROAD, TURN RIGHT ARKWRITE ROAD,

PROCEED TO GRAYSTON DRIVE, TURN LEFT INTO KATHERINE STREET, TURN RIGHT INTO 5TH STREET TAXI RANK, LEFT INTO RIVONIA ROAD, TURN LEFT INTO WEST STREET, LEFT INTO GRAYSTON DRIVE, TURN RIGHT INTO 11TH AVENUE IN BENMORE, PROCEED INTO PARKMORE BUS TAXI TERMINALS, PROCEED TO PARKMORE GARDEN, TURN RIGHT INTO OLYMPIA AVENUE, PROCEED INTO CALORAIN DRIVE, TURN LEFT INTO BALLYCLARE DRIVE, RIGHT INTO RIVER CLUB SHOPPING CEBTRE, BACK INTO COLORANE DRIVE, LEFT INTO SUMMIT DRIVE, INTO BRYANSTON, TURN RIGHT INTO RIVERSIDE SHOPPING CENTRE, BACK INTO BRYNSTON DRIVE, INTO BRYNSTON SHOPPING CENTRE, BACK INTO BRYSTON DRIVE, INTO SUMMIT DIVE INTO MORNING SIDE SHOPPING CENTRE, LEFT INTO RIVONIA ROAD VI AMORNING SIDE MANOR, INO RIVONIA BOULEVARD, BACK TO RIVONIA ROAD, LEFT INTO 12TH AVENUE, INTO PETERVALE SHOPPING CETRE, BACK INTO RIVONIA ROAD, LEFT INTO WITKOPEN ROAD, TURN RIGHT INTO PAULSHOF, BACK INTO WITKOPEN ROAD, TURN LEFT IN WILLIAM NICOL INOT MONTECASINO BOULEVARD, BACK IN WILLIAM NICOL DRIVE, VIA SLOWNS SHOPPING CENTER, BACK INTO WILLIAM NICOL, LEFT INTO KING FISHER STREET, PROCEED INTO DOUGLAS SHOPPING CENTRE, BACK INTO WILLIAM NICOL, LEFT INTO FOURWAY SHOPPING CENTRE, BACK INTO WILLIAM NICOL VIA FOURWAYS GARDEN VIA LONEHILL SHOPPING CENTRE, BACK INTO MAIN ROAD, LEFT INTO WITKOPEN, LEFT INTO SUNNINGHILL BUSINESS PARK, TURN BACK WITH NANYUKA STREET INTO BOWLING STREET INTO GALOR MANOR, INTO GALOR MANOR SHOPPING CENTRE, LEFT INTO KELVIN DRIVE, INTO WOODMEAD SHOPPING CENTRE, LEFT INTO MAIN PRETORIA ROAD, INTO GIBSON DRIVE, INTO BARKLEY SHOPPING CENTRE, INTO KELVIN SHOPPING CENTRE, BACK INTO MAIN PRETORIA, INTO WOODLANDS DRIVE, LEFT INTO BOWLING STREET, INTO KRAMERVILLE CBD AREA, INTO CATHRINE STREET, **RIGHT INTO 5TH STREET TAXI RANK**

RETURN WITH THE SAME ROUTE AS ABOVE IN REVERSE

- 7.1.1.2. ALEXANDRA MAIN TAXI RANK @ 15TH AVENUE (Origin), REEDS SHOPPING CENTRE IN ROOIHUISKRAAL (Destination) - GPCOJATA0303(1001KI1001KL10051454)FROM ALEXANDRA MAIN TAXI RANK AT 15TH AVENUE, TURN RIGHT INTO ROOSEVELT, TURN LEFT INTO WATT STREET VIA PAN AFRICA TAXI RANK, BACK INTO WATT STREET, TURN RIGHT INTO MAIN PRETORIA ROAD, TURN LEFT INTO MALBORO AVENUE, TURN RIGHT INTO N1 NORTH, TURN LEFT INTO ROOI HUISKRAAL OFF RAMP (121) OLD JOHANNESBURG ROAD (R101), TURN LEFT INTO UITSIG AVENUE, TURN LEFT INTO ROOI HUISKRAAL AVENUE, THE REEDS MALL TAXI RANK AND RETURN VIA THE SAME ROUTE IN REVERSE.
- 7.1.1.3. MIDRAND MAIN TAXI RANK @ HALFWAY HOUSE (Origin), CENTURION TAXI RANK (Destination) -GPCOJATA0305(1001KN1001KT10051455)FROM HALFWAY TAXI RANK, RIGHT INTO OLD PRETORIA MAIN ROAD , RIGHT INTO BRAKFONTEIN ROAD, BACK INTO OLD JOHANNESBURG ROAD (R101), RIGHT INTO ROOIHUISKRAAL AVENUE INTO SHOPPING CENTRE , BACK INTO OLD JOHANNESBURG ROAD, RIGHT INTO SAREL BAARD STREET (M25), DROP OFF AND PICK UP AT VICKI DRIVE (CICULAR), BACK INTO SAREL STREET (M25), RIGHT INTO OLD JOHANNESBURG ROAD (R101), RIGHT INTO LENCHEN-AVENUE, PROCCED INTO LENCHEN-AVENUE NORTH, PROCEED INTO SUID STREET, LEFT INTO THE BUS AND TAXI TERMINAL IN CENTURION AND RETURN VIA THE SAME ROUTE IN REVERSE.
- 7.1.1.4. JOHANNESBURG PARK CENTRAL TAXI RANK/JACK MINCER (Origin), LIMBRO PARK BUSINESS CENTRE TEMPORARY ALLOCATED TAXI RANK (Destination) - GPCOJATA0332(1001KS1001KW00051456)FROM JCK MINCER PARK CENTRAL TAXI RANK, TURN LEFT INTO TWIST, TURN RIGHT INTO CLARANDON PLACE, PROCEED INTO LOUI BOTHA AVE, TURN RIGHT INTO HATHON STREET, TURNLEFT INTO JOSEPH STREET, TURN RIGHT INTO ATHOL, TURN LEFT INTO JHB ROAD, TURN LEFT MODDERFONTEIN ROAD, TURN LEFT WORDSWORTH STREET, TURN RIGHT INTO SHAKESPEAR STREET,
- 7.1.1.5. JOHANNESBURG PARK CENTRAL TAXI RANK/JACK MINCER (Origin), RANDBURG MAIN TAXI RANK @ HOMESTEAD ROAD (Destination) - GPCOJATA0325(1001KS1001L700051457)FROM JOHANNESBURG PARK CENTRAL TAXI RANK, LEFT INTO TWIST STREET PROCEED INTO EMPIRE ROAD, RIGHT INTO JAN SMUTS AVENUE, LEFT INTO RANDBURG TAXI RANK (OFF-LOAD), BACK INTO JAN SMUTS, RIGHT INTO HENDRICK VERWOERD DRIVE, LEFT INTO HOMESTEAD TAXI RANK (OFF-LOAD), BACK INTO HENDRICK VERWOERD INTO MAIN ROAD, TURN LEFT INTO WILLIAM NICOL, INTO SLOWNS SHOPPING CENTRE, BACK INTO WILLIAM NICOL, RIGHT INTO PETER PLACE, INTO HOMESTEAD TAXI RANK. RETURN WITH THE SAME ROUTE AS ABOVE
- 7.1.1.6. JOHANNESBURG PARK CENTRAL TAXI RANK/JACK MINCER (Origin), SANDTON MAIN TAXI RANK @ 5TH STREET (Destination) - GPCOJATA0329(1001KS1001KU00051458)FROM JOHANNESBURG PARK CENTRAL TAXI RANK, LEFT INTO TWIST STREET, RIGHT CLARENDON PLACE, PROCEED TO LOUIS BOTHA, LEFT HOUGHTON DRIVE, PROCEED TO JOE SLOVO DRIVE TURN INTO RIGHT 2ND STREET, LEFT INTO WEST STREET, PROCEED 140

INTO CENTRAL STREET, RIGHT INTO KRUGER STREET, LEFT INTO ATHOL OAKLANDS, VIA BERNAM, LEFT INTO CORLETT DRIVE, RIGHT INTO RUDD, VIA ILLOVO, INTO RIVONIA ROAD, LEFT INTO WITKOPPEN, INTO CAMBRIDGE ROAD IN PETERVALE. BACK TO SANDTON MAIN TAXI RANK AT 5TH STREET AND BACK IN THE SAME ROUTE IN REVERSE.

- 7.1.1.7. JOHANNESBURG PARK CENTRAL TAXI RANK/JACK MINCER (Origin), CENTURION TAXI RANK (Destination) -GPCOJATA0310(1001KS1001KT10051459)FROM JOHANNESBURG PARK CENTRAL TAXI RANK, LEFT INTO TWIST STREET, TURN RIGHT CLARENDON PLACE, PROCEED INTO LOUIS BOTHA AVENUE, LEFT INTO HOUGHTON DRIVE, PROCEED TO JOE SLOVO DRIVE PROCEED INTO N1 NORTH, RIGHT INTO OLIFANTSFONTEIN OFF RAMP, LEFT INTO OLD PRETORIA ROAD, RIGHT BRAKFONTEIN ROAD, PROCEED INTO HIGHVELD CBD AREA, BACK INTO OLD PRETORIA ROAD, BACK INTO OLD JOHANESSBURG ROAD, RIGHT INTO ROOIHUIS KRAAL AVE INTO THE SHOPPING COMPLEX, BACK INTO OLD JOHANNESBURG ROAD R101, RIGHT INTO SAREL BAAND STREET, M25,PROCEED VICKI DRIVE (CICULAR), SAREL STREET (M25),RIGHT INTO OLD JOHANESSBURG ROAD, (R101), RIGHT INTO LENCHEN AVENUE, NORTH, SUID STREET, TO CENTURION EXISTING TAXI RANK AND RETURN VIA THE SAME ROUTE.
- 7.1.1.8. JOHANNESBURG PARK CENTRAL TAXI RANK/JACK MINCER (Origin), WATERFRONT/AVENTURA GOLF MAIN TAXI RANK (Destination) - GPCOJATA0318(1001KS1001L100051460)FROM JOHANNESBURG PARK CENTRAL TAXI RANK, LEFT INTO TWIST, PROCEED TO CLAREDON PLACE, PROCEED TO EMPIRE ROAD, RIGHT INTO JAN SMUTS, LEFT INTO REPUBLIC ROAD, LEFT INTO WATER FRONT SHOPPING CENTRE (AVENTURA GOLF MAIN TAXI RANK).

RETURN: THE SAME ROUTE IN REVERSE UP TO EMPIRE ROAD, RIGHT INTO CLAREDON PLACE, RIGHT INTO CLAIM STREET, RIGHT INTO PLEIN STREETINTO JACK MINCER TAXI RANK

7.1.1.9. JOHANNESBURG PARK CENTRAL TAXI RANK/JACK MINCER (Origin), BRYANSTON TEMPORARY ALLOCATED TAXI RANK (Destination) - GPCOJATA0317(1001KS1001L000051461)FROM JOHANNESBURG PARK CENTRAL TAXI RANK, TURN LEFT INTO TWIST STREET, INTO EMPIRE ROAD, RIGHT INTO JAN SMUTS AVENUE, RIGHT INTO WILLIAM NICOL HIGHWAY, INTO BRYANSTON SHOPPING CENTRE TEMPORARY ALLOCATED TAXI RANK AT CORNER HOBART ROAD AND WILLIAM NICOL HIGHWAY.

RETURN: INTO WILLIAM NICOL, VIA SILOWNS BACK INT WILLIAM NICOL, INTO JAN SMUTS, LEFT INTO EMPIRE, RIGHT INTO CLAIM STREET, AND RIGHT INTO PLEIN STREET INTO PARK CENTRAL.

- 7.1.1.1 JOHANNESBURG PARK CENTRAL TAXI RANK/JACK MINCER (Origin), LIMBRO PARK BUSINESS CENTRE TEMPORARY ALLOCATED TAXI RANK (Destination) - GPCOJATA0313(1001KS1001KW00051462)FROM JOHANNESBURG PARK CENTRAL TAXI RANK, TURN RIGHT INTO TWIST, CLAREDON PLACE, LOUIS BOTHA AVENUE, RIGHT INTO DUNNATOR, HATHORN, LEFT VILJOEN, JOSEPH AVENUE, ATHOL, JOHANESSBURG ROAD. LEFT INTO 2ND STREET, CORLET DRIVE, VAN DER LINDE, CANNING ROAD, MAIN ROAD, SHAKESPEARE ROAD, RIGHT VICTORIA ROAD, LEFT INTO SHERDIDAN ROAD, RIGHT INTO LONDON ROAD, LEFT INTO 1ST ROAD, LEFT INTO 2ND AVENUE, RIGHT INTO 3RD ROAD, LEFT INTO MALBORO ROAD, RIGHT INTO LIMBRO PARK BUSINESS CENTRE TEMPORARY ALLOCATED TAXI RANK AND RETURN WITH THE SAME ROUTE IN REVERSE.
- 7.1.1.1 JOHANNESBURG PARK CENTRAL TAXI RANK/JACK MINCER (Origin), MIDRAND MAIN TAXI RANK @ HALFWAY HOUSE (Destination) - GPCOJATA0339(1001KS1001KN00051463)FROM JOHANNESBURG PARK CENTRAL TAXI RANK/ JACK MINCER IN NOORD STREET INTO TWIST STREET, INTO CLARENDON PLACE, INTO LOUIS BOTHA AVENUE, INTO HOUGHTON DRIVE, INTO N1 NORTH. RIGHT MALBORO DRIVE, LEFT INTO MAIN PRETORIA ROAD VIA KELVIN, RIGHT INTO GIBSON DRIVE, INTO BUCCLEUCH SHOPPING CENTRE, BACK INTO MAIN PRETORIA ROAD, RIGHT INTO WOODMEAD DRIVE, RIGHT INTO WOODMEAD SHOPPING CENTRE (OFF-LOAD & PICK-UP PASSENGERS), BACK INTO WOODMEAD DRIVE, TURN RIGHT INTO R564, WOODMEAD NORTH, TURN LEFT INTO MAIN PRETORIA ROAD, TURN LEFT INTO ALLANDALE DRIVE, TURN RIGHT INTO BEKKER STREET, INTO WATERFALL PARK (OFF-LOAD & PICK-UP PASSENGERS), PROCEED INTO VORNA VALLEY SHOPPING CENTRE, BACK INTO LEVER ROAD, PROCEED TO HALFWAY SHOPPING CENTRE, BACK TO LEVER ROAD, INTO MIDWAY SHOPPING CENTRE, PROCEED TO SUPER SPAR SHOPPING CENTRE, PROCEED TO CARLSWALD SURBURB, BACK INTO LEVER ROAD, PROCEED TO MIDWAY SHOPPING CENTRE, PROCEED INTO VODA WORLD, THEN PROCEED TO NOORDWYK SHOPPING CENTRE, BACK INTO LEVER ROAD, INTO LE ROUX AVE, VIA CENETARY CENTRE, INTO GRAND CENTRAL (OFF-LOAD & PICK UP PASSENGERS), BACK INTO RICHARDS AVENUE, VIA GALLAGER ESTATE, TURN INTO MAIN PRETORIA ROAD, INTO HALFWAY HOUSE TAXI RANK, TURN RIGHT INTO MAIN PRETORIA ROAD VIA CROWTHRONE, BACK INTO MAIN PRETORIA ROAD, INTO COOPERATE PARK INDUSTRY, BACK TO PRETORIA ROAD INTO COOPERATES PARK NORTH, TURN RIGHT INTO SAMRAND PARK, TURN LEFT INTO OLIEVENHOUTBOSCH VIA KOSMOSDAL INDUSTRY (PICK UP & OFF-LOAD), INTO SAMRAND INDUSTRIAL AREA, BACK WITH THE SAME ROUTE TO JOHANNESBURG IN

REVERSE.

- 7.1.1.1 JOHANNESBURG PARK CENTRAL TAXI RANK/JACK MINCER (Origin), NORWOOD BUS AND TAXI TERMINAL AT ATHOL AND HAMLIN STREET (Destination) - GPCOJATA0321(1001KS1001L300051464)FROM JOHANNESBURG PARK CENTRAL TAXI RANK/ JACK MINCER TAXI RANK, LEFT INTO TWIST STREET, INTO CLAREDON PLACE, LOUIS BOTHA, TURN LEFT INTO OSBORN DRIVE, TURN RIGHT INTO GRANT AVENUE, PROCEED INTO 6TH AVENUE, TURN RIGHT INTO NORWOOD SHOPPING CENTRE, BACK INTO 6TH AVENUE, TURN RIGHT INTO HAMLIN EXTENSION, TURN INTO BUS AND TAXI TERMINAL AT ATHOL ROAD, BACK INTO HAMLIN STREET, TURN RIGHT INTO SCOTTS STREET (OFF-LOAD & PICK UP PASSENGERS), BACK INTO HAMLIN STREET, INTO BUS & TAXI TERMINAL AND RETURN VIA THE SAME ROUTE IN REVERSE.
- 7.1.1.1 JOHANNESBURG PARK CENTRAL TAXI RANK/JACK MINCER (Origin), MODDERFONTEIN BUS AND TAXI TERMINUS (Destination) - GPCOJATA0322(1001KS1001L400051465)FROM JOHANNESBURG PARK CENTRAL TAXI RANK/ JACK MINCER, TURN LEFT INTO TWIST STREET AND TURN RIGHT INTO CLARENDON PLACE JOINING LOUIS BOTHA AVENUE. PROCEEDING TO ORANGE GROVE AND RIGHT INTO DUNNATOR STREET, LEFT INTO HATHORN STREET STRAIGHT INTO GEORGE AVENUE AND RIGHT INTO CLUB STREET, RIGHT INTO 8TH AVENUE, RIGHT INTO 4TH STREET, TURN LEFT INTO VAN RIEBEECK IN EDENVALE AND PROCEED WITH VAN RIEBEECK STREET, TURN RIGHT INTO GREENSTONE SHOPPING CENTRE, BACK INTO EDENVALE ROAD THEN PROCEED LONGMEADOW BUSSINESS PARK (OFF-LOAD AND LOAD PASSENGERS AT EAST CIRCLE), TURN LEFT INTO MODDERFONTEIN ROAD, (R25), CURVE LEFT INTO JOHANNESBURG ROAD, PROCEEDING INTO CANRENARY STREET, LEFT HIGH STREET, LEFT AGAIN INTO BLOEMFONTEIN AVENUE, UP TO MODDERFONTEIN BUS AND TAXI TERMINUS.

RETURN JOURNEY: BACK INTO BLOEFONTEIN AVENUE, INTO GEORGE STREET, RIGHT INTO MODDERFONTEIN ROAD (R25) CIRCLE, INTO FOUNDERS VIEW BUSINESS INDUSTRY, BACK INTO MODDERFONTEIN ROAD (R25) INTO THE SAME ROUTE DESCRIBED ABOVE TO JOHANNESBURG.

7.1.1.1 JOHANNESBURG PARK CENTRAL TAXI RANK/JACK MINCER (Origin), FOURWAYS SHOPPING CENTRE MAIN TAXI RANK (Destination) - GPCOJATA0338(1001KS1001LE00051466)FROM JOHANNESBURG PARK CENTRAL TAXI RANK/ JACK MINCER, TURN LEFT INTO TWIST STREET, TURN RIGHT INTO CLAREDON PLACE, PROCEED TO LOUIS BOTHA AVENUE, TURN LEFT INTO HOUGHTON DRIVE, PROCEED TO JOE SLOVO DRIVE, INTO N1 NORTH, PROCEED TO BEN SCHOEMAN INTO ROODEPOORT HIGHWAY, TURN LEFT R511 WILLIAM NICOL DRIVE, TURN SLOWNS SHOPPING CENTER, BACK INTO WILLIAM NICOL, LEFT INTO KING FISCHER STREET, INTO DOUGLASDALE SHOPPING CENTRE, BACK INTO WILLIAM NICOL, TURN RIGHT INTO MONTE CASINO BULARVARD, INTO TAXI RANK AT MONTE CASINO (OFF-LOADING & PICK UP PASSENGERS), TURN LEFT INTO WITTENKOPEN ROAD, RIGHT INTO PINELOPE STREET, INTO FOURWAYS CROSSING SHOPPING CENTRE, LEFT INTO WILLIAM NICOL, INTO GRAIGAVON STREET, INTO FOURWAY SHOPPING CENTRE (OFF-LOADING PASSENGERS), PROCEED TO ROOS STREET, TURN RIGHT INTO URANIUM STREET, RIGHT INTO LONEHILL BULAVARD INTO LONHILLE SHOPPING CENTRE, INTO TAXI LOADING BAY,

RETURN JOURNEY:

TURN RIGHT INTO LONEHILLE BOULEVARD, TURN LEFT INTO MAIN ROAD LEFT INTO ZINNIA ROAD INTO CASTLE KAYALAMI. BACK INTO MAIN ROAD. TURN RIGHT INTO WITKOPPEN ROAD, RIGHT INTO WILLIAM NICOL, AND LEFT INTO GRAIGAVON INTO FOURWAYS TAXI RANK. BACK TO JOHANNESBURG USING THE SAME ROUTE.

7.1.1.1 JOHANNESBURG PARK CENTRAL TAXI RANK/JACK MINCER (Origin), SANDTON MAIN TAXI RANK @ 5TH STREET (Destination) - GPCOJATA0328(1001KS1001KU00051467)FROM JOHANNESBURG PARK CENTRAL TAXI RANK/ JACK MINCER, TURN LEFT INTO TWIST, TURN RIGHT INTO CLARENDEN PLACE, PROCEED TO LOUIS BOTHA AVENUE, LEFT INTO HOUGHTON DRIVE INTO JOE SLOVO DRIVE, TURN RIGHT INTO NEWTON ROAD, TURN LEFT WEST STREET, PROCEED STRAIGHT INTO CENTRAL STREET. TURN RIGHT INTO PRETORIA STREET VIA OAKLANDS, LEFT INTO KRUGER STREET, TURN LEFT INTO ATHOL OAKLANDS ROADS VIA BERNAM, TURN LEFT INTO CENTRAL AVENUE, TURN RIGHT INTO RIVONIA ROAD. LEFT INTO SANDTON TAXI RANK, BACK INTO RIVONIA ROAD, TURN LEFT INTO GRAYSTON DRIVE, TURN RIGHT INTO 11TH STREET IN BENMORE. VIA PARKMORE BUS AND TAXI TERMINAL , PROCEED TO PARKMORE GARDERNS, TURN RIGHT INTO OLYMPIA AVENUE, PROCEED INTO COLERAINE DRIVE TURN LEFT INTO BALLYCLARE DRIVE, RIGHT INTO RIVER CLUB SHOPPING CETRE, LFET INTO COLERAINE DRIVE, TURN LEFT INTO SUMMIT DRIVE INTO RIVERSIDE SHOPING CENTRE, BACK INTO BRYNSTON DRIVE, BACK INTO SUMMIT DRIVE VIA MORNING SHOPPING CENTRE, PROCEED TO MORNING SIDE MANOR, BACK INTO RIVONIA ROAD, RIGHT INTO RIVONIA BOULERVARD, LEFT INTO 12TH STREET, PETER VALE BACK INTO RIVONIA ROAD, LEFT INTO WITKOPEN R564. LEFT INTO CAMBRIDGE BUSINESS PARK, INTO CAMBRIDGE ROAD INTO PETER VALE, TURN RIGHT INTO PAULSHOF PROCEED TO UMHLANGA AVENUE, LEFT INTO WITKOPEN ROAD(R564), LEFT INTO RIVONIA ROAD,

PROCEED TO LEEUKOP GOLF COURSE.RETURN TO LEEUKOP ROAD INTO THE SHOPPING CENTER, INTO RIVONIA ROAD,LEFT INTO WITKOPEN, LEFT INTO NANYUKI ROAD INT SUNNINGHILL BUSINNES PARK, BACK INTO NANYUKI ROAD INTO BOLLING AVENUE, INTO GALOR MANOR, RIGHT INTO GALOR MANOR SHOPPING CENTER, BACK INTO BOLLING ROAD, STRAIGHT INTO KRAMER VILLE CBD AREA, PROCEED TO CATHRINE STREET, INTO 5TH STREET TAXI RANK IN SANDTON.

7.1.1.1 JOHANNESBURG PARK CENTRAL TAXI RANK/JACK MINCER (Origin), JABULA MAIN TAXI RANK IN EDENVALE (Destination) - GPCOJATA0334(1001KS1001LB10051468)FROM JOHNNESBURG PARK CENTRAL TAXI RANK, TURN LEFT INTO TWIST STREET, TURN RIGHT INTO CLARENDON PLACE, PROCEED TO LOUIS BOTHA, TURN RIGHT INTO 7TH STR, LEFT INTO 9TH, RIGHT INTO 8TH AVENUE, PROCEED TO CLUB STR PROCEED INTO LINKSFIELD ROAD VIA GLENDOWER, INTO 8TH AVENUE, RIGHT INTO 4TH STREET, RIGHT INTO VAN RIEBECK AVENUE (OFF-LOAD AT EDENMALL RANK) BACK INTO VAN RIEBECK STREET (OFF-LOADING AT EASTLEIGH), BACK INTO EDENVALE ROAD, RIGHT INTO GREENSTONE SHOPPING CENTRE, BACK INTO EDENVALE ROAD INTO LONG MEADOW CIRCLE, BACK INTO EDENVALE ROAD, INTO VAN RIEBECK STREET, RIGHT INTO 7TH STREET, PROCEED INTO JABULA TAXI RANK IN EDENVALE.

RETURN: FROM 7TH STREET, TURN RIGHT INTO POTGIETER STREET, USING THE SAME ROUTE AS ABOVE IN REVERSE.

- 7.1.1.1 MIDRAND MAIN TAXI RANK @ HALFWAY HOUSE (Origin), BELLE OMBRE BUS AND TAXI TERMINUS (Destination) -GPCOJATA0307(1001KN1001KK10051469)FROM MIDRAND MAIN TAXI RANK, TURN RIGHT INTO MAIN STREET, TURN RIGHT INTO PRETORIA MAIN ROAD, TURN RIGHT INTO BRAKFONTEIN ROAD, PROCEED TO HIGHVELD CBD AREA, BACK INTO OLD JOHANNESBURG ROAD, TURN RIGHT INTO ROOIHUISKRAAL INTO THE SHOPPING COMPLEX, BACK INTO OLD JOHANNESBURG ROAD, VIA VALHALLA, PROCEED TO VOORTREKKER HOOGTE, INTO POTGIETER STREET, INTO BELLE OMBRE TAXI AND BUS TERMINALS. RETURN JOURNEY INTO SCHUBART STREET INTO THE SAME ROUTE DESCRIBED ABOVE.
- 7.1.1.1 MIDRAND MAIN TAXI RANK @ HALFWAY HOUSE (Origin), RIET-GAT TAXI RANK (MABOPANE) (Destination) -GPCOJATA0333(1001KN1001KJ10051470)FROM MIDRAND TAXI RANK, LOAD, TURN RIGHT INTO SOUTH STREET, tURN RIGHT INTO OLD PRETORIA MAIN ROAD, PROCEED STRAIGHT INTO VALLALA VOORTREKKER HOOGTER, PROCEED STRAIGHT INTO POTGIETER STREET, TURN LEFT BLOED STREET, TURN RIGHT INTO DF MALAN DRIVE WEST, TURN LEFT INTO R80 (MABOPANE HIGHWAY), PROCEED AND TURN LEFT INTO MABOPANE STATION REITGAT TAXI RANK, DROP OFF AND LOAD
- 7.1.1.1 RANDBURG MALL TAXI RANK @ JAN SMUTS & HENDRICK VERWOERD DRIVE (Origin), JOHANNESBURG PARK CENTRAL TAXI RANK/JACK MINCER (Destination) - GPCOJATA0340(1001L81001KS00051471)FROM RANDBURG MALL TAXI RANK AT JAN SMUTS AND HENDRICK VERWOERD AVENUES, TURN RIGHT INTO JAN SMUTS AVENUE, LEFT INTO WELLS AVENUE, PROCEED INTO MAIN AVENUE, RIGHT INTO 4TH AVENUE, PROCEED INTO 7TH AVENUE, LEFT INTO NEW TOWN AVENUE, VIA KILLARNEY, RIGHT INTO JOE SLOVO DRIVE, PROCEED INTO HOUGHTON DRIVE, RIGHT INTO LOUIS BOTHA AVENUE, TURN LEFT INTO CLAIM STREET, TURN RIGHT INTO PLEIN STREET INTO JACK MINCER/PARK CENTRAL TAXI RANK.

RETURN JOURNEY: LEFT INTO TWIST STREET, RIGHT INTO CLAREDON PLACE, THEN FOLLOW THE ROUTE AS ABOVE.

7.1.1.2 SANDTON MAIN TAXI RANK @ 5TH STREET (Origin), BELLE OMBRE BUS AND TAXI TERMINUS (Destination) -GPCOJATA0311(1001KU1001KK10051472)FROM SANDTON MAIN TAXI RANK AT 5TH STREET, INTO KATHRINE STREET TURN RIGHT INTO MARLBORO DRIVE, TURN LEFT INTO N1 NORTH PROCEED INTO POTGIETER STREET, INTO BELLE OMBRE TAXI AND BUS AND TERMINALS.

RETURN JOURNEY : INTO SCHUBART AND INTO N1 NO SOUTH, TURN LEFT INTO ROODEPOORT HIGHWAY, TURN LEFT INTO RIVONIA OFF-RAMP INTO RIVONIA ROAD VIA RIVONIA MORNING SIDE , TURN RIGHT INTO SANDTON TAXI RANK.

7.1.1.2 ALEXANDRA MAIN TAXI RANK @ 15TH AVENUE (Origin), EASTGATE MAIN TAXI RANK @ THE SHOPPING CENTRE (Destination) - GPCOJATA0336(1001KI1001LD10051473)STARTING FROM ALEXANDRA MAIN TAXI RANK AT 15TH AVENUE TAXI RANK, TURN RIGHT INTO ROOSEVELDT, RIGHT INTO WATT STREET, INTO PAN AFRICA TAXI RANK, LEFT INTO 3RD STREET, RIGHT INTO WATT STREET, LEFT INTO MAIN PRETORIA ROAD, PROCEED TO LOUIS BOTHA AVENUE, LEFT INTO ATHOL AVENUE, PROCEED LEFT INTO FREDERICK STREET. PROCEED INTO FRIEDLAND AVENUE, INTO QUEENS STREET, LEFT INTO CUMBERLAND ROAD, PROCEED INTO BRADFORD ROAD, LEFT INTO EASTGATE TAXI RANK. (OFFLOAD AND PICK-UP PASSENGERS). RETURN INTO CUMBERLAND ROAD, LEFT INTO BEDFORDVIEW SHOPPING COMPLEX, BACK INTO CUMBERLAND ROAD, LEFT

INTO KITCHENER AVENUE THROUGH TO MARATHON STREET, RIGHT INTO JULES STREET, TURN LEFT INTO 1ST STREET JOIN MAIN REEF ROAD, LEFT INTO LOWER GERMISTON ROAD, BACK TO MAIN REEF ROAD, USING THE SAME ROUTES UP TO EASTGATE TAXI RANK.

RETURN JOURNEY: USING THE SAME ROUTE TO PAN AFRICA TAXI RANK, LEFT INTO 2ND STREET, PROCEED TO SELBOURNE, LEFT INTO 12TH AVENUE, RIGHT INTO SELBOURNE NORTH, RIGHT INTO 15TH AVENUE, LEFT INTO SELBOURNE, RIGHT INTO 18TH AVENUE VIA EASTBANK, VIA FAR EASTBANK, RIGHT INTO FAR EASTBANK DRIVE, LEFT INTO SA AVENUE, PROCEED TO SA CRESCENT INTO TSUTSUMANI VILLAGE, BACK INTO TAXI RANK @ 15TH AVENUE

7.1.1.2 ALEXANDRA MAIN TAXI RANK @ 15TH AVENUE (Origin), RANDBURG MAIN TAXI RANK @ HOMESTEAD AND HENDRICK VERWOERD DRIVE (Destination) - GPCOJATA0330(1001KI1001LA00051474)FROM 15TH AVENUE TAXI RANK, TURN RIGHT INTO ROOSEVELT, TURN RIGHT WATT STREET, INTO PAN AFRICA TAXI RANK, LEFT INTO 3RD STREET, RIGHT INTO WATT, LEFT INTO MAIN PRETORIA ROAD, TURN RIGHT ARKWRIGHT ROAD, PROCEED INTO KATHRINE STREET, PROCEED TO GRAYSTON DRIVE, TURN RIGHT INTO SANDTON DRIVE, TURN RIGHT INTO WILLIAM NICO, TURN LEFT REPUBLIC ROAD, TURN RIGHT JAN SMUTS AVENUE, LEFT INTO RANDBURG MALL TAXI RANK(OFF-LOAD & PICK- UP), LEFT INTO JAN SMUTS AVENUE, RIGHT INTO HENDRICK VERWOERD DRIVE, LEFT INTO HOMESTEAD TAXI RANK

RETURN: TURN LEFT INTO HENDRIK VERWORED DRIVE, RIGHT INTO PETER PLACE, LEFT INTO THE SHOPPING CENTER, RETURN TO HENDRIK VERWOERD DRIVE, LEFT INTO JAN SMUTS, RIGHT INTO RANBURG MALL TAXI RANK, PICK-UP, TRAVEL BACK WITH THE SAME ROUTE AS ABOVE.

7.1.1.2 ALEXANDRA MAIN TAXI RANK @ 15TH AVENUE (Origin), MIDRAND MAIN TAXI RANK @ HALFWAY HOUSE (Destination) - GPCOJATA0337(1001KI1001KN00051475)FROM ALEXANDRA MAIN TAXI RANK @ 15TH AVENUE, RIGHT INTO ROOSEVELDT STREET, RIGHT INTO WATT STREET, INTO PAN AFRICA TAXI RANK, LEFT INTO 3RD STREET, RIGHT INTO WATT STREET, RIGHT INTO PRETORIA MAIN ROAD, VIA KELVIN, LEFT INTO ALLANDALE ROAD, RIGHT INTO PRETORIA MAIN ROAD, RIGHT INTO MAIN STREET AT MIDRAND MAIN TAXI RANK (OFF-LOAD), BACK TO MAIN STREET, RIGHT INTO OLD PRETORIA ROAD, RIGHT INTO GRAND CENTRAL (OFF-LOAD), BACK TO MAIN STREET, RIGHT INTO OLD PRETORIA ROAD, RIGHT INTO GRAND CENTRAL (OFF-LOAD PASSENGERS), BACK TO PRETORIA MAIN ROAD, LEFT INTO COOPERATE PARK, BACK TO MAIN PRETORIA ROAD, INTO COOPERATE PARK NORTH, RETURN TO MAIN PRETORIA ROAD, RIGHT INTO OLIFANTS ROAD, LEFT INTO LEVER ROAD IN NOORDWYK, LEFT INTO VODA WORLD, LEFT INTO LE ROUX AVENUE, PROCEED TO CRESWALD STREET, PROCEED TO MIDWAY SHOPPING CENTRE, PROCEED VORNA VALLEY, BACK TO LEVER ROAD, INTO LE ROUX TO HALFWAY HOUSE MAIN TAXI RANK IN MIDRAND.

RETURN JOURNEY: AS DESCRIBED ABOVE IN REVERSE.

7.1.1.2 ALEXANDRA MAIN TAXI RANK @ 15TH AVENUE (Origin), JOHANNESBURG PARK CENTRAL TAXI RANK/JACK MINCER (Destination) - GPCOJATA0326(1001KI1001KS00051476)FROM ALEXANDRA MAIN TAXI RANK @ 15TH AVENUE, RIGHT INTO ROOSEVELDT, RIGHT INTO WATT STREET INTO PAN AFRICA TAXI RANK, LEFT INTO 3RD STREET, RIGHT INTO WATT STREET, LEFT INTO MAIN PRETORIA ROAD PROCEED INTO LOUIS BOTHA AVENUE VIA BALFOUR SHOPPING CENTRE VIA ORANGE GROVE VIA YEOVILLE PROCEED TO CLAREDON PLACE PROCEED TO KLEIN STREET, LEFT INTO BREE STREET, LEFT INTO TWIST STREET INTO JACK MINCER/PARK CENTRAL TAXI RANK.

RETURN JOURNEY: TURN LEFT INTO TWIST INTO CLAREDON PLACE THEN USE THE SAME ROUTE AS ABOVE.

ALTERNATIVE RETURN JOURNEY:

FROM JACK MINCER, LEFT INTO TWIST, TURN RIGHT INTO CLAREDON PLACE, PROCEED TO LOUIS BOTHA, TURN LEFT INTO HOUGHTON DRIVE, PROCEED TO JOE SLOVO DRIVE, RIGHT INTO N1 SOUTH INTO N1 NORTH, OFF-RAMP INTO GREYSTON DRIVE, TURN RIGHT INTO GREYSTON DRIVE, PROCEED TO RAUTENBACH STREET, LEFT INTO FOX STREET, RIGHT INTO THORA CRESENT, LEFT MAIN PRETORIA ROAD, RIGHT INTO 4TH STREET IN MALBORO, RIGHT INTO 1ST AVENUE, LEFT INTO VASCO DA GAMA, RIGHT INTO 16TH AVENUE, RIGHT INTO SELBOURNE STREET INTO 15 TH AVENUE MAIN TAXI RANK.

7.1.1.2 ALEXANDRA MAIN TAXI RANK @ 15TH AVENUE (Origin), DENVER BUS AND TAXI TERMINUS @ MAIN REEF ROAD (Destination) - GPCOJATA0335(1001KI1001LC10051477)FROM ALEXANDRA MAIN TAXI RANK @ 15TH AVENUE, TURN RIGHT INTO ROOSEVELDT STREET, RIGHT INTO WATT STREET, INTO PAN AFRICA TAXI RANK, LEFT INTO 3RD STREET, RIGHT INTO WATT STREET, INTO MAIN PRETORIA ROAD, PROCEED TO LOUIS BOTHA, TURN , LEFT INTO ACORN AVENUE, LEFT INTO ST PETER ROAD, PROCEED TO BEZUIDENHOUT STREET, PROCEED ECKSTEIN STREET, PROCEED INNES STREET, PROCEED INTO OBSERVATORY AVENUE, JOINING THE CURVE, 5TH STREET, INTO KITCHENER AVENUE, PROCEED TO MARATHON STREET, RIGHT INTO JULES STREET, THEN LEFT INTO 1ST STREET, PROCEED INTO MAIN REEF IN DENVER PROCEED THROUGH TO LOWER GERMISTON(OFF-LOAD AND PICK-UP)

RETURN: USE SAME ROAD UNTIL PAN AFRICA TAXI RANK, LEFT INTO 2ND STREET, PROCEED INTO SELBOURNE, LEFT TO 12TH AVENUE, RIGHT INTO SELBOURNE NORTH, RIGHT INTO 15TH AVENUE, LEFT INTO SELBOURNE, RIGHT TO 18TH AVENUE, LEFT TO ROOSEVELDT VIA EASTBANK, VIA FAR EASTBANK, RIGHT INOT FAR EASTBANK DRIVE,LEFT INTO SOUTH AFRICA CRESCENT IN TSUTSUMANI VILLAGE. BACK TO TAXI RANK IN 15TH AVENUE.

7.1.1.2 ALEXANDRA MAIN TAXI RANK @ 15TH AVENUE (Origin), NATALSPRUIT HOSPITAL TAXI RANK IN KATLEHONG (Destination) - GPCOJATA0323(1001KI1001L510051478)FROM ALEXANDRA MAIN TAXI RANK @ 15TH AVENUE, TURN RIGHT INTO ROOSEVELT, TURN RIGHT INTO WATT STREET, TURN LEFT INTO 2ND STREET, TURN INTO PAN AFRICA TAXI RANK, TURN LEFT INTO LONDON ROAD, TURN RIGHT INTO CANNING ROAD, INTO MAIN ROAD THEN PROCEED TO WORDSWORTH ROAD, TURN LEFT INTO MODDERFONTEIN ROAD, LEFT INTO N3, LEFT INTO R103, INTO REEF ROAD, INTO MASAKHANE STREET, INTO KGOTSO STREET, RIGHT INTO NATALSPRUIT TAXI RANK IN KATLEHONG.

RETURN JOURNEY: FROM KATLEHONG WITH THE SAME ROUTE UP TO PAN AFRICA TAXI RANK, LEFT INTO SECOND STREET, RIGHT INTO SELBOURNE STREET, LEFT INTO 12TH AVENUE, RIGHT INTO SELBOURNE NORTH, RIGHT INTO 15TH AVENUE, LEFT INTO SELBOURNE, RIGHT INTO 18TH AVENUE, LEFT INTO ROOSEVELDT VIA FAR EASTBANK, RIGHT INTO FAR EASTBANK DRIVE, LEFT INTO AFRICA STREET, INTO SOUTH AFIRICA CRESCENT INTO TSUTSUMANI VILLAGE AND RETURN TO 15TH AVENUE TAXI RANK.

- 7.1.1.2 ALEXANDRA MAIN TAXI RANK @ 15TH AVENUE (Origin), KEMPTON PARK STATION TAXI RANK (Destination) -GPCOJATA0309(1001KI1001K610051479)FROM ALEXANDRA MAIN TAXI RANK AT 15TH AVENUE, TURN RIGHT INTO ROOSEVELT ROAD, RIGHT INTO WATT STREET, INTO PAN AFRICA TAXI RANK, RIGHT INTO 2ND STREET, TURN LEFT INTO LONDON ROAD, RIGHT INTO CANNING ROAD, PROCEED INTO MAIN ROAD, PROCEED INTO WORDSWORTH ROAD, TURN LEFT INTO MODDERFONTEIN ROAD, CURVE RIGHT INTO JOHANNESBURG ROAD, PROCEED INTO CENTENARY ROAD, LEFT INTO HIGH STREET, LEFT INTO BLOEMFONTEIN AVENUE, INTO BUS AND TAXI TERMINALS IN MODDERFONTEIN, RETURN BACK INTO BLOEMFONTIEN AVENUE, VIA HIGH STREET, VIA FOUNDERS VIEW (DROP OFF & PICK UP) LEFT INTO (R25) KEMPTON PARK PROCEED TO (M39) KEMPTON PARK, TURN LEFT INTO C.R. SWART STREET, TURN RIGHT INTO PRETORIA ROAD, TURN RIGHT INTO KEMPTON PARK TAXI RANK AND BACK, RETURN THE SAME ROUTE IN REVERSE.
- 7.1.1.2 ALEXANDRA MAIN TAXI RANK @ 15TH AVENUE (Origin), CRADOCK MAIN TAXI RANK IN ROSEBANK (Destination) - GPCOJATA0320(1001KI1001L200051480)FROM ALEXANDRA MAIN TAXI RANK AT 15TH AVENUE, TURN RIGHT INTO ROOSEVELDT, RIGHT INTO WATT STREET, INTO PAN AFRICA TAXI RANK, LEFT INTO 3RD STREET, RIGHT INTO WATT STREET, LEFT INTO MAIN PRETORIA STREET, PROCEED IN LOUIS BOTHA AVENUE, RIGHT INTO CORLETTE DRIVE, LEFT INTO OXFORD ROAD, RIGHT INTO JELLICO STREET, LEFT INTO JAN SMUTS AVENUE, LEFT INTO BOLTON DRIVE, LEFT INTO OXFORD ROAD, TURN LEFT INTO BIERMAN ROAD, RIGHT INTO CRADOCK TAXI RANK IN ROSEBANK AND RETURN SAME ROUTE IN REVERSE.
- 7.1.1.2 ALEXANDRA MAIN TAXI RANK @ 15TH AVENUE (Origin), GATEWAY/CENTURION MAIN TAXI RANK (Destination) -GPCOJATA0304(1001KI1001KM10051481)FROM ALEXANDRA MAIN TAXI RANK AT 15TH AVENUE, TURN RIGHT INTO ROOSEVELDT, TURN LEFT INTO WATT STREET, VIA PAN AFRICA TAXI RANK, TURN RIGHT INTO MAIN PRETORIA ROAD VIA HALFWAY HOUSE TAXI RANK TURN INTO MAIN PRETORIA ROAD, TURN RIGHT INTO BRAKFONTEIN ROAD OFF-LOAD PROCEED INTO HIGHVELD CBD AREA, BACK INTO OLD JOHANESSBURG ROAD, TURN RIGHT INTO ROOIHUISKRAAL AVENUE, TURN INTO SHOPPING COMPLEX IN CENTURION, BACK TO OLD JOHANNESBURG ROAD TURN RIGHT INTO SAREL BAARD STREET (M25), (OFF LOAD AND PICK UP AT VICKI DRIVE CICULAR), BACK TO SAREL BAARD STREET (M25), BACK TO OLD JOHANESSBURG ROAD (101), RIGHT INTO LENCHEN-AVENUE, PROCEED INTO LENCHEN-AVENUE NORTH, INTO SUID STREET, LEFT INTO THE EXISTING TAXI RANK IN CENTURION AND RETURN VIA THE SAME ROUTE IN REVERSE.
- 7.1.1.3 ALEXANDRA MAIN TAXI RANK @ 15TH AVENUE (Origin), CRAIGHALL PARK TEMPORARY ALLOCATED TAXI RANK (Destination) - GPCOJATA0316(1001KI1001KZ00051482)FROM ALEXANDRA MAIN TAXI RANK AT 15TH AVENUE, TURN RIGHT ROOSEVELT, RIGHT INTO WATT STREET,INTO PAN AFRICA TAXI RANK, LEFT INT 3RD STREET TURN RIGHT INTO WATT STREET, LEFT INTO PRETORIA MAIN ROAD, PROCEED TO LOUIS BOTHA AVENUE, TURN RIGHT INTO CORLETT DRIVE, TURN LEFT INTO OXFORD, TURN RIGHT INTO JELLICOE, TURN RIGHT INTO JAN SMUTS AVENUE, TURN LEFT INTO CORNRAD DRIVE, TURN LEFT INTO BARKSTON, TURN BACK AT THE PINEGORIE POST OFFICE INTO CORNARD DRIVE, TURN LEFT INTO JAN SMUTS AVENUE, TURN LEFT INTO RANDBURG TAXI MALL.

RETURN JOURNEY: RIGHT INTO JAN SMUTS, LEFT INTO BOMBAS STREET, LEFT INTO OXFORD ROAD, RIGHT INTO CORLETT DRIVE, LEFT INTO LOUIS BOTHA AVENUE, INTO MAIN PRETORIA ROAD, LEFT INTO WATT

STREET VIA PAN AFRICA TAXI RANK, LEFT INTO 2ND STREET INTO SELBOURNE, LEFT INTO 12TH AVENUE, RIGHT INTO SELBOURNE NORTH, RIGHT INTO 15TH AVENUE, LEFT INTO SELBOURNE RIGHT INTO 18TH AVENUE, LEFT INTO ROOSEVELDT, VIA EASTBANK, VIA FAR EASTBANK, RIGHT INTO EASTBANK DRIVE, LEFT INTO SOUTH AFRICA, INTO TSUTSUMANI VILLAGE, TRAVEL BACK USING SAME ROUTE TO 15TH AVENUE TAXI RANK

- 7.1.1.3 ALEXANDRA MAIN TAXI RANK @ 15TH AVENUE (Origin), ALEXANDRA LOCAL OPERATIONS (Destination) -GPCOJATA0327(1001KI1001L900051483)FROM ALEXANDRA MAIN TAXI RANK AT 15TH AVENUE ALEXANDRA VIA THE FOLLOWING ROUTES TO PAN AFRICA: SELBOURNE STREET, INTO JOE NHLANHLA STREET, VASCO DA GAM, MALBORO, ROOSEVELT, EASTBANK, TSUTSUMANI VILLAGE AND LONDON ROAD, AND BACK INTO THE RANK AT 15TH AVENUE RANK, IN REVERSE.
- 7.1.1.3 ALEXANDRA MAIN TAXI RANK @ 15TH AVENUE (Origin), JOHANNESBURG TEMPORARY ALLOCATED TAXI RANK @ CNR ALBERT & DELVERS STREET (Destination) - GPCOJATA0324(1001KI1001L600051484)FROM ALEXANDRA MAIN TAXI RANK AT 15TH AVENUE, RIGHT INTO ROOSEVELDT STREET, RIGHT INTO WATT STREET INTO PAN AFRICA TAXI RANK, LEFT INTO 3RD STREET, RIGHT INTO WATT STREET, LEFT INTO MAIN PRETORIA ROAD, PROCEED TO LOUIS BOTHA AVENUE, PROCEED TO CLARENDON PLACE, PROCEED TO KLEIN STREET, PROCEED INTO VON WILLIEGH STREET, LEFT INTO JOHANNESBURG TEMPOARY ALLOCATED TAXI RANK @ CORNER OF ALBERT AND DELVERS STREET).

RETURN JOURNEY, WITH THE SAME ROUTE UP TO PAN AFRICA TAXI RANK, LEFT INTO 2ND STREET, PROCEED TO SELBOURNE STREET, LEFT INTO 12TH AVENUE, RIGHT INTO SELBOURNE NORTH, RIGHT INTO 15TH AVENUE, LEFT INTO SELBOURNE, RIGHT INTO 18TH AVENUE, LEFT INTO ROOSEVELDT VIA EASTBANK, FAR EASTBANK, RIGHT INTO FAR EASTBANK DRIVE, LEFT INTO SOUTH AFRICA CRESCENT IN TSUTSUMANI VILLAGE, BACK USING SAME ROUTE TO 15TH AVENUE TAXI RANK.

- 7.1.1.3 ALEXANDRA MAIN TAXI RANK @ 15TH AVENUE (Origin), RIET-GAT TAXI RANK (MABOPANE) (Destination) -GPCOJATA0301(1001KI1001KJ10051486)FROM ALEXANDRA MAIN TAXI RANK AT 15TH AVENUE, RIGHT INTO ROOSEVELT, INTO WATT STREET, VIA PAN AFRICA TAXI RANK, BACK TO INTO MAIN PRETORIA ROAD VIA HALFWAY HOUSE INTO OLD JOHANNESBURG ROAD VIA VALHALLA AND VOORTREKKER HOOGTE INTO POTGIETER STREET. TURN LEFT INTO BLOED STREET, TURN RIGHT INTO D.F MALAN DRIVE WEST, LEFT INTO R80, LEFT CURVE AND PROCEED STRAIGHT INTO R80, TURN RIGHT INTO MABOPANE STATION INTO RIET-GAT TAXI RANK, RETURN VIA THE SAME ROUTE IN REVERSE.
- 7.1.1.3 ALEXANDRA MAIN TAXI RANK @ 15TH AVENUE (Origin), BELLE OMBRE BUS AND TAXI TERMINUS (Destination) -GPCOJATA0302(1001KI1001KK10051487)FROM ALEXANDRA MAIN TAXI RANK AT 15TH AVENUE, TURN RIGHT INTO ROOSEVELDT STREET, INTO WATT STREET, VIA PAN AFRICA TAXI RANK, BACK INTO WATT STREET, TURN LEFT INTO MAIN PRETORIA ROAD VIA HALFWAY HOUSE, INTO OLD JOHANESSBURG ROAD VIA VALHALLA, VIA VOORTREKKER HOOGTE INTO POTGIETER STREET, TURN RIGHT INTO SCHUBART STREET, INTO BELLE OMBRE BUS AND TAXI TERMINUS, RETURN VIA SCHUBART STREET, TURN RIGHT INTO STRUBEN STREET, TURN RIGHT INTO POTGIETER STREET AND RETURN VIA THE SAME ROUTE IN REVERSE.
- 7.1.1.3 ALEXANDRA MAIN TAXI RANK @ 15TH AVENUE (Origin), DOORNFONEIN BUS AND TAXI TERMINALS (RANK) (Destination) - GPCOJATA0314(1001KI1001KX00051488)FROM ALEXANDRA MAIN TAXI RANK AT 15TH AVENUE, TURN RIGHT INTO ROOSEVELDT, RIGHT INTO WATT STREET, PROCEED TO PAN AFRICA TAXI RANK TURN LEFT INTO 3RD STREET, TURN RIGHT INTO WATT STREET, TURN LEFT INTO MAIN PRETORIA ROAD PROCEED INTO LOUIS BOTHA AVENUE, TURN LEFT INTO JOE SLOVO DRIVE, LEFT INTO ST ANDREWS STREET, TURN RIGHT INTO BUS AND TAXI TERMINALS IN DOORFONTEIN.

RETURN JOURNEY: TURN RIGHT INTO CHARLES STREET, BACK INTO JOE SLOVO, RETURN JOUNEY AS DESCRIBED ABOVE IN REVERSE.

7.1.1.3 ALEXANDRA MAIN TAXI RANK @ 15TH AVENUE (Origin), SANDRINGHAM MAIN TAXI RANK (Destination) -GPCOJATA0312(1001KI1001KV00051489)FROM ALEXANDRA MAIN TAXI RANK AT 15TH AVENUE, TURN RIGHT INTO ROOSEVELDT, RIGHT INTO WATT STREET, TURN RIGHT INTO PAN AFRICA TAXI RANK, TURN RIGHT INTO 2ND STREET,TURN LEFT INTO JOHANNESBURG ROAD, PROCEED TO PRETORIA ROAD, LEFT INTO MODDERFONTEIN ROAD, PROCEED INTO GEORGE AVENUE, LEFT INTO ANNE STREET, INTO THE SANDRINGHAM MAIN TAXI RANK.

RETURN JOURNEY: SAME AS ROUTE VERIFIED BY KHUTHELE! (* TO BE COPIED AND PASTE)

7.1.1.3 ALEXANDRA MAIN TAXI RANK @ 15TH AVENUE (Origin), EDEN MALL MAIN TAXI RANK (EDENVALE) (Destination) - GPCOJATA0308(1001KI1001KQ00051490)FROM ALEXANDRA MAIN TAXI RANK AT 15TH AVENUE, TURN RIGHT INTO ROOSEVELDT, RIGHT INTO WATT STREET, VIA PAN AFRICA TAXI RANK. TURN RIGHT INTO 2NDSTREET, TURN LEFT INTO LONDON ROAD, RIGHT INTO CANNING AVENUE, PROCEED INTO MAIN ROAD, PROCEED INTO WORDSWORTH ROAD, LEFT INTO MODDERFONTEIN ROAD, RIGHT INTO M37 EDENVALE ROAD, LEFT INTO TERRACE ROAD, VIA SHAKA TAXI RANK, BACK INTO TERRACE ROAD, RIGHT INTO COLUMBUS STREET, PROCEED INTO FOUNTAIN ROAD, TURN LEFT INTO EDENVALE ROAD, OFF LOAD AND PICK UP AT EASTELEIGH TAXI RANK. PROCEED INTO EDENVALE ROAD, TURN LEFT INTO VOORTREKKER AVENUE, TURN LEFT INTO EDEN MALL TAXI RANK, TURN LEFT INTO THIRD STREET, RIGHT INTO VAN RIEBEECK AVENUE, IN RETURN USING THE SAME ROUTES INDICATED ABOVE.

7.1.1.3 ALEXANDRA MAIN TAXI RANK @ 15TH AVENUE (Origin), KILLARNEY TEMPORARY ALLOCATED TAXI RANK @KILLARNEY AVENUE AND 3RD STREET (Destination) - GPCOJATA0315(1001KI1001KY00051492)FROM ALEXANDRA MAIN TAXI RANK AT 15TH AVENUE, TURN RIGHT INTO ROOSEVELDT, RIGHT INTO WATT STREET, INTO PAN AFRICA TAXI RANK, LEFT INTO 3RD STREET, RIGHT INTO WATT STREET, LEFT INTO MAIN PRETORIA ROAD, PROCEED TO LOUIS BOTHA AVENUE, RIGHT INTO CORLETT DRIVE, LEFT INTO SCOTT STREET, PROCEED TO ATHOL OAKLANDS STREET, RIGHT INTO KRUGER STREEET, RIGHT INTO 17TH STREET, LEFT INTO CENTRE STREET, RIGHT INTO RIVIERA ROAD, LEFT INTO KILLARNEY AVENUE, INTO 3RD STREET AVENUE TAXI RANK.

RETURN JOURNEY: INTO 3TH STREET, INTO KILLARNEY AVENUE INTO 5TH STREET, BECOMES THE SAME AS ABOVE UP TO PAN AFRICA TAXI RANK. OFF-LOAD PASSENGERS THEN TURN LEFT IN 2ND STREET, RIGHT INTO SELBOURNE, LEFT INTO 12TH AVENUE, RIGHT INTO SELBOURNE NORTH, RIGHT INTO 15TH AVENUE, LEFT INTO SELBOURNE, RIGHT INTO 18TH AVENUE, LEFT INTO ROOSEVELDT, RIGHT INTO FAR EASTBANK DRIVE, LEFT INTO SA AVENUE, RIGHT INTO SA CRESCENT INTO TSUTSUNAMI VILLAGE AND RETURN TO 15TH AVENUE TAXI RANK.

7.1.1.3 JOHANNESBURG JACK MINCER TAXI RANK (Origin), QUEENS (Parktown Estate) (Destination) -GPCOJATA0341(1001YI135KIH00058476)FROM JOHANNESBURG PARK CENTRAL / JACK MINCER TAXI RANK, LOAD, TURN RIGHT INTO TWIST STREET, TURN LEFT INTO CLARENDON PLACE, TURN LEFT INTO BOUNDARY ROAD, TURN LEFT INTO RIDGE ROAD, TURN RIGHT INTO YORK STREET, PROCEED INTO JUBILEE STREET, TURN RIGHT INTO QUEENS STREET, PROCEED TO JOHANNESBURG HOSPITAL TAXI RANK, DROP OFF AND LOAD.

RETURN ROUTE FROM JOHANNEBSURG HOSPITAL TAXI RANK, LOAD, TURN LEFT INTO JUBILEE STREET, PROCEED AND TURN LEFT INTO RIDGE ROAD, TURN RIGHT INTO BOUNDARY ROAD, TURN RIGHT INTO WILLIES ROAD, TURN LEFT INTO CLAIM STREET, TURN RIGHT INTO PLEIN STREET, PROCEED INTO JOHANNESBURG PARK CENTRAL TAXI RANK, DROP OFF AND LOAD.

7.1.1.4 JOHANNESBURG JACK MINCER TAXI RANK (Origin), Cresta Mall (Beyers Naude Street) (Destination) -GPCOJ(ATA)0348(1001YI1000EL00123462)FROM 15TH AVENUE TAXI RANK, LOAD, PROCEED INTO ROOSEVELT STREET, PROCEED INTO WATT STREET, PROCEED INTO PAN AFRICA TAXI RANK, PROCEED INTO OLD MAIN PRETORIA ROAD, PROCEED INTO LOUIS BOTHA AVENUE, TURN RIGHT INTO CORLETT DRIVE, TURN LEFT INTO OXFORD ROAD, TURN RIGHT INTO JILICOE DRIVE, TURN LEFT INTO JAN SMUTS AVENUE, TURN RIGHT INTO 7TH AVENUE, PROCEED PASS PARKHURST INTO TANA ROAD, TURN RIGHT INTO LINDEN ROAD, PROCEED INTO 3RD AVENUE, PROCEED AND PASS LINDEN, PROCEED INTO REPUBLIC ROAD, TURN LEFT INTO CRESTA SHOPPING CENTER PARKING AND RETURN

1) AOGPGP011051 1	6 2) MW SITHEBE 5709265694084		38, BELGRAVIA, ALEXANDRA, 2022 AXI ASSOCIATION
 4) not available 6) 	New OL	5) 1 x 14 (Seating) Gazette Number:) GPGWR273(JHB)NEW APPL (30 Mar 2017)

- 7.1.) Proposed List of Routes
- 7.1.1.) Minibus taxi-type service
- 7.1.1.1. ALEXANDRA MAIN TAXI RANK @ 15TH AVENUE (Origin), SANDTON MAIN TAXI RANK @ 5TH STREET (Destination) - GPCOJATA0331(1001KI1001KU00051436)FROM ALEXANDRA MAIN TAXI RANK @ 15TH AVENUE, TURN RIGHT INTO ROOSEVELDT, RIGHT INTO WATT STREET, INTO PAN AFRICA TAXI RANK, LEFT INTO 3RD STREET, TURN RIGHT INTO WATT STREET, LEFT INTO MAIN PRETORIA ROAD, TURN RIGHT ARKWRITE ROAD, PROCEED TO GRAYSTON DRIVE, TURN LEFT INTO KATHERINE STREET, TURN RIGHT INTO 5TH STREET TAXI RANK, LEFT INTO RIVONIA ROAD, TURN LEFT INTO WEST STREET, LEFT INTO GRAYSTON DRIVE, TURN RIGHT INTO 11TH AVENUE IN BENMORE, PROCEED INTO PARKMORE BUS TAXI TERMINALS, PROCEED TO PARKMORE GARDEN, TURN RIGHT INTO OLYMPIA AVENUE, PROCEED INTO CALORAIN DRIVE, TURN LEFT

INTO BALLYCLARE DRIVE. RIGHT INTO RIVER CLUB SHOPPING CEBTRE. BACK INTO COLORANE DRIVE. LEFT INTO SUMMIT DRIVE, INTO BRYANSTON, TURN RIGHT INTO RIVERSIDE SHOPPING CENTRE, BACK INTO BRYNSTON DRIVE, INTO BRYNSTON SHOPPING CENTRE, BACK INTO BRYSTON DRIVE, INTO SUMMIT DIVE, INTO MORNING SIDE SHOPPING CENTRE, LEFT INTO RIVONIA ROAD VI AMORNING SIDE MANOR, INO RIVONIA BOULEVARD, BACK TO RIVONIA ROAD, LEFT INTO 12TH AVENUE, INTO PETERVALE SHOPPING CETRE, BACK INTO RIVONIA ROAD, LEFT INTO WITKOPEN ROAD, TURN RIGHT INTO PAULSHOF, BACK INTO WITKOPEN ROAD, TURN LEFT IN WILLIAM NICOL INOT MONTECASINO BOULEVARD, BACK IN WILLIAM NICOL DRIVE, VIA SLOWNS SHOPPING CENTER, BACK INTO WILLIAM NICOL, LEFT INTO KING FISHER STREET, PROCEED INTO DOUGLAS SHOPPING CENTRE, BACK INTO WILLIAM NICOL, LEFT INTO FOURWAY SHOPPING CENTRE, BACK INTO WILLIAM NICOL VIA FOURWAYS GARDEN VIA LONEHILL SHOPPING CENTRE, BACK INTO MAIN ROAD, LEFT INTO WITKOPEN, LEFT INTO SUNNINGHILL BUSINESS PARK, TURN BACK WITH NANYUKA STREET INTO BOWLING STREET INTO GALOR MANOR, INTO GALOR MANOR SHOPPING CENTRE, LEFT INTO KELVIN DRIVE, INTO WOODMEAD SHOPPING CENTRE, LEFT INTO MAIN PRETORIA ROAD, INTO GIBSON DRIVE, INTO BARKLEY SHOPPING CENTRE, INTO KELVIN SHOPPING CENTRE, BACK INTO MAIN PRETORIA, INTO WOODLANDS DRIVE, LEFT INTO BOWLING STREET, INTO KRAMERVILLE CBD AREA, INTO CATHRINE STREET, **RIGHT INTO 5TH STREET TAXI RANK**

RETURN WITH THE SAME ROUTE AS ABOVE IN REVERSE

- 7.1.1.2. ALEXANDRA MAIN TAXI RANK @ 15TH AVENUE (Origin), REEDS SHOPPING CENTRE IN ROOIHUISKRAAL (Destination) - GPCOJATA0303(1001KI1001KL10051454)FROM ALEXANDRA MAIN TAXI RANK AT 15TH AVENUE, TURN RIGHT INTO ROOSEVELT, TURN LEFT INTO WATT STREET VIA PAN AFRICA TAXI RANK, BACK INTO WATT STREET, TURN RIGHT INTO MAIN PRETORIA ROAD, TURN LEFT INTO MALBORO AVENUE, TURN RIGHT INTO N1 NORTH, TURN LEFT INTO ROOI HUISKRAAL OFF RAMP (121) OLD JOHANNESBURG ROAD (R101), TURN LEFT INTO UITSIG AVENUE, TURN LEFT INTO ROOI HUISKRAAL AVENUE, THE REEDS MALL TAXI RANK AND RETURN VIA THE SAME ROUTE IN REVERSE.
- 7.1.1.3. MIDRAND MAIN TAXI RANK @ HALFWAY HOUSE (Origin), CENTURION TAXI RANK (Destination) -GPCOJATA0305(1001KN1001KT10051455)FROM HALFWAY TAXI RANK, RIGHT INTO OLD PRETORIA MAIN ROAD , RIGHT INTO BRAKFONTEIN ROAD, BACK INTO OLD JOHANNESBURG ROAD (R101), RIGHT INTO ROOIHUISKRAAL AVENUE INTO SHOPPING CENTRE , BACK INTO OLD JOHANNESBURG ROAD, RIGHT INTO SAREL BAARD STREET (M25), DROP OFF AND PICK UP AT VICKI DRIVE (CICULAR), BACK INTO SAREL STREET (M25), RIGHT INTO OLD JOHANNESBURG ROAD (R101), RIGHT INTO LENCHEN-AVENUE, PROCCED INTO LENCHEN-AVENUE NORTH, PROCEED INTO SUID STREET, LEFT INTO THE BUS AND TAXI TERMINAL IN CENTURION AND RETURN VIA THE SAME ROUTE IN REVERSE.
- 7.1.1.4. JOHANNESBURG PARK CENTRAL TAXI RANK/JACK MINCER (Origin), LIMBRO PARK BUSINESS CENTRE TEMPORARY ALLOCATED TAXI RANK (Destination) - GPCOJATA0332(1001KS1001KW00051456)FROM JCK MINCER PARK CENTRAL TAXI RANK, TURN LEFT INTO TWIST, TURN RIGHT INTO CLARANDON PLACE, PROCEED INTO LOUI BOTHA AVE, TURN RIGHT INTO HATHON STREET, TURNLEFT INTO JOSEPH STREET, TURN RIGHT INTO ATHOL, TURN LEFT INTO JHB ROAD, TURN LEFT MODDERFONTEIN ROAD, TURN LEFT WORDSWORTH STREET, TURN RIGHT INTO SHAKESPEAR STREET,
- 7.1.1.5. JOHANNESBURG PARK CENTRAL TAXI RANK/JACK MINCER (Origin), RANDBURG MAIN TAXI RANK @ HOMESTEAD ROAD (Destination) - GPCOJATA0325(1001KS1001L700051457)FROM JOHANNESBURG PARK CENTRAL TAXI RANK, LEFT INTO TWIST STREET PROCEED INTO EMPIRE ROAD, RIGHT INTO JAN SMUTS AVENUE, LEFT INTO RANDBURG TAXI RANK (OFF-LOAD), BACK INTO JAN SMUTS, RIGHT INTO HENDRICK VERWOERD DRIVE, LEFT INTO HOMESTEAD TAXI RANK (OFF-LOAD), BACK INTO HENDRICK VERWOERD INTO MAIN ROAD, TURN LEFT INTO WILLIAM NICOL, INTO SLOWNS SHOPPING CENTRE, BACK INTO WILLIAM NICOL, RIGHT INTO PETER PLACE, INTO HOMESTEAD TAXI RANK. RETURN WITH THE SAME ROUTE AS ABOVE
- 7.1.1.6. JOHANNESBURG PARK CENTRAL TAXI RANK/JACK MINCER (Origin), SANDTON MAIN TAXI RANK @ 5TH STREET (Destination) - GPCOJATA0329(1001KS1001KU00051458)FROM JOHANNESBURG PARK CENTRAL TAXI RANK, LEFT INTO TWIST STREET, RIGHT CLARENDON PLACE, PROCEED TO LOUIS BOTHA, LEFT HOUGHTON DRIVE, PROCEED TO JOE SLOVO DRIVE TURN INTO RIGHT 2ND STREET, LEFT INTO WEST STREET, PROCEED INTO CENTRAL STREET, RIGHT INTO KRUGER STREET, LEFT INTO ATHOL OAKLANDS, VIA BERNAM, LEFT INTO CORLETT DRIVE, RIGHT INTO RUDD, VIA ILLOVO, INTO RIVONIA ROAD, LEFT INTO WITKOPPEN, INTO CAMBRIDGE ROAD IN PETERVALE. BACK TO SANDTON MAIN TAXI RANK AT 5TH STREET AND BACK IN THE SAME ROUTE IN REVERSE.

- 7.1.1.7. JOHANNESBURG PARK CENTRAL TAXI RANK/JACK MINCER (Origin), CENTURION TAXI RANK (Destination) -GPCOJATA0310(1001KS1001KT10051459)FROM JOHANNESBURG PARK CENTRAL TAXI RANK, LEFT INTO TWIST STREET, TURN RIGHT CLARENDON PLACE, PROCEED INTO LOUIS BOTHA AVENUE, LEFT INTO HOUGHTON DRIVE, PROCEED TO JOE SLOVO DRIVE PROCEED INTO N1 NORTH, RIGHT INTO OLIFANTSFONTEIN OFF RAMP, LEFT INTO OLD PRETORIA ROAD, RIGHT BRAKFONTEIN ROAD, PROCEED INTO HIGHVELD CBD AREA, BACK INTO OLD PRETORIA ROAD, BACK INTO OLD JOHANESSBURG ROAD,RIGHT INTO ROOIHUIS KRAAL AVE INTO THE SHOPPING COMPLEX, BACK INTO OLD JOHANNESBURG ROAD R101, RIGHT INTO SAREL BAAND STREET, M25,PROCEED VICKI DRIVE (CICULAR), SAREL STREET (M25),RIGHT INTO OLD JOHANESSBURG ROAD, (R101), RIGHT INTO LENCHEN AVENUE, NORTH, SUID STREET, TO CENTURION EXISTING TAXI RANK AND RETURN VIA THE SAME ROUTE.
- 7.1.1.8. JOHANNESBURG PARK CENTRAL TAXI RANK/JACK MINCER (Origin), WATERFRONT/AVENTURA GOLF MAIN TAXI RANK (Destination) - GPCOJATA0318(1001KS1001L100051460)FROM JOHANNESBURG PARK CENTRAL TAXI RANK, LEFT INTO TWIST, PROCEED TO CLAREDON PLACE, PROCEED TO EMPIRE ROAD, RIGHT INTO JAN SMUTS, LEFT INTO REPUBLIC ROAD, LEFT INTO WATER FRONT SHOPPING CENTRE (AVENTURA GOLF MAIN TAXI RANK).

RETURN: THE SAME ROUTE IN REVERSE UP TO EMPIRE ROAD, RIGHT INTO CLAREDON PLACE, RIGHT INTO CLAIM STREET, RIGHT INTO PLEIN STREETINTO JACK MINCER TAXI RANK

7.1.1.9. JOHANNESBURG PARK CENTRAL TAXI RANK/JACK MINCER (Origin), BRYANSTON TEMPORARY ALLOCATED TAXI RANK (Destination) - GPCOJATA0317(1001KS1001L000051461)FROM JOHANNESBURG PARK CENTRAL TAXI RANK, TURN LEFT INTO TWIST STREET, INTO EMPIRE ROAD, RIGHT INTO JAN SMUTS AVENUE, RIGHT INTO WILLIAM NICOL HIGHWAY, INTO BRYANSTON SHOPPING CENTRE TEMPORARY ALLOCATED TAXI RANK AT CORNER HOBART ROAD AND WILLIAM NICOL HIGHWAY.

RETURN: INTO WILLIAM NICOL, VIA SILOWNS BACK INT WILLIAM NICOL, INTO JAN SMUTS, LEFT INTO EMPIRE, RIGHT INTO CLAIM STREET, AND RIGHT INTO PLEIN STREET INTO PARK CENTRAL.

- 7.1.1.1 JOHANNESBURG PARK CENTRAL TAXI RANK/JACK MINCER (Origin), LIMBRO PARK BUSINESS CENTRE TEMPORARY ALLOCATED TAXI RANK (Destination) - GPCOJATA0313(1001KS1001KW00051462)FROM JOHANNESBURG PARK CENTRAL TAXI RANK, TURN RIGHT INTO TWIST, CLAREDON PLACE, LOUIS BOTHA AVENUE, RIGHT INTO DUNNATOR, HATHORN, LEFT VILJOEN, JOSEPH AVENUE, ATHOL, JOHANESSBURG ROAD. LEFT INTO 2ND STREET, CORLET DRIVE, VAN DER LINDE, CANNING ROAD, MAIN ROAD, SHAKESPEARE ROAD, RIGHT VICTORIA ROAD, LEFT INTO SHERDIDAN ROAD, RIGHT INTO LONDON ROAD, LEFT INTO 1ST ROAD, LEFT INTO 2ND AVENUE, RIGHT INTO 3RD ROAD, LEFT INTO MALBORO ROAD, RIGHT INTO LIMBRO PARK BUSINESS CENTRE TEMPORARY ALLOCATED TAXI RANK AND RETURN WITH THE SAME ROUTE IN REVERSE.
- 7.1.1.1 JOHANNESBURG PARK CENTRAL TAXI RANK/JACK MINCER (Origin), MIDRAND MAIN TAXI RANK @ HALFWAY HOUSE (Destination) - GPCOJATA0339(1001KS1001KN00051463)FROM JOHANNESBURG PARK CENTRAL TAXI RANK/ JACK MINCER IN NOORD STREET INTO TWIST STREET, INTO CLARENDON PLACE, INTO LOUIS BOTHA AVENUE, INTO HOUGHTON DRIVE, INTO N1 NORTH. RIGHT MALBORO DRIVE, LEFT INTO MAIN PRETORIA ROAD VIA KELVIN, RIGHT INTO GIBSON DRIVE, INTO BUCCLEUCH SHOPPING CENTRE, BACK INTO MAIN PRETORIA ROAD, RIGHT INTO WOODMEAD DRIVE, RIGHT INTO WOODMEAD SHOPPING CENTRE (OFF-LOAD & PICK-UP PASSENGERS), BACK INTO WOODMEAD DRIVE, TURN RIGHT INTO R564, WOODMEAD NORTH, TURN LEFT INTO MAIN PRETORIA ROAD, TURN LEFT INTO ALLANDALE DRIVE, TURN RIGHT INTO BEKKER STREET. INTO WATERFALL PARK (OFF-LOAD & PICK-UP PASSENGERS), PROCEED INTO VORNA VALLEY SHOPPING CENTRE, BACK INTO LEVER ROAD, PROCEED TO HALFWAY SHOPPING CENTRE, BACK TO LEVER ROAD, INTO MIDWAY SHOPPING CENTRE, PROCEED TO SUPER SPAR SHOPPING CENTRE, PROCEED TO CARLSWALD SURBURB, BACK INTO LEVER ROAD, PROCEED TO MIDWAY SHOPPING CENTRE, PROCEED INTO VODA WORLD, THEN PROCEED TO NOORDWYK SHOPPING CENTRE, BACK INTO LEVER ROAD, INTO LE ROUX AVE, VIA CENETARY CENTRE, INTO GRAND CENTRAL (OFF-LOAD & PICK UP PASSENGERS), BACK INTO RICHARDS AVENUE, VIA GALLAGER ESTATE, TURN INTO MAIN PRETORIA ROAD, INTO HALFWAY HOUSE TAXI RANK. TURN RIGHT INTO MAIN PRETORIA ROAD VIA CROWTHRONE, BACK INTO MAIN PRETORIA ROAD, INTO COOPERATE PARK INDUSTRY, BACK TO PRETORIA ROAD INTO COOPERATES PARK NORTH, TURN RIGHT INTO SAMRAND PARK, TURN LEFT INTO OLIEVENHOUTBOSCH VIA KOSMOSDAL INDUSTRY (PICK UP & OFF-LOAD), INTO SAMRAND INDUSTRIAL AREA, BACK WITH THE SAME ROUTE TO JOHANNESBURG IN REVERSE.
- 7.1.1.1 JOHANNESBURG PARK CENTRAL TAXI RANK/JACK MINCER (Origin), NORWOOD BUS AND TAXI TERMINAL AT ATHOL AND HAMLIN STREET (Destination) GPCOJATA0321(1001KS1001L300051464)FROM JOHANNESBURG

PARK CENTRAL TAXI RANK/ JACK MINCER TAXI RANK, LEFT INTO TWIST STREET, INTO CLAREDON PLACE, LOUIS BOTHA, TURN LEFT INTO OSBORN DRIVE, TURN RIGHT INTO GRANT AVENUE, PROCEED INTO 6TH AVENUE, TURN RIGHT INTO NORWOOD SHOPPING CENTRE, BACK INTO 6TH AVENUE, TURN RIGHT INTO HAMLIN EXTENSION, TURN INTO BUS AND TAXI TERMINAL AT ATHOL ROAD, BACK INTO HAMLIN STREET, TURN RIGHT INTO SCOTTS STREET (OFF-LOAD & PICK UP PASSENGERS), BACK INTO HAMLIN STREET, INTO BUS & TAXI TERMINAL AND RETURN VIA THE SAME ROUTE IN REVERSE.

7.1.1.1 JOHANNESBURG PARK CENTRAL TAXI RANK/JACK MINCER (Origin), MODDERFONTEIN BUS AND TAXI TERMINUS (Destination) - GPCOJATA0322(1001KS1001L400051465)FROM JOHANNESBURG PARK CENTRAL TAXI RANK/ JACK MINCER, TURN LEFT INTO TWIST STREET AND TURN RIGHT INTO CLARENDON PLACE JOINING LOUIS BOTHA AVENUE. PROCEEDING TO ORANGE GROVE AND RIGHT INTO DUNNATOR STREET, LEFT INTO HATHORN STREET STRAIGHT INTO GEORGE AVENUE AND RIGHT INTO CLUB STREET, RIGHT INTO 8TH AVENUE, RIGHT INTO 4TH STREET, TURN LEFT INTO VAN RIEBEECK IN EDENVALE AND PROCEED WITH VAN RIEBEECK STREET, TURN RIGHT INTO GREENSTONE SHOPPING CENTRE, BACK INTO EDENVALE ROAD THEN PROCEED LONGMEADOW BUSSINESS PARK (OFF-LOAD AND LOAD PASSENGERS AT EAST CIRCLE), TURN LEFT INTO MODDERFONTEIN ROAD, (R25), CURVE LEFT INTO JOHANNESBURG ROAD, PROCEEDING INTO CANRENARY STREET, LEFT HIGH STREET, LEFT AGAIN INTO BLOEMFONTEIN AVENUE, UP TO MODDERFONTEIN BUS AND TAXI TERMINUS.

RETURN JOURNEY: BACK INTO BLOEFONTEIN AVENUE, INTO GEORGE STREET, RIGHT INTO MODDERFONTEIN ROAD (R25) CIRCLE, INTO FOUNDERS VIEW BUSINESS INDUSTRY, BACK INTO MODDERFONTEIN ROAD (R25) INTO THE SAME ROUTE DESCRIBED ABOVE TO JOHANNESBURG.

7.1.1.1 JOHANNESBURG PARK CENTRAL TAXI RANK/JACK MINCER (Origin), FOURWAYS SHOPPING CENTRE MAIN TAXI RANK (Destination) - GPCOJATA0338(1001KS1001LE00051466)FROM JOHANNESBURG PARK CENTRAL TAXI RANK/ JACK MINCER, TURN LEFT INTO TWIST STREET, TURN RIGHT INTO CLAREDON PLACE, PROCEED TO LOUIS BOTHA AVENUE, TURN LEFT INTO HOUGHTON DRIVE, PROCEED TO JOE SLOVO DRIVE, INTO N1 NORTH , PROCEED TO BEN SCHOEMAN INTO ROODEPOORT HIGHWAY, TURN LEFT R511 WILLIAM NICOL DRIVE, TURN SLOWNS SHOPPING CENTER, BACK INTO WILLIAM NICOL, LEFT INTO KING FISCHER STREET, INTO DOUGLASDALE SHOPPING CENTRE, BACK INTO WILLIAM NICOL, TURN RIGHT INTO MONTE CASINO BULARVARD, INTO TAXI RANK AT MONTE CASINO (OFF-LOADING & PICK UP PASSENGERS), TURN LEFT INTO WITTENKOPEN ROAD, RIGHT INTO PINELOPE STREET, INTO FOURWAYS CROSSING SHOPPING CENTRE, LEFT INTO WILLIAM NICOL, INTO GRAIGAVON STREET, INTO FOURWAY SHOPPING CENTRE (OFF-LOADING PASSENGERS), PROCEED TO ROOS STREET, TURN RIGHT INTO URANIUM STREET, RIGHT INTO LONEHILL BULAVARD INTO LONHILLE SHOPPING CENTRE, INTO TAXI LOADING BAY,

RETURN JOURNEY:

TURN RIGHT INTO LONEHILLE BOULEVARD, TURN LEFT INTO MAIN ROAD LEFT INTO ZINNIA ROAD INTO CASTLE KAYALAMI. BACK INTO MAIN ROAD. TURN RIGHT INTO WITKOPPEN ROAD, RIGHT INTO WILLIAM NICOL, AND LEFT INTO GRAIGAVON INTO FOURWAYS TAXI RANK. BACK TO JOHANNESBURG USING THE SAME ROUTE.

7.1.1.1 JOHANNESBURG PARK CENTRAL TAXI RANK/JACK MINCER (Origin), SANDTON MAIN TAXI RANK @ 5TH STREET (Destination) - GPCOJATA0328(1001KS1001KU00051467)FROM JOHANNESBURG PARK CENTRAL TAXI RANK/ JACK MINCER, TURN LEFT INTO TWIST, TURN RIGHT INTO CLARENDEN PLACE, PROCEED TO LOUIS BOTHA AVENUE, LEFT INTO HOUGHTON DRIVE INTO JOE SLOVO DRIVE, TURN RIGHT INTO NEWTON ROAD, TURN LEFT WEST STREET, PROCEED STRAIGHT INTO CENTRAL STREET. TURN RIGHT INTO PRETORIA STREET VIA OAKLANDS. LEFT INTO KRUGER STREET. TURN LEFT INTO ATHOL OAKLANDS ROADS VIA BERNAM, TURN LEFT INTO CENTRAL AVENUE, TURN RIGHT INTO RIVONIA ROAD. LEFT INTO SANDTON TAXI RANK, BACK INTO RIVONIA ROAD, TURN LEFT INTO GRAYSTON DRIVE, TURN RIGHT INTO 11TH STREET IN BENMORE. VIA PARKMORE BUS AND TAXI TERMINAL, PROCEED TO PARKMORE GARDERNS, TURN RIGHT INTO OLYMPIA AVENUE, PROCEED INTO COLERAINE DRIVE TURN LEFT INTO BALLYCLARE DRIVE, RIGHT INTO RIVER CLUB SHOPPING CETRE, LFET INTO COLERAINE DRIVE, TURN LEFT INTO SUMMIT DRIVE INTO RIVERSIDE SHOPING CENTRE, BACK INTO BRYNSTON DRIVE, BACK INTO SUMMIT DRIVE VIA MORNING SHOPPING CENTRE, PROCEED TO MORNING SIDE MANOR, BACK INTO RIVONIA ROAD, RIGHT INTO RIVONIA BOULERVARD, LEFT INTO 12TH STREET, PETER VALE BACK INTO RIVONIA ROAD, LEFT INTO WITKOPEN, R564, LEFT INTO CAMBRIDGE BUSINESS PARK, INTO CAMBRIDGE ROAD INTO PETER VALE, TURN RIGHT INTO PAULSHOF PROCEED TO UMHLANGA AVENUE, LEFT INTO WITKOPEN ROAD(R564), LEFT INTO RIVONIA ROAD, PROCEED TO LEEUKOP GOLF COURSE.RETURN TO LEEUKOP ROAD INTO THE SHOPPING CENTER, INTO RIVONIA ROAD, LEFT INTO WITKOPEN, LEFT INTO NANYUKI ROAD INT SUNNINGHILL BUSINNES PARK, BACK INTO NANYUKI ROAD INTO BOLLING AVENUE, INTO GALOR MANOR, RIGHT INTO GALOR MANOR SHOPPING CENTER, BACK INTO BOLLING ROAD, STRAIGHT INTO KRAMER VILLE CBD AREA, PROCEED TO CATHRINE

STREET, INTO 5TH STREET TAXI RANK IN SANDTON.

7.1.1.1 JOHANNESBURG PARK CENTRAL TAXI RANK/JACK MINCER (Origin), JABULA MAIN TAXI RANK IN EDENVALE (Destination) - GPCOJATA0334(1001KS1001LB10051468)FROM JOHNNESBURG PARK CENTRAL TAXI RANK, TURN LEFT INTO TWIST STREET, TURN RIGHT INTO CLARENDON PLACE, PROCEED TO LOUIS BOTHA, TURN RIGHT INTO 7TH STR, LEFT INTO 9TH, RIGHT INTO 8TH AVENUE, PROCEED TO CLUB STR PROCEED INTO LINKSFIELD ROAD VIA GLENDOWER, INTO 8TH AVENUE, RIGHT INTO 4TH STREET, RIGHT INTO VAN RIEBECK AVENUE (OFF-LOAD AT EDENMALL RANK) BACK INTO VAN RIEBECK STREET (OFF-LOADING AT EASTLEIGH), BACK INTO EDENVALE ROAD, RIGHT INTO GREENSTONE SHOPPING CENTRE, BACK INTO EDENVALE ROAD INTO LONG MEADOW CIRCLE, BACK INTO EDENVALE ROAD, INTO VAN RIEBECK STREET, RIGHT INTO 7TH STREET, PROCEED INTO JABULA TAXI RANK IN EDENVALE.

RETURN: FROM 7TH STREET, TURN RIGHT INTO POTGIETER STREET, USING THE SAME ROUTE AS ABOVE IN REVERSE.

- 7.1.1.1 MIDRAND MAIN TAXI RANK @ HALFWAY HOUSE (Origin), BELLE OMBRE BUS AND TAXI TERMINUS (Destination) -GPCOJATA0307(1001KN1001KK10051469)FROM MIDRAND MAIN TAXI RANK, TURN RIGHT INTO MAIN STREET, TURN RIGHT INTO PRETORIA MAIN ROAD, TURN RIGHT INTO BRAKFONTEIN ROAD, PROCEED TO HIGHVELD CBD AREA, BACK INTO OLD JOHANNESBURG ROAD, TURN RIGHT INTO ROOIHUISKRAAL INTO THE SHOPPING COMPLEX, BACK INTO OLD JOHANNESBURG ROAD, VIA VALHALLA, PROCEED TO VOORTREKKER HOOGTE, INTO POTGIETER STREET, INTO BELLE OMBRE TAXI AND BUS TERMINALS. RETURN JOURNEY INTO SCHUBART STREET INTO THE SAME ROUTE DESCRIBED ABOVE.
- 7.1.1.1 MIDRAND MAIN TAXI RANK @ HALFWAY HOUSE (Origin), RIET-GAT TAXI RANK (MABOPANE) (Destination) -GPCOJATA0333(1001KN1001KJ10051470)FROM MIDRAND TAXI RANK, LOAD, TURN RIGHT INTO SOUTH STREET, tURN RIGHT INTO OLD PRETORIA MAIN ROAD, PROCEED STRAIGHT INTO VALLALA VOORTREKKER HOOGTER, PROCEED STRAIGHT INTO POTGIETER STREET, TURN LEFT BLOED STREET, TURN RIGHT INTO DF MALAN DRIVE WEST, TURN LEFT INTO R80 (MABOPANE HIGHWAY), PROCEED AND TURN LEFT INTO MABOPANE STATION REITGAT TAXI RANK, DROP OFF AND LOAD
- 7.1.1.1 RANDBURG MALL TAXI RANK @ JAN SMUTS & HENDRICK VERWOERD DRIVE (Origin), JOHANNESBURG PARK CENTRAL TAXI RANK/JACK MINCER (Destination) - GPCOJATA0340(1001L81001KS00051471)FROM RANDBURG MALL TAXI RANK AT JAN SMUTS AND HENDRICK VERWOERD AVENUES, TURN RIGHT INTO JAN SMUTS AVENUE, LEFT INTO WELLS AVENUE, PROCEED INTO MAIN AVENUE, RIGHT INTO 4TH AVENUE, PROCEED INTO 7TH AVENUE, LEFT INTO NEW TOWN AVENUE, VIA KILLARNEY, RIGHT INTO JOE SLOVO DRIVE, PROCEED INTO HOUGHTON DRIVE, RIGHT INTO LOUIS BOTHA AVENUE, TURN LEFT INTO CLAIM STREET, TURN RIGHT INTO PLEIN STREET INTO JACK MINCER/PARK CENTRAL TAXI RANK.

RETURN JOURNEY: LEFT INTO TWIST STREET, RIGHT INTO CLAREDON PLACE, THEN FOLLOW THE ROUTE AS ABOVE.

7.1.1.2 SANDTON MAIN TAXI RANK @ 5TH STREET (Origin), BELLE OMBRE BUS AND TAXI TERMINUS (Destination) -GPCOJATA0311(1001KU1001KK10051472)FROM SANDTON MAIN TAXI RANK AT 5TH STREET, INTO KATHRINE STREET TURN RIGHT INTO MARLBORO DRIVE, TURN LEFT INTO N1 NORTH PROCEED INTO POTGIETER STREET, INTO BELLE OMBRE TAXI AND BUS AND TERMINALS.

RETURN JOURNEY : INTO SCHUBART AND INTO N1 NO SOUTH, TURN LEFT INTO ROODEPOORT HIGHWAY, TURN LEFT INTO RIVONIA OFF-RAMP INTO RIVONIA ROAD VIA RIVONIA MORNING SIDE , TURN RIGHT INTO SANDTON TAXI RANK.

7.1.1.2 ALEXANDRA MAIN TAXI RANK @ 15TH AVENUE (Origin), EASTGATE MAIN TAXI RANK @ THE SHOPPING CENTRE (Destination) - GPCOJATA0336(1001KI1001LD10051473)STARTING FROM ALEXANDRA MAIN TAXI RANK AT 15TH AVENUE TAXI RANK, TURN RIGHT INTO ROOSEVELDT, RIGHT INTO WATT STREET, INTO PAN AFRICA TAXI RANK, LEFT INTO 3RD STREET, RIGHT INTO WATT STREET, LEFT INTO MAIN PRETORIA ROAD, PROCEED TO LOUIS BOTHA AVENUE, LEFT INTO ATHOL AVENUE, PROCEED LEFT INTO FREDERICK STREET. PROCEED INTO FRIEDLAND AVENUE, INTO QUEENS STREET, LEFT INTO CUMBERLAND ROAD, PROCEED INTO BRADFORD ROAD, LEFT INTO EASTGATE TAXI RANK. (OFFLOAD AND PICK-UP PASSENGERS). RETURN INTO CUMBERLAND ROAD, LEFT INTO BEDFORDVIEW SHOPPING COMPLEX, BACK INTO CUMBERLAND ROAD, LEFT INTO KITCHENER AVENUE THROUGH TO MARATHON STREET, RIGHT INTO JULES STREET, TURN LEFT INTO 1ST STREET JOIN MAIN REEF ROAD, LEFT INTO LOWER GERMISTON ROAD, BACK TO MAIN REEF ROAD, USING THE SAME ROUTES UP TO EASTGATE TAXI RANK. RETURN JOURNEY: USING THE SAME ROUTE TO PAN AFRICA TAXI RANK, LEFT INTO 2ND STREET, PROCEED TO SELBOURNE, LEFT INTO 12TH AVENUE, RIGHT INTO SELBOURNE NORTH, RIGHT INTO 15TH AVENUE, LEFT INTO SELBOURNE, RIGHT INTO 18TH AVENUE VIA EASTBANK, VIA FAR EASTBANK, RIGHT INTO FAR EASTBANK DRIVE, LEFT INTO SA AVENUE, PROCEED TO SA CRESCENT INTO TSUTSUMANI VILLAGE, BACK INTO TAXI RANK @ 15TH AVENUE

7.1.1.2 ALEXANDRA MAIN TAXI RANK @ 15TH AVENUE (Origin), RANDBURG MAIN TAXI RANK @ HOMESTEAD AND HENDRICK VERWOERD DRIVE (Destination) - GPCOJATA0330(1001KI1001LA00051474)FROM 15TH AVENUE TAXI RANK, TURN RIGHT INTO ROOSEVELT, TURN RIGHT WATT STREET, INTO PAN AFRICA TAXI RANK, LEFT INTO 3RD STREET, RIGHT INTO WATT, LEFT INTO MAIN PRETORIA ROAD, TURN RIGHT ARKWRIGHT ROAD, PROCEED INTO KATHRINE STREET, PROCEED TO GRAYSTON DRIVE, TURN RIGHT INTO SANDTON DRIVE, TURN RIGHT INTO WILLIAM NICO, TURN LEFT REPUBLIC ROAD, TURN RIGHT JAN SMUTS AVENUE, LEFT INTO RANDBURG MALL TAXI RANK(OFF-LOAD & PICK- UP), LEFT INTO JAN SMUTS AVENUE, RIGHT INTO HENDRICK VERWOERD DRIVE, LEFT INTO HOMESTEAD TAXI RANK

RETURN: TURN LEFT INTO HENDRIK VERWORED DRIVE, RIGHT INTO PETER PLACE, LEFT INTO THE SHOPPING CENTER, RETURN TO HENDRIK VERWOERD DRIVE, LEFT INTO JAN SMUTS, RIGHT INTO RANBURG MALL TAXI RANK, PICK-UP, TRAVEL BACK WITH THE SAME ROUTE AS ABOVE.

7.1.1.2 ALEXANDRA MAIN TAXI RANK @ 15TH AVENUE (Origin), MIDRAND MAIN TAXI RANK @ HALFWAY HOUSE (Destination) - GPCOJATA0337(1001KI1001KN00051475)FROM ALEXANDRA MAIN TAXI RANK @ 15TH AVENUE, RIGHT INTO ROOSEVELDT STREET, RIGHT INTO WATT STREET, INTO PAN AFRICA TAXI RANK, LEFT INTO 3RD STREET, RIGHT INTO WATT STREET, RIGHT INTO PRETORIA MAIN ROAD, VIA KELVIN, LEFT INTO ALLANDALE ROAD, RIGHT INTO PRETORIA MAIN ROAD, RIGHT INTO MAIN STREET AT MIDRAND MAIN TAXI RANK (OFF-LOAD), BACK TO MAIN STREET, RIGHT INTO OLD PRETORIA ROAD, RIGHT INTO GRAND CENTRAL (OFF-LOAD), BACK TO MAIN STREET, RIGHT INTO OLD PRETORIA ROAD, RIGHT INTO GRAND CENTRAL (OFF-LOAD, NICO COPERATE, RIGHT INTO OLD PRETORIA ROAD, RIGHT INTO GRAND CENTRAL OFF-LOAD, INTO COPERATE PARK NORTH, RETURN TO MAIN PRETORIA ROAD, RIGHT INTO OLIFANTS ROAD, LEFT INTO LEVER ROAD IN NOORDWYK, LEFT INTO VODA WORLD, LEFT INTO LE ROUX AVENUE, PROCEED TO CRESWALD STREET, PROCEED TO MIDWAY SHOPPING CENTRE, PROCEED VORNA VALLEY, BACK TO LEVER ROAD, INTO LE ROUX TO HALFWAY HOUSE MAIN TAXI RANK IN MIDRAND.

RETURN JOURNEY: AS DESCRIBED ABOVE IN REVERSE.

7.1.1.2 ALEXANDRA MAIN TAXI RANK @ 15TH AVENUE (Origin), JOHANNESBURG PARK CENTRAL TAXI RANK/JACK MINCER (Destination) - GPCOJATA0326(1001KI1001KS00051476)FROM ALEXANDRA MAIN TAXI RANK @ 15TH AVENUE, RIGHT INTO ROOSEVELDT, RIGHT INTO WATT STREET INTO PAN AFRICA TAXI RANK, LEFT INTO 3RD STREET, RIGHT INTO WATT STREET, LEFT INTO MAIN PRETORIA ROAD PROCEED INTO LOUIS BOTHA AVENUE VIA BALFOUR SHOPPING CENTRE VIA ORANGE GROVE VIA YEOVILLE PROCEED TO CLAREDON PLACE PROCEED TO KLEIN STREET, LEFT INTO BREE STREET, LEFT INTO TWIST STREET INTO JACK MINCER/PARK CENTRAL TAXI RANK.

RETURN JOURNEY: TURN LEFT INTO TWIST INTO CLAREDON PLACE THEN USE THE SAME ROUTE AS ABOVE.

ALTERNATIVE RETURN JOURNEY:

FROM JACK MINCER, LEFT INTO TWIST, TURN RIGHT INTO CLAREDON PLACE, PROCEED TO LOUIS BOTHA, TURN LEFT INTO HOUGHTON DRIVE, PROCEED TO JOE SLOVO DRIVE, RIGHT INTO N1 SOUTH INTO N1 NORTH, OFF-RAMP INTO GREYSTON DRIVE, TURN RIGHT INTO GREYSTON DRIVE, PROCEED TO RAUTENBACH STREET, LEFT INTO FOX STREET, RIGHT INTO THORA CRESENT, LEFT MAIN PRETORIA ROAD, RIGHT INTO 4TH STREET IN MALBORO, RIGHT INTO 1ST AVENUE, LEFT INTO VASCO DA GAMA, RIGHT INTO 16TH AVENUE, RIGHT INTO SELBOURNE STREET INTO 15 TH AVENUE MAIN TAXI RANK.

7.1.1.2 ALEXANDRA MAIN TAXI RANK @ 15TH AVENUE (Origin), DENVER BUS AND TAXI TERMINUS @ MAIN REEF ROAD (Destination) - GPCOJATA0335(1001KI1001LC10051477)FROM ALEXANDRA MAIN TAXI RANK @ 15TH AVENUE, TURN RIGHT INTO ROOSEVELDT STREET, RIGHT INTO WATT STREET, INTO PAN AFRICA TAXI RANK, LEFT INTO 3RD STREET, RIGHT INTO WATT STREET, INTO MAIN PRETORIA ROAD, PROCEED TO LOUIS BOTHA, TURN , LEFT INTO ACORN AVENUE, LEFT INTO ST PETER ROAD, PROCEED TO BEZUIDENHOUT STREET, PROCEED ECKSTEIN STREET, PROCEED INNES STREET, PROCEED INTO OBSERVATORY AVENUE, JOINING THE CURVE, 5TH STREET, INTO KITCHENER AVENUE, PROCEED TO MARATHON STREET, RIGHT INTO JULES STREET, THEN LEFT INTO 1ST STREET, PROCEED INTO MAIN REEF IN DENVER PROCEED THROUGH TO LOWER GERMISTON(OFF-LOAD AND PICK-UP)

RETURN: USE SAME ROAD UNTIL PAN AFRICA TAXI RANK, LEFT INTO 2ND STREET, PROCEED INTO SELBOURNE, LEFT TO 12TH AVENUE, RIGHT INTO SELBOURNE NORTH, RIGHT INTO 15TH AVENUE, LEFT INTO SELBOURNE, RIGHT TO 18TH AVENUE, LEFT TO ROOSEVELDT VIA EASTBANK, VIA FAR EASTBANK, RIGHT INOT FAR EASTBANK DRIVE,LEFT INTO SOUTH AFRICA CRESCENT IN TSUTSUMANI VILLAGE. BACK TO TAXI RANK IN 15TH AVENUE.

7.1.1.2 ALEXANDRA MAIN TAXI RANK @ 15TH AVENUE (Origin), NATALSPRUIT HOSPITAL TAXI RANK IN KATLEHONG (Destination) - GPCOJATA0323(1001KI1001L510051478)FROM ALEXANDRA MAIN TAXI RANK @ 15TH AVENUE, TURN RIGHT INTO ROOSEVELT, TURN RIGHT INTO WATT STREET, TURN LEFT INTO 2ND STREET, TURN INTO PAN AFRICA TAXI RANK, TURN LEFT INTO LONDON ROAD, TURN RIGHT INTO CANNING ROAD, INTO MAIN ROAD THEN PROCEED TO WORDSWORTH ROAD, TURN LEFT INTO MODDERFONTEIN ROAD, LEFT INTO N3, LEFT INTO R103, INTO REEF ROAD, INTO MASAKHANE STREET, INTO KGOTSO STREET, RIGHT INTO NATALSPRUIT TAXI RANK IN KATLEHONG.

RETURN JOURNEY: FROM KATLEHONG WITH THE SAME ROUTE UP TO PAN AFRICA TAXI RANK, LEFT INTO SECOND STREET, RIGHT INTO SELBOURNE STREET, LEFT INTO 12TH AVENUE, RIGHT INTO SELBOURNE NORTH, RIGHT INTO 15TH AVENUE, LEFT INTO SELBOURNE, RIGHT INTO 18TH AVENUE, LEFT INTO ROOSEVELDT VIA FAR EASTBANK, RIGHT INTO FAR EASTBANK DRIVE, LEFT INTO AFRICA STREET, INTO SOUTH AFIRICA CRESCENT INTO TSUTSUMANI VILLAGE AND RETURN TO 15TH AVENUE TAXI RANK.

- 7.1.1.2 ALEXANDRA MAIN TAXI RANK @ 15TH AVENUE (Origin), KEMPTON PARK STATION TAXI RANK (Destination) -GPCOJATA0309(1001KI1001K610051479)FROM ALEXANDRA MAIN TAXI RANK AT 15TH AVENUE, TURN RIGHT INTO ROOSEVELT ROAD, RIGHT INTO WATT STREET, INTO PAN AFRICA TAXI RANK, RIGHT INTO 2ND STREET, TURN LEFT INTO LONDON ROAD, RIGHT INTO CANNING ROAD, PROCEED INTO MAIN ROAD, PROCEED INTO WORDSWORTH ROAD, TURN LEFT INTO MODDERFONTEIN ROAD, CURVE RIGHT INTO JOHANNESBURG ROAD, PROCEED INTO CENTENARY ROAD, LEFT INTO HIGH STREET, LEFT INTO BLOEMFONTEIN AVENUE, INTO BUS AND TAXI TERMINALS IN MODDERFONTEIN, RETURN BACK INTO BLOEMFONTIEN AVENUE, VIA HIGH STREET, VIA FOUNDERS VIEW (DROP OFF & PICK UP) LEFT INTO (R25) KEMPTON PARK PROCEED TO (M39) KEMPTON PARK, TURN LEFT INTO C.R. SWART STREET, TURN RIGHT INTO PRETORIA ROAD, TURN RIGHT INTO KEMPTON PARK TAXI RANK AND BACK, RETURN THE SAME ROUTE IN REVERSE.
- 7.1.1.2 ALEXANDRA MAIN TAXI RANK @ 15TH AVENUE (Origin), CRADOCK MAIN TAXI RANK IN ROSEBANK (Destination) - GPCOJATA0320(1001KI1001L200051480)FROM ALEXANDRA MAIN TAXI RANK AT 15TH AVENUE, TURN RIGHT INTO ROOSEVELDT, RIGHT INTO WATT STREET, INTO PAN AFRICA TAXI RANK, LEFT INTO 3RD STREET, RIGHT INTO WATT STREET, LEFT INTO MAIN PRETORIA STREET, PROCEED IN LOUIS BOTHA AVENUE, RIGHT INTO CORLETTE DRIVE, LEFT INTO OXFORD ROAD, RIGHT INTO JELLICO STREET, LEFT INTO JAN SMUTS AVENUE, LEFT INTO BOLTON DRIVE, LEFT INTO OXFORD ROAD, TURN LEFT INTO BIERMAN ROAD, RIGHT INTO CRADOCK TAXI RANK IN ROSEBANK AND RETURN SAME ROUTE IN REVERSE.
- 7.1.1.2 ALEXANDRA MAIN TAXI RANK @ 15TH AVENUE (Origin), GATEWAY/CENTURION MAIN TAXI RANK (Destination) -GPCOJATA0304(1001KI1001KM10051481)FROM ALEXANDRA MAIN TAXI RANK AT 15TH AVENUE, TURN RIGHT INTO ROOSEVELDT, TURN LEFT INTO WATT STREET, VIA PAN AFRICA TAXI RANK, TURN RIGHT INTO MAIN PRETORIA ROAD VIA HALFWAY HOUSE TAXI RANK TURN INTO MAIN PRETORIA ROAD, TURN RIGHT INTO BRAKFONTEIN ROAD OFF-LOAD PROCEED INTO HIGHVELD CBD AREA, BACK INTO OLD JOHANESSBURG ROAD, TURN RIGHT INTO ROOIHUISKRAAL AVENUE, TURN INTO SHOPPING COMPLEX IN CENTURION, BACK TO OLD JOHANNESBURG ROAD TURN RIGHT INTO SAREL BAARD STREET (M25), (OFF LOAD AND PICK UP AT VICKI DRIVE CICULAR), BACK TO SAREL BAARD STREET (M25), BACK TO OLD JOHANESSBURG ROAD (101), RIGHT INTO LENCHEN-AVENUE, PROCEED INTO LENCHEN-AVENUE NORTH, INTO SUID STREET, LEFT INTO THE EXISTING TAXI RANK IN CENTURION AND RETURN VIA THE SAME ROUTE IN REVERSE.
- 7.1.1.3 ALEXANDRA MAIN TAXI RANK @ 15TH AVENUE (Origin), CRAIGHALL PARK TEMPORARY ALLOCATED TAXI RANK (Destination) - GPCOJATA0316(1001KI1001KZ00051482)FROM ALEXANDRA MAIN TAXI RANK AT 15TH AVENUE, TURN RIGHT ROOSEVELT, RIGHT INTO WATT STREET,INTO PAN AFRICA TAXI RANK, LEFT INT 3RD STREET TURN RIGHT INTO WATT STREET, LEFT INTO PRETORIA MAIN ROAD, PROCEED TO LOUIS BOTHA AVENUE, TURN RIGHT INTO CORLETT DRIVE, TURN LEFT INTO OXFORD, TURN RIGHT INTO JELLICOE, TURN RIGHT INTO JAN SMUTS AVENUE, TURN LEFT INTO CORNRAD DRIVE, TURN LEFT INTO BARKSTON, TURN BACK AT THE PINEGORIE POST OFFICE INTO CORNARD DRIVE, TURN LEFT INTO JAN SMUTS AVENUE, TURN LEFT INTO RANDBURG TAXI MALL.

RETURN JOURNEY: RIGHT INTO JAN SMUTS, LEFT INTO BOMBAS STREET, LEFT INTO OXFORD ROAD, RIGHT INTO CORLETT DRIVE, LEFT INTO LOUIS BOTHA AVENUE, INTO MAIN PRETORIA ROAD, LEFT INTO WATT STREET VIA PAN AFRICA TAXI RANK, LEFT INTO 2ND STREET INTO SELBOURNE, LEFT INTO 12TH AVENUE, RIGHT INTO SELBOURNE NORTH, RIGHT INTO 15TH AVENUE, LEFT INTO SELBOURNE RIGHT INTO 18TH AVENUE, LEFT INTO ROOSEVELDT, VIA EASTBANK, VIA FAR EASTBANK, RIGHT INTO EASTBANK DRIVE, LEFT INTO SOUTH AFRICA, INTO TSUTSUMANI VILLAGE, TRAVEL BACK USING SAME ROUTE TO 15TH AVENUE TAXI RANK

- 7.1.1.3 ALEXANDRA MAIN TAXI RANK @ 15TH AVENUE (Origin), ALEXANDRA LOCAL OPERATIONS (Destination) -GPCOJATA0327(1001KI1001L900051483)FROM ALEXANDRA MAIN TAXI RANK AT 15TH AVENUE ALEXANDRA VIA THE FOLLOWING ROUTES TO PAN AFRICA: SELBOURNE STREET, INTO JOE NHLANHLA STREET, VASCO DA GAM, MALBORO, ROOSEVELT, EASTBANK, TSUTSUMANI VILLAGE AND LONDON ROAD, AND BACK INTO THE RANK AT 15TH AVENUE RANK, IN REVERSE.
- 7.1.1.3 ALEXANDRA MAIN TAXI RANK @ 15TH AVENUE (Origin), JOHANNESBURG TEMPORARY ALLOCATED TAXI RANK @ CNR ALBERT & DELVERS STREET (Destination) - GPCOJATA0324(1001KI1001L600051484)FROM ALEXANDRA MAIN TAXI RANK AT 15TH AVENUE, RIGHT INTO ROOSEVELDT STREET, RIGHT INTO WATT STREET INTO PAN AFRICA TAXI RANK, LEFT INTO 3RD STREET, RIGHT INTO WATT STREET, LEFT INTO MAIN PRETORIA ROAD, PROCEED TO LOUIS BOTHA AVENUE, PROCEED TO CLARENDON PLACE, PROCEED TO KLEIN STREET, PROCEED INTO VON WILLIEGH STREET, LEFT INTO JOHANNESBURG TEMPOARY ALLOCATED TAXI RANK @ CORNER OF ALBERT AND DELVERS STREET).

RETURN JOURNEY, WITH THE SAME ROUTE UP TO PAN AFRICA TAXI RANK, LEFT INTO 2ND STREET, PROCEED TO SELBOURNE STREET, LEFT INTO 12TH AVENUE, RIGHT INTO SELBOURNE NORTH, RIGHT INTO 15TH AVENUE, LEFT INTO SELBOURNE, RIGHT INTO 18TH AVENUE, LEFT INTO ROOSEVELDT VIA EASTBANK, FAR EASTBANK, RIGHT INTO FAR EASTBANK DRIVE, LEFT INTO SOUTH AFRICA CRESCENT IN TSUTSUMANI VILLAGE, BACK USING SAME ROUTE TO 15TH AVENUE TAXI RANK.

- 7.1.1.3 ALEXANDRA MAIN TAXI RANK @ 15TH AVENUE (Origin), RIET-GAT TAXI RANK (MABOPANE) (Destination) GPCOJATA0301(1001KI1001KJ10051486)FROM ALEXANDRA MAIN TAXI RANK AT 15TH AVENUE, RIGHT INTO ROOSEVELT, INTO WATT STREET, VIA PAN AFRICA TAXI RANK, BACK TO INTO MAIN PRETORIA ROAD VIA HALFWAY HOUSE INTO OLD JOHANNESBURG ROAD VIA VALHALLA AND VOORTREKKER HOOGTE INTO POTGIETER STREET. TURN LEFT INTO BLOED STREET, TURN RIGHT INTO D.F MALAN DRIVE WEST, LEFT INTO R80, LEFT CURVE AND PROCEED STRAIGHT INTO R80, TURN RIGHT INTO MABOPANE STATION INTO RIET-GAT TAXI RANK, RETURN VIA THE SAME ROUTE IN REVERSE.
- 7.1.1.3 ALEXANDRA MAIN TAXI RANK @ 15TH AVENUE (Origin), BELLE OMBRE BUS AND TAXI TERMINUS (Destination) -GPCOJATA0302(1001KI1001KK10051487)FROM ÀLEXANDRA MAIN TAXI RANK AT 15TH AVENUE, TÙRN RIGHT INTO ROOSEVELDT STREET, INTO WATT STREET, VIA PAN AFRICA TAXI RANK, BACK INTO WATT STREET, TURN LEFT INTO MAIN PRETORIA ROAD VIA HALFWAY HOUSE, INTO OLD JOHANESSBURG ROAD VIA VALHALLA, VIA VOORTREKKER HOOGTE INTO POTGIETER STREET, TURN RIGHT INTO SCHUBART STREET, INTO BELLE OMBRE BUS AND TAXI TERMINUS, RETURN VIA SCHUBART STREET, TURN RIGHT INTO STRUBEN STREET, TURN RIGHT INTO POTGIETER STREET AND RETURN VIA THE SAME ROUTE IN REVERSE.
- 7.1.1.3 ALEXANDRA MAIN TAXI RANK @ 15TH AVENUE (Origin), DOORNFONEIN BUS AND TAXI TERMINALS (RANK) (Destination) - GPCOJATA0314(1001KI1001KX00051488)FROM ALEXANDRA MAIN TAXI RANK AT 15TH AVENUE, TURN RIGHT INTO ROOSEVELDT, RIGHT INTO WATT STREET, PROCEED TO PAN AFRICA TAXI RANK TURN LEFT INTO 3RD STREET, TURN RIGHT INTO WATT STREET, TURN LEFT INTO MAIN PRETORIA ROAD PROCEED INTO LOUIS BOTHA AVENUE, TURN LEFT INTO JOE SLOVO DRIVE, LEFT INTO ST ANDREWS STREET, TURN RIGHT INTO BUS AND TAXI TERMINALS IN DOORFONTEIN.

RETURN JOURNEY: TURN RIGHT INTO CHARLES STREET, BACK INTO JOE SLOVO, RETURN JOUNEY AS DESCRIBED ABOVE IN REVERSE.

7.1.1.3 ALEXANDRA MAIN TAXI RANK @ 15TH AVENUE (Origin), SANDRINGHAM MAIN TAXI RANK (Destination) -GPCOJATA0312(1001KI1001KV00051489)FROM ALEXANDRA MAIN TAXI RANK AT 15TH AVÈNUE, TURN RIGHT INTO ROOSEVELDT, RIGHT INTO WATT STREET, TURN RIGHT INTO PAN AFRICA TAXI RANK, TURN RIGHT INTO 2ND STREET, TURN LEFT INTO JOHANNESBURG ROAD, PROCEED TO PRETORIA ROAD, LEFT INTO MODDERFONTEIN ROAD, PROCEED INTO GEORGE AVENUE, LEFT INTO ANNE STREET, INTO THE SANDRINGHAM MAIN TAXI RANK.

RETURN JOURNEY: SAME AS ROUTE VERIFIED BY KHUTHELE! (* TO BE COPIED AND PASTE)

7.1.1.3 ALEXANDRA MAIN TAXI RANK @ 15TH AVENUE (Origin), EDEN MALL MAIN TAXI RANK (EDENVALE) (Destination) - GPCOJATA0308(1001KI1001KQ00051490)FROM ALEXANDRA MAIN TAXI RANK AT 15TH AVENUE, TURN RIGHT INTO ROOSEVELDT, RIGHT INTO WATT STREET, VIA PAN AFRICA TAXI RANK. TURN RIGHT INTO 2NDSTREET, TURN LEFT INTO LONDON ROAD, RIGHT INTO CANNING AVENUE, PROCEED INTO MAIN ROAD, PROCEED INTO

WORDSWORTH ROAD, LEFT INTO MODDERFONTEIN ROAD, RIGHT INTO M37 EDENVALE ROAD, LEFT INTO TERRACE ROAD, VIA SHAKA TAXI RANK, BACK INTO TERRACE ROAD, RIGHT INTO COLUMBUS STREET, PROCEED INTO FOUNTAIN ROAD, TURN LEFT INTO EDENVALE ROAD, OFF LOAD AND PICK UP AT EASTELEIGH TAXI RANK. PROCEED INTO EDENVALE ROAD, TURN LEFT INTO VOORTREKKER AVENUE, TURN LEFT INTO EDEN MALL TAXI RANK, TURN LEFT INTO THIRD STREET, RIGHT INTO VAN RIEBEECK AVENUE, IN RETURN USING THE SAME ROUTES INDICATED ABOVE.

7.1.1.3 ALEXANDRA MAIN TAXI RANK @ 15TH AVENUE (Origin), KILLARNEY TEMPORARY ALLOCATED TAXI RANK @KILLARNEY AVENUE AND 3RD STREET (Destination) - GPCOJATA0315(1001KI1001KY00051492)FROM ALEXANDRA MAIN TAXI RANK AT 15TH AVENUE, TURN RIGHT INTO ROOSEVELDT, RIGHT INTO WATT STREET, INTO PAN AFRICA TAXI RANK, LEFT INTO 3RD STREET, RIGHT INTO WATT STREET, LEFT INTO MAIN PRETORIA ROAD, PROCEED TO LOUIS BOTHA AVENUE, RIGHT INTO CORLETT DRIVE, LEFT INTO SCOTT STREET, PROCEED TO ATHOL OAKLANDS STREET, RIGHT INTO KRUGER STREEET, RIGHT INTO 17TH STREET, LEFT INTO CENTRE STREET, RIGHT INTO RIVIERA ROAD, LEFT INTO KILLARNEY AVENUE, INTO 3RD STREET AVENUE TAXI RANK.

RETURN JOURNEY: INTO 3TH STREET, INTO KILLARNEY AVENUE INTO 5TH STREET, BECOMES THE SAME AS ABOVE UP TO PAN AFRICA TAXI RANK. OFF-LOAD PASSENGERS THEN TURN LEFT IN 2ND STREET, RIGHT INTO SELBOURNE, LEFT INTO 12TH AVENUE, RIGHT INTO SELBOURNE NORTH, RIGHT INTO 15TH AVENUE, LEFT INTO SELBOURNE, RIGHT INTO 18TH AVENUE, LEFT INTO ROOSEVELDT, RIGHT INTO FAR EASTBANK DRIVE, LEFT INTO SA AVENUE, RIGHT INTO SA CRESCENT INTO TSUTSUNAMI VILLAGE AND RETURN TO 15TH AVENUE TAXI RANK.

7.1.1.3 JOHANNESBURG JACK MINCER TAXI RANK (Origin), QUEENS (Parktown Estate) (Destination) -GPCOJATA0341(1001YI135KIH00058476)FROM JOHANNESBURG PARK CENTRAL / JACK MINCER TAXI RANK, LOAD, TURN RIGHT INTO TWIST STREET, TURN LEFT INTO CLARENDON PLACE, TURN LEFT INTO BOUNDARY ROAD, TURN LEFT INTO RIDGE ROAD, TURN RIGHT INTO YORK STREET, PROCEED INTO JUBILEE STREET, TURN RIGHT INTO QUEENS STREET, PROCEED TO JOHANNESBURG HOSPITAL TAXI RANK, DROP OFF AND LOAD.

RETURN ROUTE

FROM JOHANNEBSURG HOSPITAL TAXI RANK, LOAD, TURN LEFT INTO JUBILEE STREET, PROCEED AND TURN LEFT INTO RIDGE ROAD, TURN RIGHT INTO BOUNDARY ROAD, TURN RIGHT INTO WILLIES ROAD, TURN LEFT INTO CLAIM STREET, TURN RIGHT INTO PLEIN STREET, PROCEED INTO JOHANNESBURG PARK CENTRAL TAXI RANK, DROP OFF AND LOAD.

7.1.1.4 JOHANNESBURG JACK MINCER TAXI RANK (Origin), Cresta Mall (Beyers Naude Street) (Destination) -GPCOJ(ATA)0348(1001YI1000EL00123462)FROM 15TH AVENUE TAXI RANK, LOAD, PROCEED INTO ROOSEVELT STREET, PROCEED INTO WATT STREET, PROCEED INTO PAN AFRICA TAXI RANK, PROCEED INTO OLD MAIN PRETORIA ROAD, PROCEED INTO LOUIS BOTHA AVENUE, TURN RIGHT INTO CORLETT DRIVE, TURN LEFT INTO OXFORD ROAD, TURN RIGHT INTO JILICOE DRIVE, TURN LEFT INTO JAN SMUTS AVENUE, TURN RIGHT INTO 7TH AVENUE, PROCEED PASS PARKHURST INTO TANA ROAD, TURN RIGHT INTO LINDEN ROAD, PROCEED INTO 3RD AVENUE, PROCEED AND PASS LINDEN, PROCEED INTO REPUBLIC ROAD, TURN LEFT INTO CRESTA SHOPPING CENTER PARKING AND RETURN

1) AOGPGP011051 4	6 2) T NTSHALINTSHALI 6302105433084	,	, PALACE COURT, ALEXANDRA, 2018 AXI ASSOCIATION
4) not available	New OL	5) 1 x 13 (Seating))
6)		Gazette Number:	GPGWR273(JHB)NEW APPL (30 Mar 2017)

- 7.1.) Proposed List of Routes
- 7.1.1.) Minibus taxi-type service
- 7.1.1.1. ALEXANDRA MAIN TAXI RANK @ 15TH AVENUE (Origin), SANDTON MAIN TAXI RANK @ 5TH STREET (Destination) - GPCOJATA0331(1001KI1001KU00051436)FROM ALEXANDRA MAIN TAXI RANK @ 15TH AVENUE, TURN RIGHT INTO ROOSEVELDT, RIGHT INTO WATT STREET, INTO PAN AFRICA TAXI RANK, LEFT INTO 3RD STREET, TURN RIGHT INTO WATT STREET, LEFT INTO MAIN PRETORIA ROAD, TURN RIGHT ARKWRITE ROAD, PROCEED TO GRAYSTON DRIVE, TURN LEFT INTO KATHERINE STREET, TURN RIGHT INTO 5TH STREET TAXI RANK, LEFT INTO RIVONIA ROAD, TURN LEFT INTO WEST STREET, LEFT INTO GRAYSTON DRIVE, TURN RIGHT INTO 11TH AVENUE IN BENMORE, PROCEED INTO PARKMORE BUS TAXI TERMINALS, PROCEED TO PARKMORE GARDEN, TURN RIGHT INTO OLYMPIA AVENUE, PROCEED INTO CALORAIN DRIVE, TURN LEFT INTO BALLYCLARE DRIVE, RIGHT INTO RIVER CLUB SHOPPING CEBTRE, BACK INTO COLORANE DRIVE, LEFT INTO SUMMIT DRIVE, INTO BRYANSTON, TURN RIGHT INTO RIVERSIDE SHOPPING CENTRE, BACK INTO BRYNSTON DRIVE, INTO BRYNSTON SHOPPING CENTRE, BACK INTO BRYSTON DRIVE, INTO SUMMIT DIVE, INTO MORNING SIDE SHOPPING CENTRE, LEFT INTO RIVONIA ROAD VI AMORNING SIDE MANOR, INO RIVONIA

BOULEVARD, BACK TO RIVONIA ROAD, LEFT INTO 12TH AVENUE, INTO PETERVALE SHOPPING CETRE, BACK INTO RIVONIA ROAD, LEFT INTO WITKOPEN ROAD, TURN RIGHT INTO PAULSHOF, BACK INTO WITKOPEN ROAD, TURN LEFT IN WILLIAM NICOL INOT MONTECASINO BOULEVARD, BACK IN WILLIAM NICOL DRIVE, VIA SLOWNS SHOPPING CENTER, BACK INTO WILLIAM NICOL, LEFT INTO KING FISHER STREET, PROCEED INTO DOUGLAS SHOPPING CENTRE, BACK INTO WILLIAM NICOL, LEFT INTO FOURWAY SHOPPING CENTRE, BACK INTO WILLIAM NICOL, LEFT INTO FOURWAY SHOPPING CENTRE, BACK INTO WILLIAM NICOL, LEFT INTO FOURWAY SHOPPING CENTRE, BACK INTO WILLIAM NICOL, LEFT INTO FOURWAY SHOPPING CENTRE, BACK INTO WILLIAM NICOL VIA FOURWAYS GARDEN VIA LONEHILL SHOPPING CENTRE, BACK INTO MAIN ROAD, LEFT INTO WITKOPEN, LEFT INTO SUNNINGHILL BUSINESS PARK, TURN BACK WITH NANYUKA STREET INTO BOWLING STREET INTO GALOR MANOR SHOPPING CENTRE, LEFT INTO KELVIN DRIVE, INTO WOODMEAD SHOPPING CENTRE, LEFT INTO MAIN PRETORIA ROAD, INTO GIBSON DRIVE, INTO BARKLEY SHOPPING CENTRE, INTO KELVIN SHOPPING CENTRE, BACK INTO MAIN PRETORIA, INTO WOODLANDS DRIVE, LEFT INTO BOWLING STREET, INTO KRAMERVILLE CBD AREA, INTO CATHRINE STREET, RIGHT INTO 5TH STREET TAXI RANK

RETURN WITH THE SAME ROUTE AS ABOVE IN REVERSE

7.1.1.2. ALEXANDRA MAIN TAXI RANK @ 15TH AVENUE (Origin), EASTGATE MAIN TAXI RANK @ THE SHOPPING CENTRE (Destination) - GPCOJATA0336(1001KI1001LD10051473)STARTING FROM ALEXANDRA MAIN TAXI RANK AT 15TH AVENUE TAXI RANK, TURN RIGHT INTO ROOSEVELDT, RIGHT INTO WATT STREET, INTO PAN AFRICA TAXI RANK, LEFT INTO 3RD STREET, RIGHT INTO WATT STREET, LEFT INTO MAIN PRETORIA ROAD, PROCEED TO LOUIS BOTHA AVENUE, LEFT INTO ATHOL AVENUE, PROCEED LEFT INTO FREDERICK STREET. PROCEED INTO FRIEDLAND AVENUE, INTO QUEENS STREET, LEFT INTO CUMBERLAND ROAD, PROCEED INTO BRADFORD ROAD, LEFT INTO EASTGATE TAXI RANK. (OFFLOAD AND PICK-UP PASSENGERS). RETURN INTO CUMBERLAND ROAD, LEFT INTO BEDFORDVIEW SHOPPING COMPLEX, BACK INTO CUMBERLAND ROAD, LEFT INTO KITCHENER AVENUE THROUGH TO MARATHON STREET, RIGHT INTO JULES STREET, TURN LEFT INTO 1ST STREET JOIN MAIN REEF ROAD, LEFT INTO LOWER GERMISTON ROAD, BACK TO MAIN REEF ROAD, USING THE SAME ROUTES UP TO EASTGATE TAXI RANK.

RETURN JOURNEY: USING THE SAME ROUTE TO PAN AFRICA TAXI RANK, LEFT INTO 2ND STREET, PROCEED TO SELBOURNE, LEFT INTO 12TH AVENUE, RIGHT INTO SELBOURNE NORTH, RIGHT INTO 15TH AVENUE, LEFT INTO SELBOURNE, RIGHT INTO 18TH AVENUE VIA EASTBANK, VIA FAR EASTBANK, RIGHT INTO FAR EASTBANK DRIVE, LEFT INTO SA AVENUE, PROCEED TO SA CRESCENT INTO TSUTSUMANI VILLAGE, BACK INTO TAXI RANK @ 15TH AVENUE

7.1.1.3. ALEXANDRA MAIN TAXI RANK @ 15TH AVENUE (Origin), RANDBURG MAIN TAXI RANK @ HOMESTEAD AND HENDRICK VERWOERD DRIVE (Destination) - GPCOJATA0330(1001KI1001LA00051474)FROM 15TH AVENUE TAXI RANK, TURN RIGHT INTO ROOSEVELT, TURN RIGHT WATT STREET, INTO PAN AFRICA TAXI RANK, LEFT INTO 3RD STREET, RIGHT INTO WATT, LEFT INTO MAIN PRETORIA ROAD, TURN RIGHT ARKWRIGHT ROAD, PROCEED INTO KATHRINE STREET, PROCEED TO GRAYSTON DRIVE, TURN RIGHT INTO SANDTON DRIVE, TURN RIGHT INTO WILLIAM NICO, TURN LEFT REPUBLIC ROAD, TURN RIGHT JAN SMUTS AVENUE, LEFT INTO RANDBURG MALL TAXI RANK(OFF-LOAD & PICK- UP), LEFT INTO JAN SMUTS AVENUE, RIGHT INTO HENDRICK VERWOERD DRIVE, LEFT INTO HOMESTEAD TAXI RANK

RETURN: TURN LEFT INTO HENDRIK VERWORED DRIVE, RIGHT INTO PETER PLACE, LEFT INTO THE SHOPPING CENTER, RETURN TO HENDRIK VERWOERD DRIVE, LEFT INTO JAN SMUTS, RIGHT INTO RANBURG MALL TAXI RANK, PICK-UP, TRAVEL BACK WITH THE SAME ROUTE AS ABOVE.

7.1.1.4. ALEXANDRA MAIN TAXI RANK @ 15TH AVENUE (Origin), MIDRAND MAIN TAXI RANK @ HALFWAY HOUSE (Destination) - GPCOJATA0337(1001KI1001KN00051475)FROM ALEXANDRA MAIN TAXI RANK @ 15TH AVENUE, RIGHT INTO ROOSEVELDT STREET, RIGHT INTO WATT STREET, INTO PAN AFRICA TAXI RANK, LEFT INTO 3RD STREET, RIGHT INTO WATT STREET, RIGHT INTO PRETORIA MAIN ROAD, VIA KELVIN, LEFT INTO ALLANDALE ROAD, RIGHT INTO PRETORIA MAIN ROAD, RIGHT INTO MAIN STREET AT MIDRAND MAIN TAXI RANK (OFF-LOAD), BACK TO MAIN STREET, RIGHT INTO OLD PRETORIA ROAD, RIGHT INTO GRAND CENTRAL (OFF-LOAD), BACK TO MAIN STREET, RIGHT INTO OLD PRETORIA ROAD, RIGHT INTO GRAND CENTRAL (OFF-LOAD, INTO COPERATE, RIGHT INTO OLD PRETORIA ROAD, RIGHT INTO GRAND CENTRAL OFF-LOAD, INTO COPERATE PARK NORTH, RETURN TO MAIN PRETORIA ROAD, RIGHT INTO OLIFANTS ROAD, LEFT INTO LEVER ROAD IN NOORDWYK, LEFT INTO VODA WORLD, LEFT INTO LE ROUX AVENUE, PROCEED TO CRESWALD STREET, PROCEED TO MIDWAY SHOPPING CENTRE, PROCEED VORNA VALLEY, BACK TO LEVER ROAD, INTO LE ROUX TO HALFWAY HOUSE MAIN TAXI RANK IN MIDRAND.

RETURN JOURNEY: AS DESCRIBED ABOVE IN REVERSE.

7.1.1.5. ALEXANDRA MAIN TAXI RANK @ 15TH AVENUE (Origin), JOHANNESBURG PARK CENTRAL TAXI RANK/JACK MINCER (Destination) - GPCOJATA0326(1001KI1001KS00051476)FROM ALEXANDRA MAIN TAXI RANK @ 15TH AVENUE, RIGHT INTO ROOSEVELDT, RIGHT INTO WATT STREET INTO PAN AFRICA TAXI RANK, LEFT INTO 3RD STREET, RIGHT INTO WATT STREET, LEFT INTO MAIN PRETORIA ROAD PROCEED INTO LOUIS BOTHA AVENUE VIA BALFOUR SHOPPING CENTRE VIA ORANGE GROVE VIA YEOVILLE PROCEED TO CLAREDON PLACE PROCEED TO KLEIN STREET, LEFT INTO BREE STREET, LEFT INTO TWIST STREET INTO JACK

MINCER/PARK CENTRAL TAXI RANK.

RETURN JOURNEY: TURN LEFT INTO TWIST INTO CLAREDON PLACE THEN USE THE SAME ROUTE AS ABOVE.

ALTERNATIVE RETURN JOURNEY:

FROM JACK MINCER, LEFT INTO TWIST, TURN RIGHT INTO CLAREDON PLACE, PROCEED TO LOUIS BOTHA, TURN LEFT INTO HOUGHTON DRIVE, PROCEED TO JOE SLOVO DRIVE, RIGHT INTO N1 SOUTH INTO N1 NORTH, OFF-RAMP INTO GREYSTON DRIVE, TURN RIGHT INTO GREYSTON DRIVE, PROCEED TO RAUTENBACH STREET, LEFT INTO FOX STREET, RIGHT INTO THORA CRESENT, LEFT MAIN PRETORIA ROAD, RIGHT INTO 4TH STREET IN MALBORO, RIGHT INTO 1ST AVENUE, LEFT INTO VASCO DA GAMA, RIGHT INTO 16TH AVENUE, RIGHT INTO SELBOURNE STREET INTO 15 TH AVENUE MAIN TAXI RANK.

7.1.1.6. ALEXANDRA MAIN TAXI RANK @ 15TH AVENUE (Origin), DENVER BUS AND TAXI TERMINUS @ MAIN REEF ROAD (Destination) - GPCOJATA0335(1001KI1001LC10051477)FROM ALEXANDRA MAIN TAXI RANK @ 15TH AVENUE, TURN RIGHT INTO ROOSEVELDT STREET, RIGHT INTO WATT STREET, INTO PAN AFRICA TAXI RANK, LEFT INTO 3RD STREET, RIGHT INTO WATT STREET, INTO MAIN PRETORIA ROAD, PROCEED TO LOUIS BOTHA, TURN , LEFT INTO ACORN AVENUE, LEFT INTO ST PETER ROAD, PROCEED TO BEZUIDENHOUT STREET, PROCEED ECKSTEIN STREET, PROCEED INNES STREET, PROCEED INTO OBSERVATORY AVENUE, JOINING THE CURVE, 5TH STREET, INTO KITCHENER AVENUE, PROCEED TO MARATHON STREET, RIGHT INTO JULES STREET, THEN LEFT INTO 1ST STREET, PROCEED INTO MAIN REEF IN DENVER PROCEED THROUGH TO LOWER GERMISTON(OFF-LOAD AND PICK-UP)

RETURN: USE SAME ROAD UNTIL PAN AFRICA TAXI RANK, LEFT INTO 2ND STREET, PROCEED INTO SELBOURNE, LEFT TO 12TH AVENUE, RIGHT INTO SELBOURNE NORTH, RIGHT INTO 15TH AVENUE, LEFT INTO SELBOURNE, RIGHT TO 18TH AVENUE, LEFT TO ROOSEVELDT VIA EASTBANK, VIA FAR EASTBANK, RIGHT INOT FAR EASTBANK DRIVE,LEFT INTO SOUTH AFRICA CRESCENT IN TSUTSUMANI VILLAGE. BACK TO TAXI RANK IN 15TH AVENUE.

7.1.1.7. ALEXANDRA MAIN TAXI RANK @ 15TH AVENUE (Origin), NATALSPRUIT HOSPITAL TAXI RANK IN KATLEHONG (Destination) - GPCOJATA0323(1001KI1001L510051478)FROM ALEXANDRA MAIN TAXI RANK @ 15TH AVENUE, TURN RIGHT INTO ROOSEVELT, TURN RIGHT INTO WATT STREET, TURN LEFT INTO 2ND STREET, TURN INTO PAN AFRICA TAXI RANK, TURN LEFT INTO LONDON ROAD, TURN RIGHT INTO CANNING ROAD, INTO MAIN ROAD THEN PROCEED TO WORDSWORTH ROAD, TURN LEFT INTO MODDERFONTEIN ROAD, LEFT INTO N3, LEFT INTO R103, INTO REEF ROAD, INTO MASAKHANE STREET, INTO KGOTSO STREET, RIGHT INTO NATALSPRUIT TAXI RANK IN KATLEHONG.

RETURN JOURNEY: FROM KATLEHONG WITH THE SAME ROUTE UP TO PAN AFRICA TAXI RANK, LEFT INTO SECOND STREET, RIGHT INTO SELBOURNE STREET, LEFT INTO 12TH AVENUE, RIGHT INTO SELBOURNE NORTH, RIGHT INTO 15TH AVENUE, LEFT INTO SELBOURNE, RIGHT INTO 18TH AVENUE, LEFT INTO ROOSEVELDT VIA FAR EASTBANK, RIGHT INTO FAR EASTBANK DRIVE, LEFT INTO AFRICA STREET, INTO SOUTH AFIRICA CRESCENT INTO TSUTSUMANI VILLAGE AND RETURN TO 15TH AVENUE TAXI RANK.

- 7.1.1.8. ALEXANDRA MAIN TAXI RANK @ 15TH AVENUE (Origin), KEMPTON PARK STATION TAXI RANK (Destination) -GPCOJATA0309(1001KI1001K610051479)FROM ALEXANDRA MAIN TAXI RANK AT 15TH AVENUE, TURN RIGHT INTO ROOSEVELT ROAD, RIGHT INTO WATT STREET, INTO PAN AFRICA TAXI RANK, RIGHT INTO 2ND STREET, TURN LEFT INTO LONDON ROAD, RIGHT INTO CANNING ROAD, PROCEED INTO MAIN ROAD, PROCEED INTO WORDSWORTH ROAD, TURN LEFT INTO MODDERFONTEIN ROAD, CURVE RIGHT INTO JOHANNESBURG ROAD, PROCEED INTO CENTENARY ROAD, LEFT INTO HIGH STREET, LEFT INTO BLOEMFONTEIN AVENUE, INTO BUS AND TAXI TERMINALS IN MODDERFONTEIN, RETURN BACK INTO BLOEMFONTIEN AVENUE, VIA HIGH STREET, VIA FOUNDERS VIEW (DROP OFF & PICK UP) LEFT INTO (R25) KEMPTON PARK PROCEED TO (M39) KEMPTON PARK, TURN LEFT INTO C.R. SWART STREET, TURN RIGHT INTO PRETORIA ROAD, TURN RIGHT INTO KEMPTON PARK TAXI RANK AND BACK, RETURN THE SAME ROUTE IN REVERSE.
- 7.1.1.9. ALEXANDRA MAIN TAXI RANK @ 15TH AVENUE (Origin), CRADOCK MAIN TAXI RANK IN ROSEBANK (Destination) - GPCOJATA0320(1001KI1001L200051480)FROM ALEXANDRA MAIN TAXI RANK AT 15TH AVENUE, TURN RIGHT INTO ROOSEVELDT, RIGHT INTO WATT STREET, INTO PAN AFRICA TAXI RANK, LEFT INTO 3RD STREET, RIGHT INTO WATT STREET, LEFT INTO MAIN PRETORIA STREET, PROCEED IN LOUIS BOTHA AVENUE, RIGHT INTO CORLETTE DRIVE, LEFT INTO OXFORD ROAD, RIGHT INTO JELLICO STREET, LEFT INTO JAN SMUTS AVENUE, LEFT INTO BOLTON DRIVE, LEFT INTO OXFORD ROAD, TURN LEFT INTO BIERMAN ROAD, RIGHT INTO CRADOCK TAXI RANK IN ROSEBANK AND RETURN SAME ROUTE IN REVERSE.

- 7.1.1.1 ALEXANDRA MAIN TAXI RANK @ 15TH AVENUE (Origin), GATEWAY/CENTURION MAIN TAXI RANK (Destination) -GPCOJATA0304(1001KI1001KM10051481)FROM ALEXANDRA MAIN TAXI RANK AT 15TH AVENUE, TURN RIGHT INTO ROOSEVELDT, TURN LEFT INTO WATT STREET, VIA PAN AFRICA TAXI RANK, TURN RIGHT INTO MAIN PRETORIA ROAD VIA HALFWAY HOUSE TAXI RANK TURN INTO MAIN PRETORIA ROAD, TURN RIGHT INTO BRAKFONTEIN ROAD OFF-LOAD PROCEED INTO HIGHVELD CBD AREA, BACK INTO OLD JOHANESSBURG ROAD, TURN RIGHT INTO ROOIHUISKRAAL AVENUE, TURN INTO SHOPPING COMPLEX IN CENTURION, BACK TO OLD JOHANNESBURG ROAD TURN RIGHT INTO AT VICKI DRIVE CICULAR), BACK TO SAREL BAARD STREET (M25), BACK TO OLD JOHANESSBURG ROAD (101), RIGHT INTO LENCHEN-AVENUE, PROCEED INTO LENCHEN-AVENUE NORTH, INTO SUID STREET, LEFT INTO THE EXISTING TAXI RANK IN CENTURION AND RETURN VIA THE SAME ROUTE IN REVERSE.
- 7.1.1.1 ALEXANDRA MAIN TAXI RANK @ 15TH AVENUE (Origin), CRAIGHALL PARK TEMPORARY ALLOCATED TAXI RANK (Destination) - GPCOJATA0316(1001KI1001KZ00051482)FROM ALEXANDRA MAIN TAXI RANK AT 15TH AVENUE, TURN RIGHT ROOSEVELT, RIGHT INTO WATT STREET,INTO PAN AFRICA TAXI RANK, LEFT INT 3RD STREET TURN RIGHT INTO WATT STREET, LEFT INTO PRETORIA MAIN ROAD, PROCEED TO LOUIS BOTHA AVENUE, TURN RIGHT INTO CORLETT DRIVE, TURN LEFT INTO OXFORD, TURN RIGHT INTO JELLICOE, TURN RIGHT INTO JAN SMUTS AVENUE, TURN LEFT INTO CORNRAD DRIVE, TURN LEFT INTO BARKSTON, TURN BACK AT THE PINEGORIE POST OFFICE INTO CORNARD DRIVE, TURN LEFT INTO JAN SMUTS AVENUE, TURN LEFT INTO RANDBURG TAXI MALL.

RETURN JOURNEY: RIGHT INTO JAN SMUTS, LEFT INTO BOMBAS STREET, LEFT INTO OXFORD ROAD, RIGHT INTO CORLETT DRIVE, LEFT INTO LOUIS BOTHA AVENUE, INTO MAIN PRETORIA ROAD, LEFT INTO WATT STREET VIA PAN AFRICA TAXI RANK, LEFT INTO 2ND STREET INTO SELBOURNE, LEFT INTO 12TH AVENUE, RIGHT INTO SELBOURNE NORTH, RIGHT INTO 15TH AVENUE, LEFT INTO SELBOURNE RIGHT INTO 18TH AVENUE, LEFT INTO ROOSEVELDT, VIA EASTBANK, VIA FAR EASTBANK, RIGHT INTO EASTBANK DRIVE, LEFT INTO SOUTH AFRICA, INTO TSUTSUMANI VILLAGE, TRAVEL BACK USING SAME ROUTE TO 15TH AVENUE TAXI RANK

- 7.1.1.1 ALEXANDRA MAIN TAXI RANK @ 15TH AVENUE (Origin), ALEXANDRA LOCAL OPERATIONS (Destination) -GPCOJATA0327(1001KI1001L900051483)FROM ALEXANDRA MAIN TAXI RANK AT 15TH AVENUE ALEXANDRA VIA THE FOLLOWING ROUTES TO PAN AFRICA: SELBOURNE STREET, INTO JOE NHLANHLA STREET, VASCO DA GAM, MALBORO, ROOSEVELT, EASTBANK, TSUTSUMANI VILLAGE AND LONDON ROAD, AND BACK INTO THE RANK AT 15TH AVENUE RANK, IN REVERSE.
- 7.1.1.1 ALEXANDRA MAIN TAXI RANK @ 15TH AVENUE (Origin), JOHANNESBURG TEMPORARY ALLOCATED TAXI RANK @ CNR ALBERT & DELVERS STREET (Destination) - GPCOJATA0324(1001KI1001L600051484)FROM ALEXANDRA MAIN TAXI RANK AT 15TH AVENUE, RIGHT INTO ROOSEVELDT STREET, RIGHT INTO WATT STREET INTO PAN AFRICA TAXI RANK, LEFT INTO 3RD STREET, RIGHT INTO WATT STREET, LEFT INTO MAIN PRETORIA ROAD, PROCEED TO LOUIS BOTHA AVENUE, PROCEED TO CLARENDON PLACE, PROCEED TO KLEIN STREET, PROCEED INTO VON WILLIEGH STREET, LEFT INTO JOHANNESBURG TEMPOARY ALLOCATED TAXI RANK @ CORNER OF ALBERT AND DELVERS STREET).

RETURN JOURNEY, WITH THE SAME ROUTE UP TO PAN AFRICA TAXI RANK, LEFT INTO 2ND STREET, PROCEED T0 SELBOURNE STREET, LEFT INTO 12TH AVENUE, RIGHT INTO SELBOURNE NORTH, RIGHT INTO 15TH AVENUE, LEFT INTO SELBOURNE, RIGHT INTO 18TH AVENUE, LEFT INTO ROOSEVELDT VIA EASTBANK, FAR EASTBANK, RIGHT INTO FAR EASTBANK DRIVE, LEFT INTO SOUTH AFRICA CRESCENT IN TSUTSUMANI VILLAGE, BACK USING SAME ROUTE TO 15TH AVENUE TAXI RANK.

7.1.1.1 ALEXANDRA MAIN TAXI RANK @ 15TH AVENUE (Origin), DOORNFONEIN BUS AND TAXI TERMINALS (RANK) (Destination) - GPCOJATA0314(1001KI1001KX00051488)FROM ALEXANDRA MAIN TAXI RANK AT 15TH AVENUE, TURN RIGHT INTO ROOSEVELDT, RIGHT INTO WATT STREET, PROCEED TO PAN AFRICA TAXI RANK TURN LEFT INTO 3RD STREET, TURN RIGHT INTO WATT STREET, TURN LEFT INTO MAIN PRETORIA ROAD PROCEED INTO LOUIS BOTHA AVENUE, TURN LEFT INTO JOE SLOVO DRIVE, LEFT INTO ST ANDREWS STREET, TURN RIGHT INTO BUS AND TAXI TERMINALS IN DOORFONTEIN.

RETURN JOURNEY: TURN RIGHT INTO CHARLES STREET, BACK INTO JOE SLOVO, RETURN JOUNEY AS DESCRIBED ABOVE IN REVERSE.

7.1.1.1 ALEXANDRA MAIN TAXI RANK @ 15TH AVENUE (Origin), SANDRINGHAM MAIN TAXI RANK (Destination) -GPCOJATA0312(1001KI1001KV00051489)FROM ALEXANDRA MAIN TAXI RANK AT 15TH AVENUE, TURN RIGHT INTO ROOSEVELDT, RIGHT INTO WATT STREET, TURN RIGHT INTO PAN AFRICA TAXI RANK, TURN RIGHT INTO 2ND STREET,TURN LEFT INTO JOHANNESBURG ROAD, PROCEED TO PRETORIA ROAD, LEFT INTO

MODDERFONTEIN ROAD, PROCEED INTO GEORGE AVENUE, LEFT INTO ANNE STREET, INTO THE SANDRINGHAM MAIN TAXI RANK.

RETURN JOURNEY: SAME AS ROUTE VERIFIED BY KHUTHELE! (* TO BE COPIED AND PASTE)

- 7.1.1.1 ALEXANDRA MAIN TAXI RANK @ 15TH AVENUE (Origin), EDEN MALL MAIN TAXI RANK (EDENVALE) (Destination) - GPCOJATA0308(1001KI1001KQ00051490)FROM ALEXANDRA MAIN TAXI RANK AT 15TH AVENUE, TURN RIGHT INTO ROOSEVELDT, RIGHT INTO WATT STREET, VIA PAN AFRICA TAXI RANK. TURN RIGHT INTO 2NDSTREET, TURN LEFT INTO LONDON ROAD, RIGHT INTO CANNING AVENUE, PROCEED INTO MAIN ROAD, PROCEED INTO WORDSWORTH ROAD, LEFT INTO MODDERFONTEIN ROAD, RIGHT INTO M37 EDENVALE ROAD, LEFT INTO TERRACE ROAD, VIA SHAKA TAXI RANK, BACK INTO TERRACE ROAD, RIGHT INTO COLUMBUS STREET, PROCEED INTO FOUNTAIN ROAD, TURN LEFT INTO EDENVALE ROAD, OFF LOAD AND PICK UP AT EASTELEIGH TAXI RANK. PROCEED INTO EDENVALE ROAD, TURN LEFT INTO VOORTREKKER AVENUE, TURN LEFT INTO EDEN MALL TAXI RANK, TURN LEFT INTO THIRD STREET, RIGHT INTO VAN RIEBEECK AVENUE, IN RETURN USING THE SAME ROUTES INDICATED ABOVE.
- 7.1.1.1 ALEXANDRA MAIN TAXI RANK @ 15TH AVENUE (Origin), KILLARNEY TEMPORARY ALLOCATED TAXI RANK @KILLARNEY AVENUE AND 3RD STREET (Destination) - GPCOJATA0315(1001KI1001KY00051492)FROM ALEXANDRA MAIN TAXI RANK AT 15TH AVENUE, TURN RIGHT INTO ROOSEVELDT, RIGHT INTO WATT STREET, INTO PAN AFRICA TAXI RANK, LEFT INTO 3RD STREET, RIGHT INTO WATT STREET, LEFT INTO MAIN PRETORIA ROAD, PROCEED TO LOUIS BOTHA AVENUE, RIGHT INTO CORLETT DRIVE, LEFT INTO SCOTT STREET, PROCEED TO ATHOL OAKLANDS STREET, RIGHT INTO KRUGER STREEET, RIGHT INTO 17TH STREET, LEFT INTO CENTRE STREET, RIGHT INTO RIVIERA ROAD, LEFT INTO KILLARNEY AVENUE, INTO 3RD STREET AVENUE TAXI RANK.

RETURN JOURNEY: INTO 3TH STREET, INTO KILLARNEY AVENUE INTO 5TH STREET, BECOMES THE SAME AS ABOVE UP TO PAN AFRICA TAXI RANK. OFF-LOAD PASSENGERS THEN TURN LEFT IN 2ND STREET, RIGHT INTO SELBOURNE, LEFT INTO 12TH AVENUE, RIGHT INTO SELBOURNE NORTH, RIGHT INTO 15TH AVENUE, LEFT INTO SELBOURNE, RIGHT INTO 18TH AVENUE, LEFT INTO ROOSEVELDT, RIGHT INTO FAR EASTBANK DRIVE, LEFT INTO SA AVENUE, RIGHT INTO SA CRESCENT INTO TSUTSUNAMI VILLAGE AND RETURN TO 15TH AVENUE TAXI RANK.

7.1.1.1 JOHANNESBURG JACK MINCER TAXI RANK (Origin), Cresta Mall (Beyers Naude Street) (Destination) -GPCOJ(ATA)0348(1001YI1000EL00123462)FROM 15TH AVENUE TAXI RANK, LOAD, PROCEED INTO ROOSEVELT STREET, PROCEED INTO WATT STREET, PROCEED INTO PAN AFRICA TAXI RANK, PROCEED INTO OLD MAIN PRETORIA ROAD, PROCEED INTO LOUIS BOTHA AVENUE, TURN RIGHT INTO CORLETT DRIVE, TURN LEFT INTO OXFORD ROAD, TURN RIGHT INTO JILICOE DRIVE, TURN LEFT INTO JAN SMUTS AVENUE, TURN RIGHT INTO 7TH AVENUE, PROCEED PASS PARKHURST INTO TANA ROAD, TURN RIGHT INTO LINDEN ROAD, PROCEED INTO 3RD AVENUE, PROCEED AND PASS LINDEN, PROCEED INTO REPUBLIC ROAD, TURN LEFT INTO CRESTA SHOPPING CENTER PARKING AND RETURN

1) AOGPGP0110525 7	2) ES CHONCO 7209295630081	,	X2023, KRUGERSDORP, P, 2740 ALEXANDRA TAXI
4) not available	New OL	5) 1 x 15 (Seating)	
6)		Gazette Number:	GPGWR273(JHB)NEW APPL (30 Mar 2017)

7.1.) Proposed List of Routes

7.1.1.) Minibus taxi-type service

- 7.1.1.1. JOHANNESBURG PARK CENTRAL TAXI RANK/JACK MINCER (Origin), RANDBURG MAIN TAXI RANK @ HOMESTEAD ROAD (Destination) - GPCOJATA0325(1001KS1001L700051457)FROM JOHANNESBURG PARK CENTRAL TAXI RANK, LEFT INTO TWIST STREET PROCEED INTO EMPIRE ROAD, RIGHT INTO JAN SMUTS AVENUE, LEFT INTO RANDBURG TAXI RANK (OFF-LOAD), BACK INTO JAN SMUTS, RIGHT INTO HENDRICK VERWOERD DRIVE, LEFT INTO HOMESTEAD TAXI RANK (OFF-LOAD), BACK INTO HENDRICK VERWOERD INTO MAIN ROAD, TURN LEFT INTO WILLIAM NICOL, INTO SLOWNS SHOPPING CENTRE, BACK INTO WILLIAM NICOL, RIGHT INTO PETER PLACE, INTO HOMESTEAD TAXI RANK. RETURN WITH THE SAME ROUTE AS ABOVE
- 7.1.1.2. JOHANNESBURG PARK CENTRAL TAXI RANK/JACK MINCER (Origin), SANDTON MAIN TAXI RANK @ 5TH STREET (Destination) - GPCOJATA0329(1001KS1001KU00051458)FROM JOHANNESBURG PARK CENTRAL TAXI RANK, LEFT INTO TWIST STREET, RIGHT CLARENDON PLACE, PROCEED TO LOUIS BOTHA, LEFT HOUGHTON DRIVE, PROCEED TO JOE SLOVO DRIVE TURN INTO RIGHT 2ND STREET, LEFT INTO WEST STREET, PROCEED

INTO CENTRAL STREET, RIGHT INTO KRUGER STREET, LEFT INTO ATHOL OAKLANDS, VIA BERNAM, LEFT INTO CORLETT DRIVE, RIGHT INTO RUDD, VIA ILLOVO, INTO RIVONIA ROAD, LEFT INTO WITKOPPEN, INTO CAMBRIDGE ROAD IN PETERVALE. BACK TO SANDTON MAIN TAXI RANK AT 5TH STREET AND BACK IN THE SAME ROUTE IN REVERSE.

7.1.1.3. JOHANNESBURG PARK CENTRAL TAXI RANK/JACK MINCER (Origin), WATERFRONT/AVENTURA GOLF MAIN TAXI RANK (Destination) - GPCOJATA0318(1001KS1001L100051460)FROM JOHANNESBURG PARK CENTRAL TAXI RANK, LEFT INTO TWIST, PROCEED TO CLAREDON PLACE, PROCEED TO EMPIRE ROAD, RIGHT INTO JAN SMUTS, LEFT INTO REPUBLIC ROAD, LEFT INTO WATER FRONT SHOPPING CENTRE (AVENTURA GOLF MAIN TAXI RANK).

RETURN: THE SAME ROUTE IN REVERSE UP TO EMPIRE ROAD, RIGHT INTO CLAREDON PLACE, RIGHT INTO CLAIM STREET, RIGHT INTO PLEIN STREETINTO JACK MINCER TAXI RANK

7.1.1.4. JOHANNESBURG PARK CENTRAL TAXI RANK/JACK MINCER (Origin), BRYANSTON TEMPORARY ALLOCATED TAXI RANK (Destination) - GPCOJATA0317(1001KS1001L000051461)FROM JOHANNESBURG PARK CENTRAL TAXI RANK, TURN LEFT INTO TWIST STREET, INTO EMPIRE ROAD, RIGHT INTO JAN SMUTS AVENUE, RIGHT INTO WILLIAM NICOL HIGHWAY, INTO BRYANSTON SHOPPING CENTRE TEMPORARY ALLOCATED TAXI RANK AT CORNER HOBART ROAD AND WILLIAM NICOL HIGHWAY.

RETURN: INTO WILLIAM NICOL, VIA SILOWNS BACK INT WILLIAM NICOL, INTO JAN SMUTS, LEFT INTO EMPIRE, RIGHT INTO CLAIM STREET, AND RIGHT INTO PLEIN STREET INTO PARK CENTRAL.

7.1.1.5. JOHANNESBURG PARK CENTRAL TAXI RANK/JACK MINCER (Origin), FOURWAYS SHOPPING CENTRE MAIN TAXI RANK (Destination) - GPCOJATA0338(1001KS1001LE00051466)FROM JOHANNESBURG PARK CENTRAL TAXI RANK/ JACK MINCER, TURN LEFT INTO TWIST STREET, TURN RIGHT INTO CLAREDON PLACE, PROCEED TO LOUIS BOTHA AVENUE, TURN LEFT INTO HOUGHTON DRIVE, PROCEED TO JOE SLOVO DRIVE, INTO N1 NORTH , PROCEED TO BEN SCHOEMAN INTO ROODEPOORT HIGHWAY, TURN LEFT R511 WILLIAM NICOL DRIVE, TURN SLOWNS SHOPPING CENTER, BACK INTO WILLIAM NICOL, LEFT INTO KING FISCHER STREET, INTO DOUGLASDALE SHOPPING CENTRE, BACK INTO WILLIAM NICOL, TURN RIGHT INTO MONTE CASINO BULARVARD, INTO TAXI RANK AT MONTE CASINO (OFF-LOADING & PICK UP PASSENGERS), TURN LEFT INTO WITTENKOPEN ROAD, RIGHT INTO PINELOPE STREET, INTO FOURWAYS CROSSING SHOPPING CENTRE, LEFT INTO WILLIAM NICOL, INTO GRAIGAVON STREET, INTO FOURWAY SHOPPING CENTRE (OFF-LOADING PASSENGERS), PROCEED TO ROOS STREET, TURN RIGHT INTO URANIUM STREET, RIGHT INTO LONEHILL BULAVARD INTO LONHILLE SHOPPING CENTRE, INTO TAXI LOADING BAY,

RETURN JOURNEY:

TURN RIGHT INTO LONEHILLE BOULEVARD, TURN LEFT INTO MAIN ROAD LEFT INTO ZINNIA ROAD INTO CASTLE KAYALAMI. BACK INTO MAIN ROAD. TURN RIGHT INTO WITKOPPEN ROAD, RIGHT INTO WILLIAM NICOL, AND LEFT INTO GRAIGAVON INTO FOURWAYS TAXI RANK. BACK TO JOHANNESBURG USING THE SAME ROUTE.

7.1.1.6. JOHANNESBURG PARK CENTRAL TAXI RANK/JACK MINCER (Origin), SANDTON MAIN TAXI RANK @ 5TH STREET (Destination) - GPCOJATA0328(1001KS1001KU00051467) FROM JOHANNESBURG PARK CENTRAL TAXI RANK/ JACK MINCER, TURN LEFT INTO TWIST, TURN RIGHT INTO CLARENDEN PLACE, PROCEED TO LOUIS BOTHA AVENUE, LEFT INTO HOUGHTON DRIVE INTO JOE SLOVO DRIVE, TURN RIGHT INTO NEWTON ROAD. TURN LEFT WEST STREET, PROCEED STRAIGHT INTO CENTRAL STREET. TURN RIGHT INTO PRETORIA STREET VIA OAKLANDS, LEFT INTO KRUGER STREET, TURN LEFT INTO ATHOL OAKLANDS ROADS VIA BERNAM, TURN LEFT INTO CENTRAL AVENUE, TURN RIGHT INTO RIVONIA ROAD. LEFT INTO SANDTON TAXI RANK, BACK INTO RIVONIA ROAD, TURN LEFT INTO GRAYSTON DRIVE, TURN RIGHT INTO 11TH STREET IN BENMORE. VIA PARKMORE BUS AND TAXI TERMINAL, PROCEED TO PARKMORE GARDERNS, TURN RIGHT INTO OLYMPIA AVENUE, PROCEED INTO COLERAINE DRIVE TURN LEFT INTO BALLYCLARE DRIVE, RIGHT INTO RIVER CLUB SHOPPING CETRE, LFET INTO COLERAINE DRIVE, TURN LEFT INTO SUMMIT DRIVE INTO RIVERSIDE SHOPING CENTRE, BACK INTO BRYNSTON DRIVE, BACK INTO SUMMIT DRIVE VIA MORNING SHOPPING CENTRE, PROCEED TO MORNING SIDE MANOR, BACK INTO RIVONIA ROAD, RIGHT INTO RIVONIA BOULERVARD, LEFT INTO 12TH STREET, PETER VALE BACK INTO RIVONIA ROAD, LEFT INTO WITKOPEN, R564, LEFT INTO CAMBRIDGE BUSINESS PARK, INTO CAMBRIDGE ROAD INTO PETER VALE, TURN RIGHT INTO PAULSHOF PROCEED TO UMHLANGA AVENUE, LEFT INTO WITKOPEN ROAD(R564), LEFT INTO RIVONIA ROAD. PROCEED TO LEEUKOP GOLF COURSE.RETURN TO LEEUKOP ROAD INTO THE SHOPPING CENTER, INTO RIVONIA ROAD, LEFT INTO WITKOPEN, LEFT INTO NANYUKI ROAD INT SUNNINGHILL BUSINNES PARK, BACK 160

INTO NANYUKI ROAD INTO BOLLING AVENUE, INTO GALOR MANOR, RIGHT INTO GALOR MANOR SHOPPING CENTER, BACK INTO BOLLING ROAD, STRAIGHT INTO KRAMER VILLE CBD AREA, PROCEED TO CATHRINE STREET, INTO 5TH STREET TAXI RANK IN SANDTON.

7.1.1.7. RANDBURG MALL TAXI RANK @ JAN SMUTS & HENDRICK VERWOERD DRIVE (Origin), JOHANNESBURG PARK CENTRAL TAXI RANK/JACK MINCER (Destination) - GPCOJATA0340(1001L81001KS00051471)FROM RANDBURG MALL TAXI RANK AT JAN SMUTS AND HENDRICK VERWOERD AVENUES, TURN RIGHT INTO JAN SMUTS AVENUE, LEFT INTO WELLS AVENUE, PROCEED INTO MAIN AVENUE, RIGHT INTO 4TH AVENUE, PROCEED INTO 7TH AVENUE, LEFT INTO NEW TOWN AVENUE, VIA KILLARNEY, RIGHT INTO JOE SLOVO DRIVE, PROCEED INTO HOUGHTON DRIVE, RIGHT INTO LOUIS BOTHA AVENUE, TURN LEFT INTO CLAIM STREET, TURN RIGHT INTO PLEIN STREET INTO JACK MINCER/PARK CENTRAL TAXI RANK.

RETURN JOURNEY: LEFT INTO TWIST STREET, RIGHT INTO CLAREDON PLACE, THEN FOLLOW THE ROUTE AS ABOVE.

7.1.1.8. JOHANNESBURG JACK MINCER TAXI RANK (Origin), QUEENS (Parktown Estate) (Destination) -GPCOJATA0341(1001YI135KIH00058476)FROM JOHANNESBURG PARK CENTRAL / JACK MINCER TAXI RANK, LOAD, TURN RIGHT INTO TWIST STREET, TURN LEFT INTO CLARENDON PLACE, TURN LEFT INTO BOUNDARY ROAD, TURN LEFT INTO RIDGE ROAD, TURN RIGHT INTO YORK STREET, PROCEED INTO JUBILEE STREET, TURN RIGHT INTO QUEENS STREET, PROCEED TO JOHANNESBURG HOSPITAL TAXI RANK, DROP OFF AND LOAD.

RETURN ROUTE

FROM JOHANNEBSURG HOSPITAL TAXI RANK, LOAD, TURN LEFT INTO JUBILEE STREET, PROCEED AND TURN LEFT INTO RIDGE ROAD, TURN RIGHT INTO BOUNDARY ROAD, TURN RIGHT INTO WILLIES ROAD, TURN LEFT INTO CLAIM STREET, TURN RIGHT INTO PLEIN STREET, PROCEED INTO JOHANNESBURG PARK CENTRAL TAXI RANK, DROP OFF AND LOAD.

1) AOGPGP0110525 2) ES CHONCO 7209295630081 9	3) PRIVATE BAG X2023, KRUGERSDORP, KRUGERSDORP, 2740 ALEXANDRA TAXI
4) not available New OL	ASSOCIATION 5) 1 x 15 (Seating)
6)	Gazette Number: GPGWR273(JHB)NEW APPL (30 Mar 2017)

- 7.1.) Proposed List of Routes
- 7.1.1.) Minibus taxi-type service
- 7.1.1.1. JOHANNESBURG PARK CENTRAL TAXI RANK/JACK MINCER (Origin), RANDBURG MAIN TAXI RANK @ HOMESTEAD ROAD (Destination) - GPCOJATA0325(1001KS1001L700051457)FROM JOHANNESBURG PARK CENTRAL TAXI RANK, LEFT INTO TWIST STREET PROCEED INTO EMPIRE ROAD, RIGHT INTO JAN SMUTS AVENUE, LEFT INTO RANDBURG TAXI RANK (OFF-LOAD), BACK INTO JAN SMUTS, RIGHT INTO HENDRICK VERWOERD DRIVE, LEFT INTO HOMESTEAD TAXI RANK (OFF-LOAD), BACK INTO HENDRICK VERWOERD INTO MAIN ROAD, TURN LEFT INTO WILLIAM NICOL, INTO SLOWNS SHOPPING CENTRE, BACK INTO WILLIAM NICOL, RIGHT INTO PETER PLACE, INTO HOMESTEAD TAXI RANK. RETURN WITH THE SAME ROUTE AS ABOVE
- 7.1.1.2. JOHANNESBURG PARK CENTRAL TAXI RANK/JACK MINCER (Origin), SANDTON MAIN TAXI RANK @ 5TH STREET (Destination) - GPCOJATA0329(1001KS1001KU00051458)FROM JOHANNESBURG PARK CENTRAL TAXI RANK, LEFT INTO TWIST STREET, RIGHT CLARENDON PLACE, PROCEED TO LOUIS BOTHA, LEFT HOUGHTON DRIVE, PROCEED TO JOE SLOVO DRIVE TURN INTO RIGHT 2ND STREET, LEFT INTO WEST STREET, PROCEED INTO CENTRAL STREET, RIGHT INTO KRUGER STREET, LEFT INTO ATHOL OAKLANDS, VIA BERNAM, LEFT INTO CORLETT DRIVE, RIGHT INTO RUDD, VIA ILLOVO, INTO RIVONIA ROAD, LEFT INTO WITKOPPEN, INTO CAMBRIDGE ROAD IN PETERVALE. BACK TO SANDTON MAIN TAXI RANK AT 5TH STREET AND BACK IN THE SAME ROUTE IN REVERSE.
- 7.1.1.3. JOHANNESBURG PARK CENTRAL TAXI RANK/JACK MINCER (Origin), CENTURION TAXI RANK (Destination) -GPCOJATA0310(1001KS1001KT10051459)FROM JOHANNESBURG PARK CENTRAL TAXI RANK, LEFT INTO TWIST STREET, TURN RIGHT CLARENDON PLACE, PROCEED INTO LOUIS BOTHA AVENUE, LEFT INTO HOUGHTON DRIVE, PROCEED TO JOE SLOVO DRIVE PROCEED INTO N1 NORTH, RIGHT INTO OLIFANTSFONTEIN OFF RAMP, LEFT INTO OLD PRETORIA ROAD, RIGHT BRAKFONTEIN ROAD, PROCEED INTO HIGHVELD CBD AREA, BACK INTO OLD PRETORIA ROAD, BACK INTO OLD JOHANNESBURG ROAD, RIGHT INTO ROOIHUIS KRAAL AVE INTO THE SHOPPING COMPLEX, BACK INTO OLD JOHANNESBURG ROAD R101, RIGHT

INTO SAREL BAAND STREET, M25, PROCEED VICKI DRIVE (CICULAR), SAREL STREET (M25), RIGHT INTO OLD JOHANESSBURG ROAD, (R101), RIGHT INTO LENCHEN AVENUE, NORTH, SUID STREET, TO CENTURION EXISTING TAXI RANK AND RETURN VIA THE SAME ROUTE.

7.1.1.4. JOHANNESBURG PARK CENTRAL TAXI RANK/JACK MINCER (Origin), WATERFRONT/AVENTURA GOLF MAIN TAXI RANK (Destination) - GPCOJATA0318(1001KS1001L100051460)FROM JOHANNESBURG PARK CENTRAL TAXI RANK, LEFT INTO TWIST, PROCEED TO CLAREDON PLACE, PROCEED TO EMPIRE ROAD, RIGHT INTO JAN SMUTS, LEFT INTO REPUBLIC ROAD, LEFT INTO WATER FRONT SHOPPING CENTRE (AVENTURA GOLF MAIN TAXI RANK).

RETURN: THE SAME ROUTE IN REVERSE UP TO EMPIRE ROAD, RIGHT INTO CLAREDON PLACE, RIGHT INTO CLAIM STREET, RIGHT INTO PLEIN STREETINTO JACK MINCER TAXI RANK

7.1.1.5. JOHANNESBURG PARK CENTRAL TAXI RANK/JACK MINCER (Origin), BRYANSTON TEMPORARY ALLOCATED TAXI RANK (Destination) - GPCOJATA0317(1001KS1001L000051461)FROM JOHANNESBURG PARK CENTRAL TAXI RANK, TURN LEFT INTO TWIST STREET, INTO EMPIRE ROAD, RIGHT INTO JAN SMUTS AVENUE, RIGHT INTO WILLIAM NICOL HIGHWAY, INTO BRYANSTON SHOPPING CENTRE TEMPORARY ALLOCATED TAXI RANK AT CORNER HOBART ROAD AND WILLIAM NICOL HIGHWAY.

RETURN: INTO WILLIAM NICOL, VIA SILOWNS BACK INT WILLIAM NICOL, INTO JAN SMUTS, LEFT INTO EMPIRE, RIGHT INTO CLAIM STREET, AND RIGHT INTO PLEIN STREET INTO PARK CENTRAL.

- 7.1.1.6. JOHANNESBURG PARK CENTRAL TAXI RANK/JACK MINCER (Origin), NORWOOD BUS AND TAXI TERMINAL AT ATHOL AND HAMLIN STREET (Destination) - GPCOJATA0321(1001KS1001L300051464)FROM JOHANNESBURG PARK CENTRAL TAXI RANK/ JACK MINCER TAXI RANK, LEFT INTO TWIST STREET, INTO CLAREDON PLACE, LOUIS BOTHA, TURN LEFT INTO OSBORN DRIVE, TURN RIGHT INTO GRANT AVENUE, PROCEED INTO 6TH AVENUE, TURN RIGHT INTO NORWOOD SHOPPING CENTRE, BACK INTO 6TH AVENUE, TURN RIGHT INTO HAMLIN EXTENSION, TURN INTO BUS AND TAXI TERMINAL AT ATHOL ROAD, BACK INTO HAMLIN STREET, TURN RIGHT INTO SCOTTS STREET (OFF-LOAD & PICK UP PASSENGERS), BACK INTO HAMLIN STREET, INTO BUS & TAXI TERMINAL AND RETURN VIA THE SAME ROUTE IN REVERSE.
- 7.1.1.7. JOHANNESBURG PARK CENTRAL TAXI RANK/JACK MINCER (Origin), FOURWAYS SHOPPING CENTRE MAIN TAXI RANK (Destination) - GPCOJATA0338(1001KS1001LE00051466)FROM JOHANNESBURG PARK CENTRAL TAXI RANK/ JACK MINCER, TURN LEFT INTO TWIST STREET, TURN RIGHT INTO CLAREDON PLACE, PROCEED TO LOUIS BOTHA AVENUE, TURN LEFT INTO HOUGHTON DRIVE, PROCEED TO JOE SLOVO DRIVE, INTO N1 NORTH , PROCEED TO BEN SCHOEMAN INTO ROODEPOORT HIGHWAY, TURN LEFT R511 WILLIAM NICOL DRIVE, TURN SLOWNS SHOPPING CENTRE, BACK INTO WILLIAM NICOL, LEFT INTO KING FISCHER STREET, INTO DOUGLASDALE SHOPPING CENTRE, BACK INTO WILLIAM NICOL, TURN RIGHT INTO MONTE CASINO BULARVARD, INTO TAXI RANK AT MONTE CASINO (OFF-LOADING & PICK UP PASSENGERS), TURN LEFT INTO WITTENKOPEN ROAD, RIGHT INTO PINELOPE STREET, INTO FOURWAYS CROSSING SHOPPING CENTRE, LEFT INTO WILLIAM NICOL, INTO GRAIGAVON STREET, INTO FOURWAY SHOPPING CENTRE, OFF-LOADING PASSENGERS), PROCEED TO ROOS STREET, TURN RIGHT INTO URANIUM STREET, RIGHT INTO LONEHILL BULAVARD INTO LONHILLE SHOPPING CENTRE, INTO TAXI LOADING BAY,

RETURN JOURNEY:

TURN RIGHT INTO LONEHILLE BOULEVARD, TURN LEFT INTO MAIN ROAD LEFT INTO ZINNIA ROAD INTO CASTLE KAYALAMI. BACK INTO MAIN ROAD. TURN RIGHT INTO WITKOPPEN ROAD, RIGHT INTO WILLIAM NICOL, AND LEFT INTO GRAIGAVON INTO FOURWAYS TAXI RANK. BACK TO JOHANNESBURG USING THE SAME ROUTE.

7.1.1.8. JOHANNESBURG PARK CENTRAL TAXI RANK/JACK MINCER (Origin), SANDTON MAIN TAXI RANK @ 5TH STREET (Destination) - GPCOJATA0328(1001KS1001KU00051467)FROM JOHANNESBURG PARK CENTRAL TAXI RANK/ JACK MINCER, TURN LEFT INTO TWIST, TURN RIGHT INTO CLARENDEN PLACE, PROCEED TO LOUIS BOTHA AVENUE, LEFT INTO HOUGHTON DRIVE INTO JOE SLOVO DRIVE, TURN RIGHT INTO NEWTON ROAD, TURN LEFT WEST STREET, PROCEED STRAIGHT INTO CENTRAL STREET. TURN RIGHT INTO PRETORIA STREET VIA OAKLANDS, LEFT INTO KRUGER STREET, TURN LEFT INTO ATHOL OAKLANDS ROADS VIA BERNAM, TURN LEFT INTO CENTRAL AVENUE, TURN RIGHT INTO RIVONIA ROAD. LEFT INTO SANDTON TAXI RANK, BACK INTO RIVONIA ROAD, TURN LEFT INTO GRAYSTON DRIVE, TURN RIGHT INTO 11TH STREET IN BENMORE. VIA PARKMORE BUS AND TAXI TERMINAL, PROCEED TO PARKMORE GARDERNS, TURN RIGHT INTO OLYMPIA AVENUE, PROCEED INTO COLERAINE DRIVE TURN LEFT INTO BALLYCLARE DRIVE, RIGHT INTO RIVER CLUB SHOPPING CETRE, LFET INTO COLERAINE DRIVE, TURN LEFT INTO SUMMIT DRIVE INTO RIVERSIDE SHOPING CENTRE, BACK INTO BRYNSTON DRIVE, BACK INTO SUMMIT DRIVE VIA MORNING SHOPPING CENTRE, PROCEED TO MORNING SIDE MANOR, BACK INTO RIVONIA ROAD, RIGHT INTO RIVONIA BOULERVARD,LEFT INTO 12TH STREET, PETER VALE BACK INTO RIVONIA ROAD, LEFT INTO WITKOPEN,R564, LEFT INTO CAMBRIDGE BUSINESS PARK, INTO CAMBRIDGE ROAD INTO PETER VALE, TURN RIGHT INTO PAULSHOF PROCEED TO UMHLANGA AVENUE, LEFT INTO WITKOPEN ROAD(R564), LEFT INTO RIVONIA ROAD, PROCEED TO LEEUKOP GOLF COURSE.RETURN TO LEEUKOP ROAD INTO THE SHOPPING CENTER, INTO RIVONIA ROAD,LEFT INTO WITKOPEN, LEFT INTO NANYUKI ROAD INT SUNNINGHILL BUSINNES PARK, BACK INTO NANYUKI ROAD INTO BOLLING AVENUE, INTO GALOR MANOR, RIGHT INTO GALOR MANOR SHOPPING CENTER, BACK INTO BOLLING ROAD, STRAIGHT INTO KRAMER VILLE CBD AREA, PROCEED TO CATHRINE STREET, INTO 5TH STREET TAXI RANK IN SANDTON.

7.1.1.9. RANDBURG MALL TAXI RANK @ JAN SMUTS & HENDRICK VERWOERD DRIVE (Origin), JOHANNESBURG PARK CENTRAL TAXI RANK/JACK MINCER (Destination) - GPCOJATA0340(1001L81001KS00051471)FROM RANDBURG MALL TAXI RANK AT JAN SMUTS AND HENDRICK VERWOERD AVENUES, TURN RIGHT INTO JAN SMUTS AVENUE, LEFT INTO WELLS AVENUE, PROCEED INTO MAIN AVENUE, RIGHT INTO 4TH AVENUE, PROCEED INTO 7TH AVENUE, LEFT INTO NEW TOWN AVENUE, VIA KILLARNEY, RIGHT INTO JOE SLOVO DRIVE, PROCEED INTO HOUGHTON DRIVE, RIGHT INTO LOUIS BOTHA AVENUE, TURN LEFT INTO CLAIM STREET, TURN RIGHT INTO PLEIN STREET INTO JACK MINCER/PARK CENTRAL TAXI RANK.

RETURN JOURNEY: LEFT INTO TWIST STREET, RIGHT INTO CLAREDON PLACE, THEN FOLLOW THE ROUTE AS ABOVE.

7.1.1.1 JOHANNESBURG JACK MINCER TAXI RANK (Origin), QUEENS (Parktown Estate) (Destination) -GPCOJATA0341(1001YI135KIH00058476)FROM JOHANNESBURG PARK CENTRAL / JACK MINCER TAXI RANK, LOAD, TURN RIGHT INTO TWIST STREET, TURN LEFT INTO CLARENDON PLACE, TURN LEFT INTO BOUNDARY ROAD, TURN LEFT INTO RIDGE ROAD, TURN RIGHT INTO YORK STREET, PROCEED INTO JUBILEE STREET, TURN RIGHT INTO QUEENS STREET, PROCEED TO JOHANNESBURG HOSPITAL TAXI RANK, DROP OFF AND LOAD.

RETURN ROUTE

FROM JOHANNEBSURG HOSPITAL TAXI RANK, LOAD, TURN LEFT INTO JUBILEE STREET, PROCEED AND TURN LEFT INTO RIDGE ROAD, TURN RIGHT INTO BOUNDARY ROAD, TURN RIGHT INTO WILLIES ROAD, TURN LEFT INTO CLAIM STREET, TURN RIGHT INTO PLEIN STREET, PROCEED INTO JOHANNESBURG PARK CENTRAL TAXI RANK, DROP OFF AND LOAD.

1) AOGPGP0110588 2) MW SITHEBE 5709265694084 7	3) P.O BOX 401138, BELGRAVIA, ALEXANDRA, 2022 ALEXANDRA TAXI ASSOCIATION
4) not available New OL	5) 1 x 14 (Seating)
6)	Gazette Number: GPGWR273(JHB)NEW APPL (30 Mar 2017)

7.1.) Proposed List of Routes

7.1.1.) Minibus taxi-type service

7.1.1.1. ALEXANDRA MAIN TAXI RANK @ 15TH AVENUE (Origin), SANDTON MAIN TAXI RANK @ 5TH STREET (Destination) - GPCOJATA0331(1001KI1001KU00051436)FROM ALEXANDRA MAIN TAXI RANK @ 15TH AVENUE, TURN RIGHT INTO ROOSEVELDT, RIGHT INTO WATT STREET, INTO PAN AFRICA TAXI RANK, LEFT INTO 3RD STREET, TURN RIGHT INTO WATT STREET, LEFT INTO MAIN PRETORIA ROAD, TURN RIGHT ARKWRITE ROAD, PROCEED TO GRAYSTON DRIVE, TURN LEFT INTO KATHERINE STREET, TURN RIGHT INTO 5TH STREET TAXI RANK, LEFT INTO RIVONIA ROAD, TURN LEFT INTO WEST STREET, LEFT INTO GRAYSTON DRIVE, TURN RIGHT INTO 11TH AVENUE IN BENMORE, PROCEED INTO PARKMORE BUS TAXI TERMINALS, PROCEED TO PARKMORE GARDEN, TURN RIGHT INTO OLYMPIA AVENUE, PROCEED INTO CALORAIN DRIVE, TURN LEFT INTO BALLYCLARE DRIVE, RIGHT INTO RIVER CLUB SHOPPING CEBTRE, BACK INTO COLORANE DRIVE, LEFT INTO SUMMIT DRIVE, INTO BRYANSTON, TURN RIGHT INTO RIVERSIDE SHOPPING CENTRE, BACK INTO BRYNSTON DRIVE, INTO BRYNSTON SHOPPING CENTRE, BACK INTO BRYSTON DRIVE, INTO SUMMIT DIVE INTO MORNING SIDE SHOPPING CENTRE, LEFT INTO RIVONIA ROAD VI AMORNING SIDE MANOR, INO RIVONIA BOULEVARD, BACK TO RIVONIA ROAD, LEFT INTO 12TH AVENUE, INTO PETERVALE SHOPPING CETRE, BACK INTO RIVONIA ROAD, LEFT INTO WITKOPEN ROAD, TURN RIGHT INTO PAULSHOF, BACK INTO WITKOPEN ROAD, TURN LEFT IN WILLIAM NICOL INOT MONTECASINO BOULEVARD, BACK IN WILLIAM NICOL DRIVE, VIA SLOWNS SHOPPING CENTER, BACK INTO WILLIAM NICOL, LEFT INTO KING FISHER STREET, PROCEED INTO DOUGLAS SHOPPING CENTRE, BACK INTO WILLIAM NICOL, LEFT INTO FOURWAY SHOPPING CENTRE, BACK INTO WILLIAM NICOL VIA FOURWAYS GARDEN VIA LONEHILL SHOPPING CENTRE, BACK INTO MAIN ROAD, LEFT INTO WITKOPEN, LEFT INTO SUNNINGHILL BUSINESS PARK, TURN BACK WITH NANYUKA STREET INTO BOWLING STREET INTO GALOR MANOR, INTO GALOR MANOR SHOPPING CENTRE, LEFT INTO KELVIN DRIVE,

INTO WOODMEAD SHOPPING CENTRE, LEFT INTO MAIN PRETORIA ROAD, INTO GIBSON DRIVE, INTO BARKLEY SHOPPING CENTRE, INTO KELVIN SHOPPING CENTRE, BACK INTO MAIN PRETORIA, INTO WOODLANDS DRIVE, LEFT INTO BOWLING STREET, INTO KRAMERVILLE CBD AREA, INTO CATHRINE STREET, RIGHT INTO 5TH STREET TAXI RANK

RETURN WITH THE SAME ROUTE AS ABOVE IN REVERSE

- 7.1.1.2. ALEXANDRA MAIN TAXI RANK @ 15TH AVENUE (Origin), REEDS SHOPPING CENTRE IN ROOIHUISKRAAL (Destination) - GPCOJATA0303(1001KI1001KL10051454)FROM ALEXANDRA MAIN TAXI RANK AT 15TH AVENUE, TURN RIGHT INTO ROOSEVELT, TURN LEFT INTO WATT STREET VIA PAN AFRICA TAXI RANK, BACK INTO WATT STREET, TURN RIGHT INTO MAIN PRETORIA ROAD, TURN LEFT INTO MALBORO AVENUE, TURN RIGHT INTO N1 NORTH, TURN LEFT INTO ROOI HUISKRAAL OFF RAMP (121) OLD JOHANNESBURG ROAD (R101), TURN LEFT INTO UITSIG AVENUE, TURN LEFT INTO ROOI HUISKRAAL AVENUE, THE REEDS MALL TAXI RANK AND RETURN VIA THE SAME ROUTE IN REVERSE.
- 7.1.1.3. MIDRAND MAIN TAXI RANK @ HALFWAY HOUSE (Origin), CENTURION TAXI RANK (Destination) -GPCOJATA0305(1001KN1001KT10051455)FROM HALFWAY TAXI RANK, RIGHT INTO OLD PRETORIA MAIN ROAD , RIGHT INTO BRAKFONTEIN ROAD, BACK INTO OLD JOHANNESBURG ROAD (R101), RIGHT INTO ROOIHUISKRAAL AVENUE INTO SHOPPING CENTRE , BACK INTO OLD JOHANNESBURG ROAD, RIGHT INTO SAREL BAARD STREET (M25), DROP OFF AND PICK UP AT VICKI DRIVE (CICULAR), BACK INTO SAREL STREET (M25), RIGHT INTO OLD JOHANNESBURG ROAD (R101), RIGHT INTO LENCHEN-AVENUE, PROCCED INTO LENCHEN-AVENUE NORTH, PROCEED INTO SUID STREET, LEFT INTO THE BUS AND TAXI TERMINAL IN CENTURION AND RETURN VIA THE SAME ROUTE IN REVERSE.
- 7.1.1.4. JOHANNESBURG PARK CENTRAL TAXI RANK/JACK MINCER (Origin), LIMBRO PARK BUSINESS CENTRE TEMPORARY ALLOCATED TAXI RANK (Destination) - GPCOJATA0332(1001KS1001KW00051456)FROM JCK MINCER PARK CENTRAL TAXI RANK, TURN LEFT INTO TWIST, TURN RIGHT INTO CLARANDON PLACE, PROCEED INTO LOUI BOTHA AVE, TURN RIGHT INTO HATHON STREET, TURNLEFT INTO JOSEPH STREET, TURN RIGHT INTO ATHOL, TURN LEFT INTO JHB ROAD, TURN LEFT MODDERFONTEIN ROAD, TURN LEFT WORDSWORTH STREET, TURN RIGHT INTO SHAKESPEAR STREET,
- 7.1.1.5. JOHANNESBURG PARK CENTRAL TAXI RANK/JACK MINCER (Origin), RANDBURG MAIN TAXI RANK @ HOMESTEAD ROAD (Destination) - GPCOJATA0325(1001KS1001L700051457)FROM JOHANNESBURG PARK CENTRAL TAXI RANK, LEFT INTO TWIST STREET PROCEED INTO EMPIRE ROAD, RIGHT INTO JAN SMUTS AVENUE, LEFT INTO RANDBURG TAXI RANK (OFF-LOAD), BACK INTO JAN SMUTS, RIGHT INTO HENDRICK VERWOERD DRIVE, LEFT INTO HOMESTEAD TAXI RANK (OFF-LOAD), BACK INTO HENDRICK VERWOERD INTO MAIN ROAD, TURN LEFT INTO WILLIAM NICOL, INTO SLOWNS SHOPPING CENTRE, BACK INTO WILLIAM NICOL, RIGHT INTO PETER PLACE, INTO HOMESTEAD TAXI RANK. RETURN WITH THE SAME ROUTE AS ABOVE
- 7.1.1.6. JOHANNESBURG PARK CENTRAL TAXI RANK/JACK MINCER (Origin), SANDTON MAIN TAXI RANK @ 5TH STREET (Destination) - GPCOJATA0329(1001KS1001KU00051458)FROM JOHANNESBURG PARK CENTRAL TAXI RANK, LEFT INTO TWIST STREET, RIGHT CLARENDON PLACE, PROCEED TO LOUIS BOTHA, LEFT HOUGHTON DRIVE, PROCEED TO JOE SLOVO DRIVE TURN INTO RIGHT 2ND STREET, LEFT INTO WEST STREET, PROCEED INTO CENTRAL STREET, RIGHT INTO KRUGER STREET, LEFT INTO ATHOL OAKLANDS, VIA BERNAM, LEFT INTO CORLETT DRIVE, RIGHT INTO RUDD, VIA ILLOVO, INTO RIVONIA ROAD, LEFT INTO WITKOPPEN, INTO CAMBRIDGE ROAD IN PETERVALE. BACK TO SANDTON MAIN TAXI RANK AT 5TH STREET AND BACK IN THE SAME ROUTE IN REVERSE.
- 7.1.1.7. JOHANNESBURG PARK CENTRAL TAXI RANK/JACK MINCER (Origin), CENTURION TAXI RANK (Destination) -GPCOJATA0310(1001KS1001KT10051459)FROM JOHANNESBURG PARK CENTRAL TAXI RANK, LEFT INTO TWIST STREET, TURN RIGHT CLARENDON PLACE, PROCEED INTO LOUIS BOTHA AVENUE, LEFT INTO HOUGHTON DRIVE, PROCEED TO JOE SLOVO DRIVE PROCEED INTO N1 NORTH, RIGHT INTO OLIFANTSFONTEIN OFF RAMP, LEFT INTO OLD PRETORIA ROAD, RIGHT BRAKFONTEIN ROAD, PROCEED INTO HIGHVELD CBD AREA, BACK INTO OLD PRETORIA ROAD, BACK INTO OLD JOHANESSBURG ROAD, RIGHT INTO ROOIHUIS KRAAL AVE INTO THE SHOPPING COMPLEX, BACK INTO OLD JOHANNESBURG ROAD R101, RIGHT INTO SAREL BAAND STREET, M25,PROCEED VICKI DRIVE (CICULAR), SAREL STREET (M25),RIGHT INTO OLD JOHANESSBURG ROAD, (R101), RIGHT INTO LENCHEN AVENUE, NORTH, SUID STREET, TO CENTURION

EXISTING TAXI RANK AND RETURN VIA THE SAME ROUTE.

7.1.1.8. JOHANNESBURG PARK CENTRAL TAXI RANK/JACK MINCER (Origin), WATERFRONT/AVENTURA GOLF MAIN TAXI RANK (Destination) - GPCOJATA0318(1001KS1001L100051460)FROM JOHANNESBURG PARK CENTRAL TAXI RANK, LEFT INTO TWIST, PROCEED TO CLAREDON PLACE, PROCEED TO EMPIRE ROAD, RIGHT INTO JAN SMUTS, LEFT INTO REPUBLIC ROAD, LEFT INTO WATER FRONT SHOPPING CENTRE (AVENTURA GOLF MAIN TAXI RANK).

RETURN: THE SAME ROUTE IN REVERSE UP TO EMPIRE ROAD, RIGHT INTO CLAREDON PLACE, RIGHT INTO CLAIM STREET, RIGHT INTO PLEIN STREETINTO JACK MINCER TAXI RANK

7.1.1.9. JOHANNESBURG PARK CENTRAL TAXI RANK/JACK MINCER (Origin), BRYANSTON TEMPORARY ALLOCATED TAXI RANK (Destination) - GPCOJATA0317(1001KS1001L000051461)FROM JOHANNESBURG PARK CENTRAL TAXI RANK, TURN LEFT INTO TWIST STREET, INTO EMPIRE ROAD, RIGHT INTO JAN SMUTS AVENUE, RIGHT INTO WILLIAM NICOL HIGHWAY, INTO BRYANSTON SHOPPING CENTRE TEMPORARY ALLOCATED TAXI RANK AT CORNER HOBART ROAD AND WILLIAM NICOL HIGHWAY.

RETURN: INTO WILLIAM NICOL, VIA SILOWNS BACK INT WILLIAM NICOL, INTO JAN SMUTS, LEFT INTO EMPIRE, RIGHT INTO CLAIM STREET, AND RIGHT INTO PLEIN STREET INTO PARK CENTRAL.

- 7.1.1.1 JOHANNESBURG PARK CENTRAL TAXI RANK/JACK MINCER (Origin), LIMBRO PARK BUSINESS CENTRE TEMPORARY ALLOCATED TAXI RANK (Destination) - GPCOJATA0313(1001KS1001KW00051462)FROM JOHANNESBURG PARK CENTRAL TAXI RANK, TURN RIGHT INTO TWIST, CLAREDON PLACE, LOUIS BOTHA AVENUE, RIGHT INTO DUNNATOR, HATHORN, LEFT VILJOEN, JOSEPH AVENUE, ATHOL, JOHANESSBURG ROAD. LEFT INTO 2ND STREET, CORLET DRIVE, VAN DER LINDE, CANNING ROAD, MAIN ROAD, SHAKESPEARE ROAD, RIGHT VICTORIA ROAD, LEFT INTO SHERDIDAN ROAD, RIGHT INTO LONDON ROAD, LEFT INTO 1ST ROAD, LEFT INTO 2ND AVENUE, RIGHT INTO 3RD ROAD, LEFT INTO MALBORO ROAD, RIGHT INTO LIMBRO PARK BUSINESS CENTRE TEMPORARY ALLOCATED TAXI RANK AND RETURN WITH THE SAME ROUTE IN REVERSE.
- 7.1.1.1 JOHANNESBURG PARK CENTRAL TAXI RANK/JACK MINCER (Origin), MIDRAND MAIN TAXI RANK @ HALFWAY HOUSE (Destination) - GPCOJATA0339(1001KS1001KN00051463)FROM JOHANNESBURG PARK CENTRAL TAXI RANK/ JACK MINCER IN NOORD STREET INTO TWIST STREET, INTO CLARENDON PLACE, INTO LOUIS BOTHA AVENUE, INTO HOUGHTON DRIVE, INTO N1 NORTH. RIGHT MALBORO DRIVE, LEFT INTO MAIN PRETORIA ROAD VIA KELVIN, RIGHT INTO GIBSON DRIVE, INTO BUCCLEUCH SHOPPING CENTRE, BACK INTO MAIN PRETORIA ROAD, RIGHT INTO WOODMEAD DRIVE, RIGHT INTO WOODMEAD SHOPPING CENTRE (OFF-LOAD & PICK-UP PASSENGERS), BACK INTO WOODMEAD DRIVE, TURN RIGHT INTO R564, WOODMEAD NORTH, TURN LEFT INTO MAIN PRETORIA ROAD, TURN LEFT INTO ALLANDALE DRIVE, TURN RIGHT INTO BEKKER STREET, INTO WATERFALL PARK (OFF-LOAD & PICK-UP PASSENGERS), PROCEED INTO VORNA VALLEY SHOPPING CENTRE, BACK INTO LEVER ROAD, PROCEED TO HALFWAY SHOPPING CENTRE, BACK TO LEVER ROAD, INTO MIDWAY SHOPPING CENTRE, PROCEED TO SUPER SPAR SHOPPING CENTRE, PROCEED TO CARLSWALD SURBURB, BACK INTO LEVER ROAD, PROCEED TO MIDWAY SHOPPING CENTRE, PROCEED INTO VODA WORLD, THEN PROCEED TO NOORDWYK SHOPPING CENTRE, BACK INTO LEVER ROAD, INTO LE ROUX AVE, VIA CENETARY CENTRE, INTO GRAND CENTRAL (OFF-LOAD & PICK UP PASSENGERS), BACK INTO RICHARDS AVENUE, VIA GALLAGER ESTATE, TURN INTO MAIN PRETORIA ROAD, INTO HALFWAY HOUSE TAXI RANK, TURN RIGHT INTO MAIN PRETORIA ROAD VIA CROWTHRONE, BACK INTO MAIN PRETORIA ROAD, INTO COOPERATE PARK INDUSTRY, BACK TO PRETORIA ROAD INTO COOPERATES PARK NORTH, TURN RIGHT INTO SAMRAND PARK, TURN LEFT INTO OLIEVENHOUTBOSCH VIA KOSMOSDAL INDUSTRY (PICK UP & OFF-LOAD), INTO SAMRAND INDUSTRIAL AREA, BACK WITH THE SAME ROUTE TO JOHANNESBURG IN REVERSE.
- 7.1.1.1 JOHANNESBURG PARK CENTRAL TAXI RANK/JACK MINCER (Origin), NORWOOD BUS AND TAXI TERMINAL AT ATHOL AND HAMLIN STREET (Destination) - GPCOJATA0321(1001KS1001L300051464)FROM JOHANNESBURG PARK CENTRAL TAXI RANK/ JACK MINCER TAXI RANK, LEFT INTO TWIST STREET, INTO CLAREDON PLACE, LOUIS BOTHA, TURN LEFT INTO OSBORN DRIVE, TURN RIGHT INTO GRANT AVENUE, PROCEED INTO 6TH AVENUE, TURN RIGHT INTO NORWOOD SHOPPING CENTRE, BACK INTO 6TH AVENUE, TURN RIGHT INTO HAMLIN EXTENSION, TURN INTO BUS AND TAXI TERMINAL AT ATHOL ROAD, BACK INTO HAMLIN STREET, TURN RIGHT INTO SCOTTS STREET (OFF-LOAD & PICK UP PASSENGERS), BACK INTO HAMLIN STREET, INTO BUS & TAXI TERMINAL AND RETURN VIA THE SAME ROUTE IN REVERSE.
- 7.1.1.1 JOHANNESBURG PARK CENTRAL TAXI RANK/JACK MINCER (Origin), MODDERFONTEIN BUS AND TAXI TERMINUS (Destination) - GPCOJATA0322(1001KS1001L400051465)FROM JOHANNESBURG PARK CENTRAL TAXI RANK/ JACK MINCER, TURN LEFT INTO TWIST STREET AND TURN RIGHT INTO CLARENDON PLACE JOINING 165

LOUIS BOTHA AVENUE. PROCEEDING TO ORANGE GROVE AND RIGHT INTO DUNNATOR STREET, LEFT INTO HATHORN STREET STRAIGHT INTO GEORGE AVENUE AND RIGHT INTO CLUB STREET, RIGHT INTO 8TH AVENUE, RIGHT INTO 4TH STREET, TURN LEFT INTO VAN RIEBEECK IN EDENVALE AND PROCEED WITH VAN RIEBEECK STREET, TURN RIGHT INTO GREENSTONE SHOPPING CENTRE, BACK INTO EDENVALE ROAD THEN PROCEED LONGMEADOW BUSSINESS PARK (OFF-LOAD AND LOAD PASSENGERS AT EAST CIRCLE), TURN LEFT INTO MODDERFONTEIN ROAD, (R25), CURVE LEFT INTO JOHANNESBURG ROAD, PROCEEDING INTO CANRENARY STREET, LEFT HIGH STREET, LEFT AGAIN INTO BLOEMFONTEIN AVENUE, UP TO MODDERFONTEIN BUS AND TAXI TERMINUS.

RETURN JOURNEY: BACK INTO BLOEFONTEIN AVENUE, INTO GEORGE STREET, RIGHT INTO MODDERFONTEIN ROAD (R25) CIRCLE, INTO FOUNDERS VIEW BUSINESS INDUSTRY, BACK INTO MODDERFONTEIN ROAD (R25) INTO THE SAME ROUTE DESCRIBED ABOVE TO JOHANNESBURG.

7.1.1.1 JOHANNESBURG PARK CENTRAL TAXI RANK/JACK MINCER (Origin), FOURWAYS SHOPPING CENTRE MAIN TAXI RANK (Destination) - GPCOJATA0338(1001KS1001LE00051466)FROM JOHANNESBURG PARK CENTRAL TAXI RANK/ JACK MINCER, TURN LEFT INTO TWIST STREET, TURN RIGHT INTO CLAREDON PLACE, PROCEED TO LOUIS BOTHA AVENUE, TURN LEFT INTO HOUGHTON DRIVE, PROCEED TO JOE SLOVO DRIVE, INTO N1 NORTH, PROCEED TO BEN SCHOEMAN INTO ROODEPOORT HIGHWAY, TURN LEFT R511 WILLIAM NICOL DRIVE, TURN SLOWNS SHOPPING CENTER, BACK INTO WILLIAM NICOL, LEFT INTO KING FISCHER STREET, INTO DOUGLASDALE SHOPPING CENTRE, BACK INTO WILLIAM NICOL, TURN RIGHT INTO MONTE CASINO BULARVARD, INTO TAXI RANK AT MONTE CASINO (OFF-LOADING & PICK UP PASSENGERS), TURN LEFT INTO WITTENKOPEN ROAD, RIGHT INTO PINELOPE STREET, INTO FOURWAYS CROSSING SHOPPING CENTRE, LEFT INTO WILLIAM NICOL, INTO GRAIGAVON STREET, INTO FOURWAY SHOPPING CENTRE, DASSENGERS), PROCEED TO ROOS STREET, TURN RIGHT INTO URANIUM STREET, RIGHT INTO LONEHILL BULAVARD INTO LONHILLE SHOPPING CENTRE, INTO TAXI LOADING BAY,

RETURN JOURNEY:

TURN RIGHT INTO LONEHILLE BOULEVARD, TURN LEFT INTO MAIN ROAD LEFT INTO ZINNIA ROAD INTO CASTLE KAYALAMI. BACK INTO MAIN ROAD. TURN RIGHT INTO WITKOPPEN ROAD, RIGHT INTO WILLIAM NICOL, AND LEFT INTO GRAIGAVON INTO FOURWAYS TAXI RANK. BACK TO JOHANNESBURG USING THE SAME ROUTE.

- 7.1.1.1 JOHANNESBURG PARK CENTRAL TAXI RANK/JACK MINCER (Origin), SANDTON MAIN TAXI RANK @ 5TH STREET (Destination) - GPCOJATA0328(1001KS1001KU00051467) FROM JOHANNESBURG PARK CENTRAL TAXI RANK/ JACK MINCER. TURN LEFT INTO TWIST. TURN RIGHT INTO CLARENDEN PLACE. PROCEED TO LOUIS BOTHA AVENUE, LEFT INTO HOUGHTON DRIVE INTO JOE SLOVO DRIVE, TURN RIGHT INTO NEWTON ROAD, TURN LEFT WEST STREET, PROCEED STRAIGHT INTO CENTRAL STREET. TURN RIGHT INTO PRETORIA STREET VIA OAKLANDS, LEFT INTO KRUGER STREET, TURN LEFT INTO ATHOL OAKLANDS ROADS VIA BERNAM, TURN LEFT INTO CENTRAL AVENUE, TURN RIGHT INTO RIVONIA ROAD. LEFT INTO SANDTON TAXI RANK, BACK INTO RIVONIA ROAD, TURN LEFT INTO GRAYSTON DRIVE, TURN RIGHT INTO 11TH STREET IN BENMORE. VIA PARKMORE BUS AND TAXI TERMINAL , PROCEED TO PARKMORE GARDERNS, TURN RIGHT INTO OLYMPIA AVENUE, PROCEED INTO COLERAINE DRIVE TURN LEFT INTO BALLYCLARE DRIVE, RIGHT INTO RIVER CLUB SHOPPING CETRE, LFET INTO COLERAINE DRIVE, TURN LEFT INTO SUMMIT DRIVE INTO RIVERSIDE SHOPING CENTRE, BACK INTO BRYNSTON DRIVE, BACK INTO SUMMIT DRIVE VIA MORNING SHOPPING CENTRE, PROCEED TO MORNING SIDE MANOR, BACK INTO RIVONIA ROAD, RIGHT INTO RIVONIA BOULERVARD, LEFT INTO 12TH STREET, PETER VALE BACK INTO RIVONIA ROAD, LEFT INTO WITKOPEN, R564, LEFT INTO CAMBRIDGE BUSINESS PARK, INTO CAMBRIDGE ROAD INTO PETER VALE, TURN RIGHT INTO PAULSHOF PROCEED TO UMHLANGA AVENUE, LEFT INTO WITKOPEN ROAD(R564), LEFT INTO RIVONIA ROAD, PROCEED TO LEEUKOP GOLF COURSE.RETURN TO LEEUKOP ROAD INTO THE SHOPPING CENTER, INTO RIVONIA ROAD, LEFT INTO WITKOPEN, LEFT INTO NANYUKI ROAD INT SUNNINGHILL BUSINNES PARK, BACK INTO NANYUKI ROAD INTO BOLLING AVENUE, INTO GALOR MANOR, RIGHT INTO GALOR MANOR SHOPPING CENTER, BACK INTO BOLLING ROAD, STRAIGHT INTO KRAMER VILLE CBD AREA, PROCEED TO CATHRINE STREET, INTO 5TH STREET TAXI RANK IN SANDTON.
- 7.1.1.1 JOHANNESBURG PARK CENTRAL TAXI RANK/JACK MINCER (Origin), JABULA MAIN TAXI RANK IN EDENVALE (Destination) - GPCOJATA0334(1001KS1001LB10051468)FROM JOHNNESBURG PARK CENTRAL TAXI RANK, TURN LEFT INTO TWIST STREET, TURN RIGHT INTO CLARENDON PLACE, PROCEED TO LOUIS BOTHA, TURN RIGHT INTO 7TH STR, LEFT INTO 9TH, RIGHT INTO 8TH AVENUE, PROCEED TO CLUB STR PROCEED INTO LINKSFIELD ROAD VIA GLENDOWER, INTO 8TH AVENUE, RIGHT INTO 4TH STREET, RIGHT INTO VAN RIEBECK AVENUE (OFF-LOAD AT EDENMALL RANK) BACK INTO VAN RIEBECK STREET (OFF-LOADING AT EASTLEIGH), BACK INTO EDENVALE ROAD, RIGHT INTO GREENSTONE SHOPPING CENTRE, BACK INTO EDENVALE ROAD INTO LONG MEADOW CIRCLE, BACK INTO EDENVALE ROAD, INTO VAN RIEBECK STREET, RIGHT INTO 7TH STREET, PROCEED INTO JABULA TAXI RANK IN EDENVALE.

RETURN: FROM 7TH STREET, TURN RIGHT INTO POTGIETER STREET, USING THE SAME ROUTE AS ABOVE IN REVERSE.

- 7.1.1.1 MIDRAND MAIN TAXI RANK @ HALFWAY HOUSE (Origin), BELLE OMBRE BUS AND TAXI TERMINUS (Destination) -GPCOJATA0307(1001KN1001KK10051469)FROM MIDRAND MAIN TAXI RANK, TURN RIGHT INTO MAIN STREET, TURN RIGHT INTO PRETORIA MAIN ROAD, TURN RIGHT INTO BRAKFONTEIN ROAD, PROCEED TO HIGHVELD CBD AREA, BACK INTO OLD JOHANNESBURG ROAD, TURN RIGHT INTO ROOIHUISKRAAL INTO THE SHOPPING COMPLEX, BACK INTO OLD JOHANNESBURG ROAD, VIA VALHALLA, PROCEED TO VOORTREKKER HOOGTE, INTO POTGIETER STREET, INTO BELLE OMBRE TAXI AND BUS TERMINALS. RETURN JOURNEY INTO SCHUBART STREET INTO THE SAME ROUTE DESCRIBED ABOVE.
- 7.1.1.1 MIDRAND MAIN TAXI RANK @ HALFWAY HOUSE (Origin), RIET-GAT TAXI RANK (MABOPANE) (Destination) -GPCOJATA0333(1001KN1001KJ10051470)FROM MIDRAND TAXI RANK, LOAD, TURN RIGHT INTO SOUTH STREET, tURN RIGHT INTO OLD PRETORIA MAIN ROAD, PROCEED STRAIGHT INTO VALLALA VOORTREKKER HOOGTER, PROCEED STRAIGHT INTO POTGIETER STREET, TURN LEFT BLOED STREET, TURN RIGHT INTO DF MALAN DRIVE WEST, TURN LEFT INTO R80 (MABOPANE HIGHWAY), PROCEED AND TURN LEFT INTO MABOPANE STATION REITGAT TAXI RANK, DROP OFF AND LOAD
- 7.1.1.1 RANDBURG MALL TAXI RANK @ JAN SMUTS & HENDRICK VERWOERD DRIVE (Origin), JOHANNESBURG PARK CENTRAL TAXI RANK/JACK MINCER (Destination) - GPCOJATA0340(1001L81001KS00051471)FROM RANDBURG MALL TAXI RANK AT JAN SMUTS AND HENDRICK VERWOERD AVENUES, TURN RIGHT INTO JAN SMUTS AVENUE, LEFT INTO WELLS AVENUE, PROCEED INTO MAIN AVENUE, RIGHT INTO 4TH AVENUE, PROCEED INTO 7TH AVENUE, LEFT INTO NEW TOWN AVENUE, VIA KILLARNEY, RIGHT INTO JOE SLOVO DRIVE, PROCEED INTO HOUGHTON DRIVE, RIGHT INTO LOUIS BOTHA AVENUE, TURN LEFT INTO CLAIM STREET, TURN RIGHT INTO PLEIN STREET INTO JACK MINCER/PARK CENTRAL TAXI RANK.

RETURN JOURNEY: LEFT INTO TWIST STREET, RIGHT INTO CLAREDON PLACE, THEN FOLLOW THE ROUTE AS ABOVE.

7.1.1.2 SANDTON MAIN TAXI RANK @ 5TH STREET (Origin), BELLE OMBRE BUS AND TAXI TERMINUS (Destination) -GPCOJATA0311(1001KU1001KK10051472)FROM SANDTON MAIN TAXI RANK AT 5TH STREET, INTO KATHRINE STREET TURN RIGHT INTO MARLBORO DRIVE, TURN LEFT INTO N1 NORTH PROCEED INTO POTGIETER STREET, INTO BELLE OMBRE TAXI AND BUS AND TERMINALS.

RETURN JOURNEY : INTO SCHUBART AND INTO N1 NO SOUTH, TURN LEFT INTO ROODEPOORT HIGHWAY, TURN LEFT INTO RIVONIA OFF-RAMP INTO RIVONIA ROAD VIA RIVONIA MORNING SIDE , TURN RIGHT INTO SANDTON TAXI RANK.

7.1.1.2 ALEXANDRA MAIN TAXI RANK @ 15TH AVENUE (Origin), EASTGATE MAIN TAXI RANK @ THE SHOPPING CENTRE (Destination) - GPCOJATA0336(1001KI1001LD10051473)STARTING FROM ALEXANDRA MAIN TAXI RANK AT 15TH AVENUE TAXI RANK, TURN RIGHT INTO ROOSEVELDT, RIGHT INTO WATT STREET, INTO PAN AFRICA TAXI RANK, LEFT INTO 3RD STREET, RIGHT INTO WATT STREET, LEFT INTO MAIN PRETORIA ROAD, PROCEED TO LOUIS BOTHA AVENUE, LEFT INTO ATHOL AVENUE, PROCEED LEFT INTO FREDERICK STREET. PROCEED INTO FRIEDLAND AVENUE, INTO QUEENS STREET, LEFT INTO CUMBERLAND ROAD, PROCEED INTO BRADFORD ROAD, LEFT INTO BEDFORDVIEW SHOPPING COMPLEX, BACK INTO CUMBERLAND ROAD, LEFT INTO BEDFORDVIEW SHOPPING COMPLEX, BACK INTO CUMBERLAND ROAD, LEFT INTO BEDFORDVIEW SHOPPING COMPLEX, BACK INTO CUMBERLAND ROAD, LEFT INTO STREET ROAD, LEFT INTO LOWER GERMISTON ROAD, BACK TO MAIN REEF ROAD, USING THE SAME ROUTES UP TO EASTGATE TAXI RANK.

RETURN JOURNEY: USING THE SAME ROUTE TO PAN AFRICA TAXI RANK, LEFT INTO 2ND STREET, PROCEED TO SELBOURNE, LEFT INTO 12TH AVENUE, RIGHT INTO SELBOURNE NORTH, RIGHT INTO 15TH AVENUE, LEFT INTO SELBOURNE, RIGHT INTO 18TH AVENUE VIA EASTBANK, VIA FAR EASTBANK, RIGHT INTO FAR EASTBANK DRIVE, LEFT INTO SA AVENUE, PROCEED TO SA CRESCENT INTO TSUTSUMANI VILLAGE, BACK INTO TAXI RANK @ 15TH AVENUE

7.1.1.2 ALEXANDRA MAIN TAXI RANK @ 15TH AVENUE (Origin), RANDBURG MAIN TAXI RANK @ HOMESTEAD AND HENDRICK VERWOERD DRIVE (Destination) - GPCOJATA0330(1001KI1001LA00051474)FROM 15TH AVENUE TAXI RANK, TURN RIGHT INTO ROOSEVELT, TURN RIGHT WATT STREET, INTO PAN AFRICA TAXI RANK, LEFT INTO 3RD STREET, RIGHT INTO WATT, LEFT INTO MAIN PRETORIA ROAD, TURN RIGHT ARKWRIGHT ROAD, PROCEED INTO KATHRINE STREET, PROCEED TO GRAYSTON DRIVE, TURN RIGHT INTO SANDTON DRIVE,

TURN RIGHT INTO WILLIAM NICO, TURN LEFT REPUBLIC ROAD, TURN RIGHT JAN SMUTS AVENUE, LEFT INTO RANDBURG MALL TAXI RANK(OFF-LOAD & PICK- UP), LEFT INTO JAN SMUTS AVENUE, RIGHT INTO HENDRICK VERWOERD DRIVE, LEFT INTO HOMESTEAD TAXI RANK

RETURN: TURN LEFT INTO HENDRIK VERWORED DRIVE, RIGHT INTO PETER PLACE, LEFT INTO THE SHOPPING CENTER, RETURN TO HENDRIK VERWOERD DRIVE, LEFT INTO JAN SMUTS, RIGHT INTO RANBURG MALL TAXI RANK, PICK-UP, TRAVEL BACK WITH THE SAME ROUTE AS ABOVE.

7.1.1.2 ALEXANDRA MAIN TAXI RANK @ 15TH AVENUE (Origin), MIDRAND MAIN TAXI RANK @ HALFWAY HOUSE (Destination) - GPCOJATA0337(1001KI1001KN00051475)FROM ALEXANDRA MAIN TAXI RANK @ 15TH AVENUE, RIGHT INTO ROOSEVELDT STREET, RIGHT INTO WATT STREET, INTO PAN AFRICA TAXI RANK, LEFT INTO 3RD STREET, RIGHT INTO WATT STREET, RIGHT INTO PRETORIA MAIN ROAD, VIA KELVIN, LEFT INTO ALLANDALE ROAD, RIGHT INTO PRETORIA MAIN ROAD, RIGHT INTO PRETORIA MAIN STREET AT MIDRAND MAIN TAXI RANK (OFF-LOAD), BACK TO MAIN STREET, RIGHT INTO OLD PRETORIA ROAD, RIGHT INTO GRAND CENTRAL (OFF-LOAD) PASSENGERS), BACK TO PRETORIA MAIN ROAD, LEFT INTO COOPERATE PARK, BACK TO MAIN PRETORIA ROAD, INTO COOPERATE PARK NORTH, RETURN TO MAIN PRETORIA ROAD, RIGHT INTO OLIFANTS ROAD, LEFT INTO LEVER ROAD IN NOORDWYK, LEFT INTO VODA WORLD, LEFT INTO LE ROUX AVENUE, PROCEED TO CRESWALD STREET, PROCEED TO MIDWAY SHOPPING CENTRE, PROCEED VORNA VALLEY, BACK TO LEVER ROAD, INTO LE ROUX TO HALFWAY HOUSE MAIN TAXI RANK IN MIDRAND.

RETURN JOURNEY: AS DESCRIBED ABOVE IN REVERSE.

7.1.1.2 ALEXANDRA MAIN TAXI RANK @ 15TH AVENUE (Origin), JOHANNESBURG PARK CENTRAL TAXI RANK/JACK MINCER (Destination) - GPCOJATA0326(1001KI1001KS00051476)FROM ALEXANDRA MAIN TAXI RANK @ 15TH AVENUE, RIGHT INTO ROOSEVELDT, RIGHT INTO WATT STREET INTO PAN AFRICA TAXI RANK, LEFT INTO 3RD STREET, RIGHT INTO WATT STREET, LEFT INTO MAIN PRETORIA ROAD PROCEED INTO LOUIS BOTHA AVENUE VIA BALFOUR SHOPPING CENTRE VIA ORANGE GROVE VIA YEOVILLE PROCEED TO CLAREDON PLACE PROCEED TO KLEIN STREET, LEFT INTO BREE STREET, LEFT INTO TWIST STREET INTO JACK MINCER/PARK CENTRAL TAXI RANK.

RETURN JOURNEY: TURN LEFT INTO TWIST INTO CLAREDON PLACE THEN USE THE SAME ROUTE AS ABOVE.

ALTERNATIVE RETURN JOURNEY:

FROM JACK MINCER, LEFT INTO TWIST, TURN RIGHT INTO CLAREDON PLACE, PROCEED TO LOUIS BOTHA, TURN LEFT INTO HOUGHTON DRIVE, PROCEED TO JOE SLOVO DRIVE, RIGHT INTO N1 SOUTH INTO N1 NORTH, OFF-RAMP INTO GREYSTON DRIVE, TURN RIGHT INTO GREYSTON DRIVE, PROCEED TO RAUTENBACH STREET, LEFT INTO FOX STREET, RIGHT INTO THORA CRESENT, LEFT MAIN PRETORIA ROAD, RIGHT INTO 4TH STREET IN MALBORO, RIGHT INTO 1ST AVENUE, LEFT INTO VASCO DA GAMA, RIGHT INTO 16TH AVENUE, RIGHT INTO SELBOURNE STREET INTO 15 TH AVENUE MAIN TAXI RANK.

7.1.1.2 ALEXANDRA MAIN TAXI RANK @ 15TH AVENUE (Origin), DENVER BUS AND TAXI TERMINUS @ MAIN REEF ROAD (Destination) - GPCOJATA0335(1001KI1001LC10051477)FROM ALEXANDRA MAIN TAXI RANK @ 15TH AVENUE, TURN RIGHT INTO ROOSEVELDT STREET, RIGHT INTO WATT STREET, INTO PAN AFRICA TAXI RANK, LEFT INTO 3RD STREET, RIGHT INTO WATT STREET, INTO MAIN PRETORIA ROAD, PROCEED TO LOUIS BOTHA, TURN , LEFT INTO ACORN AVENUE, LEFT INTO ST PETER ROAD, PROCEED TO BEZUIDENHOUT STREET, PROCEED ECKSTEIN STREET, PROCEED INNES STREET, PROCEED INTO OBSERVATORY AVENUE, JOINING THE CURVE, 5TH STREET, INTO KITCHENER AVENUE, PROCEED TO MARATHON STREET, RIGHT INTO JULES STREET, THEN LEFT INTO 1ST STREET, PROCEED INTO MAIN REEF IN DENVER PROCEED THROUGH TO LOWER GERMISTON(OFF-LOAD AND PICK-UP)

RETURN: USE SAME ROAD UNTIL PAN AFRICA TAXI RANK, LEFT INTO 2ND STREET, PROCEED INTO SELBOURNE, LEFT TO 12TH AVENUE, RIGHT INTO SELBOURNE NORTH, RIGHT INTO 15TH AVENUE, LEFT INTO SELBOURNE, RIGHT TO 18TH AVENUE, LEFT TO ROOSEVELDT VIA EASTBANK, VIA FAR EASTBANK, RIGHT INOT FAR EASTBANK DRIVE,LEFT INTO SOUTH AFRICA CRESCENT IN TSUTSUMANI VILLAGE. BACK TO TAXI RANK IN 15TH AVENUE.

7.1.1.2 ALEXANDRA MAIN TAXI RANK @ 15TH AVENUE (Origin), NATALSPRUIT HOSPITAL TAXI RANK IN KATLEHONG (Destination) - GPCOJATA0323(1001KI1001L510051478)FROM ALEXANDRA MAIN TAXI RANK @ 15TH AVENUE, TURN RIGHT INTO ROOSEVELT, TURN RIGHT INTO WATT STREET, TURN LEFT INTO 2ND STREET, TURN INTO PAN AFRICA TAXI RANK, TURN LEFT INTO LONDON ROAD, TURN RIGHT INTO CANNING ROAD, INTO MAIN ROAD THEN PROCEED TO WORDSWORTH ROAD, TURN LEFT INTO MODDERFONTEIN ROAD, LEFT INTO N3, LEFT INTO R103, INTO REEF ROAD, INTO MASAKHANE STREET, INTO KGOTSO STREET, RIGHT INTO

NATALSPRUIT TAXI RANK IN KATLEHONG.

RETURN JOURNEY: FROM KATLEHONG WITH THE SAME ROUTE UP TO PAN AFRICA TAXI RANK, LEFT INTO SECOND STREET, RIGHT INTO SELBOURNE STREET, LEFT INTO 12TH AVENUE, RIGHT INTO SELBOURNE NORTH, RIGHT INTO 15TH AVENUE, LEFT INTO SELBOURNE, RIGHT INTO 18TH AVENUE, LEFT INTO ROOSEVELDT VIA FAR EASTBANK, RIGHT INTO FAR EASTBANK DRIVE, LEFT INTO AFRICA STREET, INTO SOUTH AFIRICA CRESCENT INTO TSUTSUMANI VILLAGE AND RETURN TO 15TH AVENUE TAXI RANK.

- 7.1.1.2 ALEXANDRA MAIN TAXI RANK @ 15TH AVENUE (Origin), KEMPTON PARK STATION TAXI RANK (Destination) -GPCOJATA0309(1001KI1001K610051479)FROM ALEXANDRA MAIN TAXI RANK AT 15TH AVENUE, TURN RIGHT INTO ROOSEVELT ROAD, RIGHT INTO WATT STREET, INTO PAN AFRICA TAXI RANK, RIGHT INTO 2ND STREET, TURN LEFT INTO LONDON ROAD, RIGHT INTO CANNING ROAD, PROCEED INTO MAIN ROAD, PROCEED INTO WORDSWORTH ROAD, TURN LEFT INTO MODDERFONTEIN ROAD, CURVE RIGHT INTO JOHANNESBURG ROAD, PROCEED INTO CENTENARY ROAD, LEFT INTO HIGH STREET, LEFT INTO BLOEMFONTEIN AVENUE, INTO BUS AND TAXI TERMINALS IN MODDERFONTEIN, RETURN BACK INTO BLOEMFONTIEN AVENUE, VIA HIGH STREET, VIA FOUNDERS VIEW (DROP OFF & PICK UP) LEFT INTO (R25) KEMPTON PARK PROCEED TO (M39) KEMPTON PARK, TURN LEFT INTO C.R. SWART STREET, TURN RIGHT INTO PRETORIA ROAD, TURN RIGHT INTO KEMPTON PARK TAXI RANK AND BACK, RETURN THE SAME ROUTE IN REVERSE.
- 7.1.1.2 ALEXANDRA MAIN TAXI RANK @ 15TH AVENUE (Origin), CRADOCK MAIN TAXI RANK IN ROSEBANK (Destination) - GPCOJATA0320(1001KI1001L200051480)FROM ALEXANDRA MAIN TAXI RANK AT 15TH AVENUE, TURN RIGHT INTO ROOSEVELDT, RIGHT INTO WATT STREET, INTO PAN AFRICA TAXI RANK, LEFT INTO 3RD STREET, RIGHT INTO WATT STREET, LEFT INTO MAIN PRETORIA STREET, PROCEED IN LOUIS BOTHA AVENUE, RIGHT INTO CORLETTE DRIVE, LEFT INTO OXFORD ROAD, RIGHT INTO JELLICO STREET, LEFT INTO JAN SMUTS AVENUE, LEFT INTO BOLTON DRIVE, LEFT INTO OXFORD ROAD, TURN LEFT INTO BIERMAN ROAD, RIGHT INTO CRADOCK TAXI RANK IN ROSEBANK AND RETURN SAME ROUTE IN REVERSE.
- 7.1.1.2 ALEXANDRA MAIN TAXI RANK @ 15TH AVENUE (Origin), GATEWAY/CENTURION MAIN TAXI RANK (Destination) -GPCOJATA0304(1001KI1001KM10051481)FROM ALEXANDRA MAIN TAXI RANK AT 15TH AVENUE, TURN RIGHT INTO ROOSEVELDT, TURN LEFT INTO WATT STREET, VIA PAN AFRICA TAXI RANK, TURN RIGHT INTO MAIN PRETORIA ROAD VIA HALFWAY HOUSE TAXI RANK TURN INTO MAIN PRETORIA ROAD, TURN RIGHT INTO BRAKFONTEIN ROAD OFF-LOAD PROCEED INTO HIGHVELD CBD AREA, BACK INTO OLD JOHANESSBURG ROAD, TURN RIGHT INTO ROOIHUISKRAAL AVENUE, TURN INTO SHOPPING COMPLEX IN CENTURION, BACK TO OLD JOHANNESBURG ROAD TURN RIGHT INTO AT VICKI DRIVE CICULAR), BACK TO SAREL BAARD STREET (M25), BACK TO OLD JOHANESSBURG ROAD (101), RIGHT INTO LENCHEN-AVENUE, PROCEED INTO LENCHEN-AVENUE NORTH, INTO SUID STREET, LEFT INTO THE EXISTING TAXI RANK IN CENTURION AND RETURN VIA THE SAME ROUTE IN REVERSE.
- 7.1.1.3 ALEXANDRA MAIN TAXI RANK @ 15TH AVENUE (Origin), CRAIGHALL PARK TEMPORARY ALLOCATED TAXI RANK (Destination) - GPCOJATA0316(1001KI1001KZ00051482)FROM ALEXANDRA MAIN TAXI RANK AT 15TH AVENUE, TURN RIGHT ROOSEVELT, RIGHT INTO WATT STREET,INTO PAN AFRICA TAXI RANK, LEFT INT 3RD STREET TURN RIGHT INTO WATT STREET, LEFT INTO PRETORIA MAIN ROAD, PROCEED TO LOUIS BOTHA AVENUE, TURN RIGHT INTO CORLETT DRIVE, TURN LEFT INTO OXFORD, TURN RIGHT INTO JELLICOE, TURN RIGHT INTO JAN SMUTS AVENUE, TURN LEFT INTO CORNRAD DRIVE, TURN LEFT INTO BARKSTON, TURN BACK AT THE PINEGORIE POST OFFICE INTO CORNARD DRIVE, TURN LEFT INTO JAN SMUTS AVENUE, TURN LEFT INTO RANDBURG TAXI MALL.

RETURN JOURNEY: RIGHT INTO JAN SMUTS, LEFT INTO BOMBAS STREET, LEFT INTO OXFORD ROAD, RIGHT INTO CORLETT DRIVE, LEFT INTO LOUIS BOTHA AVENUE, INTO MAIN PRETORIA ROAD, LEFT INTO WATT STREET VIA PAN AFRICA TAXI RANK, LEFT INTO 2ND STREET INTO SELBOURNE, LEFT INTO 12TH AVENUE, RIGHT INTO SELBOURNE NORTH, RIGHT INTO 15TH AVENUE, LEFT INTO SELBOURNE RIGHT INTO 18TH AVENUE, LEFT INTO ROOSEVELDT, VIA EASTBANK, VIA FAR EASTBANK, RIGHT INTO EASTBANK DRIVE, LEFT INTO SOUTH AFRICA, INTO TSUTSUMANI VILLAGE, TRAVEL BACK USING SAME ROUTE TO 15TH AVENUE TAXI RANK

- 7.1.1.3 ALEXANDRA MAIN TAXI RANK @ 15TH AVENUE (Origin), ALEXANDRA LOCAL OPERATIONS (Destination) -GPCOJATA0327(1001KI1001L900051483)FROM ALEXANDRA MAIN TAXI RANK AT 15TH AVENUE ALEXANDRA VIA THE FOLLOWING ROUTES TO PAN AFRICA: SELBOURNE STREET, INTO JOE NHLANHLA STREET, VASCO DA GAM, MALBORO, ROOSEVELT, EASTBANK, TSUTSUMANI VILLAGE AND LONDON ROAD, AND BACK INTO THE RANK AT 15TH AVENUE RANK, IN REVERSE.
- 7.1.1.3 ALEXANDRA MAIN TAXI RANK @ 15TH AVENUE (Origin), JOHANNESBURG TEMPORARY ALLOCATED TAXI RANK @ CNR ALBERT & DELVERS STREET (Destination) GPCOJATA0324(1001KI1001L600051484)FROM ALEXANDRA

MAIN TAXI RANK AT 15TH AVENUE, RIGHT INTO ROOSEVELDT STREET, RIGHT INTO WATT STREET INTO PAN AFRICA TAXI RANK, LEFT INTO 3RD STREET, RIGHT INTO WATT STREET, LEFT INTO MAIN PRETORIA ROAD, PROCEED TO LOUIS BOTHA AVENUE, PROCEED TO CLARENDON PLACE, PROCEED TO KLEIN STREET, PROCEED INTO VON WILLIEGH STREET, LEFT INTO JOHANNESBURG TEMPOARY ALLOCATED TAXI RANK @ CORNER OF ALBERT AND DELVERS STREET).

RETURN JOURNEY, WITH THE SAME ROUTE UP TO PAN AFRICA TAXI RANK, LEFT INTO 2ND STREET, PROCEED T0 SELBOURNE STREET, LEFT INTO 12TH AVENUE, RIGHT INTO SELBOURNE NORTH, RIGHT INTO 15TH AVENUE, LEFT INTO SELBOURNE, RIGHT INTO 18TH AVENUE, LEFT INTO ROOSEVELDT VIA EASTBANK, FAR EASTBANK, RIGHT INTO FAR EASTBANK DRIVE, LEFT INTO SOUTH AFRICA CRESCENT IN TSUTSUMANI VILLAGE, BACK USING SAME ROUTE TO 15TH AVENUE TAXI RANK.

- 7.1.1.3 ALEXANDRA MAIN TAXI RANK @ 15TH AVENUE (Origin), RIET-GAT TAXI RANK (MABOPANE) (Destination) -GPCOJATA0301(1001KI1001KJ10051486)FROM ALEXANDRA MAIN TAXI RANK AT 15TH AVENUE, RIGHT INTO ROOSEVELT, INTO WATT STREET, VIA PAN AFRICA TAXI RANK, BACK TO INTO MAIN PRETORIA ROAD VIA HALFWAY HOUSE INTO OLD JOHANNESBURG ROAD VIA VALHALLA AND VOORTREKKER HOOGTE INTO POTGIETER STREET. TURN LEFT INTO BLOED STREET, TURN RIGHT INTO D.F MALAN DRIVE WEST, LEFT INTO R80, LEFT CURVE AND PROCEED STRAIGHT INTO R80, TURN RIGHT INTO MABOPANE STATION INTO RIET-GAT TAXI RANK, RETURN VIA THE SAME ROUTE IN REVERSE.
- 7.1.1.3 ALEXANDRA MAIN TAXI RANK @ 15TH AVENUE (Origin), BELLE OMBRE BUS AND TAXI TERMINUS (Destination) -GPCOJATA0302(1001KI1001KK10051487)FROM ALEXANDRA MAIN TAXI RANK AT 15TH AVENUE, TURN RIGHT INTO ROOSEVELDT STREET, INTO WATT STREET, VIA PAN AFRICA TAXI RANK, BACK INTO WATT STREET, TURN LEFT INTO MAIN PRETORIA ROAD VIA HALFWAY HOUSE, INTO OLD JOHANESSBURG ROAD VIA VALHALLA, VIA VOORTREKKER HOOGTE INTO POTGIETER STREET, TURN RIGHT INTO SCHUBART STREET, INTO BELLE OMBRE BUS AND TAXI TERMINUS, RETURN VIA SCHUBART STREET, TURN RIGHT INTO STRUBEN STREET, TURN RIGHT INTO POTGIETER STREET AND RETURN VIA THE SAME ROUTE IN REVERSE.
- 7.1.1.3 ALEXANDRA MAIN TAXI RANK @ 15TH AVENUE (Origin), DOORNFONEIN BUS AND TAXI TERMINALS (RANK) (Destination) - GPCOJATA0314(1001KI1001KX00051488)FROM ALEXANDRA MAIN TAXI RANK AT 15TH AVENUE, TURN RIGHT INTO ROOSEVELDT, RIGHT INTO WATT STREET, PROCEED TO PAN AFRICA TAXI RANK TURN LEFT INTO 3RD STREET, TURN RIGHT INTO WATT STREET, TURN LEFT INTO MAIN PRETORIA ROAD PROCEED INTO LOUIS BOTHA AVENUE, TURN LEFT INTO JOE SLOVO DRIVE, LEFT INTO ST ANDREWS STREET, TURN RIGHT INTO BUS AND TAXI TERMINALS IN DOORFONTEIN.

RETURN JOURNEY: TURN RIGHT INTO CHARLES STREET, BACK INTO JOE SLOVO, RETURN JOUNEY AS DESCRIBED ABOVE IN REVERSE.

7.1.1.3 ALEXANDRA MAIN TAXI RANK @ 15TH AVENUE (Origin), SANDRINGHAM MAIN TAXI RANK (Destination) -GPCOJATA0312(1001KI1001KV00051489)FROM ALEXANDRA MAIN TAXI RANK AT 15TH AVENUE, TURN RIGHT INTO ROOSEVELDT, RIGHT INTO WATT STREET, TURN RIGHT INTO PAN AFRICA TAXI RANK, TURN RIGHT INTO 2ND STREET,TURN LEFT INTO JOHANNESBURG ROAD, PROCEED TO PRETORIA ROAD, LEFT INTO MODDERFONTEIN ROAD, PROCEED INTO GEORGE AVENUE, LEFT INTO ANNE STREET, INTO THE SANDRINGHAM MAIN TAXI RANK.

RETURN JOURNEY: SAME AS ROUTE VERIFIED BY KHUTHELE! (* TO BE COPIED AND PASTE)

- 7.1.1.3 ALEXANDRA MAIN TAXI RANK @ 15TH AVENUE (Origin), EDEN MALL MAIN TAXI RANK (EDENVALE) (Destination) - GPCOJATA0308(1001KI1001KQ00051490)FROM ALEXANDRA MAIN TAXI RANK AT 15TH AVENUE, TURN RIGHT INTO ROOSEVELDT, RIGHT INTO WATT STREET, VIA PAN AFRICA TAXI RANK. TURN RIGHT INTO 2NDSTREET, TURN LEFT INTO LONDON ROAD, RIGHT INTO CANNING AVENUE, PROCEED INTO MAIN ROAD, PROCEED INTO WORDSWORTH ROAD, LEFT INTO MODDERFONTEIN ROAD, RIGHT INTO M37 EDENVALE ROAD, LEFT INTO TERRACE ROAD, VIA SHAKA TAXI RANK, BACK INTO TERRACE ROAD, RIGHT INTO COLUMBUS STREET, PROCEED INTO FOUNTAIN ROAD, TURN LEFT INTO EDENVALE ROAD, OFF LOAD AND PICK UP AT EASTELEIGH TAXI RANK. PROCEED INTO EDENVALE ROAD, TURN LEFT INTO VOORTREKKER AVENUE, TURN LEFT INTO EDEN MALL TAXI RANK, TURN LEFT INTO THIRD STREET, RIGHT INTO VAN RIEBEECK AVENUE, IN RETURN USING THE SAME ROUTES INDICATED ABOVE.
- 7.1.1.3 ALEXANDRA MAIN TAXI RANK @ 15TH AVENUE (Origin), KILLARNEY TEMPORARY ALLOCATED TAXI RANK @KILLARNEY AVENUE AND 3RD STREET (Destination) - GPCOJATA0315(1001KI1001KY00051492)FROM ALEXANDRA MAIN TAXI RANK AT 15TH AVENUE, TURN RIGHT INTO ROOSEVELDT, RIGHT INTO WATT STREET, INTO PAN AFRICA TAXI RANK, LEFT INTO 3RD STREET, RIGHT INTO WATT STREET, LEFT INTO MAIN

PRETORIA ROAD, PROCEED TO LOUIS BOTHA AVENUE, RIGHT INTO CORLETT DRIVE, LEFT INTO SCOTT STREET, PROCEED TO ATHOL OAKLANDS STREET, RIGHT INTO KRUGER STREET, RIGHT INTO 17TH STREET, LEFT INTO CENTRE STREET, RIGHT INTO RIVIERA ROAD, LEFT INTO KILLARNEY AVENUE, INTO 3RD STREET AVENUE TAXI RANK.

RETURN JOURNEY: INTO 3TH STREET, INTO KILLARNEY AVENUE INTO 5TH STREET, BECOMES THE SAME AS ABOVE UP TO PAN AFRICA TAXI RANK. OFF-LOAD PASSENGERS THEN TURN LEFT IN 2ND STREET, RIGHT INTO SELBOURNE, LEFT INTO 12TH AVENUE, RIGHT INTO SELBOURNE NORTH, RIGHT INTO 15TH AVENUE, LEFT INTO SELBOURNE, RIGHT INTO 18TH AVENUE, LEFT INTO ROOSEVELDT, RIGHT INTO FAR EASTBANK DRIVE, LEFT INTO SA AVENUE, RIGHT INTO SA CRESCENT INTO TSUTSUNAMI VILLAGE AND RETURN TO 15TH AVENUE TAXI RANK.

7.1.1.3 JOHANNESBURG JACK MINCER TAXI RANK (Origin), QUEENS (Parktown Estate) (Destination) -GPCOJATA0341(1001YI135KIH00058476)FROM JOHANNESBURG PARK CENTRAL / JACK MINCER TAXI RANK, LOAD, TURN RIGHT INTO TWIST STREET, TURN LEFT INTO CLARENDON PLACE, TURN LEFT INTO BOUNDARY ROAD, TURN LEFT INTO RIDGE ROAD, TURN RIGHT INTO YORK STREET, PROCEED INTO JUBILEE STREET, TURN RIGHT INTO QUEENS STREET, PROCEED TO JOHANNESBURG HOSPITAL TAXI RANK, DROP OFF AND LOAD.

RETURN ROUTE

FROM JOHANNEBSURG HOSPITAL TAXI RANK, LOAD, TURN LEFT INTO JUBILEE STREET, PROCEED AND TURN LEFT INTO RIDGE ROAD, TURN RIGHT INTO BOUNDARY ROAD, TURN RIGHT INTO WILLIES ROAD, TURN LEFT INTO CLAIM STREET, TURN RIGHT INTO PLEIN STREET, PROCEED INTO JOHANNESBURG PARK CENTRAL TAXI RANK, DROP OFF AND LOAD.

7.1.1.4 JOHANNESBURG JACK MINCER TAXI RANK (Origin), Cresta Mall (Beyers Naude Street) (Destination) -GPCOJ(ATA)0348(1001YI1000EL00123462)FROM 15TH AVENUE TAXI RANK, LOAD, PROCEED INTO ROOSEVELT STREET, PROCEED INTO WATT STREET, PROCEED INTO PAN AFRICA TAXI RANK, PROCEED INTO OLD MAIN PRETORIA ROAD, PROCEED INTO LOUIS BOTHA AVENUE, TURN RIGHT INTO CORLETT DRIVE, TURN LEFT INTO OXFORD ROAD, TURN RIGHT INTO JILICOE DRIVE, TURN LEFT INTO JAN SMUTS AVENUE, TURN RIGHT INTO 7TH AVENUE, PROCEED PASS PARKHURST INTO TANA ROAD, TURN RIGHT INTO LINDEN ROAD, PROCEED INTO 3RD AVENUE, PROCEED AND PASS LINDEN, PROCEED INTO REPUBLIC ROAD, TURN LEFT INTO CRESTA SHOPPING CENTER PARKING AND RETURN

1) AOGPGP0110692 2) M SITHOLE 5104225426084	3) PLOT 49, OLIEVENHOUTBSCH, CENTURION, 0157
0	ALEXANDRA TAXI ASSOCIATION
4) not available New OL6)	5) 1 x 14 (Seating) Gazette Number: GPGWR273(JHB)NEW APPL (30 Mar 2017)

7.1.) Proposed List of Routes

7.1.1.) Minibus taxi-type service

- 7.1.1.1. JOHANNESBURG PARK CENTRAL TAXI RANK/JACK MINCER (Origin), LIMBRO PARK BUSINESS CENTRE TEMPORARY ALLOCATED TAXI RANK (Destination) - GPCOJATA0332(1001KS1001KW00051456)FROM JCK MINCER PARK CENTRAL TAXI RANK, TURN LEFT INTO TWIST, TURN RIGHT INTO CLARANDON PLACE, PROCEED INTO LOUI BOTHA AVE, TURN RIGHT INTO HATHON STREET, TURNLEFT INTO JOSEPH STREET, TURN RIGHT INTO ATHOL, TURN LEFT INTO JHB ROAD, TURN LEFT MODDERFONTEIN ROAD, TURN LEFT WORDSWORTH STREET, TURN RIGHT INTO SHAKESPEAR STREET,
- 7.1.1.2. JOHANNESBURG PARK CENTRAL TAXI RANK/JACK MINCER (Origin), CENTURION TAXI RANK (Destination) -GPCOJATA0310(1001KS1001KT10051459)FROM JOHANNESBURG PARK CENTRAL TAXI RANK, LEFT INTO TWIST STREET, TURN RIGHT CLARENDON PLACE, PROCEED INTO LOUIS BOTHA AVENUE, LEFT INTO HOUGHTON DRIVE, PROCEED TO JOE SLOVO DRIVE PROCEED INTO N1 NORTH, RIGHT INTO OLIFANTSFONTEIN OFF RAMP, LEFT INTO OLD PRETORIA ROAD, RIGHT BRAKFONTEIN ROAD, PROCEED INTO HIGHVELD CBD AREA, BACK INTO OLD PRETORIA ROAD, BACK INTO OLD JOHANESSBURG ROAD, RIGHT INTO ROOIHUIS KRAAL AVE INTO THE SHOPPING COMPLEX, BACK INTO OLD JOHANNESBURG ROAD R101, RIGHT INTO SAREL BAAND STREET, M25,PROCEED VICKI DRIVE (CICULAR), SAREL STREET (M25),RIGHT INTO OLD JOHANESSBURG ROAD, (R101), RIGHT INTO LENCHEN AVENUE, NORTH, SUID STREET, TO CENTURION EXISTING TAXI RANK AND RETURN VIA THE SAME ROUTE.
- 7.1.1.3. JOHANNESBURG PARK CENTRAL TAXI RANK/JACK MINCER (Origin), LIMBRO PARK BUSINESS CENTRE TEMPORARY ALLOCATED TAXI RANK (Destination) - GPCOJATA0313(1001KS1001KW00051462)FROM JOHANNESBURG PARK CENTRAL TAXI RANK, TURN RIGHT INTO TWIST, CLAREDON PLACE, LOUIS BOTHA AVENUE, RIGHT INTO DUNNATOR, HATHORN, LEFT VILJOEN, JOSEPH AVENUE, ATHOL, JOHANESSBURG ROAD. LEFT INTO 2ND STREET, CORLET DRIVE, VAN DER LINDE, CANNING ROAD, MAIN ROAD, SHAKESPEARE

ROAD, RIGHT VICTORIA ROAD, LEFT INTO SHERDIDAN ROAD, RIGHT INTO LONDON ROAD, LEFT INTO 1ST ROAD, LEFT INTO 2ND AVENUE, RIGHT INTO 3RD ROAD, LEFT INTO MALBORO ROAD, RIGHT INTO LIMBRO PARK BUSINESS CENTRE TEMPORARY ALLOCATED TAXI RANK AND RETURN WITH THE SAME ROUTE IN REVERSE.

- 7.1.1.4. JOHANNESBURG PARK CENTRAL TAXI RANK/JACK MINCER (Origin), MIDRAND MAIN TAXI RANK @ HALFWAY HOUSE (Destination) - GPCOJATA0339(1001KS1001KN00051463)FROM JOHANNESBURG PARK CENTRAL TAXI RANK/ JACK MINCER IN NOORD STREET INTO TWIST STREET, INTO CLARENDON PLACE, INTO LOUIS BOTHA AVENUE, INTO HOUGHTON DRIVE, INTO N1 NORTH. RIGHT MALBORO DRIVE, LEFT INTO MAIN PRETORIA ROAD VIA KELVIN, RIGHT INTO GIBSON DRIVE, INTO BUCCLEUCH SHOPPING CENTRE, BACK INTO MAIN PRETORIA ROAD, RIGHT INTO WOODMEAD DRIVE, RIGHT INTO WOODMEAD SHOPPING CENTRE (OFF-LOAD & PICK-UP PASSENGERS), BACK INTO WOODMEAD DRIVE, TURN RIGHT INTO R564, WOODMEAD NORTH, TURN LEFT INTO MAIN PRETORIA ROAD, TURN LEFT INTO ALLANDALE DRIVE, TURN RIGHT INTO BEKKER STREET, INTO WATERFALL PARK (OFF-LOAD & PICK-UP PASSENGERS), PROCEED INTO VORNA VALLEY SHOPPING CENTRE, BACK INTO LEVER ROAD, PROCEED TO HALFWAY SHOPPING CENTRE, BACK TO LEVER ROAD, INTO MIDWAY SHOPPING CENTRE, PROCEED TO SUPER SPAR SHOPPING CENTRE, PROCEED TO CARLSWALD SURBURB, BACK INTO LEVER ROAD, PROCEED TO MIDWAY SHOPPING CENTRE, PROCEED INTO VODA WORLD, THEN PROCEED TO NOORDWYK SHOPPING CENTRE, BACK INTO LEVER ROAD, INTO LE ROUX AVE. VIA CENETARY CENTRE, INTO GRAND CENTRAL (OFF-LOAD & PICK UP PASSENGERS), BACK INTO RICHARDS AVENUE, VIA GALLAGER ESTATE, TURN INTO MAIN PRETORIA ROAD, INTO HALFWAY HOUSE TAXI RANK, TURN RIGHT INTO MAIN PRETORIA ROAD VIA CROWTHRONE, BACK INTO MAIN PRETORIA ROAD, INTO COOPERATE PARK INDUSTRY, BACK TO PRETORIA ROAD INTO COOPERATES PARK NORTH, TURN RIGHT INTO SAMRAND PARK, TURN LEFT INTO OLIEVENHOUTBOSCH VIA KOSMOSDAL INDUSTRY (PICK UP & OFF-LOAD), INTO SAMRAND INDUSTRIAL AREA, BACK WITH THE SAME ROUTE TO JOHANNESBURG IN REVERSE.
- 7.1.1.5. JOHANNESBURG PARK CENTRAL TAXI RANK/JACK MINCER (Origin), NORWOOD BUS AND TAXI TERMINAL AT ATHOL AND HAMLIN STREET (Destination) - GPCOJATA0321(1001KS1001L300051464)FROM JOHANNESBURG PARK CENTRAL TAXI RANK/ JACK MINCER TAXI RANK, LEFT INTO TWIST STREET, INTO CLAREDON PLACE, LOUIS BOTHA, TURN LEFT INTO OSBORN DRIVE, TURN RIGHT INTO GRANT AVENUE, PROCEED INTO 6TH AVENUE, TURN RIGHT INTO NORWOOD SHOPPING CENTRE, BACK INTO 6TH AVENUE, TURN RIGHT INTO HAMLIN EXTENSION, TURN INTO BUS AND TAXI TERMINAL AT ATHOL ROAD, BACK INTO HAMLIN STREET, TURN RIGHT INTO SCOTTS STREET (OFF-LOAD & PICK UP PASSENGERS), BACK INTO HAMLIN STREET, INTO BUS & TAXI TERMINAL AND RETURN VIA THE SAME ROUTE IN REVERSE.
- 7.1.1.6. JOHANNESBURG PARK CENTRAL TAXI RANK/JACK MINCER (Origin), MODDERFONTEIN BUS AND TAXI TERMINUS (Destination) - GPCOJATA0322(1001KS1001L400051465)FROM JOHANNESBURG PARK CENTRAL TAXI RANK/ JACK MINCER, TURN LEFT INTO TWIST STREET AND TURN RIGHT INTO CLARENDON PLACE JOINING LOUIS BOTHA AVENUE. PROCEEDING TO ORANGE GROVE AND RIGHT INTO DUNNATOR STREET, LEFT INTO HATHORN STREET STRAIGHT INTO GEORGE AVENUE AND RIGHT INTO CLUB STREET, RIGHT INTO 8TH AVENUE, RIGHT INTO 4TH STREET, TURN LEFT INTO VAN RIEBEECK IN EDENVALE AND PROCEED WITH VAN RIEBEECK STREET, TURN RIGHT INTO GREENSTONE SHOPPING CENTRE, BACK INTO EDENVALE ROAD THEN PROCEED LONGMEADOW BUSSINESS PARK (OFF-LOAD AND LOAD PASSENGERS AT EAST CIRCLE), TURN LEFT INTO MODDERFONTEIN ROAD, (R25), CURVE LEFT INTO JOHANNESBURG ROAD, PROCEEDING INTO CANRENARY STREET, LEFT HIGH STREET, LEFT AGAIN INTO BLOEMFONTEIN AVENUE, UP TO MODDERFONTEIN BUS AND TAXI TERMINUS.

RETURN JOURNEY: BACK INTO BLOEFONTEIN AVENUE, INTO GEORGE STREET, RIGHT INTO MODDERFONTEIN ROAD (R25) CIRCLE, INTO FOUNDERS VIEW BUSINESS INDUSTRY, BACK INTO MODDERFONTEIN ROAD (R25) INTO THE SAME ROUTE DESCRIBED ABOVE TO JOHANNESBURG.

7.1.1.7. JOHANNESBURG PARK CENTRAL TAXI RANK/JACK MINCER (Origin), FOURWAYS SHOPPING CENTRE MAIN TAXI RANK (Destination) - GPCOJATA0338(1001KS1001LE00051466)FROM JOHANNESBURG PARK CENTRAL TAXI RANK/ JACK MINCER, TURN LEFT INTO TWIST STREET, TURN RIGHT INTO CLAREDON PLACE, PROCEED TO LOUIS BOTHA AVENUE, TURN LEFT INTO HOUGHTON DRIVE, PROCEED TO JOE SLOVO DRIVE, INTO N1 NORTH , PROCEED TO BEN SCHOEMAN INTO ROODEPOORT HIGHWAY, TURN LEFT R511 WILLIAM NICOL DRIVE, TURN SLOWNS SHOPPING CENTER, BACK INTO WILLIAM NICOL, LEFT INTO KING FISCHER STREET, INTO DOUGLASDALE SHOPPING CENTRE, BACK INTO WILLIAM NICOL, TURN RIGHT INTO MONTE CASINO BULARVARD, INTO TAXI RANK AT MONTE CASINO (OFF-LOADING & PICK UP PASSENGERS), TURN LEFT INTO WITTENKOPEN ROAD, RIGHT INTO PINELOPE STREET, INTO FOURWAYS CROSSING SHOPPING CENTRE, LEFT INTO WILLIAM NICOL, INTO GRAIGAVON STREET, INTO FOURWAY SHOPPING CENTRE (OFF-LOADING PASSENGERS), PROCEED TO ROOS STREET, TURN RIGHT INTO URANIUM STREET, RIGHT INTO LONEHILL BULAVARD INTO LONHILLE SHOPPING CENTRE, INTO TAXI LOADING BAY,

RETURN JOURNEY:

TURN RIGHT INTO LONEHILLE BOULEVARD, TURN LEFT INTO MAIN ROAD LEFT INTO ZINNIA ROAD INTO CASTLE KAYALAMI. BACK INTO MAIN ROAD. TURN RIGHT INTO WITKOPPEN ROAD, RIGHT INTO WILLIAM NICOL, AND LEFT INTO GRAIGAVON INTO FOURWAYS TAXI RANK. BACK TO JOHANNESBURG USING THE SAME ROUTE.

7.1.1.8. JOHANNESBURG PARK CENTRAL TAXI RANK/JACK MINCER (Origin), JABULA MAIN TAXI RANK IN EDENVALE (Destination) - GPCOJATA0334(1001KS1001LB10051468)FROM JOHNNESBURG PARK CENTRAL TAXI RANK, TURN LEFT INTO TWIST STREET, TURN RIGHT INTO CLARENDON PLACE, PROCEED TO LOUIS BOTHA, TURN RIGHT INTO 7TH STR, LEFT INTO 9TH, RIGHT INTO 8TH AVENUE, PROCEED TO CLUB STR PROCEED INTO LINKSFIELD ROAD VIA GLENDOWER, INTO 8TH AVENUE, RIGHT INTO 4TH STREET, RIGHT INTO VAN RIEBECK AVENUE (OFF-LOAD AT EDENMALL RANK) BACK INTO VAN RIEBECK STREET (OFF-LOADING AT EASTLEIGH), BACK INTO EDENVALE ROAD, RIGHT INTO GREENSTONE SHOPPING CENTRE, BACK INTO EDENVALE ROAD INTO LONG MEADOW CIRCLE, BACK INTO EDENVALE ROAD, INTO VAN RIEBECK STREET, RIGHT INTO 7TH STREET, PROCEED INTO JABULA TAXI RANK IN EDENVALE.

RETURN: FROM 7TH STREET, TURN RIGHT INTO POTGIETER STREET, USING THE SAME ROUTE AS ABOVE IN REVERSE.

7.1.1.9. JOHANNESBURG JACK MINCER TAXI RANK (Origin), QUEENS (Parktown Estate) (Destination) -GPCOJATA0341(1001YI135KIH00058476)FROM JOHANNESBURG PARK CENTRAL / JACK MINCER TAXI RANK, LOAD, TURN RIGHT INTO TWIST STREET, TURN LEFT INTO CLARENDON PLACE, TURN LEFT INTO BOUNDARY ROAD, TURN LEFT INTO RIDGE ROAD, TURN RIGHT INTO YORK STREET, PROCEED INTO JUBILEE STREET, TURN RIGHT INTO QUEENS STREET, PROCEED TO JOHANNESBURG HOSPITAL TAXI RANK, DROP OFF AND LOAD.

RETURN ROUTE FROM JOHANNEBSURG HOSPITAL TAXI RANK, LOAD, TURN LEFT INTO JUBILEE STREET, PROCEED AND TURN LEFT INTO RIDGE ROAD, TURN RIGHT INTO BOUNDARY ROAD, TURN RIGHT INTO WILLIES ROAD, TURN LEFT INTO CLAIM STREET, TURN RIGHT INTO PLEIN STREET, PROCEED INTO JOHANNESBURG PARK CENTRAL TAXI RANK, DROP OFF AND LOAD. 1) AOGPGP0121547 2) RM LEFATA 6710055253080 6

New OL

3) P.O.BOX1394, WESTONARIA, WESTONARIA, 1780 Super Cab Transport Association

- 4) not available
- 6)

5) 1 x 22 (Seating)

Gazette Number: GPGWR283(NEW APPLICATIONS) (18 May 2017)

- 7.1.) Proposed List of Routes
- 7.1.1.) Minibus taxi-type service
- 7.1.1.1. CARLETONVILLE MAIN TAXI RANK (Origin), Maseru Bridge Taxi Rank(Ladybrand) (Destination) -GPWRDM(SCTA)1807(10000M7000VD10153177)FROM CARLTONVILLE TAXI RANK TURN RIHGT INTO ONYX DRIVE, TURN RIGHT INTO ANNAN ROAD, PROCEED INTO R500 TURN RIHGT INTO BREE STREET AT PARYS, PROCEED AND JOIN R59 TO TO VREEDEFORD AND JOIN VOORTREKER STREET, PROCEED AND JOIN R721 TO KROONSTAD, TURN LEFT INTO N1, OFF RAMP FROM N1 INTO R76 TO STEYNSRUS, PROCEED STRAIHGT AND TURN RIHGT INTO R720, PROCEED AND TURN LEFT INTO R708, PROCEED STRAIHGT AND TURN LEFT IN TO N5, JOIN VOORTREKER STREET IN SENEKAL OFF LOAD, TURN BACK TO N5, PROCEED AND TURN LEFT INTO R707, PROCEED STRAIHGT UNTIL MARQUARD DROP OFF, PROCEED AND TURN LEFT INTO R708 TO CLOCOLAN AND TURN RIHGT INTO EERSTE STRAAT SUID AND PROCEED UNTIL SHELL GARAGE DROP OFF, TURN LEFT TO EESTE STRAAT SUID, TURN RIHGT INTO R708, TURN RIHGT INTO R26, PROCEED STRAIHGT TO LADYBRAND AND TURN RIHGT TO JOUBERT STREET, TURN LEFT INTO R26, PROCEED STRAIHGT TO STRAIHGT INTO R26, PROCEED AND TURN LEFT INTO N8, PROCEED STRAIHGT INTO LADYBRAND RSA BORDER TAXI DROP OFF AND LOAD RETURN BACK THE SAME ROUTE TO CARLTONVILLE TAXI RANK.
- 7.1.1.2. WESTONARIA MAIN TAXI RANK (EDWARD STREET) (Origin), Maseru Bridge Taxi Rank(Ladybrand) (Destination) -GPWRDM(SCTA)1803(1001GU7000VD10153235)FROM WESTONARIA ENGEN GARAGE TEMPORARY ALLOCATED TAXI RANK LOAD, PROCEED INTO DA GAMA STREET, TURN LEFT INTO HARLEM STREET, TURN RIHGT INTO VAN RIEBEECK STREET, TURN LEFT INTO NEPTUNUS STREET, TURN RIGHT INTO R28, TURN RIHGT INTO N12, PROCEED STRAIHGT INTO R500,TURN RIHGT INTO BREE STREET AT PARYS, PROCEED AND JOIN R59 TO TO VREEDEFORD AND JOIN VOORTREKER STREET, PROCEED AND JOIN R721 TO KROONSTART, TURN LEFT INTO N1, OFF RAMP FROM N1 INTO R76 TO STEYNSRUS, PROCEED STRAIHGT AND TURN RIHGT INTO R720, PROCEED AND TURN LEFT INTO R708, PROCEED STRAIHGT AND TURN LEFT INTO N5, JOIN VOORTREKER STREET IN SENEKAL OFF LOAD, TURN BACK TO N5, PROCEED AND TURN LEFT INTO R707, PROCEED STRAIHGT UNTIL MARQUARD DROP OFF, PROCEED AND TURN LEFT INTO R708 TO CLOCOLAN AND TURN RIHGT INTO ERSTE STRAAT SUID AND PROCEED UNTIL SHELL GARAGE DROP OFF, TURN LEFT TO EESTE STRAAT SUID, TURN RIHGT INTO R708, TURN RIHGT INTO R26, PROCEED STRAIHGT TO LADYBRAND AND TURN RIHGT TO JOUBERT STREET, TURN LEFT INTO PIET RETIEF STREET DROP OFF, PROCEED STRAIHGT INTO R26, PROCEED AND TURN LEFT INTO PIET RETIEF STREET DROP OFF, PROCEED STRAIHGT INTO R26, PROCEED AND TURN LEFT INTO AND TURN RIHGT INTO R26, PROCEED STRAIHGT INTO AR26, PROCEED AND TURN RIHGT INTO R26, PROCEED STRAIHGT TO LADYBRAND AND TURN RIHGT TO JOUBERT STREET, TURN LEFT INTO PIET RETIEF STREET DROP OFF, PROCEED STRAIHGT INTO R26, PROCEED AND TURN LEFT INTO N8, PROCEED STRAIHGT INTO LADYBRAND RSA BORDER TAXI DROP OFF AND LOAD RETURN BACK THE SAME ROUTE TO WESTONAREA TAXI RANK.
- 7.1.1.3. CARLETONVILLE MAIN TAXI RANK (Origin), Maseru Bridge Taxi Rank(Ladybrand) (Destination) GPWRDM(SCTA) 1806(10000M7000VD10153239)FROM CARLTONVILLE TAXI RANK TURN RIHGT INTO ONYX DRIVE, TURN RIGHT INTO ANNAN ROAD, PROCEED INTO R500, TURN LEFT INTO N12 AND PROCEED STRAIHGT AND TURN RIHGT INTO R28 TO POORTJIE, PROCEED STRAIHGT AND OFF RAMP TO R57 TO VANDERBIJLPARK, PROCEED TO SASOLBURG, PROCEED TO HEILBRON, TURN LEFT INTO LANDMARK STREET, PROCEED AND JOIN R57 TO PIETRUS STYN, TURN RIHGT TO R707 TO LINDLEY, PROCEED PASS ARLINGTON, PRCOCEED UNTIL T JUNTION AND TURN RIHGT TO N5, PRCOEED STRAIHGT AND JOIN VOORTREKER STREET SENEKAL DROP OFF, TURN BACK AND JOIN N5, TURN RIHGT INTO R70, PROCEED TO ROSENDAL DROP OFF, PROCEED AND TURN RIHGT INTO R26, PROCEED AND TURN LEFT INTO END STREET, PROCEED STRAIHGT INTO FICKSBURG RSA BORDER TAXI RANK DROP OFF AND LOAD, RETURN BACK THE SAME ROUTE TO CARLTONVILLE TAXI RANK.
- 7.1.1.4. WESTONARIA MAIN TAXI RANK (DAVIES STREET) (Origin), Ficksburg NU (Setsoto Rural) (Destination) -GPWRDM(SCTA)18O1(1000VO7204V610153240)FROM WESTONARIA ENGEN GARAGE TEMPORARY ALLOCATED TAXI RANK LOAD, PROCEED INTO DA GAMA STREET, TURN LEFT INTO HARLEM STREET, TURN RIHGT INTO VAN RIEBEECK STREET, TURN LEFT INTO NEPTUNUS STREET, TURN RIGHT INTO R28 TO POORTJIE, PROCEED STRAIHGT INTO R553 GOLDEN HIHGWAY TURN LEFT INTO R28, PROCEED TO VEREENING AND JOIN BOY LOUW ROAD, PROCEED AND JOIN BEACONSFIELD AVENUE, TURN RIGHT INTO UNION STREET. PROCEED AND TURN LEFT INTO R82 PROCEED STRAIGHT UNTIL AT THE FOURWAY STOP TURN LEFT INTO R57 PROCEED STRAIGHT AND TURN LEFT INTO LANGMARK STREET, PROCEED STRAIGHT ALONG R57 TO PETRUS STYEN, PROCEED STRAIGHT ON R57, TURN RIHGT AT FOURWAY STOP INTO R26, PROCEED STRAIGHT TO BETHLEHEM AND JOIN HOSPITAL ROAD, PROCEED AND JOIN EEUFEES STREET, TURN RIGHT INTO KERK STREET, TURN RIGHT INTO CAMBRIDGE AND JOIN R26 PROCEED STRAIGHT AND TURN LEFT INTO RERK STREET, PROCEED AND JOIN ROBERTSONS STREET PROCEED STRAIGHT AND TURN LEFT INTO RIETZ STREET, PROCEED AND JOIN ROBERTSONS STREET PROCEED STRAIGHT INTO ROBERTONS STREET TEMPORARY ALLOCATED TAXI RANK IN FOURIESBURG DROP OFF, TURN RIGHT INTO DE-LA HAPPER STREET PROCEED STRAIGHT UNTIL FOURWAYS AND JOIN CALEDONSPOORT ROAD

PROCEED INTO CALEDONSPOORT RSA BORDER TEMPORARY ALLOCATED TAXI RANK DROP OFF AND LOAD, RETURN BACK THE SAME ROUTE TO WESTONARIA TAXI RANK.

- 7.1.1.5. WESTONARIA MAIN TAXI RANK (DAVIES STREET) (Origin), Maseru Bridge Taxi Rank(Ladybrand) (Destination) -GPWRDM(SCTA)18O4(1000VO7000VD10153242)FROM WESTONARIA ENGEN GARAGE TEMPORARY ALLOCATED TAXI RANK LOAD, PROCEED INTO DA GAMA STREET TURN LEFT INTO HARLEM STREET TURN RIGHT INTO VAN RIEBEECK STREET AT THE CIRCLE TURN LEFT INTO NEPTUNUS STREET TURN RIGHT INTO R28 TO POORTJIE, , PROCEED STRAIGHT UPTO R553 GOLDEN HIGHWAY. TURN RIHGT AT THE FOURWAY STOP, PROCEED STRAIGHT ON R553 GOLDEN HIGHWAY, AT THE FOURWAYS STOP TURN LEFT INTO R28 PROCEED STRAIGHT AND TURN RIGHT INTO MAREKA STREET TURN RIGHT INTO PULA GARAGE DROP OFF AND LOAD, RETURN BACK TO R28 (BOY LOUW ROAD) PROCEED AND JOIN BEACONSFIELD AVENUE, TURN RIGHT INTO UNION STREET, TURN LEFT INTO UNION STREET PROCEED AND TURN LEFT INTO R82 PROCEED STRAIGHT UNTIL AT THE FOURWAY STOP TURN LEFT INTO R57 PROCEED STRAIGHT AND TURN LEFT INTO LANGMARK STREET DROP OFF AND LOAD AT HEILBRON TAXI RANK, RETURN BACK INTO LANGMARK STREET PROCEED AND JOIN R57 PROCEED STRAIGHT ALONG R57 AT PETRUS STYEN DROP OFF AND LOAD, PROCEED STRAIGHT ON R57, TEMPORARY ALLOCATED TAXI RANK, PROCEED AND JOIN VILJOEN STREET, TURN LEFT INTO R26, PROCEED STRAIGHT AND JOIN HOSPITAL ROAD, PROCEED AND JOIN EEUFEES STREET, TURN RIGHT INTO KERK STREET, TURN RIGHT INTO CAMBRIDGE STREET TEMPORARY ALLOCATED TAXI RANK IN BETHTLEM DROP OFF AND LOAD, PROCEED ON CAMBRIDGE AND JOIN R26 PROCEED STRAIGHT AND TURN LEFT INTO RIETZ STREET, PROCEED AND JOIN ROBERTSONS STREET PROCEED STRAIGHT INTO ROBERTONS STREET TEMPORARY ALLOCATED TAXI RANK IN FOURIESBURG DROP OFF AND LOAD. TURN RIGHT INTO DE-LA HAPPER STREET PROCEED STRAIGHT UNTIL FOURWAYS AND JOIN CALEDONSPOORT ROAD PROCEED INTO CALEDONSPOORT RSA BORDER TEMPORARY ALLOCATED TAXI RANK DROP OFF AND LOAD. RETURN BACK THE SAME ROUTE UNTIL BETHLEM CAMBRIDGE STREET TEMPORARY ALLOCATED TAXI RANK, TURN RIGHT INTO COMMISSIONER STREET, RETURN BACK THE SAME ROUTE TO WESTONARIA TAXI RANK.
- 7.1.1.6. WESTONARIA MAIN TAXI RANK (DAVIES STREET) (Origin), Ficksburg Bridge Taxi Rank(Ficksburg) (Destination) -GPWRDM(SCTA)1802(1000V07000RB10153253)FROM WESTONARIA ENGEN GARAGE TEMPORARY ALLOCATED TAXI RANK LOAD, PROCEED INTO DA GAMA STREET, TURN LEFT INTO HARLEM STREET, TURN RIHGT INTO VAN RIEBEECK STREET, TURN LEFT INTO NEPTUNUS STREET, TURN RIGHT INTO R28 TO POORTJIE, PROCEED STRAIHGT INTO R553 GOLDEN HIHGWAY TURN LEFT INTO R28, PROCEED TO VEREENING AND JOIN BOY LOUW ROAD, PROCEED AND JOIN BEACONSFIELD AVENUE, TURN RIGHT INTO UNION STREET. PROCEED AND TURN LEFT INTO R82 PROCEED STRAIGHT UNTIL AT THE FOURWAY STOP TURN LEFT INTO R57 PROCEED STRAIGHT AND TURN LEFT INTO LANGMARK STREET IN HEILBRON, PROCEED STRAIGHT ALONG R57 TO PETRUS STYEN, TURN RIHGT TO R707 TO LINDLEY, PROCEED PASS ARLINGTON, PROCEED UNTIL T JUNTION AND TURN RIHGT TO N5, PROEED STRAIHGT AND JOIN VOORTREKER STREET SENEKAL DROP OFF, TURN BACK AND JOIN N5, TURN RIHGT INTO R70, PROCEED TO ROSENDAL DROP OFF, PROCEED AND TURN RIHGT INTO R26, PROCEED AND TURN LEFT INTO END STREET, PROCEED STRAIHGT INTO FICKSBURG BORDER TAXI RANK DROP OFF AND RETURN BACK THE SAME ROUTE TO WESTONARIA ENGEN GARAGE TEMPORARY ALLOCATED TAXI RANK.

´5	2) E.M. NDLOVU 6705110495080	GAUTENG, 177 TRANSPORT S	
 4) not available 6) 	New OL	5) 1 x 15 (Seating) Gazette Number:) GPGWR283(NEW APPLICATIONS) (18 May 2017)

- 7.1.) Proposed List of Routes
- 7.1.1.) Minibus taxi-type service
- 7.1.1.1. BEKKERSDAL MAIN TAXI RANK KHOMO-EA-HLABA (Origin), LIBANON MINE TAXI RANK (Destination) -GPWRDMGWTS0513(1001H51001GZ00050376)FROM BEKEKRSDAL MAIN RANK, LOAD, TURN LEFT INTO KHOMO-EA-HLABA STREET, PROCEED TO R28 ROAD,TURN LEFT INTO R28, TURN RIGHT INTO VANDERBIJL STREET, TURN LEFT AND PROCEED OVER THE RAIL-WAY CROSSING,THEN TURN RIGHT AND LEFT THEN PROCEED STRAIGHT AND TURN RIGHT INTO BRIDGES STREET, PROCEED STRAIGHT TO LIBANON MINE TAXI RANK, DROP OFF AND LOAD

RETURN USING SAME ROUTE BACK TO BEKKERSDAL

7.1.1.2. BEKKERSDAL MAIN TAXI RANK KHOMO-EA-HLABA (Origin), POORTJIE MAIN TAXI RANK (Destination) -GWRDMGWTS0539(1001H51001H000050377)FROM BEKKERSDAL KHOMO-EA-HLABA TAXI RANK, LOAD, TURN LEFT INTO KHOMO-EA-HLABA STREET, PROCEED AND TURN LEFT INTO R28, PROCEED PASS FOURWAY STOP (JHB-POTCH), PROCEED ON R28 AND ENTER POORTJIE MAIN TAXI RANK, DROP OFF AND LOAD AND BACK USING SAME ROUTE TO BEKKERSDAL VIA WESTONARIA

- 7.1.1.3. BEKKERSDAL MAIN TAXI RANK KHOMO-EA-HLABA (Origin), KLOOF MINE TAXI RANK (Destination) -GPWRDMGWTS0519(1001H51001GX00050378)FROM BEKKERSDAL MAIN RANK INTO KHOMO-EA-HLABA STREET, LOAD, TURN LEFT INTO R28, PROCEED PAST SIMUNYE SETTLEMENT INTO FOURWAY STOP, THEN TURN RIGHT INTO N12, PROCEED TILL PROTEA, DROP OFF AND LOAD ALONG THE ROAD, PROCEED TILL LIBANON PRIVATE ROAD, DROP OFF AND PICK UP ALONG THE ROAD, PROCEED AND TURN LEFT INTO GLENHARVIE PRIVATE ROAD, PROCEED AND TURN LEFT INTO BARNSKLOOF DRIVE, DROP OFF AND PICK UP NEXT TO TOTAL GARAGE, PROCEED AND DROP OFF ALONG THE ROAD TILL STOP SIGN, THEN TURN LEFT INTO WATERSKLOOF STREET, PROCEED PASSING FOUR-WAY STOP, TURN RIGHT INTO BLOMSKLOOF STREET, DROP OFF AND PICK UP AT SPAR, PROCEED AND TURN RIGHT INTO DEVILLIERS KLOOF STREET, DROP OFF AND PICK UP TILL T-JUNCTION, TURN LEFT INTO PROTEA STREET, PROCEED AND DROP OFF/PICK UP TILL PINE STREET AND RETURN THE SAME ROUTE, TURN LEFT INTO GLENHARVIE/KLOOF PRIVATE ROAD, PROCEED PASS KLOOF MINE OFFICES, DROP OFF AND PICK UP ALONG THE ROAD, PROCEED TO THREE WAY STOP AND TURN LEFT INTO KLOOF MINE TAXI RANK, DROP OFF AND LOAD AND BACK THE SAME ROUTE.
- 7.1.1.4. BEKKERSDAL MAIN TAXI RANK KHOMO-EA-HLABA (Origin), ELISBURG MINE TAXI RANK (Destination) -GPWRDMGWTS0518(1000141001GW00050379)FROM BEKKERSDAL MAIN RANK INTO KHOMO-EA-HLABA STREET, LOAD; PROCEED TO R28 ROAD, TURN LEFT INTO R28, THEN PROCEED STRAIGHT AND CROSS THE FOUR WAY STOP, DROP OFF AND PICK UP, THEN TURN RIGHT INTO A ROAD WHICH PASSES HILLSHAVEN, THEN TURN LEFT INTO A ROAD LEADING TOWARD THE MINE AND TURN LEFT INTO A PRIVATE MINE ROAD LEADING TO ELISBURG MINE RANK AND RETURN THE SAME ROUTE
- 7.1.1.5. BEKKERSDAL MAIN TAXI RANK KHOMO-EA-HLABA (Origin), POORTJIE MAIN TAXI RANK (Destination) -GPWRDMGWTS0516(1000141001H000050380)FROM BEKKERSDAL MAIN RANK KHOMO-EA-HLABA STREET, LOAD, TURN LEFT INTO R28, PROCEED PAST SIMUNYE SETTLEMENT, PROCEED PASS FOUR WAY STOP, PROCEED ALONG R28 TO ENGEN GARAGE, DROP OFF AND PICK UP, THEN PROCEED STRAIGHT ALONG A ROAD LEADING TO VEREENIGING THEN TURN LEFT INTO A ROAD LEADING TO POORTJIE TAXI RANK, DROP OFF AND LOAD AND RETURN THE SAME ROUTE.
- 7.1.1.6. WESTONARIA MAIN TAXI RANK (DAVIES STREET) (Origin), WESTERN AREAS MINE MAIN TAXI RANK (Destination) - GPWRDMGWTS0508(1000141001GV00050381)FROM WESTONARIA DAVIES STREET RANK, LOAD, PROCEED INTO PRESIDENT STREET, PROCEED INTO VAN RIEBECK STREET, PROCEED INTO NEPTUNUS STREET, THEN TURN RIGHT INTO R28, PROCEED AND TURN LEFT INTO N12, THEN TURN RIGHT INTO A PRIVATE ROAD LEADING STRAIGHT TO WESTERN AREAS MINE TAXI RANK, DROP OFF AND LOAD AND RETURN THE SAME ROUTE.
- 7.1.1.7. BEKKERSDAL MAIN TAXI RANK KHOMO-EA-HLABA (Origin), LEEUDOORN MINE TAXI RANK (Destination) -GPWRDMGWTS0533(1000141001GY00050382)FROM BEKKERSDAL MAIN RANK, LOAD, TURN LEFT INTO KHOMO-EA-HLABA STREET, PROCEED AND TURN LEFT INTO R28, THEN TURN RIGHT INTO N12, TURN LEFT INTO PRIVATE ROAD PASSING GLENHARVIE, THEN TURN RIGHT INTO LEEUDORN MINE TAXI RANK, DROP OFF AND LOAD. AND RETURN SAME ROUTE
- 7.1.1.8. BEKKERSDAL MAIN TAXI RANK KHOMO-EA-HLABA (Origin), LIBANON MINE TAXI RANK (Destination) -GPWRDMGWTS0534(1000141001GZ00050383)FROM BEKEKRSDAL MAIN RANK, LOAD, TURN LEFT INTO KHOMO-EA-HLABA STREET, PROCEED AND TURN LEFT INTO R28, TURN RIGHT INTO VANDERBIJL STREET, TURN LEFT AND PROCEED OVER RAILWAY LINE, TURN RIGHT INTO BRIDGES STREET, THEN PROCEED STRAIGHT TO LIBANON MINE TAXI RANK, DROP OFF AND LOAD RETURN USING SAME ROUTE BACK TO BEKKERSDAL
- 7.1.1.9. BEKKERSDAL MAIN TAXI RANK KHOMO-EA-HLABA (Origin), KLOOF MINE TAXI RANK (Destination) -GWRDMGWTS0536(1000141001GX00050384)FROM BEKKERSDAL MAIN RANK, LOAD, TURN LEFT INTO KHOMO-EA-HLABA STREET, PROCEED AND TURN LEFT INTO R28, TURN RIGHT INTO N12, THEN TURN LEFT INTO ROAD PASSING GLENHARVIE, THEN TURN LEFT INTO PRIVATE ROAD LEADING STRAIGHT TO KLOOF MINE TAXI RANK, DROP OFF AND LOAD AND RETURN BACK SAME ROUTE
- 7.1.1.1 BEKKERSDAL MAIN TAXI RANK KHOMO-EA-HLABA (Origin), CARLETONVILLE MAIN TAXI RANK (Destination) -GPWRDMGWTS0535(10001410000M10050385)FROM BEKKERSDAL MAIN RANK, LOAD, TURN LEFT INTO KHOMO-EA-HLABA STREET, PROCEED AND TURN LEFT INTO R28, PROCEED TILL FOUR-WAY STOP (JHB-POTCH), TURN RIGHT INTO N12 WEST, PROCEED AND TURN RIGHT INTO R501, PROCEED UNTIL FOUR-WAY STOP, TURN RIGHT INTO ADNEW STREET, PROCEED OVER RAILWAY LINE INTO AGATE STREET, PROCEED ACROSS ANNAN ROAD, PROCEED INTO ONXY AVENUE, THEN TURN LEFT INTO CARLETONVILLE

TAXI RANK, DROP OFF AND LOAD AND BACK THE SAME ROUTE

- 7.1.1.1 BEKKERSDAL MAIN TAXI RANK KHOMO-EA-HLABA (Origin), ELISBURG MINE TAXI RANK (Destination) -GPWRDMGWTS0537(1000141001GW00050386)FROM BEKKERSDAL MAIN RANK, LOAD, TURN LEFT INTO KHOMO-EA-HLABA STREET, PROCEED AND TURN LEFT INTO R28,TURN RIGHT INTO N12, PROCEED STRAIGHT UNTIL TURNING RIGHT INTO ROAD PASSING HILLSHAVEN, TURN LEFT INTO ROAD LEADING TO ELISBURG MINE TAXI RANK, DROP OFF AND LOAD AND RETURN BACK TO BEKKERSDAL PASS WESTONARIA
- 7.1.1.1 BEKKERSDAL MAIN TAXI RANK KHOMO-EA-HLABA (Origin), VENTERSPOST AND TOWNSHIP PICK UP POINT NEXT TO POST OFFICE (Destination) - GPWRDMGWTS0532(1000141001H100050387)FROM BEKKERSDAL MAIN RANK, LOAD, TURN LEFT INTO KHOMO-EA-HLABA STREET, PROCEED STRAIGHT AND PASS THE R28, TURN RIGHT INTO A ROAD LEADING TO VENTERSPOST, PROCEED AND DROP OFF AT STOP SIGN, TURN RIGHT INTO VENTERSPOST PRIVATE ROAD, PROCEED AND ENTER VENTERSPOST TOWNSHIP TEMPORARY TAXI RANK NEXT TO POST OFFICE, DROP OFF AND LOAD. RETURN BACK THE SAME ROUTE
- 7.1.1.1 BEKKERSDAL MAIN TAXI RANK KHOMO-EA-HLABA (Origin), LERATON HOSPITAL TAXI RANK (Destination) -GPWRDMGWTS0531(1000141001H910050388)FROM BEKKERSDAL MAIN RANK, LOAD, TURN LEFT INTO KHOMO-EA-HLABA STREET, TURN LEFT INTO PANYA-PANYA STREET, PROCEED TO THE NORTH WEST EXIT, TURN RIGHT INTO THE ROAD BETWEEN R28 & R558, THEN STRAIGHT AND TURN LEFT INTO R559. THEN STRAIGHT AND PASS A FOURWAY STOP, AND LEFT INTO LERATONG HOSPITAL MAIN TAXI RANK, DROP OFF AND LOAD. AND RETURN SAME ROUTE
- 7.1.1.1 BEKKERSDAL MAIN TAXI RANK KHOMO-EA-HLABA (Origin), COOKE 1, 2,3 & DOORNKOP MINE TAXI RANK (Destination) - GPWRDMGWTS0530(1000141001HA10050389)FROM BEKKERSDAL MAIN RANK, LOAD, TURN LEFT INTO KHOMO-EA-HLABA STREET, TURN LEFT INTO PANYA-PANYA STREET, THEN PROCEED TOWARDS THE NORTH-WEST, EXIT INTO THE ROAD BETWEEN R28 & R559, THEN TURN RIGHT INTO COOKE 2 MINE RANK, DROP OFF AND LOAD, PROCEED TO COOKE 3 MINE RANK, DROP OFF AND LOAD,PROCEED TO COOKE 1 MINE RANK, DROP OFF AND LOAD,RETURN BACK TO R559, PROCEED AND TURN LEFT INTO R558, PROCEED AND RETURN THE SAME ROUTE TO BEKKERSDAL
- 7.1.1.1 BEKKERSDAL MAIN TAXI RANK KHOMO-EA-HLABA (Origin), LENASIA & BARA MAIN TAXI RANK (STATRADE ROUTE MALL) (Destination) - GPWRDMGWTS0521(1000141001H200050390)FROM BEKKERSDAL MAIN RANK, RIGHT INTO KHOMO-EA-HLABA STREET, LOAD, THEN TURN LEFT INTO R28, THEN TURN LEFT INTO N12 LEADING TO JOHANNESBURG, THEN TURN RIGHT INTO R558 LEADING TO LENASIA, THEN TURN LEFT AND PROCEED OVER THE RAILWAY CROSSING, PROCEED TO MAIN RANK TRADE ROUTE MALL, DROP OFF, THEN BACK TO N12 LEADING TO JOHANNESBURG, THEN TURN LEFT INTO OLD POTCHEFSTROOM ROAD, STRAIGHT, PASS PROTEA GARDENS MALL, DROP OFF, PROCEED TO MOROKA POLICE STATION, DROP OFF ALONG THE ROAD, PROCEED TO PIMVILLE, DROP OFF, PROCEED TO BARAGWANATH TAXI RANK, DROP OFF AND LOAD AND RETURN THE SAME ROUTE.
- 7.1.1.1 BEKKERSDAL MAIN TAXI RANK KHOMO-EA-HLABA (Origin), WESTERN AREAS MINE MAIN TAXI RANK (Destination) - GPWRDMGWTS0517(1000141001GV00050391)FROM BEKKERSDAL MAIN RANK KHOMO-EA-HLABA STREET, LOAD,TURN LEFT INTO R28 PROCEED, PROCEED PAST SIMUNYE SETTLEMENT, PROCEED TO FOUR WAY STOP, DROP OFF AND LOAD THEN TURN LEFT INTO N12, THEN TURN RIGHT INTO A PRIVATE ROAD LEADING STRAIGHT TO WESTERN AREAS MINE TAXI RANK, DROP OFF AND LOAD AND RETURN THE SAME ROUTE
- 7.1.1.1 BEKKERSDAL MAIN TAXI RANK KHOMO-EA-HLABA (Origin), WESTONARIA MAIN TAXI RANK (EDWARD STREET) (Destination) - GPWRDMGWTS0505(1000141001GU00050392)FROM BEKKERSDAL MAIN TAXI RANK, LOAD, TURN RIGHT INTO KHOMO-EA-HLABA STREET, PROCEED AND TURN LEFT INTO R28, PROCEED AND TURN RIGHT INTO VAN DER BEIJL STREET. DROP OFF AND PICK UP, PROCEED TO GRINAKER, DROP OFF AND PICK UP, THEN TURN LEFT TO RAILWAY CROSSING, THEN TURN RIGHT INTO INDUSTRIAL AREA INTO DARFCALL STREET, PROCEED AND TURN LEFT INTO EDWARD AVENUE, PROCEED AND TURN RIGHT INTO THE WESTONARIA EDWARD STREET TAXI RANK. DROP OFF AND LOAD.

RETURN THE SAM EROUTE

ALTERNATIVELY: FROM R28, DROP OFF AT REAKAGA ROAD, PROCEED AND TURN BACK INTO EDWARD STREET, PROCEED ON EDWARD AND DROP OFF ALONG THE ROAD, PROCEED UNTIL YOU EBTER THE WESTONARION EDWARD STREET TAXI RANK

RETURN: TURN RIGHT INTO FORBES STREET, TURN LEFT INTO BOTHA STREET, TURN RIGHT INTO EDWARD STREET, AND PROCEED THROUGH THE SAME ROUTE TO BEKKERSDAL MAIN TAXI RANK.

- 7.1.1.1 BEKKERSDAL MAIN TAXI RANK KHOMO-EA-HLABA (Origin), CARLETONVILLE MAIN TAXI RANK (Destination) -GPWRDMGWTS0529(10001410000M10050393)FROM BEKKERSDAL TAXI RANK ON KHOMO-EA-HLABA STREET, LOAD, TURN LEFT INTO R28, PROCEED PAST SIMUNYE SETTLEMENT UNTIL FOURWAY STOP (JOHANNESBURG-POTCHEFSTROOM). TURN RIGHT INTO N12 WEST, PROCEED AND TURN RIGHT INTO R501, PROCEED TO COROBRICK, DROP OFF, PROCEED TO EAST-DRIEFONTEIN ROAD, DROP OFF, PROCEED TO WEST-DRIEFONTEIN ROAD, DROP OFF, PROCEED TO FOURWAY STOP, TURN RIGHT INTO AGNEW ROAD, PROCEED OVER RAILWAY LINE INTO AGATE STREET, PROCEED PASS ANNAN ROAD, THEN TURN INTO ONXY AVENUE, AND THEN TURN LEFT INTO CARLETONVILLE TAXI RANK, DROP OFF AND LOAD AND BACK THE SAME ROUTE
- 7.1.1.1 BEKKERSDAL MAIN TAXI RANK KHOMO-EA-HLABA (Origin), JOHANNESBURG WANDERES MAIN RANK (Destination) - GPWRDMGWTS0524(1000141001H600050394)FROM BEKKERSDAL TAXI RANK, LOAD, PROCEED INTO KHOMO-EA-HLABA STREET, PROCEED PASS BEKKERSDAL WEST CLINIC UNTIL STOP SIGN, TURN RIGHT INTO R28. AT THE FOUR-WAY STOP, TURN LEFT INTO N12, PROCEED PASS ZUURBEKOM GARAGE, DROP OFF AND PICK UP, PROCEED TO LENZ N12 ROBOT, DROP OFF ALONG THE ROAD, PROCEED PASS THE SOWETO TURN-OFF, PROCEED ON N12, TURN LEFT INTO M2 EAST AND THEN TURN INTO RISSIK STREET. TURN RIGHT INTO BREE STREET AND THEN TURN LEFT INTO WANDERERS STREET, PROCEED AND ENTER WANDERES TAXI RANK. DROP OFF AND LOAD AND BACK THE SAME ROUTE.
- 7.1.1.2 BEKKERSDAL MAIN TAXI RANK KHOMO-EA-HLABA (Origin), MACHAENENG TAXI RANK (Destination) -GPWRDMGWTS0547(1000141001H800050395)FROM BEKKERSDAL TAXI RANK, LOAD, TURN LEFT INTO KHOMO-EA-HLABA STREET, PROCEED AND TURN LEFT INTO R28 TO VEREENIGING, PROCEED AND PASS THE JHB-POTCH FOUR-WAY STOP. PROCEED ON R28 AND TURN LEFT INTO GOLDEN HIGHWAY, AND TURN RIGHT INTO EVATON. COLLECT HAWKERS FROM THE FOLLOWING ADDRESS – 293 AVENDAL RD, 276 BATES ROAD, 293 WEST ROAD, 380 AVONDAL ROAD, 277 AVONDAL RD BACK THE SAME ROUTE
- 7.1.1.2 WESTONARIA MAIN TAXI RANK (FORGES STREET) (Origin), RANDFONTEIN STATION MAIN TAXI RANK (Destination) - GPWRDMGWTS0501(1001GT1001G110050397)FROM WESTONARIA FORBES STREET MAIN TAXI RANK, LOAD, PROCEED INTO FORBES STREET, PROCEED INTO BOTHA STREET, PROCEED TO EDWARD STREET, PROCEED INTO R28, DROP-OFF AND LOAD NEXT TO SEGAETSHO ROAD, PROCEED TO NGQONYELA STREET, DROP -OFF AND PICK UP, PROCEED TO FOUR WAYS STOP, DROP OFF, PROCEED TO RANDFONTEIN MAIN REEF ROAD AND THEN TURN LEFT INTO TWEEDE STREET, TURN RIGHT INTO VILLAGE STREET, DROP OFF, PROCEED TO SUTHERLAND STREET, TURN RIGHT INTO RANDFONTEIN STATION MAIN TAXI RANK, DROP OFF AND LOAD. RETURN THE SAME ROUTE
- 7.1.1.2 BEKKERSDAL MAIN TAXI RANK KHOMO-EA-HLABA (Origin), RANDFONTEIN STATION MAIN TAXI RANK (Destination) - GPWRDMGWTS0525(1000141001G110050398)FROM KHOMO-EA-HLABA STREET, LOAD, TURN RIGHT INTO R28 TO RANDFONTEIN, PROCEED TO PELZVALLEY ROAD, DROP OFF AND PICK UP ALONG THE ROAD, PROCEED TO SEGAETSHO ROAD, DROP OFF AND PICK UP, PROCEED TO NGQONYELA STREET, DROP OFF AND PICK UP, PROCEED TO FOUR WAY STOP, DROP OFF, PROCEED TO RANDFONTEIN MAIN REEF ROAD, TURN LEFT INTO TWEEDE STREET, AND TURN RIGHT INTO VILLAGE STREET, DROP OFF, PROCEED TO SUTHERLAND STREET, TURN LEFT AND ENTER RANDFONTEIN STATION MAIN TAXI RANK, DROP OFF AND LOAD AND RETURN SAME ROUTE.
- 7.1.1.2 WESTONARIA MAIN TAXI RANK (DAVIES STREET) (Origin), LEEUDOORN MINE TAXI RANK (Destination) -GPWRDMGWTS0512(1000VO1001GY00050399)FROM WESTONARIA DAVIES STREET MAIN RANK, LOAD, TURN LEFT INTO PRESIDENT STEIN STREET, PROCEED AND TURN RIGHT INTO VAN BIEBEEK STREET, TURN RIGHT INTO JAN BLIGNAUT ROAD, PROCEED AND JOIN N12 LEADING TO POTCEFSTROOM, THEN TURN LEFT INTO A PRIVATE ROAD, DROP OFF AND LOAD, PROCEED PASS GLENHARVIE, THEN TURN RIGHT INTO A PRIVATE ROAD LEADING TO LEEUDORN MINE TAXI RANK, DROP OFF AND LOAD AND RETURN THE SAME ROUTE
- 7.1.1.2 WESTONARIA MAIN TAXI RANK (DAVIES STREET) (Origin), POORTJIE MAIN TAXI RANK (Destination) -GPWRDMGWTS0515(1000VO1001H000050400)FROM WESTONARIA DAVIES STREET RANK, LOAD, PROCEED INTO PRESIDENT STREET, PROCEED INTO NEPTUNUS STREET, THEN TURN RIGHT INTO R28, PROCEED PASS FOUR WAY STOP, ALONG R28 DROP OFF, PROCEED TO ENGEN GARAGE DROP OFF AND PICK UP, PROCEED TO JACHFONTEIN, DROP OFF AND PICK UP, PROCEED AND TURN LEFT INTO A ROAD LEADING TO POORTJIE MAIN RANK, DROP OFF AND LOAD AND RETURN THE SAME ROUTE
- 7.1.1.2 BEKKERSDAL MAIN TAXI RANK KHOMO-EA-HLABA (Origin), WESTERN AREAS MINE MAIN TAXI RANK (Destination) GPWRDMGWTS0538(1000VO1001GV00050401)FROM BEKKERSDAL MAIN TAXI RANK, LOAD, TURN

LEFT INTO KHOMO-EA-HLABA STREET, TURN LEFT INTO R28, PROCEED PAST SIMUNYE SETTLEMENT, TURN LEFT INTO N12, THEN TURN RIGHT INTO PRIVATE ROAD LEADING TO WESTERN AREAS MINE TAXI RANK, DROP OFF AND LOAD. AND RETURN THE SAME ROUTE

- 7.1.1.2 WESTONARIA MAIN TAXI RANK (DAVIES STREET) (Origin), ELISBURG MINE TAXI RANK (Destination) -GPWRDMGWTS0509(1000VO1001GW00050402)FROM WESTONARIA DAVIES STREET RANK, LOAD, PROCEED INTO PRESIDENT STREET, PROCEED INTO VAN RIEBEECK STREET, PROCEED INTO NEPTUNUS STREET, THEN TURN RIGHT INTO R28, PROCEED PASS FOUR WAY STOP, DROP OFF AND PICK UP ALONG R28, PROCEED INTO R28 ROAD LEADING TO VEREENIGING, THEN TURN RIGHT INTO A PRIVATE ROAD PASSING HILLSHAVEN, DROP OFF AND PICK UP, THEN PROCEED INTO D1520 ROAD, TURN LEFT INTO A PRIVATE ROAD LEADING TO ELISBURG MINE TAXI RANK. DROP OFF AND LOAD AND RETURN THE SAME ROUTE.
- 7.1.1.2 WESTONARIA MAIN TAXI RANK (DAVIES STREET) (Origin), LENASIA & BARA STATION MAIN TAXI RANK (TRADE ROUTE MALL) (Destination) GPWRDMGWTS0522(1000VO1001H300050403)FROM WESTONARIA DAVIES STREET RANK, LOAD, PROCEED INTO PRESIDENT STREET, PROCEED INTO VAN RIEBEECK STREET, PROCEED INTO NEPUTUNUS STREET, TURN RIGHT INTO R28, THEN LEFT INTO N12, PROCEED TO ZUURBEKOM GARAGE, DROP OFF AND LOAD, PROCEED INTO R558, LEADING TO LENASIA, PROCEED OVER THE RAILWAY CROSSING, PROCEED TO TRADE ROUTE MALL MAIN RANK, DROP OFF BACK, RETURN BACK TO N12 LEADING TO JOHANNESBURG, THEN TURN LEFT INTO OLD POTCHEFSTROOM ROAD, PROCEED TO PROTEA GARDEN MALL, DROP OFF, PROCEED TO MOROKA POLICE STATION, DROP OFF ALONG THE ROAD, PROCEED TO PIMVILLE, DROP OFF ALONG THE ROAD , PROCEED TO BARAGWANATH TAXI RANK, DROP OFF AND LOAD.

AND RETURN THE SAME ROUTE

- 7.1.1.2 WESTONARIA MAIN TAXI RANK (DAVIES STREET) (Origin), KLOOF MINE TAXI RANK (Destination) -GPWRDMGWTS0510(1000VO1001GX00050404)FROM WESTONARIA DAVIES STREET TAXI RANK, LOAD, TURN LEFT INTO PRESIDENT STYN STREET, TURN RIGHT INTO VAN RIEBEECK STREET, TURN RIGHT INTO JAN BLIGNAUT STREET, THEN TURN RIGHT INTO N12 LEADING TO POTCHEFSTROOM, THEN TURN LEFT INTO A PRIVATE ROAD, DROP OFF AND PICK UP, TURN LEFT INTO BURNSKLOOF DRIVE, DROP OFF NEXT TO TOTAL GARAGE, PROCEED AND TURN LEFT INTO WATERKLOOF STREET, PROCEED PASS FOURWAY STOP, TURN RIGHT INTO BLOMSKLOOF DRIVE, PROCEED AND DROP OFF AND PICK UP AT SPAR, PROCEED AND TURN RIGHT INTO DE VILLIERSKLOOF STREET, DROP OFF, PROCEED AND TURN LEFT INTO BLOP OFF, TURN BACK AT PINE STREET AND RETURN ALONG PROTEA AVENUE, TURN LEFT INTO GLENHARVIE ROAD, PROCEED PASS KLOOF MINE MAIN OFFICES, PROCEED AND TURN LEFT INTO HE KLOOF OLD POST OFFICES, PROCEED AND TURN RIGHT INTO THE MINE MAIN GATE, PROCEED INTO THE MINE TAXI RANK, DROP OFF AND LOAD.RETURN THE SAME ROUTE
- 7.1.1.2 WESTONARIA MAIN TAXI RANK (EDWARD STREET) (Origin), COOKE 3 MINE TAXI RANK (Destination) -GPWRDMGWTS0527(1001GU1001HB10050405)FROM WESTONARIA EDWARD STREET MAIN TAXI RANK, LOAD, TURN RIGHT FORBES STREET, PROCEED AND TURN LEFT INTO VAN REEBIEK STREET, TURN LEFT INTO NEPTUNUS STREET, TURN RIGHT INTO R28, TURN LEFT INTO N12, PROCEED PASS SIMUNYE EXT 4, TURN LEFT INTO COOK SECTION PRIVATE RD, PROCEED ACROSS RAILWAY LINE, PROCEED AND ENTER COOK 3 MINE TAXI RANK, DROP OFF AND LOAD. RETURN THE SAME ROUTE
- 7.1.1.3 WESTONARIA MAIN TAXI RANK (DAVIES STREET) (Origin), VENTERSPOST AND TOWNSHIP PICK UP POINT NEXT TO POST OFFICE (Destination) - GPWRDMGWTS0520(1001GU1001H100050406)FROM WESTONARIA FORBES RANK, LOAD, TURN LEFT INTO FORBES STREET, THEN LEFT INTO CONDRINGTON STREET, THEN RIGHT OVER THE RAILWAY CROSSING, PROCEED AND TURN LEFT INTO VANDERBIJL STREET, PROCEED STRAIGHT TO VENTERPOST MINE, DROP OFF AND LOAD, THEN PROCEED TO VENTERPOST TOWNSHIP, DROP OFF AND LOAD. AND RETURN THE SAME ROUTE.
- 7.1.1.3 WESTONARIA MAIN TAXI RANK (DAVIES STREET) (Origin), RANDFONTEIN STATION MAIN TAXI RANK (Destination) - GPWRDMGWTS0526(1001GT1001G110050407)FROM FORBES STREET TAXI RANK, LOAD, PROCEED INTO FORBES STREET, PROCEED INTO BOTHA STREET, PROCEED UP TO EDWARDS STREET, TURN RIGHT INTO R28, PROCEED TO PEZVALLEY ROAD, DROP OFF, PROCEED TO SEGAETSHO ROAD DROP OFF, PROCEED TO NGQONYELA STREET, DROP OFF, PROCEED TO FOUR-WAY STOP, DROP OFF, PROCEED TO MAIN REEF ROAD IN RANDFONTEIN, TURN LEFT INTO TWEEDE STREET, TURN RIGHT INTO VILLAGE STREET, DROP OFF, PROCEED TO SUTHERLAND STREET, TURN LEFT INTO RANDFONTEIN STATION TAXI RANK, DROP OFF AND LOAD AND RETURN THE SAME ROUTE.
- 7.1.1.3 BEKKERSDAL MAIN TAXI RANK KHOMO-EA-HLABA (Origin), LEEUDOORN MINE TAXI RANK (Destination) -

GPWRDMGWTS0511(1001H51001GY00051613)FROM BEKKERSDAL MAIN TAXI RANK, LOAD, TURN RIGHT INTO KHOMO-EA-HLABA STREET, PROCEED TO R28 ROAD, TURN LEFT INTO R28, THEN TURN RIGHT INTO N12, LEADING TO POTCHEFSTROOM, THEN TURN LEFT INTO A PRIVATE ROAD, DROP OFF AND LOAD, PROCEED PASS GLENHARVIE, THEN TURN RIGHT INTO A PRIVATE ROAD LEADING TO LEEUDORN MINE TAXI RANK DROP OFF AND LOAD AND RETURN THE SAME ROUTE.

- 7.1.1.3 WESTONARIA MAIN TAXI RANK (DAVIES STREET) (Origin), LIBANON MINE TAXI RANK (Destination) -GPWRDMGWTS0514(1000VO1001GZ00051614)FROM WESTONARIA DAVIES STREET TAXI RANK, LOAD, TURN LEFT INTO PRESIDENT STYN STREET, TURN RIGHT INTO BOTHA STREET WHICH JOINS BRIDGES STREET, THEN PROCEED STRAIGHT TO LIBANON MINE TAXI RANK. DROP OFF AND LOAD. AND RETURN THE SAME ROUTE
- 7.1.1.3 WESTONARIA MAIN TAXI RANK (DAVIES STREET) (Origin), CARLETONVILLE MAIN TAXI RANK (Destination) -GPWRDMGWTS0528(1000VO10000M10051617)FROM DAVIES STREET TAXI RANK, LOAD, PROCEED INTO ALLEN STREET, TURN RIGHT INTO BOTHA STREET, TURN LEFT INTO LIBANON GOLD MINE PRIVATE ROAD, THEN TURN RIGHT INTO N12 (JOHANNESBURG-POTCHEFSTROOM ROAD), THEN TURN RIGHT INTO R501, PROCEED PASS COROBRICK, DROP OFF, PROCEED TO EAST-DRIEFONTEIN ROAD, DROP OFF, PROCEED TO WEST-DRIEFONTEIN ROAD, DROP OFF, PROCEED TO FOUR WAY STOP, TURN INTO AGNEW STREET, PROCEED OVER RAILWAY LINE INTO AGATE STREET,PROCEED PASS ANNAN ROAD, THEN TURN INTO ONYX AVENUE, THEN TURN LEFT INTO CARLETONVILLE TAXI RANK, DROP OFF AND LOAD. AND BACK SAME ROUTE.

	1) AOGPGP0121786	2) NJ MUNWANA 6801026924089	3)	1643 MZAMOM	JHLE STREET, SIMUNYE,
	0			WESTONARIA,	1779 GREATER WESTONARIA
				TRANSPORT S	ERVICES
	not available	New OL	5)	1 x 15 (Seating)	
(6)		Ga	azette Number:	GPGWR283(NEW APPLICATIONS) (18 May 2017)

7.1.) Proposed List of Routes

7.1.1.) Minibus taxi-type service

7.1.1.1. BEKKERSDAL MAIN TAXI RANK KHOMO-EA-HLABA (Origin), LIBANON MINE TAXI RANK (Destination) -GPWRDMGWTS0513(1001H51001GZ00050376)FROM BEKEKRSDAL MAIN RANK, LOAD, TURN LEFT INTO KHOMO-EA-HLABA STREET, PROCEED TO R28 ROAD,TURN LEFT INTO R28, TURN RIGHT INTO VANDERBIJL STREET, TURN LEFT AND PROCEED OVER THE RAIL-WAY CROSSING,THEN TURN RIGHT AND LEFT THEN PROCEED STRAIGHT AND TURN RIGHT INTO BRIDGES STREET, PROCEED STRAIGHT TO LIBANON MINE TAXI RANK, DROP OFF AND LOAD RETURN USING SAME ROUTE BACK TO BEKKERSDAL

- 7.1.1.2. BEKKERSDAL MAIN TAXI RANK KHOMO-EA-HLABA (Origin), POORTJIE MAIN TAXI RANK (Destination) -GWRDMGWTS0539(1001H51001H000050377)FROM BEKKERSDAL KHOMO-EA-HLABA TAXI RANK, LOAD, TURN LEFT INTO KHOMO-EA-HLABA STREET, PROCEED AND TURN LEFT INTO R28, PROCEED PASS FOURWAY STOP (JHB-POTCH), PROCEED ON R28 AND ENTER POORTJIE MAIN TAXI RANK, DROP OFF AND LOAD AND BACK USING SAME ROUTE TO BEKKERSDAL VIA WESTONARIA
- 7.1.1.3. BEKKERSDAL MAIN TAXI RANK KHOMO-EA-HLABA (Origin), KLOOF MINE TAXI RANK (Destination) -GPWRDMGWTS0519(1001H51001GX00050378)FROM BEKKERSDAL MAIN RANK INTO KHOMO-EA-HLABA STREET, LOAD, TURN LEFT INTO R28, PROCEED PAST SIMUNYE SETTLEMENT INTO FOURWAY STOP, THEN TURN RIGHT INTO N12, PROCEED TILL PROTEA, DROP OFF AND LOAD ALONG THE ROAD, PROCEED TILL LIBANON PRIVATE ROAD, DROP OFF AND PICK UP ALONG THE ROAD, PROCEED AND TURN LEFT INTO GLENHARVIE PRIVATE ROAD, PROCEED AND TURN LEFT INTO BARNSKLOOF DRIVE, DROP OFF AND PICK UP NEXT TO TOTAL GARAGE, PROCEED AND TURN LEFT INTO BARNSKLOOF DRIVE, DROP OFF AND PICK UP NEXT TO TOTAL GARAGE, PROCEED AND DROP OFF ALONG THE ROAD TILL STOP SIGN, THEN TURN LEFT INTO WATERSKLOOF STREET, PROCEED PASSING FOUR-WAY STOP, TURN RIGHT INTO BLOMSKLOOF STREET, DROP OFF AND PICK UP AT SPAR, PROCEED AND TURN RIGHT INTO DEVILLIERS KLOOF STREET, DROP OFF AND PICK UP AT SPAR, PROCEED AND TURN RIGHT INTO DEVILLIERS KLOOF STREET, DROP OFF AND PICK UP TILL T-JUNCTION, TURN LEFT INTO PROTEA STREET, PROCEED AND DROP OFF/PICK UP TILL PINE STREET AND RETURN THE SAME ROUTE, TURN LEFT INTO GLENHARVIE/KLOOF PRIVATE ROAD, PROCEED PASS KLOOF MINE OFFICES, DROP OFF AND PICK UP ALONG THE ROAD, PROCEED TO THREE WAY STOP AND TURN LEFT INTO KLOOF MINE TAXI RANK, DROP OFF AND LOAD AND BACK THE SAME ROUTE.
- 7.1.1.4. BEKKERSDAL MAIN TAXI RANK KHOMO-EA-HLABA (Origin), ELISBURG MINE TAXI RANK (Destination) -GPWRDMGWTS0518(1000141001GW00050379)FROM BEKKERSDAL MAIN RANK INTO KHOMO-EA-HLABA STREET, LOAD; PROCEED TO R28 ROAD, TURN LEFT INTO R28, THEN PROCEED STRAIGHT AND CROSS THE

FOUR WAY STOP, DROP OFF AND PICK UP, THEN TURN RIGHT INTO A ROAD WHICH PASSES HILLSHAVEN, THEN TURN LEFT INTO A ROAD LEADING TOWARD THE MINE AND TURN LEFT INTO A PRIVATE MINE ROAD LEADING TO ELISBURG MINE RANK AND RETURN THE SAME ROUTE

- 7.1.1.5. BEKKERSDAL MAIN TAXI RANK KHOMO-EA-HLABA (Origin), POORTJIE MAIN TAXI RANK (Destination) -GPWRDMGWTS0516(1000141001H000050380)FROM BEKKERSDAL MAIN RANK KHOMO-EA-HLABA STREET, LOAD, TURN LEFT INTO R28, PROCEED PAST SIMUNYE SETTLEMENT, PROCEED PASS FOUR WAY STOP, PROCEED ALONG R28 TO ENGEN GARAGE, DROP OFF AND PICK UP, THEN PROCEED STRAIGHT ALONG A ROAD LEADING TO VEREENIGING THEN TURN LEFT INTO A ROAD LEADING TO POORTJIE TAXI RANK, DROP OFF AND LOAD AND RETURN THE SAME ROUTE.
- 7.1.1.6. WESTONARIA MAIN TAXI RANK (DAVIES STREET) (Origin), WESTERN AREAS MINE MAIN TAXI RANK (Destination) - GPWRDMGWTS0508(1000141001GV00050381)FROM WESTONARIA DAVIES STREET RANK, LOAD, PROCEED INTO PRESIDENT STREET, PROCEED INTO VAN RIEBECK STREET, PROCEED INTO NEPTUNUS STREET, THEN TURN RIGHT INTO R28, PROCEED AND TURN LEFT INTO N12, THEN TURN RIGHT INTO A PRIVATE ROAD LEADING STRAIGHT TO WESTERN AREAS MINE TAXI RANK, DROP OFF AND LOAD AND RETURN THE SAME ROUTE.
- 7.1.1.7. BEKKERSDAL MAIN TAXI RANK KHOMO-EA-HLABA (Origin), LEEUDOORN MINE TAXI RANK (Destination) -GPWRDMGWTS0533(1000141001GY00050382)FROM BEKKERSDAL MAIN RANK, LOAD, TURN LEFT INTO KHOMO-EA-HLABA STREET, PROCEED AND TURN LEFT INTO R28, THEN TURN RIGHT INTO N12, TURN LEFT INTO PRIVATE ROAD PASSING GLENHARVIE, THEN TURN RIGHT INTO LEEUDORN MINE TAXI RANK, DROP OFF AND LOAD. AND RETURN SAME ROUTE
- 7.1.1.8. BEKKERSDAL MAIN TAXI RANK KHOMO-EA-HLABA (Origin), LIBANON MINE TAXI RANK (Destination) -GPWRDMGWTS0534(1000141001GZ00050383)FROM BEKEKRSDAL MAIN RANK, LOAD, TURN LEFT INTO KHOMO-EA-HLABA STREET, PROCEED AND TURN LEFT INTO R28, TURN RIGHT INTO VANDERBIJL STREET, TURN LEFT AND PROCEED OVER RAILWAY LINE, TURN RIGHT INTO BRIDGES STREET, THEN PROCEED STRAIGHT TO LIBANON MINE TAXI RANK, DROP OFF AND LOAD RETURN USING SAME ROUTE BACK TO BEKKERSDAL
- 7.1.1.9. BEKKERSDAL MAIN TAXI RANK KHOMO-EA-HLABA (Origin), KLOOF MINE TAXI RANK (Destination) -GWRDMGWTS0536(1000141001GX00050384)FROM BEKKERSDAL MAIN RANK, LOAD, TURN LEFT INTO KHOMO-EA-HLABA STREET, PROCEED AND TURN LEFT INTO R28, TURN RIGHT INTO N12, THEN TURN LEFT INTO ROAD PASSING GLENHARVIE, THEN TURN LEFT INTO PRIVATE ROAD LEADING STRAIGHT TO KLOOF MINE TAXI RANK, DROP OFF AND LOAD AND RETURN BACK SAME ROUTE
- 7.1.1.1 BEKKERSDAL MAIN TAXI RANK KHOMO-EA-HLABA (Origin), CARLETONVILLE MAIN TAXI RANK (Destination) -GPWRDMGWTS0535(10001410000M10050385)FROM BEKKERSDAL MAIN RANK, LOAD, TURN LEFT INTO KHOMO-EA-HLABA STREET, PROCEED AND TURN LEFT INTO R28, PROCEED TILL FOUR-WAY STOP (JHB-POTCH), TURN RIGHT INTO N12 WEST, PROCEED AND TURN RIGHT INTO R501, PROCEED UNTIL FOUR-WAY STOP, TURN RIGHT INTO ADNEW STREET, PROCEED OVER RAILWAY LINE INTO AGATE STREET, PROCEED ACROSS ANNAN ROAD, PROCEED INTO ONXY AVENUE, THEN TURN LEFT INTO CARLETONVILLE TAXI RANK, DROP OFF AND LOAD AND BACK THE SAME ROUTE
- 7.1.1.1 BEKKERSDAL MAIN TAXI RANK KHOMO-EA-HLABA (Origin), ELISBURG MINE TAXI RANK (Destination) -GPWRDMGWTS0537(1000141001GW00050386)FROM BEKKERSDAL MAIN RANK, LOAD, TURN LEFT INTO KHOMO-EA-HLABA STREET, PROCEED AND TURN LEFT INTO R28,TURN RIGHT INTO N12, PROCEED STRAIGHT UNTIL TURNING RIGHT INTO ROAD PASSING HILLSHAVEN, TURN LEFT INTO ROAD LEADING TO ELISBURG MINE TAXI RANK, DROP OFF AND LOAD AND RETURN BACK TO BEKKERSDAL PASS WESTONARIA
- 7.1.1.1 BEKKERSDAL MAIN TAXI RANK KHOMO-EA-HLABA (Origin), VENTERSPOST AND TOWNSHIP PICK UP POINT NEXT TO POST OFFICE (Destination) - GPWRDMGWTS0532(1000141001H100050387)FROM BEKKERSDAL MAIN RANK, LOAD, TURN LEFT INTO KHOMO-EA-HLABA STREET, PROCEED STRAIGHT AND PASS THE R28, TURN RIGHT INTO A ROAD LEADING TO VENTERSPOST, PROCEED AND DROP OFF AT STOP SIGN, TURN RIGHT INTO VENTERSPOST PRIVATE ROAD, PROCEED AND ENTER VENTERSPOST TOWNSHIP TEMPORARY TAXI RANK NEXT TO POST OFFICE, DROP OFF AND LOAD. RETURN BACK THE SAME ROUTE
- 7.1.1.1 BEKKERSDAL MAIN TAXI RANK KHOMO-EA-HLABA (Origin), LERATON HOSPITAL TAXI RANK (Destination) -

GPWRDMGWTS0531(1000141001H910050388)FROM BEKKERSDAL MAIN RANK, LOAD, TURN LEFT INTO KHOMO-EA-HLABA STREET, TURN LEFT INTO PANYA-PANYA STREET, PROCEED TO THE NORTH WEST EXIT, TURN RIGHT INTO THE ROAD BETWEEN R28 & R558, THEN STRAIGHT AND TURN LEFT INTO R559. THEN STRAIGHT AND PASS A FOURWAY STOP, AND LEFT INTO LERATONG HOSPITAL MAIN TAXI RANK, DROP OFF AND LOAD.

AND RETURN SAME ROUTE

- 7.1.1.1 BEKKERSDAL MAIN TAXI RANK KHOMO-EA-HLABA (Origin), COOKE 1, 2,3 & DOORNKOP MINE TAXI RANK (Destination) - GPWRDMGWTS0530(1000141001HA10050389)FROM BEKKERSDAL MAIN RANK, LOAD, TURN LEFT INTO KHOMO-EA-HLABA STREET, TURN LEFT INTO PANYA-PANYA STREET, THEN PROCEED TOWARDS THE NORTH-WEST, EXIT INTO THE ROAD BETWEEN R28 & R559, THEN TURN RIGHT INTO COOKE 2 MINE RANK, DROP OFF AND LOAD, PROCEED TO COOKE 3 MINE RANK, DROP OFF AND LOAD,PROCEED TO COOKE 1 MINE RANK, DROP OFF AND LOAD,RETURN BACK TO R559, PROCEED AND TURN LEFT INTO R558, PROCEED AND RETURN THE SAME ROUTE TO BEKKERSDAL
- 7.1.1.1 BEKKERSDAL MAIN TAXI RANK KHOMO-EA-HLABA (Origin), LENASIA & BARA MAIN TAXI RANK (STATRADE ROUTE MALL) (Destination) - GPWRDMGWTS0521(1000141001H200050390)FROM BEKKERSDAL MAIN RANK, RIGHT INTO KHOMO-EA-HLABA STREET, LOAD, THEN TURN LEFT INTO R28, THEN TURN LEFT INTO N12 LEADING TO JOHANNESBURG, THEN TURN RIGHT INTO R558 LEADING TO LENASIA, THEN TURN LEFT AND PROCEED OVER THE RAILWAY CROSSING, PROCEED TO MAIN RANK TRADE ROUTE MALL, DROP OFF, THEN BACK TO N12 LEADING TO JOHANNESBURG, THEN TURN LEFT INTO OLD POTCHEFSTROOM ROAD, STRAIGHT, PASS PROTEA GARDENS MALL, DROP OFF, PROCEED TO MOROKA POLICE STATION, DROP OFF ALONG THE ROAD, PROCEED TO PIMVILLE, DROP OFF, PROCEED TO BARAGWANATH TAXI RANK, DROP OFF AND LOAD AND RETURN THE SAME ROUTE.
- 7.1.1.1 BEKKERSDAL MAIN TAXI RANK KHOMO-EA-HLABA (Origin), WESTERN AREAS MINE MAIN TAXI RANK (Destination) - GPWRDMGWTS0517(1000141001GV00050391)FROM BEKKERSDAL MAIN RANK KHOMO-EA-HLABA STREET, LOAD,TURN LEFT INTO R28 PROCEED, PROCEED PAST SIMUNYE SETTLEMENT, PROCEED TO FOUR WAY STOP, DROP OFF AND LOAD THEN TURN LEFT INTO N12, THEN TURN RIGHT INTO A PRIVATE ROAD LEADING STRAIGHT TO WESTERN AREAS MINE TAXI RANK, DROP OFF AND LOAD AND RETURN THE SAME ROUTE
- 7.1.1.1 BEKKERSDAL MAIN TAXI RANK KHOMO-EA-HLABA (Origin), WESTONARIA MAIN TAXI RANK (EDWARD STREET) (Destination) - GPWRDMGWTS0505(1000141001GU00050392)FROM BEKKERSDAL MAIN TAXI RANK, LOAD, TURN RIGHT INTO KHOMO-EA-HLABA STREET, PROCEED AND TURN LEFT INTO R28, PROCEED AND TURN RIGHT INTO VAN DER BEIJL STREET. DROP OFF AND PICK UP, PROCEED TO GRINAKER, DROP OFF AND PICK UP, THEN TURN LEFT TO RAILWAY CROSSING, THEN TURN RIGHT INTO INDUSTRIAL AREA INTO DARFCALL STREET, PROCEED AND TURN LEFT INTO EDWARD AVENUE, PROCEED AND TURN RIGHT INTO THE WESTONARIA EDWARD STREET TAXI RANK. DROP OFF AND LOAD.

RETURN THE SAM EROUTE

ALTERNATIVELY: FROM R28, DROP OFF AT REAKAGA ROAD, PROCEED AND TURN BACK INTO EDWARD STREET, PROCEED ON EDWARD AND DROP OFF ALONG THE ROAD, PROCEED UNTIL YOU EBTER THE WESTONARION EDWARD STREET TAXI RANK

RETURN: TURN RIGHT INTO FORBES STREET, TURN LEFT INTO BOTHA STREET, TURN RIGHT INTO EDWARD STREET, AND PROCEED THROUGH THE SAME ROUTE TO BEKKERSDAL MAIN TAXI RANK.

- 7.1.1.1 BEKKERSDAL MAIN TAXI RANK KHOMO-EA-HLABA (Origin), CARLETONVILLE MAIN TAXI RANK (Destination) -GPWRDMGWTS0529(10001410000M10050393)FROM BEKKERSDAL TAXI RANK ON KHOMO-EA-HLABA STREET, LOAD, TURN LEFT INTO R28, PROCEED PAST SIMUNYE SETTLEMENT UNTIL FOURWAY STOP (JOHANNESBURG-POTCHEFSTROOM). TURN RIGHT INTO N12 WEST, PROCEED AND TURN RIGHT INTO R501, PROCEED TO COROBRICK, DROP OFF, PROCEED TO EAST-DRIEFONTEIN ROAD, DROP OFF, PROCEED TO WEST-DRIEFONTEIN ROAD, DROP OFF, PROCEED TO FOURWAY STOP, TURN RIGHT INTO AGNEW ROAD, PROCEED OVER RAILWAY LINE INTO AGATE STREET, PROCEED PASS ANNAN ROAD, THEN TURN INTO ONXY AVENUE, AND THEN TURN LEFT INTO CARLETONVILLE TAXI RANK, DROP OFF AND LOAD AND BACK THE SAME ROUTE
- 7.1.1.1 BEKKERSDAL MAIN TAXI RANK KHOMO-EA-HLABA (Origin), JOHANNESBURG WANDERES MAIN RANK (Destination) - GPWRDMGWTS0524(1000141001H600050394)FROM BEKKERSDAL TAXI RANK, LOAD, PROCEED INTO KHOMO-EA-HLABA STREET, PROCEED PASS BEKKERSDAL WEST CLINIC UNTIL STOP SIGN, TURN RIGHT INTO R28. AT THE FOUR-WAY STOP, TURN LEFT INTO N12, PROCEED PASS ZUURBEKOM GARAGE, DROP OFF AND PICK UP, PROCEED TO LENZ N12 ROBOT, DROP OFF ALONG THE ROAD, PROCEED PASS THE SOWETO TURN-OFF, PROCEED ON N12, TURN LEFT INTO M2 EAST AND THEN TURN INTO RISSIK STREET. TURN RIGHT

INTO BREE STREET AND THEN TURN LEFT INTO WANDERERS STREET, PROCEED AND ENTER WANDERES TAXI RANK. DROP OFF AND LOAD AND BACK THE SAME ROUTE.

- 7.1.1.2 BEKKERSDAL MAIN TAXI RANK KHOMO-EA-HLABA (Origin), MACHAENENG TAXI RANK (Destination) -GPWRDMGWTS0547(1000141001H800050395)FROM BEKKERSDAL TAXI RANK, LOAD, TURN LEFT INTO KHOMO-EA-HLABA STREET, PROCEED AND TURN LEFT INTO R28 TO VEREENIGING, PROCEED AND PASS THE JHB-POTCH FOUR-WAY STOP. PROCEED ON R28 AND TURN LEFT INTO GOLDEN HIGHWAY, AND TURN RIGHT INTO EVATON. COLLECT HAWKERS FROM THE FOLLOWING ADDRESS – 293 AVENDAL RD, 276 BATES ROAD, 293 WEST ROAD, 380 AVONDAL ROAD, 277 AVONDAL RD BACK THE SAME ROUTE
- 7.1.1.2 WESTONARIA MAIN TAXI RANK (FORGES STREET) (Origin), RANDFONTEIN STATION MAIN TAXI RANK (Destination) - GPWRDMGWTS0501(1001GT1001G110050397)FROM WESTONARIA FORBES STREET MAIN TAXI RANK, LOAD, PROCEED INTO FORBES STREET, PROCEED INTO BOTHA STREET, PROCEED TO EDWARD STREET, PROCEED INTO R28, DROP-OFF AND LOAD NEXT TO SEGAETSHO ROAD, PROCEED TO NGQONYELA STREET, DROP -OFF AND PICK UP, PROCEED TO FOUR WAYS STOP, DROP OFF, PROCEED TO RANDFONTEIN MAIN REEF ROAD AND THEN TURN LEFT INTO TWEEDE STREET, TURN RIGHT INTO VILLAGE STREET, DROP OFF, PROCEED TO SUTHERLAND STREET, TURN RIGHT INTO RANDFONTEIN STATION MAIN TAXI RANK, DROP OFF AND LOAD. RETURN THE SAME ROUTE
- 7.1.1.2 BEKKERSDAL MAIN TAXI RANK KHOMO-EA-HLABA (Origin), RANDFONTEIN STATION MAIN TAXI RANK (Destination) - GPWRDMGWTS0525(1000141001G110050398)FROM KHOMO-EA-HLABA STREET, LOAD, TURN RIGHT INTO R28 TO RANDFONTEIN, PROCEED TO PELZVALLEY ROAD, DROP OFF AND PICK UP ALONG THE ROAD, PROCEED TO SEGAETSHO ROAD, DROP OFF AND PICK UP, PROCEED TO NGQONYELA STREET, DROP OFF AND PICK UP, PROCEED TO FOUR WAY STOP, DROP OFF, PROCEED TO RANDFONTEIN MAIN REEF ROAD, TURN LEFT INTO TWEEDE STREET, AND TURN RIGHT INTO VILLAGE STREET, DROP OFF, PROCEED TO SUTHERLAND STREET, TURN LEFT AND ENTER RANDFONTEIN STATION MAIN TAXI RANK, DROP OFF AND LOAD AND RETURN SAME ROUTE.
- 7.1.1.2 WESTONARIA MAIN TAXI RANK (DAVIES STREET) (Origin), LEEUDOORN MINE TAXI RANK (Destination) -GPWRDMGWTS0512(1000VO1001GY00050399)FROM WESTONARIA DAVIES STREET MAIN RANK, LOAD, TURN LEFT INTO PRESIDENT STEIN STREET, PROCEED AND TURN RIGHT INTO VAN BIEBEEK STREET, TURN RIGHT INTO JAN BLIGNAUT ROAD, PROCEED AND JOIN N12 LEADING TO POTCEFSTROOM, THEN TURN LEFT INTO A PRIVATE ROAD, DROP OFF AND LOAD, PROCEED PASS GLENHARVIE, THEN TURN RIGHT INTO A PRIVATE ROAD LEADING TO LEEUDORN MINE TAXI RANK, DROP OFF AND LOAD AND RETURN THE SAME ROUTE
- 7.1.1.2 WESTONARIA MAIN TAXI RANK (DAVIES STREET) (Origin), POORTJIE MAIN TAXI RANK (Destination) -GPWRDMGWTS0515(1000VO1001H000050400)FROM WESTONARIA DAVIES STREET RANK, LOAD, PROCEED INTO PRESIDENT STREET, PROCEED INTO NEPTUNUS STREET, THEN TURN RIGHT INTO R28, PROCEED PASS FOUR WAY STOP, ALONG R28 DROP OFF, PROCEED TO ENGEN GARAGE DROP OFF AND PICK UP, PROCEED TO JACHFONTEIN, DROP OFF AND PICK UP, PROCEED AND TURN LEFT INTO A ROAD LEADING TO POORTJIE MAIN RANK, DROP OFF AND LOAD AND RETURN THE SAME ROUTE
- 7.1.1.2 BEKKERSDAL MAIN TAXI RANK KHOMO-EA-HLABA (Origin), WESTERN AREAS MINE MAIN TAXI RANK (Destination) - GPWRDMGWTS0538(1000VO1001GV00050401)FROM BEKKERSDAL MAIN TAXI RANK, LOAD, TURN LEFT INTO KHOMO-EA-HLABA STREET, TURN LEFT INTO R28, PROCEED PAST SIMUNYE SETTLEMENT, TURN LEFT INTO N12, THEN TURN RIGHT INTO PRIVATE ROAD LEADING TO WESTERN AREAS MINE TAXI RANK, DROP OFF AND LOAD. AND RETURN THE SAME ROUTE
- 7.1.1.2 WESTONARIA MAIN TAXI RANK (DAVIES STREET) (Origin), ELISBURG MINE TAXI RANK (Destination) -GPWRDMGWTS0509(1000VO1001GW00050402)FROM WESTONARIA DAVIES STREET RANK, LOAD, PROCEED INTO PRESIDENT STREET, PROCEED INTO VAN RIEBEECK STREET, PROCEED INTO NEPTUNUS STREET, THEN TURN RIGHT INTO R28, PROCEED PASS FOUR WAY STOP, DROP OFF AND PICK UP ALONG R28, PROCEED INTO R28 ROAD LEADING TO VEREENIGING, THEN TURN RIGHT INTO A PRIVATE ROAD PASSING HILLSHAVEN, DROP OFF AND PICK UP, THEN PROCEED INTO D1520 ROAD, TURN LEFT INTO A PRIVATE ROAD LEADING TO ELISBURG MINE TAXI RANK. DROP OFF AND LOAD AND RETURN THE SAME ROUTE.
- 7.1.1.2 WESTONARIA MAIN TAXI RANK (DAVIES STREET) (Origin), LENASIA & BARA STATION MAIN TAXI RANK (TRADE ROUTE MALL) (Destination) - GPWRDMGWTS0522(1000VO1001H300050403)FROM WESTONARIA DAVIES STREET RANK, LOAD, PROCEED INTO PRESIDENT STREET, PROCEED INTO VAN RIEBEECK STREET, PROCEED INTO NEPUTUNUS STREET, TURN RIGHT INTO R28, THEN LEFT INTO N12, PROCEED TO ZUURBEKOM GARAGE, DROP OFF AND LOAD, PROCEED INTO R558, LEADING TO LENASIA, PROCEED OVER

THE RAILWAY CROSSING, PROCEED TO TRADE ROUTE MALL MAIN RANK, DROP OFF BACK, RETURN BACK TO N12 LEADING TO JOHANNESBURG, THEN TURN LEFT INTO OLD POTCHEFSTROOM ROAD, PROCEED TO PROTEA GARDEN MALL, DROP OFF, PROCEED TO MOROKA POLICE STATION, DROP OFF ALONG THE ROAD, PROCEED TO PIMVILLE, DROP OFF ALONG THE ROAD, PROCEED TO BARAGWANATH TAXI RANK, DROP OFF AND LOAD.

AND RETURN THE SAME ROUTE

- 7.1.1.2 WESTONARIA MAIN TAXI RANK (DAVIES STREET) (Origin), KLOOF MINE TAXI RANK (Destination) -GPWRDMGWTS0510(1000VO1001GX00050404)FROM WESTONARIA DAVIES STREET TAXI RANK, LOAD, TURN LEFT INTO PRESIDENT STYN STREET, TURN RIGHT INTO VAN RIEBEECK STREET, TURN RIGHT INTO JAN BLIGNAUT STREET, THEN TURN RIGHT INTO N12 LEADING TO POTCHEFSTROOM, THEN TURN LEFT INTO A PRIVATE ROAD, DROP OFF AND PICK UP, TURN LEFT INTO BURNSKLOOF DRIVE, DROP OFF NEXT TO TOTAL GARAGE, PROCEED AND TURN LEFT INTO WATERKLOOF STREET, PROCEED PASS FOURWAY STOP, TURN RIGHT INTO BLOMSKLOOF DRIVE, PROCEED AND DROP OFF AND PICK UP AT SPAR, PROCEED AND TURN RIGHT INTO DE VILLIERSKLOOF STREET, DROP OFF, PROCEED AND TURN LEFT INTO DROP OFF, TURN BACK AT PINE STREET AND RETURN ALONG PROTEA AVENUE, TURN LEFT INTO GLENHARVIE ROAD, PROCEED PASS KLOOF MINE MAIN OFFICES, PROCEED AND TURN LEFT INTO HE KLOOF OLD POST OFFICES, PROCEED AND TURN RIGHT INTO THE MINE MAIN GATE, PROCEED INTO THE MINE TAXI RANK, DROP OFF AND LOAD.RETURN THE SAME ROUTE
- 7.1.1.2 WESTONARIA MAIN TAXI RANK (EDWARD STREET) (Origin), COOKE 3 MINE TAXI RANK (Destination) -GPWRDMGWTS0527(1001GU1001HB10050405)FROM WESTONARIA EDWARD STREET MAIN TAXI RANK, LOAD, TURN RIGHT FORBES STREET, PROCEED AND TURN LEFT INTO VAN REEBIEK STREET, TURN LEFT INTO NEPTUNUS STREET, TURN RIGHT INTO R28, TURN LEFT INTO N12, PROCEED PASS SIMUNYE EXT 4, TURN LEFT INTO COOK SECTION PRIVATE RD, PROCEED ACROSS RAILWAY LINE, PROCEED AND ENTER COOK 3 MINE TAXI RANK, DROP OFF AND LOAD. RETURN THE SAME ROUTE
- 7.1.1.3 WESTONARIA MAIN TAXI RANK (DAVIES STREET) (Origin), VENTERSPOST AND TOWNSHIP PICK UP POINT NEXT TO POST OFFICE (Destination) - GPWRDMGWTS0520(1001GU1001H100050406)FROM WESTONARIA FORBES RANK, LOAD, TURN LEFT INTO FORBES STREET, THEN LEFT INTO CONDRINGTON STREET, THEN RIGHT OVER THE RAILWAY CROSSING, PROCEED AND TURN LEFT INTO VANDERBIJL STREET, PROCEED STRAIGHT TO VENTERPOST MINE, DROP OFF AND LOAD, THEN PROCEED TO VENTERPOST TOWNSHIP, DROP OFF AND LOAD. AND RETURN THE SAME ROUTE.
- 7.1.1.3 WESTONARIA MAIN TAXI RANK (DAVIES STREET) (Origin), RANDFONTEIN STATION MAIN TAXI RANK (Destination) - GPWRDMGWTS0526(1001GT1001G110050407)FROM FORBES STREET TAXI RANK, LOAD, PROCEED INTO FORBES STREET, PROCEED INTO BOTHA STREET, PROCEED UP TO EDWARDS STREET, TURN RIGHT INTO R28, PROCEED TO PEZVALLEY ROAD, DROP OFF, PROCEED TO SEGAETSHO ROAD DROP OFF, PROCEED TO NGQONYELA STREET, DROP OFF, PROCEED TO FOUR-WAY STOP, DROP OFF, PROCEED TO MAIN REEF ROAD IN RANDFONTEIN, TURN LEFT INTO TWEEDE STREET, TURN RIGHT INTO VILLAGE STREET, DROP OFF, PROCEED TO SUTHERLAND STREET, TURN LEFT INTO RANDFONTEIN STATION TAXI RANK, DROP OFF AND LOAD AND RETURN THE SAME ROUTE.
- 7.1.1.3 BEKKERSDAL MAIN TAXI RANK KHOMO-EA-HLABA (Origin), LEEUDOORN MINE TAXI RANK (Destination) -GPWRDMGWTS0511(1001H51001GY00051613)FROM BEKKERSDAL MAIN TAXI RANK, LOAD, TURN RIGHT INTO KHOMO-EA-HLABA STREET, PROCEED TO R28 ROAD, TURN LEFT INTO R28, THEN TURN RIGHT INTO N12, LEADING TO POTCHEFSTROOM, THEN TURN LEFT INTO A PRIVATE ROAD, DROP OFF AND LOAD, PROCEED PASS GLENHARVIE, THEN TURN RIGHT INTO A PRIVATE ROAD LEADING TO LEEUDORN MINE TAXI RANK DROP OFF AND LOAD AND RETURN THE SAME ROUTE.
- 7.1.1.3 WESTONARIA MAIN TAXI RANK (DAVIES STREET) (Origin), LIBANON MINE TAXI RANK (Destination) -GPWRDMGWTS0514(1000VO1001GZ00051614)FROM WESTONARIA DAVIES STREET TAXI RANK, LOAD, TURN LEFT INTO PRESIDENT STYN STREET, TURN RIGHT INTO BOTHA STREET WHICH JOINS BRIDGES STREET, THEN PROCEED STRAIGHT TO LIBANON MINE TAXI RANK. DROP OFF AND LOAD. AND RETURN THE SAME ROUTE
- 7.1.1.3 WESTONARIA MAIN TAXI RANK (DAVIES STREET) (Origin), CARLETONVILLE MAIN TAXI RANK (Destination) -GPWRDMGWTS0528(1000VO10000M10051617)FROM DAVIES STREET TAXI RANK, LOAD, PROCEED INTO ALLEN STREET, TURN RIGHT INTO BOTHA STREET, TURN LEFT INTO LIBANON GOLD MINE PRIVATE ROAD, THEN TURN RIGHT INTO N12 (JOHANNESBURG-POTCHEFSTROOM ROAD), THEN TURN RIGHT INTO R501, PROCEED PASS COROBRICK, DROP OFF, PROCEED TO EAST-DRIEFONTEIN ROAD, DROP OFF, PROCEED TO WEST-DRIEFONTEIN ROAD, DROP OFF, PROCEED TO FOUR WAY STOP, TURN INTO AGNEW STREET, PROCEED OVER RAILWAY LINE INTO AGATE STREET,PROCEED PASS ANNAN ROAD, THEN TURN INTO ONYX AVENUE, THEN TURN LEFT INTO CARLETONVILLE TAXI RANK, DROP OFF AND LOAD.

AND BACK SAME ROUTE.

1) AOGPGP0121786 2) NJ MUNWANA 6801026924089 2	3) 1643 MZAMOMUHLE STREET, SIMUNYE, WESTONARIA, 1779 GREATER WESTONARIA TRANSPORT SERVICES
4) not available New OL6)	5) 1 x 15 (Seating) Gazette Number: GPGWR283(NEW APPLICATIONS) (18 May 2017)

7.1.) Proposed List of Routes

7.1.1.) Minibus taxi-type service

- 7.1.1.1. BEKKERSDAL MAIN TAXI RANK KHOMO-EA-HLABA (Origin), RANDFONTEIN STATION MAIN TAXI RANK (Destination) - GPWRDMGWTS0525(1000141001G110050398)FROM KHOMO-EA-HLABA STREET, LOAD, TURN RIGHT INTO R28 TO RANDFONTEIN, PROCEED TO PELZVALLEY ROAD, DROP OFF AND PICK UP ALONG THE ROAD, PROCEED TO SEGAETSHO ROAD, DROP OFF AND PICK UP, PROCEED TO NGQONYELA STREET, DROP OFF AND PICK UP, PROCEED TO FOUR WAY STOP, DROP OFF, PROCEED TO RANDFONTEIN MAIN REEF ROAD, TURN LEFT INTO TWEEDE STREET, AND TURN RIGHT INTO VILLAGE STREET, DROP OFF, PROCEED TO SUTHERLAND STREET, TURN LEFT AND ENTER RANDFONTEIN STATION MAIN TAXI RANK, DROP OFF AND LOAD AND RETURN SAME ROUTE.
- 7.1.1.2. WESTONARIA MAIN TAXI RANK (DAVIES STREET) (Origin), LEEUDOORN MINE TAXI RANK (Destination) -GPWRDMGWTS0512(1000VO1001GY00050399)FROM WESTONARIA DAVIES STREET MAIN RANK, LOAD, TURN LEFT INTO PRESIDENT STEIN STREET, PROCEED AND TURN RIGHT INTO VAN BIEBEEK STREET, TURN RIGHT INTO JAN BLIGNAUT ROAD, PROCEED AND JOIN N12 LEADING TO POTCEFSTROOM, THEN TURN LEFT INTO A PRIVATE ROAD, DROP OFF AND LOAD, PROCEED PASS GLENHARVIE, THEN TURN RIGHT INTO A PRIVATE ROAD LEADING TO LEEUDORN MINE TAXI RANK, DROP OFF AND LOAD AND RETURN THE SAME ROUTE
- 7.1.1.3. BEKKERSDAL MAIN TAXI RANK KHOMO-EA-HLABA (Origin), MACHAENENG TAXI RANK (Destination) -GPWRDMGWTS0547(1000141001H800050395)FROM BEKKERSDAL TAXI RANK, LOAD, TURN LEFT INTO KHOMO-EA-HLABA STREET, PROCEED AND TURN LEFT INTO R28 TO VEREENIGING, PROCEED AND PASS THE JHB-POTCH FOUR-WAY STOP. PROCEED ON R28 AND TURN LEFT INTO GOLDEN HIGHWAY, AND TURN RIGHT INTO EVATON. COLLECT HAWKERS FROM THE FOLLOWING ADDRESS – 293 AVENDAL RD, 276 BATES ROAD, 293 WEST ROAD, 380 AVONDAL ROAD, 277 AVONDAL RD BACK THE SAME ROUTE
- 7.1.1.4. WESTONARIA MAIN TAXI RANK (FORGES STREET) (Origin), RANDFONTEIN STATION MAIN TAXI RANK (Destination) - GPWRDMGWTS0501(1001GT1001G110050397)FROM WESTONARIA FORBES STREET MAIN TAXI RANK, LOAD, PROCEED INTO FORBES STREET, PROCEED INTO BOTHA STREET, PROCEED TO EDWARD STREET, PROCEED INTO R28, DROP-OFF AND LOAD NEXT TO SEGAETSHO ROAD, PROCEED TO NGQONYELA STREET, DROP -OFF AND PICK UP, PROCEED TO FOUR WAYS STOP, DROP OFF, PROCEED TO RANDFONTEIN MAIN REEF ROAD AND THEN TURN LEFT INTO TWEEDE STREET, TURN RIGHT INTO VILLAGE STREET, DROP OFF, PROCEED TO SUTHERLAND STREET, TURN RIGHT INTO RANDFONTEIN STATION MAIN TAXI RANK, DROP OFF AND LOAD. RETURN THE SAME ROUTE
- 7.1.1.5. BEKKERSDAL MAIN TAXI RANK KHOMO-EA-HLABA (Origin), CARLETONVILLE MAIN TAXI RANK (Destination) -GPWRDMGWTS0529(10001410000M10050393)FROM BEKKERSDAL TAXI RANK ON KHOMO-EA-HLABA STREET, LOAD, TURN LEFT INTO R28, PROCEED PAST SIMUNYE SETTLEMENT UNTIL FOURWAY STOP (JOHANNESBURG-POTCHEFSTROOM). TURN RIGHT INTO N12 WEST, PROCEED AND TURN RIGHT INTO R501, PROCEED TO COROBRICK, DROP OFF, PROCEED TO EAST-DRIEFONTEIN ROAD, DROP OFF, PROCEED TO WEST-DRIEFONTEIN ROAD, DROP OFF, PROCEED TO FOURWAY STOP, TURN RIGHT INTO AGNEW ROAD, PROCEED OVER RAILWAY LINE INTO AGATE STREET, PROCEED PASS ANNAN ROAD, THEN TURN INTO ONXY AVENUE, AND THEN TURN LEFT INTO CARLETONVILLE TAXI RANK, DROP OFF AND LOAD AND BACK THE SAME ROUTE
- 7.1.1.6. BEKKERSDAL MAIN TAXI RANK KHOMO-EA-HLABA (Origin), JOHANNESBURG WANDERES MAIN RANK (Destination) - GPWRDMGWTS0524(1000141001H600050394)FROM BEKKERSDAL TAXI RANK, LOAD, PROCEED INTO KHOMO-EA-HLABA STREET, PROCEED PASS BEKKERSDAL WEST CLINIC UNTIL STOP SIGN, TURN RIGHT INTO R28. AT THE FOUR-WAY STOP, TURN LEFT INTO N12, PROCEED PASS ZUURBEKOM GARAGE, DROP OFF AND PICK UP, PROCEED TO LENZ N12 ROBOT, DROP OFF ALONG THE ROAD, PROCEED PASS THE SOWETO TURN-OFF, PROCEED ON N12, TURN LEFT INTO M2 EAST AND THEN TURN INTO RISSIK STREET. TURN RIGHT INTO BREE STREET AND THEN TURN LEFT INTO WANDERERS STREET, PROCEED AND ENTER WANDERES TAXI RANK. DROP OFF AND LOAD AND BACK THE SAME ROUTE.

- 7.1.1.7. BEKKERSDAL MAIN TAXI RANK KHOMO-EA-HLABA (Origin), WESTERN AREAS MINE MAIN TAXI RANK (Destination) - GPWRDMGWTS0517(1000141001GV00050391)FROM BEKKERSDAL MAIN RANK KHOMO-EA-HLABA STREET, LOAD, TURN LEFT INTO R28 PROCEED, PROCEED PAST SIMUNYE SETTLEMENT, PROCEED TO FOUR WAY STOP, DROP OFF AND LOAD THEN TURN LEFT INTO N12, THEN TURN RIGHT INTO A PRIVATE ROAD LEADING STRAIGHT TO WESTERN AREAS MINE TAXI RANK. DROP OFF AND LOAD AND RETURN THE SAME ROUTE
- 7.1.1.8. BEKKERSDAL MAIN TAXI RANK KHOMO-EA-HLABA (Origin), WESTONARIA MAIN TAXI RANK (EDWARD STREET) (Destination) - GPWRDMGWTS0505(1000141001GU00050392)FROM BEKKERSDAL MAIN TAXI RANK, LOAD, TURN RIGHT INTO KHOMO-EA-HLABA STREET, PROCEED AND TURN LEFT INTO R28, PROCEED AND TURN RIGHT INTO VAN DER BEIJL STREET. DROP OFF AND PICK UP, PROCEED TO GRINAKER, DROP OFF AND PICK UP, THEN TURN LEFT TO RAILWAY CROSSING, THEN TURN RIGHT INTO INDUSTRIAL AREA INTO DARFCALL STREET, PROCEED AND TURN LEFT INTO EDWARD AVENUE, PROCEED AND TURN RIGHT INTO THE WESTONARIA EDWARD STREET TAXI RANK. DROP OFF AND LOAD.

RETURN THE SAM EROUTE

ALTERNATIVELY: FROM R28, DROP OFF AT REAKAGA ROAD, PROCEED AND TURN BACK INTO EDWARD STREET, PROCEED ON EDWARD AND DROP OFF ALONG THE ROAD, PROCEED UNTIL YOU EBTER THE WESTONARION EDWARD STREET TAXI RANK

RETURN: TURN RIGHT INTO FORBES STREET, TURN LEFT INTO BOTHA STREET, TURN RIGHT INTO EDWARD STREET, AND PROCEED THROUGH THE SAME ROUTE TO BEKKERSDAL MAIN TAXI RANK.

7.1.1.9. BEKKERSDAL MAIN TAXI RANK KHOMO-EA-HLABA (Origin), LIBANON MINE TAXI RANK (Destination) -GPWRDMGWTS0513(1001H51001GZ00050376)FROM BEKEKRSDAL MAIN RANK, LOAD, TURN LEFT INTO KHOMO-EA-HLABA STREET, PROCEED TO R28 ROAD, TURN LEFT INTO R28, TURN RIGHT INTO VANDERBIJL STREET, TURN LEFT AND PROCEED OVER THE RAIL-WAY CROSSING THEN TURN RIGHT AND LEFT THEN PROCEED STRAIGHT AND TURN RIGHT INTO BRIDGES STREET, PROCEED STRAIGHT TO LIBANON MINE TAXI RANK, DROP OFF AND LOAD

RETURN USING SAME ROUTE BACK TO BEKKERSDAL

- 7.1.1.1 BEKKERSDAL MAIN TAXI RANK KHOMO-EA-HLABA (Origin), COOKE 1, 2,3 & DOORNKOP MINE TAXI RANK (Destination) - GPWRDMGWTS0530(1000141001HA10050389)FROM BEKKERSDAL MAIN RANK, LOAD, TURN LEFT INTO KHOMO-EA-HLABA STREET, TURN LEFT INTO PANYA-PANYA STREET, THEN PROCEED TOWARDS THE NORTH-WEST, EXIT INTO THE ROAD BETWEEN R28 & R559, THEN TURN RIGHT INTO COOKE 2 MINE RANK, DROP OFF AND LOAD, PROCEED TO COOKE 3 MINE RANK, DROP OFF AND LOAD, PROCEED TO COOKE 1 MINE RANK, DROP OFF AND LOAD, RETURN BACK TO R559, PROCEED AND TURN LEFT INTO R558, PROCEED AND RETURN THE SAME ROUTE TO BEKKERSDAL
- 7.1.1.1 BEKKERSDAL MAIN TAXI RANK KHOMO-EA-HLABA (Origin), LENASIA & BARA MAIN TAXI RANK (STATRADE ROUTE MALL) (Destination) - GPWRDMGWTS0521(1000141001H200050390)FROM BEKKERSDAL MAIN RANK, RIGHT INTO KHOMO-EA-HLABA STREET, LOAD, THEN TURN LEFT INTO R28, THEN TURN LEFT INTO N12 LEADING TO JOHANNESBURG, THEN TURN RIGHT INTO R558 LEADING TO LENASIA, THEN TURN LEFT AND PROCEED OVER THE RAILWAY CROSSING, PROCEED TO MAIN RANK TRADE ROUTE MALL, DROP OFF, THEN BACK TO N12 LEADING TO JOHANNESBURG, THEN TURN LEFT INTO OLD POTCHEFSTROOM ROAD, STRAIGHT, PASS PROTEA GARDENS MALL, DROP OFF, PROCEED TO MOROKA POLICE STATION, DROP OFF ALONG THE ROAD, PROCEED TO PIMVILLE, DROP OFF, PROCEED TO BARAGWANATH TAXI RANK, DROP OFF AND LOAD AND RETURN THE SAME ROUTE.
- 7.1.1.1 BEKKERSDAL MAIN TAXI RANK KHOMO-EA-HLABA (Origin), VENTERSPOST AND TOWNSHIP PICK UP POINT NEXT TO POST OFFICE (Destination) - GPWRDMGWTS0532(1000141001H100050387)FROM BEKKERSDAL MAIN RANK, LOAD, TURN LEFT INTO KHOMO-EA-HLABA STREET, PROCEED STRAIGHT AND PASS THE R28, TURN RIGHT INTO A ROAD LEADING TO VENTERSPOST, PROCEED AND DROP OFF AT STOP SIGN, TURN RIGHT INTO VENTERSPOST PRIVATE ROAD, PROCEED AND ENTER VENTERSPOST TOWNSHIP TEMPORARY TAXI RANK NEXT TO POST OFFICE, DROP OFF AND LOAD. RETURN BACK THE SAME ROUTE
- 7.1.1.1 BEKKERSDAL MAIN TAXI RANK KHOMO-EA-HLABA (Origin), LERATON HOSPITAL TAXI RANK (Destination) -GPWRDMGWTS0531(1000141001H910050388)FROM BEKKERSDAL MAIN RANK, LOAD, TURN LEFT INTO KHOMO-EA-HLABA STREET, TURN LEFT INTO PANYA-PANYA STREET, PROCEED TO THE NORTH WEST EXIT, TURN RIGHT INTO THE ROAD BETWEEN R28 & R558, THEN STRAIGHT AND TURN LEFT INTO R559. THEN STRAIGHT AND PASS A FOURWAY STOP, AND LEFT INTO LERATONG HOSPITAL MAIN TAXI RANK, DROP OFF AND LOAD.

AND RETURN SAME ROUTE

- 7.1.1.1 BEKKERSDAL MAIN TAXI RANK KHOMO-EA-HLABA (Origin), CARLETONVILLE MAIN TAXI RANK (Destination) -GPWRDMGWTS0535(10001410000M10050385)FROM BEKKERSDAL MAIN RANK, LOAD, TURN LEFT INTO KHOMO-EA-HLABA STREET, PROCEED AND TURN LEFT INTO R28, PROCEED TILL FOUR-WAY STOP (JHB-POTCH), TURN RIGHT INTO N12 WEST, PROCEED AND TURN RIGHT INTO R501, PROCEED UNTIL FOUR-WAY STOP, TURN RIGHT INTO ADNEW STREET, PROCEED OVER RAILWAY LINE INTO AGATE STREET, PROCEED ACROSS ANNAN ROAD, PROCEED INTO ONXY AVENUE, THEN TURN LEFT INTO CARLETONVILLE TAXI RANK, DROP OFF AND LOAD AND BACK THE SAME ROUTE
- 7.1.1.1 BEKKERSDAL MAIN TAXI RANK KHOMO-EA-HLABA (Origin), ELISBURG MINE TAXI RANK (Destination) -GPWRDMGWTS0537(1000141001GW00050386)FROM BEKKERSDAL MAIN RANK, LOAD, TURN LEFT INTO KHOMO-EA-HLABA STREET, PROCEED AND TURN LEFT INTO R28,TURN RIGHT INTO N12, PROCEED STRAIGHT UNTIL TURNING RIGHT INTO ROAD PASSING HILLSHAVEN, TURN LEFT INTO ROAD LEADING TO ELISBURG MINE TAXI RANK, DROP OFF AND LOAD AND RETURN BACK TO BEKKERSDAL PASS WESTONARIA
- 7.1.1.1 BEKKERSDAL MAIN TAXI RANK KHOMO-EA-HLABA (Origin), LIBANON MINE TAXI RANK (Destination) -GPWRDMGWTS0534(1000141001GZ00050383)FROM BEKEKRSDAL MAIN RANK, LOAD, TURN LEFT INTO KHOMO-EA-HLABA STREET, PROCEED AND TURN LEFT INTO R28, TURN RIGHT INTO VANDERBIJL STREET, TURN LEFT AND PROCEED OVER RAILWAY LINE, TURN RIGHT INTO BRIDGES STREET, THEN PROCEED STRAIGHT TO LIBANON MINE TAXI RANK, DROP OFF AND LOAD RETURN USING SAME ROUTE BACK TO BEKKERSDAL
- 7.1.1.1 BEKKERSDAL MAIN TAXI RANK KHOMO-EA-HLABA (Origin), KLOOF MINE TAXI RANK (Destination) -GWRDMGWTS0536(1000141001GX00050384)FROM BEKKERSDAL MAIN RANK, LOAD, TURN LEFT INTO KHOMO-EA-HLABA STREET, PROCEED AND TURN LEFT INTO R28, TURN RIGHT INTO N12, THEN TURN LEFT INTO ROAD PASSING GLENHARVIE, THEN TURN LEFT INTO PRIVATE ROAD LEADING STRAIGHT TO KLOOF MINE TAXI RANK, DROP OFF AND LOAD AND RETURN BACK SAME ROUTE
- 7.1.1.1 WESTONARIA MAIN TAXI RANK (DAVIES STREET) (Origin), WESTERN AREAS MINE MAIN TAXI RANK (Destination) - GPWRDMGWTS0508(1000141001GV00050381)FROM WESTONARIA DAVIES STREET RANK, LOAD, PROCEED INTO PRESIDENT STREET, PROCEED INTO VAN RIEBECK STREET, PROCEED INTO NEPTUNUS STREET, THEN TURN RIGHT INTO R28, PROCEED AND TURN LEFT INTO N12, THEN TURN RIGHT INTO A PRIVATE ROAD LEADING STRAIGHT TO WESTERN AREAS MINE TAXI RANK, DROP OFF AND LOAD AND RETURN THE SAME ROUTE.
- 7.1.1.1 BEKKERSDAL MAIN TAXI RANK KHOMO-EA-HLABA (Origin), LEEUDOORN MINE TAXI RANK (Destination) -GPWRDMGWTS0533(1000141001GY00050382)FROM BEKKERSDAL MAIN RANK, LOAD, TURN LEFT INTO KHOMO-EA-HLABA STREET, PROCEED AND TURN LEFT INTO R28, THEN TURN RIGHT INTO N12, TURN LEFT INTO PRIVATE ROAD PASSING GLENHARVIE, THEN TURN RIGHT INTO LEEUDORN MINE TAXI RANK, DROP OFF AND LOAD. AND RETURN SAME ROUTE
- 7.1.1.2 BEKKERSDAL MAIN TAXI RANK KHOMO-EA-HLABA (Origin), ELISBURG MINE TAXI RANK (Destination) -GPWRDMGWTS0518(1000141001GW00050379)FROM BEKKERSDAL MAIN RANK INTO KHOMO-EA-HLABA STREET, LOAD; PROCEED TO R28 ROAD, TURN LEFT INTO R28, THEN PROCEED STRAIGHT AND CROSS THE FOUR WAY STOP, DROP OFF AND PICK UP, THEN TURN RIGHT INTO A ROAD WHICH PASSES HILLSHAVEN, THEN TURN LEFT INTO A ROAD LEADING TOWARD THE MINE AND TURN LEFT INTO A PRIVATE MINE ROAD LEADING TO ELISBURG MINE RANK AND RETURN THE SAME ROUTE
- 7.1.1.2 BEKKERSDAL MAIN TAXI RANK KHOMO-EA-HLABA (Origin), POORTJIE MAIN TAXI RANK (Destination) -GPWRDMGWTS0516(1000141001H000050380)FROM BEKKERSDAL MAIN RANK KHOMO-EA-HLABA STREET, LOAD, TURN LEFT INTO R28, PROCEED PAST SIMUNYE SETTLEMENT, PROCEED PASS FOUR WAY STOP, PROCEED ALONG R28 TO ENGEN GARAGE, DROP OFF AND PICK UP, THEN PROCEED STRAIGHT ALONG A ROAD LEADING TO VEREENIGING THEN TURN LEFT INTO A ROAD LEADING TO POORTJIE TAXI RANK, DROP OFF AND LOAD AND RETURN THE SAME ROUTE.
- 7.1.1.2 BEKKERSDAL MAIN TAXI RANK KHOMO-EA-HLABA (Origin), POORTJIE MAIN TAXI RANK (Destination) -GWRDMGWTS0539(1001H51001H000050377)FROM BEKKERSDAL KHOMO-EA-HLABA TAXI RANK, LOAD, TURN LEFT INTO KHOMO-EA-HLABA STREET, PROCEED AND TURN LEFT INTO R28, PROCEED PASS FOURWAY

STOP (JHB-POTCH), PROCEED ON R28 AND ENTER POORTJIE MAIN TAXI RANK, DROP OFF AND LOAD AND BACK USING SAME ROUTE TO BEKKERSDAL VIA WESTONARIA

- 7.1.1.2 BEKKERSDAL MAIN TAXI RANK KHOMO-EA-HLABA (Origin), KLOOF MINE TAXI RANK (Destination) -GPWRDMGWTS0519(1001H51001GX00050378)FROM BEKKERSDAL MAIN RANK INTO KHOMO-EA-HLABA STREET, LOAD, TURN LEFT INTO R28, PROCEED PAST SIMUNYE SETTLEMENT INTO FOURWAY STOP, THEN TURN RIGHT INTO N12, PROCEED TILL PROTEA, DROP OFF AND LOAD ALONG THE ROAD, PROCEED TILL LIBANON PRIVATE ROAD, DROP OFF AND PICK UP ALONG THE ROAD, PROCEED AND TURN LEFT INTO GLENHARVIE PRIVATE ROAD, PROCEED AND TURN LEFT INTO BARNSKLOOF DRIVE, DROP OFF AND PICK UP NEXT TO TOTAL GARAGE, PROCEED AND TURN LEFT INTO BARNSKLOOF DRIVE, DROP OFF AND PICK UP NEXT TO TOTAL GARAGE, PROCEED AND DROP OFF ALONG THE ROAD TILL STOP SIGN, THEN TURN LEFT INTO WATERSKLOOF STREET, PROCEED PASSING FOUR-WAY STOP, TURN RIGHT INTO BLOMSKLOOF STREET, DROP OFF AND PICK UP AT SPAR, PROCEED AND TURN RIGHT INTO DEVILLIERS KLOOF STREET, DROP OFF AND PICK UP AT SPAR, PROCEED AND TURN LEFT INTO GLENHARVIE/KLOOF PRIVATE ROAD, PROCEED AND RETURN THE SAME ROUTE, TURN LEFT INTO GLENHARVIE/KLOOF PRIVATE ROAD, PROCEED PASS KLOOF MINE OFFICES, DROP OFF AND PICK UP ALONG THE ROAD, PROCEED TO THREE WAY STOP AND TURN LEFT INTO KLOOF MINE TAXI RANK, DROP OFF AND LOAD AND BACK THE SAME ROUTE.
- 7.1.1.2 WESTONARIA MAIN TAXI RANK (DAVIES STREET) (Origin), POORTJIE MAIN TAXI RANK (Destination) -GPWRDMGWTS0515(1000VO1001H000050400)FROM WESTONARIA DAVIES STREET RANK, LOAD, PROCEED INTO PRESIDENT STREET, PROCEED INTO NEPTUNUS STREET, THEN TURN RIGHT INTO R28, PROCEED PASS FOUR WAY STOP, ALONG R28 DROP OFF, PROCEED TO ENGEN GARAGE DROP OFF AND PICK UP, PROCEED TO JACHFONTEIN, DROP OFF AND PICK UP, PROCEED AND TURN LEFT INTO A ROAD LEADING TO POORTJIE MAIN RANK, DROP OFF AND LOAD AND RETURN THE SAME ROUTE
- 7.1.1.2 BEKKERSDAL MAIN TAXI RANK KHOMO-EA-HLABA (Origin), WESTERN AREAS MINE MAIN TAXI RANK (Destination) - GPWRDMGWTS0538(1000VO1001GV00050401)FROM BEKKERSDAL MAIN TAXI RANK, LOAD, TURN LEFT INTO KHOMO-EA-HLABA STREET, TURN LEFT INTO R28, PROCEED PAST SIMUNYE SETTLEMENT, TURN LEFT INTO N12, THEN TURN RIGHT INTO PRIVATE ROAD LEADING TO WESTERN AREAS MINE TAXI RANK, DROP OFF AND LOAD. AND RETURN THE SAME ROUTE
- 7.1.1.2 WESTONARIA MAIN TAXI RANK (DAVIES STREET) (Origin), ELISBURG MINE TAXI RANK (Destination) -GPWRDMGWTS0509(1000VO1001GW00050402)FROM WESTONARIA DAVIES STREET RANK, LOAD, PROCEED INTO PRESIDENT STREET, PROCEED INTO VAN RIEBEECK STREET, PROCEED INTO NEPTUNUS STREET, THEN TURN RIGHT INTO R28, PROCEED PASS FOUR WAY STOP, DROP OFF AND PICK UP ALONG R28, PROCEED INTO R28 ROAD LEADING TO VEREENIGING, THEN TURN RIGHT INTO A PRIVATE ROAD PASSING HILLSHAVEN, DROP OFF AND PICK UP, THEN PROCEED INTO D1520 ROAD, TURN LEFT INTO A PRIVATE ROAD LEADING TO ELISBURG MINE TAXI RANK. DROP OFF AND LOAD AND RETURN THE SAME ROUTE.
- 7.1.1.2 WESTONARIA MAIN TAXI RANK (DAVIES STREET) (Origin), LENASIA & BARA STATION MAIN TAXI RANK (TRADE ROUTE MALL) (Destination) - GPWRDMGWTS0522(1000VO1001H300050403)FROM WESTONARIA DAVIES STREET RANK, LOAD, PROCEED INTO PRESIDENT STREET, PROCEED INTO VAN RIEBEECK STREET, PROCEED INTO NEPUTUNUS STREET, TURN RIGHT INTO R28, THEN LEFT INTO N12, PROCEED TO ZUURBEKOM GARAGE, DROP OFF AND LOAD, PROCEED INTO R558, LEADING TO LENASIA, PROCEED OVER THE RAILWAY CROSSING, PROCEED TO TRADE ROUTE MALL MAIN RANK, DROP OFF BACK, RETURN BACK TO N12 LEADING TO JOHANNESBURG, THEN TURN LEFT INTO OLD POTCHEFSTROOM ROAD, PROCEED TO PROTEA GARDEN MALL, DROP OFF, PROCEED TO MOROKA POLICE STATION, DROP OFF ALONG THE ROAD, PROCEED TO PIMVILLE, DROP OFF ALONG THE ROAD , PROCEED TO BARAGWANATH TAXI RANK, DROP OFF AND LOAD.

AND RETURN THE SAME ROUTE

7.1.1.2 WESTONARIA MAIN TAXI RANK (DAVIES STREET) (Origin), KLOOF MINE TAXI RANK (Destination) -GPWRDMGWTS0510(1000VO1001GX00050404)FROM WESTONARIA DAVIES STREET TAXI RANK, LOAD, TURN LEFT INTO PRESIDENT STYN STREET, TURN RIGHT INTO VAN RIEBEECK STREET, TURN RIGHT INTO JAN BLIGNAUT STREET, THEN TURN RIGHT INTO N12 LEADING TO POTCHEFSTROOM, THEN TURN LEFT INTO A PRIVATE ROAD, DROP OFF AND PICK UP, TURN LEFT INTO BURNSKLOOF DRIVE, DROP OFF NEXT TO TOTAL GARAGE, PROCEED AND TURN LEFT INTO WATERKLOOF STREET, PROCEED PASS FOURWAY STOP, TURN RIGHT INTO BLOMSKLOOF DRIVE, PROCEED AND DROP OFF AND PICK UP AT SPAR, PROCEED AND TURN RIGHT INTO DE VILLIERSKLOOF STREET, DROP OFF, PROCEED AND TURN LEFT INTO PROTEA AVENUE, DROP OFF, TURN BACK AT PINE STREET AND RETURN ALONG PROTEA AVENUE, TURN LEFT INTO GLENHARVIE ROAD, PROCEED PASS KLOOF MINE MAIN OFFICES, PROCEED AND TURN LEFT NEXT TO THE KLOOF OLD POST OFFICES, PROCEED AND TURN RIGHT INTO THE MAIN GATE, PROCEED INTO THE MINE TAXI RANK, DROP OFF AND LOAD.RETURN THE SAME ROUTE

- 7.1.1.2 WESTONARIA MAIN TAXI RANK (DAVIES STREET) (Origin), VENTERSPOST AND TOWNSHIP PICK UP POINT NEXT TO POST OFFICE (Destination) - GPWRDMGWTS0520(1001GU1001H100050406)FROM WESTONARIA FORBES RANK, LOAD, TURN LEFT INTO FORBES STREET, THEN LEFT INTO CONDRINGTON STREET, THEN RIGHT OVER THE RAILWAY CROSSING, PROCEED AND TURN LEFT INTO VANDERBIJL STREET, PROCEED STRAIGHT TO VENTERPOST MINE, DROP OFF AND LOAD, THEN PROCEED TO VENTERPOST TOWNSHIP, DROP OFF AND LOAD. AND RETURN THE SAME ROUTE.
- 7.1.1.3 WESTONARIA MAIN TAXI RANK (EDWARD STREET) (Origin), COOKE 3 MINE TAXI RANK (Destination) -GPWRDMGWTS0527(1001GU1001HB10050405)FROM WESTONARIA EDWARD STREET MAIN TAXI RANK, LOAD, TURN RIGHT FORBES STREET, PROCEED AND TURN LEFT INTO VAN REEBIEK STREET, TURN LEFT INTO NEPTUNUS STREET, TURN RIGHT INTO R28, TURN LEFT INTO N12, PROCEED PASS SIMUNYE EXT 4, TURN LEFT INTO COOK SECTION PRIVATE RD, PROCEED ACROSS RAILWAY LINE, PROCEED AND ENTER COOK 3 MINE TAXI RANK, DROP OFF AND LOAD. RETURN THE SAME ROUTE
- 7.1.1.3 WESTONARIA MAIN TAXI RANK (DAVIES STREET) (Origin), RANDFONTEIN STATION MAIN TAXI RANK (Destination) - GPWRDMGWTS0526(1001GT1001G110050407)FROM FORBES STREET TAXI RANK, LOAD, PROCEED INTO FORBES STREET, PROCEED INTO BOTHA STREET, PROCEED UP TO EDWARDS STREET, TURN RIGHT INTO R28, PROCEED TO PEZVALLEY ROAD, DROP OFF, PROCEED TO SEGAETSHO ROAD DROP OFF, PROCEED TO NGQONYELA STREET, DROP OFF, PROCEED TO FOUR-WAY STOP, DROP OFF, PROCEED TO MAIN REEF ROAD IN RANDFONTEIN, TURN LEFT INTO TWEEDE STREET, TURN RIGHT INTO VILLAGE STREET, DROP OFF, PROCEED TO SUTHERLAND STREET, TURN LEFT INTO RANDFONTEIN STATION TAXI RANK, DROP OFF AND LOAD AND RETURN THE SAME ROUTE.
- 7.1.1.3 BEKKERSDAL MAIN TAXI RANK KHOMO-EA-HLABA (Origin), LEEUDOORN MINE TAXI RANK (Destination) -GPWRDMGWTS0511(1001H51001GY00051613)FROM BEKKERSDAL MAIN TAXI RANK, LOAD, TURN RIGHT INTO KHOMO-EA-HLABA STREET, PROCEED TO R28 ROAD, TURN LEFT INTO R28, THEN TURN RIGHT INTO N12, LEADING TO POTCHEFSTROOM, THEN TURN LEFT INTO A PRIVATE ROAD, DROP OFF AND LOAD, PROCEED PASS GLENHARVIE, THEN TURN RIGHT INTO A PRIVATE ROAD LEADING TO LEEUDORN MINE TAXI RANK DROP OFF AND LOAD AND RETURN THE SAME ROUTE.
- 7.1.1.3 WESTONARIA MAIN TAXI RANK (DAVIES STREET) (Origin), LIBANON MINE TAXI RANK (Destination) -GPWRDMGWTS0514(1000VO1001GZ00051614)FROM WESTONARIA DAVIES STREET TAXI RANK, LOAD, TURN LEFT INTO PRESIDENT STYN STREET, TURN RIGHT INTO BOTHA STREET WHICH JOINS BRIDGES STREET, THEN PROCEED STRAIGHT TO LIBANON MINE TAXI RANK. DROP OFF AND LOAD. AND RETURN THE SAME ROUTE
- 7.1.1.3 WESTONARIA MAIN TAXI RANK (DAVIES STREET) (Origin), CARLETONVILLE MAIN TAXI RANK (Destination) -GPWRDMGWTS0528(1000VO10000M10051617)FROM DAVIES STREET TAXI RANK, LOAD, PROCEED INTO ALLEN STREET, TURN RIGHT INTO BOTHA STREET, TURN LEFT INTO LIBANON GOLD MINE PRIVATE ROAD, THEN TURN RIGHT INTO N12 (JOHANNESBURG-POTCHEFSTROOM ROAD), THEN TURN RIGHT INTO R501, PROCEED PASS COROBRICK, DROP OFF, PROCEED TO EAST-DRIEFONTEIN ROAD, DROP OFF, PROCEED TO WEST-DRIEFONTEIN ROAD, DROP OFF, PROCEED TO FOUR WAY STOP, TURN INTO AGNEW STREET, PROCEED OVER RAILWAY LINE INTO AGATE STREET,PROCEED PASS ANNAN ROAD, THEN TURN INTO ONYX AVENUE, THEN TURN LEFT INTO CARLETONVILLE TAXI RANK, DROP OFF AND LOAD. AND BACK SAME ROUTE.

1) AOGPGP01217	87 2) M MABASO 6305150204086	3) J2513 JOE SLO	DVO, KHUTSONG LOCATION,	
8		KHUTSONG, 24	499 BLACK UNION OF SOUTHERN	
		AFRICA TAXI C	DPERATORS	
not available	New OL	5) 1 x 13 (Seating))	
6)		Gazette Number:	GPGWR283(NEW APPLICATIONS) (18 May 2017)	

7.1.) Proposed List of Routes

7.1.1.) Minibus taxi-type service

7.1.1.1. CARLETONVILLE MAIN TAXI RANK (Origin), MARABASTAD MAIN TAXI RANK (Destination) -GPWRDM(BUSATO)0106(10000M1000LO10048562)FROM CARLTONVILLE MAIN TAXI RANK, LOAD, TURN RIGHT INTO ONYX RYLAAN, TURN LEFT INTO ANNAN ROAD, PROCEED AND TURN LEFT INTO STATION STREET, TURN RIGHT INTO ADA STREET, PROCEED INTO R500, PROCEED INTO R47,TURN RIGHT INTO R24, PROCEED INTO R563,TURN LEFT INTO R47, PROCEED AND JOIN R28. TURN LEFT INTO R511, ENTER CHURCH STREET AND

ENTER PRETORIA (MARABASTAD) TAXI RANK, DROP OFF AND LOAD, AND RETURN BACK THE SAME ROUTE TO CARLETONVILLE.

- 7.1.1.2. CARLETONVILLE MAIN TAXI RANK (Origin), EVATON TEMPORARY ALLOCATED TAXI RANK (Destination) -GPWRDM(BUSATO)0102(10000M1205SE10048565)FROM CARLTONVILLE MAIN TAXI RANK, LOAD TURN LEFT INTO OSMIUM STREET, TURN RIGHT INTO ANNAN ROAD, EXITING INTO R500 ROAD TO PARYS, TURN LEFT INTO RAATSAKRAAL ROAD AND TURN LEFT INTO GOLDEN HIGHWAY R553, TURN RIGHT INTO MOSHOESHOE STREET, TURN RIGHT INTO ADAMS STREET AND TURN LEFT INTO WEST STREET, ENTERING THE EVATON MAIN TAXI RANK, DROP OFF AND LOAD AND RETURN BACK TO CARLETONVILLE MAIN TAXI RANK.
- 7.1.1.3. CARLETONVILLE MAIN TAXI RANK (Origin), Randfontein Station (Randfontein) (Destination) -GPWRDM(BUSATO)0101(10000M1000C110048559)FROM CARLTONVILLE MAIN TAXI RANK, LOAD, TURN RIGHT INTO ONYX DRIVE; TURN LEFT INTO ANNAN ROAD, TURN RIGHT INTO STATION STREET, EXITING INTO R501 ROAD TO RANDFONTEIN. TURN LEFT INTO MERCEDES STREET, TURN LEFT INTO FEDLER STREET, TURN LEFT INTO SECOND STREET AND TURN RIGHT INTO STATION STREET TAXI RANK, DROP OFF AND LOAD AND RETURN BACK TO CARLTONVILLE MAIN TAXI RANK THE SAME ROUTE
- 7.1.1.4. CARLETONVILLE MAIN TAXI RANK (Origin), BLYBANK MAIN TAXI RANK (Destination) -GPWRDMBUSATO0103(10000M1001IE00050841)FROM CARLTONVILLE MAIN TAXI RANK, LOAD, TURN RIGHT INTO ONYX DRIVE, TURN LEFT INTO ANNAN ROAD, TURN RIGHT INTO STATION STREET, PROCEED AND JOIN R501, TURN RIGHT INTO SEALYHAM LAAN, TURN RIGHT INTO PELICAN STREET AND TURN RIGHT INTO QUAIL STREET, ENTER THE BLYBANK TAXI RANK ON QUAIL STREET, DROP OFF AND LOAD AND RETURN BACK TO CARLTONVILLE MAIN TAXI RANK ON THE SAME ROUTE

1) AOGPGP0121787 2) M MABASO 6305150204086 9	3) J2513 JOE SLOVO, KHUTSONG LOCATION, KHUTSONG, 2499 BLACK UNION OF SOUTHERN AFRICA TAXI OPERATORS
4) not available New OL6)	5) 1 x 13 (Seating) Gazette Number: GPGWR283(NEW APPLICATIONS) (18 May 2017)
	(18 May 2017)

7.1.) Proposed List of Routes

7.1.1.) Minibus taxi-type service

- 7.1.1.1. CARLETONVILLE MAIN TAXI RANK (Origin), MARABASTAD MAIN TAXI RANK (Destination) -GPWRDM(BUSATO)0106(10000M1000LO10048562)FROM CARLTONVILLE MAIN TAXI RANK, LOAD, TURN RIGHT INTO ONYX RYLAAN, TURN LEFT INTO ANNAN ROAD, PROCEED AND TURN LEFT INTO STATION STREET, TURN RIGHT INTO ADA STREET, PROCEED INTO R500, PROCEED INTO R47,TURN RIGHT INTO R24, PROCEED INTO R563,TURN LEFT INTO R47, PROCEED AND JOIN R28. TURN LEFT INTO R511, ENTER CHURCH STREET AND ENTER PRETORIA (MARABASTAD) TAXI RANK, DROP OFF AND LOAD, AND RETURN BACK THE SAME ROUTE TO CARLETONVILLE.
- 7.1.1.2. CARLETONVILLE MAIN TAXI RANK (Origin), EVATON TEMPORARY ALLOCATED TAXI RANK (Destination) -GPWRDM(BUSATO)0102(10000M1205SE10048565)FROM CARLTONVILLE MAIN TAXI RANK, LOAD TURN LEFT INTO OSMIUM STREET, TURN RIGHT INTO ANNAN ROAD, EXITING INTO R500 ROAD TO PARYS, TURN LEFT INTO RAATSAKRAAL ROAD AND TURN LEFT INTO GOLDEN HIGHWAY R553, TURN RIGHT INTO MOSHOESHOE STREET, TURN RIGHT INTO ADAMS STREET AND TURN LEFT INTO WEST STREET, ENTERING THE EVATON MAIN TAXI RANK, DROP OFF AND LOAD AND RETURN BACK TO CARLETONVILLE MAIN TAXI RANK.
- 7.1.1.3. CARLETONVILLE MAIN TAXI RANK (Origin), BLYBANK MAIN TAXI RANK (Destination) -GPWRDMBUSATO0103(10000M1001IE00050841)FROM CARLTONVILLE MAIN TAXI RANK, LOAD, TURN RIGHT INTO ONYX DRIVE, TURN LEFT INTO ANNAN ROAD, TURN RIGHT INTO STATION STREET, PROCEED AND JOIN R501, TURN RIGHT INTO SEALYHAM LAAN, TURN RIGHT INTO PELICAN STREET AND TURN RIGHT INTO QUAIL STREET, ENTER THE BLYBANK TAXI RANK ON QUAIL STREET, DROP OFF AND LOAD AND RETURN BACK TO CARLTONVILLE MAIN TAXI RANK ON THE SAME ROUTE
- 7.1.1.4. CARLETONVILLE MAIN TAXI RANK (Origin), Randfontein Station (Randfontein) (Destination) -GPWRDM(BUSATO)0101(10000M1000C110048559)FROM CARLTONVILLE MAIN TAXI RANK, LOAD, TURN RIGHT INTO ONYX DRIVE; TURN LEFT INTO ANNAN ROAD, TURN RIGHT INTO STATION STREET, EXITING INTO R501 ROAD TO RANDFONTEIN. TURN LEFT INTO MERCEDES STREET, TURN LEFT INTO FEDLER STREET, TURN LEFT INTO SECOND STREET AND TURN RIGHT INTO STATION STREET TAXI RANK, DROP OFF AND LOAD AND RETURN BACK TO CARLTONVILLE MAIN TAXI RANK THE SAME ROUTE

1) AOGPGP0121788 2) S D GAREGAE 5409215328087 3) 2433 MOSIDI STRE 0 1779 GREATER WE

3) 2433 MOSIDI STREET, BEKKERSAL, BEKKERSDAL, 1779 GREATER WESTONARIA TRANSPORT SERVICES

4) not available New OL6)


5) 1 x 22 (Seating) Gazette Number: GPGWR283(NEW APPLICATIONS) (18 May 2017)

- 7.1.) Proposed List of Routes
- 7.1.1.) Minibus taxi-type service
- 7.1.1.1. BEKKERSDAL MAIN TAXI RANK KHOMO-EA-HLABA (Origin), LIBANON MINE TAXI RANK (Destination) -GPWRDMGWTS0513(1001H51001GZ00050376)FROM BEKEKRSDAL MAIN RANK, LOAD, TURN LEFT INTO KHOMO-EA-HLABA STREET, PROCEED TO R28 ROAD,TURN LEFT INTO R28, TURN RIGHT INTO VANDERBIJL STREET, TURN LEFT AND PROCEED OVER THE RAIL-WAY CROSSING,THEN TURN RIGHT AND LEFT THEN PROCEED STRAIGHT AND TURN RIGHT INTO BRIDGES STREET, PROCEED STRAIGHT TO LIBANON MINE TAXI RANK, DROP OFF AND LOAD RETURN USING SAME ROUTE BACK TO BEKKERSDAL
- 7.1.1.2. BEKKERSDAL MAIN TAXI RANK KHOMO-EA-HLABA (Origin), POORTJIE MAIN TAXI RANK (Destination) -GWRDMGWTS0539(1001H51001H000050377)FROM BEKKERSDAL KHOMO-EA-HLABA TAXI RANK, LOAD, TURN LEFT INTO KHOMO-EA-HLABA STREET, PROCEED AND TURN LEFT INTO R28, PROCEED PASS FOURWAY STOP (JHB-POTCH), PROCEED ON R28 AND ENTER POORTJIE MAIN TAXI RANK, DROP OFF AND LOAD AND BACK USING SAME ROUTE TO BEKKERSDAL VIA WESTONARIA
- 7.1.1.3. BEKKERSDAL MAIN TAXI RANK KHOMO-EA-HLABA (Origin), KLOOF MINE TAXI RANK (Destination) -GPWRDMGWTS0519(1001H51001GX00050378)FROM BEKKERSDAL MAIN RANK INTO KHOMO-EA-HLABA STREET, LOAD, TURN LEFT INTO R28, PROCEED PAST SIMUNYE SETTLEMENT INTO FOURWAY STOP, THEN TURN RIGHT INTO N12, PROCEED TILL PROTEA, DROP OFF AND LOAD ALONG THE ROAD, PROCEED TILL LIBANON PRIVATE ROAD, DROP OFF AND PICK UP ALONG THE ROAD, PROCEED AND TURN LEFT INTO GLENHARVIE PRIVATE ROAD, PROCEED AND TURN LEFT INTO BARNSKLOOF DRIVE, DROP OFF AND PICK UP NEXT TO TOTAL GARAGE, PROCEED AND DROP OFF ALONG THE ROAD TILL STOP SIGN, THEN TURN LEFT INTO WATERSKLOOF STREET, PROCEED PASSING FOUR-WAY STOP, TURN RIGHT INTO BLOMSKLOOF STREET, DROP OFF AND PICK UP AT SPAR, PROCEED AND TURN RIGHT INTO DEVILLIERS KLOOF STREET, DROP OFF AND PICK UP AT SPAR, PROCEED AND TURN LEFT INTO GLENHARVIE/KLOOF PRIVATE ROAD, PROCEED PASS KLOOF MINE OFFICES, DROP OFF AND PICK UP ALONG THE ROAD, PROCEED AND DROP OFF/PICK WAY STOP AND TURN LEFT INTO KLOOF MINE TAXI RANK, DROP OFF AND LOAD AND BACK THE SAME ROUTE.
- 7.1.1.4. BEKKERSDAL MAIN TAXI RANK KHOMO-EA-HLABA (Origin), ELISBURG MINE TAXI RANK (Destination) -GPWRDMGWTS0518(1000141001GW00050379)FROM BEKKERSDAL MAIN RANK INTO KHOMO-EA-HLABA STREET, LOAD; PROCEED TO R28 ROAD, TURN LEFT INTO R28, THEN PROCEED STRAIGHT AND CROSS THE FOUR WAY STOP, DROP OFF AND PICK UP, THEN TURN RIGHT INTO A ROAD WHICH PASSES HILLSHAVEN, THEN TURN LEFT INTO A ROAD LEADING TOWARD THE MINE AND TURN LEFT INTO A PRIVATE MINE ROAD LEADING TO ELISBURG MINE RANK AND RETURN THE SAME ROUTE
- 7.1.1.5. BEKKERSDAL MAIN TAXI RANK KHOMO-EA-HLABA (Origin), POORTJIE MAIN TAXI RANK (Destination) -GPWRDMGWTS0516(1000141001H000050380)FROM BEKKERSDAL MAIN RANK KHOMO-EA-HLABA STREET, LOAD, TURN LEFT INTO R28, PROCEED PAST SIMUNYE SETTLEMENT, PROCEED PASS FOUR WAY STOP, PROCEED ALONG R28 TO ENGEN GARAGE, DROP OFF AND PICK UP, THEN PROCEED STRAIGHT ALONG A ROAD LEADING TO VEREENIGING THEN TURN LEFT INTO A ROAD LEADING TO POORTJIE TAXI RANK, DROP OFF AND LOAD AND RETURN THE SAME ROUTE.
- 7.1.1.6. WESTONARIA MAIN TAXI RANK (DAVIES STREET) (Origin), WESTERN AREAS MINE MAIN TAXI RANK (Destination) - GPWRDMGWTS0508(1000141001GV00050381)FROM WESTONARIA DAVIES STREET RANK, LOAD, PROCEED INTO PRESIDENT STREET, PROCEED INTO VAN RIEBECK STREET, PROCEED INTO NEPTUNUS STREET, THEN TURN RIGHT INTO R28, PROCEED AND TURN LEFT INTO N12, THEN TURN RIGHT INTO A PRIVATE ROAD LEADING STRAIGHT TO WESTERN AREAS MINE TAXI RANK, DROP OFF AND LOAD AND RETURN THE SAME ROUTE.
- 7.1.1.7. BEKKERSDAL MAIN TAXI RANK KHOMO-EA-HLABA (Origin), LEEUDOORN MINE TAXI RANK (Destination) -GPWRDMGWTS0533(1000141001GY00050382)FROM BEKKERSDAL MAIN RANK, LOAD, TURN LEFT INTO KHOMO-EA-HLABA STREET, PROCEED AND TURN LEFT INTO R28, THEN TURN RIGHT INTO N12, TURN LEFT INTO PRIVATE ROAD PASSING GLENHARVIE, THEN TURN RIGHT INTO LEEUDORN MINE TAXI RANK, DROP OFF AND LOAD. AND RETURN SAME ROUTE

- 7.1.1.8. BEKKERSDAL MAIN TAXI RANK KHOMO-EA-HLABA (Origin), LIBANON MINE TAXI RANK (Destination) -GPWRDMGWTS0534(1000141001GZ00050383)FROM BEKEKRSDAL MAIN RANK, LOAD, TURN LEFT INTO KHOMO-EA-HLABA STREET, PROCEED AND TURN LEFT INTO R28, TURN RIGHT INTO VANDERBIJL STREET, TURN LEFT AND PROCEED OVER RAILWAY LINE, TURN RIGHT INTO BRIDGES STREET, THEN PROCEED STRAIGHT TO LIBANON MINE TAXI RANK, DROP OFF AND LOAD RETURN USING SAME ROUTE BACK TO BEKKERSDAL
- 7.1.1.9. BEKKERSDAL MAIN TAXI RANK KHOMO-EA-HLABA (Origin), KLOOF MINE TAXI RANK (Destination) -GWRDMGWTS0536(1000141001GX00050384)FROM BEKKERSDAL MAIN RANK, LOAD, TURN LEFT INTO KHOMO-EA-HLABA STREET, PROCEED AND TURN LEFT INTO R28, TURN RIGHT INTO N12, THEN TURN LEFT INTO ROAD PASSING GLENHARVIE, THEN TURN LEFT INTO PRIVATE ROAD LEADING STRAIGHT TO KLOOF MINE TAXI RANK, DROP OFF AND LOAD AND RETURN BACK SAME ROUTE
- 7.1.1.1 BEKKERSDAL MAIN TAXI RANK KHOMO-EA-HLABA (Origin), CARLETONVILLE MAIN TAXI RANK (Destination) -GPWRDMGWTS0535(10001410000M10050385)FROM BEKKERSDAL MAIN RANK, LOAD, TURN LEFT INTO KHOMO-EA-HLABA STREET, PROCEED AND TURN LEFT INTO R28, PROCEED TILL FOUR-WAY STOP (JHB-POTCH), TURN RIGHT INTO N12 WEST, PROCEED AND TURN RIGHT INTO R501, PROCEED UNTIL FOUR-WAY STOP, TURN RIGHT INTO ADNEW STREET, PROCEED OVER RAILWAY LINE INTO AGATE STREET, PROCEED ACROSS ANNAN ROAD, PROCEED INTO ONXY AVENUE, THEN TURN LEFT INTO CARLETONVILLE TAXI RANK, DROP OFF AND LOAD AND BACK THE SAME ROUTE
- 7.1.1.1 BEKKERSDAL MAIN TAXI RANK KHOMO-EA-HLABA (Origin), ELISBURG MINE TAXI RANK (Destination) -GPWRDMGWTS0537(1000141001GW00050386)FROM BEKKERSDAL MAIN RANK, LOAD, TURN LEFT INTO KHOMO-EA-HLABA STREET, PROCEED AND TURN LEFT INTO R28,TURN RIGHT INTO N12, PROCEED STRAIGHT UNTIL TURNING RIGHT INTO ROAD PASSING HILLSHAVEN, TURN LEFT INTO ROAD LEADING TO ELISBURG MINE TAXI RANK, DROP OFF AND LOAD AND RETURN BACK TO BEKKERSDAL PASS WESTONARIA
- 7.1.1.1 BEKKERSDAL MAIN TAXI RANK KHOMO-EA-HLABA (Origin), VENTERSPOST AND TOWNSHIP PICK UP POINT NEXT TO POST OFFICE (Destination) - GPWRDMGWTS0532(1000141001H100050387)FROM BEKKERSDAL MAIN RANK, LOAD, TURN LEFT INTO KHOMO-EA-HLABA STREET, PROCEED STRAIGHT AND PASS THE R28, TURN RIGHT INTO A ROAD LEADING TO VENTERSPOST, PROCEED AND DROP OFF AT STOP SIGN, TURN RIGHT INTO VENTERSPOST PRIVATE ROAD, PROCEED AND ENTER VENTERSPOST TOWNSHIP TEMPORARY TAXI RANK NEXT TO POST OFFICE, DROP OFF AND LOAD. RETURN BACK THE SAME ROUTE
- 7.1.1.1 BEKKERSDAL MAIN TAXI RANK KHOMO-EA-HLABA (Origin), LERATON HOSPITAL TAXI RANK (Destination) -GPWRDMGWTS0531(1000141001H910050388)FROM BEKKERSDAL MAIN RANK, LOAD, TURN LEFT INTO KHOMO-EA-HLABA STREET, TURN LEFT INTO PANYA-PANYA STREET, PROCEED TO THE NORTH WEST EXIT, TURN RIGHT INTO THE ROAD BETWEEN R28 & R558, THEN STRAIGHT AND TURN LEFT INTO R559. THEN STRAIGHT AND PASS A FOURWAY STOP, AND LEFT INTO LERATONG HOSPITAL MAIN TAXI RANK, DROP OFF AND LOAD. AND RETURN SAME ROUTE
- 7.1.1.1 BEKKERSDAL MAIN TAXI RANK KHOMO-EA-HLABA (Origin), COOKE 1, 2,3 & DOORNKOP MINE TAXI RANK (Destination) - GPWRDMGWTS0530(1000141001HA10050389)FROM BEKKERSDAL MAIN RANK, LOAD, TURN LEFT INTO KHOMO-EA-HLABA STREET, TURN LEFT INTO PANYA-PANYA STREET, THEN PROCEED TOWARDS THE NORTH-WEST, EXIT INTO THE ROAD BETWEEN R28 & R559, THEN TURN RIGHT INTO COOKE 2 MINE RANK, DROP OFF AND LOAD, PROCEED TO COOKE 3 MINE RANK, DROP OFF AND LOAD,PROCEED TO COOKE 1 MINE RANK, DROP OFF AND LOAD,RETURN BACK TO R559, PROCEED AND TURN LEFT INTO R558, PROCEED AND RETURN THE SAME ROUTE TO BEKKERSDAL
- 7.1.1.1 BEKKERSDAL MAIN TAXI RANK KHOMO-EA-HLABA (Origin), LENASIA & BARA MAIN TAXI RANK (STATRADE ROUTE MALL) (Destination) GPWRDMGWTS0521(1000141001H200050390)FROM BEKKERSDAL MAIN RANK, RIGHT INTO KHOMO-EA-HLABA STREET, LOAD, THEN TURN LEFT INTO R28, THEN TURN LEFT INTO N12 LEADING TO JOHANNESBURG, THEN TURN RIGHT INTO R558 LEADING TO LENASIA, THEN TURN LEFT AND PROCEED OVER THE RAILWAY CROSSING, PROCEED TO MAIN RANK TRADE ROUTE MALL, DROP OFF, THEN BACK TO N12 LEADING TO JOHANNESBURG, THEN TURN LEFT INTO OLD POTCHEFSTROOM ROAD, STRAIGHT, PASS PROTEA GARDENS MALL, DROP OFF, PROCEED TO MOROKA POLICE STATION, DROP OFF ALONG THE ROAD, PROCEED TO PIMVILLE, DROP OFF, PROCEED TO BARAGWANATH TAXI RANK, DROP OFF AND LOAD AND RETURN THE SAME ROUTE.

CONTINUES ON PAGE 642 - PART 6

This gazette is also available free online at www.gpwonline.co.za



- 7.1.1.1 BEKKERSDAL MAIN TAXI RANK KHOMO-EA-HLABA (Origin), WESTERN AREAS MINE MAIN TAXI RANK (Destination) - GPWRDMGWTS0517(1000141001GV00050391)FROM BEKKERSDAL MAIN RANK KHOMO-EA-HLABA STREET, LOAD,TURN LEFT INTO R28 PROCEED, PROCEED PAST SIMUNYE SETTLEMENT, PROCEED TO FOUR WAY STOP, DROP OFF AND LOAD THEN TURN LEFT INTO N12, THEN TURN RIGHT INTO A PRIVATE ROAD LEADING STRAIGHT TO WESTERN AREAS MINE TAXI RANK, DROP OFF AND LOAD AND RETURN THE SAME ROUTE
- 7.1.1.1 WESTONARIA MAIN TAXI RANK (DAVIES STREET) (Origin), LIBANON MINE TAXI RANK (Destination) -GPWRDMGWTS0514(1000VO1001GZ00051614)FROM WESTONARIA DAVIES STREET TAXI RANK, LOAD, TURN LEFT INTO PRESIDENT STYN STREET, TURN RIGHT INTO BOTHA STREET WHICH JOINS BRIDGES STREET, THEN PROCEED STRAIGHT TO LIBANON MINE TAXI RANK. DROP OFF AND LOAD. AND RETURN THE SAME ROUTE
- 7.1.1.1 WESTONARIA MAIN TAXI RANK (DAVIES STREET) (Origin), CARLETONVILLE MAIN TAXI RANK (Destination) -GPWRDMGWTS0528(1000VO10000M10051617)FROM DAVIES STREET TAXI RANK, LOAD, PROCEED INTO ALLEN STREET, TURN RIGHT INTO BOTHA STREET, TURN LEFT INTO LIBANON GOLD MINE PRIVATE ROAD, THEN TURN RIGHT INTO N12 (JOHANNESBURG-POTCHEFSTROOM ROAD), THEN TURN RIGHT INTO R501, PROCEED PASS COROBRICK, DROP OFF, PROCEED TO EAST-DRIEFONTEIN ROAD, DROP OFF, PROCEED TO WEST-DRIEFONTEIN ROAD, DROP OFF, PROCEED TO FOUR WAY STOP, TURN INTO AGNEW STREET, PROCEED OVER RAILWAY LINE INTO AGATE STREET,PROCEED PASS ANNAN ROAD, THEN TURN INTO ONYX AVENUE, THEN TURN LEFT INTO CARLETONVILLE TAXI RANK, DROP OFF AND LOAD. AND BACK SAME ROUTE.
- 7.1.1.1 BEKKERSDAL MAIN TAXI RANK KHOMO-EA-HLABA (Origin), LEEUDOORN MINE TAXI RANK (Destination) -GPWRDMGWTS0511(1001H51001GY00051613)FROM BEKKERSDAL MAIN TAXI RANK, LOAD, TURN RIGHT INTO KHOMO-EA-HLABA STREET, PROCEED TO R28 ROAD, TURN LEFT INTO R28, THEN TURN RIGHT INTO N12, LEADING TO POTCHEFSTROOM, THEN TURN LEFT INTO A PRIVATE ROAD, DROP OFF AND LOAD, PROCEED PASS GLENHARVIE, THEN TURN RIGHT INTO A PRIVATE ROAD LEADING TO LEEUDORN MINE TAXI RANK DROP OFF AND LOAD AND RETURN THE SAME ROUTE.
- 7.1.1.2 WESTONARIA MAIN TAXI RANK (EDWARD STREET) (Origin), COOKE 3 MINE TAXI RANK (Destination) -GPWRDMGWTS0527(1001GU1001HB10050405)FROM WESTONARIA EDWARD STREET MAIN TAXI RANK, LOAD, TURN RIGHT FORBES STREET, PROCEED AND TURN LEFT INTO VAN REEBIEK STREET, TURN LEFT INTO NEPTUNUS STREET, TURN RIGHT INTO R28, TURN LEFT INTO N12, PROCEED PASS SIMUNYE EXT 4, TURN LEFT INTO COOK SECTION PRIVATE RD, PROCEED ACROSS RAILWAY LINE, PROCEED AND ENTER COOK 3 MINE TAXI RANK, DROP OFF AND LOAD. RETURN THE SAME ROUTE
- 7.1.1.2 WESTONARIA MAIN TAXI RANK (DAVIES STREET) (Origin), RANDFONTEIN STATION MAIN TAXI RANK (Destination) - GPWRDMGWTS0526(1001GT1001G110050407)FROM FORBES STREET TAXI RANK, LOAD, PROCEED INTO FORBES STREET, PROCEED INTO BOTHA STREET, PROCEED UP TO EDWARDS STREET, TURN RIGHT INTO R28, PROCEED TO PEZVALLEY ROAD, DROP OFF, PROCEED TO SEGAETSHO ROAD DROP OFF, PROCEED TO NGQONYELA STREET, DROP OFF, PROCEED TO FOUR-WAY STOP, DROP OFF, PROCEED TO MAIN REEF ROAD IN RANDFONTEIN, TURN LEFT INTO TWEEDE STREET, TURN RIGHT INTO VILLAGE STREET, DROP OFF, PROCEED TO SUTHERLAND STREET, TURN LEFT INTO RANDFONTEIN STATION TAXI RANK, DROP OFF AND LOAD AND RETURN THE SAME ROUTE.
- 7.1.1.2 WESTONARIA MAIN TAXI RANK (DAVIES STREET) (Origin), VENTERSPOST AND TOWNSHIP PICK UP POINT NEXT TO POST OFFICE (Destination) - GPWRDMGWTS0520(1001GU1001H100050406)FROM WESTONARIA FORBES RANK, LOAD, TURN LEFT INTO FORBES STREET, THEN LEFT INTO CONDRINGTON STREET, THEN RIGHT OVER THE RAILWAY CROSSING, PROCEED AND TURN LEFT INTO VANDERBIJL STREET, PROCEED STRAIGHT TO VENTERPOST MINE, DROP OFF AND LOAD, THEN PROCEED TO VENTERPOST TOWNSHIP, DROP OFF AND LOAD. AND RETURN THE SAME ROUTE.
- 7.1.1.2 WESTONARIA MAIN TAXI RANK (DAVIES STREET) (Origin), KLOOF MINE TAXI RANK (Destination) -GPWRDMGWTS0510(1000VO1001GX00050404)FROM WESTONARIA DAVIES STREET TAXI RANK, LOAD, TURN LEFT INTO PRESIDENT STYN STREET, TURN RIGHT INTO VAN RIEBEECK STREET, TURN RIGHT INTO JAN BLIGNAUT STREET, THEN TURN RIGHT INTO N12 LEADING TO POTCHEFSTROOM, THEN TURN LEFT INTO A PRIVATE ROAD, DROP OFF AND PICK UP, TURN LEFT INTO BURNSKLOOF DRIVE, DROP OFF NEXT TO TOTAL GARAGE, PROCEED AND TURN LEFT INTO WATERKLOOF STREET, PROCEED PASS FOURWAY STOP, TURN RIGHT INTO BLOMSKLOOF DRIVE, PROCEED AND DROP OFF AND PICK UP AT SPAR, PROCEED AND TURN RIGHT INTO DE VILLIERSKLOOF STREET, DROP OFF, PROCEED AND TURN LEFT INTO PROTEA AVENUE, DROP OFF, TURN BACK AT PINE STREET AND RETURN ALONG PROTEA AVENUE, TURN LEFT INTO GLENHARVIE ROAD, PROCEED PASS KLOOF MINE MAIN OFFICES, PROCEED AND TURN LEFT NEXT TO THE KLOOF OLD POST OFFICES, PROCEED AND TURN RIGHT INTO THE MINE MAIN GATE, PROCEED INTO THE

MINE TAXI RANK, DROP OFF AND LOAD.RETURN THE SAME ROUTE

- 7.1.1.2 BEKKERSDAL MAIN TAXI RANK KHOMO-EA-HLABA (Origin), WESTERN AREAS MINE MAIN TAXI RANK (Destination) - GPWRDMGWTS0538(1000VO1001GV00050401)FROM BEKKERSDAL MAIN TAXI RANK, LOAD, TURN LEFT INTO KHOMO-EA-HLABA STREET, TURN LEFT INTO R28, PROCEED PAST SIMUNYE SETTLEMENT, TURN LEFT INTO N12, THEN TURN RIGHT INTO PRIVATE ROAD LEADING TO WESTERN AREAS MINE TAXI RANK, DROP OFF AND LOAD. AND RETURN THE SAME ROUTE
- 7.1.1.2 WESTONARIA MAIN TAXI RANK (DAVIES STREET) (Origin), LENASIA & BARA STATION MAIN TAXI RANK (TRADE ROUTE MALL) (Destination) GPWRDMGWTS0522(1000VO1001H300050403)FROM WESTONARIA DAVIES STREET RANK, LOAD, PROCEED INTO PRESIDENT STREET, PROCEED INTO VAN RIEBEECK STREET, PROCEED INTO NEPUTUNUS STREET, TURN RIGHT INTO R28, THEN LEFT INTO N12, PROCEED TO ZUURBEKOM GARAGE, DROP OFF AND LOAD, PROCEED INTO R558, LEADING TO LENASIA, PROCEED OVER THE RAILWAY CROSSING, PROCEED TO TRADE ROUTE MALL MAIN RANK, DROP OFF BACK, RETURN BACK TO N12 LEADING TO JOHANNESBURG, THEN TURN LEFT INTO OLD POTCHEFSTROOM ROAD, PROCEED TO PROTEA GARDEN MALL, DROP OFF, PROCEED TO MOROKA POLICE STATION, DROP OFF ALONG THE ROAD, PROCEED TO PIMVILLE, DROP OFF ALONG THE ROAD , PROCEED TO BARAGWANATH TAXI RANK, DROP OFF AND LOAD.

AND RETURN THE SAME ROUTE

- 7.1.1.2 WESTONARIA MAIN TAXI RANK (DAVIES STREET) (Origin), ELISBURG MINE TAXI RANK (Destination) -GPWRDMGWTS0509(1000VO1001GW00050402)FROM WESTONARIA DAVIES STREET RANK, LOAD, PROCEED INTO PRESIDENT STREET, PROCEED INTO VAN RIEBEECK STREET, PROCEED INTO NEPTUNUS STREET, THEN TURN RIGHT INTO R28, PROCEED PASS FOUR WAY STOP, DROP OFF AND PICK UP ALONG R28, PROCEED INTO R28 ROAD LEADING TO VEREENIGING, THEN TURN RIGHT INTO A PRIVATE ROAD PASSING HILLSHAVEN, DROP OFF AND PICK UP, THEN PROCEED INTO D1520 ROAD, TURN LEFT INTO A PRIVATE ROAD LEADING TO ELISBURG MINE TAXI RANK. DROP OFF AND LOAD AND RETURN THE SAME ROUTE.
- 7.1.1.2 WESTONARIA MAIN TAXI RANK (DAVIES STREET) (Origin), LEEUDOORN MINE TAXI RANK (Destination) -GPWRDMGWTS0512(1000VO1001GY00050399)FROM WESTONARIA DAVIES STREET MAIN RANK, LOAD, TURN LEFT INTO PRESIDENT STEIN STREET, PROCEED AND TURN RIGHT INTO VAN BIEBEEK STREET, TURN RIGHT INTO JAN BLIGNAUT ROAD, PROCEED AND JOIN N12 LEADING TO POTCEFSTROOM, THEN TURN LEFT INTO A PRIVATE ROAD, DROP OFF AND LOAD, PROCEED PASS GLENHARVIE, THEN TURN RIGHT INTO A PRIVATE ROAD LEADING TO LEEUDORN MINE TAXI RANK, DROP OFF AND LOAD AND RETURN THE SAME ROUTE
- 7.1.1.2 WESTONARIA MAIN TAXI RANK (DAVIES STREET) (Origin), POORTJIE MAIN TAXI RANK (Destination) -GPWRDMGWTS0515(1000VO1001H000050400)FROM WESTONARIA DAVIES STREET RANK, LOAD, PROCEED INTO PRESIDENT STREET, PROCEED INTO NEPTUNUS STREET, THEN TURN RIGHT INTO R28, PROCEED PASS FOUR WAY STOP, ALONG R28 DROP OFF, PROCEED TO ENGEN GARAGE DROP OFF AND PICK UP, PROCEED TO JACHFONTEIN, DROP OFF AND PICK UP, PROCEED AND TURN LEFT INTO A ROAD LEADING TO POORTJIE MAIN RANK, DROP OFF AND LOAD AND RETURN THE SAME ROUTE
- 7.1.1.2 WESTONARIA MAIN TAXI RANK (FORGES STREET) (Origin), RANDFONTEIN STATION MAIN TAXI RANK (Destination) - GPWRDMGWTS0501(1001GT1001G110050397)FROM WESTONARIA FORBES STREET MAIN TAXI RANK, LOAD, PROCEED INTO FORBES STREET, PROCEED INTO BOTHA STREET, PROCEED TO EDWARD STREET, PROCEED INTO R28, DROP-OFF AND LOAD NEXT TO SEGAETSHO ROAD, PROCEED TO NGQONYELA STREET, DROP -OFF AND PICK UP, PROCEED TO FOUR WAYS STOP, DROP OFF, PROCEED TO RANDFONTEIN MAIN REEF ROAD AND THEN TURN LEFT INTO TWEEDE STREET, TURN RIGHT INTO VILLAGE STREET, DROP OFF, PROCEED TO SUTHERLAND STREET, TURN RIGHT INTO RANDFONTEIN STATION MAIN TAXI RANK, DROP OFF AND LOAD. RETURN THE SAME ROUTE
- 7.1.1.3 BEKKERSDAL MAIN TAXI RANK KHOMO-EA-HLABA (Origin), RANDFONTEIN STATION MAIN TAXI RANK (Destination) - GPWRDMGWTS0525(1000141001G110050398)FROM KHOMO-EA-HLABA STREET, LOAD, TURN RIGHT INTO R28 TO RANDFONTEIN, PROCEED TO PELZVALLEY ROAD, DROP OFF AND PICK UP ALONG THE ROAD, PROCEED TO SEGAETSHO ROAD, DROP OFF AND PICK UP, PROCEED TO NGQONYELA STREET, DROP OFF AND PICK UP, PROCEED TO FOUR WAY STOP, DROP OFF, PROCEED TO RANDFONTEIN MAIN REEF ROAD, TURN LEFT INTO TWEEDE STREET, AND TURN RIGHT INTO VILLAGE STREET, DROP OFF, PROCEED TO SUTHERLAND STREET, TURN LEFT AND ENTER RANDFONTEIN STATION MAIN TAXI RANK, DROP OFF AND LOAD AND RETURN SAME ROUTE.
- 7.1.1.3 BEKKERSDAL MAIN TAXI RANK KHOMO-EA-HLABA (Origin), WESTONARIA MAIN TAXI RANK (EDWARD STREET)

(Destination) - GPWRDMGWTS0505(1000141001GU00050392)FROM BEKKERSDAL MAIN TAXI RANK, LOAD, TURN RIGHT INTO KHOMO-EA-HLABA STREET, PROCEED AND TURN LEFT INTO R28, PROCEED AND TURN RIGHT INTO VAN DER BEIJL STREET. DROP OFF AND PICK UP, PROCEED TO GRINAKER, DROP OFF AND PICK UP, THEN TURN LEFT TO RAILWAY CROSSING, THEN TURN RIGHT INTO INDUSTRIAL AREA INTO DARFCALL STREET, PROCEED AND TURN LEFT INTO EDWARD AVENUE, PROCEED AND TURN RIGHT INTO THE WESTONARIA EDWARD STREET TAXI RANK. DROP OFF AND LOAD.

RETURN THE SAM EROUTE

ALTERNATIVELY: FROM R28, DROP OFF AT REAKAGA ROAD, PROCEED AND TURN BACK INTO EDWARD STREET, PROCEED ON EDWARD AND DROP OFF ALONG THE ROAD, PROCEED UNTIL YOU EBTER THE WESTONARION EDWARD STREET TAXI RANK

RETURN: TURN RIGHT INTO FORBES STREET, TURN LEFT INTO BOTHA STREET, TURN RIGHT INTO EDWARD STREET, AND PROCEED THROUGH THE SAME ROUTE TO BEKKERSDAL MAIN TAXI RANK.

- 7.1.1.3 BEKKERSDAL MAIN TAXI RANK KHOMO-EA-HLABA (Origin), CARLETONVILLE MAIN TAXI RANK (Destination) -GPWRDMGWTS0529(10001410000M10050393)FROM BEKKERSDAL TAXI RANK ON KHOMO-EA-HLABA STREET, LOAD, TURN LEFT INTO R28, PROCEED PAST SIMUNYE SETTLEMENT UNTIL FOURWAY STOP (JOHANNESBURG-POTCHEFSTROOM). TURN RIGHT INTO N12 WEST, PROCEED AND TURN RIGHT INTO R501, PROCEED TO COROBRICK, DROP OFF, PROCEED TO EAST-DRIEFONTEIN ROAD, DROP OFF, PROCEED TO WEST-DRIEFONTEIN ROAD, DROP OFF, PROCEED TO FOURWAY STOP, TURN RIGHT INTO AGNEW ROAD, PROCEED OVER RAILWAY LINE INTO AGATE STREET, PROCEED PASS ANNAN ROAD, THEN TURN INTO ONXY AVENUE, AND THEN TURN LEFT INTO CARLETONVILLE TAXI RANK, DROP OFF AND LOAD AND BACK THE SAME ROUTE
- 7.1.1.3 BEKKERSDAL MAIN TAXI RANK KHOMO-EA-HLABA (Origin), JOHANNESBURG WANDERES MAIN RANK (Destination) - GPWRDMGWTS0524(1000141001H600050394)FROM BEKKERSDAL TAXI RANK, LOAD, PROCEED INTO KHOMO-EA-HLABA STREET, PROCEED PASS BEKKERSDAL WEST CLINIC UNTIL STOP SIGN, TURN RIGHT INTO R28. AT THE FOUR-WAY STOP, TURN LEFT INTO N12, PROCEED PASS ZUURBEKOM GARAGE, DROP OFF AND PICK UP, PROCEED TO LENZ N12 ROBOT, DROP OFF ALONG THE ROAD, PROCEED PASS THE SOWETO TURN-OFF, PROCEED ON N12, TURN LEFT INTO M2 EAST AND THEN TURN INTO RISSIK STREET. TURN RIGHT INTO BREE STREET AND THEN TURN LEFT INTO WANDERERS STREET, PROCEED AND ENTER WANDERES TAXI RANK. DROP OFF AND LOAD AND BACK THE SAME ROUTE.
- 7.1.1.3 BEKKERSDAL MAIN TAXI RANK KHOMO-EA-HLABA (Origin), MACHAENENG TAXI RANK (Destination) -GPWRDMGWTS0547(1000141001H800050395)FROM BEKKERSDAL TAXI RANK, LOAD, TURN LEFT INTO KHOMO-EA-HLABA STREET, PROCEED AND TURN LEFT INTO R28 TO VEREENIGING, PROCEED AND PASS THE JHB-POTCH FOUR-WAY STOP. PROCEED ON R28 AND TURN LEFT INTO GOLDEN HIGHWAY, AND TURN RIGHT INTO EVATON. COLLECT HAWKERS FROM THE FOLLOWING ADDRESS – 293 AVENDAL RD, 276 BATES ROAD, 293 WEST ROAD, 380 AVONDAL ROAD, 277 AVONDAL RD BACK THE SAME ROUTE

1) AOGPGP0121788 2) PE SEBOA 50040457 1	67081 3) 2487 MOSIDI STR, BEKKERSDAL, WESTONARIA, 1779 GREATER WESTONARIA TRANSPORT SERVICES
4) not available New OL	5) 1 x 15 (Seating)
6)	Gazette Number: GPGWR283(NEW APPLICATIONS) (18 May 2017)

- 7.1.) Proposed List of Routes
- 7.1.1.) Minibus taxi-type service
- 7.1.1.1. BEKKERSDAL MAIN TAXI RANK KHOMO-EA-HLABA (Origin), JOHANNESBURG WANDERES MAIN RANK (Destination) - GPWRDMGWTS0524(1000141001H600050394)FROM BEKKERSDAL TAXI RANK, LOAD, PROCEED INTO KHOMO-EA-HLABA STREET, PROCEED PASS BEKKERSDAL WEST CLINIC UNTIL STOP SIGN, TURN RIGHT INTO R28. AT THE FOUR-WAY STOP, TURN LEFT INTO N12, PROCEED PASS ZUURBEKOM GARAGE, DROP OFF AND PICK UP, PROCEED TO LENZ N12 ROBOT, DROP OFF ALONG THE ROAD, PROCEED PASS THE SOWETO TURN-OFF, PROCEED ON N12, TURN LEFT INTO M2 EAST AND THEN TURN INTO RISSIK STREET. TURN RIGHT INTO BREE STREET AND THEN TURN LEFT INTO WANDERERS STREET, PROCEED AND ENTER WANDERES TAXI RANK. DROP OFF AND LOAD AND BACK THE SAME ROUTE.
- 7.1.1.2. BEKKERSDAL MAIN TAXI RANK KHOMO-EA-HLABA (Origin), MACHAENENG TAXI RANK (Destination) -GPWRDMGWTS0547(1000141001H800050395)FROM BEKKERSDAL TAXI RANK, LOAD, TURN LEFT INTO KHOMO-EA-HLABA STREET, PROCEED AND TURN LEFT INTO R28 TO VEREENIGING, PROCEED AND PASS THE

JHB-POTCH FOUR-WAY STOP. PROCEED ON R28 AND TURN LEFT INTO GOLDEN HIGHWAY, AND TURN RIGHT INTO EVATON. COLLECT HAWKERS FROM THE FOLLOWING ADDRESS – 293 AVENDAL RD, 276 BATES ROAD, 293 WEST ROAD, 380 AVONDAL ROAD, 277 AVONDAL RD BACK THE SAME ROUTE

7.1.1.3. BEKKERSDAL MAIN TAXI RANK KHOMO-EA-HLABA (Origin), WESTONARIA MAIN TAXI RANK (EDWARD STREET) (Destination) - GPWRDMGWTS0505(1000141001GU00050392)FROM BEKKERSDAL MAIN TAXI RANK, LOAD, TURN RIGHT INTO KHOMO-EA-HLABA STREET, PROCEED AND TURN LEFT INTO R28, PROCEED AND TURN RIGHT INTO VAN DER BEIJL STREET. DROP OFF AND PICK UP, PROCEED TO GRINAKER, DROP OFF AND PICK UP, THEN TURN LEFT TO RAILWAY CROSSING, THEN TURN RIGHT INTO INDUSTRIAL AREA INTO DARFCALL STREET, PROCEED AND TURN LEFT INTO EDWARD AVENUE, PROCEED AND TURN RIGHT INTO THE WESTONARIA EDWARD STREET TAXI RANK. DROP OFF AND LOAD.

RETURN THE SAM EROUTE

ALTERNATIVELY: FROM R28, DROP OFF AT REAKAGA ROAD, PROCEED AND TURN BACK INTO EDWARD STREET, PROCEED ON EDWARD AND DROP OFF ALONG THE ROAD, PROCEED UNTIL YOU EBTER THE WESTONARION EDWARD STREET TAXI RANK

RETURN: TURN RIGHT INTO FORBES STREET, TURN LEFT INTO BOTHA STREET, TURN RIGHT INTO EDWARD STREET, AND PROCEED THROUGH THE SAME ROUTE TO BEKKERSDAL MAIN TAXI RANK.

- 7.1.1.4. BEKKERSDAL MAIN TAXI RANK KHOMO-EA-HLABA (Origin), CARLETONVILLE MAIN TAXI RANK (Destination) -GPWRDMGWTS0529(10001410000M10050393)FROM BEKKERSDAL TAXI RANK ON KHOMO-EA-HLABA STREET, LOAD, TURN LEFT INTO R28, PROCEED PAST SIMUNYE SETTLEMENT UNTIL FOURWAY STOP (JOHANNESBURG-POTCHEFSTROOM). TURN RIGHT INTO N12 WEST, PROCEED AND TURN RIGHT INTO R501, PROCEED TO COROBRICK, DROP OFF, PROCEED TO EAST-DRIEFONTEIN ROAD, DROP OFF, PROCEED TO WEST-DRIEFONTEIN ROAD, DROP OFF, PROCEED TO FOURWAY STOP, TURN RIGHT INTO AGNEW ROAD, PROCEED OVER RAILWAY LINE INTO AGATE STREET, PROCEED PASS ANNAN ROAD, THEN TURN INTO ONXY AVENUE, AND THEN TURN LEFT INTO CARLETONVILLE TAXI RANK, DROP OFF AND LOAD AND BACK THE SAME ROUTE
- 7.1.1.5. WESTONARIA MAIN TAXI RANK (FORGES STREET) (Origin), RANDFONTEIN STATION MAIN TAXI RANK (Destination) - GPWRDMGWTS0501(1001GT1001G110050397)FROM WESTONARIA FORBES STREET MAIN TAXI RANK, LOAD, PROCEED INTO FORBES STREET, PROCEED INTO BOTHA STREET, PROCEED TO EDWARD STREET, PROCEED INTO R28, DROP-OFF AND LOAD NEXT TO SEGAETSHO ROAD, PROCEED TO NGQONYELA STREET, DROP -OFF AND PICK UP, PROCEED TO FOUR WAYS STOP, DROP OFF, PROCEED TO RANDFONTEIN MAIN REEF ROAD AND THEN TURN LEFT INTO TWEEDE STREET, TURN RIGHT INTO VILLAGE STREET, DROP OFF, PROCEED TO SUTHERLAND STREET, TURN RIGHT INTO RANDFONTEIN STATION MAIN TAXI RANK, DROP OFF AND LOAD. RETURN THE SAME ROUTE
- 7.1.1.6. BEKKERSDAL MAIN TAXI RANK KHOMO-EA-HLABA (Origin), RANDFONTEIN STATION MAIN TAXI RANK (Destination) - GPWRDMGWTS0525(1000141001G110050398)FROM KHOMO-EA-HLABA STREET, LOAD, TURN RIGHT INTO R28 TO RANDFONTEIN, PROCEED TO PELZVALLEY ROAD, DROP OFF AND PICK UP ALONG THE ROAD, PROCEED TO SEGAETSHO ROAD, DROP OFF AND PICK UP, PROCEED TO NGQONYELA STREET, DROP OFF AND PICK UP, PROCEED TO FOUR WAY STOP, DROP OFF, PROCEED TO RANDFONTEIN MAIN REEF ROAD, TURN LEFT INTO TWEEDE STREET, AND TURN RIGHT INTO VILLAGE STREET, DROP OFF, PROCEED TO SUTHERLAND STREET, TURN LEFT AND ENTER RANDFONTEIN STATION MAIN TAXI RANK, DROP OFF AND LOAD AND RETURN SAME ROUTE.
- 7.1.1.7. WESTONARIA MAIN TAXI RANK (DAVIES STREET) (Origin), LEEUDOORN MINE TAXI RANK (Destination) -GPWRDMGWTS0512(1000VO1001GY00050399)FROM WESTONARIA DAVIES STREET MAIN RANK, LOAD, TURN LEFT INTO PRESIDENT STEIN STREET, PROCEED AND TURN RIGHT INTO VAN BIEBEEK STREET, TURN RIGHT INTO JAN BLIGNAUT ROAD, PROCEED AND JOIN N12 LEADING TO POTCEFSTROOM, THEN TURN LEFT INTO A PRIVATE ROAD, DROP OFF AND LOAD, PROCEED PASS GLENHARVIE, THEN TURN RIGHT INTO A PRIVATE ROAD LEADING TO LEEUDORN MINE TAXI RANK, DROP OFF AND LOAD AND RETURN THE SAME ROUTE
- 7.1.1.8. WESTONARIA MAIN TAXI RANK (DAVIES STREET) (Origin), POORTJIE MAIN TAXI RANK (Destination) -GPWRDMGWTS0515(1000VO1001H000050400)FROM WESTONARIA DAVIES STREET RANK, LOAD, PROCEED INTO PRESIDENT STREET, PROCEED INTO NEPTUNUS STREET, THEN TURN RIGHT INTO R28, PROCEED PASS FOUR WAY STOP, ALONG R28 DROP OFF, PROCEED TO ENGEN GARAGE DROP OFF AND PICK UP, PROCEED TO JACHFONTEIN, DROP OFF AND PICK UP, PROCEED AND TURN LEFT INTO A ROAD LEADING TO POORTJIE MAIN RANK, DROP OFF AND LOAD AND RETURN THE SAME ROUTE
- 7.1.1.9. BEKKERSDAL MAIN TAXI RANK KHOMO-EA-HLABA (Origin), WESTERN AREAS MINE MAIN TAXI RANK

(Destination) - GPWRDMGWTS0538(1000VO1001GV00050401)FROM BEKKERSDAL MAIN TAXI RANK. LOAD. TURN LEFT INTO KHOMO-EA-HLABA STREET, TURN LEFT INTO R28, PROCEED PAST SIMUNYE SETTLEMENT, TURN LEFT INTO N12, THEN TURN RIGHT INTO PRIVATE ROAD LEADING TO WESTERN AREAS MINE TAXI RANK, DROP OFF AND LOAD.

AND RETURN THE SAME ROUTE

- 7.1.1.1 WESTONARIA MAIN TAXI RANK (DAVIES STREET) (Origin), ELISBURG MINE TAXI RANK (Destination) -GPWRDMGWTS0509(1000VO1001GW00050402)FROM WESTONARIA DAVIES STREET RANK, LOAD, PROCEED INTO PRESIDENT STREET, PROCEED INTO VAN RIEBEECK STREET, PROCEED INTO NEPTUNUS STREET, THEN TURN RIGHT INTO R28, PROCEED PASS FOUR WAY STOP, DROP OFF AND PICK UP ALONG R28, PROCEED INTO R28 ROAD LEADING TO VEREENIGING, THEN TURN RIGHT INTO A PRIVATE ROAD PASSING HILLSHAVEN, DROP OFF AND PICK UP, THEN PROCEED INTO D1520 ROAD, TURN LEFT INTO A PRIVATE ROAD LEADING TO ELISBURG MINE TAXI RANK. DROP OFF AND LOAD AND RETURN THE SAME ROUTE.
- 7.1.1.1 WESTONARIA MAIN TAXI RANK (DAVIES STREET) (Origin), LENASIA & BARA STATION MAIN TAXI RANK (TRADE ROUTE MALL) (Destination) - GPWRDMGWTS0522(1000VO1001H300050403)FROM WESTONARIA DAVIES STREET RANK, LOAD, PROCEED INTO PRESIDENT STREET, PROCEED INTO VAN RIEBEECK STREET, PROCEED INTO NEPUTUNUS STREET, TURN RIGHT INTO R28, THEN LEFT INTO N12, PROCEED TO ZUURBEKOM GARAGE, DROP OFF AND LOAD, PROCEED INTO R558, LEADING TO LENASIA, PROCEED OVER THE RAILWAY CROSSING. PROCEED TO TRADE ROUTE MALL MAIN RANK, DROP OFF BACK, RETURN BACK TO N12 LEADING TO JOHANNESBURG, THEN TURN LEFT INTO OLD POTCHEFSTROOM ROAD, PROCEED TO PROTEA GARDEN MALL, DROP OFF, PROCEED TO MOROKA POLICE STATION, DROP OFF ALONG THE ROAD, PROCEED TO PIMVILLE, DROP OFF ALONG THE ROAD, PROCEED TO BARAGWANATH TAXI RANK, DROP OFF AND I OAD AND RETURN THE SAME ROUTE
- 7.1.1.1 WESTONARIA MAIN TAXI RANK (DAVIES STREET) (Origin), KLOOF MINE TAXI RANK (Destination) -GPWRDMGWTS0510(1000VO1001GX00050404)FROM WESTONARIA DAVIES STREET TAXI RANK, LOAD, TURN LEFT INTO PRESIDENT STYN STREET, TURN RIGHT INTO VAN RIEBEECK STREET, TURN RIGHT INTO JAN BLIGNAUT STREET, THEN TURN RIGHT INTO N12 LEADING TO POTCHEFSTROOM, THEN TURN LEFT INTO A PRIVATE ROAD, DROP OFF AND PICK UP, TURN LEFT INTO BURNSKLOOF DRIVE, DROP OFF NEXT TO TOTAL GARAGE, PROCEED AND TURN LEFT INTO WATERKLOOF STREET, PROCEED PASS FOURWAY STOP, TURN RIGHT INTO BLOMSKLOOF DRIVE, PROCEED AND DROP OFF AND PICK UP AT SPAR, PROCEED AND TURN RIGHT INTO DE VILLIERSKLOOF STREET, DROP OFF, PROCEED AND TURN LEFT INTO PROTEA AVENUE, DROP OFF, TURN BACK AT PINE STREET AND RETURN ALONG PROTEA AVENUE, TURN LEFT INTO GLENHARVIE ROAD, PROCEED PASS KLOOF MINE MAIN OFFICES, PROCEED AND TURN LEFT NEXT TO THE KLOOF OLD POST OFFICES, PROCEED AND TURN RIGHT INTO THE MINE MAIN GATE, PROCEED INTO THE MINE TAXI RANK, DROP OFF AND LOAD.RETURN THE SAME ROUTE
- 7.1.1.1 WESTONARIA MAIN TAXI RANK (EDWARD STREET) (Origin), COOKE 3 MINE TAXI RANK (Destination) -GPWRDMGWTS0527(1001GU1001HB10050405)FROM WESTONARIA EDWARD STREET MAIN TAXI RANK, LOAD, TURN RIGHT FORBES STREET, PROCEED AND TURN LEFT INTO VAN REEBIEK STREET, TURN LEFT INTO NEPTUNUS STREET, TURN RIGHT INTO R28, TURN LEFT INTO N12, PROCEED PASS SIMUNYE EXT 4, TURN LEFT INTO COOK SECTION PRIVATE RD, PROCEED ACROSS RAILWAY LINE, PROCEED AND ENTER COOK 3 MINE TAXI RANK, DROP OFF AND LOAD. RETURN THE SAME ROUTE
- 7.1.1.1 WESTONARIA MAIN TAXI RANK (DAVIES STREET) (Origin), VENTERSPOST AND TOWNSHIP PICK UP POINT NEXT TO POST OFFICE (Destination) - GPWRDMGWTS0520(1001GU1001H100050406)FROM WESTONARIA FORBES RANK, LOAD, TURN LEFT INTO FORBES STREET, THEN LEFT INTO CONDRINGTON STREET, THEN RIGHT OVER THE RAILWAY CROSSING, PROCEED AND TURN LEFT INTO VANDERBIJL STREET, PROCEED STRAIGHT TO VENTERPOST MINE, DROP OFF AND LOAD, THEN PROCEED TO VENTERPOST TOWNSHIP, DROP OFF AND LOAD. AND RETURN THE SAME ROUTE.
- 7.1.1.1 BEKKERSDAL MAIN TAXI RANK KHOMO-EA-HLABA (Origin), LEEUDOORN MINE TAXI RANK (Destination) -GPWRDMGWTS0511(1001H51001GY00051613)FROM BEKKERSDAL MAIN TAXI RANK, LOAD, TURN RIGHT INTO KHOMO-EA-HLABA STREET, PROCEED TO R28 ROAD, TURN LEFT INTO R28, THEN TURN RIGHT INTO N12, LEADING TO POTCHEFSTROOM, THEN TURN LEFT INTO A PRIVATE ROAD, DROP OFF AND LOAD, PROCEED PASS GLENHARVIE, THEN TURN RIGHT INTO A PRIVATE ROAD LEADING TO LEEUDORN MINE TAXI RANK DROP OFF AND LOAD AND RETURN THE SAME ROUTE.
- 7.1.1.1 WESTONARIA MAIN TAXI RANK (DAVIES STREET) (Origin), RANDFONTEIN STATION MAIN TAXI RANK (Destination) - GPWRDMGWTS0526(1001GT1001G110050407)FROM FORBES STREET TAXI RANK, LOAD,

PROCEED INTO FORBES STREET, PROCEED INTO BOTHA STREET, PROCEED UP TO EDWARDS STREET, TURN RIGHT INTO R28, PROCEED TO PEZVALLEY ROAD, DROP OFF, PROCEED TO SEGAETSHO ROAD DROP OFF, PROCEED TO NGQONYELA STREET, DROP OFF, PROCEED TO FOUR-WAY STOP, DROP OFF, PROCEED TO MAIN REEF ROAD IN RANDFONTEIN, TURN LEFT INTO TWEEDE STREET, TURN RIGHT INTO VILLAGE STREET, DROP OFF, PROCEED TO SUTHERLAND STREET, TURN LEFT INTO RANDFONTEIN STATION TAXI RANK, DROP OFF AND LOAD AND RETURN THE SAME ROUTE.

- 7.1.1.1 WESTONARIA MAIN TAXI RANK (DAVIES STREET) (Origin), LIBANON MINE TAXI RANK (Destination) -GPWRDMGWTS0514(1000VO1001GZ00051614)FROM WESTONARIA DAVIES STREET TAXI RANK, LOAD, TURN LEFT INTO PRESIDENT STYN STREET, TURN RIGHT INTO BOTHA STREET WHICH JOINS BRIDGES STREET, THEN PROCEED STRAIGHT TO LIBANON MINE TAXI RANK. DROP OFF AND LOAD. AND RETURN THE SAME ROUTE
- 7.1.1.1 WESTONARIA MAIN TAXI RANK (DAVIES STREET) (Origin), CARLETONVILLE MAIN TAXI RANK (Destination) -GPWRDMGWTS0528(1000VO10000M10051617)FROM DAVIES STREET TAXI RANK, LOAD, PROCEED INTO ALLEN STREET, TURN RIGHT INTO BOTHA STREET, TURN LEFT INTO LIBANON GOLD MINE PRIVATE ROAD, THEN TURN RIGHT INTO N12 (JOHANNESBURG-POTCHEFSTROOM ROAD), THEN TURN RIGHT INTO R501, PROCEED PASS COROBRICK, DROP OFF, PROCEED TO EAST-DRIEFONTEIN ROAD, DROP OFF, PROCEED TO WEST-DRIEFONTEIN ROAD, DROP OFF, PROCEED TO FOUR WAY STOP, TURN INTO AGNEW STREET, PROCEED OVER RAILWAY LINE INTO AGATE STREET,PROCEED PASS ANNAN ROAD, THEN TURN INTO ONYX AVENUE, THEN TURN LEFT INTO CARLETONVILLE TAXI RANK, DROP OFF AND LOAD. AND BACK SAME ROUTE.
- 7.1.1.1 BEKKERSDAL MAIN TAXI RANK KHOMO-EA-HLABA (Origin), LENASIA & BARA MAIN TAXI RANK (STATRADE ROUTE MALL) (Destination) GPWRDMGWTS0521(1000141001H200050390)FROM BEKKERSDAL MAIN RANK, RIGHT INTO KHOMO-EA-HLABA STREET, LOAD, THEN TURN LEFT INTO R28, THEN TURN LEFT INTO N12 LEADING TO JOHANNESBURG, THEN TURN NIGHT INTO R558 LEADING TO LENASIA, THEN TURN LEFT AND PROCEED OVER THE RAILWAY CROSSING, PROCEED TO MAIN RANK TRADE ROUTE MALL, DROP OFF, THEN BACK TO N12 LEADING TO JOHANNESBURG, THEN TURN LEFT INTO OLD POTCHEFSTROOM ROAD, STRAIGHT, PASS PROTEA GARDENS MALL, DROP OFF, PROCEED TO MOROKA POLICE STATION, DROP OFF ALONG THE ROAD, PROCEED TO PIMVILLE, DROP OFF, PROCEED TO BARAGWANATH TAXI RANK, DROP OFF AND LOAD AND RETURN THE SAME ROUTE.
- 7.1.1.2 BEKKERSDAL MAIN TAXI RANK KHOMO-EA-HLABA (Origin), WESTERN AREAS MINE MAIN TAXI RANK (Destination) - GPWRDMGWTS0517(1000141001GV00050391)FROM BEKKERSDAL MAIN RANK KHOMO-EA-HLABA STREET, LOAD,TURN LEFT INTO R28 PROCEED, PROCEED PAST SIMUNYE SETTLEMENT, PROCEED TO FOUR WAY STOP, DROP OFF AND LOAD THEN TURN LEFT INTO N12, THEN TURN RIGHT INTO A PRIVATE ROAD LEADING STRAIGHT TO WESTERN AREAS MINE TAXI RANK, DROP OFF AND LOAD AND RETURN THE SAME ROUTE
- 7.1.1.2 BEKKERSDAL MAIN TAXI RANK KHOMO-EA-HLABA (Origin), LERATON HOSPITAL TAXI RANK (Destination) -GPWRDMGWTS0531(1000141001H910050388)FROM BEKKERSDAL MAIN RANK, LOAD, TURN LEFT INTO KHOMO-EA-HLABA STREET, TURN LEFT INTO PANYA-PANYA STREET, PROCEED TO THE NORTH WEST EXIT, TURN RIGHT INTO THE ROAD BETWEEN R28 & R558, THEN STRAIGHT AND TURN LEFT INTO R559. THEN STRAIGHT AND PASS A FOURWAY STOP, AND LEFT INTO LERATONG HOSPITAL MAIN TAXI RANK, DROP OFF AND LOAD. AND RETURN SAME ROUTE
- 7.1.1.2 BEKKERSDAL MAIN TAXI RANK KHOMO-EA-HLABA (Origin), COOKE 1, 2,3 & DOORNKOP MINE TAXI RANK (Destination) - GPWRDMGWTS0530(1000141001HA10050389)FROM BEKKERSDAL MAIN RANK, LOAD, TURN LEFT INTO KHOMO-EA-HLABA STREET, TURN LEFT INTO PANYA-PANYA STREET, THEN PROCEED TOWARDS THE NORTH-WEST, EXIT INTO THE ROAD BETWEEN R28 & R559, THEN TURN RIGHT INTO COOKE 2 MINE RANK, DROP OFF AND LOAD, PROCEED TO COOKE 3 MINE RANK, DROP OFF AND LOAD,PROCEED TO COOKE 1 MINE RANK, DROP OFF AND LOAD,RETURN BACK TO R559, PROCEED AND TURN LEFT INTO R558, PROCEED AND RETURN THE SAME ROUTE TO BEKKERSDAL
- 7.1.1.2 BEKKERSDAL MAIN TAXI RANK KHOMO-EA-HLABA (Origin), ELISBURG MINE TAXI RANK (Destination) -GPWRDMGWTS0537(1000141001GW00050386)FROM BEKKERSDAL MAIN RANK, LOAD, TURN LEFT INTO KHOMO-EA-HLABA STREET, PROCEED AND TURN LEFT INTO R28,TURN RIGHT INTO N12, PROCEED STRAIGHT UNTIL TURNING RIGHT INTO ROAD PASSING HILLSHAVEN, TURN LEFT INTO ROAD LEADING TO ELISBURG MINE TAXI RANK, DROP OFF AND LOAD AND RETURN BACK TO BEKKERSDAL PASS WESTONARIA
- 7.1.1.2 BEKKERSDAL MAIN TAXI RANK KHOMO-EA-HLABA (Origin), VENTERSPOST AND TOWNSHIP PICK UP POINT NEXT TO POST OFFICE (Destination) - GPWRDMGWTS0532(1000141001H100050387)FROM BEKKERSDAL MAIN

RANK, LOAD, TURN LEFT INTO KHOMO-EA-HLABA STREET, PROCEED STRAIGHT AND PASS THE R28, TURN RIGHT INTO A ROAD LEADING TO VENTERSPOST, PROCEED AND DROP OFF AT STOP SIGN, TURN RIGHT INTO VENTERSPOST PRIVATE ROAD, PROCEED AND ENTER VENTERSPOST TOWNSHIP TEMPORARY TAXI RANK NEXT TO POST OFFICE, DROP OFF AND LOAD. RETURN BACK THE SAME ROUTE

- 7.1.1.2 BEKKERSDAL MAIN TAXI RANK KHOMO-EA-HLABA (Origin), KLOOF MINE TAXI RANK (Destination) -GWRDMGWTS0536(1000141001GX00050384)FROM BEKKERSDAL MAIN RANK, LOAD, TURN LEFT INTO KHOMO-EA-HLABA STREET, PROCEED AND TURN LEFT INTO R28, TURN RIGHT INTO N12, THEN TURN LEFT INTO ROAD PASSING GLENHARVIE, THEN TURN LEFT INTO PRIVATE ROAD LEADING STRAIGHT TO KLOOF MINE TAXI RANK, DROP OFF AND LOAD AND RETURN BACK SAME ROUTE
- 7.1.1.2 BEKKERSDAL MAIN TAXI RANK KHOMO-EA-HLABA (Origin), CARLETONVILLE MAIN TAXI RANK (Destination) -GPWRDMGWTS0535(10001410000M10050385)FROM BEKKERSDAL MAIN RANK, LOAD, TURN LEFT INTO KHOMO-EA-HLABA STREET, PROCEED AND TURN LEFT INTO R28, PROCEED TILL FOUR-WAY STOP (JHB-POTCH), TURN RIGHT INTO N12 WEST, PROCEED AND TURN RIGHT INTO R501, PROCEED UNTIL FOUR-WAY STOP, TURN RIGHT INTO ADNEW STREET, PROCEED OVER RAILWAY LINE INTO AGATE STREET, PROCEED ACROSS ANNAN ROAD, PROCEED INTO ONXY AVENUE, THEN TURN LEFT INTO CARLETONVILLE TAXI RANK, DROP OFF AND LOAD AND BACK THE SAME ROUTE
- 7.1.1.2 BEKKERSDAL MAIN TAXI RANK KHOMO-EA-HLABA (Origin), LEEUDOORN MINE TAXI RANK (Destination) -GPWRDMGWTS0533(1000141001GY00050382)FROM BEKKERSDAL MAIN RANK, LOAD, TURN LEFT INTO KHOMO-EA-HLABA STREET, PROCEED AND TURN LEFT INTO R28, THEN TURN RIGHT INTO N12, TURN LEFT INTO PRIVATE ROAD PASSING GLENHARVIE, THEN TURN RIGHT INTO LEEUDORN MINE TAXI RANK, DROP OFF AND LOAD. AND RETURN SAME ROUTE
- 7.1.1.2 BEKKERSDAL MAIN TAXI RANK KHOMO-EA-HLABA (Origin), LIBANON MINE TAXI RANK (Destination) -GPWRDMGWTS0534(1000141001GZ00050383)FROM BEKEKRSDAL MAIN RANK, LOAD, TURN LEFT INTO KHOMO-EA-HLABA STREET, PROCEED AND TURN LEFT INTO R28, TURN RIGHT INTO VANDERBIJL STREET, TURN LEFT AND PROCEED OVER RAILWAY LINE, TURN RIGHT INTO BRIDGES STREET, THEN PROCEED STRAIGHT TO LIBANON MINE TAXI RANK, DROP OFF AND LOAD RETURN USING SAME ROUTE BACK TO BEKKERSDAL
- 7.1.1.2 BEKKERSDAL MAIN TAXI RANK KHOMO-EA-HLABA (Origin), POORTJIE MAIN TAXI RANK (Destination) -GPWRDMGWTS0516(1000141001H000050380)FROM BEKKERSDAL MAIN RANK KHOMO-EA-HLABA STREET, LOAD, TURN LEFT INTO R28, PROCEED PAST SIMUNYE SETTLEMENT, PROCEED PASS FOUR WAY STOP, PROCEED ALONG R28 TO ENGEN GARAGE, DROP OFF AND PICK UP, THEN PROCEED STRAIGHT ALONG A ROAD LEADING TO VEREENIGING THEN TURN LEFT INTO A ROAD LEADING TO POORTJIE TAXI RANK, DROP OFF AND LOAD AND RETURN THE SAME ROUTE.
- 7.1.1.3 WESTONARIA MAIN TAXI RANK (DAVIES STREET) (Origin), WESTERN AREAS MINE MAIN TAXI RANK (Destination) - GPWRDMGWTS0508(1000141001GV00050381)FROM WESTONARIA DAVIES STREET RANK, LOAD, PROCEED INTO PRESIDENT STREET, PROCEED INTO VAN RIEBECK STREET, PROCEED INTO NEPTUNUS STREET, THEN TURN RIGHT INTO R28, PROCEED AND TURN LEFT INTO N12, THEN TURN RIGHT INTO A PRIVATE ROAD LEADING STRAIGHT TO WESTERN AREAS MINE TAXI RANK, DROP OFF AND LOAD AND RETURN THE SAME ROUTE.
- 7.1.1.3 BEKKERSDAL MAIN TAXI RANK KHOMO-EA-HLABA (Origin), KLOOF MINE TAXI RANK (Destination) -GPWRDMGWTS0519(1001H51001GX00050378)FROM BEKKERSDAL MAIN RANK INTO KHOMO-EA-HLABA STREET, LOAD, TURN LEFT INTO R28, PROCEED PAST SIMUNYE SETTLEMENT INTO FOURWAY STOP, THEN TURN RIGHT INTO N12, PROCEED TILL PROTEA, DROP OFF AND LOAD ALONG THE ROAD, PROCEED TILL LIBANON PRIVATE ROAD, DROP OFF AND PICK UP ALONG THE ROAD, PROCEED AND TURN LEFT INTO GLENHARVIE PRIVATE ROAD, PROCEED AND TURN LEFT INTO BARNSKLOOF DRIVE, DROP OFF AND PICK UP NEXT TO TOTAL GARAGE, PROCEED AND TURN LEFT INTO BARNSKLOOF DRIVE, DROP OFF AND PICK UP NEXT TO TOTAL GARAGE, PROCEED AND DROP OFF ALONG THE ROAD TILL STOP SIGN, THEN TURN LEFT INTO WATERSKLOOF STREET, PROCEED PASSING FOUR-WAY STOP, TURN RIGHT INTO BLOMSKLOOF STREET, DROP OFF AND PICK UP AT SPAR, PROCEED AND TURN RIGHT INTO DEVILLIERS KLOOF STREET, DROP OFF AND PICK UP AT SPAR, PROCEED AND TURN RIGHT INTO DEVILLIERS KLOOF STREET, DROP OFF AND PICK UP TILL T-JUNCTION, TURN LEFT INTO PROTEA STREET, PROCEED AND DROP OFF/PICK UP TILL PINE STREET AND RETURN THE SAME ROUTE, TURN LEFT INTO GLENHARVIE/KLOOF PRIVATE ROAD, PROCEED PASS KLOOF MINE OFFICES, DROP OFF AND PICK UP ALONG THE ROAD, PROCEED TO THREE WAY STOP AND TURN LEFT INTO KLOOF MINE TAXI RANK, DROP OFF AND LOAD AND BACK THE SAME ROUTE.

- 7.1.1.3 BEKKERSDAL MAIN TAXI RANK KHOMO-EA-HLABA (Origin), ELISBURG MINE TAXI RANK (Destination) -GPWRDMGWTS0518(1000141001GW00050379)FROM BEKKERSDAL MAIN RANK INTO KHOMO-EA-HLABA STREET, LOAD; PROCEED TO R28 ROAD, TURN LEFT INTO R28, THEN PROCEED STRAIGHT AND CROSS THE FOUR WAY STOP, DROP OFF AND PICK UP, THEN TURN RIGHT INTO A ROAD WHICH PASSES HILLSHAVEN, THEN TURN LEFT INTO A ROAD LEADING TOWARD THE MINE AND TURN LEFT INTO A PRIVATE MINE ROAD LEADING TO ELISBURG MINE RANK AND RETURN THE SAME ROUTE
- 7.1.1.3 BEKKERSDAL MAIN TAXI RANK KHOMO-EA-HLABA (Origin), POORTJIE MAIN TAXI RANK (Destination) -GWRDMGWTS0539(1001H51001H000050377)FROM BEKKERSDAL KHOMO-EA-HLABA TAXI RANK, LOAD, TURN LEFT INTO KHOMO-EA-HLABA STREET, PROCEED AND TURN LEFT INTO R28, PROCEED PASS FOURWAY STOP (JHB-POTCH), PROCEED ON R28 AND ENTER POORTJIE MAIN TAXI RANK, DROP OFF AND LOAD AND BACK USING SAME ROUTE TO BEKKERSDAL VIA WESTONARIA

7.1.1.3 BEKKERSDAL MAIN TAXI RANK KHOMO-EA-HLABA (Origin), LIBANON MINE TAXI RANK (Destination) -GPWRDMGWTS0513(1001H51001GZ00050376)FROM BEKEKRSDAL MAIN RANK, LOAD, TURN LEFT INTO KHOMO-EA-HLABA STREET, PROCEED TO R28 ROAD,TURN LEFT INTO R28, TURN RIGHT INTO VANDERBIJL STREET, TURN LEFT AND PROCEED OVER THE RAIL-WAY CROSSING,THEN TURN RIGHT AND LEFT THEN PROCEED STRAIGHT AND TURN RIGHT INTO BRIDGES STREET, PROCEED STRAIGHT TO LIBANON MINE TAXI RANK, DROP OFF AND LOAD RETURN USING SAME ROUTE BACK TO BEKKERSDAL

1) AOGPGP0121788 2) T GUZI 6106075903087 2	3) DKKK43 TAMBO SECTION, BEKKERSDAAL, WESRONARIA, 1779 GREATER WESTONARIA TRANSPORT SERVICES
4) not available New OL	5) 1 x 15 (Seating)
6)	Gazette Number: GPGWR283(NEW APPLICATIONS) (18 May 2017)

7.1.) Proposed List of Routes

- 7.1.1.) Minibus taxi-type service
- 7.1.1.1. BEKKERSDAL MAIN TAXI RANK KHOMO-EA-HLABA (Origin), LIBANON MINE TAXI RANK (Destination) -GPWRDMGWTS0513(1001H51001GZ00050376)FROM BEKEKRSDAL MAIN RANK, LOAD, TURN LEFT INTO KHOMO-EA-HLABA STREET, PROCEED TO R28 ROAD,TURN LEFT INTO R28, TURN RIGHT INTO VANDERBIJL STREET, TURN LEFT AND PROCEED OVER THE RAIL-WAY CROSSING,THEN TURN RIGHT AND LEFT THEN PROCEED STRAIGHT AND TURN RIGHT INTO BRIDGES STREET, PROCEED STRAIGHT TO LIBANON MINE TAXI RANK, DROP OFF AND LOAD RETURN USING SAME ROUTE BACK TO BEKKERSDAL
- 7.1.1.2. BEKKERSDAL MAIN TAXI RANK KHOMO-EA-HLABA (Origin), POORTJIE MAIN TAXI RANK (Destination) -GWRDMGWTS0539(1001H51001H000050377)FROM BEKKERSDAL KHOMO-EA-HLABA TAXI RANK, LOAD, TURN LEFT INTO KHOMO-EA-HLABA STREET, PROCEED AND TURN LEFT INTO R28, PROCEED PASS FOURWAY STOP (JHB-POTCH), PROCEED ON R28 AND ENTER POORTJIE MAIN TAXI RANK, DROP OFF AND LOAD AND BACK USING SAME ROUTE TO BEKKERSDAL VIA WESTONARIA
- 7.1.1.3. BEKKERSDAL MAIN TAXI RANK KHOMO-EA-HLABA (Origin), KLOOF MINE TAXI RANK (Destination) -GPWRDMGWTS0519(1001H51001GX00050378)FROM BEKKERSDAL MAIN RANK INTO KHOMO-EA-HLABA STREET, LOAD, TURN LEFT INTO R28, PROCEED PAST SIMUNYE SETTLEMENT INTO FOURWAY STOP, THEN TURN RIGHT INTO N12, PROCEED TILL PROTEA, DROP OFF AND LOAD ALONG THE ROAD, PROCEED TILL LIBANON PRIVATE ROAD, DROP OFF AND PICK UP ALONG THE ROAD, PROCEED AND TURN LEFT INTO GLENHARVIE PRIVATE ROAD, PROCEED AND TURN LEFT INTO BARNSKLOOF DRIVE, DROP OFF AND PICK UP NEXT TO TOTAL GARAGE, PROCEED AND TURN LEFT INTO BARNSKLOOF DRIVE, DROP OFF AND PICK UP NEXT TO TOTAL GARAGE, PROCEED AND DROP OFF ALONG THE ROAD TILL STOP SIGN, THEN TURN LEFT INTO WATERSKLOOF STREET, PROCEED PASSING FOUR-WAY STOP, TURN RIGHT INTO BLOMSKLOOF STREET, DROP OFF AND PICK UP AT SPAR, PROCEED AND TURN RIGHT INTO DEVILLIERS KLOOF STREET, DROP OFF AND PICK UP AT SPAR, PROCEED AND TURN RIGHT INTO DEVILLIERS KLOOF STREET, DROP OFF AND PICK UP TILL T-JUNCTION, TURN LEFT INTO PROTEA STREET, PROCEED AND DROP OFF/PICK UP TILL PINE STREET AND RETURN THE SAME ROUTE, TURN LEFT INTO GLENHARVIE/KLOOF PRIVATE ROAD, PROCEED PASS KLOOF MINE OFFICES, DROP OFF AND PICK UP ALONG THE ROAD, PROCEED TO THREE WAY STOP AND TURN LEFT INTO KLOOF MINE TAXI RANK, DROP OFF AND LOAD AND BACK THE SAME ROUTE.
- 7.1.1.4. BEKKERSDAL MAIN TAXI RANK KHOMO-EA-HLABA (Origin), ELISBURG MINE TAXI RANK (Destination) -

GPWRDMGWTS0518(1000141001GW00050379)FROM BEKKERSDAL MAIN RANK INTO KHOMO-EA-HLABA STREET, LOAD; PROCEED TO R28 ROAD, TURN LEFT INTO R28, THEN PROCEED STRAIGHT AND CROSS THE FOUR WAY STOP, DROP OFF AND PICK UP, THEN TURN RIGHT INTO A ROAD WHICH PASSES HILLSHAVEN, THEN TURN LEFT INTO A ROAD LEADING TOWARD THE MINE AND TURN LEFT INTO A PRIVATE MINE ROAD LEADING TO ELISBURG MINE RANK AND RETURN THE SAME ROUTE

- 7.1.1.5. BEKKERSDAL MAIN TAXI RANK KHOMO-EA-HLABA (Origin), POORTJIE MAIN TAXI RANK (Destination) -GPWRDMGWTS0516(1000141001H000050380)FROM BEKKERSDAL MAIN RANK KHOMO-EA-HLABA STREET, LOAD, TURN LEFT INTO R28, PROCEED PAST SIMUNYE SETTLEMENT, PROCEED PASS FOUR WAY STOP, PROCEED ALONG R28 TO ENGEN GARAGE, DROP OFF AND PICK UP, THEN PROCEED STRAIGHT ALONG A ROAD LEADING TO VEREENIGING THEN TURN LEFT INTO A ROAD LEADING TO POORTJIE TAXI RANK, DROP OFF AND LOAD AND RETURN THE SAME ROUTE.
- 7.1.1.6. WESTONARIA MAIN TAXI RANK (DAVIES STREET) (Origin), WESTERN AREAS MINE MAIN TAXI RANK (Destination) - GPWRDMGWTS0508(1000141001GV00050381)FROM WESTONARIA DAVIES STREET RANK, LOAD, PROCEED INTO PRESIDENT STREET, PROCEED INTO VAN RIEBECK STREET, PROCEED INTO NEPTUNUS STREET, THEN TURN RIGHT INTO R28, PROCEED AND TURN LEFT INTO N12, THEN TURN RIGHT INTO A PRIVATE ROAD LEADING STRAIGHT TO WESTERN AREAS MINE TAXI RANK, DROP OFF AND LOAD AND RETURN THE SAME ROUTE.
- 7.1.1.7. BEKKERSDAL MAIN TAXI RANK KHOMO-EA-HLABA (Origin), LEEUDOORN MINE TAXI RANK (Destination) -GPWRDMGWTS0533(1000141001GY00050382)FROM BEKKERSDAL MAIN RANK, LOAD, TURN LEFT INTO KHOMO-EA-HLABA STREET, PROCEED AND TURN LEFT INTO R28, THEN TURN RIGHT INTO N12, TURN LEFT INTO PRIVATE ROAD PASSING GLENHARVIE, THEN TURN RIGHT INTO LEEUDORN MINE TAXI RANK, DROP OFF AND LOAD. AND RETURN SAME ROUTE
- 7.1.1.8. BEKKERSDAL MAIN TAXI RANK KHOMO-EA-HLABA (Origin), LIBANON MINE TAXI RANK (Destination) -GPWRDMGWTS0534(1000141001GZ00050383)FROM BEKEKRSDAL MAIN RANK, LOAD, TURN LEFT INTO KHOMO-EA-HLABA STREET, PROCEED AND TURN LEFT INTO R28, TURN RIGHT INTO VANDERBIJL STREET, TURN LEFT AND PROCEED OVER RAILWAY LINE, TURN RIGHT INTO BRIDGES STREET, THEN PROCEED STRAIGHT TO LIBANON MINE TAXI RANK, DROP OFF AND LOAD RETURN USING SAME ROUTE BACK TO BEKKERSDAL
- 7.1.1.9. BEKKERSDAL MAIN TAXI RANK KHOMO-EA-HLABA (Origin), KLOOF MINE TAXI RANK (Destination) -GWRDMGWTS0536(1000141001GX00050384)FROM BEKKERSDAL MAIN RANK, LOAD, TURN LEFT INTO KHOMO-EA-HLABA STREET, PROCEED AND TURN LEFT INTO R28, TURN RIGHT INTO N12, THEN TURN LEFT INTO ROAD PASSING GLENHARVIE, THEN TURN LEFT INTO PRIVATE ROAD LEADING STRAIGHT TO KLOOF MINE TAXI RANK, DROP OFF AND LOAD AND RETURN BACK SAME ROUTE
- 7.1.1.1 BEKKERSDAL MAIN TAXI RANK KHOMO-EA-HLABA (Origin), CARLETONVILLE MAIN TAXI RANK (Destination) -GPWRDMGWTS0535(10001410000M10050385)FROM BEKKERSDAL MAIN RANK, LOAD, TURN LEFT INTO KHOMO-EA-HLABA STREET, PROCEED AND TURN LEFT INTO R28, PROCEED TILL FOUR-WAY STOP (JHB-POTCH), TURN RIGHT INTO N12 WEST, PROCEED AND TURN RIGHT INTO R501, PROCEED UNTIL FOUR-WAY STOP, TURN RIGHT INTO ADNEW STREET, PROCEED OVER RAILWAY LINE INTO AGATE STREET, PROCEED ACROSS ANNAN ROAD, PROCEED INTO ONXY AVENUE, THEN TURN LEFT INTO CARLETONVILLE TAXI RANK, DROP OFF AND LOAD AND BACK THE SAME ROUTE
- 7.1.1.1 BEKKERSDAL MAIN TAXI RANK KHOMO-EA-HLABA (Origin), ELISBURG MINE TAXI RANK (Destination) -GPWRDMGWTS0537(1000141001GW00050386)FROM BEKKERSDAL MAIN RANK, LOAD, TURN LEFT INTO KHOMO-EA-HLABA STREET, PROCEED AND TURN LEFT INTO R28,TURN RIGHT INTO N12, PROCEED STRAIGHT UNTIL TURNING RIGHT INTO ROAD PASSING HILLSHAVEN, TURN LEFT INTO ROAD LEADING TO ELISBURG MINE TAXI RANK, DROP OFF AND LOAD AND RETURN BACK TO BEKKERSDAL PASS WESTONARIA
- 7.1.1.1 BEKKERSDAL MAIN TAXI RANK KHOMO-EA-HLABA (Origin), VENTERSPOST AND TOWNSHIP PICK UP POINT NEXT TO POST OFFICE (Destination) - GPWRDMGWTS0532(1000141001H100050387)FROM BEKKERSDAL MAIN RANK, LOAD, TURN LEFT INTO KHOMO-EA-HLABA STREET, PROCEED STRAIGHT AND PASS THE R28, TURN RIGHT INTO A ROAD LEADING TO VENTERSPOST, PROCEED AND DROP OFF AT STOP SIGN, TURN RIGHT INTO VENTERSPOST PRIVATE ROAD, PROCEED AND ENTER VENTERSPOST TOWNSHIP TEMPORARY TAXI RANK NEXT TO POST OFFICE, DROP OFF AND LOAD. RETURN BACK THE SAME ROUTE

- 7.1.1.1 BEKKERSDAL MAIN TAXI RANK KHOMO-EA-HLABA (Origin), LERATON HOSPITAL TAXI RANK (Destination) -GPWRDMGWTS0531(1000141001H910050388)FROM BEKKERSDAL MAIN RANK, LOAD, TURN LEFT INTO KHOMO-EA-HLABA STREET, TURN LEFT INTO PANYA-PANYA STREET, PROCEED TO THE NORTH WEST EXIT, TURN RIGHT INTO THE ROAD BETWEEN R28 & R558, THEN STRAIGHT AND TURN LEFT INTO R559. THEN STRAIGHT AND PASS A FOURWAY STOP, AND LEFT INTO LERATONG HOSPITAL MAIN TAXI RANK, DROP OFF AND LOAD. AND RETURN SAME ROUTE
- 7.1.1.1 BEKKERSDAL MAIN TAXI RANK KHOMO-EA-HLABA (Origin), COOKE 1, 2,3 & DOORNKOP MINE TAXI RANK (Destination) - GPWRDMGWTS0530(1000141001HA10050389)FROM BEKKERSDAL MAIN RANK, LOAD, TURN LEFT INTO KHOMO-EA-HLABA STREET, TURN LEFT INTO PANYA-PANYA STREET, THEN PROCEED TOWARDS THE NORTH-WEST, EXIT INTO THE ROAD BETWEEN R28 & R559, THEN TURN RIGHT INTO COOKE 2 MINE RANK, DROP OFF AND LOAD, PROCEED TO COOKE 3 MINE RANK, DROP OFF AND LOAD,PROCEED TO COOKE 1 MINE RANK, DROP OFF AND LOAD,RETURN BACK TO R559, PROCEED AND TURN LEFT INTO R558, PROCEED AND RETURN THE SAME ROUTE TO BEKKERSDAL
- 7.1.1.1 BEKKERSDAL MAIN TAXI RANK KHOMO-EA-HLABA (Origin), LENASIA & BARA MAIN TAXI RANK (STATRADE ROUTE MALL) (Destination) GPWRDMGWTS0521(1000141001H200050390)FROM BEKKERSDAL MAIN RANK, RIGHT INTO KHOMO-EA-HLABA STREET, LOAD, THEN TURN LEFT INTO R28, THEN TURN LEFT INTO N12 LEADING TO JOHANNESBURG, THEN TURN RIGHT INTO R558 LEADING TO LENASIA, THEN TURN LEFT AND PROCEED OVER THE RAILWAY CROSSING, PROCEED TO MAIN RANK TRADE ROUTE MALL, DROP OFF, THEN BACK TO N12 LEADING TO JOHANNESBURG, THEN TURN LEFT INTO OLD POTCHEFSTROOM ROAD, STRAIGHT, PASS PROTEA GARDENS MALL, DROP OFF, PROCEED TO MOROKA POLICE STATION, DROP OFF ALONG THE ROAD, PROCEED TO PIMVILLE, DROP OFF, PROCEED TO BARAGWANATH TAXI RANK, DROP OFF AND LOAD AND RETURN THE SAME ROUTE.
- 7.1.1.1 BEKKERSDAL MAIN TAXI RANK KHOMO-EA-HLABA (Origin), WESTERN AREAS MINE MAIN TAXI RANK (Destination) - GPWRDMGWTS0517(1000141001GV00050391)FROM BEKKERSDAL MAIN RANK KHOMO-EA-HLABA STREET, LOAD,TURN LEFT INTO R28 PROCEED, PROCEED PAST SIMUNYE SETTLEMENT, PROCEED TO FOUR WAY STOP, DROP OFF AND LOAD THEN TURN LEFT INTO N12, THEN TURN RIGHT INTO A PRIVATE ROAD LEADING STRAIGHT TO WESTERN AREAS MINE TAXI RANK, DROP OFF AND LOAD AND RETURN THE SAME ROUTE
- 7.1.1.1 BEKKERSDAL MAIN TAXI RANK KHOMO-EA-HLABA (Origin), WESTONARIA MAIN TAXI RANK (EDWARD STREET) (Destination) - GPWRDMGWTS0505(1000141001GU00050392)FROM BEKKERSDAL MAIN TAXI RANK, LOAD, TURN RIGHT INTO KHOMO-EA-HLABA STREET, PROCEED AND TURN LEFT INTO R28, PROCEED AND TURN RIGHT INTO VAN DER BEIJL STREET. DROP OFF AND PICK UP, PROCEED TO GRINAKER, DROP OFF AND PICK UP, THEN TURN LEFT TO RAILWAY CROSSING, THEN TURN RIGHT INTO INDUSTRIAL AREA INTO DARFCALL STREET, PROCEED AND TURN LEFT INTO EDWARD AVENUE, PROCEED AND TURN RIGHT INTO THE WESTONARIA EDWARD STREET TAXI RANK. DROP OFF AND LOAD.

RETURN THE SAM EROUTE

ALTERNATIVELY: FROM R28, DROP OFF AT REAKAGA ROAD, PROCEED AND TURN BACK INTO EDWARD STREET, PROCEED ON EDWARD AND DROP OFF ALONG THE ROAD, PROCEED UNTIL YOU EBTER THE WESTONARION EDWARD STREET TAXI RANK

RETURN: TURN RIGHT INTO FORBES STREET, TURN LEFT INTO BOTHA STREET, TURN RIGHT INTO EDWARD STREET, AND PROCEED THROUGH THE SAME ROUTE TO BEKKERSDAL MAIN TAXI RANK.

- 7.1.1.1 WESTONARIA MAIN TAXI RANK (DAVIES STREET) (Origin), CARLETONVILLE MAIN TAXI RANK (Destination) -GPWRDMGWTS0528(1000VO10000M10051617)FROM DAVIES STREET TAXI RANK, LOAD, PROCEED INTO ALLEN STREET, TURN RIGHT INTO BOTHA STREET, TURN LEFT INTO LIBANON GOLD MINE PRIVATE ROAD, THEN TURN RIGHT INTO N12 (JOHANNESBURG-POTCHEFSTROOM ROAD), THEN TURN RIGHT INTO R501, PROCEED PASS COROBRICK, DROP OFF, PROCEED TO EAST-DRIEFONTEIN ROAD, DROP OFF, PROCEED TO WEST-DRIEFONTEIN ROAD, DROP OFF, PROCEED TO FOUR WAY STOP, TURN INTO AGNEW STREET, PROCEED OVER RAILWAY LINE INTO AGATE STREET,PROCEED PASS ANNAN ROAD, THEN TURN INTO ONYX AVENUE, THEN TURN LEFT INTO CARLETONVILLE TAXI RANK, DROP OFF AND LOAD. AND BACK SAME ROUTE.
- 7.1.1.1 BEKKERSDAL MAIN TAXI RANK KHOMO-EA-HLABA (Origin), LEEUDOORN MINE TAXI RANK (Destination) -GPWRDMGWTS0511(1001H51001GY00051613)FROM BEKKERSDAL MAIN TAXI RANK, LOAD, TURN RIGHT INTO KHOMO-EA-HLABA STREET, PROCEED TO R28 ROAD, TURN LEFT INTO R28, THEN TURN RIGHT INTO N12, LEADING TO POTCHEFSTROOM, THEN TURN LEFT INTO A PRIVATE ROAD, DROP OFF AND LOAD, PROCEED

PASS GLENHARVIE, THEN TURN RIGHT INTO A PRIVATE ROAD LEADING TO LEEUDORN MINE TAXI RANK DROP OFF AND LOAD AND RETURN THE SAME ROUTE.

- 7.1.1.2 WESTONARIA MAIN TAXI RANK (DAVIES STREET) (Origin), LIBANON MINE TAXI RANK (Destination) -GPWRDMGWTS0514(1000VO1001GZ00051614)FROM WESTONARIA DAVIES STREET TAXI RANK, LOAD, TURN LEFT INTO PRESIDENT STYN STREET, TURN RIGHT INTO BOTHA STREET WHICH JOINS BRIDGES STREET, THEN PROCEED STRAIGHT TO LIBANON MINE TAXI RANK. DROP OFF AND LOAD. AND RETURN THE SAME ROUTE
- 7.1.1.2 WESTONARIA MAIN TAXI RANK (DAVIES STREET) (Origin), VENTERSPOST AND TOWNSHIP PICK UP POINT NEXT TO POST OFFICE (Destination) - GPWRDMGWTS0520(1001GU1001H100050406)FROM WESTONARIA FORBES RANK, LOAD, TURN LEFT INTO FORBES STREET, THEN LEFT INTO CONDRINGTON STREET, THEN RIGHT OVER THE RAILWAY CROSSING, PROCEED AND TURN LEFT INTO VANDERBIJL STREET, PROCEED STRAIGHT TO VENTERPOST MINE, DROP OFF AND LOAD, THEN PROCEED TO VENTERPOST TOWNSHIP, DROP OFF AND LOAD. AND RETURN THE SAME ROUTE.
- 7.1.1.2 WESTONARIA MAIN TAXI RANK (DAVIES STREET) (Origin), RANDFONTEIN STATION MAIN TAXI RANK (Destination) - GPWRDMGWTS0526(1001GT1001G110050407)FROM FORBES STREET TAXI RANK, LOAD, PROCEED INTO FORBES STREET, PROCEED INTO BOTHA STREET, PROCEED UP TO EDWARDS STREET, TURN RIGHT INTO R28, PROCEED TO PEZVALLEY ROAD, DROP OFF, PROCEED TO SEGAETSHO ROAD DROP OFF, PROCEED TO NGQONYELA STREET, DROP OFF, PROCEED TO FOUR-WAY STOP, DROP OFF, PROCEED TO MAIN REEF ROAD IN RANDFONTEIN, TURN LEFT INTO TWEEDE STREET, TURN RIGHT INTO VILLAGE STREET, DROP OFF, PROCEED TO SUTHERLAND STREET, TURN LEFT INTO RANDFONTEIN STATION TAXI RANK, DROP OFF AND LOAD AND RETURN THE SAME ROUTE.
- 7.1.1.2 WESTONARIA MAIN TAXI RANK (DAVIES STREET) (Origin), KLOOF MINE TAXI RANK (Destination) -GPWRDMGWTS0510(1000VO1001GX00050404)FROM WESTONARIA DAVIES STREET TAXI RANK, LOAD, TURN LEFT INTO PRESIDENT STYN STREET, TURN RIGHT INTO VAN RIEBEECK STREET, TURN RIGHT INTO JAN BLIGNAUT STREET, THEN TURN RIGHT INTO N12 LEADING TO POTCHEFSTROOM, THEN TURN LEFT INTO A PRIVATE ROAD, DROP OFF AND PICK UP, TURN LEFT INTO BURNSKLOOF DRIVE, DROP OFF NEXT TO TOTAL GARAGE, PROCEED AND TURN LEFT INTO WATERKLOOF STREET, PROCEED PASS FOURWAY STOP, TURN RIGHT INTO BLOMSKLOOF DRIVE, PROCEED AND DROP OFF AND PICK UP AT SPAR, PROCEED AND TURN RIGHT INTO DE VILLIERSKLOOF STREET, DROP OFF, PROCEED AND TURN LEFT INTO PROTEA AVENUE, DROP OFF, TURN BACK AT PINE STREET AND RETURN ALONG PROTEA AVENUE, TURN LEFT INTO GLENHARVIE ROAD, PROCEED PASS KLOOF MINE MAIN OFFICES, PROCEED AND TURN LEFT NEXT TO THE KLOOF OLD POST OFFICES, PROCEED AND TURN RIGHT INTO THE MINE MAIN GATE, PROCEED INTO THE MINE TAXI RANK, DROP OFF AND LOAD.RETURN THE SAME ROUTE
- 7.1.1.2 WESTONARIA MAIN TAXI RANK (EDWARD STREET) (Origin), COOKE 3 MINE TAXI RANK (Destination) -GPWRDMGWTS0527(1001GU1001HB10050405)FROM WESTONARIA EDWARD STREET MAIN TAXI RANK, LOAD, TURN RIGHT FORBES STREET, PROCEED AND TURN LEFT INTO VAN REEBIEK STREET, TURN LEFT INTO NEPTUNUS STREET, TURN RIGHT INTO R28, TURN LEFT INTO N12, PROCEED PASS SIMUNYE EXT 4, TURN LEFT INTO COOK SECTION PRIVATE RD, PROCEED ACROSS RAILWAY LINE, PROCEED AND ENTER COOK 3 MINE TAXI RANK, DROP OFF AND LOAD. RETURN THE SAME ROUTE
- 7.1.1.2 WESTONARIA MAIN TAXI RANK (DAVIES STREET) (Origin), ELISBURG MINE TAXI RANK (Destination) -GPWRDMGWTS0509(1000VO1001GW00050402)FROM WESTONARIA DAVIES STREET RANK, LOAD, PROCEED INTO PRESIDENT STREET, PROCEED INTO VAN RIEBEECK STREET, PROCEED INTO NEPTUNUS STREET, THEN TURN RIGHT INTO R28, PROCEED PASS FOUR WAY STOP, DROP OFF AND PICK UP ALONG R28, PROCEED INTO R28 ROAD LEADING TO VEREENIGING, THEN TURN RIGHT INTO A PRIVATE ROAD PASSING HILLSHAVEN, DROP OFF AND PICK UP, THEN PROCEED INTO D1520 ROAD, TURN LEFT INTO A PRIVATE ROAD LEADING TO ELISBURG MINE TAXI RANK. DROP OFF AND LOAD AND RETURN THE SAME ROUTE.
- 7.1.1.2 WESTONARIA MAIN TAXI RANK (DAVIES STREET) (Origin), LENASIA & BARA STATION MAIN TAXI RANK (TRADE ROUTE MALL) (Destination) GPWRDMGWTS0522(1000VO1001H300050403)FROM WESTONARIA DAVIES STREET RANK, LOAD, PROCEED INTO PRESIDENT STREET, PROCEED INTO VAN RIEBEECK STREET, PROCEED INTO NEPUTUNUS STREET, TURN RIGHT INTO R28, THEN LEFT INTO N12, PROCEED TO ZUURBEKOM GARAGE, DROP OFF AND LOAD, PROCEED INTO R558, LEADING TO LENASIA, PROCEED OVER THE RAILWAY CROSSING, PROCEED TO TRADE ROUTE MALL MAIN RANK, DROP OFF BACK, RETURN BACK TO N12 LEADING TO JOHANNESBURG, THEN TURN LEFT INTO OLD POTCHEFSTROOM ROAD, PROCEED TO PROTEA GARDEN MALL, DROP OFF, PROCEED TO MOROKA POLICE STATION, DROP OFF ALONG THE ROAD, PROCEED TO PIMVILLE, DROP OFF ALONG THE ROAD, PROCEED TO BARAGWANATH TAXI RANK, DROP OFF AND LOAD.

AND RETURN THE SAME ROUTE

- 7.1.1.2 BEKKERSDAL MAIN TAXI RANK KHOMO-EA-HLABA (Origin), RANDFONTEIN STATION MAIN TAXI RANK (Destination) - GPWRDMGWTS0525(1000141001G110050398)FROM KHOMO-EA-HLABA STREET, LOAD, TURN RIGHT INTO R28 TO RANDFONTEIN, PROCEED TO PELZVALLEY ROAD, DROP OFF AND PICK UP ALONG THE ROAD, PROCEED TO SEGAETSHO ROAD, DROP OFF AND PICK UP, PROCEED TO NGQONYELA STREET, DROP OFF AND PICK UP, PROCEED TO FOUR WAY STOP, DROP OFF, PROCEED TO RANDFONTEIN MAIN REEF ROAD, TURN LEFT INTO TWEEDE STREET, AND TURN RIGHT INTO VILLAGE STREET, DROP OFF, PROCEED TO SUTHERLAND STREET, TURN LEFT AND ENTER RANDFONTEIN STATION MAIN TAXI RANK, DROP OFF AND LOAD AND RETURN SAME ROUTE.
- 7.1.1.2 WESTONARIA MAIN TAXI RANK (DAVIES STREET) (Origin), LEEUDOORN MINE TAXI RANK (Destination) -GPWRDMGWTS0512(1000VO1001GY00050399)FROM WESTONARIA DAVIES STREET MAIN RANK, LOAD, TURN LEFT INTO PRESIDENT STEIN STREET, PROCEED AND TURN RIGHT INTO VAN BIEBEEK STREET, TURN RIGHT INTO JAN BLIGNAUT ROAD, PROCEED AND JOIN N12 LEADING TO POTCEFSTROOM, THEN TURN LEFT INTO A PRIVATE ROAD, DROP OFF AND LOAD, PROCEED PASS GLENHARVIE, THEN TURN RIGHT INTO A PRIVATE ROAD LEADING TO LEEUDORN MINE TAXI RANK, DROP OFF AND LOAD AND RETURN THE SAME ROUTE
- 7.1.1.2 WESTONARIA MAIN TAXI RANK (DAVIES STREET) (Origin), POORTJIE MAIN TAXI RANK (Destination) -GPWRDMGWTS0515(1000VO1001H000050400)FROM WESTONARIA DAVIES STREET RANK, LOAD, PROCEED INTO PRESIDENT STREET, PROCEED INTO NEPTUNUS STREET, THEN TURN RIGHT INTO R28, PROCEED PASS FOUR WAY STOP, ALONG R28 DROP OFF, PROCEED TO ENGEN GARAGE DROP OFF AND PICK UP, PROCEED TO JACHFONTEIN, DROP OFF AND PICK UP, PROCEED AND TURN LEFT INTO A ROAD LEADING TO POORTJIE MAIN RANK, DROP OFF AND LOAD AND RETURN THE SAME ROUTE
- 7.1.1.3 BEKKERSDAL MAIN TAXI RANK KHOMO-EA-HLABA (Origin), WESTERN AREAS MINE MAIN TAXI RANK (Destination) - GPWRDMGWTS0538(1000VO1001GV00050401)FROM BEKKERSDAL MAIN TAXI RANK, LOAD, TURN LEFT INTO KHOMO-EA-HLABA STREET, TURN LEFT INTO R28, PROCEED PAST SIMUNYE SETTLEMENT, TURN LEFT INTO N12, THEN TURN RIGHT INTO PRIVATE ROAD LEADING TO WESTERN AREAS MINE TAXI RANK, DROP OFF AND LOAD. AND RETURN THE SAME ROUTE
- 7.1.1.3 BEKKERSDAL MAIN TAXI RANK KHOMO-EA-HLABA (Origin), CARLETONVILLE MAIN TAXI RANK (Destination) -GPWRDMGWTS0529(10001410000M10050393)FROM BEKKERSDAL TAXI RANK ON KHOMO-EA-HLABA STREET, LOAD, TURN LEFT INTO R28, PROCEED PAST SIMUNYE SETTLEMENT UNTIL FOURWAY STOP (JOHANNESBURG-POTCHEFSTROOM). TURN RIGHT INTO N12 WEST, PROCEED AND TURN RIGHT INTO R501, PROCEED TO COROBRICK, DROP OFF, PROCEED TO EAST-DRIEFONTEIN ROAD, DROP OFF, PROCEED TO WEST-DRIEFONTEIN ROAD, DROP OFF, PROCEED TO FOURWAY STOP, TURN RIGHT INTO AGNEW ROAD, PROCEED OVER RAILWAY LINE INTO AGATE STREET, PROCEED PASS ANNAN ROAD, THEN TURN INTO ONXY AVENUE, AND THEN TURN LEFT INTO CARLETONVILLE TAXI RANK, DROP OFF AND LOAD AND BACK THE SAME ROUTE
- 7.1.1.3 BEKKERSDAL MAIN TAXI RANK KHOMO-EA-HLABA (Origin), JOHANNESBURG WANDERES MAIN RANK (Destination) - GPWRDMGWTS0524(1000141001H600050394)FROM BEKKERSDAL TAXI RANK, LOAD, PROCEED INTO KHOMO-EA-HLABA STREET, PROCEED PASS BEKKERSDAL WEST CLINIC UNTIL STOP SIGN, TURN RIGHT INTO R28. AT THE FOUR-WAY STOP, TURN LEFT INTO N12, PROCEED PASS ZUURBEKOM GARAGE, DROP OFF AND PICK UP, PROCEED TO LENZ N12 ROBOT, DROP OFF ALONG THE ROAD, PROCEED PASS THE SOWETO TURN-OFF, PROCEED ON N12, TURN LEFT INTO M2 EAST AND THEN TURN INTO RISSIK STREET. TURN RIGHT INTO BREE STREET AND THEN TURN LEFT INTO WANDERERS STREET, PROCEED AND ENTER WANDERES TAXI RANK. DROP OFF AND LOAD AND BACK THE SAME ROUTE.
- 7.1.1.3 BEKKERSDAL MAIN TAXI RANK KHOMO-EA-HLABA (Origin), MACHAENENG TAXI RANK (Destination) -GPWRDMGWTS0547(1000141001H800050395)FROM BEKKERSDAL TAXI RANK, LOAD, TURN LEFT INTO KHOMO-EA-HLABA STREET, PROCEED AND TURN LEFT INTO R28 TO VEREENIGING, PROCEED AND PASS THE JHB-POTCH FOUR-WAY STOP. PROCEED ON R28 AND TURN LEFT INTO GOLDEN HIGHWAY, AND TURN RIGHT INTO EVATON. COLLECT HAWKERS FROM THE FOLLOWING ADDRESS – 293 AVENDAL RD, 276 BATES ROAD, 293 WEST ROAD, 380 AVONDAL ROAD, 277 AVONDAL RD BACK THE SAME ROUTE
- 7.1.1.3 WESTONARIA MAIN TAXI RANK (FORGES STREET) (Origin), RANDFONTEIN STATION MAIN TAXI RANK (Destination) - GPWRDMGWTS0501(1001GT1001G110050397)FROM WESTONARIA FORBES STREET MAIN TAXI RANK, LOAD, PROCEED INTO FORBES STREET, PROCEED INTO BOTHA STREET, PROCEED TO EDWARD STREET, PROCEED INTO R28, DROP-OFF AND LOAD NEXT TO SEGAETSHO ROAD, PROCEED TO NGQONYELA STREET, DROP -OFF AND PICK UP, PROCEED TO FOUR WAYS STOP, DROP OFF, PROCEED TO RANDFONTEIN 21

MAIN REEF ROAD AND THEN TURN LEFT INTO TWEEDE STREET, TURN RIGHT INTO VILLAGE STREET, DROP OFF, PROCEED TO SUTHERLAND STREET, TURN RIGHT INTO RANDFONTEIN STATION MAIN TAXI RANK, DROP OFF AND LOAD. RETURN THE SAME ROUTE

1) AOGPGP0121789 2) SJ MAPOMANE 6302021299080 4	 D44 ORIENT HILLS, TARLTON, KRUGERSDORP, 1749 Krugersdorp Zeerust Long Distance Transport Association
4) not available New OL	5) 1 x 15 (Seating)
6)	Gazette Number: GPGWR283(NEW APPLICATIONS) (18 May 2017)

7.1.) Proposed List of Routes

7.1.1.) Minibus taxi-type service

7.1.1.1. KRUGERSDORP STATION MAIN TAXI RANK (Origin), PARK CITY MAIN TAXI RANK (Johannesburg) (Destination) -GPWRDMKRUZELDTA1002(1000CE1000Z710050501)KRUGERSDORP STATION MAIN TAXI RANK, LOAD, PROCEED AND ENTER MARKET STREET, TURN RIGHT INTO LUIPAARD STREET, PROCEED INTO BARRAT ROAD. TURN RIGHT INTO ONTDEKKERS ROAD, PROCEED AND PASS NEWLANDS AT BRIXTON, PROCEED TO SMIT STREET AND TURN RIGHT INTO WANDERERS STREET TAXI RANK, DROP OFF AND LOAD.

RETURN TRIP

FROM JHB PARK CITY MAIN TAXI RANK, TURN RIGHT INTO WANDERES STREET, TURN RIGHT INTO DE VILLIERS STREET, TURN RIGHT INTO RISSIK STREET, TURN LEFT INTO WOLMARANS STREET, PROCEED STRAIGHT THROUGH TO ONDEKKERS, TURN LEFT INTO VOORTREKKER STREET, PROCEED AND TURN RIGHT INT MAIN ROAD, PROCEED INTO LUIPARD STREET, TURN LEFT INTO MARKET STREET, PROCEED INTO KRUGERSDORP MAIN TAXI RANK, DROP OFF AND LOAD. PICK-UP POINTS UP TO DE LA REY, ON FORWARD ROUTE. AND DROP OFF AND PICK UP FROM BRIXTON ON RETURN TRIP.

- 7.1.1.2. KRUGERSDORP STATION MAIN TAXI RANK (Origin), ROODEPOORT MAIN TAXI RANK (Destination) -GPWRDMKRUZELDTA1001(1000CE1001HI10050505)KRUGERSDORP STATION MAIN TAXI RANK, LOAD, TURN RIGHT MARKET STREET, TURN RIGHT AT LUIPAARD STREET, PROCEED STRAIGHT INTO BARRAT ROAD, TURN RIGHT INTO ONTDEKKERS ROAD, PASS WITPOORTJIE STATION. TURN RIGHT AT PROGRESS STREET, ENTER MAIN STREET AND TURN LEFT AT STATION STREET, ENTER ROODEPOORT TAXI RANK , DROP OFF AND LOAD AND BACK THE SAME ROUTE.
- 7.1.1.3. KRUGERSDORP STATION MAIN TAXI RANK (Origin), RANDFONTEIN STATION MAIN TAXI RANK (Destination) -GPWRDM(KRUZELDTA)0903(1000CE1001G110121845)KRUGERSDORP STATION MAIN TAXI RANK, LOAD, PROCEED INTO GEORGE NORTON STREET, TURN LEFT INTO MILLS STREET, TURN RIGHT INTO R28, TURN RIGHT AT RAILWAY STREET. PROCEED TO RANDFONTEIN STATION MAIN TAXI RANK, DROP OFF AND LOAD. RETURN USING THE SAME ROUTE.

VARIOUS DROP OFFS AND PICK UPS ALONG THE SAME ROUTE

1) AOGPGP0121789 2) SJ MAPOMANE 6302021299080 7	 D44 ORIENT HILLS, TARLTON, KRUGERSDORP, 1749 Krugersdorp Zeerust Long Distance Transport Association
 4) not available New OL 6) 	5) 1 x 15 (Seating) Gazette Number: GPGWR283(NEW APPLICATIONS) (18 May 2017)

- 7.1.) Proposed List of Routes
- 7.1.1.) Minibus taxi-type service
- 7.1.1.1. KRUGERSDORP STATION MAIN TAXI RANK (Origin), RANDFONTEIN STATION MAIN TAXI RANK (Destination) -GPWRDM(KRUZELDTA)0903(1000CE1001G110121845)KRUGERSDORP STATION MAIN TAXI RANK, LOAD, PROCEED INTO GEORGE NORTON STREET, TURN LEFT INTO MILLS STREET, TURN RIGHT INTO R28, TURN RIGHT AT RAILWAY STREET. PROCEED TO RANDFONTEIN STATION MAIN TAXI RANK, DROP OFF AND LOAD. RETURN USING THE SAME ROUTE.

VARIOUS DROP OFFS AND PICK UPS ALONG THE SAME ROUTE

7.1.1.2. KRUGERSDORP STATION MAIN TAXI RANK (Origin), ROODEPOORT MAIN TAXI RANK (Destination) -GPWRDMKRUZELDTA1001(1000CE1001HI10050505)KRUGERSDORP STATION MAIN TAXI RANK, LOAD, TURN

RIGHT MARKET STREET, TURN RIGHT AT LUIPAARD STREET, PROCEED STRAIGHT INTO BARRAT ROAD, TURN RIGHT INTO ONTDEKKERS ROAD, PASS WITPOORTJIE STATION. TURN RIGHT AT PROGRESS STREET, ENTER MAIN STREET AND TURN LEFT AT STATION STREET, ENTER ROODEPOORT TAXI RANK, DROP OFF AND LOAD AND BACK THE SAME ROUTE.

7.1.1.3. KRUGERSDORP STATION MAIN TAXI RANK (Origin), PARK CITY MAIN TAXI RANK (Johannesburg) (Destination) -GPWRDMKRUZELDTA1002(1000CE1000Z710050501)KRUGERSDORP STATION MAIN TAXI RANK, LOAD, PROCEED AND ENTER MARKET STREET, TURN RIGHT INTO LUIPAARD STREET, PROCEED INTO BARRAT ROAD. TURN RIGHT INTO ONTDEKKERS ROAD, PROCEED AND PASS NEWLANDS AT BRIXTON, PROCEED TO SMIT STREET AND TURN RIGHT INTO WANDERERS STREET TAXI RANK, DROP OFF AND LOAD.

RETURN TRIP

FROM JHB PARK CITY MAIN TAXI RANK, TURN RIGHT INTO WANDERES STREET, TURN RIGHT INTO DE VILLIERS STREET, TURN RIGHT INTO RISSIK STREET, TURN LEFT INTO WOLMARANS STREET, PROCEED STRAIGHT THROUGH TO ONDEKKERS, TURN LEFT INTO VOORTREKKER STREET, PROCEED AND TURN RIGHT INT MAIN ROAD, PROCEED INTO LUIPARD STREET, TURN LEFT INTO MARKET STREET, PROCEED INTO KRUGERSDORP MAIN TAXI RANK, DROP OFF AND LOAD. PICK-UP POINTS UP TO DE LA REY, ON FORWARD ROUTE. AND DROP OFF AND PICK UP FROM BRIXTON ON RETURN TRIP.

1) AOGPGP0121815 2) M.I MOHALE 6211235849087 2	3) 18581 LETHABONG STR, KAGISO EXT14, KRUGERSDORP, 1754 GREATER KRUGERSDORP TAXI ASSOCIATION
4) not available New OL6)	5) 1 x 14 (Seating) Gazette Number: GPGWR283(NEW APPLICATIONS) (18 May 2017)

7.1.) Proposed List of Routes

7.1.1.) Minibus taxi-type service

- 7.1.1.1. Kagiso Ext 12 Main Taxi Rank (Origin), Leratong Hospital Main Taxi Rank (Destination) -GPWRDMGKTA0418(1001FC1000C000050130)FROM KAGISO EXT 12 MAIN TAXI RANK, LOAD, TURN RIGHT INTO GEBA STREET, PROCEED AND TURN RIGHT INTO MAIN REEF ROAD, PROCEED AND TURN LEFT INTO ADCOCK STREET, TURN LEFT INTO THE LERATONG HOSPITAL MAIN TAXI RANK, DROP OFF AND LOAD.RETURN BACK USING SAME ROUTE
- 7.1.1.2. Kagiso Ext 12 Main Taxi Rank (Origin), CHAMDOR PILLANS STREET DROP OFF AND PICK UP POINT (Destination) -GPWRDMGKTA0419(1001FC1001FE00050131)FROM KAGISO EXT 12 MAIN TAXI RANK, LOAD, TURN RIGHT INTO GEBA STREET, TURN LEFT INTO JACOB STREET, PROCEED AND TURN RIGHT INTO FRANSEN STREET, TURN LEFT INTO MCLEAN STREET AND TURN LEFT INTO PILLANS STREET, DROP OFF AND LOAD, PROCEED AND TURN LEFT INTO JACOB STREET, TURN RIGHT INTO GEBA AND PROCEED TO KAGISO EXT 12 MAIN TAXI RANK.
- 7.1.1.3. KAGISO EXT 12, 13, 14 MAIN TAXI RANK AT GEBA STREET (Origin), Monument Shopping Center Taxi Rank (Krugersdorp) (Destination) - GPWRDMGKTA0417(1001FF1000CW00050132)FROM KAGISO EXT 12, 13, 14 MAIN TAXI RANK AT GEBA STREET, LOAD, TURN RIGHT INTO GEBA STREET, TURN LEFT INTO JACOB STREET, AND TURN RIGHT FRASEN STREET, TURN RIGHT INTO MCLEAN, TURN LEFT INTO ADCOCK STREET, PROCEED PASS MAIN STREET, TURN RIGHT INTO BARRAT STREET, TURN LEFT INTO VOORTREKKER ROAD, PROCEED AND TURN RIGHT INTO MONUMENT SHOPPING COMPLEX MAIN TAXI RANK, DROP OFF AND LOAD, RETURN USING THE SAME ROUTE BACK TO KAGISO EXT 12, 13 AND 14 TAXI RANK AT GEBA STREET.
- 7.1.1.4. KAGISO EXT 6 TEMPORARY ALLOCATED TAXI RANK (BOMENO STREET) (Origin), LERATONG HOSPITAL MAIN TAXI RANK (Destination) - GPWRDMGKTA0421(1001FH1001FB00050133)FROM KAGISO EXT 6 TEMPORARY ALLOCATED TAXI RANK, LOAD, PROCEED INTO BOMENO STREET, TURN LEFT INTO UTHWANONG STREET, PROCEED AND TURN RIGHT INTO GEBA STREET, TURN LEFT INTO MAIN REEF ROAD, TURN LEFT INTO ADCOCK STREET, PROCEED AND TURN LEFT INTO LERATONG HOSPITAL MAIN TAXI RANK, DROP OFF AND LOAD.RETURN USING SAME ROUTE.
- 7.1.1.5. Kagiso Ext 12 Main Taxi Rank (Origin), LUIPAARDSVLEI STATION MAIN TAXI RANK (Destination) -GPWRDMGKTA0416(1001FC1000CV00050134)FROM KAGISO EXT.12 MAIN TAXI RANK, LOAD, TURN RIGHT INTO GEBA STREET, PROCEED AND TURN LEFT INTO JACOB STREET, PROCEED AND TURN RIGHT INTO FRANSEN STREET, PROCEED AND TURN RIGHT INTO MACLEAN STREET, PROCEED AND TURN LEFT INTO ADCOCK STREET, PROCEED PASS MAIN REEF ROAD, TURN LEFT INTO BARRAT ROAD, TURN LEFT INTO THE LUIPAARDSVLEI STATION MAIN TAXI RANK, DROP OFF AND LOAD. RETURN USING THE SAME ROUTE BACK TO KAGISO MAIN TAXI RANK

- 7.1.1.6. Kagiso Main Taxi Rank (Kagiso) (Origin), Leratong Hospital Main Taxi Rank (Destination) -GPWRDMGKTA0423(1000CB1000CO00050135)FROM KAGISO MAIN TAXI RANK, LOAD, TURN LEFT INTO KAGISO AVENUE, PROCEED TO KAGISO MALL, DROP OFF, TURN LEFT INTO MAIN REEF AND TURN LEFT NTO ADCOCK STREET, PROCEED AND TURN LEFT INTO LERATONG HOSPITAL MAIN TAXI RANK, DROP OFF AND LOAD. RETURN USING SAME ROUTE.
- 7.1.1.7. KAGISO MAIN TAXI RANK (SONOP GARAGE) (Origin), Johannesburg Temporary allocated Taxi Rank (C/o Plein and King George Street) (Destination) - GPWRDMGKTA0404(1001F91001F710050136)FROM KAGISO MAIN TAXI RANK, LOAD, TURN RIGHT INTO KAGISO AVENUE, PROCEED AND JOIN TUDOR ROAD. TURN LEFT INTO STATION STREET AND TURN RIGHT INTO WINDSOR ROAD, PROCEED AND TURN LEFT INTO LUIPAARD STREET, TURN RIGHT INTO BARRAT ROAD, PROCEED INTO ONTDEKKERS ROAD, PROCEED INTO SMITH STREET, TURN RIGHT INTO KING GEORGE STREET, TURN RIGHT INTO NOORD STREET, DROP OFF AND LOAD.
- 7.1.1.8. Kagiso Main Taxi Rank (Kagiso) (Origin), Chamdor Industrial area (* Round route back to origin) (Destination) -GPWRDMGKTA0403(1000CB1001F600050137)FROM KAGISO MAIN TAXI RANK, LOAD, TURN RIGHT INTO KAGISO AVENUE, TURN RIGHT INTO JACOB STREET, PROCEED AND TURN LEFT INTO FRANSEN STREET, PROCEED AND TURN RIGHT INTO MACLEAN STREET, TURN RIGHT INTO ADCOCK STREET IN CHAMDOR, DROP OFF AND LOAD, TURN BACK AND RETURN BACK USING SAME ROUTE TO KAGISO MAIN TAXI RANK.
- 7.1.1.9. Leratong Hospital Main Taxi Rank (Origin), WITPOORTJIE SHOPPING CENTER MAIN TAXI RANK (Destination) -GPWRDMGKTA0420(1000CO1001FI00050138)FROM LERATONG HOSPITAL MAIN TAXI RANK, LOAD, TURN LEFT INTO ADCOCK STREET, TURN RIGHT INTO SHANNON STREET, TURN LEFT INTO BELL STREET, TURN RIGHT INTO DUBLIN STREET AND TURN RIGHT INTO OLIVER STREET, PROCEED UNTIL PICK N' PAY SHOPPING CENTRE, DROP OFF AND LOAD. RETURN BACK USING SAME ROUTE
- 7.1.1.1 Leratong Hospital Main Taxi Rank (Origin), CHAMDOR DROP OFF AND PICK UP POINT AT FRANSEN STREET (Destination) - GPWRDMGKTA0412(1000CO1001FD00050139)FROM LERATONG HOSPITAL MAIN TAXI RANK, LOAD, TURN LEFT INTO ADCOCK STREET, TURN LEFT INTO MCLEAN STREET, PROCEED AND TURN LEFT INTO FRANSEN STREET, TURN LEFT INTO JACOB STREET AND TURN RIGHT INTO ADCOCK AVENUE, PROCEED AND TURN RIGHT INTO LERATONG HOSPITAL MAIN TAXI RANK.DROP OFF AND PICK UP ALONG THE ROUTE
- 7.1.1.1 KAGISO MAIN TAXI RANK (SONOP GARAGE) (Origin), LERATONG HOSPITAL MAIN TAXI RANK (Destination) -GPWRDMGKTA0410(1001F91001FB00050140)FROM KAGISO SONOP MAIN TAXI RANK, LOAD, TURN RIGHT INTO SEBENZISA STREET, TURN LEFT INTO MOOROSI, TURN LEFT INTO THEMBA STREET, AND TURN LEFT INTO KAGISO AVENUE, AND TURN RIGHT INTO SEBENZISA STREET, AND TURN LEFT INTO GEBA STREET, AND TURN RIGHT INTO JACOB STREET, AND TURN RIGHT INTO ADCOCK STREET, AND ENTER THE LERATONG HOSPITAL MAIN TAXI RANK, DROP OFF AND LOAD AND RETURN USING SAME ROUTE.
- 7.1.1.1 KAGISO MAIN TAXI RANK (SONOP GARAGE) (Origin), PRETORIA STATION MAIN TAXI RANK (BOSMAN STREET) (Destination) - GPWRDMGKTA0407(1001F91001FJ10050141)FROM KAGISO SONOP MAIN TAXI RANK, LOAD, TURN RIGHT INTO KAGISO AVENUE, TURN LEFT INTO STATION ROAD, TURN LEFT INTO WINDSOR STREET, TURN RIGHT INTO PARDEKRAAL ROAD, TURN LEFT INTO LUIPAARD STREET, TURN RIGHT INTO MARKET, PROCEED INTO R28, PROCEED AND JOIN N14, PROCEED UNTIL YOU ENTER BEN SCHOEMAN ROAD, PROCEED AND ENTER PRETORIA AT C-MAXIMUM PRISON ON POTGIETER STREET, TURN RIGHT INTO JACOB MAREE STREET, PROCEED AND ENTER BOSMAN STREET MAIN TAXI RANK, DROP OFF AND LOAD,

ALTENATIVELY,

FROM POTGIETER STREET, TURN LEFT INTO PROES STREET, TURN LEFT INTO JERUSALEM STREET AND PROCEED TO MARABASTAD TAXI RANK, OFFLOAD ONLY AND RETURN BACK TO BOSMAN STATION MAIN TAXI RANK.RETURN BACK THE SAME ROUTE TO KAGISO SONOP MAIN TAXI RANK

7.1.1.1 KAGISO MAIN TAXI RANK (SONOP GARAGE) (Origin), KRUGERSDORP MAIN TAXI RANK (Pretoria Street) (Destination) - GPWRDMGKTA0409(1001F91000CD00050142)FROM KAGISO SONOP MAIN TAXI RANK, LOAD, TURN RIGHT INTO KAGISO AVENUE, PROCEED TO KAGISO 1, TURN RIGHT INTO DASTILE STREET, PROCEED AND TURN LEFT INTO AINSLIE AVENUE, PROCEED AND TURN LEFT INTO MACLEAN STREET, PROCEED AND TURN RIGHT INTO TUDOR ROAD, PROCEED AND TURN LEFT INTO STATION ROAD, PROCEED AND TURN LEFT INTO WINSOR ROAD, PROCEED AND TURN RIGHT INTO R28 PAARDEKRAAL ROAD, TURN LEFT INTO COMMISSIONER STREET, TURN RIGHT INTO FOUNTAIN STREET, PROCEED AND TURN RIGHT INTO PRETORIA STREET, PROCEED AND ENTER THE KRUGERSDORP PRETORIA STREET MAIN TAXI RANK, DROP OF AND LOAD.

ALTERNATIVE ROUTE:

FROM CNR SEBENZISA AND KAGISO DRIVE MINI RANK, TURN LEFT INTO SEBENZISA DRIVE, PROCEED AND PASS KAGISO AVENUE, PROCEED AND TURN LEFT INTO MOOROSI STREET, PROCEED AND TURN LEFT INTO THEMBA DRIVE, PROCEED AND TURN LEFT INTO KAGISO AVENUE, PROCEED AND TURN LEFT INTO OTLEGA DRIVE, PROCEED AND TURN RIGHT INTO K13, PROCEED INTO PAARDEKRAAL DRIVE R28, PROCEED AND TURN LEFT INTO LUIPAARD STREET, PROCEED AND TURN RIGHT INTO MARKET STREET, PROCEED AND TURN LEFT INTO COMMISSIONER STREET, PROCEED AND TURN RIGHT INTO FOUNTAIN STREET, PROCEED AND TURN RIGHT INTO PRETORIA STREET, PROCEED AND ENTER THE KRUGERSDORP PRETORIA STREET.

MAIN TAXI RANK. RETURN USING SAME ROUTES

- 7.1.1.1 KAGISO MAIN TAXI RANK (SONOP GARAGE) (Origin), LUIPAARDSVLEI STATION MAIN TAXI RANK (Destination) -GPWRDMGKTA0408(1001F91000CV00050143)FROM KAGISO SONOP MAIN TAXI RANK, LOAD, TURN RIGHT INTO KAGISO AVENUE, PROCEED TO KAGISO 1, TURN RIGHT INTO DASTILE STREET, PROCEED AND TURN LEFT INTO AINSLIE AVENUE, PROCEED AND TURN LEFT INTO MACLEAN STREET, PROCEED AND TURN RIGHT INTO TUDOR ROAD, PROCEED AND TURN LEFT INTO STATION ROAD, PROCEED AND TURN RIGHT INTO WINSOR ROAD, PROCEED AND TURN LEFT MAIN REEF ROAD, PROCEED AND TURN RIGHT INTO BARRAT ROAD, PROCEED AND TURN RIGHT INTO THE LUIPAARDSVLEI STATION MAIN TAXI RANK, DROP OFF AND LOAD. RETURN THE SAME ROUTE DROP OFF AND PICK UP ALONG THE ROUTE.
- 7.1.1.1 KAGISO MAIN TAXI RANK (SONOP GARAGE) (Origin), Monument Shopping Center Taxi Rank (Krugersdorp) (Destination) - GPWRDMGKTA0405(1001F91000CW00050144)FROM KAGISO SONOP MAIN TAXI RANK, LOAD, TURN RIGHT INTO KAGISO AVENUE, PROCEED TO KAGISO 1, TURN RIGHT INTO DASTILE STREET, PROCEED AND TURN LEFT INTO AINSLIE AVE, PROCEED AND TURN LEFT INTO MACLEAN STREET, PROCEED AND TURN RIGHT INTO TUDOR ROAD, PROCEED AND TURN LEFT INTO STATION ROAD, PROCEED AND TURN RIGHT INTO WINSOR ROAD, PROCEED AND TURN LEFT MAIN REEF ROAD, PROCEED AND TURN RIGHT INTO BARRAT ROAD, TURN LEFT RESNICK STREET, PROCEED AND TURN LEFT INTO VOORTREKKER ROAD, PROCEED AND TURN RIGHT INTO ATHOS CENTER TEMPORARY ALLOCATED TAXI RANK DROP OFF AND LOAD AND RETURN BACK USING SAME ROUTE.
- 7.1.1.1 KAGISO MAIN TAXI RANK (SONOP GARAGE) (Origin), Westgate Main Taxi Rank (Roodepoort) (Destination) -GPWRDMGKTA0406(1001F91001F810050145)FROM KAGISO SONOP MAIN TAXI RANK, LOAD, TURN RIGHT INTO KAGISO AVENUE, PROCEED INTO TUDOR ROAD, PROCEED AND TURN LEFT INTO STATION STREET, TURN LEFT INTO WINDSOR ROAD, AND TURN LEFT INTO LUIPAARD ROAD, PROCEED AND TURN RIGHT INTO BARRAT ROAD, TURN RIGHT INTO ONTDEKKERS ROAD, PROCEED AND TURN RIGHT INTO BOONEY-DOONE STREET, TURN RIGHT INTO WEST GATE SHOPPING CENTRE MAIN TAXI RANK. DROP OFF AND LOAD.RETURN BACK USING SAME ROUTE DROP OFF AND LOAD AT WILRO GATE AND PRINCESS CROSSING ON FORWARD AND RETURN TRIPS.
- 7.1.1.1 KAGISO MAIN TAXI RANK (SONOP GARAGE) (Origin), Kagiso Ext 12 Main Taxi Rank (Destination) -GPWRDMGKTA0411(1001F91001FC00050146)FROM KAGISO SONOP MAIN RANK, LOAD TURN RIGHT INTO SEBENZISA STREET, TURN RIGHT TO GEBA STREET, PROCEED PASS MAIN REEF ROAD UNTIL KAGISO EXT 12 MAIN TAXI RANK, DROP OFF AND PICK UP, TURN LEFT INTO SANPIPER STREET, PROCEED TO SWANNEVILLE AND DROP OFF ALONG THE ROUTE. RETURN TO KAGISO SONOP ON THE SAME ROUTE
- 7.1.1.1 Kagiso Main Taxi Rank (Kagiso) (Origin), Witpoortjie Shopping Center Temporary allocated Taxi Rank (Destination) -GPWRDMGKTA0402(1000CB1001F500050147)FROM KAGISO MAIN TAXI RANK, LOAD, TURN RIGHT INTO SEBENZISA DRIVE, TURN LEFT INTO GEBA STREET, TURN RIGHT INTO ADCOCK STREET, TURN RIGHT INTO SHANON STREET, TURN LEFT INTO BELL STREET, PROCEED AND TURN RIGHT INTO DUBLIN STREET, PROCEED AND TURN RIGHT INTO OLIVER STREET, TURN RIGHT INTO WITPOORTJIE SHOPPING CENTER TEMPORARY ALLOCATED TAXI RANK. DROP OFF AND LOAD AND RETURN BACK USING SAME ROUTE.
- 7.1.1.1 Kagiso Main Taxi Rank (Kagiso) (Origin), Vlakfontein Temporary Allocated Taxi Rank (Destination) -GPWRDMGKTA0401(1000CB1001F310050148)FROM KAGISO MAIN TAXI RANK, LOAD, TURN RIGHT INTO SEBENZISA DRIVE, TURN LEFT INTO GEBA STREET, PROCEED AND TURN RIGHT INTO JACOB STREET, TURN RIGHT INTO ADCOCK STREET, PROCEED INTO IMPALA ROAD, PROCEED TO VLAKFONTEIN TEMPORARY ALLOCATED TAXI RANK, DROP OFF AND LOAD AND RETURN USING SAME ROUTE
- 7.1.1.2 KAGISO EXT 8 TEMPORARY ALLOCATED TAXI RANK (OTLEGA STREET) (Origin), Leratong Hospital Main Taxi Rank (Destination) - GPWRDMGKTA0422(1001FG1000C000050149)FROM KAGISO EXT 8 TEMPORARY ALLOCATED TAXI RANK, LOAD, PROCEED INTO OTLEGA STREET, TURN LEFT INTO GEBA STREET, TURN RIGHT INTO JACOB STREET, TURN RIGHT INTO ADCOCK STREET, TURN RIGHT INTO LERATONG HOSPITAL MAIN TAXI RANK, DROP OFF AND LOAD.RETURN USING THE SAME ROUTE

1) AOGPGP0121816 2) M PIKININI 6607040773083	3) 51 JOHNSON STREET, WESTONARIA,
8	WESTONARIA, 1779 GREATER WESTONARIA
4) not available New OL6)	TRANSPORT SERVICES 5) 1 x 15 (Seating) Gazette Number: GPGWR283(NEW APPLICATIONS) (18 May 2017)

- 7.1.) Proposed List of Routes
- 7.1.1.) Minibus taxi-type service
- 7.1.1.1. BEKKERSDAL MAIN TAXI RANK KHOMO-EA-HLABA (Origin), POORTJIE MAIN TAXI RANK (Destination) -GWRDMGWTS0539(1001H51001H000050377)FROM BEKKERSDAL KHOMO-EA-HLABA TAXI RANK, LOAD, TURN LEFT INTO KHOMO-EA-HLABA STREET, PROCEED AND TURN LEFT INTO R28, PROCEED PASS FOURWAY STOP (JHB-POTCH), PROCEED ON R28 AND ENTER POORTJIE MAIN TAXI RANK, DROP OFF AND LOAD AND BACK USING SAME ROUTE TO BEKKERSDAL VIA WESTONARIA
- 7.1.1.2. BEKKERSDAL MAIN TAXI RANK KHOMO-EA-HLABA (Origin), KLOOF MINE TAXI RANK (Destination) -GPWRDMGWTS0519(1001H51001GX00050378)FROM BEKKERSDAL MAIN RANK INTO KHOMO-EA-HLABA STREET, LOAD, TURN LEFT INTO R28, PROCEED PAST SIMUNYE SETTLEMENT INTO FOURWAY STOP, THEN TURN RIGHT INTO N12, PROCEED TILL PROTEA, DROP OFF AND LOAD ALONG THE ROAD, PROCEED TILL LIBANON PRIVATE ROAD, DROP OFF AND PICK UP ALONG THE ROAD, PROCEED AND TURN LEFT INTO GLENHARVIE PRIVATE ROAD, PROCEED AND TURN LEFT INTO BARNSKLOOF DRIVE, DROP OFF AND PICK UP NEXT TO TOTAL GARAGE, PROCEED AND DROP OFF ALONG THE ROAD TILL STOP SIGN, THEN TURN LEFT INTO WATERSKLOOF STREET, PROCEED PASSING FOUR-WAY STOP, TURN RIGHT INTO BLOMSKLOOF STREET, DROP OFF AND PICK UP AT SPAR, PROCEED AND TURN RIGHT INTO DEVILLIERS KLOOF STREET, DROP OFF AND PICK UP AT SPAR, PROCEED AND TURN LEFT INTO GLENHARVIE/KLOOF PRIVATE ROAD, PROCEED AND RETURN THE SAME ROUTE, TURN LEFT INTO GLENHARVIE/KLOOF PRIVATE ROAD, PROCEED PASS KLOOF MINE OFFICES, DROP OFF AND PICK UP ALONG THE ROAD, PROCEED TO THREE WAY STOP AND TURN LEFT INTO KLOOF MINE TAXI RANK, DROP OFF AND LOAD AND BACK THE SAME ROUTE.
- 7.1.1.3. BEKKERSDAL MAIN TAXI RANK KHOMO-EA-HLABA (Origin), ELISBURG MINE TAXI RANK (Destination) -GPWRDMGWTS0518(1000141001GW00050379)FROM BEKKERSDAL MAIN RANK INTO KHOMO-EA-HLABA STREET, LOAD; PROCEED TO R28 ROAD, TURN LEFT INTO R28, THEN PROCEED STRAIGHT AND CROSS THE FOUR WAY STOP, DROP OFF AND PICK UP, THEN TURN RIGHT INTO A ROAD WHICH PASSES HILLSHAVEN, THEN TURN LEFT INTO A ROAD LEADING TOWARD THE MINE AND TURN LEFT INTO A PRIVATE MINE ROAD LEADING TO ELISBURG MINE RANK AND RETURN THE SAME ROUTE
- 7.1.1.4. BEKKERSDAL MAIN TAXI RANK KHOMO-EA-HLABA (Origin), POORTJIE MAIN TAXI RANK (Destination) -GPWRDMGWTS0516(1000141001H000050380)FROM BEKKERSDAL MAIN RANK KHOMO-EA-HLABA STREET, LOAD, TURN LEFT INTO R28, PROCEED PAST SIMUNYE SETTLEMENT, PROCEED PASS FOUR WAY STOP, PROCEED ALONG R28 TO ENGEN GARAGE, DROP OFF AND PICK UP, THEN PROCEED STRAIGHT ALONG A ROAD LEADING TO VEREENIGING THEN TURN LEFT INTO A ROAD LEADING TO POORTJIE TAXI RANK, DROP OFF AND LOAD AND RETURN THE SAME ROUTE.
- 7.1.1.5. WESTONARIA MAIN TAXI RANK (DAVIES STREET) (Origin), WESTERN AREAS MINE MAIN TAXI RANK (Destination) - GPWRDMGWTS0508(1000141001GV00050381)FROM WESTONARIA DAVIES STREET RANK, LOAD, PROCEED INTO PRESIDENT STREET, PROCEED INTO VAN RIEBECK STREET, PROCEED INTO NEPTUNUS STREET, THEN TURN RIGHT INTO R28, PROCEED AND TURN LEFT INTO N12, THEN TURN RIGHT INTO A PRIVATE ROAD LEADING STRAIGHT TO WESTERN AREAS MINE TAXI RANK, DROP OFF AND LOAD AND RETURN THE SAME ROUTE.
- 7.1.1.6. BEKKERSDAL MAIN TAXI RANK KHOMO-EA-HLABA (Origin), LEEUDOORN MINE TAXI RANK (Destination) -GPWRDMGWTS0533(1000141001GY00050382)FROM BEKKERSDAL MAIN RANK, LOAD, TURN LEFT INTO KHOMO-EA-HLABA STREET, PROCEED AND TURN LEFT INTO R28, THEN TURN RIGHT INTO N12, TURN LEFT INTO PRIVATE ROAD PASSING GLENHARVIE, THEN TURN RIGHT INTO LEEUDORN MINE TAXI RANK, DROP OFF AND LOAD. AND RETURN SAME ROUTE
- 7.1.1.7. BEKKERSDAL MAIN TAXI RANK KHOMO-EA-HLABA (Origin), LIBANON MINE TAXI RANK (Destination) -GPWRDMGWTS0534(1000141001GZ00050383)FROM BEKEKRSDAL MAIN RANK, LOAD, TURN LEFT INTO KHOMO-EA-HLABA STREET, PROCEED AND TURN LEFT INTO R28, TURN RIGHT INTO VANDERBIJL STREET, TURN LEFT AND PROCEED OVER RAILWAY LINE, TURN RIGHT INTO BRIDGES STREET, THEN PROCEED STRAIGHT TO LIBANON MINE TAXI RANK, DROP OFF AND LOAD RETURN USING SAME ROUTE BACK TO BEKKERSDAL
- 7.1.1.8. BEKKERSDAL MAIN TAXI RANK KHOMO-EA-HLABA (Origin), KLOOF MINE TAXI RANK (Destination) -GWRDMGWTS0536(1000141001GX00050384)FROM BEKKERSDAL MAIN RANK, LOAD, TURN LEFT INTO KHOMO-EA-HLABA STREET, PROCEED AND TURN LEFT INTO R28, TURN RIGHT INTO N12, THEN TURN LEFT INTO ROAD PASSING GLENHARVIE, THEN TURN LEFT INTO PRIVATE ROAD LEADING STRAIGHT TO KLOOF

MINE TAXI RANK, DROP OFF AND LOAD AND RETURN BACK SAME ROUTE

- 7.1.1.9. BEKKERSDAL MAIN TAXI RANK KHOMO-EA-HLABA (Origin), LIBANON MINE TAXI RANK (Destination) -GPWRDMGWTS0513(1001H51001GZ00050376)FROM BEKEKRSDAL MAIN RANK, LOAD, TURN LEFT INTO KHOMO-EA-HLABA STREET, PROCEED TO R28 ROAD,TURN LEFT INTO R28, TURN RIGHT INTO VANDERBIJL STREET, TURN LEFT AND PROCEED OVER THE RAIL-WAY CROSSING,THEN TURN RIGHT AND LEFT THEN PROCEED STRAIGHT AND TURN RIGHT INTO BRIDGES STREET, PROCEED STRAIGHT TO LIBANON MINE TAXI RANK, DROP OFF AND LOAD RETURN USING SAME ROUTE BACK TO BEKKERSDAL
- 7.1.1.1 BEKKERSDAL MAIN TAXI RANK KHOMO-EA-HLABA (Origin), CARLETONVILLE MAIN TAXI RANK (Destination) -GPWRDMGWTS0535(10001410000M10050385)FROM BEKKERSDAL MAIN RANK, LOAD, TURN LEFT INTO KHOMO-EA-HLABA STREET, PROCEED AND TURN LEFT INTO R28, PROCEED TILL FOUR-WAY STOP (JHB-POTCH), TURN RIGHT INTO N12 WEST, PROCEED AND TURN RIGHT INTO R501, PROCEED UNTIL FOUR-WAY STOP, TURN RIGHT INTO ADNEW STREET, PROCEED OVER RAILWAY LINE INTO AGATE STREET, PROCEED ACROSS ANNAN ROAD, PROCEED INTO ONXY AVENUE, THEN TURN LEFT INTO CARLETONVILLE TAXI RANK, DROP OFF AND LOAD AND BACK THE SAME ROUTE
- 7.1.1.1 BEKKERSDAL MAIN TAXI RANK KHOMO-EA-HLABA (Origin), ELISBURG MINE TAXI RANK (Destination) -GPWRDMGWTS0537(1000141001GW00050386)FROM BEKKERSDAL MAIN RANK, LOAD, TURN LEFT INTO KHOMO-EA-HLABA STREET, PROCEED AND TURN LEFT INTO R28,TURN RIGHT INTO N12, PROCEED STRAIGHT UNTIL TURNING RIGHT INTO ROAD PASSING HILLSHAVEN, TURN LEFT INTO ROAD LEADING TO ELISBURG MINE TAXI RANK, DROP OFF AND LOAD AND RETURN BACK TO BEKKERSDAL PASS WESTONARIA
- 7.1.1.1 BEKKERSDAL MAIN TAXI RANK KHOMO-EA-HLABA (Origin), VENTERSPOST AND TOWNSHIP PICK UP POINT NEXT TO POST OFFICE (Destination) - GPWRDMGWTS0532(1000141001H100050387)FROM BEKKERSDAL MAIN RANK, LOAD, TURN LEFT INTO KHOMO-EA-HLABA STREET, PROCEED STRAIGHT AND PASS THE R28, TURN RIGHT INTO A ROAD LEADING TO VENTERSPOST, PROCEED AND DROP OFF AT STOP SIGN, TURN RIGHT INTO VENTERSPOST PRIVATE ROAD, PROCEED AND ENTER VENTERSPOST TOWNSHIP TEMPORARY TAXI RANK NEXT TO POST OFFICE, DROP OFF AND LOAD. RETURN BACK THE SAME ROUTE
- 7.1.1.1 BEKKERSDAL MAIN TAXI RANK KHOMO-EA-HLABA (Origin), LERATON HOSPITAL TAXI RANK (Destination) -GPWRDMGWTS0531(1000141001H910050388)FROM BEKKERSDAL MAIN RANK, LOAD, TURN LEFT INTO KHOMO-EA-HLABA STREET, TURN LEFT INTO PANYA-PANYA STREET, PROCEED TO THE NORTH WEST EXIT, TURN RIGHT INTO THE ROAD BETWEEN R28 & R558, THEN STRAIGHT AND TURN LEFT INTO R559. THEN STRAIGHT AND PASS A FOURWAY STOP, AND LEFT INTO LERATONG HOSPITAL MAIN TAXI RANK, DROP OFF AND LOAD. AND RETURN SAME ROUTE
- 7.1.1.1 BEKKERSDAL MAIN TAXI RANK KHOMO-EA-HLABA (Origin), COOKE 1, 2,3 & DOORNKOP MINE TAXI RANK (Destination) - GPWRDMGWTS0530(1000141001HA10050389)FROM BEKKERSDAL MAIN RANK, LOAD, TURN LEFT INTO KHOMO-EA-HLABA STREET, TURN LEFT INTO PANYA-PANYA STREET, THEN PROCEED TOWARDS THE NORTH-WEST, EXIT INTO THE ROAD BETWEEN R28 & R559, THEN TURN RIGHT INTO COOKE 2 MINE RANK, DROP OFF AND LOAD, PROCEED TO COOKE 3 MINE RANK, DROP OFF AND LOAD,PROCEED TO COOKE 1 MINE RANK, DROP OFF AND LOAD,RETURN BACK TO R559, PROCEED AND TURN LEFT INTO R558, PROCEED AND RETURN THE SAME ROUTE TO BEKKERSDAL
- 7.1.1.1 BEKKERSDAL MAIN TAXI RANK KHOMO-EA-HLABA (Origin), LENASIA & BARA MAIN TAXI RANK (STATRADE ROUTE MALL) (Destination) GPWRDMGWTS0521(1000141001H200050390)FROM BEKKERSDAL MAIN RANK, RIGHT INTO KHOMO-EA-HLABA STREET, LOAD, THEN TURN LEFT INTO R28, THEN TURN LEFT INTO N12 LEADING TO JOHANNESBURG, THEN TURN RIGHT INTO R558 LEADING TO LENASIA, THEN TURN LEFT AND PROCEED OVER THE RAILWAY CROSSING, PROCEED TO MAIN RANK TRADE ROUTE MALL, DROP OFF, THEN BACK TO N12 LEADING TO JOHANNESBURG, THEN TURN LEFT INTO OLD POTCHEFSTROOM ROAD, STRAIGHT, PASS PROTEA GARDENS MALL, DROP OFF, PROCEED TO MOROKA POLICE STATION, DROP OFF ALONG THE ROAD, PROCEED TO PIMVILLE, DROP OFF, PROCEED TO BARAGWANATH TAXI RANK, DROP OFF AND LOAD AND RETURN THE SAME ROUTE.
- 7.1.1.1 BEKKERSDAL MAIN TAXI RANK KHOMO-EA-HLABA (Origin), WESTERN AREAS MINE MAIN TAXI RANK (Destination) - GPWRDMGWTS0517(1000141001GV00050391)FROM BEKKERSDAL MAIN RANK KHOMO-EA-HLABA STREET, LOAD,TURN LEFT INTO R28 PROCEED, PROCEED PAST SIMUNYE SETTLEMENT, PROCEED TO FOUR WAY STOP, DROP OFF AND LOAD THEN TURN LEFT INTO N12, THEN TURN RIGHT INTO A PRIVATE ROAD

LEADING STRAIGHT TO WESTERN AREAS MINE TAXI RANK, DROP OFF AND LOAD AND RETURN THE SAME ROUTE

7.1.1.1 BEKKERSDAL MAIN TAXI RANK KHOMO-EA-HLABA (Origin), WESTONARIA MAIN TAXI RANK (EDWARD STREET) (Destination) - GPWRDMGWTS0505(1000141001GU00050392)FROM BEKKERSDAL MAIN TAXI RANK, LOAD, TURN RIGHT INTO KHOMO-EA-HLABA STREET, PROCEED AND TURN LEFT INTO R28, PROCEED AND TURN RIGHT INTO VAN DER BEIJL STREET. DROP OFF AND PICK UP, PROCEED TO GRINAKER, DROP OFF AND PICK UP, THEN TURN LEFT TO RAILWAY CROSSING, THEN TURN RIGHT INTO INDUSTRIAL AREA INTO DARFCALL STREET, PROCEED AND TURN LEFT INTO EDWARD AVENUE, PROCEED AND TURN RIGHT INTO THE WESTONARIA EDWARD STREET TAXI RANK. DROP OFF AND LOAD.

RETURN THE SAM EROUTE

ALTERNATIVELY: FROM R28, DROP OFF AT REAKAGA ROAD, PROCEED AND TURN BACK INTO EDWARD STREET, PROCEED ON EDWARD AND DROP OFF ALONG THE ROAD, PROCEED UNTIL YOU EBTER THE WESTONARION EDWARD STREET TAXI RANK

RETURN: TURN RIGHT INTO FORBES STREET, TURN LEFT INTO BOTHA STREET, TURN RIGHT INTO EDWARD STREET, AND PROCEED THROUGH THE SAME ROUTE TO BEKKERSDAL MAIN TAXI RANK.

- 7.1.1.1 BEKKERSDAL MAIN TAXI RANK KHOMO-EA-HLABA (Origin), CARLETONVILLE MAIN TAXI RANK (Destination) -GPWRDMGWTS0529(10001410000M10050393)FROM BEKKERSDAL TAXI RANK ON KHOMO-EA-HLABA STREET, LOAD, TURN LEFT INTO R28, PROCEED PAST SIMUNYE SETTLEMENT UNTIL FOURWAY STOP (JOHANNESBURG-POTCHEFSTROOM). TURN RIGHT INTO N12 WEST, PROCEED AND TURN RIGHT INTO R501, PROCEED TO COROBRICK, DROP OFF, PROCEED TO EAST-DRIEFONTEIN ROAD, DROP OFF, PROCEED TO WEST-DRIEFONTEIN ROAD, DROP OFF, PROCEED TO FOURWAY STOP, TURN RIGHT INTO AGNEW ROAD, PROCEED OVER RAILWAY LINE INTO AGATE STREET, PROCEED PASS ANNAN ROAD, THEN TURN INTO ONXY AVENUE, AND THEN TURN LEFT INTO CARLETONVILLE TAXI RANK, DROP OFF AND LOAD AND BACK THE SAME ROUTE
- 7.1.1.1 BEKKERSDAL MAIN TAXI RANK KHOMO-EA-HLABA (Origin), JOHANNESBURG WANDERES MAIN RANK (Destination) - GPWRDMGWTS0524(1000141001H600050394)FROM BEKKERSDAL TAXI RANK, LOAD, PROCEED INTO KHOMO-EA-HLABA STREET, PROCEED PASS BEKKERSDAL WEST CLINIC UNTIL STOP SIGN, TURN RIGHT INTO R28. AT THE FOUR-WAY STOP, TURN LEFT INTO N12, PROCEED PASS ZUURBEKOM GARAGE, DROP OFF AND PICK UP, PROCEED TO LENZ N12 ROBOT, DROP OFF ALONG THE ROAD, PROCEED PASS THE SOWETO TURN-OFF, PROCEED ON N12, TURN LEFT INTO M2 EAST AND THEN TURN INTO RISSIK STREET. TURN RIGHT INTO BREE STREET AND THEN TURN LEFT INTO WANDERERS STREET, PROCEED AND ENTER WANDERES TAXI RANK. DROP OFF AND LOAD AND BACK THE SAME ROUTE.
- 7.1.1.2 BEKKERSDAL MAIN TAXI RANK KHOMO-EA-HLABA (Origin), MACHAENENG TAXI RANK (Destination) -GPWRDMGWTS0547(1000141001H800050395)FROM BEKKERSDAL TAXI RANK, LOAD, TURN LEFT INTO KHOMO-EA-HLABA STREET, PROCEED AND TURN LEFT INTO R28 TO VEREENIGING, PROCEED AND PASS THE JHB-POTCH FOUR-WAY STOP. PROCEED ON R28 AND TURN LEFT INTO GOLDEN HIGHWAY, AND TURN RIGHT INTO EVATON. COLLECT HAWKERS FROM THE FOLLOWING ADDRESS – 293 AVENDAL RD, 276 BATES ROAD, 293 WEST ROAD, 380 AVONDAL ROAD, 277 AVONDAL RD BACK THE SAME ROUTE
- 7.1.1.2 WESTONARIA MAIN TAXI RANK (FORGES STREET) (Origin), RANDFONTEIN STATION MAIN TAXI RANK (Destination) - GPWRDMGWTS0501(1001GT1001G110050397)FROM WESTONARIA FORBES STREET MAIN TAXI RANK, LOAD, PROCEED INTO FORBES STREET, PROCEED INTO BOTHA STREET, PROCEED TO EDWARD STREET, PROCEED INTO R28, DROP-OFF AND LOAD NEXT TO SEGAETSHO ROAD, PROCEED TO NGQONYELA STREET, DROP -OFF AND PICK UP, PROCEED TO FOUR WAYS STOP, DROP OFF, PROCEED TO RANDFONTEIN MAIN REEF ROAD AND THEN TURN LEFT INTO TWEEDE STREET, TURN RIGHT INTO VILLAGE STREET, DROP OFF, PROCEED TO SUTHERLAND STREET, TURN RIGHT INTO RANDFONTEIN STATION MAIN TAXI RANK, DROP OFF AND LOAD. RETURN THE SAME ROUTE
- 7.1.1.2 BEKKERSDAL MAIN TAXI RANK KHOMO-EA-HLABA (Origin), RANDFONTEIN STATION MAIN TAXI RANK (Destination) - GPWRDMGWTS0525(1000141001G110050398)FROM KHOMO-EA-HLABA STREET, LOAD, TURN RIGHT INTO R28 TO RANDFONTEIN, PROCEED TO PELZVALLEY ROAD, DROP OFF AND PICK UP ALONG THE ROAD, PROCEED TO SEGAETSHO ROAD, DROP OFF AND PICK UP, PROCEED TO NGQONYELA STREET, DROP OFF AND PICK UP, PROCEED TO FOUR WAY STOP, DROP OFF, PROCEED TO RANDFONTEIN MAIN REEF ROAD, TURN LEFT INTO TWEEDE STREET, AND TURN RIGHT INTO VILLAGE STREET, DROP OFF, PROCEED TO SUTHERLAND STREET, TURN LEFT AND ENTER RANDFONTEIN STATION MAIN TAXI RANK, DROP OFF AND LOAD AND RETURN SAME ROUTE.

- 7.1.1.2 WESTONARIA MAIN TAXI RANK (DAVIES STREET) (Origin), LEEUDOORN MINE TAXI RANK (Destination) -GPWRDMGWTS0512(1000VO1001GY00050399)FROM WESTONARIA DAVIES STREET MAIN RANK, LOAD, TURN LEFT INTO PRESIDENT STEIN STREET, PROCEED AND TURN RIGHT INTO VAN BIEBEEK STREET, TURN RIGHT INTO JAN BLIGNAUT ROAD, PROCEED AND JOIN N12 LEADING TO POTCEFSTROOM, THEN TURN LEFT INTO A PRIVATE ROAD, DROP OFF AND LOAD, PROCEED PASS GLENHARVIE, THEN TURN RIGHT INTO A PRIVATE ROAD LEADING TO LEEUDORN MINE TAXI RANK, DROP OFF AND LOAD AND RETURN THE SAME ROUTE
- 7.1.1.2 WESTONARIA MAIN TAXI RANK (DAVIES STREET) (Origin), POORTJIE MAIN TAXI RANK (Destination) -GPWRDMGWTS0515(1000VO1001H000050400)FROM WESTONARIA DAVIES STREET RANK, LOAD, PROCEED INTO PRESIDENT STREET, PROCEED INTO NEPTUNUS STREET, THEN TURN RIGHT INTO R28, PROCEED PASS FOUR WAY STOP, ALONG R28 DROP OFF, PROCEED TO ENGEN GARAGE DROP OFF AND PICK UP, PROCEED TO JACHFONTEIN, DROP OFF AND PICK UP, PROCEED AND TURN LEFT INTO A ROAD LEADING TO POORTJIE MAIN RANK, DROP OFF AND LOAD AND RETURN THE SAME ROUTE
- 7.1.1.2 BEKKERSDAL MAIN TAXI RANK KHOMO-EA-HLABA (Origin), WESTERN AREAS MINE MAIN TAXI RANK (Destination) - GPWRDMGWTS0538(1000VO1001GV00050401)FROM BEKKERSDAL MAIN TAXI RANK, LOAD, TURN LEFT INTO KHOMO-EA-HLABA STREET, TURN LEFT INTO R28, PROCEED PAST SIMUNYE SETTLEMENT, TURN LEFT INTO N12, THEN TURN RIGHT INTO PRIVATE ROAD LEADING TO WESTERN AREAS MINE TAXI RANK, DROP OFF AND LOAD. AND RETURN THE SAME ROUTE
- 7.1.1.2 WESTONARIA MAIN TAXI RANK (DAVIES STREET) (Origin), ELISBURG MINE TAXI RANK (Destination) -GPWRDMGWTS0509(1000VO1001GW00050402)FROM WESTONARIA DAVIES STREET RANK, LOAD, PROCEED INTO PRESIDENT STREET, PROCEED INTO VAN RIEBEECK STREET, PROCEED INTO NEPTUNUS STREET, THEN TURN RIGHT INTO R28, PROCEED PASS FOUR WAY STOP, DROP OFF AND PICK UP ALONG R28, PROCEED INTO R28 ROAD LEADING TO VEREENIGING, THEN TURN RIGHT INTO A PRIVATE ROAD PASSING HILLSHAVEN, DROP OFF AND PICK UP, THEN PROCEED INTO D1520 ROAD, TURN LEFT INTO A PRIVATE ROAD LEADING TO ELISBURG MINE TAXI RANK. DROP OFF AND LOAD AND RETURN THE SAME ROUTE.
- 7.1.1.2 WESTONARIA MAIN TAXI RANK (DAVIES STREET) (Origin), LENASIA & BARA STATION MAIN TAXI RANK (TRADE ROUTE MALL) (Destination) GPWRDMGWTS0522(1000VO1001H300050403)FROM WESTONARIA DAVIES STREET RANK, LOAD, PROCEED INTO PRESIDENT STREET, PROCEED INTO VAN RIEBEECK STREET, PROCEED INTO NEPUTUNUS STREET, TURN RIGHT INTO R28, THEN LEFT INTO N12, PROCEED TO ZUURBEKOM GARAGE, DROP OFF AND LOAD, PROCEED INTO R558, LEADING TO LENASIA, PROCEED OVER THE RAILWAY CROSSING, PROCEED TO TRADE ROUTE MALL MAIN RANK, DROP OFF BACK, RETURN BACK TO N12 LEADING TO JOHANNESBURG, THEN TURN LEFT INTO OLD POTCHEFSTROOM ROAD, PROCEED TO PROTEA GARDEN MALL, DROP OFF, PROCEED TO MOROKA POLICE STATION, DROP OFF ALONG THE ROAD, PROCEED TO PIMVILLE, DROP OFF ALONG THE ROAD , PROCEED TO BARAGWANATH TAXI RANK, DROP OFF AND LOAD. AND RETURN THE SAME ROUTE
- 7.1.1.2 WESTONARIA MAIN TAXI RANK (DAVIES STREET) (Origin), KLOOF MINE TAXI RANK (Destination) -GPWRDMGWTS0510(1000VO1001GX00050404)FROM WESTONARIA DAVIES STREET TAXI RANK, LOAD, TURN LEFT INTO PRESIDENT STYN STREET, TURN RIGHT INTO VAN RIEBEECK STREET, TURN RIGHT INTO JAN BLIGNAUT STREET, THEN TURN RIGHT INTO N12 LEADING TO POTCHEFSTROOM, THEN TURN LEFT INTO A PRIVATE ROAD, DROP OFF AND PICK UP, TURN LEFT INTO BURNSKLOOF DRIVE, DROP OFF NEXT TO TOTAL GARAGE, PROCEED AND TURN LEFT INTO WATERKLOOF STREET, PROCEED PASS FOURWAY STOP, TURN RIGHT INTO BLOMSKLOOF DRIVE, PROCEED AND DROP OFF AND PICK UP AT SPAR, PROCEED AND TURN RIGHT INTO DE VILLIERSKLOOF STREET, DROP OFF, PROCEED AND TURN LEFT INTO BROP OFF, TURN BACK AT PINE STREET AND RETURN ALONG PROTEA AVENUE, TURN LEFT INTO GLENHARVIE ROAD, PROCEED PASS KLOOF MINE MAIN OFFICES, PROCEED AND TURN LEFT INTO KLOOF OLD POST OFFICES, PROCEED AND TURN RIGHT INTO THE MINE MAIN GATE, PROCEED INTO THE MINE TAXI RANK, DROP OFF AND LOAD.RETURN THE SAME ROUTE
- 7.1.1.2 WESTONARIA MAIN TAXI RANK (EDWARD STREET) (Origin), COOKE 3 MINE TAXI RANK (Destination) -GPWRDMGWTS0527(1001GU1001HB10050405)FROM WESTONARIA EDWARD STREET MAIN TAXI RANK, LOAD, TURN RIGHT FORBES STREET, PROCEED AND TURN LEFT INTO VAN REEBIEK STREET, TURN LEFT INTO NEPTUNUS STREET, TURN RIGHT INTO R28, TURN LEFT INTO N12, PROCEED PASS SIMUNYE EXT 4, TURN LEFT INTO COOK SECTION PRIVATE RD, PROCEED ACROSS RAILWAY LINE, PROCEED AND ENTER COOK 3 MINE TAXI RANK, DROP OFF AND LOAD. RETURN THE SAME ROUTE
- 7.1.1.3 WESTONARIA MAIN TAXI RANK (DAVIES STREET) (Origin), VENTERSPOST AND TOWNSHIP PICK UP POINT

NEXT TO POST OFFICE (Destination) - GPWRDMGWTS0520(1001GU1001H100050406)FROM WESTONARIA FORBES RANK, LOAD, TURN LEFT INTO FORBES STREET, THEN LEFT INTO CONDRINGTON STREET, THEN RIGHT OVER THE RAILWAY CROSSING, PROCEED AND TURN LEFT INTO VANDERBIJL STREET, PROCEED STRAIGHT TO VENTERPOST MINE, DROP OFF AND LOAD, THEN PROCEED TO VENTERPOST TOWNSHIP, DROP OFF AND LOAD. AND RETURN THE SAME ROUTE.

7.1.1.3 WESTONARIA MAIN TAXI RANK (DAVIES STREET) (Origin), RANDFONTEIN STATION MAIN TAXI RANK (Destination) - GPWRDMGWTS0526(1001GT1001G110050407)FROM FORBES STREET TAXI RANK, LOAD, PROCEED INTO FORBES STREET, PROCEED INTO BOTHA STREET, PROCEED UP TO EDWARDS STREET, TURN RIGHT INTO R28, PROCEED TO PEZVALLEY ROAD, DROP OFF, PROCEED TO SEGAETSHO ROAD DROP OFF, PROCEED TO NGQONYELA STREET, DROP OFF, PROCEED TO FOUR-WAY STOP, DROP OFF, PROCEED TO MAIN REEF ROAD IN RANDFONTEIN, TURN LEFT INTO TWEEDE STREET, TURN RIGHT INTO VILLAGE STREET, DROP OFF, PROCEED TO SUTHERLAND STREET, TURN LEFT INTO RANDFONTEIN STATION TAXI RANK, DROP OFF AND LOAD AND RETURN THE SAME ROUTE.

- 7.1.1.3 BEKKERSDAL MAIN TAXI RANK KHOMO-EA-HLABA (Origin), LEEUDOORN MINE TAXI RANK (Destination) -GPWRDMGWTS0511(1001H51001GY00051613)FROM BEKKERSDAL MAIN TAXI RANK, LOAD, TURN RIGHT INTO KHOMO-EA-HLABA STREET, PROCEED TO R28 ROAD, TURN LEFT INTO R28, THEN TURN RIGHT INTO N12, LEADING TO POTCHEFSTROOM, THEN TURN LEFT INTO A PRIVATE ROAD, DROP OFF AND LOAD, PROCEED PASS GLENHARVIE, THEN TURN RIGHT INTO A PRIVATE ROAD LEADING TO LEEUDORN MINE TAXI RANK DROP OFF AND LOAD AND RETURN THE SAME ROUTE.
- 7.1.1.3 WESTONARIA MAIN TAXI RANK (DAVIES STREET) (Origin), LIBANON MINE TAXI RANK (Destination) -GPWRDMGWTS0514(1000VO1001GZ00051614)FROM WESTONARIA DAVIES STREET TAXI RANK, LOAD, TURN LEFT INTO PRESIDENT STYN STREET, TURN RIGHT INTO BOTHA STREET WHICH JOINS BRIDGES STREET, THEN PROCEED STRAIGHT TO LIBANON MINE TAXI RANK. DROP OFF AND LOAD. AND RETURN THE SAME ROUTE
- 7.1.1.3 WESTONARIA MAIN TAXI RANK (DAVIES STREET) (Origin), CARLETONVILLE MAIN TAXI RANK (Destination) -GPWRDMGWTS0528(1000VO10000M10051617)FROM DAVIES STREET TAXI RANK, LOAD, PROCEED INTO ALLEN STREET, TURN RIGHT INTO BOTHA STREET, TURN LEFT INTO LIBANON GOLD MINE PRIVATE ROAD, THEN TURN RIGHT INTO N12 (JOHANNESBURG-POTCHEFSTROOM ROAD), THEN TURN RIGHT INTO R501, PROCEED PASS COROBRICK, DROP OFF, PROCEED TO EAST-DRIEFONTEIN ROAD, DROP OFF, PROCEED TO WEST-DRIEFONTEIN ROAD, DROP OFF, PROCEED TO FOUR WAY STOP, TURN INTO AGNEW STREET, PROCEED OVER RAILWAY LINE INTO AGATE STREET,PROCEED PASS ANNAN ROAD, THEN TURN INTO ONYX AVENUE, THEN TURN LEFT INTO CARLETONVILLE TAXI RANK, DROP OFF AND LOAD. AND BACK SAME ROUTE.

1) AOGPGP0121833 2) K. TSEPHE 7004176102080 0	3) 6287 EXT3 KHUTSONG, CARLTONVILLE, MERAFONG, 2499 CARLETONVILLE LOCAL AND LONG DISTANCE TAXI ASSOCIATION
4) not available New OL6)	5) 1 x 15 (Seating) Gazette Number: GPGWR283(NEW APPLICATIONS) (18 May 2017)

7.1.) Proposed List of Routes

7.1.1.) Minibus taxi-type service

- 7.1.1.1. CARLETONVILLE MAIN TAXI RANK (Origin), WESTERN DEEP MINE SHAFT 2,3,9 MINES (Destination) -GPWRDMCALLDTA0203(10000M1001IG00050843)CARLETONVILLE MAIN TAXI RANK, LOAD, TURN LEFT INTO OSMIUM STREET, TURN RIGHT INTO ANNAN ROAD, PROCEED TO CALTON JONES, OFFLOAD AND LOAD, PROCEED 007, OFFLOAD AND LOAD,PROCEED TO R500 TO LESLEY WILLIAM, OFFLOAD AND PICK UP, TURN RIGHT INTO WESTERN DEPP LEVEL BOOM GATE, PROCEED TO MINE SHAFTS 2,3,9 TAXI RANK, DROP OFF AND LOAD, RETURN THE SAME USING ROUTE
- 7.1.1.2. CARLETONVILLE MAIN TAXI RANK (Origin), ELANDSRAND MINE TEMPORARY TAXI RANK (Destination) -GPWRDMCALLDTA0222(10000M1001IH00050844)FROM CARLTONVILLE MAIN TAXI RANK, LOAD TURN RIGHT INTO OSMIUM STREET, TURN LEFT INTO RADIUM STREET, TURN RIGHT INTO KAOLIN STREET, ENTER DOLLOMITE STREET, PROCEED UNTIL T-JUNX, TURN RIGHT INTO POSCHEFSTROOM ROAD, PROCEED UNTILL BLYFOR MINE, PROCEED UNTIL ELANDRAND MINE BOOM GATE, PROCEED AND ENTER THE ELANDSRAND MINE TAXI RANK, DROP OFF AND LOAD, AND RETURN BACK THE SAME ROUTE.
- 7.1.1.3. KHUTSONG MAIN TAXI RANK (Origin), ELANDSRAND GOLD MINE TAXI RANK (Destination) -GPWRDMCALLDTA0223(1001II1001HC00050845)AFROM KHUTSONG TAXI RANK, LOAD, PROCEED STRAIGHT

TO FOURWAY AND TURN LEFT INTO WONDERFONTEIN ROAD. AT THE T-JUNCTION, TURN RIGHT TO R500 ROAD, PROCEED OVER THE HIGH-WAY, PROCEED STRAIGHT TO ADA STREET, STRAIGHT TO CARBON STREET. AT THE ROBOT, TURN RIGHT TO ONYX DRIVE AND TURN LEFT INTO REDIUM STREET, AT T-JUNCTION, TURN RIGHT TO KAOLIN STREET, AT THE FOURWAY STOP TURN INTO DOLOMITE. PROCEED STRAIGHT TO T-JUNCTION, TURN RIGHT INTO POTCH & J-BURG ROAD, PROCEED AND TURN LEFT INTO BLYVOOR ROAD, PROCEED TO ELANDSRAND ROAD AND TURN LEFT TO ELANDSRAND GOLD MINE, DROP OFF AND LOAD, AND RETURN BACK SAME ROUTE TO KHUTSONG TAXI RANK.

7.1.1.4. CARLETONVILLE MAIN TAXI RANK (Origin), Matatiele Taxi Rank (Destination) -GPWRDM(CALLDTA)0202(10000M30012Z10124664)FROM CARLTONVILLE TAXI RANK LOAD, TURN RIGHT TO ANNAN ROAD AND PROCEED TO R500 PROCEED PASS FOCHVILLE, TURN LEFT TO SEBOKENG ROAD UNTIL T-JUNTION AND TURN RIGHT TO VANDEBIJL ROAD PROCEED TO FOUR WAY STOP AND TURN LEFT TO R54, PROCEED PASS VILIERS, TURN RIGHT TO N3, PROCEED PASS WADEN, HARRYSMITH, MOUNTROSE, ESCORT, MOOI RIVER TO HARWICK, TURN LEFT AT T- JUNTION ,TURN RIGHT TO R617, PASS BULWER, UNDERBURG,SWARTBERG TO KOKSTAD AND TURN RIGHT TO R56 PASS CERDAVIWME TO MATATIELE MAIN TAXI RANK OFF AND LOAD.

RETURN THE SAME ROUTE TO CARLETONVILLE MAIN TAXI RANK.

- 7.1.1.5. CARLETONVILLE MAIN TAXI RANK (Origin), Butterworth AA (Mnquma Rural) (Destination) -GPWRDM(CALLDTA)0205(10000M3202OR10124665)FROM WEDELA MAIN TAXI RANK LOAD, THROUGH MPONENG MINE TURN LEFT INTO N12 PROCEED TURN RIGHT INTO R500 PASS FOCHVILLE TO PARYS TURN RIGHT INTO BREE STREET INTO R721 VREDEFORD R721 KROONSTAD TURN LEFT INTO N1 PASS VENTERSBURG PASS WINBURG PROCEED TO BLOEMFONTEIN TURN LEFT INTO N6 REDERSBURG TO SMITHFIELD THROUGH ROUXVILLE THROUGH ALIWAL NORTH THROUGH JAMES TOWN THROUGH QUEENSTOWN, TURN RIGHT TO COFIMVABA, PASS TSOMO, MQANDULI, TURN LEFT TO BUTTERWORTH MAIN TAXI RANK OFF LOAD AND LOAD. RETURN BACK SAME ROUTE REVERSED ROUTES THROUGH TOWNS AND CITIES AND ROUTE PER AGREEMENT.
- 7.1.1.6. CARLETONVILLE MAIN TAXI RANK (Origin), King Williams Town NU (Amahlati Rural) (Destination) -GPWRDM(CALLDTA)0209(10000M3204KM10124666)FROM WEDELA MAIN TAXI RANK LOAD, THROUGH MPONENG MINE TURN LEFT INTO N12 PROCEED TURN RIGHT INTO R500 PASS FOCHVILLE TO PARYS TURN RIGHT INTO BREE STREET INTO R721 VREDEFORD R721 KROONSTAD TURN LEFT INTO N1 PASS VENTERSBURG PASS WINBURG PROCEED TO BLOEMFONTEIN TURN LEFT INTO N6 REDERSBURG TO SMITHFIELD THROUGH ROUXVILLE THROUGH ALIWAL NORTH THROUGH JAMES TOWN THROUGH QUEENSTOWN DROP OFF PROCEED TO CATHCAT TO STURTERUHM AND TURN LEFT INTO R346 PROCEED TO KING WILLIAMS TOWN ENTER KING WILLIAMS TOWN MAIN TAXI RANK DROP OFF AND LOAD,

RETURN BACK THE SAME ROUTE.

7.1.1.7. CARLETONVILLE MAIN TAXI RANK (Origin), Umtata Main Rank (Destination) -GPWRDM(CALLDTA)0207(10000M30014B10124667)FROM WEDELA MAIN TAXI RANK LOAD, TURN LEFT INTO BLYVOOR ROAD TURN RIGHT INTO N12 HIGH WAY TO POTCHESTROOM TURN LEFT INTO R501 TO VILJOENSKROON TURN RIGHT INTO R59 AND PROCEED TO BOTHAVILLE, TURN RIGHT INTO R30 VIA BOTHAVILLE, ELANDSRIDGE, ODENDAAL, WELKOM, THENUISSEN, BRANDFORT INTO N1 HIGHWAY IN BLOEMFONTEIN TURN LEFT INTO CHURCH STREET, TURN RIGHT INTO N6, PASS REDDERSBURG, SMITHFIELD, ROUXVILLE DROP OFF, ALIWAL NORTH DROP OFF, JAMESTOWN, QUEENSTOWN, TURN LEFT INTO R61, PASS QAMATA, COFIMVABA DROP OFF AND LOAD, TSOMO DROP AND LOAD, NGQAMAKWE DROP AND LOAD INTO N2 HIGH WAY THROUGH BUTTERWORTH DROP AND LOAD, IDUTYWA DROP AND LOAD, QUNU TO UMTATA MAIN TAXI RANK

ALTERNATIVELY ALIWAL NORTH TURN LEFT INTO R58 PASS LADY GREY PASS AND DROP OFF AT BARKLEY EAST AND PROCEED TO ELLIOT DROP OFF TURN RIGHT INTO R56 TURN LEFT INTO CALA ROAD TURN LEFT INTO ENGCOBO DRO OFF TURN LEFT INTO R61 THROUGH ENGCOBO PROCEED TO UMTATA MAIN TAXI RANK DROP OFF AND LOAD, RETURN BACK THE SAME ROUTE.

- 7.1.1.8. CARLETONVILLE MAIN TAXI RANK (Origin), Ventersdorp Main Rank (Destination) -GPWRDM(CALLDTA)0212(10000M60011M10124668)FROM CARLTONVILLE TAXI RANK LOAD, PROCEED STRAIGHT TO ONYX DRIVE, TURN LEFT TO ANNAN ROAD AND ENTER R501 TO POTCHEFSTROOM ROAD. TURN RIGHT AND CROSS THE RAILWAY LINE THROUGH WELVERDIEN TO R30 ROAD PROCEEDING TO KLERKSKRAAL. AT THE T-JUNCTION, TURN LEFT TO R47 TO VENTERSDORP AND TURN RIGHT TO DE LANGE STREET, PROCEED STRAIGHT INTO VENTERSDORP TAXI RANK OFF LOAD AND LOAD AND RETURN BACK THE SAME ROUTE
- 7.1.1.9. CARLETONVILLE MAIN TAXI RANK (Origin), Umzimkhulu Taxi Rank (Destination) -GPWRDM(CALLDTA)0225(10000M20012T10124674)FROM CARLETONVILLE MAIN TAXI RANK LOAD, TURN LEFT INTO BLYVOOR ROAD PROCEED TURN LEFT INTO N12 PROCEED INTO N3 PASS VILLIERS TURN LEFT PASS

HARRISMITH PASS VAN REENEN PASS ESCORT PASS MOOI RIVER PASS HOWICK PROCEED TO PIETERMARITZBURG INTO R56 TO UMZIMKHULU DROP OFF AND LOAD. AND BACK WITH R56 PROCEED TO IXOPO ENTER R612 THROUGH NYBROOK ENTER R617 TO BULWER AND BACK THE SAME ROUTE.

- 7.1.1.1 CARLETONVILLE MAIN TAXI RANK (Origin), Mount Frere (Destination) -GPEMM(CALLDTA)0201(10000M31000310124675)FROM CARLETONVILLE TAXI RANK LOAD, TURN RIGHT TO ANNAN ROAD AND PROCEED STRAIGHT INTO R500 PROCEED STRAIGHT AND PASS FOCHVILLE, TURN LEFT TO SEBOKENG ROAD UNTIL T-JUNTION, TURN RIGHT TO VANDEBIJL ROAD PROCEED TO FOUR WAY STOP AND TURN LEFT TO R54, PROCEED PASS VILIERS, TURN RIGHT TO N3, PROCEED PASS WADEN, HARRYSMITH, MOUNTROSE, ESCORT, MOOI RIVER TO HARWICK, TURN LEFT AT T-JUNTION , TURN RIGHT TO R617, PASS BULWER, UNDERBURG, SWARTBERG TO KOKSTAD, PROCEED STRAIGHT TO N2, PASS MOUNT AYLIEFF, NTABANKULU TO MOUNT FRERE TAXI RANK OFF LOAD AND LOAD. RETURN BACK THE SAME ROUTE TO CARLETONVILLE MAIN TAXI RANK.
- 7.1.1.1 CARLETONVILLE MAIN TAXI RANK (Origin), Lusikisiki Taxi Rank (Destination) -GPWRDM(CALLDTA)0206(10000M3001EN10124676)FROM CARLTONVILLE TAXI RANK LOAD, TURN RIGHT TO ANNAN ROAD AND PROCEED TO R500 PROCEED PASS FOCHVILLE, TURN LEFT TO SEBOKENG ROAD UNTIL T-JUNTION AND TURN RIGHT TO VANDEBIJL ROAD PROCEED TO FOUR WAY STOP AND TURN LEFT TO R54, PROCEED PASS VILIERS, TURN RIGHT TO NANDEBIJL ROAD PROCEED TO FOUR WAY STOP AND TURN LEFT TO R54, PROCEED PASS VILIERS, TURN RIGHT TO NAN PROCEED PASS WADEN, HARRYSMITH, MOUNTROSE, ESCORT,MOOI RIVER TO HARWICK, TO PETERMARITZBURG, PROCEED TO SISULU STREET, TURN RIGHT TO R56 PASS RICHMOND, IXOPO, UMZIMKHULU, KORKSTAD PROCEED TO N2 AND TURN LEFT TO MAKUSHINI PROCEED INTO R61 TO BIZANA PASS FLAGSTAFF, PROCEED TO LUSIKISIKI OFF LOAD AND LOAD RANK. RETURN BACK THE SAME ROUTE.
- 7.1.1.1 CARLETONVILLE MAIN TAXI RANK (Origin), Maseru Bridge Taxi Rank(Ladybrand) (Destination) -GPWRDM(CALLDTA)0208(10000M7000VD10124784)FROM CARLETONVILLE MAIN TAXI RANK LOAD, TURN RIGHT INTO OXYN DRIVE, TURN RIGHT INTO ANNAN STREET, PROCEED AND JOIN R500, PROCEED STRAIGHT AND TURN LEFT INTO R50, PROCEED STRAIGHT AND TURN RIGHT INTO R553 PROCEED AND TURN LEFT INTO R57 TO HEILBRON, TURN LEFT INTO LANGMARK STREET, PROCEED STRAIGHT AND JOIN R57, TURN RIGHT INTO R707, PROCEED AND PASS LENDELY,ARLINGTON, PROCEED AND TURN RIGHT INTO N5, PASS THROUGH SENEKAL AND DROP OFF, PROCEED AND TURN LEFT INTO R707, PROCEED TO MAQUARD, PROCEED AND TURN LEFT INTO R708 TO CLOCOLAN, TURN RIGHT INTO R26, PROCEED TO LADYBRAND, TURN LEFT INTO N8 PROCEED STRAIGHT INTO MASERU BORDER POST TAXI RANK DROP OFF AND LOAD.

RETURN BACK SAME ROUTE TO CARLETONVILLE

MAIN TAXI RANK.

 1) AOGPGP0121867 4	2) K NTLOLOKOTSHANE 910917573708	,	NE, WEDELA, CARLETONVILLE, TAXI ASSOCIATION
4) not available	New OL	5) 1 x 15 (Seating)	
6)		Gazelle Number.	GPGWR283(NEW APPLICATIONS) (18 May 2017)
7.1.) Proposed List o	f Routes		

7.1.1.) Minibus taxi-type service

- 7.1.1.1. WEDELA MAIN TAXI RANK (Origin), CARLETONVILLE MAIN TAXI RANK (Destination) -GPWRDMWETA1902(10000B10000M00050432)FROM WEDELA MAIN TAXI RANK, LOAD PROCEED TO ELANDSRAND, TURN RIGHT INTO BLYVOOR ROAD, DROP OFF AND LOAD, PROCEED PASS BLYVOOR MINES, TURN RIGHT INTO R501 TURN LEFT INTO DOLOMITE STREET, TURN RIGHT INTO KAOLIN STREET, TURN LEFT AT OLD OK STORE, TURN RIGHT INTO ONYX DRIVE, TURN RIGHT INTO CARLTONVILLE MAIN TAXI RANK, DROP OFF AND LOAD AND BACK THE SAME ROUTE
- 7.1.1.2. WEDELA MAIN TAXI RANK (Origin), FOCHVILLE MAIN TAXI RANK (Destination) -GPWRDMWETA1912(10000B1001HD00050433)FROM WEDELA MAIN TAXI RANK, LOAD, PROCEED PASS EXT-3, PROCEED AND TURN LEFT INTO BLYVOOR ROAD, TURN LEFT INTO N12, PROCEED AND TURN RIGHT INTO ELANDSFONTEIN, FOCHVILLE ROAD, PROCEED AND TURN RIGHT INTO KOKOSI TOWNSHIP, TURN LEFT INTO BEN SHIBURU STREET AND PROCEED TO KOKOSI TAXI RANK, DROP OFF, TURN BACK INTO ELANDSFONTEIN AND FOCHVILLE ROAD, PROCEED TO ZENEX GARAGE, DROP OFF AND LOAD, TURN RIGHT INTO STEYN STREET, TURN LEFT INTO SKOOL STREET, PROCEED INTO FOCHVILLE MAIN TAXI RANK, DROP OFF AND LOAD.RETURN THE SAME ROUTE.
- 7.1.1.3. WEDELA MAIN TAXI RANK (Origin), CARLETONVILLE MAIN TAXI RANK (Destination) -GPWRDMWETA1914(10000B10000M00050434)FROM WEDELA MAIN TAXI RANK, LOAD, PROCEED TO SAVUKA MINE, PASS EKHAYELIHLE RESIDENCE, PROCEED AND TURN LEFT INTO R500, DROP OFF AT LESLEY WILLIAMS HOSPITAL, PROCEED INTO ANNAN ROAD, DROP OFF AT 007 SHOPPING COMPLEX, PROCEED TO CARLETON JONES HIGH SCHOOL, PROCEED AND TURN LEFT INTO ONYX DRIVE, TURN LEFT INTO

CARLTONVILLE MAIN TAXI RANK, DROP OFF AND LOAD AND BACK THE SAME ROUTE ALSO ALTERNATIVE TO ROUTE: GPWRDMWETA1902

- 7.1.1.4. WEDELA MAIN TAXI RANK (Origin), WESTERN DEEP LEVEL MINE TAXI RANK (Destination) -GPWRDMWETA1904(10000B1001HE00050435)FROM WEDELA MAIN TAXI RANK, LOAD, PROCEED TO WESTERN DEEP LEVELS; MPONENG MINE AND SAVUKA MINE, DROP OFF AND LOAD, PROCEED TO EKHAYELIHLE SETTLEMENT, DROP OFF AND LOAD, PROCEED TO TAUTONA MINE DROP OFF AND LOAD.RETURN THE SAME ROUTE.
- 7.1.1.5. ELANDSRAND GOLD MINE TAXI RANK (Origin), FOCHVILLE MAIN TAXI RANK (Destination) -GPWRDMWETA1913(1001HC1001HD00050429)FROM ELANDSRAND D MINE TAXI RANK, PROCEED AND TURN LEFT INTO BLYVOOR ROAD, PROCEED AND TURN LEFT INTO N12, TURN RIGHT INTO ELANDSFONTEIN/FOCHVILLE ROAD, PROCEED AND TURN RIGHT INTO KOKOSI TOWNSHIP, TURN LEFT INTO BEN SHIBURU STREET, PROCEED INTO KOKOSI TAXI RANK, DROP OFF AND LOAD, RETURN BACK INTO ELANDSFONTEIN/FOCHVILLE ROAD, PROCEED TO ZENEX GARAGE DROP OFF AND LOAD, TURN RIGHT INTO STEYN STREET, TURN LEFT INTO SKOOL STREET, PROCEED INTO FOCHVILLE MAIN TAXI RANK, DROP OFF AND LOAD AND BACK THE SAME ROUTE.
- 7.1.1.6. ELANDSRAND GOLD MINE TAXI RANK (Origin), KHUTSONG EXTENSION 3 MAIN TAXI RANK (NXUMALO STREET) (Destination) - GPWRDMWETA1919(1001HC10000E00050430)FROM ELANDSRAND GOLD MINE MAIN TAXI RANK, LOAD, PROCEED AND TURN LEFT INTO BLYVOOR ROAD, AND TURN RIGHT INTO DEELKRAAL /WELDVERDIEND ROAD, PROCEEED AND TURN LEFT INTO DEELKRAAL MAIN ROAD, DROP - OFF AT DEELKRAAL VILLAGE, PROCEED TO DEELKRAAL MAIN TAXI RANK, DROP OFF AND LOAD, AND RETURN BACK ONTO DEELKRAL/WELVERDIEND ROAD, PROCEED AND TURN RIGHT INTO WELVERDIEND/CARLETONVILLE ROAD AND TURN LEFT INTO SEVENTEENTH AVENUE, TURN RIGHT INTO 15TH AVENUE, TURN LEFT INTO SOMPANNE DRIVE, TURN LEFT INTO NZWANZWA DRIVE, AND PROCEED UP TO EXT 3 TAXI RANK, DROP OFF, PROCEED TO CARLTONVILLE MAIN TAXI RANK, DROP OFF AND LOAD.

RETURN ROUTE, FROM CARLTONVILLE MAIN TAXI RANK, TURN RIGHT INTO OSMIUM STREET, TURN RIGHT INTO KAOLINE STREET, PROCEED AND TURN LEFT INTO DOLLOMITE STREET, TURN RIGHT INTO R501, TURN LEFT INTO BLYVOOR ROAD, PROCEED TO NEW VILLAGE, DROP OFF AND LOAD, PROCEED TO BLYVOOR SPAR DROP OFF AND LOAD, PROCEDD TO ELLANDSRAND MINE, DROP OFF AND LOAD AT MAIN TAXI RANK, PROCEED TO WEDELA ON WEDELA/ELANDSRAND MINE ROAD. ENTER WEDELA AT SECOND AVENUE, TURN RIGHT INTO THIRD AVENUE, TURN LEFT INTO FIRST AVENUE, ENTER THE WEDELA MAIN TAXI RANK

7.1.1.7. ELANDSRAND GOLD MINE TAXI RANK (Origin), CARLETONVILLE MAIN TAXI RANK (Destination) -GPWRDMWETA1903(1001HC10000M00050431)FROM ELANDSRAND TAXI RANK, LOAD, PROCEED AND TURN RIGHT INTO BLYVOOR ROAD, DROP OFF AND LOAD AT BLYVOOR SPAR, PROCEED TO NEW VILLAGE, DROP OFF AND LOAD, PROCEED AND PASS BLYVOOR LAERSKOOL AND POST OFFICE, TURN RIGHT INTO R501 TURN LEFT INTO DOLOMITE STREET, TURN RIGHT INTO KAOLIN STREET, TURN LEFT AT OLD OK STORE, TURN RIGHT INTO ONYX DRIVE, PROCEED AND TURN RIGHT INTO CARLTONVILLE MAIN TAXI RANK, DROP OFF AND LOAD AND BACK THE SAME ROUTE.

1) AOGPGP012186 6	67 2) K NTLOLOKOTSHANE 9109175737	/	ANE, WEDELA, CARLETONVILLE, TAXI ASSOCIATION
4) not available	New OL	5) 1 x 14 (Seating))
6)		Gazette Number:	GPGWR283(NEW APPLICATIONS) (18 May 2017)

7.1.) Proposed List of Routes

- 7.1.1.) Minibus taxi-type service
- 7.1.1.1. ELANDSRAND GOLD MINE TAXI RANK (Origin), CARLETONVILLE MAIN TAXI RANK (Destination) -GPWRDMWETA1903(1001HC10000M00050431)FROM ELANDSRAND TAXI RANK, LOAD, PROCEED AND TURN RIGHT INTO BLYVOOR ROAD, DROP OFF AND LOAD AT BLYVOOR SPAR, PROCEED TO NEW VILLAGE, DROP OFF AND LOAD, PROCEED AND PASS BLYVOOR LAERSKOOL AND POST OFFICE, TURN RIGHT INTO R501 TURN LEFT INTO DOLOMITE STREET, TURN RIGHT INTO KAOLIN STREET, TURN LEFT AT OLD OK STORE, TURN RIGHT INTO ONYX DRIVE, PROCEED AND TURN RIGHT INTO CARLTONVILLE MAIN TAXI RANK, DROP OFF AND LOAD AND BACK THE SAME ROUTE.
- 7.1.1.2. ELANDSRAND GOLD MINE TAXI RANK (Origin), FOCHVILLE MAIN TAXI RANK (Destination) -GPWRDMWETA1913(1001HC1001HD00050429)FROM ELANDSRAND D MINE TAXI RANK, PROCEED AND TURN LEFT INTO BLYVOOR ROAD, PROCEED AND TURN LEFT INTO N12, TURN RIGHT INTO ELANDSFONTEIN/FOCHVILLE ROAD, PROCEED AND TURN RIGHT INTO KOKOSI TOWNSHIP, TURN LEFT INTO BEN SHIBURU STREET, PROCEED INTO KOKOSI TAXI RANK, DROP OFF AND LOAD, RETURN BACK INTO ELANDSFONTEIN/FOCHVILLE ROAD, PROCEED TO ZENEX GARAGE DROP OFF AND LOAD, TURN RIGHT INTO STEYN STREET, TURN LEFT INTO SKOOL STREET, PROCEED INTO FOCHVILLE MAIN TAXI RANK, DROP OFF

AND LOAD AND BACK THE SAME ROUTE.

- 7.1.1.3. WEDELA MAIN TAXI RANK (Origin), WESTERN DEEP LEVEL MINE TAXI RANK (Destination) -GPWRDMWETA1904(10000B1001HE00050435)FROM WEDELA MAIN TAXI RANK, LOAD, PROCEED TO WESTERN DEEP LEVELS; MPONENG MINE AND SAVUKA MINE, DROP OFF AND LOAD, PROCEED TO EKHAYELIHLE SETTLEMENT, DROP OFF AND LOAD, PROCEED TO TAUTONA MINE DROP OFF AND LOAD.RETURN THE SAME ROUTE.
- 7.1.1.4. WEDELA MAIN TAXI RANK (Origin), CARLETONVILLE MAIN TAXI RANK (Destination) -GPWRDMWETA1902(10000B10000M00050432)FROM WEDELA MAIN TAXI RANK, LOAD PROCEED TO ELANDSRAND, TURN RIGHT INTO BLYVOOR ROAD, DROP OFF AND LOAD, PROCEED PASS BLYVOOR MINES, TURN RIGHT INTO R501 TURN LEFT INTO DOLOMITE STREET, TURN RIGHT INTO KAOLIN STREET, TURN LEFT AT OLD OK STORE, TURN RIGHT INTO ONYX DRIVE, TURN RIGHT INTO CARLTONVILLE MAIN TAXI RANK, DROP OFF AND LOAD AND BACK THE SAME ROUTE
- 7.1.1.5. WEDELA MAIN TAXI RANK (Origin), CARLETONVILLE MAIN TAXI RANK (Destination) -GPWRDMWETA1914(10000B10000M00050434)FROM WEDELA MAIN TAXI RANK, LOAD, PROCEED TO SAVUKA MINE, PASS EKHAYELIHLE RESIDENCE, PROCEED AND TURN LEFT INTO R500, DROP OFF AT LESLEY WILLIAMS HOSPITAL, PROCEED INTO ANNAN ROAD, DROP OFF AT 007 SHOPPING COMPLEX, PROCEED TO CARLETON JONES HIGH SCHOOL, PROCEED AND TURN LEFT INTO ONYX DRIVE, TURN LEFT INTO CARLTONVILLE MAIN TAXI RANK, DROP OFF AND LOAD AND BACK THE SAME ROUTE ALSO ALTERNATIVE TO ROUTE: GPWRDMWETA1902
- 7.1.1.6. WEDELA MAIN TAXI RANK (Origin), FOCHVILLE MAIN TAXI RANK (Destination) -GPWRDMWETA1912(10000B1001HD00050433)FROM WEDELA MAIN TAXI RANK, LOAD, PROCEED PASS EXT-3, PROCEED AND TURN LEFT INTO BLYVOOR ROAD, TURN LEFT INTO N12, PROCEED AND TURN RIGHT INTO ELANDSFONTEIN, FOCHVILLE ROAD, PROCEED AND TURN RIGHT INTO KOKOSI TOWNSHIP, TURN LEFT INTO BEN SHIBURU STREET AND PROCEED TO KOKOSI TAXI RANK, DROP OFF, TURN BACK INTO ELANDSFONTEIN AND FOCHVILLE ROAD, PROCEED TO ZENEX GARAGE, DROP OFF AND LOAD, TURN RIGHT INTO STEYN STREET, TURN LEFT INTO SKOOL STREET, PROCEED INTO FOCHVILLE MAIN TAXI RANK, DROP OFF AND LOAD.RETURN THE SAME ROUTE.
- 7.1.1.7. ELANDSRAND GOLD MINE TAXI RANK (Origin), KHUTSONG EXTENSION 3 MAIN TAXI RANK (NXUMALO STREET) (Destination) GPWRDMWETA1919(1001HC10000E00050430)FROM ELANDSRAND GOLD MINE MAIN TAXI RANK, LOAD, PROCEED AND TURN LEFT INTO BLYVOOR ROAD, AND TURN RIGHT INTO DEELKRAAL //WELDVERDIEND ROAD, PROCEEED AND TURN LEFT INTO DEELKRAAL MAIN ROAD, DROP OFF AT DEELKRAAL VILLAGE, PROCEED TO DEELKRAAL MAIN TAXI RANK, DROP OFF AND LOAD, AND RETURN BACK ONTO DEELKRAAL/WELVERDIEND ROAD, PROCEED AND TURN RIGHT INTO WELVERDIEND/CARLETONVILLE ROAD AND TURN LEFT INTO SEVENTEENTH AVENUE, TURN RIGHT INTO 15TH AVENUE, TURN LEFT INTO SOMPANNE DRIVE, TURN LEFT INTO NZWANZWA DRIVE, AND PROCEED UP TO EXT 3 TAXI RANK, DROP OFF, PROCEED TO CARLTONVILLE MAIN TAXI RANK, DROP OFF AND LOAD.

RETURN ROUTE, FROM CARLTONVILLE MAIN TAXI RANK, TURN RIGHT INTO OSMIUM STREET, TURN RIGHT INTO KAOLINE STREET, PROCEED AND TURN LEFT INTO DOLLOMITE STREET, TURN RIGHT INTO R501, TURN LEFT INTO BLYVOOR ROAD, PROCEED TO NEW VILLAGE, DROP OFF AND LOAD, PROCEED TO BLYVOOR SPAR DROP OFF AND LOAD, PROCEDD TO ELLANDSRAND MINE, DROP OFF AND LOAD AT MAIN TAXI RANK, PROCEED TO WEDELA ON WEDELA/ELANDSRAND MINE ROAD. ENTER WEDELA AT SECOND AVENUE, TURN RIGHT INTO THIRD AVENUE, TURN LEFT INTO FIRST AVENUE, ENTER THE WEDELA MAIN TAXI RANK

1) AOGPGP012186	8 2) K NTLOLOKOTSHANE 91091757370)893) 428 GALELA L/	ANE, WEDELA, CARLETONVILLE,
9		2499 WEDELA	TAXI ASSOCIATION
not available	New OL	5) 1 x 15 (Seating))
6)		Gazette Number:	GPGWR283(NEW APPLICATIONS) (18 May 2017)

7.1.) Proposed List of Routes

7.1.1.) Minibus taxi-type service

- 7.1.1.1. ELANDSRAND GOLD MINE TAXI RANK (Origin), CARLETONVILLE MAIN TAXI RANK (Destination) -GPWRDMWETA1903(1001HC10000M00050431)FROM ELANDSRAND TAXI RANK, LOAD, PROCEED AND TURN RIGHT INTO BLYVOOR ROAD, DROP OFF AND LOAD AT BLYVOOR SPAR, PROCEED TO NEW VILLAGE, DROP OFF AND LOAD, PROCEED AND PASS BLYVOOR LAERSKOOL AND POST OFFICE, TURN RIGHT INTO R501 TURN LEFT INTO DOLOMITE STREET, TURN RIGHT INTO KAOLIN STREET, TURN LEFT AT OLD OK STORE, TURN RIGHT INTO ONYX DRIVE, PROCEED AND TURN RIGHT INTO CARLTONVILLE MAIN TAXI RANK, DROP OFF AND LOAD AND BACK THE SAME ROUTE.
- 7.1.1.2. WEDELA MAIN TAXI RANK (Origin), CARLETONVILLE MAIN TAXI RANK (Destination) -

GPWRDMWETA1902(10000B10000M00050432)FROM WEDELA MAIN TAXI RANK, LOAD PROCEED TO ELANDSRAND, TURN RIGHT INTO BLYVOOR ROAD, DROP OFF AND LOAD, PROCEED PASS BLYVOOR MINES, TURN RIGHT INTO R501 TURN LEFT INTO DOLOMITE STREET, TURN RIGHT INTO KAOLIN STREET, TURN LEFT AT OLD OK STORE, TURN RIGHT INTO ONYX DRIVE, TURN RIGHT INTO CARLTONVILLE MAIN TAXI RANK, DROP OFF AND LOAD AND BACK THE SAME ROUTE

- 7.1.1.3. WEDELA MAIN TAXI RANK (Origin), FOCHVILLE MAIN TAXI RANK (Destination) -GPWRDMWETA1912(10000B1001HD00050433)FROM WEDELA MAIN TAXI RANK, LOAD, PROCEED PASS EXT-3, PROCEED AND TURN LEFT INTO BLYVOOR ROAD, TURN LEFT INTO N12, PROCEED AND TURN RIGHT INTO ELANDSFONTEIN, FOCHVILLE ROAD, PROCEED AND TURN RIGHT INTO KOKOSI TOWNSHIP, TURN LEFT INTO BEN SHIBURU STREET AND PROCEED TO KOKOSI TAXI RANK, DROP OFF, TURN BACK INTO ELANDSFONTEIN AND FOCHVILLE ROAD, PROCEED TO ZENEX GARAGE, DROP OFF AND LOAD, TURN RIGHT INTO STEYN STREET, TURN LEFT INTO SKOOL STREET, PROCEED INTO FOCHVILLE MAIN TAXI RANK, DROP OFF AND LOAD.RETURN THE SAME ROUTE.
- 7.1.1.4. WEDELA MAIN TAXI RANK (Origin), CARLETONVILLE MAIN TAXI RANK (Destination) -GPWRDMWETA1914(10000B10000M00050434)FROM WEDELA MAIN TAXI RANK, LOAD, PROCEED TO SAVUKA MINE, PASS EKHAYELIHLE RESIDENCE, PROCEED AND TURN LEFT INTO R500, DROP OFF AT LESLEY WILLIAMS HOSPITAL, PROCEED INTO ANNAN ROAD, DROP OFF AT 007 SHOPPING COMPLEX, PROCEED TO CARLETON JONES HIGH SCHOOL, PROCEED AND TURN LEFT INTO ONYX DRIVE, TURN LEFT INTO CARLTONVILLE MAIN TAXI RANK, DROP OFF AND LOAD AND BACK THE SAME ROUTE ALSO ALTERNATIVE TO ROUTE: GPWRDMWETA1902
- 7.1.1.5. WEDELA MAIN TAXI RANK (Origin), WESTERN DEEP LEVEL MINE TAXI RANK (Destination) -GPWRDMWETA1904(10000B1001HE00050435)FROM WEDELA MAIN TAXI RANK, LOAD, PROCEED TO WESTERN DEEP LEVELS; MPONENG MINE AND SAVUKA MINE, DROP OFF AND LOAD, PROCEED TO EKHAYELIHLE SETTLEMENT, DROP OFF AND LOAD, PROCEED TO TAUTONA MINE DROP OFF AND LOAD.RETURN THE SAME ROUTE.
- 7.1.1.6. ELANDSRAND GOLD MINE TAXI RANK (Origin), FOCHVILLE MAIN TAXI RANK (Destination) -GPWRDMWETA1913(1001HC1001HD00050429)FROM ELANDSRAND D MINE TAXI RANK, PROCEED AND TURN LEFT INTO BLYVOOR ROAD, PROCEED AND TURN LEFT INTO N12, TURN RIGHT INTO ELANDSFONTEIN/FOCHVILLE ROAD, PROCEED AND TURN RIGHT INTO KOKOSI TOWNSHIP, TURN LEFT INTO BEN SHIBURU STREET, PROCEED INTO KOKOSI TAXI RANK, DROP OFF AND LOAD, RETURN BACK INTO ELANDSFONTEIN/FOCHVILLE ROAD, PROCEED TO ZENEX GARAGE DROP OFF AND LOAD, TURN RIGHT INTO STEYN STREET, TURN LEFT INTO SKOOL STREET, PROCEED INTO FOCHVILLE MAIN TAXI RANK, DROP OFF AND LOAD AND BACK THE SAME ROUTE.
- 7.1.1.7. ELANDSRAND GOLD MINE TAXI RANK (Origin), KHUTSONG EXTENSION 3 MAIN TAXI RANK (NXUMALO STREET) (Destination) - GPWRDMWETA1919(1001HC10000E00050430)FROM ELANDSRAND GOLD MINE MAIN TAXI RANK, LOAD, PROCEED AND TURN LEFT INTO BLYVOOR ROAD, AND TURN RIGHT INTO DEELKRAAL /WELDVERDIEND ROAD, PROCEEED AND TURN LEFT INTO DEELKRAAL MAIN ROAD, DROP - OFF AT DEELKRAAL VILLAGE, PROCEED TO DEELKRAAL MAIN TAXI RANK, DROP OFF AND LOAD, AND RETURN BACK ONTO DEELKRAL/WELVERDIEND ROAD, PROCEED AND TURN RIGHT INTO WELVERDIEND/CARLETONVILLE ROAD AND TURN LEFT INTO SEVENTEENTH AVENUE, TURN RIGHT INTO 15TH AVENUE, TURN LEFT INTO SOMPANNE DRIVE, TURN LEFT INTO NZWANZWA DRIVE, AND PROCEED UP TO EXT 3 TAXI RANK, DROP OFF, PROCEED TO CARLTONVILLE MAIN TAXI RANK, DROP OFF AND LOAD.

RETURN ROUTE, FROM CARLTONVILLE MAIN TAXI RANK, TURN RIGHT INTO OSMIUM STREET, TURN RIGHT INTO KAOLINE STREET, PROCEED AND TURN LEFT INTO DOLLOMITE STREET, TURN RIGHT INTO R501, TURN LEFT INTO BLYVOOR ROAD, PROCEED TO NEW VILLAGE, DROP OFF AND LOAD, PROCEED TO BLYVOOR SPAR DROP OFF AND LOAD, PROCEDD TO ELLANDSRAND MINE, DROP OFF AND LOAD AT MAIN TAXI RANK, PROCEED TO WEDELA ON WEDELA/ELANDSRAND MINE ROAD. ENTER WEDELA AT SECOND AVENUE, TURN RIGHT INTO THIRD AVENUE, TURN LEFT INTO FIRST AVENUE, ENTER THE WEDELA MAIN TAXI RANK

1) AOGPGP0121872 2) MA 9 9	SEBIDI 6309025634089	,	HUTSONG, CARLETONVILLE, 449 BLACK UNION OF SOUTHERN DPERATORS
4) not available New OL6)		5) 1 x 13 (Seating) Gazette Number:) GPGWR283(NEW APPLICATIONS) (18 May 2017)

7.1.) Proposed List of Routes

7.1.1.) Minibus taxi-type service

7.1.1.1. CARLETONVILLE MAIN TAXI RANK (Origin), BLYBANK MAIN TAXI RANK (Destination) -

GPWRDMBUSAT00103(10000M1001IE00050841)FROM CARLTONVILLE MAIN TAXI RANK, LOAD, TURN RIGHT

INTO ONYX DRIVE, TURN LEFT INTO ANNAN ROAD, TURN RIGHT INTO STATION STREET, PROCEED AND JOIN R501, TURN RIGHT INTO SEALYHAM LAAN, TURN RIGHT INTO PELICAN STREET AND TURN RIGHT INTO QUAIL STREET, ENTER THE BLYBANK TAXI RANK ON QUAIL STREET, DROP OFF AND LOAD AND RETURN BACK TO CARLTONVILLE MAIN TAXI RANK ON THE SAME ROUTE

- 7.1.1.2. CARLETONVILLE MAIN TAXI RANK (Origin), MARABASTAD MAIN TAXI RANK (Destination) -GPWRDM(BUSATO)0106(10000M1000LO10048562)FROM CARLTONVILLE MAIN TAXI RANK, LOAD, TURN RIGHT INTO ONYX RYLAAN, TURN LEFT INTO ANNAN ROAD, PROCEED AND TURN LEFT INTO STATION STREET, TURN RIGHT INTO ADA STREET, PROCEED INTO R500, PROCEED INTO R47,TURN RIGHT INTO R24, PROCEED INTO R563,TURN LEFT INTO R47, PROCEED AND JOIN R28. TURN LEFT INTO R511, ENTER CHURCH STREET AND ENTER PRETORIA (MARABASTAD) TAXI RANK, DROP OFF AND LOAD, AND RETURN BACK THE SAME ROUTE TO CARLETONVILLE.
- 7.1.1.3. CARLETONVILLE MAIN TAXI RANK (Origin), EVATON TEMPORARY ALLOCATED TAXI RANK (Destination) -GPWRDM(BUSATO)0102(10000M1205SE10048565)FROM CARLTONVILLE MAIN TAXI RANK, LOAD TURN LEFT INTO OSMIUM STREET, TURN RIGHT INTO ANNAN ROAD, EXITING INTO R500 ROAD TO PARYS, TURN LEFT INTO RAATSAKRAAL ROAD AND TURN LEFT INTO GOLDEN HIGHWAY R553, TURN RIGHT INTO MOSHOESHOE STREET, TURN RIGHT INTO ADAMS STREET AND TURN LEFT INTO WEST STREET, ENTERING THE EVATON MAIN TAXI RANK, DROP OFF AND LOAD AND RETURN BACK TO CARLETONVILLE MAIN TAXI RANK.

7.1.1.4. CARLETONVILLE MAIN TAXI RANK (Origin), Randfontein Station (Randfontein) (Destination) -GPWRDM(BUSATO)0101(10000M1000C110048559)FROM CARLTONVILLE MAIN TAXI RANK, LOAD, TURN RIGHT INTO ONYX DRIVE; TURN LEFT INTO ANNAN ROAD, TURN RIGHT INTO STATION STREET, EXITING INTO R501 ROAD TO RANDFONTEIN. TURN LEFT INTO MERCEDES STREET, TURN LEFT INTO FEDLER STREET, TURN LEFT INTO SECOND STREET AND TURN RIGHT INTO STATION STREET TAXI RANK, DROP OFF AND LOAD AND RETURN BACK TO CARLTONVILLE MAIN TAXI RANK THE SAME ROUTE

1) AOGPGP0121873 2) B SIGAJI 6405240919089 8	3) 13 KING FISHER DR, EAST DRIEFONTEIN GM, CARLTONVILLE, 2499 BLACK UNION OF SOUTHERN AFRICA TAXI OPERATORS
 4) not available New OL 6) 	5) 1 x 15 (Seating) Gazette Number: GPGWR283(NEW APPLICATIONS)
	(18 May 2017)

7.1.) Proposed List of Routes

7.1.1.) Minibus taxi-type service

- 7.1.1.1. CARLETONVILLE MAIN TAXI RANK (Origin), Randfontein Station (Randfontein) (Destination) -GPWRDM(BUSATO)0101(10000M1000C110048559)FROM CARLTONVILLE MAIN TAXI RANK, LOAD, TURN RIGHT INTO ONYX DRIVE; TURN LEFT INTO ANNAN ROAD, TURN RIGHT INTO STATION STREET, EXITING INTO R501 ROAD TO RANDFONTEIN. TURN LEFT INTO MERCEDES STREET, TURN LEFT INTO FEDLER STREET, TURN LEFT INTO SECOND STREET AND TURN RIGHT INTO STATION STREET TAXI RANK, DROP OFF AND LOAD AND RETURN BACK TO CARLTONVILLE MAIN TAXI RANK THE SAME ROUTE
- 7.1.1.2. CARLETONVILLE MAIN TAXI RANK (Origin), EVATON TEMPORARY ALLOCATED TAXI RANK (Destination) -GPWRDM(BUSATO)0102(10000M1205SE10048565)FROM CARLTONVILLE MAIN TAXI RANK, LOAD TURN LEFT INTO OSMIUM STREET, TURN RIGHT INTO ANNAN ROAD, EXITING INTO R500 ROAD TO PARYS, TURN LEFT INTO RAATSAKRAAL ROAD AND TURN LEFT INTO GOLDEN HIGHWAY R553, TURN RIGHT INTO MOSHOESHOE STREET, TURN RIGHT INTO ADAMS STREET AND TURN LEFT INTO WEST STREET, ENTERING THE EVATON MAIN TAXI RANK, DROP OFF AND LOAD AND RETURN BACK TO CARLETONVILLE MAIN TAXI RANK.
- 7.1.1.3. CARLETONVILLE MAIN TAXI RANK (Origin), MARABASTAD MAIN TAXI RANK (Destination) -GPWRDM(BUSATO)0106(10000M1000LO10048562)FROM CARLTONVILLE MAIN TAXI RANK, LOAD, TURN RIGHT INTO ONYX RYLAAN, TURN LEFT INTO ANNAN ROAD, PROCEED AND TURN LEFT INTO STATION STREET, TURN RIGHT INTO ADA STREET, PROCEED INTO R500, PROCEED INTO R47,TURN RIGHT INTO R24, PROCEED INTO R563,TURN LEFT INTO R47, PROCEED AND JOIN R28. TURN LEFT INTO R511, ENTER CHURCH STREET AND ENTER PRETORIA (MARABASTAD) TAXI RANK, DROP OFF AND LOAD, AND RETURN BACK THE SAME ROUTE TO CARLETONVILLE.
- 7.1.1.4. CARLETONVILLE MAIN TAXI RANK (Origin), BLYBANK MAIN TAXI RANK (Destination) -GPWRDMBUSATO0103(10000M1001IE00050841)FROM CARLTONVILLE MAIN TAXI RANK, LOAD, TURN RIGHT INTO ONYX DRIVE, TURN LEFT INTO ANNAN ROAD, TURN RIGHT INTO STATION STREET, PROCEED AND JOIN R501, TURN RIGHT INTO SEALYHAM LAAN, TURN RIGHT INTO PELICAN STREET AND TURN RIGHT INTO QUAIL STREET, ENTER THE BLYBANK TAXI RANK ON QUAIL STREET, DROP OFF AND LOAD AND RETURN BACK TO CARLTONVILLE MAIN TAXI RANK ON THE SAME ROUTE

- 1) AOGPGP0121886 2) DH METHULA 8911181044082 3
- 3) 3210 GIRRAFF STREET, WEDELA, JOHANNESBURG, 2499 WEDELA TAXI ASSOCIATION

4) not available New OL6)

5) 1 x 15 (Seating) Gazette Number: GPGWR283(NEW APPLICATIONS)

(18 May 2017)

7.1.) Proposed List of Routes7.1.1.) Minibus taxi-type service

- 7.1.1.1. WEDELA MAIN TAXI RANK (Origin), CARLETONVILLE MAIN TAXI RANK (Destination) -GPWRDMWETA1914(10000B10000M00050434)FROM WEDELA MAIN TAXI RANK, LOAD, PROCEED TO SAVUKA MINE, PASS EKHAYELIHLE RESIDENCE, PROCEED AND TURN LEFT INTO R500, DROP OFF AT LESLEY WILLIAMS HOSPITAL, PROCEED INTO ANNAN ROAD, DROP OFF AT 007 SHOPPING COMPLEX, PROCEED TO CARLETON JONES HIGH SCHOOL, PROCEED AND TURN LEFT INTO ONYX DRIVE, TURN LEFT INTO CARLTONVILLE MAIN TAXI RANK, DROP OFF AND LOAD AND BACK THE SAME ROUTE ALSO ALTERNATIVE TO ROUTE: GPWRDMWETA1902
- 7.1.1.2. WEDELA MAIN TAXI RANK (Origin), WESTERN DEEP LEVEL MINE TAXI RANK (Destination) -GPWRDMWETA1904(10000B1001HE00050435)FROM WEDELA MAIN TAXI RANK, LOAD, PROCEED TO WESTERN DEEP LEVELS; MPONENG MINE AND SAVUKA MINE, DROP OFF AND LOAD, PROCEED TO EKHAYELIHLE SETTLEMENT, DROP OFF AND LOAD, PROCEED TO TAUTONA MINE DROP OFF AND LOAD.RETURN THE SAME ROUTE.
- 7.1.1.3. WEDELA MAIN TAXI RANK (Origin), CARLETONVILLE MAIN TAXI RANK (Destination) -GPWRDMWETA1902(10000B10000M00050432)FROM WEDELA MAIN TAXI RANK, LOAD PROCEED TO ELANDSRAND, TURN RIGHT INTO BLYVOOR ROAD, DROP OFF AND LOAD, PROCEED PASS BLYVOOR MINES, TURN RIGHT INTO R501 TURN LEFT INTO DOLOMITE STREET, TURN RIGHT INTO KAOLIN STREET, TURN LEFT AT OLD OK STORE, TURN RIGHT INTO ONYX DRIVE, TURN RIGHT INTO CARLTONVILLE MAIN TAXI RANK, DROP OFF AND LOAD AND BACK THE SAME ROUTE
- 7.1.1.4. WEDELA MAIN TAXI RANK (Origin), FOCHVILLE MAIN TAXI RANK (Destination) -GPWRDMWETA1912(10000B1001HD00050433)FROM WEDELA MAIN TAXI RANK, LOAD, PROCEED PASS EXT-3, PROCEED AND TURN LEFT INTO BLYVOOR ROAD, TURN LEFT INTO N12, PROCEED AND TURN RIGHT INTO ELANDSFONTEIN, FOCHVILLE ROAD, PROCEED AND TURN RIGHT INTO KOKOSI TOWNSHIP, TURN LEFT INTO BEN SHIBURU STREET AND PROCEED TO KOKOSI TAXI RANK, DROP OFF, TURN BACK INTO ELANDSFONTEIN AND FOCHVILLE ROAD, PROCEED TO ZENEX GARAGE, DROP OFF AND LOAD, TURN RIGHT INTO STEYN STREET, TURN LEFT INTO SKOOL STREET, PROCEED INTO FOCHVILLE MAIN TAXI RANK, DROP OFF AND LOAD.RETURN THE SAME ROUTE.
- 7.1.1.5. ELANDSRAND GOLD MINE TAXI RANK (Origin), KHUTSONG EXTENSION 3 MAIN TAXI RANK (NXUMALO STREET) (Destination) - GPWRDMWETA1919(1001HC10000E00050430)FROM ELANDSRAND GOLD MINE MAIN TAXI RANK, LOAD, PROCEED AND TURN LEFT INTO BLYVOOR ROAD, AND TURN RIGHT INTO DEELKRAAL /WELDVERDIEND ROAD, PROCEEED AND TURN LEFT INTO DEELKRAAL MAIN ROAD, DROP - OFF AT DEELKRAAL VILLAGE, PROCEED TO DEELKRAAL MAIN TAXI RANK, DROP OFF AND LOAD, AND RETURN BACK ONTO DEELKRAL/WELVERDIEND ROAD, PROCEED AND TURN RIGHT INTO WELVERDIEND/CARLETONVILLE ROAD AND TURN LEFT INTO SEVENTEENTH AVENUE, TURN RIGHT INTO 15TH AVENUE, TURN LEFT INTO SOMPANNE DRIVE, TURN LEFT INTO NZWANZWA DRIVE, AND PROCEED UP TO EXT 3 TAXI RANK, DROP OFF, PROCEED TO CARLTONVILLE MAIN TAXI RANK, DROP OFF AND LOAD.

RETURN ROUTE, FROM CARLTONVILLE MAIN TAXI RANK, TURN RIGHT INTO OSMIUM STREET, TURN RIGHT INTO KAOLINE STREET, PROCEED AND TURN LEFT INTO DOLLOMITE STREET, TURN RIGHT INTO R501, TURN LEFT INTO BLYVOOR ROAD, PROCEED TO NEW VILLAGE, DROP OFF AND LOAD, PROCEED TO BLYVOOR SPAR DROP OFF AND LOAD, PROCEDD TO ELLANDSRAND MINE, DROP OFF AND LOAD AT MAIN TAXI RANK, PROCEED TO WEDELA ON WEDELA/ELANDSRAND MINE ROAD. ENTER WEDELA AT SECOND AVENUE, TURN RIGHT INTO THIRD AVENUE, TURN LEFT INTO FIRST AVENUE, ENTER THE WEDELA MAIN TAXI RANK

- 7.1.1.6. ELANDSRAND GOLD MINE TAXI RANK (Origin), FOCHVILLE MAIN TAXI RANK (Destination) -GPWRDMWETA1913(1001HC1001HD00050429)FROM ELANDSRAND D MINE TAXI RANK, PROCEED AND TURN LEFT INTO BLYVOOR ROAD, PROCEED AND TURN LEFT INTO N12, TURN RIGHT INTO ELANDSFONTEIN/FOCHVILLE ROAD, PROCEED AND TURN RIGHT INTO KOKOSI TOWNSHIP, TURN LEFT INTO BEN SHIBURU STREET, PROCEED INTO KOKOSI TAXI RANK, DROP OFF AND LOAD, RETURN BACK INTO ELANDSFONTEIN/FOCHVILLE ROAD, PROCEED TO ZENEX GARAGE DROP OFF AND LOAD, TURN RIGHT INTO STEYN STREET, TURN LEFT INTO SKOOL STREET, PROCEED INTO FOCHVILLE MAIN TAXI RANK, DROP OFF AND LOAD AND BACK THE SAME ROUTE.
- 7.1.1.7. ELANDSRAND GOLD MINE TAXI RANK (Origin), CARLETONVILLE MAIN TAXI RANK (Destination) -GPWRDMWETA1903(1001HC10000M00050431)FROM ELANDSRAND TAXI RANK, LOAD, PROCEED AND TURN RIGHT INTO BLYVOOR ROAD, DROP OFF AND LOAD AT BLYVOOR SPAR, PROCEED TO NEW VILLAGE, DROP

OFF AND LOAD, PROCEED AND PASS BLYVOOR LAERSKOOL AND POST OFFICE, TURN RIGHT INTO R501 TURN LEFT INTO DOLOMITE STREET, TURN RIGHT INTO KAOLIN STREET, TURN LEFT AT OLD OK STORE, TURN RIGHT INTO ONYX DRIVE, PROCEED AND TURN RIGHT INTO CARLTONVILLE MAIN TAXI RANK, DROP OFF AND LOAD AND BACK THE SAME ROUTE.

1) AOGPGP0121891 1	2) C SITHOLE 6703140474084	, , ,	IUTSONG, CARLTONVILLE, 2499 LE UNITED TAXI ASSOCIATION
 4) not available 6) 	New OL	5) 1 x 13 (Seating) Gazette Number:	GPGWR283(NEW APPLICATIONS) (18 May 2017)

7.1.) Proposed List of Routes

7.1.1.) Minibus taxi-type service

7.1.1.1. CARLETONVILLE MAIN TAXI RANK (Origin), JOHANNESBURG PARK CITY MAIN TAXI RANK (Destination) -GPWRDM(CUTA)0313(10000M1001S010119737)FROM CARLETONVILLE MAIN TAXI RANK)TURN RIGHT INTO ONYX DRIVE, PROCEED INTO AGATE STR, TURN RIGHT INTO AGNEW ROAD, TURN LEFT INTO N12 TO JOHANNESBURG, TURN RIGHT INTO R558, TURN LEFT AND PROCEED ACROSS RAILWAY LINE INTO LENASIA DRIVE, ENTER LENASIA MAIN TAXI RANK DROP OFF AND PROCEED INTO NERVANE DRIVE, TURN RIGHT INTO N12, TURN LEFT INTO SOUTH GATE SHOPPING MALL MAIN TAXI RANK, DROP OFF ONLY, RETURN TO N12, PROCEED AND TURN LEFT INTO RISSIK STREET, PROCEED AND TURN RIGHT INTO DE VILLIERS STR.. PROCEED AND TURN LEFT INTO WANDERES STREET, PROCEED AND TURN LEFT INTO PARK CITY MAIN TAXI RANK DROP OFF LOAD

AND BACK SAME ROUTE.

7.1.1.2. CARLETONVILLE MAIN TAXI RANK (Origin), KHUTSONG EXTENSION 3 MAIN TAXI RANK (NXUMALO STREET) (Destination) - GPWRDMCUTA0303(10000M10000E00049932)FROM CARLETONVILLE MAIN TAXI RANK)TURN RIGHT INTO ONYX DRIVE, PROCEED INTO AGATE STR, TURN RIGHT INTO AGNEW ROAD, TURN LEFT INTO N12 TO JOHANNESBURG, TURN RIGHT INTO R558, TURN LEFT AND PROCEED ACROSS RAILWAY LINE INTO LENASIA DRIVE, ENTER LENASIA MAIN TAXI RANK DROP OFF AND PROCEED INTO NERVANE DRIVE, TURN RIGHT INTO N12, TURN LEFT INTO SOUTH GATE SHOPPING MALL MAIN TAXI RANK, DROP OFF ONLY, RETURN TO N12, PROCEED AND TURN LEFT INTO RISSIK STREET, PROCEED AND TURN RIGHT INTO DE VILLIERS STR... PROCEED AND TURN LEFT INTO WANDERES STREET, PROCEED AND TURN LEFT INTO PARK CITY MAIN TAXI RANK DROP OFF LOAD

AND BACK SAME ROUTE.

7.1.1.3. CARLETONVILLE MAIN TAXI RANK (Origin), Deelkraal Mine Taxi Rank (Deelkraal) (Destination) -GPWRDMCUTA0319(10000M10000700049935)FROM CARLETONVILLE MAIN TAXI RANK, TURN LEFT INTO ONYX DRIVE. PROCEED AND TURN RIGHT INTO N12/ R29, TURN LEFT INTO WELVERDIEND / EANDSRAND DRIVE, PROCEED AND TURN RIGHT INTO DEELKRAAL DRIVE, PROCEED AND TURN LEFT INTO DEELKRAAL VILLAGE, DROP OFF AND PICK UP AND PROCEED INTO DEELKRAAL MINE MAIN TAXI RANK DROP PICKUP

AND BACK SAME ROUTE.

7.1.1.4. CARLETONVILLE MAIN TAXI RANK (Origin), Blyvoor Mine Taxi Rank (Blyvoor Rank) (Destination) -GPWRDMCUTA0305(10000M10000C00049937)FROM CARLETONVILLE MAIN TAXI RANK, TURN LEFT, INTO ONYX DRIVE, PROCEED, TURN LEFT INTO DOLOMITE DRIVE, PROCEED AND TURN RIGHT INTO N12 / R 29, TURN LEFT INTO BLYVOOR DRIVE, TURN LEFT INTO BLYVOOR VILLAGE MAIN TAXI RANK, DROP OFF AND PICKUP, PROCEED TO NEW VILLAGE SETTLEMENT, TURN RIGHT INTO VALHALLA STREET DROP OFF AND PICK UP, PROCEED INTO 40TH AVE, PROCEED AND CURVE INTO 35TH AVENUE, PROCEED INTO NO. 2 AND NO. 3 MINE TAXI RANK DROP OFF PICKUP

AND BACK SAME ROUTE.

7.1.1.5. CARLETONVILLE MAIN TAXI RANK (Origin), Tshwane Main Taxi Rank (Bloed Street) (Destination) -GPWRDMCUTA0345(10000M1001EV10049938)FROM CARLETONVILLE MAIN TAXI RANK, TURN RIGHT INTO ONYX DRIVE, TURN LEFT INTO ANNAN ROAD, TURN LEFT INTO STATION STREET, TURN LEFT INTO TARLTON, PROCEED INTO R500 PASS TRAFFIC DEPARTMENT, PASS DE PAN SETTLEMENT, TURN RIGHT INTO N14, TURN RIGHT AT THE T-JUNCTION INTO HEKPOORT/KRUGERSDORP ROAD, TURN LEFT TO REJOIN N14, TURN LEFT AT 4 WAY- STOP AT MULDERSDRIFT GARAGE, DROP OFF ONLY PROCEED AND TURN LEFT INTO CENTURION MAIN TAXI RANK, DROP OFF ONLY, PROCEED INTO R28 AND ENTER BOSMAN STREET TURN RIGHT INTO SOUTHPANSBERG STREET AND ENTER BLOED STREET MAIN TAXI RANK DROP OFF,

RETURN: TURN LEFT INTO SCHUBBAT STREET, PROCEED TO R28, PROCEED AND RETURN BACK THE SAME

ROUTE

7.1.1.6. CARLETONVILLE MAIN TAXI RANK (Origin), Baragwanath Hospital Main Taxi Rank (old Potchefstroom Road) (Destination) - GPWRDMCUTA0312(10000M10008210049939)FROM CARLETONVILLE MAIN TAXI RANK, TURN RIGHT INTO ONYX DRIVE, PROCEED INTO AGATE STREET, TURN RIGHT INTO AGNEW ROAD, TURN LEFT INTO N12 TO JOHANNESBURG, TURN LEFT INTO R68, TURN RIGHT INTO OLD POTCH RD (SOWETO), PROCEED PASS MOROKA POLICE STATION INTO BARAGWANATH HOSPITAL MAIN TAXI RANK, DROP OFF AND LOAD

AND BACK SAME ROUTE.

7.1.1.7. CARLETONVILLE MAIN TAXI RANK (Origin), Leratong Hospital Main Taxi Rank (Destination) -GPWRDMCUTA0315(10000M1000CO10049941)FROM CARLETONVILLE MAIN TAXI RANK, TURN RIGHT INTO ONYX DRIVE. PROCEED INTO AGATE STREET. TURN RIGHT INTO AGNEW ROAD, TURN LEFT INTO N12 TO JOHANNESBURG, TURN LEFT INTO R28, PROCEED PASS RANDFONTEIN INTO MAIN REEF ROAD TO KRUGERSDORP, TURN LEFT INTO MONUMENT ROAD, PROCEED INTO KRUGER STREET, TURN LEFT INTO LUIPAARD MAIN TAXI RANK DROP OFF ONLY AND PROCEED LEFT INTO PRETORIA STREET, PROCEED INTO KRUGERSDORP MAIN TAXI RANK, DROP OFF ONLY, PROCEED AND TURN RIGHT INTO R558, PROCEED INTO ADCOCK ROAD, PROCEED INTO LERATONG HOSPITAL MAIN TAXI RANK DROP AND LOAD,

BACK THE SAME ROUTE

7.1.1.8. CARLETONVILLE MAIN TAXI RANK (Origin), WESTONARIA MAIN TAXI RANK (DAVIES STREET) (Destination) -GPWRDMCUTA0338(10000M1000VO10049942)FROM CARLETONVILLE MAIN TAXI RANK, TURN RIGHT INTO ONYX DRIVE, PROCEED INTO AGATE STREET. TURN RIGHT INTO AGNEW ROAD, TURN LEFT INTO N12, PROCEED AND TURN RIGHT INTO BLIGNAUT LAAN, PROCEED INTO VAN REEBECK STREET, TURN LEFT INTO DAVIE STREET, PROCEED AND ENTER THE WESTONARIA MAIN TAXI RANK,

RETURN THE SAME ROUTE

7.1.1.9. CARLETONVILLE MAIN TAXI RANK (Origin), COROBRICKOR MAIN TAXI RANK (Destination) -GPWRDMCUTA0328(10000M1001F000049944)FROM CARLETONVILLE MAIN TAXI RANK, TURN RIGHT INTO ONYX DRIVE, PROCEED INTO AGATE STREET. TURN RIGHT INTO AGNEW ROAD, TURN LEFT INTO N12, PROCEED TO CEMENTATION, DROP OFF ONLY, PROCEED AND TURN RIGHT INTO LEEUWPOORT DRIVE, PROCEED TO LEEUWPOORT SQUATERS CAMP, PROCEED TO LEEUWPOORT MAIN TAXI RANK, DROP-PICKUP, AND REJOIN LEEUWPOORT DR. TURN RIGHT INTO N12, TURN LEFT INTO COROBRICKOR MAIN TAXI RANK

AND BACK THE SAME ROUTE

7.1.1.1 CARLETONVILLE MAIN TAXI RANK (Origin), WELVERDIEND MAIN TAXI RANK (on 10th Avenue) (Destination) -GPWRDMCUTA0304(10000M10000100049945)FROM CARLETONVILLE MAIN TAXI RANK, TURN RIGHT INTO ONYX DRIVE, TURN LEFT INTO ANNAN ROAD, AND TURN LEFT INTO STATION STREET. PROCEED INTO OBERHOLZER MAIN TAXI RANK PICKUP ONLY, AND PROCEED PASS FRIENDLY SUPERMARKET, PROCEED INTO R501, PROCEED PASS WELVERDIEND POLICE STATION, OFFLOAD AND PICK UP, MAKE A U-TURN AT POLICE STATION AND REJOIN R501, TURN LEFT AND CROSS RAIL-LINE INTO 17TH AVENUE, TURN LEFT INTO 10TH AVENUE, TURN RIGHT INTO WELVERDIEND MAIN TAXI RANK AND

RETURN USING SAME ROUTE

7.1.1.1 CARLETONVILLE MAIN TAXI RANK (Origin), EAST DRIEFONTEIN MINE TAXI RANK (Driefontein) (Destination) -GPWRDMCUTA0321(10000M10000P00049946)FROM CARLETONVILLE MAIN TAXI RANK,TURN RIGHT INTO ONYX DRIVE, PROCEED INTO AGATE STREET, TURN RIGHT INTO AGNEW ROAD, TURN LEFT INTO N12, PROCEED TO CEMENTATION, DROP OFF, PROCEED AND TURN RIGHT INTO LEEUWPOORT DRIVE, TURN RIGHT INTO EAST DRIEFONTEIN MINE TAXI RANK AND

BACK THE SAME ROUTE.

- 7.1.1.1 CARLETONVILLE MAIN TAXI RANK (Origin), WESTDRIEFONTEIN MINE TAXI RANK (Westdriefontein) (Destination) -GPWRDMCUTA0322(10000M10000Q00049947)FROM CARLETONVILLE MAIN TAXI RANK, TURN RIGHT INTO ONYX DRIVE, PROCEED INTO AGATE STREET, TURN RIGHT INTO AGNEW ROAD, TURN LEFT INTO N12, TURN RIGHT INTO PRIVATE ROAD, DROP OFF AT MARRIED COUTERS, PROCEED TO NO. 4 MINE TAXI RANK, DROP OFF AND PICK UP, RETURN THE SAME ROUTE
- 7.1.1.1 CARLETONVILLE MAIN TAXI RANK (Origin), KHUTSONG EXTENSION 3 MAIN TAXI RANK (NXUMALO STREET) (Destination) - GPWRDMCUTA0331(10000M10000E00049948)FROM CARLTONVILLE MAIN TAXI RANK, LOAD, TURN RIGHT INTO ONYX DRIVE, TURN LEFT ANNAN ROAD,TURN LEFT INTO SOUTH STREET, TURN RIGHT INTO ADA STREET, PROCEED AND TURN LEFT INTO WELVERDIEND ROAD, TURN LEFT INTO KHUTSONG SOUTH MAIN TAXI RANK. DROP AND PICK UP, TURN RIGHT INTO SOMPANO STREET, PROCEED AND TURN LEFT INTO MOFOBE STREET, TURN LEFT INTO NXUMALO DRIVE, PROCEED AND TURN RIGHT INTO

NZWANZWA DRIVE, TURN LEFT INTO NXUMALO DRIVE, PROCEED INTO KHUTSONG MAIN TAXI RANK ON NXUMALO STREET, DROP OFF AND LOAD,

RETURN THE SAME ROUTE

- 7.1.1.1 CARLETONVILLE MAIN TAXI RANK (Origin), Khutsong South Taxi Rank (Khutsong South) (Destination) -GPWRDMCUTA0303A(10000M10000800049949)FROM CARLTONVILLE MAIN TAXI RANK, LOAD, TURN RIGHT INTO ONYX DRIVE, TURN LEFT INTO ANNAN ROAD, PROCEED AND TURN LEFT INTO SOUTH STREET, TURN RIGHT INTO ADA STREET, PROCEED AND TURN RIGHT INTO OBERHOLZER MAIN TAXI RANK, LOAD AND PROCEED PASS TRAFFIC DEPARTMENT AND JOIN R500, TURN LEFT INTO WELVERDIEND ROAD AND PROCEED TO WATERSEDGE GARAGE, DROP OFF, PROCEED TO LIVING GOLD, DROP OFF AND LOAD, PROCEED AND TURN LEFT INTO KHUTSONG SOUTH MAIN TAXI RANK,DROP OFF AND LOAD ALTERNATE TO ROUTE GPWRDMCUTA0303
- 7.1.1.1 CARLETONVILLE MAIN TAXI RANK (Origin), MPONENG MINE TAXI RANK (Western Deep levels South) (Destination) -GPWRDMCUTA0324(10000M1001EZ00049950)FROM CARLTONVILLE MAIN TAXI RANK, TURN RIGHT INTO ONYX DRIVE, TURN RIGHT INTO ANNAN ROAD, PROCEED INTO R500, PROCEED TO WALMASERU SETTLEMENT, DROP OFF AND PICK UP, TURN RIGHT INTO PRIVATE ROAD AND PROCEED TO MPONENG MINE TAXI RANK AND

RETURN THE SAME ROUTE

- 7.1.1.1 CARLETONVILLE MAIN TAXI RANK (Origin), DEPAN FARMS AND BRANDVLEI FARMS (Destination) -GPWRDMCUTA0329(10000M1001F100049951)FROM CARLTONVILLE MAIN TAXI RANK, TURN RIGHT ONXY DRIVE, TURN RIGHT INTO ANNAN ROAD, PROCEED INTO STATION STREET, TURN LEFT INTO VAN ZYL STREET, LOAD, TURN LEFT INTO ADA ROAD, PROCEED INTO R500, PROCEED TO DEPAN FARMS, DROP OFF AND LOAD, PROCEED PASS FOURWAY STOP, TURN RIGHT INTO KRUGERSDORP ROAD, PROCEED TO BRANDTVLEI, DROP OFF AND PICK UP AT BRANDTVLEI GARAGE, MAKE A U-TURN AND RETURN BACK THE SAME ROUTE
- 7.1.1.1 CARLETONVILLE MAIN TAXI RANK (Origin), NEW INDUSTRIAL (HAWLAGE STREET TAXI RANK) (Destination) -GPWRDMCUTA0333(10000M1001EX00049952)FROM CARLTONVILLE MAIN TAXI RANK,TURN RIGHT INTO ONYX DRIVE, PROCEED INTO ARGATE STREET, TURN RIGHT INTO AGNEW ROAD, PROCEED ACROSS RAILWAY LINE, TURN LEFT INTO HAWLAGE STREET, PROCEED AND ENTER INTO INDUSTRIA AREA HAWLAGE STREET TAXI RANK,

RETURN THE SAME ROUTE

7.1.1.1 KHUTSONG EXTENSION 3 MAIN TAXI RANK (NXUMALO STREET) (Origin), WELVERDIEND MAIN TAXI RANK (on 10th Avenue) (Destination) - GPWRDMCUTA0336(10000E10000100049953)FROM KHUTSONG MAIN TAXI RANK ON NXUMALO STREET, TURN LEFT INTO NZWANZWA DRIVE, PROCEED AND TURN RIGHT INTO SOMPANE DRIVE, PROCEED AND TURN RIGHT INTO WEVERDIEND ROAD, DROP OFF AND LOAD, PROCEED AND TURN LEFT INTO SEVENTEETH AVENUE, TURN RIGHT INTO TENTH AVENUE, PROCEED AND ENTER THE WELVERDIEND MAIN TAXI RANK ON 10TH AVENUE,

RETURN BACK THE SAME ROUTE

7.1.1.1 KHUTSONG EXTENSION 3 MAIN TAXI RANK (NXUMALO STREET) (Origin), Carletonville Taxi Rank (EXT 7& 9) (Destination) - GPWRDMCUTA0334(10000E1001EW00049954)FROM KHUTSONG MAIN TAXI RANK ON NXUMALO STREET, TURN LEFT INTO NZWANZWA DRIVE, PROCEED AND TURN RIGHT INTO SOMPANE DRIVE, TURN LEFT INTO WELVERDIEND ROAD, PROCEED AND TURN RIGHT INTO R500, PROCEED AND TURN LEFT AFTER THE BRIDGE INTO STATION STREET, PROCEED AND TURN LEFT INTO PAUL KRUGER STREET, TURN RIGHT INTO ONYX DRIVE, TURN RIGHT INTO CORRONATION STREET, TURN LEFT INTO BLOUBERG STREET, DROP OFF AND PICK UP ALL THE WAY

AND RETURN ALONG THE SAME ROUTE

7.1.1.2 KHUTSONG EXTENSION 3 MAIN TAXI RANK (NXUMALO STREET) (Origin), Carletonville Taxi Rank (EXT 7& 9) (Destination) - GPWRDMCUTA0335(10000E1001EW00049955)FROM KHUTSONG MAIN TAXI RANK ON NXUMALO STREET, TURN LEFT INTO NZWANZWA DRIVE, PROCEED AND TURN RIGHT INTO SOMPANE DRIVE, TURN LEFT INTO WELVERDIEND ROAD, PROCEED AND TURN RIGHT INTO R500, PROCEED AND TURN LEFT AFTER THE BRIDGE INTO STATION STREET, PROCEED AND TURN LEFT INTO PAUL KRUGER STREET, TURN RIGHT INTO ONYX DRIVE, TURN RIGHT INTO CORRONATION STREET, TURN LEFT INTO BLOUBERG STREET, DROP OFF, PICK UP ALL THE WAY ON RETURN DROP OFF AND PICK UP AT CHECKER'S STORE

AND RETURN ALONG THE SAME ROUTE

7.1.1.2 CARLETONVILLE MAIN TAXI RANK (Origin), HARMONY GOLD MINE TAXI RANK (Destination) -GPWRDMCUTA0337(10000M1001EY00049956)FROM THE CARLETONVILLE MAIN TAXI RANK, TURN LEFT INTO ONYX DRIVE. PROCEED TO CHECKERS, DROP OFF AND LOAD, PROCEED AND TURN RIGHT INTO N12 / R29, PROCEED AND TURN LEFT INTO HARMONEY DRIVE, PROCEED INTO HARMONY MINE NO.1 TAXI RANK, DROP OFF AND PICK UP, RETURN TO HARMONY DRIVE AND PROCEED TO HARMONY MINE NO. 3 TAXI RANK DROP AND PICK UP,

RETURN THE SAME ROUTE

1) AOGPGP0121895 2) MD MABOE 5204090201081 2	3) P.O.BOX 1372, CARLETONVILLE, CARLETONVILLE, 2500 BLACK UNION OF SOUTHERN AFRICA TAXI OPERATORS
4) not available New OL	5) 1 x 15 (Seating)
6)	Gazette Number: GPGWR283(NEW APPLICATIONS) (18 May 2017)

7.1.) Proposed List of Routes

7.1.1.) Minibus taxi-type service

- 7.1.1.1. CARLETONVILLE MAIN TAXI RANK (Origin), EVATON TEMPORARY ALLOCATED TAXI RANK (Destination) -GPWRDM(BUSATO)0102(10000M1205SE10048565)FROM CARLTONVILLE MAIN TAXI RANK, LOAD TURN LEFT INTO OSMIUM STREET, TURN RIGHT INTO ANNAN ROAD, EXITING INTO R500 ROAD TO PARYS, TURN LEFT INTO RAATSAKRAAL ROAD AND TURN LEFT INTO GOLDEN HIGHWAY R553, TURN RIGHT INTO MOSHOESHOE STREET, TURN RIGHT INTO ADAMS STREET AND TURN LEFT INTO WEST STREET, ENTERING THE EVATON MAIN TAXI RANK, DROP OFF AND LOAD AND RETURN BACK TO CARLETONVILLE MAIN TAXI RANK.
- 7.1.1.2. CARLETONVILLE MAIN TAXI RANK (Origin), MARABASTAD MAIN TAXI RANK (Destination) -GPWRDM(BUSATO)0106(10000M1000LO10048562)FROM CARLTONVILLE MAIN TAXI RANK, LOAD, TURN RIGHT INTO ONYX RYLAAN, TURN LEFT INTO ANNAN ROAD, PROCEED AND TURN LEFT INTO STATION STREET, TURN RIGHT INTO ADA STREET, PROCEED INTO R500, PROCEED INTO R47,TURN RIGHT INTO R24, PROCEED INTO R563,TURN LEFT INTO R47, PROCEED AND JOIN R28. TURN LEFT INTO R511, ENTER CHURCH STREET AND ENTER PRETORIA (MARABASTAD) TAXI RANK, DROP OFF AND LOAD, AND RETURN BACK THE SAME ROUTE TO CARLETONVILLE.
- 7.1.1.3. CARLETONVILLE MAIN TAXI RANK (Origin), Randfontein Station (Randfontein) (Destination) -GPWRDM(BUSATO)0101(10000M1000C110048559)FROM CARLTONVILLE MAIN TAXI RANK, LOAD, TURN RIGHT INTO ONYX DRIVE; TURN LEFT INTO ANNAN ROAD, TURN RIGHT INTO STATION STREET, EXITING INTO R501 ROAD TO RANDFONTEIN. TURN LEFT INTO MERCEDES STREET, TURN LEFT INTO FEDLER STREET, TURN LEFT INTO SECOND STREET AND TURN RIGHT INTO STATION STREET TAXI RANK, DROP OFF AND LOAD AND RETURN BACK TO CARLTONVILLE MAIN TAXI RANK THE SAME ROUTE

7.1.1.4. CARLETONVILLE MAIN TAXI RANK (Origin), BLYBANK MAIN TAXI RANK (Destination) -GPWRDMBUSATO0103(10000M1001IE00050841)FROM CARLTONVILLE MAIN TAXI RANK, LOAD, TURN RIGHT INTO ONYX DRIVE, TURN LEFT INTO ANNAN ROAD, TURN RIGHT INTO STATION STREET, PROCEED AND JOIN R501, TURN RIGHT INTO SEALYHAM LAAN, TURN RIGHT INTO PELICAN STREET AND TURN RIGHT INTO QUAIL STREET, ENTER THE BLYBANK TAXI RANK ON QUAIL STREET, DROP OFF AND LOAD AND RETURN BACK TO CARLTONVILLE MAIN TAXI RANK ON THE SAME ROUTE

1) AOGPGP0121895 4	5 2) MD MABOE 5204090201081	, , ,	CARLETONVILLE, CARLETONVILLE, NION OF SOUTHERN AFRICA TAXI
 4) not available 6) 	New OL	5) 1 x 15 (Seating) Gazette Number:) GPGWR283(NEW APPLICATIONS) (18 May 2017)

7.1.) Proposed List of Routes

7.1.1.) Minibus taxi-type service

7.1.1.1. CARLETONVILLE MAIN TAXI RANK (Origin), BLYBANK MAIN TAXI RANK (Destination) -GPWRDMBUSATO0103(10000M1001IE00050841)FROM CARLTONVILLE MAIN TAXI RANK, LOAD, TURN RIGHT INTO ONYX DRIVE, TURN LEFT INTO ANNAN ROAD, TURN RIGHT INTO STATION STREET, PROCEED AND JOIN R501, TURN RIGHT INTO SEALYHAM LAAN, TURN RIGHT INTO PELICAN STREET AND TURN RIGHT INTO QUAIL STREET, ENTER THE BLYBANK TAXI RANK ON QUAIL STREET, DROP OFF AND LOAD AND RETURN BACK TO CARLTONVILLE MAIN TAXI RANK ON THE SAME ROUTE

7.1.1.2. CARLETONVILLE MAIN TAXI RANK (Origin), Randfontein Station (Randfontein) (Destination) -

GPWRDM(BUSATO)0101(10000M1000C110048559)FROM CARLTONVILLE MAIN TAXI RANK, LOAD, TURN RIGHT INTO ONYX DRIVE; TURN LEFT INTO ANNAN ROAD, TURN RIGHT INTO STATION STREET, EXITING INTO R501 ROAD TO RANDFONTEIN. TURN LEFT INTO MERCEDES STREET, TURN LEFT INTO FEDLER STREET, TURN LEFT INTO SECOND STREET AND TURN RIGHT INTO STATION STREET TAXI RANK, DROP OFF AND LOAD AND RETURN BACK TO CARLTONVILLE MAIN TAXI RANK THE SAME ROUTE

- 7.1.1.3. CARLETONVILLE MAIN TAXI RANK (Origin), MARABASTAD MAIN TAXI RANK (Destination) -GPWRDM(BUSATO)0106(10000M1000LO10048562)FROM CARLTONVILLE MAIN TAXI RANK, LOAD, TURN RIGHT INTO ONYX RYLAAN, TURN LEFT INTO ANNAN ROAD, PROCEED AND TURN LEFT INTO STATION STREET, TURN RIGHT INTO ADA STREET, PROCEED INTO R500, PROCEED INTO R47,TURN RIGHT INTO R24, PROCEED INTO R563,TURN LEFT INTO R47, PROCEED AND JOIN R28. TURN LEFT INTO R511, ENTER CHURCH STREET AND ENTER PRETORIA (MARABASTAD) TAXI RANK, DROP OFF AND LOAD, AND RETURN BACK THE SAME ROUTE TO CARLETONVILLE.
- 7.1.1.4. CARLETONVILLE MAIN TAXI RANK (Origin), EVATON TEMPORARY ALLOCATED TAXI RANK (Destination) -GPWRDM(BUSATO)0102(10000M1205SE10048565)FROM CARLTONVILLE MAIN TAXI RANK, LOAD TURN LEFT INTO OSMIUM STREET, TURN RIGHT INTO ANNAN ROAD, EXITING INTO R500 ROAD TO PARYS, TURN LEFT INTO RAATSAKRAAL ROAD AND TURN LEFT INTO GOLDEN HIGHWAY R553, TURN RIGHT INTO MOSHOESHOE STREET, TURN RIGHT INTO ADAMS STREET AND TURN LEFT INTO WEST STREET, ENTERING THE EVATON MAIN TAXI RANK, DROP OFF AND LOAD AND RETURN BACK TO CARLETONVILLE MAIN TAXI RANK.

1) AOGPGP0	121927 2) Majuba Bedwen Ngwa	nya 5009125449088 2769 Mbeki street EXT 3, KOKOSI LOCATION,
6	, , ,	FOCHVILLE, 2515 GREATER FOCHVILLE
		TRANSPORT SERVICES
not availab	le New OL	5) 1 x 15 (Seating)
6)		Gazette Number: GPGWR283(NEW APPLICATIONS) (18 May 2017)

7.1.) Proposed List of Routes

7.1.1.) Minibus taxi-type service

- 7.1.1.1. FOCHVILLE MAIN TAXI RANK (Origin), VEREENIGING TAXIDO JUCTION TAXI RANK (Destination) -GPWRDM(KTA)0705(1001FX1001I310187307)FROM FOCHVILLE LOSBERG TAXI RANK TO LOOPSPRUIT STREET, INTO R500 TO R54 INTO R553 AND TURN RIGHT UNTIL TO VEREENIGING TAXI RANK.OFF LOAD AND LOAD AND GO BACK THE SAME WAY.
- 7.1.1.2. FOCHVILLE MAIN TAXI RANK (Origin), CARLETONVILLE MAIN TAXI RANK (Destination) -GPWRDM(KTA)0703(1001FX10000M10187310)FROM FOCHVILLE LOSBERG TAXI RANK TO LOSBERG STREET ,INTO R500,PROCEED UNTILL N12 FOURWAY STOP,DRIVE STRAIGHT PAST UP TO CARLTONVILLE AND TURN LEFT INTO CARLTONVILLE TAXI RANK,OFF LOAD AND LOAD AND DRIVE BACK THE SAME ROUTE.
- 7.1.1.3. FOCHVILLE MAIN TAXI RANK (Origin), JOHANNESBURG WANDERES MAIN RANK (Destination) -GPWRDM(KTA)0701(1001FX1001M410187311)FROM FOCHVILLE LOSBERG TAXI RANK PROCEED STRAIGHT WITH LOSBERG STREET TO R500 INTO N12 EAST AND, JOIN M1 NORTH DRIVE UNTIL M2 EAST TO RISSIK STREET OFF RAMP PROCEED STRAIGHT AND TURN RIGHT INTO BREE STR.AND THEN LEFT INTO WANDERERS TAXI RANK.OFF LOAD AND LOAD GO BACK THROUGH WOLMARANS STR. ONTO M2 WEST TILL N12 AND STREIGHT BACK TO FOCHVILLE THE SAME WAY.
- 7.1.1.4. MPONENG MINE TAXI RANK (Western Deep levels South) (Origin), Ladybrand (Ladybrand) (Destination) -GPWRDM(GFTS)0709(1001EZ72012T10208339)DEPARTURE FROM MPONENG-MINE TO DESTINATION MASERU – BORDER

FROM MPONENG MINE TAXI RANK TURN LEFT INTO N12, PROCEED ON ROUTE TURN RIGHT INTO R500 PROCEED ENTER PARYS TOWN PROCEED ON BREE STREET THROUGH VREDEFORD PROCEED ON R72 TO KROONSTAD JOIN N1 HIGHWAY PROCEED ON R76 PROCEED ON R720 VIA STEYNSRUS PROCEED ON R70 VIA SENEGAL PROCEED ON R707 VIA MARGUAD PROCEED ON R708 VIA CLOCOLAN PROCEED ON R26 VIA PREHISTORIC ROCK PRINTINGS VIA LADYBRAND STRAIGHT TO MASERU BORDER IN THE REPUBLIC OF SOUTH AFRICA AND RETURN.

7.1.1.5. FOCHVILLE MAIN TAXI RANK (Origin), Mafikeng Taxi Rank (Destination) -GPWRDM(GFTS)0706(1001HD6000YX10208333)DEPARTURE FROM GREATER FOCHVILLE TAXI RANK TO DESTINATION MAHIKENG FROM FOCHVILLE TAXI RANK INTO LOSBERG STREET PROCEED TURN LEFT INTO SKOOL STREET PROCEED TURN RIGHT INTO COIN STREET PROCEED TURN LEFT INTO CHURCH STREET PROCEED LEFT INTO N12 PROCEED TRUN RIGHT INTO BLYVOOR MINE PROCEED TURN LEFT TO WELVERDIND PROCEED WELVERDIEND STRAIGHT TO KLERKSKRAAL PROCEED LEFT TO VENTERSDORP PROCEED STRAIGHT TO

COLIGNY PROCEED STRAIGHT TO LICHTENBERG PROCEED STRAIGHT TO ITSOSENG PROCEED STRAIGHT TO MAHIKENG MAIN TAXI RANK AND RETURN.

7.1.1.6. FOCHVILLE MAIN TAXI RANK (Origin), Potchefstroom Taxi Rank (Destination) -GPWRDM(GFTS)0708(1001HD60011A10208338)DEPARTURE FROM GREATER FOCHVILLE TAXI RANK TO DESTINATION POTCHEFSROOM FROM FOCHVILLE TAXI RANK INTO TO LOSBERG STREET PROCEED TURN LEFT INTO SKOOL STREET PROCEED TURN RIGHT INTO COIN STREET PROCEED TURN LEFT INTO CHURCH STREET PROCEED TURN LEFT INTO N12 PROCEED STRAIGHT INTO POTCHEFSTROOM TOWN TURN RIGHT INTO POTGIETER STREET PROCEED INTO GOUW STRAIGHT INTO MAIN TAXI RANK AND RETURN.

1) AOGPGP012192	27 2) Majuba Bedwen Ngwanya 5	0091254490 8 8 2769 Mbeki stre	et EXT 3, KOKOSI LOCATION,
7		FOCHVILLE, 25	515 GREATER FOCHVILLE
		TRANSPORT S	ERVICES
not available	New OL	5) 1 x 15 (Seating))
6)		Gazette Number:	GPGWR283(NEW APPLICATIONS) (18 May 2017)

7.1.) Proposed List of Routes

7.1.1.) Minibus taxi-type service

- 7.1.1.1. FOCHVILLE MAIN TAXI RANK (Origin), Potchefstroom Taxi Rank (Destination) -GPWRDM(GFTS)0708(1001HD60011A10208338)DEPARTURE FROM GREATER FOCHVILLE TAXI RANK TO DESTINATION POTCHEFSROOM FROM FOCHVILLE TAXI RANK INTO TO LOSBERG STREET PROCEED TURN LEFT INTO SKOOL STREET PROCEED TURN RIGHT INTO COIN STREET PROCEED TURN LEFT INTO CHURCH STREET PROCEED TURN LEFT INTO N12 PROCEED STRAIGHT INTO POTCHEFSTROOM TOWN TURN RIGHT INTO POTGIETER STREET PROCEED INTO GOUW STRAIGHT INTO MAIN TAXI RANK AND RETURN.
- 7.1.1.2. FOCHVILLE MAIN TAXI RANK (Origin), VEREENIGING TAXIDO JUCTION TAXI RANK (Destination) -GPWRDM(KTA)0705(1001FX1001I310187307)FROM FOCHVILLE LOSBERG TAXI RANK TO LOOPSPRUIT STREET, INTO R500 TO R54 INTO R553 AND TURN RIGHT UNTIL TO VEREENIGING TAXI RANK.OFF LOAD AND LOAD AND GO BACK THE SAME WAY.
- 7.1.1.3. FOCHVILLE MAIN TAXI RANK (Origin), CARLETONVILLE MAIN TAXI RANK (Destination) -GPWRDM(KTA)0703(1001FX10000M10187310)FROM FOCHVILLE LOSBERG TAXI RANK TO LOSBERG STREET ,INTO R500,PROCEED UNTILL N12 FOURWAY STOP,DRIVE STRAIGHT PAST UP TO CARLTONVILLE AND TURN LEFT INTO CARLTONVILLE TAXI RANK,OFF LOAD AND LOAD AND DRIVE BACK THE SAME ROUTE.
- 7.1.1.4. FOCHVILLE MAIN TAXI RANK (Origin), Mafikeng Taxi Rank (Destination) -GPWRDM(GFTS)0706(1001HD6000YX10208333)DEPARTURE FROM GREATER FOCHVILLE TAXI RANK TO DESTINATION MAHIKENG FROM FOCHVILLE TAXI RANK INTO LOSBERG STREET PROCEED TURN LEFT INTO SKOOL STREET PROCEED TURN RIGHT INTO COIN STREET PROCEED TURN LEFT INTO CHURCH STREET PROCEED LEFT INTO N12 PROCEED TRUN RIGHT INTO BLYVOOR MINE PROCEED TURN LEFT TO WELVERDIND PROCEED WELVERDIEND STRAIGHT TO KLERKSKRAAL PROCEED LEFT TO VENTERSDORP PROCEED STRAIGHT TO COLIGNY PROCEED STRAIGHT TO LICHTENBERG PROCEED STRAIGHT TO ITSOSENG PROCEED STRAIGHT TO MAHIKENG MAIN TAXI RANK AND RETURN.
- 7.1.1.5. MPONENG MINE TAXI RANK (Western Deep levels South) (Origin), Ladybrand (Ladybrand) (Destination) -GPWRDM(GFTS)0709(1001EZ72012T10208339)DEPARTURE FROM MPONENG-MINE TO DESTINATION MASERU – BORDER

FROM MPONENG MINE TAXI RANK TURN LEFT INTO N12, PROCEED ON ROUTE TURN RIGHT INTO R500 PROCEED ENTER PARYS TOWN PROCEED ON BREE STREET THROUGH VREDEFORD PROCEED ON R72 TO KROONSTAD JOIN N1 HIGHWAY PROCEED ON R76 PROCEED ON R720 VIA STEYNSRUS PROCEED ON R70 VIA SENEGAL PROCEED ON R707 VIA MARGUAD PROCEED ON R708 VIA CLOCOLAN PROCEED ON R26 VIA PREHISTORIC ROCK PRINTINGS VIA LADYBRAND STRAIGHT TO MASERU BORDER IN THE REPUBLIC OF SOUTH AFRICA AND RETURN.

7.1.1.6. FOCHVILLE MAIN TAXI RANK (Origin), JOHANNESBURG WANDERES MAIN RANK (Destination) -GPWRDM(KTA)0701(1001FX1001M410187311)FROM FOCHVILLE LOSBERG TAXI RANK PROCEED STRAIGHT WITH LOSBERG STREET TO R500 INTO N12 EAST AND, JOIN M1 NORTH DRIVE UNTIL M2 EAST TO RISSIK STREET OFF RAMP PROCEED STRAIGHT AND TURN RIGHT INTO BREE STR.AND THEN LEFT INTO WANDERERS TAXI RANK.OFF LOAD AND LOAD GO BACK THROUGH WOLMARANS STR. ONTO M2 WEST TILL N12 AND STREIGHT BACK TO FOCHVILLE THE SAME WAY. 7.1.1.7. Kokosi EXT 1 (Mogale Street) (Origin), FOCHVILLE MAIN TAXI RANK (Destination) -

GPWRDM(KTÅ)0704(10000S1001FX00187308)FROM KOKOSI TAXI RANK (BEN SHIBURI STREET) INTO CHURCH STREET AND TURN RIGHT INTO DU PREEZ STREET,TURN LEFT INTO SKOOL STREET,TURN RIGHT INTO LOSBERG STREET AND TURN LEFT INTO FOCHVILLE TAXI RANK AND GO BACK THE SAME WAY AFTER OFF LOADING AND LOADING.

1) AOGPGP0121928 2) Majuba Bedwen Ngwanya 5009125449088 2769 Mbeki street EXT 3, KOKOSI LOCATION,			
0		FOCHVILLE, 25	515 GREATER FOCHVILLE
		TRANSPORT S	SERVICES
not available	New OL	5) 1 x 15 (Seating))
6)		Gazette Number:	GPGWR283(NEW APPLICATIONS) (18 May 2017)

7.1.) Proposed List of Routes

7.1.1.) Minibus taxi-type service

- 7.1.1.1. Kokosi EXT 1 (Mogale Street) (Origin), FOCHVILLE MAIN TAXI RANK (Destination) -GPWRDM(KTA)0704(10000S1001FX00187308)FROM KOKOSI TAXI RANK (BEN SHIBURI STREET) INTO CHURCH STREET AND TURN RIGHT INTO DU PREEZ STREET,TURN LEFT INTO SKOOL STREET,TURN RIGHT INTO LOSBERG STREET AND TURN LEFT INTO FOCHVILLE TAXI RANK AND GO BACK THE SAME WAY AFTER OFF LOADING AND LOADING.
- 7.1.1.2. FOCHVILLE MAIN TAXI RANK (Origin), CARLETONVILLE MAIN TAXI RANK (Destination) -GPWRDM(KTA)0703(1001FX10000M10187310)FROM FOCHVILLE LOSBERG TAXI RANK TO LOSBERG STREET ,INTO R500,PROCEED UNTILL N12 FOURWAY STOP,DRIVE STRAIGHT PAST UP TO CARLTONVILLE AND TURN LEFT INTO CARLTONVILLE TAXI RANK,OFF LOAD AND LOAD AND DRIVE BACK THE SAME ROUTE.
- 7.1.1.3. FOCHVILLE MAIN TAXI RANK (Origin), JOHANNESBURG WANDERES MAIN RANK (Destination) -GPWRDM(KTA)0701(1001FX1001M410187311)FROM FOCHVILLE LOSBERG TAXI RANK PROCEED STRAIGHT WITH LOSBERG STREET TO R500 INTO N12 EAST AND, JOIN M1 NORTH DRIVE UNTIL M2 EAST TO RISSIK STREET OFF RAMP PROCEED STRAIGHT AND TURN RIGHT INTO BREE STR.AND THEN LEFT INTO WANDERERS TAXI RANK.OFF LOAD AND LOAD GO BACK THROUGH WOLMARANS STR. ONTO M2 WEST TILL N12 AND STREIGHT BACK TO FOCHVILLE THE SAME WAY.

7.1.1.4. FOCHVILLE MAIN TAXI RANK (Origin), Mafikeng Taxi Rank (Destination) -GPWRDM(GFTS)0706(1001HD6000YX10208333)DEPARTURE FROM GREATER FOCHVILLE TAXI RANK TO DESTINATION MAHIKENG FROM FOCHVILLE TAXI RANK INTO LOSBERG STREET PROCEED TURN LEFT INTO SKOOL STREET PROCEED TURN RIGHT INTO COIN STREET PROCEED TURN LEFT INTO CHURCH STREET PROCEED LEFT INTO N12 PROCEED TRUN RIGHT INTO BLYVOOR MINE PROCEED TURN LEFT TO WELVERDIND PROCEED WELVERDIEND STRAIGHT TO KLERKSKRAAL PROCEED LEFT TO VENTERSDORP PROCEED STRAIGHT TO COLIGNY PROCEED STRAIGHT TO LICHTENBERG PROCEED STRAIGHT TO ITSOSENG PROCEED STRAIGHT TO MAHIKENG MAIN TAXI RANK AND RETURN.

7.1.1.5. FOCHVILLE MAIN TAXI RANK (Origin), VEREENIGING TAXIDO JUCTION TAXI RANK (Destination) -GPWRDM(KTA)0705(1001FX1001I310187307)FROM FOCHVILLE LOSBERG TAXI RANK TO LOOPSPRUIT STREET, INTO R500 TO R54 INTO R553 AND TURN RIGHT UNTIL TO VEREENIGING TAXI RANK.OFF LOAD AND LOAD AND GO BACK THE SAME WAY.

7.1.1.6. FOCHVILLE MAIN TAXI RANK (Origin), Potchefstroom Taxi Rank (Destination) -GPWRDM(GFTS)0708(1001HD60011A10208338)DEPARTURE FROM GREATER FOCHVILLE TAXI RANK TO DESTINATION POTCHEFSROOM FROM FOCHVILLE TAXI RANK INTO TO LOSBERG STREET PROCEED TURN LEFT INTO SKOOL STREET PROCEED TURN RIGHT INTO COIN STREET PROCEED TURN LEFT INTO CHURCH STREET PROCEED TURN LEFT INTO N12 PROCEED STRAIGHT INTO POTCHEFSTROOM TOWN TURN RIGHT INTO POTGIETER STREET PROCEED INTO GOUW STRAIGHT INTO MAIN TAXI RANK AND RETURN.

 7.1.1.7. MPONENG MINE TAXI RANK (Western Deep levels South) (Origin), Ladybrand (Ladybrand) (Destination) -GPWRDM(GFTS)0709(1001EZ72012T10208339)DEPARTURE FROM MPONENG-MINE TO DESTINATION MASERU – BORDER FROM MPONENG MINE TAXI RANK TURN LEFT INTO N12, PROCEED ON ROUTE TURN RIGHT INTO R500 PROCEED ENTER PARYS TOWN PROCEED ON BREE STREET THROUGH VREDEFORD PROCEED ON R72 TO

KROONSTAD JOIN N1 HIGHWAY PROCEED ON R76 PROCEED ON R720 VIA STEYNSRUS PROCEED ON R70 VIA

SENEGAL PROCEED ON R707 VIA MARGUAD PROCEED ON R708 VIA CLOCOLAN PROCEED ON R26 VIA PREHISTORIC ROCK PRINTINGS VIA LADYBRAND STRAIGHT TO MASERU BORDER IN THE REPUBLIC OF SOUTH AFRICA AND RETURN.

1) AOGPGP0121932 2) J.F MACHAVA 6402185093087 4	3) 264 RETHABILE STREET, SIMUNYE EXT 5, WESTONARIA, 1779 GREATER WESTONARIA TRANSPORT SERVICES
4) not available New OL6)	5) 1 x 15 (Seating) Gazette Number: GPGWR283(NEW APPLICATIONS)
7.1.) Proposed List of Routes	(18 May 2017)

7.1.1.) Minibus taxi-type service

- 7.1.1.1. WESTONARIA MAIN TAXI RANK (DAVIES STREET) (Origin), CARLETONVILLE MAIN TAXI RANK (Destination) -GPWRDMGWTS0528(1000VO10000M10051617)FROM DAVIES STREET TAXI RANK, LOAD, PROCEED INTO ALLEN STREET, TURN RIGHT INTO BOTHA STREET, TURN LEFT INTO LIBANON GOLD MINE PRIVATE ROAD, THEN TURN RIGHT INTO N12 (JOHANNESBURG-POTCHEFSTROOM ROAD), THEN TURN RIGHT INTO R501, PROCEED PASS COROBRICK, DROP OFF, PROCEED TO EAST-DRIEFONTEIN ROAD, DROP OFF, PROCEED TO WEST-DRIEFONTEIN ROAD, DROP OFF, PROCEED TO FOUR WAY STOP, TURN INTO AGNEW STREET, PROCEED OVER RAILWAY LINE INTO AGATE STREET,PROCEED PASS ANNAN ROAD, THEN TURN INTO ONYX AVENUE, THEN TURN LEFT INTO CARLETONVILLE TAXI RANK, DROP OFF AND LOAD. AND BACK SAME ROUTE.
- 7.1.1.2. BEKKERSDAL MAIN TAXI RANK KHOMO-EA-HLABA (Origin), LEEUDOORN MINE TAXI RANK (Destination) -GPWRDMGWTS0511(1001H51001GY00051613)FROM BEKKERSDAL MAIN TAXI RANK, LOAD, TURN RIGHT INTO KHOMO-EA-HLABA STREET, PROCEED TO R28 ROAD, TURN LEFT INTO R28, THEN TURN RIGHT INTO N12, LEADING TO POTCHEFSTROOM, THEN TURN LEFT INTO A PRIVATE ROAD, DROP OFF AND LOAD, PROCEED PASS GLENHARVIE, THEN TURN RIGHT INTO A PRIVATE ROAD LEADING TO LEEUDORN MINE TAXI RANK DROP OFF AND LOAD AND RETURN THE SAME ROUTE.
- 7.1.1.3. WESTONARIA MAIN TAXI RANK (DAVIES STREET) (Origin), LIBANON MINE TAXI RANK (Destination) -GPWRDMGWTS0514(1000VO1001GZ00051614)FROM WESTONARIA DAVIES STREET TAXI RANK, LOAD, TURN LEFT INTO PRESIDENT STYN STREET, TURN RIGHT INTO BOTHA STREET WHICH JOINS BRIDGES STREET, THEN PROCEED STRAIGHT TO LIBANON MINE TAXI RANK. DROP OFF AND LOAD. AND RETURN THE SAME ROUTE
- 7.1.1.4. WESTONARIA MAIN TAXI RANK (DAVIES STREET) (Origin), RANDFONTEIN STATION MAIN TAXI RANK (Destination) - GPWRDMGWTS0526(1001GT1001G110050407)FROM FORBES STREET TAXI RANK, LOAD, PROCEED INTO FORBES STREET, PROCEED INTO BOTHA STREET, PROCEED UP TO EDWARDS STREET, TURN RIGHT INTO R28, PROCEED TO PEZVALLEY ROAD, DROP OFF, PROCEED TO SEGAETSHO ROAD DROP OFF, PROCEED TO NGQONYELA STREET, DROP OFF, PROCEED TO FOUR-WAY STOP, DROP OFF, PROCEED TO MAIN REEF ROAD IN RANDFONTEIN, TURN LEFT INTO TWEEDE STREET, TURN RIGHT INTO VILLAGE STREET, DROP OFF, PROCEED TO SUTHERLAND STREET, TURN LEFT INTO RANDFONTEIN STATION TAXI RANK, DROP OFF AND LOAD AND RETURN THE SAME ROUTE.
- 7.1.1.5. WESTONARIA MAIN TAXI RANK (EDWARD STREET) (Origin), COOKE 3 MINE TAXI RANK (Destination) -GPWRDMGWTS0527(1001GU1001HB10050405)FROM WESTONARIA EDWARD STREET MAIN TAXI RANK, LOAD, TURN RIGHT FORBES STREET, PROCEED AND TURN LEFT INTO VAN REEBIEK STREET, TURN LEFT INTO NEPTUNUS STREET, TURN RIGHT INTO R28, TURN LEFT INTO N12, PROCEED PASS SIMUNYE EXT 4, TURN LEFT INTO COOK SECTION PRIVATE RD, PROCEED ACROSS RAILWAY LINE, PROCEED AND ENTER COOK 3 MINE TAXI RANK, DROP OFF AND LOAD. RETURN THE SAME ROUTE
- 7.1.1.6. WESTONARIA MAIN TAXI RANK (DAVIES STREET) (Origin), VENTERSPOST AND TOWNSHIP PICK UP POINT NEXT TO POST OFFICE (Destination) - GPWRDMGWTS0520(1001GU1001H100050406)FROM WESTONARIA FORBES RANK, LOAD, TURN LEFT INTO FORBES STREET, THEN LEFT INTO CONDRINGTON STREET, THEN RIGHT OVER THE RAILWAY CROSSING, PROCEED AND TURN LEFT INTO VANDERBIJL STREET, PROCEED STRAIGHT TO VENTERPOST MINE, DROP OFF AND LOAD, THEN PROCEED TO VENTERPOST TOWNSHIP, DROP OFF AND LOAD. AND RETURN THE SAME ROUTE.
- 7.1.1.7. WESTONARIA MAIN TAXI RANK (DAVIES STREET) (Origin), LENASIA & BARA STATION MAIN TAXI RANK (TRADE ROUTE MALL) (Destination) GPWRDMGWTS0522(1000VO1001H300050403)FROM WESTONARIA DAVIES STREET RANK, LOAD, PROCEED INTO PRESIDENT STREET, PROCEED INTO VAN RIEBEECK STREET,

PROCEED INTO NEPUTUNUS STREET, TURN RIGHT INTO R28, THEN LEFT INTO N12, PROCEED TO ZUURBEKOM GARAGE, DROP OFF AND LOAD, PROCEED INTO R558, LEADING TO LENASIA, PROCEED OVER THE RAILWAY CROSSING, PROCEED TO TRADE ROUTE MALL MAIN RANK, DROP OFF BACK, RETURN BACK TO N12 LEADING TO JOHANNESBURG, THEN TURN LEFT INTO OLD POTCHEFSTROOM ROAD, PROCEED TO PROTEA GARDEN MALL, DROP OFF, PROCEED TO MOROKA POLICE STATION, DROP OFF ALONG THE ROAD, PROCEED TO PIMVILLE, DROP OFF ALONG THE ROAD , PROCEED TO BARAGWANATH TAXI RANK, DROP OFF AND LOAD.

AND RETURN THE SAME ROUTE

- 7.1.1.8. WESTONARIA MAIN TAXI RANK (DAVIES STREET) (Origin), KLOOF MINE TAXI RANK (Destination) -GPWRDMGWTS0510(1000VO1001GX00050404)FROM WESTONARIA DAVIES STREET TAXI RANK, LOAD, TURN LEFT INTO PRESIDENT STYN STREET, TURN RIGHT INTO VAN RIEBEECK STREET, TURN RIGHT INTO JAN BLIGNAUT STREET, THEN TURN RIGHT INTO N12 LEADING TO POTCHEFSTROOM, THEN TURN LEFT INTO A PRIVATE ROAD, DROP OFF AND PICK UP, TURN LEFT INTO BURNSKLOOF DRIVE, DROP OFF NEXT TO TOTAL GARAGE, PROCEED AND TURN LEFT INTO WATERKLOOF STREET, PROCEED PASS FOURWAY STOP, TURN RIGHT INTO BLOMSKLOOF DRIVE, PROCEED AND DROP OFF AND PICK UP AT SPAR, PROCEED AND TURN RIGHT INTO DE VILLIERSKLOOF STREET, DROP OFF, PROCEED AND TURN LEFT INTO PROTEA AVENUE, DROP OFF, TURN BACK AT PINE STREET AND RETURN ALONG PROTEA AVENUE, TURN LEFT INTO GLENHARVIE ROAD, PROCEED PASS KLOOF MINE MAIN OFFICES, PROCEED AND TURN LEFT NEXT TO THE KLOOF OLD POST OFFICES, PROCEED AND TURN RIGHT INTO THE MINE MAIN GATE, PROCEED INTO THE MINE TAXI RANK, DROP OFF AND LOAD.RETURN THE SAME ROUTE
- 7.1.1.9. BEKKERSDAL MAIN TAXI RANK KHOMO-EA-HLABA (Origin), WESTERN AREAS MINE MAIN TAXI RANK (Destination) - GPWRDMGWTS0538(1000VO1001GV00050401)FROM BEKKERSDAL MAIN TAXI RANK, LOAD, TURN LEFT INTO KHOMO-EA-HLABA STREET, TURN LEFT INTO R28, PROCEED PAST SIMUNYE SETTLEMENT, TURN LEFT INTO N12, THEN TURN RIGHT INTO PRIVATE ROAD LEADING TO WESTERN AREAS MINE TAXI RANK, DROP OFF AND LOAD. AND RETURN THE SAME ROUTE
- 7.1.1.1 WESTONARIA MAIN TAXI RANK (DAVIES STREET) (Origin), ELISBURG MINE TAXI RANK (Destination) -GPWRDMGWTS0509(1000VO1001GW00050402)FROM WESTONARIA DAVIES STREET RANK, LOAD, PROCEED INTO PRESIDENT STREET, PROCEED INTO VAN RIEBEECK STREET, PROCEED INTO NEPTUNUS STREET, THEN TURN RIGHT INTO R28, PROCEED PASS FOUR WAY STOP, DROP OFF AND PICK UP ALONG R28, PROCEED INTO R28 ROAD LEADING TO VEREENIGING, THEN TURN RIGHT INTO A PRIVATE ROAD PASSING HILLSHAVEN, DROP OFF AND PICK UP, THEN PROCEED INTO D1520 ROAD, TURN LEFT INTO A PRIVATE ROAD LEADING TO ELISBURG MINE TAXI RANK. DROP OFF AND LOAD AND RETURN THE SAME ROUTE.
- 7.1.1.1 WESTONARIA MAIN TAXI RANK (DAVIES STREET) (Origin), LEEUDOORN MINE TAXI RANK (Destination) -GPWRDMGWTS0512(1000VO1001GY00050399)FROM WESTONARIA DAVIES STREET MAIN RANK, LOAD, TURN LEFT INTO PRESIDENT STEIN STREET, PROCEED AND TURN RIGHT INTO VAN BIEBEEK STREET, TURN RIGHT INTO JAN BLIGNAUT ROAD, PROCEED AND JOIN N12 LEADING TO POTCEFSTROOM, THEN TURN LEFT INTO A PRIVATE ROAD, DROP OFF AND LOAD, PROCEED PASS GLENHARVIE, THEN TURN RIGHT INTO A PRIVATE ROAD LEADING TO LEEUDORN MINE TAXI RANK, DROP OFF AND LOAD AND RETURN THE SAME ROUTE
- 7.1.1.1 WESTONARIA MAIN TAXI RANK (DAVIES STREET) (Origin), POORTJIE MAIN TAXI RANK (Destination) -GPWRDMGWTS0515(1000VO1001H000050400)FROM WESTONARIA DAVIES STREET RANK, LOAD, PROCEED INTO PRESIDENT STREET, PROCEED INTO NEPTUNUS STREET, THEN TURN RIGHT INTO R28, PROCEED PASS FOUR WAY STOP, ALONG R28 DROP OFF, PROCEED TO ENGEN GARAGE DROP OFF AND PICK UP, PROCEED TO JACHFONTEIN, DROP OFF AND PICK UP, PROCEED AND TURN LEFT INTO A ROAD LEADING TO POORTJIE MAIN RANK, DROP OFF AND LOAD AND RETURN THE SAME ROUTE
- 7.1.1.1 WESTONARIA MAIN TAXI RANK (FORGES STREET) (Origin), RANDFONTEIN STATION MAIN TAXI RANK (Destination) - GPWRDMGWTS0501(1001GT1001G110050397)FROM WESTONARIA FORBES STREET MAIN TAXI RANK, LOAD, PROCEED INTO FORBES STREET, PROCEED INTO BOTHA STREET, PROCEED TO EDWARD STREET, PROCEED INTO R28, DROP-OFF AND LOAD NEXT TO SEGAETSHO ROAD, PROCEED TO NGQONYELA STREET, DROP -OFF AND PICK UP, PROCEED TO FOUR WAYS STOP, DROP OFF, PROCEED TO RANDFONTEIN MAIN REEF ROAD AND THEN TURN LEFT INTO TWEEDE STREET, TURN RIGHT INTO VILLAGE STREET, DROP OFF, PROCEED TO SUTHERLAND STREET, TURN RIGHT INTO RANDFONTEIN STATION MAIN TAXI RANK, DROP OFF AND LOAD. RETURN THE SAME ROUTE
- 7.1.1.1 BEKKERSDAL MAIN TAXI RANK KHOMO-EA-HLABA (Origin), RANDFONTEIN STATION MAIN TAXI RANK (Destination) - GPWRDMGWTS0525(1000141001G110050398)FROM KHOMO-EA-HLABA STREET, LOAD, TURN RIGHT INTO R28 TO RANDFONTEIN, PROCEED TO PELZVALLEY ROAD, DROP OFF AND PICK UP ALONG THE

ROAD, PROCEED TO SEGAETSHO ROAD, DROP OFF AND PICK UP, PROCEED TO NGQONYELA STREET, DROP OFF AND PICK UP, PROCEED TO FOUR WAY STOP, DROP OFF, PROCEED TO RANDFONTEIN MAIN REEF ROAD, TURN LEFT INTO TWEEDE STREET, AND TURN RIGHT INTO VILLAGE STREET, DROP OFF, PROCEED TO SUTHERLAND STREET, TURN LEFT AND ENTER RANDFONTEIN STATION MAIN TAXI RANK, DROP OFF AND LOAD AND RETURN SAME ROUTE.

- 7.1.1.1 BEKKERSDAL MAIN TAXI RANK KHOMO-EA-HLABA (Origin), JOHANNESBURG WANDERES MAIN RANK (Destination) - GPWRDMGWTS0524(1000141001H600050394)FROM BEKKERSDAL TAXI RANK, LOAD, PROCEED INTO KHOMO-EA-HLABA STREET, PROCEED PASS BEKKERSDAL WEST CLINIC UNTIL STOP SIGN, TURN RIGHT INTO R28. AT THE FOUR-WAY STOP, TURN LEFT INTO N12, PROCEED PASS ZUURBEKOM GARAGE, DROP OFF AND PICK UP, PROCEED TO LENZ N12 ROBOT, DROP OFF ALONG THE ROAD, PROCEED PASS THE SOWETO TURN-OFF, PROCEED ON N12, TURN LEFT INTO M2 EAST AND THEN TURN INTO RISSIK STREET. TURN RIGHT INTO BREE STREET AND THEN TURN LEFT INTO WANDERERS STREET, PROCEED AND ENTER WANDERES TAXI RANK. DROP OFF AND LOAD AND BACK THE SAME ROUTE.
- 7.1.1.1 BEKKERSDAL MAIN TAXI RANK KHOMO-EA-HLABA (Origin), MACHAENENG TAXI RANK (Destination) -GPWRDMGWTS0547(1000141001H800050395)FROM BEKKERSDAL TAXI RANK, LOAD, TURN LEFT INTO KHOMO-EA-HLABA STREET, PROCEED AND TURN LEFT INTO R28 TO VEREENIGING, PROCEED AND PASS THE JHB-POTCH FOUR-WAY STOP. PROCEED ON R28 AND TURN LEFT INTO GOLDEN HIGHWAY, AND TURN RIGHT INTO EVATON. COLLECT HAWKERS FROM THE FOLLOWING ADDRESS – 293 AVENDAL RD, 276 BATES ROAD, 293 WEST ROAD, 380 AVONDAL ROAD, 277 AVONDAL RD BACK THE SAME ROUTE
- 7.1.1.1 BEKKERSDAL MAIN TAXI RANK KHOMO-EA-HLABA (Origin), WESTONARIA MAIN TAXI RANK (EDWARD STREET) (Destination) - GPWRDMGWTS0505(1000141001GU00050392)FROM BEKKERSDAL MAIN TAXI RANK, LOAD, TURN RIGHT INTO KHOMO-EA-HLABA STREET, PROCEED AND TURN LEFT INTO R28, PROCEED AND TURN RIGHT INTO VAN DER BEIJL STREET. DROP OFF AND PICK UP, PROCEED TO GRINAKER, DROP OFF AND PICK UP, THEN TURN LEFT TO RAILWAY CROSSING, THEN TURN RIGHT INTO INDUSTRIAL AREA INTO DARFCALL STREET, PROCEED AND TURN LEFT INTO EDWARD AVENUE, PROCEED AND TURN RIGHT INTO THE WESTONARIA EDWARD STREET TAXI RANK. DROP OFF AND LOAD.

RETURN THE SAM EROUTE

ALTERNATIVELY: FROM R28, DROP OFF AT REAKAGA ROAD, PROCEED AND TURN BACK INTO EDWARD STREET, PROCEED ON EDWARD AND DROP OFF ALONG THE ROAD, PROCEED UNTIL YOU EBTER THE WESTONARION EDWARD STREET TAXI RANK

RETURN: TURN RIGHT INTO FORBES STREET, TURN LEFT INTO BOTHA STREET, TURN RIGHT INTO EDWARD STREET, AND PROCEED THROUGH THE SAME ROUTE TO BEKKERSDAL MAIN TAXI RANK.

- 7.1.1.1 BEKKERSDAL MAIN TAXI RANK KHOMO-EA-HLABA (Origin), CARLETONVILLE MAIN TAXI RANK (Destination) -GPWRDMGWTS0529(10001410000M10050393)FROM BEKKERSDAL TAXI RANK ON KHOMO-EA-HLABA STREET, LOAD, TURN LEFT INTO R28, PROCEED PAST SIMUNYE SETTLEMENT UNTIL FOURWAY STOP (JOHANNESBURG-POTCHEFSTROOM). TURN RIGHT INTO N12 WEST, PROCEED AND TURN RIGHT INTO R501, PROCEED TO COROBRICK, DROP OFF, PROCEED TO EAST-DRIEFONTEIN ROAD, DROP OFF, PROCEED TO WEST-DRIEFONTEIN ROAD, DROP OFF, PROCEED TO FOURWAY STOP, TURN RIGHT INTO AGNEW ROAD, PROCEED OVER RAILWAY LINE INTO AGATE STREET, PROCEED PASS ANNAN ROAD, THEN TURN INTO ONXY AVENUE, AND THEN TURN LEFT INTO CARLETONVILLE TAXI RANK, DROP OFF AND LOAD AND BACK THE SAME ROUTE
- 7.1.1.1 BEKKERSDAL MAIN TAXI RANK KHOMO-EA-HLABA (Origin), LENASIA & BARA MAIN TAXI RANK (STATRADE ROUTE MALL) (Destination) GPWRDMGWTS0521(1000141001H200050390)FROM BEKKERSDAL MAIN RANK, RIGHT INTO KHOMO-EA-HLABA STREET, LOAD, THEN TURN LEFT INTO R28, THEN TURN LEFT INTO N12 LEADING TO JOHANNESBURG, THEN TURN RIGHT INTO R558 LEADING TO LENASIA, THEN TURN LEFT AND PROCEED OVER THE RAILWAY CROSSING, PROCEED TO MAIN RANK TRADE ROUTE MALL, DROP OFF, THEN BACK TO N12 LEADING TO JOHANNESBURG, THEN TURN LEFT INTO OLD POTCHEFSTROOM ROAD, STRAIGHT, PASS PROTEA GARDENS MALL, DROP OFF, PROCEED TO MOROKA POLICE STATION, DROP OFF ALONG THE ROAD, PROCEED TO PIMVILLE, DROP OFF, PROCEED TO BARAGWANATH TAXI RANK, DROP OFF AND LOAD AND RETURN THE SAME ROUTE.
- 7.1.1.2 BEKKERSDAL MAIN TAXI RANK KHOMO-EA-HLABA (Origin), WESTERN AREAS MINE MAIN TAXI RANK (Destination) - GPWRDMGWTS0517(1000141001GV00050391)FROM BEKKERSDAL MAIN RANK KHOMO-EA-HLABA STREET, LOAD, TURN LEFT INTO R28 PROCEED, PROCEED PAST SIMUNYE SETTLEMENT, PROCEED TO FOUR WAY STOP, DROP OFF AND LOAD THEN TURN LEFT INTO N12, THEN TURN RIGHT INTO A PRIVATE ROAD LEADING STRAIGHT TO WESTERN AREAS MINE TAXI RANK, DROP OFF AND LOAD AND RETURN THE SAME ROUTE

7.1.1.2 BEKKERSDAL MAIN TAXI RANK KHOMO-EA-HLABA (Origin), LERATON HOSPITAL TAXI RANK (Destination) -GPWRDMGWTS0531(1000141001H910050388)FROM BEKKERSDAL MAIN RANK, LOAD, TURN LEFT INTO KHOMO-EA-HLABA STREET, TURN LEFT INTO PANYA-PANYA STREET, PROCEED TO THE NORTH WEST EXIT, TURN RIGHT INTO THE ROAD BETWEEN R28 & R558, THEN STRAIGHT AND TURN LEFT INTO R559. THEN STRAIGHT AND PASS A FOURWAY STOP, AND LEFT INTO LERATONG HOSPITAL MAIN TAXI RANK, DROP OFF AND LOAD. AND RETURN SAME ROUTE

- 7.1.1.2 BEKKERSDAL MAIN TAXI RANK KHOMO-EA-HLABA (Origin), COOKE 1, 2,3 & DOORNKOP MINE TAXI RANK (Destination) - GPWRDMGWTS0530(1000141001HA10050389)FROM BEKKERSDAL MAIN RANK, LOAD, TURN LEFT INTO KHOMO-EA-HLABA STREET, TURN LEFT INTO PANYA-PANYA STREET, THEN PROCEED TOWARDS THE NORTH-WEST, EXIT INTO THE ROAD BETWEEN R28 & R559, THEN TURN RIGHT INTO COOKE 2 MINE RANK, DROP OFF AND LOAD, PROCEED TO COOKE 3 MINE RANK, DROP OFF AND LOAD,PROCEED TO COOKE 1 MINE RANK, DROP OFF AND LOAD,RETURN BACK TO R559, PROCEED AND TURN LEFT INTO R558, PROCEED AND RETURN THE SAME ROUTE TO BEKKERSDAL
- 7.1.1.2 BEKKERSDAL MAIN TAXI RANK KHOMO-EA-HLABA (Origin), ELISBURG MINE TAXI RANK (Destination) -GPWRDMGWTS0537(1000141001GW00050386)FROM BEKKERSDAL MAIN RANK, LOAD, TURN LEFT INTO KHOMO-EA-HLABA STREET, PROCEED AND TURN LEFT INTO R28,TURN RIGHT INTO N12, PROCEED STRAIGHT UNTIL TURNING RIGHT INTO ROAD PASSING HILLSHAVEN, TURN LEFT INTO ROAD LEADING TO ELISBURG MINE TAXI RANK, DROP OFF AND LOAD AND RETURN BACK TO BEKKERSDAL PASS WESTONARIA
- 7.1.1.2 BEKKERSDAL MAIN TAXI RANK KHOMO-EA-HLABA (Origin), VENTERSPOST AND TOWNSHIP PICK UP POINT NEXT TO POST OFFICE (Destination) - GPWRDMGWTS0532(1000141001H100050387)FROM BEKKERSDAL MAIN RANK, LOAD, TURN LEFT INTO KHOMO-EA-HLABA STREET, PROCEED STRAIGHT AND PASS THE R28, TURN RIGHT INTO A ROAD LEADING TO VENTERSPOST, PROCEED AND DROP OFF AT STOP SIGN, TURN RIGHT INTO VENTERSPOST PRIVATE ROAD, PROCEED AND ENTER VENTERSPOST TOWNSHIP TEMPORARY TAXI RANK NEXT TO POST OFFICE, DROP OFF AND LOAD. RETURN BACK THE SAME ROUTE
- 7.1.1.2 BEKKERSDAL MAIN TAXI RANK KHOMO-EA-HLABA (Origin), LIBANON MINE TAXI RANK (Destination) -GPWRDMGWTS0513(1001H51001GZ00050376)FROM BEKEKRSDAL MAIN RANK, LOAD, TURN LEFT INTO KHOMO-EA-HLABA STREET, PROCEED TO R28 ROAD,TURN LEFT INTO R28, TURN RIGHT INTO VANDERBIJL STREET, TURN LEFT AND PROCEED OVER THE RAIL-WAY CROSSING,THEN TURN RIGHT AND LEFT THEN PROCEED STRAIGHT AND TURN RIGHT INTO BRIDGES STREET, PROCEED STRAIGHT TO LIBANON MINE TAXI RANK, DROP OFF AND LOAD RETURN USING SAME ROUTE BACK TO BEKKERSDAL
- 7.1.1.2 BEKKERSDAL MAIN TAXI RANK KHOMO-EA-HLABA (Origin), POORTJIE MAIN TAXI RANK (Destination) -GWRDMGWTS0539(1001H51001H000050377)FROM BEKKERSDAL KHOMO-EA-HLABA TAXI RANK, LOAD, TURN LEFT INTO KHOMO-EA-HLABA STREET, PROCEED AND TURN LEFT INTO R28, PROCEED PASS FOURWAY STOP (JHB-POTCH), PROCEED ON R28 AND ENTER POORTJIE MAIN TAXI RANK, DROP OFF AND LOAD AND BACK USING SAME ROUTE TO BEKKERSDAL VIA WESTONARIA
- 7.1.1.2 BEKKERSDAL MAIN TAXI RANK KHOMO-EA-HLABA (Origin), KLOOF MINE TAXI RANK (Destination) -GPWRDMGWTS0519(1001H51001GX00050378)FROM BEKKERSDAL MAIN RANK INTO KHOMO-EA-HLABA STREET, LOAD, TURN LEFT INTO R28, PROCEED PAST SIMUNYE SETTLEMENT INTO FOURWAY STOP, THEN TURN RIGHT INTO N12, PROCEED TILL PROTEA, DROP OFF AND LOAD ALONG THE ROAD, PROCEED TILL LIBANON PRIVATE ROAD, DROP OFF AND PICK UP ALONG THE ROAD, PROCEED AND TURN LEFT INTO GLENHARVIE PRIVATE ROAD, PROCEED AND TURN LEFT INTO BARNSKLOOF DRIVE, DROP OFF AND PICK UP NEXT TO TOTAL GARAGE, PROCEED AND DROP OFF ALONG THE ROAD TILL STOP SIGN, THEN TURN LEFT INTO WATERSKLOOF STREET, PROCEED PASSING FOUR-WAY STOP, TURN RIGHT INTO BLOMSKLOOF STREET, DROP OFF AND PICK UP AT SPAR, PROCEED AND TURN RIGHT INTO DEVILLIERS KLOOF STREET, DROP OFF AND PICK UP TILL T-JUNCTION, TURN LEFT INTO PROTEA STREET, PROCEED AND DROP OFF/PICK UP TILL PINE STREET AND RETURN THE SAME ROUTE, TURN LEFT INTO GLENHARVIE/KLOOF PRIVATE ROAD, PROCEED PASS KLOOF MINE OFFICES, DROP OFF AND PICK UP ALONG THE ROAD, PROCEED TO THREE WAY STOP AND TURN LEFT INTO KLOOF MINE TAXI RANK, DROP OFF AND LOAD AND BACK THE SAME ROUTE.
- 7.1.1.2 BEKKERSDAL MAIN TAXI RANK KHOMO-EA-HLABA (Origin), ELISBURG MINE TAXI RANK (Destination) -GPWRDMGWTS0518(1000141001GW00050379)FROM BEKKERSDAL MAIN RANK INTO KHOMO-EA-HLABA STREET, LOAD; PROCEED TO R28 ROAD, TURN LEFT INTO R28, THEN PROCEED STRAIGHT AND CROSS THE

FOUR WAY STOP, DROP OFF AND PICK UP, THEN TURN RIGHT INTO A ROAD WHICH PASSES HILLSHAVEN, THEN TURN LEFT INTO A ROAD LEADING TOWARD THE MINE AND TURN LEFT INTO A PRIVATE MINE ROAD LEADING TO ELISBURG MINE RANK AND RETURN THE SAME ROUTE

- 7.1.1.2 BEKKERSDAL MAIN TAXI RANK KHOMO-EA-HLABA (Origin), KLOOF MINE TAXI RANK (Destination) -GWRDMGWTS0536(1000141001GX00050384)FROM BEKKERSDAL MAIN RANK, LOAD, TURN LEFT INTO KHOMO-EA-HLABA STREET, PROCEED AND TURN LEFT INTO R28, TURN RIGHT INTO N12, THEN TURN LEFT INTO ROAD PASSING GLENHARVIE, THEN TURN LEFT INTO PRIVATE ROAD LEADING STRAIGHT TO KLOOF MINE TAXI RANK, DROP OFF AND LOAD AND RETURN BACK SAME ROUTE
- 7.1.1.3 BEKKERSDAL MAIN TAXI RANK KHOMO-EA-HLABA (Origin), CARLETONVILLE MAIN TAXI RANK (Destination) -GPWRDMGWTS0535(10001410000M10050385)FROM BEKKERSDAL MAIN RANK, LOAD, TURN LEFT INTO KHOMO-EA-HLABA STREET, PROCEED AND TURN LEFT INTO R28, PROCEED TILL FOUR-WAY STOP (JHB-POTCH), TURN RIGHT INTO N12 WEST, PROCEED AND TURN RIGHT INTO R501, PROCEED UNTIL FOUR-WAY STOP, TURN RIGHT INTO ADNEW STREET, PROCEED OVER RAILWAY LINE INTO AGATE STREET, PROCEED ACROSS ANNAN ROAD, PROCEED INTO ONXY AVENUE, THEN TURN LEFT INTO CARLETONVILLE TAXI RANK, DROP OFF AND LOAD AND BACK THE SAME ROUTE
- 7.1.1.3 BEKKERSDAL MAIN TAXI RANK KHOMO-EA-HLABA (Origin), POORTJIE MAIN TAXI RANK (Destination) -GPWRDMGWTS0516(1000141001H000050380)FROM BEKKERSDAL MAIN RANK KHOMO-EA-HLABA STREET, LOAD, TURN LEFT INTO R28, PROCEED PAST SIMUNYE SETTLEMENT, PROCEED PASS FOUR WAY STOP, PROCEED ALONG R28 TO ENGEN GARAGE, DROP OFF AND PICK UP, THEN PROCEED STRAIGHT ALONG A ROAD LEADING TO VEREENIGING THEN TURN LEFT INTO A ROAD LEADING TO POORTJIE TAXI RANK, DROP OFF AND LOAD AND RETURN THE SAME ROUTE.
- 7.1.1.3 WESTONARIA MAIN TAXI RANK (DAVIES STREET) (Origin), WESTERN AREAS MINE MAIN TAXI RANK (Destination) - GPWRDMGWTS0508(1000141001GV00050381)FROM WESTONARIA DAVIES STREET RANK, LOAD, PROCEED INTO PRESIDENT STREET, PROCEED INTO VAN RIEBECK STREET, PROCEED INTO NEPTUNUS STREET, THEN TURN RIGHT INTO R28, PROCEED AND TURN LEFT INTO N12, THEN TURN RIGHT INTO A PRIVATE ROAD LEADING STRAIGHT TO WESTERN AREAS MINE TAXI RANK, DROP OFF AND LOAD AND RETURN THE SAME ROUTE.
- 7.1.1.3 BEKKERSDAL MAIN TAXI RANK KHOMO-EA-HLABA (Origin), LEEUDOORN MINE TAXI RANK (Destination) -GPWRDMGWTS0533(1000141001GY00050382)FROM BEKKERSDAL MAIN RANK, LOAD, TURN LEFT INTO KHOMO-EA-HLABA STREET, PROCEED AND TURN LEFT INTO R28, THEN TURN RIGHT INTO N12, TURN LEFT INTO PRIVATE ROAD PASSING GLENHARVIE, THEN TURN RIGHT INTO LEEUDORN MINE TAXI RANK, DROP OFF AND LOAD. AND RETURN SAME ROUTE
- 7.1.1.3 BEKKERSDAL MAIN TAXI RANK KHOMO-EA-HLABA (Origin), LIBANON MINE TAXI RANK (Destination) -GPWRDMGWTS0534(1000141001GZ00050383)FROM BEKEKRSDAL MAIN RANK, LOAD, TURN LEFT INTO KHOMO-EA-HLABA STREET, PROCEED AND TURN LEFT INTO R28, TURN RIGHT INTO VANDERBIJL STREET, TURN LEFT AND PROCEED OVER RAILWAY LINE, TURN RIGHT INTO BRIDGES STREET, THEN PROCEED STRAIGHT TO LIBANON MINE TAXI RANK, DROP OFF AND LOAD RETURN USING SAME ROUTE BACK TO BEKKERSDAL

3) 264 RETHABILE STREET, SIMUNYE EXT 5, WESTONARIA, 1779 GREATER WESTONARIA TRANSPORT SERVICES	
5) 1 x 15 (Seating)	
Gazette Number: GPGWR283(NEW APPLICATIONS) (18 May 2017)	

7.1.) Proposed List of Routes

7.1.1.) Minibus taxi-type service

7.1.1.1. BEKKERSDAL MAIN TAXI RANK KHOMO-EA-HLABA (Origin), LIBANON MINE TAXI RANK (Destination) -GPWRDMGWTS0534(1000141001GZ00050383)FROM BEKEKRSDAL MAIN RANK, LOAD, TURN LEFT INTO KHOMO-EA-HLABA STREET, PROCEED AND TURN LEFT INTO R28, TURN RIGHT INTO VANDERBIJL STREET, TURN LEFT AND PROCEED OVER RAILWAY LINE, TURN RIGHT INTO BRIDGES STREET, THEN PROCEED

STRAIGHT TO LIBANON MINE TAXI RANK, DROP OFF AND LOAD RETURN USING SAME ROUTE BACK TO BEKKERSDAL

- 7.1.1.2. WESTONARIA MAIN TAXI RANK (DAVIES STREET) (Origin), WESTERN AREAS MINE MAIN TAXI RANK (Destination) - GPWRDMGWTS0508(1000141001GV00050381)FROM WESTONARIA DAVIES STREET RANK, LOAD, PROCEED INTO PRESIDENT STREET, PROCEED INTO VAN RIEBECK STREET, PROCEED INTO NEPTUNUS STREET, THEN TURN RIGHT INTO R28, PROCEED AND TURN LEFT INTO N12, THEN TURN RIGHT INTO A PRIVATE ROAD LEADING STRAIGHT TO WESTERN AREAS MINE TAXI RANK, DROP OFF AND LOAD AND RETURN THE SAME ROUTE.
- 7.1.1.3. BEKKERSDAL MAIN TAXI RANK KHOMO-EA-HLABA (Origin), CARLETONVILLE MAIN TAXI RANK (Destination) -GPWRDMGWTS0535(10001410000M10050385)FROM BEKKERSDAL MAIN RANK, LOAD, TURN LEFT INTO KHOMO-EA-HLABA STREET, PROCEED AND TURN LEFT INTO R28, PROCEED TILL FOUR-WAY STOP (JHB-POTCH), TURN RIGHT INTO N12 WEST, PROCEED AND TURN RIGHT INTO R501, PROCEED UNTIL FOUR-WAY STOP, TURN RIGHT INTO ADNEW STREET, PROCEED OVER RAILWAY LINE INTO AGATE STREET, PROCEED ACROSS ANNAN ROAD, PROCEED INTO ONXY AVENUE, THEN TURN LEFT INTO CARLETONVILLE TAXI RANK, DROP OFF AND LOAD AND BACK THE SAME ROUTE
- 7.1.1.4. BEKKERSDAL MAIN TAXI RANK KHOMO-EA-HLABA (Origin), ELISBURG MINE TAXI RANK (Destination) -GPWRDMGWTS0518(1000141001GW00050379)FROM BEKKERSDAL MAIN RANK INTO KHOMO-EA-HLABA STREET, LOAD; PROCEED TO R28 ROAD, TURN LEFT INTO R28, THEN PROCEED STRAIGHT AND CROSS THE FOUR WAY STOP, DROP OFF AND PICK UP, THEN TURN RIGHT INTO A ROAD WHICH PASSES HILLSHAVEN, THEN TURN LEFT INTO A ROAD LEADING TOWARD THE MINE AND TURN LEFT INTO A PRIVATE MINE ROAD LEADING TO ELISBURG MINE RANK AND RETURN THE SAME ROUTE
- 7.1.1.5. BEKKERSDAL MAIN TAXI RANK KHOMO-EA-HLABA (Origin), KLOOF MINE TAXI RANK (Destination) -GPWRDMGWTS0519(1001H51001GX00050378)FROM BEKKERSDAL MAIN RANK INTO KHOMO-EA-HLABA STREET, LOAD, TURN LEFT INTO R28, PROCEED PAST SIMUNYE SETTLEMENT INTO FOURWAY STOP, THEN TURN RIGHT INTO N12, PROCEED TILL PROTEA, DROP OFF AND LOAD ALONG THE ROAD, PROCEED TILL LIBANON PRIVATE ROAD, DROP OFF AND PICK UP ALONG THE ROAD, PROCEED AND TURN LEFT INTO GLENHARVIE PRIVATE ROAD, PROCEED AND TURN LEFT INTO BARNSKLOOF DRIVE, DROP OFF AND PICK UP NEXT TO TOTAL GARAGE, PROCEED AND DROP OFF ALONG THE ROAD TILL STOP SIGN, THEN TURN LEFT INTO WATERSKLOOF STREET, PROCEED PASSING FOUR-WAY STOP, TURN RIGHT INTO BLOMSKLOOF STREET, DROP OFF AND PICK UP AT SPAR, PROCEED AND TURN RIGHT INTO DEVILLIERS KLOOF STREET, DROP OFF AND PICK UP AT SPAR, PROCEED AND TURN RIGHT INTO DEVILLIERS KLOOF STREET, DROP OFF AND PICK UP AT SPAR, PROCEED AND TURN RIGHT INTO DEVILLIERS KLOOF STREET, DROP OFF AND PICK UP AT SPAR, PROCEED AND TURN RIGHT INTO DEVILLIERS KLOOF STREET, DROP OFF AND PICK UP AT SPAR, PROCEED AND TURN RIGHT INTO DEVILLIERS KLOOF STREET, DROP OFF AND PICK UP AT SPAR, PROCEED AND TURN RIGHT INTO DEVILLIERS KLOOF STREET, DROP OFF AND PICK UP TILL T-JUNCTION, TURN LEFT INTO PROTEA STREET, PROCEED AND DROP OFF/PICK UP TILL PINE STREET AND RETURN THE SAME ROUTE, TURN LEFT INTO GLENHARVIE/KLOOF PRIVATE ROAD, PROCEED PASS KLOOF MINE OFFICES, DROP OFF AND PICK UP ALONG THE ROAD, PROCEED TO THREE WAY STOP AND TURN LEFT INTO KLOOF MINE TAXI RANK, DROP OFF AND LOAD AND BACK THE SAME ROUTE.
- 7.1.1.6. BEKKERSDAL MAIN TAXI RANK KHOMO-EA-HLABA (Origin), POORTJIE MAIN TAXI RANK (Destination) -GPWRDMGWTS0516(1000141001H000050380)FROM BEKKERSDAL MAIN RANK KHOMO-EA-HLABA STREET, LOAD, TURN LEFT INTO R28, PROCEED PAST SIMUNYE SETTLEMENT, PROCEED PASS FOUR WAY STOP, PROCEED ALONG R28 TO ENGEN GARAGE, DROP OFF AND PICK UP, THEN PROCEED STRAIGHT ALONG A ROAD LEADING TO VEREENIGING THEN TURN LEFT INTO A ROAD LEADING TO POORTJIE TAXI RANK, DROP OFF AND LOAD AND RETURN THE SAME ROUTE.
- 7.1.1.7. BEKKERSDAL MAIN TAXI RANK KHOMO-EA-HLABA (Origin), POORTJIE MAIN TAXI RANK (Destination) -GWRDMGWTS0539(1001H51001H000050377)FROM BEKKERSDAL KHOMO-EA-HLABA TAXI RANK, LOAD, TURN LEFT INTO KHOMO-EA-HLABA STREET, PROCEED AND TURN LEFT INTO R28, PROCEED PASS FOURWAY STOP (JHB-POTCH), PROCEED ON R28 AND ENTER POORTJIE MAIN TAXI RANK, DROP OFF AND LOAD AND BACK USING SAME ROUTE TO BEKKERSDAL VIA WESTONARIA
- 7.1.1.8. BEKKERSDAL MAIN TAXI RANK KHOMO-EA-HLABA (Origin), LIBANON MINE TAXI RANK (Destination) -GPWRDMGWTS0513(1001H51001GZ00050376)FROM BEKEKRSDAL MAIN RANK, LOAD, TURN LEFT INTO KHOMO-EA-HLABA STREET, PROCEED TO R28 ROAD,TURN LEFT INTO R28, TURN RIGHT INTO VANDERBIJL STREET, TURN LEFT AND PROCEED OVER THE RAIL-WAY CROSSING,THEN TURN RIGHT AND LEFT THEN PROCEED STRAIGHT AND TURN RIGHT INTO BRIDGES STREET, PROCEED STRAIGHT TO LIBANON MINE TAXI RANK, DROP OFF AND LOAD RETURN USING SAME ROUTE BACK TO BEKKERSDAL

- 7.1.1.9. BEKKERSDAL MAIN TAXI RANK KHOMO-EA-HLABA (Origin), VENTERSPOST AND TOWNSHIP PICK UP POINT NEXT TO POST OFFICE (Destination) - GPWRDMGWTS0532(1000141001H100050387)FROM BEKKERSDAL MAIN RANK, LOAD, TURN LEFT INTO KHOMO-EA-HLABA STREET, PROCEED STRAIGHT AND PASS THE R28, TURN RIGHT INTO A ROAD LEADING TO VENTERSPOST, PROCEED AND DROP OFF AT STOP SIGN, TURN RIGHT INTO VENTERSPOST PRIVATE ROAD, PROCEED AND ENTER VENTERSPOST TOWNSHIP TEMPORARY TAXI RANK NEXT TO POST OFFICE, DROP OFF AND LOAD. RETURN BACK THE SAME ROUTE
- 7.1.1.1 BEKKERSDAL MAIN TAXI RANK KHOMO-EA-HLABA (Origin), LEEUDOORN MINE TAXI RANK (Destination) -GPWRDMGWTS0533(1000141001GY00050382)FROM BEKKERSDAL MAIN RANK, LOAD, TURN LEFT INTO KHOMO-EA-HLABA STREET, PROCEED AND TURN LEFT INTO R28, THEN TURN RIGHT INTO N12, TURN LEFT INTO PRIVATE ROAD PASSING GLENHARVIE, THEN TURN RIGHT INTO LEEUDORN MINE TAXI RANK, DROP OFF AND LOAD. AND RETURN SAME ROUTE
- 7.1.1.1 BEKKERSDAL MAIN TAXI RANK KHOMO-EA-HLABA (Origin), KLOOF MINE TAXI RANK (Destination) -GWRDMGWTS0536(1000141001GX00050384)FROM BEKKERSDAL MAIN RANK, LOAD, TURN LEFT INTO KHOMO-EA-HLABA STREET, PROCEED AND TURN LEFT INTO R28, TURN RIGHT INTO N12, THEN TURN LEFT INTO ROAD PASSING GLENHARVIE, THEN TURN LEFT INTO PRIVATE ROAD LEADING STRAIGHT TO KLOOF MINE TAXI RANK, DROP OFF AND LOAD AND RETURN BACK SAME ROUTE
- 7.1.1.1 BEKKERSDAL MAIN TAXI RANK KHOMO-EA-HLABA (Origin), COOKE 1, 2,3 & DOORNKOP MINE TAXI RANK (Destination) - GPWRDMGWTS0530(1000141001HA10050389)FROM BEKKERSDAL MAIN RANK, LOAD, TURN LEFT INTO KHOMO-EA-HLABA STREET, TURN LEFT INTO PANYA-PANYA STREET, THEN PROCEED TOWARDS THE NORTH-WEST, EXIT INTO THE ROAD BETWEEN R28 & R559, THEN TURN RIGHT INTO COOKE 2 MINE RANK, DROP OFF AND LOAD, PROCEED TO COOKE 3 MINE RANK, DROP OFF AND LOAD,PROCEED TO COOKE 1 MINE RANK, DROP OFF AND LOAD,RETURN BACK TO R559, PROCEED AND TURN LEFT INTO R558, PROCEED AND RETURN THE SAME ROUTE TO BEKKERSDAL
- 7.1.1.1 BEKKERSDAL MAIN TAXI RANK KHOMO-EA-HLABA (Origin), ELISBURG MINE TAXI RANK (Destination) -GPWRDMGWTS0537(1000141001GW00050386)FROM BEKKERSDAL MAIN RANK, LOAD, TURN LEFT INTO KHOMO-EA-HLABA STREET, PROCEED AND TURN LEFT INTO R28,TURN RIGHT INTO N12, PROCEED STRAIGHT UNTIL TURNING RIGHT INTO ROAD PASSING HILLSHAVEN, TURN LEFT INTO ROAD LEADING TO ELISBURG MINE TAXI RANK, DROP OFF AND LOAD AND RETURN BACK TO BEKKERSDAL PASS WESTONARIA
- 7.1.1.1 BEKKERSDAL MAIN TAXI RANK KHOMO-EA-HLABA (Origin), LERATON HOSPITAL TAXI RANK (Destination) -GPWRDMGWTS0531(1000141001H910050388)FROM BEKKERSDAL MAIN RANK, LOAD, TURN LEFT INTO KHOMO-EA-HLABA STREET, TURN LEFT INTO PANYA-PANYA STREET, PROCEED TO THE NORTH WEST EXIT, TURN RIGHT INTO THE ROAD BETWEEN R28 & R558, THEN STRAIGHT AND TURN LEFT INTO R559. THEN STRAIGHT AND PASS A FOURWAY STOP, AND LEFT INTO LERATONG HOSPITAL MAIN TAXI RANK, DROP OFF AND LOAD. AND RETURN SAME ROUTE
- 7.1.1.1 BEKKERSDAL MAIN TAXI RANK KHOMO-EA-HLABA (Origin), WESTERN AREAS MINE MAIN TAXI RANK (Destination) - GPWRDMGWTS0517(1000141001GV00050391)FROM BEKKERSDAL MAIN RANK KHOMO-EA-HLABA STREET, LOAD, TURN LEFT INTO R28 PROCEED, PROCEED PAST SIMUNYE SETTLEMENT, PROCEED TO FOUR WAY STOP, DROP OFF AND LOAD THEN TURN LEFT INTO N12, THEN TURN RIGHT INTO A PRIVATE ROAD LEADING STRAIGHT TO WESTERN AREAS MINE TAXI RANK, DROP OFF AND LOAD AND RETURN THE SAME ROUTE
- 7.1.1.1 BEKKERSDAL MAIN TAXI RANK KHOMO-EA-HLABA (Origin), CARLETONVILLE MAIN TAXI RANK (Destination) -GPWRDMGWTS0529(10001410000M10050393)FROM BEKKERSDAL TAXI RANK ON KHOMO-EA-HLABA STREET, LOAD, TURN LEFT INTO R28, PROCEED PAST SIMUNYE SETTLEMENT UNTIL FOURWAY STOP (JOHANNESBURG-POTCHEFSTROOM). TURN RIGHT INTO N12 WEST, PROCEED AND TURN RIGHT INTO R501, PROCEED TO COROBRICK, DROP OFF, PROCEED TO EAST-DRIEFONTEIN ROAD, DROP OFF, PROCEED TO WEST-DRIEFONTEIN ROAD, DROP OFF, PROCEED TO FOURWAY STOP, TURN RIGHT INTO AGNEW ROAD, PROCEED OVER RAILWAY LINE INTO AGATE STREET, PROCEED PASS ANNAN ROAD, THEN TURN INTO ONXY AVENUE, AND THEN TURN LEFT INTO CARLETONVILLE TAXI RANK, DROP OFF AND LOAD AND BACK THE SAME ROUTE
- 7.1.1.1 BEKKERSDAL MAIN TAXI RANK KHOMO-EA-HLABA (Origin), LENASIA & BARA MAIN TAXI RANK (STATRADE ROUTE MALL) (Destination) GPWRDMGWTS0521(1000141001H200050390)FROM BEKKERSDAL MAIN RANK, RIGHT INTO KHOMO-EA-HLABA STREET, LOAD, THEN TURN LEFT INTO R28, THEN TURN LEFT INTO N12

LEADING TO JOHANNESBURG, THEN TURN RIGHT INTO R558 LEADING TO LENASIA, THEN TURN LEFT AND PROCEED OVER THE RAILWAY CROSSING, PROCEED TO MAIN RANK TRADE ROUTE MALL, DROP OFF, THEN BACK TO N12 LEADING TO JOHANNESBURG, THEN TURN LEFT INTO OLD POTCHEFSTROOM ROAD, STRAIGHT, PASS PROTEA GARDENS MALL, DROP OFF, PROCEED TO MOROKA POLICE STATION, DROP OFF ALONG THE ROAD, PROCEED TO PIMVILLE, DROP OFF, PROCEED TO BARAGWANATH TAXI RANK, DROP OFF AND LOAD AND RETURN THE SAME ROUTE.

7.1.1.1 BEKKERSDAL MAIN TAXI RANK KHOMO-EA-HLABA (Origin), WESTONARIA MAIN TAXI RANK (EDWARD STREET) (Destination) - GPWRDMGWTS0505(1000141001GU00050392)FROM BEKKERSDAL MAIN TAXI RANK, LOAD, TURN RIGHT INTO KHOMO-EA-HLABA STREET, PROCEED AND TURN LEFT INTO R28, PROCEED AND TURN RIGHT INTO VAN DER BEIJL STREET. DROP OFF AND PICK UP, PROCEED TO GRINAKER, DROP OFF AND PICK UP, THEN TURN LEFT TO RAILWAY CROSSING, THEN TURN RIGHT INTO INDUSTRIAL AREA INTO DARFCALL STREET, PROCEED AND TURN LEFT INTO EDWARD AVENUE, PROCEED AND TURN RIGHT INTO THE WESTONARIA EDWARD STREET TAXI RANK. DROP OFF AND LOAD.

RETURN THE SAM EROUTE

ALTERNATIVELY: FROM R28, DROP OFF AT REAKAGA ROAD, PROCEED AND TURN BACK INTO EDWARD STREET, PROCEED ON EDWARD AND DROP OFF ALONG THE ROAD, PROCEED UNTIL YOU EBTER THE WESTONARION EDWARD STREET TAXI RANK

RETURN: TURN RIGHT INTO FORBES STREET, TURN LEFT INTO BOTHA STREET, TURN RIGHT INTO EDWARD STREET, AND PROCEED THROUGH THE SAME ROUTE TO BEKKERSDAL MAIN TAXI RANK.

- 7.1.1.1 BEKKERSDAL MAIN TAXI RANK KHOMO-EA-HLABA (Origin), JOHANNESBURG WANDERES MAIN RANK (Destination) - GPWRDMGWTS0524(1000141001H600050394)FROM BEKKERSDAL TAXI RANK, LOAD, PROCEED INTO KHOMO-EA-HLABA STREET, PROCEED PASS BEKKERSDAL WEST CLINIC UNTIL STOP SIGN, TURN RIGHT INTO R28. AT THE FOUR-WAY STOP, TURN LEFT INTO N12, PROCEED PASS ZUURBEKOM GARAGE, DROP OFF AND PICK UP, PROCEED TO LENZ N12 ROBOT, DROP OFF ALONG THE ROAD, PROCEED PASS THE SOWETO TURN-OFF, PROCEED ON N12, TURN LEFT INTO M2 EAST AND THEN TURN INTO RISSIK STREET. TURN RIGHT INTO BREE STREET AND THEN TURN LEFT INTO WANDERERS STREET, PROCEED AND ENTER WANDERES TAXI RANK. DROP OFF AND LOAD AND BACK THE SAME ROUTE.
- 7.1.1.2 BEKKERSDAL MAIN TAXI RANK KHOMO-EA-HLABA (Origin), MACHAENENG TAXI RANK (Destination) -GPWRDMGWTS0547(1000141001H800050395)FROM BEKKERSDAL TAXI RANK, LOAD, TURN LEFT INTO KHOMO-EA-HLABA STREET, PROCEED AND TURN LEFT INTO R28 TO VEREENIGING, PROCEED AND PASS THE JHB-POTCH FOUR-WAY STOP. PROCEED ON R28 AND TURN LEFT INTO GOLDEN HIGHWAY, AND TURN RIGHT INTO EVATON. COLLECT HAWKERS FROM THE FOLLOWING ADDRESS – 293 AVENDAL RD, 276 BATES ROAD, 293 WEST ROAD, 380 AVONDAL ROAD, 277 AVONDAL RD BACK THE SAME ROUTE
- 7.1.1.2 WESTONARIA MAIN TAXI RANK (FORGES STREET) (Origin), RANDFONTEIN STATION MAIN TAXI RANK (Destination) - GPWRDMGWTS0501(1001GT1001G110050397)FROM WESTONARIA FORBES STREET MAIN TAXI RANK, LOAD, PROCEED INTO FORBES STREET, PROCEED INTO BOTHA STREET, PROCEED TO EDWARD STREET, PROCEED INTO R28, DROP-OFF AND LOAD NEXT TO SEGAETSHO ROAD, PROCEED TO NGQONYELA STREET, DROP -OFF AND PICK UP, PROCEED TO FOUR WAYS STOP, DROP OFF, PROCEED TO RANDFONTEIN MAIN REEF ROAD AND THEN TURN LEFT INTO TWEEDE STREET, TURN RIGHT INTO VILLAGE STREET, DROP OFF, PROCEED TO SUTHERLAND STREET, TURN RIGHT INTO RANDFONTEIN STATION MAIN TAXI RANK, DROP OFF AND LOAD. RETURN THE SAME ROUTE
- 7.1.1.2 BEKKERSDAL MAIN TAXI RANK KHOMO-EA-HLABA (Origin), RANDFONTEIN STATION MAIN TAXI RANK (Destination) - GPWRDMGWTS0525(1000141001G110050398)FROM KHOMO-EA-HLABA STREET, LOAD, TURN RIGHT INTO R28 TO RANDFONTEIN, PROCEED TO PELZVALLEY ROAD, DROP OFF AND PICK UP ALONG THE ROAD, PROCEED TO SEGAETSHO ROAD, DROP OFF AND PICK UP, PROCEED TO NGQONYELA STREET, DROP OFF AND PICK UP, PROCEED TO FOUR WAY STOP, DROP OFF, PROCEED TO RANDFONTEIN MAIN REEF ROAD, TURN LEFT INTO TWEEDE STREET, AND TURN RIGHT INTO VILLAGE STREET, DROP OFF, PROCEED TO SUTHERLAND STREET, TURN LEFT AND ENTER RANDFONTEIN STATION MAIN TAXI RANK, DROP OFF AND LOAD AND RETURN SAME ROUTE.
- 7.1.1.2 WESTONARIA MAIN TAXI RANK (DAVIES STREET) (Origin), LEEUDOORN MINE TAXI RANK (Destination) -GPWRDMGWTS0512(1000VO1001GY00050399)FROM WESTONARIA DAVIES STREET MAIN RANK, LOAD, TURN LEFT INTO PRESIDENT STEIN STREET, PROCEED AND TURN RIGHT INTO VAN BIEBEEK STREET, TURN RIGHT INTO JAN BLIGNAUT ROAD, PROCEED AND JOIN N12 LEADING TO POTCEFSTROOM, THEN TURN LEFT INTO A PRIVATE ROAD, DROP OFF AND LOAD, PROCEED PASS GLENHARVIE, THEN TURN RIGHT INTO A PRIVATE ROAD LEADING TO LEEUDORN MINE TAXI RANK, DROP OFF AND LOAD AND RETURN THE SAME ROUTE

- 7.1.1.2 WESTONARIA MAIN TAXI RANK (DAVIES STREET) (Origin), POORTJIE MAIN TAXI RANK (Destination) -GPWRDMGWTS0515(1000VO1001H000050400)FROM WESTONARIA DAVIES STREET RANK, LOAD, PROCEED INTO PRESIDENT STREET, PROCEED INTO NEPTUNUS STREET, THEN TURN RIGHT INTO R28, PROCEED PASS FOUR WAY STOP, ALONG R28 DROP OFF, PROCEED TO ENGEN GARAGE DROP OFF AND PICK UP, PROCEED TO JACHFONTEIN, DROP OFF AND PICK UP, PROCEED AND TURN LEFT INTO A ROAD LEADING TO POORTJIE MAIN RANK, DROP OFF AND LOAD AND RETURN THE SAME ROUTE
- 7.1.1.2 BEKKERSDAL MAIN TAXI RANK KHOMO-EA-HLABA (Origin), WESTERN AREAS MINE MAIN TAXI RANK (Destination) - GPWRDMGWTS0538(1000VO1001GV00050401)FROM BEKKERSDAL MAIN TAXI RANK, LOAD, TURN LEFT INTO KHOMO-EA-HLABA STREET, TURN LEFT INTO R28, PROCEED PAST SIMUNYE SETTLEMENT, TURN LEFT INTO N12, THEN TURN RIGHT INTO PRIVATE ROAD LEADING TO WESTERN AREAS MINE TAXI RANK, DROP OFF AND LOAD. AND RETURN THE SAME ROUTE
- 7.1.1.2 WESTONARIA MAIN TAXI RANK (DAVIES STREET) (Origin), ELISBURG MINE TAXI RANK (Destination) -GPWRDMGWTS0509(1000VO1001GW00050402)FROM WESTONARIA DAVIES STREET RANK, LOAD, PROCEED INTO PRESIDENT STREET, PROCEED INTO VAN RIEBEECK STREET, PROCEED INTO NEPTUNUS STREET, THEN TURN RIGHT INTO R28, PROCEED PASS FOUR WAY STOP, DROP OFF AND PICK UP ALONG R28, PROCEED INTO R28 ROAD LEADING TO VEREENIGING, THEN TURN RIGHT INTO A PRIVATE ROAD PASSING HILLSHAVEN, DROP OFF AND PICK UP, THEN PROCEED INTO D1520 ROAD, TURN LEFT INTO A PRIVATE ROAD LEADING TO ELISBURG MINE TAXI RANK. DROP OFF AND LOAD AND RETURN THE SAME ROUTE.
- 7.1.1.2 WESTONARIA MAIN TAXI RANK (DAVIES STREET) (Origin), LENASIA & BARA STATION MAIN TAXI RANK (TRADE ROUTE MALL) (Destination) GPWRDMGWTS0522(1000VO1001H300050403)FROM WESTONARIA DAVIES STREET RANK, LOAD, PROCEED INTO PRESIDENT STREET, PROCEED INTO VAN RIEBEECK STREET, PROCEED INTO NEPUTUNUS STREET, TURN RIGHT INTO R28, THEN LEFT INTO N12, PROCEED TO ZUURBEKOM GARAGE, DROP OFF AND LOAD, PROCEED INTO R558, LEADING TO LENASIA, PROCEED OVER THE RAILWAY CROSSING, PROCEED TO TRADE ROUTE MALL MAIN RANK, DROP OFF BACK, RETURN BACK TO N12 LEADING TO JOHANNESBURG, THEN TURN LEFT INTO OLD POTCHEFSTROOM ROAD, PROCEED TO PROTEA GARDEN MALL, DROP OFF, PROCEED TO MOROKA POLICE STATION, DROP OFF ALONG THE ROAD, PROCEED TO PIMVILLE, DROP OFF ALONG THE ROAD , PROCEED TO BARAGWANATH TAXI RANK, DROP OFF AND LOAD.

AND RETURN THE SAME ROUTE

- 7.1.1.2 WESTONARIA MAIN TAXI RANK (DAVIES STREET) (Origin), KLOOF MINE TAXI RANK (Destination) -GPWRDMGWTS0510(1000VO1001GX00050404)FROM WESTONARIA DAVIES STREET TAXI RANK, LOAD, TURN LEFT INTO PRESIDENT STYN STREET, TURN RIGHT INTO VAN RIEBEECK STREET, TURN RIGHT INTO JAN BLIGNAUT STREET, THEN TURN RIGHT INTO N12 LEADING TO POTCHEFSTROOM, THEN TURN LEFT INTO A PRIVATE ROAD, DROP OFF AND PICK UP, TURN LEFT INTO BURNSKLOOF DRIVE, DROP OFF NEXT TO TOTAL GARAGE, PROCEED AND TURN LEFT INTO WATERKLOOF STREET, PROCEED PASS FOURWAY STOP, TURN RIGHT INTO BLOMSKLOOF DRIVE, PROCEED AND DROP OFF AND PICK UP AT SPAR, PROCEED AND TURN RIGHT INTO DE VILLIERSKLOOF STREET, DROP OFF, PROCEED AND TURN LEFT INTO PROTEA AVENUE, DROP OFF, TURN BACK AT PINE STREET AND RETURN ALONG PROTEA AVENUE, TURN LEFT INTO GLENHARVIE ROAD, PROCEED PASS KLOOF MINE MAIN OFFICES, PROCEED AND TURN LEFT INTO THE KLOOF OLD POST OFFICES, PROCEED AND TURN RIGHT INTO THE MINE MAIN GATE, PROCEED INTO THE MINE TAXI RANK, DROP OFF AND LOAD.RETURN THE SAME ROUTE
- 7.1.1.2 WESTONARIA MAIN TAXI RANK (EDWARD STREET) (Origin), COOKE 3 MINE TAXI RANK (Destination) -GPWRDMGWTS0527(1001GU1001HB10050405)FROM WESTONARIA EDWARD STREET MAIN TAXI RANK, LOAD, TURN RIGHT FORBES STREET, PROCEED AND TURN LEFT INTO VAN REEBIEK STREET, TURN LEFT INTO NEPTUNUS STREET, TURN RIGHT INTO R28, TURN LEFT INTO N12, PROCEED PASS SIMUNYE EXT 4, TURN LEFT INTO COOK SECTION PRIVATE RD, PROCEED ACROSS RAILWAY LINE, PROCEED AND ENTER COOK 3 MINE TAXI RANK, DROP OFF AND LOAD. RETURN THE SAME ROUTE
- 7.1.1.3 WESTONARIA MAIN TAXI RANK (DAVIES STREET) (Origin), VENTERSPOST AND TOWNSHIP PICK UP POINT NEXT TO POST OFFICE (Destination) - GPWRDMGWTS0520(1001GU1001H100050406)FROM WESTONARIA FORBES RANK, LOAD, TURN LEFT INTO FORBES STREET, THEN LEFT INTO CONDRINGTON STREET, THEN RIGHT OVER THE RAILWAY CROSSING, PROCEED AND TURN LEFT INTO VANDERBIJL STREET, PROCEED STRAIGHT TO VENTERPOST MINE, DROP OFF AND LOAD, THEN PROCEED TO VENTERPOST TOWNSHIP, DROP OFF AND LOAD. AND RETURN THE SAME ROUTE.

- 7.1.1.3 WESTONARIA MAIN TAXI RANK (DAVIES STREET) (Origin), RANDFONTEIN STATION MAIN TAXI RANK (Destination) - GPWRDMGWTS0526(1001GT1001G110050407)FROM FORBES STREET TAXI RANK, LOAD, PROCEED INTO FORBES STREET, PROCEED INTO BOTHA STREET, PROCEED UP TO EDWARDS STREET, TURN RIGHT INTO R28, PROCEED TO PEZVALLEY ROAD, DROP OFF, PROCEED TO SEGAETSHO ROAD DROP OFF, PROCEED TO NGQONYELA STREET, DROP OFF, PROCEED TO FOUR-WAY STOP, DROP OFF, PROCEED TO MAIN REEF ROAD IN RANDFONTEIN, TURN LEFT INTO TWEEDE STREET, TURN RIGHT INTO VILLAGE STREET, DROP OFF, PROCEED TO SUTHERLAND STREET, TURN LEFT INTO RANDFONTEIN STATION TAXI RANK, DROP OFF AND LOAD AND RETURN THE SAME ROUTE.
- 7.1.1.3 BEKKERSDAL MAIN TAXI RANK KHOMO-EA-HLABA (Origin), LEEUDOORN MINE TAXI RANK (Destination) -GPWRDMGWTS0511(1001H51001GY00051613)FROM BEKKERSDAL MAIN TAXI RANK, LOAD, TURN RIGHT INTO KHOMO-EA-HLABA STREET, PROCEED TO R28 ROAD, TURN LEFT INTO R28, THEN TURN RIGHT INTO N12, LEADING TO POTCHEFSTROOM, THEN TURN LEFT INTO A PRIVATE ROAD, DROP OFF AND LOAD, PROCEED PASS GLENHARVIE, THEN TURN RIGHT INTO A PRIVATE ROAD LEADING TO LEEUDORN MINE TAXI RANK DROP OFF AND LOAD AND RETURN THE SAME ROUTE.
- 7.1.1.3 WESTONARIA MAIN TAXI RANK (DAVIES STREET) (Origin), LIBANON MINE TAXI RANK (Destination) -GPWRDMGWTS0514(1000VO1001GZ00051614)FROM WESTONARIA DAVIES STREET TAXI RANK, LOAD, TURN LEFT INTO PRESIDENT STYN STREET, TURN RIGHT INTO BOTHA STREET WHICH JOINS BRIDGES STREET, THEN PROCEED STRAIGHT TO LIBANON MINE TAXI RANK. DROP OFF AND LOAD. AND RETURN THE SAME ROUTE
- 7.1.1.3 WESTONARIA MAIN TAXI RANK (DAVIES STREET) (Origin), CARLETONVILLE MAIN TAXI RANK (Destination) -GPWRDMGWTS0528(1000VO10000M10051617)FROM DAVIES STREET TAXI RANK, LOAD, PROCEED INTO ALLEN STREET, TURN RIGHT INTO BOTHA STREET, TURN LEFT INTO LIBANON GOLD MINE PRIVATE ROAD, THEN TURN RIGHT INTO N12 (JOHANNESBURG-POTCHEFSTROOM ROAD), THEN TURN RIGHT INTO R501, PROCEED PASS COROBRICK, DROP OFF, PROCEED TO EAST-DRIEFONTEIN ROAD, DROP OFF, PROCEED TO WEST-DRIEFONTEIN ROAD, DROP OFF, PROCEED TO FOUR WAY STOP, TURN INTO AGNEW STREET, PROCEED OVER RAILWAY LINE INTO AGATE STREET,PROCEED PASS ANNAN ROAD, THEN TURN INTO ONYX AVENUE, THEN TURN LEFT INTO CARLETONVILLE TAXI RANK, DROP OFF AND LOAD. AND BACK SAME ROUTE.

1) AOGPGP0121932 2) S MA(6	CHAVA 8909171267085	,		T 7, KAGISO, WEST RAND, 1864 TONARIA TRANSPORT SERVICES
 4) not available New OL 6) 		,	t 15 (Seating) te Number:	GPGWR283(NEW APPLICATIONS) (18 May 2017)

- 7.1.) Proposed List of Routes
- 7.1.1.) Minibus taxi-type service
- 7.1.1.1. BEKKERSDAL MAIN TAXI RANK KHOMO-EA-HLABA (Origin), JOHANNESBURG WANDERES MAIN RANK (Destination) - GPWRDMGWTS0524(1000141001H600050394)FROM BEKKERSDAL TAXI RANK, LOAD, PROCEED INTO KHOMO-EA-HLABA STREET, PROCEED PASS BEKKERSDAL WEST CLINIC UNTIL STOP SIGN, TURN RIGHT INTO R28. AT THE FOUR-WAY STOP, TURN LEFT INTO N12, PROCEED PASS ZUURBEKOM GARAGE, DROP OFF AND PICK UP, PROCEED TO LENZ N12 ROBOT, DROP OFF ALONG THE ROAD, PROCEED PASS THE SOWETO TURN-OFF, PROCEED ON N12, TURN LEFT INTO M2 EAST AND THEN TURN INTO RISSIK STREET. TURN RIGHT INTO BREE STREET AND THEN TURN LEFT INTO WANDERERS STREET, PROCEED AND ENTER WANDERES TAXI RANK. DROP OFF AND LOAD AND BACK THE SAME ROUTE.
- 7.1.1.2. BEKKERSDAL MAIN TAXI RANK KHOMO-EA-HLABA (Origin), CARLETONVILLE MAIN TAXI RANK (Destination) -GPWRDMGWTS0529(10001410000M10050393)FROM BEKKERSDAL TAXI RANK ON KHOMO-EA-HLABA STREET, LOAD, TURN LEFT INTO R28, PROCEED PAST SIMUNYE SETTLEMENT UNTIL FOURWAY STOP (JOHANNESBURG-POTCHEFSTROOM). TURN RIGHT INTO N12 WEST, PROCEED AND TURN RIGHT INTO R501, PROCEED TO COROBRICK, DROP OFF, PROCEED TO EAST-DRIEFONTEIN ROAD, DROP OFF, PROCEED TO WEST-DRIEFONTEIN ROAD, DROP OFF, PROCEED TO FOURWAY STOP, TURN RIGHT INTO AGNEW ROAD, PROCEED OVER RAILWAY LINE INTO AGATE STREET, PROCEED PASS ANNAN ROAD, THEN TURN INTO ONXY AVENUE, AND THEN TURN LEFT INTO CARLETONVILLE TAXI RANK, DROP OFF AND LOAD AND BACK THE SAME ROUTE
- 7.1.1.3. BEKKERSDAL MAIN TAXI RANK KHOMO-EA-HLABA (Origin), WESTERN AREAS MINE MAIN TAXI RANK (Destination) - GPWRDMGWTS0517(1000141001GV00050391)FROM BEKKERSDAL MAIN RANK KHOMO-EA-HLABA STREET, LOAD,TURN LEFT INTO R28 PROCEED, PROCEED PAST SIMUNYE SETTLEMENT, PROCEED TO FOUR WAY STOP, DROP OFF AND LOAD THEN TURN LEFT INTO N12, THEN TURN RIGHT INTO A PRIVATE ROAD

LEADING STRAIGHT TO WESTERN AREAS MINE TAXI RANK, DROP OFF AND LOAD AND RETURN THE SAME ROUTE

7.1.1.4. BEKKERSDAL MAIN TAXI RANK KHOMO-EA-HLABA (Origin), WESTONARIA MAIN TAXI RANK (EDWARD STREET) (Destination) - GPWRDMGWTS0505(1000141001GU00050392)FROM BEKKERSDAL MAIN TAXI RANK, LOAD, TURN RIGHT INTO KHOMO-EA-HLABA STREET, PROCEED AND TURN LEFT INTO R28, PROCEED AND TURN RIGHT INTO VAN DER BEIJL STREET. DROP OFF AND PICK UP, PROCEED TO GRINAKER, DROP OFF AND PICK UP, THEN TURN LEFT TO RAILWAY CROSSING, THEN TURN RIGHT INTO INDUSTRIAL AREA INTO DARFCALL STREET, PROCEED AND TURN LEFT INTO EDWARD AVENUE, PROCEED AND TURN RIGHT INTO THE WESTONARIA EDWARD STREET TAXI RANK. DROP OFF AND LOAD.

RETURN THE SAM EROUTE

ALTERNATIVELY: FROM R28, DROP OFF AT REAKAGA ROAD, PROCEED AND TURN BACK INTO EDWARD STREET, PROCEED ON EDWARD AND DROP OFF ALONG THE ROAD, PROCEED UNTIL YOU EBTER THE WESTONARION EDWARD STREET TAXI RANK

RETURN: TURN RIGHT INTO FORBES STREET, TURN LEFT INTO BOTHA STREET, TURN RIGHT INTO EDWARD STREET, AND PROCEED THROUGH THE SAME ROUTE TO BEKKERSDAL MAIN TAXI RANK.

- 7.1.1.5. BEKKERSDAL MAIN TAXI RANK KHOMO-EA-HLABA (Origin), LENASIA & BARA MAIN TAXI RANK (STATRADE ROUTE MALL) (Destination) - GPWRDMGWTS0521(1000141001H200050390)FROM BEKKERSDAL MAIN RANK, RIGHT INTO KHOMO-EA-HLABA STREET, LOAD, THEN TURN LEFT INTO R28, THEN TURN LEFT INTO N12 LEADING TO JOHANNESBURG, THEN TURN RIGHT INTO R558 LEADING TO LENASIA, THEN TURN LEFT AND PROCEED OVER THE RAILWAY CROSSING, PROCEED TO MAIN RANK TRADE ROUTE MALL, DROP OFF, THEN BACK TO N12 LEADING TO JOHANNESBURG, THEN TURN LEFT INTO OLD POTCHEFSTROOM ROAD, STRAIGHT, PASS PROTEA GARDENS MALL, DROP OFF, PROCEED TO MOROKA POLICE STATION, DROP OFF ALONG THE ROAD, PROCEED TO PIMVILLE, DROP OFF, PROCEED TO BARAGWANATH TAXI RANK, DROP OFF AND LOAD AND RETURN THE SAME ROUTE.
- 7.1.1.6. BEKKERSDAL MAIN TAXI RANK KHOMO-EA-HLABA (Origin), LERATON HOSPITAL TAXI RANK (Destination) -GPWRDMGWTS0531(1000141001H910050388)FROM BEKKERSDAL MAIN RANK, LOAD, TURN LEFT INTO KHOMO-EA-HLABA STREET, TURN LEFT INTO PANYA-PANYA STREET, PROCEED TO THE NORTH WEST EXIT, TURN RIGHT INTO THE ROAD BETWEEN R28 & R558, THEN STRAIGHT AND TURN LEFT INTO R559. THEN STRAIGHT AND PASS A FOURWAY STOP, AND LEFT INTO LERATONG HOSPITAL MAIN TAXI RANK, DROP OFF AND LOAD.

AND RETURN SAME ROUTE

- 7.1.1.7. BEKKERSDAL MAIN TAXI RANK KHOMO-EA-HLABA (Origin), COOKE 1, 2,3 & DOORNKOP MINE TAXI RANK (Destination) - GPWRDMGWTS0530(1000141001HA10050389)FROM BEKKERSDAL MAIN RANK, LOAD, TURN LEFT INTO KHOMO-EA-HLABA STREET, TURN LEFT INTO PANYA-PANYA STREET, THEN PROCEED TOWARDS THE NORTH-WEST, EXIT INTO THE ROAD BETWEEN R28 & R559, THEN TURN RIGHT INTO COOKE 2 MINE RANK, DROP OFF AND LOAD, PROCEED TO COOKE 3 MINE RANK, DROP OFF AND LOAD,PROCEED TO COOKE 1 MINE RANK, DROP OFF AND LOAD,RETURN BACK TO R559, PROCEED AND TURN LEFT INTO R558, PROCEED AND RETURN THE SAME ROUTE TO BEKKERSDAL
- 7.1.1.8. BEKKERSDAL MAIN TAXI RANK KHOMO-EA-HLABA (Origin), ELISBURG MINE TAXI RANK (Destination) -GPWRDMGWTS0537(1000141001GW00050386)FROM BEKKERSDAL MAIN RANK, LOAD, TURN LEFT INTO KHOMO-EA-HLABA STREET, PROCEED AND TURN LEFT INTO R28,TURN RIGHT INTO N12, PROCEED STRAIGHT UNTIL TURNING RIGHT INTO ROAD PASSING HILLSHAVEN, TURN LEFT INTO ROAD LEADING TO ELISBURG MINE TAXI RANK, DROP OFF AND LOAD AND RETURN BACK TO BEKKERSDAL PASS WESTONARIA
- 7.1.1.9. BEKKERSDAL MAIN TAXI RANK KHOMO-EA-HLABA (Origin), VENTERSPOST AND TOWNSHIP PICK UP POINT NEXT TO POST OFFICE (Destination) - GPWRDMGWTS0532(1000141001H100050387)FROM BEKKERSDAL MAIN RANK, LOAD, TURN LEFT INTO KHOMO-EA-HLABA STREET, PROCEED STRAIGHT AND PASS THE R28, TURN RIGHT INTO A ROAD LEADING TO VENTERSPOST, PROCEED AND DROP OFF AT STOP SIGN, TURN RIGHT INTO VENTERSPOST PRIVATE ROAD, PROCEED AND ENTER VENTERSPOST TOWNSHIP TEMPORARY TAXI RANK NEXT TO POST OFFICE, DROP OFF AND LOAD. RETURN BACK THE SAME ROUTE
- 7.1.1.1 BEKKERSDAL MAIN TAXI RANK KHOMO-EA-HLABA (Origin), MACHAENENG TAXI RANK (Destination) -GPWRDMGWTS0547(1000141001H800050395)FROM BEKKERSDAL TAXI RANK, LOAD, TURN LEFT INTO KHOMO-EA-HLABA STREET, PROCEED AND TURN LEFT INTO R28 TO VEREENIGING, PROCEED AND PASS THE JHB-POTCH FOUR-WAY STOP. PROCEED ON R28 AND TURN LEFT INTO GOLDEN HIGHWAY, AND TURN RIGHT INTO EVATON. COLLECT HAWKERS FROM THE FOLLOWING ADDRESS – 293 AVENDAL RD, 276 BATES ROAD,

293 WEST ROAD, 380 AVONDAL ROAD, 277 AVONDAL RD BACK THE SAME ROUTE

- 7.1.1.1 WESTONARIA MAIN TAXI RANK (FORGES STREET) (Origin), RANDFONTEIN STATION MAIN TAXI RANK (Destination) - GPWRDMGWTS0501(1001GT1001G110050397)FROM WESTONARIA FORBES STREET MAIN TAXI RANK, LOAD, PROCEED INTO FORBES STREET, PROCEED INTO BOTHA STREET, PROCEED TO EDWARD STREET, PROCEED INTO R28, DROP-OFF AND LOAD NEXT TO SEGAETSHO ROAD, PROCEED TO NGQONYELA STREET, DROP -OFF AND PICK UP, PROCEED TO FOUR WAYS STOP, DROP OFF, PROCEED TO RANDFONTEIN MAIN REEF ROAD AND THEN TURN LEFT INTO TWEEDE STREET, TURN RIGHT INTO VILLAGE STREET, DROP OFF, PROCEED TO SUTHERLAND STREET, TURN RIGHT INTO RANDFONTEIN STATION MAIN TAXI RANK, DROP OFF AND LOAD. RETURN THE SAME ROUTE
- 7.1.1.1 BEKKERSDAL MAIN TAXI RANK KHOMO-EA-HLABA (Origin), RANDFONTEIN STATION MAIN TAXI RANK (Destination) - GPWRDMGWTS0525(1000141001G110050398)FROM KHOMO-EA-HLABA STREET, LOAD, TURN RIGHT INTO R28 TO RANDFONTEIN, PROCEED TO PELZVALLEY ROAD, DROP OFF AND PICK UP ALONG THE ROAD, PROCEED TO SEGAETSHO ROAD, DROP OFF AND PICK UP, PROCEED TO NGQONYELA STREET, DROP OFF AND PICK UP, PROCEED TO FOUR WAY STOP, DROP OFF, PROCEED TO RANDFONTEIN MAIN REEF ROAD, TURN LEFT INTO TWEEDE STREET, AND TURN RIGHT INTO VILLAGE STREET, DROP OFF, PROCEED TO SUTHERLAND STREET, TURN LEFT AND ENTER RANDFONTEIN STATION MAIN TAXI RANK, DROP OFF AND LOAD AND RETURN SAME ROUTE.
- 7.1.1.1 WESTONARIA MAIN TAXI RANK (DAVIES STREET) (Origin), LEEUDOORN MINE TAXI RANK (Destination) -GPWRDMGWTS0512(1000VO1001GY00050399)FROM WESTONARIA DAVIES STREET MAIN RANK, LOAD, TURN LEFT INTO PRESIDENT STEIN STREET, PROCEED AND TURN RIGHT INTO VAN BIEBEEK STREET, TURN RIGHT INTO JAN BLIGNAUT ROAD, PROCEED AND JOIN N12 LEADING TO POTCEFSTROOM, THEN TURN LEFT INTO A PRIVATE ROAD, DROP OFF AND LOAD, PROCEED PASS GLENHARVIE, THEN TURN RIGHT INTO A PRIVATE ROAD LEADING TO LEEUDORN MINE TAXI RANK, DROP OFF AND LOAD AND RETURN THE SAME ROUTE
- 7.1.1.1 WESTONARIA MAIN TAXI RANK (DAVIES STREET) (Origin), POORTJIE MAIN TAXI RANK (Destination) -GPWRDMGWTS0515(1000VO1001H000050400)FROM WESTONARIA DAVIES STREET RANK, LOAD, PROCEED INTO PRESIDENT STREET, PROCEED INTO NEPTUNUS STREET, THEN TURN RIGHT INTO R28, PROCEED PASS FOUR WAY STOP, ALONG R28 DROP OFF, PROCEED TO ENGEN GARAGE DROP OFF AND PICK UP, PROCEED TO JACHFONTEIN, DROP OFF AND PICK UP, PROCEED AND TURN LEFT INTO A ROAD LEADING TO POORTJIE MAIN RANK, DROP OFF AND LOAD AND RETURN THE SAME ROUTE
- 7.1.1.1 BEKKERSDAL MAIN TAXI RANK KHOMO-EA-HLABA (Origin), WESTERN AREAS MINE MAIN TAXI RANK (Destination) - GPWRDMGWTS0538(1000VO1001GV00050401)FROM BEKKERSDAL MAIN TAXI RANK, LOAD, TURN LEFT INTO KHOMO-EA-HLABA STREET, TURN LEFT INTO R28, PROCEED PAST SIMUNYE SETTLEMENT, TURN LEFT INTO N12, THEN TURN RIGHT INTO PRIVATE ROAD LEADING TO WESTERN AREAS MINE TAXI RANK, DROP OFF AND LOAD. AND RETURN THE SAME ROUTE
- 7.1.1.1 WESTONARIA MAIN TAXI RANK (DAVIES STREET) (Origin), ELISBURG MINE TAXI RANK (Destination) -GPWRDMGWTS0509(1000VO1001GW00050402)FROM WESTONARIA DAVIES STREET RANK, LOAD, PROCEED INTO PRESIDENT STREET, PROCEED INTO VAN RIEBEECK STREET, PROCEED INTO NEPTUNUS STREET, THEN TURN RIGHT INTO R28, PROCEED PASS FOUR WAY STOP, DROP OFF AND PICK UP ALONG R28, PROCEED INTO R28 ROAD LEADING TO VEREENIGING, THEN TURN RIGHT INTO A PRIVATE ROAD PASSING HILLSHAVEN, DROP OFF AND PICK UP, THEN PROCEED INTO D1520 ROAD, TURN LEFT INTO A PRIVATE ROAD LEADING TO ELISBURG MINE TAXI RANK. DROP OFF AND LOAD AND RETURN THE SAME ROUTE.
- 7.1.1.1 WESTONARIA MAIN TAXI RANK (DAVIES STREET) (Origin), LENASIA & BARA STATION MAIN TAXI RANK (TRADE ROUTE MALL) (Destination) GPWRDMGWTS0522(1000VO1001H300050403)FROM WESTONARIA DAVIES STREET RANK, LOAD, PROCEED INTO PRESIDENT STREET, PROCEED INTO VAN RIEBEECK STREET, PROCEED INTO NEPUTUNUS STREET, TURN RIGHT INTO R28, THEN LEFT INTO N12, PROCEED TO ZUURBEKOM GARAGE, DROP OFF AND LOAD, PROCEED INTO R558, LEADING TO LENASIA, PROCEED OVER THE RAILWAY CROSSING, PROCEED TO TRADE ROUTE MALL MAIN RANK, DROP OFF BACK, RETURN BACK TO N12 LEADING TO JOHANNESBURG, THEN TURN LEFT INTO OLD POTCHEFSTROOM ROAD, PROCEED TO PROTEA GARDEN MALL, DROP OFF, PROCEED TO MOROKA POLICE STATION, DROP OFF ALONG THE ROAD, PROCEED TO PIMVILLE, DROP OFF ALONG THE ROAD , PROCEED TO BARAGWANATH TAXI RANK, DROP OFF AND LOAD.

AND RETURN THE SAME ROUTE

7.1.1.1 WESTONARIA MAIN TAXI RANK (DAVIES STREET) (Origin), KLOOF MINE TAXI RANK (Destination) -

GPWRDMGWTS0510(1000VO1001GX00050404)FROM WESTONARIA DAVIES STREET TAXI RANK, LOAD, TURN LEFT INTO PRESIDENT STYN STREET, TURN RIGHT INTO VAN RIEBEECK STREET, TURN RIGHT INTO JAN BLIGNAUT STREET, THEN TURN RIGHT INTO N12 LEADING TO POTCHEFSTROOM, THEN TURN LEFT INTO A PRIVATE ROAD, DROP OFF AND PICK UP, TURN LEFT INTO BURNSKLOOF DRIVE, DROP OFF NEXT TO TOTAL GARAGE, PROCEED AND TURN LEFT INTO WATERKLOOF STREET, PROCEED PASS FOURWAY STOP, TURN RIGHT INTO BLOMSKLOOF DRIVE, PROCEED AND DROP OFF, ND PICK UP AT SPAR, PROCEED AND TURN RIGHT INTO DE VILLIERSKLOOF STREET, DROP OFF, PROCEED AND TURN LEFT INTO BORD OFF, TURN BACK AT PINE STREET AND RETURN ALONG PROTEA AVENUE, TURN LEFT INTO GLENHARVIE ROAD, PROCEED PASS KLOOF MINE MAIN OFFICES, PROCEED AND TURN LEFT INTO THE KLOOF OLD POST OFFICES, PROCEED AND TURN RIGHT INTO THE MINE MAIN GATE, PROCEED INTO THE MINE TAXI RANK, DROP OFF AND LOAD.RETURN THE SAME ROUTE

- 7.1.1.1 WESTONARIA MAIN TAXI RANK (EDWARD STREET) (Origin), COOKE 3 MINE TAXI RANK (Destination) -GPWRDMGWTS0527(1001GU1001HB10050405)FROM WESTONARIA EDWARD STREET MAIN TAXI RANK, LOAD, TURN RIGHT FORBES STREET, PROCEED AND TURN LEFT INTO VAN REEBIEK STREET, TURN LEFT INTO NEPTUNUS STREET, TURN RIGHT INTO R28, TURN LEFT INTO N12, PROCEED PASS SIMUNYE EXT 4, TURN LEFT INTO COOK SECTION PRIVATE RD, PROCEED ACROSS RAILWAY LINE, PROCEED AND ENTER COOK 3 MINE TAXI RANK, DROP OFF AND LOAD. RETURN THE SAME ROUTE
- 7.1.1.2 WESTONARIA MAIN TAXI RANK (DAVIES STREET) (Origin), VENTERSPOST AND TOWNSHIP PICK UP POINT NEXT TO POST OFFICE (Destination) - GPWRDMGWTS0520(1001GU1001H100050406)FROM WESTONARIA FORBES RANK, LOAD, TURN LEFT INTO FORBES STREET, THEN LEFT INTO CONDRINGTON STREET, THEN RIGHT OVER THE RAILWAY CROSSING, PROCEED AND TURN LEFT INTO VANDERBIJL STREET, PROCEED STRAIGHT TO VENTERPOST MINE, DROP OFF AND LOAD, THEN PROCEED TO VENTERPOST TOWNSHIP, DROP OFF AND LOAD. AND RETURN THE SAME ROUTE.
- 7.1.1.2 WESTONARIA MAIN TAXI RANK (DAVIES STREET) (Origin), RANDFONTEIN STATION MAIN TAXI RANK (Destination) - GPWRDMGWTS0526(1001GT1001G110050407)FROM FORBES STREET TAXI RANK, LOAD, PROCEED INTO FORBES STREET, PROCEED INTO BOTHA STREET, PROCEED UP TO EDWARDS STREET, TURN RIGHT INTO R28, PROCEED TO PEZVALLEY ROAD, DROP OFF, PROCEED TO SEGAETSHO ROAD DROP OFF, PROCEED TO NGQONYELA STREET, DROP OFF, PROCEED TO FOUR-WAY STOP, DROP OFF, PROCEED TO MAIN REEF ROAD IN RANDFONTEIN, TURN LEFT INTO TWEEDE STREET, TURN RIGHT INTO VILLAGE STREET, DROP OFF, PROCEED TO SUTHERLAND STREET, TURN LEFT INTO RANDFONTEIN STATION TAXI RANK, DROP OFF AND LOAD AND RETURN THE SAME ROUTE.
- 7.1.1.2 WESTONARIA MAIN TAXI RANK (DAVIES STREET) (Origin), LIBANON MINE TAXI RANK (Destination) -GPWRDMGWTS0514(1000VO1001GZ00051614)FROM WESTONARIA DAVIES STREET TAXI RANK, LOAD, TURN LEFT INTO PRESIDENT STYN STREET, TURN RIGHT INTO BOTHA STREET WHICH JOINS BRIDGES STREET, THEN PROCEED STRAIGHT TO LIBANON MINE TAXI RANK. DROP OFF AND LOAD. AND RETURN THE SAME ROUTE
- 7.1.1.2 BEKKERSDAL MAIN TAXI RANK KHOMO-EA-HLABA (Origin), LEEUDOORN MINE TAXI RANK (Destination) -GPWRDMGWTS0511(1001H51001GY00051613)FROM BEKKERSDAL MAIN TAXI RANK, LOAD, TURN RIGHT INTO KHOMO-EA-HLABA STREET, PROCEED TO R28 ROAD, TURN LEFT INTO R28, THEN TURN RIGHT INTO N12, LEADING TO POTCHEFSTROOM, THEN TURN LEFT INTO A PRIVATE ROAD, DROP OFF AND LOAD, PROCEED PASS GLENHARVIE, THEN TURN RIGHT INTO A PRIVATE ROAD LEADING TO LEEUDORN MINE TAXI RANK DROP OFF AND LOAD AND RETURN THE SAME ROUTE.
- 7.1.1.2 WESTONARIA MAIN TAXI RANK (DAVIES STREET) (Origin), CARLETONVILLE MAIN TAXI RANK (Destination) -GPWRDMGWTS0528(1000VO10000M10051617)FROM DAVIES STREET TAXI RANK, LOAD, PROCEED INTO ALLEN STREET, TURN RIGHT INTO BOTHA STREET, TURN LEFT INTO LIBANON GOLD MINE PRIVATE ROAD, THEN TURN RIGHT INTO N12 (JOHANNESBURG-POTCHEFSTROOM ROAD), THEN TURN RIGHT INTO R501, PROCEED PASS COROBRICK, DROP OFF, PROCEED TO EAST-DRIEFONTEIN ROAD, DROP OFF, PROCEED TO WEST-DRIEFONTEIN ROAD, DROP OFF, PROCEED TO FOUR WAY STOP, TURN INTO AGNEW STREET, PROCEED OVER RAILWAY LINE INTO AGATE STREET,PROCEED PASS ANNAN ROAD, THEN TURN INTO ONYX AVENUE, THEN TURN LEFT INTO CARLETONVILLE TAXI RANK, DROP OFF AND LOAD. AND BACK SAME ROUTE.
- 7.1.1.2 BEKKERSDAL MAIN TAXI RANK KHOMO-EA-HLABA (Origin), KLOOF MINE TAXI RANK (Destination) -GPWRDMGWTS0519(1001H51001GX00050378)FROM BEKKERSDAL MAIN RANK INTO KHOMO-EA-HLABA STREET, LOAD, TURN LEFT INTO R28, PROCEED PAST SIMUNYE SETTLEMENT INTO FOURWAY STOP, THEN TURN RIGHT INTO N12, PROCEED TILL PROTEA, DROP OFF AND LOAD ALONG THE ROAD, PROCEED TILL LIBANON PRIVATE ROAD, DROP OFF AND PICK UP ALONG THE ROAD, PROCEED AND TURN LEFT INTO GLENHARVIE PRIVATE ROAD, PROCEED AND TURN LEFT INTO BARNSKLOOF DRIVE, DROP OFF AND PICK UP

NEXT TO TOTAL GARAGE, PROCEED AND DROP OFF ALONG THE ROAD TILL STOP SIGN, THEN TURN LEFT INTO WATERSKLOOF STREET, PROCEED PASSING FOUR-WAY STOP, TURN RIGHT INTO BLOMSKLOOF STREET, DROP OFF AND PICK UP AT SPAR, PROCEED AND TURN RIGHT INTO DEVILLIERS KLOOF STREET, DROP OFF AND PICK UP TILL T-JUNCTION, TURN LEFT INTO PROTEA STREET, PROCEED AND DROP OFF/PICK UP TILL PINE STREET AND RETURN THE SAME ROUTE, TURN LEFT INTO GLENHARVIE/KLOOF PRIVATE ROAD, PROCEED PASS KLOOF MINE OFFICES, DROP OFF AND PICK UP ALONG THE ROAD, PROCEED TO THREE WAY STOP AND TURN LEFT INTO KLOOF MINE TAXI RANK, DROP OFF AND LOAD AND BACK THE SAME ROUTE.

- 7.1.1.2 BEKKERSDAL MAIN TAXI RANK KHOMO-EA-HLABA (Origin), POORTJIE MAIN TAXI RANK (Destination) -GWRDMGWTS0539(1001H51001H000050377)FROM BEKKERSDAL KHOMO-EA-HLABA TAXI RANK, LOAD, TURN LEFT INTO KHOMO-EA-HLABA STREET, PROCEED AND TURN LEFT INTO R28, PROCEED PASS FOURWAY STOP (JHB-POTCH), PROCEED ON R28 AND ENTER POORTJIE MAIN TAXI RANK, DROP OFF AND LOAD AND BACK USING SAME ROUTE TO BEKKERSDAL VIA WESTONARIA
- 7.1.1.2 BEKKERSDAL MAIN TAXI RANK KHOMO-EA-HLABA (Origin), POORTJIE MAIN TAXI RANK (Destination) -GPWRDMGWTS0516(1000141001H000050380)FROM BEKKERSDAL MAIN RANK KHOMO-EA-HLABA STREET, LOAD, TURN LEFT INTO R28, PROCEED PAST SIMUNYE SETTLEMENT, PROCEED PASS FOUR WAY STOP, PROCEED ALONG R28 TO ENGEN GARAGE, DROP OFF AND PICK UP, THEN PROCEED STRAIGHT ALONG A ROAD LEADING TO VEREENIGING THEN TURN LEFT INTO A ROAD LEADING TO POORTJIE TAXI RANK, DROP OFF AND LOAD AND RETURN THE SAME ROUTE.
- 7.1.1.2 BEKKERSDAL MAIN TAXI RANK KHOMO-EA-HLABA (Origin), ELISBURG MINE TAXI RANK (Destination) -GPWRDMGWTS0518(1000141001GW00050379)FROM BEKKERSDAL MAIN RANK INTO KHOMO-EA-HLABA STREET, LOAD; PROCEED TO R28 ROAD, TURN LEFT INTO R28, THEN PROCEED STRAIGHT AND CROSS THE FOUR WAY STOP, DROP OFF AND PICK UP, THEN TURN RIGHT INTO A ROAD WHICH PASSES HILLSHAVEN, THEN TURN LEFT INTO A ROAD LEADING TOWARD THE MINE AND TURN LEFT INTO A PRIVATE MINE ROAD LEADING TO ELISBURG MINE RANK AND RETURN THE SAME ROUTE
- 7.1.1.2 BEKKERSDAL MAIN TAXI RANK KHOMO-EA-HLABA (Origin), CARLETONVILLE MAIN TAXI RANK (Destination) -GPWRDMGWTS0535(10001410000M10050385)FROM BEKKERSDAL MAIN RANK, LOAD, TURN LEFT INTO KHOMO-EA-HLABA STREET, PROCEED AND TURN LEFT INTO R28, PROCEED TILL FOUR-WAY STOP (JHB-POTCH), TURN RIGHT INTO N12 WEST, PROCEED AND TURN RIGHT INTO R501, PROCEED UNTIL FOUR-WAY STOP, TURN RIGHT INTO ADNEW STREET, PROCEED OVER RAILWAY LINE INTO AGATE STREET, PROCEED ACROSS ANNAN ROAD, PROCEED INTO ONXY AVENUE, THEN TURN LEFT INTO CARLETONVILLE TAXI RANK, DROP OFF AND LOAD AND BACK THE SAME ROUTE
- 7.1.1.3 BEKKERSDAL MAIN TAXI RANK KHOMO-EA-HLABA (Origin), KLOOF MINE TAXI RANK (Destination) -GWRDMGWTS0536(1000141001GX00050384)FROM BEKKERSDAL MAIN RANK, LOAD, TURN LEFT INTO KHOMO-EA-HLABA STREET, PROCEED AND TURN LEFT INTO R28, TURN RIGHT INTO N12, THEN TURN LEFT INTO ROAD PASSING GLENHARVIE, THEN TURN LEFT INTO PRIVATE ROAD LEADING STRAIGHT TO KLOOF MINE TAXI RANK, DROP OFF AND LOAD AND RETURN BACK SAME ROUTE
- 7.1.1.3 BEKKERSDAL MAIN TAXI RANK KHOMO-EA-HLABA (Origin), LEEUDOORN MINE TAXI RANK (Destination) -GPWRDMGWTS0533(1000141001GY00050382)FROM BEKKERSDAL MAIN RANK, LOAD, TURN LEFT INTO KHOMO-EA-HLABA STREET, PROCEED AND TURN LEFT INTO R28, THEN TURN RIGHT INTO N12, TURN LEFT INTO PRIVATE ROAD PASSING GLENHARVIE, THEN TURN RIGHT INTO LEEUDORN MINE TAXI RANK, DROP OFF AND LOAD. AND RETURN SAME ROUTE
- 7.1.1.3 WESTONARIA MAIN TAXI RANK (DAVIES STREET) (Origin), WESTERN AREAS MINE MAIN TAXI RANK (Destination) - GPWRDMGWTS0508(1000141001GV00050381)FROM WESTONARIA DAVIES STREET RANK, LOAD, PROCEED INTO PRESIDENT STREET, PROCEED INTO VAN RIEBECK STREET, PROCEED INTO NEPTUNUS STREET, THEN TURN RIGHT INTO R28, PROCEED AND TURN LEFT INTO N12, THEN TURN RIGHT INTO A PRIVATE ROAD LEADING STRAIGHT TO WESTERN AREAS MINE TAXI RANK, DROP OFF AND LOAD AND RETURN THE SAME ROUTE.
- 7.1.1.3 BEKKERSDAL MAIN TAXI RANK KHOMO-EA-HLABA (Origin), LIBANON MINE TAXI RANK (Destination) -GPWRDMGWTS0534(1000141001GZ00050383)FROM BEKEKRSDAL MAIN RANK, LOAD, TURN LEFT INTO KHOMO-EA-HLABA STREET, PROCEED AND TURN LEFT INTO R28, TURN RIGHT INTO VANDERBIJL STREET, TURN LEFT AND PROCEED OVER RAILWAY LINE, TURN RIGHT INTO BRIDGES STREET, THEN PROCEED

STRAIGHT TO LIBANON MINE TAXI RANK, DROP OFF AND LOAD RETURN USING SAME ROUTE BACK TO BEKKERSDAL

7.1.1.3 BEKKERSDAL MAIN TAXI RANK KHOMO-EA-HLABA (Origin), LIBANON MINE TAXI RANK (Destination) -GPWRDMGWTS0513(1001H51001GZ00050376)FROM BEKEKRSDAL MAIN RANK, LOAD, TURN LEFT INTO KHOMO-EA-HLABA STREET, PROCEED TO R28 ROAD,TURN LEFT INTO R28, TURN RIGHT INTO VANDERBIJL STREET, TURN LEFT AND PROCEED OVER THE RAIL-WAY CROSSING,THEN TURN RIGHT AND LEFT THEN PROCEED STRAIGHT AND TURN RIGHT INTO BRIDGES STREET, PROCEED STRAIGHT TO LIBANON MINE TAXI RANK, DROP OFF AND LOAD RETURN USING SAME ROUTE BACK TO BEKKERSDAL

 1) AOGPGP0121932 2) MK MANCI 7901065626089
 3) 20 UMFOLOZ STREET, CARLETONVILLE, CARLETONVILLE, 2499 BLACK UNION OF SOUTHERN AFRICA TAXI OPERATORS

 4) not available
 New OL
 5) 1 x 12 (Seating)

 6)
 Gazette Number:
 GPGWR283(NEW APPLICATIONS)

- 7.1.) Proposed List of Routes
- 7.1.1.) Minibus taxi-type service
- 7.1.1.1. CARLETONVILLE MAIN TAXI RANK (Origin), EVATON TEMPORARY ALLOCATED TAXI RANK (Destination) -GPWRDM(BUSATO)0102(10000M1205SE10048565)FROM CARLTONVILLE MAIN TAXI RANK, LOAD TURN LEFT INTO OSMIUM STREET, TURN RIGHT INTO ANNAN ROAD, EXITING INTO R500 ROAD TO PARYS, TURN LEFT INTO RAATSAKRAAL ROAD AND TURN LEFT INTO GOLDEN HIGHWAY R553, TURN RIGHT INTO MOSHOESHOE STREET, TURN RIGHT INTO ADAMS STREET AND TURN LEFT INTO WEST STREET, ENTERING THE EVATON MAIN TAXI RANK, DROP OFF AND LOAD AND RETURN BACK TO CARLETONVILLE MAIN TAXI RANK.

(18 May 2017)

- 7.1.1.2. CARLETONVILLE MAIN TAXI RANK (Origin), Randfontein Station (Randfontein) (Destination) -GPWRDM(BUSATO)0101(10000M1000C110048559)FROM CARLTONVILLE MAIN TAXI RANK, LOAD, TURN RIGHT INTO ONYX DRIVE; TURN LEFT INTO ANNAN ROAD, TURN RIGHT INTO STATION STREET, EXITING INTO R501 ROAD TO RANDFONTEIN. TURN LEFT INTO MERCEDES STREET, TURN LEFT INTO FEDLER STREET, TURN LEFT INTO SECOND STREET AND TURN RIGHT INTO STATION STREET TAXI RANK, DROP OFF AND LOAD AND RETURN BACK TO CARLTONVILLE MAIN TAXI RANK THE SAME ROUTE
- 7.1.1.3. CARLETONVILLE MAIN TAXI RANK (Origin), MARABASTAD MAIN TAXI RANK (Destination) -GPWRDM(BUSATO)0106(10000M1000LO10048562)FROM CARLTONVILLE MAIN TAXI RANK, LOAD, TURN RIGHT INTO ONYX RYLAAN, TURN LEFT INTO ANNAN ROAD, PROCEED AND TURN LEFT INTO STATION STREET, TURN RIGHT INTO ADA STREET, PROCEED INTO R500, PROCEED INTO R47,TURN RIGHT INTO R24, PROCEED INTO R563,TURN LEFT INTO R47, PROCEED AND JOIN R28. TURN LEFT INTO R511, ENTER CHURCH STREET AND ENTER PRETORIA (MARABASTAD) TAXI RANK, DROP OFF AND LOAD, AND RETURN BACK THE SAME ROUTE TO CARLETONVILLE.
- 7.1.1.4. CARLETONVILLE MAIN TAXI RANK (Origin), BLYBANK MAIN TAXI RANK (Destination) -GPWRDMBUSATO0103(10000M1001IE00050841)FROM CARLTONVILLE MAIN TAXI RANK, LOAD, TURN RIGHT INTO ONYX DRIVE, TURN LEFT INTO ANNAN ROAD, TURN RIGHT INTO STATION STREET, PROCEED AND JOIN R501, TURN RIGHT INTO SEALYHAM LAAN, TURN RIGHT INTO PELICAN STREET AND TURN RIGHT INTO QUAIL STREET, ENTER THE BLYBANK TAXI RANK ON QUAIL STREET, DROP OFF AND LOAD AND RETURN BACK TO CARLTONVILLE MAIN TAXI RANK ON THE SAME ROUTE

1) AOGPGP0121935 2) MR TEFFO 5810260843088 0	3) 4224 KHAYALETHU KHUTSONG, CARLETONVILLE, WESTRAND, 2499 CARLETONVILLE UNITED TAXI ASSOCIATION
4) not available New OL6)	5) 1 x 14 (Seating) Gazette Number: GPGWR283(NEW APPLICATIONS) (18 May 2017)

7.1.) Proposed List of Routes

7.1.1.) Minibus taxi-type service

7.1.1.1. CARLETONVILLE MAIN TAXI RANK (Origin), KHUTSONG EXTENSION 3 MAIN TAXI RANK (NXUMALO STREET) (Destination) - GPWRDMCUTA0303(10000M10000E00049932)FROM CARLETONVILLE MAIN TAXI RANK)TURN RIGHT INTO ONYX DRIVE, PROCEED INTO AGATE STR, TURN RIGHT INTO AGNEW ROAD, TURN LEFT INTO N12 TO JOHANNESBURG, TURN RIGHT INTO R558, TURN LEFT AND PROCEED ACROSS RAILWAY LINE INTO LENASIA DRIVE, ENTER LENASIA MAIN TAXI RANK DROP OFF AND PROCEED INTO NERVANE DRIVE, TURN

RIGHT INTO N12, TURN LEFT INTO SOUTH GATE SHOPPING MALL MAIN TAXI RANK, DROP OFF ONLY, RETURN TO N12, PROCEED AND TURN LEFT INTO RISSIK STREET, PROCEED AND TURN RIGHT INTO DE VILLIERS STR.. PROCEED AND TURN LEFT INTO WANDERES STREET, PROCEED AND TURN LEFT INTO PARK CITY MAIN TAXI RANK DROP OFF LOAD

AND BACK SAME ROUTE.

7.1.1.2. CARLETONVILLE MAIN TAXI RANK (Origin), Deelkraal Mine Taxi Rank (Deelkraal) (Destination) -GPWRDMCUTA0319(10000M10000700049935)FROM CARLETONVILLE MAIN TAXI RANK, TURN LEFT INTO ONYX DRIVE. PROCEED AND TURN RIGHT INTO N12/ R29, TURN LEFT INTO WELVERDIEND / EANDSRAND DRIVE, PROCEED AND TURN RIGHT INTO DEELKRAAL DRIVE, PROCEED AND TURN LEFT INTO DEELKRAAL VILLAGE, DROP OFF AND PICK UP AND PROCEED INTO DEELKRAAL MINE MAIN TAXI RANK DROP PICKUP

AND BACK SAME ROUTE.

7.1.1.3. CARLETONVILLE MAIN TAXI RANK (Origin), Blyvoor Mine Taxi Rank (Blyvoor Rank) (Destination) -GPWRDMCUTA0305(10000M10000C00049937)FROM CARLETONVILLE MAIN TAXI RANK, TURN LEFT, INTO ONYX DRIVE, PROCEED, TURN LEFT INTO DOLOMITE DRIVE, PROCEED AND TURN RIGHT INTO N12 / R 29, TURN LEFT INTO BLYVOOR DRIVE, TURN LEFT INTO BLYVOOR VILLAGE MAIN TAXI RANK, DROP OFF AND PICKUP, PROCEED TO NEW VILLAGE SETTLEMENT, TURN RIGHT INTO VALHALLA STREET DROP OFF AND PICK UP, PROCEED INTO 40TH AVE, PROCEED AND CURVE INTO 35TH AVENUE, PROCEED INTO NO. 2 AND NO. 3 MINE TAXI RANK DROP OFF PICKUP

AND BACK SAME ROUTE.

7.1.1.4. CARLETONVILLE MAIN TAXI RANK (Origin), Tshwane Main Taxi Rank (Bloed Street) (Destination) -GPWRDMCUTA0345(10000M1001EV10049938)FROM CARLETONVILLE MAIN TAXI RANK, TURN RIGHT INTO ONYX DRIVE, TURN LEFT INTO ANNAN ROAD, TURN LEFT INTO STATION STREET, TURN LEFT INTO TARLTON, PROCEED INTO R500 PASS TRAFFIC DEPARTMENT, PASS DE PAN SETTLEMENT, TURN RIGHT INTO N14, TURN RIGHT AT THE T-JUNCTION INTO HEKPOORT/KRUGERSDORP ROAD, TURN LEFT TO REJOIN N14, TURN LEFT AT 4 WAY- STOP AT MULDERSDRIFT GARAGE, DROP OFF ONLY PROCEED AND TURN LEFT INTO CENTURION MAIN TAXI RANK, DROP OFF ONLY, PROCEED INTO R28 AND ENTER BOSMAN STREET TURN RIGHT INTO SOUTHPANSBERG STREET AND ENTER BLOED STREET MAIN TAXI RANK DROP OFF,

RETURN: TURN LEFT INTO SCHUBBAT STREET, PROCEED TO R28, PROCEED AND RETURN BACK THE SAME ROUTE

7.1.1.5. CARLETONVILLE MAIN TAXI RANK (Origin), Baragwanath Hospital Main Taxi Rank (old Potchefstroom Road) (Destination) - GPWRDMCUTA0312(10000M10008210049939)FROM CARLETONVILLE MAIN TAXI RANK, TURN RIGHT INTO ONYX DRIVE, PROCEED INTO AGATE STREET, TURN RIGHT INTO AGNEW ROAD, TURN LEFT INTO N12 TO JOHANNESBURG, TURN LEFT INTO R68, TURN RIGHT INTO OLD POTCH RD (SOWETO), PROCEED PASS MOROKA POLICE STATION INTO BARAGWANATH HOSPITAL MAIN TAXI RANK, DROP OFF AND LOAD

AND BACK SAME ROUTE.

7.1.1.6. CARLETONVILLE MAIN TAXI RANK (Origin), Leratong Hospital Main Taxi Rank (Destination) -GPWRDMCUTA0315(10000M1000CO10049941)FROM CARLETONVILLE MAIN TAXI RANK, TURN RIGHT INTO ONYX DRIVE. PROCEED INTO AGATE STREET. TURN RIGHT INTO AGNEW ROAD, TURN LEFT INTO N12 TO JOHANNESBURG, TURN LEFT INTO R28, PROCEED PASS RANDFONTEIN INTO MAIN REEF ROAD TO KRUGERSDORP, TURN LEFT INTO MONUMENT ROAD, PROCEED INTO KRUGER STREET, TURN LEFT INTO LUIPAARD MAIN TAXI RANK DROP OFF ONLY AND PROCEED LEFT INTO PRETORIA STREET, PROCEED INTO KRUGERSDORP MAIN TAXI RANK, DROP OFF ONLY, PROCEED AND TURN RIGHT INTO R558, PROCEED INTO ADCOCK ROAD, PROCEED INTO LERATONG HOSPITAL MAIN TAXI RANK DROP AND LOAD,

BACK THE SAME ROUTE

7.1.1.7. CARLETONVILLE MAIN TAXI RANK (Origin), WESTONARIA MAIN TAXI RANK (DAVIES STREET) (Destination) -GPWRDMCUTA0338(10000M1000VO10049942)FROM CARLETONVILLE MAIN TAXI RANK, TURN RIGHT INTO ONYX DRIVE, PROCEED INTO AGATE STREET. TURN RIGHT INTO AGNEW ROAD, TURN LEFT INTO N12, PROCEED AND TURN RIGHT INTO BLIGNAUT LAAN, PROCEED INTO VAN REEBECK STREET, TURN LEFT INTO DAVIE STREET, PROCEED AND ENTER THE WESTONARIA MAIN TAXI RANK,

RETURN THE SAME ROUTE

7.1.1.8. CARLETONVILLE MAIN TAXI RANK (Origin), COROBRICKOR MAIN TAXI RANK (Destination) -GPWRDMCUTA0328(10000M1001F000049944)FROM CARLETONVILLE MAIN TAXI RANK, TURN RIGHT INTO ONYX DRIVE, PROCEED INTO AGATE STREET. TURN RIGHT INTO AGNEW ROAD, TURN LEFT INTO N12, PROCEED TO CEMENTATION, DROP OFF ONLY, PROCEED AND TURN RIGHT INTO LEEUWPOORT DRIVE,

PROCEED TO LEEUWPOORT SQUATERS CAMP, PROCEED TO LEEUWPOORT MAIN TAXI RANK, DROP-PICKUP, AND REJOIN LEEUWPOORT DR. TURN RIGHT INTO N12, TURN LEFT INTO COROBRICKOR MAIN TAXI RANK

AND BACK THE SAME ROUTE

7.1.1.9. CARLETONVILLE MAIN TAXI RANK (Origin), WELVERDIEND MAIN TAXI RANK (on 10th Avenue) (Destination) -GPWRDMCUTA0304(10000M10000100049945)FROM CARLETONVILLE MAIN TAXI RANK, TURN RIGHT INTO ONYX DRIVE, TURN LEFT INTO ANNAN ROAD, AND TURN LEFT INTO STATION STREET. PROCEED INTO OBERHOLZER MAIN TAXI RANK PICKUP ONLY, AND PROCEED PASS FRIENDLY SUPERMARKET, PROCEED INTO R501, PROCEED PASS WELVERDIEND POLICE STATION, OFFLOAD AND PICK UP, MAKE A U-TURN AT POLICE STATION AND REJOIN R501, TURN LEFT AND CROSS RAIL-LINE INTO 17TH AVENUE, TURN LEFT INTO 10TH AVENUE, TURN RIGHT INTO WELVERDIEND MAIN TAXI RANK AND

RETURN USING SAME ROUTE

7.1.1.1 CARLETONVILLE MAIN TAXI RANK (Origin), EAST DRIEFONTEIN MINE TAXI RANK (Driefontein) (Destination) -GPWRDMCUTA0321(10000M10000P00049946)FROM CARLETONVILLE MAIN TAXI RANK,TURN RIGHT INTO ONYX DRIVE, PROCEED INTO AGATE STREET, TURN RIGHT INTO AGNEW ROAD, TURN LEFT INTO N12, PROCEED TO CEMENTATION, DROP OFF, PROCEED AND TURN RIGHT INTO LEEUWPOORT DRIVE, TURN RIGHT INTO EAST DRIEFONTEIN MINE TAXI RANK AND

BACK THE SAME ROUTE.

- 7.1.1.1 CARLETONVILLE MAIN TAXI RANK (Origin), WESTDRIEFONTEIN MINE TAXI RANK (Westdriefontein) (Destination) -GPWRDMCUTA0322(10000M10000Q00049947)FROM CARLETONVILLE MAIN TAXI RANK, TURN RIGHT INTO ONYX DRIVE, PROCEED INTO AGATE STREET, TURN RIGHT INTO AGNEW ROAD, TURN LEFT INTO N12, TURN RIGHT INTO PRIVATE ROAD, DROP OFF AT MARRIED COUTERS, PROCEED TO NO. 4 MINE TAXI RANK, DROP OFF AND PICK UP, RETURN THE SAME ROUTE
- 7.1.1.1 CARLETONVILLE MAIN TAXI RANK (Origin), KHUTSONG EXTENSION 3 MAIN TAXI RANK (NXUMALO STREET) (Destination) - GPWRDMCUTA0331(10000M10000E00049948)FROM CARLTONVILLE MAIN TAXI RANK, LOAD, TURN RIGHT INTO ONYX DRIVE, TURN LEFT ANNAN ROAD,TURN LEFT INTO SOUTH STREET, TURN RIGHT INTO ADA STREET, PROCEED AND TURN LEFT INTO WELVERDIEND ROAD, TURN LEFT INTO KHUTSONG SOUTH MAIN TAXI RANK. DROP AND PICK UP, TURN RIGHT INTO SOMPANO STREET, PROCEED AND TURN LEFT INTO MOFOBE STREET, TURN LEFT INTO NXUMALO DRIVE, PROCEED AND TURN RIGHT INTO NZWANZWA DRIVE, TURN LEFT INTO NXUMALO DRIVE, PROCEED INTO KHUTSONG MAIN TAXI RANK ON NXUMALO STREET, DROP OFF AND LOAD,

RETURN THE SAME ROUTE

- 7.1.1.1 CARLETONVILLE MAIN TAXI RANK (Origin), Khutsong South Taxi Rank (Khutsong South) (Destination) -GPWRDMCUTA0303A(10000M10000800049949)FROM CARLTONVILLE MAIN TAXI RANK, LOAD, TURN RIGHT INTO ONYX DRIVE, TURN LEFT INTO ANNAN ROAD, PROCEED AND TURN LEFT INTO SOUTH STREET, TURN RIGHT INTO ADA STREET, PROCEED AND TURN RIGHT INTO OBERHOLZER MAIN TAXI RANK, LOAD AND PROCEED PASS TRAFFIC DEPARTMENT AND JOIN R500, TURN LEFT INTO WELVERDIEND ROAD AND PROCEED TO WATERSEDGE GARAGE, DROP OFF, PROCEED TO LIVING GOLD, DROP OFF AND LOAD, PROCEED AND TURN LEFT INTO KHUTSONG SOUTH MAIN TAXI RANK,DROP OFF AND LOAD ALTERNATE TO ROUTE GPWRDMCUTA0303
- 7.1.1.1 CARLETONVILLE MAIN TAXI RANK (Origin), MPONENG MINE TAXI RANK (Western Deep levels South) (Destination) -GPWRDMCUTA0324(10000M1001EZ00049950)FROM CARLTONVILLE MAIN TAXI RANK, TURN RIGHT INTO ONYX DRIVE, TURN RIGHT INTO ANNAN ROAD, PROCEED INTO R500, PROCEED TO WALMASERU SETTLEMENT, DROP OFF AND PICK UP, TURN RIGHT INTO PRIVATE ROAD AND PROCEED TO MPONENG MINE TAXI RANK AND

RETURN THE SAME ROUTE

- 7.1.1.1 CARLETONVILLE MAIN TAXI RANK (Origin), DEPAN FARMS AND BRANDVLEI FARMS (Destination) -GPWRDMCUTA0329(10000M1001F100049951)FROM CARLTONVILLE MAIN TAXI RANK, TURN RIGHT ONXY DRIVE, TURN RIGHT INTO ANNAN ROAD, PROCEED INTO STATION STREET, TURN LEFT INTO VAN ZYL STREET, LOAD, TURN LEFT INTO ADA ROAD, PROCEED INTO R500, PROCEED TO DEPAN FARMS, DROP OFF AND LOAD, PROCEED PASS FOURWAY STOP, TURN RIGHT INTO KRUGERSDORP ROAD, PROCEED TO BRANDTVLEI, DROP OFF AND PICK UP AT BRANDTVLEI GARAGE, MAKE A U-TURN AND RETURN BACK THE SAME ROUTE
- 7.1.1.1 CARLETONVILLE MAIN TAXI RANK (Origin), NEW INDUSTRIAL (HAWLAGE STREET TAXI RANK) (Destination) -GPWRDMCUTA0333(10000M1001EX00049952)FROM CARLTONVILLE MAIN TAXI RANK,TURN RIGHT INTO ONYX DRIVE, PROCEED INTO ARGATE STREET, TURN RIGHT INTO AGNEW ROAD, PROCEED ACROSS RAILWAY LINE, TURN LEFT INTO HAWLAGE STREET, PROCEED AND ENTER INTO INDUSTRIA AREA HAWLAGE STREET

TAXI RANK,

RETURN THE SAME ROUTE

7.1.1.1 KHUTSONG EXTENSION 3 MAIN TAXI RANK (NXUMALO STREET) (Origin), WELVERDIEND MAIN TAXI RANK (on 10th Avenue) (Destination) - GPWRDMCUTA0336(10000E10000100049953)FROM KHUTSONG MAIN TAXI RANK ON NXUMALO STREET, TURN LEFT INTO NZWANZWA DRIVE, PROCEED AND TURN RIGHT INTO SOMPANE DRIVE, PROCEED AND TURN RIGHT INTO WEVERDIEND ROAD, DROP OFF AND LOAD, PROCEED AND TURN LEFT INTO SEVENTEETH AVENUE, TURN RIGHT INTO TENTH AVENUE, PROCEED AND ENTER THE WELVERDIEND MAIN TAXI RANK ON 10TH AVENUE,

RETURN BACK THE SAME ROUTE

7.1.1.1 KHUTSONG EXTENSION 3 MAIN TAXI RANK (NXUMALO STREET) (Origin), Carletonville Taxi Rank (EXT 7& 9) (Destination) - GPWRDMCUTA0334(10000E1001EW00049954)FROM KHUTSONG MAIN TAXI RANK ON NXUMALO STREET, TURN LEFT INTO NZWANZWA DRIVE, PROCEED AND TURN RIGHT INTO SOMPANE DRIVE, TURN LEFT INTO WELVERDIEND ROAD, PROCEED AND TURN RIGHT INTO R500, PROCEED AND TURN LEFT AFTER THE BRIDGE INTO STATION STREET, PROCEED AND TURN LEFT INTO PAUL KRUGER STREET, TURN RIGHT INTO ONYX DRIVE, TURN RIGHT INTO CORRONATION STREET, TURN LEFT INTO BLOUBERG STREET, DROP OFF AND PICK UP ALL THE WAY

AND RETURN ALONG THE SAME ROUTE

7.1.1.1 KHUTSONG EXTENSION 3 MAIN TAXI RANK (NXUMALO STREET) (Origin), Carletonville Taxi Rank (EXT 7& 9) (Destination) - GPWRDMCUTA0335(10000E1001EW00049955)FROM KHUTSONG MAIN TAXI RANK ON NXUMALO STREET, TURN LEFT INTO NZWANZWA DRIVE, PROCEED AND TURN RIGHT INTO SOMPANE DRIVE, TURN LEFT INTO WELVERDIEND ROAD, PROCEED AND TURN RIGHT INTO R500, PROCEED AND TURN LEFT AFTER THE BRIDGE INTO STATION STREET, PROCEED AND TURN LEFT INTO PAUL KRUGER STREET, TURN RIGHT INTO ONYX DRIVE, TURN RIGHT INTO CORRONATION STREET, TURN LEFT INTO BLOUBERG STREET, DROP OFF, PICK UP ALL THE WAY

ON RETURN DROP OFF AND PICK UP AT CHECKER'S STORE

AND RETURN ALONG THE SAME ROUTE

7.1.1.2 CARLETONVILLE MAIN TAXI RANK (Origin), HARMONY GOLD MINE TAXI RANK (Destination) -GPWRDMCUTA0337(10000M1001EY00049956)FROM THE CARLETONVILLE MAIN TAXI RANK, TURN LEFT INTO ONYX DRIVE. PROCEED TO CHECKERS, DROP OFF AND LOAD, PROCEED AND TURN RIGHT INTO N12 / R29, PROCEED AND TURN LEFT INTO HARMONEY DRIVE, PROCEED INTO HARMONY MINE NO.1 TAXI RANK, DROP OFF AND PICK UP, RETURN TO HARMONY DRIVE AND PROCEED TO HARMONY MINE NO. 3 TAXI RANK DROP AND PICK UP,

RETURN THE SAME ROUTE

7.1.1.2 CARLETONVILLE MAIN TAXI RANK (Origin), JOHANNESBURG PARK CITY MAIN TAXI RANK (Destination) -GPWRDM(CUTA)0313(10000M1001S010119737)FROM CARLETONVILLE MAIN TAXI RANK)TURN RIGHT INTO ONYX DRIVE, PROCEED INTO AGATE STR, TURN RIGHT INTO AGNEW ROAD, TURN LEFT INTO N12 TO JOHANNESBURG, TURN RIGHT INTO R558, TURN LEFT AND PROCEED ACROSS RAILWAY LINE INTO LENASIA DRIVE, ENTER LENASIA MAIN TAXI RANK DROP OFF AND PROCEED INTO NERVANE DRIVE, TURN RIGHT INTO N12, TURN LEFT INTO SOUTH GATE SHOPPING MALL MAIN TAXI RANK, DROP OFF ONLY, RETURN TO N12, PROCEED AND TURN LEFT INTO RISSIK STREET, PROCEED AND TURN RIGHT INTO DE VILLIERS STR... PROCEED AND TURN LEFT INTO WANDERES STREET, PROCEED AND TURN LEFT INTO PARK CITY MAIN TAXI RANK DROP OFF LOAD

AND BACK SAME ROUTE.

1) AOGPGP0121943 2) NB MAHLINZA 6011065760085

1

4) not available New OL

6)

7.1.) Proposed List of Routes

7.1.1.) Minibus taxi-type service

3) PO BOX 1555, CARLETONVILLE, CARLETONVILLE, 2500 WEDELA TAXI ASSOCIATION
5) 1 x 15 (Seating)
Gazette Number: GPGWR283(NEW APPLICATIONS) (18 May 2017)

- 7.1.1.1. WEDELA MAIN TAXI RANK (Origin). CARLETONVILLE MAIN TAXI RANK (Destination) -GPWRDMWETA1914(10000B10000M00050434)FROM WEDELA MAIN TAXI RANK, LOAD, PROCEED TO SAVUKA MINE, PASS EKHAYELIHLE RESIDENCE, PROCEED AND TURN LEFT INTO R500, DROP OFF AT LESLEY WILLIAMS HOSPITAL, PROCEED INTO ANNAN ROAD, DROP OFF AT 007 SHOPPING COMPLEX, PROCEED TO CARLETON JONES HIGH SCHOOL, PROCEED AND TURN LEFT INTO ONYX DRIVE, TURN LEFT INTO CARLTONVILLE MAIN TAXI RANK, DROP OFF AND LOAD AND BACK THE SAME ROUTE ALSO ALTERNATIVE TO ROUTE: GPWRDMWETA1902
- 7.1.1.2. WEDELA MAIN TAXI RANK (Origin), WESTERN DEEP LEVEL MINE TAXI RANK (Destination) -GPWRDMWETA1904(10000B1001HE00050435)FROM WEDELA MAIN TAXI RANK, LOAD, PROCEED TO WESTERN DEEP LEVELS; MPONENG MINE AND SAVUKA MINE, DROP OFF AND LOAD, PROCEED TO EKHAYELIHLE SETTLEMENT, DROP OFF AND LOAD, PROCEED TO TAUTONA MINE DROP OFF AND LOAD.RETURN THE SAME ROUTE.
- 7.1.1.3. ELANDSRAND GOLD MINE TAXI RANK (Origin), FOCHVILLE MAIN TAXI RANK (Destination) -GPWRDMWETA1913(1001HC1001HD00050429)FROM ELANDSRAND D MINE TAXI RANK, PROCEED AND TURN LEFT INTO BLYVOOR ROAD, PROCEED AND TURN LEFT INTO N12, TURN RIGHT INTO ELANDSFONTEIN/FOCHVILLE ROAD, PROCEED AND TURN RIGHT INTO KOKOSI TOWNSHIP, TURN LEFT INTO BEN SHIBURU STREET, PROCEED INTO KOKOSI TAXI RANK, DROP OFF AND LOAD, RETURN BACK INTO ELANDSFONTEIN/FOCHVILLE ROAD, PROCEED TO ZENEX GARAGE DROP OFF AND LOAD, TURN RIGHT INTO STEYN STREET. TURN LEFT INTO SKOOL STREET. PROCEED INTO FOCHVILLE MAIN TAXI RANK. DROP OFF AND LOAD AND BACK THE SAME ROUTE.
- 7.1.1.4. ELANDSRAND GOLD MINE TAXI RANK (Origin), KHUTSONG EXTENSION 3 MAIN TAXI RANK (NXUMALO STREET) (Destination) - GPWRDMWETA1919(1001HC10000E00050430)FROM ELANDSRAND GOLD MINE MAIN TAXI RANK, LOAD, PROCEED AND TURN LEFT INTO BLYVOOR ROAD, AND TURN RIGHT INTO DEELKRAAL /WELDVERDIEND ROAD. PROCEEED AND TURN LEFT INTO DEELKRAAL MAIN ROAD. DROP - OFF AT DEELKRAAL VILLAGE, PROCEED TO DEELKRAAL MAIN TAXI RANK, DROP OFF AND LOAD, AND RETURN BACK ONTO DEELKRAL/WELVERDIEND ROAD, PROCEED AND TURN RIGHT INTO WELVERDIEND/CARLETONVILLE ROAD AND TURN LEFT INTO SEVENTEENTH AVENUE, TURN RIGHT INTO 15TH AVENUE, TURN LEFT INTO SOMPANNE DRIVE, TURN LEFT INTO NZWANZWA DRIVE, AND PROCEED UP TO EXT 3 TAXI RANK, DROP OFF, PROCEED TO CARLTONVILLE MAIN TAXI RANK, DROP OFF AND LOAD.

RETURN ROUTE, FROM CARLTONVILLE MAIN TAXI RANK, TURN RIGHT INTO OSMIUM STREET, TURN RIGHT INTO KAOLINE STREET, PROCEED AND TURN LEFT INTO DOLLOMITE STREET, TURN RIGHT INTO R501, TURN LEFT INTO BLYVOOR ROAD, PROCEED TO NEW VILLAGE, DROP OFF AND LOAD, PROCEED TO BLYVOOR SPAR DROP OFF AND LOAD, PROCEDD TO ELLANDSRAND MINE, DROP OFF AND LOAD AT MAIN TAXI RANK, PROCEED TO WEDELA ON WEDELA/ELANDSRAND MINE ROAD. ENTER WEDELA AT SECOND AVENUE, TURN RIGHT INTO THIRD AVENUE, TURN LEFT INTO FIRST AVENUE, ENTER THE WEDELA MAIN TAXI RANK

- 7.1.1.5. ELANDSRAND GOLD MINE TAXI RANK (Origin), CARLETONVILLE MAIN TAXI RANK (Destination) -GPWRDMWETA1903(1001HC10000M00050431)FROM ELANDSRAND TAXI RANK, LOAD, PROCEED AND TURN RIGHT INTO BLYVOOR ROAD, DROP OFF AND LOAD AT BLYVOOR SPAR, PROCEED TO NEW VILLAGE, DROP OFF AND LOAD, PROCEED AND PASS BLYVOOR LAERSKOOL AND POST OFFICE, TURN RIGHT INTO R501 TURN LEFT INTO DOLOMITE STREET, TURN RIGHT INTO KAOLIN STREET, TURN LEFT AT OLD OK STORE. TURN RIGHT INTO ONYX DRIVE, PROCEED AND TURN RIGHT INTO CARLTONVILLE MAIN TAXI RANK, DROP OFF AND LOAD AND BACK THE SAME ROUTE.
- 7.1.1.6. WEDELA MAIN TAXI RANK (Origin), CARLETONVILLE MAIN TAXI RANK (Destination) -GPWRDMWETA1902(10000B10000M00050432)FROM WEDELA MAIN TAXI RANK, LOAD PROCEED TO ELANDSRAND, TURN RIGHT INTO BLYVOOR ROAD, DROP OFF AND LOAD, PROCEED PASS BLYVOOR MINES, TURN RIGHT INTO R501 TURN LEFT INTO DOLOMITE STREET, TURN RIGHT INTO KAOLIN STREET, TURN LEFT AT OLD OK STORE, TURN RIGHT INTO ONYX DRIVE, TURN RIGHT INTO CARLTONVILLE MAIN TAXI RANK, DROP OFF AND LOAD AND BACK THE SAME ROUTE
- 7.1.1.7. WEDELA MAIN TAXI RANK (Origin), FOCHVILLE MAIN TAXI RANK (Destination) -GPWRDMWETA1912(10000B1001HD00050433)FROM WEDELA MAIN TAXI RANK, LOAD, PROCEED PASS EXT-3, PROCEED AND TURN LEFT INTO BLYVOOR ROAD, TURN LEFT INTO N12, PROCEED AND TURN RIGHT INTO ELANDSFONTEIN, FOCHVILLE ROAD, PROCEED AND TURN RIGHT INTO KOKOSI TOWNSHIP, TURN LEFT INTO BEN SHIBURU STREET AND PROCEED TO KOKOSI TAXI RANK, DROP OFF, TURN BACK INTO ELANDSFONTEIN AND FOCHVILLE ROAD, PROCEED TO ZENEX GARAGE, DROP OFF AND LOAD, TURN RIGHT INTO STEYN STREET, TURN LEFT INTO SKOOL STREET, PROCEED INTO FOCHVILLE MAIN TAXI RANK, DROP OFF AND LOAD.RETURN THE SAME ROUTE.

1) AOGPGP0121943	2) NB MAHLINZA 6011065760085	3) PO BOX 1555, CARLETONVILLE, CARLETONVILL	Ε,
2		2500 WEDELA TAXI ASSOCIATION	
not available	New OI	5) 1 x 15 (Seating)	

73

not available
 New OI

6)

Gazette Number: GPGWR283(NEW APPLICATIONS) (18 May 2017)

7.1.) Proposed List of Routes

7.1.1.) Minibus taxi-type service

- 7.1.1.1. WEDELA MAIN TAXI RANK (Origin), FOCHVILLE MAIN TAXI RANK (Destination) -GPWRDMWETA1912(10000B1001HD00050433)FROM WEDELA MAIN TAXI RANK, LOAD, PROCEED PASS EXT-3, PROCEED AND TURN LEFT INTO BLYVOOR ROAD, TURN LEFT INTO N12, PROCEED AND TURN RIGHT INTO ELANDSFONTEIN, FOCHVILLE ROAD, PROCEED AND TURN RIGHT INTO KOKOSI TOWNSHIP, TURN LEFT INTO BEN SHIBURU STREET AND PROCEED TO KOKOSI TAXI RANK, DROP OFF, TURN BACK INTO ELANDSFONTEIN AND FOCHVILLE ROAD, PROCEED TO ZENEX GARAGE, DROP OFF AND LOAD, TURN RIGHT INTO STEYN STREET, TURN LEFT INTO SKOOL STREET, PROCEED INTO FOCHVILLE MAIN TAXI RANK, DROP OFF AND LOAD.RETURN THE SAME ROUTE.
- 7.1.1.2. WEDELA MAIN TAXI RANK (Origin), CARLETONVILLE MAIN TAXI RANK (Destination) -GPWRDMWETA1914(10000B10000M00050434)FROM WEDELA MAIN TAXI RANK, LOAD, PROCEED TO SAVUKA MINE, PASS EKHAYELIHLE RESIDENCE, PROCEED AND TURN LEFT INTO R500, DROP OFF AT LESLEY WILLIAMS HOSPITAL, PROCEED INTO ANNAN ROAD, DROP OFF AT 007 SHOPPING COMPLEX, PROCEED TO CARLETON JONES HIGH SCHOOL, PROCEED AND TURN LEFT INTO ONYX DRIVE, TURN LEFT INTO CARLTONVILLE MAIN TAXI RANK, DROP OFF AND LOAD AND BACK THE SAME ROUTE ALSO ALTERNATIVE TO ROUTE: GPWRDMWETA1902
- 7.1.1.3. ELANDSRAND GOLD MINE TAXI RANK (Origin), CARLETONVILLE MAIN TAXI RANK (Destination) -GPWRDMWETA1903(1001HC10000M00050431)FROM ELANDSRAND TAXI RANK, LOAD, PROCEED AND TURN RIGHT INTO BLYVOOR ROAD, DROP OFF AND LOAD AT BLYVOOR SPAR, PROCEED TO NEW VILLAGE, DROP OFF AND LOAD, PROCEED AND PASS BLYVOOR LAERSKOOL AND POST OFFICE, TURN RIGHT INTO R501 TURN LEFT INTO DOLOMITE STREET, TURN RIGHT INTO KAOLIN STREET, TURN LEFT AT OLD OK STORE, TURN RIGHT INTO ONYX DRIVE, PROCEED AND TURN RIGHT INTO CARLTONVILLE MAIN TAXI RANK, DROP OFF AND LOAD AND BACK THE SAME ROUTE.
- 7.1.1.4. WEDELA MAIN TAXI RANK (Origin), CARLETONVILLE MAIN TAXI RANK (Destination) -GPWRDMWETA1902(10000B10000M00050432)FROM WEDELA MAIN TAXI RANK, LOAD PROCEED TO ELANDSRAND, TURN RIGHT INTO BLYVOOR ROAD, DROP OFF AND LOAD, PROCEED PASS BLYVOOR MINES, TURN RIGHT INTO R501 TURN LEFT INTO DOLOMITE STREET, TURN RIGHT INTO KAOLIN STREET, TURN LEFT AT OLD OK STORE, TURN RIGHT INTO ONYX DRIVE, TURN RIGHT INTO CARLTONVILLE MAIN TAXI RANK, DROP OFF AND LOAD AND BACK THE SAME ROUTE
- 7.1.1.5. ELANDSRAND GOLD MINE TAXI RANK (Origin), FOCHVILLE MAIN TAXI RANK (Destination) -GPWRDMWETA1913(1001HC1001HD00050429)FROM ELANDSRAND D MINE TAXI RANK, PROCEED AND TURN LEFT INTO BLYVOOR ROAD, PROCEED AND TURN LEFT INTO N12, TURN RIGHT INTO ELANDSFONTEIN/FOCHVILLE ROAD, PROCEED AND TURN RIGHT INTO KOKOSI TOWNSHIP, TURN LEFT INTO BEN SHIBURU STREET, PROCEED INTO KOKOSI TAXI RANK, DROP OFF AND LOAD, RETURN BACK INTO ELANDSFONTEIN/FOCHVILLE ROAD, PROCEED TO ZENEX GARAGE DROP OFF AND LOAD, TURN RIGHT INTO STEYN STREET, TURN LEFT INTO SKOOL STREET, PROCEED INTO FOCHVILLE MAIN TAXI RANK, DROP OFF AND LOAD AND BACK THE SAME ROUTE.
- 7.1.1.6. ELANDSRAND GOLD MINE TAXI RANK (Origin), KHUTSONG EXTENSION 3 MAIN TAXI RANK (NXUMALO STREET) (Destination) - GPWRDMWETA1919(1001HC10000E00050430)FROM ELANDSRAND GOLD MINE MAIN TAXI RANK, LOAD, PROCEED AND TURN LEFT INTO BLYVOOR ROAD, AND TURN RIGHT INTO DEELKRAAL /WELDVERDIEND ROAD, PROCEEED AND TURN LEFT INTO DEELKRAAL MAIN ROAD, DROP - OFF AT DEELKRAAL VILLAGE, PROCEED TO DEELKRAAL MAIN TAXI RANK, DROP OFF AND LOAD, AND RETURN BACK ONTO DEELKRAL/WELVERDIEND ROAD, PROCEED AND TURN RIGHT INTO WELVERDIEND/CARLETONVILLE ROAD AND TURN LEFT INTO SEVENTEENTH AVENUE, TURN RIGHT INTO 15TH AVENUE, TURN LEFT INTO SOMPANNE DRIVE, TURN LEFT INTO NZWANZWA DRIVE, AND PROCEED UP TO EXT 3 TAXI RANK, DROP OFF, PROCEED TO CARLTONVILLE MAIN TAXI RANK, DROP OFF AND LOAD.

RETURN ROUTE, FROM CARLTONVILLE MAIN TAXI RANK, TURN RIGHT INTO OSMIUM STREET, TURN RIGHT INTO KAOLINE STREET, PROCEED AND TURN LEFT INTO DOLLOMITE STREET, TURN RIGHT INTO R501, TURN LEFT INTO BLYVOOR ROAD, PROCEED TO NEW VILLAGE, DROP OFF AND LOAD, PROCEED TO BLYVOOR SPAR DROP OFF AND LOAD, PROCEDD TO ELLANDSRAND MINE, DROP OFF AND LOAD AT MAIN TAXI RANK, PROCEED TO WEDELA ON WEDELA/ELANDSRAND MINE ROAD. ENTER WEDELA AT SECOND AVENUE, TURN RIGHT INTO THIRD AVENUE, TURN LEFT INTO FIRST AVENUE, ENTER THE WEDELA MAIN TAXI RANK

7.1.1.7. WEDELA MAIN TAXI RANK (Origin), WESTERN DEEP LEVEL MINE TAXI RANK (Destination) -GPWRDMWETA1904(10000B1001HE00050435)FROM WEDELA MAIN TAXI RANK, LOAD, PROCEED TO WESTERN DEEP LEVELS; MPONENG MINE AND SAVUKA MINE, DROP OFF AND LOAD, PROCEED TO EKHAYELIHLE SETTLEMENT, DROP OFF AND LOAD, PROCEED TO TAUTONA MINE DROP OFF AND LOAD.RETURN THE SAME ROUTE. SERVICES 5) 1 x 15 (Seating)

Gazette Number:

3) 14866 FRANCE KALANE STREET, EXTENSION11, KAGISO, 1754 KAGISO JHB BARA TRANSPORT

(18 May 2017)

GPGWR283(NEW APPLICATIONS)

- 1) AOGPGP0121949 2) BA THWALA 5607105632084
- 4) not available New OL
- 6)
- 7.1.) Proposed List of Routes
- 7.1.1.) Minibus taxi-type service
- 7.1.1.1. LERATONG HOSPITAL MAIN TAXI RANK (Origin), JOHANNESBURG PARK CITY MAIN TAXI RANK (Destination) -GPWRDMKJBTS0601(1001H91001KS10053947)DEPART FROM LERATONG HOSPITAL MAIN TAXI RANK, TURN RIGHT INTO ADCOCK STREET, PROCEED TO THE INTERCECTION AND TURN LEFT INTO MAIN REEF ROAD, PROCEED PASS ROODEPOORT, PASS ROBERTSVILLE, PASS STORMHILL, PASS HIGH GATE SHOPPING CENTER, PROCEED WITH R41 PASS CRISIS, PAS FORDSBURG, PROCEDD PASS JHB CENTRAL POLICE STATION INTO MARKET STREET, TURN LEFT INTO SOUR STREET, PROCEED AND TURN RIGHT INTO BREE STREE, PROCEED AND TURN LEFT INTO RISSIK STREET, TURN RIGHT INTO DE VILLIERS STREET, TURN LEFT INTO WANDERES STREET, PROCEED INTO JHB PARK CITY MAIN TAXI RANK.

RETURN TRIP: TURN RIGHT INTO WONDERES STREET, TURN RIGHT INTO DE VILLIERS, TURN RIGHT INTO RISSKIK, PROCEED AND TURN LEFT INTO WOLMARANS STREET, PROCEED AND TURN RIGHT INTO MI SOUTH, TURN RIGHT INTO M2 WEST ROODEPORT, PROCEED INTO MAIN REEF ROAD AND TURN RIGHT INTO ADCOCK STREET AND TURN LEFT INTO LERATONG HOSPITAL MAIN TAXI RANK DURING THE TRIPS, BOTH TO AND FROM THERE ARE DROP OFFS AND LOADS.

7.1.1.2. KRUGERSDORP STATION MAIN TAXI RANK (Origin), JOHANNESBURG PARK CENTRAL TAXI RANK/JACK MINCER (Destination) - GPWRDMKJBTS0602(1000CE1001KS10053948)DEPART FROM KRUGERSDORP STATION MAIN TAXI RANK,TURN RIGHT INTO MARKET STREET, PROCEED AND TURN RIGHT INTO LUIPARD STREET, PROCEED INTO MAIN ROAD, PROCEED AND PASS LUIPARDSVLEI STATION, PROCEED AND TURN RIGHT INTO ONDERKKERS ROAD, PROCEED RIGHT UP TO BRAAMFONTEIN, PROCEED INTO SMITH STREET, TURN RIGHT INTO HARRISON, TURN LEFT INTO DEVILLIERS, TURN LEFT INTO WONDERES AND LEFT INTO JHB PARK CITY MAIN TAXI RANK. BACK THE SAME ROUTE

DURING THE TRIPS, BOTH TO AND FROM THERE ARE DROP OFFS AND PICK-UPS, UP-TO AND AFTER HENDRIEK POTGIETER.

7.1.1.3. SWANNEVILLE (LUSAKA) EXT 2&3 MAIN TAXI RANK (Origin), JOHANNESBURG PARK CITY MAIN TAXI RANK (Destination) - GPWRDMKJBTS0603(1001HF1001KS10053949)DEPART FROM SWANNEVILLE (LUSAKA) EXT 2 AND 3, TURN RIGHT INTO THIRD AVENUE, PROCEED AND TURN LEFT INTO FIRST AVENUE, PROCEED AND TURN RIGHT INTO MAIN REEF ROAD RIGHT THROUGH TO JHB, PROCEED INTO MARKET STREET AND TURN LEFT INTO SOUR STREET, TURN RIGHT INTO BREE STREET AND TURN LEFT INTO RISSIK AND LEFT INTO WANDERES, TURN LEFT INTO THE PARK CITY MAIN TAXI RANK

RETURN TRIP :

FROM JHB PARK CITY MAIN TAXI RANK, TURN RIGHT INTO WANDERERS STREET, TURN RIGHT INTO DE VILIERS, TURN RIGHT INTO RISSIK STREET, PROCEED AND TURN LEFT INTO WOLMARANS STREET, PROCEED AND TURN RIGHT INTO M1 SOUTH, PROCEED AND TURN RIGHT INTO M2 WEST, PROCEED AND TURN LEFT INTO MAIN REEF ROAD STRAIGHT RIGHT THROUGH UNTILL YOU TURN LEFT INTO FIRST AVENUE, TURN RIGHT INTO THIRD AVENUE, TURN LEFT INTO THE SWANNEVILLE (LUSAKA) MAIN TAXI RANK EXT 2 AND 3

DURING THE TRIPS, BOTH TO AND FROM THERE ARE DROP OFFS AND PICK-UPS, UP-TO AND AFTER HIGH GATE SHOPPNG CENTER.

7.1.1.4. SWANEVILLE (LUSAKA) TEMPORARY ALLOCATED TAXI RANK AT THE BEGINNING OF SAN PIPER STREET (Origin), JOHANNESBURG PARK CITY MAIN TAXI RANK (Destination) -GPWRDMKJBTS0604(1001HF1001KS10053950)DEPART FROM SWANEVILLE(LUSAKA) TEMPORARY ALLOCATED TAXI RANK AT THE BEGINNING OF SAN PIPER STREET,PROCEED AND TURN RIGHT INTO GEBA STREET, PROCEED AND TURN RIGHT INTO MAIN REEF ROAD RIGHT THROUGH TO JHB, PROCEED INTO MARKET STREET AND TURN LEFT INTO SAUER STREET, TURN RIGHT INTO BREE STREET AND TURN LEFT INTO RISSIK, TURN RIGHT INTO DE VILLIERS AND LEFT INTO WANDERES, TURN LEFT INTO THE PARK CITY MAIN TAXI RANK **RETURN TRIP** :

FROM JHB PARK CITY MAIN TAXI RANK, TURN RIGHT INTO WANDERERS STREET, TURN RIGHT INTO DE VILIERS, TURN RIGHT INTO RISSIK STREET, PROCEED AND TURN LEFT INTO WOLMARANS STREET, PROCEED AND TURN RIGHT INTO M1 SOUTH, PROCEED AND TURN RIGHT INTO M2 WEST, PROCEED AND TURN LEFT INTO MAIN REEF ROAD STRAIGHT RIGHT THROUGH UNTILL YOU TURN LEFT INTO GEBA STREET, TURN LEFT INTO SAN PIPER STREET,PROCEED TO SWANEVILLE (LUSAKA) TEMPORARY ALLOCATED TAXI RANK AT THE BEGINNING OF SAN PIPER STREET.

DURING THE TRIPS, BOTH TO AND FROM THERE ARE DROP OFFS AND PICK-UPS, UP-TO HIGHGATE AND AFTER HIGHGATE ON RETURN TRIPS.

7.1.1.5. LERATONG HOSPITAL MAIN TAXI RANK (Origin), BARAGWANATH MAIN TAXI RANK (JOHANNESBURG) (Destination) - GPWRDMKJBTS0605(1001FB1001GE10053951)DEPART FROM LERATONG HOSPITAL MAIN TAXI RANK, TURN RIGHT INTO ADCOCK ROAD, PROCEED INTO IMPALA ROAD RIGHT THROUGH UP TO PROTEA GLEN, TURN LEFT BOULEVARD ROAD, PROCEED TO MDLALOSE ROAD, TURN RIGHT INTO NDABA STREET, TURN LEFT INTO M68, PROCEED RIGHT THROUGH UP TO BARAGWANATH HOSPTAL MAIN TAXI RANK. RETURN USING SAME ROUTE DURING THE TRIPS TO BARAGWANATH HOSPITAL MAIN TAXI RANK THERE IS ONLY OFFLOADING AND

DURING THE TRIPS TO BARAGWANATH HOSPITAL MAIN TAXI RANK THERE IS ONLY OFFLOADING AND PICK-UPS ON RETURN TRIPS ONLY.

7.1.1.6. SWANEVILLE (LUSAKA) TEMPORARY ALLOCATED TAXI RANK AT THE BEGINNING OF SAN PIPER STREET (Origin), BARAGWANATH MAIN TAXI RANK (JOHANNESBURG) (Destination) -GPWRDMKJBTS0606(1001HF1001GE10053952)DEPART FROM SWANNEVILLE (LUSAKA) TEMPORARY ALLOCATED TAXI RANK AT THE BEGINNING OF SAN PIPER STREET, PROCEED AND TURN RIGHT INTO MAIN REEF ROAD, PRCEED AND TURN LEFT INTO IMPALA ROAD RIGHT THROUGH UP TO PROTEA GLEN, TURN LEFT INTO BOULEVARD ROAD, PROCEED TO MDLALOSE ROAD, TURN RIGHT INTO INDABA DRIVE, TURN LEFT INTO M68, PROCEED RIGHT THROUGH UP TO BARAGWANATH HOSPTAL MAIN TAXI RANK. RETURN USING SAME ROUTE DURING THE TRIPS TO BARAGWANATH HOSPITAL MAIN TAXI RANK THERE IS ONLY OFFLOADING AND PICK-UPS ON RETURN TRIPS ONLY.

- 7.1.1.7. LERATONG HOSPITAL MAIN TAXI RANK (Origin), LENASIA STATION MAIN TAXI RANK (Destination) -GPWRDMKJBTS0607(1001FB1001HJ10053953)DEPART FROM LERATONG MAIN TAXI RANK, TURN RIGHT INTO ADCOCK ROAD, ENTER INTO IMPALA ROAD,PROCEED INTO R558, PASS GREEN VILLAGE AND PROTEA GLEN T-JUCTION, TURN LEFT INTO R559, CROSS POTCH ROAD. TURN LEFT INTO R558 TO LENZ/SYFERFONTEIN. PROCEED ON R558 LENS ROAD, CROSS OVER RAIL LINE AND TURN RIGHT INTO LENASIA DRIVE - INTO THE LENASIA STATION MAIN RANK ON THE LEFT. VARIOUS PICK-UPS AND DROP-OFFS ALONG THE ROAD TO AND FROM
- 7.1.1.8. SWANEVILLE (LUSAKA) TEMPORARY ALLOCATED TAXI RANK AT THE BEGINNING OF SAN PIPER STREET (Origin), RANDFONTEIN MAIN TAXI RANK (Destination) - GPWRDMKJBTS0608(1001HF1001G510053954)FROM SWANEVILLE MAIN TAXI RANK ROAD PASS EXT 12, ENTER GEBA STREET INTO KAGISO AVENUE, TURN LEFT INTO MAIN REEF ROAD, R41, PROCEED AND TURN RIGHT INTO M13, ALTERNATIVELY STRAIGHT THROUGHT R41 UNTIL YOU ENTER OLD MAIN REEF ROAD, ENTER AZAADVILLE, TURN LEFT INTO TAJ MAHAL, TURN RIGHT INTO AZAADVILE AVE, TURN RIGHT INTO OLD MAIN REEF ROAD, PASS PONGWENI, TURN LEFT INTO MAIN REEF R28, TURN INTO CEMETRY RD, LEFT INTO RAILWAY STREET, TURN RIGHT INTO SUTHERLAND, TURN RIGHT INTO THE STATION MAIN TAXI RANK. RETURN BACK THE SAME ROUTE.

DROP OFF IN AZAADVILLE ON FORWARD TRIP AND PICK UP ON RETURN TRIP.

7.1.1.9. SWANNEVILLE (LUSAKA) EXT 2&3 MAIN TAXI RANK (Origin), RANDFONTEIN STATION MAIN TAXI RANK (Destination) - GPWRDMKJBTS0609(1001HF1001G110053955)FORM SWANNEVILLE (LUSAKA) EXT2 & 3 MAIN TAXI RANK, TURN RIGHT INTO THIRD AVE, TURN LEFT INTO FIRST AVE, TURN LEFT INTO MAIN FEEF RD R41, PROCEED AND TURN LEFT INTO MALGHUM RD, PASS RANDFONTEIN POLICE STATION INTO SUTHERLAND AVE, TURN RIGHT INTO STATION RD INTO MAIN RANK

RETURN ROUTE: FROM THE STATION MAIN RANK TURN LEFT INTPO STATION MAIN RD, ENTER RAILWAY STREET, TURN RIGHT INTO 9TH STREET TURN LEFT INTO MAIN REEF RD R28, TURN RIGHT INTO MAIN REEF RD R41, TURN RIGHT INTO FIRST AVE, TURN RIGHT INTO THIRD AVE AND ENTER THE MAIN RANK

FROM MALGHUM RD DROP OFF ONLY ALONG THE RD ON THE FOWARD TRI, BACK TRIPS PICK-UPS ONLY AS FROM R41

7.1.1.1 SWANNEVILLE (LUSAKA) EXT 2&3 MAIN TAXI RANK (Origin), KRUGERSDORP PRETORIA STREET MAIN TAXI RANK (Destination) - GPWRDMKJBTS0610(1001HF1001GA00053956)FROM SWANNEVILLE (LUSAKA) MAIN TAXI RANK EXT 2 & 3, TURN RIGHT INTO FIRST AVENUE, PROCEED TO THE T-JUNCTION AND TURN RIGHT INTO R41, TURN LEFT INTO M13, PROCEED TO R28 AND TURN LEFT, TURN RIGHT INTO MONUMENT STREET, TURN RIGHT INTO KRUGER STREET, TURN LEFT INTO COMMISSIONER STREET, TURN RIGHT INTO FOUNTAIN STREET AND ENTER THE KRUGERSDORP PRETORIA STREET MAIN TAXI RANK.

RETURN TRIP

FROM KRUGERSDORP PRETORIA STREET MAIN TAXI RANK, TURN LEFT INTO PRETOIA STREET, TURN RIGHT INTO PARDEKRAAL AVENUE, PROCEED TO M13, TURN RIGHT INTO MAIN REEF RD R41, TURN LEFT INTO FIRST AVE, TURN RIGHT INTO THIRD AVE LEADING TO THE SWANNEVILLE (LUSAKA) MAIN TAXI RANK EXT 2 AND 3

FORWAD PICK UP ALONG THE ROUTE TO KRUGERSDORP, ON RETURN TRIP START PICK UP FROM M13.

7.1.1.1 SWANEVILLE (LUSAKA) TEMPORARY ALLOCATED TAXI RANK AT THE BEGINNING OF SAN PIPER STREET (Origin), LERATONG HOSPITAL MAIN TAXI RANK (Destination) -GPWRDMKJBTS0611(1001HF1001FB00053957)FROM SWANEVILLE (LUSAKA) TEMPORARY ALLOCATED TAXI RANKB AT THE BEGINNING OF SAN PIPER STREET , ENTER SAN PIPER, PASS EXT 12, TURN RIGHT GEBA STREET, TURN RIGHT INTO MAIN REEF RD R41, TURN LEFT INTO ADCOCK, TURN LEFT INTO THE LERATONG HOSPITAL MAIN TAXI RANK

FROM, TURN RIGHT INTO ADCOCK, TURN RIGHT INTO MAIN REEF RD R41, TURN LEFT INTO GEBA TREET, TURN LEFT INTO SAN PIPER AND ENTER THE SWANNEVILLVE (LUSAKA) TEMPORARY ALLOCATED MAIN TAXI RANK AT THE BEGINING

LEFT ONTO SWANEVILLE ROAD VIA EXTENSION 12, TURN RIGHT INTO MAIN REEF ROAD R41, TURN LEFT INTO IMPALA ROAD RANK ON THE LEFT SIDE SAME IN RETURN.

PICK UP ON FORWARD TRIP AND RETURN TRIP ALONG THE ROUTE

 7.1.1.1 SWANNEVILLE (LUSAKA) EXT 2&3 MAIN TAXI RANK (Origin), LERATONG HOSPITAL MAIN TAXI RANK (Destination)

 GPWRDMKJBTS0612(1001HF1001FB00053958)FROM SWANNEVILLE (LUSAKA) MAIN TAXI RANK EXT 2 & 3 , TURN RIGHT INTO 3RD, TURN LEFT INTO 1ST AVE, TURN RIGHT INTO R41 MAIN REEF RD, PASS EXT12, PROCEED TO LERATONG HOSPITAL, TURN LEFT INTO ADCOCK, TURN LEFT INTO LERATONG HOSPITAL MAIN TAXI RANK

RETURN ROUTE,

FROM THE LERATON HOSPITAL MAIN TAXI RANK, TURN RIGHT INTO ADCOCK, TURN RIGHT INTO MAIN REEF R41, PROCEED ALONG R41, TURN LEFT INTO 1ST, TURN RIGHT INTO 3RD AVE AND ENTER ENTER SWANNEVILLE (LUSAKA) MAIN TAXI RANK EXT 2 & 3

FORWARD AND RETURN TRIPS DROP OFFS AND PICK UPS ALONG THE ROUTE

7.1.1.1 SWANEVILLE (LUSAKA) TEMPORARY ALLOCATED TAXI RANK AT THE BEGINNING OF SAN PIPER STREET (Origin), ROODEPOORT AT LAPIES TEMPORARY TAXI RANK IN VAN WYK STREET (Destination) -GPWRDMKJBTS0613(1001HF1001HI10053959)FROM SWANNEVILLE TEMPORARY ALLOCATED TAXI RANK AT THE BEGINNING OF SAN PIPER STREET, PROCEED AND TURN RIGHT INTO GEBA STREET, PASS EXT 12 TURN RIGHT INTO MAIN REEF RD R41, PASS WITPOORTJIE INTO ROODEPOORT, TURN LEFT INTO DURBAN DEEP CROSSING INTO GUSTAV RD, TURN LEFT INTO GOUD, JOIN HADEL STREET, TURN RIGHT INTO PRESIDENT SQUARE STREET, JOIN VAN WYK, ENTER TEMPORARY RANK AT CONER VAN WYK AND GOVERNMENT STREETS,

RETURN,

FROM ROODEPOORT AT LAPIES TEMPORARY TAXI RAXI RANK IN VAN WYK STREET TURN RIGHT INTO GOV STREET, TURN RIGHT INTO MARE STREET, TURN LEFT INTO GUSTAV, TURN RIGHT INTO MAIN REEF RD R41, PROCEED ALONG R41, TURN LEFT INTO GEBA STREET, TURN LEFT INTO SAN PIPER AND ENTER SWANNEVILLE TEMPORARY ALLOCATED TAXI RANK AT THE BEGINNING OF SAN PIPER STREET

PICK UPS AND DROP OFFS ON BOTH FORWARD AND RETURN TRIPS ALONG THE ROUTE

7.1.1.1 SWANNEVILLE (LUSAKA) EXT 2&3 MAIN TAXI RANK (Origin), KRUGERSDORP (PRETORIUS STREET) TAXI RANK (Destination) - GPWRDMKJBTS0614(1001HF1000CE00053960)FROM RIETVLEI EXT 1 VIA EXT 2 & 3, TURN RIGHT INTO MAIN REEF ROAD, LEFT INTO K13 TO KRUGERSDORP, PRETORIUS STREET TAXI RANK. SAME IN RETURN

CANCELLED REFER TO ROUTE WRDM0152

7.1.1.1 TSEPISONG LOCATION EXT 1 MAIN TAXI RANK (Origin), BARAGWANATH MAIN TAXI RANK (JOHANNESBURG) (Destination) - GPWRDMKJBTS0615(1001HI1001GE00053962)FROM TSEPISONG LOCATION EXT 1 MAIN TAXI RANK, PROCEED TO EXT 2 MAIN RANK PICK UP POINT, PROCEED INTO IMPALA ROAD RIGHT THROUGH UP TO PROTEA GLEN, TURN LEFT INTO BOULEVARD ROAD, PROCEED TO MDLALOSE ROAD, TURN RIGHT INTO NDABA STREET, TURN LEFT INTO M68, PROCEED RIGHT THROUGH UP TO BARAGWANATH HOSPTAL MAIN TAXI RANK. RETURN USING SAME ROUTE DURING THE TRIPS TO BARAGWANATH HOSPITAL MAIN TAXI RANK THERE IS ONLY OFFLOADING AND PICK-UPS ON RETURN TRIPS ONLY.

7.1.1.1 TSEPISONG LOCATION EXT 1 MAIN TAXI RANK (Origin), JOHANNESBURG (FRAZER STREET) TEMPORARY ALLOCATED STREET (Destination) - GPWRDMKJBTS0616(1001HI1001RY00053963)FROM TSIPISONG LOCATION EXT 1 MAIN TAXI RANK, PROCEED TO EXT 2 MAIN RANK PICK UP POINT, PROCEED AND TURN LEFT INTO TO IMPALA RD, TURN RIGHT INTO MAIN REEF RD, PROCEED PASS ROODEPOORT, PASS ROBERTSVILLE, PASS STORMHILL, PASS HIGH GATE SHOPPING CENTER, PROCEED WITH R41 PASS CRISIS, PAS FORDSBURG, PROCEDD PASS JHB CENTRAL POLICE STATION INTO MARKET STREET, TURN LEFT INTO SOUR STREET, PROCEED AND TURN RIGHT INTO BREE STREET, TURN RIGHT INTO FRAZER STREET, ENTER TEMPORARY ALLOCATED TAXI RANK.

RETURN TRIP, TURN RIGHT INTO JEPPE, TURN RIGHT INTO SAUER STREET, STRAIGHT ALONG QUEEN ELIZABERTH BRIDGE, PROCEED AND TURN LEFT INTO WOLMARANS STREET, PROCEED AND TURN RIGHT INTO MI SOUTH, TURN RIGHT INTO M2 WEST ROODEPORT, PROCEED INTO MAIN REEF ROAD. TURN LEFT INTO IMPALA AND RIGHT INTO TSEPISONG LOCATION EXT 2 PICK UP POINT AND PROCEED TO EXT 1 MAIN TAXI RANK.

ON BACKWARD TRIP PICK UP FROM HIGHGATE, FORWARD TRIP ONLY OFFLOAD FROM HIGHGATE TO JHB

7.1.1.1 TSEPISONG LOCATION EXT 1 MAIN TAXI RANK (Origin), LENASIA MAIN TAXI RANK (Destination) -GPWRDMKJBTS0617(1001HI1001HJ00053964)FROM TSEPISONG LOCATION EXT 1 MAIN TAXI RANK, PROCEED TO EXT 2 MAIN RANK PICK UP POINT, ENTER INTO IMPALA ROAD,PROCEED INTO R558, PASS GREEN VILLAGE AND PROTEA GLEN T-JUCTION, TURN LEFT INTO R559, CROSS POTCH ROAD. TURN LEFT INTO R558 TO LENZ/SYFERFONTEIN. PROCEED ON R558 LENS ROAD, CROSS OVER RAIL LINE AND TURN RIGHT INTO LENASIA DRIVE - INTO THE LENASIA STATION MAIN RANK ON THE LEFT. RETURN BACK THE SAME ROUTE

VARIOUS PICK-UPS AND DROP-OFFS ALONG THE ROAD TO AND FROM

- 1) AOGPGP0121854 2) I MUTSHINYALO 7511075612084 8
- o not available New OL
- 4) not available New OI6)

- 3) 12856 KAGISO EXT8, KAGISO, MOGALE CITY, 1754 GREATER KRUGERSDORP TAXI ASSOCIATION
- 5) 1 x 15 (Seating)
- Gazette Number: GPGWR283(NEW APPLICATIONS) (18 May 2017)

- 7.1.) Proposed List of Routes
- 7.1.1.) Minibus taxi-type service
- 7.1.1.1. Kagiso Ext 12 Main Taxi Rank (Origin), Leratong Hospital Main Taxi Rank (Destination) -GPWRDMGKTA0418(1001FC1000CO00050130)FROM KAGISO EXT 12 MAIN TAXI RANK, LOAD, TURN RIGHT INTO GEBA STREET, PROCEED AND TURN RIGHT INTO MAIN REEF ROAD, PROCEED AND TURN LEFT INTO ADCOCK STREET, TURN LEFT INTO THE LERATONG HOSPITAL MAIN TAXI RANK, DROP OFF AND LOAD.RETURN BACK USING SAME ROUTE
- 7.1.1.2. Kagiso Ext 12 Main Taxi Rank (Origin), CHAMDOR PILLANS STREET DROP OFF AND PICK UP POINT (Destination) -GPWRDMGKTA0419(1001FC1001FE00050131)FROM KAGISO EXT 12 MAIN TAXI RANK, LOAD, TURN RIGHT INTO GEBA STREET, TURN LEFT INTO JACOB STREET, PROCEED AND TURN RIGHT INTO FRANSEN STREET, TURN LEFT INTO MCLEAN STREET AND TURN LEFT INTO PILLANS STREET, DROP OFF AND LOAD, PROCEED AND TURN LEFT INTO JACOB STREET, TURN RIGHT INTO GEBA AND PROCEED TO KAGISO EXT 12 MAIN TAXI RANK.
- 7.1.1.3. KAGISO EXT 12, 13, 14 MAIN TAXI RANK AT GEBA STREET (Origin), Monument Shopping Center Taxi Rank (Krugersdorp) (Destination) - GPWRDMGKTA0417(1001FF1000CW00050132)FROM KAGISO EXT 12, 13, 14 MAIN TAXI RANK AT GEBA STREET, LOAD, TURN RIGHT INTO GEBA STREET, TURN LEFT INTO JACOB STREET, AND TURN RIGHT FRASEN STREET, TURN RIGHT INTO MCLEAN, TURN LEFT INTO ADCOCK STREET, PROCEED PASS MAIN STREET, TURN RIGHT INTO BARRAT STREET, TURN LEFT INTO VOORTREKKER ROAD, PROCEED AND TURN RIGHT INTO MONUMENT SHOPPING COMPLEX MAIN TAXI RANK, DROP OFF AND LOAD, RETURN USING THE SAME ROUTE BACK TO KAGISO EXT 12, 13 AND 14 TAXI RANK AT GEBA STREET.
- 7.1.1.4. KAGISO EXT 6 TEMPORARY ALLOCATED TAXI RANK (BOMENO STREET) (Origin), LERATONG HOSPITAL MAIN TAXI RANK (Destination) - GPWRDMGKTA0421(1001FH1001FB00050133)FROM KAGISO EXT 6 TEMPORARY ALLOCATED TAXI RANK, LOAD, PROCEED INTO BOMENO STREET, TURN LEFT INTO UTHWANONG STREET, PROCEED AND TURN RIGHT INTO GEBA STREET, TURN LEFT INTO MAIN REEF ROAD, TURN LEFT INTO ADCOCK STREET, PROCEED AND TURN LEFT INTO LERATONG HOSPITAL MAIN TAXI RANK, DROP OFF AND LOAD.RETURN USING SAME ROUTE.
- 7.1.1.5. Kagiso Ext 12 Main Taxi Rank (Origin), LUIPAARDSVLEI STATION MAIN TAXI RANK (Destination) -GPWRDMGKTA0416(1001FC1000CV00050134)FROM KAGISO EXT.12 MAIN TAXI RANK, LOAD, TURN RIGHT INTO GEBA STREET, PROCEED AND TURN LEFT INTO JACOB STREET, PROCEED AND TURN RIGHT INTO FRANSEN STREET, PROCEED AND TURN RIGHT INTO MACLEAN STREET, PROCEED AND TURN LEFT INTO ADCOCK STREET, PROCEED PASS MAIN REEF ROAD, TURN LEFT INTO BARRAT ROAD, TURN LEFT INTO THE LUIPAARDSVLEI STATION MAIN TAXI RANK, DROP OFF AND LOAD. RETURN USING THE SAME ROUTE BACK TO KAGISO MAIN TAXI RANK
- 7.1.1.6. Kagiso Main Taxi Rank (Kagiso) (Origin), Leratong Hospital Main Taxi Rank (Destination) -GPWRDMGKTA0423(1000CB1000CO00050135)FROM KAGISO MAIN TAXI RANK, LOAD, TURN LEFT INTO KAGISO AVENUE, PROCEED TO KAGISO MALL, DROP OFF, TURN LEFT INTO MAIN REEF AND TURN LEFT NTO ADCOCK STREET, PROCEED AND TURN LEFT INTO LERATONG HOSPITAL MAIN TAXI RANK, DROP OFF AND LOAD. RETURN USING SAME ROUTE.
- 7.1.1.7. KAGISO MAIN TAXI RANK (SONOP GARAGE) (Origin), Johannesburg Temporary allocated Taxi Rank (C/o Plein and King George Street) (Destination) - GPWRDMGKTA0404(1001F91001F710050136)FROM KAGISO MAIN TAXI RANK, LOAD, TURN RIGHT INTO KAGISO AVENUE, PROCEED AND JOIN TUDOR ROAD. TURN LEFT INTO STATION STREET AND TURN RIGHT INTO WINDSOR ROAD, PROCEED AND TURN LEFT INTO LUIPAARD STREET, TURN RIGHT INTO BARRAT ROAD, PROCEED INTO ONTDEKKERS ROAD, PROCEED INTO SMITH STREET, TURN RIGHT INTO KING GEORGE STREET, TURN RIGHT INTO NOORD STREET, DROP OFF AND LOAD.
- 7.1.1.8. Kagiso Main Taxi Rank (Kagiso) (Origin), Chamdor Industrial area (* Round route back to origin) (Destination) -GPWRDMGKTA0403(1000CB1001F600050137)FROM KAGISO MAIN TAXI RANK, LOAD, TURN RIGHT INTO KAGISO AVENUE, TURN RIGHT INTO JACOB STREET, PROCEED AND TURN LEFT INTO FRANSEN STREET, PROCEED AND TURN RIGHT INTO MACLEAN STREET, TURN RIGHT INTO ADCOCK STREET IN CHAMDOR, DROP OFF AND LOAD, TURN BACK AND RETURN BACK USING SAME ROUTE TO KAGISO MAIN TAXI RANK.
- 7.1.1.9. Leratong Hospital Main Taxi Rank (Origin), WITPOORTJIE SHOPPING CENTER MAIN TAXI RANK (Destination) -GPWRDMGKTA0420(1000CO1001FI00050138)FROM LERATONG HOSPITAL MAIN TAXI RANK, LOAD, TURN LEFT INTO ADCOCK STREET, TURN RIGHT INTO SHANNON STREET, TURN LEFT INTO BELL STREET, TURN RIGHT INTO DUBLIN STREET AND TURN RIGHT INTO OLIVER STREET, PROCEED UNTIL PICK N' PAY SHOPPING CENTRE, DROP OFF AND LOAD. RETURN BACK USING SAME ROUTE

- 7.1.1.1 Leratong Hospital Main Taxi Rank (Origin), CHAMDOR DROP OFF AND PICK UP POINT AT FRANSEN STREET (Destination) - GPWRDMGKTA0412(1000CO1001FD00050139)FROM LERATONG HOSPITAL MAIN TAXI RANK, LOAD, TURN LEFT INTO ADCOCK STREET, TURN LEFT INTO MCLEAN STREET, PROCEED AND TURN LEFT INTO FRANSEN STREET, TURN LEFT INTO JACOB STREET AND TURN RIGHT INTO ADCOCK AVENUE, PROCEED AND TURN RIGHT INTO LERATONG HOSPITAL MAIN TAXI RANK.DROP OFF AND PICK UP ALONG THE ROUTE
- 7.1.1.1 KAGISO MAIN TAXI RANK (SONOP GARAGE) (Origin), LERATONG HOSPITAL MAIN TAXI RANK (Destination) -GPWRDMGKTA0410(1001F91001FB00050140)FROM KAGISO SONOP MAIN TAXI RANK, LOAD, TURN RIGHT INTO SEBENZISA STREET, TURN LEFT INTO MOOROSI, TURN LEFT INTO THEMBA STREET, AND TURN LEFT INTO KAGISO AVENUE, AND TURN RIGHT INTO SEBENZISA STREET, AND TURN LEFT INTO GEBA STREET, AND TURN RIGHT INTO JACOB STREET, AND TURN RIGHT INTO ADCOCK STREET, AND ENTER THE LERATONG HOSPITAL MAIN TAXI RANK, DROP OFF AND LOAD AND RETURN USING SAME ROUTE.
- 7.1.1.1 KAGISO MAIN TAXI RANK (SONOP GARAGE) (Origin), PRETORIA STATION MAIN TAXI RANK (BOSMAN STREET) (Destination) - GPWRDMGKTA0407(1001F91001FJ10050141)FROM KAGISO SONOP MAIN TAXI RANK, LOAD, TURN RIGHT INTO KAGISO AVENUE, TURN LEFT INTO STATION ROAD, TURN LEFT INTO WINDSOR STREET, TURN RIGHT INTO PARDEKRAAL ROAD, TURN LEFT INTO LUIPAARD STREET, TURN RIGHT INTO MARKET, PROCEED INTO R28, PROCEED AND JOIN N14, PROCEED UNTIL YOU ENTER BEN SCHOEMAN ROAD, PROCEED AND ENTER PRETORIA AT C-MAXIMUM PRISON ON POTGIETER STREET, TURN RIGHT INTO JACOB MAREE STREET, PROCEED AND ENTER BOSMAN STREET MAIN TAXI RANK, DROP OFF AND LOAD,

ALTENATIVELY,

FROM POTGIETER STREET, TURN LEFT INTO PROES STREET, TURN LEFT INTO JERUSALEM STREET AND PROCEED TO MARABASTAD TAXI RANK, OFFLOAD ONLY AND RETURN BACK TO BOSMAN STATION MAIN TAXI RANK.RETURN BACK THE SAME ROUTE TO KAGISO SONOP MAIN TAXI RANK

7.1.1.1 KAGISO MAIN TAXI RANK (SONOP GARAGE) (Origin), KRUGERSDORP MAIN TAXI RANK (Pretoria Street) (Destination) - GPWRDMGKTA0409(1001F91000CD00050142)FROM KAGISO SONOP MAIN TAXI RANK, LOAD, TURN RIGHT INTO KAGISO AVENUE, PROCEED TO KAGISO 1, TURN RIGHT INTO DASTILE STREET, PROCEED AND TURN LEFT INTO AINSLIE AVENUE, PROCEED AND TURN LEFT INTO MACLEAN STREET, PROCEED AND TURN RIGHT INTO TUDOR ROAD, PROCEED AND TURN LEFT INTO STATION ROAD, PROCEED AND TURN LEFT INTO WINSOR ROAD, PROCEED AND TURN RIGHT INTO R28 PAARDEKRAAL ROAD, TURN LEFT INTO COMMISSIONER STREET, TURN RIGHT INTO FOUNTAIN STREET, PROCEED AND TURN RIGHT INTO PRETORIA STREET, PROCEED AND ENTER THE KRUGERSDORP PRETORIA STREET MAIN TAXI RANK, DROP OF AND LOAD.

ALTERNATIVE ROUTE:

FROM CNR SEBENZISA AND KAGISO DRIVE MINI RANK, TURN LEFT INTO SEBENZISA DRIVE, PROCEED AND PASS KAGISO AVENUE, PROCEED AND TURN LEFT INTO MOOROSI STREET, PROCEED AND TURN LEFT INTO THEMBA DRIVE, PROCEED AND TURN LEFT INTO KAGISO AVENUE, PROCEED AND TURN LEFT INTO OTLEGA DRIVE, PROCEED AND TURN RIGHT INTO K13, PROCEED INTO PAARDEKRAAL DRIVE R28, PROCEED AND TURN LEFT INTO LUIPAARD STREET, PROCEED AND TURN RIGHT INTO MARKET STREET, PROCEED AND TURN LEFT INTO COMMISSIONER STREET, PROCEED AND TURN RIGHT INTO FOUNTAIN STREET, PROCEED AND TURN RIGHT INTO FOUNTAIN STREET, PROCEED AND TURN RIGHT INTO PRETORIA STREET, PROCEED AND ENTER THE KRUGERSDORP PRETORIA STREET MAIN TAXI RANK.

RETURN USING SAME ROUTES

- 7.1.1.1 KAGISO MAIN TAXI RANK (SONOP GARAGE) (Origin), LUIPAARDSVLEI STATION MAIN TAXI RANK (Destination) -GPWRDMGKTA0408(1001F91000CV00050143)FROM KAGISO SONOP MAIN TAXI RANK, LOAD, TURN RIGHT INTO KAGISO AVENUE, PROCEED TO KAGISO 1, TURN RIGHT INTO DASTILE STREET, PROCEED AND TURN LEFT INTO AINSLIE AVENUE, PROCEED AND TURN LEFT INTO MACLEAN STREET, PROCEED AND TURN RIGHT INTO TUDOR ROAD, PROCEED AND TURN LEFT INTO STATION ROAD, PROCEED AND TURN RIGHT INTO WINSOR ROAD, PROCEED AND TURN LEFT MAIN REEF ROAD, PROCEED AND TURN RIGHT INTO BARRAT ROAD, PROCEED AND TURN RIGHT INTO THE LUIPAARDSVLEI STATION MAIN TAXI RANK, DROP OFF AND LOAD. RETURN THE SAME ROUTE DROP OFF AND PICK UP ALONG THE ROUTE.
- 7.1.1.1 KAGISO MAIN TAXI RANK (SONOP GARAGE) (Origin), Monument Shopping Center Taxi Rank (Krugersdorp) (Destination) - GPWRDMGKTA0405(1001F91000CW00050144)FROM KAGISO SONOP MAIN TAXI RANK, LOAD, TURN RIGHT INTO KAGISO AVENUE, PROCEED TO KAGISO 1, TURN RIGHT INTO DASTILE STREET, PROCEED AND TURN LEFT INTO AINSLIE AVE, PROCEED AND TURN LEFT INTO MACLEAN STREET, PROCEED AND TURN RIGHT INTO TUDOR ROAD, PROCEED AND TURN LEFT INTO STATION ROAD, PROCEED AND TURN RIGHT INTO WINSOR ROAD, PROCEED AND TURN LEFT MAIN REEF ROAD, PROCEED AND TURN RIGHT INTO BARRAT ROAD, TURN LEFT RESNICK STREET, PROCEED AND TURN LEFT INTO VOORTREKKER ROAD, PROCEED AND TURN RIGHT INTO ATHOS CENTER TEMPORARY ALLOCATED TAXI RANK DROP OFF AND LOAD AND RETURN BACK USING SAME ROUTE.

- 7.1.1.1 KAGISO MAIN TAXI RANK (SONOP GARAGE) (Origin), Westgate Main Taxi Rank (Roodepoort) (Destination) -GPWRDMGKTA0406(1001F91001F810050145)FROM KAGISO SONOP MAIN TAXI RANK, LOAD, TURN RIGHT INTO KAGISO AVENUE, PROCEED INTO TUDOR ROAD, PROCEED AND TURN LEFT INTO STATION STREET, TURN LEFT INTO WINDSOR ROAD, AND TURN LEFT INTO LUIPAARD ROAD, PROCEED AND TURN RIGHT INTO BARRAT ROAD, TURN RIGHT INTO ONTDEKKERS ROAD, PROCEED AND TURN RIGHT INTO BOONEY-DOONE STREET, TURN RIGHT INTO WEST GATE SHOPPING CENTRE MAIN TAXI RANK. DROP OFF AND LOAD.RETURN BACK USING SAME ROUTE DROP OFF AND LOAD AT WILRO GATE AND PRINCESS CROSSING ON FORWARD AND RETURN TRIPS.
- 7.1.1.1 KAGISO MAIN TAXI RANK (SONOP GARAGE) (Origin), Kagiso Ext 12 Main Taxi Rank (Destination) -GPWRDMGKTA0411(1001F91001FC00050146)FROM KAGISO SONOP MAIN RANK, LOAD TURN RIGHT INTO SEBENZISA STREET, TURN RIGHT TO GEBA STREET, PROCEED PASS MAIN REEF ROAD UNTIL KAGISO EXT 12 MAIN TAXI RANK, DROP OFF AND PICK UP, TURN LEFT INTO SANPIPER STREET, PROCEED TO SWANNEVILLE AND DROP OFF ALONG THE ROUTE. RETURN TO KAGISO SONOP ON THE SAME ROUTE
- 7.1.1.1 Kagiso Main Taxi Rank (Kagiso) (Origin), Witpoortjie Shopping Center Temporary allocated Taxi Rank (Destination) -GPWRDMGKTA0402(1000CB1001F500050147)FROM KAGISO MAIN TAXI RANK, LOAD, TURN RIGHT INTO SEBENZISA DRIVE, TURN LEFT INTO GEBA STREET, TURN RIGHT INTO ADCOCK STREET, TURN RIGHT INTO SHANON STREET, TURN LEFT INTO BELL STREET, PROCEED AND TURN RIGHT INTO DUBLIN STREET, PROCEED AND TURN RIGHT INTO OLIVER STREET, TURN RIGHT INTO WITPOORTJIE SHOPPING CENTER TEMPORARY ALLOCATED TAXI RANK. DROP OFF AND LOAD AND RETURN BACK USING SAME ROUTE.
- 7.1.1.1 Kagiso Main Taxi Rank (Kagiso) (Origin), Vlakfontein Temporary Allocated Taxi Rank (Destination) -GPWRDMGKTA0401(1000CB1001F310050148)FROM KAGISO MAIN TAXI RANK, LOAD, TURN RIGHT INTO SEBENZISA DRIVE, TURN LEFT INTO GEBA STREET, PROCEED AND TURN RIGHT INTO JACOB STREET, TURN RIGHT INTO ADCOCK STREET, PROCEED INTO IMPALA ROAD, PROCEED TO VLAKFONTEIN TEMPORARY ALLOCATED TAXI RANK, DROP OFF AND LOAD AND RETURN USING SAME ROUTE
- 7.1.1.2 KAGISO EXT 8 TEMPORARY ALLOCATED TAXI RANK (OTLEGA STREET) (Origin), Leratong Hospital Main Taxi Rank (Destination) - GPWRDMGKTA0422(1001FG1000CO00050149)FROM KAGISO EXT 8 TEMPORARY ALLOCATED TAXI RANK, LOAD, PROCEED INTO OTLEGA STREET, TURN LEFT INTO GEBA STREET, TURN RIGHT INTO JACOB STREET, TURN RIGHT INTO ADCOCK STREET, TURN RIGHT INTO LERATONG HOSPITAL MAIN TAXI RANK, DROP OFF AND LOAD.RETURN USING THE SAME ROUTE

- 1) AOGPGP0121616 2) C MAKIA 7709020325089 2
- 3) 1266B ZONE 9, MEADOWLANDS, JOHANNESBURG, 1852 MEADOWLANDS DUBE NOORD TAXI OWNERS ASSOCIATION

4) LGPGP01111679 Transfer of OL

6)

5) 1 x 15 (Seating)

Gazette Number: GPGWR284(MBT APPLICATIONS) (31 May 2017)

7.1.) Proposed List of Routes

7.1.1.) Minibus taxi-type service

7.1.1.1. DUBE STATION (Origin), VAN ONSELEN (Meadowlands (Zone1-10)) (Destination) -GPCOJ(MDN)5601(1001YE133N8000058475)FROM DUBE STATION TEMPORARY ALLOCATED TAXI RANK LOAD,TURN RIGHT INTO UMKUZE STREET (CNR UMKHUZE AND BICKLEY STR), TURN LEFT FORBES STREET,PROCEED STRAIGHT AND TURN LEFT INTOVAN ONSELEN ROAD,PROCEED STRAIGHT INTO MEZODO TEMPORARY ALLOCATED TAXI RANK DROP OFF AND LOAD.

RETURN ROUTE: FROM TAXI RANK, TURN LEFT INTO VAN ONSELEN STREET CORNER VAN ONSELEN AND ROODEPOORT RD, TURN LEFT INTO BEER HALL,TURN RIGHT INTOI MASEU STREET DROP OFF AND LOAD,TURN RIGHT INTO FORBES STREET,PROCEED STRAIGHT AND JOIN VAN ONSELEN STREET, TURN LEFT INTO FORBES STREET, TURN RIGHT OINTO ODENDAAL ROAD DROP OFF AND LOAD,INTO DUBE STATION TEMPORARY ALLOCATED TAXI RANK.

7.1.1.2. DUBE STATION (Origin), VAN ONSELEN (Meadowlands (Zone1-10)) (Destination) -GPCOJ(MDN)5601.A1(1001YE133N8000058511)5602 FROM DUBE STATION TEMPORARY ALLOCATED TAXI RANK LOAD, TURN RIGHT INTO MKHUZE STREET, TURN LEFT INTO FORBES STREET, PROCEED STRAIGHT AND TURN RIGHT INTO HEALD STREET DROP OFF AND LOAD, PROCEED STRAIGHT AND TURN LEFT INTO MASERU STREET, PROCEED AND TURN LEFT AT THE WHITE CHURCH DROP OFF AND LOAD, TURN RIGHT INTO VAN ONSELEN ROAD TO MEZODO TAXI RANK DROP OFF AND LOAD.

RETURN ROUTE:RETURN BACK THE SAME UNTIL CORNER FORBES STREET AND ODENDAAL ROAD, TURN RIGHT INTO ODENDAAL ROAD OR PROCEED STRAIGHT INTO CORNER BICKLEY AND NDLOVU ROAD,

- 7.1.1.3. DUBE STATION TAXI RANK @ c/o Kumalo Main Rd. and Xorile Street) (Origin), VAN ONSELEN (Meadowlands (Zone1-10)) (Destination) - GPCOJ(MDN)5601.A2(1001YD133N8000058514)5602.A1 FROM DUBE STATION TEMPORARY ALLOCATED TAXI RANK LOAD, TURN RIGHT INTO MKHUZE STREET, TURN LEFT INTO FORBES STREET, PROCEED STRAIGHT AND TURN LEFT INTO VAN ONSELEN ROAD ,PROCEED STRAIGHT INTO MEZODO TECHNICAL COLLEGE TEMPORARY ALLOCATED TAXI RANK(DOBSONVILLE) DROP OFF AND LOAD AND RETURN BACK SAME ROUTE TO DUBE STATION TEMPORARY ALLOCATED TAXI RANK.
- 7.1.1.4. Mzimhlophe Hostel (Modise & Fox Lake str) (Origin), VAN ONSELEN (Dobsonville) (Destination) -GPCOJ(MDN)5602(10007H133Q0Y00058515)FROM MZIMHLOPHE HOSTEL TEMPORARY ALLOCATED TAXI RANK LOAD, TURN RIGHT INTO MODISE STREET, TURN LEFT INTO SAUNDERS ROAD, TURN LEFT INTO HEKROODT CIRCLE, TURN LEFT INTO SAUNDERS ROAD DROP OFF AND LOAD, TURN RIGHT INTO FORBES ROAD DROP OFF AND LOAD, TURN LEFT INTO VINCENT ROAD, TURN RIGHT INTO MNISI STREET DROP OFF AND LOAD, TURN RIGHT INTO MATLALA STREET, TURN LEFT INTO SIBEKO STREET, TURN RIGHT INTO VUZANE STREET, PROCEED STRAIGHT INTO MEZODO TECHNICAL COLLEGE TEMPORARY ALLOCATED TAXI RANK(DOBSONVILLE) DROP OFF AND LOAD.

RETURN ROUTE: FROM MEZODO TAXI RANK, PROCEED STRAIGHT INTO VAN ONSELEN STREET, TURN LEFT INTO VINCENT ROAD, PROCEED STRAIGHT AND JOIN MODISE STREET, TURN LEFT INTO MZIMHLOPHE HOSTEL.

7.1.1.5. Mzimhlophe Hostel (Modise & Fox Lake str) (Origin), VAN ONSELEN (Dobsonville) (Destination) -GPCOJ(MDN)5602.A1(10007H133Q0Y00058516)FROM MZIMHLOPHE HOSTEL TEMPORARY ALLOCATED TAXI RANK LOAD,TURN RIGHT INTO MODISE STREET,TURN LEFT INTO SAUNDERS ROAD,TURN LEFT INTO HEKROODT CIRCLE,TURN LEFT INTO SAUNDERS ROAD DROP OFF AND LOAD,TURN RIGHT INTO FORBES ROAD DROP OFF AND LOAD,PROCEED STRAIGHT INTO VAN ONSELEN ROAD,INTO MEZODO TECHNICAL COLLEGE TEMPORARY ALLOCATED TAXI RANK DOBSONVILLE DROP OFF AND LOAD.

RETURN ROUTE: FROM MEZODO TAXI RANK, PROCEED STRAIGHT INTO VAN ONSELEN STREET, TURN LEFT INTO VINCENT ROAD, PROCEED STRAIGHT AND JOIN MODISE STREET, TURN LEFT INTO MZIMHLOPHE HOSTEL.

7.1.1.6. ROODEPOORT - VAN ONSELEN (Origin), BARAGWANATH HOSPITAL MAIN TAXI RANK (Destination) -GPCOJ(MDN)5603(1A2S2D1001S300058517)FROM MEZODO TECHNICAL COLLEGE TEMPORARY ALLOCATED TAXI RANK CORNER VAN ONSELEN AND ROODEPOORT ROAD LOAD, ONSELEN STREET PROCEED STRAIGHT INTO VAN ONSELEN ROAD DROP OFF AND LOAD,TURN LEFT INTO VINCENT ROAD DROP OFF AND LOAD,TURN RIGHT INTO ODENDAAL ROAD DROP OFF AND LOAD,TURN LEFT INTO HEKROODT CIRCLE DROP OFF AND LOAD, TURN LEFT INTO MARSH STREET DROP OFF AND

LOAD, TURN LEFT INTO KENANG STREET, PROCEED STRAIGHT INTO HLONGWANE STREET, TURN RIGHT INOT HENNESSY STREET DROP OFF AND LOAD, TURN LEFT INTO OLIVER STREET DROP OFF AND LOAD, TURN LEFT INTO MOPHIRING STREET DROP OFF AND LOAD, TURN RIGHT INTO NKWANCA STREET DROP OFF AND LOAD, TURN LEFT INTO ARMITAGE STREET DROP OFF AND LOAD, TURN RIGHT NKWANCA STREET, TURN LEFT INTO MARTHA LOUW STREET, TURN RIGHT MOOKI STREET DROP OFF AND LOAD, TURN LEFT INTO MASUPHA STREET DROP OFF , TURN RIGHT INTO IMMINK DRIVE DROP OFF AND LOAD, PROCEED STRAIGHT AND TURN LEFT INTO "BARAGWANATH ROAD", TURN RIGHT INTO MOHLALA STREET, TURN LEFT INTO "KENTUCKY" TURN LEFT INTO CHRIS HANI BARAGWANATH HOSPITALTAXI RANK DROP OFF AND LOAD.

RETURN ROUTE: FROM TAXI RANK TURN LEFT INTO :BARAGWANATH ROAD"TURN RIGHT INTO IMMINK ROAD,PROCEED STRAIGHT INTO IMMINK DRIVE, TURN LEFT INTO EBEN CUYLER AND PROCEED INTO JACK KLIPIN PROCEED INTO MASUPHA STREET AND TURN RIGHT INTO MOOKI STREET ,TURN LEFT INTO MARTHA LOUW ,TURN RIGHT INTO NKWANCA STREET,TURN LEFT INTO MOPHIRING STREET ,TURN RIGHT INTO OLIVER STREET ,TURN RIGHT INTO HENNESSY STREET,TURN LEFT INTO HLONGWANE STREET AND PROCEED INTO KENANG STREET AND TURN RIGHT INTO MA SH STREET,TURN RIGHT INTO HEKROODT CIRCLE AND TURN RIGHT ODENDAAL STREET ,TURN LEFT INTO VINCENT ROAD ,TURN RIGHT INTO HEALD ROAD ,TURN LEFT INTO MASERU STREET ,PROCEED AND TURN LEFT AT THE WHITE CHURCH ,TURN RIGHT INTO VAN ONSELEN ROAD TO MEZODO TAXI RANK.

ALTENATIVE RETURN ROUTE: FROM TAXI RANK ,TURN LEFT INTO "BARAGWANATH ROAD",TURN RIGHT INTO IMMINK DRIVE, TURN LEFT INTO EBEN CUYLER PROCEED AND TURN LEFT INTO SOWETO HIGHWAY PROCEED STRAIGHT INTO VINCENT ROA D AND TURN RIGHT INTO HEALD ROAD ,TURN LEFT INTO MASERU STREET ,PROCEED AND TURN LEFT AT THE WHITE CHURCH ,TURN RIGHT INTO VAN ONSELEN ROAD TO MEZODO TAXI RANK .

SECOND ALTENATIVE RETURN ROUTE: FROM TAXI RANK TURN LEFT INTO :BARAGWANATH ROAD"TURN RIGHT INTO IMMINK ROAD, PROCEED STRAIGHT INTO IMMINK DRIVE, TURN LEFT INTO BEN NAUDE DRIVE, INTO JACK KLIPIN PROCEED INTO MASUPHA STREET AND TURN RIGHT INTO MOOKI STREET, TURN LEFT INTO MARTHA LOUW, TURN RIGHT INTO NKWANCA STREET, TURN LEFT INTO MOPHIRING STREET, TURN RIGHT INTO OLIVER STREET, TURN RIGHT INTO HENNESSY STREET PROCEED INTO VINCENT ROAD UNTIL MEZODO TAXI RANK.

- 7.1.1.7. PHEFENI TAXI RANK (Origin), HIGHGATE SHOPPING CENTRE TAXI RANK (Destination) -GPCOJ(MDN)5604(1001VK1001XC00058518)FROM PHEFENI TAXI RANK CORNER NDLOVU AND BICKLEY ROAD LOAD, TURN LEFT INTO NDLOVU ROAD,PROCEED STRAIGHT AND TURN RIGHT INTO ODENDAAL ROAD DROP OFF AND LOAD,PROCEED STRAIGHT AND TURN RIGHT INTO HEKROODT CIRCLE DROP OFF AND LOAD, TURN RIGHT SAUNDERS ROAD DROP OFF AND LOAD, PROCEED STRAIGHT INTO MODISE ROAD DROP OFF AND LOAD, PROCEED STRAIGHT INTO SOWETO HIGHWAY, TURN LEFT INTO MAIN ROAD, PROCEED STRAIGHT INTO NEW CANADA ROAD DROP OFF AND LOAD, PROCEED STRAIGHT INTO COMMANDO ROAD,TURN LEFT INTO HIGHGATE TAXI RANK DROP OFF AND LOAD AND RETURN BACK SAME ROUTE TO PHEFENI TAXI RANK CORNER NDLOVU AND BICKLEY ROAD.
- 7.1.1.8. PHEFENI TAXI RANK (Origin), Croesus B (Edison & Kelvin) (Destination) -GPCOJ(MDN)5605(1001VK1000E100058519)FROM PHEFENI TAXI RANK CORNER NDLOVU AND BICKLEY ROAD LOAD, TURN LEFT INTO NDLOVU ROAD,PROCEED STRAIGHT AND TURN RIGHT INTO ODENDAAL ROAD DROP OFF AND LOAD,PROCEED STRAIGHT AND TURN RIGHT INTO HEKROODT CIRCLE DROP OFF AND LOAD, TURN RIGHT SANDERS ROAD DROP OFF AND LOAD, PROCEED STRAIGHT INTO MODISE ROAD DROP OFF AND LOAD, PROCEED STRAIGHT INTO SOWETO HIGHWAY, TURN LEFT INTO MAIN ROAD, PROCEED STRAIGHT INTO NEW CANADA ROAD DROP OFF AND LOAD, PROCEED STRAIGHT INTO COMMANDO ROAD DROP OFF AND LOAD,TURN RIGHT MARAISBURG ROAD DROP OFF AND LOAD, TURN RIGHT INTO CORNER KELVIN STREET KELVIN AND EDISON ROAD AT CROESUS TEMPORARY ALLOCATED TAXI RANK DROP OFF AND LOAD AND RETURN BACK SAME ROUTE UNTIL SOWETO HIGHWAY AND JOIN VINCENT ROAD,TURN LEFT INTO ODENDAAL ROAD,PROCEED STRAIGHT AND TURN LEFT INTO HEKROODT CIRCLE,TURN LEFT INTO ODENDAAL ROAD,TURN LEFT INTO NDLOVU ROAD INTO TAXI RANK.
- 7.1.1.9. ROODEPOORT VAN ONSELEN (Origin), Johannesburg Taxi Rank (Destination) -GPCOJ(MDN)5606(1A2S2D1000Z300058520)FROM MEZODO TECHNICAL COLLEGE TEMPORARY ALLOCATED TAXI RANK (DOBSONVILLE) LOAD, TURN RIGHT INTO VAN ONSELEN STREET, TURN LEFT INTO VAN ONSELEN CIRCLE DROP OFF AND LOAD, PROCEED STRAIGHT AND JOIN VAN ONSELEN STREET, PROCEED STRAIGHT AND JOIN SOWETO HIGHWAY, TURN LEFT INTO MAIN ROAD, PROCEED STRAIGHT AND JOIN NEW CANADA ROAD, TURN RIGHT INTO MAIN REEF ROAD DROP OFF AND LOAD, TURN LEFT INTO LINK ROAD, TURN RIGHT INTO NEW CLARE ROAD, PROCEED STRAIGHT AND JOIN DEVILLE ROAD, PROCEED STRAIGHT AND JOIN PAARLSHOOP ROAD DROP OFF AND LOAD, PROCEED STRIAGHT AND JOIN CENTRAL ROAD DROP OFF AND LOAD, PROCEED STRAIGHT AND JOIN MAIN ROAD DROP OFF AND LOAD, PROCEED STRAIGHT AND JOIN MARKET STREET DROP OFF AND LOAD, TURN LEFT INTO NTEMI PILISO STREET DROP OFF AND LOAD, TURN RIGHT IN TO BREE STREET DROP OFF AND LOAD, TURN LEFT INTO WANDERERS STREET DROP OFF AND LOAD, TURN RIGHT INTO PLEIN STREET, TURN LEFT INTO KLEIN STREET DROP OFF, TURN LEFT INTO THE BRIDGE TAXI RANK DROP OFF AND LOAD.

RETURN ROUTE: FROM TAXI RANK TURN LEFT INTO WANDERERS STREET, TURN RIGHT INTO DE VILIERS STREET, TURN LEFT INTO LOVEDAY STREET OR HARRISON STREET, TURN RIGHT INTO JEPPE STREET, TURN LEFT INTO MIRRIAM MAKEBA STREEET, TURN RIGHT INTO PRESIDENT STREET, TURN LEFT INTO GOCH STREET, TURN RIGHT INTO MAIN STREET AND RETURN BACK SAME ROUTE TO MEZODO TECHNICAL COLLEGE TEMPORARY ALLOCATED TAXI RANK(DOBSONVILLE).

ALTERNATIVE RETURN ROUTE: FROM THE BRIDGE TAXI RANK, TURN LEFT INTO KING GEORGE STREET, TURN LEFT INTO WOLMARANS STREET, TURN LEFT INTO BICCARD STREET, PROCEED STRAIGHT AND JOIN SIMMONDS STREET, TURN RIGHT INTO COMMISSIONER STREET, PROCEED STRAIGHT AND JOIN MAIN REEF ROAD, TURN LEFT INTO NEW CANADA STREET, TURN RIGHT INTO SOWETO HIGHWAY, TURN LEFT INTO MPINGA STREET, TURN LEFT INTO HENNIS STREET, TURN RIGHT INTO RAMU STREET, PROCEED STRAIGHT AND JOIN MLAMBO STREET, TURN LEFT INTO MABITSELA STREET, TURN RIGHT INTO BICKLEY STREET AND NDLOVU STREET INTO THE TAXI RANK,

SECOND ALTERNATIVE RETURN ROUTE: FROM THE BRIDGE TAXI RANK, TURN LEFT INTO KING GEORGE STREET, TURN LEFT INTO WOLMARANS STREET, PROCEED STRAIGHT INTO M1 SOUTH, PROCEED STRAIGHT INTO M2 WEST, TURN LEFT INTO MAIN REEF ROAD DROP OFF AND LOAD, PROCEED STRAIGHT AND TURN LEFT INTO ROODEPOORT ROAD DROP OFF AND LOAD, TURN LEFT INTO MASERU STREET DROP OFF.

- 7.1.1.1 Ndingilizi B (Matlala Drive) (Origin), JOHANNESBURG METRO MALL TAXI RANK (Destination) -GPCOJ(MDN)5607(10006I1001RW00058521)FROM DOROTHY NYEMBE PARK (NDINGILIZA) TEMPORARY ALLOCATED TAXI RANK LOAD, TURN LEFT INTO MNISI STREET, TURN LEFT INTO VINCENT STREET, TURN RIGHT INTO FORBES ROAD, TURN LEFT INTO SAUNDERS ROAD DROP OFF AND LOAD, TURN RIGHT INTO HEKROODT CIRCLE, PROCEED STRAIGHT AND JOIN SAUNDERS ROAD, TURN RIGHT INTO MODISE STREET, PROCEED STRAIGHT AND JOIN SOWETO FREEWAY, PROCEED STRAIGHT AND JOIN OPHIR BOYSEEN STREET, TURN LEFT INTO OPHIR STREET, PROCEED STRAIGHT INTO EARP STREET, PROCEED STRAIGHT AND JOIN WERBER, PROCEED STRAIGHT A ND JOIN WESTEX STREET, PROCEED STRAIGHT AND JOIN NTEMI PILISO STREET, TURN RIGHT INTO BREE STREET INTO METRO MALL TAXI RANK DROP OFF AND LOAD. RETURN ROUTE: FROM METRO MALL TAXI RANK TURN LEFT INTO PIM STREET, TURN LEFT INTO NTEMI PILISO STREET, TURN RIGHT INTO ANDERSON STREET, TURN LEFT INTO PAT MBATHA STREET TURN LEFT INTO FRASER STREET, TURN RIGHT INTO SOWETO HIGHWAY, PROCEED STRAIGHT AND TURN LEFT INTO KLIPSPRUIT VALLEY, TURN RIGHT INTO MARTHA LOUW, TURN RIGHT INTO NKWANCA STREET, TURN RIGHT INTO ARMITAGE STREET, PROCEED STRAIGHT AND JOIN MOKHELE STREET, TURN LEFT INTO MNGOMEZULU STREET, TURN RIGHT INTO NTOMBELA STREET, TURN LEFT INTO NKWANCA STREET, TURN RIGHT INTO MOPHIRING STREET TURN RIGHT INTO OLIVER STREET PROCEED STRAIGHT INTO RAMU STREET TEMPORARY ALLOCATED TAXI RANK DROP OFF AND LOAD.
- 7.1.1.1 Meadowlands (Zone1-10) (Diepkloof / Meadowlands) (Origin), RANDBURG TAXI RANK (Destination) -GPCOJ(MDN)5608(12058T1001NU00058522)FROM BEER HALL TEMPORARY ALLOCATED TAXI RANK(MEADOWLANDS) LOAD, TURN RIGHT INTO VAN ONSELEN STREET, PROCEED STRAIGHT INTO VINCENT STREET, PROCEED STRAIGHT AND JOIN MODISE STREET, PROCEED STRAIGHT AND JOIN SOWETO HIGHWAY ,PROCEED STRAIGHT AND JOIN N1 SOUTH, OFF RAMP INTO NASREC ,AND TURN RIGHT INTO RAND SHOW ROAD, TURN RIGHT INTO N1 NORTH PROCEED AND OFF RAMP AND TURN RIGHT INTO HANS STRYDOM DRIVE DROP OFF AND LOAD, PROCEED AND TURN LEFT INTO HILL STREET AND TURN RIGHT INTO KENT STREET, TURN LEFT INTO HARLEY STREET, PROCEED STRAIGHT INTO SELKIRK STREET ,TURN LEFT INTO JAN SMUTS STREET, TURN LEFT INTO RANDBURG TAXI RANK DROP OFF AND LOAD AND RETURN BACK SAME ROUTE TO BEER HALL TEMPORARY ALLOCATED TAXI RANK ,
- 7.1.1.1 Meadowlands (Zone1-10) (Diepkloof / Meadowlands) (Origin), RANDBURG TAXI RANK (Destination) -GPCOJ(MDN)5608.A1(12058T1001NU00058523)FROM BEER HALL TEMPORARY ALLOCATED TAXI RANK(MEADOWLANDS) LOAD, TURN RIGHT INTO VAN ONSELEN STREET, PROCEED STRAIGHT INTO VINCENT STREET, PROCEED STRAIGHT AND JOIN MODISE STREET, PROCEED STRAIGHT AND JOIN SOWETO HIGHWAY, TURN LEFT INTO MAIN ROAD, PROCEED STRAIGHT I NTO NEW CANADA STREET, PROCEED STRAIGHT INTO COMMANDO STREET DROP OFF AND LOAD, TURN LEFT INTO MARAISBURG ROAD DROP OFF AND LOAD, ON RAMP INTO N 1 NORTH, AND OFF RAMP INTO HANS STRYDOM DRIVE DROP OFF AND LOAD, PROCEED STRAIGHT AND TURN LEFT INTO HILL STREET AND TURN RIGHT INTO KENT STREET DROP OFF AND LOAD, TURN LEFT INTO HARLEY STREET, PROCEED STRAIGHT INTO SELKIRK STREET DROP OFF AND LOAD, TURN LEFT INTO HARLEY STREET, PROCEED STRAIGHT INTO SELKIRK STREET, TURN LEFT INTO JAN SMUTS STREET, TURN LEFT INTO RANDBURG TAXI RANK DROP OFF AND LOAD AND RETURN BACK SAME ROUTE TO BEER HALL TEMPORARY ALLOCATED TAXI RANK ,
- 7.1.1.1 Fordsburg (Central Region) (Origin), Johannesburg Taxi Rank (Destination) -GPCOJ(MDN)5609(1205G61000Z300058524)FROM ORIENTAL PLAZA TEMPORARY ALLOCATED TAXI RANK AT MAIN STREET LOAD, TURN LEFT INTO GOCH STREET, TURN RIGHT INTO BREE STREET, PROCEED STRAIGHT AND TURN LEFT INTO WANDERERS STREET, TURN RIGHT INTO PLEIN STREET, TURN LEFT INTO KLEIN STREET, TURN LEFT INTO NOORD STREET AT THE BRIDGE DROP OFF AND LOAD AND RETURN BACK SAME ROUTE TO PLAZA TEMPORARY ALLOCATED TAXI RANK..

RETURN ROUTE: FROM THE BRIDGE TAXI RANK, TURN LEFT INTO KING GEORGE STREET, TURN LEFT INTO WOLMARANS STREET , PROCEED STRAIGHT INTO M1 SOUTH, PROCEED STRAIGHT INTO M2 WEST, TURN LEFT INTO MAIN REEF ROAD DROP OFF AND LOAD AT LEA GLEN, , PROCEED STRAIGHT AND TURN LEFT INTO

ROODEPOORT ROAD DROP OFF AND LOAD, TURN LEFT INTO MASERU STREET DROP OFF.

7.1.1.1 HEKROODT (Meadowlands (Zone1-10)) (Origin), JEPPE STATION TAXI RANK @ c/o John Page Drive and Main Street) (Destination) - GPCOJ(MDN)5610(134TST1001Y500058525)FROM HEKROODT CIRCLE TEMPORARY ALLOCATED TAXI RANK LOAD, TURN RIGHT INTO HEKROODT ROAD, TURN RIGHT INTO MARSH ROAD, TURN LEFT INTO KENANG STREET, PROCEED STRAIGHT AND JOIN HLONGWANE STREET, TURN RIGHT INTO HENNESSY STREET, TURN LEFT INTO RAMU STREET, TURN RIGHT INTO POKA STREET, TURN LEFT INTO CARR STREET, TURN RIGHT INTO MODISE ROAD, PROCEED STRAIGHT INTO SOWETO HIGHWAY, PROCEED STRAIGHT AND JOIN OPHIR BOYSENS STREET, TURN LEFT INTO OPHIR STREET, PROCEED STRAIGHT AND JOIN EARP STREET, PROCEED STRAIGHT AND JOIN WESTEX STREET,TURN RIGHT INTO VILLAGE STREET, PROCEED STRAIGHT AND JOIN WEMMER JUBILLE STREET,TURN LEFT INTO END STREET,TURN RIGHT INTO MAIN STREET,PROCEED STRAIGHT AND TURN LEFT INTO JEPPE STATION TAXI RANK DROP OFF AND LOAD.

RETURN ROUTE:FROM THE TAXI RANK TURN LEFT INTO COMMISSIONER STREET,TURN LEFT INTO BETTY STREET,TURN RIGHT INTO PARK STREET,TURN LEFT INTO M2 WEST,OFF RAMP INTO SELBY /RISSIK STREET,PROCEED STRAIGHT INTO TRUMP STREET,TURN LEFT INTO BOOYSENS ROAD,TURN RIGHT INTO MERTZ STREET,TURN LEFT INTO SOWETO HIGHWAY,PROCEED STRAIGHT INTO MODISE STREET,PROCEED STRAIGHT INTO SAUNDERS ROAD,PROCEED STRAIGHT AND TURN LEFT INTO HEKROODT CIRCLE,TURN LEFT INTO SAUNDERS ROAD,TURN RIGHT INTO FORBES STREET,TURN LEFT INTO VINCENT STREET,TURN RIGHT INTO MNISI STREET,TURN RIGHT INTO MATLALA STREET,TURN LEFT INTO SIBEKO STREET,TURN RIGHT INTO VUZANI STREET INTO MEZODO TECHNICAL COLLEGE TEMPORARY ALLOCATED TAXI RANK.

7.1.1.1 CARR (Orlando West) (Origin), Nugget & Commissioner (Nugget & Commissioner) (Destination) -GPCOJ(MDN)5611(134IEQ1000H300058526)FROM CARR TEMPORARY ALLOCATED TAXI RANK LOAD, TURN RIGHT INTO VINCENT ROAD, PROCEED STRAIGHT INTO SOWETO HIGHWAY, PROCEED STRAIGHT AND JOIN OPHIR BOYSENS STREET, TURN LEFT INTO OPHIR STREET, PROCEED STRAIGHT AND JOIN EARP STREET, PROCEED STRAIGHT AND JOIN WESTEX STREET, PROCEED STRAIGHT INTO NTEMI PILISO STREET, TURN RIGHT INTO MARKET STREET, TURN RIGHT INTO NUGGET STREET TEMPORARY ALLOCATED TAXI RANK DROP OFF AND LOAD.

RETURN ROUTE: FROM TEMPORARY ALLOCATED TAXI RANK, TURN LEFT INTO COMMISSIONER STREET, TURN LEFT INTO SIMMONDS STREET, TURN LEFT INTO BOOYENS ROAD, TURN RIGHT INTO HILLIARD STREET, TURN LEFT INTO EARP STREET, TURN RIGHT INTO OPHIR BOOYSENS ROAD, PROCEED STRAIGHT AND JOIN SOWETO HIGHWAY, TURN LEFT INTO CARR STREET TEMPORARY ALLOCATED TAXI RANK.

7.1.1.1 PHEFENI TAXI RANK (Origin), JOHANNESBURG METRO MALL TAXI RANK (Destination) -GPCOJ(MDN)5612(1001VK1001RW00058527)5614 FROM PHEFENI TAXI RANK CORNER NDLOVU AND BICKLEY ROAD LOAD, TURN LEFT INTO NDLOVU ROAD,PROCEED STRAIGHT AND TURN RIGHT INTO ODENDAAL ROAD DROP OFF AND LOAD,PROCEED STRAIGHT AND TURN RIGHT INTO HEKROODT CIRCLE DROP OFF AND LOAD, TURN RIGHT SANDERS ROAD DROP OFF AND LOAD, PROCEED STRAIGHT INTO MODISE ROAD DROP OFF AND LOAD, PROCEED STRAIGHT AND JOIN SOWETO FREEWAY,PROCEED STRAIGHT AND JOIN OPHIR BOYSEEN STREET,TURN LEFT INTO OPHIR STREET,PROCEED STRAIGHT INTO EARP STREET,PROCEED STRAIGHT AND JOIN WERBER,PROCEED STRAIGHT AND JOIN WESTEX STREET,PROCEED STRAIGHT AND JOIN NTEMI PILISO STREET,TURN RIGHT INTO BREE STREET INTO METRO MALL TAXI RANK DROP OFF AND LOAD.

RETURN ROUTE: FROM METRO MALL TAXI RANK TURN LEFT INTO PIM STREET, TURN LEFT INTO NTEMI PILISO STREET, TURN RIGHT INTO ANDERSON STREET, TURN LEFT INTO PAT MBATHA STREET TURN LEFT INTO FRASER STREET, TURN RIGHT INTO SOWETO HIGHWAY, TURN LEFT INTO MPINGA STREET, TURN LEFT INTO HENNIS STREET, TURN RIGHT INTO RAMU STREET, PROCEED STRAIGHT AND JOIN MLAMBO STREET, TURN LEFT INTO MABITSELA STREET, TURN RIGHT INTO BICKLEY STREET AND NDLOVU STREET INTO THE TAXI RANK,

- 7.1.1.1 Meadowlands (Zone1-10) (Diepkloof / Meadowlands) (Origin), Booysens C (Booysens & Menz) (Destination) -GPCOJ(MDN)5613(12058T10009C00058528)FROM MANXUMALO TEMPORARY ALLOCATED TAXI RANK LOAD, PROCEED STRAIGHT AND JOIN HEKROODT CIRCLE DROP OF AND LOAD, TURN RIGHT INTO SAUNDERS ROAD DROP OFF AND LOAD, TURN RIGHT INTO MODISE ROAD DROP OFF AND LOAD, PROCEED STRAIGHT AND JOIN SOWETO HIGHWAY, TURN RIGHT INTO MERTZ STREET DROP OFF AND LOAD, TURN RIGHT INTO BOOYSENS TEMPORARY ALLOCATED TAXI RANK DROP OFF AND LOAD AND RETURN BACK SAME ROUTE TO MANXUMALO TEMPORARY ALLOCATED TAXI RANK .
- 7.1.1.1 Meadowlands (Zone1-10) (Diepkloof / Meadowlands) (Origin), END JEPPE (Destination) -GPCOJ(MDN)5614(12058T1A4P8W00058529)FROM ZONE 5 SHOPS IN NDLOVU ROAD,TURN RIGHT INTO ODENDAAL TURN RIGHT INTO HEKROODT CIRCLE,TURN RIGHT AND JOIN SAUNDERS STREET DROP OFF AND LOAD,TURN RIGHT INTO MODISE STREET DROP OFF AND LOAD,PROCEED STRAIGHT INTO SOWETO HIGHWAY,TURN LEFT INTO MAIN ROAD,DROP OFF AND LOAD, PROCEED STRAIGHT INTO NEW CANADA ROAD DROP OFF AND LOAD,TURN RIGHT INTO MAIN REEF ROAD DROP OFF AND LOAD, PROCEED STRAIGHT INTO COMMISSIONER STREET,PROCEED STRAIGHT INTO MARKET STREET,DROP OFF AND LOAD AND

7.1.) Proposed List of Routes

PROCEED AND TURN LEFT INTO END STREET AND TURN LEFT INTO JEPPE STREET DROP OFF AND LOAD TEMPORARY ALLOCATED TAXI RANK.

RETURN ROUTE :FROM JEPPE AND END TEMPORARY ALLOCATED TAXI RANK PROCEED INTO JEPPE STREET AND TURN LEFT INTO MOOI STREET AND ON RAMP INTO M2 WEST ,OFF RAMP INTO RISSIK /SELBY ,PROCEED STRAIGHT INTO TRUMP STREET,TURN LEFT INTO BOOYSENS ROAD,TURN RIGHT INTO MERTZ STREET,TURN LEFT INTO SOWETO HIGHWAY,PROCEED AND TURN LEFT INTO MABASOTHO,PROCEED INTO MPINGA AND TURN LEFT INTO HENNESSY STREET,TURN RIGHT INTO RAMU STREET ,PROCEED INTO MLAMBO STREET AND TURN LEFT INTO MABITSELA STREET AND TURN RIGHT INTO BICKLEY STREET,TURN RIGHT INTO NDLOVU DROP OFF LOAD AT ROAD TEMPORARY ALLOCATED TAXI RANK.

- 7.1.1.1 Meadowlands (Zone1-10) (Diepkloof / Meadowlands) (Origin), Fordsburg (Central Region) (Destination) -GPCOJ(MDN)5615(12058T1205G600058530)FROM MEADOWLANDS GAS HOUSE LOAD, TURN LEFT INTO VINCENT ROAD, PROCEED STRAIGHT INTO MODISE STREET, PROCEED STRAIGHT INTO SOWETO HIGHWAY, TURN LEFT INTO MAIN ROAD DROP OFF AND LOAD, PROCEED STRAIGHT INTO NEW CANADA ROAD, TURN RIGHT INTO MAIN REEF ROAD, TURN LEFT INTO PRODUCTION STREET, OR CHURCH STREET, TURN RIGHT INTO INDUSTRIAL STREET,TURN LEFT INTO CHURCH STREET, TURN RIGHT INTO CENTRAL ROAD, PROCEED STRAIGHT INTO MAIN STREET DROP OFF AND LOAD AND RETURN BACK SAME ROUTE TO GAS HOUSE TEMPORARY ALLOCATED TAXI RANK.
- 7.1.1.2 Meadowlands (Zone1-10) (Diepkloof / Meadowlands) (Origin), Johannesburg Taxi Rank (Destination) -GPCOJ(MDN)5616(12058T1000Z300058531)FROM MARKET TEMPORARY ALLOCATED TAXI RANK, TURN RIGHT INTO SHINKHOVA STREET AND TURN LEFT INTO VINCENT STREET, TURN RIGHT INTO FORBES ROAD, TURN LEFT INTO SAUNDERS ROAD DROP OFF AND LOAD, TURN RIGHT INTO HEKROODT CIRCLE, PROCEED STRAIGHT AND JOIN SAUNDERS ROAD, TURN RIGHT INTO MODISE STREET, PROCEED STRAIGHT AND JOIN SOWETO FREEWAY, PROCEED STRAIGHT AND JOIN OPHIR BOYSEEN STREET, TURN LEFT INTO OPHIR STREET, PROCEED STRAIGHT INTO EARP STREET, PROCEED STRAIGHT AND JOIN WERBER, PROCEED STRAIGHT AND JOIN WESTEX STREET, PROCEED STRAIGHT AND JOIN NTEMI PILISO STREET, TURN RIGHT INTO BREE STREET, PROCEED AND TURN LEFT INTO KLEIN STREET DROP OFF LOAD AT THE BRIDGE TAXI RANK.

RETURN ROUTE : FROM THE BRIDGE TAXI RANK, TURN LEFT INTO KING GEORGE STREET, TURN LEFT INTO WOLMARANS STREET, TURN LEFT INTO BICCARD STREET, PROCEED STRAIGHT AND JOIN SIMMONDS STREET, TURN LEFT INTO BOOYENS ROAD, TURN RIGHT INTO HILLIARD STREET, TURN LEFT INTO EARP STREET, TURN RIGHT INTO OPHIR BOOYSENS ROAD, PROCEED STRAIGHT AND JOIN SOWETO HIGHWAY, PROCEED STRAIGHT INTO MODISE STREET, PROCEED STRAIGHT INTO SAUNDERS ROAD, TURN RIGHT INTO HILLIARD STREET AND LEFT INTO MODISE STREET, PROCEED STRAIGHT INTO SAUNDERS ROAD, TURN RIGHT INTO HEKROODT CICLE, TURN RIGHT VAN ONSELEN STREET AND LEFT INTO SHINKOVA STREET AND TURN RIGHT INTO FORBES, LEFT INTO MKHARI, LEFT INTO ZONE 10 COMMUNITY HALL, RIGHT INTO SINKHOVA INTO TEMPORARY ALLOCATED MARKET TAXI RANK AND DROP OFF AND LOAD.

7.1.1.2 Meadowlands (Zone1-10) (Diepkloof / Meadowlands) (Origin), BICCARD (Johannesburg CBD) (Destination) -GPCOJ(MDN)5617(12058T1360LE00058532)FROM MEADOWLANDS SAUNDERS TEMPORARY ALLOCATED TAXI RANK(MANXUMALO) LOAD, PROCEED STRAIGHT INTO SAUNDERS STREET DROP OFF AND LOAD, TURN RIGHT INTO HEKROODT CIRCLE, TURN RIGHT AND JOIN SAUNDERS STREET DROP OFF AND LOAD, TURN RIGHT INTO MODISE STREET DROP OFF AND LOAD, PROCEED STRAIGHT INTO SOWETO HIGHWAY, TURN LEFT INTO MAIN ROAD, DROP OFF AND LOAD, PROCEED STRAIGHT INTO NEW CANADA ROAD DROP OFF AND LOAD, TURN RIGHT INTO MAIN REEF ROAD DROP OFF AND LOAD, PROCEED STRAIGHT INTO COMMISSIONER STREET, PROCEED STRAIGHT INTO MARKET STREET, TURN LEFT INTO SAUER STREET, PROCEED STRAIGHT INTO QUEEN ELIZABETH STREET, TURN RIGHT INTO LEYDS STREET, TURN LEFT INTO BICAARD STREET TEMPORARY ALLOCATED TAXI RANK DROP OFF AND LOAD.

RETURN ROUTE: FROM TAXI RANK TURN LEFT INTO LEYDS STREET, TURN RIGHT INTO HARRISON STREET, TURN RIGHT INTO ANDERSON STREET, TURN LEFT INTO SIMMONDS STREET, TURN LEFT INTO BOOYENS ROAD, TURN RIGHT INTO HILLIARD STREET, TURN LEFT INTO EARP STREET, TURN RIGHT INTO OPHIR BOOYSENS ROAD, PROCEED STRAIGHT AND JOIN SOWETO HIGHWAY, PROCEED STRAIGHT INTO MODISE STREET, PROCEED STRAIGHT INTO VINCENT ROAD, TURN RIGHT INTO HEALD STREET, TURN LEFT INTO MASERU STREET, TURN RIGHT INTO FORBES STREET, PROCEED STRAIGHT INTO SOTEBA ZONE 9 TEMPORARY ALLOCATED TAXI RANK DROP OFF AND LOAD,

1) AOGPGP0121791 2) MG SIBIYA 6908255717082 5	3) 10977 TRIBULA STREET, LENASIA, JOHANNESBURG, 1827 MEADOWLANDS DUBE NOORD TAXI OWNERS ASSOCIATION
4) LGPGP0140550 Transfer of OL6)	5) 1 x 15 (Seating) Gazette Number: GPGWR284(MBT APPLICATIONS) (31 May 2017)

- 7.1.1.) Minibus taxi-type service
- 7.1.1.1. DUBE STATION (Origin), VAN ONSELEN (Meadowlands (Zone1-10)) (Destination) -
 - GPCOJ(MDN)5601(1001YE133N8000058475)FROM DUBE STATION TEMPORARY ALLOCATED TAXI RANK LOAD,TURN RIGHT INTO UMKUZE STREET (CNR UMKHUZE AND BICKLEY STR), TURN LEFT FORBES STREET,PROCEED STRAIGHT AND TURN LEFT INTOVAN ONSELEN ROAD,PROCEED STRAIGHT INTO MEZODO TEMPORARY ALLOCATED TAXI RANK DROP OFF AND LOAD.

RETURN ROUTE: FROM TAXI RANK, TURN LEFT INTO VAN ONSELEN STREET CORNER VAN ONSELEN AND ROODEPOORT RD, TURN LEFT INTO BEER HALL, TURN RIGHT INTOI MASEU STREET DROP OFF AND LOAD, TURN RIGHT INTO FORBES STREET, PROCEED STRAIGHT AND JOIN VAN ONSELEN STREET, TURN LEFT INTO FORBES STREET, TURN RIGHT OINTO ODENDAAL ROAD DROP OFF AND LOAD, INTO DUBE STATION TEMPORARY ALLOCATED TAXI RANK.

7.1.1.2. DUBE STATION (Origin), VAN ONSELEN (Meadowlands (Zone1-10)) (Destination) -GPCOJ(MDN)5601.A1(1001YE133N8000058511)5602 FROM DUBE STATION TEMPORARY ALLOCATED TAXI RANK LOAD, TURN RIGHT INTO MKHUZE STREET, TURN LEFT INTO FORBES STREET, PROCEED STRAIGHT AND TURN RIGHT INTO HEALD STREET DROP OFF AND LOAD, PROCEED STRAIGHT AND TURN LEFT INTO MASERU STREET, PROCEED AND TURN LEFT AT THE WHITE CHURCH DROP OFF AND LOAD, TURN RIGHT INTO VAN ONSELEN ROAD TO MEZODO TAXI RANK DROP OFF AND LOAD.

RETURN ROUTE:RETURN BACK THE SAME UNTIL CORNER FORBES STREET AND ODENDAAL ROAD, TURN RIGHT INTO ODENDAAL ROAD OR PROCEED STRAIGHT INTO CORNER BICKLEY AND NDLOVU ROAD,

- 7.1.1.3. DUBE STATION TAXI RANK @ c/o Kumalo Main Rd. and Xorile Street) (Origin), VAN ONSELEN (Meadowlands (Zone1-10)) (Destination) - GPCOJ(MDN)5601.A2(1001YD133N8000058514)5602.A1 FROM DUBE STATION TEMPORARY ALLOCATED TAXI RANK LOAD, TURN RIGHT INTO MKHUZE STREET, TURN LEFT INTO FORBES STREET, PROCEED STRAIGHT AND TURN LEFT INTO VAN ONSELEN ROAD ,PROCEED STRAIGHT INTO MEZODO TECHNICAL COLLEGE TEMPORARY ALLOCATED TAXI RANK(DOBSONVILLE) DROP OFF AND LOAD AND RETURN BACK SAME ROUTE TO DUBE STATION TEMPORARY ALLOCATED TAXI RANK.
- 7.1.1.4. Mzimhlophe Hostel (Modise & Fox Lake str) (Origin), VAN ONSELEN (Dobsonville) (Destination) -GPCOJ(MDN)5602(10007H133Q0Y00058515)FROM MZIMHLOPHE HOSTEL TEMPORARY ALLOCATED TAXI RANK LOAD, TURN RIGHT INTO MODISE STREET, TURN LEFT INTO SAUNDERS ROAD, TURN LEFT INTO HEKROODT CIRCLE, TURN LEFT INTO SAUNDERS ROAD DROP OFF AND LOAD, TURN RIGHT INTO FORBES ROAD DROP OFF AND LOAD, TURN LEFT INTO VINCENT ROAD, TURN RIGHT INTO MNISI STREET DROP OFF AND LOAD, TURN RIGHT INTO MATLALA STREET, TURN LEFT INTO SIBEKO STREET, TURN RIGHT INTO VUZANE STREET, PROCEED STRAIGHT INTO MEZODO TECHNICAL COLLEGE TEMPORARY ALLOCATED TAXI RANK(DOBSONVILLE) DROP OFF AND LOAD.

RETURN ROUTE: FROM MEZODO TAXI RANK, PROCEED STRAIGHT INTO VAN ONSELEN STREET, TURN LEFT INTO VINCENT ROAD, PROCEED STRAIGHT AND JOIN MODISE STREET, TURN LEFT INTO MZIMHLOPHE HOSTEL.

7.1.1.5. Mzimhlophe Hostel (Modise & Fox Lake str) (Origin), VAN ONSELEN (Dobsonville) (Destination) -GPCOJ(MDN)5602.A1(10007H133Q0Y00058516)FROM MZIMHLOPHE HOSTEL TEMPORARY ALLOCATED TAXI RANK LOAD,TURN RIGHT INTO MODISE STREET,TURN LEFT INTO SAUNDERS ROAD,TURN LEFT INTO HEKROODT CIRCLE,TURN LEFT INTO SAUNDERS ROAD DROP OFF AND LOAD,TURN RIGHT INTO FORBES ROAD DROP OFF AND LOAD,PROCEED STRAIGHT INTO VAN ONSELEN ROAD,INTO MEZODO TECHNICAL COLLEGE TEMPORARY ALLOCATED TAXI RANK DOBSONVILLE DROP OFF AND LOAD.

RETURN ROUTE: FROM MEZODO TAXI RANK, PROCEED STRAIGHT INTO VAN ONSELEN STREET, TURN LEFT INTO VINCENT ROAD, PROCEED STRAIGHT AND JOIN MODISE STREET, TURN LEFT INTO MZIMHLOPHE HOSTEL.

7.1.1.6. ROODEPOORT - VAN ONSELEN (Origin), BARAGWANATH HOSPITAL MAIN TAXI RANK (Destination) -GPCOJ(MDN)5603(1A2S2D1001S300058517)FROM MEZODO TECHNICAL COLLEGE TEMPORARY ALLOCATED TAXI RANK CORNER VAN ONSELEN AND ROODEPOORT ROAD LOAD, ONSELEN STREET PROCEED STRAIGHT INTO VAN ONSELEN ROAD DROP OFF AND LOAD,TURN LEFT INTO VINCENT ROAD DROP OFF AND LOAD,TURN RIGHT INTO ODENDAAL ROAD DROP OFF AND LOAD,TURN LEFT INTO HEKROODT CIRCLE DROP OFF AND LOAD, TURN LEFT INTO MARSH STREET DROP OFF AND LOAD,TURN LEFT INTO KENANG STREET,PROCEED STRAIGHT INTO HLONGWANE STREET,TURN RIGHT INOT HENNESSY STREET DROP OFF AND LOAD,TURN LEFT INTO OLIVER STREET DROP OFF AND LOAD,TURN LEFT INTO KENANG STREET,PROCEED STRAIGHT INTO OLIVER STREET DROP OFF AND LOAD,TURN LEFT INTO MOPHIRING STREET DROP OFF AND LOAD,TURN RIGHT INTO NKWANCA STREET DROP OFF AND LOAD, TURN LEFT INTO ARMITAGE STREET DROP OFF AND LOAD, TURN RIGHT NKWANCA STREET, TURN LEFT INTO MARTHA LOUW STREET,TURN RIGHT MOOKI STREET DROP OFF AND LOAD, TURN LEFT INTO MASUPHA STREET DROP OFF , TURN RIGHT INTO IMMINK DRIVE DROP OFF AND LOAD, PROCEED STRAIGHT AND TURN LEFT INTO "BARAGWANATH ROAD",TURN RIGHT INTO MOHLALA STREET,TURN LEFT INTO "KENTUCKY" TURN LEFT INTO CHRIS HANI BARAGWANATH HOSPITALTAXI RANK DROP OFF AND LOAD.

RETURN ROUTE: FROM TAXI RANK TURN LEFT INTO :BARAGWANATH ROAD"TURN RIGHT INTO IMMINK ROAD,PROCEED STRAIGHT INTO IMMINK DRIVE, TURN LEFT INTO EBEN CUYLER AND PROCEED INTO JACK KLIPIN PROCEED INTO MASUPHA STREET AND TURN RIGHT INTO MOOKI STREET ,TURN LEFT INTO MARTHA LOUW ,TURN RIGHT INTO NKWANCA STREET,TURN LEFT INTO MOPHIRING STREET ,TURN RIGHT INTO OLIVER STREET ,TURN RIGHT INTO HENNESSY STREET,TURN LEFT INTO HLONGWANE STREET AND PROCEED INTO KENANG STREET AND TURN RIGHT INTO MA SH STREET,TURN RIGHT INTO HEKROODT CIRCLE AND TURN RIGHT ODENDAAL STREET ,TURN LEFT INTO VINCENT ROAD ,TURN RIGHT INTO HEALD ROAD ,TURN LEFT INTO MASERU STREET ,PROCEED AND TURN LEFT AT THE WHITE CHURCH ,TURN RIGHT INTO VAN ONSELEN ROAD TO MEZODO TAXI RANK.

ALTENATIVE RETURN ROUTE: FROM TAXI RANK ,TURN LEFT INTO "BARAGWANATH ROAD",TURN RIGHT INTO IMMINK DRIVE, TURN LEFT INTO EBEN CUYLER PROCEED AND TURN LEFT INTO SOWETO HIGHWAY PROCEED STRAIGHT INTO VINCENT ROA D AND TURN RIGHT INTO HEALD ROAD ,TURN LEFT INTO MASERU STREET ,PROCEED AND TURN LEFT AT THE WHITE CHURCH ,TURN RIGHT INTO VAN ONSELEN ROAD TO MEZODO TAXI RANK .

SECOND ALTENATIVE RETURN ROUTE: FROM TAXI RANK TURN LEFT INTO :BARAGWANATH ROAD"TURN RIGHT INTO IMMINK ROAD, PROCEED STRAIGHT INTO IMMINK DRIVE, TURN LEFT INTO BEN NAUDE DRIVE, INTO JACK KLIPIN PROCEED INTO MASUPHA STREET AND TURN RIGHT INTO MOOKI STREET, TURN LEFT INTO MARTHA LOUW, TURN RIGHT INTO NKWANCA STREET, TURN LEFT INTO MOPHIRING STREET, TURN RIGHT INTO OLIVER STREET, TURN RIGHT INTO HENNESSY STREET PROCEED INTO VINCENT ROAD UNTIL MEZODO TAXI RANK.

- 7.1.1.7. PHEFENI TAXI RANK (Origin), HIGHGATE SHOPPING CENTRE TAXI RANK (Destination) -GPCOJ(MDN)5604(1001VK1001XC00058518)FROM PHEFENI TAXI RANK CORNER NDLOVU AND BICKLEY ROAD LOAD, TURN LEFT INTO NDLOVU ROAD,PROCEED STRAIGHT AND TURN RIGHT INTO ODENDAAL ROAD DROP OFF AND LOAD,PROCEED STRAIGHT AND TURN RIGHT INTO HEKROODT CIRCLE DROP OFF AND LOAD, TURN RIGHT SAUNDERS ROAD DROP OFF AND LOAD, PROCEED STRAIGHT INTO MODISE ROAD DROP OFF AND LOAD, PROCEED STRAIGHT INTO SOWETO HIGHWAY, TURN LEFT INTO MAIN ROAD, PROCEED STRAIGHT INTO NEW CANADA ROAD DROP OFF AND LOAD, PROCEED STRAIGHT INTO COMMANDO ROAD,TURN LEFT INTO NIGHGATE TAXI RANK DROP OFF AND LOAD AND RETURN BACK SAME ROUTE TO PHEFENI TAXI RANK CORNER NDLOVU AND BICKLEY ROAD.
- 7.1.1.8. PHEFENI TAXI RANK (Origin), Croesus B (Edison & Kelvin) (Destination) -GPCOJ(MDN)5605(1001VK1000E100058519)FROM PHEFENI TAXI RANK CORNER NDLOVU AND BICKLEY ROAD LOAD, TURN LEFT INTO NDLOVU ROAD,PROCEED STRAIGHT AND TURN RIGHT INTO ODENDAAL ROAD DROP OFF AND LOAD,PROCEED STRAIGHT AND TURN RIGHT INTO HEKROODT CIRCLE DROP OFF AND LOAD, TURN RIGHT SANDERS ROAD DROP OFF AND LOAD, PROCEED STRAIGHT INTO MODISE ROAD DROP OFF AND LOAD, PROCEED STRAIGHT INTO SOWETO HIGHWAY, TURN LEFT INTO MAIN ROAD, PROCEED STRAIGHT INTO NEW CANADA ROAD DROP OFF AND LOAD, PROCEED STRAIGHT INTO COMMANDO ROAD DROP OFF AND LOAD,TURN RIGHT MARAISBURG ROAD DROP OFF AND LOAD, TURN RIGHT INTO CORNER KELVIN STREET KELVIN AND EDISON ROAD AT CROESUS TEMPORARY ALLOCATED TAXI RANK DROP OFF AND LOAD AND RETURN BACK SAME ROUTE UNTIL SOWETO HIGHWAY AND JOIN VINCENT ROAD,TURN LEFT INTO ODENDAAL ROAD,PROCEED STRAIGHT AND TURN LEFT INTO HEKROODT CIRCLE,TURN LEFT INTO ODENDAAL ROAD,TURN LEFT INTO NDLOVU ROAD INTO TAXI RANK.

7.1.1.9. ROODEPOORT - VAN ONSELEN (Origin), Johannesburg Taxi Rank (Destination) -

GPCOJ(MDN)5606(1A2S2D1000Z300058520)FROM MEZODO TECHNICAL COLLEGE TEMPORARY ALLOCATED TAXI RANK (DOBSONVILLE) LOAD, TURN RIGHT INTO VAN ONSELEN STREET, TURN LEFT INTO VAN ONSELEN CIRCLE DROP OFF AND LOAD, PROCEED STRAIGHT AND JOIN VAN ONSELEN STREET TURN LEFT INTO VINCENT STREET DROP OFF AND LOAD, PROCEED STRAIGHT INTO MODISE STREET, PROCEED STRAIGHT AND JOIN SOWETO HIGHWAY, TURN LEFT INTO MAIN ROAD, PROCEED STRAIGHT AND JOIN NEW CANADA ROAD, TURN RIGHT INTO MAIN REEF ROAD DROP OFF AND LOAD, TURN LEFT INTO LINK ROAD, TURN RIGHT INTO NEW CLARE ROAD, PROCEED STRAIGHT AND JOIN DEVILLE ROAD, PROCEED STRAIGHT AND JOIN PAARLSHOOP ROAD DROP OFF AND LOAD, PROCEED STRAIGHT AND JOIN LOAD, PROCEED STRAIGHT AND JOIN DAD, DROP OFF AND LOAD, PROCEED STRAIGHT AND JOIN MARKET STREET DROP OFF AND LOAD, TURN LEFT INTO NTEMI PILISO STREET DROP OFF AND LOAD, TURN RIGHT IN TO BREE STREET DROP OFF AND LOAD, TURN LEFT INTO WANDERERS STREET DROP OFF AND LOAD, TURN RIGHT INTO PLEIN STREET, TURN LEFT INTO KLEIN STREET DROP OFF, TURN LEFT INTO THE BRIDGE TAXI RANK DROP OFF AND LOAD.

RETURN ROUTE: FROM TAXI RANK TURN LEFT INTO WANDERERS STREET, TURN RIGHT INTO DE VILIERS STREET, TURN LEFT INTO LOVEDAY STREET OR HARRISON STREET, TURN RIGHT INTO JEPPE STREET, TURN LEFT INTO MIRRIAM MAKEBA STREEET, TURN RIGHT INTO PRESIDENT STREET, TURN LEFT INTO GOCH STREET, TURN RIGHT INTO MAIN STREET AND RETURN BACK SAME ROUTE TO MEZODO TECHNICAL COLLEGE TEMPORARY ALLOCATED TAXI RANK(DOBSONVILLE).

ALTERNATIVE RETURN ROUTE: FROM THE BRIDGE TAXI RANK, TURN LEFT INTO KING GEORGE STREET, TURN LEFT INTO WOLMARANS STREET, TURN LEFT INTO BICCARD STREET, PROCEED STRAIGHT

AND JOIN SIMMONDS STREET, TURN RIGHT INTO COMMISSIONER STREET, PROCEED STRAIGHT AND JOIN MAIN REEF ROAD, TURN LEFT INTO NEW CANADA STREET, TURN RIGHT INTO SOWETO HIGHWAY, TURN LEFT INTO MPINGA STREET, TURN LEFT INTO HENNIS STREET, TURN RIGHT INTO RAMU STREET, PROCEED STRAIGHT AND JOIN MLAMBO STREET, TURN LEFT INTO MABITSELA STREET, TURN RIGHT INTO BICKLEY STREET AND NDLOVU STREET INTO THE TAXI RANK,

SECOND ALTERNATIVE RETURN ROUTE: FROM THE BRIDGE TAXI RANK, TURN LEFT INTO KING GEORGE STREET, TURN LEFT INTO WOLMARANS STREET , PROCEED STRAIGHT INTO M1 SOUTH, PROCEED STRAIGHT INTO M2 WEST, TURN LEFT INTO MAIN REEF ROAD DROP OFF AND LOAD, PROCEED STRAIGHT AND TURN LEFT INTO ROODEPOORT ROAD DROP OFF AND LOAD, TURN LEFT INTO MASERU STREET DROP OFF.

- 7.1.1.1 Ndingilizi B (Matlala Drive) (Origin), JOHANNESBURG METRO MALL TAXI RANK (Destination) -GPCOJ(MDN)5607(10006i1001RW00058521)FROM DOROTHY NYEMBE PARK (NDINGILIZÁ) TEMPORARY ALLOCÀTED TAXI RANK LOAD, TURN LEFT INTO MNISI STREET, TURN LEFT INTO VINCENT STREET, TURN RIGHT INTO FORBES ROAD, TURN LEFT INTO SAUNDERS ROAD DROP OFF AND LOAD, TURN RIGHT INTO HEKROODT CIRCLE, PROCEED STRAIGHT AND JOIN SAUNDERS ROAD, TURN RIGHT INTO MODISE STREET, PROCEED STRAIGHT AND JOIN SOWETO FREEWAY, PROCEED STRAIGHT AND JOIN OPHIR BOYSEEN STREET, TURN LEFT INTO OPHIR STREET, PROCEED STRAIGHT INTO EARP STREET, PROCEED STRAIGHT AND JOIN WERBER, PROCEED STRAIGHT A ND JOIN WESTEX STREET, PROCEED STRAIGHT AND JOIN NTEMI PILISO STREET, TURN RIGHT INTO BREE STREET INTO METRO MALL TAXI RANK DROP OFF AND LOAD. RETURN ROUTE: FROM METRO MALL TAXI RANK TURN LEFT INTO PIM STREET, TURN LEFT INTO NTEMI PILISO STREET TURN RIGHT INTO ANDERSON STREET TURN LEFT INTO PAT MBATHA STREET TURN LEFT INTO FRASER STREET, TURN RIGHT INTO SOWETO HIGHWAY, PROCEED STRAIGHT AND TURN LEFT INTO KLIPSPRUIT VALLEY, TURN RIGHT INTO MARTHA LOUW, TURN RIGHT INTO NKWANCA STREET, TURN RIGHT INTO ARMITAGE STREET, PROCEED STRAIGHT AND JOIN MOKHELE STREET, TURN LEFT INTO MNGOMEZULU STREET, TURN RIGHT INTO NTOMBELA STREET, TURN LEFT INTO NKWANCA STREET, TURN RIGHT INTO MOPHIRING STREET, TURN RIGHT INTO OLIVER STREET, PROCEED STRAIGHT INTO RAMU STREET TEMPORARY ALLOCATED TAXI RANK DROP OFF AND LOAD.
- 7.1.1.1 Meadowlands (Zone1-10) (Diepkloof / Meadowlands) (Origin), RANDBURG TAXI RANK (Destination) -GPCOJ(MDN)5608(12058T1001NU00058522)FROM BEER HALL TEMPORARY ALLOCATED TAXI RANK(MEADOWLANDS) LOAD, TURN RIGHT INTO VAN ONSELEN STREET, PROCEED STRAIGHT INTO VINCENT STREET, PROCEED STRAIGHT AND JOIN MODISE STREET, PROCEED STRAIGHT AND JOIN SOWETO HIGHWAY PROCEED STRAIGHT AND JOIN N1 SOUTH, OFF RAMP INTO NASREC, AND TURN RIGHT INTO RAND SHOW ROAD, TURN RIGHT INTO N1 NORTH PROCEED AND OFF RAMP AND TURN RIGHT INTO HANS STRYDOM DRIVE DROP OFF AND LOAD, PROCEED AND TURN LEFT INTO HILL STREET AND TURN RIGHT INTO KENT STREET, TURN LEFT INTO HARLEY STREET, PROCEED STRAIGHT INTO SELKIRK STREET, TURN LEFT INTO JAN SMUTS STREET, TURN LEFT INTO RANDBURG TAXI RANK DROP OFF AND LOAD AND RETURN BACK SAME ROUTE TO BEER HALL TEMPORARY ALLOCATED TAXI RANK,
- 7.1.1.1 Meadowlands (Zone1-10) (Diepkloof / Meadowlands) (Origin), RANDBURG TAXI RANK (Destination) -GPCOJ(MDN)5608.A1(12058T1001NU00058523)FROM BEER HALL TEMPORARY ALLOCATED TAXI RANK(MEADOWLANDS) LOAD,TURN RIGHT INTO VAN ONSELEN STREET,PROCEED STRAIGHT INTO VINCENT STREET,PROCEED STRAIGHT AND JOIN MODISE STREET,PROCEED STRAIGHT AND JOIN SOWETO HIGHWAY,TURN LEFT INTO MAIN ROAD,PROCEED STRAIGHT I NTO NEW CANADA STREET,PROCEED STRAIGHT INTO COMMANDO STREET DROP OFF AND LOAD,TURN LEFT INTO MARAISBURG ROAD DROP OFF AND LOAD,ON RAMP INTO N 1 NORTH, AND OFF RAMP INTO HANS STRYDOM DRIVE DROP OFF AND LOAD,PROCEED STRAIGHT AND TURN LEFT INTO HILL STREET AND TURN RIGHT INTO KENT STREET DROP OFF AND LOAD,TURN LEFT INTO HARLEY STREET,PROCEED STRAIGHT INTO SELKIRK STREET ,TURN LEFT INTO JAN SMUTS STREET,TURN LEFT INTO RANDBURG TAXI RANK DROP OFF AND LOAD AND RETURN BACK SAME ROUTE TO BEER HALL TEMPORARY ALLOCATED TAXI RANK ,
- 7.1.1.1 Fordsburg (Central Region) (Origin), Johannesburg Taxi Rank (Destination) -GPCOJ(MDN)5609(1205G61000Z300058524)FROM ORIENTAL PLAZA TEMPORARY ALLOCATED TAXI RANK AT MAIN STREET LOAD, TURN LEFT INTO GOCH STREET, TURN RIGHT INTO BREE STREET, PROCEED STRAIGHT AND TURN LEFT INTO WANDERERS STREET, TURN RIGHT INTO PLEIN STREET, TURN LEFT INTO KLEIN STREET, TURN LEFT INTO NOORD STREET AT THE BRIDGE DROP OFF AND LOAD AND RETURN BACK SAME ROUTE TO PLAZA TEMPORARY ALLOCATED TAXI RANK..

RETURN ROUTE: FROM THE BRIDGE TAXI RANK, TURN LEFT INTO KING GEORGE STREET, TURN LEFT INTO WOLMARANS STREET, PROCEED STRAIGHT INTO M1 SOUTH, PROCEED STRAIGHT INTO M2 WEST, TURN LEFT INTO MAIN REEF ROAD DROP OFF AND LOAD AT LEA GLEN, PROCEED STRAIGHT AND TURN LEFT INTO ROODEPOORT ROAD DROP OFF AND LOAD, TURN LEFT INTO MASERU STREET DROP OFF.

7.1.1.1 HEKROODT (Meadowlands (Zone1-10)) (Origin), JEPPE STATION TAXI RANK @ c/o John Page Drive and Main Street) (Destination) - GPCOJ(MDN)5610(134TST1001Y500058525)FROM HEKROODT CIRCLE TEMPORARY ALLOCATED TAXI RANK LOAD, TURN RIGHT INTO HEKROODT ROAD, TURN RIGHT INTO MARSH ROAD, TURN LEFT INTO KENANG STREET, PROCEED STRAIGHT AND JOIN HLONGWANE STREET, TURN RIGHT INTO HENNESSY STREET, TURN LEFT INTO RAMU STREET, TURN RIGHT INTO POKA STREET, TURN LEFT INTO CARR STREET, TURN RIGHT INTO MODISE ROAD, PROCEED STRAIGHT INTO SOWETO HIGHWAY, PROCEED

STRAIGHT AND JOIN OPHIR BOYSENS STREET, TURN LEFT INTO OPHIR STREET, PROCEED STRAIGHT AND JOIN EARP STREET, PROCEED STRAIGHT AND JOIN WESTEX STREET, TURN RIGHT INTO VILLAGE STREET, PROCEED STRAIGHT AND JOIN WEMMER JUBILLE STREET, TURN LEFT INTO END STREET, TURN RIGHT INTO MAIN STREET, PROCEED STRAIGHT AND TURN LEFT INTO JEPPE STATION TAXI RANK DROP OFF AND LOAD.

RETURN ROUTE:FROM THE TAXI RANK TURN LEFT INTO COMMISSIONER STREET,TURN LEFT INTO BETTY STREET,TURN RIGHT INTO PARK STREET,TURN LEFT INTO M2 WEST,OFF RAMP INTO SELBY /RISSIK STREET,PROCEED STRAIGHT INTO TRUMP STREET,TURN LEFT INTO BOOYSENS ROAD,TURN RIGHT INTO MERTZ STREET,TURN LEFT INTO SOWETO HIGHWAY,PROCEED STRAIGHT INTO MODISE STREET,PROCEED STRAIGHT INTO SAUNDERS ROAD,PROCEED STRAIGHT AND TURN LEFT INTO HEKROODT CIRCLE,TURN LEFT INTO SAUNDERS ROAD,TURN RIGHT INTO FORBES STREET,TURN LEFT INTO VINCENT STREET,TURN RIGHT INTO MNISI STREET,TURN RIGHT INTO MATLALA STREET,TURN LEFT INTO SIBEKO STREET,TURN RIGHT INTO VUZANI STREET INTO MEZODO TECHNICAL COLLEGE TEMPORARY ALLOCATED TAXI RANK.

7.1.1.1 CARR (Orlando West) (Origin), Nugget & Commissioner (Nugget & Commissioner) (Destination) -GPCOJ(MDN)5611(134IEQ1000H300058526)FROM CARR TEMPORARY ALLOCATED TAXI RANK LOAD, TURN RIGHT INTO VINCENT ROAD, PROCEED STRAIGHT INTO SOWETO HIGHWAY, PROCEED STRAIGHT AND JOIN OPHIR BOYSENS STREET, TURN LEFT INTO OPHIR STREET, PROCEED STRAIGHT AND JOIN EARP STREET, PROCEED STRAIGHT AND JOIN WESTEX STREET, PROCEED STRAIGHT INTO NTEMI PILISO STREET, TURN RIGHT INTO MARKET STREET, TURN RIGHT INTO NUGGET STREET TEMPORARY ALLOCATED TAXI RANK DROP OFF AND LOAD.

RETURN ROUTE: FROM TEMPORARY ALLOCATED TAXI RANK, TURN LEFT INTO COMMISSIONER STREET, TURN LEFT INTO SIMMONDS STREET, TURN LEFT INTO BOOYENS ROAD, TURN RIGHT INTO HILLIARD STREET, TURN LEFT INTO EARP STREET, TURN RIGHT INTO OPHIR BOOYSENS ROAD, PROCEED STRAIGHT AND JOIN SOWETO HIGHWAY, TURN LEFT INTO CARR STREET TEMPORARY ALLOCATED TAXI RANK.

7.1.1.1 PHEFENI TAXI RANK (Origin), JOHANNESBURG METRO MALL TAXI RANK (Destination) -GPCOJ(MDN)5612(1001VK1001RW00058527)5614 FROM PHEFENI TAXI RANK CORNER NDLOVU AND BICKLEY ROAD LOAD, TURN LEFT INTO NDLOVU ROAD,PROCEED STRAIGHT AND TURN RIGHT INTO ODENDAAL ROAD DROP OFF AND LOAD,PROCEED STRAIGHT AND TURN RIGHT INTO HEKROODT CIRCLE DROP OFF AND LOAD, TURN RIGHT SANDERS ROAD DROP OFF AND LOAD, PROCEED STRAIGHT INTO MODISE ROAD DROP OFF AND LOAD, PROCEED STRAIGHT AND JOIN SOWETO FREEWAY,PROCEED STRAIGHT AND JOIN OPHIR BOYSEEN STREET,TURN LEFT INTO OPHIR STREET,PROCEED STRAIGHT INTO EARP STREET,PROCEED STRAIGHT AND JOIN WERBER,PROCEED STRAIGHT A ND JOIN WESTEX STREET,PROCEED STRAIGHT AND JOIN NTEMI PILISO STREET,TURN RIGHT INTO BREE STREET INTO METRO MALL TAXI RANK DROP OFF AND LOAD.

RETURN ROUTE: FROM METRO MALL TAXI RANK TURN LEFT INTO PIM STREET, TURN LEFT INTO NTEMI PILISO STREET, TURN RIGHT INTO ANDERSON STREET, TURN LEFT INTO PAT MBATHA STREET TURN LEFT INTO FRASER STREET, TURN RIGHT INTO SOWETO HIGHWAY, TURN LEFT INTO MPINGA STREET, TURN LEFT INTO HENNIS STREET, TURN RIGHT INTO RAMU STREET, PROCEED STRAIGHT AND JOIN MLAMBO STREET, TURN LEFT INTO MABITSELA STREET, TURN RIGHT INTO BICKLEY STREET AND NDLOVU STREET INTO THE TAXI RANK,

- 7.1.1.1 Meadowlands (Zone1-10) (Diepkloof / Meadowlands) (Origin), Booysens C (Booysens & Menz) (Destination) -GPCOJ(MDN)5613(12058T10009C00058528)FROM MANXUMALO TEMPORARY ALLOCATED TAXI RANK LOAD, PROCEED STRAIGHT AND JOIN HEKROODT CIRCLE DROP OF AND LOAD, TURN RIGHT INTO SAUNDERS ROAD DROP OFF AND LOAD, TURN RIGHT INTO MODISE ROAD DROP OFF AND LOAD, PROCEED STRAIGHT AND JOIN SOWETO HIGHWAY, TURN RIGHT INTO MERTZ STREET DROP OFF AND LOAD,TURN RIGHT INTO BOOYSENS TEMPORARY ALLOCATED TAXI RANK DROP OFF AND LOAD AND RETURN BACK SAME ROUTE TO MANXUMALO TEMPORARY ALLOCATED TAXI RANK .
- 7.1.1.1 Meadowlands (Zone1-10) (Diepkloof / Meadowlands) (Origin), END JEPPE (Destination) -GPCOJ(MDN)5614(12058T1A4P8W00058529)FROM ZONE 5 SHOPS IN NDLOVU ROAD,TURN RIGHT INTO ODENDAAL TURN RIGHT INTO HEKROODT CIRCLE,TURN RIGHT AND JOIN SAUNDERS STREET DROP OFF AND LOAD,TURN RIGHT INTO MODISE STREET DROP OFF AND LOAD,PROCEED STRAIGHT INTO SOWETO HIGHWAY,TURN LEFT INTO MAIN ROAD,DROP OFF AND LOAD, PROCEED STRAIGHT INTO NEW CANADA ROAD DROP OFF AND LOAD,TURN RIGHT INTO MAIN REEF ROAD DROP OFF AND LOAD, PROCEED STRAIGHT INTO COMMISSIONER STREET,PROCEED STRAIGHT INTO MARKET STREET,DROP OFF AND LOAD AND PROCEED AND TURN LEFT INTO END STREET AND TURN LEFT INTO JEPPE STREET DROP OFF AND LOAD TEMPORARY ALLOCATED TAXI RANK.

RETURN ROUTE :FROM JEPPE AND END TEMPORARY ALLOCATED TAXI RANK PROCEED INTO JEPPE STREET AND TURN LEFT INTO MOOI STREET AND ON RAMP INTO M2 WEST ,OFF RAMP INTO RISSIK /SELBY ,PROCEED STRAIGHT INTO TRUMP STREET,TURN LEFT INTO BOOYSENS ROAD,TURN RIGHT INTO MERTZ STREET,TURN LEFT INTO SOWETO HIGHWAY,PROCEED AND TURN LEFT INTO MABASOTHO,PROCEED INTO MPINGA AND TURN LEFT INTO HENNESSY STREET,TURN RIGHT INTO RAMU STREET ,PROCEED INTO MLAMBO STREET

AND TURN LEFT INTO MABITSELA STREET AND TURN RIGHT INTO BICKLEY STREET, TURN RIGHT INTO NDLOVU DROP OFF LOAD AT ROAD TEMPORARY ALLOCATED TAXI RANK.

- 7.1.1.1 Meadowlands (Zone1-10) (Diepkloof / Meadowlands) (Origin), Fordsburg (Central Region) (Destination) -GPCOJ(MDN)5615(12058T1205G600058530)FROM MEADOWLANDS GAS HOUSE LOAD, TURN LEFT INTO VINCENT ROAD, PROCEED STRAIGHT INTO MODISE STREET, PROCEED STRAIGHT INTO SOWETO HIGHWAY, TURN LEFT INTO MAIN ROAD DROP OFF AND LOAD, PROCEED STRAIGHT INTO NEW CANADA ROAD, TURN RIGHT INTO MAIN REEF ROAD, TURN LEFT INTO PRODUCTION STREET, OR CHURCH STREET, TURN RIGHT INTO INDUSTRIAL STREET,TURN LEFT INTO CHURCH STREET, TURN RIGHT INTO CENTRAL ROAD, PROCEED STRAIGHT INTO MAIN STREET DROP OFF AND LOAD AND RETURN BACK SAME ROUTE TO GAS HOUSE TEMPORARY ALLOCATED TAXI RANK.
- 7.1.1.2 Meadowlands (Zone1-10) (Diepkloof / Meadowlands) (Origin), Johannesburg Taxi Rank (Destination) -GPCOJ(MDN)5616(12058T1000Z300058531)FROM MARKET TEMPORARY ALLOCATED TAXI RANK, TURN RIGHT INTO SHINKHOVA STREET AND TURN LEFT INTO VINCENT STREET, TURN RIGHT INTO FORBES ROAD, TURN LEFT INTO SAUNDERS ROAD DROP OFF AND LOAD, TURN RIGHT INTO HEKROODT CIRCLE, PROCEED STRAIGHT AND JOIN SAUNDERS ROAD, TURN RIGHT INTO MODISE STREET, PROCEED STRAIGHT AND JOIN SOWETO FREEWAY, PROCEED STRAIGHT AND JOIN OPHIR BOYSEEN STREET, TURN LEFT INTO OPHIR STREET, PROCEED STRAIGHT INTO EARP STREET, PROCEED STRAIGHT AND JOIN WERBER, PROCEED STRAIGHT AND JOIN WESTEX STREET, PROCEED STRAIGHT AND JOIN NTEMI PILISO STREET, TURN RIGHT INTO BREE STREET, PROCEED AND TURN LEFT INTO KLEIN STREET DROP OFF LOAD AT THE BRIDGE TAXI RANK.

RETURN ROUTE : FROM THE BRIDGE TAXI RANK, TURN LEFT INTO KING GEORGE STREET, TURN LEFT INTO WOLMARANS STREET, TURN LEFT INTO BICCARD STREET, PROCEED STRAIGHT AND JOIN SIMMONDS STREET, TURN LEFT INTO BOOYENS ROAD, TURN RIGHT INTO HILLIARD STREET, TURN LEFT INTO EARP STREET, TURN RIGHT INTO OPHIR BOOYSENS ROAD, PROCEED STRAIGHT AND JOIN SOWETO HIGHWAY, PROCEED STRAIGHT INTO MODISE STREET, PROCEED STRAIGHT INTO SAUNDERS ROAD, TURN RIGHT INTO HILLIARD STREET AND LEFT INTO MODISE STREET, PROCEED STRAIGHT INTO SAUNDERS ROAD, TURN RIGHT INTO HICKROODT CICLE, TURN RIGHT VAN ONSELEN STREET AND LEFT INTO SHINKOVA STREET AND TURN RIGHT INTO FORBES, LEFT INTO MKHARI, LEFT INTO ZONE 10 COMMUNITY HALL, RIGHT INTO SINKHOVA INTO TEMPORARY ALLOCATED MARKET TAXI RANK AND DROP OFF AND LOAD.

7.1.1.2 Meadowlands (Zone1-10) (Diepkloof / Meadowlands) (Origin), BICCARD (Johannesburg CBD) (Destination) -GPCOJ(MDN)5617(12058T1360LE00058532)FROM MEADOWLANDS SAUNDERS TEMPORARY ALLOCATED TAXI RANK(MANXUMALO) LOAD, PROCEED STRAIGHT INTO SAUNDERS STREET DROP OFF AND LOAD, TURN RIGHT INTO HEKROODT CIRCLE, TURN RIGHT AND JOIN SAUNDERS STREET DROP OFF AND LOAD, TURN RIGHT INTO MODISE STREET DROP OFF AND LOAD, PROCEED STRAIGHT INTO SOWETO HIGHWAY, TURN LEFT INTO MAIN ROAD, DROP OFF AND LOAD, PROCEED STRAIGHT INTO NEW CANADA ROAD DROP OFF AND LOAD, TURN RIGHT INTO MAIN REEF ROAD DROP OFF AND LOAD, PROCEED STRAIGHT INTO SAUER STREET, PROCEED STRAIGHT INTO QUEEN ELIZABETH STREET, TURN RIGHT INTO LEYDS STREET, TURN LEFT INTO BICAARD STREET TEMPORARY ALLOCATED TAXI RANK DROP OFF AND LOAD.

RETURN ROUTE: FROM TAXI RANK TURN LEFT INTO LEYDS STREET, TURN RIGHT INTO HARRISON STREET, TURN RIGHT INTO ANDERSON STREET, TURN LEFT INTO SIMMONDS STREET, TURN LEFT INTO BOOYENS ROAD, TURN RIGHT INTO HILLIARD STREET, TURN LEFT INTO EARP STREET, TURN RIGHT INTO OPHIR BOOYSENS ROAD, PROCEED STRAIGHT AND JOIN SOWETO HIGHWAY, PROCEED STRAIGHT INTO MODISE STREET, PROCEED STRAIGHT INTO VINCENT ROAD, TURN RIGHT INTO HEALD STREET, TURN LEFT INTO MASERU STREET, TURN RIGHT INTO FORBES STREET, PROCEED STRAIGHT INTO SOTEBA ZONE 9 TEMPORARY ALLOCATED TAXI RANK DROP OFF AND LOAD,

1) AOGPGP0121800 2) MJ VEZI 8106106302083 8	3) 6447/70 NYANGA STREET, FREEDOM PARK, JOHANNESBURG, 1811 JOHANNESBURG SOUTHERN SUBURBS TRANSPORT SERVICES		
4) LGPGP0161740 Transfer of OL6)	5) 1 x 15 (Seating) Gazette Number: GPGWR284(MBT APPLICATIONS) (31 May 2017)		

7.1.) Proposed List of Routes

7.1.1.) Minibus taxi-type service

7.1.1.1. VLAKFONTEIN TAXI RANK (Origin), SOUTHGATE MALL TAXI RANK (Destination) -GPCOJ(JSSTA)4025(10020R1001YK00058553)FROM VLAKFONTEIN TAXI RANK, LOAD, TURN RIGHT INTO GOLDEN HIGHWAY, PROCEED AND PASS ELDORADO PARK, DEVLAND, VIKING AND TURN RIGHT INTO COLUMBINE AVENUE, TURN LEFT INTO SOUTHGATE MALL TAXI RANK, DROP OFF AND LOAD.

RETURN USING SAME ROUTE

FROM VLAKFONTEIN TURN RIGHT INTO GOLDEN HIGHWAY, PROCEED INTO JAN DE NECKER, TURN RIGHT INTO HEFER ROAD, PROCEED INTO NATURENA, TURN LEFT INTO MALTA ROAD, TURN RIGHT INTO JAN DE NECKER ROAD, TURN LEFT INTO FLORA STREET, TURN RIGHT INTO MAIN ROAD, TURN RIGHT INTO COLUMBINE ROAD, TURN LEFT INTO SOUTHGATE.

7.1.1.2. ELDORADO PARK EXT 9 TAXI RANK / KLIPTOWN TAXI RANK (Origin), JOHANNESBURG DOORNFONTEIN TAXI RANK (Destination) - GPCOJ(JSSTA)4001(10021E10021F00056752)FROM ELDORADO PARK EXTENSION 9 TAXI RANK, LOAD, PROCEED INTO ST.VINCENT STREET, TURN LET INTO EAST ROAD, PROCEED INTO BOUNDARY ROAD, TURN RIGHT INTO UNION AVENUE, TURN RIGHT INTO BUCKINGHAM AVENUE, TURN LEFT INTO ANYESBURY AVENUE, TURN RIGHT INTO SYD MOLENA STREET, TURN LEFT INTO GEORGE ELLIOT AVENUE, PROCEED AND TURN LEFT INTO CAVENDISH STREET, TURN RIGHT INTO UNION AVENUE, TURN RIGHT INTO MILNERTON STREET, TURN LEFT INTO MAPELABERG ROAD, TUN LEFT INTO WITTEBERG AVENUE, TURN RIGHT INTO UNION AVENUE, TURN LEFT INTO GOLDEN HIGHWAY, TURN RIGHT INTO MAIN ROAD, TURN RIGHT INTO COLUMBINE AVENUE, TURN LEFT INTO MN NORTH, PROCEED AND RETURN LEFT INTO CROWNWOOD ROAD, TURN RIGHT INTO NORTHERN PARKWAY ROAD, PROCEED INTO ALEMEIN ROAD, TURN LEFT INTO LANDBROUGH STREET, TURN RIGHT INTO BOOYSENS ROAD, PROCEED INTO SAUER STREET, TURN RIGHT INTO BREE STREET, TURN RIGHT INTO BOOYSENS ROAD, PROCEED INTO SAUER STREET, TURN RIGHT INTO BREE STREET, TURN RIGHT INTO END STREET, TURN RIGHT INTO ROCKY STREET, PROCEED INTO ERROR STREET, TURN RIGHT INTO STAIB STREET, PROCEED AND ENTER DOORNFONTEIN TAXI RANK, (CNR. STAIB AND ANGLE STREET)

RETURN ROUTE:

FROM DOORNFONTEIN TAXI RANK, LOAD PROCEED INTO ANGLE STREET, TURN RIGHT INTO VAN BEEK STREET, TURN LEFT INTO ERROR STREET, TURN LEFT INTO HEIDELBERG STREET, PROCEED AND JOIN M2 WEST, PROCEED AND JOIN GOLDEN HIHGWAY, TURN RIGHT INTO UNION AVENUE, TURN LEFT INTO WITTEBERG AVENUE, TURN RIGHT INTO MAPELBERG ROAD, TURN RIGHT INTO MILNERTON STREET, TURN LEFT INTO UNION AVENUE, TURN LEFT INTO BOUNDARY ROAD, PROCEED INTO EAST ROAD, TURN RIGHT INTO ST. VINCENT STREET, PROCEED AND ENTER ELDORADO PARK EXT 9 TAXI RANK, DROP OFF AND LOAD.

7.1.1.3. KLIPTOWN (WALTER SISULU SQUARE TAXI RANK) / ELDORADO PARK (Origin), ORANGE FARM BLUE TAXI RANK (Destination) - GPCOJ(JSSTA)4002(10021G10021H00056753)FROM KLPTOWN WALTER SISULU SQUARE TAXI RANK, LOAD, PROCEED INTO MAIN ROAD, TURN RIGHT INTO BRIDGE ROAD, TURN LEFT INTO FUSCHIA ROAD, TURN RIGHT INTO KLIPSPRUIT VALLEY ROAD, PROCEED INTO R558, TURN LEFT INTO R557, TURN RIGHT INTO GOLDEN HIGHWAY, TURN LEFT INTO UNKNOWN STREET, PROCEED AND ENTER ORANGE FARM BLUE TAXI RANK, DROP OFF AND LOAD.

RETURNING USING SAME ROUTE:

7.1.1.4. KLIPTOWN (WALTER SISULU SQUARE TAXI RANK) / ELDORADO PARK (Origin), LENASIA TAXI RANK (Destination) - GPCOJ(JSSTA)4003(10021G10021P00056754)FROM KLIPTON WALTER SISULU SQUARE TAXI RANK, LOAD, PROCEED INTO MAIN ROAD, TURN RIGHT INTO BRIDGE ROAD, TURN LEFT INTO FUSCIA ROAD, TURN RIGHT INTO KLIPSPRUIT VALLEY ROAD, TURN RIGHT INTO NIRVANA DRIVE, TURN LEFT INTO LENASIA DRIVE, TURN LEFT INTO ROSE AVENUE, TURN RIGHT INTO ELAND STREET, TURN RIGHT INTO ANEMONE AVENUE, PROCEED AND ENTER LENASIA TAXI RANK, (CNR ANEMONE AVENUE AND GEMSBOK STREET), DROP OFF AND LOAD.

RETURN USING SAME ROUTE

7.1.1.5. SOUTHGATE MALL TAXI RANK (Origin), ELDORADO PARK EXTENSION 5 TAXI RANK / KLIPTOWN TAXI RANK / NATURENA (Destination) - GPCOJ(JSSTA)4004(1001YK10021I00056756)FROM SOUTHGATE MALL TAXI RANK, LOAD, PROCEED AND TURN RIGHT INTO COLUMBINE AVENUE, TURN LEFT INTO MAIN ROAD, TURN LEFT INTO FLORA STREET, TURN RIGHT INTO JAN DE NECKER AVENUE, TURN LEFT INTO MALTA ROAD, TURN RIGHT INTO HEFER STREET, TURN LEFT INTO NICOL AVENUE, TURN RIGHT INTO HEFER STREET, PROCEED AND TURN LEFT INTO NICOL AVENUE, TURN RIGHT INTO HEFER STREET, PROCEED AND TURN LEFT INTO ROAD FROM VEREENIGING, TURN LEFT INTO JAN DE NECKER AVENUE, PROCEED INTO HOOF ROAD, PROCEED AND ENTER ELDORADO PARK EXT. 5 TAXI RANK, DROP OFF AND LOAD.

RETURN USING SAME ROUTE

7.1.1.6. SOUTHGATE MALL TAXI RANK (Origin), ELDORADO PARK EXTENSION 5 TAXI RANK / KLIPTOWN TAXI RANK / NATURENA (Destination) - GPOCJ(JSSTA)4004.A1(1001YK10021I00056757)FROM SOUTHGATE MALL TAXI RANK, LOAD, PROCEED AND TURN RIGHT INTO COLUMBINE AVENUE, PROCEED AND LEFT INTO GOLDEN HIGHWAY, TURN RIGHT INTO HOOF ROAD, PROCEED AND ENTER ELDORADO PARK EXT. 5 TAXI RANK, DROP OFF AND LOAD.

RETURN BACK USING SAME ROUTE

7.1.1.7. SOUTHGATE MALL TAXI RANK (Origin), ENNERDALE 1ST AGAAT TAXI RANK (Destination) -

GPOCJ(JSSTA)4005(1001YK10021J00056760)FROM SOUTHGATE MALL TAXI RANK, LOAD, TURN LEFT INTO RIFLE RANGE ROAD, PROCEED AND TURN RIGHT INTO COLUMBINE AVENUE, TURN LEFT INTO GOLDEN HIGHWAY, TURN RIGHT INTO R557, TURN RIGHT INTO JAMES STREET, TURN LEFT INTO CARINA ROAD, TURN LEFT INTO POSEIDON STREET, PROCEED AND TURN LEFT INTO PERCY STREET, TURN RIGHT INTO SEVENTH AVENUE, TURN LEFT INTO UNKNOWN STREET, PROCEED INTO OLIVEN STREET, PROCEED INTO GEORGE STREET, TURN LEFT INTO MIMETIET STREET, PROCEED AND ENTER AGAAT ROAD ENNERDALE TAXI RANK, DROP OFF AND LOAD.

RETURN USING SAME ROUTE

7.1.1.8. KLIPTOWN STATION TAXI RANK (Origin), KLIPTOWN INDUSTRY TAXI RANK (Destination) -GPOCJ(JSSTA)4006(10021K10021L00056762)FROM KLIPTOWN STATION TAXI RANK, LOAD, PROCEED INTO STOCKWELL AVENUE, TURN LEFT INTO EAST ROAD, TURN LEFT INTO KIMBERLEY AVENUE, TURN LEFT INTO CAVENDISH ROAD, TURN RIGHT INTO STOCKWELL AVENUE, DROP OFF AND LOAD,

RETURN BACK USING SAME ROUTE

7.1.1.9. KLIPSPRUIT WEST SHOPPING CENTER TAXI RANK (Origin), JOHANNESBURG/ NATURENA / DOORNFONTEIN/ SOUTHGATE (Destination) - GPOCJ(JSSTA)4007(10021M10021N00056763)FROM KLIPSPRUIT WEST SHOPPING CENTER TAXI RANK, LOAD, PROCEED INTO ST. ETIENNE STREET, TURN LEFT INTO KLIPSPRUIT VALLEY ROAD, PROCEED INTO MAIN ROAD, PROCEED INTO HOOF ROAD, PROCEED INTO JAN DE NECKER DRIVE, TURN RIGHT INTO ROAD FROM VEREENIGING, TURN RIGHT INTO UNKNOWN STREET, PROCEED INTO HEFER STREET, TURN LEFT INTO NICOL AVENUE, TURN RIGHT INTO UNKNOWN STREET, TURN LEFT INTO MALTER STREET, TURN RIGHT INTO JAN DE NECKER AVENUE, TURN LEFT INTO FLORA STREET, TURN RIGHT INTO MAIN ROAD, PROCEED INTO RIFLE RANGE ROAD, TURN LEFT INTO SHAKESPEARE AVENUE, TURN RIGHT INTO ALWEN WEST ROAD, PROCEED INTO DORADO ROAD, TURN RIGHT INTO NORTHERN PARKWAY ROAD, PROCEED INTO ALAMEIN ROAD, TURN LEFT INTO LANDSBOROUGH STREET, TURN RIGHT INTO BOOYSENS ROAD, PROCEED INTO SUAER STREET, PROCEED AND ENTER JOHANNESBURG METRO MALL TAXI RANK, DROP OFF AND LOAD.

RETURN USING SAME ROUTE

7.1.1.1 KLIPSPRUIT WEST SHOPPING CENTER TAXI RANK (Origin), JOHANNESBURG METRO MALL TAXI RANK (Destination) - GPOCJ(JSSTA)4007.A1(10021M1001RW00056764)FROM KLIPSPRUIT WEST SHOPPING CENTER TAXI RANK, LOAD, PROCEED INTO ST. ETIENNE STREET, TURN LEFT INTO KLIPSPRUIT VALLEY ROAD, TURN LEFT INTO FUSCIA ROAD, TURN RIGHT INTO BRIDGE ROAD, TURN LEFT INTO MAIN ROAD, TURN RIGHT INTO UNION AVENUE, PROCEED AND TURN LEFT INTO GOLDEN HIGHWAY, PROCEED AND JOIN N1 NORTH, PROCEED AND JOIN N12 EAST, PROCEED AND JOIN M1 NORTH, PROCEED AND TURN LEFT INTO SAUER STREET, PROCEED AND ENTER JOHANNESBURG METRO MALL TAXI RANK, DROP OFF AND LOAD.

RETURN USING SAME ROUTE

7.1.1.1 FREEDOM PARK (SHOPRITE) TAXI RANK (Origin), LENASIA TAXI RANK (Destination) -

GPOCJ(JSSTA)4008(10021010021P00056765) FREEDOM PARK SHOPRITE TAXI RANK, LOAD, PROCEED INTO JAN DE NECKER DRIVE, PROCEED INTO HOOF ROAD, TURN LEFT INTO CONCORDE ROAD, PROCEED INTO CAVENDISH ROAD, TURN RIGHT INTO KIMBERLEY AVENUE, TURN RIGHT INTO EAST ROAD, TURN LEFT INTO MAIN ROAD, PROCEED INTO KLIPSPRUIT VALLEY ROAD, TIRN RIGHT INTO NIRVANA DRIVE, TURN LEFT INTO LENASIA DRIVE, TURN LEFT INTO ROSE AVENUE, TURN RIGHT INTO ELAND STREET, TURN LEFT INTO ANEMONE AVENUE, PROCEED AND ENTER LENASIA TAXI RANK. (CNR ANEMONE AVENUE AND GEMSBOK STREET)

RETURN USING SAME ROUTE

7.1.1.1 SOUTHGATE MALL TAXI RANK (Origin), JOHANNESBURG DOORNFONTEIN TAXI RANK/ BRAAMFONTEIN/ COMMISSIONER STREET TAXI RANK (Destination) - GPOCJ(JSSTA)4009(1001YK10021T00056766)FROM SOUTHGATE MALL TAXI RANK, LOAD, TURN RIGHT INTO RIFLE RANGE ROAD, TURN LEFT INTO SHAKESPEARE AV EVENUE, TURN RIGHT INTO ALWEN WEST ROAD, PROCEED INTO DORADO AVENUE, TURN RIGHT INTO NORTHERN PARK WAY, PROCEED INTO ALAMEIN ROAD, TURN LEFT INTO LANDSBOROUGH STREET, TURN RIGHT INTO BOOYSENS ROAD, PROCEED INTO SAUER STREET, TURN RIGHT INTO BREE STREET, TURN LEFT INTO BOD STREET, TURN RIGHT INTO ROCKY STREET, PROCEED INTO BRROR STREET, TURN RIGHT INTO STAIB STREET, PROCEED AND ENTER DOORNFONTEIN TAXI RANK, (CNR STAIB STREET AND ANGLE STREET), DROP OFF AND LOAD.

RETURN USING SAME ROUTE

7.1.1.1 ZAKARIA PARK TAXI RANK (Origin), JOHANNESBURG METRO MALL TAXI RANK (Destination) -GPOCJ(JSSTA)4010(10021U1001RW00056767)FROM ZAKARIA PARK TAXI RANK, LOAD, PROCEED INTO TUMERIC AVENUE, PROCEED INTO CHILLE STREET, TURN RIGHT INTO GOLDEN HIGHWAY, TURN RIGHT INTO JAN DE NECKER DRIVE, PROCEED INTO OLD VEREENIGING ROAD, TURN RIGHT INTO GOLDEN HIGHWAY, TURN RIGHT INTO COLUMBINE AVENUE, TURN LEFT INTO M1 NORTH, PROCEED AND TURN LEFT INTO BOOYSENS ROAD, PROCEED INTO SAUER STREET, PROCEED AND ENTER JOHANNESBURG METRO MALL TAXI RANK, DROP OFF AND LOAD

RETURN USING SAME ROUTE

7.1.1.1 FREEDOM PARK TAXI RANK (Origin), ORANGE FARM BLUE TAXI RANK (Destination) -GPOCJ(JSSTA)4011(10021V10021H00056768)FREEDOM PARK SHOPRITE TAXI RANK, LOAD, PROCEED INTO JAN DE NECKER DRIVE, PROCEED INTO HOOF ROAD, TURN LEFT INTO CONCORDE ROAD, PROCEED INTO CAVENDISH ROAD, PROCEED AND TURN RIGHT INTO GOLDEN HIGHWAY, TURN LEFT INTO UNKNOWN STREET, PROCEED AND ENTER ORANGE FARM BLUE TAXI RANK. DROP OFF AND LOAD

RETURN ROUTE

FROM ORANGE FARM BLUE TAXI RANK, LOAD, TURN RIGHT INTO UNKNOWN STREET, TURN RIGHT INTO GOLDEN HIGHWAY, TURN LEFT INTO UNKNOWN ROAD, PROCEED INTO CAVENDISH ROAD, PROCEED AND TURN RIGHT INTO HOOF ROAD, PROCEED INTO JAN DE NECKER DRIVE, PROCEED AND ENTER FREEDOM PARK TAXI RANK, DROP OFF AND LOAD.

7.1.1.1 KLIPTOWN POST OFFICE WALTER SISULU SQUARE TAXI RANK / ELDORADO PARK (Origin), FREEDOM PARK KLIPTOWN TAXI RANK / NATURENA (Destination) - GPOCJ(JSSTA)4012(10021W10021X00056769)FROM KLIPTOWN WALTER SISULU SQUARE TAXI RANK, LOAD, PROCEED INTO UNION AVENUE, TURN RIGHT INTO MILNERTON STREET, TURN LEFT INTO MAPELABERG ROAD, TURN LEFT INTO WITTERBERG AVENUE, TURN RIGHT INTO UNION AVENUE, TURN LEFT INTO GOLDEN HIGHWAY, TURN LEFT INTO JAN DE NECKER DRIVE, TURN LEFT INTO PARKWAY DRIVE, PROCEED INTO CONVENYOR ROAD, TURN RIGHT INTO FUNRACE STREET, TURN RIGHT INTO FOUNDRY STREET, TURN RIGHT INTO FOUND AND PROCEED INTO CONVERYOR ROAD, PROCEED INTO FORMAY DRIVE, TURN RIGHT INTO FUNRACE STREET, TURN RIGHT INTO CONVERYOR ROAD, PROCEED INTO PARKWAY DRIVE, TURN RIGHT INTO FUND FOUNDRY STREET, TURN RIGHT INTO FOUND FOR ROAD, PROCEED INTO CONCORDE ROAD, PROCEED INTO FUSIES STREET, TURN RIGHT INTO KIMBERLEY AVENUE, TURN RIGHT INTO EAST ROAD, PROCEED INTO CAVENDSH ROAD, PROCEED INTO KIMBERLEY AVENUE, TURN RIGHT INTO EAST ROAD, PROCEED INTO BOUNDARY ROAD, PROCEED AND ENTER FREEDOM PARK KLIPTOWN TAXI RANK, DROP OFF AND LOAD.

RETURN USING SAME ROUTE

7.1.1.1 SLOVO PARK TAXI RANK / ELDORADO PARK (Origin), JOHANNESBURG METRO MALL TAXI RANK / BRAAMFONTEIN (Destination) - GPCOJ(JSSTA)4013(10021Y10021Z00056770)FROM SLOVO PARK TAXI RANK, LOAD, PROCEED INTO STOCKWELL AVENUE, TURN LEFT INTO CONCORDE TURN RIGHT INTO HOOF ROAD, GOLDEN HIGHWAY, PROCEED AND JOIN M1 NORTH, PROCEED AND TURN LEFT INTO BOOYSENS ROAD, PROCEED STRAIGHT INTO SAUER STREET, PROCEED AND ENTER JOHANNESBURG METRO MALL TAXI RANK, DROP OFF AND LOAD

RETURN ROUTE

FROM JOHANNESBURG METRO MALL TAXI RANK, LOAD, PROCEED AND TURN RIGHT INTO PIM STREET, TURN RIGHT INTO SIMMONDS STREET, TURN RIGHT INTO ANDERSON STREET, TURN LEFT INTO SAUER STREET, PROCEED INTO BOOYSENS ROAD, PROCEED INTO KIMBERLEY ROAD, PROCEED INTO M1 NORTH, PROCEED INTO GOLDEN HIGHWAY, TURN RIGHT INTO HOOF ROAD, TURN LEFT INTO CONCORDE ROAD, TURN RIGHT INTO STOCKWELL AVENUE, PROCEED AND ENTER SLOVO PARK TAXI RANK, DROP OFF AND LOAD.

7.1.1.1 KLIPTOWN TAXI RANK / ELDORADO PARK (Origin), TO NASREC FNB SOCCER STADIUM/ ORMONDE VIEW / AEROTON (Destination) - GPCOJ(JSSTA)4014(10022010022100056771)FROM KLIPTOWN/ ELDORADO PARK TAXI RANK, LOAD, PROCEED ON TO UNION ROAD. TURN LEFT INTO THE GOLDEN HIGHWAY AND PROCEED ON THE R553 JOINING ADCOCK INGHAM AND TURN RIGHT JOINING NASREC ROAD. PROCEED LEFT DOWN NASREC ROAD PASSING THE EXIBITION CENTRE AND TURN LEFT INTO NASREC.

RETURN ON SAME ROUTE

7.1.1.1 KLIPTOWN TAXI RANK / ELDORADO PARK (Origin), TO EDGARDALE TAXI RANK (Destination) -GPCOJ(JSSTA)4015(10022010022200056772)PROCEED ON THE N1 NORTH TAKE ROODEPOORT TURN OFF LEFT AND JOINS IN TO MAIN REEF ROAD TURN INTO PRESS STREET JOIN UP WITH LOKOMOTIVE STREET TURN LEFT FROM LOKOMOTIVE STREET TURN LEFT INTO HOOP STREET LEADING UP TO EDGARDALE. RETURN ON SAME ROUTE.

7.1.1.1 KLIPTOWN TAXI RANK / ELDORADO PARK (Origin), TO VLAKFONTEIN TAXI RANK (Destination) -GPCOJ(JSSTA)4016(10022010022300056773)FROM KLIPTOWN TAXI RANK PROCEED TO UNION ROAD AT KLIPTOWN POST OFFICE. AT POST OFFICE TURN RIGHT INTO BOUNDRY ROAD PROCEED DOWN TO NANCEFIELD INDUSTRIAL AREA JOINING THE GOLDEN HIGHWAY. AT GOLDEN HIGHWAY TURN RIGHT AND PROCEED TO EIKENHOF FOURWAY STOP. AT FOURWAY STOP AT EIKENHOF PROCEED ON THE GOLDEN HIGHWAY UP TO ZACHARIA PARK. AT ZACHARIA PARK FILLING STATION (CALTEX) TURN LEFT OFF THE GOLDEN HIGHWAY ONTO TUMARIC DRIVE. DRIVE STRAIGHT AND TURN RIGHT ONTO CLOVE DRIVE PROCEED STRAIGHT AND TURN RIGHT IN BORAGE STREET. DRIVES ALONG THE ROAD UNTIL BY THE T-JUNCTION TURN LEFT INTO VLAKFONTEIN. NEXT TO JUNCTION TURN LEFT INTO THE NEXT INTERSECTION AT THE TERMINAL.

RETURN TRIP THE SAME

- 7.1.1.2 KLIPSPRUIT WEST TAXI RANK (Origin), BRAAMFONTEIN INFORMAL TAXI RANK (Destination) -GPCOJ(JSSTA)4017(10022410022500056774)FROM KLIPSPRUIT WEST SHOPPING CENTER TAXI RANK, LOAD, PROCEED INTO ST.ETTIENNE STREET, TURN LEFT INTO KLIPSPRUIT VALLEY ROAD, PROCEED INTO MAIN ROAD, PROCEED INTO HOOF ROAD, PROCEED INTO JAN DE NECKER DRIVE, TURN RIGHT INTO ROAD FROM VEREENIGING, TURN RIGHT INTO UNKNOWN STREET, PROCEED INTO HEFER STREET, TURN LEFT INTO NICOL AVENUE, TURN RIGHT INTO HEFER STREET, TURN LEFT INOT MALTA STREET, TURN RIGHT INTO JAN DER NECKER AVENUE, TURN LEFT INTO FLORA STREET, TURN RIGHT INTO ALIVA STREET, TURN RIGHT INTO JAN DER NECKER AVENUE, TURN LEFT INTO SHAKESPEARE AVENUE, TURN RIGHT INTO ALWEN WEST STREET, PROCEED INTO DORADO ROAD, TURN RIGHT INTO NORTHERN PARKWAY ROAD, PROCEED INTO ALEMIEN ROAD, TURN RIGHT INTO LANDSBROUGH STREET, TURN RIGHT INTO BOOYSENS ROAD, PROCEED INTO SAUER STREET RIGHT INTO DREE STREET– IN BREE STREET TURN RIGHT INTO BE RISSIK STREET, LEFT TO BRAAMFONTEIN AND LEFT INTO DE KORTE UNTIL STATION ROAD, TURNING LEFT AT STATION ROAD AND RIGHT INTO WOLMARANS AND RIGHT ONTO THE M1 SOUTH ON RAMP RETURN TRIP.
- 7.1.1.2 FREEDOM PARK TAXI RANK (Origin), DOORNFONTEIN INFORMAL TAXI RANK (Destination) -GPCOJ(JSSTA)4018(10021V10022600056775)FROM FREEDOM PARK OLD VEREENIN\GING ROAD INTO GOLDEN HIGHWAY PASS (SUNCITY) DIEPLKOOF PRISON VIA MEREDALE MAIN ROAD INTO SOUTHGATE VIA RIFLE RANGE, LEFT INTO SHAKESPEARE, INTO ALWEN WEST PASS WITPOS AND GOLD REEF CITY, SOUTHDALE SHOPPING CENTRE, BOOYSENS ROAD VIA SELBY INTO SAUER STREET, RIGHT INTO BREE STREET, PROCEED TO DOORNFONTEIN.

ALTERNATIVELY FROM BREE STREET, TURN LEFT INTO RISSIK STREET, TURN LEFT INTO DE KORTE STREET, PROCEED TO BRAAMFONTEIN, DROP OFF AND LOAD.

- 7.1.1.2 SOUTHGATE SHOPPING CENTER TAXI RANK (Origin), ELDORADO PARK/ KLIPTOWN TAXI RANK (Destination) -GPCOJ(JSSTA)4019(10022710022800056776)FROM SOUTHGATE VIA NATURENA ONTO MAIN ROAD TO 2 ALTERNATIVE TURNS. STRAIGHT WITH MAIN ROAD OR RIGHT INTO COLUMBINE, LEFT ONTO GOLDEN HIGHWAY, DOWN MAIN ROAD, LEFT AT FLORA STREET, INTO NATURENA, THROUGH TO OLD VEREENIGING ROAD, TO FREEDOM PARK ACROSS GOLDEN HIGHWAY, INTO MAIN ROAD, INTO EXTENSION AND KLIPSPRUIT WEST, GOLDEN HIGHWAY, PAS DEVLAND, TURN RIGHT AT UNION ROAD TO ELDORADO EXTENSION 2, 6, 7, PROCEED TO KLIPTOWN AND KLIPSPRUIT WEST, DROP OFF AND LOAD.
- 7.1.1.2 KLIPSPRUIT WEST TAXI RANK (Origin), SOUTHGATE SHOPPING CENTER TAXI RANK (Destination) -GPCOJ(JSSTA)4020(10022410022700056778)FROM KLIPSPRUIT WEST SHOPPING CENTRE VIA UNION ROAD, ST. ETTIENE STREET VIA FUSCHIA ROAD, INTO BRIDGE STREET VIA KLIPTOWN POST OFFICE, UNION ROAD ONTO GOLDEN HIGHWAY TURN LEFT INTO GOLDEN HIGHWAY, PASS DEVELAND, DIEPKLOOF PRISON, PROCEED TO SOUTHGATE MALL, DROP OFF AND LOAD.
- 7.1.1.2 ELDORADO PARK/ KLIPTOWN TAXI RANK (Origin), JOHANNESBURG / DOORNFONTEIN/ BRAAMFONTEIN (Destination) - GPCOJ(JSSTA)4021(10022810022900056779)FROM EXTENSION 9 KLIPSPRUIT WEST, EXECTRA INTO MAIN ROAD, CROSSING GOLDEN HIGHWAY INTO FREEDOM PARK ALONG OLD VEREENIGING ROAD. RIGHT INTO NATURENA EXTENSION VIA FLORA STREET, STRIAGHT INTO SUNCITY DIEPKLOOF PRISON, INTO MAIN ROAD TO SOUTHGATE SHOPPING CENTRE, INTO RIFLE RANGE ROAD, LEFT INTO SHAKSPEARE VIA WITSPOS, GOLD REEF CITY INTO SOUTHDALE SHOPPING CENTRE, LEFT INTO LANDSBOROUGH STREET, INTO BOOYSENS ROAD, TO SELBY INTO SAUER STREET, RIGHT INTO BREE STREET, PROCEED TO DOORNFONTEIN.

ALTERNATIVELY FROM BREE STREET, TURN LEFT INTO RISSIK STREET, TURN LEFT INTO DE KORTE STREET, PROCEED TO BRAAMFONTEIN, DROP OFF AND LOAD.

7.1.1.2 SOUTHGATE SHOPPING CENTER TAXI RANK (Origin), CORRONATIONVILLE TAXI RANK (Destination) -GPCOJ(JSSTA)4022(10022710022A00056780)EXIT SOUTHGATE ONTO RIFLE RANGE ROAD TURNING RIGHT, PROCEED TURNING LEFT ONTO NASREC ROAD, PROCEED PAST FNB STADIUM, PROCEED STRIGHT UP TO MAIN REEF ROAD, TURN LEFT ON MAIN REEF ROAD, TURN RIGHT AT LINK ROAD, PROCEED TO NEWCLARE ROAD, PROCEEDING ON PRICE STREET, TURN RIGHT INTO FUEL ROAD, TURN RIGHT INTO OUDSHORING STREET AT THE TAXI RANK.

RETURN TRIP THE SAME.

- 7.1.1.2 BUSHKOPPIES ELDORADO PARK (Origin), JOHANNESBURG BRAAMFONTEIN (Destination) -GPCOJ(JSSTA)4023(10022B10022C00056782)FROM BUSHKOPPIES TAXI RANK ON THE CORNER OF STOCKWELL AND PALMERSTON STREET, PROCEED ON STEVE WEG, THROUGH BUSHKOPPIES ESTATES, TURNING LEFT INTO MALBOROUGH STREET, JOINING CONCORDE ROAD, TURNING RIGHT ONTO CONCORDE ROAD, JOINING MAIN ROAD, TURN RIGHT, PROCEED UP TO GOLDEN HIGHWAY PROCEED AND JOIN N1 NORTH, PROCEED AND JOIN N12 EAST, PROCEED AND JOIN M1 NORTH, PROCEED AND TURN LEFT INTO BOOYSENS ROAD, PROCEED INTO SAUER STREET, PROCEED AND ENTER JOHANNESBURG METRO MALL TAXI RANK, DROP OFF AND LOAD.
- 7.1.1.2 NATURENA TAXI RANK/ SUNCITY (Origin), DOORNFONTEIN INFORMAL TAXI RANK (Destination) -GPCOJ(JSSTA)4024(10022D10022600056784)FROM NATURENA TAXI RANK, LOAD, TURN RIGHT INTO JAN DE NECKER STREET, RIGHT INTO MAIN RAOD, PROCEED ONTO RIFLE RANGE ROAD, TURN LEFT ONTO SHAKEPEARE ROAD, PROCEED ONTO NORTHERN PARKWAY ROAD PROCEED PASS GOLD REEF CITY, PROCEED ONTO ALEMEIN STREET, TURN LEFT ONTO LANDSBROUGH ROAD, TURN RIGHT ONTO BOOYSENS ROAD, PROCEED ONTO SAUER STREET, TURN RIGHT ONTO BREE STREET UNTIL DOORNFONTEIN TAXI RANK

RETURN TRIP THE SAME

1) AOGPGP0121802 2) NA RAMOCHELA 7104100806085 4	3) 2098RAMELA STREET, BEKKERADAL, WESTONARIA, 1779 GREATER WESTONARIA TRANSPORT SERVICES
4) LGPGP016724 Transfer of OL6)	5) 1 x 13 (Seating) Gazette Number: GPGWR284(MBT APPLICATIONS) (31 May 2017)

7.1.) Proposed List of Routes

7.1.1.) Minibus taxi-type service

7.1.1.1. BEKKERSDAL MAIN TAXI RANK KHOMO-EA-HLABA (Origin), WESTONARIA MAIN TAXI RANK (EDWARD STREET) (Destination) - GPWRDMGWTS0505(1000141001GU00050392)FROM BEKKERSDAL MAIN TAXI RANK, LOAD, TURN RIGHT INTO KHOMO-EA-HLABA STREET, PROCEED AND TURN LEFT INTO R28, PROCEED AND TURN RIGHT INTO VAN DER BEIJL STREET. DROP OFF AND PICK UP, PROCEED TO GRINAKER, DROP OFF AND PICK UP, THEN TURN LEFT TO RAILWAY CROSSING, THEN TURN RIGHT INTO INDUSTRIAL AREA INTO DARFCALL STREET, PROCEED AND TURN LEFT INTO EDWARD AVENUE, PROCEED AND TURN RIGHT INTO THE WESTONARIA EDWARD STREET TAXI RANK. DROP OFF AND LOAD.

RETURN THE SAM EROUTE

ALTERNATIVELY: FROM R28, DROP OFF AT REAKAGA ROAD, PROCEED AND TURN BACK INTO EDWARD STREET, PROCEED ON EDWARD AND DROP OFF ALONG THE ROAD, PROCEED UNTIL YOU EBTER THE WESTONARION EDWARD STREET TAXI RANK

RETURN: TURN RIGHT INTO FORBES STREET, TURN LEFT INTO BOTHA STREET, TURN RIGHT INTO EDWARD STREET, AND PROCEED THROUGH THE SAME ROUTE TO BEKKERSDAL MAIN TAXI RANK.

7.1.1.2. WESTONARIA MAIN TAXI RANK (DAVIES STREET) (Origin), VENTERSPOST AND TOWNSHIP PICK UP POINT NEXT TO POST OFFICE (Destination) - GPWRDMGWTS0520(1001GU1001H100050406)FROM WESTONARIA FORBES RANK, LOAD, TURN LEFT INTO FORBES STREET, THEN LEFT INTO CONDRINGTON STREET, THEN RIGHT OVER THE RAILWAY CROSSING, PROCEED AND TURN LEFT INTO VANDERBIJL STREET, PROCEED STRAIGHT TO VENTERPOST MINE, DROP OFF AND LOAD, THEN PROCEED TO VENTERPOST TOWNSHIP, DROP OFF AND LOAD.

AND RETURN THE SAME ROUTE.

- 7.1.1.3. BEKKERSDAL MAIN TAXI RANK KHOMO-EA-HLABA (Origin), CARLETONVILLE MAIN TAXI RANK (Destination) -GPWRDMGWTS0535(10001410000M10050385)FROM BEKKERSDAL MAIN RANK, LOAD, TURN LEFT INTO KHOMO-EA-HLABA STREET, PROCEED AND TURN LEFT INTO R28, PROCEED TILL FOUR-WAY STOP (JHB-POTCH), TURN RIGHT INTO N12 WEST, PROCEED AND TURN RIGHT INTO R501, PROCEED UNTIL FOUR-WAY STOP, TURN RIGHT INTO ADNEW STREET, PROCEED OVER RAILWAY LINE INTO AGATE STREET, PROCEED ACROSS ANNAN ROAD, PROCEED INTO ONXY AVENUE, THEN TURN LEFT INTO CARLETONVILLE TAXI RANK, DROP OFF AND LOAD AND BACK THE SAME ROUTE
- 7.1.1.4. BEKKERSDAL MAIN TAXI RANK KHOMO-EA-HLABA (Origin), LENASIA & BARA MAIN TAXI RANK (STATRADE ROUTE MALL) (Destination) GPWRDMGWTS0521(1000141001H200050390)FROM BEKKERSDAL MAIN RANK, RIGHT INTO KHOMO-EA-HLABA STREET, LOAD, THEN TURN LEFT INTO R28, THEN TURN LEFT INTO N12 LEADING TO JOHANNESBURG, THEN TURN RIGHT INTO R558 LEADING TO LENASIA, THEN TURN LEFT AND PROCEED OVER THE RAILWAY CROSSING, PROCEED TO MAIN RANK TRADE ROUTE MALL, DROP OFF, THEN BACK TO N12 LEADING TO JOHANNESBURG, THEN TURN LEFT INTO OLD POTCHEFSTROOM ROAD, STRAIGHT, PASS PROTEA GARDENS MALL, DROP OFF, PROCEED TO MOROKA POLICE STATION, DROP OFF ALONG THE ROAD, PROCEED TO PIMVILLE, DROP OFF, PROCEED TO BARAGWANATH TAXI RANK, DROP OFF AND LOAD AND RETURN THE SAME ROUTE.
- 7.1.1.5. WESTONARIA MAIN TAXI RANK (FORGES STREET) (Origin), RANDFONTEIN STATION MAIN TAXI RANK (Destination) - GPWRDMGWTS0501(1001GT1001G110050397)FROM WESTONARIA FORBES STREET MAIN TAXI RANK, LOAD, PROCEED INTO FORBES STREET, PROCEED INTO BOTHA STREET, PROCEED TO EDWARD STREET, PROCEED INTO R28, DROP-OFF AND LOAD NEXT TO SEGAETSHO ROAD, PROCEED TO NGQONYELA STREET, DROP -OFF AND PICK UP, PROCEED TO FOUR WAYS STOP, DROP OFF, PROCEED TO RANDFONTEIN MAIN REEF ROAD AND THEN TURN LEFT INTO TWEEDE STREET, TURN RIGHT INTO VILLAGE STREET, DROP OFF, PROCEED TO SUTHERLAND STREET, TURN RIGHT INTO RANDFONTEIN STATION MAIN TAXI RANK, DROP OFF AND LOAD. RETURN THE SAME ROUTE

- 1) AOGPGP0121804 2) A GRIFFITHS 9203030564083 1
- 4) LGPGP0111084 Transfer of OL6)

3) 33 SECOND AVENUE, WESTERN DEEP LEVELS, CARLETONVILLE, 2499 WEDELA TAXI ASSOCIATION
5) 1 x 14 (Seating)
Gazette Number: GPGWR284(MBT APPLICATIONS) (31 May 2017)

- 7.1.) Proposed List of Routes
- 7.1.1.) Minibus taxi-type service
- 7.1.1.1. ELANDSRAND GOLD MINE TAXI RANK (Origin), FOCHVILLE MAIN TAXI RANK (Destination) -GPWRDMWETA1913(1001HC1001HD00050429)FROM ELANDSRAND D MINE TAXI RANK, PROCEED AND TURN LEFT INTO BLYVOOR ROAD, PROCEED AND TURN LEFT INTO N12, TURN RIGHT INTO ELANDSFONTEIN/FOCHVILLE ROAD, PROCEED AND TURN RIGHT INTO KOKOSI TOWNSHIP, TURN LEFT INTO BEN SHIBURU STREET, PROCEED INTO KOKOSI TAXI RANK, DROP OFF AND LOAD, RETURN BACK INTO ELANDSFONTEIN/FOCHVILLE ROAD, PROCEED TO ZENEX GARAGE DROP OFF AND LOAD, TURN RIGHT INTO STEYN STREET, TURN LEFT INTO SKOOL STREET, PROCEED INTO FOCHVILLE MAIN TAXI RANK, DROP OFF AND LOAD AND BACK THE SAME ROUTE.
- 7.1.1.2. ELANDSRAND GOLD MINE TAXI RANK (Origin), KHUTSONG EXTENSION 3 MAIN TAXI RANK (NXUMALO STREET) (Destination) - GPWRDMWETA1919(1001HC10000E00050430)FROM ELANDSRAND GOLD MINE MAIN TAXI RANK, LOAD, PROCEED AND TURN LEFT INTO BLYVOOR ROAD, AND TURN RIGHT INTO DEELKRAAL /WELDVERDIEND ROAD, PROCEEED AND TURN LEFT INTO DEELKRAAL MAIN ROAD, DROP - OFF AT DEELKRAAL VILLAGE, PROCEED TO DEELKRAAL MAIN TAXI RANK, DROP OFF AND LOAD, AND RETURN BACK ONTO DEELKRAL/WELVERDIEND ROAD, PROCEED AND TURN RIGHT INTO WELVERDIEND/CARLETONVILLE ROAD AND TURN LEFT INTO SEVENTEENTH AVENUE, TURN RIGHT INTO 15TH AVENUE, TURN LEFT INTO SOMPANNE DRIVE, TURN LEFT INTO NZWANZWA DRIVE, AND PROCEED UP TO EXT 3 TAXI RANK, DROP OFF, PROCEED TO CARLTONVILLE MAIN TAXI RANK, DROP OFF AND LOAD.

RETURN ROUTE, FROM CARLTONVILLE MAIN TAXI RANK, TURN RIGHT INTO OSMIUM STREET, TURN RIGHT INTO KAOLINE STREET, PROCEED AND TURN LEFT INTO DOLLOMITE STREET, TURN RIGHT INTO R501, TURN LEFT INTO BLYVOOR ROAD, PROCEED TO NEW VILLAGE, DROP OFF AND LOAD, PROCEED TO BLYVOOR SPAR DROP OFF AND LOAD, PROCEDD TO ELLANDSRAND MINE, DROP OFF AND LOAD AT MAIN TAXI RANK, PROCEED TO WEDELA ON WEDELA/ELANDSRAND MINE ROAD. ENTER WEDELA AT SECOND AVENUE, TURN RIGHT INTO THIRD AVENUE, TURN LEFT INTO FIRST AVENUE, ENTER THE WEDELA MAIN TAXI RANK

7.1.1.3. ELANDSRAND GOLD MINE TAXI RANK (Origin), CARLETONVILLE MAIN TAXI RANK (Destination) -

GPWRDMWETA1903(1001HC10000M00050431)FROM ELANDSRAND TAXI RANK, LOAD, PROCEED AND TURN RIGHT INTO BLYVOOR ROAD, DROP OFF AND LOAD AT BLYVOOR SPAR, PROCEED TO NEW VILLAGE, DROP OFF AND LOAD, PROCEED AND PASS BLYVOOR LAERSKOOL AND POST OFFICE, TURN RIGHT INTO R501 TURN LEFT INTO DOLOMITE STREET, TURN RIGHT INTO KAOLIN STREET, TURN LEFT AT OLD OK STORE, TURN RIGHT INTO ONYX DRIVE, PROCEED AND TURN RIGHT INTO CARLTONVILLE MAIN TAXI RANK, DROP OFF AND LOAD AND BACK THE SAME ROUTE.

- 7.1.1.4. WEDELA MAIN TAXI RANK (Origin), CARLETONVILLE MAIN TAXI RANK (Destination) -GPWRDMWETA1902(10000B10000M00050432)FROM WEDELA MAIN TAXI RANK, LOAD PROCEED TO ELANDSRAND, TURN RIGHT INTO BLYVOOR ROAD, DROP OFF AND LOAD, PROCEED PASS BLYVOOR MINES, TURN RIGHT INTO R501 TURN LEFT INTO DOLOMITE STREET, TURN RIGHT INTO KAOLIN STREET, TURN LEFT AT OLD OK STORE, TURN RIGHT INTO ONYX DRIVE, TURN RIGHT INTO CARLTONVILLE MAIN TAXI RANK, DROP OFF AND LOAD AND BACK THE SAME ROUTE
- 7.1.1.5. WEDELA MAIN TAXI RANK (Origin), FOCHVILLE MAIN TAXI RANK (Destination) -GPWRDMWETA1912(10000B1001HD00050433)FROM WEDELA MAIN TAXI RANK, LOAD, PROCEED PASS EXT-3, PROCEED AND TURN LEFT INTO BLYVOOR ROAD, TURN LEFT INTO N12, PROCEED AND TURN RIGHT INTO ELANDSFONTEIN, FOCHVILLE ROAD, PROCEED AND TURN RIGHT INTO KOKOSI TOWNSHIP, TURN LEFT INTO BEN SHIBURU STREET AND PROCEED TO KOKOSI TAXI RANK, DROP OFF, TURN BACK INTO ELANDSFONTEIN AND FOCHVILLE ROAD, PROCEED TO ZENEX GARAGE, DROP OFF AND LOAD, TURN RIGHT INTO STEYN STREET, TURN LEFT INTO SKOOL STREET, PROCEED INTO FOCHVILLE MAIN TAXI RANK, DROP OFF AND LOAD.RETURN THE SAME ROUTE.
- 7.1.1.6. WEDELA MAIN TAXI RANK (Origin), CARLETONVILLE MAIN TAXI RANK (Destination) -GPWRDMWETA1914(10000B10000M00050434)FROM WEDELA MAIN TAXI RANK, LOAD, PROCEED TO SAVUKA MINE, PASS EKHAYELIHLE RESIDENCE, PROCEED AND TURN LEFT INTO R500, DROP OFF AT LESLEY WILLIAMS HOSPITAL, PROCEED INTO ANNAN ROAD, DROP OFF AT 007 SHOPPING COMPLEX, PROCEED TO CARLETON JONES HIGH SCHOOL, PROCEED AND TURN LEFT INTO ONYX DRIVE, TURN LEFT INTO CARLTONVILLE MAIN TAXI RANK, DROP OFF AND LOAD AND BACK THE SAME ROUTE ALSO ALTERNATIVE TO ROUTE: GPWRDMWETA1902
- 7.1.1.7. WEDELA MAIN TAXI RANK (Origin), WESTERN DEEP LEVEL MINE TAXI RANK (Destination) -GPWRDMWETA1904(10000B1001HE00050435)FROM WEDELA MAIN TAXI RANK, LOAD, PROCEED TO WESTERN DEEP LEVELS; MPONENG MINE AND SAVUKA MINE, DROP OFF AND LOAD, PROCEED TO EKHAYELIHLE SETTLEMENT, DROP OFF AND LOAD, PROCEED TO TAUTONA MINE DROP OFF AND LOAD.RETURN THE SAME ROUTE.

1) AOGPGP0121831 2) P.F. DHLADHLA 7404165549087 1	3) 6746 HERTZ STREET, DEVLAND, JOHANNESBURG, 1811 JOHANNESBURG SOUTHERN SUBURBS TRANSPORT SERVICES
4) LGPGP0161084 Transfer of OL6)	5) 1 x 15 (Seating) Gazette Number: GPGWR284(MBT APPLICATIONS) (31 May 2017)

7.1.) Proposed List of Routes

7.1.1.) Minibus taxi-type service

7.1.1.1. VLAKFONTEIN TAXI RANK (Origin), SOUTHGATE MALL TAXI RANK (Destination) -GPCOJ(JSSTA)4025(10020R1001YK00058553)FROM VLAKFONTEIN TAXI RANK, LOAD, TURN RIGHT INTO GOLDEN HIGHWAY, PROCEED AND PASS ELDORADO PARK, DEVLAND, VIKING AND TURN RIGHT INTO COLUMBINE AVENUE, TURN LEFT INTO SOUTHGATE MALL TAXI RANK, DROP OFF AND LOAD.

RETURN USING SAME ROUTE

FROM VLAKFONTEIN TURN RIGHT INTO GOLDEN HIGHWAY, PROCEED INTO JAN DE NECKER, TURN RIGHT INTO HEFER ROAD, PROCEED INTO NATURENA, TURN LEFT INTO MALTA ROAD,TURN RIGHT INTO JAN DE NECKER ROAD, TURN LEFT INTO FLORA STREET, TURN RIGHT INTO MAIN ROAD, TURN RIGHT INTO COLUMBINE ROAD, TURN LEFT INTO SOUTHGATE.

7.1.1.2. ELDORADO PARK EXT 9 TAXI RANK / KLIPTOWN TAXI RANK (Origin), JOHANNESBURG DOORNFONTEIN TAXI RANK (Destination) - GPCOJ(JSSTA)4001(10021E10021F00056752)FROM ELDORADO PARK EXTENSION 9 TAXI RANK, LOAD, PROCEED INTO ST.VINCENT STREET, TURN LET INTO EAST ROAD, PROCEED INTO BOUNDARY ROAD, TURN RIGHT INTO UNION AVENUE, TURN RIGHT INTO BUCKINGHAM AVENUE, TURN LEFT INTO ANYESBURY AVENUE, TURN RIGHT INTO SYD MOLENA STREET, TURN LEFT INTO GEORGE ELLIOT AVENUE, PROCEED AND TURN LEFT INTO CAVENDISH STREET, TURN RIGHT INTO UNION AVENUE, TURN RIGHT INTO MILNERTON STREET, TURN LEFT INTO MAPELABERG ROAD, TUN LEFT INTO WITTEBERG AVENUE, TURN RIGHT INTO UNION AVENUE, TURN LEFT INTO GOLDEN HIGHWAY, TURN RIGHT INTO MAIN ROAD, TURN

RIGHT INTO COLUMBINE AVENUE, TURN LEFT INTO M1 NORTH, PROCEED AND RETURN LEFT INTO CROWNWOOD ROAD, TURN RIGHT INTO NORTHERN PARKWAY ROAD, PROCEED INTO ALEMEIN ROAD, TURN LEFT INTO LANDBROUGH STREET, TURN RIGHT INTO BOOYSENS ROAD, PROCEED INTO SAUER STREET, TURN RIGHT INTO BREE STREET, TURN LEFT INTO END STREET, TURN RIGHT INTO ROCKY STREET, PROCEED INTO ERROR STREET, TURN RIGHT INTO STAIB STREET, PROCEED AND ENTER DOORNFONTEIN TAXI RANK, (CNR. STAIB AND ANGLE STREET)

RETURN ROUTE:

FROM DOORNFONTEIN TAXI RANK, LOAD PROCEED INTO ANGLE STREET, TURN RIGHT INTO VAN BEEK STREET, TURN LEFT INTO ERROR STREET, TURN LEFT INTO HEIDELBERG STREET, PROCEED AND JOIN M2 WEST, PROCEED AND JOIN GOLDEN HIHGWAY, TURN RIGHT INTO UNION AVENUE, TURN LEFT INTO WITTEBERG AVENUE, TURN RIGHT INTO MAPELBERG ROAD, TURN RIGHT INTO MILNERTON STREET, TURN LEFT INTO UNION AVENUE, TURN LEFT INTO BOUNDARY ROAD, PROCEED INTO EAST ROAD, TURN RIGHT INTO ST. VINCENT STREET, PROCEED AND ENTER ELDORADO PARK EXT 9 TAXI RANK, DROP OFF AND LOAD.

7.1.1.3. KLIPTOWN (WALTER SISULU SQUARE TAXI RANK) / ELDORADO PARK (Origin), ORANGE FARM BLUE TAXI RANK (Destination) - GPCOJ(JSSTA)4002(10021G10021H00056753)FROM KLPTOWN WALTER SISULU SQUARE TAXI RANK, LOAD, PROCEED INTO MAIN ROAD, TURN RIGHT INTO BRIDGE ROAD, TURN LEFT INTO FUSCHIA ROAD, TURN RIGHT INTO KLIPSPRUIT VALLEY ROAD, PROCEED INTO R558, TURN LEFT INTO R557, TURN RIGHT INTO GOLDEN HIGHWAY, TURN LEFT INTO UNKNOWN STREET, PROCEED AND ENTER ORANGE FARM BLUE TAXI RANK, DROP OFF AND LOAD.

RETURNING USING SAME ROUTE:

7.1.1.4. KLIPTOWN (WALTER SISULU SQUARE TAXI RANK) / ELDORADO PARK (Origin), LENASIA TAXI RANK (Destination) - GPCOJ(JSSTA)4003(10021G10021P00056754)FROM KLIPTON WALTER SISULU SQUARE TAXI RANK, LOAD, PROCEED INTO MAIN ROAD, TURN RIGHT INTO BRIDGE ROAD, TURN LEFT INTO FUSCIA ROAD, TURN RIGHT INTO KLIPSPRUIT VALLEY ROAD, TURN RIGHT INTO NIRVANA DRIVE, TURN LEFT INTO LENASIA DRIVE, TURN LEFT INTO ROSE AVENUE, TURN RIGHT INTO ELAND STREET, TURN RIGHT INTO ANEMONE AVENUE, PROCEED AND ENTER LENASIA TAXI RANK, (CNR ANEMONE AVENUE AND GEMSBOK STREET), DROP OFF AND LOAD.

RETURN USING SAME ROUTE

7.1.1.5. SOUTHGATE MALL TAXI RANK (Origin), ELDORADO PARK EXTENSION 5 TAXI RANK / KLIPTOWN TAXI RANK / NATURENA (Destination) - GPCOJ(JSSTA)4004(1001YK10021I00056756)FROM SOUTHGATE MALL TAXI RANK, LOAD, PROCEED AND TURN RIGHT INTO COLUMBINE AVENUE, TURN LEFT INTO MAIN ROAD, TURN LEFT INTO FLORA STREET, TURN RIGHT INTO JAN DE NECKER AVENUE, TURN LEFT INTO MALTA ROAD, TURN RIGHT INTO HEFER STREET, TURN LEFT INTO NICOL AVENUE, TURN RIGHT INTO HEFER STREET, PROCEED AND TURN LEFT INTO NICOL AVENUE, TURN RIGHT INTO HEFER STREET, PROCEED AND TURN LEFT INTO ROAD FROM VEREENIGING, TURN LEFT INTO JAN DE NECKER AVENUE, PROCEED INTO HOOF ROAD, PROCEED AND ENTER ELDORADO PARK EXT. 5 TAXI RANK, DROP OFF AND LOAD.

RETURN USING SAME ROUTE

7.1.1.6. SOUTHGATE MALL TAXI RANK (Origin), ELDORADO PARK EXTENSION 5 TAXI RANK / KLIPTOWN TAXI RANK / NATURENA (Destination) - GPOCJ(JSSTA)4004.A1(1001YK10021I00056757)FROM SOUTHGATE MALL TAXI RANK, LOAD, PROCEED AND TURN RIGHT INTO COLUMBINE AVENUE, PROCEED AND LEFT INTO GOLDEN HIGHWAY, TURN RIGHT INTO HOOF ROAD, PROCEED AND ENTER ELDORADO PARK EXT. 5 TAXI RANK, DROP OFF AND LOAD.

RETURN BACK USING SAME ROUTE

7.1.1.7. SOUTHGATE MALL TAXI RANK (Origin), ENNERDALE 1ST AGAAT TAXI RANK (Destination) -GPOCJ(JSSTA)4005(1001YK10021J00056760)FROM SOUTHGATE MALL TAXI RANK, LOAD, TURN LEFT INTO RIFLE RANGE ROAD, PROCEED AND TURN RIGHT INTO COLUMBINE AVENUE, TURN LEFT INTO GOLDEN HIGHWAY, TURN RIGHT INTO R557, TURN RIGHT INTO JAMES STREET, TURN LEFT INTO CARINA ROAD, TURN LEFT INTO POSEIDON STREET, PROCEED AND TURN LEFT INTO PERCY STREET, TURN RIGHT INTO SEVENTH AVENUE, TURN LEFT INTO UNKNOWN STREET, PROCEED INTO OLIVEN STREET, PROCEED INTO GEORGE STREET, TURN LEFT INTO MIMETIET STREET, PROCEED AND ENTER AGAAT ROAD ENNERDALE TAXI RANK, DROP OFF AND LOAD.

RETURN USING SAME ROUTE

7.1.1.8. KLIPTOWN STATION TAXI RANK (Origin), KLIPTOWN INDUSTRY TAXI RANK (Destination) -GPOCJ(JSSTA)4006(10021K10021L00056762)FROM KLIPTOWN STATION TAXI RANK, LOAD, PROCEED INTO STOCKWELL AVENUE, TURN LEFT INTO EAST ROAD, TURN LEFT INTO KIMBERLEY AVENUE, TURN LEFT INTO

CAVENDISH ROAD, TURN RIGHT INTO STOCKWELL AVENUE, DROP OFF AND LOAD,

RETURN BACK USING SAME ROUTE

7.1.1.9. KLIPSPRUIT WEST SHOPPING CENTER TAXI RANK (Origin), JOHANNESBURG/ NATURENA / DOORNFONTEIN/ SOUTHGATE (Destination) - GPOCJ(JSSTA)4007(10021M10021N00056763)FROM KLIPSPRUIT WEST SHOPPING CENTER TAXI RANK, LOAD, PROCEED INTO ST. ETIENNE STREET, TURN LEFT INTO KLIPSPRUIT VALLEY ROAD, PROCEED INTO MAIN ROAD, PROCEED INTO HOOF ROAD, PROCEED INTO JAN DE NECKER DRIVE, TURN RIGHT INTO ROAD FROM VEREENIGING, TURN RIGHT INTO UNKNOWN STREET, PROCEED INTO HEFER STREET, TURN LEFT INTO NICOL AVENUE, TURN RIGHT INTO HEFER STREET, TURN LEFT INTO MALTER STREET, TURN RIGHT INTO JAN DE NECKER AVENUE, TURN LEFT INTO FLORA STREET, TURN RIGHT INTO MAIN ROAD, PROCEED INTO RIFLE RANGE ROAD, TURN LEFT INTO SHAKESPEARE AVENUE, TURN RIGHT INTO ALWEN WEST ROAD, PROCEED INTO DORADO ROAD, TURN RIGHT INTO NORTHERN PARKWAY ROAD, PROCEED INTO ALAMEIN ROAD, TURN LEFT INTO LANDSBOROUGH STREET, TURN RIGHT INTO BOOYSENS ROAD, PROCEED INTO SUAER STREET, PROCEED AND ENTER JOHANNESBURG METRO MALL TAXI RANK, DROP OFF AND LOAD.

RETURN USING SAME ROUTE

7.1.1.1 KLIPSPRUIT WEST SHOPPING CENTER TAXI RANK (Origin), JOHANNESBURG METRO MALL TAXI RANK (Destination) - GPOCJ(JSSTA)4007.A1(10021M1001RW00056764)FROM KLIPSPRUIT WEST SHOPPING CENTER TAXI RANK, LOAD, PROCEED INTO ST. ETIENNE STREET, TURN LEFT INTO KLIPSPRUIT VALLEY ROAD, TURN LEFT INTO FUSCIA ROAD, TURN RIGHT INTO BRIDGE ROAD, TURN LEFT INTO MAIN ROAD, TURN RIGHT INTO UNION AVENUE, PROCEED AND TURN LEFT INTO GOLDEN HIGHWAY, PROCEED AND JOIN N1 NORTH, PROCEED AND JOIN N12 EAST, PROCEED AND JOIN M1 NORTH, PROCEED AND TURN LEFT INTO BOOYSENS ROAD, PROCEED INTO SAUER STREET, PROCEED AND ENTER JOHANNESBURG METRO MALL TAXI RANK, DROP OFF AND LOAD.

RETURN USING SAME ROUTE

7.1.1.1 FREEDOM PARK (SHOPRITE) TAXI RANK (Origin), LENASIA TAXI RANK (Destination) -

GPOCJ(JSSTA)4008(10021010021P00056765) FREEDOM PARK SHOPRITE TAXI RAŃK, LOAD, PROCEED INTO JAN DE NECKER DRIVE, PROCEED INTO HOOF ROAD, TURN LEFT INTO CONCORDE ROAD, PROCEED INTO CAVENDISH ROAD, TURN RIGHT INTO KIMBERLEY AVENUE, TURN RIGHT INTO EAST ROAD, TURN LEFT INTO MAIN ROAD, PROCEED INTO KLIPSPRUIT VALLEY ROAD, TIRN RIGHT INTO NIRVANA DRIVE, TURN LEFT INTO LENASIA DRIVE, TURN LEFT INTO ROSE AVENUE, TURN RIGHT INTO ELAND STREET, TURN LEFT INTO ANEMONE AVENUE, PROCEED AND ENTER LENASIA TAXI RANK. (CNR ANEMONE AVENUE AND GEMSBOK STREET)

RETURN USING SAME ROUTE

7.1.1.1 SOUTHGATE MALL TAXI RANK (Origin), JOHANNESBURG DOORNFONTEIN TAXI RANK/ BRAAMFONTEIN/ COMMISSIONER STREET TAXI RANK (Destination) - GPOCJ(JSSTA)4009(1001YK10021T00056766)FROM SOUTHGATE MALL TAXI RANK, LOAD, TURN RIGHT INTO RIFLE RANGE ROAD, TURN LEFT INTO SHAKESPEARE AV EVENUE, TURN RIGHT INTO ALWEN WEST ROAD, PROCEED INTO DORADO AVENUE, TURN RIGHT INTO NORTHERN PARK WAY, PROCEED INTO ALAMEIN ROAD, TURN LEFT INTO LANDSBOROUGH STREET, TURN RIGHT INTO BOOYSENS ROAD, PROCEED INTO SAUER STREET, TURN RIGHT INTO BOOYSENS ROAD, PROCEED INTO SAUER STREET, TURN RIGHT INTO BOOYSENS ROAD, PROCEED INTO ROCKY STREET, PROCEED INTO BREE STREET, TURN LEFT INTO END STREET, TURN RIGHT INTO ROCKY STREET, PROCEED INTO ERROR STREET, TURN RIGHT INTO STAIB STREET, PROCEED AND ENTER DOORNFONTEIN TAXI RANK, (CNR STAIB STREET AND ANGLE STREET), DROP OFF AND LOAD.

RETURN USING SAME ROUTE

7.1.1.1 ZAKARIA PARK TAXI RANK (Origin), JOHANNESBURG METRO MALL TAXI RANK (Destination) -GPOCJ(JSSTA)4010(10021U1001RW00056767)FROM ZAKARIA PARK TAXI RANK, LOAD, PROCEED INTO TUMERIC AVENUE, PROCEED INTO CHILLE STREET, TURN RIGHT INTO GOLDEN HIGHWAY, TURN RIGHT INTO JAN DE NECKER DRIVE, PROCEED INTO OLD VEREENIGING ROAD, TURN RIGHT INTO GOLDEN HIGHWAY, TURN RIGHT INTO COLUMBINE AVENUE, TURN LEFT INTO M1 NORTH, PROCEED AND TURN LEFT INTO BOOYSENS ROAD, PROCEED INTO SAUER STREET, PROCEED AND ENTER JOHANNESBURG METRO MALL TAXI RANK, DROP OFF AND LOAD

RETURN USING SAME ROUTE

7.1.1.1 FREEDOM PARK TAXI RANK (Origin), ORANGE FARM BLUE TAXI RANK (Destination) -GPOCJ(JSSTA)4011(10021V10021H00056768)FREEDOM PARK SHOPRITE TAXI RANK, LOAD, PROCEED INTO

JAN DE NECKER DRIVE, PROCEED INTO HOOF ROAD, TURN LEFT INTO CONCORDE ROAD, PROCEED INTO CAVENDISH ROAD, PROCEED AND TURN RIGHT INTO GOLDEN HIGHWAY, TURN LEFT INTO UNKNOWN STREET, PROCEED AND ENTER ORANGE FARM BLUE TAXI RANK. DROP OFF AND LOAD

RETURN ROUTE

FROM ORANGE FARM BLUE TAXI RANK, LOAD, TURN RIGHT INTO UNKNOWN STREET, TURN RIGHT INTO GOLDEN HIGHWAY, TURN LEFT INTO UNKNOWN ROAD, PROCEED INTO CAVENDISH ROAD, PROCEED AND TURN RIGHT INTO HOOF ROAD, PROCEED INTO JAN DE NECKER DRIVE, PROCEED AND ENTER FREEDOM PARK TAXI RANK, DROP OFF AND LOAD.

7.1.1.1 KLIPTOWN POST OFFICE WALTER SISULU SQUARE TAXI RANK / ELDORADO PARK (Origin), FREEDOM PARK KLIPTOWN TAXI RANK / NATURENA (Destination) - GPOCJ(JSSTA)4012(10021W10021X00056769)FROM KLIPTOWN WALTER SISULU SQUARE TAXI RANK, LOAD, PROCEED INTO UNION AVENUE, TURN RIGHT INTO MILNERTON STREET, TURN LEFT INTO MAPELABERG ROAD, TURN LEFT INTO WITTERBERG AVENUE, TURN RIGHT INTO UNION AVENUE, TURN LEFT INTO GOLDEN HIGHWAY, TURN LEFT INTO JAN DE NECKER DRIVE, TURN LEFT INTO PARKWAY DRIVE, PROCEED INTO CONVENYOR ROAD, TURN RIGHT INTO FURNACE STREET, TURN RIGHT INTO FOUNDRY STREET, TURN RIGHT INTO FURNACE STREET, TURN RIGHT INTO FOUNDRY STREET, TURN RIGHT INTO FOUNDRY STREET, TURN RIGHT INTO FOUNDRY DRIVE, TURN LEFT INTO CONCORDE ROAD, PROCEED INTO CAVENDISH ROAD, TURN RIGHT INTO KIMBERLEY AVENUE, TURN RIGHT INTO CONCORDE ROAD, PROCEED INTO CAVENDISH ROAD, PROCEED INTO KIMBERLEY AVENUE, TURN RIGHT INTO EAST ROAD, PROCEED INTO BOUNDARY ROAD, PROCEED INTO KIMBERLEY AVENUE, TURN RIGHT INTO EAST ROAD, PROCEED INTO SOUNDARY ROAD, PROCEED INTO CONCORDE ROAD, PROCEED INTO CAVENDISH ROAD, PROCEED INTO KIMBERLEY AVENUE, TURN RIGHT INTO EAST ROAD, PROCEED INTO BOUNDARY ROAD, PROCEED AND ENTER FREEDOM PARK KLIPTOWN TAXI RANK, DROP OFF AND LOAD.

RETURN USING SAME ROUTE

7.1.1.1 SLOVO PARK TAXI RANK / ELDORADO PARK (Origin), JOHANNESBURG METRO MALL TAXI RANK / BRAAMFONTEIN (Destination) - GPCOJ(JSSTA)4013(10021Y10021Z00056770)FROM SLOVO PARK TAXI RANK, LOAD, PROCEED INTO STOCKWELL AVENUE, TURN LEFT INTO CONCORDE TURN RIGHT INTO HOOF ROAD, GOLDEN HIGHWAY, PROCEED AND JOIN M1 NORTH, PROCEED AND TURN LEFT INTO BOOYSENS ROAD, PROCEED STRAIGHT INTO SAUER STREET, PROCEED AND ENTER JOHANNESBURG METRO MALL TAXI RANK, DROP OFF AND LOAD

RETURN ROUTE

FROM JOHANNESBURG METRO MALL TAXI RANK, LOAD, PROCEED AND TURN RIGHT INTO PIM STREET, TURN RIGHT INTO SIMMONDS STREET, TURN RIGHT INTO ANDERSON STREET, TURN LEFT INTO SAUER STREET, PROCEED INTO BOOYSENS ROAD, PROCEED INTO KIMBERLEY ROAD, PROCEED INTO M1 NORTH, PROCEED INTO GOLDEN HIGHWAY, TURN RIGHT INTO HOOF ROAD, TURN LEFT INTO CONCORDE ROAD, TURN RIGHT INTO STOCKWELL AVENUE, PROCEED AND ENTER SLOVO PARK TAXI RANK, DROP OFF AND LOAD.

7.1.1.1 KLIPTOWN TAXI RANK / ELDORADO PARK (Origin), TO NASREC FNB SOCCER STADIUM/ ORMONDE VIEW / AEROTON (Destination) - GPCOJ(JSSTA)4014(10022010022100056771)FROM KLIPTOWN/ ELDORADO PARK TAXI RANK, LOAD, PROCEED ON TO UNION ROAD. TURN LEFT INTO THE GOLDEN HIGHWAY AND PROCEED ON THE R553 JOINING ADCOCK INGHAM AND TURN RIGHT JOINING NASREC ROAD. PROCEED LEFT DOWN NASREC ROAD PASSING THE EXIBITION CENTRE AND TURN LEFT INTO NASREC.

RETURN ON SAME ROUTE

7.1.1.1 KLIPTOWN TAXI RANK / ELDORADO PARK (Origin), TO EDGARDALE TAXI RANK (Destination) -GPCOJ(JSSTA)4015(10022010022200056772)PROCEED ON THE N1 NORTH TAKE ROODEPOORT TURN OFF LEFT AND JOINS IN TO MAIN REEF ROAD TURN INTO PRESS STREET JOIN UP WITH LOKOMOTIVE STREET TURN LEFT FROM LOKOMOTIVE STREET TURN LEFT INTO HOOP STREET LEADING UP TO EDGARDALE.

RETURN ON SAME ROUTE.

7.1.1.1 KLIPTOWN TAXI RANK / ELDORADO PARK (Origin), TO VLAKFONTEIN TAXI RANK (Destination) -GPCOJ(JSSTA)4016(10022010022300056773)FROM KLIPTOWN TAXI RANK PROCEED TO UNION ROAD AT KLIPTOWN POST OFFICE. AT POST OFFICE TURN RIGHT INTO BOUNDRY ROAD PROCEED DOWN TO NANCEFIELD INDUSTRIAL AREA JOINING THE GOLDEN HIGHWAY. AT GOLDEN HIGHWAY TURN RIGHT AND PROCEED TO EIKENHOF FOURWAY STOP. AT FOURWAY STOP AT EIKENHOF PROCEED ON THE GOLDEN HIGHWAY UP TO ZACHARIA PARK. AT ZACHARIA PARK FILLING STATION (CALTEX) TURN LEFT OFF THE GOLDEN HIGHWAY ONTO TUMARIC DRIVE. DRIVE STRAIGHT AND TURN RIGHT ONTO CLOVE DRIVE PROCEED STRAIGHT AND TURN RIGHT IN BORAGE STREET. DRIVES ALONG THE ROAD UNTIL BY THE T-JUNCTION TURN LEFT INTO VLAKFONTEIN. NEXT TO JUNCTION TURN LEFT INTO THE NEXT INTERSECTION AT THE TERMINAL. RETURN TRIP THE SAME

- 7.1.1.2 KLIPSPRUIT WEST TAXI RANK (Origin), BRAAMFONTEIN INFORMAL TAXI RANK (Destination) -GPCOJ(JSSTA)4017(10022410022500056774)FROM KLIPSPRUIT WEST SHOPPING CENTER TAXI RANK, LOAD, PROCEED INTO ST.ETTIENNE STREET, TURN LEFT INTO KLIPSPRUIT VALLEY ROAD, PROCEED INTO MAIN ROAD, PROCEED INTO HOOF ROAD, PROCEED INTO JAN DE NECKER DRIVE, TURN RIGHT INTO ROAD FROM VEREENIGING, TURN RIGHT INTO UNKNOWN STREET, PROCEED INTO HEFER STREET, TURN LEFT INTO NICOL AVENUE, TURN RIGHT INTO HEFER STREET, TURN LEFT INOT MALTA STREET, TURN RIGHT INTO JAN DER NECKER AVENUE, TURN LEFT INTO FLORA STREET, TURN RIGHT INTO ALWEN WEST STREET, PROCEED INTO DORADO, TURN LEFT INTO SHAKESPEARE AVENUE, TURN RIGHT INTO ALWEN WEST STREET, PROCEED INTO DORADO ROAD, TURN RIGHT INTO NORTHERN PARKWAY ROAD, PROCEED INTO ALEMIEN ROAD, TURN RIGHT INTO LANDSBROUGH STREET, TURN RIGHT INTO BOOYSENS ROAD, PROCEED INTO SAUER STREET RIGHT INTO DE KORTE UNTIL STATION ROAD, TURNING LEFT AT STATION ROAD AND RIGHT INTO WOLMARANS AND RIGHT ONTO THE M1 SOUTH ON RAMP RETURN TRIP.
- 7.1.1.2 FREEDOM PARK TAXI RANK (Origin), DOORNFONTEIN INFORMAL TAXI RANK (Destination) -GPCOJ(JSSTA)4018(10021V10022600056775)FROM FREEDOM PARK OLD VEREENIN\GING ROAD INTO GOLDEN HIGHWAY PASS (SUNCITY) DIEPLKOOF PRISON VIA MEREDALE MAIN ROAD INTO SOUTHGATE VIA RIFLE RANGE, LEFT INTO SHAKESPEARE, INTO ALWEN WEST PASS WITPOS AND GOLD REEF CITY, SOUTHDALE SHOPPING CENTRE, BOOYSENS ROAD VIA SELBY INTO SAUER STREET, RIGHT INTO BREE STREET, PROCEED TO DOORNFONTEIN.

ALTERNATIVELY FROM BREE STREET, TURN LEFT INTO RISSIK STREET, TURN LEFT INTO DE KORTE STREET, PROCEED TO BRAAMFONTEIN, DROP OFF AND LOAD.

- 7.1.1.2 SOUTHGATE SHOPPING CENTER TAXI RANK (Origin), ELDORADO PARK/ KLIPTOWN TAXI RANK (Destination) -GPCOJ(JSSTA)4019(10022710022800056776)FROM SOUTHGATE VIA NATURENA ONTO MAIN ROAD TO 2 ALTERNATIVE TURNS. STRAIGHT WITH MAIN ROAD OR RIGHT INTO COLUMBINE, LEFT ONTO GOLDEN HIGHWAY, DOWN MAIN ROAD, LEFT AT FLORA STREET, INTO NATURENA, THROUGH TO OLD VEREENIGING ROAD, TO FREEDOM PARK ACROSS GOLDEN HIGHWAY, INTO MAIN ROAD, INTO EXTENSION AND KLIPSPRUIT WEST, GOLDEN HIGHWAY, PAS DEVLAND, TURN RIGHT AT UNION ROAD TO ELDORADO EXTENSION 2, 6, 7, PROCEED TO KLIPTOWN AND KLIPSPRUIT WEST, DROP OFF AND LOAD.
- 7.1.1.2 KLIPSPRUIT WEST TAXI RANK (Origin), SOUTHGATE SHOPPING CENTER TAXI RANK (Destination) -GPCOJ(JSSTA)4020(10022410022700056778)FROM KLIPSPRUIT WEST SHOPPING CENTRE VIA UNION ROAD, ST. ETTIENE STREET VIA FUSCHIA ROAD, INTO BRIDGE STREET VIA KLIPTOWN POST OFFICE, UNION ROAD ONTO GOLDEN HIGHWAY TURN LEFT INTO GOLDEN HIGHWAY, PASS DEVELAND, DIEPKLOOF PRISON, PROCEED TO SOUTHGATE MALL, DROP OFF AND LOAD.
- 7.1.1.2 ELDORADO PARK/ KLIPTOWN TAXI RANK (Origin), JOHANNESBURG / DOORNFONTEIN/ BRAAMFONTEIN (Destination) - GPCOJ(JSSTA)4021(10022810022900056779)FROM EXTENSION 9 KLIPSPRUIT WEST, EXECTRA INTO MAIN ROAD, CROSSING GOLDEN HIGHWAY INTO FREEDOM PARK ALONG OLD VEREENIGING ROAD. RIGHT INTO NATURENA EXTENSION VIA FLORA STREET, STRIAGHT INTO SUNCITY DIEPKLOOF PRISON, INTO MAIN ROAD TO SOUTHGATE SHOPPING CENTRE, INTO RIFLE RANGE ROAD, LEFT INTO SHAKSPEARE VIA WITSPOS, GOLD REEF CITY INTO SOUTHDALE SHOPPING CENTRE, LEFT INTO LANDSBOROUGH STREET, INTO BOOYSENS ROAD, TO SELBY INTO SAUER STREET, RIGHT INTO BREE STREET, PROCEED TO DOORNFONTEIN.

ALTERNATIVELY FROM BREE STREET, TURN LEFT INTO RISSIK STREET, TURN LEFT INTO DE KORTE STREET, PROCEED TO BRAAMFONTEIN, DROP OFF AND LOAD.

7.1.1.2 SOUTHGATE SHOPPING CENTER TAXI RANK (Origin), CORRONATIONVILLE TAXI RANK (Destination) -GPCOJ(JSSTA)4022(10022710022A00056780)EXIT SOUTHGATE ONTO RIFLE RANGE ROAD TURNING RIGHT, PROCEED TURNING LEFT ONTO NASREC ROAD, PROCEED PAST FNB STADIUM, PROCEED STRIGHT UP TO MAIN REEF ROAD, TURN LEFT ON MAIN REEF ROAD, TURN RIGHT AT LINK ROAD, PROCEED TO NEWCLARE ROAD, PROCEEDING ON PRICE STREET, TURN RIGHT INTO FUEL ROAD, TURN RIGHT INTO OUDSHORING STREET AT THE TAXI RANK.

RETURN TRIP THE SAME.

7.1.1.2 BUSHKOPPIES ELDORADO PARK (Origin), JOHANNESBURG BRAAMFONTEIN (Destination) -GPCOJ(JSSTA)4023(10022B10022C00056782)FROM BUSHKOPPIES TAXI RANK ON THE CORNER OF STOCKWELL AND PALMERSTON STREET, PROCEED ON STEVE WEG, THROUGH BUSHKOPPIES ESTATES,

TURNING LEFT INTO MALBOROUGH STREET, JOINING CONCORDE ROAD, TURNING RIGHT ONTO CONCORDE ROAD, JOINING MAIN ROAD, TURN RIGHT, PROCEED UP TO GOLDEN HIGHWAY PROCEED AND JOIN N1 NORTH, PROCEED AND JOIN N12 EAST, PROCEED AND JOIN M1 NORTH, PROCEED AND TURN LEFT INTO BOOYSENS ROAD, PROCEED INTO SAUER STREET, PROCEED AND ENTER JOHANNESBURG METRO MALL TAXI RANK, DROP OFF AND LOAD.

7.1.1.2 NATURENA TAXI RANK/ SUNCITY (Origin), DOORNFONTEIN INFORMAL TAXI RANK (Destination) -GPCOJ(JSSTA)4024(10022D10022600056784)FROM NATURENA TAXI RANK, LOAD, TURN RIGHT INTO JAN DE NECKER STREET, RIGHT INTO MAIN RAOD, PROCEED ONTO RIFLE RANGE ROAD, TURN LEFT ONTO SHAKEPEARE ROAD, PROCEED ONTO NORTHERN PARKWAY ROAD PROCEED PASS GOLD REEF CITY , PROCEED ONTO ALEMEIN STREET, TURN LEFT ONTO LANDSBROUGH ROAD, TURN RIGHT ONTO BOOYSENS ROAD, PROCEED ONTO SAUER STREET, TURN RIGHT ONTO BREE STREET UNTIL DOORNFONTEIN TAXI RANK

RETURN TRIP THE SAME

1) AOGPGP0121882 2) T.A XESIBE 8511235592084 1	3) 569 MILLO STREET, KRUGERSDORP, WEST RAND, 1852 GREATER WESTONARIA TRANSPORT SERVICES
4) LGPGP01115222 Transfer of OL6)	5) 1 x 15 (Seating) Gazette Number: GPGWR284(MBT APPLICATIONS) (31 May 2017)

- 7.1.) Proposed List of Routes
- 7.1.1.) Minibus taxi-type service
- 7.1.1.1. BEKKERSDAL MAIN TAXI RANK KHOMO-EA-HLABA (Origin), RANDFONTEIN STATION MAIN TAXI RANK (Destination) - GPWRDMGWTS0525(1000141001G110050398)FROM KHOMO-EA-HLABA STREET, LOAD, TURN RIGHT INTO R28 TO RANDFONTEIN, PROCEED TO PELZVALLEY ROAD, DROP OFF AND PICK UP ALONG THE ROAD, PROCEED TO SEGAETSHO ROAD, DROP OFF AND PICK UP, PROCEED TO NGQONYELA STREET, DROP OFF AND PICK UP, PROCEED TO FOUR WAY STOP, DROP OFF, PROCEED TO RANDFONTEIN MAIN REEF ROAD, TURN LEFT INTO TWEEDE STREET, AND TURN RIGHT INTO VILLAGE STREET, DROP OFF, PROCEED TO SUTHERLAND STREET, TURN LEFT AND ENTER RANDFONTEIN STATION MAIN TAXI RANK, DROP OFF AND LOAD AND RETURN SAME ROUTE.
- 7.1.1.2. WESTONARIA MAIN TAXI RANK (DAVIES STREET) (Origin), LEEUDOORN MINE TAXI RANK (Destination) -GPWRDMGWTS0512(1000VO1001GY00050399)FROM WESTONARIA DAVIES STREET MAIN RANK, LOAD, TURN LEFT INTO PRESIDENT STEIN STREET, PROCEED AND TURN RIGHT INTO VAN BIEBEEK STREET, TURN RIGHT INTO JAN BLIGNAUT ROAD, PROCEED AND JOIN N12 LEADING TO POTCEFSTROOM, THEN TURN LEFT INTO A PRIVATE ROAD, DROP OFF AND LOAD, PROCEED PASS GLENHARVIE, THEN TURN RIGHT INTO A PRIVATE ROAD LEADING TO LEEUDORN MINE TAXI RANK, DROP OFF AND LOAD AND RETURN THE SAME ROUTE
- 7.1.1.3. WESTONARIA MAIN TAXI RANK (DAVIES STREET) (Origin), POORTJIE MAIN TAXI RANK (Destination) -GPWRDMGWTS0515(1000VO1001H000050400)FROM WESTONARIA DAVIES STREET RANK, LOAD, PROCEED INTO PRESIDENT STREET, PROCEED INTO NEPTUNUS STREET, THEN TURN RIGHT INTO R28, PROCEED PASS FOUR WAY STOP, ALONG R28 DROP OFF, PROCEED TO ENGEN GARAGE DROP OFF AND PICK UP, PROCEED TO JACHFONTEIN, DROP OFF AND PICK UP, PROCEED AND TURN LEFT INTO A ROAD LEADING TO POORTJIE MAIN RANK, DROP OFF AND LOAD AND RETURN THE SAME ROUTE
- 7.1.1.4. BEKKERSDAL MAIN TAXI RANK KHOMO-EA-HLABA (Origin), WESTERN AREAS MINE MAIN TAXI RANK (Destination) - GPWRDMGWTS0538(1000VO1001GV00050401)FROM BEKKERSDAL MAIN TAXI RANK, LOAD, TURN LEFT INTO KHOMO-EA-HLABA STREET, TURN LEFT INTO R28, PROCEED PAST SIMUNYE SETTLEMENT, TURN LEFT INTO N12, THEN TURN RIGHT INTO PRIVATE ROAD LEADING TO WESTERN AREAS MINE TAXI RANK, DROP OFF AND LOAD. AND RETURN THE SAME ROUTE
- 7.1.1.5. WESTONARIA MAIN TAXI RANK (DAVIES STREET) (Origin), ELISBURG MINE TAXI RANK (Destination) -GPWRDMGWTS0509(1000VO1001GW00050402)FROM WESTONARIA DAVIES STREET RANK, LOAD, PROCEED INTO PRESIDENT STREET, PROCEED INTO VAN RIEBEECK STREET, PROCEED INTO NEPTUNUS STREET, THEN TURN RIGHT INTO R28, PROCEED PASS FOUR WAY STOP, DROP OFF AND PICK UP ALONG R28, PROCEED INTO R28 ROAD LEADING TO VEREENIGING, THEN TURN RIGHT INTO A PRIVATE ROAD PASSING HILLSHAVEN, DROP OFF AND PICK UP, THEN PROCEED INTO D1520 ROAD, TURN LEFT INTO A PRIVATE ROAD

LEADING TO ELISBURG MINE TAXI RANK. DROP OFF AND LOAD AND RETURN THE SAME ROUTE.

- 7.1.1.6. WESTONARIA MAIN TAXI RANK (DAVIES STREET) (Origin), LENASIA & BARA STATION MAIN TAXI RANK (TRADE ROUTE MALL) (Destination) GPWRDMGWTS0522(1000VO1001H300050403)FROM WESTONARIA DAVIES STREET RANK, LOAD, PROCEED INTO PRESIDENT STREET, PROCEED INTO VAN RIEBEECK STREET, PROCEED INTO NEPUTUNUS STREET, TURN RIGHT INTO R28, THEN LEFT INTO N12, PROCEED TO ZUURBEKOM GARAGE, DROP OFF AND LOAD, PROCEED INTO R558, LEADING TO LENASIA, PROCEED OVER THE RAILWAY CROSSING, PROCEED TO TRADE ROUTE MALL MAIN RANK, DROP OFF BACK, RETURN BACK TO N12 LEADING TO JOHANNESBURG, THEN TURN LEFT INTO OLD POTCHEFSTROOM ROAD, PROCEED TO PROTEA GARDEN MALL, DROP OFF, PROCEED TO MOROKA POLICE STATION, DROP OFF ALONG THE ROAD, PROCEED TO PIMVILLE, DROP OFF ALONG THE ROAD , PROCEED TO BARAGWANATH TAXI RANK, DROP OFF AND LOAD. AND RETURN THE SAME ROUTE
- 7.1.1.7. WESTONARIA MAIN TAXI RANK (DAVIES STREET) (Origin), KLOOF MINE TAXI RANK (Destination) -GPWRDMGWTS0510(1000VO1001GX00050404)FROM WESTONARIA DAVIES STREET TAXI RANK, LOAD, TURN LEFT INTO PRESIDENT STYN STREET, TURN RIGHT INTO VAN RIEBEECK STREET, TURN RIGHT INTO JAN BLIGNAUT STREET, THEN TURN RIGHT INTO N12 LEADING TO POTCHEFSTROOM, THEN TURN LEFT INTO A PRIVATE ROAD, DROP OFF AND PICK UP, TURN LEFT INTO BURNSKLOOF DRIVE, DROP OFF NEXT TO TOTAL GARAGE, PROCEED AND TURN LEFT INTO WATERKLOOF STREET, PROCEED PASS FOURWAY STOP, TURN RIGHT INTO BLOMSKLOOF DRIVE, PROCEED AND DROP OFF AND PICK UP AT SPAR, PROCEED AND TURN RIGHT INTO DE VILLIERSKLOOF STREET, DROP OFF, PROCEED AND TURN LEFT INTO PROTEA AVENUE, DROP OFF, TURN BACK AT PINE STREET AND RETURN ALONG PROTEA AVENUE, TURN LEFT INTO GLENHARVIE ROAD, PROCEED PASS KLOOF MINE MAIN OFFICES, PROCEED AND TURN LEFT INTO THE KLOOF OLD POST OFFICES, PROCEED AND TURN RIGHT INTO THE MINE MAIN GATE, PROCEED INTO THE MINE TAXI RANK, DROP OFF AND LOAD.RETURN THE SAME ROUTE
- 7.1.1.8. WESTONARIA MAIN TAXI RANK (EDWARD STREET) (Origin), COOKE 3 MINE TAXI RANK (Destination) -GPWRDMGWTS0527(1001GU1001HB10050405)FROM WESTONARIA EDWARD STREET MAIN TAXI RANK, LOAD, TURN RIGHT FORBES STREET, PROCEED AND TURN LEFT INTO VAN REEBIEK STREET, TURN LEFT INTO NEPTUNUS STREET, TURN RIGHT INTO R28, TURN LEFT INTO N12, PROCEED PASS SIMUNYE EXT 4, TURN LEFT INTO COOK SECTION PRIVATE RD, PROCEED ACROSS RAILWAY LINE, PROCEED AND ENTER COOK 3 MINE TAXI RANK, DROP OFF AND LOAD. RETURN THE SAME ROUTE
- 7.1.1.9. WESTONARIA MAIN TAXI RANK (DAVIES STREET) (Origin), VENTERSPOST AND TOWNSHIP PICK UP POINT NEXT TO POST OFFICE (Destination) - GPWRDMGWTS0520(1001GU1001H100050406)FROM WESTONARIA FORBES RANK, LOAD, TURN LEFT INTO FORBES STREET, THEN LEFT INTO CONDRINGTON STREET, THEN RIGHT OVER THE RAILWAY CROSSING, PROCEED AND TURN LEFT INTO VANDERBIJL STREET, PROCEED STRAIGHT TO VENTERPOST MINE, DROP OFF AND LOAD, THEN PROCEED TO VENTERPOST TOWNSHIP, DROP OFF AND LOAD. AND RETURN THE SAME ROUTE.
- 7.1.1.1 BEKKERSDAL MAIN TAXI RANK KHOMO-EA-HLABA (Origin), WESTERN AREAS MINE MAIN TAXI RANK (Destination) - GPWRDMGWTS0517(1000141001GV00050391)FROM BEKKERSDAL MAIN RANK KHOMO-EA-HLABA STREET, LOAD,TURN LEFT INTO R28 PROCEED, PROCEED PAST SIMUNYE SETTLEMENT, PROCEED TO FOUR WAY STOP, DROP OFF AND LOAD THEN TURN LEFT INTO N12, THEN TURN RIGHT INTO A PRIVATE ROAD LEADING STRAIGHT TO WESTERN AREAS MINE TAXI RANK, DROP OFF AND LOAD AND RETURN THE SAME ROUTE
- 7.1.1.1 BEKKERSDAL MAIN TAXI RANK KHOMO-EA-HLABA (Origin), WESTONARIA MAIN TAXI RANK (EDWARD STREET) (Destination) - GPWRDMGWTS0505(1000141001GU00050392)FROM BEKKERSDAL MAIN TAXI RANK, LOAD, TURN RIGHT INTO KHOMO-EA-HLABA STREET, PROCEED AND TURN LEFT INTO R28, PROCEED AND TURN RIGHT INTO VAN DER BEIJL STREET. DROP OFF AND PICK UP, PROCEED TO GRINAKER, DROP OFF AND PICK UP, THEN TURN LEFT TO RAILWAY CROSSING, THEN TURN RIGHT INTO INDUSTRIAL AREA INTO DARFCALL STREET, PROCEED AND TURN LEFT INTO EDWARD AVENUE, PROCEED AND TURN RIGHT INTO THE WESTONARIA EDWARD STREET TAXI RANK. DROP OFF AND LOAD.

RETURN THE SAM EROUTE

ALTERNATIVELY: FROM R28, DROP OFF AT REAKAGA ROAD, PROCEED AND TURN BACK INTO EDWARD STREET, PROCEED ON EDWARD AND DROP OFF ALONG THE ROAD, PROCEED UNTIL YOU EBTER THE WESTONARION EDWARD STREET TAXI RANK

RETURN: TURN RIGHT INTO FORBES STREET, TURN LEFT INTO BOTHA STREET, TURN RIGHT INTO EDWARD STREET, AND PROCEED THROUGH THE SAME ROUTE TO BEKKERSDAL MAIN TAXI RANK.

- 7.1.1.1 BEKKERSDAL MAIN TAXI RANK KHOMO-EA-HLABA (Origin), ELISBURG MINE TAXI RANK (Destination) -GPWRDMGWTS0537(1000141001GW00050386)FROM BEKKERSDAL MAIN RANK, LOAD, TURN LEFT INTO KHOMO-EA-HLABA STREET, PROCEED AND TURN LEFT INTO R28,TURN RIGHT INTO N12, PROCEED STRAIGHT UNTIL TURNING RIGHT INTO ROAD PASSING HILLSHAVEN, TURN LEFT INTO ROAD LEADING TO ELISBURG MINE TAXI RANK, DROP OFF AND LOAD AND RETURN BACK TO BEKKERSDAL PASS WESTONARIA
- 7.1.1.1 BEKKERSDAL MAIN TAXI RANK KHOMO-EA-HLABA (Origin), VENTERSPOST AND TOWNSHIP PICK UP POINT NEXT TO POST OFFICE (Destination) - GPWRDMGWTS0532(1000141001H100050387)FROM BEKKERSDAL MAIN RANK, LOAD, TURN LEFT INTO KHOMO-EA-HLABA STREET, PROCEED STRAIGHT AND PASS THE R28, TURN RIGHT INTO A ROAD LEADING TO VENTERSPOST, PROCEED AND DROP OFF AT STOP SIGN, TURN RIGHT INTO VENTERSPOST PRIVATE ROAD, PROCEED AND ENTER VENTERSPOST TOWNSHIP TEMPORARY TAXI RANK NEXT TO POST OFFICE, DROP OFF AND LOAD. RETURN BACK THE SAME ROUTE
- 7.1.1.1 BEKKERSDAL MAIN TAXI RANK KHOMO-EA-HLABA (Origin), LERATON HOSPITAL TAXI RANK (Destination) -GPWRDMGWTS0531(1000141001H910050388)FROM BEKKERSDAL MAIN RANK, LOAD, TURN LEFT INTO KHOMO-EA-HLABA STREET, TURN LEFT INTO PANYA-PANYA STREET, PROCEED TO THE NORTH WEST EXIT, TURN RIGHT INTO THE ROAD BETWEEN R28 & R558, THEN STRAIGHT AND TURN LEFT INTO R559. THEN STRAIGHT AND PASS A FOURWAY STOP, AND LEFT INTO LERATONG HOSPITAL MAIN TAXI RANK, DROP OFF AND LOAD. AND RETURN SAME ROUTE
- 7.1.1.1 BEKKERSDAL MAIN TAXI RANK KHOMO-EA-HLABA (Origin), COOKE 1, 2,3 & DOORNKOP MINE TAXI RANK (Destination) - GPWRDMGWTS0530(1000141001HA10050389)FROM BEKKERSDAL MAIN RANK, LOAD, TURN LEFT INTO KHOMO-EA-HLABA STREET, TURN LEFT INTO PANYA-PANYA STREET, THEN PROCEED TOWARDS THE NORTH-WEST, EXIT INTO THE ROAD BETWEEN R28 & R559, THEN TURN RIGHT INTO COOKE 2 MINE RANK, DROP OFF AND LOAD, PROCEED TO COOKE 3 MINE RANK, DROP OFF AND LOAD,PROCEED TO COOKE 1 MINE RANK, DROP OFF AND LOAD,RETURN BACK TO R559, PROCEED AND TURN LEFT INTO R558, PROCEED AND RETURN THE SAME ROUTE TO BEKKERSDAL
- 7.1.1.1 BEKKERSDAL MAIN TAXI RANK KHOMO-EA-HLABA (Origin), LENASIA & BARA MAIN TAXI RANK (STATRADE ROUTE MALL) (Destination) GPWRDMGWTS0521(1000141001H200050390)FROM BEKKERSDAL MAIN RANK, RIGHT INTO KHOMO-EA-HLABA STREET, LOAD, THEN TURN LEFT INTO R28, THEN TURN LEFT INTO N12 LEADING TO JOHANNESBURG, THEN TURN RIGHT INTO R558 LEADING TO LENASIA, THEN TURN LEFT AND PROCEED OVER THE RAILWAY CROSSING, PROCEED TO MAIN RANK TRADE ROUTE MALL, DROP OFF, THEN BACK TO N12 LEADING TO JOHANNESBURG, THEN TURN LEFT INTO OLD POTCHEFSTROOM ROAD, STRAIGHT, PASS PROTEA GARDENS MALL, DROP OFF, PROCEED TO MOROKA POLICE STATION, DROP OFF ALONG THE ROAD, PROCEED TO PIMVILLE, DROP OFF, PROCEED TO BARAGWANATH TAXI RANK, DROP OFF AND LOAD AND RETURN THE SAME ROUTE.
- 7.1.1.1 BEKKERSDAL MAIN TAXI RANK KHOMO-EA-HLABA (Origin), LIBANON MINE TAXI RANK (Destination) -GPWRDMGWTS0513(1001H51001GZ00050376)FROM BEKEKRSDAL MAIN RANK, LOAD, TURN LEFT INTO KHOMO-EA-HLABA STREET, PROCEED TO R28 ROAD,TURN LEFT INTO R28, TURN RIGHT INTO VANDERBIJL STREET, TURN LEFT AND PROCEED OVER THE RAIL-WAY CROSSING,THEN TURN RIGHT AND LEFT THEN PROCEED STRAIGHT AND TURN RIGHT INTO BRIDGES STREET, PROCEED STRAIGHT TO LIBANON MINE TAXI RANK, DROP OFF AND LOAD RETURN USING SAME ROUTE BACK TO BEKKERSDAL
- 7.1.1.1 BEKKERSDAL MAIN TAXI RANK KHOMO-EA-HLABA (Origin), POORTJIE MAIN TAXI RANK (Destination) -GWRDMGWTS0539(1001H51001H000050377)FROM BEKKERSDAL KHOMO-EA-HLABA TAXI RANK, LOAD, TURN LEFT INTO KHOMO-EA-HLABA STREET, PROCEED AND TURN LEFT INTO R28, PROCEED PASS FOURWAY STOP (JHB-POTCH), PROCEED ON R28 AND ENTER POORTJIE MAIN TAXI RANK, DROP OFF AND LOAD AND BACK USING SAME ROUTE TO BEKKERSDAL VIA WESTONARIA
- 7.1.1.1 BEKKERSDAL MAIN TAXI RANK KHOMO-EA-HLABA (Origin), KLOOF MINE TAXI RANK (Destination) -GPWRDMGWTS0519(1001H51001GX00050378)FROM BEKKERSDAL MAIN RANK INTO KHOMO-EA-HLABA STREET, LOAD, TURN LEFT INTO R28, PROCEED PAST SIMUNYE SETTLEMENT INTO FOURWAY STOP, THEN TURN RIGHT INTO N12, PROCEED TILL PROTEA, DROP OFF AND LOAD ALONG THE ROAD, PROCEED TILL LIBANON PRIVATE ROAD, DROP OFF AND PICK UP ALONG THE ROAD, PROCEED AND TURN LEFT INTO GLENHARVIE PRIVATE ROAD, PROCEED AND TURN LEFT INTO BARNSKLOOF DRIVE, DROP OFF AND PICK UP NEXT TO TOTAL GARAGE, PROCEED AND DROP OFF ALONG THE ROAD TILL STOP SIGN, THEN TURN LEFT

INTO WATERSKLOOF STREET, PROCEED PASSING FOUR-WAY STOP, TURN RIGHT INTO BLOMSKLOOF STREET, DROP OFF AND PICK UP AT SPAR, PROCEED AND TURN RIGHT INTO DEVILLIERS KLOOF STREET, DROP OFF AND PICK UP TILL T-JUNCTION, TURN LEFT INTO PROTEA STREET, PROCEED AND DROP OFF/PICK UP TILL PINE STREET AND RETURN THE SAME ROUTE, TURN LEFT INTO GLENHARVIE/KLOOF PRIVATE ROAD, PROCEED PASS KLOOF MINE OFFICES, DROP OFF AND PICK UP ALONG THE ROAD, PROCEED TO THREE WAY STOP AND TURN LEFT INTO KLOOF MINE TAXI RANK, DROP OFF AND LOAD AND BACK THE SAME ROUTE.

- 7.1.1.2 BEKKERSDAL MAIN TAXI RANK KHOMO-EA-HLABA (Origin), ELISBURG MINE TAXI RANK (Destination) -GPWRDMGWTS0518(1000141001GW00050379)FROM BEKKERSDAL MAIN RANK INTO KHOMO-EA-HLABA STREET, LOAD; PROCEED TO R28 ROAD, TURN LEFT INTO R28, THEN PROCEED STRAIGHT AND CROSS THE FOUR WAY STOP, DROP OFF AND PICK UP, THEN TURN RIGHT INTO A ROAD WHICH PASSES HILLSHAVEN, THEN TURN LEFT INTO A ROAD LEADING TOWARD THE MINE AND TURN LEFT INTO A PRIVATE MINE ROAD LEADING TO ELISBURG MINE RANK AND RETURN THE SAME ROUTE
- 7.1.1.2 BEKKERSDAL MAIN TAXI RANK KHOMO-EA-HLABA (Origin), POORTJIE MAIN TAXI RANK (Destination) -GPWRDMGWTS0516(1000141001H000050380)FROM BEKKERSDAL MAIN RANK KHOMO-EA-HLABA STREET, LOAD, TURN LEFT INTO R28, PROCEED PAST SIMUNYE SETTLEMENT, PROCEED PASS FOUR WAY STOP, PROCEED ALONG R28 TO ENGEN GARAGE, DROP OFF AND PICK UP, THEN PROCEED STRAIGHT ALONG A ROAD LEADING TO VEREENIGING THEN TURN LEFT INTO A ROAD LEADING TO POORTJIE TAXI RANK, DROP OFF AND LOAD AND RETURN THE SAME ROUTE.
- 7.1.1.2 WESTONARIA MAIN TAXI RANK (DAVIES STREET) (Origin), WESTERN AREAS MINE MAIN TAXI RANK (Destination) - GPWRDMGWTS0508(1000141001GV00050381)FROM WESTONARIA DAVIES STREET RANK, LOAD, PROCEED INTO PRESIDENT STREET, PROCEED INTO VAN RIEBECK STREET, PROCEED INTO NEPTUNUS STREET, THEN TURN RIGHT INTO R28, PROCEED AND TURN LEFT INTO N12, THEN TURN RIGHT INTO A PRIVATE ROAD LEADING STRAIGHT TO WESTERN AREAS MINE TAXI RANK, DROP OFF AND LOAD AND RETURN THE SAME ROUTE.
- 7.1.1.2 BEKKERSDAL MAIN TAXI RANK KHOMO-EA-HLABA (Origin), LEEUDOORN MINE TAXI RANK (Destination) -GPWRDMGWTS0533(1000141001GY00050382)FROM BEKKERSDAL MAIN RANK, LOAD, TURN LEFT INTO KHOMO-EA-HLABA STREET, PROCEED AND TURN LEFT INTO R28, THEN TURN RIGHT INTO N12, TURN LEFT INTO PRIVATE ROAD PASSING GLENHARVIE, THEN TURN RIGHT INTO LEEUDORN MINE TAXI RANK, DROP OFF AND LOAD. AND RETURN SAME ROUTE
- 7.1.1.2 BEKKERSDAL MAIN TAXI RANK KHOMO-EA-HLABA (Origin), LIBANON MINE TAXI RANK (Destination) -GPWRDMGWTS0534(1000141001GZ00050383)FROM BEKEKRSDAL MAIN RANK, LOAD, TURN LEFT INTO KHOMO-EA-HLABA STREET, PROCEED AND TURN LEFT INTO R28, TURN RIGHT INTO VANDERBIJL STREET, TURN LEFT AND PROCEED OVER RAILWAY LINE, TURN RIGHT INTO BRIDGES STREET, THEN PROCEED STRAIGHT TO LIBANON MINE TAXI RANK, DROP OFF AND LOAD RETURN USING SAME ROUTE BACK TO BEKKERSDAL
- 7.1.1.2 BEKKERSDAL MAIN TAXI RANK KHOMO-EA-HLABA (Origin), KLOOF MINE TAXI RANK (Destination) -GWRDMGWTS0536(1000141001GX00050384)FROM BEKKERSDAL MAIN RANK, LOAD, TURN LEFT INTO KHOMO-EA-HLABA STREET, PROCEED AND TURN LEFT INTO R28, TURN RIGHT INTO N12, THEN TURN LEFT INTO ROAD PASSING GLENHARVIE, THEN TURN LEFT INTO PRIVATE ROAD LEADING STRAIGHT TO KLOOF MINE TAXI RANK, DROP OFF AND LOAD AND RETURN BACK SAME ROUTE
- 7.1.1.2 BEKKERSDAL MAIN TAXI RANK KHOMO-EA-HLABA (Origin), CARLETONVILLE MAIN TAXI RANK (Destination) -GPWRDMGWTS0535(10001410000M10050385)FROM BEKKERSDAL MAIN RANK, LOAD, TURN LEFT INTO KHOMO-EA-HLABA STREET, PROCEED AND TURN LEFT INTO R28, PROCEED TILL FOUR-WAY STOP (JHB-POTCH), TURN RIGHT INTO N12 WEST, PROCEED AND TURN RIGHT INTO R501, PROCEED UNTIL FOUR-WAY STOP, TURN RIGHT INTO ADNEW STREET, PROCEED OVER RAILWAY LINE INTO AGATE STREET, PROCEED ACROSS ANNAN ROAD, PROCEED INTO ONXY AVENUE, THEN TURN LEFT INTO CARLETONVILLE TAXI RANK, DROP OFF AND LOAD AND BACK THE SAME ROUTE
- 7.1.1.2 BEKKERSDAL MAIN TAXI RANK KHOMO-EA-HLABA (Origin), LEEUDOORN MINE TAXI RANK (Destination) -GPWRDMGWTS0511(1001H51001GY00051613)FROM BEKKERSDAL MAIN TAXI RANK, LOAD, TURN RIGHT INTO KHOMO-EA-HLABA STREET, PROCEED TO R28 ROAD, TURN LEFT INTO R28, THEN TURN RIGHT INTO N12, LEADING TO POTCHEFSTROOM, THEN TURN LEFT INTO A PRIVATE ROAD, DROP OFF AND LOAD, PROCEED 25

This gazette is also available free online at www.gpwonline.co.za

PASS GLENHARVIE, THEN TURN RIGHT INTO A PRIVATE ROAD LEADING TO LEEUDORN MINE TAXI RANK DROP OFF AND LOAD AND RETURN THE SAME ROUTE.

- 7.1.1.2 WESTONARIA MAIN TAXI RANK (DAVIES STREET) (Origin), LIBANON MINE TAXI RANK (Destination) -GPWRDMGWTS0514(1000VO1001GZ00051614)FROM WESTONARIA DAVIES STREET TAXI RANK, LOAD, TURN LEFT INTO PRESIDENT STYN STREET, TURN RIGHT INTO BOTHA STREET WHICH JOINS BRIDGES STREET, THEN PROCEED STRAIGHT TO LIBANON MINE TAXI RANK. DROP OFF AND LOAD. AND RETURN THE SAME ROUTE
- 7.1.1.2 WESTONARIA MAIN TAXI RANK (DAVIES STREET) (Origin), CARLETONVILLE MAIN TAXI RANK (Destination) -GPWRDMGWTS0528(1000VO10000M10051617)FROM DAVIES STREET TAXI RANK, LOAD, PROCEED INTO ALLEN STREET, TURN RIGHT INTO BOTHA STREET, TURN LEFT INTO LIBANON GOLD MINE PRIVATE ROAD, THEN TURN RIGHT INTO N12 (JOHANNESBURG-POTCHEFSTROOM ROAD), THEN TURN RIGHT INTO R501, PROCEED PASS COROBRICK, DROP OFF, PROCEED TO EAST-DRIEFONTEIN ROAD, DROP OFF, PROCEED TO WEST-DRIEFONTEIN ROAD, DROP OFF, PROCEED TO FOUR WAY STOP, TURN INTO AGNEW STREET, PROCEED OVER RAILWAY LINE INTO AGATE STREET,PROCEED PASS ANNAN ROAD, THEN TURN INTO ONYX AVENUE, THEN TURN LEFT INTO CARLETONVILLE TAXI RANK, DROP OFF AND LOAD. AND BACK SAME ROUTE.
- 7.1.1.3 BEKKERSDAL MAIN TAXI RANK KHOMO-EA-HLABA (Origin), CARLETONVILLE MAIN TAXI RANK (Destination) -GPWRDMGWTS0529(10001410000M10050393)FROM BEKKERSDAL TAXI RANK ON KHOMO-EA-HLABA STREET, LOAD, TURN LEFT INTO R28, PROCEED PAST SIMUNYE SETTLEMENT UNTIL FOURWAY STOP (JOHANNESBURG-POTCHEFSTROOM). TURN RIGHT INTO N12 WEST, PROCEED AND TURN RIGHT INTO R501, PROCEED TO COROBRICK, DROP OFF, PROCEED TO EAST-DRIEFONTEIN ROAD, DROP OFF, PROCEED TO WEST-DRIEFONTEIN ROAD, DROP OFF, PROCEED TO FOURWAY STOP, TURN RIGHT INTO AGNEW ROAD, PROCEED OVER RAILWAY LINE INTO AGATE STREET, PROCEED PASS ANNAN ROAD, THEN TURN INTO ONXY AVENUE, AND THEN TURN LEFT INTO CARLETONVILLE TAXI RANK, DROP OFF AND LOAD AND BACK THE SAME ROUTE
- 7.1.1.3 BEKKERSDAL MAIN TAXI RANK KHOMO-EA-HLABA (Origin), JOHANNESBURG WANDERES MAIN RANK (Destination) - GPWRDMGWTS0524(1000141001H600050394)FROM BEKKERSDAL TAXI RANK, LOAD, PROCEED INTO KHOMO-EA-HLABA STREET, PROCEED PASS BEKKERSDAL WEST CLINIC UNTIL STOP SIGN, TURN RIGHT INTO R28. AT THE FOUR-WAY STOP, TURN LEFT INTO N12, PROCEED PASS ZUURBEKOM GARAGE, DROP OFF AND PICK UP, PROCEED TO LENZ N12 ROBOT, DROP OFF ALONG THE ROAD, PROCEED PASS THE SOWETO TURN-OFF, PROCEED ON N12, TURN LEFT INTO M2 EAST AND THEN TURN INTO RISSIK STREET. TURN RIGHT INTO BREE STREET AND THEN TURN LEFT INTO WANDERERS STREET, PROCEED AND ENTER WANDERES TAXI RANK. DROP OFF AND LOAD AND BACK THE SAME ROUTE.
- 7.1.1.3 BEKKERSDAL MAIN TAXI RANK KHOMO-EA-HLABA (Origin), MACHAENENG TAXI RANK (Destination) -GPWRDMGWTS0547(1000141001H800050395)FROM BEKKERSDAL TAXI RANK, LOAD, TURN LEFT INTO KHOMO-EA-HLABA STREET, PROCEED AND TURN LEFT INTO R28 TO VEREENIGING, PROCEED AND PASS THE JHB-POTCH FOUR-WAY STOP. PROCEED ON R28 AND TURN LEFT INTO GOLDEN HIGHWAY, AND TURN RIGHT INTO EVATON. COLLECT HAWKERS FROM THE FOLLOWING ADDRESS – 293 AVENDAL RD, 276 BATES ROAD, 293 WEST ROAD, 380 AVONDAL ROAD, 277 AVONDAL RD BACK THE SAME ROUTE
- 7.1.1.3 WESTONARIA MAIN TAXI RANK (FORGES STREET) (Origin), RANDFONTEIN STATION MAIN TAXI RANK (Destination) - GPWRDMGWTS0501(1001GT1001G110050397)FROM WESTONARIA FORBES STREET MAIN TAXI RANK, LOAD, PROCEED INTO FORBES STREET, PROCEED INTO BOTHA STREET, PROCEED TO EDWARD STREET, PROCEED INTO R28, DROP-OFF AND LOAD NEXT TO SEGAETSHO ROAD, PROCEED TO NGQONYELA STREET, DROP -OFF AND PICK UP, PROCEED TO FOUR WAYS STOP, DROP OFF, PROCEED TO RANDFONTEIN MAIN REEF ROAD AND THEN TURN LEFT INTO TWEEDE STREET, TURN RIGHT INTO VILLAGE STREET, DROP OFF, PROCEED TO SUTHERLAND STREET, TURN RIGHT INTO RANDFONTEIN STATION MAIN TAXI RANK, DROP OFF AND LOAD. RETURN THE SAME ROUTE
- 7.1.1.3 WESTONARIA MAIN TAXI RANK (DAVIES STREET) (Origin), RANDFONTEIN STATION MAIN TAXI RANK (Destination) - GPWRDMGWTS0526(1001GT1001G110050407)FROM FORBES STREET TAXI RANK, LOAD, PROCEED INTO FORBES STREET, PROCEED INTO BOTHA STREET, PROCEED UP TO EDWARDS STREET, TURN RIGHT INTO R28, PROCEED TO PEZVALLEY ROAD, DROP OFF, PROCEED TO SEGAETSHO ROAD DROP OFF, PROCEED TO NGQONYELA STREET, DROP OFF, PROCEED TO FOUR-WAY STOP, DROP OFF, PROCEED TO MAIN REEF ROAD IN RANDFONTEIN, TURN LEFT INTO TWEEDE STREET, TURN RIGHT INTO VILLAGE STREET, DROP OFF, PROCEED TO SUTHERLAND STREET, TURN LEFT INTO RANDFONTEIN STATION TAXI RANK, DROP OFF AND LOAD AND RETURN THE SAME ROUTE.

- 1) AOGPGP0121883 2) S BOSMAN 7505025118085 1
- 3) 107 ATON BERG, EXTENSION 2, ELDORADO PARK, 1813 JOHANNESBURG SOUTHERN SUBURBS TRANSPORT SERVICES

4) LGPGP01121394 Transfer of OL

6)

5) 1 x 14 (Seating)

Gazette Number: GPGWR284(MBT APPLICATIONS) (31 May 2017)

- 7.1.) Proposed List of Routes
- 7.1.1.) Minibus taxi-type service
- 7.1.1.1. VLAKFONTEIN TAXI RANK (Origin), SOUTHGATE MALL TAXI RANK (Destination) -GPCOJ(JSSTA)4025(10020R1001YK00058553)FROM VLAKFONTEIN TAXI RANK, LOAD, TURN RIGHT INTO GOLDEN HIGHWAY, PROCEED AND PASS ELDORADO PARK, DEVLAND, VIKING AND TURN RIGHT INTO COLUMBINE AVENUE, TURN LEFT INTO SOUTHGATE MALL TAXI RANK, DROP OFF AND LOAD.

RETURN USING SAME ROUTE FROM VLAKFONTEIN TURN RIGHT INTO GOLDEN HIGHWAY, PROCEED INTO JAN DE NECKER, TURN RIGHT INTO HEFER ROAD, PROCEED INTO NATURENA, TURN LEFT INTO MALTA ROAD, TURN RIGHT INTO JAN DE NECKER ROAD, TURN LEFT INTO FLORA STREET, TURN RIGHT INTO MAIN ROAD, TURN RIGHT INTO COLUMBINE ROAD, TURN LEFT INTO SOUTHGATE.

7.1.1.2. ELDORADO PARK EXT 9 TAXI RANK / KLIPTOWN TAXI RANK (Origin), JOHANNESBURG DOORNFONTEIN TAXI RANK (Destination) - GPCOJ(JSSTA)4001(10021E10021F00056752)FROM ELDORADO PARK EXTENSION 9 TAXI RANK, LOAD, PROCEED INTO ST.VINCENT STREET, TURN LET INTO EAST ROAD, PROCEED INTO BOUNDARY ROAD, TURN RIGHT INTO UNION AVENUE, TURN RIGHT INTO BUCKINGHAM AVENUE, TURN LEFT INTO ANYESBURY AVENUE, TURN RIGHT INTO SYD MOLENA STREET, TURN LEFT INTO GEORGE ELLIOT AVENUE, PROCEED AND TURN LEFT INTO CAVENDISH STREET, TURN RIGHT INTO UNION AVENUE, TURN RIGHT INTO MILNERTON STREET, TURN LEFT INTO MAPELABERG ROAD, TUN LEFT INTO WITTEBERG AVENUE, TURN RIGHT INTO UNION AVENUE, TURN LEFT INTO GOLDEN HIGHWAY, TURN RIGHT INTO MAIN ROAD, TURN RIGHT INTO COLUMBINE AVENUE, TURN LEFT INTO MORTH, PROCEED AND RETURN LEFT INTO CROWNWOOD ROAD, TURN RIGHT INTO NORTHERN PARKWAY ROAD, PROCEED INTO ALEMEIN ROAD, TURN LEFT INTO LANDBROUGH STREET, TURN RIGHT INTO BOOYSENS ROAD, PROCEED INTO SAUER STREET, TURN RIGHT INTO BREE STREET, TURN RIGHT INTO BOOYSENS ROAD, PROCEED INTO SAUER STREET, TURN RIGHT INTO BREE STREET, TURN RIGHT INTO END STREET, TURN RIGHT INTO ROCKY STREET, PROCEED INTO ERROR STREET, TURN RIGHT INTO STAIB STREET, PROCEED AND ENTER DOORNFONTEIN TAXI RANK, (CNR. STAIB AND ANGLE STREET)

RETURN ROUTE:

FROM DOORNFONTEIN TAXI RANK, LOAD PROCEED INTO ANGLE STREET, TURN RIGHT INTO VAN BEEK STREET, TURN LEFT INTO ERROR STREET, TURN LEFT INTO HEIDELBERG STREET, PROCEED AND JOIN M2 WEST, PROCEED AND JOIN GOLDEN HIHGWAY, TURN RIGHT INTO UNION AVENUE, TURN LEFT INTO WITTEBERG AVENUE, TURN RIGHT INTO MAPELBERG ROAD, TURN RIGHT INTO MILNERTON STREET, TURN LEFT INTO UNION AVENUE, TURN LEFT INTO BOUNDARY ROAD, PROCEED INTO EAST ROAD, TURN RIGHT INTO ST. VINCENT STREET, PROCEED AND ENTER ELDORADO PARK EXT 9 TAXI RANK, DROP OFF AND LOAD.

7.1.1.3. KLIPTOWN (WALTER SISULU SQUARE TAXI RANK) / ELDORADO PARK (Origin), ORANGE FARM BLUE TAXI RANK (Destination) - GPCOJ(JSSTA)4002(10021G10021H00056753)FROM KLPTOWN WALTER SISULU SQUARE TAXI RANK, LOAD, PROCEED INTO MAIN ROAD, TURN RIGHT INTO BRIDGE ROAD, TURN LEFT INTO FUSCHIA ROAD, TURN RIGHT INTO KLIPSPRUIT VALLEY ROAD, PROCEED INTO R558, TURN LEFT INTO R557, TURN RIGHT INTO GOLDEN HIGHWAY, TURN LEFT INTO UNKNOWN STREET, PROCEED AND ENTER ORANGE FARM BLUE TAXI RANK, DROP OFF AND LOAD.

RETURNING USING SAME ROUTE:

7.1.1.4. KLIPTOWN (WALTER SISULU SQUARE TAXI RANK) / ELDORADO PARK (Origin), LENASIA TAXI RANK (Destination) - GPCOJ(JSSTA)4003(10021G10021P00056754)FROM KLIPTON WALTER SISULU SQUARE TAXI RANK, LOAD, PROCEED INTO MAIN ROAD, TURN RIGHT INTO BRIDGE ROAD, TURN LEFT INTO FUSCIA ROAD, TURN RIGHT INTO KLIPSPRUIT VALLEY ROAD, TURN RIGHT INTO NIRVANA DRIVE, TURN LEFT INTO LENASIA DRIVE, TURN LEFT INTO ROSE AVENUE, TURN RIGHT INTO ELAND STREET, TURN RIGHT INTO ANEMONE AVENUE, PROCEED AND ENTER LENASIA TAXI RANK, (CNR ANEMONE AVENUE AND GEMSBOK STREET), DROP OFF AND LOAD.

RETURN USING SAME ROUTE

7.1.1.5. SOUTHGATE MALL TAXI RANK (Origin), ELDORADO PARK EXTENSION 5 TAXI RANK / KLIPTOWN TAXI RANK / NATURENA (Destination) - GPCOJ(JSSTA)4004(1001YK10021I00056756)FROM SOUTHGATE MALL TAXI RANK, LOAD, PROCEED AND TURN RIGHT INTO COLUMBINE AVENUE, TURN LEFT INTO MAIN ROAD, TURN LEFT INTO FLORA STREET, TURN RIGHT INTO JAN DE NECKER AVENUE, TURN LEFT INTO MALTA ROAD, TURN RIGHT INTO HEFER STREET, TURN LEFT INTO NICOL AVENUE, TURN RIGHT INTO HEFER STREET, PROCEED AND

TURN LEFT INTO ROAD FROM VEREENIGING, TURN LEFT INTO JAN DE NECKER AVENUE, PROCEED INTO HOOF ROAD, PROCEED AND ENTER ELDORADO PARK EXT. 5 TAXI RANK, DROP OFF AND LOAD.

RETURN USING SAME ROUTE

7.1.1.6. SOUTHGATE MALL TAXI RANK (Origin), ELDORADO PARK EXTENSION 5 TAXI RANK / KLIPTOWN TAXI RANK / NATURENA (Destination) - GPOCJ(JSSTA)4004.A1(1001YK10021I00056757)FROM SOUTHGATE MALL TAXI RANK, LOAD, PROCEED AND TURN RIGHT INTO COLUMBINE AVENUE, PROCEED AND LEFT INTO GOLDEN HIGHWAY, TURN RIGHT INTO HOOF ROAD, PROCEED AND ENTER ELDORADO PARK EXT. 5 TAXI RANK, DROP OFF AND LOAD.

RETURN BACK USING SAME ROUTE

7.1.1.7. SOUTHGATE MALL TAXI RANK (Origin), ENNERDALE 1ST AGAAT TAXI RANK (Destination) -GPOCJ(JSSTA)4005(1001YK10021J00056760)FROM SOUTHGATE MALL TAXI RANK, LOAD, TURN LEFT INTO RIFLE RANGE ROAD, PROCEED AND TURN RIGHT INTO COLUMBINE AVENUE, TURN LEFT INTO GOLDEN HIGHWAY, TURN RIGHT INTO R557, TURN RIGHT INTO JAMES STREET, TURN LEFT INTO CARINA ROAD, TURN LEFT INTO POSEIDON STREET, PROCEED AND TURN LEFT INTO PERCY STREET, TURN RIGHT INTO SEVENTH AVENUE, TURN LEFT INTO UNKNOWN STREET, PROCEED INTO OLIVEN STREET, PROCEED INTO GEORGE STREET, TURN LEFT INTO MIMETIET STREET, PROCEED AND ENTER AGAAT ROAD ENNERDALE TAXI RANK, DROP OFF AND LOAD.

RETURN USING SAME ROUTE

7.1.1.8. KLIPTOWN STATION TAXI RANK (Origin), KLIPTOWN INDUSTRY TAXI RANK (Destination) -GPOCJ(JSSTA)4006(10021K10021L00056762)FROM KLIPTOWN STATION TAXI RANK, LOAD, PROCEED INTO STOCKWELL AVENUE, TURN LEFT INTO EAST ROAD, TURN LEFT INTO KIMBERLEY AVENUE, TURN LEFT INTO CAVENDISH ROAD, TURN RIGHT INTO STOCKWELL AVENUE, DROP OFF AND LOAD,

RETURN BACK USING SAME ROUTE

7.1.1.9. KLIPSPRUIT WEST SHOPPING CENTER TAXI RANK (Origin), JOHANNESBURG/ NATURENA / DOORNFONTEIN/ SOUTHGATE (Destination) - GPOCJ(JSSTA)4007(10021M10021N00056763)FROM KLIPSPRUIT WEST SHOPPING CENTER TAXI RANK, LOAD, PROCEED INTO ST. ETIENNE STREET, TURN LEFT INTO KLIPSPRUIT VALLEY ROAD, PROCEED INTO MAIN ROAD, PROCEED INTO HOOF ROAD, PROCEED INTO JAN DE NECKER DRIVE, TURN RIGHT INTO ROAD FROM VEREENIGING, TURN RIGHT INTO UNKNOWN STREET, PROCEED INTO HEFER STREET, TURN LEFT INTO NICOL AVENUE, TURN RIGHT INTO HEFER STREET, TURN LEFT INTO MALTER STREET, TURN RIGHT INTO JAN DE NECKER AVENUE, TURN LEFT INTO FLORA STREET, TURN RIGHT INTO MAIN ROAD, PROCEED INTO RIFLE RANGE ROAD, TURN LEFT INTO SHAKESPEARE AVENUE, TURN RIGHT INTO ALWEN WEST ROAD, PROCEED INTO DORADO ROAD, TURN RIGHT INTO NORTHERN PARKWAY ROAD, PROCEED INTO ALAMEIN ROAD, TURN LEFT INTO LANDSBOROUGH STREET, TURN RIGHT INTO BOOYSENS ROAD, PROCEED INTO SUAER STREET, PROCEED AND ENTER JOHANNESBURG METRO MALL TAXI RANK, DROP OFF AND LOAD.

RETURN USING SAME ROUTE

7.1.1.1 KLIPSPRUIT WEST SHOPPING CENTER TAXI RANK (Origin), JOHANNESBURG METRO MALL TAXI RANK (Destination) - GPOCJ(JSSTA)4007.A1(10021M1001RW00056764)FROM KLIPSPRUIT WEST SHOPPING CENTER TAXI RANK, LOAD, PROCEED INTO ST. ETIENNE STREET, TURN LEFT INTO KLIPSPRUIT VALLEY ROAD, TURN LEFT INTO FUSCIA ROAD, TURN RIGHT INTO BRIDGE ROAD, TURN LEFT INTO MAIN ROAD, TURN RIGHT INTO UNION AVENUE, PROCEED AND TURN LEFT INTO GOLDEN HIGHWAY, PROCEED AND JOIN N1 NORTH, PROCEED AND JOIN N12 EAST, PROCEED AND JOIN M1 NORTH, PROCEED AND TURN LEFT INTO SAUER STREET, PROCEED AND ENTER JOHANNESBURG METRO MALL TAXI RANK, DROP OFF AND LOAD.

RETURN USING SAME ROUTE

7.1.1.1 FREEDOM PARK (SHOPRITE) TAXI RANK (Origin), LENASIA TAXI RANK (Destination) -

GPOCJ(JSSTA)4008(10021010021P00056765) FREEDOM PARK SHOPRITE TAXI RANK, LOAD, PROCEED INTO JAN DE NECKER DRIVE, PROCEED INTO HOOF ROAD, TURN LEFT INTO CONCORDE ROAD, PROCEED INTO CAVENDISH ROAD, TURN RIGHT INTO KIMBERLEY AVENUE, TURN RIGHT INTO EAST ROAD, TURN LEFT INTO MAIN ROAD, PROCEED INTO KLIPSPRUIT VALLEY ROAD, TIRN RIGHT INTO NIRVANA DRIVE, TURN LEFT INTO LENASIA DRIVE, TURN LEFT INTO ROSE AVENUE, TURN RIGHT INTO ELAND STREET, TURN LEFT INTO ANEMONE AVENUE, PROCEED AND ENTER LENASIA TAXI RANK. (CNR ANEMONE AVENUE AND GEMSBOK STREET)

RETURN USING SAME ROUTE

7.1.1.1 SOUTHGATE MALL TAXI RANK (Origin), JOHANNESBURG DOORNFONTEIN TAXI RANK/ BRAAMFONTEIN/ COMMISSIONER STREET TAXI RANK (Destination) - GPOCJ(JSSTA)4009(1001YK10021T00056766)FROM SOUTHGATE MALL TAXI RANK, LOAD, TURN RIGHT INTO RIFLE RANGE ROAD, TURN LEFT INTO SHAKESPEARE AV EVENUE, TURN RIGHT INTO ALWEN WEST ROAD, PROCEED INTO DORADO AVENUE, TURN RIGHT INTO NORTHERN PARK WAY, PROCEED INTO ALAMEIN ROAD, TURN LEFT INTO LANDSBOROUGH STREET, TURN RIGHT INTO BOOYSENS ROAD, PROCEED INTO SAUER STREET, TURN RIGHT INTO BREE STREET, TURN LEFT INTO END STREET, TURN RIGHT INTO ROCKY STREET, PROCEED INTO ERROR STREET, TURN RIGHT INTO STAIB STREET, PROCEED AND ENTER DOORNFONTEIN TAXI RANK, (CNR STAIB STREET AND ANGLE STREET), DROP OFF AND LOAD.

RETURN USING SAME ROUTE

7.1.1.1 ZAKARIA PARK TAXI RANK (Origin), JOHANNESBURG METRO MALL TAXI RANK (Destination) -GPOCJ(JSSTA)4010(10021U1001RW00056767)FROM ZAKARIA PARK TAXI RANK, LOAD, PROCEED INTO TUMERIC AVENUE, PROCEED INTO CHILLE STREET, TURN RIGHT INTO GOLDEN HIGHWAY, TURN RIGHT INTO JAN DE NECKER DRIVE, PROCEED INTO OLD VEREENIGING ROAD, TURN RIGHT INTO GOLDEN HIGHWAY, TURN RIGHT INTO COLUMBINE AVENUE, TURN LEFT INTO M1 NORTH, PROCEED AND TURN LEFT INTO BOOYSENS ROAD, PROCEED INTO SAUER STREET, PROCEED AND ENTER JOHANNESBURG METRO MALL TAXI RANK, DROP OFF AND LOAD

RETURN USING SAME ROUTE

7.1.1.1 FREEDOM PARK TAXI RANK (Origin), ORANGE FARM BLUE TAXI RANK (Destination) -GPOCJ(JSSTA)4011(10021V10021H00056768)FREEDOM PARK SHOPRITE TAXI RANK, LOAD, PROCEED INTO JAN DE NECKER DRIVE, PROCEED INTO HOOF ROAD, TURN LEFT INTO CONCORDE ROAD, PROCEED INTO CAVENDISH ROAD, PROCEED AND TURN RIGHT INTO GOLDEN HIGHWAY, TURN LEFT INTO UNKNOWN STREET, PROCEED AND ENTER ORANGE FARM BLUE TAXI RANK. DROP OFF AND LOAD

RETURN ROUTE

FROM ORANGE FARM BLUE TAXI RANK, LOAD, TURN RIGHT INTO UNKNOWN STREET, TURN RIGHT INTO GOLDEN HIGHWAY, TURN LEFT INTO UNKNOWN ROAD, PROCEED INTO CAVENDISH ROAD, PROCEED AND TURN RIGHT INTO HOOF ROAD, PROCEED INTO JAN DE NECKER DRIVE, PROCEED AND ENTER FREEDOM PARK TAXI RANK, DROP OFF AND LOAD.

7.1.1.1 KLIPTOWN POST OFFICE WALTER SISULU SQUARE TAXI RANK / ELDORADO PARK (Origin), FREEDOM PARK KLIPTOWN TAXI RANK / NATURENA (Destination) - GPOCJ(JSSTA)4012(10021W10021X00056769)FROM KLIPTOWN WALTER SISULU SQUARE TAXI RANK, LOAD, PROCEED INTO UNION AVENUE, TURN RIGHT INTO MILNERTON STREET, TURN LEFT INTO MAPELABERG ROAD, TURN LEFT INTO WITTERBERG AVENUE, TURN RIGHT INTO UNION AVENUE, TURN LEFT INTO GOLDEN HIGHWAY, TURN LEFT INTO JAN DE NECKER DRIVE, TURN LEFT INTO PARKWAY DRIVE, PROCEED INTO CONVENYOR ROAD, TURN RIGHT INTO FOUNDRY STREET, TURN RIGHT INTO FOUNCED INTO FOUND AVENUE, TURN RIGHT INTO CONVERYOR ROAD, PROCEED INTO FOUNCE, TURN RIGHT INTO FOUNDRY STREET, TURN RIGHT INTO FOUNDRY STREET, TURN RIGHT INTO CONCORDE ROAD, PROCEED INTO FOUNCE, TURN RIGHT INTO GOVERYOR ROAD, TURN LEFT INTO CONCORDE ROAD, PROCEED INTO CAVENDISH ROAD, TURN RIGHT INTO KIMBERLEY AVENUE, TURN RIGHT INTO EAST ROAD, PROCEED INTO BOUNDARY ROAD, PROCEED AND ENTER FREEDOM PARK KLIPTOWN TAXI RANK, DROP OFF AND LOAD.

RETURN USING SAME ROUTE

7.1.1.1 SLOVO PARK TAXI RANK / ELDORADO PARK (Origin), JOHANNESBURG METRO MALL TAXI RANK / BRAAMFONTEIN (Destination) - GPCOJ(JSSTA)4013(10021Y10021Z00056770)FROM SLOVO PARK TAXI RANK, LOAD, PROCEED INTO STOCKWELL AVENUE, TURN LEFT INTO CONCORDE TURN RIGHT INTO HOOF ROAD, GOLDEN HIGHWAY, PROCEED AND JOIN M1 NORTH, PROCEED AND TURN LEFT INTO BOOYSENS ROAD, PROCEED STRAIGHT INTO SAUER STREET, PROCEED AND ENTER JOHANNESBURG METRO MALL TAXI RANK, DROP OFF AND LOAD

RETURN ROUTE

FROM JOHANNESBURG METRO MALL TAXI RANK, LOAD, PROCEED AND TURN RIGHT INTO PIM STREET, TURN RIGHT INTO SIMMONDS STREET, TURN RIGHT INTO ANDERSON STREET, TURN LEFT INTO SAUER STREET, PROCEED INTO BOOYSENS ROAD, PROCEED INTO KIMBERLEY ROAD, PROCEED INTO M1 NORTH, PROCEED INTO GOLDEN HIGHWAY, TURN RIGHT INTO HOOF ROAD, TURN LEFT INTO CONCORDE ROAD, TURN RIGHT INTO STOCKWELL AVENUE, PROCEED AND ENTER SLOVO PARK TAXI RANK, DROP OFF AND LOAD.

7.1.1.1 KLIPTOWN TAXI RANK / ELDORADO PARK (Origin), TO NASREC FNB SOCCER STADIUM/ ORMONDE VIEW / AEROTON (Destination) - GPCOJ(JSSTA)4014(10022010022100056771)FROM KLIPTOWN/ ELDORADO PARK TAXI RANK, LOAD, PROCEED ON TO UNION ROAD. TURN LEFT INTO THE GOLDEN HIGHWAY AND PROCEED ON THE R553 JOINING ADCOCK INGHAM AND TURN RIGHT JOINING NASREC ROAD. PROCEED LEFT DOWN NASREC ROAD PASSING THE EXIBITION CENTRE AND TURN LEFT INTO NASREC.

RETURN ON SAME ROUTE

7.1.1.1 KLIPTOWN TAXI RANK / ELDORADO PARK (Origin), TO EDGARDALE TAXI RANK (Destination) -GPCOJ(JSSTA)4015(10022010022200056772)PROCEED ON THE N1 NORTH TAKE ROODEPOORT TURN OFF LEFT AND JOINS IN TO MAIN REEF ROAD TURN INTO PRESS STREET JOIN UP WITH LOKOMOTIVE STREET TURN LEFT FROM LOKOMOTIVE STREET TURN LEFT INTO HOOP STREET LEADING UP TO EDGARDALE.

RETURN ON SAME ROUTE.

7.1.1.1 KLIPTOWN TAXI RANK / ELDORADO PARK (Origin), TO VLAKFONTEIN TAXI RANK (Destination) -GPCOJ(JSSTA)4016(10022010022300056773)FROM KLIPTOWN TAXI RANK PROCEED TO UNION ROAD AT KLIPTOWN POST OFFICE. AT POST OFFICE TURN RIGHT INTO BOUNDRY ROAD PROCEED DOWN TO NANCEFIELD INDUSTRIAL AREA JOINING THE GOLDEN HIGHWAY. AT GOLDEN HIGHWAY TURN RIGHT AND PROCEED TO EIKENHOF FOURWAY STOP. AT FOURWAY STOP AT EIKENHOF PROCEED ON THE GOLDEN HIGHWAY UP TO ZACHARIA PARK. AT ZACHARIA PARK FILLING STATION (CALTEX) TURN LEFT OFF THE GOLDEN HIGHWAY ONTO TUMARIC DRIVE. DRIVE STRAIGHT AND TURN RIGHT ONTO CLOVE DRIVE PROCEED STRAIGHT AND TURN RIGHT IN BORAGE STREET. DRIVES ALONG THE ROAD UNTIL BY THE T-JUNCTION TURN LEFT INTO VLAKFONTEIN. NEXT TO JUNCTION TURN LEFT INTO THE NEXT INTERSECTION AT THE TERMINAL.

RETURN TRIP THE SAME

- 7.1.1.2 KLIPSPRUIT WEST TAXI RANK (Origin), BRAAMFONTEIN INFORMAL TAXI RANK (Destination) -GPCOJ(JSSTA)4017(10022410022500056774)FROM KLIPSPRUIT WEST SHOPPING CENTER TAXI RANK, LOAD, PROCEED INTO ST.ETTIENNE STREET, TURN LEFT INTO KLIPSPRUIT VALLEY ROAD, PROCEED INTO MAIN ROAD, PROCEED INTO HOOF ROAD, PROCEED INTO JAN DE NECKER DRIVE, TURN RIGHT INTO ROAD FROM VEREENIGING, TURN RIGHT INTO UNKNOWN STREET, PROCEED INTO HEFER STREET, TURN LEFT INTO NICOL AVENUE, TURN RIGHT INTO HEFER STREET, TURN LEFT INOT MALTA STREET, TURN RIGHT INTO JAN DER NECKER AVENUE, TURN LEFT INTO FLORA STREET, TURN RIGHT INTO MAIN ROAD, PROCEED INTO RIFLE RANGE ROAD, TURN LEFT INTO SHAKESPEARE AVENUE, TURN RIGHT INTO ALWEN WEST STREET, PROCEED INTO DORADO ROAD, TURN RIGHT INTO NORTHERN PARKWAY ROAD, PROCEED INTO ALEMIEN ROAD, TURN RIGHT INTO LANDSBROUGH STREET, TURN RIGHT INTO BOOYSENS ROAD, PROCEED INTO SAUER STREET RIGHT INTO BREE STREET – IN BREE STREET TURN RIGHT INTO BE RISSIK STREET, LEFT TO BRAAMFONTEIN AND LEFT INTO DE KORTE UNTIL STATION ROAD, TURNING LEFT AT STATION ROAD AND RIGHT INTO WOLMARANS AND RIGHT ONTO THE M1 SOUTH ON RAMP RETURN TRIP.
- 7.1.1.2 FREEDOM PARK TAXI RANK (Origin), DOORNFONTEIN INFORMAL TAXI RANK (Destination) -GPCOJ(JSSTA)4018(10021V10022600056775)FROM FREEDOM PARK OLD VEREENIN\GING ROAD INTO GOLDEN HIGHWAY PASS (SUNCITY) DIEPLKOOF PRISON VIA MEREDALE MAIN ROAD INTO SOUTHGATE VIA RIFLE RANGE, LEFT INTO SHAKESPEARE, INTO ALWEN WEST PASS WITPOS AND GOLD REEF CITY, SOUTHDALE SHOPPING CENTRE, BOOYSENS ROAD VIA SELBY INTO SAUER STREET, RIGHT INTO BREE STREET, PROCEED TO DOORNFONTEIN.

ALTERNATIVELY FROM BREE STREET, TURN LEFT INTO RISSIK STREET, TURN LEFT INTO DE KORTE STREET, PROCEED TO BRAAMFONTEIN, DROP OFF AND LOAD.

- 7.1.1.2 SOUTHGATE SHOPPING CENTER TAXI RANK (Origin), ELDORADO PARK/ KLIPTOWN TAXI RANK (Destination) -GPCOJ(JSSTA)4019(10022710022800056776)FROM SOUTHGATE VIA NATURENA ONTO MAIN ROAD TO 2 ALTERNATIVE TURNS. STRAIGHT WITH MAIN ROAD OR RIGHT INTO COLUMBINE, LEFT ONTO GOLDEN HIGHWAY, DOWN MAIN ROAD, LEFT AT FLORA STREET, INTO NATURENA, THROUGH TO OLD VEREENIGING ROAD, TO FREEDOM PARK ACROSS GOLDEN HIGHWAY, INTO MAIN ROAD, INTO EXTENSION AND KLIPSPRUIT WEST, GOLDEN HIGHWAY, PAS DEVLAND, TURN RIGHT AT UNION ROAD TO ELDORADO EXTENSION 2, 6, 7, PROCEED TO KLIPTOWN AND KLIPSPRUIT WEST, DROP OFF AND LOAD.
- 7.1.1.2 KLIPSPRUIT WEST TAXI RANK (Origin), SOUTHGATE SHOPPING CENTER TAXI RANK (Destination) -GPCOJ(JSSTA)4020(10022410022700056778)FROM KLIPSPRUIT WEST SHOPPING CENTRE VIA UNION ROAD,

ST. ETTIENE STREET VIA FUSCHIA ROAD, INTO BRIDGE STREET VIA KLIPTOWN POST OFFICE, UNION ROAD ONTO GOLDEN HIGHWAY TURN LEFT INTO GOLDEN HIGHWAY, PASS DEVELAND, DIEPKLOOF PRISON, PROCEED TO SOUTHGATE MALL, DROP OFF AND LOAD.

7.1.1.2 ELDORADO PARK/ KLIPTOWN TAXI RANK (Origin), JOHANNESBURG / DOORNFONTEIN/ BRAAMFONTEIN (Destination) - GPCOJ(JSSTA)4021(10022810022900056779)FROM EXTENSION 9 KLIPSPRUIT WEST, EXECTRA INTO MAIN ROAD, CROSSING GOLDEN HIGHWAY INTO FREEDOM PARK ALONG OLD VEREENIGING ROAD. RIGHT INTO NATURENA EXTENSION VIA FLORA STREET, STRIAGHT INTO SUNCITY DIEPKLOOF PRISON, INTO MAIN ROAD TO SOUTHGATE SHOPPING CENTRE, INTO RIFLE RANGE ROAD, LEFT INTO SHAKSPEARE VIA WITSPOS, GOLD REEF CITY INTO SOUTHDALE SHOPPING CENTRE, LEFT INTO LANDSBOROUGH STREET, INTO BOOYSENS ROAD, TO SELBY INTO SAUER STREET, RIGHT INTO BREE STREET, PROCEED TO DOORNFONTEIN.

ALTERNATIVELY FROM BREE STREET, TURN LEFT INTO RISSIK STREET, TURN LEFT INTO DE KORTE STREET, PROCEED TO BRAAMFONTEIN, DROP OFF AND LOAD.

7.1.1.2 SOUTHGATE SHOPPING CENTER TAXI RANK (Origin), CORRONATIONVILLE TAXI RANK (Destination) -GPCOJ(JSSTA)4022(10022710022A00056780)EXIT SOUTHGATE ONTO RIFLE RANGE ROAD TURNING RIGHT, PROCEED TURNING LEFT ONTO NASREC ROAD, PROCEED PAST FNB STADIUM, PROCEED STRIGHT UP TO MAIN REEF ROAD, TURN LEFT ON MAIN REEF ROAD, TURN RIGHT AT LINK ROAD, PROCEED TO NEWCLARE ROAD, PROCEEDING ON PRICE STREET, TURN RIGHT INTO FUEL ROAD, TURN RIGHT INTO OUDSHORING STREET AT THE TAXI RANK.

RETURN TRIP THE SAME.

- 7.1.1.2 BUSHKOPPIES ELDORADO PARK (Origin), JOHANNESBURG BRAAMFONTEIN (Destination) -GPCOJ(JSSTA)4023(10022B10022C00056782)FROM BUSHKOPPIES TAXI RANK ON THE CORNER OF STOCKWELL AND PALMERSTON STREET, PROCEED ON STEVE WEG, THROUGH BUSHKOPPIES ESTATES, TURNING LEFT INTO MALBOROUGH STREET, JOINING CONCORDE ROAD, TURNING RIGHT ONTO CONCORDE ROAD, JOINING MAIN ROAD, TURN RIGHT, PROCEED UP TO GOLDEN HIGHWAY PROCEED AND JOIN N1 NORTH, PROCEED AND JOIN N12 EAST, PROCEED AND JOIN M1 NORTH, PROCEED AND TURN LEFT INTO BOOYSENS ROAD, PROCEED INTO SAUER STREET, PROCEED AND ENTER JOHANNESBURG METRO MALL TAXI RANK, DROP OFF AND LOAD.
- 7.1.1.2 NATURENA TAXI RANK/ SUNCITY (Origin), DOORNFONTEIN INFORMAL TAXI RANK (Destination) -GPCOJ(JSSTA)4024(10022D10022600056784)FROM NATURENA TAXI RANK, LOAD, TURN RIGHT INTO JAN DE NECKER STREET, RIGHT INTO MAIN RAOD, PROCEED ONTO RIFLE RANGE ROAD, TURN LEFT ONTO SHAKEPEARE ROAD, PROCEED ONTO NORTHERN PARKWAY ROAD PROCEED PASS GOLD REEF CITY , PROCEED ONTO ALEMEIN STREET, TURN LEFT ONTO LANDSBROUGH ROAD, TURN RIGHT ONTO BOOYSENS ROAD, PROCEED ONTO SAUER STREET, TURN RIGHT ONTO BREE STREET UNTIL DOORNFONTEIN TAXI RANK

RETURN TRIP THE SAME

- AOGPGP0121883 2) S BOSMAN 7505025118085
 3) 107 ATON BERG, EXTENSION 2, ELDORADO PARK, 1813 JOHANNESBURG SOUTHERN SUBURBS TRANSPORT SERVICES
 4) LGPGP01121392 Transfer of OL
 5) 1 x 12 (Seating)
 Gazette Number: GPGWR284(MBT APPLICATIONS) (31 May 2017)
 7.1.) Proposed List of Routes
- 7.1.1.) Minibus taxi-type service
- 7.1.1.1. ELDORADO PARK EXT 9 TAXI RANK / KLIPTOWN TAXI RANK (Origin), JOHANNESBURG DOORNFONTEIN TAXI RANK (Destination) - GPCOJ(JSSTA)4001(10021E10021F00056752)FROM ELDORADO PARK EXTENSION 9 TAXI RANK, LOAD, PROCEED INTO ST.VINCENT STREET, TURN LET INTO EAST ROAD, PROCEED INTO BOUNDARY ROAD, TURN RIGHT INTO UNION AVENUE, TURN RIGHT INTO BUCKINGHAM AVENUE, TURN LEFT INTO ANYESBURY AVENUE, TURN RIGHT INTO SYD MOLENA STREET, TURN LEFT INTO GEORGE ELLIOT AVENUE, PROCEED AND TURN LEFT INTO CAVENDISH STREET, TURN RIGHT INTO UNION AVENUE, TURN RIGHT INTO MILNERTON STREET, TURN LEFT INTO CAVENDISH STREET, TURN RIGHT INTO WITTEBERG AVENUE, TURN RIGHT INTO UNION AVENUE, TURN LEFT INTO GOLDEN HIGHWAY, TURN RIGHT INTO MAIN ROAD, TURN RIGHT INTO COLUMBINE AVENUE, TURN LEFT INTO M1 NORTH, PROCEED AND RETURN LEFT INTO CROWNWOOD ROAD, TURN RIGHT INTO NORTHERN PARKWAY ROAD, PROCEED INTO ALEMEIN ROAD, TURN

LEFT INTO LANDBROUGH STREET, TURN RIGHT INTO BOOYSENS ROAD, PROCEED INTO SAUER STREET, TURN RIGHT INTO BREE STREET, TURN LEFT INTO END STREET, TURN RIGHT INTO ROCKY STREET, PROCEED INTO ERROR STREET, TURN RIGHT INTO STAIB STREET, PROCEED AND ENTER DOORNFONTEIN TAXI RANK, (CNR. STAIB AND ANGLE STREET)

RETURN ROUTE:

FROM DOORNFONTEIN TAXI RANK, LOAD PROCEED INTO ANGLE STREET, TURN RIGHT INTO VAN BEEK STREET, TURN LEFT INTO ERROR STREET, TURN LEFT INTO HEIDELBERG STREET, PROCEED AND JOIN M2 WEST, PROCEED AND JOIN GOLDEN HIHGWAY, TURN RIGHT INTO UNION AVENUE, TURN LEFT INTO WITTEBERG AVENUE, TURN RIGHT INTO MAPELBERG ROAD, TURN RIGHT INTO MILNERTON STREET, TURN LEFT INTO UNION AVENUE, TURN LEFT INTO BOUNDARY ROAD, PROCEED INTO EAST ROAD, TURN RIGHT INTO ST. VINCENT STREET, PROCEED AND ENTER ELDORADO PARK EXT 9 TAXI RANK, DROP OFF AND LOAD.

7.1.1.2. KLIPTOWN (WALTER SISULU SQUARE TAXI RANK) / ELDORADO PARK (Origin), ORANGE FARM BLUE TAXI RANK (Destination) - GPCOJ(JSSTA)4002(10021G10021H00056753)FROM KLPTOWN WALTER SISULU SQUARE TAXI RANK, LOAD, PROCEED INTO MAIN ROAD, TURN RIGHT INTO BRIDGE ROAD, TURN LEFT INTO FUSCHIA ROAD, TURN RIGHT INTO KLIPSPRUIT VALLEY ROAD, PROCEED INTO R558, TURN LEFT INTO R557, TURN RIGHT INTO GOLDEN HIGHWAY, TURN LEFT INTO UNKNOWN STREET, PROCEED AND ENTER ORANGE FARM BLUE TAXI RANK, DROP OFF AND LOAD.

RETURNING USING SAME ROUTE:

7.1.1.3. KLIPTOWN (WALTER SISULU SQUARE TAXI RANK) / ELDORADO PARK (Origin), LENASIA TAXI RANK (Destination) - GPCOJ(JSSTA)4003(10021G10021P00056754)FROM KLIPTON WALTER SISULU SQUARE TAXI RANK, LOAD, PROCEED INTO MAIN ROAD, TURN RIGHT INTO BRIDGE ROAD, TURN LEFT INTO FUSCIA ROAD, TURN RIGHT INTO KLIPSPRUIT VALLEY ROAD, TURN RIGHT INTO NIRVANA DRIVE, TURN LEFT INTO LENASIA DRIVE, TURN LEFT INTO ROSE AVENUE, TURN RIGHT INTO ELAND STREET, TURN RIGHT INTO ANEMONE AVENUE, PROCEED AND ENTER LENASIA TAXI RANK, (CNR ANEMONE AVENUE AND GEMSBOK STREET), DROP OFF AND LOAD.

RETURN USING SAME ROUTE

7.1.1.4. SOUTHGATE MALL TAXI RANK (Origin), ELDORADO PARK EXTENSION 5 TAXI RANK / KLIPTOWN TAXI RANK / NATURENA (Destination) - GPCOJ(JSSTA)4004(1001YK10021I00056756)FROM SOUTHGATE MALL TAXI RANK, LOAD, PROCEED AND TURN RIGHT INTO COLUMBINE AVENUE, TURN LEFT INTO MAIN ROAD, TURN LEFT INTO FLORA STREET, TURN RIGHT INTO JAN DE NECKER AVENUE, TURN LEFT INTO MALTA ROAD, TURN RIGHT INTO HEFER STREET, TURN LEFT INTO NICOL AVENUE, TURN RIGHT INTO HEFER STREET, PROCEED AND TURN LEFT INTO NICOL AVENUE, TURN RIGHT INTO HEFER STREET, PROCEED AND TURN LEFT INTO ROAD FROM VEREENIGING, TURN LEFT INTO JAN DE NECKER AVENUE, PROCEED INTO HOOF ROAD, PROCEED AND ENTER ELDORADO PARK EXT. 5 TAXI RANK, DROP OFF AND LOAD.

RETURN USING SAME ROUTE

7.1.1.5. SOUTHGATE MALL TAXI RANK (Origin), ELDORADO PARK EXTENSION 5 TAXI RANK / KLIPTOWN TAXI RANK / NATURENA (Destination) - GPOCJ(JSSTA)4004.A1(1001YK10021I00056757)FROM SOUTHGATE MALL TAXI RANK, LOAD, PROCEED AND TURN RIGHT INTO COLUMBINE AVENUE, PROCEED AND LEFT INTO GOLDEN HIGHWAY, TURN RIGHT INTO HOOF ROAD, PROCEED AND ENTER ELDORADO PARK EXT. 5 TAXI RANK, DROP OFF AND LOAD.

RETURN BACK USING SAME ROUTE

7.1.1.6. SOUTHGATE MALL TAXI RANK (Origin), ENNERDALE 1ST AGAAT TAXI RANK (Destination) -GPOCJ(JSSTA)4005(1001YK10021J00056760)FROM SOUTHGATE MALL TAXI RANK, LOAD, TURN LEFT INTO RIFLE RANGE ROAD, PROCEED AND TURN RIGHT INTO COLUMBINE AVENUE, TURN LEFT INTO GOLDEN HIGHWAY, TURN RIGHT INTO R557, TURN RIGHT INTO JAMES STREET, TURN LEFT INTO CARINA ROAD, TURN LEFT INTO POSEIDON STREET, PROCEED AND TURN LEFT INTO PERCY STREET, TURN RIGHT INTO SEVENTH AVENUE, TURN LEFT INTO UNKNOWN STREET, PROCEED INTO OLIVEN STREET, PROCEED INTO GEORGE STREET, TURN LEFT INTO MIMETIET STREET, PROCEED AND ENTER AGAAT ROAD ENNERDALE TAXI RANK, DROP OFF AND LOAD.

RETURN USING SAME ROUTE

7.1.1.7. KLIPTOWN STATION TAXI RANK (Origin), KLIPTOWN INDUSTRY TAXI RANK (Destination) -GPOCJ(JSSTA)4006(10021K10021L00056762)FROM KLIPTOWN STATION TAXI RANK, LOAD, PROCEED INTO STOCKWELL AVENUE, TURN LEFT INTO EAST ROAD, TURN LEFT INTO KIMBERLEY AVENUE, TURN LEFT INTO CAVENDISH ROAD, TURN RIGHT INTO STOCKWELL AVENUE, DROP OFF AND LOAD, RETURN BACK USING SAME ROUTE

7.1.1.8. KLIPSPRUIT WEST SHOPPING CENTER TAXI RANK (Origin), JOHANNESBURG/ NATURENA / DOORNFONTEIN/ SOUTHGATE (Destination) - GPOCJ(JSSTA)4007(10021M10021N00056763)FROM KLIPSPRUIT WEST SHOPPING CENTER TAXI RANK, LOAD, PROCEED INTO ST. ETIENNE STREET, TURN LEFT INTO KLIPSPRUIT VALLEY ROAD, PROCEED INTO MAIN ROAD, PROCEED INTO HOOF ROAD, PROCEED INTO JAN DE NECKER DRIVE, TURN RIGHT INTO ROAD FROM VEREENIGING, TURN RIGHT INTO UNKNOWN STREET, PROCEED INTO HEFER STREET, TURN LEFT INTO NICOL AVENUE, TURN RIGHT INTO HEFER STREET, TURN LEFT INTO MALTER STREET, TURN RIGHT INTO JAN DE NECKER AVENUE, TURN LEFT INTO FLORA STREET, TURN RIGHT INTO MAIN ROAD, PROCEED INTO RIFLE RANGE ROAD, TURN LEFT INTO SHAKESPEARE AVENUE, TURN RIGHT INTO ALWEN WEST ROAD, PROCEED INTO DORADO ROAD, TURN RIGHT INTO NORTHERN PARKWAY ROAD, PROCEED INTO ALAMEIN ROAD, TURN LEFT INTO LANDSBOROUGH STREET, TURN RIGHT INTO BOOYSENS ROAD, PROCEED INTO SUAER STREET, PROCEED AND ENTER JOHANNESBURG METRO MALL TAXI RANK, DROP OFF AND LOAD.

RETURN USING SAME ROUTE

7.1.1.9. KLIPSPRUIT WEST SHOPPING CENTER TAXI RANK (Origin), JOHANNESBURG METRO MALL TAXI RANK (Destination) - GPOCJ(JSSTA)4007.A1(10021M1001RW00056764)FROM KLIPSPRUIT WEST SHOPPING CENTER TAXI RANK, LOAD, PROCEED INTO ST. ETIENNE STREET, TURN LEFT INTO KLIPSPRUIT VALLEY ROAD, TURN LEFT INTO FUSCIA ROAD, TURN RIGHT INTO BRIDGE ROAD, TURN LEFT INTO MAIN ROAD, TURN RIGHT INTO UNION AVENUE, PROCEED AND TURN LEFT INTO GOLDEN HIGHWAY, PROCEED AND JOIN N1 NORTH, PROCEED AND JOIN N12 EAST, PROCEED AND JOIN M1 NORTH, PROCEED AND TURN LEFT INTO SAUER STREET, PROCEED AND ENTER JOHANNESBURG METRO MALL TAXI RANK, DROP OFF AND LOAD.

RETURN USING SAME ROUTE

7.1.1.1 FREEDOM PARK (SHOPRITE) TAXI RANK (Origin), LENASIA TAXI RANK (Destination) -

GPOCJ(JSSTA)4008(10021010021P00056765) FREEDOM PARK SHOPRITE TAXI RANK, LOAD, PROCEED INTO JAN DE NECKER DRIVE, PROCEED INTO HOOF ROAD, TURN LEFT INTO CONCORDE ROAD, PROCEED INTO CAVENDISH ROAD, TURN RIGHT INTO KIMBERLEY AVENUE, TURN RIGHT INTO EAST ROAD, TURN LEFT INTO MAIN ROAD, PROCEED INTO KLIPSPRUIT VALLEY ROAD, TIRN RIGHT INTO NIRVANA DRIVE, TURN LEFT INTO LENASIA DRIVE, TURN LEFT INTO ROSE AVENUE, TURN RIGHT INTO ELAND STREET, TURN LEFT INTO ANEMONE AVENUE, PROCEED AND ENTER LENASIA TAXI RANK. (CNR ANEMONE AVENUE AND GEMSBOK STREET)

RETURN USING SAME ROUTE

7.1.1.1 SOUTHGATE MALL TAXI RANK (Origin), JOHANNESBURG DOORNFONTEIN TAXI RANK/ BRAAMFONTEIN/ COMMISSIONER STREET TAXI RANK (Destination) - GPOCJ(JSSTA)4009(1001YK10021T00056766)FROM SOUTHGATE MALL TAXI RANK, LOAD, TURN RIGHT INTO RIFLE RANGE ROAD, TURN LEFT INTO SHAKESPEARE AV EVENUE, TURN RIGHT INTO ALWEN WEST ROAD, PROCEED INTO DORADO AVENUE, TURN RIGHT INTO NORTHERN PARK WAY, PROCEED INTO ALAMEIN ROAD, TURN LEFT INTO LANDSBOROUGH STREET, TURN RIGHT INTO BOOYSENS ROAD, PROCEED INTO SAUER STREET, TURN RIGHT INTO BOOYSENS ROAD, PROCEED INTO SAUER STREET, TURN RIGHT INTO BOOYSENS ROAD, PROCEED INTO ROCKY STREET, PROCEED INTO BREE STREET, TURN LEFT INTO END STREET, TURN RIGHT INTO ROCKY STREET, PROCEED INTO ERROR STREET, TURN RIGHT INTO STAIB STREET, PROCEED AND ENTER DOORNFONTEIN TAXI RANK, (CNR STAIB STREET AND ANGLE STREET), DROP OFF AND LOAD.

RETURN USING SAME ROUTE

7.1.1.1 ZAKARIA PARK TAXI RANK (Origin), JOHANNESBURG METRO MALL TAXI RANK (Destination) -GPOCJ(JSSTA)4010(10021U1001RW00056767)FROM ZAKARIA PARK TAXI RANK, LOAD, PROCEED INTO TUMERIC AVENUE, PROCEED INTO CHILLE STREET, TURN RIGHT INTO GOLDEN HIGHWAY, TURN RIGHT INTO JAN DE NECKER DRIVE, PROCEED INTO OLD VEREENIGING ROAD, TURN RIGHT INTO GOLDEN HIGHWAY, TURN RIGHT INTO COLUMBINE AVENUE, TURN LEFT INTO M1 NORTH, PROCEED AND TURN LEFT INTO BOOYSENS ROAD, PROCEED INTO SAUER STREET, PROCEED AND ENTER JOHANNESBURG METRO MALL TAXI RANK, DROP OFF AND LOAD

RETURN USING SAME ROUTE

7.1.1.1 FREEDOM PARK TAXI RANK (Origin), ORANGE FARM BLUE TAXI RANK (Destination) -GPOCJ(JSSTA)4011(10021V10021H00056768)FREEDOM PARK SHOPRITE TAXI RANK, LOAD, PROCEED INTO JAN DE NECKER DRIVE, PROCEED INTO HOOF ROAD, TURN LEFT INTO CONCORDE ROAD, PROCEED INTO CAVENDISH ROAD, PROCEED AND TURN RIGHT INTO GOLDEN HIGHWAY, TURN LEFT INTO UNKNOWN

STREET, PROCEED AND ENTER ORANGE FARM BLUE TAXI RANK. DROP OFF AND LOAD

RETURN ROUTE

FROM ORANGE FARM BLUE TAXI RANK, LOAD, TURN RIGHT INTO UNKNOWN STREET, TURN RIGHT INTO GOLDEN HIGHWAY, TURN LEFT INTO UNKNOWN ROAD, PROCEED INTO CAVENDISH ROAD, PROCEED AND TURN RIGHT INTO HOOF ROAD, PROCEED INTO JAN DE NECKER DRIVE, PROCEED AND ENTER FREEDOM PARK TAXI RANK, DROP OFF AND LOAD.

7.1.1.1 KLIPTOWN POST OFFICE WALTER SISULU SQUARE TAXI RANK / ELDORADO PARK (Origin), FREEDOM PARK KLIPTOWN TAXI RANK / NATURENA (Destination) - GPOCJ(JSSTA)4012(10021W10021X00056769)FROM KLIPTOWN WALTER SISULU SQUARE TAXI RANK, LOAD, PROCEED INTO UNION AVENUE, TURN RIGHT INTO MILNERTON STREET, TURN LEFT INTO MAPELABERG ROAD, TURN LEFT INTO WITTERBERG AVENUE, TURN RIGHT INTO UNION AVENUE, TURN LEFT INTO GOLDEN HIGHWAY, TURN LEFT INTO JAN DE NECKER DRIVE, TURN LEFT INTO PARKWAY DRIVE, PROCEED INTO CONVENYOR ROAD, TURN RIGHT INTO FURNACE STREET, TURN RIGHT INTO FOUNDRY STREET, TURN RIGHT INTO FURNACE STREET, TURN RIGHT INTO FOUNDRY STREET, TURN RIGHT INTO FOUNDRY STREET, TURN RIGHT INTO FOUNDRY DRIVE, TURN LEFT INTO PARKWAY DRIVE, PROCEED INTO CONVERVOR ROAD, PROCEED INTO FUSIE STREET, TURN RIGHT INTO FOUNDRY STREET, TURN RIGHT INTO AAMBEELD STREET, TURN RIGHT INTO FOUNDRY STREET, TURN RIGHT INTO AAMBEELD STREET, TURN RIGHT INTO FOUNDRY STREET, TURN RIGHT INTO FOUNDRY DRIVE, TURN RIGHT INTO FOUNDRY STREET, TURN RIGHT INTO AAMBEELD STREET, TURN RIGHT INTO CONVERYOR ROAD, PROCEED INTO CONCORDE ROAD, PROCEED INTO CAVENDISH ROAD, TURN RIGHT INTO KIMBERLEY AVENUE, TURN RIGHT INTO CONCORDE ROAD, PROCEED INTO CAVENDISH ROAD, PROCEED INTO KIMBERLEY AVENUE, TURN RIGHT INTO EAST ROAD, PROCEED INTO BOUNDARY ROAD, PROCEED AND ENTER FREEDOM PARK KLIPTOWN TAXI RANK, DROP OFF AND LOAD.

RETURN USING SAME ROUTE

7.1.1.1 SLOVO PARK TAXI RANK / ELDORADO PARK (Origin), JOHANNESBURG METRO MALL TAXI RANK / BRAAMFONTEIN (Destination) - GPCOJ(JSSTA)4013(10021Y10021Z00056770)FROM SLOVO PARK TAXI RANK, LOAD, PROCEED INTO STOCKWELL AVENUE, TURN LEFT INTO CONCORDE TURN RIGHT INTO HOOF ROAD, GOLDEN HIGHWAY, PROCEED AND JOIN M1 NORTH, PROCEED AND TURN LEFT INTO BOOYSENS ROAD, PROCEED STRAIGHT INTO SAUER STREET, PROCEED AND ENTER JOHANNESBURG METRO MALL TAXI RANK, DROP OFF AND LOAD

RETURN ROUTE

FROM JOHANNESBURG METRO MALL TAXI RANK, LOAD, PROCEED AND TURN RIGHT INTO PIM STREET, TURN RIGHT INTO SIMMONDS STREET, TURN RIGHT INTO ANDERSON STREET, TURN LEFT INTO SAUER STREET, PROCEED INTO BOOYSENS ROAD, PROCEED INTO KIMBERLEY ROAD, PROCEED INTO M1 NORTH, PROCEED INTO GOLDEN HIGHWAY, TURN RIGHT INTO HOOF ROAD, TURN LEFT INTO CONCORDE ROAD, TURN RIGHT INTO STOCKWELL AVENUE, PROCEED AND ENTER SLOVO PARK TAXI RANK, DROP OFF AND LOAD.

7.1.1.1 KLIPTOWN TAXI RANK / ELDORADO PARK (Origin), TO NASREC FNB SOCCER STADIUM/ ORMONDE VIEW / AEROTON (Destination) - GPCOJ(JSSTA)4014(10022010022100056771)FROM KLIPTOWN/ ELDORADO PARK TAXI RANK, LOAD, PROCEED ON TO UNION ROAD. TURN LEFT INTO THE GOLDEN HIGHWAY AND PROCEED ON THE R553 JOINING ADCOCK INGHAM AND TURN RIGHT JOINING NASREC ROAD. PROCEED LEFT DOWN NASREC ROAD PASSING THE EXIBITION CENTRE AND TURN LEFT INTO NASREC.

RETURN ON SAME ROUTE

7.1.1.1 KLIPTOWN TAXI RANK / ELDORADO PARK (Origin), TO EDGARDALE TAXI RANK (Destination) -GPCOJ(JSSTA)4015(10022010022200056772)PROCEED ON THE N1 NORTH TAKE ROODEPOORT TURN OFF LEFT AND JOINS IN TO MAIN REEF ROAD TURN INTO PRESS STREET JOIN UP WITH LOKOMOTIVE STREET TURN LEFT FROM LOKOMOTIVE STREET TURN LEFT INTO HOOP STREET LEADING UP TO EDGARDALE.

RETURN ON SAME ROUTE.

7.1.1.1 KLIPTOWN TAXI RANK / ELDORADO PARK (Origin), TO VLAKFONTEIN TAXI RANK (Destination) -GPCOJ(JSSTA)4016(10022010022300056773)FROM KLIPTOWN TAXI RANK PROCEED TO UNION ROAD AT KLIPTOWN POST OFFICE. AT POST OFFICE TURN RIGHT INTO BOUNDRY ROAD PROCEED DOWN TO NANCEFIELD INDUSTRIAL AREA JOINING THE GOLDEN HIGHWAY. AT GOLDEN HIGHWAY TURN RIGHT AND PROCEED TO EIKENHOF FOURWAY STOP. AT FOURWAY STOP AT EIKENHOF PROCEED ON THE GOLDEN HIGHWAY UP TO ZACHARIA PARK. AT ZACHARIA PARK FILLING STATION (CALTEX) TURN LEFT OFF THE GOLDEN HIGHWAY ONTO TUMARIC DRIVE. DRIVE STRAIGHT AND TURN RIGHT ONTO CLOVE DRIVE PROCEED STRAIGHT AND TURN RIGHT IN BORAGE STREET. DRIVES ALONG THE ROAD UNTIL BY THE T-JUNCTION TURN LEFT INTO VLAKFONTEIN. NEXT TO JUNCTION TURN LEFT INTO THE NEXT INTERSECTION AT THE TERMINAL.

RETURN TRIP THE SAME

- 7.1.1.1 KLIPSPRUIT WEST TAXI RANK (Origin), BRAAMFONTEIN INFORMAL TAXI RANK (Destination) -GPCOJ(JSSTA)4017(10022410022500056774)FROM KLIPSPRUIT WEST SHOPPING CENTER TAXI RANK, LOAD, PROCEED INTO ST.ETTIENNE STREET, TURN LEFT INTO KLIPSPRUIT VALLEY ROAD, PROCEED INTO MAIN ROAD, PROCEED INTO HOOF ROAD, PROCEED INTO JAN DE NECKER DRIVE, TURN RIGHT INTO ROAD FROM VEREENIGING, TURN RIGHT INTO UNKNOWN STREET, PROCEED INTO HEFER STREET, TURN LEFT INTO NICOL AVENUE, TURN RIGHT INTO HEFER STREET, TURN LEFT INOT MALTA STREET, TURN RIGHT INTO JAN DER NECKER AVENUE, TURN LEFT INTO FLORA STREET, TURN RIGHT INTO ALWEN WEST STREET, PROCEED INTO DORADO, TURN LEFT INTO SHAKESPEARE AVENUE, TURN RIGHT INTO ALWEN WEST STREET, PROCEED INTO DORADO ROAD, TURN RIGHT INTO NORTHERN PARKWAY ROAD, PROCEED INTO ALEMIEN ROAD, TURN RIGHT INTO LANDSBROUGH STREET, TURN RIGHT INTO BOOYSENS ROAD, PROCEED INTO SAUER STREET RIGHT INTO BREE STREET – IN BREE STREET TURN RIGHT INTO BE RISSIK STREET, LEFT TO BRAAMFONTEIN AND LEFT INTO DE KORTE UNTIL STATION ROAD, TURNING LEFT AT STATION ROAD AND RIGHT INTO WOLMARANS AND RIGHT ONTO THE M1 SOUTH ON RAMP RETURN TRIP.
- 7.1.1.2 FREEDOM PARK TAXI RANK (Origin), DOORNFONTEIN INFORMAL TAXI RANK (Destination) -GPCOJ(JSSTA)4018(10021V10022600056775)FROM FREEDOM PARK OLD VEREENIN\GING ROAD INTO GOLDEN HIGHWAY PASS (SUNCITY) DIEPLKOOF PRISON VIA MEREDALE MAIN ROAD INTO SOUTHGATE VIA RIFLE RANGE, LEFT INTO SHAKESPEARE, INTO ALWEN WEST PASS WITPOS AND GOLD REEF CITY, SOUTHDALE SHOPPING CENTRE, BOOYSENS ROAD VIA SELBY INTO SAUER STREET, RIGHT INTO BREE STREET, PROCEED TO DOORNFONTEIN.

ALTERNATIVELY FROM BREE STREET, TURN LEFT INTO RISSIK STREET, TURN LEFT INTO DE KORTE STREET, PROCEED TO BRAAMFONTEIN, DROP OFF AND LOAD.

- 7.1.1.2 SOUTHGATE SHOPPING CENTER TAXI RANK (Origin), ELDORADO PARK/ KLIPTOWN TAXI RANK (Destination) -GPCOJ(JSSTA)4019(10022710022800056776)FROM SOUTHGATE VIA NATURENA ONTO MAIN ROAD TO 2 ALTERNATIVE TURNS. STRAIGHT WITH MAIN ROAD OR RIGHT INTO COLUMBINE, LEFT ONTO GOLDEN HIGHWAY, DOWN MAIN ROAD, LEFT AT FLORA STREET, INTO NATURENA, THROUGH TO OLD VEREENIGING ROAD, TO FREEDOM PARK ACROSS GOLDEN HIGHWAY, INTO MAIN ROAD, INTO EXTENSION AND KLIPSPRUIT WEST, GOLDEN HIGHWAY, PAS DEVLAND, TURN RIGHT AT UNION ROAD TO ELDORADO EXTENSION 2, 6, 7, PROCEED TO KLIPTOWN AND KLIPSPRUIT WEST, DROP OFF AND LOAD.
- 7.1.1.2 KLIPSPRUIT WEST TAXI RANK (Origin), SOUTHGATE SHOPPING CENTER TAXI RANK (Destination) -GPCOJ(JSSTA)4020(10022410022700056778)FROM KLIPSPRUIT WEST SHOPPING CENTRE VIA UNION ROAD, ST. ETTIENE STREET VIA FUSCHIA ROAD, INTO BRIDGE STREET VIA KLIPTOWN POST OFFICE, UNION ROAD ONTO GOLDEN HIGHWAY TURN LEFT INTO GOLDEN HIGHWAY, PASS DEVELAND, DIEPKLOOF PRISON, PROCEED TO SOUTHGATE MALL, DROP OFF AND LOAD.
- 7.1.1.2 ELDORADO PARK/ KLIPTOWN TAXI RANK (Origin), JOHANNESBURG / DOORNFONTEIN/ BRAAMFONTEIN (Destination) - GPCOJ(JSSTA)4021(10022810022900056779)FROM EXTENSION 9 KLIPSPRUIT WEST, EXECTRA INTO MAIN ROAD, CROSSING GOLDEN HIGHWAY INTO FREEDOM PARK ALONG OLD VEREENIGING ROAD. RIGHT INTO NATURENA EXTENSION VIA FLORA STREET, STRIAGHT INTO SUNCITY DIEPKLOOF PRISON, INTO MAIN ROAD TO SOUTHGATE SHOPPING CENTRE, INTO RIFLE RANGE ROAD, LEFT INTO SHAKSPEARE VIA WITSPOS, GOLD REEF CITY INTO SOUTHDALE SHOPPING CENTRE, LEFT INTO LANDSBOROUGH STREET, INTO BOOYSENS ROAD, TO SELBY INTO SAUER STREET, RIGHT INTO BREE STREET, PROCEED TO DOORNFONTEIN.

ALTERNATIVELY FROM BREE STREET, TURN LEFT INTO RISSIK STREET, TURN LEFT INTO DE KORTE STREET, PROCEED TO BRAAMFONTEIN, DROP OFF AND LOAD.

7.1.1.2 SOUTHGATE SHOPPING CENTER TAXI RANK (Origin), CORRONATIONVILLE TAXI RANK (Destination) -GPCOJ(JSSTA)4022(10022710022A00056780)EXIT SOUTHGATE ONTO RIFLE RANGE ROAD TURNING RIGHT, PROCEED TURNING LEFT ONTO NASREC ROAD, PROCEED PAST FNB STADIUM, PROCEED STRIGHT UP TO MAIN REEF ROAD, TURN LEFT ON MAIN REEF ROAD, TURN RIGHT AT LINK ROAD, PROCEED TO NEWCLARE ROAD, PROCEEDING ON PRICE STREET, TURN RIGHT INTO FUEL ROAD, TURN RIGHT INTO OUDSHORING STREET AT THE TAXI RANK.

RETURN TRIP THE SAME.

7.1.1.2 BUSHKOPPIES ELDORADO PARK (Origin), JOHANNESBURG BRAAMFONTEIN (Destination) -GPCOJ(JSSTA)4023(10022B10022C00056782)FROM BUSHKOPPIES TAXI RANK ON THE CORNER OF STOCKWELL AND PALMERSTON STREET, PROCEED ON STEVE WEG, THROUGH BUSHKOPPIES ESTATES, TURNING LEFT INTO MALBOROUGH STREET, JOINING CONCORDE ROAD, TURNING RIGHT ONTO CONCORDE ROAD, JOINING MAIN ROAD, TURN RIGHT, PROCEED UP TO GOLDEN HIGHWAY PROCEED AND JOIN N1

NORTH, PROCEED AND JOIN N12 EAST, PROCEED AND JOIN M1 NORTH, PROCEED AND TURN LEFT INTO BOOYSENS ROAD, PROCEED INTO SAUER STREET, PROCEED AND ENTER JOHANNESBURG METRO MALL TAXI RANK, DROP OFF AND LOAD.

7.1.1.2 NATURENA TAXI RANK/ SUNCITY (Origin), DOORNFONTEIN INFORMAL TAXI RANK (Destination) -GPCOJ(JSSTA)4024(10022D10022600056784)FROM NATURENA TAXI RANK, LOAD, TURN RIGHT INTO JAN DE NECKER STREET, RIGHT INTO MAIN RAOD, PROCEED ONTO RIFLE RANGE ROAD, TURN LEFT ONTO SHAKEPEARE ROAD, PROCEED ONTO NORTHERN PARKWAY ROAD PROCEED PASS GOLD REEF CITY , PROCEED ONTO ALEMEIN STREET, TURN LEFT ONTO LANDSBROUGH ROAD, TURN RIGHT ONTO BOOYSENS ROAD, PROCEED ONTO SAUER STREET, TURN RIGHT ONTO BREE STREET UNTIL DOORNFONTEIN TAXI RANK

RETURN TRIP THE SAME

7.1.1.2 VLAKFONTEIN TAXI RANK (Origin), SOUTHGATE MALL TAXI RANK (Destination) -GPCOJ(JSSTA)4025(10020R1001YK00058553)FROM VLAKFONTEIN TAXI RANK, LOAD, TURN RIGHT INTO GOLDEN HIGHWAY, PROCEED AND PASS ELDORADO PARK, DEVLAND, VIKING AND TURN RIGHT INTO COLUMBINE AVENUE, TURN LEFT INTO SOUTHGATE MALL TAXI RANK, DROP OFF AND LOAD.

RETURN USING SAME ROUTE

FROM VLAKFONTEIN TURN RIGHT INTO GOLDEN HIGHWAY, PROCEED INTO JAN DE NECKER, TURN RIGHT INTO HEFER ROAD, PROCEED INTO NATURENA, TURN LEFT INTO MALTA ROAD,TURN RIGHT INTO JAN DE NECKER ROAD, TURN LEFT INTO FLORA STREET, TURN RIGHT INTO MAIN ROAD, TURN RIGHT INTO COLUMBINE ROAD, TURN LEFT INTO SOUTHGATE.

1) AOGPGP0121888 2) JS MODISANE 4612025535087 9	3) P.O BOX 848, RANDFONTEIN, WESTONARIA, 1760 RANDFONTEIN TAXI OWNERS ASSOCIATION
4) LGPGP01109211 Transfer of OL	5) 1 x 15 (Seating)
6)	Gazette Number: GPGWR284(MBT APPLICATIONS) (31 May 2017)
7.1 Dropped List of Doutes	

7.1.) Proposed List of Routes

- 7.1.1.) Minibus taxi-type service
- 7.1.1.1. RANDFONTEIN STATION MAIN TAXI RANK (Origin), RIETVLEI EXT 1 & 2 TAXI RANK (Destination) -GPWRDMRATOA1605(1001G11001G400050237)REITVLEI 1 FROM RANDFONTEIN STATION MAIN TAXI RANK, LOAD, TURN LEFT INTO RAILWAY STREET, TURN RIGHT INTO 9TH STREET, TURN LEFT INTO MAIN REEF ROAD, TURN RIGHT INTO R41 ROAD, PROCEED PASS REITVALLEI EXT 2&3, TURN RIGHT INTO SAN PIPER, PROCEED AND TURN LEFT INTO SWANNEVILL MAIN TAXI RANK, DROP OFF AND LOAD. RETURN USING THE SAME ROUTE. REITVLEI 2
 FROM RANDFONTEIN STATION MAIN TAXI RANK, LOAD TURN LEFT INTO RAILWAY STREET, TURN RIGHT INTO 9TH STREET, TURN LEFT INTO MAIN REEF ROAD, TURN RIGHT INTO RAILWAY STREET, TURN RIGHT INTO 9TH STREET, TURN LEFT INTO MAIN REEF ROAD, TURN RIGHT INTO R41 ROAD, PROCEED AND TURN RIGHT INTO BASHAAD AVENUE, DROP OFF, TURN RIGHT INTO THIRD AVENUE, DROP OFF, PROCEED AND TURN LEFT INTO REITVALEI MAIN TAXI RANK, DROP OFF AND LOAD BACK THE SAME ROUTE.
- 7.1.1.2. MOHLAKENG MAIN TAXI RANK (@ Four Square shopping complex) (Origin), KRUGERSDORP STATION MAIN TAXI RANK (Destination) GPWRDMRATOA1627(1001FZ1001GA10050242)FROM MOHLAKENG FOUR SQUARE MAIN TAXI RANK, LOAD, TURN LEFT INTO RALERATA STREET, PROCEED AND TURN LEFT INTO R559, PROCEED TO FOURWAY STOP, TURN RIGHT INTO R28, PROCEED AND TURN LEFT INTO FIRST STREET, PROCEED TO T-JUNCTION, TURN RIGHT INTO FEDLER STREET, PROCEED INTO RAILWAY STREET, PROCEED TO DELMAS 3-WAY STOP, TURN LEFT INTO R28, PROCEED PASS UNCLE HARRY'S ROADHOUSE, PROCEED PASS ROBENSON STATION, PROCEED MILLSIDE STATION, DROP OFF AND LOAD, PROCEED TO WESTRAND MINE, DROP OFF AND LOAD, TURN LEFT INTO MONUMENT STREET, PROCEED AND TURN LEFT INTO STATION STREET, DROP OFF AND LOAD, PROCEED AND TURN LEFT INTO STATION MAIN TAXI RANK, PROCEED AND TURN LEFT INTO MARKET STREET, PROCEED AND TURN LEFT INTO COMMISSIONER STREET, PROCEED TO ACKERMANS STORE DROP OFF, PROCEED AND TURN LEFT INTO MONUMENT STREET, PROCEED TO ACKERMANS STORE DROP OFF, PROCEED AND TURN LEFT INTO MONUMENT STREET, PROCEED TO KRUGERSDORP STATION MAIN TAXI RANK, DROP OFF AND LOAD.

RETURN ON SAME ROUTE

7.1.1.3. MOHLAKENG MAIN TAXI RANK (@ Four Square shopping complex) (Origin), GREENHILLS/ RANDGATE MAIN TAXI

RANK (Destination) - GPWRDMRATOA1624(1001FZ1001G900050244)FROM MOHLAKENG MAIN TAXI RANK AT FOURSQUARE SHOPPING MALL, LOAD, TURN LEFT INTO RALERATA STREET, PROCEED AND EXIT MOHLAKENG TOWNSHIP, TURN LEFT INTO R559, PROCEED AND TURN LEFT INTO R28 PROCEED AND JOIN MAIN REEF ROAD, PROCEED AND PASS RANDFONTEIN TOWN, PROCEED TO CENTRAL SHOPPING COMPLEX, DROP OFF AND LOAD, PROCEED TO DELMAS MILLING COMPNY, DROP OFF AND LOAD, TURN LEFT INTO CEMETARY ROAD, PROCEED AND TURN RIGHT INTO NOORD STREET, PROCEED OVER THE BRIDGE, PASS HOMESTEAD AVENUE, PROCEED AND TURN RIGHT INTO GREENHILL AVENUE, DROP OFF AND LOAD, PROCEED TO GREENHILLS MAIN TAXI RANK, DROP OFF AND LOAD, PROCEED AND TURN RIGHT INTO STEGMAN STREET, DROP OFF AND LOAD, PROCEED AND TURN LEFT INTO UNIE STREET, PROCEED TO RANGRATE SPAR, DROP OFF AND LOAD, TURN LEFT INTO LAZAAR STREET, PROCEED INTO 6TH STREET, TURN RIGHT INTO TUBBS STREET, PROCEED AND TURN RIGHT INTO RIGHT FEDLER STREET, TURN LEFT INTO RANDFONTEIN STATION MAIN TAXI RANK. RETURN BACK USING SAME ROUTE

7.1.1.4. MOHLAKENG MAIN TAXI RANK (@ Four Square shopping complex) (Origin), RANDFONTEIN STATION MAIN TAXI RANK (VIA AUREUS INDUSTRIAL AREA) (Destination) - GPWRDMRATOA1623(1001FZ1001GB00050245)FROM MOHLAKENG MAIN TAXI RANK AT FOUR SQUARE SHOPPING MALL, LOAD, TURN LEFT INTO RALERATA STREET, PROCEED PAST MUNICIPALITY OFFICES, PROCEED EXITING MOHLAKENG LOCATION, TURN LEFT INTO R559, PROCEED AND CROSS R28 FOURWAY-STOP, PROCEED TURN LEFT INTO DODGE STREET, PROCEED TURN LEFT INTO STEYER STREET, PROCEED TO AUREUS, PROCEED TO PANELBEATERS, DROP OFF AND LOAD, PROCEED INTO FEDLER STREET, DROP OFF AND LOAD, PROCEED TURN LEFT INTO THE RANDFONTEIN STATION MAIN TAXI RANK, DROP OFF AND LOAD

ALTERNATIVELY: FROM R559; PROCEED WITH R559 PASS DODGE STREET AND TURN RIGHT INTO BUSSING STREET DROP OFF AND LOAD, PROCEED TO AUREUS, PROCEED AND TURN RIGHT INTO MERCEDES STREET, PROCEED TURN LEFT INTO FEDLER, PROCEED AND TURN LEFT INTO RANDFONTEIN MAIN TAXI RANK, DROP OFF AND LOAD.BACK THE SAME ROUTE

- 7.1.1.5. MOHLAKENG MAIN TAXI RANK (@ Four Square shopping complex) (Origin), COOKE 1,2 & 3 MINE MINI TAXI RANK (Destination) - GPWRDMRATOA1622(1001FZ1001G800050248)FROM MOHLAKENG MAIN TAXI RANK AT FOURSQUARE SHOPPING MALL, LOAD, TURN RIGHT INTO RALERATA STREET, PROCEED PASS MUNICIPALITY OFFICES, PROCEED EXITING MOHLAKENG TOWNSHIP, TURN RIGHT INTO ZUURBEKOM ROAD, PROCEED PASS TOEKOMSRUS, PROCEED PASS MOHLAKENG EXTENSION SEVEN, PROCEED TURN RIGHT INTO COOKE 1 MINI TAXI RANK, DROP OFF AND LOAD, AND TURN BACK TO ZUURBEKOM ROAD, TURN RIGHT INTO ZUURBEKOM ROAD, PROCEED TURN RIGHT INTO R28 (WESTONARIA ROAD), PROCEED AND TURN LEFT INTO COOKE 2 MINI TAXI RANK, DROP OFF AND LOAD, PROCEED TO COOKE 3 MINI TAXI RANK, DROP OFF AND LOAD.BACK SAME ROUTE.
- 7.1.1.6. MOHLAKENG MINI TAXI RANK (Origin), LERATONG HOSPITAL MAIN TAXI RANK (Destination) -GPWRDMRATOA1603(1001G31001FB10050249)FROM MOHLAKENG MINI RANK AT RALERATA STREET, LOAD, PROCEED TO RALERATA STREET, TURN LEFT INTO R559 AND AT 4-WAY STOP TURN RIGHT INTO R28, PROCEED TO MAIN REEF ROAD, TURN RIGHT INTO LISTER STREET, DROP OFF AND LOAD AT SIR ALBERT HOSPITAL, PROCEED TO BHONGWENI VILLAGE, DROP OFF AND LOAD, PROCEED AND TURN RIGHT INTO OLD MAIN REEF ROAD, PROCEED TO AZAADVILLE, DROP OFF AND LOAD, PROCEED PASS POWER STATION, DROP OFF AND LOAD AT KAGISO MALL, PROCEED, PROCEED UNTILL T-JUNCTION, TURN RIGHT INTO GEBA ROAD, PROCEED TO THE ROBOTS, DROP OFF AND LOAD, TURN LEFT INTO MAIN REEF ROAD. PROCEED AND TURN LEFT INTO ADCOCK ROAD, PROCEED AND TURN LEFT INTO LERATONG HOSPITAL MAIN TAXI RANK, DROP OFF AND LOAD.

AND BACK THE SAME ROUTE

ALTERNATIVELY FROM MAIN REEF ROAD, PROCEED PASS LISTER STREET, PROCEED AND TURN RIGHT INTO OLD MAIN REEF ROAD AT UNCLE HARRY'S, PROCEED TO AZAADVILLE, DROP OFF AND LOAD, PROCEED PASS POWER STATION, DROP OFF AND LOAD AT KAGISO MALL, PROCEED, PROCEED UNTILL T-JUNCTION, TURN RIGHT INTO GEBA ROAD, PROCEED TO THE ROBOTS, DROP OFF AND LOAD, TURN LEFT INTO MAIN REEF ROAD. PROCEED AND TURN LEFT INTO ADCOCK ROAD, PROCEED AND TURN LEFT INTO LERATONG HOSPITAL MAIN TAXI RANK, DROP OFF AND LOAD. AND BACK THE SAME ROUTE

AFTER 8:30 AM: DEPARTURE COMMENSES FROM RANDFONTEIN STATION MAIN TAXI RANK AS FOLLOWS: TURN LEFT INTO RAILWAY STREET, PROCEED AND TURN LEFT INTO MAIN REEF ROAD. PROCEED AND TURN RIGHT INTO OLD MAIN REEF, PROCEED TO AZAADVILLE, DROP OFF AND LOAD, PROCEED PASS POWER STATION, DROP OFF AND LOAD AT KAGISO MALL, PROCEED, PROCEED UNTILL T-JUNCTION, TURN RIGHT INTO GEBA ROAD, PROCEED TO THE ROBOTS, DROP OFF AND LOAD, TURN LEFT INTO MAIN REEF ROAD. PROCEED AND TURN LEFT INTO ADCOCK ROAD, PROCEED AND TURN LEFT INTO LERATONG HOSPITAL MAIN TAXI RANK, DROP OFF AND LOAD AND BACK THE SAME ROUTE

- 7.1.1.7. RANDFONTEIN STATION MAIN TAXI RANK (Origin), KRUGERSDORP STATION MAIN TAXI RANK (Destination) -GPWRDMRATOA1619(1001G11001GA10050250)FROM RANDFONTEIN STATION MAIN TAXI RANK, LOAD, TURN LEFT INTO RAILWAY STREET, PROCEED TO DELMAS 3-WAY STOP, TURN LEFT INTO R28 PASS UNCLE HARRY'S ROADHOUSE, DROP OFF AND LOAD, PROCEED TO ROBENSON STATION, DROP OFF AND LOAD, PROCEED TO MILLSIDE, DROP OFF AND LOAD, PROCEED TO WESTRAND MINE, DROP OFF AND LOAD, PROCEED AND TURN LEFT INTO MONUMENT STREET, PROCEED AND TURN RIGHT INTO STATION STREET, PROCEED TO KRUGERSDORP STATION RANK, PROCEED AND TURN LEFT INTO MARKET STREET, DROP OFF, PROCEED AND TURN LEFT INTO COMMISSIONER, PROCEED TO ACKERMANS STORE, DROP OFF, PROCEED AND TURN LEFT INTO MONUMENT STREET, PROCEED TO ACKERMANS STORE, DROP OFF, PROCEED AND TURN LEFT INTO MONUMENT STREET, PROCEED TO ACKERMANS STORE, DROP OFF, PROCEED AND TURN LEFT INTO MONUMENT STREET, PROCEED AND ENTER THE KRUGERSDORP STATION MAIN TAXI RANK, DROP OFF AND LOAD. BACK THE SAME ROUTE
- 7.1.1.8. RANDFONTEIN STATION MAIN TAXI RANK (Origin), WESTGATE SHOPPING MALL MAIN TAXI RANK (Destination) -GPWRDMRATOA1602(1001G11001GC10050251)FROM RANDFONTEIN STATION MAIN TAXI RANK, LOAD, TURN LEFT INTO RAILWAY STREET, TURN LEFT INTO MAIN REEF ROAD R28 AND PROCEED UNTIL ROBOTS, PROCEED AND JOIN WINDSOR ROAD, PROCEED AND TURN RIGHT INTO MAIN REEF ROAD TO ROODEPOORT, TURN LEFT INTO WILGESPRUIT ROAD, TURN RIGHT INTO WESTGATE SHOPPING COMPLEX AND TURN RIGHT AGAIN INTO THE WESTGATE MALL MAIN TAXI RANK, DROP OFF AND LOAD.RETURN USING SAME ROUTE
- 7.1.1.9. RANDFONTEIN STATION MAIN TAXI RANK (Origin), FINSBURY TEMPORARY ALLOCATED TAXI RANK (Destination) - GPWRDMRATOA1612(1001G11001G700050253)FROM RANDFONTEIN STATION MAIN TAXI RANK, LOAD, TURN RIGHT INTO STATION STREET, PROCEED AND TURN LEFT INTO 2ND STREET, PROCEED AND TURN RIGHT INTO FEDLER STREET, PROCEED AND TURN RIGHT INTO MERCEDES ROAD, PROCEED AND TURN RIGHT INTO R559, PROCEED UNTIL FOURWAY-STOP, TURN RIGHT KOPER STREET, TURN LEFT INTO AMATOLA STREET, DROP OFF AND LOAD, PROCEED AND TURN RIGHT INTO BLOUBERG STREET, DROP OFF AND LOAD, PROCEED AND TURN LEFT INTO HEXRIVIER, DROP OFF AND LOAD, PROCEED AND TURN RIGHT INTO DRAKENSBURG STREET, DROP OFF AND LOAD, PROCEED TO MARK STREET PASS FINSBURY TAXI RANK, DROP OFF AND LOAD, PROCEED AND TURN RIGHT INTO PEACEHEAVEN TAXI RANK, DROP OFF AND LOAD, TURN RIGHT AND JOIN MARK STREET, PROCEED AND TURN RIGHT INTO STATION STREET, DROP OFF AND LOAD, PROCEED AND TURN LEFT INTO R559, PROCEED PASS HIGHWAY SPAR, DROP OFF AND LOAD, PROCEED TO VLEIKOP, DROP OFF AND LOAD, PROCEED UNTILL MARTINS FUNERAL PARLOUR. RETURN BACK THE SAME ROUTE, THROUGH FINSBURY TEMPORARY ALLOCATED TAXI RANK AND BACK TO RANDFONTEIN STATION MAIN TAXI RANK.
- 7.1.1.1 RANDFONTEIN STATION MAIN TAXI RANK (Origin), WESTONARIA MAIN TAXI RANK (DAVIES STREET) (Destination) - GPWRDMRATOA1618(1001G11000VO10050255)FROM RANDFONTEIN STATION MAIN TAXI RANK, LOAD, TURN RIGHT INTO STATION STREET, PROCEED AND TURN LEFT INTO SUTHERLAND STREET, PROCEED AND TURN RIGHT INTO MAIN REEF ROAD PROCEED EXITING RANDFONTEIN TOWN, PROCEED PASS MOHLAKENG, PROCEED PASS DONALDSON DAM, PROCEED PASS BEKKERSDAL ROAD, PROCEED AND TURN RIGHT INTO EDWARD STREET, DROP OFF, PROCEED TO FOURWAY STOP, DROP OFF, PROCEED PASS FOURWAY STOP, PROCEED INTO EDWARD STREET AND ENTER WESTONARIA MAIN TAXI RANK, DROP OFF AND LOAD.

RETURN ROUTE:

TURN RIGHT INTO FORBES STREET, TURN LEFT INTO BOTHA STREET, TURN RIGHT INTO EDWARDS, AND PROCEED ON SAME ROUTE AS ON FORWARD TRIP FROM HERE ONWARDS.

- 7.1.1.1 RANDFONTEIN MAIN TAXI RANK (Origin), LENASIA MAIN TAXI RANK (JOHANNESBURG) (Destination) -GPWRDMRATOA1606(1001G51001FY10050256)FROM RANDFONTEIN STATION MAIN TAXI RANK, LOAD, TURN RIGHT INTO STATION STREET, TURN LEFT INTO SUTHERLAND STREET, PROCEED AND TURN RIGHT INTO R28, PROCEED AND TURN LEFT INTO R559, PROCEED AND TURN RIGHT INTO R558, PROCEED AND TURN LEFT INTO LENASIA ROAD, PROCEED AND CROSS RAILWAY LINE, PROCEED AND TURN RIGHT INTO LENASIA DRIVE, DROP OFF, PROCEED AND TURN LEFT INTO ROSE AVENUE, DROP OFF, TURN LEFT INTO LENASIA MAIN TAXI RANK. DROP OFF AND LOAD.RETURN SAME ROUTE
- 7.1.1.1 RANDFONTEIN STATION MAIN TAXI RANK (Origin), VEREENIGING MAIN TAXI RANK (Destination) -GPWRDMRATOA1611(1001G11001GD10050257)FROM RANDFONTEIN STATION MAIN TAXI RANK, LOAD, TURN RIGHT INTO STATION STREET, TURN LEFT INTO SUTHERLAND STREET, PROCEED AND TURN RIGHT INTO R28, PROCEED PASS MOHLAKENG TOWNSHIP, PROCEED PASS WESTONARIA, PROCEED PASS POORTJIE, PROCEED UNTIL T-JUNCTION, TURN RIGHT INTO GOLDEN HIGHWAY, TURN LEFT INTO MOSHOESHOE STREET IMMEDIATELY TURN RIGHT INTO ADAM ROAD, DROP OFF AND LOAD, PROCEED STRAIGHT TO SEBOKENG ZONE 14, DROP OFF AND LOAD, PROCEED TO VEREENIGING MAIN TAXI RANK ON BASE 24, DROP OFF AND LOAD.RETURN BACK WITH SAME ROUTE.
- 7.1.1.1 RANDFONTEIN STATION MAIN TAXI RANK (Origin), BRANDVLEI MINI TEMPORARY ALLOCATED TAXI RANK

(Destination) - GPWRDMRATOA1609(1001G11001G600050258)FROM RANDFONTEIN STATION MAIN TAXI RANK, LOAD, TURN RIGHT INTO STATION STREET, TURN LEFT INTO SUTHERLAND STREET, PROCEED TURN LEFT INTO POLLOCK STREET, PROCEED INTO 6TH STREET, PROCEED, TURN RIGHT INTO UNIE STREET IN RANDGATE, DROP OFF AND LOAD, PROCEED TURN LEFT INTO STEGMAN, PROCEED TURN RIGHT INTO BOTHA, PROCEED JOIN R41 PAST MASTER SHOPPING COMPLEX, DROP OFF AND LOAD, PROCEED PAST SUNGATE, DROP OFF AND LOAD, PROCEED PAST ELANDSVLEI DROP OFF AND LOAD, PROCEED PAST RIDGE DROP OFF AND LOAD, PROCEED UP TO FOURWAY STOP, PROCEED PASS BRADVLEI TEMPORARY ALLOCATED TAXI RANK AND TURN LEFT INTO N14, DROP OFF AND LOAD, PROCEED TURN LEFT TO VOLSTRUISE R41, PROCEED PAST BOTHA FARM DROP OFF AND LOAD, RETURN TO BRANVLEI TEMPORARY ALLOCATED TAXI RANK, DROP OFF AND LOAD AND BACK SAME ROUTE TO RANDFONTEIN STATION MAIN TAXI RANK

- 7.1.1.1 RANDFONTEIN STATION MAIN TAXI RANK (Origin), CARLETONVILLE MAIN TAXI RANK (Destination) -GPWRDMRATOA1613(1001G110000M10050259)FROM RANDFONTEIN STATION MAIN TAXI RANK, LOAD, TURN RIGHT INTO STATION STREET, TURN LEFT INTO SUTHERLAND STREET, TURN RIGHT INTO FEDLER, PROCEED AND TURN RIGHT INTO MERCEDES ROAD, PROCEED AND TURN RIGHT INTO R559, PROCEED PASS FINSBURY, PROCEED PASS HIGHWAY SPAR, PROCEED PASS VLEIKOP, PROCEED AND TURN RIGHT INTO R501, PROCEED PASS BLYBANK, PROCEED AND JOIN RAILWAY STREET, PROCEED AND TURN LEFT INTO ANNAN ROAD, PROCEED AND TURN RIGHT AT FOURWAY STOP INTO ONYX DRIVE, TURN LEFT INTO CARLTONVILLE MAIN TAXI RANK, DROP OFF AND LOAD.RETURN USING SAME ROUTE
- 7.1.1.1 RANDFONTEIN STATION MAIN TAXI RANK (Origin), BARAGWANATH MAIN TAXI RANK (JOHANNESBURG) (Destination) - GPWRDMRATOA1620(1001G11001GE10050260)FROM RANDFONTEIN STATION MAIN TAXI RANK, LOAD, TURN RIGHT INTO STATION STREET, TURN LEFT INTO SUTHERLAND, PROCEED AND TURN RIGHT INTO R28, PROCEED AND TURN LEFT INTO R559, PROCEED AND TURN LEFT INTO ROODEPOORT ROAD, PROCEED UNTIL T-JUNCTION, TURN RIGHT INTO R558, PROCEED TO PROTEA GLEN, DROP OFF, PROCEED AND TURN LEFT INTO REDCURREN STREET, DROP OFF, PROCEED INTO NDABA ROAD, PROCEED TO T-JUNCTION, DROP OFF, TURN LEFT INTO OLD POSCHEFSTROOM ROAD, PROCEED AND TURN LEFT INTO BARAGWANATH MAIN TAXI RANK, DROP OFF AND LOAD.

RETURN BACK USING SAME ROUTE.

7.1.1.1 RANDFONTEIN STATION MAIN TAXI RANK (Origin), PARK CITY MAIN TAXI RANK (Johannesburg) (Destination) -GPWRDMRATOA1604(1001G11000Z710050239)DEPARTURE FROM RANDFONTEIN STATION MAIN TAXI RANK, LOAD, TURN LEFT INTO RAILWAY STREET, PROCEED AND TURN RIGHT INTO NINETH STREET PROCEED AND TURN LEFT INTO R28 (MAIN REEF ROAD) UP TO THE ROBOTS, TURN RIGHT INTO R41, PROCEED AND PASS RIETVALLEI, PROCEED PASS LERATONG FOUR-WAY STOP, PROCEED PASS WITPOORTJIE, PROCEED PASS ROODEPOORT, PROCEED PASS ROBERTVILLE DROP OFF, PROCEED HIGHGATE DROP OFF, PROCEED PASS CRISIS STATION DROP OFF, PROCEED PASS LANGLAAGTE STATION, PROCEED PASS FORDSBURG, DROP OFF, PROCEED INTO MARKET STREET, PROCEED PASS WEST STREET DROP OFF, PROCEED PASS SOUR STREET, PROCEED PASS TO LOVEDAY STREET DROP OFF, PROCEED TO RISSIK STREET, DROP OFF, PROCEED TO KERK STREET DROP OFF, PROCEED AND TURN RIGHT INTO DE VILILERS, TURN LEFT INTO WANDERERS MAIN TAXI RANK, DROP OFF AND LOAD.

RETURN FROM PARK CITY TAXI RANK, TURN LEFT INTO WANDERERS STREET LEFT INTO WOLMARANS, PROCEED AND JOIN SMITH STREET, PROCEED AND JOIN M2 WEST, PROCEED TO MAIN REEF ROAD IN ROODEPOORT, PROCEED TO R41 UP TO RANDFONTEIN MAIN REEF ROAD, TURN LEFT INTO R28, TURN RIGHT INTO 8TH STREET TURN LEFT INTO RAILWAY STREET, TURN RIGHT INTO RANDFONTEIN MAIN TAXI RANK.

7.1.1.1 MOHLAKENG MAIN TAXI RANK (@ Four Square shopping complex) (Origin), RANDFONTEIN STATION MAIN TAXI RANK (and Village Street Taxi Rank) (Destination) - GPWRDMRATOA1601(1001FZ1001G000050240)FROM MOHLAKENG FOUR SQUARE MAIN TAXI RANK, LOAD, TURN LEFT INTO RALERATA STREET AND PROCEED THROUGH RALERATA STREET AND TURN LEFT INTO R559, AT 4-WAY STOP TURN RIGHT INTO R28, TURN RIGHT INTO FIRST STREET, PROCEED AND TURN LEFT INTO FEDLER STREET, TURN LEFT INTO RANDFONTEIN STATION MAIN TAXI RANK, DROP OFF AND LOAD. RETURN SAME ROUTE

ALTERNATIVELY AFTER R28, PROCEED AND TURN LEFT INTO SECOND STREET, TURN RIGHT INTO VILLAGE STREET, DROP OFF AND LOAD AT VILLAGE TAXI RANK, PROCEED AND TURN LEFT INTO SUTHERLAND STREET, PROCEED AND TURN RIGHT INTO FEDLER STREET AND TURN LEFT INTO THE RANDFONTEIN STATION MAIN TAXI RANK, DROP OFF AND LOAD.

AND RETURN BACK ON THE SAME ROUTE.

5) 1 x 15 (Seating) Gazette Number:

3) 50 HOEPOE STR, EIKEPARK, RANDFONTEIN, 1759 RANDFONTEIN TAXI OWNERS ASSOCIATION

(31 May 2017)

GPGWR284(MBT APPLICATIONS)

- 1) AOGPGP0121889 2) N MEKGWE 5909070670085
- 4) LGPGP0195008 Transfer of OL

6)

9

- 7.1.) Proposed List of Routes
- 7.1.1.) Minibus taxi-type service

BACK THE SAME ROUTE.

- 7.1.1.1. RANDFONTEIN STATION MAIN TAXI RANK (Origin), RIETVLEI EXT 1 & 2 TAXI RANK (Destination) -GPWRDMRATOA1605(1001G11001G400050237)REITVLEI 1 FROM RANDFONTEIN STATION MAIN TAXI RANK, LOAD, TURN LEFT INTO RAILWAY STREET, TURN RIGHT INTO 9TH STREET, TURN LEFT INTO MAIN REEF ROAD, TURN RIGHT INTO R41 ROAD, PROCEED PASS REITVALLEI EXT 2&3, TURN RIGHT INTO SAN PIPER, PROCEED AND TURN LEFT INTO SWANNEVILL MAIN TAXI RANK, DROP OFF AND LOAD. RETURN USING THE SAME ROUTE. REITVLEI 2 FROM RANDFONTEIN STATION MAIN TAXI RANK, LOAD TURN LEFT INTO RAILWAY STREET, TURN RIGHT INTO 9TH STREET, TURN LEFT INTO MAIN REEF ROAD, TURN RIGHT INTO RAILWAY STREET, TURN RIGHT INTO 9TH STREET, TURN LEFT INTO MAIN REEF ROAD, TURN RIGHT INTO R41 ROAD, PROCEED AND TURN RIGHT INTO BASHAAD AVENUE, DROP OFF, TURN RIGHT INTO THIRD AVENUE, DROP OFF, PROCEED AND TURN LEFT INTO REITVALEI MAIN TAXI RANK, DROP OFF AND LOAD
- 7.1.1.2. RANDFONTEIN STATION MAIN TAXI RANK (Origin), PARK CITY MAIN TAXI RANK (Johannesburg) (Destination) -GPWRDMRATOA1604(1001G11000Z710050239)DEPARTURE FROM RANDFONTEIN STATION MAIN TAXI RANK, LOAD, TURN LEFT INTO RAILWAY STREET, PROCEED AND TURN RIGHT INTO NINETH STREET PROCEED AND TURN LEFT INTO R28 (MAIN REEF ROAD) UP TO THE ROBOTS, TURN RIGHT INTO R41, PROCEED AND PASS RIETVALLEI, PROCEED PASS LERATONG FOUR-WAY STOP, PROCEED PASS WITPOORTJIE, PROCEED PASS ROODEPOORT, PROCEED PASS ROBERTVILLE DROP OFF, PROCEED HIGHGATE DROP OFF, PROCEED PASS CRISIS STATION DROP OFF, PROCEED PASS LANGLAAGTE STATION, PROCEED PASS FORDSBURG, DROP OFF, PROCEED INTO MARKET STREET, PROCEED PASS WEST STREET DROP OFF, PROCEED PASS SOUR STREET, PROCEED PASS TO LOVEDAY STREET DROP OFF, PROCEED TO RISSIK STREET, DROP OFF, PROCEED TO KERK STREET DROP OFF, PROCEED AND TURN RIGHT INTO DE VILILERS, TURN LEFT INTO WANDERERS MAIN TAXI RANK, DROP OFF AND LOAD.

RETURN FROM PARK CITY TAXI RANK, TURN LEFT INTO WANDERERS STREET LEFT INTO WOLMARANS, PROCEED AND JOIN SMITH STREET, PROCEED AND JOIN M2 WEST, PROCEED TO MAIN REEF ROAD IN ROODEPOORT, PROCEED TO R41 UP TO RANDFONTEIN MAIN REEF ROAD, TURN LEFT INTO R28, TURN RIGHT INTO 8TH STREET TURN LEFT INTO RAILWAY STREET, TURN RIGHT INTO RANDFONTEIN MAIN TAXI RANK.

7.1.1.3. MOHLAKENG MAIN TAXI RANK (@ Four Square shopping complex) (Origin), RANDFONTEIN STATION MAIN TAXI RANK (and Village Street Taxi Rank) (Destination) - GPWRDMRATOA1601(1001FZ1001G000050240)FROM MOHLAKENG FOUR SQUARE MAIN TAXI RANK, LOAD, TURN LEFT INTO RALERATA STREET AND PROCEED THROUGH RALERATA STREET AND TURN LEFT INTO R559, AT 4-WAY STOP TURN RIGHT INTO R28, TURN RIGHT INTO FIRST STREET, PROCEED AND TURN LEFT INTO FEDLER STREET, TURN LEFT INTO RANDFONTEIN STATION MAIN TAXI RANK, DROP OFF AND LOAD. RETURN SAME ROUTE

ALTERNATIVELY AFTER R28, PROCEED AND TURN LEFT INTO SECOND STREET, TURN RIGHT INTO VILLAGE STREET, DROP OFF AND LOAD AT VILLAGE TAXI RANK, PROCEED AND TURN LEFT INTO SUTHERLAND STREET, PROCEED AND TURN RIGHT INTO FEDLER STREET AND TURN LEFT INTO THE RANDFONTEIN STATION MAIN TAXI RANK, DROP OFF AND LOAD.

AND RETURN BACK ON THE SAME ROUTE.

7.1.1.4. MOHLAKENG MAIN TAXI RANK (@ Four Square shopping complex) (Origin), KRUGERSDORP STATION MAIN TAXI RANK (Destination) - GPWRDMRATOA1627(1001FZ1001GA10050242)FROM MOHLAKENG FOUR SQUARE MAIN TAXI RANK, LOAD, TURN LEFT INTO RALERATA STREET, PROCEED AND TURN LEFT INTO R559, PROCEED TO FOURWAY STOP, TURN RIGHT INTO R28, PROCEED AND TURN LEFT INTO FIRST STREET, PROCEED TO T-JUNCTION, TURN RIGHT INTO FEDLER STREET, PROCEED INTO RAILWAY STREET, PROCEED TO DELMAS 3-WAY STOP, TURN LEFT INTO R28, PROCEED PASS UNCLE HARRY'S ROADHOUSE, PROCEED PASS ROBENSON STATION, PROCEED MILLSIDE STATION, DROP OFF AND LOAD, PROCEED TO WESTRAND MINE, DROP OFF AND LOAD, TURN LEFT INTO MONUMENT STREET, PROCEED AND TURN RIGHT INTO STATION

STREET, DROP OFF AND LOAD, PROCEED AND TURN LEFT INTO KRUGERSDORP STATION MAIN TAXI RANK, PROCEED AND TURN LEFT INTO MARKET STREET, PROCEED AND TURN LEFT INTO COMMISSIONER STREET, PROCEED TO ACKERMANS STORE DROP OFF, PROCEED AND TURN LEFT INTO MONUMENT STREET, PROCEED TO KRUGERSDORP STATION MAIN TAXI RANK, DROP OFF AND LOAD.

RETURN ON SAME ROUTE

- 7.1.1.5. MOHLAKENG MAIN TAXI RANK (@ Four Square shopping complex) (Origin), GREENHILLS/ RANDGATE MAIN TAXI RANK (Destination) GPWRDMRATOA1624(1001FZ1001G900050244)FROM MOHLAKENG MAIN TAXI RANK AT FOURSQUARE SHOPPING MALL, LOAD, TURN LEFT INTO RALERATA STREET, PROCEED AND EXIT MOHLAKENG TOWNSHIP, TURN LEFT INTO R559, PROCEED AND TURN LEFT INTO R28 PROCEED AND JOIN MAIN REEF ROAD, PROCEED AND PASS RANDFONTEIN TOWN, PROCEED TO CENTRAL SHOPPING COMPLEX, DROP OFF AND LOAD, PROCEED AND TURN RIGHT INTO NOORD STREET, PROCEED OVER THE BRIDGE, PASS HOMESTEAD AVENUE, PROCEED AND TURN RIGHT INTO NOORD STREET, PROCEED OVER THE BRIDGE, PASS HOMESTEAD AVENUE, PROCEED AND TURN LEFT INTO GREENHILL AVENUE, DROP OFF AND LOAD, PROCEED TO GREENHILLS MAIN TAXI RANK, DROP OFF AND LOAD, PROCEED AND TURN RIGHT INTO STEGMAN STREET, DROP OFF AND LOAD, PROCEED AND TURN LEFT INTO UNIE STREET, PROCEED TO RANGRATE SPAR, DROP OFF AND LOAD, TURN LEFT INTO LAZAAR STREET, PROCEED INTO 6TH STREET, TURN RIGHT INTO TUBBS STREET, PROCEED AND TURN RIGHT INTO SUTHERLAND, PROCEED AND TURN RIGHT INTO RANDFONTEIN STATION MAIN TAXI RANK. RETURN BACK USING SAME ROUTE
- 7.1.1.6. MOHLAKENG MAIN TAXI RANK (@ Four Square shopping complex) (Origin), RANDFONTEIN STATION MAIN TAXI RANK (VIA AUREUS INDUSTRIAL AREA) (Destination) - GPWRDMRATOA1623(1001FZ1001GB00050245)FROM MOHLAKENG MAIN TAXI RANK AT FOUR SQUARE SHOPPING MALL, LOAD, TURN LEFT INTO RALERATA STREET, PROCEED PAST MUNICIPALITY OFFICES, PROCEED EXITING MOHLAKENG LOCATION, TURN LEFT INTO R559, PROCEED AND CROSS R28 FOURWAY-STOP, PROCEED TURN LEFT INTO DODGE STREET, PROCEED TURN LEFT INTO STEYER STREET, PROCEED TO AUREUS, PROCEED TO PANELBEATERS, DROP OFF AND LOAD, PROCEED INTO FEDLER STREET, DROP OFF AND LOAD, PROCEED TURN LEFT INTO THE RANDFONTEIN STATION MAIN TAXI RANK, DROP OFF AND LOAD

ALTERNATIVELY: FROM R559; PROCEED WITH R559 PASS DODGE STREET AND TURN RIGHT INTO BUSSING STREET DROP OFF AND LOAD, PROCEED TO AUREUS, PROCEED AND TURN RIGHT INTO MERCEDES STREET, PROCEED TURN LEFT INTO FEDLER, PROCEED AND TURN LEFT INTO RANDFONTEIN MAIN TAXI RANK, DROP OFF AND LOAD.BACK THE SAME ROUTE

- 7.1.1.7. MOHLAKENG MAIN TAXI RANK (@ Four Square shopping complex) (Origin), COOKE 1,2 & 3 MINE MINI TAXI RANK (Destination) - GPWRDMRATOA1622(1001FZ1001G800050248)FROM MOHLAKENG MAIN TAXI RANK AT FOURSQUARE SHOPPING MALL, LOAD, TURN RIGHT INTO RALERATA STREET, PROCEED PASS MUNICIPALITY OFFICES, PROCEED EXITING MOHLAKENG TOWNSHIP, TURN RIGHT INTO ZUURBEKOM ROAD, PROCEED PASS TOEKOMSRUS, PROCEED PASS MOHLAKENG EXTENSION SEVEN, PROCEED TURN RIGHT INTO COOKE 1 MINI TAXI RANK, DROP OFF AND LOAD, AND TURN BACK TO ZUURBEKOM ROAD, TURN RIGHT INTO ZUURBEKOM ROAD, PROCEED TURN RIGHT INTO R28 (WESTONARIA ROAD), PROCEED AND TURN LEFT INTO COOKE 2 MINI TAXI RANK, DROP OFF AND LOAD, PROCEED TO COOKE 3 MINI TAXI RANK, DROP OFF AND LOAD.BACK SAME ROUTE.
- 7.1.1.8. MOHLAKENG MINI TAXI RANK (Origin), LERATONG HOSPITAL MAIN TAXI RANK (Destination) -GPWRDMRATOA1603(1001G31001FB10050249)FROM MOHLAKENG MINI RANK AT RALERATA STREET, LOAD, PROCEED TO RALERATA STREET, TURN LEFT INTO R559 AND AT 4-WAY STOP TURN RIGHT INTO R28, PROCEED TO MAIN REEF ROAD, TURN RIGHT INTO LISTER STREET, DROP OFF AND LOAD AT SIR ALBERT HOSPITAL, PROCEED TO BHONGWENI VILLAGE, DROP OFF AND LOAD, PROCEED AND TURN RIGHT INTO OLD MAIN REEF ROAD, PROCEED TO AZAADVILLE, DROP OFF AND LOAD, PROCEED PASS POWER STATION, DROP OFF AND LOAD AT KAGISO MALL, PROCEED, PROCEED UNTILL T-JUNCTION, TURN RIGHT INTO GEBA ROAD, PROCEED TO THE ROBOTS, DROP OFF AND LOAD, TURN LEFT INTO MAIN REEF ROAD. PROCEED AND TURN LEFT INTO ADCOCK ROAD, PROCEED AND TURN LEFT INTO LERATONG HOSPITAL MAIN TAXI RANK, DROP OFF AND LOAD.

AND BACK THE SAME ROUTE

ALTERNATIVELY FROM MAIN REEF ROAD, PROCEED PASS LISTER STREET, PROCEED AND TURN RIGHT INTO OLD MAIN REEF ROAD AT UNCLE HARRY'S, PROCEED TO AZAADVILLE, DROP OFF AND LOAD, PROCEED PASS POWER STATION, DROP OFF AND LOAD AT KAGISO MALL, PROCEED, PROCEED UNTILL T-JUNCTION, TURN RIGHT INTO GEBA ROAD, PROCEED TO THE ROBOTS, DROP OFF AND LOAD, TURN LEFT INTO MAIN REEF ROAD. PROCEED AND TURN LEFT INTO ADCOCK ROAD, PROCEED AND TURN LEFT INTO LERATONG HOSPITAL MAIN TAXI RANK, DROP OFF AND LOAD. AND BACK THE SAME ROUTE

AFTER 8:30 AM: DEPARTURE COMMENSES FROM RANDFONTEIN STATION MAIN TAXI RANK AS FOLLOWS:

TURN LEFT INTO RAILWAY STREET, PROCEED AND TURN LEFT INTO MAIN REEF ROAD. PROCEED AND TURN RIGHT INTO OLD MAIN REEF, PROCEED TO AZAADVILLE, DROP OFF AND LOAD, PROCEED PASS POWER STATION, DROP OFF AND LOAD AT KAGISO MALL, PROCEED, PROCEED UNTILL T-JUNCTION, TURN RIGHT INTO GEBA ROAD, PROCEED TO THE ROBOTS, DROP OFF AND LOAD, TURN LEFT INTO MAIN REEF ROAD. PROCEED AND TURN LEFT INTO ADCOCK ROAD, PROCEED AND TURN LEFT INTO LERATONG HOSPITAL MAIN TAXI RANK, DROP OFF AND LOAD AND BACK THE SAME ROUTE

- 7.1.1.9. RANDFONTEIN STATION MAIN TAXI RANK (Origin), KRUGERSDORP STATION MAIN TAXI RANK (Destination) -GPWRDMRATOA1619(1001G11001GA10050250)FROM RANDFONTEIN STATION MAIN TAXI RANK, LOAD, TURN LEFT INTO RAILWAY STREET, PROCEED TO DELMAS 3-WAY STOP, TURN LEFT INTO R28 PASS UNCLE HARRY'S ROADHOUSE, DROP OFF AND LOAD, PROCEED TO ROBENSON STATION, DROP OFF AND LOAD, PROCEED TO MILLSIDE, DROP OFF AND LOAD, PROCEED TO WESTRAND MINE, DROP OFF AND LOAD, PROCEED AND TURN LEFT INTO MONUMENT STREET, PROCEED AND TURN RIGHT INTO STATION STREET, PROCEED TO KRUGERSDORP STATION RANK, PROCEED AND TURN LEFT INTO MARKET STREET, DROP OFF, PROCEED AND TURN LEFT INTO COMMISSIONER, PROCEED TO ACKERMANS STORE, DROP OFF, PROCEED AND TURN LEFT INTO MONUMENT STREET, PROCEED TO ACKERMANS STORE, DROP OFF, PROCEED AND TURN LEFT INTO MONUMENT STREET, PROCEED TO ACKERMANS STORE, DROP OFF, PROCEED AND TURN LEFT INTO MONUMENT STREET, PROCEED AND ENTER THE KRUGERSDORP STATION MAIN TAXI RANK, DROP OFF AND LOAD. BACK THE SAME ROUTE
- 7.1.1.1 RANDFONTEIN STATION MAIN TAXI RANK (Origin), WESTGATE SHOPPING MALL MAIN TAXI RANK (Destination) -GPWRDMRATOA1602(1001G11001GC10050251)FROM RANDFONTEIN STATION MAIN TAXI RANK, LOAD, TURN LEFT INTO RAILWAY STREET, TURN LEFT INTO MAIN REEF ROAD R28 AND PROCEED UNTIL ROBOTS, PROCEED AND JOIN WINDSOR ROAD, PROCEED AND TURN RIGHT INTO MAIN REEF ROAD TO ROODEPOORT, TURN LEFT INTO WILGESPRUIT ROAD, TURN RIGHT INTO WESTGATE SHOPPING COMPLEX AND TURN RIGHT AGAIN INTO THE WESTGATE MALL MAIN TAXI RANK, DROP OFF AND LOAD.RETURN USING SAME ROUTE
- 7.1.1.1 RANDFONTEIN STATION MAIN TAXI RANK (Origin), FINSBURY TEMPORARY ALLOCATED TAXI RANK (Destination) - GPWRDMRATOA1612(1001G11001G700050253)FROM RANDFONTEIN STATION MAIN TAXI RANK, LOAD, TURN RIGHT INTO STATION STREET, PROCEED AND TURN LEFT INTO 2ND STREET, PROCEED AND TURN RIGHT INTO FEDLER STREET, PROCEED AND TURN RIGHT INTO MERCEDES ROAD, PROCEED AND TURN RIGHT INTO R559, PROCEED UNTIL FOURWAY-STOP, TURN RIGHT KOPER STREET, TURN LEFT INTO AMATOLA STREET, DROP OFF AND LOAD, PROCEED AND TURN RIGHT INTO BLOUBERG STREET, DROP OFF AND LOAD, PROCEED AND TURN LEFT INTO HEXRIVIER, DROP OFF AND LOAD, PROCEED AND TURN RIGHT INTO DRAKENSBURG STREET, DROP OFF AND LOAD, PROCEED TO MARK STREET PASS FINSBURY TAXI RANK, DROP OFF AND LOAD, PROCEED AND TURN RIGHT INTO PEACEHEAVEN TAXI RANK, DROP OFF AND LOAD, TURN RIGHT AND JOIN MARK STREET, PROCEED AND TURN RIGHT INTO STATION STREET, DROP OFF AND LOAD, PROCEED AND TURN LEFT INTO R559, PROCEED PASS HIGHWAY SPAR, DROP OFF AND LOAD, PROCEED TO VLEIKOP, DROP OFF AND LOAD, PROCEED DASS HIGHWAY SPAR, DROP OFF AND LOAD, PROCEED TO VLEIKOP, DROP OFF AND LOAD, PROCEED UNTILL MARTINS FUNERAL PARLOUR. RETURN BACK THE SAME ROUTE, THROUGH FINSBURY TEMPORARY ALLOCATED TAXI RANK AND BACK TO RANDFONTEIN STATION MAIN TAXI RANK.
- 7.1.1.1 RANDFONTEIN STATION MAIN TAXI RANK (Origin), WESTONARIA MAIN TAXI RANK (DAVIES STREET) (Destination) - GPWRDMRATOA1618(1001G11000VO10050255)FROM RANDFONTEIN STATION MAIN TAXI RANK, LOAD, TURN RIGHT INTO STATION STREET, PROCEED AND TURN LEFT INTO SUTHERLAND STREET, PROCEED AND TURN RIGHT INTO MAIN REEF ROAD PROCEED EXITING RANDFONTEIN TOWN, PROCEED PASS MOHLAKENG, PROCEED PASS DONALDSON DAM, PROCEED PASS BEKKERSDAL ROAD, PROCEED AND TURN RIGHT INTO EDWARD STREET, DROP OFF, PROCEED TO FOURWAY STOP, DROP OFF, PROCEED PASS FOURWAY STOP, PROCEED INTO EDWARD STREET AND ENTER WESTONARIA MAIN TAXI RANK, DROP OFF AND LOAD.

RETURN ROUTE: TURN RIGHT INTO FORBES STREET, TURN LEFT INTO BOTHA STREET, TURN RIGHT INTO EDWARDS, AND PROCEED ON SAME ROUTE AS ON FORWARD TRIP FROM HERE ONWARDS.

- 7.1.1.1 RANDFONTEIN MAIN TAXI RANK (Origin), LENASIA MAIN TAXI RANK (JOHANNESBURG) (Destination) -GPWRDMRATOA1606(1001G51001FY10050256)FROM RANDFONTEIN STATION MAIN TAXI RANK, LOAD, TURN RIGHT INTO STATION STREET, TURN LEFT INTO SUTHERLAND STREET, PROCEED AND TURN RIGHT INTO R28, PROCEED AND TURN LEFT INTO R559, PROCEED AND TURN RIGHT INTO R558, PROCEED AND TURN LEFT INTO LENASIA ROAD, PROCEED AND CROSS RAILWAY LINE, PROCEED AND TURN RIGHT INTO LENASIA DRIVE, DROP OFF, PROCEED AND TURN LEFT INTO ROSE AVENUE, DROP OFF, TURN LEFT INTO LENASIA MAIN TAXI RANK. DROP OFF AND LOAD.RETURN SAME ROUTE
- 7.1.1.1 RANDFONTEIN STATION MAIN TAXI RANK (Origin), VEREENIGING MAIN TAXI RANK (Destination) -GPWRDMRATOA1611(1001G11001GD10050257)FROM RANDFONTEIN STATION MAIN TAXI RANK, LOAD, TURN RIGHT INTO STATION STREET, TURN LEFT INTO SUTHERLAND STREET, PROCEED AND TURN RIGHT INTO

R28, PROCEED PASS MOHLAKENG TOWNSHIP, PROCEED PASS WESTONARIA, PROCEED PASS POORTJIE, PROCEED UNTIL T-JUNCTION, TURN RIGHT INTO GOLDEN HIGHWAY, TURN LEFT INTO MOSHOESHOE STREET IMMEDIATELY TURN RIGHT INTO ADAM ROAD, DROP OFF AND LOAD, PROCEED STRAIGHT TO SEBOKENG ZONE 14, DROP OFF AND LOAD, PROCEED TO VEREENIGING MAIN TAXI RANK ON BASE 24, DROP OFF AND LOAD.RETURN BACK WITH SAME ROUTE.

- 7.1.1.1 RANDFONTEIN STATION MAIN TAXI RANK (Origin), BRANDVLEI MINI TEMPORARY ALLOCATED TAXI RANK (Destination) GPWRDMRATOA1609(1001G11001G600050258)FROM RANDFONTEIN STATION MAIN TAXI RANK, LOAD, TURN RIGHT INTO STATION STREET, TURN LEFT INTO SUTHERLAND STREET, PROCEED TURN LEFT INTO POLLOCK STREET, PROCEED INTO 6TH STREET, PROCEED, TURN RIGHT INTO UNIE STREET IN RANDGATE, DROP OFF AND LOAD, PROCEED TURN LEFT INTO STEGMAN, PROCEED TURN RIGHT INTO BOTHA, PROCEED JOIN R41 PAST MASTER SHOPPING COMPLEX, DROP OFF AND LOAD, PROCEED PAST SUNGATE, DROP OFF AND LOAD, PROCEED UP TO FOURWAY STOP, PROCEED PASS BRADVLEI TEMPORARY ALLOCATED TAXI RANK AND TURN LEFT INTO N14, DROP OFF AND LOAD AT SUNRISE SUPERMARKERT, PROCEED WITH N14 PAST DENNY'S MUSHROOM, DROP OFF AND LOAD, RETURN TO BRANVLEI TEMPORARY ALLOCATED TAXI RANK, DROP OFF AND LOAD AND BACK SAME ROUTE TO RANDFONTEIN STATION MAIN TAXI RANK
- 7.1.1.1 RANDFONTEIN STATION MAIN TAXI RANK (Origin), CARLETONVILLE MAIN TAXI RANK (Destination) -GPWRDMRATOA1613(1001G110000M10050259)FROM RANDFONTEIN STATION MAIN TAXI RANK, LOAD, TURN RIGHT INTO STATION STREET, TURN LEFT INTO SUTHERLAND STREET, TURN RIGHT INTO FEDLER, PROCEED AND TURN RIGHT INTO MERCEDES ROAD, PROCEED AND TURN RIGHT INTO R559, PROCEED PASS FINSBURY, PROCEED PASS HIGHWAY SPAR, PROCEED PASS VLEIKOP, PROCEED AND TURN RIGHT INTO R501, PROCEED PASS BLYBANK, PROCEED AND JOIN RAILWAY STREET, PROCEED AND TURN LEFT INTO ANNAN ROAD, PROCEED AND TURN RIGHT AT FOURWAY STOP INTO ONYX DRIVE, TURN LEFT INTO CARLTONVILLE MAIN TAXI RANK, DROP OFF AND LOAD.RETURN USING SAME ROUTE
- 7.1.1.1 RANDFONTEIN STATION MAIN TAXI RANK (Origin), BARAGWANATH MAIN TAXI RANK (JOHANNESBURG) (Destination) - GPWRDMRATOA1620(1001G11001GE10050260)FROM RANDFONTEIN STATION MAIN TAXI RANK, LOAD, TURN RIGHT INTO STATION STREET, TURN LEFT INTO SUTHERLAND, PROCEED AND TURN RIGHT INTO R28, PROCEED AND TURN LEFT INTO R559, PROCEED AND TURN LEFT INTO ROODEPOORT ROAD, PROCEED UNTIL T-JUNCTION, TURN RIGHT INTO R558, PROCEED TO PROTEA GLEN, DROP OFF, PROCEED AND TURN LEFT INTO REDCURREN STREET, DROP OFF, PROCEED INTO NDABA ROAD, PROCEED TO T-JUNCTION, DROP OFF, TURN LEFT INTO OLD POSCHEFSTROOM ROAD, PROCEED AND TURN LEFT INTO BARAGWANATH MAIN TAXI RANK, DROP OFF AND LOAD.

RETURN BACK USING SAME ROUTE.

1) AOGPGP0121891 2) JS MODISANE 4612025535087 3	3) P.O BOX 848, RANDFONTEIN, WESTONARIA, 1760 RANDFONTEIN TAXI OWNERS ASSOCIATION
4) LGPGP01110881 Transfer of OL	5) 1 x 15 (Seating)
6)	Gazette Number: GPGWR284(MBT APPLICATIONS) (31 May 2017)

7.1.) Proposed List of Routes

- 7.1.1.) Minibus taxi-type service
- 7.1.1.1. RANDFONTEIN MAIN TAXI RANK (Origin), LENASIA MAIN TAXI RANK (JOHANNESBURG) (Destination) -GPWRDMRATOA1606(1001G51001FY10050256)FROM RANDFONTEIN STATION MAIN TAXI RANK, LOAD, TURN RIGHT INTO STATION STREET, TURN LEFT INTO SUTHERLAND STREET, PROCEED AND TURN RIGHT INTO R28, PROCEED AND TURN LEFT INTO R559, PROCEED AND TURN RIGHT INTO R558, PROCEED AND TURN LEFT INTO LENASIA ROAD, PROCEED AND CROSS RAILWAY LINE, PROCEED AND TURN RIGHT INTO LENASIA DRIVE, DROP OFF, PROCEED AND TURN LEFT INTO ROSE AVENUE, DROP OFF, TURN LEFT INTO LENASIA MAIN TAXI RANK. DROP OFF AND LOAD.RETURN SAME ROUTE
- 7.1.1.2. RANDFONTEIN STATION MAIN TAXI RANK (Origin), VEREENIGING MAIN TAXI RANK (Destination) -GPWRDMRATOA1611(1001G11001GD10050257)FROM RANDFONTEIN STATION MAIN TAXI RANK, LOAD, TURN RIGHT INTO STATION STREET, TURN LEFT INTO SUTHERLAND STREET, PROCEED AND TURN RIGHT INTO R28, PROCEED PASS MOHLAKENG TOWNSHIP, PROCEED PASS WESTONARIA, PROCEED PASS POORTJIE, PROCEED UNTIL T-JUNCTION, TURN RIGHT INTO GOLDEN HIGHWAY, TURN LEFT INTO MOSHOESHOE STREET IMMEDIATELY TURN RIGHT INTO ADAM ROAD, DROP OFF AND LOAD, PROCEED STRAIGHT TO

SEBOKENG ZONE 14, DROP OFF AND LOAD, PROCEED TO VEREENIGING MAIN TAXI RANK ON BASE 24, DROP OFF AND LOAD.RETURN BACK WITH SAME ROUTE.

- 7.1.1.3. RANDFONTEIN STATION MAIN TAXI RANK (Origin), RIETVLEI EXT 1 & 2 TAXI RANK (Destination) -GPWRDMRATOA1605(1001G11001G400050237)REITVLEI 1 FROM RANDFONTEIN STATION MAIN TAXI RANK, LOAD, TURN LEFT INTO RAILWAY STREET, TURN RIGHT INTO 9TH STREET, TURN LEFT INTO MAIN REEF ROAD, TURN RIGHT INTO R41 ROAD, PROCEED PASS REITVALLEI EXT 2&3, TURN RIGHT INTO SAN PIPER, PROCEED AND TURN LEFT INTO SWANNEVILL MAIN TAXI RANK, DROP OFF AND LOAD. RETURN USING THE SAME ROUTE. REITVLEI 2 FROM RANDFONTEIN STATION MAIN TAXI RANK, LOAD TURN LEFT INTO RAILWAY STREET, TURN RIGHT INTO 9TH STREET, TURN LEFT INTO MAIN REEF ROAD, TURN RIGHT INTO RAILWAY STREET, TURN RIGHT INTO 9TH STREET, TURN LEFT INTO MAIN REEF ROAD, TURN RIGHT INTO R41 ROAD, PROCEED AND TURN RIGHT INTO BASHAAD AVENUE, DROP OFF, TURN RIGHT INTO THIRD AVENUE, DROP OFF, PROCEED AND TURN LEFT INTO REITVALEI MAIN TAXI RANK, DROP OFF AND LOAD BACK THE SAME ROUTE.
- 7.1.1.4. RANDFONTEIN STATION MAIN TAXI RANK (Origin), PARK CITY MAIN TAXI RANK (Johannesburg) (Destination) -GPWRDMRATOA1604(1001G11000Z710050239)DEPARTURE FROM RANDFONTEIN STATION MAIN TAXI RANK, LOAD, TURN LEFT INTO RAILWAY STREET, PROCEED AND TURN RIGHT INTO NINETH STREET PROCEED AND TURN LEFT INTO R28 (MAIN REEF ROAD) UP TO THE ROBOTS, TURN RIGHT INTO R41, PROCEED AND PASS RIETVALLEI, PROCEED PASS LERATONG FOUR-WAY STOP, PROCEED PASS WITPOORTJIE, PROCEED PASS ROODEPOORT, PROCEED PASS ROBERTVILLE DROP OFF, PROCEED HIGHGATE DROP OFF, PROCEED PASS CRISIS STATION DROP OFF, PROCEED PASS LANGLAAGTE STATION, PROCEED PASS FORDSBURG, DROP OFF, PROCEED INTO MARKET STREET, PROCEED PASS WEST STREET DROP OFF, PROCEED PASS SOUR STREET, PROCEED PASS TO LOVEDAY STREET DROP OFF, PROCEED TO RISSIK STREET, DROP OFF, PROCEED TO KERK STREET DROP OFF, PROCEED AND TURN RIGHT INTO DE VILILERS, TURN LEFT INTO WANDERERS MAIN TAXI RANK, DROP OFF AND LOAD.

RETURN FROM PARK CITY TAXI RANK, TURN LEFT INTO WANDERERS STREET LEFT INTO WOLMARANS, PROCEED AND JOIN SMITH STREET, PROCEED AND JOIN M2 WEST, PROCEED TO MAIN REEF ROAD IN ROODEPOORT, PROCEED TO R41 UP TO RANDFONTEIN MAIN REEF ROAD, TURN LEFT INTO R28, TURN RIGHT INTO 8TH STREET TURN LEFT INTO RAILWAY STREET, TURN RIGHT INTO RANDFONTEIN MAIN TAXI RANK.

7.1.1.5. MOHLAKENG MAIN TAXI RANK (@ Four Square shopping complex) (Origin), RANDFONTEIN STATION MAIN TAXI RANK (and Village Street Taxi Rank) (Destination) - GPWRDMRATOA1601(1001FZ1001G000050240)FROM MOHLAKENG FOUR SQUARE MAIN TAXI RANK, LOAD, TURN LEFT INTO RALERATA STREET AND PROCEED THROUGH RALERATA STREET AND TURN LEFT INTO R559, AT 4-WAY STOP TURN RIGHT INTO R28, TURN RIGHT INTO FIRST STREET, PROCEED AND TURN LEFT INTO FEDLER STREET, TURN LEFT INTO RANDFONTEIN STATION MAIN TAXI RANK, DROP OFF AND LOAD. RETURN SAME ROUTE

ALTERNATIVELY AFTER R28, PROCEED AND TURN LEFT INTO SECOND STREET, TURN RIGHT INTO VILLAGE STREET, DROP OFF AND LOAD AT VILLAGE TAXI RANK, PROCEED AND TURN LEFT INTO SUTHERLAND STREET, PROCEED AND TURN RIGHT INTO FEDLER STREET AND TURN LEFT INTO THE RANDFONTEIN STATION MAIN TAXI RANK, DROP OFF AND LOAD.

AND RETURN BACK ON THE SAME ROUTE.

7.1.1.6. MOHLAKENG MAIN TAXI RANK (@ Four Square shopping complex) (Origin), KRUGERSDORP STATION MAIN TAXI RANK (Destination) - GPWRDMRATOA1627(1001FZ1001GA10050242)FROM MOHLAKENG FOUR SQUARE MAIN TAXI RANK, LOAD, TURN LEFT INTO RALERATA STREET, PROCEED AND TURN LEFT INTO R559, PROCEED TO FOURWAY STOP, TURN RIGHT INTO R28, PROCEED AND TURN LEFT INTO FIRST STREET, PROCEED TO T-JUNCTION, TURN RIGHT INTO FEDLER STREET, PROCEED INTO RAILWAY STREET, PROCEED TO DELMAS 3-WAY STOP, TURN LEFT INTO R28, PROCEED PASS UNCLE HARRY'S ROADHOUSE, PROCEED PASS ROBENSON STATION, PROCEED MILLSIDE STATION, DROP OFF AND LOAD, PROCEED TO WESTRAND MINE, DROP OFF AND LOAD, TURN LEFT INTO MONUMENT STREET, PROCEED AND TURN RIGHT INTO STATION STREET, DROP OFF AND LOAD, PROCEED AND TURN LEFT INTO KRUGERSDORP STATION MAIN TAXI RANK, PROCEED AND TURN LEFT INTO MARKET STREET, PROCEED AND TURN LEFT INTO COMMISSIONER STREET, PROCEED TO ACKERMANS STORE DROP OFF, PROCEED AND TURN LEFT INTO MONUMENT STREET, PROCEED TO ACKERMANS STORE DROP OFF, PROCEED AND TURN LEFT INTO MONUMENT STREET, PROCEED TO ACKERMANS STORE DROP OFF, PROCEED AND TURN LEFT INTO MONUMENT STREET, PROCEED TO KRUGERSDORP STATION MAIN TAXI RANK, DROP OFF AND LOAD.

RETURN ON SAME ROUTE

7.1.1.7. MOHLAKENG MAIN TAXI RANK (@ Four Square shopping complex) (Origin), GREENHILLS/ RANDGATE MAIN TAXI

RANK (Destination) - GPWRDMRATOA1624(1001FZ1001G900050244)FROM MOHLAKENG MAIN TAXI RANK AT FOURSQUARE SHOPPING MALL, LOAD, TURN LEFT INTO RALERATA STREET, PROCEED AND EXIT MOHLAKENG TOWNSHIP, TURN LEFT INTO R559, PROCEED AND TURN LEFT INTO R28 PROCEED AND JOIN MAIN REEF ROAD, PROCEED AND PASS RANDFONTEIN TOWN, PROCEED TO CENTRAL SHOPPING COMPLEX, DROP OFF AND LOAD, PROCEED TO DELMAS MILLING COMPNY, DROP OFF AND LOAD, TURN LEFT INTO CEMETARY ROAD, PROCEED AND TURN RIGHT INTO NOORD STREET, PROCEED OVER THE BRIDGE, PASS HOMESTEAD AVENUE, PROCEED AND TURN RIGHT INTO GREENHILL AVENUE, DROP OFF AND LOAD, PROCEED TO GREENHILLS MAIN TAXI RANK, DROP OFF AND LOAD, PROCEED AND TURN RIGHT INTO STEGMAN STREET, DROP OFF AND LOAD, PROCEED AND TURN LEFT INTO UNIE STREET, PROCEED TO RANGRATE SPAR, DROP OFF AND LOAD, TURN LEFT INTO LAZAAR STREET, PROCEED INTO 6TH STREET, TURN RIGHT INTO TUBBS STREET, PROCEED AND TURN RIGHT INTO RIGHT FEDLER STREET, TURN LEFT INTO RANDFONTEIN STATION MAIN TAXI RANK. RETURN BACK USING SAME ROUTE

7.1.1.8. MOHLAKENG MAIN TAXI RANK (@ Four Square shopping complex) (Origin), RANDFONTEIN STATION MAIN TAXI RANK (VIA AUREUS INDUSTRIAL AREA) (Destination) - GPWRDMRATOA1623(1001FZ1001GB00050245)FROM MOHLAKENG MAIN TAXI RANK AT FOUR SQUARE SHOPPING MALL, LOAD, TURN LEFT INTO RALERATA STREET, PROCEED PAST MUNICIPALITY OFFICES, PROCEED EXITING MOHLAKENG LOCATION, TURN LEFT INTO R559, PROCEED AND CROSS R28 FOURWAY-STOP, PROCEED TURN LEFT INTO DODGE STREET, PROCEED TURN LEFT INTO STEYER STREET, PROCEED TO AUREUS, PROCEED TO PANELBEATERS, DROP OFF AND LOAD, PROCEED INTO FEDLER STREET, DROP OFF AND LOAD, PROCEED TURN LEFT INTO THE RANDFONTEIN STATION MAIN TAXI RANK, DROP OFF AND LOAD

ALTERNATIVELY: FROM R559; PROCEED WITH R559 PASS DODGE STREET AND TURN RIGHT INTO BUSSING STREET DROP OFF AND LOAD, PROCEED TO AUREUS, PROCEED AND TURN RIGHT INTO MERCEDES STREET, PROCEED TURN LEFT INTO FEDLER, PROCEED AND TURN LEFT INTO RANDFONTEIN MAIN TAXI RANK, DROP OFF AND LOAD.BACK THE SAME ROUTE

- 7.1.1.9. MOHLAKENG MAIN TAXI RANK (@ Four Square shopping complex) (Origin), COOKE 1,2 & 3 MINE MINI TAXI RANK (Destination) - GPWRDMRATOA1622(1001FZ1001G800050248)FROM MOHLAKENG MAIN TAXI RANK AT FOURSQUARE SHOPPING MALL, LOAD, TURN RIGHT INTO RALERATA STREET, PROCEED PASS MUNICIPALITY OFFICES, PROCEED EXITING MOHLAKENG TOWNSHIP, TURN RIGHT INTO ZUURBEKOM ROAD, PROCEED PASS TOEKOMSRUS, PROCEED PASS MOHLAKENG EXTENSION SEVEN, PROCEED TURN RIGHT INTO COOKE 1 MINI TAXI RANK, DROP OFF AND LOAD, AND TURN BACK TO ZUURBEKOM ROAD, TURN RIGHT INTO ZUURBEKOM ROAD, PROCEED TURN RIGHT INTO R28 (WESTONARIA ROAD), PROCEED AND TURN LEFT INTO COOKE 2 MINI TAXI RANK, DROP OFF AND LOAD, PROCEED TO COOKE 3 MINI TAXI RANK, DROP OFF AND LOAD.BACK SAME ROUTE.
- 7.1.1.1 MOHLAKENG MINI TAXI RANK (Origin), LERATONG HOSPITAL MAIN TAXI RANK (Destination) -GPWRDMRATOA1603(1001G31001FB10050249)FROM MOHLAKENG MINI RANK AT RALERATA STREET, LOAD, PROCEED TO RALERATA STREET, TURN LEFT INTO R559 AND AT 4-WAY STOP TURN RIGHT INTO R28, PROCEED TO MAIN REEF ROAD, TURN RIGHT INTO LISTER STREET, DROP OFF AND LOAD AT SIR ALBERT HOSPITAL, PROCEED TO BHONGWENI VILLAGE, DROP OFF AND LOAD, PROCEED AND TURN RIGHT INTO OLD MAIN REEF ROAD, PROCEED TO AZAADVILLE, DROP OFF AND LOAD, PROCEED PASS POWER STATION, DROP OFF AND LOAD AT KAGISO MALL, PROCEED, PROCEED UNTILL T-JUNCTION, TURN RIGHT INTO GEBA ROAD, PROCEED TO THE ROBOTS, DROP OFF AND LOAD, TURN LEFT INTO MAIN REEF ROAD. PROCEED AND TURN LEFT INTO ADCOCK ROAD, PROCEED AND TURN LEFT INTO LERATONG HOSPITAL MAIN TAXI RANK, DROP OFF AND LOAD.

AND BACK THE SAME ROUTE

ALTERNATIVELY FROM MAIN REEF ROAD, PROCEED PASS LISTER STREET, PROCEED AND TURN RIGHT INTO OLD MAIN REEF ROAD AT UNCLE HARRY'S, PROCEED TO AZAADVILLE, DROP OFF AND LOAD, PROCEED PASS POWER STATION, DROP OFF AND LOAD AT KAGISO MALL, PROCEED, PROCEED UNTILL T-JUNCTION, TURN RIGHT INTO GEBA ROAD, PROCEED TO THE ROBOTS, DROP OFF AND LOAD, TURN LEFT INTO MAIN REEF ROAD. PROCEED AND TURN LEFT INTO ADCOCK ROAD, PROCEED AND TURN LEFT INTO LERATONG HOSPITAL MAIN TAXI RANK, DROP OFF AND LOAD. AND BACK THE SAME ROUTE

AFTER 8:30 AM: DEPARTURE COMMENSES FROM RANDFONTEIN STATION MAIN TAXI RANK AS FOLLOWS: TURN LEFT INTO RAILWAY STREET, PROCEED AND TURN LEFT INTO MAIN REEF ROAD. PROCEED AND TURN RIGHT INTO OLD MAIN REEF, PROCEED TO AZAADVILLE, DROP OFF AND LOAD, PROCEED PASS POWER STATION, DROP OFF AND LOAD AT KAGISO MALL, PROCEED, PROCEED UNTILL T-JUNCTION, TURN RIGHT INTO GEBA ROAD, PROCEED TO THE ROBOTS, DROP OFF AND LOAD, TURN LEFT INTO MAIN REEF ROAD. PROCEED AND TURN LEFT INTO ADCOCK ROAD, PROCEED AND TURN LEFT INTO LERATONG HOSPITAL MAIN TAXI RANK, DROP OFF AND LOAD AND BACK THE SAME ROUTE

- 7.1.1.1 RANDFONTEIN STATION MAIN TAXI RANK (Origin), KRUGERSDORP STATION MAIN TAXI RANK (Destination) -GPWRDMRATOA1619(1001G11001GA10050250)FROM RANDFONTEIN STATION MAIN TAXI RANK, LOAD, TURN LEFT INTO RAILWAY STREET, PROCEED TO DELMAS 3-WAY STOP, TURN LEFT INTO R28 PASS UNCLE HARRY'S ROADHOUSE, DROP OFF AND LOAD, PROCEED TO ROBENSON STATION, DROP OFF AND LOAD, PROCEED TO MILLSIDE, DROP OFF AND LOAD, PROCEED TO WESTRAND MINE, DROP OFF AND LOAD, PROCEED AND TURN LEFT INTO MONUMENT STREET, PROCEED AND TURN RIGHT INTO STATION STREET, PROCEED TO KRUGERSDORP STATION RANK, PROCEED AND TURN LEFT INTO MARKET STREET, DROP OFF, PROCEED AND TURN LEFT INTO COMMISSIONER, PROCEED TO ACKERMANS STORE, DROP OFF, PROCEED AND TURN LEFT INTO MONUMENT STREET, PROCEED TO ACKERMANS STORE, DROP OFF, PROCEED AND TURN LEFT INTO MONUMENT STREET, PROCEED TO ACKERMANS STORE, DROP OFF, PROCEED AND TURN LEFT INTO MONUMENT STREET, PROCEED AND ENTER THE KRUGERSDORP STATION MAIN TAXI RANK, DROP OFF AND LOAD. BACK THE SAME ROUTE
- 7.1.1.1 RANDFONTEIN STATION MAIN TAXI RANK (Origin), WESTGATE SHOPPING MALL MAIN TAXI RANK (Destination) -GPWRDMRATOA1602(1001G11001GC10050251)FROM RANDFONTEIN STATION MAIN TAXI RANK, LOAD, TURN LEFT INTO RAILWAY STREET, TURN LEFT INTO MAIN REEF ROAD R28 AND PROCEED UNTIL ROBOTS, PROCEED AND JOIN WINDSOR ROAD, PROCEED AND TURN RIGHT INTO MAIN REEF ROAD TO ROODEPOORT, TURN LEFT INTO WILGESPRUIT ROAD, TURN RIGHT INTO WESTGATE SHOPPING COMPLEX AND TURN RIGHT AGAIN INTO THE WESTGATE MALL MAIN TAXI RANK, DROP OFF AND LOAD.RETURN USING SAME ROUTE
- 7.1.1.1 RANDFONTEIN STATION MAIN TAXI RANK (Origin), FINSBURY TEMPORARY ALLOCATED TAXI RANK (Destination) - GPWRDMRATOA1612(1001G11001G700050253)FROM RANDFONTEIN STATION MAIN TAXI RANK, LOAD, TURN RIGHT INTO STATION STREET, PROCEED AND TURN LEFT INTO 2ND STREET, PROCEED AND TURN RIGHT INTO FEDLER STREET, PROCEED AND TURN RIGHT INTO MERCEDES ROAD, PROCEED AND TURN RIGHT INTO R559, PROCEED UNTIL FOURWAY-STOP, TURN RIGHT KOPER STREET, TURN LEFT INTO AMATOLA STREET, DROP OFF AND LOAD, PROCEED AND TURN RIGHT INTO BLOUBERG STREET, DROP OFF AND LOAD, PROCEED AND TURN LEFT INTO HEXRIVIER, DROP OFF AND LOAD, PROCEED AND TURN RIGHT INTO DRAKENSBURG STREET, DROP OFF AND LOAD, PROCEED TO MARK STREET PASS FINSBURY TAXI RANK, DROP OFF AND LOAD, PROCEED AND TURN RIGHT INTO PEACEHEAVEN TAXI RANK, DROP OFF AND LOAD, TURN RIGHT AND JOIN MARK STREET, PROCEED AND TURN RIGHT INTO STATION STREET, DROP OFF AND LOAD, PROCEED AND TURN LEFT INTO R559, PROCEED PASS HIGHWAY SPAR, DROP OFF AND LOAD, PROCEED TO VLEIKOP, DROP OFF AND LOAD, PROCEED UNTILL MARTINS FUNERAL PARLOUR. RETURN BACK THE SAME ROUTE, THROUGH FINSBURY TEMPORARY ALLOCATED TAXI RANK AND BACK TO RANDFONTEIN STATION MAIN TAXI RANK.
- 7.1.1.1 RANDFONTEIN STATION MAIN TAXI RANK (Origin), WESTONARIA MAIN TAXI RANK (DAVIES STREET) (Destination) - GPWRDMRATOA1618(1001G11000VO10050255)FROM RANDFONTEIN STATION MAIN TAXI RANK, LOAD, TURN RIGHT INTO STATION STREET, PROCEED AND TURN LEFT INTO SUTHERLAND STREET, PROCEED AND TURN RIGHT INTO MAIN REEF ROAD PROCEED EXITING RANDFONTEIN TOWN, PROCEED PASS MOHLAKENG, PROCEED PASS DONALDSON DAM, PROCEED PASS BEKKERSDAL ROAD, PROCEED AND TURN RIGHT INTO EDWARD STREET, DROP OFF, PROCEED TO FOURWAY STOP, DROP OFF, PROCEED PASS FOURWAY STOP, PROCEED INTO EDWARD STREET AND ENTER WESTONARIA MAIN TAXI RANK, DROP OFF AND LOAD.

RETURN ROUTE:

TURN RIGHT INTO FORBES STREET, TURN LEFT INTO BOTHA STREET, TURN RIGHT INTO EDWARDS, AND PROCEED ON SAME ROUTE AS ON FORWARD TRIP FROM HERE ONWARDS.

7.1.1.1 RANDFONTEIN MAIN TAXI RANK (Origin), Taung Taxi Rank (Destination) - GPWRDM(RATOA)1615 INP(1001H76000RK10193384)FROM RANDFONTEIN MAIN TAXI RANK LOAD, TURN RIGHT INTO STATION STREET, PROCEED AND TURN LEFT INTO SECOND STREET, TURN RIGHT INTO FEDLER STREET, TURN RIGHT INTO MERCEDES ROAD, PROCEED AND TURN RIGHT INTO R559,PROCEED AND PASS FINSBURY, PROCEED STRAIGHT AND PASS VLEIKOP,PROCEED STRAIGHT AND PASS CARLETONVILLE,PASS WELFONTEIN,PROCEED STRAIGHT INTO R501, PROCEED AN DPASS BOSKOP,PROCEED AINTO KERK STREET,TURN RIGHT INTO VANDERT WALT STREET, TURN LEFT INTO KRUGER STRREET ,TURN RIGHT INTO POTGIETER STREET, PROCEED INTO N12,PROCEED AND PASS STLLFONTEIN,PROCEED INTO JOE SLOVO, PROCEED STRAIGHT INTO R29 INTO WOLMARANSTAD,PROCEED AINOT BARDEN STREET, PROCEED AND TURN RIGHT INTO KRUGER STREET PROCEED INTO R504,TO SCHWEIZERENEK,PPROCEES AND ENTER INTO SSCHWEIZER STREET,TIURN LEFT INTO OLIVIE3R STREET,PROCEED AND TURN RIGHT INTO R506 TO CHRISTIA,PROCEED STRAIGHT AND TUTRN RIGHT INTO MATSHENG ROAD R 372,PROCFEED AND PASS MATSHING, PASS MANTHE,TAUNG COMMUNITY HALL PROCEED STRAIGHT INTO TAUNG MAIN TAXI RANK DROP OFF AND LOAD.

RETURN BACK SAME ROUTE.

7.1.1.1 RANDFONTEIN MAIN TAXI RANK (Origin), Klerksdorp Taxi Rank(Klerksdorp) (Destination) - GPWRDM(RATOA)1607 INP(1001H76000XZ10193386)FROM RANDFONTEIN MAIN TAXI RANK LOAD, TURN RIGHT INTO STATION STREET , PROCEED AND TURN LEFT INTO SECOND STREET, TURN RIGHT INTO FEDLER STREET, TURN RIGHT INTO

MERCEDES ROAD, PROCEED AND TURN RIGHT INTO R559, PROCEED AND PASS FINSBURY, PROCEED STRAIGHT AND PASS VLEIKOP, PROCEED STRAIGHT AND PASS CARLETONVILLE, PASS WELFONTEIN, PROCEED STRAIGHT INTO R501, PROCEED AND PASS BOSKOP, PROCEED INTO KERK STREET, TURN RIGHT INTO VANDER WALT STREET, TURN LEFT INTO KRUGER STRREET, TURN RIGHT INTO POTGIETER STREET, PROCEED INTO N12, PROCEED AND PASS STLLFONTEIN, PROCEED INTO JOE SLOVO, TURN LEFT INTO DESMOND TUTU DRIVE, AND TURN LEFT INTO KLERKSFORP MAIN TAXI RANK.

RETURN BACK SAME ROUTE.

- 7.1.1.1 RANDFONTEIN STATION MAIN TAXI RANK (Origin), BRANDVLEI MINI TEMPORARY ALLOCATED TAXI RANK (Destination) GPWRDMRATOA1609(1001G11001G600050258)FROM RANDFONTEIN STATION MAIN TAXI RANK, LOAD, TURN RIGHT INTO STATION STREET, TURN LEFT INTO SUTHERLAND STREET, PROCEED TURN LEFT INTO POLLOCK STREET, PROCEED INTO 6TH STREET, PROCEED, TURN RIGHT INTO UNIE STREET IN RANDGATE, DROP OFF AND LOAD, PROCEED TURN LEFT INTO STEGMAN, PROCEED TURN RIGHT INTO BOTHA, PROCEED JOIN R41 PAST MASTER SHOPPING COMPLEX, DROP OFF AND LOAD, PROCEED PAST SUNGATE, DROP OFF AND LOAD, PROCEED UP TO FOURWAY STOP, PROCEED PASS BRADVLEI TEMPORARY ALLOCATED TAXI RANK AND TURN LEFT INTO N14, DROP OFF AND LOAD AT SUNRISE SUPERMARKERT, PROCEED WITH N14 PAST DENNY'S MUSHROOM, DROP OFF AND LOAD, RETURN TO BRANVLEI TEMPORARY ALLOCATED TAXI RANK, DROP OFF AND LOAD AND BACK SAME ROUTE TO RANDFONTEIN STATION MAIN TAXI RANK
- 7.1.1.1 RANDFONTEIN STATION MAIN TAXI RANK (Origin), CARLETONVILLE MAIN TAXI RANK (Destination) -GPWRDMRATOA1613(1001G110000M10050259)FROM RANDFONTEIN STATION MAIN TAXI RANK, LOAD, TURN RIGHT INTO STATION STREET, TURN LEFT INTO SUTHERLAND STREET, TURN RIGHT INTO FEDLER, PROCEED AND TURN RIGHT INTO MERCEDES ROAD, PROCEED AND TURN RIGHT INTO R559, PROCEED PASS FINSBURY, PROCEED PASS HIGHWAY SPAR, PROCEED PASS VLEIKOP, PROCEED AND TURN RIGHT INTO R501, PROCEED PASS BLYBANK, PROCEED AND JOIN RAILWAY STREET, PROCEED AND TURN LEFT INTO ANNAN ROAD, PROCEED AND TURN RIGHT AT FOURWAY STOP INTO ONYX DRIVE, TURN LEFT INTO CARLTONVILLE MAIN TAXI RANK, DROP OFF AND LOAD.RETURN USING SAME ROUTE
- 7.1.1.1 RANDFONTEIN STATION MAIN TAXI RANK (Origin), BARAGWANATH MAIN TAXI RANK (JOHANNESBURG) (Destination) - GPWRDMRATOA1620(1001G11001GE10050260)FROM RANDFONTEIN STATION MAIN TAXI RANK, LOAD, TURN RIGHT INTO STATION STREET, TURN LEFT INTO SUTHERLAND, PROCEED AND TURN RIGHT INTO R28, PROCEED AND TURN LEFT INTO R559, PROCEED AND TURN LEFT INTO ROODEPOORT ROAD, PROCEED UNTIL T-JUNCTION, TURN RIGHT INTO R558, PROCEED TO PROTEA GLEN, DROP OFF, PROCEED AND TURN LEFT INTO REDCURREN STREET, DROP OFF, PROCEED INTO NDABA ROAD, PROCEED TO T-JUNCTION, DROP OFF, TURN LEFT INTO OLD POSCHEFSTROOM ROAD, PROCEED AND TURN LEFT INTO BARAGWANATH MAIN TAXI RANK, DROP OFF AND LOAD.

RETURN BACK USING SAME ROUTE.

1) AOGPGP0121893 2) ML PEELE 4403060577089 7	3) 1528 SENOAMORE STR, KAGISO CENTRAL, MOGALE CITY, 1754 KRUGERSDORP & DISTRICT TAXI UNION
4) LGPGP0113467 Transfer of OL6)	5) 1 x 13 (Seating) Gazette Number: GPGWR284(MBT APPLICATIONS) (31 May 2017)

7.1.) Proposed List of Routes

7.1.1.) Minibus taxi-type service

7.1.1.1. KAGISO EXT. 12 TEMPORARY ALLOCATED TAXI RANK (Origin), KRUGERSDORP MAIN TAXI RANK (Pretoria Street) (Destination) - GPWRDMKRUDITU0802(1001GF1000CD00050262)FROM KAGISO EXT. 12 TEMPORARY ALLOCATED TAXI RANK, TURN RIGHT INTO GEBA STREET, PROCEED AND PASS MAIN REEF ROAD, LOAD AND OFFLOAD, PROCEED AND TURN LEFT INTO SEBENZISA DRIVE, PROCEED AND TURN RIGHT INTO KAGISO AVENUE, PROCEED TO KAGISO 1, TURN RIGHT INTO DASTILE STREET, PROCEED AND TURN LEFT INTO AINSLIE AVE, PROCEED AND TURN LEFT INTO MACLEAN STREET, PROCEE AND TURN RIGHT INTO TUDOR ROAD, PROCEED AND TURN LEFT INTO STATION ROAD, PROCEED AND TURN LEFT INTO WINSOR ROAD, PROCEED AND TURN RIGHT INTO R28 PAARDEKRAAL ROAD, TURN LEFT INTO COMMISSIONER STREET, TURN RIGHT INTO FOUNTAIN STREET, PROCEED AND TURN RIGHT INTO PRETORIA STREET, PROCEED AND

ENTER THE KRUGERSDORP PRETORIA STREET MAIN TAXI RANK.

ALTENATIVE ROUTE:

FROM CNR SEBENZISA AND KAGISO DRIVE MINI RANK, TURN LEFT INTO SEBENZISA DRIVE, PROCEED AND PASS KAGISO AVENUE, PROCEED AND TURN LEFT INTO MOOROSI STREET, PROCEED AND TURN LEFT INTO THEMBA DRIVE, PROCEED AND TURN LEFT INTO KAGISO AVENUE, PROCEED AND TURN LEFT INTO OTLEGA DRIVE, PROCEED AND TURN RIGHT INTO K13, PROCEED INTO PAARDEKRAAL DRIVE R28, PROCEED AND TURN LEFT INTO LUIPAARD STREET, PROCEED AND TURN RIGHT INTO MARKET STREET, PROCEED AND TURN LEFT INTO COMMISSIONER STREET, PROCEED AND TURN RIGHT INTO FOUNTAIN STREET, PROCEED AND TURN RIGHT INTO FOUNTAIN STREET, PROCEED AND TURN RIGHT INTO PRETORIA STREET, PROCEED AND ENTER THE KRUGERSDORP PRETORIA STREET MAIN TAXI RANK.

7.1.1.2. KAGISO EXT. 12 TEMPORARY ALLOCATED TAXI RANK (Origin), KRUGERSDORP KEY-WEST SHOPPING CENTER MAIN TAXI RANK (Destination) - GPWRDMKRUDITU0809(1001GF1000CG00050263)FROM KAGISO EXT. 12 TEMPORARY ALLOCATED TAXI RANK, TURN RIGHT INTO GEBA STREET, PROCEED AND PASS MAIN REEF ROAD, LOAD AND OFFLOAD, PROCEED AND TURN LEFT INTO SEBENZISA DRIVE, PROCEED AND TURN RIGHT INTO KAGISO AVENUE, PROCEED AND TURN LEFT INTO SEBENZISA DRIVE, PROCEED AND TURN RIGHT INTO KAGISO AVENUE, PROCEED AND TURN LEFT INTO MACLEAN STREET, PROCEED AND TURN RIGHT INTO TUDOR ROAD, PROCEED AND TURN LEFT INTO MACLEAN STREET, PROCEED AND TURN RIGHT INTO TUDOR ROAD, PROCEED AND TURN LEFT INTO STATION ROAD, PROCEED AND TURN RIGHT INTO WINSOR ROAD, PROCEED AND TURN LEFT INTO MAIN REEF ROAD, PROCEED AND TURN RIGHT INTO BARRAT ROAD, TURN LEFT RESNICK STREET, PROCEED AND TURN LEFT INTO VOORTREKKER ROAD, PASS MONUMENT MALL, PROCEED AND PASS ATHOS CENTER, PROCEED INTO VILJOEN STREET, TURN RIGHT INTO CECIL KNIGHT STREET, PROCEED AND TURN RIGHT INTO RANT-EN-DAL SHOPPING COMPLEX AT CNR ROBERT BROOM DRIVE AND CECIL KNIGHT STREETS, DROP OFF, TURN LEFT AND RETURN TO CECIL KNIGHT STREET, PASS VILJOEN STREET, PROCEED AND TURN LEFT INTO KEY-WEST SHOPPING CENTER TAXI RANK.

PICK UP AND DROP OFF ALONG THE ROUTE.

7.1.1.3. KAGISO EXT. 12 TEMPORARY ALLOCATED TAXI RANK (Origin), BOLITONIA MILL STREET DROP OFF POINT (Destination) - GPWRDMKRUDITU0811(1001GF1001GJ00050264)FROM KAGISO EXT. 12 TEMPORARY ALLOCATED TAXI RANK, TURN RIGHT INTO GEBA STREET, PROCEED AND PASS MAIN REEF ROAD, LOAD AND OFFLOAD, PROCEED AND TURN LEFT INTO SEBENZISA DRIVE, PROCEED AND TURN RIGHT INTO KAGISO AVENUE, PROCEED TO KAGISO 1, TURN RIGHT INTO DASTILE STREET, PROCEED AND TURN LEFT INTO AINSLIE AVE, PROCEED AND TURN LEFT INTO MACLEAN STREET, PROCEED AND TURN RIGHT INTO TUDOR ROAD, PROCEED AND TURN LEFT INTO STATION ROAD, PROCEED AND TURN LEFT INTO WINSOR ROAD, PROCEED AND TURN RIGHT R28 PAARDEKRAAL ROAD, TURN LEFT LUIPAARD STREET, PROCEED AND TURN LEFT INTO MILL STREET DROP OFF POINT,

RETURN TO PRETORIA STREET MAIN TAXI RANK: USING THE FOLLOWING ROUTE: FROM MILL STREET TURN RIGHT TURN RIGHT INTO LUIPAARD STREET, PROCEED AND TURN LEFT INTO KRUGER STREET, TURN LEFT INTO PETORIA STREET, RIGHT INTO THE PRETORIA STREET MAIN RANK.

7.1.1.4. KAGISO EXT. 12 TEMPORARY ALLOCATED TAXI RANK (Origin), LUIPAARDSVLEI STATION MAIN TAXI RANK (Destination) - GPWRDMKRUDITU0801(1001GF1000CV00050265)FROM KAGISO EXT.12 TEMPORARY ALLOCATED TAXI RANK, TURN RIGHT INTO GEBA STREET, PROCEED AND PASS MAIN REEF ROAD, LOAD AND OFFLOAD, PROCEED AND TURN LEFT INTO SEBENZISA DRIVE, PROCEED AND TURN RIGHT INTO KAGISO AVENUE, PROCEED TO KAGISO 1, TURN RIGHT INTO DASTILE STREET, PROCEED AND TURN LEFT INTO AINSLIE AVENUE, PROCEED AND TURN LEFT INTO MACLEAN STREET, PROCEE AND TURN RIGHT INTO TUDOR ROAD, PROCEED AND TURN LEFT INTO MACLEAN STREET, PROCEE AND TURN RIGHT INTO TUDOR ROAD, PROCEED AND TURN LEFT INTO STATION ROAD, PROCEED AND TURN RIGHT INTO WINSOR ROAD, PROCEED AND TURN MAIN REEF ROAD, PROCEE AND TURN RIGHT INTO BARRAT ROAD, PROCEED AND TURN RIGHT INTO THE LUIPAARDSVLEI STATION MAIN TAXI RANK.

DROP OFF AND PICK UP ALONG THE ROUTE.

RETURN ROUTE THE SAME UNTIL SEBENZISA DRIVE:

TURN RIGHT INTO SEBENZISA DRIVE, PROCEED TO RIVERSIDE, TURN LEFT INTO MOOROSI STREET, PROCEED AND TURN LEFT INTO THEMBA DRIVE, PROCEED AND TURN RIGHT INTO KAGISO AVENUE, PROCEED PASS KAGISO MALL, PROCEED AND PASS OLD RANDFONTEIN ROAD, PROCEED AND PASS KAGISO EXT 9, PROCEED INTO SAN PIPER STREET, PROCEED AND TURN LEFT INTO GEBA STREET, PROCEED AND TURN RIGHT INTO KAGISO EXT. 12 TEMPORARY ALLOCATED TAXI RANK

7.1.1.5. KRUGERSDORP MAIN TAXI RANK (LUIPAARD STREET) (Origin), MAGALIESBURG MAIN TAXI RANK (Destination) -GPWRDMKRUDITU0806(1000CF1001GK00050268)FROM LUIPAARD STREET MAIN TAXI RANK, TURN LEFT INTO LUIPAARD STREET INTO INDUSTRIA STREET, TURN LEFT INTO R24 PROCEED TO TARLTON, DROP OFF AND LOAD, PROCEED TO ORIENT, DROP OFF AND LOAD, PROCEED TO MAGALIESBURG TAXI RANK.

RETURN SAME ON ROUTE

7.1.1.6. KRUGERSDORP MAIN TAXI RANK (Pretoria Street) (Origin), TSHEPISONG TEMPORARY ALLOCATED TAXI RANK (Destination) - GPWRDMKRUDITU0828(1000CD1001GN00050281)KRUGERSDORP MAIN TAXI RANK, TURN LEFT INTO PRETORIA STREET, PROCEED AND TURN RIGHT INTO PARDEKRAAL DRIVE AND LEFT INTO WINDSOR ROAD PROCEED AND TURN RIGHT INTO STATION ROAD, TURN RIGHT INTO TUDOR ROAD, LEFT INTO MCLEAN STREET PROCEED AND TURN RIGHT INTO ADCOCK (R558), PROCEED AND TURN RIGHT INTO LERATONG MAIN TAXI RANK, DROP OFF AND TURN RIGHT INTO ADCOCK (R558), PROCEED INTO IMPALA ROAD (R558) TURN RIGHT AT THE SECOND TURN OFF INTO TSHEPISONG, DROP OFF AND LOAD, PROCEED TO EBUMNANDINI, DROP OFF AND LOAD, PROCEED AND TURN RIGHT INTO SANDPIPER STREET, LOAD AND OFF-LOAD, PROCEED TO KAGISO AVENUE, LOAD AND OFF-LOAD, TURN LEFT INTO OLD RANDFONTIEN ROAD, TURN RIGHT INTO K13, TURN LEFT INTO LIUPAARD STREET, TURN RIGHT INTO MARKET STREET, DROP OFF AT KRUGERSDORP LIBRARY, PROCEED AND TURN RIGHT INTO COMMISSIONER STREET, DROP OFF AT ACKERMANS, PROCEED AND TURN RIGHT INTO FOUNTAIN STREET, DROP OFF, AT KRUGERSDORP LIBRARY, PROCEED AND TURN RIGHT INTO FOUNTAIN STREET, DROP OFF, AT STREET AND LEFT INTO KRUGERSDORP MAIN TAXI RANK.

 1) 100000000000000000000000000000000000		2) 4007 MAKUAT	
1) AUGPGP0121920	2) ME KUBJANE 5104045582082	,	A STREET, MOHLAKENG,
2			N, 1759 RANDFONTEIN TAXI OWNERS
		ASSOCIATION	
4) LGPGP016476	Amendment of Route	5) 1 x 14 (Seating))
6)		Gazette Number:	GPGWR284(MBT APPLICATIONS)
,			(31 May 2017)

- 7.1.) Proposed List of Routes
- 7.1.1.) Minibus taxi-type service
- 7.1.1.1. RANDFONTEIN STATION MAIN TAXI RANK (Origin), VEREENIGING MAIN TAXI RANK (Destination) -GPWRDMRATOA1611(1001G11001GD10050257)FROM RANDFONTEIN STATION MAIN TAXI RANK, LOAD, TURN RIGHT INTO STATION STREET, TURN LEFT INTO SUTHERLAND STREET, PROCEED AND TURN RIGHT INTO R28, PROCEED PASS MOHLAKENG TOWNSHIP, PROCEED PASS WESTONARIA, PROCEED PASS POORTJIE, PROCEED UNTIL T-JUNCTION, TURN RIGHT INTO GOLDEN HIGHWAY, TURN LEFT INTO MOSHOESHOE STREET IMMEDIATELY TURN RIGHT INTO ADAM ROAD, DROP OFF AND LOAD, PROCEED STRAIGHT TO SEBOKENG ZONE 14, DROP OFF AND LOAD, PROCEED TO VEREENIGING MAIN TAXI RANK ON BASE 24, DROP OFF AND LOAD.RETURN BACK WITH SAME ROUTE.
- 7.1.1.2. RANDFONTEIN STATION MAIN TAXI RANK (Origin), BRANDVLEI MINI TEMPORARY ALLOCATED TAXI RANK (Destination) GPWRDMRATOA1609(1001G11001G600050258)FROM RANDFONTEIN STATION MAIN TAXI RANK, LOAD, TURN RIGHT INTO STATION STREET, TURN LEFT INTO SUTHERLAND STREET, PROCEED TURN LEFT INTO POLLOCK STREET, PROCEED INTO 6TH STREET, PROCEED, TURN RIGHT INTO UNIE STREET IN RANDGATE, DROP OFF AND LOAD, PROCEED TURN LEFT INTO STEGMAN, PROCEED TURN RIGHT INTO BOTHA, PROCEED JOIN R41 PAST MASTER SHOPPING COMPLEX, DROP OFF AND LOAD, PROCEED PAST SUNGATE, DROP OFF AND LOAD, PROCEED UP TO FOURWAY STOP, PROCEED PASS BRADVLEI TEMPORARY ALLOCATED TAXI RANK AND TURN LEFT INTO N14, DROP OFF AND LOAD AT SUNRISE SUPERMARKERT, PROCEED WITH N14 PAST DENNY'S MUSHROOM, DROP OFF AND LOAD, RETURN TO BRANVLEI TEMPORARY ALLOCATED TAXI RANK, DROP OFF AND LOAD AND BACK SAME ROUTE TO RANDFONTEIN STATION MAIN TAXI RANK
- 7.1.1.3. RANDFONTEIN STATION MAIN TAXI RANK (Origin), CARLETONVILLE MAIN TAXI RANK (Destination) -GPWRDMRATOA1613(1001G110000M10050259)FROM RANDFONTEIN STATION MAIN TAXI RANK, LOAD, TURN RIGHT INTO STATION STREET, TURN LEFT INTO SUTHERLAND STREET, TURN RIGHT INTO FEDLER, PROCEED AND TURN RIGHT INTO MERCEDES ROAD, PROCEED AND TURN RIGHT INTO R559, PROCEED PASS FINSBURY, PROCEED PASS HIGHWAY SPAR, PROCEED PASS VLEIKOP, PROCEED AND TURN RIGHT INTO R501, PROCEED PASS BLYBANK, PROCEED AND JOIN RAILWAY STREET, PROCEED AND TURN LEFT INTO ANNAN ROAD, PROCEED AND TURN RIGHT AT FOURWAY STOP INTO ONYX DRIVE, TURN LEFT INTO CARLTONVILLE MAIN TAXI RANK, DROP OFF AND LOAD.RETURN USING SAME ROUTE
- 7.1.1.4. RANDFONTEIN STATION MAIN TAXI RANK (Origin), BARAGWANATH MAIN TAXI RANK (JOHANNESBURG) (Destination) - GPWRDMRATOA1620(1001G11001GE10050260)FROM RANDFONTEIN STATION MAIN TAXI RANK, LOAD, TURN RIGHT INTO STATION STREET, TURN LEFT INTO SUTHERLAND, PROCEED AND TURN RIGHT INTO R28, PROCEED AND TURN LEFT INTO R559, PROCEED AND TURN LEFT INTO ROODEPOORT ROAD, PROCEED UNTIL T-JUNCTION, TURN RIGHT INTO R558, PROCEED TO PROTEA GLEN, DROP OFF, PROCEED AND TURN

LEFT INTO REDCURREN STREET, DROP OFF, PROCEED INTO NDABA ROAD, PROCEED TO T-JUNCTION, DROP OFF, TURN LEFT INTO OLD POSCHEFSTROOM ROAD, PROCEED AND TURN LEFT INTO BARAGWANATH MAIN TAXI RANK, DROP OFF AND LOAD.

RETURN BACK USING SAME ROUTE.

7.1.1.5. MOHLAKENG MAIN TAXI RANK (@ Four Square shopping complex) (Origin), RANDFONTEIN STATION MAIN TAXI RANK (and Village Street Taxi Rank) (Destination) - GPWRDMRATOA1601(1001FZ1001G000050240)FROM MOHLAKENG FOUR SQUARE MAIN TAXI RANK, LOAD, TURN LEFT INTO RALERATA STREET AND PROCEED THROUGH RALERATA STREET AND TURN LEFT INTO R559, AT 4-WAY STOP TURN RIGHT INTO R28, TURN RIGHT INTO FIRST STREET, PROCEED AND TURN LEFT INTO FEDLER STREET, TURN LEFT INTO RANDFONTEIN STATION MAIN TAXI RANK, DROP OFF AND LOAD. RETURN SAME ROUTE

ALTERNATIVELY AFTER R28, PROCEED AND TURN LEFT INTO SECOND STREET, TURN RIGHT INTO VILLAGE STREET, DROP OFF AND LOAD AT VILLAGE TAXI RANK, PROCEED AND TURN LEFT INTO SUTHERLAND STREET, PROCEED AND TURN RIGHT INTO FEDLER STREET AND TURN LEFT INTO THE RANDFONTEIN STATION MAIN TAXI RANK, DROP OFF AND LOAD.

AND RETURN BACK ON THE SAME ROUTE.

7.1.1.6. RANDFONTEIN STATION MAIN TAXI RANK (Origin), WESTONARIA MAIN TAXI RANK (DAVIES STREET) (Destination) - GPWRDMRATOA1618(1001G11000VO10050255)FROM RANDFONTEIN STATION MAIN TAXI RANK, LOAD, TURN RIGHT INTO STATION STREET, PROCEED AND TURN LEFT INTO SUTHERLAND STREET, PROCEED AND TURN RIGHT INTO MAIN REEF ROAD PROCEED EXITING RANDFONTEIN TOWN, PROCEED PASS MOHLAKENG, PROCEED PASS DONALDSON DAM, PROCEED PASS BEKKERSDAL ROAD, PROCEED AND TURN RIGHT INTO EDWARD STREET, DROP OFF, PROCEED TO FOURWAY STOP, DROP OFF, PROCEED PASS FOURWAY STOP, PROCEED INTO EDWARD STREET AND ENTER WESTONARIA MAIN TAXI RANK, DROP OFF AND LOAD.

RETURN ROUTE:

TURN RIGHT INTO FORBES STREET, TURN LEFT INTO BOTHA STREET, TURN RIGHT INTO EDWARDS, AND PROCEED ON SAME ROUTE AS ON FORWARD TRIP FROM HERE ONWARDS.

- 7.1.1.7. RANDFONTEIN MAIN TAXI RANK (Origin), LENASIA MAIN TAXI RANK (JOHANNESBURG) (Destination) -GPWRDMRATOA1606(1001G51001FY10050256)FROM RANDFONTEIN STATION MAIN TAXI RANK, LOAD, TURN RIGHT INTO STATION STREET, TURN LEFT INTO SUTHERLAND STREET, PROCEED AND TURN RIGHT INTO R28, PROCEED AND TURN LEFT INTO R559, PROCEED AND TURN RIGHT INTO R558, PROCEED AND TURN LEFT INTO LENASIA ROAD, PROCEED AND CROSS RAILWAY LINE, PROCEED AND TURN RIGHT INTO LENASIA DRIVE, DROP OFF, PROCEED AND TURN LEFT INTO ROSE AVENUE, DROP OFF, TURN LEFT INTO LENASIA MAIN TAXI RANK. DROP OFF AND LOAD.RETURN SAME ROUTE
- 7.1.1.8. RANDFONTEIN STATION MAIN TAXI RANK (Origin), WESTGATE SHOPPING MALL MAIN TAXI RANK (Destination) -GPWRDMRATOA1602(1001G11001GC10050251)FROM RANDFONTEIN STATION MAIN TAXI RANK, LOAD, TURN LEFT INTO RAILWAY STREET, TURN LEFT INTO MAIN REEF ROAD R28 AND PROCEED UNTIL ROBOTS, PROCEED AND JOIN WINDSOR ROAD, PROCEED AND TURN RIGHT INTO MAIN REEF ROAD TO ROODEPOORT, TURN LEFT INTO WILGESPRUIT ROAD, TURN RIGHT INTO WESTGATE SHOPPING COMPLEX AND TURN RIGHT AGAIN INTO THE WESTGATE MALL MAIN TAXI RANK, DROP OFF AND LOAD.RETURN USING SAME ROUTE
- 7.1.1.9. RANDFONTEIN STATION MAIN TAXI RANK (Origin), FINSBURY TEMPORARY ALLOCATED TAXI RANK (Destination) - GPWRDMRATOA1612(1001G11001G700050253)FROM RANDFONTEIN STATION MAIN TAXI RANK, LOAD, TURN RIGHT INTO STATION STREET, PROCEED AND TURN LEFT INTO 2ND STREET, PROCEED AND TURN RIGHT INTO FEDLER STREET, PROCEED AND TURN RIGHT INTO MERCEDES ROAD, PROCEED AND TURN RIGHT INTO R559, PROCEED UNTIL FOURWAY-STOP, TURN RIGHT KOPER STREET, TURN LEFT INTO AMATOLA STREET, DROP OFF AND LOAD, PROCEED AND TURN RIGHT INTO BLOUBERG STREET, DROP OFF AND LOAD, PROCEED AND TURN LEFT INTO HEXRIVIER, DROP OFF AND LOAD, PROCEED AND TURN RIGHT INTO DRAKENSBURG STREET, DROP OFF AND LOAD, PROCEED TO MARK STREET PASS FINSBURY TAXI RANK, DROP OFF AND LOAD, PROCEED AND TURN LEFT INTO PEACEHEAVEN TAXI RANK, DROP OFF AND LOAD, TURN RIGHT AND JOIN MARK STREET, PROCEED AND TURN RIGHT INTO STATION STREET, DROP OFF AND LOAD, PROCEED AND TURN LEFT INTO R559, PROCEED PASS HIGHWAY SPAR, DROP OFF AND LOAD, PROCEED TO VLEIKOP, DROP OFF AND LOAD, PROCEED UNTILL MARTINS FUNERAL PARLOUR. RETURN BACK THE SAME ROUTE, THROUGH FINSBURY TEMPORARY ALLOCATED TAXI RANK AND BACK TO RANDFONTEIN STATION MAIN TAXI RANK.
- 7.1.1.1 MOHLAKENG MINI TAXI RANK (Origin), LERATONG HOSPITAL MAIN TAXI RANK (Destination) -GPWRDMRATOA1603(1001G31001FB10050249)FROM MOHLAKENG MINI RANK AT RALERATA STREET, LOAD,

PROCEED TO RALERATA STREET, TURN LEFT INTO R559 AND AT 4-WAY STOP TURN RIGHT INTO R28, PROCEED TO MAIN REEF ROAD, TURN RIGHT INTO LISTER STREET, DROP OFF AND LOAD AT SIR ALBERT HOSPITAL, PROCEED TO BHONGWENI VILLAGE, DROP OFF AND LOAD, PROCEED AND TURN RIGHT INTO OLD MAIN REEF ROAD, PROCEED TO AZAADVILLE, DROP OFF AND LOAD, PROCEED PASS POWER STATION, DROP OFF AND LOAD AT KAGISO MALL, PROCEED, PROCEED UNTILL T-JUNCTION, TURN RIGHT INTO GEBA ROAD, PROCEED TO THE ROBOTS, DROP OFF AND LOAD, TURN LEFT INTO MAIN REEF ROAD. PROCEED AND TURN LEFT INTO ADCOCK ROAD, PROCEED AND TURN LEFT INTO LERATONG HOSPITAL MAIN TAXI RANK, DROP OFF AND LOAD.

AND BACK THE SAME ROUTE

ALTERNATIVELY FROM MAIN REEF ROAD, PROCEED PASS LISTER STREET, PROCEED AND TURN RIGHT INTO OLD MAIN REEF ROAD AT UNCLE HARRY'S, PROCEED TO AZAADVILLE, DROP OFF AND LOAD, PROCEED PASS POWER STATION, DROP OFF AND LOAD AT KAGISO MALL, PROCEED, PROCEED UNTILL T-JUNCTION, TURN RIGHT INTO GEBA ROAD, PROCEED TO THE ROBOTS, DROP OFF AND LOAD, TURN LEFT INTO MAIN REEF ROAD. PROCEED AND TURN LEFT INTO ADCOCK ROAD, PROCEED AND TURN LEFT INTO LERATONG HOSPITAL MAIN TAXI RANK, DROP OFF AND LOAD. AND BACK THE SAME ROUTE

AFTER 8:30 AM: DEPARTURE COMMENSES FROM RANDFONTEIN STATION MAIN TAXI RANK AS FOLLOWS: TURN LEFT INTO RAILWAY STREET, PROCEED AND TURN LEFT INTO MAIN REEF ROAD. PROCEED AND TURN RIGHT INTO OLD MAIN REEF, PROCEED TO AZAADVILLE, DROP OFF AND LOAD, PROCEED PASS POWER STATION, DROP OFF AND LOAD AT KAGISO MALL, PROCEED, PROCEED UNTILL T-JUNCTION, TURN RIGHT INTO GEBA ROAD, PROCEED TO THE ROBOTS, DROP OFF AND LOAD, TURN LEFT INTO MAIN REEF ROAD. PROCEED AND TURN LEFT INTO ADCOCK ROAD, PROCEED AND TURN LEFT INTO LERATONG HOSPITAL MAIN TAXI RANK, DROP OFF AND LOAD AND BACK THE SAME ROUTE

- 7.1.1.1 RANDFONTEIN STATION MAIN TAXI RANK (Origin), KRUGERSDORP STATION MAIN TAXI RANK (Destination) -GPWRDMRATOA1619(1001G11001GA10050250)FROM RANDFONTEIN STATION MAIN TAXI RANK, LOAD, TURN LEFT INTO RAILWAY STREET, PROCEED TO DELMAS 3-WAY STOP, TURN LEFT INTO R28 PASS UNCLE HARRY'S ROADHOUSE, DROP OFF AND LOAD, PROCEED TO ROBENSON STATION, DROP OFF AND LOAD, PROCEED TO MILLSIDE, DROP OFF AND LOAD, PROCEED TO WESTRAND MINE, DROP OFF AND LOAD, PROCEED AND TURN LEFT INTO MONUMENT STREET, PROCEED AND TURN RIGHT INTO STATION STREET, PROCEED TO KRUGERSDORP STATION RANK, PROCEED AND TURN LEFT INTO MARKET STREET, DROP OFF, PROCEED AND TURN LEFT INTO COMMISSIONER, PROCEED TO ACKERMANS STORE, DROP OFF, PROCEED AND TURN LEFT INTO MONUMENT STREET, PROCEED TO ACKERMANS STORE, DROP OFF, PROCEED AND TURN LEFT INTO MONUMENT STREET, PROCEED TO ACKERMANS STORE, DROP OFF, PROCEED AND TURN LEFT INTO MONUMENT STREET, PROCEED TO ACKERMANS STORE, DROP OFF, PROCEED AND TURN LEFT INTO MONUMENT STREET, PROCEED AND ENTER THE KRUGERSDORP STATION MAIN TAXI RANK, DROP OFF AND LOAD.
- 7.1.1.1 MOHLAKENG MAIN TAXI RANK (@ Four Square shopping complex) (Origin), RANDFONTEIN STATION MAIN TAXI RANK (VIA AUREUS INDUSTRIAL AREA) (Destination) - GPWRDMRATOA1623(1001FZ1001GB00050245)FROM MOHLAKENG MAIN TAXI RANK AT FOUR SQUARE SHOPPING MALL, LOAD, TURN LEFT INTO RALERATA STREET, PROCEED PAST MUNICIPALITY OFFICES, PROCEED EXITING MOHLAKENG LOCATION, TURN LEFT INTO R559, PROCEED AND CROSS R28 FOURWAY-STOP, PROCEED TURN LEFT INTO DODGE STREET, PROCEED TURN LEFT INTO STEYER STREET, PROCEED TO AUREUS, PROCEED TO PANELBEATERS, DROP OFF AND LOAD, PROCEED INTO FEDLER STREET, DROP OFF AND LOAD, PROCEED TURN LEFT INTO THE RANDFONTEIN STATION MAIN TAXI RANK, DROP OFF AND LOAD

ALTERNATIVELY: FROM R559; PROCEED WITH R559 PASS DODGE STREET AND TURN RIGHT INTO BUSSING STREET DROP OFF AND LOAD, PROCEED TO AUREUS, PROCEED AND TURN RIGHT INTO MERCEDES STREET, PROCEED TURN LEFT INTO FEDLER, PROCEED AND TURN LEFT INTO RANDFONTEIN MAIN TAXI RANK, DROP OFF AND LOAD.BACK THE SAME ROUTE

- 7.1.1.1 MOHLAKENG MAIN TAXI RANK (@ Four Square shopping complex) (Origin), COOKE 1,2 & 3 MINE MINI TAXI RANK (Destination) GPWRDMRATOA1622(1001FZ1001G800050248)FROM MOHLAKENG MAIN TAXI RANK AT FOURSQUARE SHOPPING MALL, LOAD, TURN RIGHT INTO RALERATA STREET, PROCEED PASS MUNICIPALITY OFFICES, PROCEED EXITING MOHLAKENG TOWNSHIP, TURN RIGHT INTO ZUURBEKOM ROAD, PROCEED PASS TOEKOMSRUS, PROCEED PASS MOHLAKENG EXTENSION SEVEN, PROCEED TURN RIGHT INTO COOKE 1 MINI TAXI RANK, DROP OFF AND LOAD, AND TURN BACK TO ZUURBEKOM ROAD, TURN RIGHT INTO ZUURBEKOM ROAD, PROCEED TURN RIGHT INTO ZUURBEKOM ROAD, PROCEED TURN RIGHT INTO ZUURBEKOM ROAD, PROCEED TURN RIGHT INTO COOKE 2 MINI TAXI RANK, DROP OFF AND LOAD, PROCEED TO COOKE 3 MINI TAXI RANK A TAX
- 7.1.1.1 MOHLAKENG MAIN TAXI RANK (@ Four Square shopping complex) (Origin), KRUGERSDORP STATION MAIN TAXI RANK (Destination) - GPWRDMRATOA1627(1001FZ1001GA10050242)FROM MOHLAKENG FOUR SQUARE MAIN TAXI RANK, LOAD, TURN LEFT INTO RALERATA STREET, PROCEED AND TURN LEFT INTO R559, PROCEED TO FOURWAY STOP, TURN RIGHT INTO R28, PROCEED AND TURN LEFT INTO FIRST STREET, PROCEED TO

T-JUNCTION, TURN RIGHT INTO FEDLER STREET, PROCEED INTO RAILWAY STREET, PROCEED TO DELMAS 3-WAY STOP, TURN LEFT INTO R28, PROCEED PASS UNCLE HARRY'S ROADHOUSE, PROCEED PASS ROBENSON STATION, PROCEED MILLSIDE STATION, DROP OFF AND LOAD, PROCEED TO WESTRAND MINE, DROP OFF AND LOAD, TURN LEFT INTO MONUMENT STREET, PROCEED AND TURN RIGHT INTO STATION STREET, DROP OFF AND LOAD, PROCEED AND TURN LEFT INTO KRUGERSDORP STATION MAIN TAXI RANK, PROCEED AND TURN LEFT INTO MARKET STREET, PROCEED AND TURN LEFT INTO COMMISSIONER STREET, PROCEED TO ACKERMANS STORE DROP OFF, PROCEED AND TURN LEFT INTO MONUMENT STREET, PROCEED TO KRUGERSDORP STATION MAIN TAXI RANK, DROP OFF AND LOAD.

RETURN ON SAME ROUTE

- 7.1.1.1 MOHLAKENG MAIN TAXI RANK (@ Four Square shopping complex) (Origin), GREENHILLS/ RANDGATE MAIN TAXI RANK (Destination) GPWRDMRATOA1624(1001FZ1001G900050244)FROM MOHLAKENG MAIN TAXI RANK AT FOURSQUARE SHOPPING MALL, LOAD, TURN LEFT INTO RALERATA STREET, PROCEED AND EXIT MOHLAKENG TOWNSHIP, TURN LEFT INTO R559, PROCEED AND TURN LEFT INTO R28 PROCEED AND JOIN MAIN REEF ROAD, PROCEED AND PASS RANDFONTEIN TOWN, PROCEED TO CENTRAL SHOPPING COMPLEX, DROP OFF AND LOAD, PROCEED AND TURN RIGHT INTO NOORD STREET, PROCEED OVER THE BRIDGE, PASS HOMESTEAD AVENUE, PROCEED AND TURN LEFT INTO GREENHILL AVENUE, DROP OFF AND LOAD, PROCEED AND TURN LEFT INTO GREENHILL AVENUE, DROP OFF AND LOAD, PROCEED AND TURN LEFT INTO GREENHILL AVENUE, DROP OFF AND LOAD, PROCEED TO GREENHILS MAIN TAXI RANK, DROP OFF AND LOAD, PROCEED AND TURN RIGHT INTO STEGMAN STREET, DROP OFF AND LOAD, PROCEED AND TURN LEFT INTO LAZAR STREET, PROCEED INTO 6TH STREET, TURN RIGHT INTO TUBBS STREET, PROCEED AND TURN LEFT INTO LAZAR STREET, PROCEED INTO 6TH STREET, TURN RIGHT INTO TUBBS STREET, PROCEED AND TURN RIGHT INTO SUTHERLAND, PROCEED AND TURN RIGHT INTO RANDFONTEIN STATION MAIN TAXI RANK. RETURN BACK USING SAME ROUTE
- 7.1.1.1 RANDFONTEIN STATION MAIN TAXI RANK (Origin), RIETVLEI EXT 1 & 2 TAXI RANK (Destination) -GPWRDMRATOA1605(1001G11001G400050237)REITVLEI 1 FROM RANDFONTEIN STATION MAIN TAXI RANK, LOAD, TURN LEFT INTO RAILWAY STREET, TURN RIGHT INTO 9TH STREET, TURN LEFT INTO MAIN REEF ROAD, TURN RIGHT INTO R41 ROAD, PROCEED PASS REITVALLEI EXT 2&3, TURN RIGHT INTO SAN PIPER, PROCEED AND TURN LEFT INTO SWANNEVILL MAIN TAXI RANK, DROP OFF AND LOAD. RETURN USING THE SAME ROUTE. REITVI FL2

FROM RANDFONTEIN STATION MAIN TAXI RANK, LOAD TURN LEFT INTO RAILWAY STREET, TURN RIGHT INTO 9TH STREET, TURN LEFT INTO MAIN REEF ROAD, TURN RIGHT INTO R41 ROAD, PROCEED AND TURN RIGHT INTO BASHAAD AVENUE, DROP OFF, TURN RIGHT INTO THIRD AVENUE, DROP OFF, PROCEED AND TURN LEFT INTO REITVALEI MAIN TAXI RANK, DROP OFF AND LOAD BACK THE SAME ROUTE.

7.1.1.1 RANDFONTEIN STATION MAIN TAXI RANK (Origin), PARK CITY MAIN TAXI RANK (Johannesburg) (Destination) -GPWRDMRATOA1604(1001G11000Z710050239)DEPARTURE FROM RANDFONTEIN STATION MAIN TAXI RANK, LOAD, TURN LEFT INTO RAILWAY STREET, PROCEED AND TURN RIGHT INTO NINETH STREET PROCEED AND TURN LEFT INTO R28 (MAIN REEF ROAD) UP TO THE ROBOTS, TURN RIGHT INTO R41, PROCEED AND PASS RIETVALLEI, PROCEED PASS LERATONG FOUR-WAY STOP, PROCEED PASS WITPOORTJIE, PROCEED PASS ROODEPOORT, PROCEED PASS ROBERTVILLE DROP OFF, PROCEED HIGHGATE DROP OFF, PROCEED PASS CRISIS STATION DROP OFF, PROCEED PASS LANGLAAGTE STATION, PROCEED PASS FORDSBURG, DROP OFF, PROCEED INTO MARKET STREET, PROCEED PASS WEST STREET DROP OFF, PROCEED PASS SOUR STREET, PROCEED PASS TO LOVEDAY STREET DROP OFF, PROCEED TO RISSIK STREET, DROP OFF, PROCEED TO KERK STREET DROP OFF, PROCEED AND TURN RIGHT INTO DE VILILERS, TURN LEFT INTO WANDERERS MAIN TAXI RANK, DROP OFF AND LOAD.

RETURN FROM PARK CITY TAXI RANK, TURN LEFT INTO WANDERERS STREET LEFT INTO WOLMARANS, PROCEED AND JOIN SMITH STREET, PROCEED AND JOIN M2 WEST, PROCEED TO MAIN REEF ROAD IN ROODEPOORT, PROCEED TO R41 UP TO RANDFONTEIN MAIN REEF ROAD, TURN LEFT INTO R28, TURN RIGHT INTO 8TH STREET TURN LEFT INTO RAILWAY STREET, TURN RIGHT INTO RANDFONTEIN MAIN TAXI RANK.

- 7.2.) Current List of Routes
- 7.2.1.) Minibus taxi-type service
- 7.2.1.1. MOHLAKENG MAIN TAXI RANK (@ Four Square shopping complex) (Origin), RANDFONTEIN STATION MAIN TAXI RANK (and Village Street Taxi Rank) (Destination) - GPWRDMRATOA1601(1001FZ1001G000050240)FROM MOHLAKENG FOUR SQUARE MAIN TAXI RANK, LOAD, TURN LEFT INTO RALERATA STREET AND PROCEED

THROUGH RALERATA STREET AND TURN LEFT INTO R559, AT 4-WAY STOP TURN RIGHT INTO R28, TURN RIGHT INTO FIRST STREET, PROCEED AND TURN LEFT INTO FEDLER STREET, TURN LEFT INTO RANDFONTEIN STATION MAIN TAXI RANK, DROP OFF AND LOAD. RETURN SAME ROUTE

ALTERNATIVELY AFTER R28, PROCEED AND TURN LEFT INTO SECOND STREET, TURN RIGHT INTO VILLAGE STREET, DROP OFF AND LOAD AT VILLAGE TAXI RANK, PROCEED AND TURN LEFT INTO SUTHERLAND STREET, PROCEED AND TURN RIGHT INTO FEDLER STREET AND TURN LEFT INTO THE RANDFONTEIN STATION MAIN TAXI RANK, DROP OFF AND LOAD.

AND RETURN BACK ON THE SAME ROUTE.

1) AOGPGP0121925 2) NB NETSHITHUTHUNI 720930078 9	310853) 1214 LUSAKA I, SWANEVILLE, KRUGERSDORP, 1744 GREATER KRUGERSDORP TAXI
	ASSOCIATION
4) LGPGP0169214 Transfer of OL	5) 1 x 13 (Seating)
6)	Gazette Number: GPGWR284(MBT APPLICATIONS) (31 May 2017)

7.1.) Proposed List of Routes

7.1.1.) Minibus taxi-type service

- 7.1.1.1. Kagiso Ext 12 Main Taxi Rank (Origin), Leratong Hospital Main Taxi Rank (Destination) -GPWRDMGKTA0418(1001FC1000CO00050130)FROM KAGISO EXT 12 MAIN TAXI RANK, LOAD, TURN RIGHT INTO GEBA STREET, PROCEED AND TURN RIGHT INTO MAIN REEF ROAD, PROCEED AND TURN LEFT INTO ADCOCK STREET, TURN LEFT INTO THE LERATONG HOSPITAL MAIN TAXI RANK, DROP OFF AND LOAD.RETURN BACK USING SAME ROUTE
- 7.1.1.2. Kagiso Ext 12 Main Taxi Rank (Origin), CHAMDOR PILLANS STREET DROP OFF AND PICK UP POINT (Destination) -GPWRDMGKTA0419(1001FC1001FE00050131)FROM KAGISO EXT 12 MAIN TAXI RANK, LOAD, TURN RIGHT INTO GEBA STREET, TURN LEFT INTO JACOB STREET, PROCEED AND TURN RIGHT INTO FRANSEN STREET, TURN LEFT INTO MCLEAN STREET AND TURN LEFT INTO PILLANS STREET, DROP OFF AND LOAD, PROCEED AND TURN LEFT INTO JACOB STREET, TURN RIGHT INTO GEBA AND PROCEED TO KAGISO EXT 12 MAIN TAXI RANK.
- 7.1.1.3. KAGISO EXT 12, 13, 14 MAIN TAXI RANK AT GEBA STREET (Origin), Monument Shopping Center Taxi Rank (Krugersdorp) (Destination) - GPWRDMGKTA0417(1001FF1000CW00050132)FROM KAGISO EXT 12, 13, 14 MAIN TAXI RANK AT GEBA STREET, LOAD, TURN RIGHT INTO GEBA STREET, TURN LEFT INTO JACOB STREET, AND TURN RIGHT FRASEN STREET, TURN RIGHT INTO MCLEAN, TURN LEFT INTO ADCOCK STREET, PROCEED PASS MAIN STREET, TURN RIGHT INTO BARRAT STREET, TURN LEFT INTO VOORTREKKER ROAD, PROCEED AND TURN RIGHT INTO MONUMENT SHOPPING COMPLEX MAIN TAXI RANK, DROP OFF AND LOAD, RETURN USING THE SAME ROUTE BACK TO KAGISO EXT 12, 13 AND 14 TAXI RANK AT GEBA STREET.
- 7.1.1.4. KAGISO EXT 6 TEMPORARY ALLOCATED TAXI RANK (BOMENO STREET) (Origin), LERATONG HOSPITAL MAIN TAXI RANK (Destination) - GPWRDMGKTA0421(1001FH1001FB00050133)FROM KAGISO EXT 6 TEMPORARY ALLOCATED TAXI RANK, LOAD, PROCEED INTO BOMENO STREET, TURN LEFT INTO UTHWANONG STREET, PROCEED AND TURN RIGHT INTO GEBA STREET, TURN LEFT INTO MAIN REEF ROAD, TURN LEFT INTO ADCOCK STREET, PROCEED AND TURN LEFT INTO LERATONG HOSPITAL MAIN TAXI RANK, DROP OFF AND LOAD.RETURN USING SAME ROUTE.
- 7.1.1.5. Kagiso Ext 12 Main Taxi Rank (Origin), LUIPAARDSVLEI STATION MAIN TAXI RANK (Destination) -GPWRDMGKTA0416(1001FC1000CV00050134)FROM KAGISO EXT.12 MAIN TAXI RANK, LOAD, TURN RIGHT INTO GEBA STREET, PROCEED AND TURN LEFT INTO JACOB STREET, PROCEED AND TURN RIGHT INTO FRANSEN STREET, PROCEED AND TURN RIGHT INTO MACLEAN STREET, PROCEED AND TURN LEFT INTO ADCOCK STREET, PROCEED PASS MAIN REEF ROAD, TURN LEFT INTO BARRAT ROAD, TURN LEFT INTO THE LUIPAARDSVLEI STATION MAIN TAXI RANK, DROP OFF AND LOAD. RETURN USING THE SAME ROUTE BACK TO KAGISO MAIN TAXI RANK
- 7.1.1.6. Kagiso Main Taxi Rank (Kagiso) (Origin), Leratong Hospital Main Taxi Rank (Destination) -GPWRDMGKTA0423(1000CB1000CO00050135)FROM KAGISO MAIN TAXI RANK, LOAD, TURN LEFT INTO KAGISO AVENUE, PROCEED TO KAGISO MALL, DROP OFF, TURN LEFT INTO MAIN REEF AND TURN LEFT NTO ADCOCK STREET, PROCEED AND TURN LEFT INTO LERATONG HOSPITAL MAIN TAXI RANK, DROP OFF AND LOAD. RETURN USING SAME ROUTE.
- 7.1.1.7. KAGISO MAIN TAXI RANK (SONOP GARAGE) (Origin), Johannesburg Temporary allocated Taxi Rank (C/o Plein and King George Street) (Destination) GPWRDMGKTA0404(1001F91001F710050136)FROM KAGISO MAIN TAXI RANK, LOAD, TURN RIGHT INTO KAGISO AVENUE, PROCEED AND JOIN TUDOR ROAD. TURN LEFT INTO STATION STREET AND TURN RIGHT INTO WINDSOR ROAD, PROCEED AND TURN LEFT INTO LUIPAARD STREET, TURN

RIGHT INTO BARRAT ROAD, PROCEED INTO ONTDEKKERS ROAD, PROCEED INTO SMITH STREET, TURN RIGHT INTO KING GEORGE STREET, TURN RIGHT INTO NOORD STREET, DROP OFF AND LOAD.

- 7.1.1.8. Kagiso Main Taxi Rank (Kagiso) (Origin), Chamdor Industrial area (* Round route back to origin) (Destination) -GPWRDMGKTA0403(1000CB1001F600050137)FROM KAGISO MAIN TAXI RANK, LOAD, TURN RIGHT INTO KAGISO AVENUE, TURN RIGHT INTO JACOB STREET, PROCEED AND TURN LEFT INTO FRANSEN STREET, PROCEED AND TURN RIGHT INTO MACLEAN STREET, TURN RIGHT INTO ADCOCK STREET IN CHAMDOR, DROP OFF AND LOAD, TURN BACK AND RETURN BACK USING SAME ROUTE TO KAGISO MAIN TAXI RANK.
- 7.1.1.9. Leratong Hospital Main Taxi Rank (Origin), WITPOORTJIE SHOPPING CENTER MAIN TAXI RANK (Destination) -GPWRDMGKTA0420(1000CO1001FI00050138)FROM LERATONG HOSPITAL MAIN TAXI RANK, LOAD, TURN LEFT INTO ADCOCK STREET, TURN RIGHT INTO SHANNON STREET, TURN LEFT INTO BELL STREET, TURN RIGHT INTO DUBLIN STREET AND TURN RIGHT INTO OLIVER STREET, PROCEED UNTIL PICK N' PAY SHOPPING CENTRE, DROP OFF AND LOAD. RETURN BACK USING SAME ROUTE
- 7.1.1.1 Leratong Hospital Main Taxi Rank (Origin), CHAMDOR DROP OFF AND PICK UP POINT AT FRANSEN STREET (Destination) - GPWRDMGKTA0412(1000CO1001FD00050139)FROM LERATONG HOSPITAL MAIN TAXI RANK, LOAD, TURN LEFT INTO ADCOCK STREET, TURN LEFT INTO MCLEAN STREET, PROCEED AND TURN LEFT INTO FRANSEN STREET, TURN LEFT INTO JACOB STREET AND TURN RIGHT INTO ADCOCK AVENUE, PROCEED AND TURN RIGHT INTO LERATONG HOSPITAL MAIN TAXI RANK.DROP OFF AND PICK UP ALONG THE ROUTE
- 7.1.1.1 KAGISO MAIN TAXI RANK (SONOP GARAGE) (Origin), LERATONG HOSPITAL MAIN TAXI RANK (Destination) -GPWRDMGKTA0410(1001F91001FB00050140)FROM KAGISO SONOP MAIN TAXI RANK, LOAD, TURN RIGHT INTO SEBENZISA STREET, TURN LEFT INTO MOOROSI, TURN LEFT INTO THEMBA STREET, AND TURN LEFT INTO KAGISO AVENUE, AND TURN RIGHT INTO SEBENZISA STREET, AND TURN LEFT INTO GEBA STREET, AND TURN RIGHT INTO JACOB STREET, AND TURN RIGHT INTO ADCOCK STREET, AND ENTER THE LERATONG HOSPITAL MAIN TAXI RANK, DROP OFF AND LOAD AND RETURN USING SAME ROUTE.
- 7.1.1.1 KAGISO MAIN TAXI RANK (SONOP GARAGE) (Origin), PRETORIA STATION MAIN TAXI RANK (BOSMAN STREET) (Destination) - GPWRDMGKTA0407(1001F91001FJ10050141)FROM KAGISO SONOP MAIN TAXI RANK, LOAD, TURN RIGHT INTO KAGISO AVENUE, TURN LEFT INTO STATION ROAD, TURN LEFT INTO WINDSOR STREET, TURN RIGHT INTO PARDEKRAAL ROAD, TURN LEFT INTO LUIPAARD STREET, TURN RIGHT INTO MARKET, PROCEED INTO R28, PROCEED AND JOIN N14, PROCEED UNTIL YOU ENTER BEN SCHOEMAN ROAD, PROCEED AND ENTER PRETORIA AT C-MAXIMUM PRISON ON POTGIETER STREET, TURN RIGHT INTO JACOB MAREE STREET, PROCEED AND ENTER BOSMAN STREET MAIN TAXI RANK, DROP OFF AND LOAD,

ALTENATIVELY,

FROM POTGIETER STREET, TURN LEFT INTO PROES STREET, TURN LEFT INTO JERUSALEM STREET AND PROCEED TO MARABASTAD TAXI RANK, OFFLOAD ONLY AND RETURN BACK TO BOSMAN STATION MAIN TAXI RANK.RETURN BACK THE SAME ROUTE TO KAGISO SONOP MAIN TAXI RANK

7.1.1.1 KAGISO MAIN TAXI RANK (SONOP GARAGE) (Origin), KRUGERSDORP MAIN TAXI RANK (Pretoria Street) (Destination) - GPWRDMGKTA0409(1001F91000CD00050142)FROM KAGISO SONOP MAIN TAXI RANK, LOAD, TURN RIGHT INTO KAGISO AVENUE, PROCEED TO KAGISO 1, TURN RIGHT INTO DASTILE STREET, PROCEED AND TURN LEFT INTO MACLEAN STREET, PROCEED AND TURN RIGHT INTO TUDOR ROAD, PROCEED AND TURN LEFT INTO MACLEAN STREET, PROCEED AND TURN RIGHT INTO TUDOR ROAD, PROCEED AND TURN LEFT INTO STATION ROAD, PROCEED AND TURN LEFT INTO WINSOR ROAD, PROCEED AND TURN RIGHT INTO R28 PAARDEKRAAL ROAD, TURN LEFT INTO COMMISSIONER STREET, TURN RIGHT INTO FOUNTAIN STREET, PROCEED AND TURN RIGHT INTO PRETORIA STREET, PROCEED AND ENTER THE KRUGERSDORP PRETORIA STREET MAIN TAXI RANK, DROP OF AND LOAD.

ALTERNATIVE ROUTE:

FROM CNR SEBENZISA AND KAGISO DRIVE MINI RANK, TURN LEFT INTO SEBENZISA DRIVE, PROCEED AND PASS KAGISO AVENUE, PROCEED AND TURN LEFT INTO MOOROSI STREET, PROCEED AND TURN LEFT INTO THEMBA DRIVE, PROCEED AND TURN LEFT INTO KAGISO AVENUE, PROCEED AND TURN LEFT INTO OTLEGA DRIVE, PROCEED AND TURN RIGHT INTO K13, PROCEED INTO PAARDEKRAAL DRIVE R28, PROCEED AND TURN LEFT INTO LUIPAARD STREET, PROCEED AND TURN RIGHT INTO MARKET STREET, PROCEED AND TURN LEFT INTO COMMISSIONER STREET, PROCEED AND TURN RIGHT INTO FOUNTAIN STREET, PROCEED AND TURN RIGHT INTO PRETORIA STREET, PROCEED AND ENTER THE KRUGERSDORP PRETORIA STREET MAIN TAXI RANK.

RETURN USING SAME ROUTES

7.1.1.1 KAGISO MAIN TAXI RANK (SONOP GARAGE) (Origin), LUIPAARDSVLEI STATION MAIN TAXI RANK (Destination) -GPWRDMGKTA0408(1001F91000CV00050143)FROM KAGISO SONOP MAIN TAXI RANK, LOAD, TURN RIGHT INTO KAGISO AVENUE, PROCEED TO KAGISO 1, TURN RIGHT INTO DASTILE STREET, PROCEED AND TURN LEFT INTO AINSLIE AVENUE, PROCEED AND TURN LEFT INTO MACLEAN STREET, PROCEED AND TURN RIGHT INTO TUDOR ROAD, PROCEED AND TURN LEFT INTO STATION ROAD, PROCEED AND TURN RIGHT INTO WINSOR

ROAD, PROCEED AND TURN LEFT MAIN REEF ROAD, PROCEED AND TURN RIGHT INTO BARRAT ROAD, PROCEED AND TURN RIGHT INTO THE LUIPAARDSVLEI STATION MAIN TAXI RANK, DROP OFF AND LOAD. RETURN THE SAME ROUTE DROP OFF AND PICK UP ALONG THE ROUTE.

- 7.1.1.1 KAGISO MAIN TAXI RANK (SONOP GARAGE) (Origin), Monument Shopping Center Taxi Rank (Krugersdorp) (Destination) - GPWRDMGKTA0405(1001F91000CW00050144)FROM KAGISO SONOP MAIN TAXI RANK, LOAD, TURN RIGHT INTO KAGISO AVENUE, PROCEED TO KAGISO 1, TURN RIGHT INTO DASTILE STREET, PROCEED AND TURN LEFT INTO AINSLIE AVE, PROCEED AND TURN LEFT INTO MACLEAN STREET, PROCEED AND TURN RIGHT INTO TUDOR ROAD, PROCEED AND TURN LEFT INTO STATION ROAD, PROCEED AND TURN RIGHT INTO WINSOR ROAD, PROCEED AND TURN LEFT MAIN REEF ROAD, PROCEED AND TURN RIGHT INTO BARRAT ROAD, TURN LEFT RESNICK STREET, PROCEED AND TURN LEFT INTO VOORTREKKER ROAD, PROCEED AND TURN RIGHT INTO ATHOS CENTER TEMPORARY ALLOCATED TAXI RANK DROP OFF AND LOAD AND RETURN BACK USING SAME ROUTE.
- 7.1.1.1 KAGISO MAIN TAXI RANK (SONOP GARAGE) (Origin), Westgate Main Taxi Rank (Roodepoort) (Destination) -GPWRDMGKTA0406(1001F91001F810050145)FROM KAGISO SONOP MAIN TAXI RANK, LOAD, TURN RIGHT INTO KAGISO AVENUE, PROCEED INTO TUDOR ROAD, PROCEED AND TURN LEFT INTO STATION STREET, TURN LEFT INTO WINDSOR ROAD, AND TURN LEFT INTO LUIPAARD ROAD, PROCEED AND TURN RIGHT INTO BARRAT ROAD, TURN RIGHT INTO ONTDEKKERS ROAD, PROCEED AND TURN RIGHT INTO BOONEY-DOONE STREET, TURN RIGHT INTO WEST GATE SHOPPING CENTRE MAIN TAXI RANK. DROP OFF AND LOAD.RETURN BACK USING SAME ROUTE DROP OFF AND LOAD AT WILRO GATE AND PRINCESS CROSSING ON FORWARD AND RETURN TRIPS.
- 7.1.1.1 KAGISO MAIN TAXI RANK (SONOP GARAGE) (Origin), Kagiso Ext 12 Main Taxi Rank (Destination) -GPWRDMGKTA0411(1001F91001FC00050146)FROM KAGISO SONOP MAIN RANK, LOAD TURN RIGHT INTO SEBENZISA STREET, TURN RIGHT TO GEBA STREET, PROCEED PASS MAIN REEF ROAD UNTIL KAGISO EXT 12 MAIN TAXI RANK, DROP OFF AND PICK UP, TURN LEFT INTO SANPIPER STREET, PROCEED TO SWANNEVILLE AND DROP OFF ALONG THE ROUTE. RETURN TO KAGISO SONOP ON THE SAME ROUTE
- 7.1.1.1 Kagiso Main Taxi Rank (Kagiso) (Origin), Witpoortjie Shopping Center Temporary allocated Taxi Rank (Destination) -GPWRDMGKTA0402(1000CB1001F500050147)FROM KAGISO MAIN TAXI RANK, LOAD, TURN RIGHT INTO SEBENZISA DRIVE, TURN LEFT INTO GEBA STREET, TURN RIGHT INTO ADCOCK STREET, TURN RIGHT INTO SHANON STREET, TURN LEFT INTO BELL STREET, PROCEED AND TURN RIGHT INTO DUBLIN STREET, PROCEED AND TURN RIGHT INTO OLIVER STREET, TURN RIGHT INTO WITPOORTJIE SHOPPING CENTER TEMPORARY ALLOCATED TAXI RANK. DROP OFF AND LOAD AND RETURN BACK USING SAME ROUTE.
- 7.1.1.1 Kagiso Main Taxi Rank (Kagiso) (Origin), Vlakfontein Temporary Allocated Taxi Rank (Destination) -GPWRDMGKTA0401(1000CB1001F310050148)FROM KAGISO MAIN TAXI RANK, LOAD, TURN RIGHT INTO SEBENZISA DRIVE, TURN LEFT INTO GEBA STREET, PROCEED AND TURN RIGHT INTO JACOB STREET, TURN RIGHT INTO ADCOCK STREET, PROCEED INTO IMPALA ROAD, PROCEED TO VLAKFONTEIN TEMPORARY ALLOCATED TAXI RANK, DROP OFF AND LOAD AND RETURN USING SAME ROUTE
- 7.1.1.2 KAGISO EXT 8 TEMPORARY ALLOCATED TAXI RANK (OTLEGA STREET) (Origin), Leratong Hospital Main Taxi Rank (Destination) - GPWRDMGKTA0422(1001FG1000CO00050149)FROM KAGISO EXT 8 TEMPORARY ALLOCATED TAXI RANK, LOAD, PROCEED INTO OTLEGA STREET, TURN LEFT INTO GEBA STREET, TURN RIGHT INTO JACOB STREET, TURN RIGHT INTO ADCOCK STREET, TURN RIGHT INTO LERATONG HOSPITAL MAIN TAXI RANK, DROP OFF AND LOAD.RETURN USING THE SAME ROUTE

1) AOGPGP0121930 2) N FICA 6904145656085 3	3) 20 GOLD STREET, CARLTONVILLE, MERAFONG, 2499 BLACK UNION OF SOUTHERN AFRICA TAXI OPERATORS
4) LGPGP0161882 Transfer of OL 6)	5) 1 x 13 (Seating) Gazette Number: GPGWR284(MBT APPLICATIONS) (31 May 2017)

7.1.) Proposed List of Routes

7.1.1.) Minibus taxi-type service

7.1.1.1. CARLETONVILLE MAIN TAXI RANK (Origin), BLYBANK MAIN TAXI RANK (Destination) -GPWRDMBUSAT00103(10000M1001IE00050841)FROM CARLTONVILLE MAIN TAXI RANK, LOAD, TURN RIGHT INTO ONYX DRIVE, TURN LEFT INTO ANNAN ROAD, TURN RIGHT INTO STATION STREET, PROCEED AND JOIN R501, TURN RIGHT INTO SEALYHAM LAAN, TURN RIGHT INTO PELICAN STREET AND TURN RIGHT INTO QUAIL STREET, ENTER THE BLYBANK TAXI RANK ON QUAIL STREET, DROP OFF AND LOAD AND RETURN BACK TO CARLTONVILLE MAIN TAXI RANK ON THE SAME ROUTE

- 7.1.1.2. CARLETONVILLE MAIN TAXI RANK (Origin), Randfontein Station (Randfontein) (Destination) -GPWRDM(BUSATO)0101(10000M1000C110048559)FROM CARLTONVILLE MAIN TAXI RANK, LOAD, TURN RIGHT INTO ONYX DRIVE; TURN LEFT INTO ANNAN ROAD, TURN RIGHT INTO STATION STREET, EXITING INTO R501 ROAD TO RANDFONTEIN. TURN LEFT INTO MERCEDES STREET, TURN LEFT INTO FEDLER STREET, TURN LEFT INTO SECOND STREET AND TURN RIGHT INTO STATION STREET TAXI RANK, DROP OFF AND LOAD AND RETURN BACK TO CARLTONVILLE MAIN TAXI RANK THE SAME ROUTE
- 7.1.1.3. CARLETONVILLE MAIN TAXI RANK (Origin), MARABASTAD MAIN TAXI RANK (Destination) -GPWRDM(BUSATO)0106(10000M1000LO10048562)FROM CARLTONVILLE MAIN TAXI RANK, LOAD, TURN RIGHT INTO ONYX RYLAAN, TURN LEFT INTO ANNAN ROAD, PROCEED AND TURN LEFT INTO STATION STREET, TURN RIGHT INTO ADA STREET, PROCEED INTO R500, PROCEED INTO R47,TURN RIGHT INTO R24, PROCEED INTO R563,TURN LEFT INTO R47, PROCEED AND JOIN R28. TURN LEFT INTO R511, ENTER CHURCH STREET AND ENTER PRETORIA (MARABASTAD) TAXI RANK, DROP OFF AND LOAD, AND RETURN BACK THE SAME ROUTE TO CARLETONVILLE.
- 7.1.1.4. CARLETONVILLE MAIN TAXI RANK (Origin), EVATON TEMPORARY ALLOCATED TAXI RANK (Destination) -GPWRDM(BUSATO)0102(10000M1205SE10048565)FROM CARLTONVILLE MAIN TAXI RANK, LOAD TURN LEFT INTO OSMIUM STREET, TURN RIGHT INTO ANNAN ROAD, EXITING INTO R500 ROAD TO PARYS, TURN LEFT INTO RAATSAKRAAL ROAD AND TURN LEFT INTO GOLDEN HIGHWAY R553, TURN RIGHT INTO MOSHOESHOE STREET, TURN RIGHT INTO ADAMS STREET AND TURN LEFT INTO WEST STREET, ENTERING THE EVATON MAIN TAXI RANK, DROP OFF AND LOAD AND RETURN BACK TO CARLETONVILLE MAIN TAXI RANK.

- 1) AOGPGP0121857 2) I NQOLOBE 5701065268086
- 6
- 4) LGPGP0175596 Transfer of OL
- 6)

3) NO6 17 TH AVENUE, CARLTONVILLE, WESTRAND, 2499 WEDELA TAXI ASSOCIATION

5) 1 x 14 (Seating) GPGWR284(MBT APPLICATIONS) Gazette Number: (31 May 2017)

- 7.1.) Proposed List of Routes
- 7.1.1.) Minibus taxi-type service
- 7.1.1.1. ELANDSRAND GOLD MINE TAXI RANK (Origin), FOCHVILLE MAIN TAXI RANK (Destination) -GPWRDMWETA1913(1001HC1001HD00050429)FROM ELANDSRAND D MINE TAXI RANK, PROCEED AND TURN LEFT INTO BLYVOOR ROAD, PROCEED AND TURN LEFT INTO N12, TURN RIGHT INTO ELANDSFONTEIN/FOCHVILLE ROAD, PROCEED AND TURN RIGHT INTO KOKOSI TOWNSHIP, TURN LEFT INTO BEN SHIBURU STREET, PROCEED INTO KOKOSI TAXI RANK, DROP OFF AND LOAD, RETURN BACK INTO ELANDSFONTEIN/FOCHVILLE ROAD, PROCEED TO ZENEX GARAGE DROP OFF AND LOAD, TURN RIGHT INTO STEYN STREET, TURN LEFT INTO SKOOL STREET, PROCEED INTO FOCHVILLE MAIN TAXI RANK, DROP OFF AND LOAD AND BACK THE SAME ROUTE.
- 7.1.1.2. ELANDSRAND GOLD MINE TAXI RANK (Origin), KHUTSONG EXTENSION 3 MAIN TAXI RANK (NXUMALO STREET) (Destination) - GPWRDMWETA1919(1001HC10000E00050430)FROM ELANDSRAND GOLD MINE MAIN TAXI RANK, LOAD, PROCEED AND TURN LEFT INTO BLYVOOR ROAD, AND TURN RIGHT INTO DEELKRAAL /WELDVERDIEND ROAD, PROCEEED AND TURN LEFT INTO DEELKRAAL MAIN ROAD, DROP - OFF AT DEELKRAAL VILLAGE, PROCEED TO DEELKRAAL MAIN TAXI RANK, DROP OFF AND LOAD, AND RETURN BACK ONTO DEELKRAL/WELVERDIEND ROAD, PROCEED AND TURN RIGHT INTO WELVERDIEND/CARLETONVILLE ROAD AND TURN LEFT INTO SEVENTEENTH AVENUE, TURN RIGHT INTO 15TH AVENUE, TURN LEFT INTO SOMPANNE DRIVE, TURN LEFT INTO NZWANZWA DRIVE, AND PROCEED UP TO EXT 3 TAXI RANK, DROP OFF, PROCEED TO CARLTONVILLE MAIN TAXI RANK, DROP OFF AND LOAD.

RETURN ROUTE, FROM CARLTONVILLE MAIN TAXI RANK, TURN RIGHT INTO OSMIUM STREET, TURN RIGHT INTO KAOLINE STREET, PROCEED AND TURN LEFT INTO DOLLOMITE STREET, TURN RIGHT INTO R501, TURN LEFT INTO BLYVOOR ROAD, PROCEED TO NEW VILLAGE, DROP OFF AND LOAD, PROCEED TO BLYVOOR SPAR DROP OFF AND LOAD, PROCEDD TO ELLANDSRAND MINE, DROP OFF AND LOAD AT MAIN TAXI RANK, PROCEED TO WEDELA ON WEDELA/ELANDSRAND MINE ROAD. ENTER WEDELA AT SECOND AVENUE, TURN RIGHT INTO THIRD AVENUE, TURN LEFT INTO FIRST AVENUE, ENTER THE WEDELA MAIN TAXI RANK

- 7.1.1.3. ELANDSRAND GOLD MINE TAXI RANK (Origin), CARLETONVILLE MAIN TAXI RANK (Destination) -GPWRDMWETA1903(1001HC10000M00050431)FROM ELANDSRAND TAXI RANK, LOAD, PROCEED AND TURN RIGHT INTO BLYVOOR ROAD, DROP OFF AND LOAD AT BLYVOOR SPAR, PROCEED TO NEW VILLAGE, DROP OFF AND LOAD, PROCEED AND PASS BLYVOOR LAERSKOOL AND POST OFFICE, TURN RIGHT INTO R501 TURN LEFT INTO DOLOMITE STREET, TURN RIGHT INTO KAOLIN STREET, TURN LEFT AT OLD OK STORE TURN RIGHT INTO ONYX DRIVE, PROCEED AND TURN RIGHT INTO CARLTONVILLE MAIN TAXI RANK, DROP OFF AND LOAD AND BACK THE SAME ROUTE.
- 7.1.1.4. WEDELA MAIN TAXI RANK (Origin), CARLETONVILLE MAIN TAXI RANK (Destination) -GPWRDMWETA1902(10000B10000M00050432)FROM WEDELA MAIN TAXI RANK, LOAD PROCEED TO ELANDSRAND, TURN RIGHT INTO BLYVOOR ROAD, DROP OFF AND LOAD, PROCEED PASS BLYVOOR MINES, TURN RIGHT INTO R501 TURN LEFT INTO DOLOMITE STREET, TURN RIGHT INTO KAOLIN STREET, TURN LEFT AT OLD OK STORE, TURN RIGHT INTO ONYX DRIVE, TURN RIGHT INTO CARLTONVILLE MAIN TAXI RANK, DROP OFF AND LOAD AND BACK THE SAME ROUTE
- 7.1.1.5. WEDELA MAIN TAXI RANK (Origin), FOCHVILLE MAIN TAXI RANK (Destination) -GPWRDMWETA1912(10000B1001HD00050433)FROM WEDELA MAIN TAXI RANK, LOAD, PROCEED PASS EXT-3, PROCEED AND TURN LEFT INTO BLYVOOR ROAD, TURN LEFT INTO N12, PROCEED AND TURN RIGHT INTO ELANDSFONTEIN, FOCHVILLE ROAD, PROCEED AND TURN RIGHT INTO KOKOSI TOWNSHIP, TURN LEFT INTO BEN SHIBURU STREET AND PROCEED TO KOKOSI TAXI RANK, DROP OFF, TURN BACK INTO ELANDSFONTEIN AND FOCHVILLE ROAD, PROCEED TO ZENEX GARAGE, DROP OFF AND LOAD, TURN RIGHT INTO STEYN STREET, TURN LEFT INTO SKOOL STREET, PROCEED INTO FOCHVILLE MAIN TAXI RANK, DROP OFF AND LOAD.RETURN THE SAME ROUTE.
- 7.1.1.6. WEDELA MAIN TAXI RANK (Origin), CARLETONVILLE MAIN TAXI RANK (Destination) -GPWRDMWETA1914(10000B10000M00050434)FROM WEDELA MAIN TAXI RANK, LOAD, PROCEED TO SAVUKA MINE, PASS EKHAYELIHLE RESIDENCE, PROCEED AND TURN LEFT INTO R500, DROP OFF AT LESLEY WILLIAMS HOSPITAL, PROCEED INTO ANNAN ROAD, DROP OFF AT 007 SHOPPING COMPLEX, PROCEED TO CARLETON JONES HIGH SCHOOL, PROCEED AND TURN LEFT INTO ONYX DRIVE, TURN LEFT INTO CARLTONVILLE MAIN TAXI RANK, DROP OFF AND LOAD AND BACK THE SAME ROUTE ALSO ALTERNATIVE TO ROUTE: GPWRDMWETA1902
- 7.1.1.7. WEDELA MAIN TAXI RANK (Origin), WESTERN DEEP LEVEL MINE TAXI RANK (Destination) -GPWRDMWETA1904(10000B1001HE00050435)FROM WEDELA MAIN TAXI RANK, LOAD, PROCEED TO WESTERN DEEP LEVELS; MPONENG MINE AND SAVUKÁ MINE, DROP OFF AND LOAD, PROCEED TO EKHAYELIHLE

SETTLEMENT, DROP OFF AND LOAD, PROCEED TO TAUTONA MINE DROP OFF AND LOAD.RETURN THE SAME ROUTE.

This gazette is also available free online at www.gpwonline.co.za

Printed by and obtainable from the Government Printer, Bosman Street, Private Bag X85, Pretoria, 0001 Contact Centre Tel: 012-748 6200. eMail: info.egazette@gpw.gov.za Publications: Tel: (012) 748 6053, 748 6061, 748 6065